

1

EIS 21344

#### AB018221

Darling Riverine Plains : background report : Darling Riverine

Plains bioregion.



# DARLING RIVERINE PLAINS BIOREGION Background Report

**NSW BIODIVERSITY STRATEGY** 

[SEPTEMBER 2002]







# DARLING RIVERINE PLAINS

# **BACKGROUND REPORT**

## DARLING RIVERINE PLAINS BIOREGION

A project undertaken for the NSW Biodiversity Strategy





## 49389957X

#### For more information data contact the:

Western Regional Assessments Unit, NSW National Parks and Wildlife Service

PO Box 2111 DUBBO NSW 2830

Ph: (02) 6841 9200 Fax: (02) 6841 9222

www.npws.nsw.gov.au

© Crown copyright September, 2002 New South Wales Government

ISBN 0731365305

This project has been funded by the NSW Biodiversity Strategy and coordinated by Western Regional Assessments Unit, NSW National Parks and Wildlife Service

This report was produced by Anne Kearle, Carl Gosper, Helen Achurch and Tania Laity. Maps in the atlas were produced by Fiona Ross.

Thanks to Gary Saunders for managing the project and providing valuable input.

For their comments:

Bill Johnson, NSW National Parks and Wildlife Service;

Mike Maher, NSW National Parks and Wildlife Service;

Murray Ellis, NSW National Parks and Wildlife Service;

Mike Fleming, NSW National Parks and Wildlife Service;

Steve Lewer, NSW Department of Land and Water Conservation;

Darren Shelley, NSW Department of Land and Water Conservation;

Terry Mazzer, NSW Department of Land and Water Conservation; and

Patrick Tap, State Forests of New South Wales.

#### Disclaimer

While every reasonable effort has been made to ensure that this document is correct at the time of printing, the State of New South Wales, its agents and employees, do not assume any responsibility and shall have no liability, consequential or otherwise, of any kind, arising from the use of or reliance on any of the information contained in this document.

# CONTENTS

#### **PROJECT SUMMARY**

1	INTRODUCTION	14
1.1	The Background Report	14
1.2	The DRP Biodiversity Conservation Assessment Project	15
1.2.1	Objectives of the DRP project	15
1.2.2	Funding for the DRP project	15
1.2.3	Associated projects	16
1.3	The Darling Riverine Plains Bioregion	18
1.3.1	Location and area	18
1.3.2	Human history	18
1.3.3	Land tenure and administrative boundaries	22
2	ABIOTIC FEATURES	29
2.1	Introduction	29
2.2	Climate	29
2.2.1	Rainfall: temporal and spatial variation	30
2.2.2	Winds	36
2.2.3	Temperature and evaporation	37
2.3	Geology, Topography And Soils	39
2.3.1	Geological history	39
2.3.2	Topography and geomorphology	41
2.3.3	Soils	41
2.4	Hydrology	42
2.4.1	Surface waters: rivers, catchments and wetlands	42
2.4.2	Groundwaters	49
2.5	Land Condition	51
2.5.1	Land degradation	51
2.5.2	River and wetland degradation	52
2.5.3	Salinity	53
2.6	Boundaries Within the DRP	55
2.6.1 2.6.2	Provinces	55
2.0.2	Land systems Summary and Proposed Further World	58
2.7	Summary and Proposed Further Work Summary	58
2.7.2	Proposed further work	58 59
3	VEGETATION	60
3.1	Vegetation in 1750 and Subsequent Modification	60

3.2	Vegetation Mapping and Description in the DRP	62	
3.3	Plant Community Descriptions	64	
3.3.1	Forests and woodlands	70	
3.3.2	Shrublands	73	
3.3.3	Grassland and wetland communities	74	
3.3.4	Plant communities of major DRP wetlands	76	
3.4	Conservation Status of Vegetation Communities in The DRP	80	
3.4.1	Corymbia tessellaris (carbeen) open forest	81	
3.4.2	Acacia loderi (nelia) shrublands	81	
3.4.3	Artesian springs ecological community	82	
3.4.4	The community of native species dependent on natural discharge of groundwater from the	02	
245	Great Artesian Basin	83 83	
3.4.5	Acacia harpophylla (brigalow dominant or co-dominant)	84	
3.5	Summary And Proposed Further Work	84	
3.5.1 3.5.2	Summary Proposed further work	85	
5.5.2	rioposed further work	05	
4	FLORA	86	
4.1	Available Information	86	
4.1.1	Sources of data	86	
4.1.2	Plant species diversity of the DRP	87	
4.2	Species of Conservation Concern	88	
4.2.1	Threatened and ROTAP species	88	
4.2.2	Predicted threatened species	89	
4.2.3	Extinct species and historical records	90	
4.2.4	Regionally endemic species and significant populations	90	
4.3	Weed And Introduced Species	91	
4.4	Summary And Proposed Further Work	91	
4.4.1	Summary	91	
4.4.2	Proposed further work	92	
5	TERRESTRIAL VERTEBRATE FAUNA	93	
3			
5.1	Available Information	93	
5.1.1	Sources of data	93	
5.1.2	Species diversity of terrestrial vertebrates in the DRP	94	
5.2	Amphibians	95	
5.2.1	Known species diversity and distribution	95	
5.2.2	Species of conservation concern	95 96	
5.2.3	Regionally endemic species and significant populations	90 96	
5.3 5.3.1	Reptiles Known species diversity and distribution	96	
5.3.2	Species of conservation concern	97	
5.3.3	Regionally endemic species and significant populations	99	
5.4	Birds	99	
5.4.1	Known species diversity and distribution	99	
5.4.2	Species of conservation concern	101	
5.4.3	Regionally endemic species and significant populations	105	
5.4.4	Introduced and pest species	106	
5.5	Mammals	106	
5.5.1	Known species diversity and distribution	106	
5.5.2 5.5.3	Species of conservation concern Regionally endemic species and significant populations	107 108	
5.5.5 5.5.4	Introduced and pest species	108	
5.6	Summary and Proposed Further Work	110	
5.6.1	Summary	110	
5.6.2	Proposed further work	111	

6	OTHER FAUNA	112
6.1 6.1.1	Invertebrates Aquatic invertebrates	112 112
6.1.2	Terrestrial invertebrates	113
6.2 6.2.1	Fish Known species diversity and distribution	113
6.2.2	Species of conservation concern	113
6.2.3	Regionally endemic species and significant populations	116
6.2.4	Introduced fish species	116
6.3 6.3.1	Summary and Proposed Further Work Summary	118 118
6.3.2	Proposed further work	118
7	ECOLOGICAL AND THREATENING PROCESSES	119
7.1	Ecological Processes	119
7.1.1	Nutrient cycling and soil formation	119
7.1.2	Hydrological regimes	120
7.2 7.2.1	Listed and Potential Threatening Processes	121
7.2.2	Listed Threatening Processes Potential Threatening Processes	121 126
7.3	Weeds and Pest Animals	127
7.3.1	Weeds	127
7.1.2 7.3.2	Dense tree and shrub regeneration	128
7.3.2	Kangaroos Feral animals	129 129
7.4	Other Threats to Biodiversity	129
7.4.1	Firewood collection and timber harvesting on private lands	129
7.4.2	Grazing	130
7.5 7.5.1	Summary and Proposed Further Work Summary	130 130
7.5.2	Proposed further work	130
8	EXISTING CONSERVATION MANAGEMENT	131
8.1	Existing Conservation Assessments	131
8.2	Formal Reserves and Other Crown Lands	134
8.2.1	National Parks and Nature Reserves	134
8.2.2 8.3	Other Crown lands Managed For Conservation Off-Reserve Conservation	139
8.3.1	Voluntary Conservation Agreements	141 141
8.3.2	Wildlife Refuges	141
8.3.3	Forest Management Zones	141
8.3.4 8.3.5	Catchment Blueprints Water Management Plans	142 143
8.3.6	Regional Vegetation Management Plans	143
8.3.7	Salinity Management Plans	145
8.4	Areas of Biological Significance	145
8.4.1 8.4.2	Key areas Refugia	145
8.4.2	Centres of endemism	146 147
8.4.4	Areas of high biodiversity	148
8.5	Wilderness Values in the DRP (NSW)	148
8.6	Summary and Proposed Further Work	148
8.6.1 8.6.2	Summary Proposed further work	148 149

**REFERENCES** 

#### **10 APPENDICES**

- A CLIMATIC DATA
- B LAND SYSTEMS
- C PLANT SPECIES LIST
- D EXOTIC PLANT SPECIES
- E NATIVE FAUNA
- F WATERBIRD SURVEY DATA
- G INVERTEBRATE TAXA

## List of Tables

Chapter 1		
Table 1.1	NPWS estate in the DRP	22
Table 1.2	State Forests in the DRP	23
Table 1.3	State government electorates within the DRP	24
Table 1.4	DLWC regions within the DRP	
Table 1.5	NPWS administrative boundaries within the DRP	
Table 1.6	SFNSW administrative boundaries within the DRP	
Table 1.7	RLPBs within DRP	25
Table 1.8	RVCs within the DRP	
Table 1.9	Water Management Committees within the DRP	
Table 1.10	CMBs within the DRP	26
Table 1.11	Local Government areas which intersect the DRP	
Table 1.12	Aboriginal Land Councils within the DRP	28
Chapter 2		
Table 2.1	DRP meteorological stations used in this analysis	29
Table 2.2	Wetlands identified within each catchment of the DRP.	44
Table 2.3	River catchments intersecting the DRP	
Table 2.4	Groundwater resources of the Lower Namoi Catchment	
Table 2.5	Actual and predicted average salinity levels for major rivers in the DRP	
Table 2.6	Predictions of the tonnes of salt mobilised to the land surface per year for river catchments of the DRP	
10010 2.0	Treatenous of the tolates of suit moothsed to the faile surface per year for fiver eatenments of the DAT	
Chapter 3		
Table 3.1	Existing broad-scale vegetation mapping in the DRP	62
Table 3.2	Dominant plant communities of major wetlands of the DRP	
Table 3.3	Dominant plant species in the Lower Gwydir Watercourse	
Chanton 4		
Chapter 4		0.5
Table 4.1	Summary of floristic surveys conducted within the DRP	
Table 4.2	Plant species of conservation concern recorded in the DRP	
Table 4.3	Plant species of conservation concern predicted to occur in the DRP	
Table 4.4	Extinct plant species in New South Wales previously recorded from the DRP	
Table 4.5	Plant species of conservation concern known historically from the DRP but with no recent records	90
Chapter 5		
Table 5.1	Summary of systematic fauna surveys conducted within the DRP	93
Table 5.2	Reptile species of conservation concern recorded within the DRP	
Table 5.3	Bird species of conservation significance recorded from the DRP.	102
Table 5.4	Feral bird species recorded in the DRP	106
Table 5.5	Mammal species of conservation concern recorded in the DRP.	107
Table 5.6	Feral mammals recorded from the DRP	109
Table 5.7	Summary of vertebrate taxa in the DRP	110
Chapter 6		
Table 6.1	Fish species known or likely to occur in the Darling Region	113
Table 6.2	Fish species of conservation concern within the DRP	
Table 6.3	Introduced fish species recorded within the Barwon-Darling Region	
Chapter 7		
Table 7.1	Declared noxious weeds occurring within the DRP	128
Chapter 8		
Table 8.1	Reservation status of major regional ecosystems in the DRP	132
Table 8.2	Threatened fauna recorded within State forests of the DRP.	
Table 8.3	Dominant vegetation types within State forests of the DRP	
Table 8.4	Wildlife Refuges within the DRP	
Table 8.5	Forest Management Zones	
Table 8.6	River flow rules and implementation status within the DRP	
Table 8.7	Water sharing plans being prepared within the DRP	

### List of Maps

#### **Chapter 1**

- Map 1 Location of the Darling Riverine Plains Bioregion
- Map 2 The Darling Riverine Plains Bioregion
- Map 3 Aboriginal sites in the DRP
- Map 4 Land tenure
- Map 5 Aboriginal Land Council Areas in the DRP
- Map 6 State electoral boundaries
- Map 7 NSW National Parks and Wildlife Service Regions and Areas
- Map 8 State Forests of NSW management areas
- Map 9 Department of Land and Water Conservation Regions
- Map 10 Rural Lands Protection Board boundaries
- Map 11 Regional Vegetation Committee boundaries
- Map 12 Catchment Management Board areas
- Map 13 Local Government Areas

#### Chapter 2

- Map 14 ...... Average annual rainfall
- Map 15 Average annual temperature
- Map 16 Lithology
- Map 17 Digital elevation model
- Map 18 Soils of the DRP
- Map 19 Major rivers and catchment boundaries
- Map 20 Major wetlands
- Map 21 Darling Riverine Plains provinces
- Map 22 Darling Riverine Plains landsystems

#### **Chapter 3**

- Map 23 Moree RVC pre-clearing vegetation
- Map 24 M305 vegetation densities
- Map 25 Extent of vegetation mapping for the DRP

#### **Chapter 4**

- Map 26 Flora records per 1:100 000 map sheet in the Atlas of NSW Wildlife
- Map 27 Post-1970 threatened flora records
- Map 28 Threatened flora records per 1:100 000 map sheet in Atlas of NSW Wildlife

#### **Chapter 5**

- Map 29 Post-1970 amphibian records in the DRP
- Map 30 Atlas of NSW Wildlife records per 1:100 000 mapsheet: amphibians
- Map 31 Post-1970 reptile records in the DRP
- Map 32 Atlas of NSW Wildlife records per 1:100 000 mapsheet: reptiles
- Map 33 Post-1970 threatened reptile records in the DRP
- Map 34 Post-1970 bird records in the DRP
- Map 35 Atlas of NSW Wildlife records per 1:100 000 mapsheet: birds
- Map 36 Post-1970 threatened bird records in the DRP
- Map 37 Records of feral bird species in the DRP
- Map 38 Post-1970 mammal records in the DRP
- Map 39 Atlas of NSW Wildlife records per 1:100 000 mapsheet: mammals
- Map 40 Post-1970 threatened mammal records in the DRP
- Map 41 Records of feral mammal species in the DRP
- Map 42 Atlas of NSW Wildlife records per 1:100 000 mapsheet: threatened species

### **List of Figures**

#### Chapter 1 Figure 1.1

#### Chapter 2

Figure 2.1	Annual rainfall records for Bourke 1871-1999	
Figure 2.2	Bourke mean monthly rainfall and range between first and ninth decile	
Figure 2.3	Mungindi mean monthly rainfall and range between first and ninth decile	
Figure 2.4	Menindee mean monthly rainfall and range between first and ninth decile	
Figure 2.5	Trangie mean monthly rainfall and range between first and ninth decile	
Figure 2.6	Walgett mean monthly rainfall and range between first and ninth decile	
Figure 2.7	Median monthly rainfall for weather stations across the DRP	
Figure 2.8	Mean monthly rain days recorded across the DRP	
Figure 2.9	Rainfall CuSums for five locations in the DRP	
Figure 2.10	Mean monthly wind speed at 9am	
Figure 2.11	Mean monthly wind speed at 3pm	
Figure 2.12	Mean monthly maximum temperatures	
Figure 2.13	Mean monthly minimum temperatures	
Figure 2.14	Mean daily evaporation at Walgett and Bourke	
Figure 2.15	Geological history of the Nyngan and Walgett 1:250 000 map sheets	
Figure 2.16	Lower Gwydir Wetlands	
Figure 2.17	Groundwater features of the Coonamble Embayment of the Great Artesian Basin	50

#### **Chapter 3**

Figure 3.1	Profile of the Bogan-Macquarie Province	64
Figure 3.2	Profile of the Castlereagh-Barwon Province	
Figure 3.3	Profile of the Culgoa-Bokhara Province	65
Figure 3.4	Profile of the Warrambool-Moonie Province.	66
Figure 3.5	Profile of the Narran-Lightning Ridge Province	66
Figure 3.6	Profile of the Collarenebri Interfluve Province	
Figure 3.7	Profile of the Louth Plains Province	
Figure 3.8	Profile of the Wilcannia Plains Province	
Figure 3.9	Profile of the Menindee Province	68
Figure 3.10	Profile of the Great Darling Anabranch Province	69
Figure 3.11	Profile of the Pooncarie-Darling Province	69
Figure 3.12	Profile of land units within the Lower Gwydir Wetlands	

#### **Chapter 8**

Figure 8.1.	Bioregional conservation assessment framework	133
Figure 8.2.	Nationally significant biological refugia within the DRP	147

# PROJECT SUMMARY

This report forms part of stage one of the two stage Darling Riverine Plains Conservation Assessment Project, funded by the NSW Biodiversity Strategy, which was released in 1999. The Biodiversity Strategy is a whole of government document and all government agencies are committed to working cooperatively towards conserving the biodiversity of NSW. The Strategy outlines a framework for coordinating and integrating government and community efforts to conserve biodiversity across all landscapes.

#### Project objectives and methods

The existing abiotic and biotic information of the Darling Riverine Plains bioregion (DRP) within New South Wales has been collated and synthesised in this report. This information provides a baseline for planning further work and conservation needs in this bioregion. The human activities in this region are also outlined as these have an impact on the natural distribution and abundance of plants and animals and affect the measures required for biodiversity conservation.

#### Key features of the DRP in NSW

The Darling Riverine Plains bioregion is a fluvial environment, having been almost entirely shaped and maintained by water flow and responses to water. This is reflected by the alluvial origin of the underlying geology and soils and by the gently undulating topography. Rivers and wetlands of the lower plains and floodplains of six catchments make up the bioregion and an understanding of the hydrology of the bioregion is fundamental to an understanding of the ecosystems. Flooding is essential for the healthy functioning of the ecosystem. Flooding is extremely irregular and does not follow predictable patterns.

The Darling Riverine Plains bioregion in NSW covers approximately 9 255 000 ha (approximately 12% of New South Wales) and includes the lower reaches and alluvial fans of the Bogan, Macquarie, Castlereagh, Namoi, Barwon, Culgoa, Bokhara, Narran, Gwydir and MacIntyre Rivers and the Darling River corridor from Bourke to the southern edge of the Menindee Lakes.

Although almost all of the bioregion lies within the semi-arid zone, there is substantial climatic variation. This is especially so for rainfall, which varies both spatially and

temporally. Annual averages are of little value for understanding the responses of ecological processes and requirements.

Major changes have been made to this natural environment since European occupation. Extensive areas have been cleared of native vegetation, especially in the east, and in the west the combination of drought and overgrazing by sheep and rabbits have led to extensive denudation of the land. Agricultural enterprises have created changes including altered run-off patterns, changes in turbidity and nutrient status of rivers and increased salinity in the rives and in the soil. Stream regulation has changed flow and flooding patterns resulting in change to riverine and wetland ecosystems. Land tenure varies from large areas of leasehold land (50% of the bioregion) in the west, to predominantly freehold (40.5% of the bioregion) in the east. Approximately 9.5% of the bioregion is Crown land. The large number of administrative boundaries crossing this bioregion has resulted in inconsistent levels of research being carried out.

No systematic plant or animal surveys have been conducted across the entire bioregion but general descriptions of vegetation communities are broadly consistent, with several woodland, shrubland, grassland and wetland communities having been described. Coolibah, Black Box and River Red Gum communities are generally the most common associations. More detailed mapping of these communities is needed. There are three communities, *Corymbia tessellaris* (carbeen), *Acacia loderi* (nelia), and the artesian springs community listed as threatened under the *Threatened Species Conservation Act*, 1995 (NSW) (*TSC Act*) and the *Acacia harpophylla* (brigalow) community has a preliminary determination. The brigalow and artesian springs communities are also listed under the *Environment Protection and Biodiversity Conservation Act*, 1999 (Commonwealth of Australia) (*EPBC Act*) and several other communities have been noted as of concern.

A total of 1 129 plant taxa are recorded on databases covering the Darling Riverine Plains bioregion within NSW. Nineteen of these species are listed as vulnerable or endangered, five as extinct under the *TSC Act* and twenty are on the national register of Rare or Threatened Australian Plants (ROTAP) (Briggs & Leigh 1996). There are also 229 exotic species recorded. These plant records are unevenly distributed across the bioregion and detailed floristic surveys have been patchy with large areas never having been surveyed.

The distribution and abundance of terrestrial vertebrates is also based on few and scattered surveys and incidental records and there are substantial gaps in the coverage of the information. The most detailed information available is for waterbird fauna in the three major wetlands, Macquarie Marshes, Narran Lakes and the Gwydir Wetlands and some detailed analysis is possible. Five hundred and six terrestrial vertebrate species have been recorded from the DRP. Of these, 65 are listed under the *TSC Act*, 9 as extinct, 11 endangered and 45 as vulnerable. Other threatened species are noted as being predicted to occur in the bioregion or as of concern, either near threatened or in decline. Twenty-four species are listed under the Japan Australia and China Australia Migratory Bird Agreements (JAMBA and CAMBA).

The information available for invertebrates and fish is more limited than that for the terrestrial vertebrates. This needs to be rectified, not only to understand the biodiversity of the bioregion but also because of their importance as food resources for vertebrate species both within and outside the DRP and as indicators of ecosystem health. There are 30 fish species known from the DRP and three of these have been listed as threatened by the *Fisheries Management Act, 1994* (NSW).

High fire frequency, anthropogenic climate change, clearing of native vegetation, predation by feral cats, foxes and Gambusia, competition and land degradation by feral goats and rabbits are listed as key threatening processes for the DRP under the *TSC Act* and/or the *EPBC Act*. There have also been preliminary determinations to list river regulation and competition by feral honeybees as key threatening processes. Weeds and pest animal species also pose significant threats to biodiversity within the DRP.

#### Implications for biodiversity conservation management

Conservation reserves make up less than one percent of the DRP bioregion and these do not cover the full range of plant communities present. Off-reserve conservation initiatives include the development of Catchment Management Plans, River Management Plans, Groundwater Management Plans, Regional Vegetation Management Plans and the declaration of Wildlife Refuges and Voluntary Conservation Agreements. There is insufficient information to define areas of biological significance but the major wetlands and Artesian Springs require consideration. The significance of the rivers as corridors for movement of wildlife also requires assessment.

This bioregion covers a large area within NSW for which the floristic and faunal records and vegetation mapping is inadequate. Further survey and assessment must be based on the gaps highlighted in both this report and in the accompanying data audit and gap analysis report. It is also important to define the internal landscape variation using refined province or land system boundaries and to ensure an even coverage of survey effort across these sub-regions rather than using mapsheet analysis. Recommendations for further work emerging from the background information reviewed and the gap analysis study are listed at the end of each part of this report.

## **1 INTRODUCTION**

#### 1.1 THE BACKGROUND REPORT

The aim of this report is to collate and synthesise the available abiotic and biotic information for the Darling Riverine Plains (DRP) Bioregion within New South Wales and to assess the current conservation status of the bioregion. The biotic information includes information about vegetation, flora, fauna, ecosystems, ecological processes and threatening processes. Simultaneously, a data audit and gap analysis is being undertaken in which the quality and completeness of the data will be assessed and inadequacies and gaps identified. These studies provide information which forms the basis of proposals for data collection and analysis of conservation values across the bioregion. Emerging from the information gathered are proposed recommendations for further work. This detailed information is required for regional conservation planning and the establishment of a protected area network (including formal reserves) and conservation management practices.

The following conventions are used throughout this report. Abbreviations:

- DRP (Aus) the total area of the Darling Riverine Plains bioregion (as defined by Thackway and Cresswell 1995);
- DRP the portion of the DRP (Aus) in New South Wales; and
- DRP (Qld) the portion of the DRP (Aus) in Queensland.

Names for flora and fauna will be cited in the following ways:

- for birds, mammals (excluding bat species), invertebrates, and fish common name followed by scientific name when first used, then common name only used throughout; and
- for **reptiles**, **amphibians**, **bats and all flora** scientific name followed by common name (where available) when first used, then scientific name only used throughout.

The naming authorities recognised and used in this report are as follows:

- for flora Harden (1990-1993), Royal Botanic Gardens, Sydney (2001);
- for reptiles and amphibians Cogger (2000);
- for birds Simpson *et al.* (1999); and
- for mammals Strahan (1995).

14

#### 1.2 THE DRP BIODIVERSITY CONSERVATION ASSESSMENT PROJECT

This Background Report forms part of Stage 1 of the DRP Biodiversity Conservation Assessment Project. The recommendations for further work presented here together with the results of the data audit and gap analysis will be used to determine the content of the associated projects.

#### 1.2.1 Objectives of the DRP project

The objectives of the DRP Biodiversity Conservation Assessment Project are to:

- compile appropriate bioregion-wide biotic and abiotic data for use by planners and land managers;
- identify bioregional conservation values for use in regional planning processes such as regional vegetation management planning, catchment management planning and river management planning;
- provide advice about appropriate conservation measures and management practices;
- provide advice about further detailed assessment needed for the creation of reserves;
- involve the community in information gathering and to present the findings in plain English; and
- establish long term monitoring sites that will allow ecological health to be assessed and the conservation management practices to be evaluated and reviewed.

The two stages in the project (NPWS 1999a) are:

- **Stage 1:** Compilation and analysis of background information, broad data collection, development of broad conservation criteria and a biodiversity survey of sites selected to cover the ecological variation of the DRP. To undertake a preliminary analysis that identifies gaps in the data layers and establishes an understanding of environmental patterns and variation within the bioregion.
- **Stage 2:** Information collected from Stage 1 of this project will be reviewed and used to design a targeted survey program, detailed assessment of the conservation status of the region and possible modelling to provide more detailed information for use in the broader conservation assessment. Areas targeted for more detailed analysis may include areas of high conservation value and those considered under greatest threat. Stage 2 will be used to identify the processes and funding requirements needed to complete the Integrated Biodiversity Conservation and Assessment process across the whole bioregion.

#### 1.2.2 Funding for the DRP project

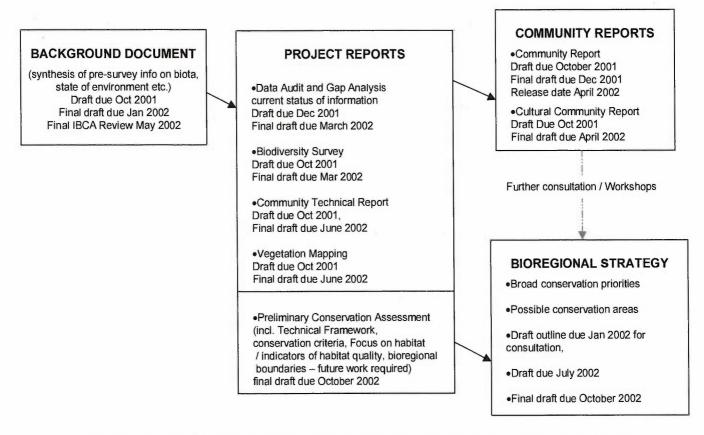
The DRP Biodiversity Conservation Assessment Project is funded from two sources:

- under priority action 13 of the New South Wales State Biodiversity Strategy (SBS); and
- the Commonwealth Natural Heritage Trust (NHT).

The SBS funding covers conservation assessment and vegetation mapping. The NHT funding covers community based nature conservation planning. SBS also funds long term monitoring sites established for invertebrate diversity assessment, a project conducted by the Australian Museum. A separate report will be produced for each project.

#### 1.2.3 Associated projects

Figure 1.1 below shows how all aspects of the DRP Biodiversity Conservation Assessment Project are linked and the reports which shall be produced for this project. This background report is part of the initial stages of the project as shown in Figure 1.1. Each component of the project is outlined further in this section.



#### FIGURE 1.1 REPORTS RESULTING FROM THE DRP BIODIVERSITY CONSERVATION ASSESSMENT PROJECT

#### Data audit and gap analysis

The information available on the ecology and biological diversity of the DRP is limited in detail and extent. This is a significant impediment to informed land use planning, conservation management and regional development. In this project existing data will be audited and evaluated in order to develop targeted studies that will fill gaps in the data. This includes collation of readily available environmental data and the establishment of a baseline for a more comprehensive and detailed assessment of the bioregion. The data audit process also involves the maintenance of a comprehensive database.

A data audit of the western region of New South Wales for the Resource and Conservation Assessment Council (RACAC) included data relating to fauna, flora, geoscience, heritage, land, photography and imagery, vegetation and water (NPWS 1999c). The data were classified by bioregion and the DRP was found to have reasonable coverage of climatic and weather information, while vegetation, flora and fauna data are poor or unavailable. In general there is an incomplete coverage of all existing base data layers, a variation in methods of data collection, variable or unknown reliability of the records and a bias in collection locations.

#### Darling Riverine Plains Bioregion Background Report

#### 30/09/02

#### **Vegetation mapping**

The aim of this project is to validate and integrate existing vegetation mapping. The resolution of the mapping area covered, methods used, type of information collected and currency of the data varies across the DRP. From this, targeted flora survey requirements will be defined and ecological and geographical patterns determined using a spatial analysis. Preand post-clearing vegetation maps of the bioregion, an inventory of vegetation communities, vascular plant communities and rare and threatened plant species, an assessment of the conservation status of vegetation communities and an understanding of the environmental influences on plant and vegetation distribution across the DRP will be provided.

#### **Biodiversity survey**

This project will develop an appropriate bioregion-wide biodiversity database and data layers, which will allow identification of priorities for further assessment, classification of biotic assemblages and habitats, areas of high biodiversity and conservation significance, identification of conservation management options and a technical report. An important component of this project is community participation in biodiversity surveys.

#### **Regional based nature conservation planning**

The aim of this project is ensure that any future bioregional plan for the Darling Riverine Plains incorporates best practices by providing opportunities for community participation and information exchange at all levels. It is designed to provide opportunities for all sectors of the community to assist with data collection and to provide fauna/flora records in a manner that can be used in the project.

This will be done by providing training, expertise, opportunities, networks and incentives for cooperative partnerships with private landholders, local and state government, non government organisations, industry and other relevant management authorities involved in long term management of key areas for the conservation of biodiversity. This whole of landscape approach to biodiversity conservation and appropriate long term conservation management practices can be achieved through programs such as the Land for Wildlife scheme (ie Land for Wildlife property registration and support), wildlife refuges, voluntary conservation agreements, Farming For The Future, Bushcare and the *Native Vegetation Conservation Act, 1997* (NSW).

#### Consultation with the Aboriginal community

For this project Aboriginal communities will be consulted about traditional or ecological knowledge and conservation issues the communities consider important. This may include field trips with members of the Aboriginal community to biodiversity survey sites or other locations, collecting information about past and present species distribution, habitat requirements and the impact of changes to ecosystems.

#### **Conservation assessment**

This assessment will identify highly significant areas and features of the DRP and provide advice on appropriate conservation measures. The report will focus on habitat definition, indicators of habitat health and the definition of the bioregional boundaries. It will outline the technical framework of the project and future work required.

#### **Bioregional strategy**

This strategy will use existing information and that generated by the project to prepare a bioregional conservation strategy. This will be developed through consultation with the broad network established by the NHT-funded project and public comment on the strategy.

#### **1.3 THE DARLING RIVERINE PLAINS BIOREGION**

#### 1.3.1 Location and area

The DRP (Aus) bioregion was originally defined by Thackway and Cresswell (1995) in their Interim Biogeographic Regionalisation of Australia as having 'Alluvial fans and plains; summer/winter rainfall in catchments, including occasional cyclonic influence; grey clays; woodlands and open woodlands dominated by *Eucalyptus species*.'

The total area of this bioregion is 10 550 000 hectares with 88% located within NSW and two small lobes extending into Queensland. It is surrounded by six other bioregions: to the east is the Brigalow Belt South, to the north-west the Mulga Lands, to the south and south-west the Cobar Peneplain, Murray Darling Depression and Broken Hill Complex, and the New South Wales South Western Slopes in the Narromine area (Map 1). The bulk of the bioregion extends from east of Boggabilla to Weilmoringle on the Queensland border, south almost to Peak Hill and west to Nyngan and Bourke. South west from Bourke it becomes a narrow riverine corridor along the Darling River to the Menindee overflow lakes.

The New South Wales portion of the DRP covers approximately 9 255 000 hectares. It includes the lower reaches and alluvial fans of the Bogan, Macquarie, Castlereagh, Namoi, Barwon, Culgoa, Bokhara, Narran, Gwydir and MacIntyre Rivers and the Darling River corridor from Bourke to the southern edge of the Menindee Lakes (Map 2). The alluvial fans form extensive fertile plains.

The DRP (QLD) has been described by Sattler and Williams (1999) as forming two distinct provinces of the Brigalow Belt South Bioregion. These are the Balonne-Culgoa Fan (Province 35) that contains extensive quaternary alluvial sediments along the Balonne and Culgoa Rivers and the predominantly alluvial plains and associated riverine landforms of the MacIntyre-Weir Fan (Province 36) (refer to section 2.6.1 for an outline of the provinces described by Morgan and Terrey (1992) within the bioregion in New South Wales).

#### 1.3.2 Human history

#### Aboriginal and cultural heritage

Aboriginal people have occupied this continent for approximately 55 000 years and their connection with this continent dates back to far earlier times, to the time of the creation itself. The Aboriginal people of Australia represent one of the oldest continuously living cultures in the world.

Approximately 3 000 people occupied the Barwon-Darling area prior to European settlement. The river tribes of the DRP settled along the main rivers during the summer months, moving to regular campsites on drier country in the winter months (Dargin, 1976).

The DRP covers land belonging to several Aboriginal nations including the Wiradjuri, Gamilaroi, Yullaroi, Murriwarri, Ngiyampaa/Wongaibon and Baarkinji. For Aboriginal people, the land, waterways, flora, fauna and the skies, are central to their traditional lifestyles and cultural beliefs and there are many areas of cultural significance within the DRP (NPWS undated; Dargin 1976).

In 1836 white settlement extended to the Barwon-Castlereagh River junction. Traditional life was disrupted, with the introduction of stock and agriculture and many Aboriginal women being forced to live with white stockmen (NPWS undated; Dargin 1976). Violent conflicts between the Aboriginal and white people occurred throughout the area during the 1880s (Dargin 1976; Butlin 1983). The dwindling Aboriginal population of the area was further decimated by the European-introduced small pox and venereal disease. Outbreaks of small pox within the Aboriginal populations of the Darling area lead occurred between 1820 and 1830, causing many deaths. Rapid population decline from disease, which mainly affected the old and young, coupled with venereal diseases, which caused sterility in some, greatly affected the recovery rate of the Aboriginal population of the region (Butlin 1983; NPWS 2000).

As white settlement of the area continued to expand, the newly appointed Protector of Aborigines called a census of Aboriginal people in 1882. The results of this census for the region found that a total of approximately 440 people of Aboriginal descent were living in Walgett, Brewarrina and Wilcannia (Dargin 1976).

The Brewarrina area was particularly important as one of the great intertribal meeting places of eastern Australia where Aboriginal elders deliberated on policies aimed at maintaining balance between tribes and their environment. Ceremonial grounds, burial areas and extensive stone flaking are the only remaining evidence of these meetings (Dargin 1976). The late 1880s saw the almost total demise of traditional Aboriginal life in the region (Dargin 1976; NPWS undated). The last traditional initiation ceremony occurring at the bora grounds at Collymongle, approximately 18km east-north-east of Collarenebri (Dargin 1976).

Many Aboriginal sites and areas of significance in the DRP have been mapped and include physical and non-physical or spiritual sites. Physical remains of earlier Aboriginal occupation as indicated by the presence of stone tools, rock art, rock peckings, rock engravings, scarred and carved trees are protected under the *National Parks and Wildlife Act, 1974* (NSW) and many are still being located. The spiritually important sites are more difficult to classify and map but can include a mountain range or a waterway incorporated in the creation stories, totemic animals or plants. These features of the landscape continue to be used by Aboriginal people.

Known and mapped sites of significance to Aboriginal people are spread throughout the DRP, with a high concentration in the Darling riverine corridor south of Wilcannia (Map 3). Two areas of high significance to the Ngiyampaa/Wongaibon people are the Brewarrina fish traps and Mt Grenfell. There are also other highly significant areas to the Ngiyampaa/Wongiabon and other nations within the DRP but many of these cannot be revealed to the broader community.

#### European settlement of the bioregion

The DRP has been significantly modified since European settlement that began after the early exploration along the rivers in 1817. John Oxley was the first European to the region, naming and crossing the Castlereagh River in 1818. George Clarke, an escaped convict, traversed the northern part of the DRP with the Kamilaroi people between 1826 and 1831. When recaptured, he reported to the acting governor a great inland river. This prompted Sir Thomas Mitchell to investigate and he found the Barwon River in 1832 (Fairfax 2001). European explorers, Charles Sturt and Hamilton Hume first reached the Darling River in 1829.

River frontage properties along the Barwon and Macquarie Rivers were taken up by the 1840s and extended to the Darling River in the 1850s. To begin with, the runs were unfenced and the lack of water restricted stock movement with only spasmodic occupation of the surrounding lands after rain. This pattern of occupation and development changed significantly in the 1870s and 1880s with the construction of wells, bores and tanks enabling the stock runs to expand permanently into the dryland. At the same time, good seasons and a strong demand for wool caused an almost complete change from cattle to sheep and a strong increase in sheep numbers. Fencing of stock runs began in this period along with the use of timber for construction of dwellings, firewood, lining of well and mine shafts and for stock fodder which led to the clearing of timber from large areas, especially in the Western Division. By the 1890s the massive build up of stock, invasion of rabbits and drought led to the broad scale and profound environmental degradation of the Western Division.

The river boat trade was a major contributing factor to the development of the DRP with 90 paddle steamers using the Darling River by 1890 (Outback NSW 2001a). Captain William Randall took the first riverboat up the Darling River in 1859 to the location where Brewarrina now stands. This was the beginning of the river trade at Brewarrina and Bourke. Bourke became the major port along the Darling River from 1860 to 1885. Menindee, Wilcannia and Brewarrina were also important river ports along the Darling River (Back O'Bourke 2001; Australian Museums and Galleries Online 2001).

Menindee was the first town established on the Darling River (in the 1850s but was not gazetted until 1863), with Bourke being surveyed in 1862, Brewarrina being officially declared a town in 1863 and Wilcannia officially notified as a township in 1866 (renaming the town formerly known as Mount Murchison). These townships were developed to service the river trade (Outback NSW 2001b; Australian Museums and Galleries Online 2001).

In 1859, Vincent Dowling, the pioneer station builder of the Bourke area, brought his wife (the first white woman in the area) out to the Darling. In 1878 the Artesian Basin was tapped for the first time at Kallara and Kerbree Stations near Bourke. The cotton industry began in 1966 in the Bourke district (Back O'Bourke 2001; Outback NSW 2001b).

A number of important historic sites of early European settlement exist. It is beyond the scope of this report to document these sites in detail but in addition to the more obvious sites of cemeteries and settlements there are graves scattered across the landscape. For example, the graves of the first settlers in the Macquarie Marshes area, George Gibson and Henry Wage are still located there and are a designated historic site within Warren Shire. The presence of marked European survey trees is evidence of early exploration of the area.

#### Land use

The most common land use across the bioregion is grazing, with average livestock densities of 0.85 animals/ha. Stock routes to the main markets were developed in the 1880s and these crossed the DRP from south to north, up the Darling River from Wilcannia to Bourke, across to Hungerford and over the border to Queensland. This major route also connected the south of the bioregion to others heading east to Dubbo and south to Deniliquin and Echuca. By the 1890s a vast network of stockroutes spanned the DRP (McKnight 1977).

Irrigated and dryland cropping is a more recent land use, but it is becoming more extensive. The cotton industry began with the construction of the Keepit Dam in 1960, with 20 000 ha of cotton planted in the Narrabri / Wee Waa area by 1968/69, increasing to 48 000 ha by 1989/90 (NWCMC 1996). The following land use descriptions by province have been drawn primarily from Morgan and Terry (1990) (see section 2.6.1 for a description and Map 21 for a map of the provinces).

In the **Bogan-Macquarie Province** grazing is the dominant land use with dryland and irrigated cropping becoming more significant in the south. Stock levels in the region range from six dry sheep equivalents per hectare (dse) in the pastoral eastern area, to 0.25 dse in the west (Macquarie 2100 Plan 1999).

Wheat, cotton, beef and wool dominate in the Narromine to Collie, Bogan River and Merri Merri Creek area with cropping increasing since livestock returns were reduced in 1994-5. Total gross value of cropping in this region was \$260 million in 1996 to 1997 and livestock, \$50 million, in the same period. The area cultivated for cotton production increased by 400% from 1981 to1992 and 60% of the cotton is grown within five kilometres of the Macquarie River (Macquarie 2100 Plan 1999).

The **Castlereagh-Barwon Province** is the most intensively developed with rapid growth in the cropping industry. Dryland cropping is widespread and irrigated crops cover large areas near Wee Waa and Moree in the east and, to a lesser extent, near the Barwon River and Moomin Creek. In the Border Rivers region, which includes the northern portion of this province, 57 000 ha were irrigated for cotton, producing an income of approximately \$200 million per annum and 13 500 ha irrigated for summer crops such as lucerne (DNR & DLWC 2000). Grazing is also a significant land use in this province.

Throughout the remainder of the bioregion, land use is dominated by grazing but in the **Culgoa-Bokhara** and **Warrambool-Moonie** Provinces substantial areas have been cultivated for dryland cropping and this is increasing. Narran Lakes (**Narran-Lightning Ridge Province**) are also used for lakebed cropping and extensive clearing has recently occurred in the **Collarenebri Interfluve Province**. Horticulture is an expanding industry in the **Menindee Province**.

The fertility and higher moisture levels of the wetlands within the DRP has frequently resulted in a concentration of agricultural activities in these areas. The Gwydir Wetlands were mostly used for wool production during the early part of the century. By the 1970s beef cattle were the mainstay of the grazing industry. The crash of beef prices in the early 1970s when wheat prices were buoyant, resulted in many landholders clearing extensively for cultivation cropping but in the 1980s sheep and cattle re-emerged as important industries. Dryland cropping is still important but the produce has diversified to include barley, oats, chickpeas, safflower and canola. Irrigated cotton production is important upstream from the wetlands

around Moree since the construction of Copeton Dam, and there has been pressure to build another dam to allow for irrigation in the wetlands (Keyte 1994; NWCMC 1996).

#### 1.3.3 Land tenure and administrative boundaries

#### Land tenure

The current land tenure of the DRP is shown in Map 4.

#### Crown lands

The available data on Crown lands (Map 4) (from Crown Lands Information Database, DLWC) at the time of writing is not totally accurate because there is considerable spatial overlap between classifications and a lack of data verification and updated information in the database. There are also inconsistencies in the data with some, but not all classifications coinciding. Leasehold land within the occupies approximately 4 628 000 ha, 50% of the bioregion. Crown reserves include travelling stock reserves, transport corridors, National Parks, Nature Reserve and State Forests that cover an estimated 9.5% (879 350 ha) of the bioregion (Map 4).

#### Freehold

The remaining 40.5% (3 748 800 ha approximately) of the DRP is freehold land, located mainly in the south and east of the bioregion (Map 4).

#### National Parks and Wildlife Service estate

Two national parks and six nature reserves cover 0.89% of the DRP. Two recent acquisitions by the NPWS, Mount Murchison, and Tillpilly Stations (45 km and 100 km north-east of Wilcannia respectively), partially fall within the DRP and are yet to be formally declared. Another ungazetted area adjacent to Narran Nature Reserve is also part of the NPWS estate within the DRP. These ungazetted areas of NPWS estate increase the total area of by NPWS estate within the DRP to 1.13% (Map 4). The largest reserves are Culgoa National Park in the far north west of the DRP, and Kinchega National Park in the far south west of the bioregion (Table 1.1).

Name	Hectares within DRP	% within DRP	Protected area management category under the International Union for the Conservation of Nature (IUCN)
Kinchega National Park	37 861	86%	II – national park managed for ecosystem protection and recreation
Culgoa National Park	20 918	95%	II – national park managed for ecosystem protection and recreation
Macquarie Marshes Nature Reserve	18 192	100%	IV – habitat / species management area managed for conservation through management intervention
Narran Lake Nature Reserve	4 527	100%	la – strict nature reserve managed mainly for science
Midkin Nature Reserve	359	100%	la – strict nature reserve managed mainly for science
Boronga Nature Reserve	195	100%	Ia – strict nature reserve managed mainly for science
Boomi Nature Reserve	156	100%	la - strict nature reserve managed mainly for science
Boomi West Nature Reserve	149	100%	Ia – strict nature reserve managed mainly for science
Mt Murchison ungazetted	13 677	30%	not assigned
Tillpilly ungazetted	5 048	21%	not assigned
Narran Lake ungazetted	3 691	100%	not assigned
Total area within DRP	104 773	1.13%	

Table 1.1	NPWS	estate in	the DRP
-----------	------	-----------	---------

#### Darling Riverine Plains Bioregion Background Report

#### 30/09/02

#### State Forests of NSW estate

Twenty-two State Forests occur within, or partially within, the DRP (Map 4). These forests cover an estimated 13 900 ha, or 0.15% of the total area of the bioregion. Each State forest, and the area occurring within DRP, is listed in Table 1.2. They are all located in the southern part of the DRP, and in a narrow belt of 'Monkey scrub' (*Eucalyptus chloroclada-Callitris glaucophylla* community on a relict channel of the Castlereagh River) running to the north west of Gulargambone.

The Sandgate Flora Reserve within the DRP has been exempted from mining and is therefore equivalent to IUCN I-IV. Timber harvesting and grazing by domestic stock are not permitted in flora reserves unless specified in a working plan. To date State Forests within the DRP have not been assigned IUCN categories. However, parts of these forests are likely to qualify for IUCN categories of I-IV under future Forest Management Zoning and initiatives associated with habitat or species management.

State Forest	Hectares intersecting DRP	% within DRP	
Sandgate Flora Reserve	16	100%	
Gilwarny State Forest	3 452	100%	
Pilliga West State Forest	2 808	2%	
Tallegar State Forest	1 601	100%	
Narraway State Forest	881	100%	
Sandgate State Forest	780	100%	
Bourbah State Forest	623	100%	
Merrinele State Forest	536	100%	
Cowal State Forest	504	100%	
Tenandra State Forest	490	100%	
Nebea State Forest	361	100%	
Warrie State Forest	295	100%	
Wingadee State Forest	283	100%	
Tailby State Forest	196	22%	
Mellerstain State Forest	194	100%	
Merri Merri State Forest	191	100%	
Gilgandra State Forest	190	100%	
Carrabear State Forest	174	100%	
Holybon State Forest	125	100%	
Berida State Forest	68	100%	
Eringanerin State Forest	58	88%	
Girilambone State Forest	53	100%	
Gin Gin State Forest	39	100%	
Total area within DRP	13 916	0.15%	

#### Table 1.2State Forests in the DRP

#### Administrative boundaries

In addition to crossing a State border, the DRP (Aus) bioregion is divided by a number of other administrative boundaries. Among the more significant of these are the DLWC Regions (Map 9) that have influenced the coverage of research throughout the bioregion. Research carried out in the Western Division (Far West Region, Table 1.4, Map 9) has frequently differed in content and comprehensiveness from that undertaken in the regions to the east.

#### New South Wales State government

Four State Government electorates (Table 1.3, Map 6) intersect the DRP. Most of this bioregion is in the Electorate of Barwon (79%).

Electorate	Area intersecting DRP (ha)	% electorate	% DRP
Barwon	7 351 190	63%	79%
Murray - Darling	1 758 506	5%	19%
Dubbo	130 234	8%	1%
Northern Tablelands	13 432	0.4%	0.1%

#### Table 1.3 State government electorates within the DRP

Department of Land and Water Conservation administrative boundaries The DRP lies within three Department of Land and Water Conservation (DLWC) Regions (Table 1.4, Map 9).

DLWC Region	Area intersecting DRP (ha)	% region	% DRP
Far West	3 993 322	12%	43%
Central West	3 164 952	23%	34%
Barwon	2 093 817	23%	23%

Table 1.4 DLWC regions within the E	DRP	RP	P
-------------------------------------	-----	----	---

#### National Parks and Wildlife Service administrative boundaries

99.9% of the DRP falls under the jurisdiction of the Western Directorate of NPWS, with the remaining 0.1% being within Northern Directorate (Map 7). Table 1.5 shows NPWS Directorates, Regions and Areas within these Directorates, and the area of the DRP covered by each. Narrabri Area Office has jurisdiction over 39% of the DRP, with Coonabarabran and Cobar Area Offices covering 23% and 25% respectively.

Table 1.5	NPWS	administrative	boundaries	within the DRP	

Directorate	Region	Area	Area intersecting DRP (ha)	% NPWS Area	% DRP
Western	Northern Plains	Narrabri	3 590 790	56%	39%
		Coonabarabran	2 117 223	56%	23%
	Upper Darling	Cobar	2 281 882	19%	25%
	Far West	Broken Hill	854 947	9%	9%
	Central West	Lachlan	394 384	10%	4%
Northern	Northern Tablelands	Glen Innes West	13581	1%	0.1%

#### Darling Riverine Plains Bioregion Background Report

#### 30/09/02

#### State Forests of NSW administrative boundaries

Eight SFNSW Management Areas lie partially within the DRP (Table 1.6, Map 8). The Walgett Management Area covers the largest percentage of the DRP (41%).

SF Management Area	Area intersecting DRP (ha)	% SF Management Area	% DRP
Walgett	3 828 033	99%	41%
Pilliga	1 728 155	44%	19%
Unincorporated	1 214 062	7%	13%
Dubbo	1 070 150	35%	12%
Gilgandra	943 077	65%	10%
Mildura	302 673	3%	3%
Inverell	119 265	6%	1%
Forbes	30 618	1%	0.3%
Condobolin	20 053	0.4%	0.2%

Table 1.6	SFNSW	administrative	boundaries	within	the DRP
I MOIC III	DI . 10 //	Hammillioti Herre	boundanties	** TETTT	the Divi

#### Rural Lands Protection Boards administrative boundaries

Sixteen Rural Lands Protection Boards (RLPBs) intersect the DRP, with the Walgett RLPB covering 27% of the DRP (Table 1.7, Map 10). Other RLPBs that are mostly within the DRP are Brewarrina, Coonamble and Moree.

RLPB	Area intersecting DRP (ha)	% RLPB	%DRP
Walgett	2 471 851	96%	27%
Brewarrina	1 293 744	87%	14%
Coonamble	1 121 902	99%	12%
Moree	1 010 819	63%	11%
Nyngan	798 382	45%	9%
Dubbo	538 118	31%	6%
Wilcannia	515 072	11%	6%
Bourke	506 480	13%	5%
Broken Hill	339 875	8%	4%
Narrabri	299 695	24%	3%
Cobar	142 876	4%	2%
Warialda	128 837	10%	1%
Coonabarabran	49 447	4%	1%
Molong	18 836	2%	0.2%
Condobolin	16 871	1%	0.2%
Wentworth	539	0.02%	0.01%

#### Table 1.7RLPBs within DRP

Regional Vegetation Committees administrative boundaries

Of the seven Regional Vegetation Committees (RVCs) which cover portions of the DRP, the Lower Macquarie - Castlereagh and Walgett RVCs cover the largest land area within the bioregion (50%) as indicated in Table 1.8 and Map 11.

-----

RVC	Area intersecting DRP (ha)	% RVC	% DRP
Lower Macquarie – Castlereagh	2 470 760	72%	27%
Walgett	2 162 767	97%	23%
Brewarrina	1 400 409	73%	15%
Moree	1 120 193	63%	12%
Nth Lachlan – Bogan	301 993	13%	3%
Narrabri – Coonabarabran – Coolah	298 615	12%	3%
Mid – Lachlan	18 948	1%	0.2%

#### Table 1.8RVCs within the DRP

Water Management Committee administrative boundaries

Water management committees established under the *Water Management Act, 2000* whose coverages fall within the DRP are listed in Table 1.9.

Table 1.9	Water Management	Committees	within the DRP
-----------	------------------	------------	----------------

(DLWC 2001a)
Water Management Committee
Gwydir River (Regulated) River Management Committee
Namoi Regulated River Management Committee
Gwydir Unregulated River Management Committee
Namoi Unregulated River Management Committee
Macquarie – Cudgeon (Regulated) River Management Committee
Central West (Unregulated) River Management Committee
Barwon-Darling River Management Committee
Great Artesian Basin Groundwater Management Committee
Gwydir Groundwater Management Committee
Macquarie Groundwater Management Committee
Namoi Groundwater Management Committee
Border Rivers Unregulated River and Groundwater Management Committee

Catchment Management Board administrative boundaries

Six Catchment Management Boards (CMBs) have jurisdiction over sections of the DRP (Table 1.10, Map 12) with Central West and Western CMBs covering 72% of the DRP. All CMBs within NSW are preparing Catchment Management Plans or Blueprints.

#### Table 1.10CMBs within the DRP

СМВ	Area intersecting DRP (ha)	% CMB	% DRP	
Central West	3 563 432	39%	38%	
Western	3 190 730	14%	34%	
Gwydir	910 366	34%	10%	
Namoi	779 814	19%	8%	
Border Rivers	522 455	22%	6%	
Lower Murray Darling	271 354	4%	4%	

#### Local Government boundaries

The DRP is divided between 18 Local Government areas, covering 99% of the bioregion (Table 1.11, Map 13). The remaining 1% of the DRP is not under the jurisdiction of any local Government and is shown as unincorporated.

LGA	Area intersecting DRP (ha)	% LGA	% DRP
Walgett	2 162 767	97%	23%
Brewarrina	1 400 409	73%	15%
Moree Plains	1 120 193	63%	12%
Warren	1 069 140	100%	12%
Coonamble	908 063	91%	10%
Central Darling	753 005	14%	8%
Bourke	458 674	11%	5%
Narromine	358 423	68%	4%
Narrabri	296 398	23%	3%
Bogan	284 772	20%	3%
Cobar	143 013	3%	2%
Gilgandra	135 135	28%	1%
Unincorporated area	103 325	1%	1%
Parkes	18 948	3%	0.2%
Lachlan	17 221	1%	0.2%
Inverell	14 200	2%	0.2%
Yallaroi	9 576	2%	0.1%
Coonabarabran	2 217	0.3%	0.02%
Wentworth	752	0.03%	0.01%

<b>Table 1.11</b>	Local (	Government	areas	which	intersect the	e DRP

#### Local Aboriginal Land Council administrative boundaries

Aboriginal Land Council boundaries within the DRP are shown on Map 5. Twenty-seven Aboriginal Land Councils (ALC) and an unincorporated area exist within the DRP. Local ALCs that cover the largest sections of the DRP are Walgett, Brewarrina, Collarenebri, Quambone and Coonamble (Table 1.12), covering 39% of the DRP. Collarenebri, Quambone, Lightning Ridge, Trangie, Warren-Macquarie and Goodooga LALCs all fall entirely within the DRP.

#### Darling Riverine Plains Bioregion Background Report

ALC	Area intersecting DR (ha)	P %ALC	%DRP
Walgett	1127 695	93.6%	12%
Brewarrina	881 442	89.5%	10%
Collarenebri	847 748	100.0%	9%
Quambone	765 698	100.0%	8%
Coonamble	732 096	96.1%	8%
Lightning Ridge	498 545	100.0%	5%
Mungindi	484 517	98.4%	5%
Wilcannia	473 773	13.2%	5%
Menindee	456 183	20.1%	5%
Warren-Macquarie	436 320	99.6%	5%
Nyngan	294 483	18.8%	3%
Goodooga	274 486	99.9%	3%
Nulla Nulla	262 499	21.4%	3%
Wee Waa	261646	73.1%	3%
Weilmoringle	219 042	49.8%	2%
Winbar	203 898	17.6%	2%
Toomelah	189 855	20.9%	2%
Peak Hill	170 015	17.4%	2%
Moree	141 622	14.1%	2%
Gilgandra	110 141	16.2%	1%
Trangie	109 059	100.0%	1%
Unincorporated	86 495	3.5%	1%
Narromine	71 737	43.7%	1%
Pilliga	16 858	4.9%	0.2%
Narrabri	13 750	2.7%	0.1%
Murrawari	13 509	1.7%	0.1%
Condobolin	13 002	0.8%	0.1%
Coonabarabran	755		0.01%

#### Table 1.12 Aboriginal Land Councils within the DRP

## **2 ABIOTIC FEATURES**

#### 2.1 INTRODUCTION

In this section the climate, geology, topography, soils and hydrology of the DRP are described to provide a basis for mapping and predicting the distribution and stability of plant communities, habitats and species distributions. Predictive distributions are essential as survey cannot cover the entire land surface. This bioregion is strongly influenced by water systems and the hydrological parameters are crucial in the biological assessment of the region.

The effect of human activities, particularly clearing and agricultural activities also need to be understood in order to assess the changes to plant and animal distribution patterns, population viability and provenance, water quality and the conservation protocols required. Activities within the DRP can have an impact on flora and fauna outside the bioregion, for example, the disruption of migration routes for migratory vertebrate species or the loss of migratory invertebrate species through control of larval stages in agricultural areas. Activities within the DRP can also impact on downstream riverine health, water supply and water quality.

Consideration of abiotic factors is important in the development of a meaningful subdivision of the Bioregion into smaller, manageable units. Boundaries previously defined within the DRP are outlined in this section.

#### 2.2 CLIMATE

Almost all of the DRP lies within the semi-arid zone of New South Wales, except for a small portion of the eastern edge that extends into the temperate zone. The semi-arid zone covers an extensive area and in order to evaluate the climatic influence on the ecological processes of that area the climatic data for six meteorological stations across the bioregion are used in the following analysis (Table 2.1, Australian Meteorological Bureau).

Town	Location within DRP	Latitude	Longitude	Elevation (m)	Years of records
Moree north-east		29.50 S	149.90 E	207	86
Mungindi	northern NSW border	28.98 S	148.99 E	160	113
Walgett	central	30.04 S	148.12 E	133	121
Trangie	south-east boundary	32.03 S	147.98 E	219	102
Bourke north-west at the beginning of the Darling corridor		30.09 S	145.94 E	106	129
Menindee south-western on the Darling River corridor		32.40 S	142.42 E	61	124

Table 2.1	DRP meteorological stations used in this analysis
-----------	---

Variation in temperature and rainfall across the bioregion has also been modelled from the digital elevation model. The mapping shows that the variation in climatic variables is not affected by variation in local relief.

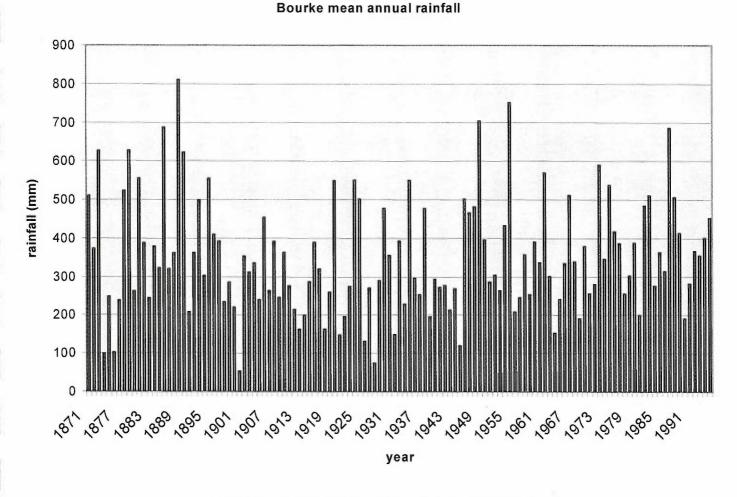
#### 2.2.1 Rainfall: temporal and spatial variation

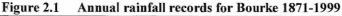
Most of the bioregion occurs within the summer rainfall region of New South Wales, with higher and more reliable rainfalls occurring in the east. The mean monthly rainfall ranges from about 60 mm in the east of the bioregion to 15 mm in the west and along most of the Darling River (Map 14). At the six meteorological stations, mean annual rainfall ranges from 578.6 mm at Moree to 508.3 mm at Mungindi, 504.8 mm at Trangie, 477.8 mm at Walgett, 355.1 mm at Bourke and 243.7 mm at Menindee (Bureau of Meteorology 2001). These mean values, however, mask the fact that the rainfall in the bioregion is highly variable in frequency and intensity and is generally unreliable. There are occasional periods of intense rainfall, which are often the products of deep extra-tropical depressions. Large portions of the bioregion also experience prolonged periods of no rainfall.

The annual rainfall recorded at Bourke from 1871, graphed on Figure 2.1, illustrates this variability, with annual total rainfall ranging from about 80mm to 850mm. This variability is also demonstrated by the mean and first and ninth deciles calculated for the Bourke's monthly rainfall averages (Figure 2.2). The first decile is the rainfall amount not exceeded by the lowest 10% of rainfall events. The ninth decile is the rainfall amount exceeded by the highest 10% of rainfall events. The first and ninth decile are measured to give the 'normal' rainfall range (that which 80% of all rainfall events falls within). The rainfall at Mungindi in the north east of the bioregion has a more definite summer pattern with January and February being the wettest months. The range between the first and ninth deciles is also greatest for those months (Figure 2.3). This contrasts with Menindee in the southwest (Figure 2.4) and Trangie in the southeast (Figure 2.5) where there is no evidence of summer dominance in the rainfall although the range between the first and ninth deciles is greatest in December and January. Monthly means and ranges, which illustrate the degree of rainfall variability, have also been calculated for Walgett in the centre of the bioregion (Figure 2.6). The distribution and intensity of rainfall is also illustrated by median monthly rainfall (Figure 2.7) and mean monthly rain days (Figure 2.8) (Bureau of Meteorology 2001).

Mean monthly rainfall and mean monthly rainfall graphs for each of these weather stations across the DRP are shown in Appendix A.

Darling Riverine Plains Bioregion Background Report





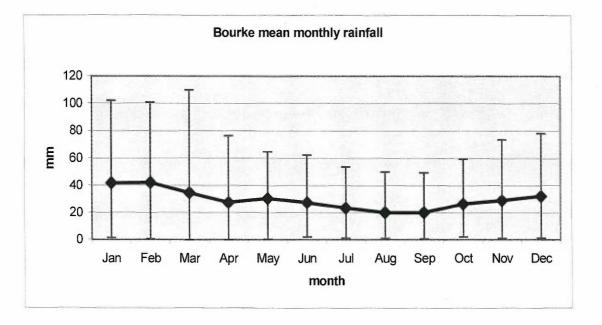
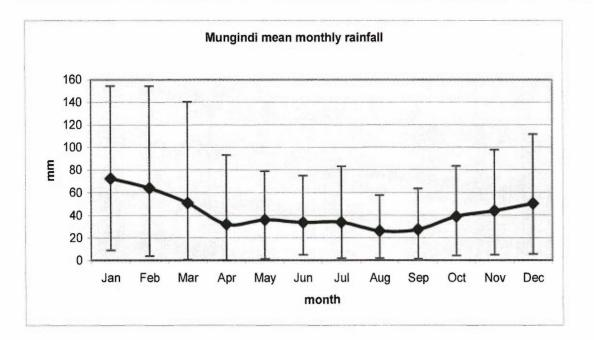
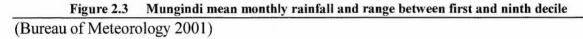
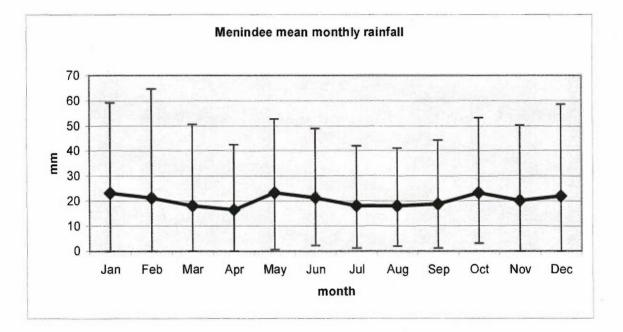


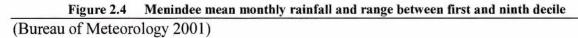
Figure 2.2 Bourke mean monthly rainfall and range between first and ninth decile (Bureau of Meteorology 2001)

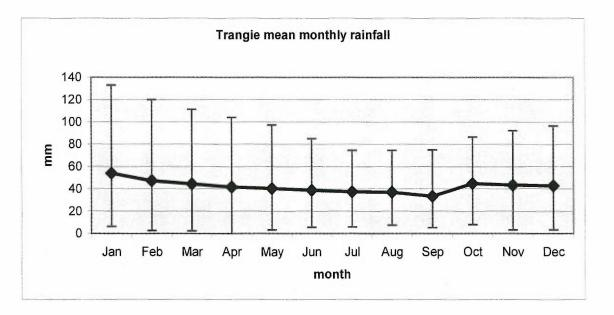
Darling Riverine Plains Bioregion Background Report

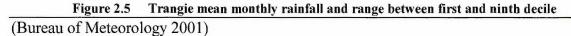


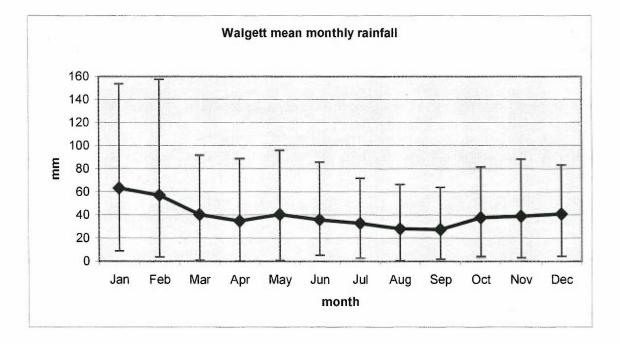


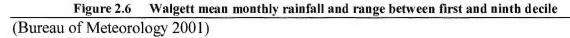




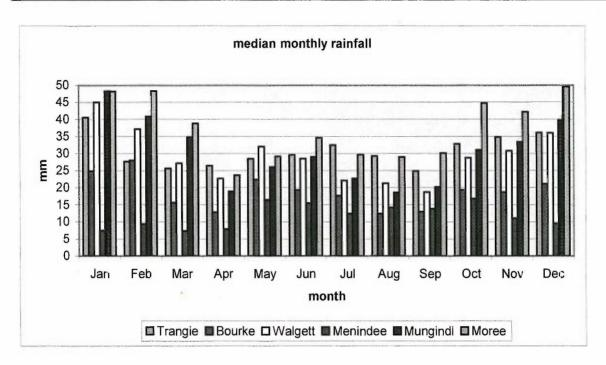


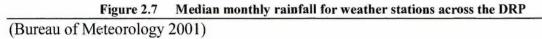


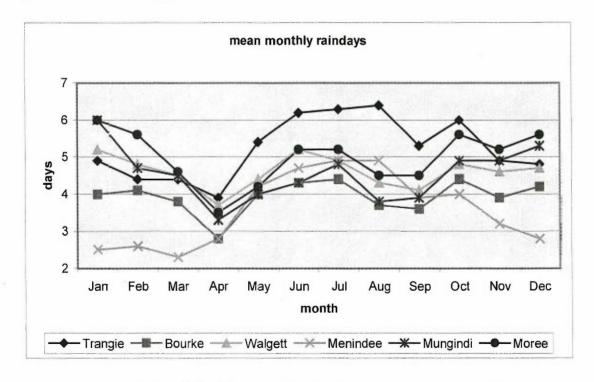




Darling Riverine Plains Bioregion Background Report







#### Figure 2.8 Mean monthly rain days recorded across the DRP

(Bureau of Meteorology 2001)

# Long term rainfall variation

Trends in available moisture resulting from the annual variation in rainfall are determined by calculating the Cusum (cumulative residual mass) curves for Menindee, Mungindi, Trangie, Walgett and Bourke. These curves (Figure 2.9) indicate that the rainfall was high throughout the 1880s and 1890s but there was a steady decrease from about 1900 until 1948 with a resultant moisture deficit throughout the bioregion. The severity and timing of this deficit varied between the five locations. Since about 1950, the moisture availability generally shows an upward trend although this was delayed until 1974 at Menindee and was not sustained at Trangie from 1960 to 1974.

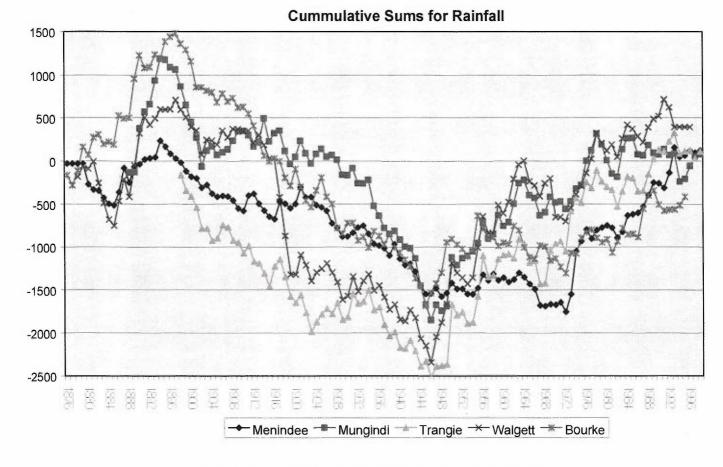


Figure 2.9 Rainfall CuSums for five locations in the DRP

The rainfall within the DRP does not have a regular annual cycle and plant growth and animal breeding patterns will be controlled by this long term pattern. This will influence the recovery rates of particular habitats and populations, with the current upward trend in the rainfall suggesting that conditions are favourable for potential re-establishment and recovery of populations. This may help explain the increased growth of the unpalatable native shrubs or 'woody weeds' in parts of the bioregion.

#### 2.2.2 Winds

Wind has a strong influence on rainfall and the degree of erosion that occurs in the area. Nyngan is subjected to dominant southerly winds and subdominant north-easterlies in January with a modal speed of 11 to 20 km/hr. This changes to dominant southerlies of between six and 10 km/hr in winter. At Walgett, north-easterlies are dominant in summer with modal speeds of one to five km/hr, while in winter this changes to light southerlies and south-westerlies (Wolfgang 1998).

Figure 2.10 below shows that the mean monthly wind speed at 9am at Walgett, Menindee, Bourke and Mungindi varies from 13.1 km/hr at Menindee to 7.1 km/hr at Mungindi in December and from 7.4 km/hr at Menindee to 3.5 km/hr at Mungindi in June. Wind speeds of the DRP are greatest, on average, in the spring months at all stations, and lowest in the winter months at all stations. Only the weather stations with long term data have been included in Figures 2.10 and 2.11 (Bureau of Meteorology 2001).

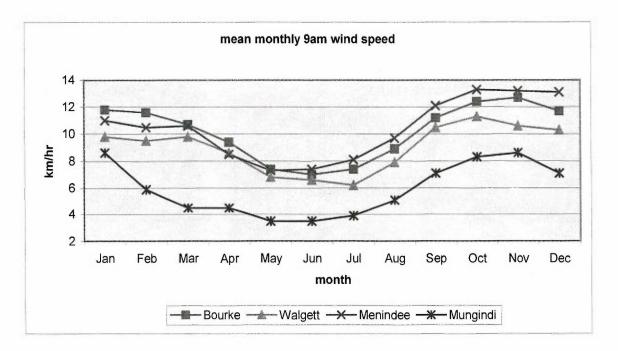


Figure 2.10 Mean monthly wind speed at 9am

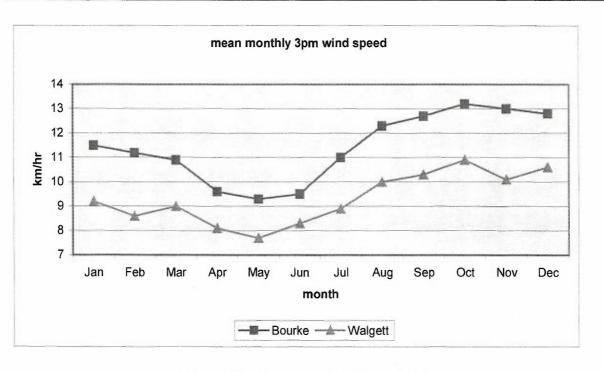


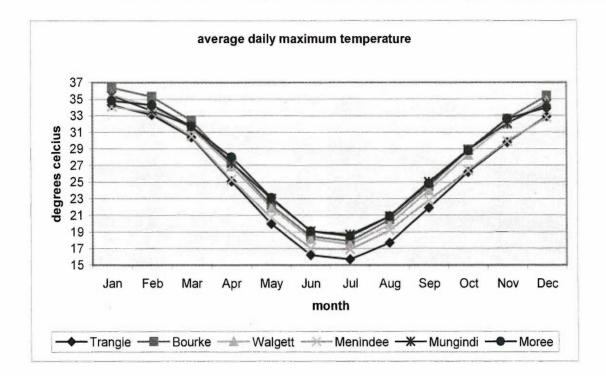
Figure 2.11 Mean monthly wind speed at 3pm

#### 2.2.3 Temperature and evaporation

In general terms the summers are mild to hot and winters mild to cool. Across the bioregion the average annual temperatures increase from 17°C in the south east to 20°C in the northwest. Most of the bioregion has an annual average temperature of 18 or 19°C (Map 15). The average mean maximum temperature in January ranges from 33°C to 36°C and the average mean minimum temperature in July ranges from 3°C to 6°C (Bureau of Meteorology 2001). The mean monthly maximum and mean monthly minimum temperatures are illustrated in Figure 2.12 and Figure 2.13.

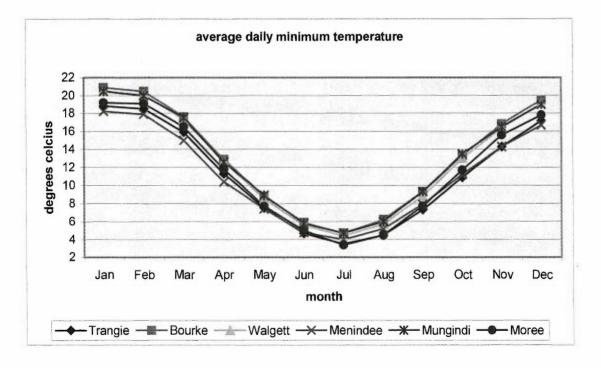
Average annual potential evaporation varies from 1 800 mm east of Trangie to 2 000 mm west of Bourke (Wolfgang 1998). Total average annual evaporation figures range from 2 131 mm at Moree to 1 825 mm at Bourke. Mean daily evaporation has been recorded for the Bourke and Walgett weather stations within the DRP. These figures are graphed in Figure 2.14 and range from 1.7mm at Walgett in June to 8.5 mm at Bourke in December (Bureau of Meteorology 2001).

Darling Riverine Plains Bioregion Background Report



#### Figure 2.12 Mean monthly maximum temperatures

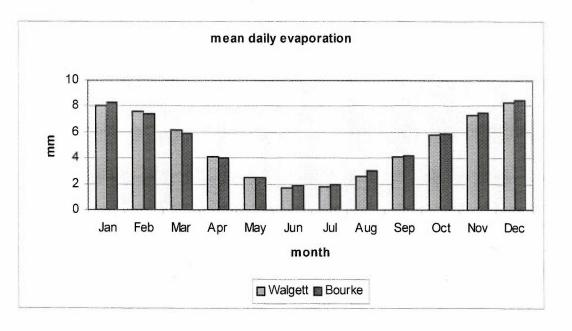
(Bureau of Meteorology 2001)



#### Figure 2.13 Mean monthly minimum temperatures

(Bureau of Meteorology 2001)







(Bureau of Meteorology 2001)

# 2.3 GEOLOGY, TOPOGRAPHY AND SOILS

#### 2.3.1 Geological history

The underlying lithology of the bioregion is almost entirely formed from transported sediments. Cainozoic (Quaternary) alluvium is found in 87% of the area and the Cainozoic lacustrine sediments and Cainozoic residual and aeolian sands are present in another 10% of the region. The lacustrine sediments are found along the lower reaches of the Macquarie and Castlereagh Rivers, and the aeolian sands are along the lower reaches of the Darling River with large areas associated with the Menindee overflow lakes. The broad lithology of the bioregion has been mapped (Map 16) and there has also been more detailed geological mapping of some portions of the bioregion.

The Great Artesian Basin underlies the DRP bioregion, and this is divided into a series of smaller basins including the Surat and Euromanga Basins. The Great Artesian Basin consists of extensive Quaternary alluvial deposits associated with the Darling River. In a broader context, the entire Barwon-Darling basin can be described as a large intercratonic Cainozoic basin, which has been infilled with sediments derived mainly from continental alluvium (Thoms *et al.* 1995).

In two areas the lithology reflects the underlying geology. In the north of the bioregion the coarse grained Cretaceous Surat Basin sandstone has not been covered by the more recent alluvium, forming the Lightning Ridge and the Collarenebri Interfluves. In areas of rolling downs and lowlands between the Culgoa and Barwon Rivers there are ridges and residuals of various rock types including conglomerate, sandstone, claystone, shale, siltstone, quartzite and granite.

The geological history of the Walgett and Nyngan 1:250 000 map sheets, covering an area from Walgett in the north, south to Trangie, west to Girilambone and east to Coonamble, has

been mapped and the formations are illustrated on Figure 2.15 (Watkins & Meakin 1996). The geological history and stratigraphy of the Macquarie-Bogan catchment is also described by Wolfgang (1998) and geological framework studies have been carried out in the Bourke region (Thoms *et al.* 1995).

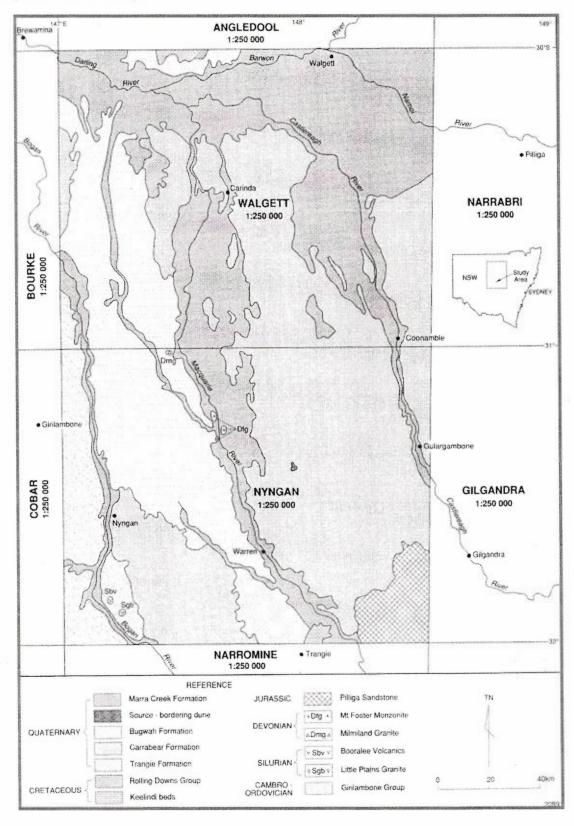


Figure 2.14 Geological history of the Nyngan and Walgett 1:250 000 map sheets (Watkins & Meakin 1996)

40

# 2.3.2 Topography and geomorphology

The alluvial deposits form extensive plains with slopes to the west and south of less than one degree and local relief rarely exceeds a few metres. The relief of the bioregion varies from 40m above sea level (asl) in the southwest to 300m asl in the east. A digital elevation model (DEM) for the bioregion has been developed using two different levels of resolution (Map 17). The coverage of the eastern third of the bioregion is at a 25 m grid size while the remainder is at 250 m. It would be preferable if the western portion was mapped at a finer resolution but this will not occur in the timeframe of this bioregional assessment.

While more detailed modelling is desirable, its value would be limited by the generally low relief and little variation in elevation within the bioregion. Minor relief may be locally important (run on and run off areas), but these subtle changes may not be detected even at a 25 m grid resolution. The Narrabri-Lightning Ridge and Collarenebri Interfluve provinces (see Section 2.6) are the areas most likely to benefit from more detailed modelling.

The present day alluvial landscape of the bioregion is dominated by abandoned quaternary river systems, which are slightly higher than the modern river systems. Since the Pliocene (2-5 million years ago) the lower reaches of the tributaries of the Darling system have built outwash fans from material eroded from the eastern highlands. Watkins and Meakin (1996) defined four fluvial units in the alluvial landscape of the Nyngan and Walgett sheets: the Trangie formation, Carrabear formation, Bugwah formation and Marra Creek formation. The low hill lands adjacent to the riverine plain contain erosional surfaces of pre-Cainozoic rock blanketed by Quaternary residual and colluvial deposits.

As a part of the Smith *et al.* (1998) report on the fauna of the northern floodplains, nine landforms were defined and four of these are present in the DRP. These are:

- Alluvial plains and floodplains permanent and temporary streams with channels to 15 m deep, alluvial plains with minor drainage lines and swamps, some small elevated areas (to 3 m), extensive scalds, some pans, dunes to 10 m, some dunes and rises in channel loops;
- Playas and basins small to very large lakes, channels and floodouts, playas (shallow closed depressions occasionally filled with water), salt lakes, claypans and swamp basins, feeder channels, levees, lunettes to 10 m, low lying back plains;
- Rolling downs and lowlands undulating or low rounded ridges and some higher remnant hills, broad to narrow drainage lines, rounded pans to 1 km wide, relief to 20 m; and
- Plains deposited sediments with many small drainage sinks, broken drainage lines, floodouts, swamps, floodplains and sandplains, some lunettes, relief to 3 m.

Additional landforms occur in the portion of the DRP outside of the northern floodplains study area. Some are described within the descriptions of provinces and land units (Section 2.6).

# 2.3.3 Soils

The soils of the DRP have been mapped at a broad scale resolution (1:2 000 000) by DLWC. The mapping, current to 1988 (Map 18), shows the spatial arrangement of 10 broad soil groupings.

Grey, brown and black cracking clay soils cover the 70% of the bioregion in the lower lying plains and depressions. The areas of higher elevation result from prior stream deposits with

#### 01/10/02

coarse red sediments deposited as levees during periods of high flow. This has produced the texture contrast soils, which have a well-drained coarser surface soil over red clays. Severe scalding is common on these soils that have been extensively and often heavily grazed. Scalding results from loss of the surface soils exposing the underlying red clays.

Deep red earths have formed on coarse-grained sediments in two areas in the north of the region and calcareous red and yellow earths have formed from the aeolian sands in the west. In the northern floodplains study (Smith *et al.* 1998) in the north west of the bioregion, soils were described as:

- water deposited sediments on the alluvial plains and floodplains mostly cracking clays, often deep and sometimes crabholey, areas of texture contrast soils (often on rises), non-cracking clays on elevated areas, sands and sandy-earths on dunes;
- water deposited sediments on playas and basins brown and grey cracking clays (heavy in lakes, more compact in channels and floodouts, saline in playas), often surrounded by red country;
- shallow to deep soils, often loamy and red, on rolling downs and lowlands may be gritty or gravelly especially on upper slopes, grade into sandy red earths in drainage lines, clays in lakes and pans; and
- water-deposited sediments including moderate to deep red earths on plains red-brown texture contrast soils, and grey or brown clays (non-cracking, cracking or gilgaied).

The Macquarie catchment and marshes generally have rich alluvial soils but they vary between high quality soils from basic parent rocks and poorer soils formed from the more acid granite materials. The soils are highly weathered and leached of the soluble nutrients and the brown to red-brown subsoil also contains concretions (Wolfgang 1998).

# 2.4 HYDROLOGY

#### 2.4.1 Surface waters: rivers, catchments and wetlands

The DRP bioregion contains the Darling River, its tributaries and their catchments. Each of these catchments has unique flooding patterns and depositional characteristics and many rainfall events affecting these rivers originate outside the bioregion. Map 19 and Map 20 show the rivers, major wetlands, floodplains and catchments within the Barwon-Darling basin.

Three broad river reaches can be identified along the Barwon-Darling River system within New South Wales (Map 19). The river between Mungindi and Walgett is largely influenced by, and constrained within, the Cobar structural 'lineament'. From Walgett to Bourke it is not constrained by any structural 'lineaments' but is influenced by the mega scale alluvial fan morphology of the Gwydir, Namoi and Macquarie River systems. South from Bourke the river is again constrained by a structural 'lineament' - the Darling 'lineament' which continues into the Murray River basin (Lloyd *et al.* 1994).

#### Rivers

The Namoi, Gwydir, MacIntyre Rivers (and associated rivers) rise in the Great Dividing Range (North East Tablelands Bioregion) and flow across the Nandewar Bioregion. Relatively high and reliable summer rainfalls feed these waterways. The Macquarie River also originates in reliable rainfall regions of the Great Dividing Range and flows into the DRP

#### 01/10/02

from the South Eastern Highlands, Brigalow Belt South and South Western Slopes Bioregions. These rivers are predominantly fed by winter rainfall and flooding is more likely to occur in winter-spring.

Under a natural flow regime, the Barwon-Darling system receives an average of 35% of its water from the border rivers (MacIntyre, Dumaresq, and Boomi), 25% from the Namoi River, 20% from the Condamine-Culgoa, 5% from the Macquarie-Bogan and 10% from the Gwydir. Modelling by DLWC has estimated that flows from the Namoi have been reduced by 70%, from the Condamine-Culgoa by 45% and from the Border Rivers by 45%. Total irrigation diversions from the Barwon-Darling system and tributaries exceed the natural median flow at Menindee (Thoms *et al.* 1995).

The highly variable rainfall within the bioregion is reflected by flow variability, a feature of the Darling-Barwon system. Annual variations in flow range from 0.04% to 911% of the long-term mean, and discharges from the major rivers in the basin are highly skewed with a large proportion of average flows being recorded in very wet years and during major floods. This river system mostly floods in summer but flow is intermittent downstream of Louth (Lloyd *et al.* 1994). The Macquarie River has the most variable flow of 18 selected rivers in the Murray-Darling Basin. Annual flows vary from 2% to 940% of the mean, and only about one third of the flow entering the Macquarie Marshes flows through to the end of the system, except during floods (Kingsford & Thomas 1995; DWR 1991).

Flooding is an important natural process that replenishes the floodplain with water and allows the large scale cycling of nutrients and biota. Inundation of the floodplain boosts invertebrate populations, breeding activity in waterbirds and fish, initiates growth and regeneration of riverine vegetation and creates extensive areas for colonisation by aquatic plants. Floodplains generally contain a mosaic of habitats ranging from those that are permanently wet to those that are rarely inundated. These all have different defining attributes and support distinctive communities. They are critical habitats for the biota in the floodplain and rivers (Lloyd *et al.* 1994).

Flood behaviour in the Barwon-Darling is complex with no two floods being the same and with a variety of localised forms of flooding. The relative contribution of the tributaries to this river system varies between floods. Mostly, the largest inflow is from the Namoi River but in the 1990 floods, the greatest inflow was from the Bogan River (most of this water was carried overland to the Bogan from the Macquarie River in the flood period). The Castlereagh River carries the Namoi and Barwon overflows as well as runoff from its own catchment to the Macquarie that then flows into the Barwon River. In 1998 extensive floodplain inundation occurred along the Darling between the Bogan and Warrego River junctions (DLWC 1999).

#### Wetlands

There are 4 810 defined wetlands covering 533 439 hectares in the DRP (Table 2.2). Wetlands are highly significant for the maintenance of biodiversity, regularly supporting significant breeding populations of waterbirds. They are also important refuges when drought occurs in other parts of arid and semi-arid Australia (Pressey, 1988). Parts of three wetlands within the DRP have been recognised by the Convention of Wetlands of International Importance (Ramsar Convention): the Gwydir wetlands west of Moree (Gingham watercourse and Lower Gwydir wetland), the Macquarie Marshes north of Warren and the Narran Lake system north-west of Walgett. In addition to these wetlands, the Menindee Lakes, Talyawalka Anabranch and Teryawynia Creek, Morella watercourse-Boobera lagoon-Pungbougal lagoon, Great Artesian Basin springs, and the Culgoa River floodplain are

recognised as wetlands of importance in Australia (Environment Australia 2001d). The wetlands and rivers of the DRP also feed two river Ramsar sites downstream in South Australia; ie Riverland Ramsar site adjacent to the Murray River and Coorong and Lakes Alexandrina and Albert Ramsar site at the mouth of the Murray River (Ellis, M., NPWS, pers. com. Dec. 2001).

Other wetlands occur throughout the bioregion including some 200 defined within the Walgett to Bourke section of the Darling-Barwon River alone (DLWC 1999). The significance of these smaller wetlands has not been fully assessed but they are critical for the movement of waterbirds between larger habitats. Much of the bioregion is characterised by smaller temporary to permanent wetlands, often known as cowals.

Catchment	Kingsford <i>et al.</i> 199 Wetland type		Wetland area (ha)	Named wetlands within DRP	% within NPWS estate
Castlereagh	Floodplain wetlands	35	16 451	Broadsheet Lagoon	
	Reservoir	105	33 879	Yarraman Lagoon, Merrah Dam	si
	Castlereagh totals	140	50 330		0
Gwydir	Floodplain wetlands	261	55 592	Collytootela Lagoon	
	Reservoir	172	11 501	Bluebush Swamp	0.5
	Gwydir totals	433	67 093		0
Macintyre	Floodplain wetlands	62	91 868	Gooroo Lagoon, Poopoopirby Lagoon	
	Freshwater lake	1	7		
	Reservoir	54	2 468		
	Macintyre totals	117	94 343		0
Macquarie	acquarie Floodplain wetlands 817 53 260 The Big Waterhole, The Big Lag Paddys Cowal, Moonachie Cowal, Moonachie Cowal, Moonachie Cowal, Moonachie Cowal, Moonachie Cowal, Dragon Cowal, Cowal, Gewah Cowal, Dragon Cowal,		The Big Waterhole, The Big Lagoon, Paddys Cowal, Moonachie Cowal, Meryon Cowal, Gewah Cowal, Dragon Cowal, Dead Gum Lake, Bay of Biscay Swamp		
	Freshwater lake	35	1 492		0
	Reservoir	98	2 175	Sandy Creek, Meringo Cowal, Ewenmar Creek, Euloon Cowal, Boothaguy Creek	0
	Macquarie totals	950	56 927		7%
Namoi	Floodplain wetlands	82	39 710		
	Reservoir	102	1 866		
	Namoi totals	184	41 576		0
Western	Floodplain wetlands	2 902	134 834	Yambie Lagoon, Well Lake, Saltbush Waterhole, Nartooka Lake, Louth Waterhole, Kangaroo Lake, Jims Lake, Four Mile Lake, Dead Horse Lake, Copi Hollow	
	Freshwater lake	52	87 755	Lake Are, Collins Lake, Paradise Tank, Travellers Lake, Wintlow Lake, Lake Bintullia, Lake Eurobilli, Malta Lake, Coonimby Lake, Lake Speculation, Pollioillaluke Lake, Cawndilla Creek, Angledool Lake, Packers Lake, Bijijie Lake, Jinki Lake, Emu Lake, Balaka Lake, Nettlegoe Lake, Tandure Lake, Lake Woytchugga, Gunyulka Lake, Coocorar Lake, Wongalara Lake, Pamamaroo Lake Narran Lake, Lake Cawndilla, Poopelloe Lake, Lake Menindee	
	Reservoir	32	582		0%
	Western totals	2 986	223 170		13%
DRP TOTALS		4 810	533 439		8%

 Table 2.2
 Wetlands identified within each catchment of the DRP

#### Catchments

There are six major river catchments within the DRP (Map 19, Table 2.3). The Western and Macquarie River catchments together cover 67% of the DRP and contain most of the wetlands.

Catchment	Area within DRP (ha)	% total catchment area	% DRP
Western including Barwon, Birrie, Bokhara, Culgoa, Darling, Little Weir, Moonie, Narran, Paroo and Warrego Rivers		12%	38%
Macquarie River including Barwon, Bogan, Darling, and Little Bogan Rivers	2 710 519	36%	29%
Gwydir River including Barwon, and Mehi Rivers	910 366	34%	10%
Castlereagh River	853 068	49%	9%
Namoi River	779 814	19%	8%
Macintyre River including Barwon, Boomi, Doondoona, and Dumaresq Rivers.	522 455	22%	6%

Table 2.3	River	catchments	intersecting	the DRP	

#### Western Catchment

The Condamine-Culgoa River system in south-central Queensland feeds the **Culgoa** and **Bokhara Rivers** of the western catchment. Beardmore Dam at St George regulates these rivers and an increase in water diversion for cotton irrigation has substantially reduced the river flow from Queensland into New South Wales. These rivers are mostly fed by summer floods from cyclonic depressions and are strongly seasonal.

The **Narran River** is also part of this system but it does not feed into the Darling system, terminating instead at Narran Lake and associated wetlands. It is unregulated with minimal water extraction occurring. It also receives flows from the Balonne River during periods of high flow, although the Balonne is regulated by Beardmore Dam and water is also extracted to on-farm water storages, affecting the flows into the Narran system.

The **Narran Lakes** are a large terminal lake system at the end of the Condamine - Balonne River system (Map 20). The Narran River has a small shallow main channel with a contiguous floodplain and several lakes lie along the floodplain. During a large flood event the Narran branches to fill Clear Lake while simultaneously flowing to and filling Narran Lake. Once Clear Lake has filled it overflows to fill Back Lake and the Long Arm and more water flows into Narran Lake (Ramsar 2000).

Flooding mostly occurs in summer and autumn, but floods have been recorded in winter and spring. Annual inflows are highly variable and more than one flood per year has occurred during a quarter of the recorded flood events. Once inundated, Narran Lake can hold water for up to 2 years, but in years of low flow water may not reach Lake Narran at all. Back and Clear Lakes, which are within Narran Lake Nature Reserve, will usually retain water for about 4-6 months after a single inundation. As a terminal system the lakes usually empty only by evaporation and seepage but during exceptional events the Lakes can overflow to the Barwon River. These lakes have an average inundation frequency of one per two years and this is more frequent than for other inland wetlands in New South Wales (Ramsar 2000).

Narran lakes was a major meeting and ceremonial centre for Aboriginal people and supported a large, semi-permanent Aboriginal population (Martin 1979; NPWS 2000a). The Narran Lake area is a highly productive area which played a vital role in the Aboriginal settlement pattern of the region (NPWS 2000a).

**Teryawynia Lake** is at the southern edge of the DRP and is one of a series of lakes which floods sequentially as high flows travel along the **Talyawalka Anabranch** of the Darling River. This wetland system includes Teryawynia, Dry, White Water, Eucalyptus / Waterloo, Victoria, Brummeys, Dennys, Brennans, Sayers, Gum, Boolaboolka, North and Ratcatchers Lakes and associated wetlands. The Talyawalka Anabranch and Teryawynia Creek wetlands, when inundated, provide important habitat for large numbers of waterbirds. Aboriginal middens are located within the dunes of the area (Withers 1996; Environment Australia 2001d).

These wetlands are mostly located on Western Lands leases and are characterised by a series of braided channels across the floodplain, interspersed with seasonally inundated lakes. Some lakebed cropping occurs occasionally, when sufficient moisture is available.

The **floodplain of the Balonne and Culgoa Rivers** at Byra just north of the New South Wales/Queensland border, supports a variety of wetland and floodplain vegetation. These wetlands are listed as nationally significant in the *Directory of Important Wetlands of Australia* (Environment Australia 2001d). They are mostly within the Culgoa National Park and support the largest contiguous *Eucalyptus coolabah* woodland remaining in NSW. They can be flooded for periods of up to four months with water depths reaching 10 metres. The Culgoa River floodplain is of traditional and social significance to the local Aboriginal people, the Gandugari group of the Morowari people.. English (1997) found strong evidence of extensive Aboriginal use of the sandy rises on the floodplain of the Culgoa River for camp sites, especially near water sources. This indicates the importance of long-term water sources to the local Aboriginal people.

The **Menindee Lakes** consist of Lake Pamamaroo, Lake Menindee, Lake Cawndilla, Lake Wetherell, Lake Tandou, Lake Balaka, Lake Malta, Tandure Lake, and Lake Bijji and cover approximately 45 000 ha (Environment Australia 2001d). Part of these wetlands fall within Kinchega National Park, with the remainder on Crown land and Western Lands Lease. The large number of Aboriginal sites within Kinchega National Park indicate the changing pattern of Aboriginal occupation of this area. Sites include middens, camps and hearths where the remains of freshwater mussels and yabbies can be found. Aboriginal scarred trees occur along the Darling River within the Menindee Lakes area (NPWS 1996).

#### Macquarie River Catchment and Macquarie Marshes

The Macquarie River is regulated by Burrendong dam, built in 1967 for flood mitigation and for irrigation. Windamere Dam, built in 1984, also regulates the flow in this river system and there are many weirs and storage dams built for town water supplies and other extractive purposes. Irrigation occurs extensively in the centre of the catchment with 50 - 60% of flows being used for cotton (Macquarie 2100 Plan 1999). Water flows can also be diverted to the Bogan from the Macquarie to provide adequate water supplies for Nyngan and Cobar. This river regulation has reduced flows to the Macquarie Marshes and in an attempt to compensate for this, a guaranteed level of water flows for the Marshes has been established. This is known as an environmental flow and is intended to maintain the diversity and productivity of the wetland habitat. The allocation is generally insufficient to stimulate breeding so is timed to occur with natural triggers such as rainfall events (Kingsford & Thomas 1995).

The Macquarie Marshes are one of the largest inland semi-permanent wetlands in southeastern Australia (Map 20). They cover approximately 200 000 hectares when flooded and are about 100 km long and 30 km wide. They have a flow through system rather than being a terminal basin. Water quality is increased by the anabranch flow, which acts as a filtration system and promotes a diverse and productive biological system (Wolfgang 1998). In 1818 when Oxley was exploring the area, the Macquarie Marshes were probably at least twice the size they are today. In 1863 a newspaper reported that 'The whole of the country between the Merri Merri [Creek, 24 to 41 km east of the Macquarie River] and the Macquarie [River] was one sea of water with scarcely a dry foot of ground' (quoted in Kingsford & Thomas 1995). The 1874 flood was reportedly even larger, but the largest on record was in 1955. These marshes contain extensive reed beds, *Eucalyptus camaldulensis* (red gum) swamps, open lagoons and *Muehlenbeckia florulenta* (lignum) covered gilgaied floodplains.

A range of significant Aboriginal sites have been recorded within the Macquarie Marshes including oven mounds. The Macquarie Marshes is the only area where oven mounds have been recorded outside the Murray Valley. Aboriginal culture in the area was influenced by the changing water regimes of the Macquarie Marshes (NPWS 1993).

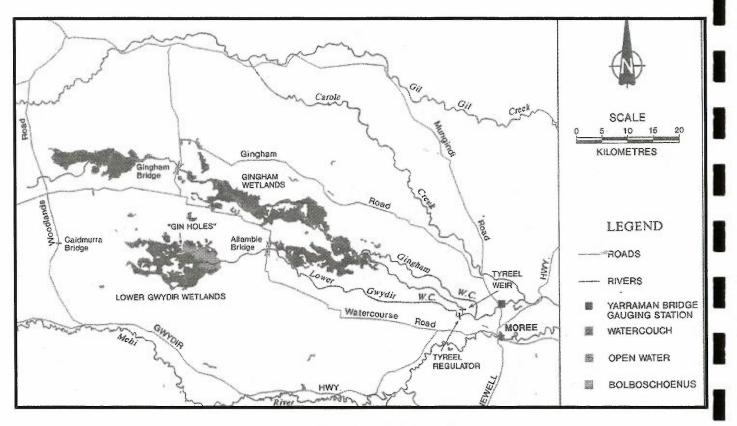
The impact of rising salinity levels will be localised in areas where evaporation concentrates the salts into pools or depressions. At the point where the Macquarie River enters the Marshes, the expected average salinity for the year 2100, is 2 110 EC, well above the acceptable ANZECC (1999) trigger levels (DLWC 2000). Monthly salinity data from the Macquarie River at Narromine indicate that in 1998 the river had a 4% chance of exceeding the 1 500 EC threshold but extrapolation of this data indicates that this threshold will have a 23% chance of being exceeded in 2100, mostly during low flow periods. This could have a serious effect on in-stream biota and recruitment of biota into and between wetlands. This would result in a loss of species diversity and declines in abundance of species (MDBC 1999).

#### Gwydir River Catchment and Gwydir Wetlands

The Gwydir River is regulated by Copeton Dam which supplies irrigation water for the cotton industry. The Gwydir Valley is the largest cotton producing area in Australia and water supplies from Copeton Dam are over allocated. The dam rarely has sufficient supplies to meet demand resulting in significantly reduced water flows in the river and a subsequent increase in the usage of off-river storage to capture water during periods of high flow (EPA 1997).

Downstream of Moree the Gwydir divides into two major arms, the Gingham in the north and the Lower Gwydir in the south (Figure 2.16). Towards the end of these watercourses the water forms a delta with intermittent and semi-permanent wetlands. The distribution of flows into these wetlands is naturally dynamic. Prior to 1936 most small floods flowed into the Lower Gwydir and only the large flows reached the Gingham. This has changed with the development of the Gwydir Raft near the Tyreel Regulator. The raft is an accumulation of deposited timber debris and sediment which began to form in the early 1900s and effectively blocked the original river channel. The raft has continued to steadily accumulate and now extends for about 30 km. By the mid-1940s water flowed more readily to the north, increasing flows into the Gingham system (McCosker & Duggin 1993).

47



#### Figure 2.16 Lower Gwydir Wetlands

# (Keyte 1994)

The construction of Copeton Dam has resulted in a substantial reduction in the number of major floods through this system and stabilisation of the raft. A new raft has formed on the Gingham Channel a few kilometres downstream of the head of the old raft and this may affect the distribution of future floodwaters. The formation of these rafts (accumulations of timber, debris and sediment) is thought to result from the combination of human activities such as the clearing of the upper catchment and natural depositional processes. Currently, with flows of between 2 500 and 40 000 ML/day, 70% of the Gwydir flows into the Gingham and 30% into the Lower Gwydir. Flows of 40 000 ML/day or more produce over-bank flows and the water divides evenly into each watercourse (McCosker & Duggin 1993; Keyte 1994).

Significant flooding of the watercourse is irregular and occurs most frequently in January and February. Secondary floods occur in winter. Long term residents recall the Gwydir River entering the wetlands 'until the River emptied' but most of the flow is now diverted for irrigation and domestic use before reaching the wetlands. Before regulation the Gwydir wetlands would have received flows sufficient to inundate their core and watercourse wetlands (20 000 ha) in 192 months during a 93 year period or 17% of the time and large flows would have been a maximum of three years apart. With regulation, flows large enough to fully inundate the wetlands occur only 5% of the time, a 70% reduction (McCosker & Duggin 1993; Keyte 1994).

The Gwydir wetlands are a flow through system and are likely to be affected by salinity in a similar way to the Macquarie Marshes. The estimated average salinity in the Gwydir as it enters the wetlands is expected to rise to 740 EC in 2100, and the probability of exceeding the threshold of 1 500 EC (this threshold is considered to be where direct biological effects are

48

#### 01/10/02

likely to occur in river, stream and wetland ecosystems) is likely to change from 3% in 1998 to 12% in 2100 at Pallamallawa. The impact of periods of high salt levels will be similar to that predicted for the Macquarie Marshes, with possible salt scalding where the saline waters become highly concentrated (MDBC 1999).

#### Macintyre, Namoi and Castlereagh River Catchments

The **Macintyre River** (with tributaries known as the border rivers) receives most of its 760 Gl per year of flow from its catchment within New South Wales. Pindari dam in NSW, and Coolmundie and Glenlyon dams in Queensland are major water storages in the Macintyre catchment. About 222 GL per year are drawn from this river, less than for the Gwydir (300 GL/year) and Namoi Rivers (248 GL/year) (DITAR 1996).

The Morella Watercourse, Boobera Lagoon and Pungbougal Lagoon wetlands are the remnants of a previous course of the Macintyre River. They are permanent water bodies and provide important habitat for many waterbirds. Boobera Lagoon has great significance to the local Aboriginal people, the Kamilaroi, and is considered to be an exceptionally important Aboriginal site in south-eastern Australia as the local Aboriginal people, the Kamilaroi, believe that Boobera Lagoon is the resting place of the rainbow serpent. Boobera Lagoon plays an important role in the teaching of Aboriginal culture (Environment Australia 2001d).

The **Namoi River** is dammed by Lake Keepit, constructed in 1960. Trials for cotton production began in the Narrabri / Wee Waa area soon after this. Cotton is now extensively grown in the area and 54% of the natural median flow of this river is used for irrigation. This regulation has resulted in the loss of natural variation in flow levels, with periods of low flow very rare, and a reduction in overall flow volume (Inland Rivers Network 1999; EPA 1997).

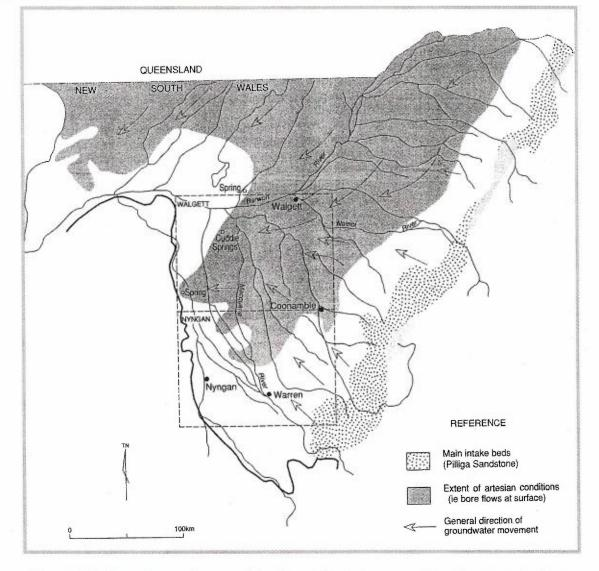
The **Castlereagh River** rises in the Warrumbungle Ranges in the Brigalow Belt South bioregion, an area of comparatively high rainfall. Most of the upper catchment is sandy and, along some of its length, the river flows through the sand to reappear as pools further downstream. This is one of the least regulated rivers in the bioregion, with no dams and only a few weirs and limited use for irrigation (EPA 2001).

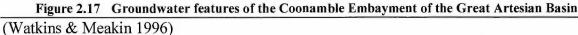
#### 2.4.2 Groundwaters

There are two sources of groundwater within the bioregion, the Great Artesian Basin and several alluvial aquifers.

#### The Great Artesian Basin

The Great Artesian Basin (GAB) aquifer is a multi-layered, confined system with a large synclinal structure. Much of the artesian water in New South Wales originates in Queensland, but a significant amount is contributed through the Pilliga Sandstones, the primary intake area in New South Wales (Watkins & Meakin 1996, Figure 2.17). The artesian water has total dissolved solids of 500 to 1 500 mg/l, making it suitable for stock and domestic uses but the sodium-bicarbonate-chloride chemistry of this water makes it unsuitable for irrigation (NWCMC 1996).





One thousand, four hundred bores tap the deeper aquifers of the GAB in New South Wales but nearly half of these have ceased to flow as a result of artesian pressure having decreased markedly over the past 100 years. About 250 of the bores operating in New South Wales have uncontrolled flow (DLWC & AFF 2000).

The Great Artesian Basin Mound Springs are wetlands found mostly within the Mulga Lands bioregion but some occur within the DRP. Mound springs in the Great Artesian Basin provide important habitat for more than 40 species of freshwater snails which are endemic to these springs and some which are endemic to an individual spring (Environment Australia 2000d). About one third of the mound springs have dried up as a result of the decreased artesian flows.

#### Alluvial aquifers

The Namoi catchment alluvial aquifer is the most extensive and most intensively developed aquifer system in New South Wales. It accounts for nearly 40% of all good quality, high yield groundwater extracted. This is mainly used for irrigation and is currently over-allocated (Table 2.4). Alluvial aquifers are also of great importance in the Gwydir and the Macquarie

(NWCMC 1996)

Table 2.4

catchments. The alluvial aquifer near Narromine has yielded 10 litres/second and is being tapped extensively for crop irrigation between Narromine and Warren (NWCMC 1996).

Groundwater resources of the Lower Namoi Catchment

Total area of alluvium (km²)	5 100
Volume of storages (ML)	20 million
Volume available for extraction (ML)	6.6 million
Estimated recharge (ML/yr)	82 500
Entitlements (ML/yr)	208 000

About 5.4 million hectares of land in New South Wales have groundwater at or near the surface; this is mostly on the western slopes (MDBC 1999). There are estimates that up to 12.3 million hectares, about 20% of the Murray-Darling Basin in New South Wales (a more extensive area than the DRP) may be experiencing rising groundwater tables. In addition, an estimated 40% to 80% of the individual catchments east of the Bogan and Darling Rivers, which make up the majority of the DRP bioregion, have rising groundwater levels. There have been very few detailed groundwater studies in the DRP (DLWC 1999).

The area of land with high water tables and which could become salt affected has not been precisely estimated, but a waterlogged area of between five and seven million hectares is considered to be realistic. Serious salination is predicted to affect between two and four million hectares (MDBC 1999). Salt loads in the Darling River also appear to be enhanced by the inflow of saline groundwater, which originates in the Cainozoic valley-fill aquifers of the Bourke Graben (Mount 1995). Sturt (1833), on his expeditions into the interior of southern Australia describes the Darling River as follows: "as a river it ceased to flow; the only supply it received was from brine springs, which, without imparting a current, rendered its waters saline and useless". This suggests that salinities within the Darling River are affected by naturally saline ground water.

## 2.5 LAND CONDITION

## 2.5.1 Land degradation

The north east portion of the bioregion, the alluvial fans of the Darling tributaries, has been extensively cleared with remnant vegetation now often only found in woodland 'islands' on infertile or non-arable land. Goldney and Bowie (1990) have described this region as "islands of woodlands and forests in a sea of agricultural land". Land clearing began with the early settlement in the 1830s. The plains of the lower Namoi catchment were originally covered by grasslands and open woodlands and the black cracking clays of these plains are now mostly used for cropping. In this area there is an average tree cover of nine percent (NWCMC 1996).

Important causes of land degradation in the bioregion include:

- soil erosion;
- streambank erosion;
- tree decline;
- rising groundwater and dryland salinity;

- soil structure decline;
- soil acidity;
- decline in water quality; and
- contamination of water and soil by sheep dips, pesticides and wastes.

Morgan and Terry (1992) identify the following land degradation indicators:

- scalding of rises in the Bogan-Macquarie, Castlereagh-Barwon, Culgoa-Bokhara, Warrambool-Moonie and Narran-Lightning Ridge provinces;
- scalding of floodplains in the Louth Plains, Wilcannia Plains and Menindee provinces;
- dieback in Eucalyptus camaldulensis (river red gum) in the Bogan-Macquarie province;
- sheet and gully erosion on the ridges of the Narran-Lightning Ridge province; and
- wind and gully erosion in the Menindee province.

# 2.5.2 River and wetland degradation

Streambank and gully erosion, turbidity and sedimentation, high nutrient levels, blue-green algal blooms, exotic plants and contamination by rising salinity are degradation issues posing a threat to wetlands and rivers in the DRP. During the last 15 years, levels of blue green algae were generally above acceptable safe swimming levels in the Macquarie River. *Escherichia coli* exceeded acceptable levels for swimming at times in the Macquarie River, and phosphate levels were also sometimes high.

River regulation and water extraction for irrigation have had a detrimental effect on wetlands within the bioregion. In 1996 the Gwydir wetlands were filled with the first substantial flow for twelve years, less than the estimated natural average of three years (McCosker and Duggin 1994). Environmental flows are an essential requirement for the survival of these wetlands and a key element in wetland health is the natural wetting and drying cycle produced by irregular flooding.

Slumping of riverbanks as a result of increased flows due to river regulation, uncontrolled stock access, no buffer zones, big wets following long drys causing flow diversion, increased turbidity, the presence of European carp (*Cyprinus carpio*) and poor water quality (caused by the location of garbage and septic systems) have been identified as problems within the Macquarie system. More than 1 300 km of streambank erosion along the Macquarie River occurs upstream of Narromine (Macquarie 2100 Plan 1999).

Aquatic biodiversity has been lost because weirs and dams impede the movement of various species to their spawning grounds. Fish ladders have been constructed on some weirs but the success of these is questionable as some have not been used. Control of river flows by dams has also changed the river level and flow requirements of many species for successful breeding (Thoms *et al.* 1995).

An infestation of *Eichhornia crassipes* (water hyacinth), a highly invasive aquatic weed, was first observed in the Gingham watercourse during the 1950s, spreading to cover an area of more than 7 000 ha by the mid 1970s. An integrated control program was established in 1976 with physical, chemical and biological control measures implemented. The management program included construction of diversion banks across the many natural off takes to prevent water inflow to the wetlands during the control period. The seed bank could not survive the resultant drying and when the area was later flooded any seed germination was controlled by

#### 01/10/02

herbicides and subsequent drying out before seed set (McCosker and Duggin 1993). The infestation had been monitored and controlled regularly until two large floods through the wetlands in the summer of 2000-01, when the previously dormant seedbank of *Eichhornia crassipes* germinated and quickly became established throughout much of the wetland area.

#### 2.5.3 Salinity

Dryland salinity occurs in non-irrigated areas. Salinity is the result of a build up of salt in the soil, usually caused by a rising watertable. Evaporation of saline water at the soil surface tends to concentrate salts to the point where they affect the environment (DLWC 2001a). In the Macquarie River catchment (approximately 7 500 000ha) dryland salinity affects at least 3 850 ha, mostly in areas with extensive vegetation clearing (1 560 ha) and in areas with salt-induced sheetwash (627 ha) and bare scalds (1664 ha). Saline scalds are most common in the drier lower floodplain of the Macquarie (Taylor 1994). In the coarser red soils of the more elevated land, grazing has caused the compaction or loss of surface soil, producing patches of scalded red clay.

Salinity from irrigation is caused by supplying water excess to crop requirements, inefficient water use, poor drainage, irrigation of unsuitable or "leaky" soils, allowing water to pond for long periods and seepage from irrigation channels, drains and storages. Introduced land management practices (such as irrigation) generally have different water use characteristics than native vegetation and allow more rainfall to enter the groundwater. If more water is being added than can be accommodated in the groundwater aquifer, the groundwater level will rise. As the watertables reach the land surface, the soil becomes waterlogged. The significant difference between dryland and irrigation salinity is that the application of irrigation water to land can exaggerate the leakage of surplus water past the root zone to groundwater (recharge), increasing the rate at which the watertable rises (DLWC 2001a, EPA 1997).

River salinity is caused by the movement of saline water from areas of dryland, irrigation and urban salinity into creeks and rivers. As salinity in a catchment worsens, the rivers become increasingly saline (DLWC 2001a).

The salinity levels and predicted changes in the salinity of the rivers in the DRP have been assessed in a salinity audit for the Murray-Darling Basin. The salt loads study carried out as a part of the salinity audit has estimated the potential salinity levels for 2020, 2050 and 2100 for each of the river valleys supplying water to the Murray and Darling Rivers. The average salinity levels for the Macquarie, Namoi and Bogan have been estimated as being likely to exceed the 800 EC threshold of the World Health Organisation for acceptable drinking water within 20 years and the Castlereagh within 50 years under current management practices (Table 2.5). These predicted salinity levels have serious implications for both agriculture and the supply of drinking water for the population centres (MDBC 1999), as well as for the region's biodiversity. The predicted salinity levels for the Darling River are not yet available but generally the salinity level of the Darling is currently less than 800 EC throughout its length. At Menindee the salt levels are predicted to increase from about 250 EC in 1998 to 500 EC in 2100 (MDBC 1999).

River valley	1998	2020	2050	2100
Bogan River	730	1 500	1 950	2 320
Macquarie River	620	1 290	1 730	2 110
Castlereagh River	640	760	1 100	1 230
Namoi River	680	1 050	1 280	1 550
Gwydir River	560	600	700	740

or rivers in the DRP
)

Trends in the levels of salt concentrations in the rivers have indicated that within the DRP they are increasing by 2-4 tonnes per km per annum in the Castlereagh / Macquarie systems, and more than 1 tonne per km per annum in the Namoi River. The amount of salt mobilised to the land surface in the Murray Darling Basin is predicted to double from five million tonnes annually in 1998 to 10 million tonnes annually in 2100. The predictions are significant for the river catchments within the DRP (Table 2.6) (MDBC 1999).

Table 2.6	Predictions of the tonnes of salt mobilised to the land surface per year for river catchments
	of the DRP

Catchment	1998	2020	2050	2100
Macquarie River	240 000	490 000	660 000	790 000
Castlereagh River	161 000	180 000	320 000	330 000
Namoi River	60 000	100 000	120 000	150 000
Gwydir River	7 000	20 000	50 000	60 000
Macintyre River	80 000	80 000	80 000	80 000

The economic impact of rising watertables and salinity has been estimated for the Little and Talbragar Rivers in the Upper Macquarie catchment. The estimated annual cost of rising water tables and salinity for the Talbragar River catchment was \$1 612 421, with the major costs for repairs, maintenance and preventative works being borne by farmers (MDBC 1999). In the lower Macquarie area water tables are rising at 0.3m/year in some areas and between 15 and 20 thousand hectares have water less than three metres below the surface. Water will be unsuitable for irrigation in this area as a result of high salinity loads by 2100 (Macquarie 2100 Plan 1999).

# 2.6 BOUNDARIES WITHIN THE DRP

The land within the DRP has been described and subdivided using a variety of criteria and scales. Some descriptions most widely used by land managers are the province and regional descriptions by Morgan and Terrey (1992) and land system descriptions of the Western Division by Walker (1991).

#### 2.6.1 Provinces

In NSW nine provinces have been described for the DRP (Morgan & Terrey 1992). Five of these cover each of the northern alluvial fans, one is an interfluve of the weathered sandstones near Collarenebri and three are different types of alluvial deposits along the Darling River, south from Bourke (Map 21). Within Queensland the northern extent of the DRP is described as two distinct provinces of the Brigalow Belt South Bioregion (Sattler & Williams 1999).

# **Northern Alluvial Fans**

The catchment characteristics of each of the northern alluvial fans have resulted in variation in the flood patterns and alluvial deposits between each province.

#### **Bogan-Macquarie Province**

This alluvial complex formed by the Bogan and Macquarie Rivers lies in the south east of the bioregion. The province has a large catchment extending beyond the DRP bioregion south east of Bathurst and east to the Liverpool Range. Quaternary alluvials are underlain mostly by Paleozoic sediments and small areas of basalt and sandstone. The coarser-textured high red ridges and *Eucalyptus populnea subsp. bimbil* (poplar box) woodlands dominate the eastern portion of this province. Grey and brown clays dominate on the plains and depressions, alluvial soils on levees and river channels with texture contrast soils occurring on the low and gently undulating rises.

The wetlands and low-level floodplains of the Macquarie River dominate the central areas of the province. Much of this area has been cleared, although the wettest areas within the Macquarie Marshes Nature Reserve retain significant areas of native vegetation. The western parts of this province are associated with the Bogan River and receive high level overflows from the Macquarie River. Flooding is infrequent and the finer soils of low scalded rises and clay plains are dominant.

#### Castlereagh-Barwon Province

Extensive plains of quaternary alluvials with a strong basaltic influence form the Castlereagh-Barwon province. This is the most intensively developed province of the bioregion, including both dryland and irrigated cropping. It includes the alluvial fans of the Castlereagh, Namoi, Gwydir and Macintyre Rivers and the broad plains of the Barwon and upper Darling Rivers. Seasonal and semi-permanent wetlands are present on the major tributaries including the significant wetlands of the Gwydir.

The landform contains three co-dominant formations: river channels, levees and lower floodplains with riparian woodland vegetation; upper floodplains predominantly covered by *Astrebla lappacea* (curly Mitchell grass); and wooded low rises with some higher gently undulating areas. Soils range from grey clays of the floodplains to texture contrast soils,

occasional sands and brown clays on low rises. A broad, complex floodplain dominated by high-level grey clay plains lies between the confluence of the Barwon and Macquarie Rivers and Bourke.

## Culgoa-Bokhara Province

Grasslands or forbfields occur on the plains of quaternary alluvium of the Culgoa and Bokhara Rivers. Grey clays predominate on the floodplains, with some texture contrast soils on low rises. These low level flood plains and channels contain extensive areas of *Astrebla* (Mitchell grass) grasslands, much of which has been heavily grazed and cultivated. In many areas the *Astrebla* grasslands have become degraded and are now replaced by opportunistic weed species such as *Sisymbrium* (mustard weed).

#### Warrambool-Moonie Province

This province contains no major river but is cris-crossed by a complex of distinct channels (the Big Warrambool). The channels are usually dry but are filled periodically by high level overflows of the Moonie and Balonne Rivers to the north. The channels are usually dry. The landform varies from low-level floodplains and channels to high-level floodplains, low rises and high-flow channels. Grey clay soils occur on the floodplains, and texture contrast soils and sands occur on low rises. The vegetation of this province is generally quite open with *Eucalyptus coolabah* (coolibah) and *Eucalyptus populnea subsp. bimbil* woodlands on the higher areas. Much of the land is heavily grazed and some areas are cultivated. The low red rises are generally severely scalded.

#### Narran-Lightning Ridge Province

A dominant feature of this province is a north-south ridge of Cretaceous sediments, adjacent to low-level Quaternary alluvials on the floodplains. The Narran River, which lies to the west of the ridge, receives flow from low-level floods in the Balonne-Maranoa River system in Queensland. Water from this system mostly flows around the ridge and is retained in a large number of basins formed around the lower slopes. The largest of these basins is Narran Lake, the terminal basin for the Narran River. The Narran wetlands are terminating basins with little or no flushing. They also receive a large quantity of local runoff from the adjacent sedimentary ridge. During high flows this basin overflows to the west and the Narran River overflows to join the Big Warrambool (Province 4).

The two most common landforms in this province are low rounded ridges and some rocky hills with *Eucalyptus melanophloia* (silver-leaf ironbark) open woodland and level to gently undulating floodplains, low rises and sand dunes with a riparian woodland. There are also depressions and backplains, lunettes, salinas and levees where grasses, forbs and some riparian plant communities occur. The soils on the ridge vary from red earths to lithosols and grey clays are again dominant on the plains.

## Collarenebri Interfluve Province

This province is the southern-most tip of the Northern Surat Basin, an extensive region of coarse-grained deeply weathered Cretaceous sediments in south-eastern Queensland. This narrow area of land west of the Barwon River is slightly undulating, with low rounded hills. It separates the parts of the DRP bioregion that receive drainage from Queensland from those fed mainly by drainage from the slopes and tablelands of New South Wales. The loamy deep red earths of this area are easily compacted and susceptible to water and wind erosion following clearing of the *Eucalyptus populnea subsp. bimbil* woodlands in this province.

#### **Darling Alluvials**

Between Bourke and Wilcannia Paleozoic sediments underlie the Quaternary alluvials associated with the Darling River. The river is mostly confined to a narrow meandering belt with broad alluvial plains. Near Tilpa, high-level flows are restricted by bedrock and some of the river flow is directed into the Paroo overflow.

#### Louth Plains Province

The Louth Plains Province contains broad, relatively uniform alluvial plains. This province stretches along the northern part of the Darling River and in addition to the flows from the northern alluvial provinces is fed by flows from central southern Queensland via the Warrego River, outside the DRP bioregion. The dominant landforms are high-level floodplains and small channels with grey clays, and fringing areas of dunes and old red alluvials. In the south there are dunefields typical of the northern part of the Murray-Darling Depression bioregion and the bedrock ranges and ancestral alluvials of the Cobar Peneplain bioregion. *Astrebla* grasslands were once widespread through this province but are now generally degraded.

#### Wilcannia Plains Province

This province contains a broad complex riverine plain. It contains the river channel, small lakes and anabranches on the high level floodplain, with low rises, dunes, and pans. Soils range from grey clays of the river channel and floodplain, to texture contrast soils on low rises and occasional sands. In addition to the flows along the Darling River the province can receive water from south west Queensland when the Paroo is in flood.

# Menindee Province

The Menindee Province contains broad alluvial complex dominated by rises and plains. In this province the Darling River begins to flow more slowly and form anabranches and associated overflow lakes. The province contains an intricate system of flood channels, floodplains, back plains and dunes. The province includes the Darling River floodplain with the main channel, billabongs, swamps and occasional low sandhills, higher alluvial plains and dunes, large overflow lakes and basins, and associated lunettes. Soils are varied, from grey clays and sands of the Darling River floodplain, to sands, texture contrast soils and clays of undulating plains and dunes, and clays, texture contrast earths and sands of overflow lakes and basins.

#### **Provinces in Queensland**

The provinces in Queensland are the Balonne-Culgoa Fan (Province 35) and the Macintyre-Weir Fan (Province 36). The Balonne-Culgoa Fan is the larger of these two provinces and contains extensive quaternary alluvial sediments along the Balonne and Culgoa Rivers. The alluvial plains and wetlands of this province have texture contrast soils with *Eucalyptus coolabah* grassy woodlands on areas subject to periodic flooding and *Eucalyptus populnea subsp. bimbil* with *Eucalyptus melanophloia* and *Casuarina cristata* (belah) on higher ground. The Macintyre Weir Fan features predominantly alluvial plains and associated riverine landforms. The mean annual rainfall in this province is higher (550 mm) than in the more western province (450 mm) and the general elevation is also a little higher (200 m compared with 150 m).

Regional ecosystems have also been described by Sattler and Williams (1999). Two of these are of particular interest as they are restricted in Queensland to the Balonne-Culgoa province, and their conservation status is poor. The fringing woodland of *Eucalyptus coolabah* with *Acacia stenophylla* (river cooba) and *Muehlenbeckia florulenta* (lignum) found on the heavy

soils of swampy stream channels, occurs only in the extreme south-west of this province. About 40% of this ecosystem has been cleared and the remaining 60% is subject to total grazing pressure and ringbarking. The other ecosystem of concern is also in the south west of this province and is extensively grazed. It is low open woodland of *Flindersia maculosa* (leopardwood) and *Atalaya hemiglauca* (whitewood) with *Acacia omalophylla, Acacia cambagei* (gidgee) and *Tripogon loliiformis* (five-minute grass).

# 2.6.2 Land systems

Land systems are an area or group of areas throughout which there is a recurring pattern of topography, soil and vegetation (Walker 1991). Ninety-one of the land systems defined and mapped by Walker cover 46% of DRP. These land systems are listed in Appendix B, which includes a brief description of topography and dominant vegetation. The percentage of the DRP covered by each land system ranges from 4.5% (Nelyambo - floodplains with *Eucalyptus coolabah*), less than one precent (45 landsystems each cover less than one percent of the DRP) (Appendix B). Several land systems occur almost entirely within the DRP and thirty-five have less than 10% of their total area within the DRP. The distribution of the land systems which each cover more than 1% of the area is illustrated on Map 22. Approximately 90% of the mapped area contains land systems described as playas and basins or alluvial plains.

# 2.7 SUMMARY AND PROPOSED FURTHER WORK

#### 2.7.1 Summary

The DRP lies almost entirely in a semi-arid climatic zone, with only a small portion in the temperate zone in the east and the south-western arm of the bioregion in an arid zone. There is a substantial variation in conditions throughout the bioregion. Rainfall varies both spatially and temporally with annual averages being of only limited value for understanding the requirements and responses of the vegetation and fauna. In the north there is a summer dominance in mean monthly rainfall but in the south it is evenly distributed throughout the year and the mean monthly temperatures, both maxima and minima, are lower than in the north.

The native geology, topography and soils of the DRP demonstrates that this is a derived, water driven environment. The geological substrate is of alluvial origin, the topography is generally low in relief with most areas of higher elevation being the product of deposits from prior streams, and the soils are predominantly clays typical of alluvial fans and floodplains. The Collarenebri Interfluve is the most obvious exception to this. Rivers and wetlands are significant features of the DRP as it consists of the lower fans and floodplains of six catchments. Wetlands and riverine corridors are critical components of this bioregion.

Morgan and Terrey (1992) have subdivided the DRP into smaller units (provinces) and Walker (1991) has mapped land systems and land units for the western third of the bioregion. These two classifications need to be compared and the boundaries of the provinces refined.

Since European settlement the DRP has been subjected to high levels of disturbance with the impact of clearing and introduced pests combining with extreme climatic conditions in the 1890s and the middle of this century to destroy much of the original vegetation. The extent and rate of land degradation must be taken into account if effective biodiversity conservation

#### 01/10/02

measures are to be developed. Increasing levels of salinity in the rivers, wetlands, sub-surface waters and the soil, and river regulation are some of the most significant problems affecting this bioregion in addition to the loss of extensive areas of forests and woodlands and consequent loss of habitat.

# 2.7.2 Proposed further work

Further work needed in relation to abiotic features of the DRP includes the following:

- detailed climatic analysis to develop an understanding of the impact of irregularity and unreliability of rainfall through the bioregion and through time;
- more detailed assessment of boundaries of the DRP and the provinces using detailed mapping of the basic abiotic features and vegetation communities;
- development of maps of land condition and the disturbance history of the bioregion;
- mapping of landunits across the bioregion; and
- mapping of landsystems over the 54% of the bioregion not currently mapped for landsystems.

# **3 VEGETATION**

# 3.1 VEGETATION IN 1750 AND SUBSEQUENT MODIFICATION

Prior to European settlement, the vegetation of the bioregion is likely to have been mostly open woodland on alluvial fans and riverine corridors, with woodland in the eastern margins of the bioregion and large areas of grassland. Since European settlement, this has changed to a predominance of grassland as a result of extensive clearing of the woodlands. An estimated 50% of the DRP has been cleared and 28% converted to intensive agricultural production (DEST 1996).

Carnahan (1976) mapped the presumed 1750 vegetation of the DRP at a scale of 1:5 000 000, indicating that most of the fans and the riverine corridor to near Wilcannia was a eucalypt woodland (10 - 30 m height, <10% cover) over an *Astrebla* grassland. A more dense eucalypt woodland (10 - 30 m height, 10 - 30% cover) was dominant along the eastern edge of the fans, as well as occurring in large patches north east of Brewarrina. Large areas of *Astrebla* grassland (30 - 70% cover) occurred throughout the DRP. From Wilcannia to Menindee and along the Bogan, the vegetation was predominantly a low woodland (<10 m height, 10 - 30% cover) with acacias, eucalypts and casuarinas dominant in the upper storey and a grassy understorey (Carnahan 1976).

In addition to this very broad scale of mapping there have been some more detailed projects to describe probable pre-European vegetation communities. Pickard and Norris (1994) mapped north western New South Wales at a coarse scale (1:1 000 000) and defined vegetation communities by structure and characteristic species. This mapping covers the western arm (43%) of the bioregion. More recent mapping of the pre-European vegetation has been undertaken within the Moree region (Ecology Australia Pty Ltd undated). Thirteen woodland communities, two grassland and two wetland communities have been defined and mapped throughout that area (Map 23).

Descriptions of the pre-European vegetation have also been obtained from early historical records. Denny (1994) obtained descriptions of vegetation from explorers' journals, accurately located the sites and then reassessed the vegetation. These sites were in western New South Wales and covered most of the DRP bioregion, but not the north eastern corner. Denny (1994) concluded that there has been an overall decline in vegetation cover (of all regions in Western NSW), with some decrease in cover in the upper, lower and middle strata on nearly 50% of all sites surveyed. In the area of the Namoi, Macquarie, Bogan and Barwon River fans, 58% of sites showed a decrease in cover in the upper, middle and lower strata. Where the vegetation has remained, tree species composition is similar to that described by the explorers and many of the shrub and grass species described by Sturt and others were observed during the survey in 1990. On the riverine plains south from Bourke, tree and shrub

60

cover (Denny 1994). This study suggests that vegetation modification has been most extensive on the eastern alluvial fans of the DRP and less along the Darling River south of Bourke.

The initial impact of cutting trees for timber and the effects of stock grazing, drought and rabbits on land condition in western NSW has been well documented. As a case study, Palmer (1994) describes historical changes in land condition on Teryawynia Station, south of Wilcannia. The manager of Teryawynia Station told the Royal Commission of 1901 that:

"... 100 000 acres (of a total of 463 000 acres), is as bare as the floor in spite of the great rains which they have had. About 50 miles of fencing has been silted up by the sand. All the stockyards are filled in (with sand). There is a stockyard seven feet high on Abermarle Station ... in less than 18 months (after erection) he drove a buggy over the top of the yards." (cited in Palmer 1994).

In 1945 these same yards had about 50 cm of the rails above the sand and in 1983 at the time the drought broke, there was only about 2 cm of sand in the bottom as a result of the revegetation of the surrounding country. In the 1950s this Station covered 600 000 acres and was carrying at least 60 000 sheep with five or six watering points in addition to Darling River frontage. Some of the watering points had to provide water for some 20 000 sheep each, denuding the surrounding area for a radius of several kilometres (Palmer 1994).

Teryawynia has now been broken up with the area of each new property being 60 000 acres and each carrying 5 000 sheep, with 15 or more watering points. In the 1940s most of this station was bare of *Maireana pyramidata* (black bluebush), except for scattered individuals. Today the same area is covered with *M. pyramidata* spaced between two and ten metres all over (Palmer 1994). This suggests that there has been a notable recovery of the vegetation in at least portions of the Western Division in recent times, however, *M. pyramidata* is generally regarded as a coloniser species of degraded land, particularly land which has been overgrazed (Lewer, S., DLWC, pers. com. Dec. 2001). If Denny had undertaken his assessment in 1950 rather than in the early 1990s he is likely to have found a much higher percentage of sites with a loss of vegetation cover.

Intensive grazing of the plant communities by domestic stock has caused a decrease in numbers of some species, increases in numbers of some species and has aided in the proliferation of exotic species. Decreasing species are those highly palatable and nutritious to stock and which stock grazed in preference to other species, and which became depleted in the plant community - for example Atriplex nummularia (old man saltbush) and A. vesicaria (bladder saltbush). Increasing species are those not preferentially eaten by stock, or those that respond positively to grazing such as Maireana spp. (bluebushes), Sclerolaena spp. (copperburrs), Aristida spp. (wiregrasses) and unpalatable woody shrubs. Woody shrubs were also advantaged by the reduction in the frequency of fire associated with grazing. Invasion of native plant communities by exotics has been extensive. For example, Marrubium vulgare (horehound) became very common on Bogan River runs only 10 years after occupation. There has been a rapid change in plant communities from those dominated by chenopod shrublands to disclimax grasslands. A disclimax community is one where recurring disturbances, such as grazing or periodic burning exert the predominant influence in maintaining the structure and composition of the steady-state vegetation. The Acacia pendula (myall) community, for example, has greatly diminished as a community and is not well conserved (Mitchell 1991).

The pre-1750 vegetation of the DRP bioregion has been substantially modified but not in a consistent way or degree throughout the bioregion. In the eastern portion, clearing of the forests and woodlands on the productive alluvial plains has left an extensively changed landscape, one dominated by agricultural uses and containing only small patches of remnant native vegetation communities. In the western semi-arid portion of the bioregion the initial effects of overgrazing were extreme, but with changes in management there has been some recovery of the vegetative cover. In general terms there has been a shift from woodland to a larger proportion of grassland but of different and predominantly introduced species.

# 3.2 VEGETATION MAPPING AND DESCRIPTION IN THE DRP

Vegetation mapping covering the DRP is limited to very broad-scale datasets, with some detailed mapping of small areas. Only the Murray Darling Basin Commission basin-wide mapping of structural and floristic attributes of the vegetation (M305) covers the entire DRP (MDBC 1991) (Map 24). This M305 mapping indicates that only 6.2% of the DRP is now covered with woody vegetation. In the Macquarie catchment 6.4% of the area is covered with woody vegetation (M305). *Eucalyptus populnea subsp. bimbil* (bimble box) communities are dominant, but are in poor health, with the grassy/herbaceous *E. populnea subsp. bimbil* woodland of the relic floodplains being severely fragmented through cropping, while the more shrubby *E. populnea subsp. bimbil* woodlands have been largely affected by grazing, thinning, ring-barking and cropping (Lewer, S., DLWC, pers. com. Dec. 2001). Understorey species have almost completely disappeared and less than 13% of the region retains natural pastures (MDBC 1991; Macquarie 2100 report). The value of the M305 vegetation mapping is limited, as it omits native grasslands and shrublands with less than 20% woody cover and provides no specific indication of species composition or community health.

The precision, scale, methodology and coverage of mapping with floristic interpretation varies throughout the region. Other broad-scale vegetation datasets are listed in Table 3.1.

Dataset	Scale of mapping	Notes / references % of I cover		
The Vegetation of Australia	1:10 000 000	Beadle (1981)	100%	
AUSLIG Atlas of Australian Resources: Vegetation	1:5 000 000	AUSLIG (1990)	100%	
The Natural Vegetation of North-Western New South Wales	1:1 000 000	Pickard and Norris (1994)	21%	
Murray Darling Basin Commission M305 Datalayer	1:100 000 (nominal)	Broad Landsat structural and floristic interpretation of woody/non-woody vegetation in the Murray- Darling Basin (MDBC 1991).	98%	
Conservation Atlas of Plant Communities	Point data used to estimate locations of vegetation communities	Specht <i>et al.</i> (1995) not available in electronic form – published only in hard copy.	100%	
Natural Vegetation of the Southern Wheatbelt	1:250 000	Sivertsen and Metcalfe (1995)	57%	

 Table 3.1
 Existing broad-scale vegetation mapping in the DRP

The eastern 57% of the bioregion has been mapped as part of the NPWS wheatbelt mapping project (Sivertsen & Metcalfe 1995). This includes systematic site survey data and includes updated mapping layers which incorporate information about clearing of native vegetation, covering the period from 1987 to 1998 (Sivertsen & Metcalfe 1999). This mapping identifies woody vegetation of greater than 5% cover and a remnant patch sizes of greater than 10 hectares.

The lower reaches of the Macquarie and Bogan Rivers have been surveyed and mapped during a number of studies. Beadle (1948) mapped the area in the west and Biddiscombe (1953,1963), the east. These maps outline the vegetation communities of the area but do not indicate the densities of woody vegetation cover. Steenbeeke (1996) mapped the lower Macquarie floodplain, upstream of the Macquarie Marshes using aerial photography; Peasley (1999) mapped Moree Plains and East Walgett; and Sawtell (undated) mapped the West Walgett and Brewarrina Regional Vegetation Committee (RVC) areas. Two additional surveys did not included mapping. These were the survey of native vegetation in the lower Macquarie valley irrigation area by Hassall and Associates (1996); and the vegetation survey of stock routes in the central west by Nowland (1997). The survey report by Hassall and Associates (1996) outlines the health of native vegetation and discusses the distribution and decline in woody vegetation cover since European settlement. The spatial distribution of recent fine-scale vegetation mapping indicates a gap in floristic community information in the centre of the DRP (Map 25). Lee (1925) includes excerpts from the diary of the botanist on Oxley's expedition from Condobolin to the Bogan River describing the vegetation of the area. Surveys of the natural pastures were undertaken of the north-west slopes of New South Wales by Williams (1979).

Several authors have provided general descriptions of plant communities in the DRP. In their descriptions of the provinces defined for the DRP, Morgan and Terrey (1992) described briefly the dominant plant communities. These descriptions are very broad but cover the entire bioregion. Plant communities in the portion of the bioregion within the western division of New South Wales have also been described by Walker (1991) and Cunningham *et al.* (1992), and the plant communities of the northern floodplains are described in Smith *et al.* (1998). None of these descriptions has been based on quadrat sampling or detailed plant community analysis.

The Sivertsen and Metcalfe (1995) mapping also contributed to the description of plant communities within the eastern portion of the DRP which overlaps with the majority of the Macquarie catchment within the DRP, and the entire area of the Macintyre, Gwydir, Namoi and Castlereagh catchments within the DRP. Howling (1997) described seven woodland communities for the Central West catchment (including Macquarie, Bogan and Castlereagh Catchments), highlighting the importance of riparian, wetland, shrubland and native grassland communities.

# 3.3 PLANT COMMUNITY DESCRIPTIONS

The distribution of plant communities in the DRP is influenced by climate, landform, drainage and soil/substrate attributes. This distribution has been extensively modified as a result of European settlement and land use, the introduction of rabbits and other pest species, and modification of drainage regimes due to the rapid expansion of irrigation since the 1930s. In particular, distribution and floristic composition of grassy or herbaceous communities has been profoundly affected by disturbance, particularly from grazing by domestic stock and rotational cropping (Walker & Hodgkinson 1999; Kirkpatrick 1997; Lewer, S., DLWC, pers. com. Dec. 2001).

In this section, broad descriptions of vegetation types from reports covering the DRP have been integrated in an attempt to provide an overview of the dominant vegetation communities and the changes across the landscape resulting from landform variation, increasing aridity from east to west and north-south climatic influences. These descriptions generally include the dominant species in the overstorey, shrub layer and grass cover and while they are too broad to indicate local variation and subtle habitat changes, they provide a general picture of the landscape. The vegetation descriptions are taken from *Plants of Western NSW* (Cunningham *et al.* 1992); land systems descriptions by Walker (1991); vegetation descriptions provided by Morgan and Terrey (1992); the eight communities defined for the northern floodplains (Smith *et al* 1998); and descriptions of the riverine plains of the Namoi catchment (NWCMC 1996). The province diagrams taken from Morgan and Terrey (1992) (Figure 3.1 through to Figure 3.11) indicate in more detail some of the plant communitylandform associations throughout the DRP. The key conservation areas are described in section 8.4.1.

	co-dominant	co-dominant <sup>1</sup>	sub-dominant	
Land Profile				
Geology	Medium and coarse Quaternary alluvials	Fine Quaternary alluvials.	Quaternary alluvials	
Landform and Soils	Low, gently undulating rises. Red texture contrast soils	Plains with shallow depressions and channels. Brown and grey clays.	Creek and river channels, levees and immediate flood plain. Alluvial soils.	
Vegetation	Woodland to open woodland of leopardwood, wilga, budda, native orange, warrior bush with bimble box woodland on higher areas and occasional white cypress on deeper soils. Understorey includes salt bushes and copper burrs. Occasional rosewood and whitewood, and, in the south, grey box, yellow wood and Blakely's red gum.	Open woodland and grasslands, includes myall, black box, belah, eurah, leopardwood, whitewood and occasional wilga, lignum, flowering lignum. May be prominent understorey of old man saltbush. Occasional areas of curly Mitchell grass.	River cooba, eurah, black box, belah, lignum with coolabah becoming common in the west. River red gum lines larger channels, cumbungi on waterlogged areas. White cypress and bimble box on coarse textured levee deposits	
Condition	Usually heavily thinned with severe scalding. Some cropping on coarser soils.	Usually heavily thinned and heavily grazed. Cropping in the south.	Heavily grazed. Some cropping Dieback in river red gums.	
Reservation	None	Minor areas in Macquarie Marshes NR	Macquarie Marshes NR (18 211ha)	
Key Areas	1, 2, 3	· · · · · · · · · · · · · · · · · · ·		

#### Figure 3.1 Profile of the Bogan-Macquarie Province

(adapted from Morgan & Terrey 1992)

Darling Riverine Plains Bioregion Background Report

	co-dominant	co-dominant	co-dominant
Land Profile	~~~~~~~~~~~~~~~~~~~~~~~~~~~~~~~~~~~~~~~	~ ~~~~~~~~~~~~~~~~~~~~~~~~~~~~~~~~~~~~~	
Geology	Quaternary alluvials	Quaternary alluvials	Quaternary alluvials
Landform and Soils	River channels, levees and lower floodplains. Grey clays.	Upper floodplains. Light grey clays and brown clays.	Low rises and high, gently undulating areas. Texture contrast soils, occasional sands and brown clays
Vegetation	Coolabah low open woodlands and woodlands. Occasional myall, cooba, whitewood and belah with areas of lignum and mimosa bush. River red gum on larger tributaries, billabongs and depressions. Occasional black box in the west.	Predominantly grassland of curly Mitchell grass, with occasional whitewood, coolabah, and wilga, and bimble box on low rises.	Bimble box woodland, with wilga, native orange and leopardwood; and with whitewood, belah and occasional brigalow on lower areas White cypress on higher, coarser soils in the east with silver-lear ironbark. Moreton Bay ash and occasional bloodwood on sands
Condition	Largely cultivated, particularly in the east	Some cultivation, usually heavily grazed with annual becoming predominant	Some cultivation, largely thinned and heavily grazed. Scalding widespread.
Reservation	None	None	Midkin NR (359ha) Boronga NR (195ha) Boomi West NR (149ha) Boomi NR (156ha)
Key Areas	4, 5, 3, 6, 7		



(adapted from Morgan & Terrey 1992)

	sub-dominant	co-dominant	co-dominant
Land Profile		~ ~ ~~~~~~~~~~~~~~~~~~~~~~~~~~~~~~~~~~	~~~~~~~~~~~~~~~~~~~~~~~~~~~~~~~~~~~~~~
Land Systems	Upper Darling, Long Meadow	Goodooga, Wombiera	Rostella, Wongal
Geology	Quaternary alluvials	Quaternary alluvials	Quaternary alluvials
Landform and Soils	Low level flood plains, channels. Grey clays	High level flood plains, occasional low rises. Grey clays.	Low rises, some high flow channels. Clays and texture contrast.
Vegetation	Coolabah open woodland, with occasional lignum, river cooba, eurah, golden goosefoot, whitewood, black box. River red gum fringing channels.	Grassland of Mitchell grasses and annuals, occasional lignum, coolabah and whitewood. Areas of gidgee in the west.	Forblands dominated by saltbushes. Areas of gidgee, occasional wilga, leopardwood, warrior bush. Bimble box in the north-east.
Condition	Heavily grazed	Heavily grazed, some cultivation	Severe scalding and loss of tree cover in most areas.
Reservation	None	None	None
Key Areas	8		

# Figure 3.3 Profile of the Culgoa-Bokhara Province

(adapted from Morgan & Terrey 1992)

# Darling Riverine Plains Bioregion Background Report

	co-dominant	co-dominant	co-dominant
Land Profile	~~~~~~~~~~~~~~~~~~~~~~~~~~~~~~~~~~~~~~	~~~~~~~~~~~~~~~~~~~~~~~~~~~~~~~~~~~~~~	** **
Land Systems	Llanillo, Upper Darling (Moonie River only)	Jomara, Gingie (in the south only)	Rugby
Geology	Quaternary alluvials	· Quaternary alluvials	Quaternary alluvials, prior stream deposits.
Landform and Soils	Low level floodplain, channels. Grey clays	High level floodplains, shallow drainage lines. Grey clays	Low rises, minor dunes, raised channels. Texture contrast soils and sands. Minor grey clay.
Vegetation	Coolabah, eurah, river cooba and lignum on wetter areas with river red gum on larger channels. Occasional bimble box and belah on higher areas. Areas of high grassland.	Coolabah open woodland with belah and myall. Bimble box on higher areas. Occasional whitewood, wilga and leafless cherry.	Bimble box woodland with budda and wilga. White cypress on coarser soils, belah on finer soils. Coolabah on enclosed channels, usually with belah.
Condition	Heavily grazed, some cultivation	Usually thinned, some cultivation	Usually thinned, some clearing. Often severe scalding
Reservation	None	None	None
Key Areas	9, 10		

# Figure 3.4 Profile of the Warrambool-Moonie Province

(adapted from Morgan & Terrey 1992)

	co-dominant	sub-dominant	co-dominant
Land Profile	,	00 77 77 77	
Land Systems	Lightning Ridge	Rotten Plain, Narran	Upper Darling, Wombiera, Goodooga, Long Meadow, Llanillo, Nigery, Rostella, Tatala.
Geology	Fine and medium-grained Cretaceous sediments	Quaternary alluvials	Quaternary alluvials
Landform and Soils	Low rounded ridges with some rocky hills. Red earths and lithosols	Extensive depressions and backplains, minor lunettes, salinas and levees. Grey clays	Level to gently undulating floodplains, low rises and low sand dunes. Grey clays, texture contrast soils and sands
Vegetation	Open woodland with silver leaf ironbark. White cypress, western bloodwood and mulga on coarser, shallower soils and bimble box on loamier soils and lower slopes. Occasional rough-barked apple, supplejack, warrior bush, kurrajong and beefwood.	Grasses and forbs within depressions with areas of lignum. River red gum fringes in wetter areas with river cooba, while coolabah fringes seasonal swamps with eurah.	Coolabah, river red gum and occasional black box fringing main channels with scattered coolabah, myall, whitewood and flowering lignum on floodplains. Bimble box, wilga, budda, belah and occasional leopardwood on low rises. Supplejack, white cypress and wild lemon on dunes.
Condition	Generally thinned and grazed. Sheet and gully erosion widespread. Frequent dense regrowth of cypress and mulga.	Largely cultivated	Generally thinned and grazed. Higher areas usually scalded. Coolabah regrowth dense in some areas.
Reservation	Kurrajong (9,000ha)	None	None
Key Areas	11, 12		

# Figure 3.5 Profile of the Narran-Lightning Ridge Province

(adapted from Morgan & Terrey 1992)

01/10/02

Darling Riverine Plains Bioregion Background Report

	× ·
	m mm
Land Profile	
Land Systems	Araluen
Geology	Cretaceous sediments, deeply weathered
Landform and Soils	Slightly undulating with low rounded hills. Predominantly deep red earths
Vegetation	Woodlands and open forests dominated by bimble box and white cypress with budda and wilga and occasional belah
	and leopardwood
Condition	Heavily grazed with some thinning and logging. Small areas of clearing
Reservation	None
Key Areas	13



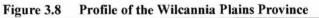
(Morgan & Terrey 1992)

	sub-dominant	dominant
Land Profile		
Land Systems	Mid Darling	Nelyambo, minor Dunoak
Geology	Quaternary alluvials	Quaternary alluvials
Landform and Soils	Main river channel and adjacent low level flood plains. Grey clays	High level flood plains with small channels. Small fringing areas of dunes and old red alluvials. Grey clays, minor sands and texture contrast soils
Vegetation	Open forests and woodlands of coolabah and river red gum. Occasional black box and river cooba	Forbfields and grasslands, coolabah and black box on channels, canegrass or lignum in small pans. Higher fringing areas with occasional black box, rosewood and bimble box
Condition	Heavily grazed, some scalding	Heavily grazed, scalding, minor cultivation in the north
Reservation	None	None
Key Areas	14	******

Figure 3.7 Profile of the Louth Plains Province

(Morgan & Terrey 1992)

	Minor	dominant	sub-dominant
Land Profiles	Mid Darling	Nelvambo, areas of Thackenbe, Budda, Acres	Dunoak in the north, Denian in
Land Systems	Mild Darning	Billabong	the south
Geology	Quaternary alluvials	Quaternary alluvials	Quaternary alluvials
Landform and Soils	Main river channel and adjacent low level flood plain. Grey clays	High level floodplain patterned by small lakes, low rises and dunes, and high level anabranches. Grey clays, areas of sands and texture contrast soils	Plains with low rises, pans and low dunes. Texture contrast soils.
Vegetation	Coolabah and river red gum fringing channels. Occasional black box and river cooba on the flood plain	Forbfields; black box and coolabah fringing lakes and bases of dunes, river red gum on anabranches, lignum in lakes, shrubs on low rises and dunes with occasional rosewood.	Bimble box and black box fringing low rises and in depressions, rosewood and shrubs on low rises. Black bluebush common in the south.
Condition	Heavily grazed, some scalding	Heavily grazed. Scalding common especially on coarser soils.	Heavily grazed and scalded
Reservation	None	None	None
	15,40		



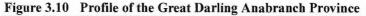
(adapted from Morgan & Terrey 1992)

	sub-dominant	dominant	minor	sub-dominant
Land Profile		A CONTRACTOR OF THE OWNER OWNER OF THE OWNER OWNE		
Land Systems (in part)	Darling	Denian, Canally	Teryawynia, Minor Acres Billabong	Travellers, Gunnaramby, Sayers, ninor Thackenbe.
Geology	Quaternary alluvials, minor aeolian	Quaternary alluvials and aeolians	Quaternary alluvials	Quaternary alluvials and aeolians
Landform and Soils	Darling River flood plain with main channel, billabongs, swamps and occasional low sandhills. Grey clay and sands	Undulating plains and dunes, and higher alluvial plains. Sands, texture contrast soils and clays.	Floodplains, backplains and distributary channels. Heavy clays, some texture contrast and sands.	Large overflow lakes and basins and associated lunettes. Clays, texture contrast earths and sands.
Vegetation	Black box woodlands and open woodlands with river cooba and areas of lignum. River red gum on levees.	Lower areas fringed by black box. Areas of prickly wattle, bluebush and woody shrubs.	Scattered black box, areas of lignum and canegrass, occasional old man saltbush. River red gum, river cooba and occasional coolabah on larger channels	Lignum on lake beds with black box fringing. Bluebush, sandhill canegrass and sparse belah and acacias on lunettes.
Condition	Heavily grazed and scalded	Local severe scalding and wind erosion	Heavily grazed and scalded	Wind and gully erosion of lunettes. Water levels manipulated in several areas for off-river storage. Cultivation of lake beds.
Reservation	Kinchega NP (44 182ha)	Kinchega NP	None	Kinchega NP
Key Areas	To be determined			


# Figure 3.9 Profile of the Menindee Province

(adapted from Morgan & Terrey 1992)

	co-dominant	co-dominant
Land Profile		
Land Systems	Anabranch	Travellers
Geology	Anabranch Quaternary alluvials	Quaternary alluvials and aeolians
the second se		
Geology	Quaternary alluvials           Floodplains, channels, billabongs and plains. Grey	Quaternary alluvials and aeolians Large overflow lakes, lunettes and plains. Grey clays and
Geology Landform and Soils Vegetation	Quaternary alluvials           Floodplains, channels, billabongs and plains. Grey clays, minor texture contrast           Black box open woodland with occasional river cooba and areas of lignum. River red gum on	Quaternary alluvials and aeolians Large overflow lakes, lunettes and plains. Grey clays and sands Lignum and occasional black box on lake margins. Belah, white cypress and prickly wattle on lunettes.
Geology Landform and Soils	Quaternary alluvials           Floodplains, channels, billabongs and plains. Grey clays, minor texture contrast           Black box open woodland with occasional river cooba and areas of lignum. River red gum on channels.	Quaternary alluvials and aeolians Large overflow lakes, lunettes and plains. Grey clays and sands Lignum and occasional black box on lake margins. Belah,



(adapted from Morgan & Terrey 1992)



#### Figure 3.11 Profile of the Pooncarie-Darling Province

(adapted from Morgan & Terrey 1992)

The most common plant communities within the DRP are open woodlands dominated by *Eucalyptus coolabah* (coolibah), *Eucalyptus largiflorens* (black box) and *Eucalyptus camaldulensis* (river red gum) with significant areas of *Eucalyptus populnea subsp. bimbil* (bimble box) woodlands and grasslands and minor areas of shrublands (Cunningham *et al.* 1992; NWCMC 1996). On the northern fans there is a variety of communities including mulga, northern floodplain community, gidgee and brigalow, bimble box and white cypress pine and Mitchell grass plains. Along the Darling River from Bourke to the Menindee Lakes, communities change from a dominance of Northern Floodplain plant communities to Southern Riverine Woodlands, with belah and bluebush communities becoming increasingly common to the south (Walker 1991). Walker's descriptions contain greater detail than other reports about plant species composition in the break down of the land systems into land units for the Western Division.

#### 3.3.1 Forests and woodlands

# *Eucalyptus populnea subsp. bimbil* (bimble box) - *Callitris glaucophylla* (white cypress pine) woodlands

These woodland communities are widespread on level to undulating lands with red and red brown earths, including the coarse textured ridges (levee deposits) formed by prior streams in the Bogan-Macquarie and Castlereagh-Barwon provinces of the bioregion, much of which is now cleared. The relative abundance of the two dominant species varies from almost pure stands of each to co-dominance. *Eucalyptus populnea subsp. bimbil* can occur with *Eucalyptus largiflorens* (black box) on low rises fringing the floodplain in the Wilcannia Plains province within the Bogan River catchment, often occurring as an ecotonal community on the relict floodplains, and on the outer floodplains of the Macquarie Marshes area within the Bogan-Macquarie province.

Along the edge of the northern Darling River floodplain this community consists of open woodlands, woodlands and open forest with canopy trees ranging from four to 12 m in height and a canopy cover of two to 40%. Dominant tree species are *Eucalyptus populnea subsp. bimbil, Acacia aneura* (mulga), *Acacia excelsa* (ironwood) and *Grevillea striata* (beefwood). Common shrub species: *Eremophila mitchellii* (budda), *Eremophila sturtii* (turpentine), *Dodonaea viscosa* subsp. *angustissima* (narrow-leaf hopbush), *Acacia aneura, Senna* form taxon 'filifolia' and Geijera parviflora (wilga). Ground cover species include Monachather paradoxa (bandicoot grass), *Eriachne mucronata* (mountain wanderrie grass), *Austrostipa* spp., *Sclerolaena convexula* (tall copperburr), *Rhodanthe floribunda* (common white sunray), *Calotis cuneifolia* (purple burr-daisy), *Brachyscome* spp. (daisies), and *Cheilanthes lasiophylla* (mulga fern). *Atalaya hemiglauca* (whitewood) and *Exocarpus cupressiformis* (native cherry) are associated in Warrambool-Moonie province.

On the red ridge country around the town of Lightning Ridge these woodlands are more diverse, occurring as open woodlands and woodlands with canopy height from six to 14 m and canopy cover from three to 20%. Dominant trees are *Callitris endlicheri* (black cypress pine), *Callitris glaucophylla, Eucalyptus coolabah, Eucalyptus populnea subsp. bimbil* and *Acacia aneura*. Common shrub species include *Geijera parviflora, Eremophila mitchellii, Acacia aneura* and *Exocarpus aphyllus* (leafless cherry). Ground cover species include *Chloris truncata* (windmill grass), *Eragrostis eriopoda* (woollybutt), *Enneapogon spp., Einadia nutans* (climbing saltbush), *Enchylaena tomentosa* (ruby saltbush), *Chenopodium curvispicatum* (cottony saltbush), *Sclerolaena muricata* (black roly-poly), *Sclerolaena tricuspis* (streaked poverty-bush), *Sclerolaena convexula* (tall copperburr), *Dissocarpus biflorus* (twin-horned copperburr), *Capparis lasiantha* (nepine), *Marsilea drummondii* (nardoo) and *Calotis cuneifolia*.

On dunes in the Narran-Lightning Ridge province *Ventilago viminalis* (supplejack) and *Canthium* spp. can occur with *Callitris glaucophylla* and occasional *Angophora floribunda* (rough-barked apple), *Ventilago viminalis*, *Apophyllum anomalum* (warrior bush) and *Brachychiton populneus* (kurrajong).*Grevillea striata* (beefwood) are found with *Eucalyptus populnea subsp. bimbil* on the loamier soils and lower slopes.

#### Casuarina cristata (belah) - Alectryon oleifolius (rosewood) woodlands

These communities vary structurally and are widely distributed across western New South Wales. They generally occur on solonised brown soils or calcareous red earths as open forests, woodlands and open woodlands with canopy height ranging from eight to 20 m and cover from five to 65%. On the northern floodplains the dominant tree species is *Casuarina cristata*, which occasionally co-exists with *Geijera parviflora*, *Eucalyptus populnea subsp. bimbil* or *Myoporum platycarpum* (sugarwood). Among the common shrub species are *Alectryon oleifolius*, *Nitraria billardierei* (dillon bush), *Dodonaea viscosa subsp. angustissima*, *Olearia pimeleoides* (showy daisy-bush), *Olearia muelleri* (Muller's daisy-bush) and *Eremophila sturtii*. Groundcover species may include *Atriplex stipitata* (bitter saltbush), *Enchylaena tomentosa* (ruby saltbush), *Rhagodia spinescens* (thorny saltbush), *Sclerolaena diacantha* (grey copperburr), *Sclerolaena obliquicuspis* (limestone copperburr), *Maireana* spp. (bluebushes), *Austrostipa* spp. (spear grasses), *Zygophyllum apiculatum* (gallweed) and *Vittadinia cervicularis* (a daisy). Associated species in other areas include *Acacia loderi* (nelia), *Acacia homalophylla* (yarran), *Enneapogon* spp. (bottle washers) and herbs.

Dense monotypic forests of *Casuarina cristata* occur on heavy clay soils of floodplains in the eastern portions of western NSW.

#### *Eucalyptus largiflorens* (black box) woodlands

*E. largiflorens* common on the massive and self-mulching clay soils of floodplains, and as fringing communities around ephemeral lakes. In the north and west of the Bogan-Macquarie and Castlereagh-Barwon provinces, this community merges with *Eucalyptus coolabah* woodlands and these two species can be co-dominant. *Acacia stenophylla* (river cooba), *Acacia pendula* (myall), *Acacia salicina* (cooba), *Acacia oswaldii* (miljee), *Eremophila bignoniiflora* (eurah), *Casuarina cristata, Muehlenbeckia florulenta, Eremophila polyclada* (flowering lignum) and *Exocarpos aphyllus* are scattered throughout the community. Ground cover ranges from forbs and perennial grasses such as panic grasses and *Paspalidium* spp., to pasture species.

Along the Barwon River canopy trees range from eight to 16 m in height with a canopy cover of ten to 60%. In addition to *Eucalyptus largiflorens*, dominant trees include *Eucalyptus coolabah*, *Casuarina cristata*, *Eucalyptus populnea subsp. bimbil* and *Atalaya hemiglauca*. Common shrub species are *Muehlenbeckia florulenta*, *Chenopodium nitrariaceum* and *Eremophila mitchellii*. Groundcovers include *Astrebla elymoides* (hoop Mitchell grass), *Astrebla lappacea* (curly Mitchell grass), *Tripogon loliiformis* (five-minute grass), *Paspalidium jubiflorum* (warrego summer-grass), *Atriplex nummularia* (old man saltbush), *Atriplex leptocarpa* (slender-fruited saltbush), *Sclerolaena calcarata* (red copperburr), *Sclerolaena muricata*, *Dissocarpus biflorus* (twin-horned copperburr), *Capparis lasiantha*, *Marsilea drummondii*, *Centipeda cunninghamii* (common sneezeweed) and *Vittadinia cuneata* (fuzzweed).

The floodplains of the Menindee province, which represent the most southern and western extremity of the bioregion, are dominated by *Eucalyptus largiflorens* woodlands and open woodlands with some *Acacia stenophylla*. *Eucalyptus camaldulensis* can occur with *Eucalyptus largiflorens* on the levees and patches of *Acacia victoriae* (prickly wattle) grow on the higher alluvial plains.

71

#### *Eucalyptus coolabah* (coolibah) woodlands

*Eucalyptus coolabah* woodlands are common on clay soils in areas subject to flooding in the north, becoming mixed with *Eucalyptus largiflorens* in similar habitats in the south. Other tree and shrub species are uncommon, but include *Eucalyptus camaldulensis*, *Eremophila bignoniiflora*, *Casuarina cristata*, *Acacia stenophylla*, *Atalaya hemiglauca*, *Capparis lasiantha* and *Exocarpos aphyllus*. The groundcovers are similar to those in *Eucalyptus largiflorens* communities. In the Bogan-Macquarie and Castlereagh-Barwon provinces *Eucalyptus coolabah* can be associated with *Acacia pendula* (myall) *Muehlenbeckia florulenta* and *Acacia farnesiana* (mimosa bush). *Chenopodium auricomum* (golden goosefoot) is associated with this community in the Culgoa-Bokhara province.

Species associated with this community vary with topography. For example, *Muehlenbeckia florulenta* occurs in wetter areas and *Casuarina cristata* and *Acacia pendula* are found on the higher level floodplains.

On the floodplains of the Culgoa and Narran Rivers, *Eucalyptus coolabah* is found as closed and open forest, woodland and open woodland with tree canopy height ranging from six to 15 m and canopy cover from five to 70%. *Eucalyptus coolabah* is found with varying densities of *Acacia stenophylla*, *Eucalyptus camaldulensis*, *Eucalyptus largiflorens* and *Eucalyptus populnea subsp. bimbil*. Common shrub species are *Muehlenbeckia florulenta*, *Eremophila bignoniiflora*, *Eremophila sturtii*, *Myoporum montanum* (western boobialla), *Geijera parviflora* and *Alstonia constricta* (quinine bush). Groundcover species include *Paspalidium jubiflorum*, *Cyperus concinnus* (trim sedge), *Eleocharis pallens* (pale spike-rush) and *Muehlenbeckia florulenta*.

# Eucalyptus camaldulensis (river red gum) open forests and woodlands

These communities predominantly occur as ribbons along rivers, swamps, billabongs and ephemeral sandy creeks. They are widely distributed across western New South Wales and can be grouped as open forests, woodlands and open woodlands with canopy trees up to 20 m in height and a canopy cover of 40 to 50%. In addition to *Eucalyptus camaldulensis*, tree and shrub species can include *Eucalyptus largiflorens*, *Eucalyptus coolabah*, *Eucalyptus melliodora* (yellow box), *Corymbia tessellaris* (carbeen), *Acacia stenophylla*, *Acacia salicina*, *Acacia oswaldii* and *Muehlenbeckia florulenta* and ground cover frequently contains grasses, sedges, forbs and some low shrubs such as *Enchylaena tomentosa* and *Chenopodium* spp.

Common shrub species on the northern floodplains include Nicotiana glauca (wild tobacco), Swainsona greyana (darling pea), Eremophila longifolia (emu bush), Eremophila bignoniiflora, Eremophila mitchelli and Muehlenbeckia florulenta, and groundcover Myriocephalus sturtii (poached eggs), Enneapogon avenaceus (common bottle washers), Capparis lasiantha and Marsilea drummondii.

## Eucalyptus melanophloia (silver-leaf ironbark) woodlands

These woodlands typically occur in the north of the region on skeletal soils of gravelly to stony ridges, and on deep red sandy earths on sandplains. Associated tree and shrub species can include Acacia aneura, Grevillea juncifolia (honeysuckle spider flower), Hakea spp., Acacia excelsa, Alstonia constricta, Brachychiton populneus, Ventilago viminalis, Geijera parviflora, Capparis lasiantha and Callitris glaucophylla. Corymbia tessellaris can co-occur on the higher coarser soils and with Corymbia dolichocarpa (bloodwood) on sandy soils in the east of the Castlereagh-Barwon province and with Corymbia terminalis (western

#### 01/10/02

bloodwood) and *Acacia aneura* in the coarser, shallower soils of the Narran-Lightning Ridge province. Perennial grasses dominate the groundcover, with *Triodia mitchellii* var. *breviloba* (buck spinifex) common in the north, and *Monachather paradoxa*, *Eragrostis eriopoda* (woolybutt) and others prominent elsewhere.

# Geijera parviflora (wilga) - Flindersia maculosa (leopardwood) woodlands

This community is mostly restricted to the Bogan-Macquarie area, occurring on red-brown earths that are often scalded and on low gently undulating rises away from the main watercourses. Communities can vary from being monotypic stands of either species to a mixture. Other species include *Atalaya hemiglauca*, *Eremophila mitchellii*, *Capparis mitchellii* (native orange), *Apophyllum anomalum*, *Eucalyptus populnea subsp. bimbil* (on higher areas) and occasional *Callitris glaucophylla*, *Alectryon oleifolius Eucalyptus microcarpa* (grey box) and *Eucalyptus blakelyi* (Blakley's red gum) in the south. Understorey includes saltbushes and *Sclerolaena* spp. (copper burrs). This community can intergrade with the *Eucalyptus largiflorens* community on plains with shallow depressions and channels and *Eucalyptus populnea subsp. bimbil* on the higher slopes.

On the low rises of the Culgoa-Bokhara province *Geijera parviflora, Flindersia maculosa, Apophyllum anomalum* and *Acacia cambagei* occur together.

#### Acacia pendula (myall) woodlands

These occur as open to dense woodlands on clay and clay loam textured soils of the river floodplains. *Casuarina cristata, Acacia stenophylla, Acacia oswaldii, Senna artemisioides ssp. circinnata* (spring-pod cassia), *Capparis lasiantha, Acacia victoriae, Acacia homalophylla* and *Alectryon oleifolius* may also occur with the *Acacia pendula*. The groundcover species include saltbushes, grasses and forbs such as *Sclerolaena* spp..

# Acacia harpophylla (brigalow) woodlands

Monotypic stands of *Acacia harpophylla* form on red clays and red earths with sandy clay loam topsoils. Shrubs are rare to absent, and the groundcover consists of saltbushes, *Sclerolaena* spp. and annual forbs. This shrubland is found in the north of the bioregion and in lower parts of the landscape can mix with the species of the *Flindersia maculata* and *Geijera parviflora* community in the Castlereagh-Barwon province.

#### 3.3.2 Shrublands

#### Tall Acacia Shrublands

#### Acacia loderi (nelia) shrublands

This community exists on sandy calcareous red earths and sandy accumulations on broad plains of solonised brown soils in the west of the region. Associated trees include *Acacia aneura* in the north and *Casuarina cristata* in the south. Shrubs include *Maireana sedifolia* (pearl bluebush), *Templetonia egena* (desert broombush), *Eremophila sturtii* and *Senna* form taxon '*filifolia*' (punty bush).

#### Saltbush Shrublands

This community is widely distributed across western New South Wales as forblands, open chenopod shrublands, chenopod shrublands and sparse shrublands. Common shrubs include *Nitraria billardierei*, *Maireana pyramidata* (black bluebush), *Atriplex vesicaria* (bladder

saltbush), Atriplex nummularia, Enchylaena tomentosa, and Chenopodium nitrariaceum. Groundcover species include Sclerolaena diacantha, Sclerolaena obliquicuspis, Austrostipa spp., Calotis erinacea (tangled burr-daisy), Atriplex vesicaria, Atriplex leptocarpa (slender-fruited saltbush), and Atriplex lindleyi (eastern flat-top saltbush), Disphyma crassifolium ssp. clavellatum (pigface), Medicago minima (medic) and Sonchus oleraceus (common sowthistle).

#### Atriplex vesicaria (bladder saltbush) shrublands

Within the DRP this community occurs on alluvial plains with grey and brown clays and shallow-surfaced red-brown earths. It is often a treeless community, or has scattered *Eucalyptus largiflorens* or *Acacia pendula*, and occurs interspersed with wetland communities, watercourses and sand ridges. Associated chenopods can include *Atriplex nummularia*, *Maireana pyramidata*, *Maireana aphylla* (cottonbush), and occasionally *Nitraria billardieri*. Grasses and forbs grow between the shrubs.

#### Maireana pyramidata (black bluebush) - Maireana sedifolia (pearl bluebush) shrublands

This bluebush community exists on solinized brown soils on plains and dunefields in the DRP, with composition ranging from monospecific stands of either species to a mixed community. It often intergrades into the *Atriplex vesicaria* community. Grasses and forbs grow between the shrubs. These saltbush shrublands become more common in the south-west of the bioregion, occurring extensively across the southern Wilcannia Plains and the Menindee provinces.

#### 3.3.3 Grassland and wetland communities

#### Astrebla spp. (Mitchell grass) perennial grasslands

This community is common in the northern part of the bioregion, occurring on grey clay soils of the floodplains and is usually treeless. Other grass species found with the *Astrebla* spp. are *Eragrostis setifolia* (neverfail) and *Dichanthium sericeum* (Queensland bluegrass), as well as many annuals such as *Iseilema* spp. (Flinders grass) and *Dactyloctenium radulans* (button grass) after wet seasons. Pastoral landuses such as grazing of stock has significantly altered this community (Fisher 1999).

*Eriochloa australiensis* (Australian cupgrass) and *Eriochloa crebra* (tall cupgrass) are often co-dominant in *Astrebla lappacea* (curly Mitchell grass) closed grasslands in the Bogan-Macquarie province. These communities also have a number of common forbs including *Boerhavia dominii* (tarvine), *Hibiscus trionum* (bladder ketmia), *Cullen tenax* (emu foot), and *Brachyscome heterodonta* (lobed-seed daisy) (Lewer, S., DLWC, pers. com. Dec. 2001).

Astrebla lappacea occurs on upper floodplains with Atriplex nummularia and occasional Atalaya hemiglauca, Eucalyptus coolabah and Geijera parviflora in Bogan-Macquarie and Castlereagh-Barwon provinces. In the Culgoa-Bokhara province Muehlenbeckia florulenta and Acacia cambagei can be found in Astrebla grasslands, especially towards the west.

#### Triodia mitchellii var. breviloba (buck spinifex) grasslands

This spinifex community is restricted to the deep sands of the sandplains in the north of the region, often mixing with the *Eucalyptus melanophloia* community. Common shrubs include *Grevillea juncifolia*, *Grevillea albiflora* (white spider-flower), *Acacia murrayana* (sandplain wattle) and *Acacia johnsonii* (gereera wattle).

# Austrostipa aristiglumis (plains grass) grasslands

Grey and brown clays of floodplains of major rivers support this community. Associated species include other grasses, perennial forbs and, following winter rains, annual grasses and forbs.

#### Austrostipa spp. (variable speargrasses) and Enneapogon spp. (bottle washers) grassland

This grassland community also often forms the groundcover of the *Casuarina cristata* - *Alectryon oleifolius* and *Acacia loderi* shrubland communities. It is found on solonized brown soils, calcareous red earths and desert loams and occurs with other grasses, chenopods, perennial forbs, and after winter rains, annual forbs. The dominance of *Austrostipa variabilis* is favoured by winter rains and *Enneapogon* spp. by summer rains.

#### **Floodplain communities**

A sparse to open chenopod shrubland and open grassland is found on the floodplains, playas and basins within the northern floodplains region. The height of this community ranges from 0.5 to three metres and cover from five to 50%. Most common shrubs are *Muehlenbeckia florulenta*, *Chenopodium auricomum* (golden goosefoot), and occasionally regeneration of *Eucalyptus camaldulensis*. Ground cover species include *Agrostis avenacea* (blown grass), *Eragrostis setifolia*, *Eleocharis pallens* (pale spike-rush), *Pycnosorus chrysanthus* (golden billy-buttons), *Atriplex pseudocampanulata* (mealy saltbush) and *Pimelea simplex* (desert riceflower).

*Muehlenbeckia florulenta* and *Chenopodium nitrariaceum* can form distinct communities although their boundaries can be indistinct depending on the degree, frequency and reliability of flooding.

The *Muehlenbeckia florulenta* community occurs on alluvial areas with cracking grey soils and periodic flooding. It can be a treeless community, or have scattered *Eucalyptus largiflorens, Eucalyptus camaldulensis, Eucalyptus coolabah* or *Acacia stenophylla*. Associated shrub species include *Eragrostis australasica, Leptochloa digitata* (umbrella canegrass), *Chenopodium nitrariaceum* and *Typha* spp. (cumbungi). After floodwaters recede, a pasture of *Marsilea drummondii, Eleocharis* spp. (spike-rushes) and *Eragrostis setifolia* (neverfail) often grows between shrubs.

Muehlenbeckia florulenta grows on the beds of the large overflow lakes and basins of the Menindee province, fringed by Eucalyptus largiflorens, Maireana pyramidata and Zygochloa paradoxa (sandhill canegrass) and sparse Casuarina cristata and acacias on the lunettes.

The *Chenopodium nitrariaceum* community is found on the grey clay soils of the beds of periodically flooded lakes and flooded alluvial sites along major rivers. Trees are usually absent and complementary shrub species include *Eragrostis australasica*, *Leptochloa digitata* and *Muehlenbeckia florulenta*. Pastures similar to those found in the *Muehlenbeckia florulenta* communities occur after flooding.

*Eragrostis australasica* (cane grass) and *Leptochloa digitata* (umbrella canegrass) community *Eragrostis australasica* (cane grass) swamps occur in pans in sand dune country and on lakebeds with compact clay soils that are subject to periodic inundation. Few species are associated with this community except for scattered *Eremophila bignoniiflora*.

75

# Swamp or marsh communities

These communities occur on sites with permanent, or effectively permanent, still or slowmoving shallow water. Vegetation is commonly composed of *Phragmites australis* (common reed), *Typha* spp. and other aquatic species, with or without emergent *Eucalyptus largiflorens*, *Eucalyptus camaldulensis* and *Eucalyptus coolabah*.

#### 3.3.4 Plant communities of major DRP wetlands

Mapping and survey of plant communities in some of the major wetlands within the DRP indicates that there are distinct differences between them. These distinctive features suggest that each of the wetlands is significant in its own right, as well as being critical in the interconnecting, but diminishing, network of wetland habitats which support waterbird movements. The wetlands of the DRP are dynamic and strongly influenced by the irregular and uneven distribution of rain events and rainfall intensity in their catchments. They are adapted to this variability, with the relative proportions of particular wetland vegetation associations varying in relation to the prevailing climatic conditions.

The frequency and duration of flood events mostly determine the distribution, composition and structure of wetland plant communities. The regulation of river flows has changed the dynamic nature of this system, stabilising and enlarging the area of the drier plant communities while reducing the core wetlands and causing long term community changes through the loss of conditions suitable for the recruitment of some tree species (Kingsford & Thomas 1995). Table 3.2 below gives a brief summary of the dominant plant communities within the major wetlands of the DRP.

Plant community	Dominant species	Major wetlands of DRP	Area within each major wetland (ha)
Forests and	Eucalyptus populnea subsp. bimbil woodlands	Macquarie Marshes	10 023
woodlands	Eucalyptus largiflorens woodlands	Macquarie Marshes	15 800
	Eucalyptus coolabah woodlands	Macquarie Marshes	8 040
		Gwydir Wetlands	50 000
		Gingham Wetlands	150 000*
	Eucalyptus coolabah – Eucalyptus camaldulensis woodlands	Gingham Wetlands	2 000
	Eucalyptus camaldulensis woodlands	Macquarie Marshes	39 500
		Narran Lakes	nd
	Eucalyptus camaldulensis – Eucalyptus coolabah – Eucalyptus largiflorens – Acacia stenophylla woodlands	Narran Lakes	nd
	Casuarina cristata woodlands	Gingham Wetlands	
Shrublands	Acacia pendula shrublands	Macquarie Marshes	8 600
	Acacia stenophylla shrublands	Macquarie Marshes	3 270
	Acacia stenophylla and Muehlenbeckia florulenta shrublands	Gingham Wetlands	42 000*
	Muehlenbeckia florulenta shrublands	Macquarie Marshes	2 840
		Narran Lakes	nd
Grasslands	Phragmites australis and Typha spp. Reed beds	Macquarie Marshes	nd
and reedlands	Marsh club-rush Bulboschoenus fluviatilis, Eleocharis plana, Paspalum distichum and Juncus aridicola communities	Gwydir Wetlands	10 000
	Paspalum distichum and Eleocharis spp. communities	Gingham Wetlands	13 500*
	Grasslands	Macquarie Marshes	108 000

#### Table 3.2Dominant plant communities of major wetlands of the DRP

\* estimated area prior to construction of Copeton Dam on the Gwydir River nd = no data

#### **Macquarie Marshes**

The plant communities of the Macquarie Marshes include 108 000 ha of grassland, 10 023 ha of *Eucalyptus populnea subsp. bimbil* woodland, 8 600 ha of *Acacia pendula*, 2 840 ha of *Muehlenbeckia florulenta*, 15 800 ha of *Eucalyptus largiflorens*, 8 040ha of *Eucalyptus coolabah*, 3 270ha of *Acacia stenophylla* and 39 500 ha of *Eucalyptus camaldulensis* forest (Bray 1994b). Slow flowing channels have *Vallisneria gigantea* (ribbon reed), *Potamogeton crispus* (curly pondweed), *Azolla filiculoides* (red azolla), duckweeds, rushes and *Paspalum distichum* (water couch). *Typha* sp. occurs in the more permanently wet channels within reed beds. The Macquarie Marshes contain the most northern occurrence of extensive reed beds of *Phragmites australis* (Wolfgang 1998).

In the Macquarie Marshes, tree health has been affected by variation in flood regimes, raised water tables and salinisation, herbicide spray drift, tree senescence, fire damage, pathogens and insects. The area of wetland vegetation in the Marshes has declined as a result of river regulation which has reduced the frequency of large and medium flows. This has, in turn, led to a change to a vegetation association more suited to a drier environment. Reed beds were formerly dominant in south marsh, but this area has recently been colonised by chenopods (*Atriplex* and *Sclerolaena* spp.). Weeds are also prevalent. Large areas have been cleared for farming, with the area of *Eucalyptus camaldulensis* in the southern marshes having been reduced from an estimated 1 406 ha in 1931 to 636 ha in 1981 (Wolfgang 1998).

# Lower Gwydir Wetlands

The Lower Gwydir supports about 24 000 ha of semi-permanent wetland and floodplain plant communities, including 7 500 ha of *Paspalum distichum* and *Juncus aridicola* (tussock rush) and a 700 ha stand of *Bolboschoenus fluviatilis* (marsh club-rush), the largest area of *Bolboschoenus fluviatilis* known in New South Wales. One third of this area (2 500 ha) in the west is highly degraded. Intermittent wetland areas of the lower Gywdir wetlands include 4 000ha of lignum (*Muehlenbeckia florulenta*) and river coobah (*Acacia stenophylla*). Approximately 4 880ha of coolibah (*Eucalyptus coolabah*) occurs on the floodplain of the lower Gywdir Wetland. Other significant plant species in this wetland include *Eleocharis plana* (ribbed spike-rush), *Eleocharis sphacelata* (tall spike-rush), *Juncus aridicola* (tussock rush) and *Typha* spp. (cumbungi) (Johnson 2001; Ramsar 1999).

The main wetland area contains stands of dead *Eucalyptus coolabah* killed by prolonged inundation from the 1955 and 1970 floods and the release of water from Copeton Dam for spillway modifications in the 1970s. The dominant species in the seven distinct landform types within the wetland are shown on Figure 3.12 and listed in Table 3.3 (Keyte 1994).

	1	Floodplain	C			1	1
		Bimble Box		Lignum	River C	ooba Water Couch	
oil Type:	Yellow Solodic /Brown Clays	Brown Clays/ Grey Clays	Grey Clays	Sands	Grey Clays	Grey Clays	Grey Clays /Black Earths
Vegetation: Trees & Shrubs	E. populnea Casuarina cristata	Acacia. pendula A. farnesiana.	E. coolabah Muehlenbeckia florulenta	E. chloroclada	A. stenophylla Muehlenbeckia florulenta		
Ground Stratum	Chloris truncata Enteropogan acicularis	Enteropogan acicularis	Paspalidium jubiflorum	Cynodon dactylon	Phyla nodiflora Paspalidium jubiflorum	Paspalum distichum Phyla nodiflora	Bolboschoenus fluviatilis P. distichum Phyla nodiflora
looding legime:	Very Rarely - Rainfall	Very Rarely	Occasionally 1 in 7-10 years	Occasionally	<b>Major Flood</b> 1 in 7-10 years	Fairly Regularly 1 in 2 years	Frequently > once a year

Figure 3.12 Profile of land units within the Lower Gwydir Wetlands

(Keyte 1994)

 Table 3.3
 Dominant plant species in the Lower Gwydir Watercourse

Land unit	Common name	Species name	Nature of species
Ridge	windmill grass	Chloris truncata	1
	curly windmill grass	Enteropogon acicularis	1
High floodplain	mimosa bush	Acacia farnesiana	2
	native millet	Panicum decompositum	1
	curly windmill grass	Enteropogon acicularis	1
Floodplain	warrego summer grass	Paspalidium jubiflorum	1
	nutgrass	Cyperus victoriensis	1
	ribbed spike-rush	Eleocharis plana	1
	soft roly poly	Salsola tragus	2
Flood channel	river cooba	Acacia stenophylla	1
	lignum	Muehlenbeckia florulenta	1
	water couch	Paspalum distichum	1
	lippia	Phyla canescens	2
Watercourse	tussock rush	Juncus aridicola	1
	water couch	Paspalum distichum	1
	soft roly poly	Salsola tragus	2,3
	black roly poly	Sclerolaena muricata	2,3
	black thistle	Cirsium vulgare	2,3
	nardoo	Marsilea drummondii	1
	lippia	Phyla canescens	2
	Bathurst burr	Xanthium spinosum	2,3
Core wetland	water couch	Paspalum distichum	1
	sag	Bolboschoenus fluviatilis	1
	black thistle	Cirsium vulgare	2,3
	wild lettuce	Lactuca saligna	3
	Bathurst burr	Xanthium spinosum	2,3

#### Key

- 1 natural wetland species
- 2 invasive species3 terrestrial species
- 5 terresultar species

# **Gingham Wetlands**

The plant communities of the Gingham Wetland prior to the construction of Copeton Dam have been mapped using historical photos (McCosker & Duggin 1993). The communities and the area they covered were:

- about 2 000 ha of mixed *Eucalyptus coolabah* and *Eucalyptus camaldulensis* forests and woodlands at the head of the watercourse near the Gwydir Raft. Much of this forest only became established in the 1950s as the raft progressed and caused more extensive flooding in the area;
- 13 500 ha of semi-permanent swamps and low wetland areas with *Paspalum distichum* and *Eleocharis* spp. which only dried out in exceptionally dry years; this area included several open water bodies;
- 42 000 ha of semi-permanent core wetlands that are surrounded by *Acacia stenophylla* and *Muehlenbeckia florulenta*, critical habitat for waterbirds; and
- 150 000 ha of open *Eucalyptus coolabah* woodlands which was only inundated during major floods.

By 1993 about 1 000 ha of healthy *Eleocharis spp.* and *Paspalum paspalodes* (water couch) remained, and a further 7 000 ha still supported these plant species but insufficient flooding resulted in the loss of wetland vigour and weed invasion. The remaining 5 500 ha of former core wetland has lost almost all aquatic and semi-aquatic vegetation (McCosker & Duggin 1993). *Phyla canescens* and terrestrial weeds such as *Silybum marianum* and *Xanthium spinosum* (Bathurst burr) occur extensively over this land. Little, if any, of the *Acacia stenophylla* and *Muehlenbeckia florulenta* remained in a healthy state, having not been flooded between 1984 and 1996. *Muehlenbeckia florulenta* bushes were reduced to clumps 30 cm high while the *Acacia stenophylla* showed signs of extreme stress. Some areas of dead *Eucalyptus coolabah* may have resulted from prolonged inundation during the 1950s. *Casuarina cristata* and *Eucalyptus coolabah* are also present in the western part of the watercourse. Remnant lines of *Casuarina cristata* and numerous rotting *Casuarina cristata* logs suggest these trees were once much more abundant (McCosker & Duggin 1993).

#### Narran Lakes

There are six dominant vegetation communities in the Narran Lake Nature Reserve in addition to the wetland associations. These are: chenopod low open shrublands; ephemeral herbs; mixed low woodlands; riparian low open forest; and spinifex grassland. Other associations are found outside the Reserve, in other parts of the Lakes system. Extensive areas of river red gum with lignum occur to the south of the reserve and a large area of river red gum occurs to the north-east of Clear Lake. The most detailed mapping of plant communities has been done within the Nature Reserve.

The wetland communities within Narran Lakes Nature Reserve are:

- sedges, grasses and ephemeral herbs on the playa lakes and the main lake beds after floodwaters recede;
- *Muehlenbeckia florulenta* in dense shrublands in extensive areas in and around Clear Lake and Back Lake;

#### 01/10/02

- Phragmites australis in small patches amongst the Muehlenbeckia florulenta;
- Eucalyptus camaldulensis, Eucalyptus coolabah, Eucalyptus largiflorens and Acacia stenophylla association fringing the Narran River and wetland channels with Muehlenbeckia florulenta, Myoporum sp., Alstonia constricta, Acacia brachystachya (umbrella mulga) Paspalidium jubiflorum; and
- aquatic plants such as *Azolla filiculoides* following the inundation of wetland areas (NPWS 2000a).

The sandy lakeshore and dune areas are generally treeless as a result of past grazing. Areas with minimal erosion support a scattered cover of *Chloris truncata* (windmill grass), *Eragrostis eriopoda*, *Eragrostis dielsii* (mallee lovegrass) and chenopods such as *Sclerolaena* spp.

# 3.4 CONSERVATION STATUS OF VEGETATION COMMUNITIES IN THE DRP

Three plant communities found in the bioregion have been listed as Endangered Ecological Communities in New South Wales under Schedule 1 of the *Threatened Species Conservation* Act (TSC Act) 1995 (New South Wales NPWS 2001a). These are: the Corymbia tessellaris (carbeen) open forest community; the Acacia loderi shrublands; and, the artesian springs ecological community. Two additional communities occurring in the DRP listed as endangered under the federal Environment Protection and Biodiversity Conservation (EPBC) Act, 1999 are: Acacia harpophylla (brigalow) (dominant and co-dominant) (this also has a preliminary determination under the TSC Act); and, the community of native species dependant on natural discharges of groundwater from the Great Artesian Basin.

Benson (1989) considers *Acacia pendula* woodland with an *Atriplex nummularia* understorey to be a very poorly conserved and endangered by clearing but it has not been listed under the *TSC Act* nor the *EPBC Act*.

Several communities in the Narran Lakes area are considered to be endangered, poorly conserved or of conservation interest (Benson 1989; Ramsar 2000). These are:

- *Muehlenbeckia florulenta* shrublands, with one of the largest and healthiest expanses of this community in New South Wales occurring at Narran Lakes;
- Eucalyptus melanophloia, Brachychiton populneus subsp. trilobus (kurrajong), Geijera parviflora and Grevillea striata (beefwood) woodland on sandy ridge country;
- *Triodia mitchelli* (spinifex) and *Acacia murrayana* (sandplain wattle), which are restricted to deep sandy soils;
- Atriplex nummularia shrubland;
- Eucalyptus populnea subsp. bimbil woodland;
- Grevillea striata and Acacia aneura shrubland;
- Eremophila maculata (native fuchsia) shrubland;
- Acacia cambagei;
- Phragmites australis sedgeland;
- Eucalyptus camaldulensis woodlands and open forests;
- Eucalyptus melanophloia woodland; and
- Acacia excelsa (ironwood) and Callitris glaucophylla shrubland.

#### 3.4.1 Corymbia tessellaris (carbeen) open forest

*Corymbia tessellaris* open forest is listed as an endangered ecological community under the *TSC Act*. This community occurs on siliceous sands, earthy sands and clayey sands on the riverine plains of the Meehi, Gwydir, Macintyre and Barwon Rivers in the DRP and Brigalow Belt South bioregions. It was originally an open forest but is now more likely to be found as woodland or remnant trees. In addition to *Corymbia tessellaris, Callitris glaucophylla, Corymbia dolichocarpa, Eucalyptus populnea subsp. bimbil, Eucalyptus camaldulensis, Casuarina cristata* and *Allocasuarina leuhmannii* are characteristic tree species. Other plant species characterising the community are:

Abutilon oxycarpum	Acacia excelsa
Acacia salicina	Alectryon oleifolius
Alstonia constricta	Aristida calycina
Atalaya hemiglauca	Austrostipa scabra ssp. scabra
Capparis mitchellii	Chloris truncata
Crinum flaccidum	Cymbidium canaliculatum
Einadia nutans	Eremophila mitchellii
Geijera parviflora	Panicum decompositum
Petalostigma pubescens	Rhagodia spinescens
Sclerolaena birchii	

The complete plant species list is larger than this but many species may be only present at one or two sites or have a very low abundance. The species composition of a site will be influenced by the size of the site and its recent disturbance history (NPWS 2001a).

This community has been extensively cleared for grazing and cropping and is further threatened by clearing for agriculture, grazing, inappropriate fire management, land grooming for irrigation and weed invasion. The remaining stands are typically fragmented and isolated (NPWS 2001a).

### 3.4.2 Acacia loderi (nelia) shrublands

Acacia loderi shrublands are listed as an endangered ecological community under the TSC Act. The Acacia loderi shrublands are found in south western New South Wales, from Hillston to White Cliffs with large stands between Broken Hill, Ivanhoe and Wilcannia. Isolated stands are found in other areas. These shrublands grow on the solonised brown and duplex soils on level to undulating plains or on calcareous red earths. Most remnants are on pastoral lands but there are also some in Kinchega and Mungo National Parks (NPWS 2001a).

Acacia loderi is the dominant species and occurs with Acacia aneura, Acacia oswaldii, Callitris gracilis, Casuarina pauper and Flindersia maculosa. The mistletoes Amyema quandang and Lysiana exocarpi frequently infest A. loderi.

#### Understorey species include:

Aristida contorta	Atriplex spp.
Atriplex angulata	Atriplex holocarpa
Atriplex stipitata	Brachyscome spp.
Dissocarpus paradoxus	Dodonaea viscosa
Enchylaena tomentosa	Enneapogon avenaceus
Eremophila maculata	Eremophila sturtii
Grevillea huegelii	Haloragis glauca forma glauca
Ixiolaena tomentosa	Lotus cruentus
Lycium australe	Maireana georgei
Maireana pyramidata	Maireana sclerolaenoides
Maireana sedifolia	Myoporum deserti
Pimelea microcephala	Plantago drummondii
Ptilotus atriplicifolius	Pycnosorus pleiocephalus
Rhodanthe floribunda	Sauropus trachyspermus
Sida fibulifera	Sclerolaena spp.
Sclerolaena divaricata	Sclerolaena obliquicuspis
Sclerolaena patenticuspis	Senna artemisioides
Austrostipa spp.	Swainsona formosa
Templetonia egena	Tetragonia tetragonioides
Teucrium racemosum	Zygophyllum simile

#### 3.4.3 Artesian springs ecological community

The artesian springs ecological community is listed as an endangered ecological community under the *TSC Act*. This community is restricted in New South Wales to artesian springs at the southern and western margins of the Great Artesian Basin (GAB) in the north-west of the state, in the Mulga Lands, DRP and Cobar Peneplain bioregions. The Artesian Springs Ecological Community varies between springs, as they differ in shape, water flow, topographic position and geographic location (NPWS 2001a). Typical plant species may include:

Abutilon otocarpum Alternanthera denticulata Atriplex spp. Calandrinia ptychosperma Centipeda thespidioides Chenopodium cristatum Chloris pectinata Cyperus iria Cyperus squarrosus Diplachne fusca Einadia nutans subsp. nutans Eremophila deserti Geijera parviflora Oxalis spp. Sclerostegia spp. Stemodia florulenta Eremophila sturtii

Acacia victoriae Alternanthera angustifolia Boerhavia coccinea Centipeda minima Chamaesyce drummondii Chenopodium melanocarpum Cyperus bulbosus Cyperus laevigatus Dactyloctenium radulans Dodonaea viscosa subsp. angustissima Eragrostis spp. Eucalyptus largiflorens Marsilea spp. Portulaca oleracea Sporobolus caroli Trianthema triquetra Eucalyptus populnea subsp. bimbil

#### Darling Riverine Plains Bioregion Background Report

#### 01/10/02

Glinus lotoides Pimelea microcephala subsp. microcephala Solanum esuriale Swainsona spp. Myoporum montanum Sclerolaena spp. Sporobolus mitchellii

Mounds of salt and sediment resulting from the evaporation of artesian water as it emerges through rock, are the features on which this community depends. The community often supports unique aquatic invertebrate and vertebrate fauna, including freshwater snail and fish species that may occur at one spring only. Threats include trampling and grazing by stock and feral animals, and the alteration of flow or unsustainable extraction of artesian water leading to reduce flows at mound springs. Some mound springs have dried in the past 100 years, probably causing the extinction of undescribed aquatic invertebrates (NPWS 2001a).

# 3.4.4 The community of native species dependent on natural discharge of groundwater from the Great Artesian Basin.

The community of native species dependent on natural discharge of groundwater from the Great Artesian Basin is listed as a threatened ecological community on the *EPBC Act*. This community includes natural surface discharge points within the GAB discharge area of aquifers in the Triassic, Jurassic and Cretaceous sedimentary sequence. The native species in this community depend on the discharge of groundwater for their existence and include some wide-ranging species as well as locally endemic species (restricted to one or more GAB spring). Examples of these species include:

Jardinella sp. (endemic snail)	Schoenoplectus pungens (flora)		
Utricularia sp. (aquatic forb)	Cyperus gymnocaulos (flora)		
Cyperus laevigatus (flora)	Eriocaulon carsonii (aquatic herb –		
Eucalyptus camaldulensis (flora)	endemic to mound springs of Peery Lake)		
Myoporum desertii (flora)	Heliotropium curassavicum (flora)		
Chlamydogobius sp. (fish)	Sclerostegia sp. (flora)		

This community has become threatened through excessive extraction of groundwater from the GAB, leading to the extinction of some springs and a reduction in flow at remaining springs. Other threats include grazing and trampling by livestock and feral animals, mechanical modification such as dam construction and the introduction of exotic pasture species (Environment Australia 2001b).

#### 3.4.5 Acacia harpophylla (brigalow dominant or co-dominant)

The Acacia harpophylla community is listed as threatened under the EPBC Act and a preliminary determination has been made to list this community as an endangered ecological community under the TSC Act. It has suffered a severe decline in extent since clearance of land for agriculture. Less than 10% of its original extent remains (Environment Australia 2001a). Within NSW there are several species associations. These are Acacia harpophylla with Casuarina cristata (belah) and Geijera parviflora (wilga) or yellow wood, with wilga, with vine thickets of ooline or mixed species or softwoods, with Eucalyptus populnea subsp. bimbil (bimble box) and Eucalyptus pilligaensis (Pilliga box), with Eucalyptus coolabah (coolibah), with gidgee and other acacias and occur as regenerated brigalow (Pulsford 1984).

# 3.5 SUMMARY AND PROPOSED FURTHER WORK

# 3.5.1 Summary

The vegetation of the DRP has been described in a variety of ways and at several levels of detail. There have been some attempts to describe the pre-European vegetation at both a landscape level and for smaller portions of the bioregion. However, detailed survey and mapping has been very limited. Broadscale mapping has mostly been from aerial photo analysis, which is limited to a crude structural analysis and naming of the dominant tree species, but this has not been extensively ground truthed. There has also been variation in the scale of vegetation mapping between the east and the western portions of the bioregion with smaller quadrat sizes being used in the east.

In broad terms the original vegetation of the DRP is thought to have been open woodland on alluvial fans and riverine corridors. The height and density of the overstorey decreased from east to west and the grassy ground cover was dominated by Mitchell grasses (Astrebla species). Since European settlement the proportion of grassland has increased and is dominated by introduced species. Description of the pre-European vegetation is of most value in determining the rate and extent of change that may have occurred as a result of European settlement of the bioregion. The 1750 mapping by Carnahan (1976) indicates that the lower reaches of the Darling floodplains within the bioregion were Astrebla grasslands. This region then suffered from a period of extreme conditions as a result of drought in association with rabbit infestation and sheep grazing resulting in almost total denudation of the landscape. This area has now recovered and is dominated by black bluebush communities. Carnahan's mapping indicates that there has been a change in the dominant plant community after the recovery of the landscape or that the area is at a seral stage in the re-establishment of the vegetation. Any attempts to map pre-European vegetation based on existing remnants should consider these possibilities and ensure that detailed analyses of historical documents are also incorporated.

The existing broad vegetation communities within the DRP have been defined by several authors. These descriptions show a high degree of consistency and fifteen communities can be described. These include seven forest/woodland communities, tall Acacia shrublands, saltbush shrublands, grasslands with varying dominant genera (*Astrebla, Triodia* or *Austrostipa*) and wetland, swamp and marsh communities. While these community definitions are not based on systematic floristic surveys and could be considered subjective, their consistency indicates that they provide a sound broad definition of the plant communities of the bioregion. The fundamental importance of riverine and alluvial landforms is clearly demonstrated by the dominance of water tolerant communities.

Variation within these broad plant communities has not been mapped across the bioregion but the mapping of land units by Walker (1991) in the Western Region and the relationship between topographic variation and vegetation associations indicated by Morgan and Terrey (1990) for all provinces provide an indication and could be analysed further. The more detailed vegetation descriptions for small areas within the bioregion could be used to verify these descriptions.

Of the plant communities occurring within the DRP, the *Corymbia tessellaris* open forest, *Acacia loderi* shrublands, and the Artesian Springs community are listed under the *TSC Act*. In addition, the Brigalow communities and community of native species dependent on natural

discharge of groundwater from the Great Artesian Basin have been listed under the *EPBC Act.* The Brigalow community has also been given a preliminary determination by the NSW Scientific Committee for listing under the *TSC Act.* There are other communities considered to be endangered, poorly conserved or of conservation interest but they have not yet been nominated for listing under the *TSC Act.* There has been no analysis of declining plant communities that may require monitoring and assessment.

# 3.5.2 Proposed further work

Further work required related to vegetation in the DRP includes the following:

- mapping of the defined broadscale plant communities across the whole bioregion in NSW;
- determination and mapping of '1750' pre-European vegetation across the whole bioregion in NSW using indicators from extant vegetation and abiotic factors and validation from historical descriptions;
- integration of other vegetation descriptions and mapping that covers portions of the DRP in more detail with the broad descriptions;
- development of a systematic sampling regime to build on the existing vegetation data and definition in more detail of the variation within the broad communities;
- development of profiles and descriptions of plant communities present in the DRP;
- review of the conservation status of defined plant communities and, if considered to be under threat, preparation of nominations for listing under the *TSC Act*. This review will include assessing changes in extent of each vegetation community since European settlement and determining declining and threatened plant communities;
- assessment of the response of the defined vegetation communities to disturbance and threats present in the DRP;
- identification of threats to plant communities and preparation of nominations for listing of key threatening processes under the *TSC Act*; and
- assessment of the spatial configuration of remnants within the landscape.

# 4 FLORA

# 4.1 AVAILABLE INFORMATION

#### 4.1.1 Sources of data

Plant species records from the DRP have been extracted from the databases of the Royal Botanic Gardens (NSW), National Herbarium, NPWS Wildlife Atlas and other vegetation surveys within the DRP. Other herbaria may also have plant records from the DRP but this information will be obtained as part of the DRP vegetation mapping, biodiversity survey and conservation assessment projects.

Threatened species under the *TSC Act*, Schedule 13 species listed under the *National Parks* and *Wildlife Act*, 1974 (NSW), and ROTAP (Rare and Threatened Australian Plants) species were taken from the complete list. The provenance, distribution of the remaining plant species and most recent common names were determined from Harden (1990-94) and exotic species were then removed from this list and placed in a separate database. Records of questionable accuracy or those species not described by Harden were further investigated using the Royal Botanic Gardens Plants of NSW Database. Distribution and current common names were checked. Species still considered or a questionable reliability were deleted from the list. Separate lists of historical records (pre-1970) and extinct flora were also created.

#### Systematic surveys

Only a limited number of systematic floristic surveys have been conducted in the DRP and these are listed in Table 4.1 Not all of these surveys have full floristic sampling or precise location information (such as AMG reference) and some of the studies included sites from outside the DRP.

Dataset author & date	Site selection	Survey methods	No. sites	Survey period	Full floristic
Natural Vegetation of the Southern Wheatbelt (Sivertsen & Metcalfe 1995)	Stratified - based on API, replications within each veg type, no private land		530	Oct 1991-Feb 1992	Yes
Vegetation of Wombeira Land System (Dick 1993)	Stratified - based on API, 3 replications within each veg type		65	30/10/90 – 10/11/90	Yes
	Sites stratified on vegetation types	20x20m, cover/abundance, geomorphology, veg structure	152	20/2/99 - 8/5/99 & 12/7/99 - 10/8/99	Yes
Natural Resources Study – Murray-Darling action plan (Centre of Environmental Management 1998)	Sites geographically spread	30 x 30m, cover/abundance, geomorphology, veg structure		2/9/96 - 31/1/97	Yes
Vegetation survey of riparian zones within the Namoi River catchment, north-west New South Wales (Beckers 1996)			3	03/10/95 - 16/05/96	
Macquarie Marshes Vegetation Mapping (Wilson 1992)		20 x 20m, cover/abundance	251	01/04/92 - 30/10/92 -	
Vegetation Mapping of the Lower Macquarie Floodplain (Steenbeeke 1996)	Sites selected randomly	20 x 20m, cover / abundance, geomorphology	90	9/96 — 11/96	Yes

Table 4.1	Summary of floristic surveys conducted within the DRP
-----------	---

The survey by Dick (1993) of the vegetation of the Wombeira land system on the floodplains of the Culgoa, Birrie and Narran Rivers in northern NSW is one of the more intensive surveys undertaken to date in the DRP. This was a quadrat-based survey with structural and floristic data collected from sixty-five sites.

#### 4.1.2 Plant species diversity of the DRP

A total of 1 129 plant taxa (species, subspecies and varieties) have been recorded from the DRP. Native species are listed in Appendix C and the 229 exotic plant species are listed Appendix D.

Plant species records in the Wildlife Atlas are unevenly distributed across the bioregion (Map 26) (NPWS 1999c). On a coarse scale (1:100 000 mapsheets), much of the eastern section of the DRP has a relatively moderate number of records (101-1000) compared with other regions in NSW. The southern portion of the arm of the DRP along the Darling River has few records. The mapsheet of the Culgoa floodplain contains the greatest number of records in the DRP.

The survey by Dick (1993) recorded 175 plant species, with the species richness per 20x40 m quadrat ranging from an average of 25.3 species on parts of the floodplain without channels to 20 species in the channels and 19 species on slight rises. With the inclusion of previous records a total of 230 species is known from the Wombeira landsystem (Dick 1993). The families Asteraceae, Chenopodiaceae and Poaceae contributed the largest number of species in this survey. Introduced species were uncommon with only 17 species recorded from 32% of quadrats.

# 4.2 SPECIES OF CONSERVATION CONCERN

# 4.2.1 Threatened and ROTAP species

Nineteen threatened species (listed in the schedules of the *TSC Act*) have been recorded in the DRP, nine of which are endangered (E1) and ten are considered vulnerable (V) (Table 4.2). Nine of these species are also listed as threatened on the *EPBC Act*. The majority of threatened species records are from the Menindee area with the remainder scattered throughout the bioregion (Map 27). Twenty species are also included on the ROTAP list (Briggs and Leigh 1996, Table 4.2) and four are protected by the *National Parks and Wildlife Act 1974* (Table 4.2).

Listed endangered species recorded from the Culgoa River floodplain are *Capparis* loranthifolia var. loranthifolia (narrow-leaf bumble), and Euphorbia sarcostemmoides (climbing caustic). Regionally rare species occurring on the floodplain include Aristida longicollis (bull wiregrass), Acacia coriacea (wirewood), Pluchea dentex (bowl daisy), Phyllanthus carpentariae (hairy spurge) and Pimelea penicillaris (sandplain riceflower) (Environment Australia 2001d). Goodenia macbarronii has been located recently in the Narran Lakes Nature Reserve (Hunter 1999).

Family	Scientific name	Common name	Legal Status <sup>1</sup>	Number of records	Dataset <sup>2</sup>
Brassicaceae	Lepidium monoplocoides	Winged Peppercress	*E (3ECi)	5	WLA (1), RBG (1), NH (1), NLNRVS(2)
Capparaceae	Capparis Ioranthifolia var Ioranthifolia		E	6	WLA (4), RBG (1), NH (1)
Fabaceae (Faboideae)	Desmodium campylocaulon	Creeping Tick-trefoil	E	14	WLA (1), NH (1), Moree(12)
Fabaceae (Faboideae)	Indigofera leucotricha		E	16	WLA (1), RBG (6), NH (9)
Convolvulaceae	Ipomoea diamantinensis		E	7	WLA (2), RBG (2), NH (3)
Euphorbiaceae	Phyllanthus maderaspatensis		E	22	WLA (1), NH (3), Moree(18)
Thymelaeaceae	Pimelea elongata		E	10	WLA (1), RBG (4), NH (5)
Malvaceae	Sida rohlenae		E	9	WLA (3), RBG (2), NH (3), Namoi(1)
Fabaceae (Faboideae)	Swainsona adenophylla		E	2	WLA (1), NH (1)
Solanaceae	Solanum karsense		*V (3VCa)	58	WLA (29), RBG (14), NH (15)
Surianaceae	Cadellia pentastylis		*V (3RCa)	2	WLA (1), NH (1)
Fabaceae (Faboideae)	Swainsona pyrophila		*V (3RCa)	118	WLA
Poaceae	Bothriochloa biloba		*V (3V)	3	RBG (1), NH (2)
Sterculiaceae	Rulingia procumbens		*V (3V)	3	RBG (1), NH (2)
Haloragaceae	Haloragis exalata		*V (3VCa)	9	WLA
Fabaceae (Mimosoideae)	Acacia carneorum	Needle Wattle	*V (3VCi)	14	NH (5), WLA (9)
Fabaceae (Faboideae)	Swainsona plagiotropis		*V (3VCi)	3	WLA (2), RBG (1)
Goodeniaceae	Goodenia macbarronii		V (3VC-)	4	NLNRVS(4)
Fabaceae	Swainsona murrayana		V (3VCi)	1	Moree(1)

Table 4.2	Plant species of	conservation concern	recorded in the DRP
-----------	------------------	----------------------	---------------------

#### Darling Riverine Plains Bioregion Background Report

Family	Scientific name	Common name	Legal Status <sup>1</sup>	Number of records	Dataset <sup>2</sup>
(Faboideae)					
Poaceae	Echinochloa lacunaria		2K	9	WLA (5), RBG (4)
Apiaceae	Actinotus paddisonii		3K	7	WLA (3), RBG (4)
Chenopodiaceae	Atriplex morrisii		3K	2	WLA
Proteaceae	Persoonia cuspidifera		3K	1	BBSpil2(1)
Chenopodiaceae	Sclerolaena blackiana		3K	4	WLA (2), RBG (2)
Rutaceae	Philotheca ericifolia		3RC-	2	RBG (2), NH (2)
Lomandraceae	Lomandra patens		3RCa	1	WLA
Rutaceae	Phebalium obcordatum	Club-leaved Phebalium	3RCa	1	WLA
Rutaceae	Boronia rubiginosa		P13 (2RCa)	4	WLA
Casuarinaceae	Casuarina cunninghamiana ssp cunninghamiana	River Oak, River Sheoak	P13	8	WLA (6), NWB(1), Namoi(1)
Orchidaceae	Cymbidium canaliculatum	Tiger Orchid	P13	125	WLA(116), NWB(8), BBSpil2(1)
Fabaceae (Faboideae)	Swainsona formosa	Sturt's Desert Pea	P13	2	WLA

<sup>1</sup> Identified status of species on *Threatened Species Conservation Act* (E1 - endangered, E4 - extinct, V - vulnerable), *Environmental Protection and Biodiversity Conservation Act* (those species listed indicted by \*), *National Parks and Wildlife Act 1974* (protected species - P13) and Rare and Threatened Australian Plants (ROTAP) (for definition of ROTAP codes see Briggs and Leigh 1996)

<sup>2</sup> Key	
WLA	Atlas of NSW Wildlife
NH	National Herbarium, Canberra
RBG	Royal Botanic Gardens, Sydney
BBSPil	Brigalow Belt South Study - Pilliga State Forest
BBSSF	Forestry survey of the Pilliga forests
Moree	Moree Plains Grasslands survey of Moree Plains Shire and Walgett Shire east of the Barwon River
NWB	Northern Wheatbelt Vegetation Survey
Wombeira	Wombeira Landsystem Vegetation Survey
NLNRVS	Narran Lake Nature Reserve Vegetation Survey.
MMVS	Macquarie Marshes Vegetation Survey
WFS	Walgett fauna survey sites
BrigOut	Brigalow Outlier (NE of Bourke) Vegetation Survey
Brigfauna	Fauna sites for the Brigalow second survey, related to the Brigalow dataset from 1991.
BBSPil2	Pilliga State Forest Survey - part of Brigalow Belt South Bioregional Assessment
BBSSF&NR	Brigalow Belt South Study - State Forest and Nature Reserves of the Dubbo region.
Namoi	Vegetation survey of riparian zones within the Namoi River catchment, north-west New South Wales

# 4.2.2 Predicted threatened species

Six endangered plant species, one extinct species, two vulnerable species (*TSC Act 1995*) and one ROTAP species have not been recorded, but are predicted to occur in the DRP bioregion on the basis of bioclimatic analysis (Table 4.3).

Table 4.3	Plant species of	conservation concern	predicted to	occur in the DRP
-----------	------------------	----------------------	--------------	------------------

Family	Plant species	Legal Status <sup>1</sup>
Chenopodiaceae	Osteocarpum scleropterum	E1
Euphorbiaceae	Monotaxis macrophylla	E1
Fabaceae (Mimosoideae)	Acacia notabilis	E1
Sapindaceae	Dodonaea microzyga var. microzyga	E1
Asteraceae	Leptorhynchos waitzia	E1
Poaceae	Austrostipa wakoolica	

Darling Riverine Plains Bioregion Background Report

Family	Plant species	Legal Status
Asteraceae	Senecio behrianum	E4
Euphorbiaceae	Bertya sp. A (Cobar-Coolabah)	*V
Brassicaceae Lepidium aschersonii		*V
Aizoaceae Glinus orygioides		ЗК

<sup>1</sup> Status codes as for Table 4.2

# 4.2.3 Extinct species and historical records

Four species now regarded as extinct in NSW (TSC Act) have been recorded from the DRP (Table 4.4).

1 able 4.4 Extinct plant species in New South wales previously recorded from the Dr	Table 4.4	Extinct plant species in New South Wales previously record	ed from the DR	Р
---	-----------	--	----------------	---

Family	Scientific name	Legal status <sup>1</sup>	Number of records	Dataset <sup>2</sup>	Last date recorded
Asteraceae	Acanthocladium dockeri	*E4	1	WLA	1788
Proteaceae	Grevillea nematophylla	E4	2	WLA (1), RBG (1)	1788
Chenopodiaceae	Maireana lanosa	E4	1	WLA	1800
Brassicaceae	Stenopetalum velutinum	E4	2	WLA (1), RBG (1)	1903

<sup>1</sup> - Legal status codes as for Table 4.2

<sup>2</sup> - Database sources as for Table 4.2

An additional ten listed plant species are only known from historical (pre-1970) records (Table 4.5). The current status of these species in the DRP is unknown and it is possible some may be regionally extinct.

Table 4.5	Plant species of conservation concern known historically from the DRP but with no recent
	records

Family	Scientific name	Legal status <sup>1</sup>	Number of records	Dataset <sup>2</sup>	Last date recorded
Adiantaceae	Cheilanthes sieberi ssp. pseudovellea	E1	2	RBG (1), NH (1)	1952
Chenopodiaceae	Atriplex infrequens	*V (2V)	4	WLA (1), RBG (1), NH (2)	1861
Myrtaceae	Thryptomene hexandra	3RC-	2	RBG	1913
Rutaceae	Zieria granulata	*E1	1	RBG	1899
Fabaceae (Faboideae)	Indigofera efoliata	*E (2E)	1	NH	1955
Fabaceae (Faboideae)	Swainsona murrayana	*V (3VCi)	10	WLA (3), RBG (3), NH (4)	1955
Fabaceae (Faboideae)	Swainsona recta	*E1 (3ECi)	5	WLA (1), RBG (2), NH (2)	1911
Eriocaulaceae	Eriocaulon carsonii	*E1 (3E)	2	RBG (1), NH (1)	1888
Cyperaceae	Cyperus conicus	E1	2	RBG (1), NH (1)	1968
Poaceae	Dichanthium setosum	*V	2	WLA (1), NH (1)	1892

<sup>1</sup> - Legal status codes as for Table 4.2

<sup>2</sup> - Database sources as for Table 4.2

# 4.2.4 Regionally endemic species and significant populations

There are no listed threatened populations of these species on the TSC Act 1995 and there has been no assessment of declining populations or regionally threatened populations. Regionally

01/10/02

threatened populations are to be included in Regional Vegetation Management Plans and other management strategies.

There has been no evaluation of regionally endemic species within the DRP.

# 4.3 WEED AND INTRODUCED SPECIES

There are many introduced plant species in the DRP and these are often in high densities. A total of 229 exotic species have been recorded (Appendix D). Some native species also respond very favourably to change in environmental conditions, including disturbance, and become agricultural weeds. The abundance of both native and weed species will vary from season to season depending on rainfall. Some of the most abundant 'weeds' include:

blackberry	Rubus fruticosus species complex
prickly pear	Opuntia stricta
Paterson's curse	Echium plantagineum
African boxthorn	Lycium ferocissimum
lippia	Phyla canescens
*galvanised burr	Sclerolaena birchii
variegated thistle	Silybum marianum
mimosa bush	Acacia farnesiana
water hyacinth	Eichhornia crassipes
tiger pear	Opuntia aurantiaca
* = native species which a	re not endemic to the DRP

#### 4.4 SUMMARY AND PROPOSED FURTHER WORK

#### 4.4.1 Summary

Floristic surveys of the DRP have been very patchy with large areas having never been systematically surveyed, especially in the western half of the bioregion. The lower portion of the Darling River (south from Bourke to just north of Menindee) has few records in the NPWS Wildlife Atlas (Map 26), with most 1:100 000 scale mapsheets having only one to ten records. This area should be a priority for flora survey. The most detailed systematic floristic surveys have been conducted in the eastern and northern portions of the bioregion, such as the northern floodplains (Dick 1993), Moree (Hunter 1999) and the wheatbelt (Sivertsen & Metcalfe 1995).

Thirty-one species of conservation concern (*TSC Act, EBPC Act, ROTAP*) have been recorded from the DRP, another ten are predicted to occur in the bioregion, four are considered extinct and ten have not been recorded since 1970. Very little is known about the distribution and abundance of these species or the processes threatening their survival. Targeted searches for these species are needed if they are to be managed effectively and if recovery plans are to be prepared. No threatened plant species listed under the *TSC Act* known from the DRP have a completed recovery plan. Most threatened species records are concentrated around Menindee (Map 27).

A large number of introduced plant species have been recorded from the bioregion but there is little information about their abundance, distribution or environmental impact. The

diversity and abundance of introduced species can be used as an indicator of community disturbance (Commissioner for the Environment 2000). The result of the survey by Dick (1993) indicated a low abundance of these species in the Wombeira landsystem but relative abundances of these species may be higher on the eastern alluvial fans and wetlands of the bioregion. Research into this area is of high priority given the extent of occurrence of some weed species, such as *Eichhornia crassipes, Phyla canescens* and *Lycium ferocissimum*. The impact of native woody weed species on the distribution and abundance of fauna is currently being investigated.

# 4.4.2 **Proposed further work**

Further work required in relation to flora within the DRP includes the following:

- collation and analysis of all datasets from previous surveys in the DRP;
- systematic floristic surveys across the DRP using a stratified sampling procedure based on a gap analysis of existing data (such as map sheets with less than ten records), to provide information about the patterns of plant distribution and abundance at the bioregional level;
- targeted surveys to locate species of conservation concern unlikely to be recorded in systematic surveys as a result of factors such as low abundance, seasonal conditions and habitat preferences;
- assessment of the status of each species and populations to identify those that may require listing under the *TSC Act*;
- identification of declining species, assessment of their rate of decline and measures required to prevent them becoming threatened species;
- preparation of species profiles for priority species (including threatened and declining species) to identify distribution and abundance, status and threats;
- population viability analysis and predictive habitat modelling for selected priority plant species;
- identification of areas of significance for threatened species and populations;
- preparation and implementation of recovery plans for threatened species and populations not already being prepared; and
- research into the abundance, impact and control of exotic plant species in the DRP.

# 5 TERRESTRIAL VERTEBRATE FAUNA

# 5.1 AVAILABLE INFORMATION

# 5.1.1 Sources of data

#### Datasets

Records of terrestrial vertebrate fauna from the DRP have been obtained from the Atlas of NSW Wildlife (NPWS), Australian Museum, CSIRO, Australian Bird and Bat Banding Scheme, Birds Australia and various fauna survey reports. Not all of these datasets cover all faunal groups. Records from other sources were not included in this initial analysis and all records were subjected to expert review to identify dubious records. Any records considered to be dubious have been removed from the database used in this analysis. Records for which the location information appears correct but which appear doubtful are identified in the list of native fauna in Appendix E.

#### Surveys

Fauna surveys using systematic techniques that have been carried out in the DRP prior to this study are listed in Table 5.1. This table lists the study area, methods of site selection and fauna survey, the number of sites and the survey period for each of these studies.

Dataset		The Manager and the second	Number of sites	Survey period	
Midkin Nature Reserve Flora Fauna Survey Hunt (1993b)	Stratified based on veg types identified through aerial photography	bird census	6	26/5/93 — 30/5/93	
Boronga Nature Reserve Biodiversity Survey Hunt (1993a)	Stratified based on veg types identified through aerial photography	traps, bird census,		16/9/93 — 20/9/93	
Lumeah – Biodiversity and Resource Survey Henderson (1998)		Elliots, cages, pitfalls, bird census*, spotlighting, herp search*		19/10/98 - 28/10/98	
	Stratified based on veg types identified through aerial photography		6	6/12/96 – 14/12/96	

Table 5.1 Summary of systematic fauna surveys conducted within the DRP

#### Darling Riverine Plains Bioregion Background Report

Dataset		Survey methods (* = incidental data)	Number of sites	Survey period
Native Small Mammals and Reptiles in Cropped and Uncropped Parts of Lakebeds Briggs (1996)			10	Sep-Oct 1992 & Oct 1993
Fauna Survey for the Gwydir Watercourse Spark (1998)	Systematically selected based on veg types	Elliots, hair sampling, cages, bird census, habitat search, call playback, spotlighting, herp search, pitfall, noc search, anabat and harp trap*		15/9/97 – 26/9/97
Trangie Agricultural Research Centre - Faunal Biodiversity Survey Kerle (1998)	Stratified based on land conditions	Elliots, bird census*, spotlight*, pitfall, harp trap*	5	26/3/98 – 29/3/98
Vertebrate Fauna of the Narran River Floodplain Smith (1993)	Survey range of habitats	Elliots, cages, bird census, spotlight*, pitfalls, harp traps	10	3/1992 - 4/1992 -
Natural Resources Study – Murray- Darling Water Management Action Plan Centre of Environmental Management (1998)	types, habitat, disturbance &	Elliots, cages, bird census, spotlight, pitfall, herp search, harp trap		2/9/96 – 31/1/97
An Overview of the Vertebrate Fauna of the Brigalow Belt North East of Bourke, NSW Ellis and Wilson (1992)		and the second	13 (2)	10/1991
Fauna of Western New South Wales - Northern Floodplains Smith <i>et al</i> (1998)	Stratification based on veg types, biophysical attributes	Elliots, cages*, bird census*, call playback*, spotlight*, pitfall, herp search*, harp trap*		1994-1996
Fauna Survey in the Floodplain of the Great Anabranch of the lower Darling River Read (1995)		Elliots, bird census*, spotlight*, pitfall	4	27/3/94 — 6/4/94
Ecological Management of Lakebed Cropping on Great Anabranch Jenkins and Briggs (1995)	surveyed	Elliots, bird census, pitfall,	8	winter & spring 1994
Vertebrate Fauna Survey of Culgoa and Birrie River Floodplains Dick and Andrew (1993)	covered	Elliots, bird census, pitfall, herp search*, harp trap*	,10	30/10/90-10/11/90, 14/10/91-25/10/91 & 11/4/92 – 28/4/92
Narran Lake Nature Reserve Amphibian Survey Henderson (1999b)	Targeted water bodies	Herp search*, pitfall*	7	8/11/99 – 13/11/99

#### 5.1.2 Species diversity of terrestrial vertebrates in the DRP

Five hundred and six species of vertebrates have been recorded in the DRP in the datasets. These comprise 25 species of amphibian, 104 reptile species, 319 bird species and 58 mammal species (Appendix E). Of these 65, species are listed by the NSW *TSC Act*, nine as extinct (Schedule 1, part 4), 11 as endangered (Schedule 1, part 1) and 45 as vulnerable (Schedule 2). The status of the species is indicated in the tables for each taxonomic group in addition to species of conservation concern, species listed on the JAMBA and CAMBA international agreements, species that have not been recorded since 1970 and exotic species.

# 5.2 AMPHIBIANS

# 5.2.1 Known species diversity and distribution

There are 3 532 records of 25 amphibian species recorded from the DRP with both wetland and burrowing frogs being represented. The number of amphibian records in the DRP is lower than for all other vertebrate taxa and these records are unevenly distributed across the bioregion (Map 29). Record numbers per 1:100 000 mapsheet range from no records from 33 mapsheets to 51 records for the mapsheet containing Narran Lake (Map 30) (NPWS 1999c).

Eight broad herpetofaunal habitat types have been defined within the Darling Basin by Ayers *et al.* (in press), six of which are present in the DRP. These are:

- Channels no frog species live entirely within the channels, all use the adjoining riparian zone as well;
- Riparian Zone undisturbed riparian zones are generally diverse, rich and well watered habitats. Tree hollows and crevices, soil crevices and logs are important habitat elements. Species include *Litoria caerulea* (green tree frog) and *Litoria peronii* (Peron's tree frog), which survive the drier times within tree hollows, and *Limnodynastes tasmaniensis* (spotted marsh frog), which shelters under logs and in soil crevices;
- Woodlands these contain a high diversity of habitats (tree hollows, logs, soil crevices, temporary wetlands) and can support a high level of frog diversity;
- Shrublands some species of burrowing frogs occur in the various shrublands, for example, *Neobatrachus sudelli* (common spadefoot toad) in Chenopod shrubland, *Notaden bennettii* (crucifix toad) in mulga communities;
- Grasslands Canegrass contains burrowing species such as *Neobatrachus sudelli* (common spadefoot toad); and
- Wetlands ground debris and fallen timber are used for shelter by species such as *Limnodynastes salmini* (salmon-striped frog) and *Uperoleia rugosa*. Several *Litoria* species rely on trees with deep hollows, spouts or hollow interiors for shelter, feeding and calling.

Twenty frog species are known from the Northern Floodplain region (which includes areas outside the DRP), with 18 being recorded during the Northern Floodplains survey (NPWS 1998a). Three species were also recorded from the Narran River floodplain (Smith 1993) and six during the Culgoa and Birrie floodplains survey (Dick & Andrew 1993). These species were found in all major habitats.

Fourteen frog species have been recorded in the Gwydir wetlands with some very high densities, for example, 8 834 individuals of six species were caught at seven sites during 342 pitfall trap-nights (Spark 1998). Seventeen species of frogs have been recorded in the Macquarie Marshes (Metcalfe *et al.* 1994).

#### 5.2.2 Species of conservation concern

No frog species known or predicted to occur in the DRP are listed as threatened in New South Wales, but several have been identified as of conservation concern in the western division (Sadlier & Pressey 1994) and these could be found in the DRP. These are:

• Cyclorana novaehollandiae (wide-mouthed frog)

- Cyclorana verrucosa (warty water-holding frog)
- Litoria alboguttata (striped burrowing frog)
- Crinia deserticola
- Crinia parinsignifera.

## 5.2.3 Regionally endemic species and significant populations

Seven amphibian species recorded in the DRP are either endemic to or have a majority of their distribution within the Darling Basin (Ayres *et al.* in press). These are *Crinia parinsignifera* and *Crinia sloanei*, *Limnodynastes fletcheri* (long-thumbed frog), *Limnodynastes interioris* (giant banjo frog), *Neobatrachus sudelli*, *Notaden bennettii* (crucifix toad) and *Cyclorana verrucosa*.

No threatened populations of amphibians in the bioregion have been listed under the *TSC Act* (1995) but there has also been no detailed assessment of the status of populations of amphibians in the DRP. Areas such as the Gingham wetlands may be worthy of assessment.

# 5.3 REPTILES

# 5.3.1 Known species diversity and distribution

There are 5 467 records of 104 reptile species in the datasets with dragons, skinks, goannas and geckoes being the most frequently reported. The distribution of reptile records from the Wildlife Atlas is uneven and record numbers are generally low across the whole bioregion (Map 31, Map 32) (NPWS 1999c). The density of records reflects the intensity of surveys with a high proportion of records from the Narran Lake, Culgoa floodplain and Menindee mapsheets.

Seven of the eight broad reptile habitat types defined for the Darling Basin occur in the DRP (Ayers *et al.* in press). These are:

- Channels Turtle species of the Darling River and tributaries are the only species that can be defined as true channel inhabitants. Several turtle species use the billabongs, oxbows and other associated wetlands. Turtles feed from and shelter in the channel, mating occurs in the water, and eggs are laid above the high water level on river and stream banks. *Physignathus lesueurii* (eastern water dragon) and *Eulamprus quoyii* (eastern water skink) have also been able to colonise the major drainage channels along the Darling River;
- Riparian Zone Tree hollows, crevices, and hollow limbs provide a shelter for a variety of
  medium sized reptiles including *Egernia striolata* (tree skink), *Oedura marmorata*(marbled velvet gecko), *Lophognathus gilberti* (Gilbert's dragon) and *Varanus tristis*(black-headed monitor). *Gehyra dubia* (northern dtella), *Cryptoblepharus carnabyi*(Carnaby's wall skink) and *Hoplocephalus bitorquatus* (pale headed snake) live under
  bark while *Morelia spilota variegata* (carpet python) and *Varanus varius* (lace monitor)
  feed and shelter in trees and on the ground. Other microhabitats include logs and rocks
  harbouring fossorial reptiles such as legless lizards, blind snakes, small skinks and snakes,
  and geckoes, such as *Heteronotia binoei* (Bynoe's gecko). Burrowing species include
  larger skinks of the genus *Ctenotus*;
- Woodlands Arboreal reptile species are found in many woodland types and include *Egernia striolata* and *Diplodactylus intermedius* (eastern spiny-tailed gecko) which shelter in crevices and hollows or under bark. Large species such as *Pogona barbata*

(bearded dragon) sit on trunks or limbs of trees well above ground. Litter dwelling skinks include *Menetia greyii* (Grey's skink);

- Shrublands Chenopod shrublands harbour *Underwoodisaurus milii* (thick-tailed gecko) and *Pogona barbata*. Many ground dwelling lizards occur in the woody weed shrublands including *Rhynchoedura ornata* (beaked gecko) and various *Ctenotus* species;
- Grasslands -*Tympanocryptis lineata* (lined earless dragon) and *Diplodactylus tessellatus* (tessellated gecko) are among the species that occur in canegrass habitat;
- Rocky outcrops The DRP has few rocky outcrops, however these areas provide good shelter and sites for thermoregulation for reptiles such *Antaresia stimsoni* (Stimson's python); and
- Wetlands the rich diversity of aquatic and terrestrial habitats support turtles in permanent waterholes, and a variety of snake species such as *Pseudechis porphyriacus* (red-bellied black-snake), *Denisonia devisi* (De Vis' banded snake) and *Morelia spilota*.

Seventy-seven reptile species have been recorded from the Northern Floodplains region which includes areas outside the DRP. These species include four turtles, 12 geckos, five legless lizards, seven dragons, three goannas, 25 skinks, five blind snakes, two pythons, one rear-fanged snake and 13 front-fanged snakes (Smith *et al.* 1998). Sixty of these were recorded during the Northern Floodplains survey (Smith *et al.* 1998) and Smith (1993) found 21 reptile species on the Narran River floodplain. Dick and Andrew (1993) list 23 species of reptiles (five geckos, one legless lizard, three dragons, two goannas, eight skinks and four snakes) from the Culgoa and Birrie floodplains and Coolibah woodlands with a grassy understorey contained the greatest diversity of reptile fauna. Fifty-two species of reptiles are known from the Macquarie Marshes (Metcalfe *et al.* 1994), including 14 snake species. In the Gwydir watercourse Spark (1998) recorded 26 reptiles including *Morelia spilota* and *Chelodina expansa* (broad-shelled turtle).

# 5.3.2 Species of conservation concern

Six species of reptiles recorded from the DRP bioregion are listed under the *TSC Act* (Table 5.2). Another five species recorded within the bioregion are considered rare, insufficiently known or vulnerable under the IUCN criteria as defined by Cogger *et al.* (1993). Records of threatened reptile species in the DRP from the Wildlife Atlas are shown on Map 33. Twenty additional species not listed on the *TSC Act* have been identified as being of conservation concern in the western division of New South Wales (Sadlier & Pressey 1994) and those occurring in the DRP bioregion are listed in Table 5.2.

Three additional listed species may occur in the DRP bioregion. *Cyclodomorphus branchialis* (Gunther's skink) and *Simoselaps fasciolatus* (narrow-banded snake) are predicted by bioclimatic analysis to occur in the DRP. *Cyclodomorphus branchialis* has, however, recently been split into two taxa, and as such bioclimatic analysis may have to be undertaken on these two species separately to determine if either occur within the DRP (Ellis, M., NPWS, pers.com.. Dec. 2001). A turtle species *Elseya belli* (Namoi River elseya), is currently known from the Namoi and Gwydir rivers and may also occur in the DRP bioregion, with unconfirmed records of this species from the Macquarie Marshes (Cogger *et al.* 1993).

97

ł

I

I

ł

# 01/10/02

Common name	Scientific name	Conservation status	Number of records	Datasets
broad-shelled river turtle	Chelodina expansa	R/IKCCSE, RSP	22	AM (10), WLA (9), MD (2), Gwy (1)
eastern snake-necked turtle	Chelodina longicollis	RWDSP	602	AM (5), WLA (576), CSIRO (15), Lum, Tra (2), MD (2), Gwy (2)
Murray turtle	Emydura macquarii	R/IKCCSE, IK/VWDSP	49	AM (33), WLA (11), CSIRO (1), MD (4)
ocellated velvet gecko	Oedura monilis	RWDSP	15	AM (3), WLA (2), CSIRO (10)
gibber earless dragon	Tympanocryptis intima	RSP	2	AM (1),WLA (1) (historic records)
	Anomalopus mackayi	E1, VCCSE	4	WLA
skink	Ctenotus ingrami	RSP	26	AM (4), WLA (14), CSIRO (5), Bor (3)
skink	Ctenotus strauchii	subsp <i>varius</i> RSP	17	AM (6), WLA (9), Bor (2)
skink	Egernia modesta	RWDSP	2	AM (1), WLA (1)
eastern water skink	Eulamprus quoyii	RWDSP	23	AM (8), WLA (6), MD (9)
skink	Lerista xanthura	DPWDSP	28	AM (14), WLA (14)
skink	Proablepharus kinghorni	RSP	19	AM (2), WLA (11), CSIRO (4), Cul (2)
western blue-tongued lizard	Tiliqua occipitalis	V	1	WLA
blind snake	Ramphotyphlops proximus	RWDSP	10	AM (5), WLA (5)
woma	Aspidites ramsayi	V	2	AM (1), WLA (1)
Stimson's python	Liasis stimsoni	V	2	AM (1), WLA (1) (last recorded in 1969 in Wilcannia)
carpet python	Morelia spilota variegata	IK/EWDSP	5	WLA (4), Gwy (1)
green tree snake	Dendrelaphis punctulata	RWDSP	5	AM (2), WLA (3)
common death adder	Acanthophis antarcticus	R/IKCCSE, RWDSP	2	AM (1), WLA (1)
	Denisonia maculata	VCCSE	1	AM (last recorded in 1788 in Wee Waa)
pale-headed snake	Hoplocephalus bitorquatus	V	16	AM (11), WLA (4), CSIRO (1)
eastern tiger snake	Notechis scutatus	RWDSP	1	WLA
fierce snake	Oxyuranus microlepidotus	E4	1	WLA (last recorded in 1881)
spotted black snake	Pseudechis guttatus	RWDSP	42	AM (17), WLA (20), CSIRO (1), Gwy (4)
red-bellied black snake	Pseudechis porphyriacus	RWDSP	117	AM (43), WLA (68), CSIRO (2), Gwy (4)
ringed brown snake	Pseudonaja nuchalis	RSP	18	AM (13), WLA (3), CSIRO (1), MD (1)
black-headed snake	Suta spectabilis	RSP	4	WLA (3), Cul (1)
bandy bandy	Vermicella annulata	R/IKCCSE	21	AM (9), WLA (10), CSIRO (2)

Table 5.2	Reptile species of	conservation concern	recorded within the DRP
-----------	--------------------	----------------------	-------------------------

Key	
V	Vulnerable under schedule 2 TSC Act (1995)
El	Endangered under schedule 1 TSC Act (1995)
E4	Extinct under Schedule 4 of the TSC Act (1995)
R/IKCCSE	rare or insufficiently known as defined by Cogger et al 1993
VCCSE	vulnerable as defined by Cogger <i>et al</i> 1993
RSP	rare in NSW as defined by Sadlier and Pressey 1994
IK/RSP	insufficiently known (possibly rare) in NSW as defined by Sadlier and Pressey 1994
RWDSP	rare in the western division of NSW as defined by Sadlier and Pressey 1994
DPWDSP	disjunct population in the western division of NSW as defined by Sadlier and Pressey 1994
<b>IK/EWDSP</b>	insufficiently known (possibly endangered) in western division as defined by Sadlier and Pressey 1994
<b>IK/VWDSP</b>	insufficiently known (possibly vulnerable) in western division as defined by Sadlier and Pressey 1994
WLA	Atlas of NSW Wildlife Dataset
AM	Australian Museum Dataset
CSIRO	CSIRO Dataset
MD	Murray Darling Water Management Action Plan – Natural Resources Study (note: some records may have been detected outside the DRP)
Gwy	Fauna Survey for the Gwydir Watercourse

Threats to reptile populations mostly come from habitat modification resulting from clearing, grazing pressure, cropping, predation, urban development, pasture improvement and changed fire regimes (Cogger *et al.* 1993).

# 5.3.3 Regionally endemic species and significant populations

Ten reptile species recorded in the DRP are either endemic to or have a majority of their distribution within the Darling Basin (Ayres et al. in press). These are: Emydura macquarii, Delma plebeia (leaden delma), Anomalopus leuckartii (two-clawed worm-skink), Anomalopus mackayi, Ctenotus allotropis, Ctenotus brachyonyx, Egernia modesta, Hemiaspis damelii (grey snake), Pseudechis guttatus and Simoselaps australis (coral snake). All except Ctenotus brachyonyx (only potential occurrence) have been recorded in the bioregion.

No threatened populations of reptiles have been identified in the bioregion under the *TSC Act* but changes in the distribution of several reptile species in the DRP have been noted. *Morelia spilota* has been recorded from the vicinity of the Darling and Macquarie Rivers, however populations around Bourke may have become locally extinct as the last record for this species in this area was prior to 1909 (Shine 1994; Sadlier & Pressey 1994). The range of *Anomalopus mackayi* appears to have contracted eastwards, with no recent records from west of Moree (Cogger *et al.* 1993). There has been no detailed assessment of the status of populations of reptiles in the DRP.

#### 5.4 BIRDS

#### 5.4.1 Known species diversity and distribution

There are 2 412 100 records of 319 bird species in the DRP databases. Parrots, cockatoos, honeyeaters, wrens, crows and birds of prey are the most frequently recorded. The distribution of records since 1970 across the DRP is uneven and there are many mapsheets with few bird records when compared with coastal NSW (Map 34, Map 35) (NPWS 1999c). The number of bird records per mapsheet also declines from south to north across the state. The central Macquarie River, Menindee Lakes and the Culgoa River floodplain have the highest number of bird records.

Eighty-two species were recorded in the northern floodplain biodiversity survey, with an additional 73 species having been previously known from this area (Smith *et al* 1998). In the Narran Lakes area, 105 species of land birds have been recorded including 85 species listed by Smith (1993). In the Gwydir watercourse, Spark (1998) recorded 75 bird species, including two threatened birds, the barking owl and black-chinned honeyeater. Many additional species, including several threatened species, are recorded 112 species of native bird and one introduced species in their systematic surveys of fauna in the Culgoa and Birrie River floodplains. Like the Narran lakes, most bird species were from the woodland habitats.

Waterbirds are a significant component of the bird fauna of the DRP and the wetland bird communities, particularly in the Macquarie Marshes and Narran Lakes, have been more intensively studied than terrestrial communities. Both these wetlands are significant sites for waterbird breeding in southern Australia and during the floods of 1990 supported the largest breeding colonies of ibis in the Murray-Darling basin (Smith 1993). In general, there are very

few major colonial waterbird breeding sites in Australia, consequently those that exist are extremely important. Ibis breeding is localised and uncommon and is triggered by wetland flooding. In general terms, the bigger the flood, the bigger the breeding response (Maher 1999).

Estimated population sizes of the colonial nesting waterbird species in the three most significant wetlands in the DRP are:

- Ibis (three species): 100 000 to 150 000 Gwydir Wetlands; 75 000 to 80 000 Narran; 70 000 to 75 000 Macquarie Marshes (800 glossy ibis, 2 000 Australian white ibis, more than 12 000 straw-necked ibis);
- Large egret: 10 000 to 15 000 Gwydir Wetlands; 3 000 to 5 000 Macquarie Marshes;
- Intermediate egret: 17 000 Macquarie Marshes;
- Rufous night heron: 10 000 to 15 000 Gwydir Wetlands;
- Australian pelican: 1 000 to 1 500 Narran Lakes;
- Magpie geese: eight pairs Narran; 20 pairs Gwydir Wetlands; 20 pairs Macquarie Marshes;
- Royal spoonbill: 8 000 to 9 000 pairs in Narran Lakes; and
- Brolga: six to eight pairs Macquarie Marshes.

These estimated numbers confirm the significance of these wetlands within NSW and the Murray-Darling Basin (Kingsford & Thomas 1995; Maher 1999).

The Macquarie Marshes provide habitat for more than 70 species of waterbirds, including 42 species that breed in the area, and 130 species of land birds. It is one of the few wetlands supporting breeding colonies of all four species of egret and three species of ibis. The threatened magpie goose has also bred in the wetlands. In 1984, the marshes supported at least 88 000 waterbirds, considerably more than any other wetland in the area (Kingsford & Thomas 1995).

Sixty-five species of waterbirds have been recorded from the Narran wetlands and 46 species breed in the area (Ley 1998a; Ley 1998b; Henderson 1999a). The wetlands support the largest recorded breeding colonies in Australia of straw-necked ibis, little black cormorant and royal spoonbill and large numbers of sixteen other species (NPWS 2000a; Ramsar 2000). An estimated 200 000 pairs of ibis bred in the Narran Lake Nature Reserve in 1983, the largest breeding event ever recorded in Australia (Marchant & Higgins 1993). Smith (1993) lists the estimated number of breeding pairs of waterbirds at Narran Lake during the period 1971 to 1991 as ranging from 50 to 200 000 pairs in any one year, and these numbers are largely dependant on inundation and water availability. Narran wetlands flood every two to three years on average, which is more frequent than most other wetlands in north western New South Wales (NPWS 2000a).

Threatened species known to breed at Narran Lakes include the brolga (*Grus rubicunda*), blue-billed duck (*Oxyura australis*), freckled duck (*Stictonetta naevosa*) and the most western known breeding record of magpie geese in New South Wales. Breeding occurs in lakes and associated channels (Ley 1998a; NPWS 2000a). Large numbers of waders, including the threatened black-tailed godwit (*Limosa limosa*), also congregate on freshly exposed mudflats after flooding, and eleven of these species are listed under the JAMBA and CAMBA agreements (Ley 1998a).

Lake Menindee, Lake Cawndilla and associated wetlands provide important waterfowl habitat, breeding sites and drought refuge in the New South Wales western division. Breeding species include cormorants, egrets, pelicans, spoonbills, darters and ibis. Annual aerial waterbird surveys have been undertaken by Kingsford *et al.* (2002) since 1983 over NSW. Major wetland areas within the DRP which are covered by this survey include Menindee Lakes (includes Lake Cawndilla, Lake Menindee, Emu Lake and Eurobilli Lake) and the Macquarie Marshes. A summary of waterbird counts for these wetlands is shown in Appendix F. This summary shows that the waterbird species with the highest counts recorded by Kingsford *et al.* (2002) during the survey period between 1983 and 2001 for the Macquarie Marshes were:

- grey teal with 82 378 records overall and a yearly range from 84 records in 1991 to 48 881 records in 1984;
- straw-necked ibis with 47 706 records overall and a yearly range from 15 records in 2001 to 11 269 records in 1984;
- pacific black duck with 17 426 records overall and a yearly range from five records in 1994 to 6 006 records in 1983; and
- Australian white ibis with 15 227 records overall and a yearly range from three records in 2000 to 6 739 records in 1983.

Appendix F also shows that the waterbird species with the highest counts recorded by Kingsford *et al.* (2002) during the survey period between 1983 and 2001 for the Menindee Lakes were:

- grey teal with 48 997 records overall and a yearly range from two records in 1998 to 44 923 in 1995;
- pink-eared duck with 15 671 records overall and a yearly range from four records in 1990 to 13 832 records in 1995;
- little black cormorant with 8 096 records overall and a yearly range from two records in 1990 to 3 164 records in 1984; and
- Eurasian coot with 7 585 records overall and a yearly range from 14 records in 1998 to 2 780 records in 1987.

#### 5.4.2 Species of conservation concern

Eight endangered and 32 vulnerable bird species have been recorded in the DRP. These species and those listed on the international treaties, JAMBA and CAMBA, are listed in Table 5.3 and the post - 1970 records of threatened species have been plotted on Map 36. Some of the recorded threatened species include: from Narran Lake Nature Reserve - Australian bustard (*Ardeotis australis*), grey falcon (*Falco hypoleucos*), Major Mitchell's cockatoo (*Cacatua leadbeateri*), barking owl (*Ninox connivens*) and masked owl (*Tyto novaehollandiae*) (NPWS 2000a); from Culgoa and Birrie River floodplains - grey falcon, Australian bustard, Major Mitchell's cockatoo and painted honeyeater (*Grantiella picta*); and, from Kinchega National Park - freckled duck and Major Mitchell's cockatoo (NPWS 1996). Eighteen threatened bird species and nine species protected by JAMBA and CAMBA agreements have been recorded in the Macquarie Marshes.

Garnett and Crowley (2000) have evaluated the national conservation status of all Australian birds against the internationally recognised criteria developed by the International Union for the Conservation of Nature (IUCN). A number of taxa not currently recognised as threatened in New South Wales were identified, including several species and subspecies of birds currently thought to be in decline (see over page). Conversely, several listed threatened taxa in New South Wales (*TSC Act*), have not been identified as being threatened nationally. These species and their recommended status are listed in Table 5.3. Endangered species are those facing a very high risk of extinction in the wild in the near future, Vulnerable, those facing a high risk of extinction in the medium-term future and near-threatened species and those close to qualifying for vulnerable (IUCN 1994; Maxwell *et al.* 1996). Subtropical woodlands (in portions of the DRP, Brigalow Belt South, Nandewar and New England Tablelands bioregions) have been identified in Garnett and Crowley (2000) as key areas for the conservation of several threatened or near-threatened bird species. The conservation status of bird species from the western division of New South Wales has also been assessed by Smith *et al.* (1994) and species of concern in the DRP are listed in Table 5.3.

Common name	Scientific name	Conservation status	Number of records	Dataset
brown quail	Coturnix ypsilophora	PTWDSPS	14	AM (1), WLA (10), Cul (1), MD (2)
malleefowl	Leipoa ocellata	E1, VGC, *VSPS	2	AM (1), WLA (1)
red-chested button-quail	Turnix pyrrhothorax	PTWDSPS	18	BA (8), AM (1), WLA (9)
brown booby	Sula leucogaster	J&C	1	BA
red-tailed tropicbird	Phaethon rubricauda	V, NTGC	1	WLA
magpie goose	Anseranas semipalmata	V, EvSPS	344	WLA (340), Narw (4)
freckled duck	Stictonetta naevosa	V, *PTSPS	1,314	BA (25), AM (3), WLA (1285), CSIRO (1)
cotton pygmy-goose	Nettapus coromandelianus	E1, NTGC	1	WLA
blue-billed duck	Oxyura australis	V, PTWDSPS	457	BA (17), WLA (442), Narw (1)
Lewin's rail	Rallus pectoralis	ExWDSPS	8	WLA
great egret	Ardea alba	J&C	4,662	BA (339), AM (11), ABBBS (1), WLA (4134), Cul (5), Narw (168), MD (4)
cattle egret	Ardea ibis	J&C	623	BA (16), WLA (604), Narw (2), Gwy (1)
black bittern	Ixobrychus flavicollis	V, XSPS	1	BA
little bittern	Ixobrychus minutus	NTGC	22	BA (7), AM (1), WLA (13), CSIRO (1)
Australasian bittern	Botaurus poiciloptilus	V, VGC, *PTSPS	6,753	BA (15), AM (1), WLA (6737)
black-necked stork	Ephippiorhynchus asiaticus	E1	13	BA (9), WLA (4)
glossy ibis	Plegadis falcinellus	С	25,329	BA (134), AM (5), WLA (25153), CSIRO (1), Cul (2), Lum, Narw (34)
brolga	Grus rubicunda	V, PTSPS	585	BA (126), AM (10), WLA (449)
whimbrel	Numenius phaeopus	J&C	2	BA
wood sandpiper	Tringa glareola	J&C	10	BA (1), WLA (9)
common greenshank	Tringa nebularia	J&C	591	BA (42), WLA (544), Narw (1), MD (4)
marsh sandpiper	Tringa stagnatilis	С	629	BA (21), WLA (132), Narw (475), MD
common sandpiper	Actitis hypoleucos	J&C	27	BA (8), WLA (19)
Latham's snipe	Gallinago hardwickii	J & C PTnWDSPS	, 254	BA (48), AM (1), WLA (205)
bar-tailed godwit	Limosa lapponica	J&C	5	BA (3), WLA (2)
black-tailed godwit	Limosa limosa	V (J & C)	136	BA (6), WLA (60), Narw (70)
red knot	Calidris canutus	J&C	1	WLA
sharp-tailed sandpiper	Calidris acuminata	J&C	8,263	BA (44), AM (2), WLA (7727), Narw (490)
red-necked stint	Calidris ruficollis	J&C	212	BA (5), WLA (207)
sanderling	Calidris alba	V (J & C)	2	WLA
curlew sandpiper	Calidris ferruginea	J&C	12	BA (3), WLA (9)

Table 5.3	Bird species of	conservation significance recorded from the DRP.
-----------	-----------------	--

# Darling Riverine Plains Bioregion Background Report

Common name			Number of records	Dataset
painted snipe			22	BA (8), AM (4), WLA (10)
bush stone-curlew		E1, NTGC, VSPS		BA (21), WLA (45)
lesser golden plover		J&C	1	BA
grey plover		J&C	1	WLA
lesser sand plover	Charadrius mongolus	V (J & C	7	WLA
white-winged black tern		1&C	7 553	
				BA (1), WLA (352), Narw (200)
caspian tern	Sterna caspia	С	212	BA (25), WLA (131), Narw (11), MI (45)
letter-winged kite	Elanus scriptus	PTSPS	6	BA (4), WLA (1), CSIRO (1)
osprey	Pandion haliaetus	V	1	WLA
black-breasted buzzard	Hamirostra melanosternon	V, PTSPS	22	BA (7), ABBBS (1), WLA (14)
square-tailed kite		V, *PTSPS	42	BA (6), WLA (33), MD (3)
turquoise parrot	Neophema pulchella	V, NTGC, *PTSPS	8	BA (2), AM (1), WLA (5)
red goshawk	Erythrotriorchis radiatus	E1, VGC	1	WLA
grey falcon	Falco hypoleucos	V, NTGC, *PTSPS	22	BA (9), AM (2), WLA(8), Cul(3)
flock bronzewing		E1, NTGC,		WLA
		EvSPS		
red-tailed black-cockatoo	Calyptorhynchus banksii	V, PTSPS	2,683	BA (117), AM (2), WLA (2559) CSIRO (5)
glossy black-cockatoo	Calyptorhynchus lathami	V, (subsp <i>lathami</i> NTGC), *PTSPS	112	BA (24), WLA (88)
Major Mitchell's cockatoo	Cacatua leadbeateri	V, (subsp <i>leadbeateri</i> NTGC)	529	BA (103), ABBBS (19), WLA (402) CSIRO (1), Cul (4), Lum
regent parrot	Polytelis anthopeplus	E1(subsp monarchoides EGC), *VSPS	1	BA (1)
superb parrot	Polytelis swainsonii	*V, VGC, *VnSPS	323	BA (14), AM (5), ABBBS (4), WL (173), CSIRO (2), Tra (125)
Bourke's parrot	Neopsephotus bourkii	PTSPS	1	BA
barking owl	Ninox connivens	V, (subsp <i>connivens</i> NTGC), PTWSDPS		AM (3), BA (14), Bor, MD (1), Gwy (7
grass owl	Tyto capensis	V	13	BA (1), WLA (12)
fork-tailed swift	Apus pacificus	J&C	23	BA (12), WLA (9), Gwy (2)
white-throated needletail	Hirundapus caudacutus	J&C	37	BA (22), WLA (4), MD (11)
red-browed pardalote	Pardalotus rubricatus	PTSPS	11	BA (1), WLA (10)
redthroat	Pyrrholaemus brunneus	V, PTSPS	4	CSIRO
striated fieldwren 1	Calamanthus fulíginosus	V, T 1010	1	BA
speckled warbler	Chthonicola sagittata	V, NTGC	7	
				BA (5), ABBBS (1), WLA (1) BA (58), WLA (36), Bor, Boo, Cul (4
noisy friarbird	Philemon corniculatus	PTWDSPS	98	Lum
black-chinned honeyeater	Melithreptus gularis	V (subsp <i>gularis</i> NTGC), PTWDSPS	54	BA (23), AM (2), WLA (17), Cul (2 MD (8), Gwy (2)
painted honeyeater	Grantiella picta	V, NTGC, *PTSPS	22	BA (14), WLA (7), Cul (1)
chestnut-breasted quail- thrush		*PTSPS	5	WLA
grey-crowned babbler	Pomatostomus temporalis temporalis	V, NTGC	784	BA (415), AM (26), ABBBS (10), WL (313), CSIRO (2), Cul (14), Tra (2 MD (1), Gwy (1)
hooded robin	Melanodryas cucullata	V	312	BA (196), AM (10), ABBBS (3), WL (80), Cul (13), Nar (7), MD (3)
crested shrike-tit	Falcunculus frontatus	PTWDSPS	88	BA (39), AM (3), WLA (33), Cul (5 MD (8)
Gilbert's whistler	Pachycephala inornata	V, PTSPS	6	BA (4), WLA (2)
golden whistler	Pachycephala pectoralis	PTWDSPS	39	BA (21), AM (2), WLA (11), MD (5)
olive-backed oriole	Oriolus sagittatus	PTWDSPS	93	BA (66), ABBBS (2), WLA (25)
diamond firetail	Stagonopleura guttata	V, NTGC		BA (26), ABBBS (2), WEA (23) BA (26), AM (2), ABBBS (12), WL (48), Lum
			1	10401.1.1111

01/10/02

<sup>1</sup>Calamanthus fuliginosus has recently been split into two separate species, striated fieldwren Calamanthus fuliginosus, and the rufous fieldwren Calamanthus campestris (Christides and Boles 1994). The rufous fieldwren occurs in the DRP, with recent records from near Menindee (Map 36). To date the impact of this taxonomic revision on the schedules of the TSC Act and their interpretation have yet to be determined.

Key Vulnerable under schedule 2 TSC Act (1995) An asterix denotes those species which are also listed as nationally vulnerable under the EPBC Act. E Endangered under schedule 1 TSC Act (1995) JAMBA: agreement between the government of Australia and the government of Japan for the protection of migratory birds and birds in J danger of extinction and their environment С CAMBA: agreement between the government of Australia and the government of the People's Republic of China for the protection of migratory birds and their environment EGC endangered as defined by Garnett and Crowley 2000 VGC vulnerable as defined by Garnett and Crowley 2000 NTGC near threatened as defined by Garnett and Crowley 2000 \*ExSPS Extinct at a national and taxon level as defined by Smith et al 1994 \*ESPS Endangered at a national and taxon level as defined by Smith et al 1994 **\*VSPS** vulnerable at a national and taxon level as defined by Smith et al 1994 vulnerable at a national and taxon level as defined by Smith et al 1994 with recent records probably only non-breeding \*VnSPS \*PTSPS possibly threatened at a national and taxon level as defined by Smith et al 1994 **ExSPS** extinct in New South Wales as defined by Smith et al 1994 endangered in New South Wales as defined by Smith et al 1994 with recent records probably only vagrants **FvSPS** VSPS vulnerable in New South Wales as defined by Smith et al 1994 PTSPS possibly threatened in New South Wales as defined by Smith et al 1994 ExWDSPS extinct in the western division of New South Wales as defined by Smith et al 1994 PTWDSPS possibly threatened in the western division of New South Wales as defined by Smith et al 1994 possibly threatened in the western division of New South Wales as defined by Smith et al 1994 with recent records probably only non-PTnWDSPS breeding BA Birds Australia Dataset WLA Atlas of NSW Wildlife Dataset AM Australian Museum Dataset CSIRO **CSIRO** Dataset Bor Boronga NR Biodiversity Survey Cul Culgoa and Birrie River Floodplain Vertebrate Fauna Survey Lumeah (Narran Lake NR) Biodiversity Survey Lum Narw Narran Lake NR Waterbird Monitoring Program Trangie Agricultural Research Centre - Faunal Biodiversity Survey Tra Murray Darling Water Management Action Plan - Natural Resources Study (note: some records may have been detected outside the DRP) MD

This list of threatened species occurring in the DRP is not necessarily comprehensive, as it includes only the datasets identified in Section 5.1. Other species, such as Hall's babbler from Culgoa National Park have also been recorded (NPWS 2001b). The endangered swift parrot (*Lathamus discolor*), squatter pigeon (*Geophaps scripta*), and plains wanderer (*Pedionomus torquatus*), and the vulnerable scarlet-chested parrot (*Neophema splendida*), southern scrubrobin (*Drymodes brunneopygia*), masked owl (*Tyto novaehollandiae*) and pied honeyeater (*Certhionyx variegatus*) are predicted by bioclimatic analysis to occur in the DRP.

In their analysis of the birds of conservation concern of the New South Wales western division, Smith *et al.* (1994) defined 60 threatened species and sub-species of native birds. Twenty-three of these are listed as threatened at the national level (*EPBC Act*), 23 are listed as threatened in New South Wales (*TSC Act*) and 14 considered under threat in the Western Division. Smith *et al.* (1994) also identified another 31 species of conservation concern because of their restricted breeding distribution in the division. This analysis includes more habitats than are present in the DRP bioregion.

The analysis by Smith *et al.* (1994) is complemented by the analysis of threatened and declining birds in the New South Wales sheep-wheat belt (Reid 1999) which covers the eastern portion of the DRP. In addition to the species formally listed under the *TSC Act*, this analysis identified declining species. Eighty-five species of birds were identified in at least one study of wheatbelt birds to be locally extinct, declining or otherwise at risk and 16

species were identified to be locally extinct, declining or otherwise at risk in at least three studies. These were the emu (*Dromaius novaehollandiae*), painted button-quail (*Turnix varia*), brown treecreeper, chestnut-rumped thornbill (*Acanthiza uropygialis*), southern whiteface (*Aphelocephala leucopsis*), jacky winter (*Microeca fascinans*), red-capped robin (*Petroica goodenovii*), eastern yellow robin (*Eopsaltria australis*), white-browed babbler (*Pomatostomus superciliosus*), varied sittella (*Daphoenositta chrysoptera*), crested shrike-tit (*Falcunculus frontatus*), crested bellbird, rufous whistler (*Pachycephala rufiventris*), restless flycatcher (*Myiagra inquieta*), white-browed woodswallow (*Artamus superciliosus*) and dusky woodswallow (*Artamus cyanopterus*). All of these species are found within the DRP. They occur in temperate eucalypt woodland habitats and represent a suite of formerly common and widespread bird species of the woodlands of the DRP that is in decline.

Traill and Duncan (2000) also assessed the conservation status of woodland birds in NSW and defined the eastern population of the crested bellbird as an endangered population, and another ten species as 'near threatened', as defined by IUCN criteria. They also defined a temperate woodland bird community and suggested that this community satisfies the criteria required for listing as an endangered ecological community.

Historical evidence indicates a massive change in the abundance and distribution of the flock bronzewing in the DRP. Collectors and naturalists from 1839 to 1920 recorded this species on a number of occasions on the northern plains in the Narrabri, Moree and Gwydir districts, occasionally in large flocks (thousands) and breeding. In more recent times, there have been few records from the DRP, with the most recent being of a single bird south west of Goodooga in 1988. The decline of this pigeon throughout its range in New South Wales, where it is now only an irregular visitor, has been linked to the spread of livestock and rabbits and their impact on grassland habitats (McAllan 1996).

Waterbird habitats and breeding requirements have also been adversely affected by human activities. Major change to hydrological regimes, combined with clearing and agricultural activities has substantially decreased the amount of inland waterfowl habitat and breeding sites and has changed flooding regimes (Briggs *et al.* 1994).

# 5.4.3 Regionally endemic species and significant populations

No threatened populations of birds have been listed for the bioregion in the *TSC Act* but several species have a large proportion of their total distribution within the bioregion. These include the spotted bowerbird (*Chlamydera maculata*), striped honeyeater (*Plectorhyncha lanceolata*) and plum-headed finch (*Neochmia modesta*). In New South Wales, the red-tailed black cockatoo is closely associated with *Eucalyptus camaldulensis* woodland, requiring the large hollows for nesting (Smith *et al.* 1994). Nearly all records of red-tailed black cockatoos in New South Wales are from the DRP bioregion, primarily in the vicinity of the Barwon-Darling River. This population of the red-tailed black cockatoo may also be isolated from other populations of the species (Simpson *et al.* 1999). The conservation of this population, and the other bird species identified as having large portions of their range within the DRP, will depend on land management within the DRP.

# 5.4.4 Introduced and pest species

Six feral bird species have been recorded from the DRP (Table 5.4, Map 37). The number of records of each species has been included to indicate the severity of the problem posed by these species.

Table 5.4 Fera	l bird	species	recorded	in	the	DRP
----------------	--------	---------	----------	----	-----	-----

Common name	Scientific name	Number of records	Dataset C
mallard	Anas platyrhynchos	4	BA (2), WLA (2)
rock dove	Columba livia	158	BA (101), WLA (55), MD (1), Gwy (1)
house sparrow	Passer domesticus	468	BA (337), WLA (130), Tra, MD (1)
spotted turtle-dove	Streptopelia chinensis	2	BA
common starling	Sturnus vulgaris	1 193	BA (670), AM (3), WLA (488), Tra (>30) Gwy (2)
common blackbird	Turdus merula	9	BA (8), WLA (1)

Key

•		
BA	Birds Australia Dataset	

- WLA Atlas of NSW Wildlife Dataset
- AM Australian Museum Dataset
- Tra Trangie Agricultural Research Centre Faunal Biodiversity Survey
- MD Murray Darling Water Management Action Plan Natural Resources Study (note: some records may have been detected outside the DRP)
- Gwy Fauna Survey for the Gwydir Watercourse

## 5.5 MAMMALS

## 5.5.1 Known species diversity and distribution

There are 1 515 records of 70 species of mammals recorded from the DRP, including 332 records of 17 bat species (Map 38). Historical records indicate that there has been a significant decline in terrestrial mammal species in the bioregion with 23 species known to have occurred in western New South Wales now extinct. The spatial distribution of mammal records per 1:100 000 mapsheets (Map 39) indicates a bias in the location of records, both within the DRP and in comparison with other areas of the state (NPWS 1999c). The majority of mammal records are from the northern portion of the DRP.

Thirty-seven species of native mammals have been recorded in the northern floodplains, as well as nine introduced mammal species (Smith *et al* 1998). Fourteen species of mammals have been recorded from the Macquarie Marshes, including the threatened *Chalinolobus picatus* (little pied bat) (NPWS 1993) and *Saccolaimus flaviventris* (yellow-bellied sheathtail bat) (Wilson *et al.* 1993). Sixteen species of mammal have been recorded in the Narran Lake Nature Reserve; four macropods, the echidna (*Tachyglossus aculeatus*), two dasyurids, the common brushtail possum (*Trichosurus vulpecula*), seven bats and the water rat (*Hydromys chrysogaster*) (NPWS 2000a). Seventeen native mammal species were found in the broader Narran River floodplain study (Smith 1993). No threatened species of mammal have been recorded from Narran Lake Nature Reserve to date but the koala (*Phascolarctos cinereus*) occurs in the general area.

In the Gwydir watercourse study, Spark (1998) recorded nine terrestrial mammal species and 18 bat species. Terrestrial mammals include the narrow-nosed planigale (*Planigale tenuirostris*), common brushtail possum and sugar glider (*Petaurus breviceps*). The

30/09/02

identification of several of the 18 bat species is questionable as they were only identified from echolocation calls and include several species not likely to occur in this area. No unusual bat species were caught in harp traps. The threatened stripe-faced dunnart (*Sminthopsis macroura*) has also been recorded in previous survey of the area (Spark 1998).

The Culgoa and Birrie River floodplain survey in the early 1990s recorded 19 native and seven introduced mammal species (Dick & Andrew 1993). The terrestrial mammal fauna of this area was dominated by dasyurids, with the only native rodent being the water rat in aquatic habitats. The four dasyurid species included the threatened stripe-faced dunnart. Two species of macropod were present, and the regionally rare swamp wallaby (*Wallabia bicolor*) had been reported from nearby properties. There were also three species of arboreal mammal: koala, common brushtail possum and an unidentified *Petaurus* glider. All of these species are of regional significance in this area. Seven species of bats included *Chalinolobus picatus* (little pied bat) and several species which are of conservation concern in the western division.

# 5.5.2 Species of conservation concern

Eight extinct, two endangered and nine vulnerable species listed in the *TSC Act* have been recorded in the DRP (databases; Dickman & Read 1992; Dickman 1993). Recent records of threatened species are mostly confined to the northern tip of the bioregion (Table 5.5, Map 40).

Common name	Scientific name	Legal status	Number of records	Dataset	
platypus	Ornithorhynchus anatinus	VDPLP	6	AM (5), WLA (1)	
spotted-tailed quoll	Dasyurus maculatus	V (subsp. <i>maculatus</i> VMBM), EDPLP	3	WLA	
yellow-footed antechinus	Antechinus flavipes	VDPLP	15	AM (2), WLA (13)	
brush-tailed phascogale	Phascogale tapoatafa	V (subsp. tapoatafa NTMBM), PEDPLP	1	CSIRO	
kultarr	Antechinomys laniger	E1, PEDPLP	8	AM (4), WLA (4)	
stripe-faced dunnart	Sminthopsis macroura	V	22	AM (10), WLA (9), CSIRO (1), Cul (2)	
western barred bandicoot	Perameles bougainville	E4 (subsp fasciata EXMBM)	1	WLA (last recorded in 1840)	
bilby	Macrotis lagotis	E4, VMBM	5	AM (3), WLA (2) (last recorded in 1940)	
koala	Phascolarctos cinereus	V (NTMBM), PEDPLP	167	AM (1), WLA (164), Cul (1), MD (1)	
sugar glider	Petaurus breviceps	PEDPLP	9	AM (2), WLA (1), Boo, Gwy (6)	
squirrel glider	Petaurus norfolcensis	V (NTMBM)	1	WLA	
common ringtail possum	Pseudocheirus peregrinus	EDPLP	2	AM (1), WLA (1)	
common brushtail possum	Trichosurus vulpecula	VDPLP	119	AM (4), WLA (58), Bor (2), Cul (6), Nar (3), Tra (14), Gwy (32)	
burrowing bettong	Bettongia lesueur	E4 (subsp grai EXMBM)	1	WLA (last recorded in 1879)	
brush-tailed bettong	Bettongia penicillata	E4 (subsp <i>penicillata</i> EXMBM)	2 1	WLA (last recorded in 1882)	
northern bettong	Bettongia tropica	E4, EMBM	1	WLA (last recorded in 1840)	
eastern hare-wallaby	Lagorchestes leporides	*E4 (EXMBM)	2	WLA (last recorded in 1863)	
swamp wallaby	Wallabia bicolor	PEDPLP	128	AM (2), WLA (106), Bor (2), Lum, Nar (2), Gwy (16)	
yellow-bellied sheathtail-bat	Saccolaimus flaviventris	V	28	AM (7), WLA (21)	

Table 5.5	Mammal species of conservation concern record	ded in the DRP.
Table 5.5	mammal species of conservation concern record	leu III uie DRF.

#### Darling Riverine Plains Bioregion Background Report

Common name	Scientific name	Legal status	Number of records	Dataset
Gould's long-eared bat	Nyctophilus gouldi	PEDPLP	29	AM (9), WLA (12), Cul (3), Nar (1), Gwy (4)
little pied bat	Chalinolobus picatus	V, NTDBM	14	AM (4), WLA (9), Cul (1)
inland forest bat	Vespadelus baverstocki	V	7	AM (2), WLA (2), MD (3)
white-footed rabbit-rat	Conilurus albipes	*E4	2	WLA (last recorded in 1846)
silky mouse	Pseudomys apodemoides	E1, ExDPLP	1	WLA (historic record – last recorded in DRP near Walgett in 1800)
Gould's mouse	Pseudomys gouldii	*E4	1	WLA (last recorded in 1858)
pale field-rat	Rattus tunneyi	XDPLP	2	WLA
long-haired rat	Rattus villosissimus	V, VDPLP	3	WLA (historic record – last recorded in 1887 in the Tilpa District)

Kev

кеу	
v	Vulnerable under schedule 2 TSC Act (1995) An asterix denotes those species which are also listed as nationally vulnerable under the EPBC Act.
El	Endangered under schedule 1 TSC Act (1995)
E4	Extinct under Schedule 4 TSC Act (1995)
NTDBM	Near threatened as defined by Duncan et al 1999
EXMBM	Extinct as defined by Maxwell et al 1996
EMBM	Endangered as defined by Maxwell et al 1996
VMBM	Vulnerable as defined by Maxwell, et al 1996
NTMBM	Near threatened as defined by Maxwell et al 1996
XDPLP	Extinct in the Western Division of New South Wales as defined by Dickman et al 1993.
ExDPLP	Probably extinct in the Western Division of New South Wales as defined by Dickman et al 1993
EDPLP	Endangered in the Western Division of New South Wales as defined by Dickman et al 1993
PEDPLP	Possibly endangered in the Western Division of New South Wales as defined by Dickman et al 1993.
VDPLP	Vulnerable in the Western Division of New South Wales as defined by Dickman et al 1993
WLA	Atlas of NSW Wildlife Dataset
AM	Australian Museum Dataset
CSIRO	CSIRO Dataset
Bor	Boronga NR Biodiversity Survey
Boo	Boomi and Boomi West NRs Survey
Cul	Culgoa and Birrie River Floodplain Vertebrate Fauna Survey
Lum	Lumeah (Narran Lake NR) Biodiversity Survey
Nar	Vertebrate Fauna Survey of Narran River Floodplain
Tra	Trangie Agricultural Research Centre - Faunal Biodiversity Survey
MD	Murray Darling Water Management Action Plan - Natural Resources Study (note: some records may have been detected outside the DRP)
Gwy	Fauna Survey for the Gwydir Watercourse

The endangered yellow-footed rock-wallaby (*Petrogale xanthopus*) and vulnerable brushtailed rock-wallaby (*Petrogale penicillata*) listed under the *TSC Act* are also predicted to occur in the DRP but these predictions do not include the assessment of the presence of suitable habitat for these species.

Grazing by stock, disturbance by feral mammals and land clearance have been identified as the major current threats to these species of conservation concern (Dickman *et al.* 1993).

#### 5.5.3 Regionally endemic species and significant populations

No threatened populations of mammals have been identified in the bioregion under the *TSC Act*. Populations of swamp wallaby, common brushtail possum, koala and *Petaurus* glider which were recorded in the Northern Floodplains and Culgoa Birrie surveys and are regarded as regionally significant (Smith *et al.* 1998), but are not listed under the *TSC Act*.

# 5.5.4 Introduced and pest species

Twelve feral mammal species have been recorded from the DRP in the databases (Table 5.6, Map 40). The number of records of each species has been included to indicate the severity of the problem posed by these species.

Common name	Scientific name	Number of records	Dataset
cattle (feral)	Bos taurus	105	WLA (90), Bor (15)
dingo and dog (feral)	Canis familiaris	5	WLA
goat (feral)	Capra hircus	121	WLA (88), Cul (20), Lum, MD (13)
horse (feral)	Equus caballus	3	WLA
cat (feral)	Felis catus	58	WLA (42), Lum, MD (6), Gwy (10)
brown hare	Lepus capensis	97	WLA (84), Bor (2), Cul (1), Lum, Nar (4), MD (2), Gwy (4)
house mouse	Mus musculus	393	AM (26), WLA (114), CSIRO (4), Mid(28), Bor (7), Cul (2), Nar (5), Tra (29), MD (9), Gwy (169)
rabbit	Oryctolagus cuniculus	159	WLA (136), Bor (4), Cul (1), MD (18)
sheep (feral)	Ovis aries	4	WLA (4)
black rat	Rattus rattus	4	AM (1), WLA (3)
pig (feral)	Sus scrofa	8,838	AM (1), WLA (8800), Cul (23), Lum, Nar (2), MD (7), Gwy (5)
fox	Vulpes vulpes	304	WLA (262), Mid(1), Bor (1), Cul (3), Lum, Nar (3), Tra (18), MD (9), Gwy (7)

n the DRP.
n

Key

IXCY	
BA	Birds Australia Dataset
WLA	Atlas of NSW Wildlife Dataset
AM	Australian Museum Dataset
CSIRO	CSIRO Dataset
Mid	Midkin NR Flora Fauna Survey
Bor	Boronga NR Biodiversity Survey
Cul	Culgoa and Birrie River Floodplain Vertebrate Fauna Survey
Lum	Lumeah (Narran Lake NR) Biodiversity Survey
Nar	Vertebrate Fauna Survey of Narran River Floodplain
Tra	Trangie Agricultural Research Centre - Faunal Biodiversity Survey
Gwy	Fauna Survey for the Gwydir Watercourse
MD	Murray Darling Water Management Action Plan - Natural Resources Study (note:

some records may have been detected outside the DRP)

Feral pigs are widespread in the Namoi catchment with higher densities in the wetland or riverine environments on the plains, causing considerable damage to vegetation and crops and fouling water supplies. This problem is not confined to that part of the DRP and associated catchments.

30/09/02

# 5.6 SUMMARY AND PROPOSED FURTHER WORK

#### 5.6.1 Summary

Information about the distribution and abundance of the terrestrial vertebrate fauna across the bioregion is based on a few scattered systematic surveys and incidental records. As is illustrated on Maps 30, 32, 35 and 39, there are substantial gaps in the coverage of records and most of the mapsheets have been inadequately sampled. An exception is the number of bird records (5 001-26 785) for the Macquarie Marshes and the northern floodplains which are the most intensively sampled areas. Some mapsheets have no mammal, reptile or amphibian records and the areas with the lowest number of terrestrial vertebrate records are the upper and lower Bogan River. These areas should be targeted for fauna survey.

Planning for future surveys within the DRP should focus on vegetation communities and landscapes that have not been intensively sampled. Habitat preference and expected distribution throughout the bioregion can be predicted from this data. Population viability assessments are also required for threatened vertebrate fauna in the DRP. In summary the status of the four terrestrial vertebrate taxa are shown in Table 5.7. In this table: listed species means those species which are listed under the TSC Act as endangered or vulnerable; species of concern are those species which are considered of concern as outlined in sections 5.2.2, 5.3.2, 5.4.2 and 5.5.2; and predicted listed species are those species listed on the TSC Act which have been predicted to occur within the DRP using bioclimatic analysis.

Taxon	Total recorded species diversity	Listed species (TSC Act)	Species of concern	Predicted listed species (TSC Act)
Amphibians	25	0	5	0
Reptiles	104	6	25	2
Birds	319	40	25	7
Mammals	58	19	8	10

Table 5.7	Summary of	vertebrate	taxa	in	the DR
I able J./	Summary O	ventebrate	lava		THE PI

There are also six feral bird species and 12 feral mammal species known to occur within the DRP.

On the basis of existing records, the Macquarie Marshes and part of the Menindee Lakes have most records of vulnerable species (Map 42). There is an apparent bias in the distribution of threatened species to the areas which have been more intensively surveyed suggesting that the gaps in the distribution of vulnerable species (Map 42) reflect a lack of survey effort rather than an absence of these species.

#### 5.6.2 Proposed further work

Further work related to terrestrial vertebrate fauna in the DRP includes the following:

- collation of all datasets from previous surveys in the DRP;
- carefully located systematic and stratified fauna surveys across the DRP which fill the gaps in the existing survey database as indicated by mapsheets with few records (eg. along the Bogan River);
- targeted fauna surveys for cryptic, rare or other species unlikely to be adequately sampled by systematic methods;
- detailed description of habitats including structural and floristic information on fauna survey sites;
- review of the status of all terrestrial vertebrate fauna occurring in the DRP in order to identify species and populations at risk;
- preparation of nominations for identified species and populations for listing on the *TSC Act* where appropriate;
- preparation of profiles of priority species (threatened, declining and otherwise unusual species);
- population viability analysis and predictive habitat modelling for selected priority species;
- identification of areas of significance for threatened species, communities and populations;
- prioritisation of significant areas for conservation within the normal purchasing/property agreement arrangement;
- preparation of recovery plans for those threatened species and populations not already covered and implementation of recommendations and objectives;
- research priorities to be developed for exotic fauna species in the DRP, including a threat assessment, information about the abundance, impact on native species and communities and most effective control methods.

# 6 OTHER FAUNA

#### 6.1 INVERTEBRATES

Very little is known about invertebrate diversity within the bioregion. Not only is this knowledge of importance for assessing the biodiversity of the area, but invertebrates also perform an essential role in ecosystem function. They are of critical importance as food for many species (such as bats, insectivorous birds, water birds, waders, dasyurids and reptiles) and play an important role as decomposer organisms and in nutrient cycling. Some species can also be agricultural pests. Due to the lack of information about invertebrates, it is not possible to estimate rates of extinction or decline. As invertebrates play a critical role in the functioning of natural systems, improving the information base and therefore the conservation management for this group is critical to any strategy for conserving biodiversity (New 1984; NPWS 1992). A list of invertebrate taxa recorded from the DRP is shown in Appendix G.

#### 6.1.1 Aquatic invertebrates

Rivers and streams exist as a patchwork of habitats, which can be classified into three broad habitat types for aquatic invertebrates. Macrohabitats are the large distinct reaches of the river system; mesohabitats are smaller habitats including the main channel, backwaters, billabongs, effluent creeks and floodplain channels; and microhabitats are the smallest habitat types which include snags (fallen timber), aquatic vegetation and different substrate types.

In a survey of aquatic invertebrates in these three primary habitat types in the Darling River between Bourke and Wilcannia, Sheldon (1995) found insects were the dominant group, comprising 85% of taxa and 81% of individuals. Of these Dipterans (flies) and Coleopterons (beetles) were most abundant. Billabongs had a greater number of taxa and individuals than channel habitats and temporary billabongs had more individuals than permanent billabongs. Overall, river geomorphology was found to significantly influence aquatic invertebrate assemblages through the diversity of mesohabitats and microhabitats it supports. Flow regulation also modifies the assemblage composition by favouring the development of specific microhabitat and isolating mesohabitats (Sheldon 1995).

In the Macquarie Marshes a baseline survey of aquatic invertebrates found 197 taxa of which 85% were insects (65 Coleopteron taxa, 54 Dipterans, 24 Hemipterans). In general, cumbungi swamps, lagoons, slow moving streams and intermittent streams had the greatest number of taxa present (Bray 1994a). *Cherax destructor* (yabby), a common resident in the Marshes, survives dry periods by burrowing into the mud.

#### 01/10/02

# 6.1.2 Terrestrial invertebrates

Dr Robyn Gunning (New South Wales Agriculture, Tamworth) undertakes regular invertebrate surveys for the Department of Agriculture and her survey area includes parts of the DRP. Results of these surveys need to be incorporated into an assessment of the biodiversity of the bioregion. A large collection of invertebrates from around New South Wales is housed at New South Wales Agriculture, Orange.

# 6.2 FISH

# 6.2.1 Known species diversity and distribution

In surveys conducted by New South Wales Fisheries in 1996 and Llewellyn in 1983 of the rivers of the Darling region (including New South Wales tributaries and extending east of the DRP bioregion) 30 fish species were recorded or considered likely to occur (Table 6.1 and Table 6.2). Of these species, 15 were found in the Gwydir River basin, 16 in the Namoi, eight in the Castlereagh, 21 in the Macquarie and 13 in the Darling River (Harris & Gehrke 1997).

Family	Scientific Name	Common Name	Catchment Recorded	
Atherinidae	Craterocephalus stercusmuscarum	flyspecked hardyhead	N, B-D	
Clupeidae	Nematalosa erebi	bony herring	G, N, C, M, D, B-D	
Eleotridae	Hypseleotris sp.	gudgeon	G, N, C, M, D	
Eleotridae	Hypseleotris klunzingeri	western carp gudgeon	B-D	
Eleotridae	Hypseleotris sp1	Lake's carp gudgeon	B-D	
Eleotridae	Hyseleotris sp2	Midgley's carp gudgeon	B-D	
Eleotridae	Mogurnda mogurnda	northern purple-spotted gudgeon	B-D	
Galaxiidae	Galaxias olidus	mountain galaxis	G, N, M, B-D	
Melanotaeniidae	Melanotaenia fluviatilis	crimson-spotted rainbowfish	G, N, M, D, B-D	
Percichthyidae	Macquaria ambigua	golden perch	G, N, M, D, B-D	
Retropinnidae	Retropinna semoni	Australian smelt	G, N, C, M, D, B-D	
Terapontidae	Leiopotherapon unicolor	apon unicolor spangled perch		
Ambassidae	Ambassis castelnaui	olive perchlet	B-D	
Atherinidae	Craterocephalus amniculus	Darling River hardyhead	B-D	
Galaxiidae	Galaxias rostratus	Murray jollytail	Predicted	
Plotosidae	Neosilurus hyrtlii	Hyrtl's tandan	Predicted	
Eleotridae	Philypnodon sp.	dwarf flathead gudgeon	B-D	

Table 6.1	Fish species	known or likely	to occur	in the	<b>Darling Region</b>	n
-----------	--------------	-----------------	----------	--------	-----------------------	---

Key

G = Gwydir River Catchment N = Namoi River Catchment C = Castlereagh River Catchment

M = Macquarie River Catchment D = Darling River Catchment

B-D = Barwon Darling River

Twenty-three fish species are known to occur in the Barwon-Darling River system (Table 6.1 and Table 6.2). This list does not include some species found only in the tributaries and five of the recorded species are introduced (Thoms et al. 1995). Most of the native species are

carnivorous, eating crustaceans, insects and other fish. *Nematalosa erebi* (bony herring) is herbivorous and some other species are omnivores. Two distinct food chains support fish production in the Darling River:

- Nematalosa erebi feed on the algal/bacterial/fungal biofilms on riverbanks, snags, rocks and the algae attached to aquatic plants. Nematalosa erebi are then a food source for the predator species such as Macquaria ambigua (golden perch) and Maccullochella peelii (Murray cod); and
- plant litter washed into the river is consumed by midge larvae and shrimps that are in turn preyed upon by small and medium-sized fish.

Many terrestrial vertebrates rely on these species as they form part of the total food web of wetland habitats.

Fifteen species of fish have been recorded in the Macquarie Marshes, two of which are introduced. The native species include *Nematalosa erebi*, *Macquaria ambigua*, *Melanotaenia fluviatilis* (rainbow fish), *Retropinna semoni* (Australian smelt) and *Hypseleotris klunzingeri* (western carp-gudgeon). Introduced species are *Cyprinus carpio* (European carp) and *Gambusia holbrooki* (gambusia). Diversity and abundance of native fish species is low and appears to be in decline, with species like *Tandanus tandanus* (catfish) once being common but now rarely seen (Harris & Gehrke 1997). The fish diversity and relative abundance in the ephemeral wetlands of the Narran Lakes differs from that in the Macquarie Marshes. Five species were recorded by surveys of Clear Lake, with a high abundance of *Macquaria ambigua* being recorded (NPWS 2000a).

Seven fish species were predicted to occur but were not recorded in surveys of the Darling catchment (Harris & Gehrke 1997). One of these, Hyrtl's tandan (*Neosilurus hyrtlii*), probably only occurs in the Paroo system, which is not part of the DRP, and another, the dwarf flathead gudgeon (*Philypnodon sp 1*), is only known from the Bathurst area, also outside the bioregion. The other unrecorded species were *Ambassis agassizii* (olive perchlet), *Craterocephalus amniculus* (Darling River hardyhead), *Mogurnda adspersa* (purple-spotted gudgeon), *Galaxias rostratus* (Murray jollytail) and *Maccullochella macquariensis* (trout cod).

#### 6.2.2 Species of conservation concern

Three fish species known from the Darling region have been listed under Schedules 3 and 5 of the *Fisheries Management Act (FMA) 1994*, and two of these species are also listed on the *EPBC Act* (Table 6.2). The western populations of two species within the DRP are listed as endangered populations under Schedule 4 of the *FMA 1994*. Reasons for listing of species under this Act include habitat changes due to agricultural practices, spawning failures due to cold water releases from dams, predation by, and competition with, introduced species such as *Perca fluviatilis* and *Gambusia holbrooki*, and construction of barriers to migration and recolonisation (FSC, 2001e). Five species are also considered to be of concern in New South Wales by Fletcher and McVea (2001).

#### Darling Riverine Plains Bioregion Background Report

Family	Scientific Name	Common Name	Catchment Recorded	Status
Atherinidae	Craterocephalus fluviatilis	Murray hardyhead	N, M	E FMAct, VEPBC
Percichthyidae	Maccullochella macquariensis	trout cod	Predicted	*E FMAct
Terapontidae	Bidyanus bidyanus	silver perch	G, N, M, D, B-D	V FMAct, IUCNV
Ambassidae	Ambassis agassizii	olive perchlet	M	CC1
Eleotridae	Philypnodon grandiceps	flathead gudgeon	M	CC1
Galaxiidae	Gadopsis marmoratus	river blackfish	G, N, C, M	CC2
Percichthyidae	Maccullochella peelii	Murray cod	G, N, M, D, B-D	ССЗ
Plotosidae	Tandanas tandanas	freshwater catfish	G, N, M, B-D	CC4

 Table 6.2
 Fish species of conservation concern within the DRP

Key

IUCNV = Classified as vulnerable under IUCN Red List Classifications (Fletcher and McVea 2001)

VEPBC = Listed as vulnerable under the Environment Protection and Biodiversity Conservation Act, 1999

E FMAct = Listed as endangered under Schedule 3 of the Fisheries Management Act, 1994 an asterix denotes that the species is also listed as endangered under the Environment Protection and Biodiversity Conservation Act, 1999

V FMAct = Listed as vulnerable under Schedule 5 of the Fisheries Management Act, 1994

CC1 = of conservation concern due to reduced distribution and abundance inland (Fletcher and McVea 2001)

CC2 = of conservation concern due to susceptibility to increased sediment load (Fletcher and McVea 2001)

CC3 = of conservation concern due to reduced and fragmented distribution (Fletcher and McVea 2001)

CC4 = of conservation concern due to scarcity in many inland habitats (Fletcher and McVea 2001)

G = Gwydir River Catchment

N = Namoi River Catchment

C = Castlereagh River Catchment

M = Macquarie River Catchment

D = Darling River Catchment

B-D = Barwon-Darling River

The distribution and population size of many native fish species within the Murray-Darling system have contracted markedly as a result of changes in the rivers (Morton *et al.* 1995). Threats in this river system include river diversion, over-fishing, water quality (salinity, eutrophication) and the impact of introduced species, particularly *Cyprinus carpio*, *Perca fluviatilis* (redfin perch) and *Gambusia holbrooki*. The significant change in the natural pattern of high and low flows has also had an impact on the two fundamental food webs in the system. Biofilms on riverbanks are now constrained to a single narrow strip, rather than a broad band, because river heights are tightly controlled. Significant quantities of plant litter now lie unused on the floodplain and in anabranches for much longer periods. River flow diversion also creates another, little acknowledged, problem with many small fish being sucked from the river into irrigation systems and lost (Harris 1995).

The construction of weirs and dams has had a significant effect on the life cycle of many species. Some species spawn in one part of the river system, use a different part as a nursery area and then disperse into a third area for growth into adults. *Macquaria ambigua* spawn during floods in lowland reaches of rivers, the young move into the floodplain or river-margin nurseries and finally travel upstream in river channels. *Maccullochella peelii* (Murray cod) make upstream spawning migrations using anabranches and flood-runners and then make a precise homing migration to their original territory. These fish therefore require the survival of each of these habitats and the maintenance of free passage between them. The scale of

115

movements varies between species: the migratory species *Macquaria ambigua* and *Bidyanus bidyanus* (silver perch) can travel the length of the Murray-Darling system, while some small species such as hardyheads and gudgeons require only a few kilometres of river to complete their life cycle. Obstruction of migratory movements can lead to the extinction of populations and species and this problem requires large scale change to river management to be effective (Harris 1995). The NSW Rivers survey found that there were proportionally more native species than introduced species in unregulated rivers and 13 native fish species showed a negative response to river regulation (Harris & Gehrke 1997).

The severity of the decline in fish diversity and abundance in this system has not been fully documented, although some significant falls have been documented in catches of *Maccullochella peelii*, *Tandanus tandanus* and the near disappearance of *Bidyanus bidyanus* from the Darling. Overall, in New South Wales rivers 62% of native fish have undergone reductions in range and/or abundance, suggesting that they are more vulnerable to disturbance than was previously thought. *Maccullochella peelii* has undergone a significant reduction in range and abundance and is now relatively uncommon in many areas (Harris & Gehrke 1997).

# 6.2.3 Regionally endemic species and significant populations

Two significant populations of fish have been identified as occurring in the DRP. The population of *Mogurnda adspersa* in western New South Wales has been listed as an endangered population under the *FMA 1994*. This species was once widespread throughout the Murray-Darling system and in coastal streams. The eastern population now occurs in coastal drainages north of the Clarence River, but its distribution throughout the Murray-Darling system is very limited and has significantly declined in recent years. There has been only a single record of this species in the Murray-Darling since 1983. These eastern and western populations may be genetically distinct. The causes of the decline of the western populations of this species are thought to include predation by *Gambusia holbrooki* and *Perca fluviatilis*, habitat loss and rapid fluctuations in water levels as a result of water regulation, which affects reproduction and recruitment (FSC 2001e).

The Fisheries Scientific Committee has also listed the western population of *Ambassis* agassizii as an endangered population under the *FMA 1994*. This population has declined seriously in recent decades and is now possibly absent from the majority of Murray-Darling waterways (FSC 2001e).

Regionally endemic species include *Gadopsis bispinosus* (two-spined blackfish), *Galaxias rostratus*, *Melanotaenia fluviatilis* (Australian rainbowfish), *Maccullochella peelii* and *Bidyanus bidyanus* (Morton *et al.* 1995).

# 6.2.4 Introduced fish species

Of all rivers within NSW, the Darling River catchment contains the greatest diversity of introduced species, with six being present. These species are *Cyprinus carpio*, *Carassius auratus* (goldfish), *Gambusia holbrooki*, *Perca fluviatilis*, *Oncorhynchus mykiss* (rainbow trout) and *Salmo trutta* (brown trout). The two trout species and *Perca fluviatilis* are probably not present in the DRP bioregion, preferring the higher reaches of the Darling tributaries. Introduced species represented 25.1% of the total fish catch in the Darling system (Harris and Gehrke 1997).

Family	Scientific Name	Common Name	Catchment Recorded	
Atherinidae	Carassius auratus	goldfish	G, N, C, M, D, B-D	
Cyprinidae	Cyprinus carpio	European carp	G, N, C, M, D, B-D	
Percidae	Perca fluviatilis	redfin perch	G, M, D, B-D	
Poeciliidae	Gambusia holbrooki	gambusia	G, N, C, M, D, B-D	
Salmonidae	Oncorhynchus mykiss	rainbow trout	M	
Salmonidae	Salmo trutta	brown trout	M	
Salmonidae	Salvelinus fontinalis	brook trout	M	
Cyprinidae	Tinca tinca	tench	B-D	

 Table 6.3
 Introduced fish species recorded within the Barwon-Darling Region

Key

G = Gwydir River Catchment

N = Namoi River Catchment

C = Castlereagh River Catchment

M = Macquarie River Catchment D = Darling River Catchment B-D = Barwon Darling River

# Gambusia

*Gambusia holbrooki* have been implicated in the decline in abundance or range of 35 fish species world-wide, and there is circumstantial evidence that several Australian native fish species have been adversely affected by the spread of this species. Predation by Gambusia has been listed as a key threatening process under the *TSC Act*, primarily because of predation of tadpoles and eggs of some frog species in eastern New South Wales. The impact of Gambusia on native fish species occurs through a variety of mechanisms including direct competition for resources, interference, competition and predation. The species is an adaptable generalist predator, which feeds on a wide range of both terrestrial and aquatic organisms (Harris & Gehrke 1997).

#### European carp

Numbers of European carp increased greatly in the Macquarie and Bogan River system in the mid-1970s, assisted by the floods of 1974 and 1975 (Macquarie 2100 plan 1999). It has been estimated that European carp make up 50% of the total biomass in the river. European carp damage the river habitat by increasing water turbidity, decreasing water plant diversity and abundance, increasing water nutrients, increasing algal concentrations by preying on zooplankton, reducing native fish numbers, decreasing small insect numbers and eroding stream banks (King 1995). European carp are the dominant fish species of the Murray-Darling system. Their abundance is demonstrated at one site in the lower reaches of the Bogan River, where there was an average of one European carp per square metre of river surface area. Flow regulation has allowed the development of suitable habitat for European carp while promoting the destruction of suitable habitat for the less sedentary native species (Harris & Gehrke 1997).

# 6.3 SUMMARY AND PROPOSED FURTHER WORK

## 6.3.1 Summary

The knowledge of invertebrate biodiversity within the DRP is extremely limited but it is essential for a variety of reasons. In addition to their own contribution to the biodiversity of the ecosystem, invertebrate species are fundamental to the survival of many vertebrate species as a food resource, can be used as indicator species for land health and are an essential component of ecosystem function. It is also important to recognise that the impact of land management on invertebrate populations is not necessarily restricted to the DRP for example, the bogong moths which breed in the floodplains of the DRP are an essential food source for the threatened mountain pygmy possum (*Burramys parvus*) when they migrate to the alpine regions prior to winter and also have important cultural significance to Aboriginal people in the alpine regions.

Although more information is available about the diversity of aquatic invertebrates than terrestrial invertebrates in the DRP, this information is still insufficient to classify aquatic habitats such as wetlands as critical habitats for waterbirds. Like the bogong moth, many of the aquatic invertebrates can have an impact on vertebrate biodiversity beyond the DRP bioregion.

The health of fish populations can also affect the conservation of terrestrial vertebrates. Research into the distribution, abundance and status of fish in New South Wales is primarily the responsibility of NSW Fisheries, but as the DRP is a fluvial environment the health of the rivers and the fish fauna is an essential component of the overall conservation of this bioregion.

#### 6.3.2 Proposed further work

Further work related to the full range of fauna in the DRP includes the following:

- continued survey of aquatic invertebrates across the variety of wetlands in order to determine the significance of each wetland for the maintenance of waterbird populations;
- collation of existing information about terrestrial invertebrates and determination of priorities for further work, especially in relation to terrestrial vertebrate conservation strategies;
- assessment of terrestrial invertebrates critical for the survival of threatened vertebrate species;
- assessment of information relating to the fish fauna and determination of priorities for further work, especially in relation to terrestrial vertebrate conservation strategies; and
- further research into the relationship between invertebrate diversity and abundance and flood events in the various river catchments within the DRP.

# 7 ECOLOGICAL AND THREATENING PROCESSES

# 7.1 ECOLOGICAL PROCESSES

The State Biodiversity Strategy requires the maintenance of ecological processes such as nutrient cycling, soil formation and hydrological processes.

# 7.1.1 Nutrient cycling and soil formation

Nutrients are essential for the growth of plants and include potassium, nitrogen, magnesium, calcium, iron and phosphorus. Nutrients are cycled through an ecosystem by various mechanisms including animals eating plants and depositing faeces, rain and groundwater flows washing nutrients from one place to another, wind and water erosion of soils transporting nutrients, soil fauna such as microbes and invertebrates, and uptake of nutrients by plants followed by subsequent decomposition and return of nutrients to the soil. These processes ensure continuous cycling of nutrients through the system. Fluctuation or disruption of nutrient cycles may be caused by factors such as removal of vegetation, bushfire and drought. (APASE 2001)

Soil formation processes involve the continuous breaking down of rock material through physical, chemical and biological mechanisms. This is affected by the parent rock type, living organisms (e.g. fungi, burrowing insects, animals and man), climate, topography and time. Soil formation processes may take a very long time and the parent rock type mostly determines the soil characteristics. Soil formation processes can be disrupted by erosion, clearing of vegetation and agriculture. Deep rooted trees and shrubs act as nutrient "pumps" for weathering substrates from between ten and 20m below the surface (Nix, H., ANU, pers.com 2001).

# 7.1.2 Hydrological regimes

The Mehi, Macintyre, Namoi and Macquarie Rivers, and Moomin, Carole, Gunningbar, and Duck Creeks are regulated rivers and parts of the Gwydir and Darling Rivers are also regulated. Regulated rivers are those that "have large dams supplying irrigation water (and some town and industrial water) for substantial distances downstream. Downstream tributary inflows are typically supplemented during the irrigation season, resulting in fairly stable and unnaturally high water levels. River flow is substantially reduced during the non- or low-irrigation seasons. At any time of year in periods which would normally have high or very high flow, flows may be substantially reduced by the trapping of water in a large dam" (EPA 2001). River Management Committees are considering and implementing environmental flows to improve this flow reduction.

The Castlereagh River and all other streams within the Castlereagh catchment in the DRP, the Bogan River, Whalan Creek, Thalaba Creek, Marra Creek, and Talyawalka Creek are classified as unregulated rivers. Unregulated or uncontrolled streams are those streams where "flow patterns are largely natural. Flows can occur in these streams from local runoff. They are typically ephemeral (flowing only during floods and freshes). Frequently, they open into or flow through wetlands and billabongs" (EPA 2001).

The Barwon, Culgoa, Birrie, Bokhara, Narran, and Boomi Rivers, the Gwydir Watercourse and Pian Creek, and the parts of the lower Gwydir, lower Macquarie and upper Darling Rivers are classified as controlled rivers with reduced flow. Controlled rivers with reduced flows include:

- 1. "River reaches downstream of the major regulated sections where the water is extracted or diverted. Flow is generally reduced throughout the year. Water is delivered from the main stream for stock, domestic, some irrigation, and town water supplies several times a year.
- 2. Sections of rivers immediately below town water supply dams, where water is diverted directly from the dam. Flows can be substantially reduced throughout the year, though special environmental releases may be possible" (EPA 2001).

The majority of the bioregion is categorised as either over-extracted in relation to groundwater or with an extraction level of greater than 100% of the sustainable yield for groundwater systems. Two smaller areas in the east and south of the bioregion have a total extraction level of between 70 and 100%. The remainder of the bioregion has an abstraction of greater than 30% sustainable yield. This area is mostly the Darling riverine corridor of the bioregion (EPA 2000).

EPA (2000) lists good-quality (or low-salinity) ground water as that found in aquifers including those in the Darling River corridor. The yields from aquifers within the Darling River corridor are generally low and more suitable for domestic and stock use or small-scale irrigation (for example, for orchards). Aquifers that have good-quality water and high yields within the DRP include the river corridors of the Namoi and Upper Gwydir. These aquifers are used mainly for irrigated agriculture and stock watering, but potable water extraction is also an important use. Ground water from the aquifers bounded by the Lachlan, Darling and Bogan rivers and the south-western corner of the State is generally of poor quality or extremely low-yielding (EPA 2000).

01/10/02

Contamination of groundwater by pesticides has been recorded in the lower Namoi Valley but monitoring of pesticides in groundwater is limited and further sampling and monitoring is required to assess accurately levels of contamination (EPA 2000).

# 7.2 LISTED AND POTENTIAL THREATENING PROCESSES

Key threatening processes listed under the *TSC Act* are those that threaten, or may have the capability of threatening, the survival or evolutionary development of species, populations or ecological communities. Eight of the key threatening processes (KTPs) listed under Schedule 3 of the *TSC Act* affect the ecology of the DRP bioregion. A preliminary determinations has also been made by the NSW Scientific Committee to support the listing of the 'competition with feral honeybees *Apis mellifera*' as a KTP (NPWS 2001A).

The Fisheries Management Act 1994 (NSW) (FMA 1994) also lists key threatening processes. The NSW Fisheries Scientific Committee has made final recommendations to list 'degradation of native riparian vegetation along New South Wales watercourses', 'removal of large woody debris', and 'introduction of fish to fresh waters within a river catchment outside their natural range' as key threatening processes under the FMA 1994. The Fisheries Scientific Committee has also made a recommendation to list 'installation and operation of instream structures that modify flow' as a key threatening process under the FMA 1994.

The *EPBC Act* lists nine KTPs of relevance to the DRP. Some of these identify the same process as listed on the *TSC Act* but may define them differently (Environment Australia 2001c).

# 7.2.1 Listed Threatening Processes

# **High frequency fire**

'High frequency fire resulting in the disruption of life cycle processes in plants and animals and loss of vegetation structure and composition' has been listed as a key threatening process under the *TSC Act*. The NSW Scientific Committee defines high frequency fire as 'two or more successive fires close enough together in time to interfere with or limit the ability of plants or animals to recruit new individuals into a population, or for plants to build up a seedbank sufficient in size to maintain the population through the next fire' (NPWS 2001A). The rate of decrease of woody vegetation across New South Wales between 1990 and 1995 due to bushfires has been estimated to be 33 520 ha / year. 66% of this area of woody vegetation is expected to regenerate quickly (Bureau of Rural Sciences 1999).

Threatened species known from the DRP likely to be affected by high frequency fires include *Swainsona plagiotropis*, glossy black-cockatoo, malleefowl, rufous bettong, black-striped wallaby, spotted-tailed quoll and squirrel glider (NPWS 2001a). Species not yet listed but occurring in the DRP that could become threatened by high frequency fires include feathertail glider (*Acrobates pygmaeus*), common ringtail possum, yellow-footed antechinus (*Antechinus flavipes*) and sugar glider (*Petaurus breviceps*) (NPWS 2001a).

# Anthropogenic climate change

Anthropogenic climate change is listed as a key threatening process under the *TSC Act* and the *EPBC Act*. Natural climate change has been a major ecological driving force throughout geological history but there is evidence to suggest that modification of the environment by

humans may cause future climate change. Many landscapes in New South Wales, including the DRP, are highly modified and the ability of organisms to survive climate change through dispersal will be limited (Brasher & Pittock 1998). The EBPC Act also specifically lists the impact of greenhouse emissions.

Species that would be at risk from anthropogenic climate change include those that have long generations, poor mobility, narrow ranges, specific host relationships, isolated and specialised species, and those with large home ranges (Hughes & Westoby 1994). Threatened species recorded within the DRP that would be at risk from anthropogenic climate change in New South Wales include malleefowl, plains-wanderer, red-tailed black-cockatoo and regent parrot (NPWS 2001a).

#### **Predation by the feral cat** (*Felis catus*)

Predation by the feral cat is listed as a key threatening process under the *TSC Act* and the *EPBC Act*. Many species are threatened by predation from cats including species already listed as threatened and those at risk of becoming threatened. Small mammals such as the sandy inland mouse and ground-nesting birds are particularly at risk (NPWS 2001a). The malleefowl (*Leipoa ocellata*) is one species listed by the Commonwealth Threat Abatement Plan for Predation by Feral Cats which is perceived to be further threatened by this process (Environment Australia 1999c).

#### **Predation by the European red fox (Vulpes vulpes)**

Predation by the European red fox is listed as a key threatening process under the TSC Act and the EPBC Act. Species threatened by predation from foxes include species already listed as threatened and at risk of becoming threatened. This includes some larger arboreal species such as the common brushtail possum that are in significant decline in the DRP bioregion. The malleefowl (Leipoa ocellata) is one species identified under both the Commonwealth Threat Abatement Plan for Predation by the European Red Fox (Environment Australia 1999d) and the NSW Draft Threat Abatement Plan (NPWS 2001c). Other species identified under the NSW Draft Threat Abatement Plan as high priority species for fox control recorded within the DRP are the bush stone-curlew (Burhinus grallarius), chestnut quail thrush (Cinclosoma castanotus), flock bronzewing (Phaps histrionica), Australian bustard (Ardeotis australis), Australasian bittern (Botaurus poiciloptilus), brolga (Grus rubicunda), woma (Aspidites ramsayi), and the western blue-tongued lizard (Tiliqua occipitalis). The medium priority species, spotted tail quoll (Dasyurus maculatus) and brush-tailed phascogale (Phascogale tapoatafa). Foxes have also been identified as being a vector for bitou bush (Chrysanthemoides monilifera rotundata) (NPWS 2001a). Priority areas for fox control within the DRP include the Macquarie Marshes and Narran Lakes (NPWS 2001c)

#### Predation by gambusia (Gambusia holbrooki)

Predation by the gambusia is listed as a key threatening process under the *TSC Act. Gambusia holbrooki* preys upon eggs and tadpoles of several frog species, particularly the bell frogs (*Littoria spp.*) (NPWS 2001a). Due to the largely aquatic nature of the bioregion, and records of *Gambusia holbrooki* within the waterways, this process is likely to threaten species of the DRP.

# Competition and land degradation by Feral Goats (Capra hircus)

Competition and land degradation by the feral goats is listed as a key threatening process under the *EPBC Act.* A variety of habitats, particularly the semi-arid habitats, in the DRP have been successfully occupied by feral goats. They compete with native fauna for food, water and shelter and threaten the survival of some native plant species. The malleefowl (*Leipoa ocellata*) is one species listed under the Commonwealth Threat Abatement Plan for Competition and Land Degradation by Feral Goats known to be further threatened by this process. Plant species within the DRP seriously affected by this process include *Alectryon oleifolius, Santalum acuminatum, Santalum spicatum* and *Capparis mitchelli* (Environment Australia 1999e).

## Competition and land degradation by feral rabbits (Oryctolagus cuniculus)

Competition and land degradation by feral rabbits is listed as a key threatening process under the *EPBC Act.* Rabbits inhibit regeneration of native vegetation (Crisp 1978; Lange & Graham 1983; Cooke 1987), compete with native fauna for food (Dawson & Ellis 1979) and shelter (Martin & Sobey 1983; Priddel *et al.* 1995), support populations of introduced canids and felids (Catling 1988), and cause soil erosion (McManus 1979; Norman 1988). The malleefowl (*Leipoa ocellata*) is one species listed under the Commonwealth Threat Abatement Plan for Competition and Land Degradation by Feral Rabbits which is perceived to be further threatened by this process with rabbits attracting predators to this species (Environment Australia 1999f).

# Predation, habitat degradation, competition and disease transmission by feral pigs (Sus scrofa)

Predation habitat degradation, competition and disease transmission by feral pigs is listed as a key threatening process under the *EPBC Act*. Feral pigs prey on bird chicks, reptiles, reptile and bird eggs, frogs, soil organisms, invertebrates, and plants. They cause habitat changes by destroying plants, reducing regeneration of native plants, changing floristic composition, altering soil structure, enhancing invasion and spread of weed species, increasing access for other predators, reducing the amount and quality of water available, spreading exotic earthworms and creating suitable habitat for disease vectors such as the root-rot fungus *Phytophthora cinnamomi* (Environment Australia 2001c).

# Invasion of native communities by *Chrysanthemoides monilifera subsp. rotundata* (bitou bush)

Invasion of native communities by *Chrysanthemoides monilifera* subsp. *rotundata* (bitou bush) is listed as a key threatening process under the *TSC Act*. This key threatening process has a deleterious impact on several threatened species, populations and endangered ecological communities in coastal NSW (NPWS 2001a). The threat posed to native communities by this weed is substantially less in the DRP but there is an infestation of *Chrysanthemoides monilifera* at Menindee and this weed species is recorded for the DRP in the NPWS Wildlife Atlas (Appendix D).

#### Clearing of native vegetation and land clearance

Clearing of native vegetation is listed as a key threatening process under the *TSC Act* and land clearance is listed as a key threatening process under the *EPBC Act*. Clearing of vegetation results in habitat loss and fragmentation and a decline in the quality of habitat for a number of species across a wide range of ecosystems (EPA 2000). The NSW Scientific Committee

(NPWS 2001a) defines clearing as:

- loss or modification of native vegetation for cropping, establishment of plantations or for improved pasture;
- loss or modification of native vegetation for urban development;
- loss or modification of native vegetation for development of industry and infrastructure (*eg* quarries, mines, factory sites, dams, roads, railways, powerlines); and
- clearing of understorey (and/ or replacement by exotic species) for example, along roadsides.

EPA (2000) states that 'vegetation clearance is the single greatest threat to terrestrial biological diversity in New South Wales and is still causing significant biodiversity losses in the State'. NPWS (2001a) outline the impacts of clearing on biodiversity as:

- destruction of habitat resulting in loss of local populations of individual species;
- expansion of dryland salinity;
- riparian zone degradation;
- increased greenhouse gas emissions;
- increased habitat for exotic species;
- loss of leaf litter layer; and
- loss or disruption of functioning ecological interactions.

Many threatened species of flora and fauna and ecological communities occurring in the DRP are threatened by clearing. These include the seven mammals, three reptiles, 24 bird species and five plant species (NPWS 2001a).

# Dieback caused by *Phytophthora cinnamomi* (cinnamon fungus)

Dieback caused by Phytophthora cinnamomi is listed as a key threatening process under the *EPBC Act*. Dieback in plants caused by *Phytophthora cinnamomi* is mainly a problem in other bioregions and states or territories and it has not yet been recorded in western New South Wales. This lack of data on the fungus is justified by climatic variables not being suitable in the area because it is not humid enough and that the cost of undertaking extensive mapping of the fungus nationally is extreme (Environment Australia 1999a, 1999b). Several species present in the DRP have the potential to be adversely affected.

#### Psittacine circoviral (beak and feather) disease

Psittacine circoviral disease is listed as a key threatening process under the *EPBC Act*. Psittacine Circoviral disease affects parrots and their allies (Psittacines) and is usually fatal. The virus is long-lived and has the potential to persist in nest hollows causing their long-term contamination. The virus is widespread in wild Psittacines, including in galahs (*Cacatua roseicapilla*) and sulphur-crested cockatoos (*C. galerita*). Potentially catastrophic losses could occur if an infestation was to occur in bird populations that had been dramatically reduced (Environment Australia 2001c). It has been specifically listed as a KTP for nationally endangered parrots, none of which have been recorded within the DRP but species such as the superb parrot could also be at risk. No threat abatement plan has been prepared for this KTP.

#### **Removal of large woody debris**

Removal of large woody debris has been listed as key threatening process under the *FMA 1994*. Large woody debris includes "large masses of trees or shrubs that have fallen or that have been washed into rivers and streams" (FSC 2001a). Large woody debris (FSC 2001a):

- provide habitat for benthic plants;
- lead to organic enrichment by capturing detritus and contributing to secondary production by degradation of the debris itself;
- provide refuges from predators and interactions between competitors for fish and invertebrates;
- provide velocity refuges that minimise energy costs of swimming;
- provide spawning sites essential for successful reproduction;
- provide home range markers for territorial and migratory fish species;
- provide refuge and spawning habitats in the riparian zone during overbank flooding;
- assist in erosion prevention by stabilising sediments of stream banks and riparian zones; and
- assist in the scouring of deep holes adjacent to woody debris which acts as temperature and drought refuges.

Threatened fish species that occur within the DRP and which are affected by this process include trout cod (*Maccullochella macquariensis*) and silver perch (*Bidyanus bidyanus*) (FSC 2001a).

# Degradation of native riparian vegetation along New South Wales water courses

'Degradation of native riparian vegetation along New South Wales water courses' has been listed as a key threatening process under the FMA 1994. The Fisheries Scientific Committee defines riparian vegetation as "any vegetation on land which adjoins, directly influences, or is influenced by a body of water" (FSC 2001b). Degradation of native riparian vegetation includes invasion of riparian vegetation by non-native species. Negative effects of degradation of native riparian vegetation include increased amounts of sediment and nutrients via runoff and increased light penetration to the waterbody leading to increased algal growth and smothering of benthic communities, reduced inputs of organic carbon which are a major energy source in most stream ecosystems, reduced inputs of large woody debris entering the system leading to a reduction in spawning and habitat sites of several fish and aquatic invertebrates, destabilisation of river banks, and reduced overhanging riparian vegetation leading to decreased shelter and shade for fish. Threatened fish species recorded within the DRP affected by this process include trout cod (Maccullochella macquariensis), Murray hardyhead (Craterocephalus fluviatilis), and silver perch (Bidyanus bidyanus) and the endangered populations of purple-spotted gudgeon (Mogurnda adspersa), and olive perchlet (Ambassis agassizii) (FSC 2001b).

#### Introduction of fish to fresh waters within a river catchment outside their natural range

'Introduction of fish to fresh waters within a river catchment outside their natural range' is listed as a key threatening process under the *FMA*, 1994. Introduced fish recorded in the DRP (brown trout (*Salmo trutta*), rainbow trout (*Onchorynchus mykiss*), European carp (*Cyprinus carpio*), goldfish (*Carassius auratus*), gambusia (*Gambusia holbrooki*) and redfin perch (*Perca fluviatilis*)) all have self-sustaining populations within the waterways of New South Wales (FSC 2001c). Introduced fish affect populations of native fauna and flora by direct predation, competition for food, competition for spawning localities, competition for habitat, habitat degradation through uprooting vegetation and disturbance of sediments and promotion of the spread of diseases in native species. Threatened fish species recorded within the DRP affected by this process include Murray hardyhead (*Craterocephalus fluviatilis*), trout cod (*Maccullochella macquariensis*), and silver perch (*Bidyanus bidyanus*) the endangered populations of olive perchlet (*Ambassis agassizii*), and purple-spotted gudgeon (*Mogurnda*)

adspersa) (FSC 2001c).

#### 7.2.2 Potential Threatening Processes

#### **Competition from honeybees (***Apis mellifera***) (preliminary determination)**

The NSW Scientific Committee have made a preliminary determination to list competition from honeybees as a key threatening process under the *TSC Act*. Breeding colonies of honeybees compete with native hollow-dependant fauna for tree hollows. At least 20% of bird species are hollow dependant (Saunders *et al.* 1982) and all native arboreal marsupials depend on tree hollows except the koala (Lindenmayer *et al.* 1991). Threatened species likely to be affected by competition from feral honeybees include the squirrel glider, Major Mitchell's cockatoo, glossy black-cockatoo and superb parrot (NPWS 2001a).

Honeybees, both feral and managed, often remove up to 80% of the floral resources produced by plants, and this may result in the displacement of native fauna such as honeyeaters and native bees which rely on these resources (Paton 1993, 1996, 2000; Sugden & Pyke 1991; Sugden *et al.* 1996). Apiary has an unmeasured impact on biodiversity and some studies have shown that where nectar and pollen resources are limited *Apis mellifera* may reduce the degree of seed set in some plant species (Gibbs & Muirhead 1998; Paton 1996; Pyke & Blazer 1985).

# Alteration to the natural flow regimes of rivers and streams and their floodplains and wetlands (preliminary determination)

The NSW Scientific Committee has made a preliminary determination to list 'alteration to the natural flow regimes of rivers and streams and their floodplains and wetlands' as a key threatening process under the *TSC Act*. The NSW Scientific Committee has found that this process is recognised as a major factor contributing to loss of biological diversity and ecological function in aquatic ecosystems, including floodplains (NPWS 2001a). The NSW Scientific Committee describes alterations to natural flow regimes as either reducing or increasing flows, altering seasonality of flows, reducing frequency, duration and magnitude of flow events, altering water levels and increasing the rate of fall of water levels (Walker 1985; Cadwallader & Lawrence 1990; Gehrke *et al.* 1995; Kingsford 1995. Maheshwari *et al.* 1995; Robertson *et al.* 1999, 2001; NPWS 2001a).

A high proportion of flow alterations to the majority of streams across New South Wales have had a major impact on the pattern of natural flows in these waterways. Alteration of flows reduces habitat by changing the area, frequency and duration of flooding of floodplains and terminal wetlands. Increasing flows causes more permanent flooding of wetlands, riparian zone degradation, increased habitat for invasive species, and loss or disruption of ecological function. Threatened species recorded within the DRP affected by this process include the blue-billed duck, and freckled duck (NPWS 2001a).

# Installation and operation of instream structures that modify flow (proposed recommendation)

The Fisheries Scientific Committee has made a recommendation to list 'Installation and operation of instream structures that modify flow' as a key threatening process under the *FMA*, 1994. The Fisheries Scientific Committee identifies instream structures which modify flow as including dams, weirs, navigation locks, floodgates, culverts, flow regulators, levee banks, erosion control structures and causeways (FSC 2001d). Ecosystem effects related to

these structures include: cold water releases from dams impair spawning, growth, recruitment, feeding and other life cycle processes in native fish species; present barriers to migration of native fish species and provide ideal habitat for invasive species; changes of seasonality and variability of flow regimes disrupt natural environmental cues necessary for reproductive cycles in native fish, reduction in total availability of water for riverine ecosystems, and interrupt or change natural processes of sediment deposition, erosion and transport which result in loss of fish habitat including important feeding and breeding sites. Threatened fish species recorded in the DRP affected by this process include Murray hardyhead (*Craterocephalus fluviatilis*), trout cod (*Maccullochella macquariensis*), and silver perch (*Bidyanus bidyanus*) and endangered populations of olive perchlet (*Ambassis agassizii*) and purple-spotted gudgeon (*Mogurnda adspersa*) (FSC, 2001d).

#### 7.3 WEEDS AND PEST ANIMALS

#### 7.3.1 Weeds

The invasive and degrading nature of environmental weeds poses a significant threat to the management of remnant vegetation and the conservation of native fauna and flora. Weed problems throughout this bioregion are becoming progressively worse, exacerbated by land degradation, the increased mobility of vehicles and population pressures. Weeds can compete vigorously with native plants for resources, affecting the microclimate and increasing the susceptibility of native plants to disease. Weeds also generally provide poor habitat for native fauna when compared with native plants. The impact of weed invasion on vegetation communities increases with a decrease in the size of remnant native vegetation communities.

Aquatic weeds such as *Eichhornia crassipes* and floodplain weeds such as *Phyla canescens* are an especially significant problem for the extensive wetlands and rivers of this bioregion. In Narran Lakes Nature Reserve noogoora burr (*Xanthium occidentale*) and Bathurst burr (*Xanthium spinosum*) are common along the river. Golden dodder (*Cuscuta campestris*) is a weed that has invaded the wetlands, particularly the lignum communities (NPWS 2000a). In the Macquarie Marshes Nature Reserve, lippia (*Phyla cansecens*) has also become a common weed (Shelly, D., DLWC, pers. com. Dec. 2001).

Bitou bush is the only weed of national significance which has been recorded within the DRP (National Weeds Strategy Executive Committee 1999). Only two records of this species are listed in the DRP databases (Section 4.1.1).

Declared noxious weeds in the DRP and the area for which they are declared are listed in Table 7.1 and Appendix D lists all exotic flora recorded within the DRP.

Table 7.1

Declared noxious weeds occurring within the DRP

Scientific Name	Common Name	Categories	Area Declared
Alternanthera pungens	khaki weed	W2	W
Heliotropium amplexicaule	blue heliotrope	W2	Bo, C, L, Nbi, Nmn
Raphanus raphanistrum	wild radish	W2	L, P
Cuscuta campestris	golden dodder	W2	Bo, Bk, Bre, CD, C, L, MP, Nbi, Nmn, P, U, W
Sorghum halepense	Johnson grass	W2	Bo, Bk, Bre, CD, C, L, MP, Nbi, Nmn, P, U, W
Cenchrus incertus		W2	Bk, Bre, C, L, MP, Nbi, Nmn, P, W
Cestrum parqui	green cestrum	W2	Bo, Bk, Bre, CD, C, MP, Nbi, Nmn, P, U
Lycium ferocissimum	African boxthorn	W2	Bk, Bre, CD, C, L, MP, Nbi, P, U, W
Solanum rostratum	pincushion nightshade	W2	L
Ibicella lutea	yellow-flowered devil's claw	W2, W3	W, L, P
Asphodelus fistulosus	onion weed	W3	W
Xanthium occidentale	noogoora burr	W3	Bo, Bk, Bre, C, L, MP, Nbi, Nmn, P, W
Xanthium orientale	Californian burr	W3	Bo, Bk, Bre, C, L, MP, Nbi, Nmn, P, W
Xanthium spinosum	Bathurst burr	W3	Bo, Bk, Bre, C, L, MP, Nbi, Nmn, P, W
Echium plantagineum	Patterson's curse	W3	MP
Salvia reflexa	mintweed	W3	MP
Marrubium vulgare	horehound	W3	W
Pennisetum villosum	feathertop	W3	MP
Phyla canescens	lippia	W4c	MP
Phyla nodiflora var nodiflora	lippia	W4c	MP
Opuntia aurantiaca	tiger pear	W4f	Bo, Bk, Bre, CD, C, L, MP, Nbi, Nmn, P, U, W
Opuntia stricta	prickly pear	W4f	Bo, Bk, Bre, CD, C, L, MP, Nbi, Nmn, P, U, W
Opuntia stricta var stricta	common prickly pear	W4f	Bo, Bk, Bre, CD, C, L, MP, Nbi, Nmn, P, U, W

KEY			
Во	Bogan	MP	Moree Plains
Bk	Bourke	Nbi	Narrabri
Bre	Brewarrina	Nmn	Narromine
CD	Central Darling	Р	Parkes
С	Cobar	U	Unincorporated
L	Lachlan	w	Wentworth

#### 1.1.2 Dense tree and shrub regeneration

The problem of unpalatable native shrubs or 'woody weeds' in this region is viewed as a threat to both agriculture and conservation. Woody weeds are dense regeneration of some native species of trees and woody shrubs as a result of favourable climatic conditions in association with the prevailing agricultural management of the land. The Macquarie-Bogan floodplain has extensive areas of 'woody weeds' with most occurring to the west of the Bogan River adjacent to the Barwon River. Shrubs regarded as a problem include *Eremophila sturtii, Eremophila mitchellii, Dodonaea viscosa subsp. angustissima, Senna artemisioides* var. *nemophila* (punty bush) and *Senna artemisioides* (silver cassia) (Howling 1997, Noble 1997). There is an urgent need to research the ecological processes producing the 'woody weed problem'. It is important to remember that they are native species and that they have been recorded as growing in impenetrable densities at the time the early explorers moved through this region and some prefer or are restricted to dense communities.

#### Darling Riverine Plains Bioregion Background Report

#### 30/09/02

# 7.3.2 Kangaroos

Aerial survey by NPWS of red and grey kangaroos *Macropus rufus*, *M. giganteus* and *M. fuliginosus* in 1995 and 1996 indicate that densities in the western region portion of the DRP vary from quite low to moderately high and vary between years. Extremely high numbers of kangaroos occur through the Gingham watercourse subjecting the regularly flooded areas to extremely high grazing pressure (McCosker 1996). All wetlands within the DRP potentially become drought refuges in dry years, leading to very high numbers concentrated in relatively small areas and, therefore, increased grazing pressure in these areas.

# 7.3.3 Feral animals

The alluvial plains and basins of the DRP in the Western Division are considered to be primary pig habitat. Pigs are widespread throughout the DRP. However large number occur in richer areas such as the Gingham wetlands and the Macquarie Marshes. Numbers have been reduced significantly in these two wetlands through control programs. This needs to be maintained. Foxes and cats are present in the Gingham wetlands and the Macquarie Marshes and can cause significant damage to the nesting waterbirds and their fledglings. Other feral mammal species recorded in the DRP are listed in section 5.5.4.

# 7.4 OTHER THREATS TO BIODIVERSITY

Other factors considered to potentially reduce biodiversity in the DRP include illegal hunting and collecting, firewood collection and private timber harvesting. The effects of salinity on wetland, river and land health are discussed in Chapter 2.

# 7.4.1 Firewood collection and timber harvesting on private lands

The tree species most commonly used for firewood in NSW are *Eucalyptus polyanthemos* (red box), *Eucalyptus melliodora, Eucalyptus blakelyi* and *Eucalyptus camaldulensis*, all of which occur and are harvested in the DRP. Seventy six per cent of all firewood collected in New South Wales is taken from fallen timber resources, 19% from standing dead timber and 5% from standing live timber. Many species of invertebrates feed on dead wood and are likely to be adversely affected by firewood collection. This affects other species such as fungi that rely on these invertebrates for their dispersal and also affects the rates of decay within forests and woodlands (Driscoll *et al.* 2000). Firewood distribution to wood yards can also distribute invertebrate species outside their natural range and enhance the potential for competition with local indigenous species (Todd & Horwitz 1990).

Threatened species recorded in the DRP which may be affected by firewood collection include the spotted-tailed quoll, squirrel glider, square-tailed kite, bush stone curlew, glossy black-cockatoo, superb parrot, turquoise parrot, barking owl, masked owl, regent honeyeater, painted honeyeater and *Hoplocephalus bitorquatus* (Driscoll *et al.* 2000).

Timber harvesting particularly affects tree-dwelling or hollow-nesting native fauna and can destroy understorey vegetation and vegetation structure, which is also essential for the maintenance of biodiversity (Benson 1999).

# 7.4.2 Grazing

Grazing by domestic sheep and cattle together with the introduced goat and rabbit, and the increasing numbers of native macropods, has led to a reduction in total plant biomass and an altered vegetation structure. Continuous grazing can prevent plant regeneration and reduce seedling recruitment (Benson 1999). Grazing of domestic stock mostly occurs on leasehold and private land, with grazing permits also being issued by Rural Lands Protection Board and NSW State Forests for some Crown land.

# 7.5 SUMMARY AND PROPOSED FURTHER WORK

#### 7.5.1 Summary

Fifteen listed or preliminary determinations of key threatening processes have been made under the *TSC Act* and/or *EPBC Act* which are likely to negatively affect the biodiversity of the DRP. Another four key threatening processes are listed for fish under the *FMA*, 1994 by the Fisheries Scientific Committee. In addition to these threatening processes, weeds and pest animals, firewood collection, private timber harvesting and grazing are threats to the biodiversity of the bioregion.

The extent and severity of the majority of these identified threats in the DRP has not been assessed nor have threat abatement procedures been determined.

# 7.5.2 Proposed further work

It is necessary that data be gathered for the assessment of conservation values of the DRP, allowing for a comprehensive bioregional assessment to be undertaken and to assist in the development of conservation strategies for threatening processes. This requires:

- collection of detailed information about listed key threatening processes and their effects on biodiversity within each province;
- development of monitoring strategies for effects of key threatening processes;
- definition and mapping of ecosystems at a useful resolution such as across the whole of the DRP to assist conservation assessment and reservation or restoration of these endangered ecological communities; and
- identification of ecological processes and establishment of studies to examine the function of ecological processes and their function in the DRP.

# 8 EXISTING CONSERVATION MANAGEMENT

# 8.1 EXISTING CONSERVATION ASSESSMENTS

The conservation of biodiversity, regardless of the mechanisms used, requires an understanding of the natural variation and patterns inherent across landscapes, ecosystems, habitats, communities, populations and species. Critical to the retention of biodiversity is the need to protect whole ecosystems or landscapes rather than individual components of these.

Priority Action 13 of the New South Wales Biodiversity Strategy aims to "adopt a standardised, integrated, whole-of Government approach to the collection, analysis and distribution of biodiversity data for use in assessing the conservation significance of land areas throughout New South Wales" (NPWS 1999b). This calls for assessments to be made on a bioregional basis with the aim of providing biodiversity information for all tenures, with a priority being the systematic and cost-effective collection of information, enabling gaps in information to be identified and addressed. A bioregional approach to conservation recognises homogeneity of environmental patterns and ecological processes and the processes that generally threaten biodiversity, such as landscape degradation, erosion and vegetation clearing. The framework for the bioregional conservation assessment is illustrated in Figure 8.1.

The NSW Biodiversity Strategy defines the primary objective of bioregional conservation assessments as to 'identify areas and features of high biodiversity significance and to advise on appropriate conservation measures'. These measures will then be used to make informed land management decisions through the following mechanisms and organisations (NPWS 1999b):

- Native Vegetation Conservation Act, 1997 (NVC Act). The Regional Vegetation Committees empowered by this act will use ecosystem-based biodiversity information to develop Regional Vegetation Management Plans;
- Catchment management under the *Catchment Management Act*, 1989. Catchment Management Boards are developing Catchment Blueprints which will set targets for improved land management across all catchments;
- Voluntary participation by landholders using programs such as Land for Wildlife, Wildlife Refuges and Voluntary Conservation Agreements;

- River Management Plans under the *Water Management Act, 2000.* Water Management Committees have developed interim river flow objectives for all catchments across the state;
- Farming for the Future programs run cooperatively between NPWS, NSW Agriculture, Department of Land and Water Conservation and NSW Farmers Association;
- Bushcare regional planning funded by Natural Heritage Trust;
- Comprehensive, adequate and representative (CAR) reserve system planning;
- Local and Regional Environmental Plans under the *Environmental Planning and* Assessment Act, 1979; and
- Recovery Planning for threatened species and endangered ecological communities and Threat Abatement Planning under the *TSC Act*.

The DRP is dominated by water driven, and water derived habitats and environments. One of the major requirements in planning for the conservation of this landscape is to assess the abiotic and biotic factors that drive the ecosystem function of the bioregion. Conservation criteria are required to identify conservation values across the bioregion and integrated planning should include modelling of the climatic influences and an analysis of the issues affecting river health within the bioregion.

At this stage less than one percent of the DRP bioregion is managed as conservation reserve (Pressey *et al.* 2000), with 0.89% as National Parks or Nature Reserves. The existing reserves are unrepresentative of the range of physical and ecological characteristics of the bioregion (Thackway & Cresswell 1995). Most of the defined landscapes within the DRP are not within reserves, and those within the eastern portion of the DRP have no potential for reservation, because there are no large areas of native vegetation remaining. Areas along the Macquarie River have intermediate levels of reservation and landscapes in the western division have been classified as having a lower priority for immediate conservation action (Table 8.1, Pressey *et al.* 2000). Some key areas which are appropriate for inclusion in a integrated landscape conservation network were defined by Morgan and Terry (1992) using a range of factors including size, diversity, shape, level of disturbance, integrity of catchments, adjoining land uses and, for the western division, property boundaries.

Province	No. major regional	Reservation Status*		
	ecosystems	Adequate	Inadequate	Nil
Bogan-Macquarie	3	1	1	1
Castlereagh-Barwon	3		1	2
Culgoa-Bokhara	3			3
Warrambool-Moonie	3			3
Narran-Lightning Ridge	3		1	2
Collarenebri Interfluve	1		1	1
Louth Plains	2			2
Wilcannia Plains	3			3
Menindee	4	2	1	1

 Table 8.1
 Reservation status of major regional ecosystems in the DRP

NB: These figures do not include the additions to the NPWS estate of Culgoa National Park (Culgoa – Bokhara Province), Tillpilly station (Wilcannia Plains Province) and Mount Murchison (Wilcannia Plains Province)

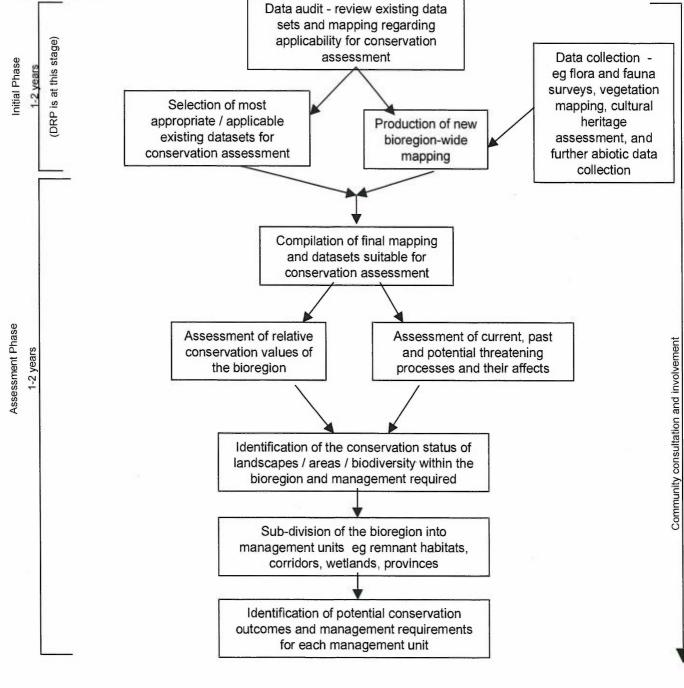
KEY

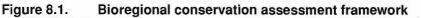
\* Number of ecosystems having the following reservation status:

Inadequate – protected only in small and isolated reserves, or a small occurrence in a larger reserve Nil - Not protected to any extent

Adequate - protected in large reserve, or in several smaller reserves

Indicative Timeframes





# 8.2 FORMAL RESERVES AND OTHER CROWN LANDS

#### 8.2.1 National Parks and Nature Reserves

Eight conservation reserves and two recently acquired properties managed by the New South Wales NPWS are within or partially within the DRP (Map 4). These reserves cover an estimated area of 82 357ha, or 0.89% of the total land area of the bioregion.

## **Culgoa National Park**

Culgoa NP (NPWS 2001b) is located 40 km west of Goodooga in northern NSW and adjacent to the Queensland border. The reserve was created in 1996, with additions in 1998, and covers an area of 22 430 ha along the Culgoa River and associated floodplains. The reserve is made up of the former pastoral leases of Byerawering, Cawwell and Burban Grange. The 42 800 ha Culgoa Floodplain NP in Queensland joins the north western boundary of Culgoa NP creating a nationally significant park system.

The significance of Culgoa National Park is described in the draft plan of management (NPWS 2001b). The park includes one of the least disturbed floodplains in New South Wales and it also incorporates regionally and nationally significant vegetation and faunal communities. The vegetation communities present are otherwise poorly represented or unrepresented within the current reserve system. The Culgoa floodplain also contains the core of the largest and least disturbed area of continuous Coolabah (*Eucalyptus coolabah*) woodland remaining in NSW. It contains a diverse fauna, with 19% of species present being of regional or national conservation significance.

The soils of Culgoa River floodplain are dominated by grey cracking clays, interspersed with sandy soils and non-cracking clays associated with rises and claypans. In the western section of the reserve, boulders of silicified sandstone and conglomerate combined with red and brown silt and sand form a type of gibber plain which is more widespread outside of the reserve.

## Vegetation communities in Culgoa NP include:

**Riverine communities** - *Eucalyptus camaldulensis* and *Melaleuca trichostachya* (river paperbark) line the river channel, with *Acacia stenophylla*, *Eremophila bignoniiflora*, *Paspalidium jubiflorum* and *Cyperus concinnus* in the shrub and understorey layers.

**Floodplain communities** - Forests and woodlands near the Culgoa River are dominated by *Eucalyptus coolabah*, with an understorey of grasses, sedges or *Muehlenbeckia florulenta*.

**Woodland on grey cracking clays and red-brown soils** - In the western sections of the reserve woodland of *Eucalyptus coolabah*, *Acacia harpophylla* and *Acacia cambagei* with an understorey of chenopods including *Atriplex nummularia*, *Atriplex vesicaria* and *Enchylaena tomentosa*.

**Woodland on low, sandy rises** - Low sandy rises support mixed woodland of *Eucalyptus* coolabah, Eucalyptus populnea subsp. bimbil, Acacia cambagei and Acacia harpophylla. Common shrubs and understorey plants include Atalaya hemiglauca, Alectryon oleifolius, Myoporum montanum and Apophyllum anomalum.

Shrubland on red and white sand deposits - This community consists of Acacia murrayana, Callitris glaucophylla, Santalum lanceolatum (sandalwood), Ventilago viminalis, Canthium oleifolius, Geijera parviflora, Dodonaea viscosa subsp. angustifolia (narrow-leaved hopbush) and Pimelea penicillaris (sandhill rice-flower).

**Grasslands** - To the east of the Culgoa River grasslands of *Agrostis avenacea* and *Eragrostis setifolia* occur with scattered *Muehlenbeckia florulenta*. On scalded or sandy rises daisies and chenopods become more common.

# **Kinchega National Park**

This National Park covers an area of 44 182 ha and is 113 km south east of Broken Hill. The majority of this reserve occurs within the DRP with a small portion extending into the Broken Hill Complex bioregion. The park was established in 1967 with the acquisition of Western Lands leases within Kars and Kinchega stations. Prior to acquisition, the area had been grazed for more than 100 years (NPWS 1996).

Kinchega National Park is the only national park in New South Wales on the Darling River, and includes Lake Menindee and Lake Cawndilla, two of the largest lakes of the Menindee Lakes Storage Scheme. These lakes provide important habitat for regionally significant waterbird species. The National Park also includes several land units of the lower Darling River including areas of floodplain, overflow lakes and channels, lunettes, sandplains and sand dunes. The alluvial habitats have been superimposed on extensive areas of red sandplain. In this area of increasing agricultural development along the lower Darling River, the Park protects a nucleus of viable ecological communities.

The natural overflow depressions of Lake Menindee and Lake Cawndilla are managed by the Department of Land and Water Conservation (DLWC) which retains the right to fill and empty the lakes as part of its water management operations. The lakebeds are held as a permissive occupancy by the New South Wales NPWS from DLWC and are managed as part of the park.

A large number of Aboriginal sites exist in the Park. Most are less than 5 000 years old and show a changing pattern of occupation as the Willandra Lakes system dried out and Aboriginal people moved into wetter areas near the lower Darling River. Sites include burials, campsites, middens, cooking pits, stone artefacts and scarred trees. A number of significant fossil animal remains have been found in the lunettes adjacent to the lakes.

Kinchega Station was one of the earliest European settlements along the Darling River. The woolshed was built from local timbers in 1872 and has been restored.

Vegetation communities include:

*Eucalyptus camaldulensis* open forest - along the Darling River and major channels on heavy-textured cracking clay;

*Eucalyptus largiflorens* open woodland - on flat, black soil floodplains extending away from the river, with *Eucalyptus coolabah* on billabong banks;

Lake foreshore - dominated by *Morgania glabra* (blue rod) and *Zygochloa paradoxa* (sandhill canegrass);

**Red sand-dune shrubland** - *Casuarina cristata, Alectryon oleifolius, Acacia* sp. and *D. attenuata* are dominant on the dune crests, with *Acacia victoriae, Acacia loderi, Hakea leucoptera* (needlewood) and *Maireana pyramidata* on the sandplains

*Maireana pyramidata / Zygochloa paradoxa* lunettes - on sand and clay dunes on the lake margins.

#### **Boronga Nature Reserve**

This Reserve covers 195 ha and is located 16 km east of Boomi. Boronga State Forest was dedicated in 1920 and used for grazing and timber extraction until the dedication of the nature reserve in 1976. Cropping, grazing and cotton production properties surround the reserve. Soils of the reserve range from dark clay floodplain soils to deep sand ridges (Hunt 1993a).

Boronga Nature Reserve contains a carbeen open forest community, which is listed as an endangered ecological community under the *TSC Act*. This community is only reserved in the three small areas of Boronga, Boomi and Boomi West Nature Reserves. The surrounding area have been extensively modified for agricultural production.

Vegetation communities in the reserve are:

*Callitris glaucophylla* woodland - mature and regrowth *Callitris glaucophylla* with scattered *Corymbia tessellaris* and grassy understorey on sandy soils;

*Eucalyptus populnea subsp. bimbil* woodland - clay soils support *Eucalyptus populnea* subsp. bimbil woodland with scattered *Eucalyptus melanophloia* and a shrub layer of *Geijera* parviflora and *Eremophila mitchellii*;

*Casuarina cristata* woodland - on seasonally waterlogged clay soil areas, with no shrub understorey and few grasses;

**Corymbia tessellaris woodland** - Corymbia tessellaris with Eucalyptus populnea subsp. bimbil and Callitris glaucophylla, understorey of Geijera parviflora, Eremophila mitchellii and Corymbia dolichocarpa on sandy soils;

Casuarina cristata / Eremophila mitchellii shrubland - on clay soils;

**Corymbia tessellaris** / **Corymbia dolichocarpa woodland** - on sandy soils with Callitris glaucophylla;

Cleared grassland - on sandy soils;

*Corymbia tessellaris / Callitris glaucophylla* woodland - woodland on sandy soils with a grassy understorey, sometimes mixed with *Eucalyptus blakelyi*.

#### **Boomi and Boomi West Nature Reserves**

Boomi Nature Reserve covers 156 ha and is located 2 km east of Boomi and 17 km south of the Macintyre River. Boomi West Nature Reserve covers 149 ha and is located 6.5 km west of Boomi and 17 km south of the Macintyre River (Butler 1996).

These reserves contain carbeen open forest community, which is a listed endangered ecological community under the *TSC Act*. This community is only reserved in one other small area within Boronga Nature Reserve. Aboriginal scarred trees exist on the reserve and the wetland area provides habitat for a variety of waterbirds.

#### Vegetation communities include:

**Native grassland** - dominated in Boomi by *Chloris truncata* (windmill grass) and *Aristida jerichoensis* (No. 9 wiregrass) with emergent *Acacia salicina*, *Geijera parviflora*, *Acacia excelsa* and *Atalaya hemiglauca*; in Boomi West contains *Panicum* sp. (hairy panic), *Bothriochloa macra* (red grass), *Setaria geniculata* (pale pigeon grass) and a number of weed species;

*Eucalyptus populnea subsp. bimbil* woodland - shrub species include *Eremophila mitchellii*, *Casuarina cristata* and *Geijera parviflora*, and the groundcover *Bassia birchii* (galvanised burr), *Themeda australis* (kangaroo grass) and *Bassia divaricata* (pale poverty bush);

*Callitris glaucophylla* forest - associated species *Corymbia tessellaris*, *Eucalyptus populnea subsp. bimbil* and *Eucalyptus coolabah*. The understorey contains *Paspalidium jubiflorum*; *Eucalyptus coolabah / Casuarina cristata* woodland - in Boomi West with an understorey containing *Paspalidium jubiflorum*.

# **Macquarie Marshes Nature Reserve**

The Macquarie Marshes Crown Land was first declared a game reserve in 1900 and then declared a sanctuary (*Birds and Animals Protection Act 1918-1930* and *Fauna Protection Act 1980*). The reserve covers an area of 18 143 hectares and is divided into two sections: the Northern Marsh and Southern Marsh. The importance of the Marshes has been recognised by its inclusion in several agreements and registers including the Ramsar Convention, JAMBA and CAMBA. The plant communities in this reserve are described in Section 3.3.4.

The Macquarie Marshes Nature Reserve protects part of the internationally important Macquarie Marshes, one of the largest remaining inland semi-permanent wetlands in south eastern Australia. The Marshes contain the largest area of reeds (*Phragmites sp.*) in south eastern Australia. The Nature Reserve includes significant stands of river red gum (*Eucalyptus camaldulensis*) and coolibah (*E. coolabah*). They are important to nine migratory bird species listed in the Japan-Australia and China-Australia Migratory Bird Agreements and eighteen endangered bird species. The Marshes are also a refuge for many native animals and are the western limit of the known distribution of Gould's long eared bat (*Nyctophilus gouldii*) in NSW.

A range of significant Aboriginal sites including oven mounds, surface campsites, scarred trees and artefacts exist within the Nature Reserve.

#### Narran Lake Nature Reserve

Narran Lake Nature Reserve is located between Brewarrina and Walgett in northern New South Wales and includes part of the terminal wetlands of the Narran River. The 5 538 ha reserve was dedicated in 1988 and an additional 3 547 ha adjoining the reserve is owned by the NPWS and managed as part of the reserve. The reserve covers the north-eastern third of the Narran Lake wetland system and does not include Narran Lake itself (NPWS 2000a).

This Reserve is listed on the national estate and recognised as a wetland of international importance under the Ramsar convention. Approximately half of the nature reserve consists of wetlands subject to inundation by the Narran River, including two small lakes, Back and Clear Lakes, and extensive surrounding channelised wetlands. Aeolian lunettes and sandy levees border the wetlands. The other half of the reserve has gently undulating sandy and rocky ridges with several semi-saline playa lakes and drainage depressions.

Aboriginal camp sites are present around the lake and the area also contains oven mounds and shell middens, scatters of stone artefacts associated with clay ground ovens and several small silcrete quarries on the colluvial ridge system.

#### There are six dominant vegetation communities:

*Muehlenbeckia florulenta* thickets - dense shrublands in the littoral zone of Clear and Back Lake; small areas of *Phragmites australis* between the lignum and sedges, ephemeral herbs and grasses grow on playa lakes and the main lake beds after floodwaters recede.

**Riparian open forest** - *Eucalyptus camaldulensis, Eucalyptus coolabah, Eucalyptus largiflorens* and *Acacia stenophylla* fringe the river and wetland channels, *Acacia stenophylla* extends into lignum shrublands;

**Chenopod low open scrub and ephemeral herbfield\_-** chenopods such as *Sclerolaena diacantha* and *Sclerolaena decurrens* and grasses grow on sandy lakeshore and dune areas;

**Mixed low woodlands** - woodland of *Eucalyptus populnea subsp. bimbil, Callitris glaucophylla* and a variety of tall shrubs grows on sandy ridge country;

Acacia aneura low woodland - rocky areas support small stands of Acacia aneura;

**Spinifex hummock grassland and low woodlands** - Small areas of woodland of *Eucalyptus melanophloia*, *Brachychiton populneum* and *Angophora melanoxylon* (coolibah apple) grow in association with *Triodia mitchellii* (spinifex).

#### **Midkin Nature Reserve**

This 360 ha reserve is located approximately 16 km north-west of Moree. It was formerly a State Forest (established in 1921) and was subject to timber harvesting and grazing until the dedication of the nature reserve in 1976. Land surrounding the reserve is used for cropping, grazing and cotton production. Black clays, sands and gravel form the soils of the reserve (Hunt 1993b).

Vegetation communities in the reserve, in addition to cleared grassland, are:

*Eucalyptus coolabah* open woodland - woodland with various grasses restricted to a small patch on the edge of the reserve;

*Eucalyptus populnea subsp. bimbil* woodland - contains stands of *Callitris glaucophylla*, and the understorey species *Eremophila mitchellii*, *Geijera parviflora* and *Capparis mitchellii*;

*Eucalyptus populnea subsp. bimbil / Eucalyptus melanophloia* woodland - located in the centre of the reserve with *Callitris glaucophylla* regrowth and grassy understorey.

#### **Tilpilly additions**

In 2000 the New South Wales NPWS acquired the former Tilpilly Station, south east of Tilpa and north-east of Wilcannia. Most of the property lies within the Cobar Peneplain bioregion but a small section around Lake Tilpilly is within the DRP. The property has been grazed and some of the land has been cleared of woody vegetation. The area is identified as distinct within the Murray-Darling Depression.

Within the landscape there is a closed drainage depression (Coonavitra Lake) surrounded by *Eucalyptus populnea subsp. bimbil* (bimble box) and *Eucalyptus largiflorens* (black box). Tillpilly Station is likely to provide an ideal habitat for many of the JAMBA and CAMBA bird species. The area on the Darling Riverine Plains provides a large overflow lake (Tilpilly Lake). These *Muehlenbeckia florulenta* (lignum) and *Chenopodium spp.* (goosefoot) areas would provide ideal breeding habitat for many duck species while the flooded grasslands would attract, among others, swans and grebes. These wetlands are set in a grassy open woodlands context. The woodlands contain a variety of trees including *Casuarina sp.* (belah), *Callitris glaucophylla* (white cypress pine), *Alectryon oleifolius* (rosewood), *Acacia aneura* (mulga) and shrubs including *Eremophila sturtii* (turpentine), *Dodonaea sp.* (hopbush), *Senna spp.* (cassia), *Eremophila longifolia* (emu bush) and are the dominant vegetation type of the Northern Dunefields area.

# **Mount Murchison**

In September 2001 the NPWS acquired the former Mount Murchison property, north-east of Wilcannia. Mount Murchison consists of the riverine corridor and floodplains of the Darling River and Darling Riverine Plains Bioregion, extending north into undulating country associated with the Mulga Lands Bioregion. The property includes 57 km of Darling River frontage. During heavy rain and flooding, there is a series of lakes, swamps and channels on the floodplain adjoining the Darling River that fill with water. Jamiesons Billabong in the south-eastern portion of the property is five kilometres long when full and can hold water for more than 12 months. The western portion of Mount Murchison also contains part of the Paroo Overflow, with the confluence of the Paroo River and the Darling River occurring just west of the property (NPWS 2001d).

Mount Murchison provides habitat for a number of species listed under the TSC Act, including Australian bustard (Ardeotis australis), blue-billed duck (Oxyura australis), square-tailed kite (Lophoictinia isura), black-breasted buzzard (Hamirostra melanosternon), red-tailed black-cockatoo (Calyptorhynchus banksii), Major Mitchell's cockatoo (Cacatua leadbeateri), Chalinolobus picatus (little pied bat), and Grevillea nematophylla (silver-leaved water tree) (NPWS 2001d).

The main vegetation types on Mount Murchison include *Eucalyptus camaldulensis* (river red gum) open forest as a riparian strip along the Darling River, *Eucalyptus coolabah* (coolibah) open woodland on the Darling River floodplains, with *Maireana pyramidata* (black bluebush) and *E. largiflorens* (black box) low open shrubland on the adjoining hummocky sandplains. Off the floodplain, *Casuarina pauper* (belah) and *Flindersia maculosa* (leopardwood) tall open shrubland occurs on level sandplains, while an extensive herbland dominated by *Eragrostis australasica* (cane grass) and *Muehlenbeckia florulenta* (lignum) occurs on the undulating sandplain of McIntyres Plain at the northern end of the property. In general, the vegetation on Mount Murchison has been lightly grazed and is in excellent condition (NPWS 2001d).

# 8.2.2 Other Crown lands Managed For Conservation

Other Crown lands, including Crown reserves, travelling stock reserves, state forests and leasehold lands, contribute to the conservation of biodiversity. Land area covered by these leases is indicated in section 1.3.3. Management practices carried out on each of these types of lands may differ across the bioregion and many of these areas have significant conservation values because the native vegetation has been retained and there has been minimal degradation.

#### Sandgate Flora Reserve

Sandgate Flora Reserve was gazetted in 1977 and is located within the Sandgate State Forest. The reserve covers 16 ha of *Callitris glaucophylla* (white cypress pine) – *Eucalyptus blakelyi* (Blakely's red gum) forest. Mining is excluded in the reserve (Forestry Commission of NSW 1989).

# **State Forests**

State forests within the DRP where threatened species have been recorded are listed in Table 8.2.

Common name	Scientific name	State Forest	
bush stone-curlew	Burhinus grallarius	Bourbah SF, Narraway SF	
barking owl	Ninox connivens	Bourbah SF, Narraway SF, Sandgate SF, Tallegar SF	
speckled warbler	Pyrrholaemus sagittatus	Gilgandra SF	
superb parrot	Polytelis swainsonii	Mellerstain SF, Sandgate SF	
glossy black-cockatoo	Calyptorhynchus lathami	Narraway SF	
little pied bat	Chalinolobus picatus	Narraway SF	
yellow-bellied sheathtail bat	Saccolaimus flaviventris	Narraway SF	
koala	Phascolarctos cinereus	Pilliga West SF	
diamond firetail	Stagonopleura guttata	Sandgate SF, Tailby SF	

Table 8.2	Threatened fauna recorded within State forests of the DRP
-----------	---

The dominant vegetation types within State forests of the DRP are listed in Table 8.3.

Table 8.3	Dominant vegetation types within State forests of the DRP
	CNCW 1094, 1096, 1099)

(Forestry Commission of NSW 1984; 1986	; 1988)
Vegetation type	State forests
bimble box (Eucalyptus populnea subsp. bimbil)	Berida SF, Bourbah SF, Sandgate SF, Tailby SF
bimble box – belah ( <i>Casuarina cristata</i> )	Bourbah SF
bimble box – white cypress pine ( <i>Callitris columellaris</i> )	Berida SF, Bourbah SF, Gilgandra SF, Narraway SF, Pilliga West SF, Sandgate SF, Tailby SF, Tallegar SF, Warrie SF
bimble box – white cypress pine – forest oak (Allocasuarina luehmannii)	Merrinele SF
fuzzy box (E. conica)	Eringanerin SF
Blakely's red gum ( <i>E. blakelyi</i> ) – rough barked apple ( <i>Angophora floribunda</i> ) – white cypress pine	Berida SF, Eringanerin SF
Blakely's red gum – white cypress pine	Bourbah SF, Eringanerin SF, Gilgandra SF, Merri Merri SF, Narraway SF, Sandgate SF, Tailby SF, Tallegar SF, Warrie SF
Blakely's red gum	Bourbah SF
white cypress pine – bimble box	Bourbah SF, Pilliga West SF, Sandgate SF, Tailby SF, Tallegar SF, Warrie SF
white cypress pine – fuzzy box	Gilgandra SF
white cypress pine – narrowleaf ironbark ( <i>E. crebra</i> ) – forest oak	Pilliga West SF
white cypress pine – narrowleaf ironbark – Blakely's red gum	Pilliga West SF
white cypress pine – Blakely's red gum – roughbark apple	Berida SF, Eringanerin SF
white cypress pine - bimble box - forest oak	Merrinele SF
white cypress pine – Blakely's red gum	Bourbah SF, Eringanerin SF, Gilgandra SF, Merri Merri SF, Narraway SF, Sandgate SF, Tailby SF, Tallegar SF, Warrie SF
white cypress pine – Blakely's red gum – narrowleaf ironbark	Pilliga West SF
white cypress pine - forest oak	Merrinele SF

# 8.3 OFF-RESERVE CONSERVATION

#### 8.3.1 Voluntary Conservation Agreements

Voluntary conservation agreements (VCAs) are permanent arrangements between landholders and the Minister for the Environment of New South Wales regarding the use and management of the specified land. The National Parks and Wildlife Service administers these agreements. Conditions regarding agricultural use of the land vary. One VCA currently exists within the DRP and covers approximately 19 hectares.

#### 8.3.2 Wildlife Refuges

Wildlife Refuges are a voluntary agreement between a landholder and the NPWS. Wildlife Refuges provide legal protection for the native plants and animals on the property. Wildlife Refuges can be entered into for the following purposes:

- conserving, preserving, propagating, and studying native plant and animals;
- conserving and studying natural environments; or
- creating simulated natural environments.

Forty-eight Wildlife Refuges have been gazetted in the DRP, covering approximately 550 000 ha (Table 8.4).

NPWS Area	Approximate total are (ha)	ea Number of Wildlife Refuges
Broken Hill	232 000	11
Cobar	169 000	7
Coonabarabran	64 000	10
Narrabri	87300	20

Table 8.4	Wildlife	Refuges	within	the	DRP

### **Forest Management Zones**

Forest Management Zones (FMZs) are a classification system used by State Forest of NSW to classify areas of their estate in terms of intended management. This classification system is based on the "*Nationally Agreed Criteria for the Establishment of a Comprehensive, Adequate and Representative Reserve System for Forests in Australia*" (JANIS 1997). FMZs 1-4 afford varying degrees of protection for natural and cultural values. FMZs 1-4, their management guidelines and relation to JANIS criteria are outlined in Table 8.5 below. FMZ classification is not yet finalised for the DRP.

FMZ category	JANIS criterion	Management objectives	Size and boundaries	Activities not permitted
Zone 1 – special protection	dedicated formal reserves	management to maximise protection of very high natural and cultural conservation values	<ul> <li>40ha or greater preferred</li> <li>boundaries to be based on topographic features in combination with major cadastral boundaries</li> </ul>	any activity no permitted by a working plan
Zone 2 – special management	informal reserves	specific management and protection of natural and cultural conservation values	<ul> <li>40ha or greater preferred</li> <li>boundaries to be based on topographic features in combination with major cadastral boundaries</li> </ul>	any operation prohibited by the Minister
Zone 3a – harvesting exclusions	values protected by prescription	management for conservation of identified values and/or forest ecosystems and their natural processes	<ul> <li>minimum size is size required for the protection of value and facilitation of other management activity</li> <li>boundaries to be based on topographic features in combination with major cadastral boundaries</li> </ul>	case by case assessment dependent on specific special value involved
Zone 3b – special prescription	values protected by prescription	management for conservation of identified values and/or forest ecosystems and their natural processes	<ul> <li>minimum size is size required for the protection of value and facilitation of other management activity</li> <li>boundaries to be based on topographic features in combination with major cadastral boundaries</li> </ul>	case by case assessment dependent on specific special value involved
Zone 4 – general management	contributes to JANIS criteria values protected by prescription	management for native timber production and conservation of broad area habitat and environmental values	<ul> <li>size based on harvesting practicalities – dependant of local conditions</li> <li>boundaries based on surrounding FMZs</li> </ul>	none

Table 8.5	Forest Management	Zones

#### 8.3.3 Catchment Blueprints

Catchment blueprints are 10 year plans produced by Catchment Management Boards. Catchment blueprints provide directions for natural resource activities and investment within each catchment. The purpose of catchment blueprints is to set targets for improved land management across all catchments. They will provide "focus and direction to individual and community initiatives, help coordinate government investment, such as extension work and grant funding, and contribute to the implementation of legislation such as the *Native Vegetation Conservation Act 1997* and the *Water Management Act, 2000*" (DLWC 2001b). Draft catchment blueprints have been prepared for all Catchment Management Boards within the DRP.

# 8.3.4 Water Management Plans

Water management committees, which include River Management Committees, have the responsibility of developing river flow regulations. Jurisdictions of water management committees vary, as some deal with regulated rivers and others deal with unregulated rivers and groundwater. Interim river flow objectives have been developed for all catchments within the DRP and river management committees use these objectives in preparing the flow regulations for their management plans (EPA 2000). Environmental flows aim to restore, to some degree, natural flows within each catchment.

River flow regulations differ from catchment to catchment and include various combinations of the following criteria (EPA 2000):

- "off-allocation access rules restrictions on extraction of naturally occurring high flows;
- transparent dam rules releases from water storages are matched to inflows (usually confined to relatively small inflows);
- translucent dam rules a percentage of inflows to the dam must be released (usually confined to periods outside the irrigation season);
- contingency allowances a bank of water reserved in the dam and released for specific environmental purposes (such as flushing algal blooms or providing water to complete fish or waterbird breeding);
- end of system flows releases to ensure that the river provides water for downstream waterways (beyond the end of the river); and
- diversion thresholds these require extractions to be reduced or to cease when flows are below a defined level."

River Management Committees for all major regulated rivers and the Barwon-Darling River developed flow rules in 1999 for 1999-2000 (EPA 2000) (Table 8.6).

(EPA 2000)			
Drainage region	River flow rule type	Implementation status	
Border rivers (Regulated)	Low-flow protection (Severn River)	Operating since 1999; rules for other regulated sections are being negotiated with Queensland	
Gwydir (Regulated)	Protect low flows; off-allocation access rules; provision of water for environmental contingencies	Operating since 1995	
Namoi (Regulated)	Off-allocation limits; retain low-flow requirements; off-allocation access rules	Operating since 1998	
Macquarie (Regulated)	Maximum annual stock and domestic flows; off-allocation limits; provision of water for environmental contingencies	Water for Macquarie Marshes supplied since 1986	
Barwon-Darling (Unregulated)	Protect low flows	Being implemented in 2000	
Namoi, Castlereagh, Macquarie, Bogan, Condamine-Culgoa, Warrego, Paroo, (all Unregulated)	Interim extraction limits	Being developed	
Border rivers, Gwydir (all Unregulated)	Protect low flows	Being developed	

Groundwater management plans (GMPs) are being developed for areas of significant groundwater use or where groundwater resources require protection. The preparation of GMPs for specific areas and aquifers has been prioritised based on a risk assessment undertaken by DLWC, and is being managed by the Great Artesian Basin, Gwydir, Macquarie, and Namoi groundwater management committees within the DRP (EPA 2000).

RMCs within the DRP are required to produce water sharing plans (Table 8.7). These plans are designed to establish environmental water rules, requirements for basic landholder rights, requirements for water extraction under access licences, and bulk access regimes for extraction licences (which determines how much water will be available for extraction by licensed water users) (DLWC 2001a).

Water management area	Water management committee (MC)	Type of water source	Water source for which a water sharing plan is being prepared
Central West	Macquarie Cudgegong River MC	Regulated river	Macquarie- Cudgegong Rivers
	Central West Unregulated Streams MC	Subcatchment	Castlereagh River above Binnaway
	Macquarie Groundwater MC	Groundwater	Lower Macquarie aquifer
Gwydir	Gwydir River (Regulated) River MC	Regulated river	Gwydir River
	Gwydir Unregulated River MC	Subcatchment	Upper Horton River, Lower Horton River, Cobbodah Creek, Rocky Creek
	Gwydir Groundwater MC	Groundwater	Gwydir aquifer
Namoi	Namoi Regulated River MC	Regulated river	Namoi River
	Namoi Unregulated River MC	Subcatchment	Phillips Creek, Mooki River, Quirindi Creek, Warrah Creek
	Namoi Groundwater MC	Groundwater	Upper Namoi aquifer, Lower Namoi aquifer
Western, Border Rivers, Gwydir, Namoi, Central West		Groundwater	Great Artesian Basin

Table 8.7 Water sharing plans being prepared within the DRP

# 8.3.5 Regional Vegetation Management Plans

Regional Vegetation Committees (RVCs) are responsible for producing Regional Vegetation Management Plans. Through the RVCs these plans enable communities to develop their own localised plans which deal with the native vegetation issues most affecting their region, such as native vegetation conservation, viability of agricultural production, dryland salinity and the conservation of native species (NSW Govt. 1999). RVCs are governed by the *NVC Act, 1997* and are coordinated through DLWC.

By November 2001, the Mid-Lachlan RVC was the only RVC within the DRP that had completed a Regional Vegetation Management Plan. All other RVC's within the DRP have Regional Vegetation Management Plans in varying stages of development.

#### 8.3.6 Salinity Management Plans

The New South Wales Salinity Strategy (DLWC 2000) has established a series of targets aimed at reducing the effects of salinity in the state. A river-based end-of-valley salinity target program has been established to monitor overall salinity conditions. Six of these are located within the DRP. They are on the:

- Namoi River at Goangra;
- Macintyre River at Mungindi;
- Gwydir River near Collarenebri;
- Macquarie River at Carinda;
- Bogan River at Gongolgon; and
- Barwon-Darling River at Menindee.

These end-of-valley salinity targets will measure the cumulative impact of past actions and the effects of future actions across each valley. Some of the management targets will include:

- no net loss of vegetation;
- revegetation of 20% of salt affected land;
- revegetation of 30% of recharge areas;
- introduction of deep rooted perennial pastures on 20% of pastures;
- development of and adherence to mid-catchment salinity targets to protect wetlands;
- changes in a variety of farming practices; and
- engineering solutions.

A variety of pilot projects and government initiatives have been proposed and recommended as a part of the New South Wales salinity strategy.

### 8.4 AREAS OF BIOLOGICAL SIGNIFICANCE

#### 8.4.1 Key areas

Twenty key conservation areas and two corridors within the DRP were identified by Morgan and Terry (1992). Five of these are mainly located in adjoining bioregions but extend into the DRP. These areas cover 5 040 km<sup>2</sup> and are:

**Key area 1**: Cowal State Forest (~ 500 ha) - the largest forested area remaining in the southern part of the Bogan-Macquarie province;

**Key area 2**: A western extension of the northern section of the Macquarie Marshes Nature Reserve, containing *Flindersia maculosa* and *Acacia pendula* woodlands, in the Bogan-Macquarie province (350 km<sup>2</sup>);

**Key area 3**: Overlapping the boundary of the Bogan-Macquarie and Castlereagh-Barwon provinces, incorporating wetlands on a tributary of the Castlereagh and *Eucalyptus populnea subsp. bimbil* ridge country (270 km<sup>2</sup>);

**Corridor:** A major corridor along the Macquarie River downstream of Warren, connecting the Macquarie Marshes with Narran Lakes including the most reliable riverine environment in the sub-region;

Key area 4: On the lower floodplain and channels of the Barwon River below Collarenebri, and including some higher areas of grey clays, in the Castlereagh-Barwon province (440  $\text{km}^2$ );

**Key area 5:** In the Castlereagh-Barwon province near Thalaba Creek to the north west of Narrabri. The area consists of prior stream deposits and high-level floodplains of the upper alluvial fans (330 km<sup>2</sup>);

**Corridor:** A corridor along Thalaba Creek, mainly following the stock route along the Millie-Merrywinebone Road, connecting key areas 4 and 5;

**Key area 6:** An extension from the Narran Lakes area south to the Barwon River to sample the broad and complex flood plain of the Barwon in the Castlereagh-Barwon province (300km<sup>2</sup>);

**Key area 7:** Based on the discontinuous band of State Forests on a low red rise in the south of the Castlereagh-Barwon province. Tallegar and Sandgate State Forests are the largest and least disturbed remnants and form part of a proposed corridor linking Warrie State Forest in the south-east to Narraway State Forest in the north-west (40 km<sup>2</sup>);

**Key area 8:** Includes the major land systems within the Culgoa-Bokhara province, and connects with proposed key area 11 for the Narran Lakes area (160 km<sup>2</sup>);

**Key area 9:** Contains land systems typical of the northern part of the Warrambool-Moonie province, and adjoins proposed key area 13 in the Collarenebri Interfluve province (140 km<sup>2</sup>); **Key area 10:** Adjoins the large Narran Lakes key area, and is representative of the southern part of the Warrambool-Moonie province (410 km<sup>2</sup>);

**Key area 11:** A large and complex area within the Narran-Lightning Ridge province, including Narran Lake Nature Reserve. This would expand the Nature Reserve to include adjoining land systems and connect to key areas in adjacent provinces (1 380 km<sup>2</sup>);

**Key area 12:** In the northern section of the Narran-Lightning Ridge province and containing a wetland and sandstone ridge (150 km<sup>2</sup>);

**Key area 13:** The largest remaining example of intact natural vegetation in the Collarenebri Interfluve province, which is a restricted land unit in New South Wales (250 km<sup>2</sup>);

**Key area 14:** Spans the Darling flood plain and contains representative examples of all provincial land systems in the Louth Plains province (550 km<sup>2</sup>);

**Key area 15:** Spans the Darling flood plain and contains most of the land systems of the Wilcannia Plains province (330 km<sup>2</sup>);

**Key area 23:** Extends over the Culgoa River to include river fringing and flood plain communities typical of the Culgoa-Bokhara province, and areas of the Warrego fan natural region (360 km<sup>2</sup>);

**Key area 40:** Mostly located within the Darling Depression natural region, but contains areas representative of the overflow basins of the Wilcannia Plains province (240 km<sup>2</sup>);

Key area 55: Straddles the border of the Castlereagh-Barwon province and the northern sandstones natural region (mainly in the latter), and contains areas of grey clay communities  $(160 \text{ km}^2)$ ;

**Key area 61:** Extends from the Pilliga outwash natural region north west to the Namoi River, which is at the edge of the Castlereagh-Barwon province (220 km<sup>2</sup>);

**Key area 90:** Mostly located within the Cobar Peneplain natural region, but extends into the Louth Plains province on ancestral alluvials (790 km<sup>2</sup>).

## 8.4.2 Refugia

Refugia are defined by EPA (2000) as 'areas which have escaped the great changes undergone by a region as a whole, providing conditions in which relic communities of plants and animals can survive'. The DRP contains three of the nationally significant biological refugia listed in Morton *et al.* (1995) for arid and semi-arid Australia. They are the Macquarie Marshes, Narran Lakes and the Darling and Talyawalka Anabranch Lakes (Figure 8.2). Morton *et al.* (1995) also identified the Paroo wetlands, most of which are located in the

adjoining Mulga Lands bioregion, as a nationally significant biological refugium. This analysis does not include the north eastern corner of the DRP which may contain significant refugia and requires analysis.

The Macquarie Marshes provide drought refuge when other wetlands, especially inland wetlands, are dry. They provide habitat for a diverse reptile fauna that are aquatic or are strongly associated with water. Narran wetlands also provide important drought refuge for waterbirds when other inland wetlands are dry and support large nesting colonies of strawnecked ibis *Threskiornis spinicollis* and large concentrations of ducks when water levels recede. The third refuge area, the Talyawalka Anabranch of the Darling River and its distributary Teryawynia Creek, between Wilcannia and Menindee has large areas of *Eucalyptus largiflorens* (black box) and when inundated provides habitat for large numbers of waterbirds.

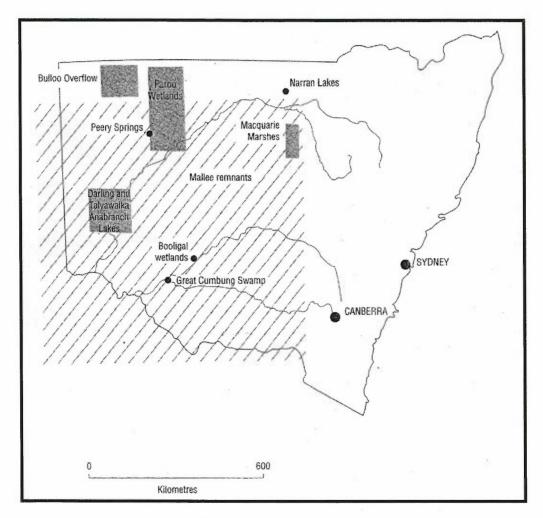


Figure 8.2.Nationally significant biological refugia within the DRP(Morton et al. 1995)

## 8.4.3 Centres of endemism

The springs of the Great Artesian Basin contain unique and endemic biota and represent the only known centre of endemism within the DRP. This is discussed in Section 3.4. The fluvial landscape of the DRP has generally subtle biophysical changes with few unique and restricted

landscapes, such as unique lithologies or mountain ranges, that may result in the evolution of centres of endemism for flora or vertebrate fauna.

# 8.4.4 Areas of high biodiversity

The patchy distribution of biodiversity data and data collection in the DRP makes it impossible to assess accurately the levels of biodiversity across the entire DRP. Most assessments have taken place in core blocks of remnant vegetation in the east of the bioregion, and diverse areas in the west of the bioregion where clearing has not had a great impact on biodiversity. The Macquarie Marshes and Narran Lakes wetlands appear to represent areas of high biodiversity but there have been no comparative analyses enabling areas of high biodiversity within the DRP to be defined.

# 8.5 WILDERNESS VALUES IN THE DRP(NSW)

The Wilderness Act, 1987 defines wilderness as an area of land that:

- (a) with its plant and animal communities, is in a state that has not been substantially modified by humans and their works or is capable of being restored to such a state;
- (b) is of a sufficient size to make its maintenance in such a state feasible; and
- (c) is capable of providing opportunities for solitude and appropriate self-reliant recreation.

As outlined in the Wilderness Act, 1987, wilderness areas are to be managed so as to:

- (a) restore (if applicable) and to protect the unmodified state of the area and its plant and animal communities;
- (b) preserve the capacity of the area to evolve in the absence of significant human interference; and
- (c) permit opportunities for solitude and appropriate self-reliant recreation.

The National Wilderness Inventory uses four indicators of wilderness quality: remoteness from settlement; remoteness from access; aesthetic naturalness; and biophysical naturalness. Knight (1998) identified 14 areas in a study of the wilderness quality of the Western Division of New South Wales. None of these fell within the DRP. This assessment did not include the portion of the DRP bioregion east of the Western Division administrative boundary (Map 9). With the extensive modification of land that has occurred in the eastern portion of the DRP since European settlement there is limited opportunity for any of this area to satisfy the requirements of the *Wilderness Act*.

## 8.6 SUMMARY AND PROPOSED FURTHER WORK

#### 8.6.1 Summary

Less than one percent of the DRP is managed in conservation reserves and a variety of other off-reserve conservation procedures are in operation within this bioregion. At present, the lack of detailed information makes it difficult to identify specific areas of high biodiversity or centres of endemism in this bioregion. Three nationally significant biological refugia have been identified in the western portion of the bioregion but more areas may be important at the bioregional level.

Conservation assessment has been very limited in this bioregion but there have been 22 key areas identified as being important if the conservation gaps are to be filled. In the absence of

detailed flora and fauna surveys and ecosystem mapping of the DRP, detailed analysis of the vegetation communities represented within the conservation reserves as a proportion of defined plant communities, and assessment of the Key areas should be carried out.

# 8.6.2 Proposed further work

Further work required in the DRP include the following:

- Evaluation of Water Management Plans, Catchment Management Plans and Regional Vegetation Management Plans to determine how the information contained in these documents can be used in a bioregional context;
- Implementation of a comprehensive and systematic conservation assessment of the DRP;
- Determination of the conservation values of the bioregion and each of its provinces using measures of diversity of land capability, vegetation communities, soils, species and habitats; and
- Preparation of a preliminary bioregional landscape framework with options for developing conservation management plans integrating conservation and production including:
- $\Rightarrow$  lists and descriptions of priority plant communities and priority conservation areas (e.g. largest remaining area of native vegetation, corridors, wetlands, rivers etc);
- $\Rightarrow$  identification of priority areas for restoration and regeneration;
- $\Rightarrow$  identification of other areas of regional significance such as aquifer recharge zones and priority catchments for management actions.

30/09/C2

# 9 REFERENCES

ANZECC (Australian and New Zealand Environment Conservation Council) 1999, National Water Quality Monitoring Strategy – Australian and New Zealand Guidelines for Fresh and Marine Water Quality. Australian and New Zealand Environment Conservation Council And Agriculture and Resource Management Council of Australia and New Zealand.

APASE (Association for the Promotion and Advancement of Science Education) 2001, *Nutrient Cycles*, APASE, British Columbia, online. Available. <u>http://www.swifty.com/apase/charlotte/soil7.html</u> (accessed June 2001).

Australian Museums and Galleries Online 2001, Annie of Brewarrina – Brewarrina's History. Australian Museums and Galleries Online, Australia, online. Available. http://zmol.org.au/guide/stories/annie/history.htm (accessed November 2001).

Australian Surveying and Land Information Group (AUSLIG) 1990, Atlas of Australian resources, vegetation. Third series, volume 6. Commonwealth of Australia, Canberra.

Ayers, D., Mazzer, T. M. & Ellis, M. V. (in press) 'Ch 13. Herpetofauna of the Darling Basin' in *The Darling*, ed. R. Breckwoldt (in press).

Back D'Bourke Exhibition Centre 2001, *Back O'Bourke - History of the Region*, Back O'Bourke Exhibition Centre, Bourke, online. Available. http://www.backobourke.com.au/bourke/web/me.get?site.home (accessed November 2001).

Beadle, N.C.W. 1948, *The vegetation and pastures of western New South Wales with special reference to soil erosion*. Government printer, Sydney.

Beadle, N.C.W. (1981). The vegetation of Australia. Cambridge University Press, Cambridge.

Beckers, D. 1996, *Riparian Zone Revegetation Namoi Catchment: Native Plant Species List.* NSW Department of Land and Water Conservation, Parramatta.

Benson, J. 1989, 'Establishing priorities for the conservation of rare or threatened plants and plant associations in New South Wales', in *The Conservation of Threatened Species and their Habitcts*. Australian Committee for IUCN, Canberra.

Benson, J. 1999, Setting the Scene. The Native Vegetation of New South Wales. Background paper No. 1, Native Vegetation Advisory Council New South Wales.

Biddiscombe, E.F. 1953, 'A survey of the natural pastures of the Trangie district, New South Wales, with particular reference to the grazing factor' *Australian Journal of Agricultural Research*, Vol 4, pp. 1-28.

Biddiscombe, E. F. 1963, A vegetation survey in the Macquarie Region, New South Wales Division of Plant Industry Technical Paper No 18. CSIRO Australia.

Brasher, R.E. & Pittock, A.B. 1998, 'Australasian impacts of climate change. An assessment of vulnerability' in *The regional impacts of climate change. An assessment of vulnerability*, R.T. Watson, M.C. Zinyowera, R.H. Moss & D.J. Dokken, IPCC report, Australian Greenhouse Office, Canberra.

Bray, N. 1994a, Aquatic invertebrates of the Macquarie Marshes. Macquarie Marshes Management Strategy Stage 1: Biophysical Investigations. Murray Darling Basin Commission.

Bray, N. 1994b, *Vegetation Changes at Selected Sites in the Macquarie Marshes 1983-1994*: Macquarie Marshes Management Strategy Stage 1 Biophysical Investigations. Murray Darling Basin Commission.

Briggs, S.V. 1996, 'Native small mammals and reptiles in cropped and uncropped parts of lake beds in semi-arid Australia' *Wildl. Res.* 23 (5), pp. 629-636.

Briggs, S.V., Thornton, S.A. & Lawler, W.G. 1994, *Management of Red Gum wetlands for waterbirds*. Report to the Murray-Darling Basin Natural Resources Management Strategy and NPWS.

Briggs, J.D. & Leigh, J.H. 1996, Rare or threatened Australian plants. CSIRO, Melbourne.

Bureau of Meteorology 2001, *Climate Averages for Australian Sites*. Bureau of Meteorology, Australia, online. Available. <u>http://www.bom.gov.au/climate/averages/tables/ca\_nsw\_names.shtml</u>. (accessed November 2001).

Bureau of Rural Sciences 1999, *Remote Sensing of agricultural land cover change, 1990-1995 results.* Bureau of Rural Sciences, Canberra, online. Available. http://www.affa.gov.au/content/output.cfm?ObjectID=D2C48F86-BA1A-11A1-A2200060B0A06037 (accessed November, 2001).

Butler, S. 1996, *Boomi and Boomi West Nature Reserves - Biodiversity report*. Unpublished report New South Wales NPWS, Narrabri.

Butlin, N. 1983, *Our Original Aggression – Aboriginal populations of southeastern Australia 1788-1850.* George Allen and Unwin, Sydney.

Cadawallader, P.L. & Lawrence, B. 1990, 'Fish', in *The Murray* eds N. Mackay & D. Eastburn, Murray Darling Basin Commission, Canberra. pp. 317-335

Carnahan, J. A. 1976, *Natural Vegetation (Map)*. Atlas of Australian Resources Series 2. Division of National Mapping, Department of Natural Resources. Canberra

#### 01/10/02

Catling, P. C. 1988, 'Similarities and contrasts in the diets of foxes, *Vulpes vulpes*, and cats, *Felis catus*, relative to fluctuating prey populations and drought. *Australian Wildlife Research* 15, pp. 307-317

Centre of Environmental Management 1998, *Natural resources study*. Report prepared for the Murray-Darling water management plan, University of Ballarat.

Christidis, L. & Boles, W.E. 1994, *The taxonomy and species of birds of Australia and its territories*. RAOU monograph 2.

Cogger, H., Cameron, E., Sadlier, R. & Eggler, P. 1993, *The Action Plan for Australian Reptiles*. Australian Nature Conservation Agency, Canberra.

Cogger, H.G. 2000, *Reptiles and Amphibians of Australia, Sixth Edition*. Reed New Holland, Sydney.

Commissioner for the Environment 2000, State of the Environment Report – Australian Capital Territory, Commissioner for the Environment, ACT, online. Available <u>http://www.envcomm.act.gov.au/Soe2000/ACT/Index.htm</u> (accessed May 2002).

Cooke, B. D. 1987, 'The effects of rabbit grazing on regeneration of she-oaks, *Allocasuarina verticillata* and saltwater ti-trees, *Melaleuca halmaturorum*, in the Coorong National Park, South Australia', *Australian Journal of Ecology*, 13, pp. 11-20.

Crisp, M. D. 1978, 'Demography and survival under grazing of three Australian semi-desert shrubs', *Oikos*, 30, pp. 520-528.

Cunningham, G. M., Mulham, W. E., Milthorpe, P. L. & Leigh, J. H. 1992, *Plants of Western New South Wales*. Inkata Press, Melbourne.

Dargin, P. 1976, *Aboriginal Fisheries of the Darling-Barwon Rivers*. Brewarrina Historical Society, Brewarrina.

Dawson, T. J. & Ellis, B. A. 1979, 'Comparison of the diets of yellow-footed rock-wallabies and sympatric herbivores in western New South Wales', *Australian Wildlife Research*, 6, pp. 245-254.

Denny, M. J. 1994, 'Investigating the past: an approach to determining the changes in the fauna of the Western Division of New South Wales since the first explorers', in *Future of the fauna of western New South Wales*, eds D. Lunney, S. Hand, P. Reed & D. Butcher, Royal Zoological Society of New South Wales, Mosman, pp. 53 – 63.

DEST (Department of Environment Sports and Territories) 1996, Australia: State of the Environment. CSIRO Publishing.

DITAR (Department of Industry, Tourism and Resources) 1996, *Managing Australia's Inland Waters: roles for science and technology*, paper prepared by an independent working group for consideration by the Prime Minister's Science and Engineering Council at its

Darling Riverine Plains Bioregion Background Report

fourteenth meeting, 13 September 1996. Online. Available <u>http://www.isr.gov.au/science/pmsec/14meet/inwater/</u> (accessed May 2002).

DLWC & AFF (Department of Land and Water Conservation and Department of Agriculture, Fisheries and Forestry) 2000, *Cap and Pipe the Bores: Sustainable Land and Water Management for the Great Artesian Basin*. Department of Land and Water Conservation, Sydney.

DLWC (Department of Land and Water Conservation) 1999, *Barwon-Darling River Floodplain Management -Walgett to Bourke*. Working paper No 1. Unpublished report, Department of Land and Water Conservation, Sydney.

DLWC (Department of Land and Water Conservation) 2000, *Taking on the Challenge. New South Wales Salinity Strategy*. New South Wales Government.

DLWC (Department of Land and Water Conservation) 2001a, *Water Management Committees Web Page*: Department of Land and Water Conservation, Sydney, online. Available. <u>http://www.dlwc.nsw.gov.au/care/water/wmc.html</u> (accessed November, 2001).

DLWC (Department of Land and Water Conservation) 2001b, *Catchment Management Boards Website* Department of Land and Water Conservation, Sydney, online. Available. <u>http://www.dlwc.nsw.gov.au/care/cmb/index.html</u> (accessed November 2001).

DNR & DLWC (Department of Natural Resources Qld and Department of Land and Water Conservation NSW) 2000, *Border Rivers Flow Management Planning. Stage 1*. Information Paper. State of Queensland, Department of Natural Resources.

DWR (Department of Water Resources) 1991, Water Resources of the Castlereagh, Macquarie and Bogan Valleys. DWR New South Wales.

Dick, R. 1993, *The vegetation of the Wombeira land system on the floodplains of the Culgoa, Birrie and Narran River in NSW-November 1990*. Occasional paper 13, New South Wales NPWS, Hurstville.

Dick, R. & Andrew, D. 1993, A vertebrate fauna survey of the Culgoa and Birrie River floodplains in New South Wales 1990-1993. Occasional paper 14, New South Wales NPWS, Hurstville.

Dickman, C.R. 1993, *The biology and management of native rodents of the arid zone in New South Wales*. Species management report No. 12, New South Wales NPWS, Hurstville.

Dickman, C.R., Pressey, R.L., Lim, L. & Parnaby, H.E. 1993, 'Mammals of particular conservation concern in the western division of New South Wales', *Biol. Cons.*, 65, pp. 219-248.

Dickman, C.R. & Read, D.G. 1992, *The biology and management of dasyurids of the arid zone in New South Wales*. Species management report No. 11. New South Wales NPWS, Hurstville.

Driscoll, D.A., Milovits, G. & Freudenberger, D. 2000, Impact and use of firewood in Australia. CSIRO Sustainable Ecosystems, Canberra.

Duncan, A., Baker, G.B. & Montgomery, N. (eds) 1999, *The Action Plan for Australian Bats*. Environment Australia, Canberra.

Ecology Australia Pty Ltd (undated) *The distribution and extent of indigenous vegetation types in the Moree Plains Shire prior to clearing.* Unpublished report to the NPWS.

Ellis, M. & Wilson, P. 1992, An Overview of the Vertebrate Fauna of the Brigalow Belt North-east of Bourke, NSW. Unpublished report, Mammal Section, Royal Zoological Society of New South Wales, Mosman.

English, A. 1997, Archaeological Survey of Culgoa National Park, North-Western NSW. Cultural Heritage Services Division, National Parks and Wildlife Service, Hurstville.

Environment Australia 1999a, Draft Threat Abatement Plan for Dieback Caused by the Root-Rot Fungus (Phytophthora cinnamomi). Environment Australia, Canberra.

Environment Australia 1999b, A National Overview of Phytophthora cinnamomi in Australia: Supplementary Information to Accompany the Draft National Threat Abatement Plan. Environment Australia, Canberra.

Environment Australia 1999c, *Threat Abatement Plan for Predation by Feral Cats*. Environment Australia, under the Natural Heritage Trust, online. Available. <u>http://www.ea.gov.au/biodiversity/threatened/tap/cats/3.html</u> (accessed October 2001).

Environment Australia 1999d, *Threat Abatement Plan for Predation by the European Red Fox.* Environment Australia, under the Natural Heritage Trust, online. Available. <u>http://www.ea.gov.au/biodiversity/threatened/tap/foxes/3.html</u> (accessed October 2001).

Environment Australia 1999e, *Threat Abatement Plan for Competition and Land Degradation by Feral Goats*. Environment Australia, under the Natural Heritage Trust, online. Available. <u>http://www.ea.gov.au/biodiversity/threatened/tap/goats/3.html</u> (accessed October 2001).

Environment Australia 1999f, *Threat Abatement Plan for Competition and Land Degradation* by *Feral Rabbits*. Environment Australia, under the Natural Heritage Trust. On line <u>http://www.ea.gov.au/biodiversity/threatened/tap/rabbits/3.html</u> (accessed October 2001).

Environment Australia 2001a, *Commonwealth listing advice: Brigalow (Acacia harpophylla dominant and co-dominant)*. Environment Australia, Canberra, online. Available. <u>http://www.ea.gov.au/biodiversity/threatened/communities/brigalow.html</u> (accessed November 2001).

Environment Australia 2001b, Commonwealth listing advice: the community of native species<br/>dependent on natural discharge of groundwater from the Great Artesian Basin. Environment<br/>Australia, Canberra, online. Available.<br/><br/>http://www.ea.gov.au/biodiversity/threatened/communities/gabsprings.html<br/>(accessed<br/>November 2001).

Darling Riverine Plains Bioregion Background Report

Environment Australia 2001c, *Listed key threatening processes*. Environment Australia, online. Available. <u>http://www.environment.gov.au/cgi-bin/forms/sprat/public/publicgetkeythreats.pl (accessed November, 2001).</u>

Environment Australia 2001d, A directory of important wetlands in Australia. Third edition.EnvironmentAustralia,online.Available.http://www.environment.gov.au/wetlands/directory.html (accessed October 2001).

EPA (Environmental Protection Authority) 1997, NSW State of the Environment Report 1997.EnvironmentalProtectionAuthority,Sydney,online.Available.http://www.epa.nsw.gov.au/soe/97/(accessed January 2002).

EPA (Environmental Protection Authority) 2000, NSW State of the Environment Report 2000.EnvironmentalProtectionAuthority,Sydney,online.Available.http://www.epa.nsw.gov.au/soe/soe2000/(accessed November 2001).

EPA (Environmental Protection Authority) 2001, *Water quality and River Flow Interim Environmental Objectives Website*, Environmental Protection Authority, Sydney, online. Available. <u>http://www.epa.nsw.gov.au/ieo/index.htm</u>. (accessed November 2001).

Fairfax 2001, *Walkabout Australian Travel Guide: Walgett*. Fairfax, Australia, online. Available. <u>http://walkabout.fairfax.com.au/fairfax/locations/NSWWalgett.shtml</u> (accessed October 2001).

Fisher, A. 1999, *Conservation Assessment of Mitchell Grasslands in Northern Australia*. Technical Report No. 68, Parks and Wildlife Commission of the Northern Territory, Darwin, Australia.

FSC (Fisheries Scientific Committee) 2001a, *Final Recommendation: Removal of Large Woody Debris.* Fisheries Scientific Committee, Nelson Bay, NSW, online. Available. <u>http://www.fsc.nsw.gov.au/recommend/pdf/FR18%20snags%20web.pdf</u> (accessed November 2001).

FSC (Fisheries Scientific Committee) 2001b, *Final Recommendation: Degradation of Native Riparian Vegetation along New South Wales Watercourses.* Fisheries Scientific Committee, Nelson Bay, NSW, online. Available. http://www.fsc.nsw.gov.au/recommend/pdf/FR19 rip\_veg2.pdf (accessed November 2001).

FSC (Fisheries Scientific Committee) 2001c, *Final Recommendation: Introduction of Fish to Fresh Waters Within a River Catchment Outside Their Natural Range*. Fisheries Scientific Committee, Nelson Bay, NSW, online. Available. <u>http://www.fsc.nsw.gov.au/recommend/pdf/FR20%20alien%20fish%20web.pdf</u> (accessed November 2001).

FSC (Fisheries Scientific Committee) 2001d, Proposed Recommendation: Installation and Operation of Instream Structures That Modify Flow. Fisheries Scientific Committee, Nelson Bay, NSW, online. Available. http://www.fsc.nsw.gov.au/recommend/pdf/PR21dams\_web.pdf (accessed November 2001).

FSC (Fisheries Scientific Committee) 2001e, *Fisheries Scientific Committee - Final Recommendations*. NSW Fisheries Scientific Committee, Nelsons Bay, online. Available. <u>http://www.fsc.nsw.gov.au/</u> (accessed October 2001).

Fletcher, W. & McVea, T. (eds) 2001, *Status of Fisheries Resources 1999/2000*. NSW Fisheries, Cronulla.

Forestry Commission of New South Wales 1984, *Management Plan for Gilgandra Management Area*. Forestry Commission of New South Wales.

Forestry Commission of New South Wales 1986, *Management Plan for Pillga Management Area*. Forestry Commission of New South Wales.

Forestry Commission of New South Wales 1988, *Management Plan for Dubbo Management Area*. Forestry Commission of New South Wales.

Forestry Commission of New South Wales 1989, *Forest Preservation in State Forests of New South Wales, Research Note No.* 47, Second Edition. Forestry Commission of New South Wales.

Garnett, S.T. & Crowley, G.M. 2000, *The action plan for Australian birds 2000*. Environment Australia, Canberra.

Gehrke, P.C., Brown, P., Schiller, C.B., Moffatt, D.B. & Bruce, A.M. 1995, 'River Regulation and Fish Communities in the Murray Darling River System, Australia' *Regulated Rivers: Research and Management*, 11, pp. 363-375.

Gibbs, D.M.H. & Muirhead, I.F. 1998, *The economic value and environmental impact of the Australian beekeeping industry*. A report prepared for the Australian Beekeeping Industry, online. Available. <u>http://www.honeybee.com.au/Library/gibsmuir.html (accessed June 2001)</u>.

Goldney, D. & Bowie, I. J. S. 1990, 'Some management implications for the conservation of vegetation remnants and associated fauna in the central western region of New South Wales', *Proceedings of the Ecological Society of Australia*, 16, pp. 427-440.

Harden, G.J. (ed) 1990-1993, *Flora of New South Wales. Volumes 1 to 4.* New South Wales University Press, Sydney.

Harris, J. H. 1995, 'Fish in the Barwon-Darling River', in *Researching the Barwon-Darling*. Proceedings of the Bourke Conference, New South Wales. M.C. Thoms, A. Gordon & W. Tatnell (eds), Land and Water Conservation and Cooperative Research Centre for Freshwater Ecology.

Harris, J. H. & Gehrke, P. C. (eds) 1997, *Fish and Rivers in Stress: the New South Wales rivers study*. New South Wales Fisheries, CRC Freshwater Ecology and Resource and Conservation Assessment Council.

Hassall and Associates 1996, *Survey of the native vegetation in the Lower Macquarie Valley irrigation area*. Hassall and Associates, New South Wales.

Henderson, A. 1998, *Lumeah - biodiversity and resource report*. Unpublished report, New South Wales NPWS.

Henderson, A. 1999a, *Waterbirds at Narran Lake Nature Reserve, March 1998 to February 1999: summary.* Unpublished report, New South Wales NPWS.

Henderson, A. 1999b, Narran Lake Nature Reserve Amphibian Survey Results and Amphibian List. Unpublished report, NSW National Parks and Wildlife Service, Narrabri.

Howling, G. 1997, *Remnant Vegetation in the central west catchment*. Central west catchment committee, New South Wales.

Hughes, W. & Westoby, M. 1994, 'Climate change and conservation policies in Australia: coping with change that is far away and not yet certain', *Pac. Cons. Biol.*, 1, pp. 303-18.

Hunt, R. 1993a, Boronga Nature Reserve - biodiversity survey report. Unpublished report New South Wales NPWS, Narrabri.

Hunt, R. 1993b, *Midkin Nature Reserve - flora fauna survey*. Unpublished report New South Wales NPWS, Narrabri.

Hunter, J.T. 1999, Vegetation and floristics of Narran Lake Nature Reserve (draft). Unpublished report for the New South Wales NPWS.

Hunter, J.T. & Earl, J. 1999, *Floristic descriptions of grasslands of the Moree Plains*. Report for the Department of Land and Water Conservation and the NSW National Parks and Wildlife Service, Hurstville.

Inland Rivers Network 1999, Namoi River Management Committee Update November 1999, Inland Rivers Network, Nature Conservation Council of New South Wales, Australia, online. Available <u>http://nccnsw.org.au/member/wetlands/projects/campaigns/namoi2.html</u> (accessed May 2002).

IUCN 1994, IUCN red list categories. IUCN Species Survival Commission, Gland.

Jenkins, K.M. & Briggs, S.V. 1995, *Ecological management of lakebed cropping on the lakes of the Great Anabranch of the Darling River*. Report prepared for the NPWS.

Johnson, W. 2001, *Water for the Environment in the Gwydir River*. Unpublished report to the Gwydir Regulated River Management Committee, NSW National Parks and Wildlife Service, Dubbo.

Joint ANZECC / MCFFA National Forest Policy Statement Implementation Sub-committee (JANIS) 1997, Nationally Agreed Criteria for the Establishment of a Comprehensive, Adequate and Representative Reserve System for Forests in Australia. Commonwealth of Australia.

Kerle, J.A. 1998, *Trangie Agricultural Research Centre - faunal biodiversity survey*. Report prepared for Trangie Agricultural Research Centre.

#### 01/10/02

Keyte. P. A. 1994, *Lower Gwydir Wetland Plan of Management - 1994-1997*. Report by New South Wales Department of Water Resources for the Lower Gwydir Wetland Steering Committee, Sydney.

King, A. 1995, *The effects of carp on aquatic ecosystems - a literature review*. Unpublished report for the EPA, New South Wales

Kingsford, R. T. 1995, 'Ecological Effects of River Management in New South Wales', in *Conserving Biodiversity; Threats and Solutions*, eds. R. Bradstock, T.D. Auld, D.A. Keith, R.T. Kingsford, D. Lunney & D. Sivertsen, Surrey Beatty and Sons, Sydney, pp 144-161.

Kingsford, R., Porter, J. & Ahern A. 2002, *Aerial Waterbird Survey of Eastern Australia*. Waterbird and River Ecology, National Parks and Wildlife Service, Hurstville.

Kingsford, R. T. & Thomas, R. F. 1995, 'The Macquarie Marshes in arid Australia and their waterbirds: a 50-year history of decline', *Environmental management*, 19, pp. 867-878.

Kingsford, R.T., Thomas, R.F. & Knowles, E. 1999, *Wetlands GIS of the Murray-Darling Basin*. NSW National Parks and Wildlife Service.

Kirkpatrick, J.B. 1997 'The Future of Australian Plant Ecology – incisively idiographic or nebulously nomothetic?', *in Frontiers in Ecology: Building the Links, The 1997 Conference of the Ecological Society of Australia*, October 1-3, 1997, Ecological Society of Australia Inc, Charles Sturt University, Albury.

Knight, R. I. 1998, *Wilderness in Western New South Wales. Volume 1: Delineation of areas meeting threshold criteria for identification of wilderness.* A report to the wild rivers section of Environment Australia and the New South Wales NPWS.

Lange, R. T. & Graham, C. R. 1983, 'Rabbits and the failure of regeneration in Australian arid zone Acacia', *Australian Journal of Ecology*, 8, pp. 377-381.

Lee, I. 1925, Early Explorers in Australia. no publisher named.

Ley, A.J. 1998a, 'Waterbirds at Narran Lake Nature Reserve, New South Wales, in 1996', *Aust. Bird Watcher*, 17, pp. 219-233.

Ley, A.J. 1998b, 'The response of waterbirds to the 1997 flood in the Narran Lake Nature Reserve, New South Wales', *Aust. Bird Watcher*, 17, pp. 337-341.

Lindenmayer, D.B., Cunningham, R.B., Nix, H.A., Tanton, M.T. & Smith, A.P. 1991, 'Predicting the abundance of hollow-bearing trees in montane forests of south eastern Australia', *Aust. J. Ecol.*, 16, pp. 91-98.

Llewellyn, L.C. 1983, *The Distribution of Fish in New South Wales*. Australian Society for Limnology, Special Publication No 7, Australian Society for Limnology.

Lloyd, L., Atkins, B., Boon, P., Jacobs, T. & Roberts, J. 1994, 'Natural processes within the Murray-Darling floodplain wetlands', in *Murray-Darling Basin Floodplain Wetlands* 

Management, Proceedings of the floodplain wetlands management workshop 1992, T. Sharley & C. Huggan (eds). MDBC, Canberra.

McManus, T. J. 1979, 'Seabird Islands No. 72. St Helens Island Tasmania', Corella, 3, pp. 52-54.

Macquarie 2100 Plan 1999, Macquarie 2100 Plan: A 100 year environmental, social and economic plan by the lower Macquarie Valley Community. Macquarie 2100, online. Available. www.macquarie2100.org.au (accessed April 2001).

Maher, M. 1999, 'How many Ibis do you really need?', Wetlands Australia, 9, pp. 4-5.

Maheshwari, B.L., Walker, K.F. & McMahon, T.A. 1995, 'Effects of River Regulation on the Flow Regime of the River Murray, Australia', *Regulated Rivers: Research and Management*, 10, pp. 15-30.

Marchant, S. & Higgins, P. J. (eds) 1993, Handbook of Australian, New Zealand and Antarctic birds. Volume 2: Raptors to Lapwings. Oxford University Press, Melbourne.

Martin, S. 1979, *Mud Mussels and Toes: The Ecology and Archaeology of the Narran Area*, University of New England Thesis.

Martin, W. & Sobey, W. 1983, 'Improvement of seabird nesting habitat on Bowen Island, New South Wales by eradication of rabbits', *Corella*, 7, p 40.

Maxwell, S., Burbidge, A.A. & Morris, K. (eds) 1996, *The 1996 Action Plan for Australian Marsupials and Monotremes*. Wildlife Australia, Environment Australia, Canberra.

McAllan, I.A.W. 1996, 'The Flock Bronzewing *Phaps histrionica* in New South Wales, with comments on its biology', *Aust. Bird Watcher*, 16, pp. 175-204.

McCosker, R.O. 1996, *Gwydir wetlands - ecological response to flooding 1995-96*. Report prepared for Gwydir Environmental Flows Committee.

McCosker, R. O. & Duggin J. A. 1993, Gingham Watercourse Management Plan Final Report. UNE, Armidale.

McKnight, T.L. 1977, *The Long Paddock: Australia's Travelling Stock Routes*. University of New England, Armidale.

Metcalfe, D. C., Davies, P. L. & Paull, D. C. 1994, 'Amphibian and wetland biodiversity of the Macquarie Marshes region, New South Wales: Effects of habitat-type with comments on the zoogeography of the assemblage' in *Proceedings of the Macquarie marshes workshop*, 8-9 March 1994. Macquarie marshes TCM Subcommittee.

Mitchell, P. B. 1991, 'Historical perspectives on some vegetation and soil changes in semiarid New South Wales', *Vegetatio*, 91, pp. 169-182.

Morgan, G. & Terrey, J. 1990, 'Natural regions of western New South Wales and their use for environmental management', *Proceedings Ecological Society Australia*, 16, pp. 467 - 473.

Morgan, G. & Terrey, J. 1992, *Nature Conservation in Western New South Wales*. National Parks Association of New South Wales Inc., Sydney.

Morton, S. R., Short, J. & Baker, R.D. 1995, *Refugia for Biological Diversity in Arid and Semi-arid Australia*. Biodiversity Series Paper No. 4. Biodiversity Unit, Dept. Environment, Sport and Territories, Canberra.

Mount, T.J. 1995, 'Geology and Groundwater Characteristics: Geological Controls on Saline Groundwater Inflow to the Darling River, Bourke, NSW', in *Researching the Barwon-Darling. Proceedings of the Bourke Conference, New South Wales,* M.C. Thoms, A. Gordon & W. Tatnell (eds), Land and Water Conservation and Cooperative Research Centre for Freshwater Ecology.

MDBC (Murray Darling Basin Commission) 1991, M305 Woody Vegetation Map 1:100 000. Murray Darling Basin Commission.

MDBC (Murray Darling Basin Commission ) 1999, *The Salinity Audit of the Murray-Darling Basin 1999: a hundred year perspective.* Murray-Darling Basin Commission Canberra, online. http://www.mdbc.gov.au/naturalresources/policies\_strategies/projectscreens/pdf/Final\_Salt\_A

udit.pdf (accessed January 2002).

NPWS (National Parks and Wildlife Service) 1992, Draft Natural Heritage Conservation Strategy. Biodiversity Component, National Parks and Wildlife Service, Sydney

NPWS (National Parks and Wildlife Service) 1993, *Macquarie Marshes Nature Reserve. Plan of Management.* National Parks and Wildlife Service, Hurstville.

NPWS (National Parks and Wildlife Service) 1996, *Kinchega National Park. New Plan of Management.* New South Wales National Parks and Wildlife Service, Hurstville.

NPWS (National Parks and Wildlife Service) 1999a, *State biodiversity strategy project specification, integrated biodiversity conservation and assessment program; Darling Riverine Plains conservation assessment.* Unpublished project specification to BSIG, National Parks and Wildlife Service.

NPWS (National Parks and Wildlife Service) 1999b, NSW Biodiversity Strategy. National Parks and Wildlife Service, Hurstville.

NPWS (National Parks and Wildlife Service) 1999c, *Western data audit and gap analysis*. Resource and Conservation Assessment Council, Sydney.

NPWS (National Parks and Wildlife Service) 2000a, Narran Lake Nature Reserve. Plan of Management. National Parks and Wildlife Service, Hurstville.

NPWS (National Parks and Wildlife Service) 2000b, *Aboriginal Cultural Heritage Assessment – Preliminary Report (Stage 1) Brigalow Belt South.* Resource and Conservation Division, Department of Urban Affairs and Planning, Sydney.

NPWS (National Parks and Wildlife Service) 2001a, *Scientific Committee Determinations and Schedules to the Threatened Species Conservation Act.* NPWS, Hurstville, online. Available. <u>http://www.npws.nsw.gov.au/news/exhbtsc.htm</u> (accessed November 2001)

NPWS (National Parks and Wildlife Service) 2001b, Culgoa National Park. Draft plan of management. National Parks and Wildlife Service unpublished.

NPWS (National Parks and Wildlife Service) 2001c, *Draft Threat Abatement Plan for Predation by the Red Fox (Vulpes vulpes)*. National Parks and Wildlife Service, Hurstville, online. Available. <u>http://www.npws.nsw.gov.au/wildlife/thr\_abatement/redfox.pdf</u> (accessed November 2001).

NPWS (National Parks and Wildlife Service) 2001d, NHT Funding Application: Acquisition of 'Mount Murchison' as an addition to Peery National Park. Unpublished document.

NPWS (National Parks and Wildlife Service) Undated, *The Aborigines of New South Wales: People of the Plains.* NSW National Parks and Wildlife Service, Sydney.

National Weeds Strategy Executive Committee 1999, *National Weeds Strategy Website: Weeds of National Significance*. National Weeds Strategy Executive Committee, online. Available. <u>http://www.weeds.org.au/natsig.htm</u> (accessed October 2001).

New, T.R. 1984, Insect Conservation: An Australian Perspective, Dr W. Junk, Dordrecht, Netherlands.

NSW Agriculture 2001, Noxious Weeds List, Order 16, New South Wales Government Gazette No. 120 3 August 2001, NSW Agriculture, online. Available. http://www.agric.nsw.gov.au/reader/weedlist.pdf (accessed November, 2001).

NSW Government 1999, Native Vegetation – Support package for Regional Vegetation Committees. NSW Department of Land and Water Conservation, Sydney.

Noble, J. C. 1997, The Delicate and Noxious Scrub. CSIRO, Lyneham.

Norman, F. I. 1988, 'Long-term effects of rabbit reduction on Rabbit Island Wilson's Promontory Victoria', *Victorian Naturalist*, 105, pp. 136-141.

Nowland, A. 1997, Sustainable management strategy for travelling stock routes and reserves in central western New South Wales. Published by Rural Lands Protection Board, Orange.

NWCMC (North-west Catchment Management Committee) 1996, Namoi Community Catchment Plan Situation Statement. North-west Catchment Management Committee.

Outback NSW 2001a, *The Living Outback – Menindee*. Outback NSW, online. Available. <u>http://www.outbacknsw.org.au/menindee.htm</u> (accessed October 2001).

Outback NSW 2001b, *The Living Outback – Wilcannia*. Outback NSW, online. Available. <u>http://www.outbacknsw.org.au/wilcannia.htm</u> (accessed October 2001).

Darling Riverine Plains Bioregion Background Report

Palmer, R. H. 1994, 'A miracle of recovery' in *Future of the fauna of western New South Wales*. D. Lunney, S. Hand, P. Reed & D. Butcher (eds), Royal Zoological Society of New South Wales, Mosman. pp. 193 – 200.

Sturt, C. 1833, Two Expeditions into the Interior of Southern Australia, During the Years 1828, 1829, 1830, and 1831: with observations on the soil, climate, and general resources of the colony of New South Wales. Smith, Elder and Co. London.

Paton, D.C. 1993, 'Honeybees in the Australian environment: does *Apis mellifera* disrupt or benefit the native biota?', *Bioscience*, 43, pp. 95-103.

Paton, D.C. 1996, Overview of feral and managed honeybees in Australia: distribution, abundance, extent of interactions with native biota, evidence of impacts and future research. Report to ANCA, Canberra.

Paton, D.C. 2000, 'Disruption of bird-plant pollination systems in southern Australia', *Cons. Biol.*, 14, pp. 1232-1234.

Peasley, B. 1999, *Mapping vegetation communities, north-west slopes and plains of New South Wales.* Unpublished report prepared for the NSW Department of Land and Water Conservation, Inverell Resource Centre.

Pickard, J. & Norris, E.H. 1994, 'The natural vegetation of north-western New South Wales: notes to accompany the 1:1 000 000 vegetation map sheet' *Cunninghamia* 3, pp. 423-464.

Pressey, R. L. 1988. 'Wetlands of Western New South Wales: Characteristics, conservation and management', *National Parks Journal*, 32 (3), pp. 23-30.

Pressey, R.L., Hager, T.C., Ryan, K.M., Schwartz, J., Wall, S., Ferrier, S. & Creaser P.M. 2000, 'Using abiotic data for conservation assessments over extensive regions: quantitative methods applied across New South Wales, Australia', *Biol. Cons.*, 96, pp. 55-82.

Priddel, D., Carlile, N., Davey, C. & Fullagar, P. 1995, 'The status of Gould's petrel, *Pterodroma leucoptera leucoptera*, on Cabbage Tree Island, New South Wales', *Wildlife Research*, 22, pp. 601-610.

Pulsford, I. F. 1984, 'Conservation and status of Brigalow (Acacia harpophylla) in New South wales', in *The Brigalow Belt of Australia*, A. Bailey (ed), Royal Society of Qld, Brisbane.

Pyke, G.H. & Blazer, L. 1985, *The effects of the introduced honeybee* (Apis mellifera) on Australian native bees. Occasional Paper No. 7. NPWS, Hurstville.

Ramsar 1999, Information Sheet on Ramsar Wetlands. Gwydir Wetlands: Gingham and Lower Gwydir (Big Leather) Watercourses. NPWS, Sydney

Ramsar 2000, Information Sheet on Ramsar Wetlands. Narran Lake Nature Reserve. NPWS, Sydney.

Read, D.G. 1995, 'Fauna survey in the floodplain of the Great Anabranch of the lower Darling River', *Australian Zoologist*, 30, pp. 57-64.

Reid, J.R.W. 1999, *Threatened and declining birds in the New South Wales sheep-wheat belt:* 1 Diagnosis, characteristics and management. Consultancy report to New South Wales NPWS. CSIRO Wildlife and Ecology, Canberra.

Robertson, A.I., Bacon, P. & Heagney, G. 2001, 'The Responses of Floodplain Primary Production to Flood Frequency and Timing', *Journal of Applied Ecology*, 38, pp. 126-136.

Robertson, A.I., Bunn, S.E., Boon, P.I. & Walker, K.F. 1999, 'Sources, Sinks, and Transformations of Organic Carbon in Australian River Floodplains', *Marine and Freshwater Research*, 50, pp. 813-829.

Royal Botanic Gardens, Sydney 2001, *PlantNET Database* - Plant *Information Network System* - *NSW Plants*. Royal Botanic Gardens, Sydney, online. Available. <u>http://plantnet.rbgsyd.gov.au/PlantNet/NSWplants/nswplants.htm</u> (accessed November 2001).

Sadlier, R.A. & Pressey, R.L. 1994, 'Reptiles and amphibians of particular conservation concern in the western division of New South Wales: a preliminary review', *Biol. Cons.*, 69, pp. 41-54.

Sattler, P.S. & Williams, R.D. (eds) 1999, *The Conservation Status of Queensland's Bioregional Ecosystems*. Environmental Protection Agency, Brisbane.

Saunders, D.A., Smith, G.T. & Rowley, I. 1982, 'The availability and dimensions of tree hollows that provide nest sites for cockatoos in Western Australia', *Aust. Wildl. Res.*, 6, pp. 205-216.

Sawtell, R. (undated), Native vegetation assessment: assessing the status, condition and trends in native vegetation communities to support vegetation management in low rainfall cropping lands. Project outline for upgrading M305 vegetation mapping.

Sharley, T. & Huggan, C. (eds) 1994, Murray-Darling Basin Floodplain Wetlands Management. Proceedings of the floodplain wetlands management workshop 1992. MDBC, Canberra.

Sheldon, F. 1995, 'Macroinvertebrates of the Darling River, New South Wales', in *Researching the Barwon-Darling. Proceedings of the Bourke Conference, New South Wales,* M.C. Thoms, A. Gordon & W. Tatnell (eds). Land and Water Conservation. pp 75-90.

Shine, R. 1994, *The Biology and Management of the Diamond Python (Morelia spilota spilota) and Carpet Python (M. s. variegata) in NSW*. Species Management Report Number 15. NSW National Parks and Wildlife Service, Hurstville.

Simpson, K., Day, N. & Trusler, P. 1999, *Field Guide to the Birds of Australia, Sixth Edition*. Penguin Books Australia, Ringwood.

Sivertsen, D. & Metcalfe, L. 1995, 'Natural vegetation of the southern Wheat-belt (Forbes and Cargelligo 1:250 000 mapsheets', *Cunninghamia*, 4, pp. 103-128.

Sivertsen, D. & Metcalfe, L. 1999, *Remnant vegetation descriptions for Nymagee*, *Narromine, Warren and Dubbo 1:25000 vegetation sheet (Wheat belt maps)*. National Parks and Wildlife Service, Hurstville.

Smith, J. 1993, *A report of the vertebrate fauna of the Narran River floodplain in New South Wales*. New South Wales NPWS.

Smith, J., Ellis, M., Ayers, D., Mazzer, T., Wallace, G., Langdon, A. & Cooper, M. 1998, *Fauna of Western New South Wales: The Northern Floodplain Region*. National Parks and Wildlife Service, Hurstville

Smith, P. J., Pressey, R. L. & Smith, J. E. 1994, 'Birds of particular conservation concern in the Western Division of New South Wales', *Biol. Cons.*, 69, pp. 315-338.

Spark, P. 1998, Fauna survey report for the Gwydir watercourse. Unpub. report North west ecological surveys.

State Forests of NSW (SFNSW) 1999, Managing Our Forests Sustainably: Forest Management Zoning in NSW State Forests. State Forests of NSW.

Steenbeeke, G. 1996, Vegetation mapping of the Lower Macquarie floodplain, upstream of the Macquarie Marshes. Department of Land and Water Conservation, Dubbo.

Strahan, R. (ed) 1995, *The Mammals of Australia: the national photographic index of Australian wildlife*. Reed New Holland, Sydney.

Sugden, E.A. & Pyke, G.H. 1991, 'Effects of Honeybees on colonies of *Exoneura asimillima*, an Australian native bee', *Aust. J. Ecol.*, 16, pp. 171-181.

Sugden, E.A., Throp, R.W. & Buchmann, S.L. 1996, 'Honeybee-native bee competition: focal point for environmental change and apicultural response in Australia', *Bee World*, 77, pp. 26-44.

Taylor, S. 1994, *Macquarie River catchment land management proposals for the integrated treatment and prevention of land degradation*. Macquarie River Catchment-CaLM, Sydney.

Thackway, R. & Creswell, I. D. (eds) 1995, An Interim Biogeographic Regionalisation for Australia: A framework for setting priorities in the National Reserve System Cooperative Program. Version 4. Australian Nature Conservation Agency, Canberra.

Thoms, M. C., Gordon, A. & Tatnell, W. (eds) 1995, *Researching the Barwon-Darling*. Proceedings of the Bourke Conference, New South Wales. Land and Water Conservation.

Todd, J.J. & Horwitz, P.H.J. 1990, 'Spreading insects though firewood collection in Tasmania', *Aust. Forestry*, 53, pp. 154-159.

Traill, B.J. & Duncan, S. 2000, *Status of birds in the New South Wales temperate woodlands region*. Consultancy report to the NPWS. Australian Woodlands Conservancy, Chiltern.

Walker, J.W. and K.C. Hodkinson. 1999. 'Grazing management: new technologies for old problems' *Proc. VI International Rangeland Congress - People and Rangelands Building the Future*. Vol. 1, pp. 424-430.

Walker, K.F. 1985, 'A review of the Ecological Effects of Flow Regulation on the Lower River Murray, Australia', *Regulated Rivers: Research and Management*, 8, pp. 103-119.

Walker, P. 1991, Land Systems of Western New South Wales. Technical report No 25. Soil Conservation Service of New South Wales.

Watkins, J. J. & Meakin, N. S. 1996, Nyngan and Walgett 1:250 000 Geological Sheets SH/55-15 and SH/55-11: Explanatory notes. Geological Survey of New South Wales, Sydney.

Williams, A.R. 1979, A Survey of the Natural Pastures in the North-West Slopes of New South Wales. Technical Bulletin No. 22, Department of Agriculture, New South Wales.

Wilson, B. 1992, *Macquarie Marshes Vegetation Map*. Dataset produced for the NSW National Parks and Wildlife Service, Hurstville.

Wilson, P. Ellis, M. & Williams, R. 1993, 'Notes on a collection of bats and observations on other vertebrates from the Macquarie Marshes, New South Wales', *Australian Zoologist*, 29 (1-2), pp. 93-96.

Withers, M. 1996, *The Talyawalka Creek and Associated Lakes*. Report funded by Murray-Darling Ministerial Council and Environment Protection Authority of NSW.

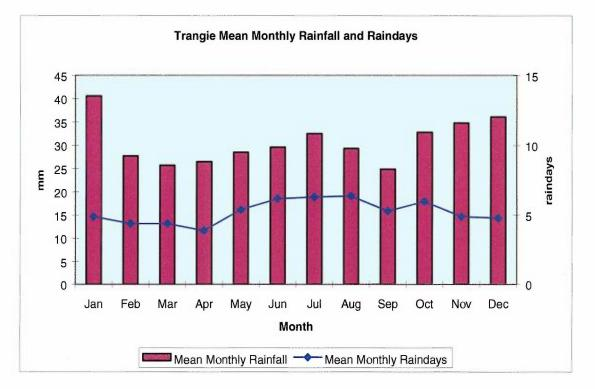
Wolfgang, Carolann 1998, *Water resources and bio-physical environment of the Macquarie catchment (an overview)*. Research Report 67, Water Research Foundation of Australia.

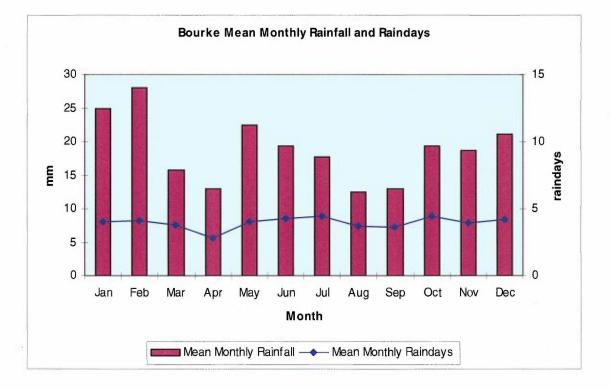
Darling Riverine Plains Bioregion Background Report

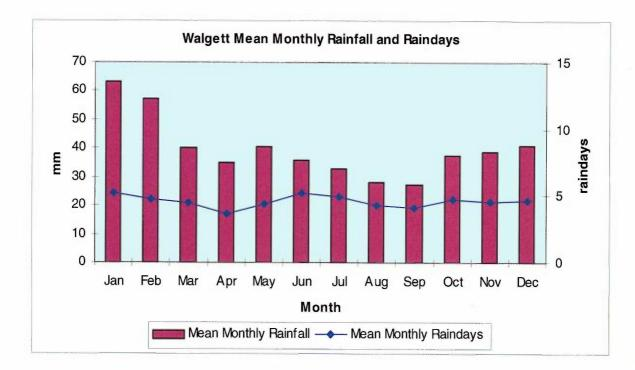
# **10 APPENDICES**

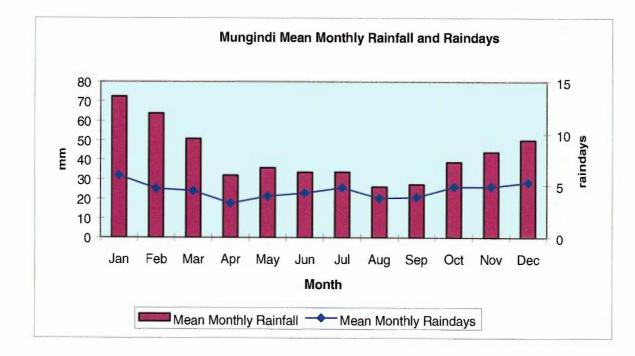
# Appendix A: Mean Monthly Rainfall and Raindays for DRP

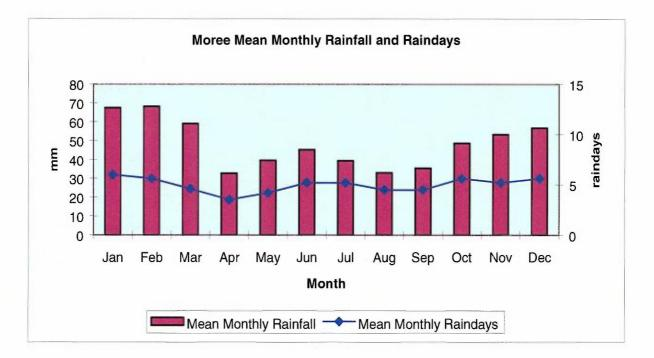
(Bcreau of Meteorology, 2001)

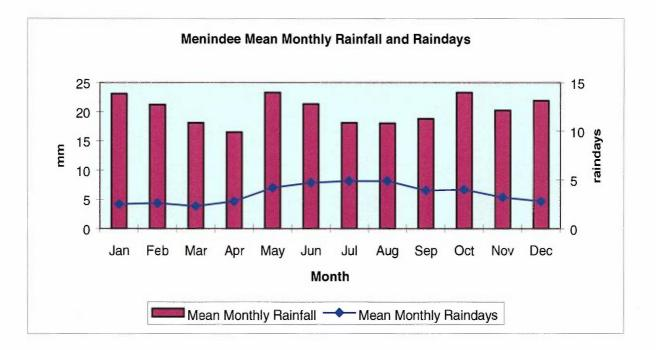












# Appendix B: Land Systems within the DRP (Walker 1991)

I

I

I

I

I

I

I

1

I

I

I

I

I

I

Major Rangetype	Rangetype	Physiography	Land System	Area intersecting DRP (ha)	% Land System	% DRP
Northern	Scalded floodplains	Playas and Basins	Popelloe	14 883	66%	0.2%
Floocplains		Alluvial plains	Rugby	192 317	99%	2.1%
			Hermidon	158 645	97%	1.7%
			Rostella	150 674	99%	1.6%
			Dunoak	50 482	68%	0.5%
			Gingie	48 969	99%	0.5%
			Budda	37 878	98%	0.4%
			Geera	27 146	99%	0.3%
			Tatala	19 706	81%	0.2%
			Dumble	17 252	98%	0.2%
			Pendiana	14 638		0.2%
	Lakes and swamps	Playas and Basins	Thackenbie	50 700	96%	0.2%
	Lakes and swamps	riayas and basins	Rotten Plain	48 448	99%	0.5%
			Narran	27 196		0.3%
			Walkdens	16 449	13%	0.0%
			Cobham	26		<0.1%
	Floodplains with	Playas and Basins	Paroo Overflow	339		<0.1%
	Eucalyptus coolabah	Alluvial plains	Nelyambo	415 059		4.5%
		navia plano	Llanillo	335 911	99%	3.6%
			Long Meadow	297 886		
			Nidgery			3.2%
			Wombeira	285 181	95%	3.1%
				148 168		1.6%
			Eurie	131 230		1.4%
			Wongal	108 487	99%	1.2%
			Mid-Darling	82 278		0.9%
			Upper Darling	67 198		0.7%
			Acres Billabong	42 005		0.5%
			Ledknapper	5 649		0.1%
			Warrego	4 236		<0.1%
				1	al % DRP	30%
Southern River ne	Lakebeds and swamps	Playas and Basins	Travellers	64 094		
Wooclands			Popiltah	433		
in o o o na na o	Floodplains with Eucalyptus	Alluvial plains	Darling	128 563		
	largiflorens and/or		Canally	86 299		0.9%
	Eucalyptus		Teryawynia Anabranch	43 878		
	camaldulensis		Anabianch	34 721		0.4%
				Tot	al % DRP	4%
Mitchell Grass	Floodplains with	Alluvial plains	Goodooga	165 716	99%	1.8%
Plains	Astrebla spp.		Jomara	93 979	98%	1.0%
	(mitchell grass)		Buckanbe	5 171	100%	0.1%
				Tot	al % DRP	3%
<i>E. populnea</i> - Pine	Ranges and hills with Callitris glaucophylla	Hills and Footslopes	Ворру	205	1%	<0.1%
	Plains and ridges with	•	Lightning Ridge	186 176	97%	2.0%
	Eucalyptus populnea	Lowland	Araluen	74 562	99%	0.8%
	and Callitris glaucophylla	Alluvial plains	Yanda	392		
	giaucopriyila		Pangee	55		
				Tot	al % DRP	3%

Major Rangetype	Rangetype	Physiography	Land System	Area intersecting DRP (ha)	% Land System	% DRP
Belah and	Undulating sandplains	Sandplain	Frenchmans	5 075	6%	0.1%
Bluebush	with Maireana spp.		Oulilla	2 008	2%	<0.1%
	(bluebush)	Dunefields	Haythorpe	27 000	23%	0.3%
		Alluvial plains	Denian	85 172	65%	0.9%
	Sandplains and	Sandplain	Menilta	14 543	9%	0.2%
	dunefields with	2 YU NA 1997 2000 1	Bulgamurra	7 403	1%	0.1%
	Casuarina cristata		Overnewton	3 932	1%	<0.1%
	and Alectryon oleifolius		Belvedere	2 540	1%	<0.1%
			Nelia	1 857	0.3%	<0.1%
		Plains	Vidale	2 977	4%	<0.1%
			Nangara	2 399	7%	<0.1%
			Curranyalpa	920	5%	<0.1%
			Coonavitra	112	0.3%	<0.1%
		Dunefields	Nelgadale	33 254	20%	0.4%
			Ashmont	3 622	4%	<0.1%
			Mutapa	2 270	2%	<0.1%
			Cairo	163	0.3%	< 0.1%
			Bellvale	85	<0.1%	<0.1%
			1	1	al % DRP	2%
Gidgee and	Sandplains and	Sandplain	Ellerslie	193		
Brigalow	alluvial plains with Acacia cambagei and/or A. harpophylla	Plains	Cartlands	23 847	68%	
			East Toorale	23 410	9%	
			Myuna	10 935	7%	
		Alluvial plains	Toulby	16 955		
	F		1.22.27		al % DRP	1%
Mulga	Mulga - sandplains	Sandplain	Euramurtie	1 704		<0.1%
	and dunefields		Trilby	89		
		Dunefields	Copago	2 359	2%	<0.1%
			Klondyke	2 230		
	Mulga - ranges and hills	Tablelands	Womparley	2 124	0.9%	<0.1%
		Ranges	Booroondarra	2 373	1%	<0.1%
		3	Mount Pleasant	972	1%	<0.1%
			Maccullochs	11	<0.1%	<0.1%
		Hills and Footslopes	Mulga downs	540	0.4%	<0.1%
	Mulga - hard red	Rolling Downs and	Tindera	4 034	42%	<0.1%
	ridges and flats	Lowland	Landsdowne	2 687	1%	<0.1%
			Prattenville	1 928	72%	<0.1%
			Pirillie	1 269	1%	< 0.1%
			Kanimbla	1 073	34%	< 0.1%
			Cobar	1 011	0.1%	< 0.1%
		Plains	Kenilworth	2 828	1%	< 0.1%
			Coronga	2 439	1%	< 0.1%
				Tot	al % DRP	0.3%
Downs Country		Tablelands	Pulgamurtie	1 870		< 0.1%
	associated plains with	Sandplain	Kars	2 116	1%	< 0.1%
32	saltbush and <i>Maireana</i> spp.	Rolling Downs and Lowland	Oakvale	203	0.1%	< 0.19
		Alluvial plains	Caloola	428	0.2%	< 0.1%
			Fowlers	166	0.1%	< 0.1%
				Tot	al % DRF	0.19

Major Rangetype	Rangetype	Physiography	Land System	Area intersecting DRP (ha)	% Land System	% DRP
Mallee Sandplains and dunefields with m	Sandplains and	Playas and Basins	Birdwood	479	1%	<0.1%
	dunefields with mallee	Dunefields	Mandelman	21	<0.1%	<0.1%
			Ennisvale	1	<0.1%	<0.1%
				Tota	al % DRP	<0.1%

I

I

I

1

I

I

I

I

I

# Appendix C : Native Flora Other Than Those of Conservation Significance Recorded in the DRP

Family	Scientific Name	Common Name	No. Records	Dataset
Isoetaceae	Isoetes muelleri		5	MMVS(5)
Ophioglossaceze	Ophioglossum polyphyllum		2	WLA
Adiantaceae	Cheilanthes sieberi subsp. sieberi		43	WLA(10), BBSPil(5), BBSSF&NR(1) Moree(1), NLNRVS(12), NWB(10), BBSpil2(2), WFS(2)
Adiantaceae	Cheilanthes lasiophylla		3	WLA(2), NWB(1)
Adiantaceae	Cheilanthes distans	Bristly Cloak Fern		WLA(10), BBSPil(3), BBSSF(1), NLNRVS(2), NWB(10)
Adiantaceae	Cheilanthes austrotenuifolia	Rock Fern	24	WLA(12), MMVS(2), NWB(10)
Aspleniaceae	Pleurosorus rutifolius	Blanket Fern	1	WLA
Marsileaceae	Marsilea hirsuta		2	WLA(1), NWB(1)
Marsileaceae	Marsilea exarata	·····	4	WLA(2), NWB(2)
Marsileaceae	Marsilea drummondii	Common Nardoo	1478	WLA(1146), MMVS(121), Moree(85) NLNRVS(7), NWB(68), WFS(1), Wombeira(50)
Marsileaceae	Marsilea costulifera		5	WLA(2), MMVS(1), NLNRVS(2)
Azollaceae	Azolla pinnata		1001	WLA(1000), MMVS(1)
Azollaceae	Azolla filiculoides			WLA (16), MMVS(15), NLNRVS(5), NWB(6)
Cupressaceae	Callitris gracilis subsp. murrayensis	Murray Pine	-	WLA
Cupressaceae	Callitris glaucophylla	White Cypress Pine	220	WLA(94), BBSPil(8), BBSSF&NR(1) BBSSF(1), MMVS(5), NLNRVS(20), NWB(87), BBSpil2(2), WFS(2)
Cupressaceae	Callitris endlicheri	Black Cypress Pine	3	WLA(1), NWB(1), BBSpil2(1)
Ranunculaceae	Ranunculus undosus		80	WLA(8), MMVS(66), Moree(2), NWB(4)
Ranunculaceae	Ranunculus sessiliflorus		1	WLA
Ranunculaceae	Ranunculus sceleratus			MMVS(1)
Ranunculaceae	Ranunculus pumilio			WLA(9), MMVS(14), NWB(1), Wombeira(3)
Ranunculaceae	Ranunculus pentandrus var pentandrus			WLA(1), NWB(1)
Ranunculaceae	Ranunculus pentandrus subsp. platycarpus		10	WLA
Ranunculaceae	Ranunculus lappaceus	Common Buttercup	2	Moree(2)
Ranunculaceae	Ranunculus inundatus		12	WLA(6), NWB(6)
Ranunculaceae	Myosurus minimus var australis	Mousetail		WLA(9), Wombeira(6)
Ranunculaceae	Clematis microphylla var microphylla	Small-leaved Clematia		WLA
Papaveraceae	Papaver aculeatum	Native Poppy	-	WLA
Portulacaceae	Portulaca oleracea	Pigweed	269	WLA(61), Brigfauna(1), MMVS(115 Moree(61), NLNRVS(6), NWB(12), Namoi(3), WFS(10)
Portulacaceae	Portulaca filifolia			WLA(50), BBSPil(1), NLNRVS(1)
Portulacaceae	Calandrinia volubilis		2	WLA
Portulacaceae	Calandrinia pumila		2	WLA(1), NLNRVS(1)
Portulacaceae	Calandrinia ptychosperma	E	1	WLA
Portulacaceae	Calandrinia eremaea		25	WLA(7), NLNRVS(15), NWB(3)
Portulacaceae	Calandrinia balonensis		13	WLA(2), NLNRVS(11)
Portulacaceae	Anacampseros australiana		2	WLA(1), MMVS(1)
Nyctaginaceae	Boerhavia repleta	Tarvine	10	Moree(9), NLNRVS(1)

I

1

I

Family	Scientific Name	Common Name	No. Records	Dataset
Nyctaginaceae	Boerhavia dominii	Tarvine		WLA(353), BBSPil(5), Brigfauna(1), BBSSF(1), MMVS(94), Moree(77), NLNRVS(3), NWB(7), Namoi(3), WFS(15), Wombeira(4)
Aizoaceae	Zaleya galericulata subsp. galericulata		3	WLA
Aizoaceae	Zaleya galericulata subsp. australis		36	WLA(2), MMVS(34)
Aizoaceae	Zaleya galericulata	Hogweed	23	WLA
Aizoaceae	Trianthema triquetra		97	WLA(2), MMVS(91), NLNRVS(2),
Aizoaceae	Tetragonia tetragonoides	New Zealand	115	WFS(2) WLA
Aizoaceae	Tetragonia moorei	Spinach	1	BBSPil(1)
Aizoaceae	Tetragonia eremaea			WLA
Aizoaceae	Glinus lotoides			WLA(23), MMVS(6), NWB(2)
Aizoaceae	Disphyma crassifolium subsp. clavellatum			WLA
Chenopodiaceae	Sclerolaena ventricosa		9	WLA(8), NWB(1)
Chenopodiaceae	Sclerolaena tubata			Moree(1)
Chenopodiaceae	Sclerolaena tricuspis	Giant Redburr	83	WLA(49), BrigOut(2), MMVS(12), Moree(4), NWB(14), Wombeira(2)
Chenopodiaceae	Sclerolaena tetracuspis	Brigalow Burr	2	WLA(1), NWB(1)
Chenopodiaceae	Sclerolaena stelligera			WLA(31), MMVS(12), Moree(10), NWB(7), WFS(1)
Chenopodiaceae	Sclerolaena patenticuspis			WLA
Chenopodiaceae	Sclerolaena parviflora			WLA
Chenopodiaceae	Sclerolaena parallelicuspis		a set a la contra de	NLNRVS(5)
Chenopodiaceae	Sclerolaena obliquicuspis			WLA
Chenopodiaceae	Sclerolaena muricata var villosa	Black Rolypoly		WLA(7), Moree(85), NWB(2), Wombeira(1)
Chenopodiaceae	Sclerolaena muricata var semiglabra	Black Rolypoly		WLA(2), Moree(41), NWB(1)
Chenopodiaceae	Sclerolaena muricata var muricata	Black Rolypoly		WLA(50), Moree(68)
Chenopodiaceae	Sclerolaena muricata	Black Rolypoly	512	WLA(183), Brigfauna(1), MMVS(140), NWB(152), Namoi(1), WFS(10), Wombeira(25)
Chenopodiaceae	Sclerolaena longicuspis		3	Moree(3)
Chenopodiaceae	Sclerolaena limbata		6	MMVS(1), Moree(4), NWB(1)
Chenopodiaceae	Sclerolaena lanicuspis	Woolly Copperburr	6	WLA
Chenopodiaceae	Sclerolaena intricata			WLA(18), Moree(1)
Chenopodiaceae	Sclerolaena glabra			WLA
Chenopodiaceae	Sclerolaena divaricata	Tangled Copperbur		WLA(45), NLNRVS(1), NWB(5), Wombeira(3)
Chenopodiaceae	Sclerolaena diacantha	Grey Copperburr		WLA(67), Brigfauna(1), NWB(16), WFS(6), Wombeira(5)
Chenopodiaceae	Sclerolaena decurrens		_	WLA(22), NLNRVS(4), NWB(2)
Chenopodiaceae	Sclerolaena cuneata			NWB(1)
Chenopodiaceae	Sclerolaena convexula			WLA(2), NLNRVS(12)
Chenopodiaceae	Sclerolaena calcarata	Redburr		WLA(39), MMVS(26), Moree(12), NWB(12), WFS(5), Wombeira(1)
Chenopodiaceae	Sclerolaena brachyptera			WLA(45), MMVS(1), NWB(1), Wombeira(1)
Chenopodiaceae	Sclerolaena birchii	Galvinized Burr	372	WLA(155), BrigOut(1), MMVS(36), Moree(19), NLNRVS(11), NWB(137), Namoi(1), WFS(7), Wombeira(5)
Chenopodiaceae	Sclerolaena bicornis var horrida	Goathead Burr	60	WLA(29), NWB(29), Wombeira(2)
Chenopodiaceae	Sclerolaena bicornis var bicornis	Goathead Burr		WLA(5), Moree(7), NLNRVS(5), NWB(7)
Chenopodiaceae	Sclerolaena bicornis	Goathead Burr	77	WLA(28), BrigOut(2), MMVS(21),

Family	Scientific Name	Common Name	No. Records	Dataset
				NWB(21), WFS(5)
Chenopodiaceae	Sclerolaena anisacanthoides	Yellow Burr	17	WLA(1), MMVS(8), Moree(7), NWB(1)
Chenopodiaceae	Scleroblitum atriplicinum	Purple Goosefoot	20	WLA(14), MMVS(6)
Chenopodiaceae	Salsola tragus			WLA(140), Moree(28), NLNRVS(1) BBSPil(1), MMVS(86), NWB(47), WFS(3), Wombeira(2)
Chenopodiaceae	Rhagodia spinescens		376	WLA(180), BrigOut(1), MMVS(20), Moree(9), NWB(162), WFS(1), Wombeira(3)
Chenopodiaceae	Osteocarpum dipterocarpum		3	WLA(1), NLNRVS(2)
Chenopodiaceae	Osteocarpum acropterum var deminuta		1	WLA(15), MMVS(8), NWB(1)
Chenopodiaceae	Osteocarpum acropterum	10		WLA(33), MMVS(1)
Chenopodiaceae	Neobassia proceriflora	Soda Bush		WLA(8), NLNRVS(1), NWB(1)
Chenopodiaceae	Malacocera tricornis	Soft Horns		WLA(8), MMVS(1), NWB(1)
Chenopodiaceae	Maireana tomentosa subsp. urceolata		1	WLA
Chenopodiaceae	Maireana sedifolia	Pearl Bluebush	6	WLA
Chenopodiaceae	Maireana sclerolaenoides		3	WLA
Chenopodiaceae	Maireana pyramidata	Black Bluebush	66	WLA(65), NWB(1)
Chenopodiaceae	Maireana pentatropis		3	WLA
Chenopodiaceae	Maireana pentagona	Hairy Bluebush	5	WLA(2), MMVS(1), NWB(2)
Chenopodiaceae	Maireana microphylla		20	WLA(8), NWB(11), BBSpil2(1)
Chenopodiaceae	Maireana lobiflora		1	WLA
Chenopodiaceae	Maireana integra		2	WLA
Chenopodiaceae	Maireana georgei		2	WLA
Chenopodiaceae	Maireana enchylaenoides		4	WLA(1), MMVS(2), NWB(1)
Chenopodiaceae	Maireana decalvans	Black Cotton Bush		WLA(78), MMVS(15), Moree(6), NWB(28)
Chenopodiaceae	Maireana coronata		27	WLA(15), MMVS(1), Moree(3), NLNRVS(1), NWB(3), WFS(1), Wombeira(3)
Chenopodiaceae	Maireana ciliata		6	MMVS(6)
Chenopodiaceae	Maireana brevifolia		9	WLA(8), MMVS(1)
Chenopodiaceae	Maireana astrotricha	Low Bluebush	2	WLA
Chenopodiaceae	Maireana appressa		8	WLA(6), NLNRVS(2)
Chenopodiaceae	Maireana aphylla	Cotton Bush	96	WLA(46), MMVS(3), Moree(6), NWB(40), Wombeira(1)
Chenopodiaceae	Halosarcia pergranulata		1	NLNRVS(1)
Chenopodiaceae	Enchylaena tomentosa	Ruby Saltbush	229	WLA(153), BBSPil(5), Brigfauna(1) BBSSF(1), MMVS(18), Moree(2), NWB(44), WFS(1), Wombeira(4)
Chenopodiaceae	Einadia trigonos subsp. leiocarpa		4	Moree(4)
Chenopodiaceae	Einadia trigonos	Fishweed	2	WLA(2), BBSPil(2), Moree(1), BBSpil2(1), Namoi(2)
Chenopodiaceae	Einadia polygonoides			WLA(1), Moree(44), Wombeira(1)
Chenopodiaceae	Einadia nutans subsp. nutans	Climbing Saltbush	282	2 WLA(10), BBSPil(5), BBSSF(1), Moree(3), NLNRVS(17), NWB(245 BBSpil2(1)
Chenopodiaceae	Einadia nutans subsp. linifolia	Climbing Saltbush		WLA(6), BBSPil(1), Moree(5), NWB(6)
Chenopodiaceae	Einadia nutans subsp. eremaea			Moree(1)
Chenopodiaceae	Einadia nutans	Climbing Saltbush	452	2WLA(302), BBSSF&NR(1), BrigOut(2), Brigfauna(1), MMVS(125), NWB(2), WFS(6), Wombeira(13)
Chenopodiaceae	Einadia hastata	Berry Saltbush	5/	WLA(22), BBSSF(1), Moree(9),

I

I

I

I

I

I

I

I

I

Family	Scientific Name	Common Name	No. Records	Dataset
Chenopodiaceae	Dysphania rhadinostachya subsp. inflata		1	WLA
Chenopodiaceae	Dysphania littoralis		2	WLA
Chenopodiaceae	Dysphania kalpari		2	WLA
Chenopodiaceae	Dysphania glomulifera subsp. eremaea		1	Moree(1)
Chenopodiaceae	Dissocarpus paradoxus	Cannonball Burr	38	WLA(35), NLNRVS(3)
Chenopodiaceae	Dissocarpus biflorus var cephalocarpus		25	WLA(10), Moree(2), NWB(10), WFS(3)
Chenopodiaceae	Dissocarpus biflorus		8	WLA(5), NWB(1), WFS(2)
Chenopodiaceae	Chenopodium truncatum			WLA(3), Moree(1)
Chenopodiaceae	Chenopodium pumilio	Small Crumbweed		WLA(1015), MMVS(100), Moree(11), NWB(3)
Chenopodiaceae	Chenopodium nitrariaceum	Nitre Goosefoot	67	WLA(48), Moree(8), NWB(5), WFS(2), Wombeira(4)
Chenopodiaceae	Chenopodium melanocarpum	Black Crumbweed	40	WLA(3), BBSPil(1), MMVS(14), NLNRVS(14), NWB(1), WFS(5), Wombeira(2)
Chenopodiaceae	Chenopodium desertorum subsp. microphyllum		16	WLA(11), NWB(3), Wombeira(2)
Chenopodiaceae	Chenopodium desertorum subsp. desertorum		5	BBSPil(1), NLNRVS(3), Namoi(1)
Chenopodiaceae	Chenopodium desertorum subsp. anidiophyllum			NWB(3)
Chenopodiaceae	Chenopodium desertorum		21	WLA
Chenopodiaceae	Chenopodium curvispicatum		43	WLA(23), MMVS(3), NLNRVS(15), NWB(1), Wombeira(1)
Chenopodiaceae	Chenopodium cristatum	Crested Goosefoot	8	WLA
Chenopodiaceae	Chenopodium auricomum			WLA(14), Brigfauna(2), Moree(5), NWB(6), WFS(1), Wombeira(6)
Chenopodiaceae	Atriplex vesicaria subsp. macrocystidia		3	Moree(2), NLNRVS(1)
Chenopodiaceae	Atriplex vesicaria	Bladder Saltbush	34	WLA(17), MMVS(2), NWB(15)
Chenopodiaceae	Atriplex velutinella		6	WLA
Chenopodiaceae	Atriplex suberecta		35	WLA(17), MMVS(1), Moree(15), WFS(1), Wombeira(1)
Chenopodiaceae	Atriplex stipitata	Mallee Saltbush	14	WLA
Chenopodiaceae	Atriplex spongiosa	Pop Saltbush	g	WLA(7), NWB(2)
Chenopodiaceae	Atriplex spinibractea			3 WLA(1), Moree(2)
Chenopodiaceae	Atriplex species B			/ Moree(7)
Chenopodiaceae	Atriplex semibaccata	Creeping Saltbush		WLA(10), MMVS(22), Moree(9), NWB(12), WFS(1)
Chenopodiaceae	Atriplex pseudocampanulata		56	WLA(31), MMVS(2), NWB(17), Wombeira(6)
Chenopodiaceae	Atriplex nummularia	Old Man Saltbush	· · · · · ·	) WLA(29), MMVS(4), NLNRVS(2), NWB(13), WFS(2)
Chenopodiaceae	Atriplex muelleri			WLA(115), Moree(14), NWB(4), Wombeira(2)
Chenopodiaceae	Atriplex lindleyi		42	2 WLA(31), BrigOut(1), MMVS(4), Moree(4), Wombeira(2)
Chenopodiaceae	Atriplex limbata		32	2 WLA(29), Wombeira(3)
Chenopodiaceae	Atriplex leptocarpa	Slender-fruit Saltbush		WLA(190), MMVS(45), Moree(28), NWB(43), WFS(4)
Chenopodiaceae	Atriplex holocarpa	Pop Saltbush	18	WLA(13), NLNRVS(2), Wombeira(3)
Chenopodiaceae	Atriplex eardleyae			3 WLA(19), MMVS(1), Moree(2), WFS(1)
Chenopodiaceae	Atriplex conduplicata			3 WLA(15), MMVS(1), NWB(1), Wombeira(1)
Chenopodiaceae	Atriplex angulata	Fan Saltbush	22	2 WLA

R

Family	Scientific Name	Common Name	No. Records	Dataset
Amaranthaceae	Ptilotus semilanatus		118	WLA(105), MMVS(1), Moree(7), NWB(2), WFS(1), Wombeira(2)
Amaranthaceae	Ptilotus polystachyus var polystachyus		16	NLNRVS(16)
Amaranthaceae	Ptilotus obovatus var parviflorus		7	Moree(7)
Amaranthaceae	Ptilotus obovatus var obovatus	Smoke Bush	12	WLA(3), NLNRVS(7), NWB(2)
Amaranthaceae	Ptilotus obovatus		2	WFS(2)
Amaranthaceae	Ptilotus nobilis	····	2	WLA(1), NWB(1)
Amaranthaceae	Ptilotus macrocephalus	Green Pussytails	4	WLA(1), Moree(2), NWB(1)
Amaranthaceae	Ptilotus exaltatus var exaltatus	Tall Mulla Mulla	24	WLA(13), Moree(1), NWB(9), WFS(1
Amaranthaceae	Ptilotus atriplicifolius var atriplicifolius		1	NWB(1)
Amaranthaceae	Amaranthus mitchellii		5	Moree(5)
Amaranthaceae	Amaranthus macrocarpus var pallidus		12	Moree(12)
Amaranthaceae	Amaranthus macrocarpus var macrocarpus		21	Moree(21)
Amaranthaceae	Amaranthus macrocarpus	Dwarf Amaranth	35	WLA(14), MMVS(17), NWB(3), Namoi(1)
Amaranthaceae	Amaranthus grandiflorus		2	WLA
Amaranthaceae	Alternanthera species A		3	BBSPil(1), BBSSF(1), BBSpil2(1)
Amaranthaceae	Alternanthera nodiflora	Common Joyweed		WLA(22), Moree(14), Namoi(1), Wombeira(3)
Amaranthaceae	Alternanthera nana	Hairy Joyweed		WLA(15), MMVS(1), NWB(5), Wombeira(9)
Amaranthaceae	Alternanthera denticulata	Lesser Joyweed	1241	WLA(1028), BrigOut(1), MMVS(131) Moree(53), NLNRVS(6), NWB(15), Namoi(1), WFS(6)
Amaranthaceae	Alternanthera angustifolia		2	NLNRVS(2)
Caryophyllaceae	Stellaria angustifolia	Swamp Starwort	267	WLA(213), MMVS(22), Moree(5), NLNRVS(14), NWB(2), Wombeira(11)
Caryophyllaceae	Scleranthus pungens		1	MMVS(1)
Caryophyllaceae	Scleranthus minusculus		1	WLA
Caryophyllaceae	Scleranthus biflorus		6	WLA(2), MMVS(2), NWB(2)
Caryophyllaceae	Polycarpaea corymbosa var minor		1	NLNRVS(1)
Caryophyllaceae	Gypsophila tubulosa		12	NLNRVS(12)
Polygonaceae	Rumex tenax	Shiny Dock	6	WLA(2), Moree(3), NWB(1)
Polygonaceae	Rumex stenoglottis		2	WLA(1), Namoi(1)
Polygonaceae	Rumex dumosus		23	Moree(23)
Polygonaceae	Rumex crystallinus	Shiny Dock	102	WLA(30), MMVS(48), Moree(5), NWB(1), Wombeira(18)
Polygonaceae	Rumex brownii	Swamp Dock	65	WLA(39), BBSPil(1), MMVS(13), Moree(2), NWB(7), Namoi(3)
Polygonaceae	Rumex bidens			MMVS(1)
Polygonaceae	Polygonum plebeium	Small Knotweed	1014	WLA
Polygonaceae	Persicaria prostrata	Creeping Knotweed	17	WLA(7), MMVS(3), NLNRVS(1), NWB(1), Namoi(1), Wombeira(4)
Polygonaceae	Persicaria orientalis	Princes Feathers	1	WLA
Polygonaceae	Persicaria lapathifolia	Pale Knotweed	1012	WLA(1009), NWB(2), Namoi(1)
Polygonaceae	Persicaria hydropiper	Water Pepper		WLA(8), NWB(3)
Polygonaceae	Persicaria decipiens	Slender Knotweed	52	WLA(4), MMVS(46), NWB(2)
Polygonaceae	Persicaria attenuata		3	WLA(2), NWB(1)
Polygonaceae	Muehlenbeckia horrida		23	3 WLA(22), MMVS(1)
Polygonaceae	Muehlenbeckia florulenta	Lignum		WLA(185), Brigfauna(1), MMVS(55) Moree(31), NLNRVS(13), NWB(83) Namoi(1), WFS(2), Wombeira(55)
Dilleniaceae	Hibbertia obtusifolia		2	BBSSF&NR(1), BBSpil2(1)

I

I

I

I

tific Name	Common Name	No. Records	Dataset
ania oblongifolia		1	NLNRVS(1)
petalum baueri		4	WLA(2), NWB(2)
hychiton populneus	Kurrajong	11	WLA(6), MMVS(2), NWB(3)
trichopoda			WLA(113), MMVS(21), Moree(50), NWB(8), Wombeira(4)
spinosa		2	WLA(1), Namoi(1)
species B		1	Moree(1)
species A		10	NLNRVS(6), NWB(2)
pleiantha		4	WLA(2), Wombeira(2)
phaeotricha		4	WLA(2), Wombeira(2)
petrophila		2	WLA
intricata		25	WLA(24), NWB(1)
goniocarpa		1	WLA
filiformis	······	22	WLA(12), NWB(5), Wombeira(5)
fibulifera		50	WLA(5), MMVS(40), NWB(4), WFS(1)
cunninghamii			WLA(8), BBSPil(2), MMVS(4), Moree(5), NLNRVS(12), NWB(4), BBSpil2(1)
corrugata		108	WLA(64), MMVS(19), Moree(10), NWB(11), WFS(3), Wombeira(1)
ammophila		5	Moree(1), NLNRVS(4)
a australiana	Native Hollyhock	6	WLA
cus trionum	Bladder Ketmia	151	WLA(120), MMVS(3), Moree(28)
cus sturtii var sturtii		6	Moree(2), NLNRVS(4)
cus sturtii	Hill Hibiscus	11	WLA(5), BBSPil(1), NWB(5)
cus krichauffianus	Velvet-leaf Hibiscus	1	WLA
cus brachysiphonius		18	WLA(5), Moree(9), NWB(2), Wombeira(2)
ilon oxycarpum var subsagittatum	Flannel Weed		WLA
ilon oxycarpum	Flannel Weed	195	WLA(144), BBSPil(1), BBSSF(1), Moree(4), NWB(43), Wombeira(2)
ilon otocarpum		3	MMVS(1), WFS(2)
ilon malvifolium		6	WLA(1), MMVS(5)
ilon leucopetalum		13	WLA(5), NLNRVS(4), NWB(4)
ilon fraseri			WLA(6), MMVS(1), NLNRVS(5), NWB(4)
a incisa	Stinging Nettle		WLA(2), NWB(1)
etaria debilis			MMVS(1)
ilago viminalis	Supple Jack		8 WLA(12), MMVS(2), NLNRVS(1), NWB(8)
elea trichostachya			WLA(8), Moree(1), NLNRVS(21)
elea trichostachya		1	Moree(1), NLNRVS(21)
elea simplex subsp. continua			WLA
elea simplex			WLA(24), Wombeira(4)
elea penicillaris			WLA(7), NWB(2)
elea pauciflora			2 NWB(2)
elea neo-anglica			2 WLA
ocephala			WLA(35), MMVS(5), Moree(1), NLNRVS(8), NWB(25), WFS(2)
elea linifolia subsp. linifolia		-	3 BBSPil(3)
elea linifolia			5 WLA(2), NWB(2), BBSpil2(1)
ropus trachyspermus		the management of the second sec	1 Moree(1)
oCe ele ele rop	a linifolia subsp. linifolia a linifolia	ephala a linifolia subsp. linifolia a linifolia ous trachyspermus	ephala a linifolia subsp. linifolia constant de linifolia

Family	Scientific Name	Common Name	No. Records	Dataset
Euphorbiaceae	Phyllanthus virgatus			WLA(11), BBSPil(3), BBSSF(1), MMVS(1), Moree(19), NLNRVS(1), BBSpil2(1)
Euphorbiaceae	Phylianthus lacunellus		25	WLA
Euphorbiaceae	Petalostigma pubescens	Bitter Bark	19	WLA(9), NWB(10)
Euphorbiaceae	Euphorbia stevenii	Bottle-tree Spurge	1	WLA
Euphorbiaceae	Euphorbia planiticola		19	MMVS(3), Moree(16)
Euphorbiaceae	Euphorbia eremophila	Desert Spurge	2	WLA
Euphorbiaceae	Croton phebalioides		3	WLA
Euphorbiaceae	Chamaesyce species B		1	Moree(1)
Euphorbiaceae	Chamaesyce drummondii	Caustic Weed	293	WLA(68), BBSPil(4), Brigfauna(1), BBSSF(1), MMVS(135), Moree(40), NLNRVS(10), NWB(19), BBSpil2(1) WFS(8), Wombeira(6)
Euphorbiaceae	Chamaesyce dallachyana		102	WLA(101), Namoi(1)
Euphorbiaceae	Chamaesyce australis		2	WLA(1), Wombeira(1)
Euphorbiaceae	Adriana tomentosa var tomentosa	1	2	WLA(1), Namoi(1)
Violaceae	Hybanthus monopetalus			NLNRVS(1)
Cucurbitaceae	Zehneria micrantha	Desert Cucumber	7	WLA
Cucurbitaceae	Cucumis melo subsp. agrestis		1	Moree(1)
Frankeniaceae	Frankenia uncinata			WLA
Frankeniaceae	Frankenia serpyllifolia	1 - 10%	1	WLA
Frankeniaceae	Frankenia connata		4	WLA
Capparaceae	Capparis mitchellii	Native Orange	172	WLA(85), MMVS(6), Moree(7), NWB(73), WFS(1)
Capparaceae	Capparis lasiantha	Nepine	306	WLA(246), BBSPil(2), MMVS(4), Moree(3), NWB(45), WFS(6)
Capparaceae	Apophyllum anomalum	Warrior Bush	157	WLA(77), BBSPil(1), BrigOut(1), MMVS(5), Moree(1), NWB(71), WFS(1)
Brassicaceae	Stenopetalum sphaerocarpum			Moree(1)
Brassicaceae	Stenopetalum lineare		5	WLA
Brassicaceae	Sisymbrium erysimoides	Smooth Mustard	55	WLA(54), NWB(1)
Brassicaceae	Rorippa laciniata		2	WLA
Brassicaceae	Rorippa eustylis			WLA(2), MMVS(64), Moree(3), NLNRVS(3)
Brassicaceae	Phlegmatospermum cochlearinum	Oval-podded Cress	14	WLA
Brassicaceae	Lepidium sagittulatum			WLA(8), Moree(4), NLNRVS(1), NWB(5)
Brassicaceae	Lepidium pseudohyssopifolium	Peppercress		WLA(43), BBSPil(2), Moree(2), NLNRVS(1), NWB(12)
Brassicaceae	Lepidium phlebopetalum	Veined Peppercress		
Brassicaceae	Lepidium papillosum	Warty Peppercess		
Brassicaceae	Lepidium oxytrichum			WLA
Brassicaceae	Lepidium hypenantion			
Brassicaceae	Lepidium fasciculatum			WLA(17), MMVS(3), Moree(8), NWB(11)
Brassicaceae	Harmsiodoxa puberula			
Brassicaceae	Harmsiodoxa brevipes var major			NLNRVS(2)
Brassicaceae	Harmsiodoxa brevipes var brevipes			2 WLA(1), NWB(1)
Brassicaceae	Harmsiodoxa brevipes			3 WLA
Brassicaceae	Harmsiodoxa blennodioides			WLA(5), Moree(1)
Brassicaceae	Cuphonotus andraeanus		-	3 WLA
Brassicaceae	Blennodia canescens	Wild Stock		2 WLA
Brassicaceae	Arabidella trisecta		7	7 WLA(6), NWB(1)

I

I

I

I

I

Family	Scientific Name	Common Name	No. Records	Dataset
Brassicaceae	Arabidella nasturtium		3	WLA
Brassicaceae	Arabidella eremigena		1	WLA
Gyrostemonaceae	Gyrostemon australasicus		1	WLA
Clusiaceae	Hypericum gramineum	Small St John's Wort	7	BBSPil(2), Moree(1), NLNRVS(4)
Droseraceae	Drosera peltata		1	NLNRVS(1)
Droseraceae	Drosera indica	Sundew	1	WLA
Casuarinaceae	Casuarina pauper	Belah	8	WLA
Casuarinaceae	Casuarina cristata	Belah	291	WLA(143), BBSPil(1), MMVS(8), Moree(2), NWB(135), WFS(2)
Casuarinaceae	Allocasuarina verticillata	Drooping Sheoak	1	WLA
Casuarinaceae	Allocasuarina luehmannii	Bulloak	58	WLA(25), BBSPil(4), BBSSF&NR(1) BBSSF(1), MMVS(1), NWB(24), BBSpil2(2)
Casuarinaceae	Allocasuarina diminuta subsp. diminuta		1	BBSpil2(1)
Crassulaceae	Crassula sieberiana	Australian Stonecrop		WLA(1), NLNRVS(13)
Crassulaceae	Crassula decumbens var decumbens			WLA
Crassulaceae	Crassula colorata		35	WLA(33), BrigOut(1), NWB(1)
Proteaceae	Persoonia sericea		2	WLA(1), NWB(1)
Proteaceae	Hakea tephrosperma	Hooked Needlewood		WLA(5), NWB(1)
Proteaceae	Hakea leucoptera	Needlewood		WLA(113), BBSPil(1), NLNRVS(1), NWB(7)
Proteaceae	Hakea decurrens			NLNRVS(2)
Proteaceae Proteaceae	Grevillea striata Grevillea floribunda subsp floribunda	Beefwood Seven Dwarfs Grevillea		WLA(22), NLNRVS(2), NWB(4) WLA(1), BBSpil2(1)
Proteaceae	Grevillea albiflora		2	WLA
Myrtaceae	Micromyrtus hexamera			WLA
Myrtaceae	Micromyrtus ciliata			WLA(2), NWB(2)
Myrtaceae	Melaleuca uncinata	Broombush		WLA
Myrtaceae	Melaleuca trichostachya			WLA(16), NWB(1), Wombeira(2)
Myrtaceae	Melaleuca densispicata			WLA(1), NWB(1)
Myrtaceae	Melaleuca bracteata			WLA(3), NWB(3)
Myrtaceae	Melaleuca armillaris		1	WLA
Myrtaceae	Leptospermum polygalifolium			2 WLA(1), NWB(1)
Myrtaceae	Eucalyptus viridis	Green Mallee		WLA
Myrtaceae	Eucalyptus socialis	Red Mallee		3 WLA
Myrtaceae	Eucalyptus sideroxylon	Mugga Ironbark		2 WLA
Myrtaceae	Eucalyptus populnea subsp. bimbil	Bimble Box	551	WLA(311), BBSPil(2), MMVS(27), Moree(2), NLNRVS(8), NWB(196), WFS(5)
Myrtaceae	Eucalyptus pilligaensis	Narrow-leaved Grey Box	/ 7	WLA(2), BBSPil(2), NWB(2), BBSpil2(1)
Myrtaceae	Eucalyptus microcarpa	Western Grey Box	25	WLA(12), BBSSF(1), NWB(11), WFS(1)
Myrtaceae	Eucalyptus melliodora	Yellow Box	19	WLA(10), NWB(9)
Myrtaceae	Eucalyptus melanophloia	Silver-leaved Ironbark		3 WLA(8), NLNRVS(4), NWB(6)
Myrtaceae	Eucalyptus largiflorens	Black Box	290	WLA(154), MMVS(29), Moree(7), NLNRVS(1), NWB(92), WFS(7)
Myrtaceae	Eucalyptus dwyerl	Dwyer's Red Gum	4	4 WLA(2), NWB(2)
Myrtaceae	Eucalyptus dumosa	White Mallee		1 WLA
Myrtaceae	Eucalyptus dealbata	Tumbledown Red Gum	1	1 WLA(6), NWB(5)

k

Family	Scientific Name	Common Name	No. Records	Dataset
Myrtaceae	Eucalyptus crebra	Narrow-leaved Ironbark	11	WLA(4), BBSPil(1), BBSSF(1), NWB(4), BBSpil2(1)
Myrtaceae	Eucalyptus coolabah	Coolibah	2445	WLA(2207), Brigfauna(1), MMVS(30 Moree(15), NLNRVS(3), NWB(140), Namoi(2), WFS(4), Wombeira(43)
Myrtaceae	Eucalyptus conica		1	BBSpil2(1)
Myrtaceae	Eucalyptus chloroclada	Dirty Gum	27	WLA(11), BBSPil(4), MMVS(1),
Myrtaceae	Eucalyptus camaldulensis	River Red Gum	513	NWB(11) WLA(334), MMVS(91), NLNRVS(5), NWB(73), Namoi(2), WFS(6),
Myrtaceae	Eucalyptus blakelyi	Blakely's Red Gum	6	Wombeira(2) WLA(2), BBSPil(1), BBSSF&NR(1), NWB(1), BBSpil2(1)
Myrtaceae	Corymbia tumescens		2	WLA
Myrtaceae	Corymbia trachyphloia	White Bloodwood		WLA
Myrtaceae	Corymbia tessellaris	Carbeen		WLA(33), NWB(14), WFS(5)
Myrtaceae	Corymbia dolichocarpa	Long-fruited Bloodwood		WLA(21), NWB(11)
Myrtaceae	Calytrix tetragona		1	BBSpil2(1)
Myrtaceae	Calytrix longiflora		3	WLA
Myrtaceae	Callistemon viminalis	Weeping Bottlebrush	1	WLA
Myrtaceae	Callistemon linearis	Narrow-leaved Bottlebrush	2	WLA(1), NWB(1)
Myrtaceae	Angophora melanoxylon		22	WLA(20), NLNRVS(2)
Myrtaceae	Angophora leiocarpa		1	NWB(1)
Myrtaceae	Angophora floribunda	Rough-barked Apple	4	WLA(2), BBSpil2(1), Namoi(1)
Myrtaceae	Angophora costata	Sydney Red/Rusty Gum	1	WLA
Lythraceae	Lythrum salicaria	Purple Loosestrife	100	WLA
Lythraceae	Lythrum hyssopifolia	Hyssop Loosestrife	11	WLA (2), MMVS (8), Wombeira (1)
Lythraceae	Ammannia multiflora	Jerry-jerry	11	WLA
Onagracea <b>e</b>	Epilobium hirtigerum	Willowherb	7	WLA(5), MMVS(2)
Haloragaceae	Myriophyllum verrucosum	Red Water-milfoil	10	WLA(7), NLNRVS(2), Wombeira(1)
Haloragaceae	Myriophyllum striatum		1	WLA
Haloragaceae	Myriophyllum simulans		2	WLA
Haloragaceae	Myriophyllum propinquum			MMVS(14), NWB(2)
Haloragaceae	Haloragis odontocarpa			Moree(2)
Haloragaceae	Haloragis heterophylla			WLA(1), MMVS(5), WFS(1)
Haloragaceae	Haloragis glauca forma glauca		105	WLA(47), MMVS(7), Moree(6), NLNRVS(7), NWB(2), WFS(1), Wombeira(35)
Haloragaceae	Haloragis aspera		7	WLA(2), MMVS(3), NLNRVS(1), NWB(1)
Haloragaceae	Gonocarpus elatus			WLA
Rutaceae	Geijera parviflora	Wilga	423	WLA(193), BBSPil(5), BBSSF(1), MMVS(25), Moree(1), NLNRVS(12), NWB(179), BBSpil2(1), WFS(6)
Rutaceae	Phebalium squamulosum	Scaly Phebalium	1	WLA
Rutaceae	Phebalium glandulosum	Desert Phebalium		WLA
Rutaceae	Flindersia maculosa	Leopardwood		WLA(25), BBSPil(1), BrigOut(1), MMVS(7), NLNRVS(3), NWB(17)
Rutaceae	Citrus glauca	Desert Lime	9	WLA(6), NWB(3)
Meliaceae	Owenia acidula	Gruie		WLA(19), NLNRVS(1), NWB(4)
Sapindaceae	Dodonaea viscosa subsp. spatulat		-	BBSPil(2), BBSpil2(1)

I

Family	Scientific Name	Common Name	No. Records	Dataset
Sapindaceae	Dodonaea viscosa subsp. mucronata	Hop Bush	2	WLA(1), NWB(1)
Sapindaceae	Dodonaea viscosa subsp. cuneata	Hop Bush	1	WLA
Sapindaceae	Dodonaea viscosa subsp. angustissima	Hop Bush	33	WLA(30), NWB(3)
Sapindaceae	Dodonaea viscosa	Hop Bush	27	WLA(11), MMVS(1), NLNRVS(6), NWB(9)
Sapindaceae	Dodonaea peduncularis		1	BBSpil2(1)
Sapindaceae	Atalaya hemiglauca	Whitewood	164	WLA(88), MMVS(9), Moree(1), NLNRVS(8), NWB(53), WFS(1), Wombeira(4)
Sapindaceae	Alectryon oleifolius subsp. elongatus	Western Rosewood, Bonaree		WLA
Sapindaceae	Alectryon oleifolius subsp. canescens	Western Rosewood, Bonaree	10	WLA(9), Moree(1)
Sapindaceae	Alectryon oleifolius	Western Rosewood, Bonaree	254	WLA(121), MMVS(17), NWB(107), Namoi(1), WFS(7), Wombeira(1)
Fabaceae (Caesalpinioideae)	Senna form taxon 'zygophylla'		7	WLA(2), BBSPil(3), NWB(2)
Fabaceae (Caesalpinioideae)	Senna form taxon 'petiolaris'	Woody Cassia	8	WLA
Fabaceae (Caesalpinioideae)	Senna form taxon 'filifolia'	Silver Cassia	11	WLA(9), NWB(2)
F <b>a</b> baceae (Caesalpinioideae)	Senna circinnata	Silver Cassia	9	WLA(6), NWB(3)
Fabaceae (Caesalpinioideae)	Senna form taxon 'sturtii'	Grey Cassia	2	WLA
Fabaceae (Caesalpinioideae)	Senna form taxon 'coriacea'	Silver Cassia	7	WLA
Fabaceae (Caesalpinioideae)	Senna form taxon 'artemisioides'	Silver Cassia		WLA(6), NWB(3)
Fabaceae (Caesalpinioideae)	Senna artemisioides	Silver Cassia	5	WLA(4), NWB(1)
Fabaceae (Caesalpinioideae)	Petalostylis labicheoides var labicheoides	Butterfly Bush	1	WLA
Fabaceae (Caesalpinioideae)	Lysiphyllum gilvum		1	WLA
Fabaceae (Faboideae)	Trigonella suavissima	Coopers Clover	1	WLA(33), NWB(1), Wombeira(27)
Fabaceae (Faboideae)	Tephrosia sphaerospora	Decest Broombuch		NLNRVS(5)
Fabaceae (Faboideae) Fabaceae	Templetonia egena Swainsona swainsonioides	Desert Broombush	1	WLA 2 WLA(45), MMVS(3), Moree(1),
(Faboideae) Fabaceae	Swainsona stipularis			NLNRVS(1), Wombeira(2)
Fabaceae (Faboideae) Fabaceae	Swainsona stipularis Swainsona similis		1	2 WLA
(Faboideae) Fabaceae	Swainsona purpurea			5 WLA
(Faboideae) Fabaceae	Swainsona procumbens	Broughton Pea	112	2 WLA(111), Wombeira(1)
(Faboideae) Fabaceae	Swainsona phacoides		10	0 WLA(8), NWB(1), Wombeira(1)
(Faboideae) Fabaceae (Faboideae)	Swainsona oligophylla	-		1 WLA
Fabaceae	Swainsona monticola		2	2 WLA

Family	Scientific Name	Common Name	No. Records	Dataset
<sup>-</sup> abaceae (Faboideae)	Swainsona microphylla		3	WLA(2), WFS(1)
- abaceae (Faboideae)	Swainsona luteola		21	WLA
- abaceae (Faboideae)	Swainsona greyana	Darling Pea	33	WLA(29), NWB(4)
- Fabaceae (Faboideae)	Swainsona galegifolia	Smooth Darling Pea	6	WLA(3), NWB(3)
- Fabaceae (Faboideae)	Swainsona campylantha		2	WLA
Fabaceae Faboideae)	Swainsona affinis		3	WLA
Fabaceae (Faboideae)	Sesbania cannabina var cannabina	Sesbania Pea	29	WLA(9), MMVS(13), Moree(1), Namoi(3), WFS(2), Wombeira(1)
- abaceae Faboideae)	Rhynchosia minima	Ryncho	17	WLA(4), MMVS(1), Moree(10), NWB(2)
Fabaceae Faboideae)	Ptychosema anomalum		2	WLA
- abaceae Faboideae)	Muelleranthus stipularis	Sand Pea	2	WLA(1), NLNRVS(1)
Fabaceae Faboideae)	Millotia greevesii subsp glandulosa		3	NLNRVS(3)
<sup>-</sup> abaceae (Faboideae)	Melilotus indicus		8	MMVS(8)
<sup>-</sup> abaceae (Faboideae)	Lotus cruentus	Red-flowered Lotus	32	WLA
<sup>-</sup> abaceae Faboideae)	Kennedia procurrens	Purple Running Pea	5	WLA(2), NLNRVS(3)
Fabaceae (Faboideae)	Indigofera linnaei	Birdsville Indigo		WLA
Fabaceae (Faboideae)	Indigofera coronillifolia		2	WLA(1), NWB(1)
Fabaceae (Faboideae)	Indigofera colutea	Sticky Indigo	2	WLA(1), NWB(1)
Fabaceae (Faboideae)	Indigofera brevidens			WLA
Fabaceae (Faboideae)	Indigofera australis			WLA(3), MMVS(2), NWB(3)
Fabaceae (Faboideae)	Glycyrrhiza acanthocarpa	Native Liquorice	27	WLA(25), NWB(2)
Fabaceae (Faboideae)	Glycine tomentella	Woolly Glycine	4	WLA(2), NWB(2)
Fabaceae (Faboideae)	Glycine tabacina		21	WLA(7), BBSPil(4), BBSSF&NR(1 BBSSF(1), Moree(1), NWB(7)
Fabaceae (Faboideae)	Glycine latifolia		1	Moree(1)
Fabaceae (Faboideae)	Glycine clandestina	Twining Glycine	29	WLA(9), MMVS(7), Moree(2), NLNRVS(3), NWB(7), Namoi(1)
Fabaceae (Faboideae)	Glycine canescens	Silky Glycine	21	WLA(6), BBSPil(2), BBSSF(1), NLNRVS(10), NWB(2)
Fabaceae (Faboideae)	Desmodium varians	Slender Tick-trefoil	1	BBSSF(1)
Fabaceae (Faboideae)	Desmodium brachypodum	Large Tick-trefoil	3	BBSPil(3)
Fabaceae (Faboideae)	Daviesia genistifolia			BBSpil2(1)
Fabaceae (Faboideae)	Cullen tenax	Emu-foot	215	WLA(166), MMVS(6), Moree(33), Namoi(1), Wombeira(9)
Fabaceae (Faboideae)	Cullen patens		1	WLA
Fabaceae (Faboideae)	Cullen pallidum		14	WLA
Fabaceae (Faboideae)	Cullen cinereum	Annual Verbine	6	WLA(5), MMVS(1)
	Cullen cinereum Crotalaria dissitiflora subsp. dissitiflo			WLA(5), MMVS(1) WLA(1), Moree(2)

ľ

Family	Scientific Name	Common Name	No. Records	Dataset
Faboideae)				
<sup>-</sup> abaceae (Faboideae)	Bossiaea walkeri	Cactus Pea		WLA
<sup>-</sup> abaceae Faboideae)	Aotus mollis	<u>R</u>		BBSpil2(1)
<sup>-</sup> abaceae Faboideae)	Aeschynomene indica	Budda Pea	1019	WLA(1002), MMVS(16), NLNRVS(1)
-abaceae Mimosoideae)	Neptunia gracilis forma gracilis	Sensitive Plant	156	WLA(105), MMVS(1), Moree(50)
- abaceae (Mimosoideae)	Acacia victoriae subsp. victoriae	Prickly Wattle	24	WLA
- abaceae Mimosoideae)	Acacia victoriae	Prickly Wattle	8	WLA(6), NWB(1), Wombeira(1)
<sup>-</sup> abac <b>e</b> ae Mimosoideae)	Acacia triptera	Spurwing Wattle	1	WLA
-abaceae Mimosoideae)	Acacia tetragonophylla	Dead Finish	1	WLA
Fabaceae (Mimosoideae)	Acacia stenophylla	River Cooba	279	WLA(133), MMVS(33), Moree(6), NLNRVS(5), NWB(61), Namoi(3), Wombeira(38)
Fabaceae (Mimosoideae)	Acacia spectabilis	Mudgee Wattle	3	WLA(1), BBSSF&NR(1), BBSpil2(1)
Fabaceae (Mimosoideae)	Acacia salicina	Cooba	74	WLA(38), MMVS(7), NWB(27), Namoi(2)
Fabaceae (Mimosoideae)	Acacia rigens	Needle Wattle	2	WLA
Fabaceae (Mimosoideae)	Acacia pycnantha	Golden Wattle	2	WLA(1), NWB(1)
Fabaceae (Mimosoideae)	Acacia polybotrya		1	BBSpil2(1)
Fabaceae (Mimosoideae)	Acacia penninervis	Mountain Hickory	2	WLA(1), NWB(1)
(Mimosoideae)	Acacia pendula	Boree	99	WLA(45), MMVS(8), Moree(3), NLNRVS(3), NWB(40)
Fabaceae (Mimosoldeae)	Acacia paradoxa		1	MMVS(1)
Fabaceae (Mimosoideae)	Acacia oswaldii	Miljee	45	WLA(25), MMVS(7), NLNRVS(1), NWB(10), Wombeira(2)
Fabaceae (Mimosoideae)	Acacia murrayana		6	WLA(2), NLNRVS(2), NWB(1), Wombeira(1)
Fabaceae (Mimosoideae)	Acacia loderi	Nealie	8	WLA
Fabaceae (Mimosoideae)	Acacia ligulata	Umbrella Bush	11	WLA
Fabaceae (Mimosoideae)	Acacia leptoclada		2	WLA(1), NWB(1)
Fabaceae (Mimosoideae)	Acacia jennerae	Coonavittra Wattle	1	WLA
Fabaceae (Mimosoideae)	Acacia ixiophylla		1	BBSPil(1)
Fabaceae (Mimosoideae)	Acacia homalophylla	Yarran		WLA(7), BBSPil(1), NLNRVS(1), NWB(4)
Fabaceae (Mimosoideae)	Acacia harpophylla	Brigalow	24	WLA(13), BrigOut(2), NWB(9)
Fabaceae (Mimosoideae)	Acacia hakeoides	Hakea Wattle	2	2 WLA(1), NWB(1)
Fabaceae (Mimosoideae)	Acacia flexifolia		2	2 WLA(1), NWB(1)
Fabaceae (Mimosoideae)	Acacia filicifolia	Fern-leaved Wattle	8	3 WLA(4), NWB(4)
Fabaceae (Mimosoideae)	Acacia excelsa	Ironwood	34	WLA(19), MMVS(1), NLNRVS(1), NWB(13)
Fabaceae (Mimosoideae)	Acacia doratoxylon	Currawang	10	WLA(6), NWB(4)
Fabaceae (Mimosoideae)	Acacia decora	Western Golden Wattle	4	4 WLA(3), NWB(1)

Family	Scientific Name	Common Name	No. Records	Dataset
Fabaceae (Mimosoideae)	Acacia deanei subsp deanei		2	WLA (1), NWB(1)
Fabac <b>e</b> ae (Mimosoideae)	Acacia deanei subsp. paucijuga		3	BBSSF(1), BBSpil2(2)
Fabacea <b>e</b> (Mimosoideae)	Acacia deanei	Green Wattle		WLA(11), BBSPil(5), BBSSF&NR(1), NWB(11)
Fabaceae (Mimosoideae)	Acacia coriacea subsp sericophylla	Wirewood	8	WLA(4), Moree(4)
Fabaceae (Mimosoideae)	Acacia colletioides	Wait-a-while	2	WLA(1), NWB(1)
Fabaceae (Mimosoideae)	Acacia caroleae		1	BBSpil2(1)
Fabaceae (Mimosoideae)	Acacia cambagei	Gidgee	13	WLA(6), BrigOut(1), Brigfauna(2), Wombeira(4)
Fabaceae (Mimosoideae)	Acacia buxifolia subsp. buxifolia	Box-leaved Wattle	1	WLA
Fabaceae (Mimosoideae)	Acacia brachystachya			NLNRVS(4)
Fabaceae (Mimosoideae)	Acacia brachybotrya	Grey Mulga	14	WLA
Fabaceae (Mimosoideae)	Acacia aneura	Mulga		WLA(10), NLNRVS(4)
Fabaceae (Mimosoideae)	Acacia acuminata subsp burkittii	Sandhill Wattle		NLNRVS(1)
Zygophyllaceae	Zygophyllum simile			WLA
Zygophyllaceae	Zygophyllum ovatum	Dwarf Twinleaf		WLA
Zygophyllaceae	Zygophyllum iodocarpum	Violet Twinleaf		WLA(9), Moree(1)
Zygophyllaceae	Zygophyllum glaucum		21	MMVS(21)
Zygophyllaceae	Zygophyllum eremaeum	Climbing Twinleaf	2	WLA
Zygophyllaceae	Zygophyllum aurantiacum	Shrubby Twinleaf	1	WLA
Zygophyllaceae	Zygophyllum apiculatum	Gallweed, Pointed or Common Twinleaf	3	WLA(2), NWB(1)
Zygophyllaceae	Zygophyllum ammophilum	Sand Twinleaf	8	WLA(5), Wombeira(3)
Zygophyllaceae	Tribulus micrococcus	Yellow Vine, Spineless Caltrop	19	WLA(1), Moree(17), Namoi(1)
Nitrariaceae	Nitraria billardierei	Dillon Bush	4	WLA
Linaceae	Linum marginale	Native Flax		WLA
Oxalidaceae	Oxalis radicosa		13	Moree(13)
Oxalidaceae	Oxalis perennans	Wood Sorrel		WLA(21), BBSPil(5), BBSSF(1), MMVS(1), Moree(62), NLNRVS(2), NWB(1), BBSpil2(1), Namoi(3)
Oxalidaceae	Oxalis chnoodes		165	Moree(13), NLNRVS(20), NWB(132
Geraniaceae	Pelargonium australe	Native Storksbill		WLA(3), NWB(3)
Geraniaceae	Geranium solanderi var solanderi	Native Geranium		WLA(3), Moree(4), NWB(4)
Geraniaceae	Geranium solanderi	Native Geranium		WLA
Geraniaceae	Erodium cicutarium	Common Crowfoot	9	WLA
Geraniaceae	Erodium cygnorum subsp. glandulosum		3	WLA(1), NLNRVS(2)
Geraniaceae	Erodium crinitum	Blue Storksbill		WLA(14), MMVS(32), Moree(7), NWB(2), WFS(1)
Celastraceae	Maytenus cunninghamii	Yellow-berry Bush		WLA(2), BBSPil(5), BBSSF(1), NWB(2)
Celastraceae	Cassine australis var angustifolia	Red Olive Plum		WLA(3), NWB(3)
Stackhousiaceae	Stackhousia viminea	Slender Stackhousia		WLA(2), Moree(1), NWB(2)
Stackhousiaceae	Stackhousia muricata			BBSPil(2), Moree(1), BBSpil2(1)
Stackhousiaceae	Stackhousia monogyna	Creamy Candles		WLA(2), NWB(1)
Olacaceae	Olax stricta		2	WLA(1), NWB(1)

Family	Scientific Name	Common Name	No. Records	Dataset
Oleaceae	Jasminum lineare	Desert Jasmine		WLA(28), BBSPil(4), MMVS(7), NLNRVS(3), NWB(23), Namoi(1)
Loranthaceae	Lysiana subfalcata		4	WLA(2), MMVS(1), NWB(1)
oranthaceae	Lysiana murrayi		1	WLA
oranthaceae	Lysiana linearifolia		6	WLA(3), NWB(3)
oranthaceae	Lysiana exocarpi subsp. tenuis		7	WLA(3), BBSSF(1), NWB(3)
oranthaceae	Lysiana exocarpi subsp. exocarpi		8	WLA(5), NWB(3)
oranthaceae	Lysiana exocarpi		28	WLA(17), NWB(11)
oranthaceae	Diplatia grandibractea		6	WLA(5), Wombeira(1)
oranthaceae	Dendrophthoe glabrescens		6	WLA(4), NWB(2)
oranthaceae	Amyema quandang var quandang		7	WLA(3), MMVS(1), NWB(2), Wombeira(1)
oranthaceae	Amyema quandang var bancroftii		3	WLA
oranthaceae	Amyema quandang		16	WLA(8), NWB(8)
Loranthaceae	Amyema preissii		2	WLA(1), NWB(1)
oranthaceae	Amyema pendulum subsp. longifolium		3	WLA(2), NWB(1)
Loranthaceae	Amyema miraculosum subsp. boormanii			WLA(36), BBSPil(4), BrigOut(1), MMVS(1), NWB(10), Wombeira(4)
Loranthaceae	Amyema miquelii		85	WLA(49), MMVS(6), NWB(21), BBSpil2(1), Wombeira(8)
Loranthaceae	Amyema maidenii subsp. maidenii		2	WLA(1), NWB(1)
Loranthaceae	Amyema maidenii subsp. angustifolium			WLA
Loranthaceae	Amyema maidenii		4	WLA(2), NWB(2)
Loranthaceae	Amyema lucasii			WLA(1), MMVS(2)
Loranthaceae	Amyema linophyllum subsp. orientale			WLA(6), BBSPil(1), BBSSF(1), NWB(4)
Loranthaceae	Amyema gaudichaudii			MMVS(2)
Loranthaceae	Amyema cambagei			WLA(2), NWB(4)
Santalaceae	Santalum Ianceolatum	Northern Sandalwood	·	WLA(7), NLNRVS(1), NWB(4)
Santalaceae	Santalum acuminatum	Sweet Quandong	1	WLA(5), BBSPil(1), NWB(2)
Santalaceae	Exocarpos cupressiformis	Native Cherry		NLNRVS(1)
Santalaceae	Exocarpos aphyllus	Leafless Ballart	the second second second second	WLA(9), BBSPil(1), NWB(6)
Pittosporaceae	Pittosporum angustifolium	Butterbush		WLA (28), NLNRVS(2), NWB(16)
Pittosporaceae	Bursaria spinosa	Native Blackthorn		WLA(4), NWB(4)
Apiaceae	Trachymene ochracea	White Parsnip		WLA(4), NLNRVS(6)
Apiaceae	Trachymene incisa subsp. corrugata			WLA(2), NWB(2)
Apiaceae	Platysace ericoides	Stinking Bornwort		WLA(1), BBSSF&NR(1), NWB(1), BBSpil2(1) WLA
Apiaceae	Hydrocotyle laxiflora	Stinking Pennywort		WLA(16), NWB(1), Wombeira(14)
Apiaceae	Eryngium plantagineum	Long Eryngium		Moree(3)
Apiaceae Apiaceae	Eryngium paludosum Daucus glochidiatus	Native Carrot		Moree(3) WLA(36), BBSPil(1), MMVS(4), Moree(21), NLNRVS(9), NWB(11), WFS(3), Wombeira(5)
Apiaceae	Actinotus gibbonsii		9	NLNRVS(8), BBSpil2(1)
Campanulaceae	Wahlenbergia tumidifructa		4	WLA
Campanulaceae	Wahlenbergia stricta subsp. stricta		1 1	BBSPil(1)
Campanulaceae	Wahlenbergia stricta subsp. alterna		20	BBSPil(3), NLNRVS(17)
Campanulaceae	Wahlenbergia stricta	Tall Bluebell	73	WLA(39), NWB(5), WFS(1), Wombeira(28)
Campanulaceae	Wahlenbergia queenslandica			WLA(6), NWB(5)
Campanulaceae	Wahlenbergia planiflora subsp. planiflora		2	2WLA(1), NWB(1)
Campanulaceae	Wahlenbergia planiflora subsp.		6	BBSPil(6)

Family	Scientific Name	Common Name	No. Records	Dataset
	longipila			
Campanulaceae	Wahlenbergia luteola		3	WLA(1), Moree(1), NWB(1)
Campanulaceae	Wahlenbergia graniticola	Granite Bluebell	4	WLA(3), NLNRVS(1)
Campanulaceae	Wahlenbergia gracilis	Sprawling or Australian Bluebell	1	Moree(1)
Campanulaceae	Wahlenbergia gracilenta	Annual Bluebell	7	WLA(6), BBSSF&NR(1)
Campanulaceae	Wahlenbergia fluminalis	River Bluebell		WLA(21), Moree(2), NLNRVS(7), NWB(6)
Campanulaceae	Wahlenbergia communis	Tufted Bluebell	38	WLA(13), BBSPil(2), MMVS(2), Moree(13), NWB(8)
Campanulaceae	Wahlenbergia aridicola		2	WLA(1), NWB(1)
Lobeliaceae	Pratia purpurascens	Whiteroot	6	WLA(3), Wombeira(3)
Lobeliaceae	Pratia darlingensis	Darling Pratia	3	WLA(2), NWB(1)
Lobeliaceae	Pratia concolor	Poison Pratia	148	WLA(25), MMVS(87), Moree(16), NLNRVS(1), NWB(15), Wombeira(4
Lobeliaceae	Isotoma axillaris	Showy Isotome	4	WLA(2), NWB(2)
Asteraceae	Vittadinia triloba		5	WFS(5)
Asteraceae	Vittadinia sulcata			WLA(1), BBSPil(3), BBSSF(1), Moree(5), NLNRVS(5), BBSpil2(1), Namoi(1)
Asteraceae	Vittadinia pustulata			NLNRVS(1)
Asteraceae	Vittadinia pterochaeta	Rough Fuzzweed		WLA(5), MMVS(26), Moree(21), NWB(4), BBSpil2(1)
Asteraceae	Vittadinia hispidula			NWB(1)
Asteraceae	Vittadinia dissecta var hirta			WLA(3), BBSPil(1), BBSSF(1), NWB(4), BBSpil2(1)
Asteraceae	Vittadinia dissecta var dissecta			WLA
Asteraceae	Vittadinia cuneata var cuneata	Fuzzweed		WLA(1), NWB(1)
Asteraceae	Vittadinia cuneata	Fuzzweed	276	WLA(255), BBSPil(2), BBSSF&NR(1), MMVS(4), Moree(7 NWB(3), WFS(1), Wombeira(3)
Asteraceae	Vittadinia cervicularis var cervicularis		2	BBSPil(2)
Asteraceae	Vittadinia cervicularis		2	NLNRVS(2)
Asteraceae	Vernonia cinerea var cinerea		2	BBSPil(2)
Asteraceae	Triptilodiscus pygmaeus		5	WLA(4), NWB(1)
Asteraceae	Stuartina muelleri	Spoon Cudweed	7	WLA(1), BrigOut(1), NLNRVS(5)
Asteraceae	Stuartina hamata	Hooked Cudweed	2	WLA
Asteraceae	Solenogyne dominii		4	WLA(2), NWB(2)
Asteraceae	Sigesbeckia orientalis subsp. orientalis	Indian Weed	4	WLA(2), NLNRVS(2)
Asteraceae	Senecio runcinifolius	Tall Groundsel		WLA(32), MMVS(6), Moree(1), NLNRVS(4), Wombeira(14)
Asteraceae	Senecio quadridentatus	Cotton Fireweed	75	WLA(53), MMVS(1), Moree(1), NLNRVS(3), Wombeira(17)
Asteraceae	Senecio platylepis		1	WLA
Asteraceae	Senecio murrayanus		3	WLA
Asteraceae	Senecio lautus subsp. lautus	Variable Groundsel	2	WLA
Asteraceae	Senecio lautus subsp. dissectifolius	Variable Groundsel		WLA(6), MMVS(3)
Asteraceae	Senecio lautus	Variable Groundsel	5	WLA(4), BBSPil(1)
Asteraceae	Senecio hispidulus var dissectus	Hill Fireweed	1	WLA
Asteraceae	Senecio gregorii		1	WLA
Asteraceae	Senecio glossanthus		27	WLA
Asteraceae	Senecio daltonii		1	WLA
Asteraceae	Senecio cunninghamii var serratus		7	WLA
Asteraceae	Senecio cunninghamii		6	WLA(5), MMVS(1)
Asteraceae	Rutidosis helichrysoides		1	WLA

Family	Scientific Name	Common Name	No. Records	Dataset
Asteraceae	Rhodanthe uniflora		6	WLA(5), Wombeira(1)
Asteraceae	Rhodanthe stuartiana		15	WLA
Asteraceae	Rhodanthe stricta	Slender Sunray	12	WLA(11), BrigOut(1)
Asteraceae	Rhodanthe pygmaea	Pigmy Sunray	2	WLA
Asteraceae	Rhodanthe moschata		29	WLA(8), NLNRVS(16), NWB(1), WFS(2), Wombeira(2)
Asteraceae	Rhodanthe floribunda		67	WLA(38), BrigOut(1), NLNRVS(5), NWB(1), WFS(3), Wombeira(19)
Asteraceae	Rhodanthe diffusa	Ascending Sunray	8	WLA(4), Wombeira(4)
Asteraceae	Rhodanthe corymbiflora	Small White Sunray	27	WLA
Asteraceae	Pycnosorus pleiocephalus		15	WLA(13), NWB(2)
Asteraceae	Pycnosorus globosus		1	WLA(13), Moree(14), NWB(14)
Asteraceae	Pycnosorus chrysanthes		16	WLA(9), NWB(1), Wombeira(6)
Asteraceae	Pterocaulon sphacelatum	Applebush		WLA
Asteraceae	Pseudognaphalium luteoalbum	Jersey Cudweed		WLA (146), BBSPil(1), Moree(5), NLNRVS(1), NWB(1), WFS(1), Wombeira(18)
Asteraceae	Polycalymma stuartii	Poached Eggs	1	Wombeira(1)
Asteraceae	Podolepis longipedata	Tall Copper-wire Daisy	10	WLA(5), NWB(1), Wombeira(4)
Asteraceae	Podolepis jaceoides	Showy Copper-wire Daisy	30	WLA(14), NLNRVS(10), Wombeira(6)
Asteraceae	Podolepis canescens	Large Copper-wire Daisy	4	WLA(3), Wombeira(1)
Asteraceae	Pluchea dentex		11	Moree(8), NLNRVS(3)
Asteraceae	Pluchea baccharoides	Narrow-leaved Plains-bush	1	WLA
Asteraceae	Picris squarrosa		1	WLA
Asteraceae	Olearia viscidula	Wallaby Weed	2	WLA(1), NWB(1)
Asteraceae	Olearia pimeleoides		8	WLA(7), BBSPil(1)
Asteraceae	Olearia muelleri		1	WLA
Asteraceae	Olearia decurrens		2	WLA(1), NWB(1)
Asteraceae	Myriocephalus stuartii	Poached Eggs	57	WLA
Asteraceae	Myriocephalus rhizocephalus	Woolly-heads	4	WLA(3), BrigOut(1)
Asteraceae	Minuria leptophylla		16	WLA(15), MMVS(1)
Asteraceae	Minuria integerrima		84	WLA(42), MMVS(7), NLNRVS(1), NWB(10), Wombeira(24)
Asteraceae	Minuria denticulata		5	WLA(3), MMVS(1), NWB(1)
Asteraceae	Minuria cunninghamii		10	WLA(8), MMVS(2)
Asteraceae	Minuría annua		1	WLA
Asteraceae	Leucochrysum molle	Hoary Sunray	2	2 WLA(1), NWB(1)
Asteraceae	Leucochrysum albicans		1	WLA
Asteraceae	Leptorhynchos panaetioides	Woolly Buttons	14	WLA(5), Moree(8), Wombeira(1)
Asteraceae	Ixiolaena tomentosa	Woolly Ixiolaena	26	WLA(15), NWB(10), Wombeira(1)
Asteraceae	Ixiolaena leptolepis			WLA(17), Moree(1), NWB(6), Wombeira(3)
Asteraceae	Ixiolaena brevicompta		113	3 WLA(49), Moree(19), NLNRVS(5), NWB(8), Wombeira(32)
Asteraceae	Isoetopsis graminifolia	Grass Cushion		6 WLA(4), MMVS(2)
Asteraceae	Hyalosperma semisterile		:	3 WLA
Asteraceae	Hyalosperma glutinosum subsp. glutinosum			1 WLA
Asteraceae	Helichrysum semifertile	Dainty Everlasting		5 WLA(2), BrigOut(1), Moree(2)
Asteraceae	Gnephosis tenuissima			2 WLA(1), MMVS(1)

Family	Scientific Name	Common Name	No. Records	Dataset
Asteraceae	Gnephosis arachnoidea		8	WLA(7), Wombeira(1)
Asteraceae	Glossogyne tannensis	Cobbler's Tack		WLA(10), BBSPil(1), BBSSF(1), MMVS(1), Moree(1), NLNRVS(7), WFS(1)
Asteraceae	Flaveria australasica	Speedy Weed	32	WLA(8), Moree(16), Wombeira(8)
Asteraceae	Euchiton sphaericus			WLA(53), Moree(17), NLNRVS(6), NWB(3), WFS(1), Wombeira(42)
Asteraceae	Euchiton involucratus	Star Cudweed	3	WLA
Asteraceae	Euchiton gymnocephalus	Creeping Cudweed	1	BBSSF&NR(1)
Asteraceae	Eriochlamys species A	1	12	NLNRVS(12)
Asteraceae	Eriochlamys behrii	Woolly Mantle	5	WLA
Asteraceae	Epaltes cunninghamii	Tall Nut-heads	27	WLA(14), Wombeira(13)
Asteraceae	Epaltes australis	Spreading Nut- heads	27	WLA(25), BBSPil(1), Wombeira(1)
Asteraceae	Eclipta platyglossa		129	WLA(30), MMVS(97), Namoi(1), Wombeira(1)
Asteraceae	Cymbonotus lawsonianus	Bear's Ear	2	WLA(1), NWB(1)
Asteraceae	Craspedia variabilis		3	WLA
Asteraceae	Craspedia haplorrhiza			WLA(2), Moree(1)
Asteraceae	Cotula australis	Common Cotula	14	WLA(2), MMVS(9), Moree(3)
Asteraceae	Chthonocephalus pseudevax	Ground-heads	7	WLA(3), NLNRVS(4)
Asteraceae	Chrysocephalum semipapposum	Clustered Everlasting	1	Moree(1)
Asteraceae	Chrysocephalum semicalvum subsp. semicalvum	Hill Everlasting	22	WLA(1), Moree(21)
Asteraceae	Chrysocephalum apiculatum	Common Everlasting	134	WLA(115), BBSPil(1), NLNRVS(9), NWB(8), WFS(1)
Asteraceae	Centipeda thespidioides	Desert Sneezeweed		WLA(18), BrigOut(1), Moree(4), NWB(1), Wombeira(6)
Asteraceae	Centipeda minima var minima	Spreading Sneezeweed	1000	WLA
Asteraceae	Centipeda minima var lanuginosa		5	Moree(3), NLNRVS(2)
Asteraceae	Centipeda minima	Spreading Sneezeweed	57	WLA(14), MMVS(32), Wombeira(11)
Asteraceae	Centipeda cunninghamii	Common Sneezeweed	63	WLA(43), BrigOut(1), NLNRVS(6), WFS(6), Wombeira(7)
Asteraceae	Cassinia quinquefaria		1	WLA
Asteraceae	Cassinia laevis	Cough Bush	1	WLA
Asteraceae	Calotis scapigera	Tufted Burr-daisy	119	WLA(67), MMVS(10), Moree(19), NLNRVS(9), NWB(10), Namoi(1), Wombeira(3)
Asteraceae	Calotis scabiosifolia var scabiosifolia	Rough Burr-daisy	60	WLA(23), MMVS(5), Moree(29), NWB(3)
Asteraceae	Calotis scabiosifolia var integrifolia	Rough Burr-daisy		WLA(1), NWB(1)
Asteraceae	Calotis scabiosifolia	Rough Burr-daisy		WLA(12), NWB(2), Wombeira(4)
Asteraceae	Calotis plumulifera	Woolly-headed Burr-daisy	2	WLA
Asteraceae	Calotis latiuscula		1	WLA
Asteraceae	Calotis lappulacea	Yellow Burr-daisy	1079	WLA(1033), BBSPil(5), BBSSF(1), Moree(2), NLNRVS(8), NWB(29), BBSpil2(1)
Asteraceae	Calotis hispidula	Bogan Flea	39	WLA(17), MMVS(15), Moree(4), WFS(1), Wombeira(2)
Asteraceae	Calotis erinacea	Tangled Burr-daisy	23	WLA
Asteraceae	Calotis cymbacantha	Showy Burr-daisy	14	WLA(10), WFS(3), Wombeira(1)
Asteraceae	Calotis cuneifolia	Purple Burr-Daisy		WLA(15), BBSPil(6), BBSSF&NR(1) BBSSF(1), NLNRVS(21), NWB(10), BBSpil2(2), WFS(3)

Family	Scientific Name	Common Name	No. Records	Dataset	
Asteraceae	Calotis cuneata var cuneata	Mountain Burr- Daisy	19	WLA(8), Moree(3), NWB(8)	
Asteraceae	Calotis cuneata	Mountain Burr- Daisy	3	WLA(1), NWB(1), WFS(1)	
Asteraceae	Calocephalus sonderi	Pale Beauty-heads	5	WLA(3), NLNRVS(2)	
Asteraceae	Calendula arvensis	Field Marigold	13	WLA	
Asteraceae	Bracteantha viscosa	Sticky Everlasting	1	BBSSF&NR(1)	
Asteraceae	Bracteantha bracteata	Golden Everlasting	11	WLA(3), BBSPil(1), MMVS(1), NLNRVS(3), Wombeira(3)	
Asteraceae	Brachyscome whitei	Spreading Daisy	11	WLA(5), MMVS(3), NWB(3)	
Asteraceae	Brachyscome trachycarpa		3	Moree(3)	
Asteraceae	Brachyscome smithwhitei		5	WLA(3), NWB(2)	
Asteraceae	Brachyscome scapigera			NLNRVS(1)	
Asteraceae	Brachyscome multifida var multifida		4	BBSPil(4)	
Asteraceae	Brachyscome multifida		3	Moree(3)	
Asteraceae	Brachyscome microcarpa			Moree(2)	
Asteraceae	Brachyscome melanocarpa	Black-seeded Daisy		WLA(9), Moree(6), Wombeira(2)	
Asteraceae	Brachyscome lineariloba	Hard-headed Daisy		WLA(16), MMVS(1)	
Asteraceae	Brachyscome leptocarpa			MMVS(1)	
Asteraceae	Brachyscome heterodonta var heterodonta			Moree(26)	
Asteraceae	Brachyscome heterodonta		153	WLA(120), MMVS(22), NWB(11)	
Asteraceae	Brachyscome gracilis		1	Moree(1)	
Asteraceae	Brachyscome goniocarpa		1	NLNRVS(1)	
Asteraceae	Brachyscome debilis		9	MMVS(9)	
Asteraceae	Brachyscome curvicarpa		21	WLA(15), NWB(5), Wombeira(1)	
Asteraceae	Brachyscome ciliocarpa	Showy Daisy	1	WLA	
Asteraceae	Brachyscome ciliaris var subintegrifolia	Variable Daisy		WLA(1), NWB(1)	
Asteraceae	Brachyscome ciliaris var ciliaris	Variable Daisy		WLA(3), NLNRVS(4), NWB(1)	
Asteraceae	Brachyscome ciliaris	Variable Daisy		WLA(30), NWB(3), Wombeira(1)	
Asteraceae	Brachyscome basaltica var gracilis	Swamp Daisy	and the second s	WLA(6), MMVS(5), Wombeira(4)	
Asteraceae	Brachyscome angustifolia var heterophylla			NWB(3)	
Asteraceae	Brachyscome angustifolia var angustifolia			WLA	
Asteraceae	Angianthus brachypappus	Spreading Cup- flower		WLA(1), NLNRVS(16)	
Asteraceae	Anemocarpa podolepidium	Rock Everlasting			
Asteraceae	Actinobole uliginosum	Flannel Cudweed		WLA(8), NLNRVS(8)	
Solanaceae	Solanum tetrathecum	The supervision in the		BBSPil(3), BBSpil2(1)	
Solanaceae	Solanum sturtianum	Thargomindah Nightshade		WLA(1), Moree(14), NLNRVS(2), NWB(1)	
Solanaceae	Solanum parvifolium			WLA(9), NWB(9)	
Solanaceae	Solanum lacunarium	Lagoon Nightshade		WLA	
Solanaceae	Solanum ferocissimum			WLA(8), BBSSF(1), NLNRVS(3), NWB(6)	
Solanaceae	Solanum esuriale	Quena		WLA(248), MMVS(94), Moree(86), NWB(34), Namoi(1), WFS(4), Wombeira(2)	
Solanaceae	Solanum coactiliferum	Western Nightshade		WLA(3), NWB(2)	
Solanaceae	Solanum cleistogamum			NLNRVS(1)	
Solanaceae	Nicotiana velutina			WLA(38), MMVS(5), Wombeira(5)	
Solanaceae Solanaceae	Nicotiana simulans Nicotiana megalosiphon subsp. megalosiphon			MMVS(1), Moree(1), NLNRVS(11) WLA(6), Moree(2), NWB(1)	

Family	Scientific Name	Common Name	No. Records	Dataset
Solanaceae	Lycium australe	Australian Boxthorn	3	WLA(2), NWB(1)
Convolvulaceae	Polymeria pusilla		119	WLA(100), Moree(19)
Convolvulaceae	Polymeria longifolia		18	WLA(1), Moree(17)
Convolvulaceae	Ipomoea lonchophylla		25	WLA(10), Moree(15)
Convolvulaceae	Evolvulus alsinoides var decumbens		14	WLA(4), BBSPil(4), BBSSF(1), MMVS(1), NWB(4)
Convolvulaceae	Evolvulus alsinoides		13	WLA(3), NLNRVS(6), NWB(2), BBSpil2(1), Wombeira(1)
Convolvulaceae	Dichondra species A		5	BBSPil(3), BBSSF(1), BBSpil2(1)
Convolvulaceae	Dichondra repens	Kidney Weed		WLA(11), MMVS(4), Moree(8), NWB(11), Namoi(1)
Convolvulaceae	Cuscuta victoriana		11	MMVS(11)
Convolvulaceae	Convolvulus remotus			Moree(1)
Convolvulaceae	Convolvulus erubescens			WLA(43), MMVS(62), Moree(61), NLNRVS(7), NWB(2), Namoi(1), WFS(1)
Boraginaceae	Plagiobothrys plurisepalus		4	WLA
Boraginaceae	Plagiobothrys plurisepaleus		1	MMVS(1)
Boraginaceae	Plagiobothrys elachanthus		1	WLA
Boraginaceae	Omphalolappula concava	Burr Stickseed	3	WLA
Boraginaceae	Ehretia membranifolia	Peach Bush	15	WLA(8), NWB(7)
Boraginaceae	Cynoglossum australe		19	WLA(5), BBSPil(2), MMVS(2), NLNRVS(7), NWB(2), Wombeira(1
Epacridaceae	Styphelia triflora		2	WLA(1), NWB(1)
Epacridaceae	Melichrus urceolatus	Urn Heath	5	WLA(2), NWB(2), BBSpil2(1)
Epacridaceae	Melichrus erubescens	Ruby Urn Heath	-	WLA(1), NWB(1)
Epacridaceae	Leucopogon muticus		1	BBSpil2(1)
Epacridaceae	Leucopogon attenuatus		1	BBSSF&NR(1)
Epacridaceae	Brachyloma daphnoides			WLA(1), BBSSF&NR(1), NWB(1), BBSpil2(1)
Epacridaceae	Astroloma humifusum			BBSSF&NR(1)
Sambucaceae	Sambucus gaudichaudiana	White Elderberry	2	WLA(1), NWB(1)
Goodeniaceae	Velleia paradoxa		1	MMVS(1)
Goodeniaceae	Velleia arguta		9	NLNRVS(9)
Goodeniaceae	Scaevola spinescens		14	WLA(10), NWB(4)
Goodeniaceae	Scaevola humilis		1	BBSPil(1)
Goodeniaceae	Goodenia willisiana		1	WLA
Goodeniaceae	Goodenia pusilliflora		1	WLA
Goodeniaceae	Goodenia pinnatifida		6	WLA
Goodeniaceae	Goodenia lunata		2	MMVS(2)
Goodeniaceae	Goodenia heteromera		17	WLA
Goodeniaceae	Goodenia hederacea subsp. hederacea		7	NLNRVS(7)
Goodeniaceae	Goodenia hederacea			MMVS(5)
Goodeniaceae	Goodenia glauca			WLA(27), MMVS(26), NLNRVS(3) Wombeira(18)
Goodeniaceae	Goodenia glabra			WLA(2), BBSPil(3), NWB(1), Namoi(1)
Goodeniaceae	Goodenia fascicularis			3 WLA(153), MMVS(16), Moree(44), NWB(45), Wombeira(5)
Goodeniaceae	Goodenia delicata		1	NLNRVS(1)
Goodeniaceae	Goodenia cycloptera			WLA(10), BBSPil(4), BBSSF(1), MMVS(1), NWB(4)
Goodeniaceae	Dampiera lanceolata var lanceolata			2 WLA
Goodeniaceae	Brunonia australis			3 NLNRVS(8)
Loganiaceae	Logania albiflora		2	2 WLA(1), NWB(1)

Family	Scientific Name	Common Name	No. Records	Dataset
Rubiaceae	Synaptantha tillaeacea		2	WLA(1), NLNRVS(1)
Rubiaceae	Pomax umbellata		1	BBSpil2(1)
Rubiaceae	Opercularia diphylla		1	BBSpil2(1)
Rubiaceae	Galium gaudichaudii	Rough Bedstraw	6	WLA(3), NWB(3)
Rubiaceae	Coprosma hirtella		3	WLA
Rubiaceae	Canthium oleifolium	Wild Lemon		WLA(16), BBSPil(1), BBSSF(1), MMVS(1), NLNRVS(2), NWB(11)
Rubiaceae	Canthium odoratum	Shiny-leaved Canthium	4	WLA(2), NWB(2)
Rubiaceae	Canthium latifolium	Native Currant	2	WLA(1), NWB(1)
Rubiaceae	Asperula gemella	Twin-leaved Bedstraw	46	WLA(23), Wombeira(23)
Rubiaceae	Asperula cunninghamii	Twining Woodruff	2	WLA(1), NWB(1)
Rubiaceae	Asperula conferta	Common Woodruff	141	WLA(114), Moree(15), NWB(12)
Venyanthaceae	Nymphoides spinulosperma		2	RBG
Menyanthaceae	Nymphoides crenata		4	MMVS(4)
Gentianaceae	Centaurium spicatum	Spike Centaury		WLA (50), Moree(9), NLNRVS(4), Wombeira(27)
Apocynaceae	Parsonsia lanceolata			WLA(4), NWB(4)
Apocynaceae	Parsonsia eucalyptophylla	Gargaloo	41	WLA(19), BBSPil(2), BBSSF(1), NLNRVS(4), NWB(14), WFS(1)
Apocynaceae	Carissa ovata	Currant Bush	7	WLA(4), NWB(3)
Apocynaceae	Alstonia constricta	Quinine Bush	74	WLA(37), MMVS(2), NLNRVS(4), NWB(29), WFS(2)
Asclepiadaceae	Marsdenia australis	Doubah		WLA(6), Brigfauna(1), MMVS(1), NWB(4)
Bignoniaceae	Pandorea pandorana	Wonga Wonga Vine		WLA(4), MMVS(2), NWB(2)
Myoporaceae	Myoporum platycarpum	Sugarwood		WLA(12), BBSSF&NR(1), MMVS(11 NWB(1)
Myoporaceae	Myoporum montanum	Western Boobialla	49	WLA(21), BBSPil(6), BBSSF(1), MMVS(4), Moree(1), NWB(15), Wombeira(1)
Myoporaceae	Eremophila sturtii	Turpentine Bush	34	WLA
Myoporaceae	Eremophila polyclada	Flowering Lignum	6	WLA(5), NWB(1)
Myoporaceae	Eremophila mitchellii	Budda	292	WLA(132), BBSPil(2), BrigOut(2), Brigfauna(1), MMVS(8), NLNRVS(8) NWB(126), WFS(13)
Myoporaceae	Eremophila maculata	Spotted Fuchsia		WLA(30), Moree(3), NWB(16), WFS(1)
Myoporaceae	Eremophila longifolia	Emubush	69	WLA(33), BBSPil(6), BBSSF(1), MMVS(1), NLNRVS(1), NWB(26), WFS(1)
Myoporaceae	Eremophila glabra	Tar Bush	4	WLA(3), NWB(1)
Myoporaceae	Eremophila divaricata	Spreading Emubush		3 WLA
Myoporaceae	Eremophila deserti	Turkeybush		WLA(10), MMVS(1), NWB(6)
Myoporaceae	Eremophila debilis	Amulla		WLA(22), MMVS(3), NWB(11)
Myoporaceae	Eremophila bowmanii	Silver Turkeybush		WLA
Myoporaceae	Eremophila bignoniiflora	Eurah		WLA(64), Moree(6), NLNRVS(4), NWB(24), WFS(3), Wombeira(28)
Scrophulariaceae	Veronica plebeia	Trailing Speedwell	2	2WLA(1), NWB(1)
Scrophulariaceae	Stemodia glabella			5 WLA(1), Moree(4)
Scrophulariaceae	Stemodia florulenta	Bluerod	33	3 WLA(31), Moree(2)
Scrophulariaceae	Misopates orontium	Lesser Snapdragor	1 2	2 WLA
Scrophulariaceae	Mimulus repens	Creeping Monkey- flower	8	3 WLA(4), NWB(4)
Scrophulariaceae	Mimulus prostratus	Small Monkey- flower	8	3 WLA(5), NWB(3)

I

Family	Scientific Name	Common Name	No. Records	Dataset
Scrophulariaceae	Mimulus gracilis	Slender Monkey- flower		WLA(226), MMVS(5), Moree(1), NWB(8), Namoi(1), Wombeira(12)
Scrophulariaceae	Limosella curdieana	Large Mudwort	1	WLA
Scrophulariaceae	Limosella australis	Australian Mudwort	4	WLA(3), NLNRVS(1)
Scrophulariaceae	Glossostigma diandrum		1	NLNRVS(1)
Scrophulariaceae	Euphrasia collina subsp. paludosa		2	Moree(2)
Plantaginaceae	Plantago varia		16	WLA(3), NLNRVS(13)
Plantaginaceae	Plantago turrifera			WLA(25), MMVS(1), NWB(1)
Plantaginaceae	Plantago drummondii			WLA(28), Moree(3), NWB(2), WFS(5), Wombeira(1)
Plantaginaceae	Plantago debilis		4	WLA(1), Moree(2), Namoi(1)
Plantaginaceae	Plantago cunninghamii			WLA(61), MMVS(1), Moree(14), NWB(18), Wombeira(23)
Acanthaceae	Rostellularia adscendens subsp. adsc pogonanthera	endens var	1000	WLA
Acanthaceae	Rostellularia adscendens subsp. adsc adscendens	endens var	1	BBSSF(1)
Acanthaceae	Rostellularia adscendens subsp. adscendens			WLA(23), BBSPil(2), Moree(2), NLNRVS(1), NWB(22)
Acanthaceae	Pseuderanthemum variabile	Pastel Flower	4	BBSPil(3), BBSpil2(1)
Acanthaceae	Brunoniella australis	Blue Trumpet	125	WLA(111), BBSSF(1), NLNRVS(2) NWB(11)
Chloanthaceae	Spartothamnella puberula		1	BBSPil(1)
Callitrichaceae	Callitriche sonderi		1	WLA
Lamiaceae	Teucrium racemosum	Grey Germander	56	WLA(39), Brigfauna(1), MMVS(6), Moree(2), NLNRVS(3), NWB(2), Wombeira(3)
Lamiaceae	Prostanthera nivea		2	Moree(2)
Lamiaceae	Plectranthus parviflorus		2	WLA(1), NWB(1)
Lamiaceae	Mentha satureioides	Native Pennyroyal	2	WLA(1), NWB(1)
Lamiaceae	Mentha diemenica	Slender Mint	2	WLA(1), Moree(1)
Lamiaceae	Mentha australis	River Mint	14	WLA(12), MMVS(1), Wombeira(1)
Lamiaceae	Lycopus australis	Australian Gypsywort		NLNRVS(1)
Lamiaceae	Ajuga australis	Austral Bugle		WLA(3), NLNRVS(1), NWB(3)
Hydrocharitaceae	Vallisneria gigantea	Eelweed		WLA(4), NWB(1)
Alismataceae	Damasonium minus	Starfruit		WLA(1), MMVS(12), Wombeira(1)
Juncaginaceae	Triglochin procerum	Water Ribbons		MMVS(3)
Juncaginaceae	Triglochin calcitrapum	Spurred Arrowgrass		WLA
Potamogetonaceae	Potamogeton tricarinatus	Floating Pondweed		WLA
Potamogetonaceae	Potamogeton crispus	Curly Pondweed		WLA
Lemnaceae	Lemna disperma			WLA(101), MMVS(1), NLNRVS(4)
Luzuriagaceae	Eustrephus latifolius	Wombat Berry		WLA(1), NWB(1)
Lomandraceae	Lomandra multiflora subsp. multiflora	Rush		WLA(2), BBSPil(4), BBSSF&NR(1) BBSSF(1), NWB(2), BBSpil2(2)
Lomandraceae	Lomandra longifolia	Spiny-headed Mat- rush	10	WLA(5), NWB(5)
Lomandraceae	Lomandra leucocephala subsp. robusta	Woolly Mat-rush		WLA
Lomandraceae	Lomandra leucocephala subsp. leucocephala	Woolly Mat-rush	5	WLA
Lomandraceae	Lomandra leucocephala	Woolly Mat-rush	2	WLA(1), NWB(1)
Lomandraceae	Lomandra filiformis	Wattle Matt-rush		WLA(1), BBSSF&NR(1), NWB(1), BBSpil2(1)
Hypoxidaceae	Hypoxis glabella var glabella		3	MMVS(3)
Phormiaceae	Dianella sp. aff. revoluta 'Pilliga'		1	BBSpil2(1)

Family	Scientific Name	Common Name	No. Records	Dataset
Phormiaceae	Dianella revoluta var vinosa		4	BBSPil(4)
Phormiaceae	Dianella revoluta		9	WLA(3), MMVS(2), NLNRVS(1), NWB(3)
Phormiaceae	Dianella longifolia var longifolia		12	WLA(7), NLNRVS(1), NWB(4)
Phormiaceae	Dianella longifolia		2	BBSPil(1), BBSSF(1)
Phormiaceae	Dianella 'admixta'		1	BBSpil2(1)
Asphodelaceae	Bulbine semibarbata	Wild Onion	68	WLA(32), Moree(3), NLNRVS(13), NWB(16), WFS(3), Wombeira(1)
Asphodelaceae	Bulbine bulbosa	Bulbine Lily	18	WLA(14), NWB(1), Wombeira(3)
Asphodelaceae	Bulbine alata	Native Leek	1	WLA
Anthericaceae	Tricoryne elatior	Yellow Autumn-lily	5	WLA(2), NWB(2), WFS(1)
Anthericaceae	Thysanotus tuberosus subsp. tuberosus		1	BBSPil(1)
Anthericaceae	Thysanotus baueri		2	WLA
Anthericaceae	Laxmannia gracilis		3	BBSPil(2), BBSSF(1)
Anthericaceae	Dichopogon strictus	Chocolate Lily	2	WLA(1), NWB(1)
Anthericaceae	Caesia calliantha		1	Moree(1)
Anthericaceae	Arthropodium minus		5	NLNRVS(5)
Amaryllidaceae	Crinum flaccidum	Darling Lily		WLA(35), MMVS(7), Moree(1), NLNRVS(2), NWB(15), Namoi(1), Wombeira(1)
Amaryllidaceae	Calostemma purpureum	Garland Lily	30	WLA(16), NWB(13), Namoi(1)
Pontederiaceae	Monochoria cyanea		3	WLA(2), NWB(1)
Philydraceae	Philydrum lanuginosum	Frogsmouth	20	WLA
Typhaceae	Typha orientalis	Broad-leaved Cumbungi	501	WLA
Typhaceae	Typha domingensis	Narrow-leaved Cumbungi	67	WLA(16), MMVS(40), NWB(11)
Commelinaceae	Commelina ensifolia		2	Moree(2)
Commelinaceae	Commelina cyanea		18	WLA(6), BBSPil(3), BBSSF(1), NLNRVS(2), NWB(4), Namoi(2)
Juncaceae	Juncus usitatus		22	WLA(14), NWB(2), Wombeira(6)
Juncaceae	Juncus subsecundus			BBSPil(2), MMVS(1), Moree(7)
Juncaceae	Juncus radula			2 MMVS(2)
Juncaceae	Juncus ochrocoleus			WLA(2), NWB(2)
Juncaceae	Juncus flavidus			WLA(1), NLNRVS(3), NWB(1)
Juncaceae	Juncus filicaulis			BBSPil(2)
Juncaceae	Juncus continuus			WLA(2), NWB(2)
Juncaceae	Juncus aridicola			WLA(27), MMVS(8), Moree(2), NWB(11), Wombeira(16)
Juncaceae	Juncus amabilis		17	/ MMVS(17)
Cyperaceae	Scleria mackaviensis			2 BBSPil(2)
Cyperaceae	Schoenus ericetorum			BBSpil2(1)
Cyperaceae	Schoenoplectus validus			2 MMVS(1), Namoi(1)
Cyperaceae	Gahnia aspera		1	BBSpil2(1)
Cyperaceae	Fimbristylis dichotoma		23	3 WLA(1), BBSPil(1), Moree(5), NLNRVS(15), NWB(1)
Cyperaceae	Eleocharis sphacelata	Tall Spike Rush	152	2 WLA(102), MMVS(48), NWB(2)
Cyperaceae	Eleocharis pusilla		27	7 WLA(9), MMVS(8), NLNRVS(2), NWB(7), Wombeira(1)
Cyperaceae	Eleocharis plana		1119	9 WLA(1033), MMVS(43), Moree(8), NLNRVS(9), NWB(18), Wombeira(8
Cyperaceae	Eleocharis pallens		120	6 WLA(45), MMVS(22), Moree(17), NWB(15), Wombeira(27)
Cyperaceae	Eleocharis acuta		-	2 WLA

Family	Scientific Name	Common Name	No. Records	Dataset
Cyperaceae	Cyperus victoriensis		4	MMVS(1), Moree(3)
Cyperaceae	Cyperus subulatus		2	WLA(1), Namoi(1)
Cyperaceae	Cyperus squarrosus		1	WLA
Cyperaceae	Cyperus pygmaeus		14	WLA(8), MMVS(4), Wombeira(2)
Cyperaceae	Cyperus polystachyos		2	WLA
Cyperaceae	Cyperus lucidus		5	WLA(1), Moree(3), NWB(1)
Cyperaceae	Cyperus iria		2	WLA(1), NWB(1)
Cyperaceae	Cyperus involucratus		1	MMVS(1)
Cyperaceae	Cyperus gymnocaulos		29	WLA(22), NLNRVS(3), NWB(2), Namoi(2)
Cyperaceae	Cyperus gracilis		7	BBSPil(5), BBSSF(1), BBSpil2(1)
Cyperaceae	Cyperus fulvus		7	WLA(1), BBSPil(5), BBSpil2(1)
Cyperaceae	Cyperus flaccidus		1002	WLA(1000), NLNRVS(2)
Cyperaceae	Cyperus exaltatus			WLA(15), MMVS(2), NWB(3), Namoi(2), Wombeira(6)
Cyperaceae	Cyperus difformis	Dirty Dora		WLA(1002), MMVS(26), NLNRVS(1 NWB(1)
Cyperaceae	Cyperus dactylotes			MMVS(2)
Cyperaceae	Cyperus concinnus			WLA(28), MMVS(1), Moree(20), Wombeira(28)
Cyperaceae	Cyperus bifax	Knob Codeo		WLA(2), MMVS(37), Moree(59), NLNRVS(2)
Cyperaceae	Carex inversa	Knob Sedge		WLA(19), MMVS(10), Moree(1), NWB(17), BBSpil2(1), Namoi(1)
Cyperaceae	Carex appressa		5	WLA(3), NWB(2)
Cyperaceae	Bulbostylis barbata		4	BBSSF(1), NLNRVS(3)
Poaceae	Zygochloa paradoxa	Sandhill Canegrass	6	WLA
Poaceae	Vetiveria filipes	Australian Vetiver	4	WLA(3), NWB(1)
Poaceae	Triraphis mollis	Purple Needlegrass	14	WLA(12), NLNRVS(1), NWB(1)
Poaceae	Tripogon Ioliiformis	Fiveminute Grass	28	WLA(7), Brigfauna(1), MMVS(1), Moree(5), NLNRVS(9), NWB(3), WFS(2)
Poaceae	Triodia scariosa subsp. scariosa	Porcupine Grass	1	WLA
Poaceae	Triodia mitchellii var breviloba	Buck Spinifex	2	WLA
Poaceae	Triodia mitchellii		9	NLNRVS(9)
Poaceae	Triodia scariosa	Porcupine Grass	6	WLA(4), NWB(2)
Poaceae	Tragus australianus	Small Burrgrass	76	WLA(56), MMVS(1), Moree(9), NLNRVS(1), NWB(2), Namoi(2), WFS(5)
Poaceae	Thyridolepis xerophila		5	NLNRVS(5)
Poaceae	Thyridolepis mitchelliana	Mulga Mitchell Grass		WLA(6), BBSPil(1), NLNRVS(2), NWB(5)
Poaceae	Themeda avenacea	Native Oatgrass		WLA(1), MMVS(1), Moree(5)
Poaceae	Themeda australis	Kangaroo Grass		WLA(8), NWB(3)
Poaceae	Thellungia advena	Coolibah Grass		WLA(19), NWB(9)
Poaceae	Sporobolus virginicus			WLA(1), NWB(1)
Poaceae	Sporobolus mitchellii	Rat's Tail Couch		WLA(1013), MMVS(58), Moree(65) Namoi(1)
Poaceae	Sporobolus elongatus	Slender Rat's Tail Grass		
Poaceae	Sporobolus creber	Slender Rat's Tail Grass		WLA(1), BBSPil(2), BBSSF(1), Moree(4), Namoi(1)
Poaceae	Sporobolus contiguus			MMVS(1)
Poaceae	Sporobolus caroli	Fairy Grass	1168	WLA(1023), MMVS(43), Moree(75) NLNRVS(1), NWB(19), Namoi(1), WFS(4), Wombeira(2)
Poaceae	Sporobolus actinocladus	Katoora Grass	4	WLA(2), NLNRVS(2)
Poaceae	Pseudoraphis spinescens	Spiny Mudgrass	1003	3 WLA

Family	Scientific Name	The second s	No. Records	Dataset
Poaceae	Poa labillardierei var labillardierei	Tussock	3	WLA (2), NWB(1)
Poaceae	Poa fordeana			WLA(11), Moree(1), NWB(5), Wombeira(4)
Poaceae	Phragmites australis	Common Reed		WLA(9), MMVS(15), NLNRVS(1), NWB(4)
Poaceae	Paspalum distichum	Water Couch		WLA (1015), MMVS(69), NWB(2), Namoi(2)
Poaceae	Paspalidium jubiflorum	Warrego Grass		WLA(58), MMVS(126), Moree(27), NLNRVS(2), NWB(2), Namoi(1), WFS(6), Wombeira(34)
Poaceae	Paspalidium gracile	Slender Panic	43	WLA(20), BBSPil(2), MMVS(1), NWB(19), Namoi(1)
Poaceae	Paspalidium globoideum		24	Moree(23), NWB(1)
Poaceae	Paspalidium distans			WLA(1010), BBSPil(1), Moree(1), NWB(9)
Poaceae	Paspalidium criniforme			WLA(1), NWB(1)
Poaceae	Paspalidium constrictum	Knottybutt Grass	[]	WLA(11), BBSPil(2), Brigfauna(1), MMVS(2), Moree(27), NWB(12), BBSpil2(1)
Poaceae	Paspalidium aversum		45	WLA(22), BBSSF(1), NWB(20), Namoi(2)
Poaceae	Paractaenum novae-hollandiae	Reflexed Panic Grass		WLA
Poaceae	Panicum subxerophilum	Gilgai Grass	11	WLA(4), Moree(4), NWB(3)
Poaceae	Panicum queenslandicum var queenslandicum		15	Moree(15)
Poaceae	Panicum queenslandicum		1	NWB(1)
Poaceae	Panicum laevinode	Pepper Grass	14	WLA(4), MMVS(5), Moree(5)
Poaceae	Panicum laevifolium		1	Namoi(1)
Poaceae	Panicum effusum	Poison or Hairy Panic	11	WLA(3), BBSPil(3), MMVS(1), Moree(1), NWB(1), BBSpil2(1), WFS(1)
Poaceae	Panicum decompositum	Native Millet	1163	WLA(1019), MMVS(41), Moree(89) NWB(11), Namoi(2), WFS(1)
Poaceae	Panicum buncei		10	Moree(10)
Poaceae	Notodanthonia longifolia	Long-leaved Wallaby Grass	2	WLA(1), NWB(1)
Poaceae	Monachather paradoxa	Bandicoot Grass	2	WLA(1), NLNRVS(1)
Poaceae	Microlaena stipoides		1	BBSpil2(1)
Poaceae	Leptochloa divaricatissima		1	Moree(14)
Poaceae	Leptochloa digitata	Umbrella Canegrass	114	WLA(81), MMVS(5), Moree(1), NWB(26), Namoi(1)
Poaceae	Leptochloa decipiens			NWB(1)
Poaceae	Leptochloa ciliolata			WLA(1), NWB(1), BBSpil2(1)
Poaceae	Iseilema vaginiflorum	Red Flinders Grass	22	WLA(1), Moree(21)
Poaceae	lseilema membranaceum	Small Flinders Grass		WLA(12), Moree(9)
Poaceae	Homopholis proluta			WLA(13), NWB(5), Wombeira(6)
Poaceae	Heteropogon contortus	Bunch Speargrass		WLA
Poaceae	Eulalia aurea	Silky Browntop		WLA(100), Moree(5)
Poaceae	Eriochloa pseudoacrotricha	Early Spring Grass		2 WLA(1008), NWB(2), Namoi(2)
Poaceae	Eriochloa procera	Spring Grass		2 WLA(1), Namoi(1)
Poaceae	Eriochloa crebra	Cup Grass		WLA(1005), MMVS(1), Moree(92), Wombeira(1)
Poaceae	Eriochloa australiensis			I WLA
Poaceae	Echinochloa inundata	Marsh Millet		3 WLA(2), Moree(1)
Poaceae	Eriachne mucronata	Mountain Wanderrie Grass	4	4 WLA(2), NWB(2)

Family	Scientific Name		No. Records	Dataset
Poaceae	Eriachne helmsii	Woollybutt Wanderrie Grass	1	WLA
Poaceae	Eriachne aristidea	Threeawn Wanderrie Grass	3	WLA(2), NWB(1)
Poaceae	Eragrostis tenellula	Delicate Lovegrass	2	WLA(1), NWB(1)
Poaceae	Eragrostis sororia			BBSPil(1), BBSpil2(1)
Poaceae	Eragrostis setifolia	Neverfail	126	WLA(39), MMVS(7), Moree(42), NWB(9), WFS(4), Wombeira(25)
Poaceae	Eragrostis parviflora	Weeping Lovegrass	231	WLA(205), MMVS(19), Moree(6), NLNRVS(1)
Poaceae	Eragrostis molybdea		33	WLA(1), Moree(31), NWB(1)
Poaceae	Eragrostis microcarpa		1	WLA
Poaceae	Eragrostis megalosperma		10	WLA(5), NWB(5)
Poaceae	Eragrostis leptostachya	Paddock Lovegrass	1	BBSSF&NR(1)
Poaceae	Eragrostis leptocarpa	Drooping Lovegrass	2	WLA(1), Wombeira(1)
Poaceae	Eragrostis Ianiflora			NLNRVS(6)
Poaceae	Eragrostis lacunaria	Purple Lovegrass		WLA(7), BBSPil(5), BBSSF(1), MMVS(4), Moree(1), NLNRVS(12), NWB(7), BBSpil2(1), WFS(3)
Poaceae	Eragrostis kennedyae	Small-flowered Lovegrass	6	WLA(1), MMVS(5)
Poaceae	Eragrostis falcata	Sickle Lovegrass	9	WLA(5), MMVS(1), NWB(3)
Poaceae	Eragrostis eriopoda	Woollybutt	15	WLA(1), Moree(14)
Poaceae	Eragrostis elongata	Clustered Lovegrass	5	WLA(2), MMVS(1), NWB(1), Namoi(1)
Poaceae	Eragrostis dielsii	Mallee Lovegrass	17	WLA(16), NLNRVS(1)
Poaceae	Eragrostis brownii	Brown's Lovegrass	7	WLA(2), BBSSF(1), NWB(2), WFS(
Poaceae	Eragrostis australasica	Canegrass	5	WLA
Poaceae	Enteropogon acicularis		1462	WLA(1237), BBSPil(5), Moree(81), NLNRVS(1), NWB(136), Namoi(2)
Poaceae	Enneapogon nigricans	Niggerheads	3	WLA(1), MMVS(1), NWB(1)
Poaceae	Enneapogon intermedius			WLA
Poaceae	Enneapogon gracilis	Slender Nineawn	1005	WLA(1000), Moree(5)
Poaceae	Enneapogon cylindricus	Jointed Nineawn	3	WLA
Poaceae	Enneapogon avenaceus	Bottle Washers	39	WLA
Poaceae	Elytrophorus spicatus	Spikegrass	2	WLA
Poaceae	Elymus scaber		19	WLA(12), Moree(6), NWB(1)
Poaceae	Echinochloa colona	Awnless Barnyard Grass	42	WLA(4), MMVS(7), Moree(30), NWB(1)
Poaceae	Diplachne parviflora	Small-flowered Beetle Grass	1001	WLA(1000), BBSPil(1)
Poaceae	Diplachne muelleri		4	WLA(2), NWB(2)
Poaceae	Diplachne fusca			WLA(5), MMVS(1), Moree(3), NWB(2)
Poaceae	Digitaria divaricatissima	Umbrella Grass	44	WLA(5), Moree(36), NWB(3)
Poaceae	Digitaria diffusa		1	BBSPil(4), BBSSF(1)
Poaceae	Digitaria brownii	Cotton Panic Grass		WLA(101), BBSPil(2), BBSSF(1), NWB(1), WFS(1)
Poaceae	Digitaria breviglumis			Moree(2), BBSpil2(1), WFS(1)
Poaceae	Digitaria ammophila			Moree(6), NLNRVS(1), WFS(1)
Poaceae	Dichelachne micrantha	Shorthair Plumegrass		WLA(1), NWB(1)
Poaceae	Dichanthium sericeum subsp. sericeum	Queensland Bluegrass		WLA(3), Moree(58), NWB(3)
Poaceae	Dichanthium sericeum	Queensland Bluegrass	20	WLA(10), NWB(3), Namoi(3), WFS

Family	Scientific Name		No. Records	Dataset	
Poaceae	Dactyloctenium radulans	Button Grass	1155	WLA(1108), MMVS(15), Moree(24), NWB(3), Namoi(2), WFS(3)	
Poaceae	Cynodon dactylon	Common Couch		WLA(1046), Brigfauna(1), MMVS(55 Moree(4), NLNRVS(2), NWB(22), Namoi(2), Wombeira(3)	
Poaceae	Cymbopogon refractus	Barbed Wire Grass	4	WLA(2), NWB(2)	
Poaceae	Cymbopogon obtectus	Silky Heads	5	WLA(3), NWB(2)	
Poaceae	Chloris ventricosa	Tall Chloris	1000	WLA	
oaceae	Chloris truncata	Windmill Grass	2347	WLA(2170), BBSPil(4), MMVS(45), Moree(67), NLNRVS(6), NWB(38), Namoi(1), WFS(6), Wombeira(10)	
Poaceae	Chloris divaricata var divaricata	Slender Chloris	88	WLA(6), MMVS(80), NWB(2)	
Poaceae	Bromus arenarius		1	NWB(1)	
Poaceae	Brachyachne convergens	Common Native Couch	1000	WLA	
Poaceae	Bothriochloa macra	Red Grass	1003	WLA(1001), Moree(1), Namoi(1)	
Poaceae	Bothriochloa ewartiana	Desert Bluegrass	22	WLA	
Poaceae	Bothriochloa decipiens	Red Grass	9	WLA(3), Moree(3), NWB(3)	
Poaceae	Bothriochloa bladhii subsp bladhii	Forest Bluegrass		WLA(2), Namoi(2)	
Poaceae	Austrostipa verticillata			WLA(32), BBSPil(3), Moree(2), NWB(11), BBSpil2(1)	
Poaceae	Austrostipa setacea	Corkscrew Grass		WLA(2), NWB(2), BBSpil2(1)	
Poaceae	Austrostipa scabra subsp scabra			WLA(11), BBSPil(7), BBSSF(1), NWB(11), BBSpil2(1)	
Poaceae	Austrostipa scabra subsp falcata		1	NWB(2)	
Poaceae	Austrostipa scabra	Speargrass	282	2 WLA(197), BBSSF&NR(1), MMVS(13), Moree(6), NLNRVS(13, NWB(50), Namoi(1), Wombeira(1)	
Poaceae	Austrostipa ramosissima	Stout Bamboo Grass		WLA(5), NWB(3)	
Poaceae	Austrostipa nodosa			WLA	
Poaceae	Austrostipa nitida			WLA	
Poaceae	Austrostipa elegantissima	Feather Speargrass		WLA	
Poaceae	Austrostipa drummondii			WLA	
Poaceae	Austrostipa aristiglumis	Plains Grass		WLA(5), Moree(4), NWB(3), Namoi(	
Poaceae	Austrodanthonia setacea			WLA(4), Moree(1)	
Poaceae	Austrodanthonia richardsonii	Wallaby Grass		Moree(1)	
Poaceae	Austrodanthonia pilosa	Smooth-flowered Wallaby Grass		BBSpil2(1)	
Poaceae	Austrodanthonia fulva			2 WLA(1), NWB(1)	
Poaceae	Austrodanthonia eriantha			WLA(1), BBSSF&NR(1)	
Poaceae	Austrodanthonia caespitosa	Ringed Wallaby Grass		WLA(2), MMVS(5)	
Poaceae	Austrodanthonia bipartita	Wallaby Grass	1132	2 WLA(1112), Moree(4), NWB(13), BBSpil2(1), Namoi(2)	
Poaceae	Astrebla squarrosa			3 Moree(3)	
Poaceae	Astrebla pectinata	Barley Mitchell Grass		WLA(5), MMVS(1), Moree(43), WFS(1), Wombeira(4)	
Poaceae	Astrebla lappacea	Curly Mitchell Grass		5 WLA(1209), Moree(7), NWB(4), WFS(5) 3 Moree(31), WFS(2)	
Poaceae	Astrebla elymoides			5 WLA(2), NWB(2), BBSpil2(1)	
Poaceae	Aristida ramosa var speciosa				
Poaceae	Aristida ramosa var scaberula			5 WLA(2), BBSPil(2), NWB(1) 1 BBSpil2(1)	
Deserve					
Poaceae	Aristida ramosa var ramosa				
Poaceae Poaceae Poaceae	Aristida ramosa Aristida ramosa Aristida psammophila		10	9 WLA(105), NWB(4)	

Family	Scientific Name	Common Name	No. Records	Dataset
Poaceae	Aristida obscura		2	WLA(1), NWB(1)
Poaceae	Aristida muricata		7	WLA(2), BBSPil(2), MMVS(1), NWB(2)
Poaceae	Aristida longicollis		1	WLA
Poaceae	Aristida leptopoda	White Speargrass	1021	WLA(1002), Moree(19)
Poaceae	Aristida leichhardtiana		1	Moree(1)
Poaceae	Aristida latifolia		1	Moree(1)
Poaceae	Aristida jerichoensis var subspinulifera		4	WLA(1), NLNRVS(2), BBSpil2(1)
Poaceae	Aristida jerichoensis var jerichoensis		8	WLA(4), NWB(4)
Poaceae	Aristida jerichoensis	Jericho Wiregrass	8	WLA(3), BBSPil(2), BBSSF&NR(1) BBSSF(1), NWB(1)
Poaceae	Aristida holathera var holathera	Erect Kerosene Grass	2	WLA
Poaceae	Aristida contorta	Bunched Kerosene Grass	2	WLA
Poaceae	Aristida caput-medusae		1	BBSPil(1)
Poaceae	Aristida calycina		1014	WLA(1007), NWB(7)
Poaceae	Ancistrachne uncinulata	Hooked-hairy Panic Grass	26	WLA(25), BBSPil(1)
Poaceae	Amphipogon caricinus var caricinus		1	NLNRVS(1)
Poaceae	Amphipogon caricinus	Long Greybeard Grass	2	WLA
Poaceae	Agrostis avenacea var avenacea		160	WLA(69), MMVS(15), Moree(18), NWB(13), WFS(3), Wombeira(42)
Poaceae	Agrostis aemula var aemula		24	NLNRVS(24)
Poaceae	Agrostis aemula	Blowngrass	2	WLA

Key

WLA	Atlas of NSW Wildlife
RBG	Royal Botanic Gardens, Sydney
BBSPil	Brigalow Belt South Study - Pilliga State Forest
BBSSF	Forestry survey of the Pillga forests
Moree	Moree Plains Grasslands survey of Moree Plains Shire and Walgett Shire east of the Barwon River
NWB	Northern Wheatbelt Vegetation Survey
Wombeira	Wombeira Landsystem Vegetation Survey
NH	National Herbarium, Canberra
NLNRVS	Narran Lake Nature Reserve Vegetation Survey.
MMVS	Macquarie Marshes Vegetation Survey
WFS	Walgett fauna survey sites
BrigOut	Brigalow Outlier (NE of Bourke) Vegetation Survey
Brigfauna	Fauna sites for the Brigalow second survey, related to the Brigalow dataset from 1991.
BBSPil2	Pilliga State Forest Survey - part of Brigalow Belt South Bioregional Assessment
BBSSF&NR	Brigalow Belt South Study - State Forest and Nature Reserves of the Dubbo region.
Namoi	Vegetation survey of riparian zones within the Namoi River catchment, north-west New South Wales

## Appendix D: Exotic Flora Recorded Within the DRP

Family	Scientific Name	Common Name	No Records	Dataset
Ranunculaceae	Ranunculus muricatus	Sharp Buttercup	1.7.7.0	WLA(1), NWB(1)
Ranunculaceae	Ranunculus sceleratus	Celery Buttercup		WLA
Papaveraceae	Argemone ochroleuca subsp. ochroleuca	Mexican Poppy	22	WLA (15), Moree(2), NWB(5)
Papaveraceae	Papaver aculeatum		1	NWB(1)
Fumariaceae	Fumaria densiflora	Narrow-leaved Fumitory	2	WLA
Fumariaceae	Fumaria indica	Fumitory	4	WLA (2), NWB(2)
Phytolaccaceae	Phytolacca octandra	Inkweed	2	WLA(1), NWB(1)
Portulacáceae	Calandrinia menziesii		1	WLA
Aizoaceae	Psilocaulon tenue	Wiry Noon-flower	1	WLA
Cactaceae	Eriocereus martinii	Moonlight Cactus	200	WLA
Cactaceae	Opuntia aurantiaca	Tiger Pear	121	WLA(111), NWB(9), BBSpil2(1)
Cactaceae	Opuntia stricta	Prickly Pear	a second s	WLA(33), BBSSF(1), Moree(4), NLNRVS(1), NWB(27), WFS(3)
Cactaceae	Opuntia stricta var stricta	Common Prickly Pear	7	WLA(2), BBSPil(4), BBSpil2(1)
Chenopodiaceae	Chenopodium album	Fat Hen	4	WLA (2), NWB(1), Namoi(1)
Chenopodiaceae	Chenopodium murale	Nettle-leaf Goosefoot	13	WLA (2), MMVS(11)
Amaranthaceae	Alternanthera pungens	Khaki Weed		WLA (23), MMVS(2), Moree(4), Namoi(1)
Amaranthaceae	Amaranthus viridis	Green Amaranth	1	WLA (1), Namoi(1)
Amaranthaceae	Gomphrena celosioides	Gomphrena Weed	13	WLA(12), Namoi(1)
Caryophyllaceae	Moenchia erecta	Erect Chickweed	1	WLA
Caryophyllaceae	Polycarpon tetraphyllum	Four-leaved Allseed	1	WLA
Caryophyllaceae	Silene gallica	Catchfly	3	WLA
Caryophyllaceae	Spergula arvensis		2	NLNRVS(2)
Caryophyllaceae	Spergularia marina		1	Moree(1)
Caryophyllaceae	Spergularia rubra	Sandspurry	19	WLA(8), MMVS(10), NLNRVS(1)
Caryophyllaceae	Stellaria media	Common Chickweed		WLA(3), MMVS(1), NWB(3)
Caryophyllaceae	Vaccaria hispanica	Cow Soapwort		MMVS(1)
Polygonaceae	Acetosa vesicaria	Bladder Dock		WLA
Polygonaceae	Acetosella vulgaris	Sorrel, Sheep Sorrel	8	WLA (4), NWB(2), Wombeira(2)
Polygonaceae	Emex australis	Spiny Emex		WLA(14), Moree(1), NWB(6), WFS(2), Wombeira(2)
Polygonaceae	Persicaria orientalis		15	MMVS(15)
Polygonaceae	Polygonum arenastrum	Wireweed	6	WLA(1), Moree(5)
Polygonaceae	Polygonum aviculare	Wireweed	40	WLA(12), Brigfauna(1), MMVS(24), NWB(2), Wombeira(1)
Polygonaceae	Polygonum patulum		1	Moree(1)
Polygonaceae	Rumex crispus	Curled Dock	5	WLA(2), Moree(3)
Malvaceae	Abutilon theophrasti		4	WLA (1), MMVS (2), Namoi (1)
Malvaceae	Malva neglecta		4	Moree(4)
Malvaceae	Malva sylvestris		1	MMVS(1)
Malvaceae	Malva parviflora	Small-flowered Mallow	140	WLA(41), MMVS(86), NWB(12), Namoi(1)
Malvaceae	Malva verticillata			Moree(1)
Malvaceae	Malvastrum americanum	Spiked Malvastrum		WLA(67), MMVS(71), Moree(65), NWB(10), Namoi(2), WFS(11)
Malvaceae	Modiola caroliniana	Red-flowered Mallow	12	2 WLA(5), Moree(3), NWB(4)

Family	Scientific Name	Common Name	No Records	Dataset
Malvaceae	Pavonia hastata		a contract of the second s	WLA(7), NWB(7)
Malvaceae	Sida rhombifolia	Paddy's Lucerne		WLA(27), MMVS(15), NWB(5), Namoi(2)
Moraceae	Maclura pomifera	Osage Orange	2	WLA(1), Namoi(1)
Jrticaceae	Urtica urens	Small Nettle	11	WLA(5), MMVS(3), NWB(3)
Euphorbiaceae	Chamaesyce prostrata	Red Caustic Weed	3	WLA (2), NWB(1)
Euphorbiaceae	Euphorbia peplus	Petty Spurge	1	WLA
Euphorbiaceae	Ricinus communis	Castor Oil Plant	14	WLA(12), NWB(1), Namoi(1)
Cucurbitaceae	Citrullus colocynthis		9	MMVS(3), Moree(6)
Cucurbitaceae	Citrullus lanatus var lanatus	Wild Melon, Camel Melon,Bitter	12	WLA (9), Namoi(2), WFS(1)
Cucurbitaceae	Cucumis myriocarpus subsp leptodermis	Paddy Melon		WLA (15), MMVS(45), Moree(39), WFS(2)
Cucurbitaceae	Cucumis zeyheri		3	Moree
Salicaceae	Salix babylonica	Weeping Willow		WLA(7), NWB(3), Namoi(1)
Brassicaceae	Alyssum linifolium	Flax-leaf Alyssum		WLA
Brassicaceae	Brassica juncea	Indian Mustard		WLA (1), Wombeira(1)
Brassicaceae	Brassica rapa subsp. sylvestris	Turnip		WLA
Brassicaceae	Brassica tournefortii	Mediterranean Turnip	25	WLA (20), MMVS(4), Wombeira(1
Brassicaceae	Capsella bursa-pastoris	Shepherd's Purse	11	WLA (3), MMVS(6), Moree(2)
Brassicaceae	Carrichtera annua	Ward's Weed	62	WLA
Brassicaceae	Coronopus didymus		1	Moree(1)
Brassicaceae	Diplotaxis muralis	Wall Rocket	2	WLA
Brassicaceae	Hirschfeldia incana	Buchan Weed	12	WLA(1), Moree(11)
Brassicaceae	Lepidium africanum		4	WLA(3), NWB(1)
Brassicaceae	Lepidium bonariense		16	WLA(12), Moree(2), NLNRVS(1), NWB(1)
Brassicaceae	Raphanus raphanistrum	Wild Radish	2	WLA
Brassicaceae	Rapistrum rugosum	Turnip Weed		WLA(77), MMVS(15), Moree(86), NWB(61)
Brassicaceae	Rorippa palustris	Yellow Cress		WLA(6), MMVS(1)
Brassicaceae	Sinapis alba	White Mustard		WLA
Brassicaceae	Sinapis arvensis			Moree(8), WFS(4)
Brassicaceae	Sisymbrium irio	London Rocket		WLA(15), MMVS(5), Moree(4), NWB(8)
Brassicaceae	Sisymbrium officinale	Hedge Mustard		WLA(2), NWB(1)
Primulaceae	Anagallis arvensis	Scarlet/Blue Pimpernel		WLA (16), MMVS(1), NWB(4)
Onagraceae	Oenothera mollissima			NLNRVS(6)
Onagraceae	Oenothera indecora subsp. bonariensis			MMVS(3)
Onagraceae	Oenothera rosea			Moree(2)
Onagraceae	Ludwigia peploides subsp. montevidensis	Water Primrose	1078	8 WLA(1024), MMVS(46), NLNRVS(1), NWB(6), Namoi(1)
Anacardiaceae	Schinus areira	Pepper Tree		3 WLA(6), NWB(1), Namoi(1)
Meliaceae	Melia azedarach	White Cedar		5 WLA(3), NWB(1), Namoi(1)
Fabaceae (Caesalpinioideae)	Senna occidentalis			3 WLA(1), Namoi(2)
Fabaceae (Mimosoideae)	Acacia farnesiana	Mimosa Bush		WLA(137), Moree(34), NWB(34), Namoi(1)
Fabaceae (Faboideae)	Lotus uliginosus	Birds-foot Trefoil		
Fabaceae (Faboideae)	Medicago arabica	Spotted Burr Medic	18	5 WLA(7), Moree(1), NWB(7)

Family	Scientific Name	Common Name	No Records	Dataset	
Fabaceae (Faboideae)	abaceae Medicago laciniata Cut-leaved Medic		114	WLA(18), MMVS(77), Moree(13), NWB(4), Wombeira(2)	
Fabaceae (Faboideae)	Medicago minima	Woolly Burr Medic		WLA(27), MMVS(12), Moree(12), NWB(2), WFS(7)	
Fabaceae (Faboideae)	Medicago polymorpha	Burr Medic	353	WLA(124), MMVS(69), Moree(53) NWB(105), Namoi(1), Wombeira(1)	
Fabaceae (Faboideae)	Medicago praecox	Small-leaved Burr Medic		WLA(2), NWB(2)	
Fabaceae (Faboideae)	Medicago sativa	Lucerne	1	WLA	
Fabaceae (Faboideae)	Medicago truncatula	Barrel Medic		WLA(3), Moree(5), NWB(1), WFS(1)	
Fabaceae (Faboideae)	Melilotus indicus	Hexham Scent		WLA	
Fabaceae (Faboideae)	Vicia monantha subsp. monantha	Square-stemmed Vetch		WLA	
Fabaceae (Faboideae)	Vicia sativa subsp. angustifolia	Narrow-leaved Vetch		WLA	
Zygophyllaceae	Tribulus terrestris	Catshead	225	WLA (122), MMVS(54), Moree(30), NWB(16), Namoi(1), WFS(2)	
Oxalidaceae	Oxalis corniculata	Creeping Oxalis		WLA(138), MMVS(94), WFS(3), Wombeira(6)	
Oxalidaceae	Oxalis pes-caprae	Soursob	1	WLA	
Geraniaceae	Erodium malacoides		6	MMVS(6)	
Apiaceae	Ammi majus	Bishop's Weed	2	WLA (2), Namoi(2)	
Apiaceae	Ammi visnaga		1	MMVS(1)	
Apiaceae	Apium graveolens	Celery	2	WLA (1), NWB(1)	
Apiaceae	Cyclospermum leptophyllum	Slender Celery	23	WLA (21), Moree(1), NWB(1)	
Apiaceae	Foeniculum vulgare	Fennel	8	WLA (4), NWB(4)	
Asteraceae	Arctotheca calendula	Capeweed	6	WLA	
Asteraceae	Aster subulatus	Wild Aster		WLA (104), MMVS(54), Moree(1) NWB(1), Namoi(1)	
Asteraceae	Bidens pilosa	Cobbler's Pegs	8	WLA (3), Moree(1), NWB(2), Namoi(1), WFS(1)	
Asteraceae	Bidens subalternans	Greater Beggar's Ticks	2	WLA (1), Namoi(1)	
Asteraceae	Calendula arvensis			Moree(4)	
Asteraceae	Carduus tenuiflorus	Winged Slender Thistle		WLA	
Asteraceae	Carthamus lanatus	Saffron Thistle	1017	WLA (1004), MMVS(9), Moree(4)	
Asteraceae	Carthamus tinctorius		4	Moree(4)	
Asteraceae	Centaurea melitensis	Maltese Cockspur		WLA (1075), MMVS(31), Moree(22), NWB(2), Wombeira(3	
Asteraceae	Centaurea solstitialis	St Barnabys Thistle		WLA (2), NLNRVS(3), NWB(2)	
Asteraceae	Centaurea spp.			WFS(2)	
Asteraceae	Chondrilla juncea	Skeleton Weed		WLA (2), BBSPil(6), Moree(2)	
Asteraceae	Chrysanthemoides monilifera	Bitou Bush		WLA	
Asteraceae	Cirsium vulgare	Spear Thistle		WLA (49), BBSPil(2), MMVS(46), Moree(12), NWB(2)	
Asteraceae	Conyza albida	Tall Fleabane		WLA (2), MMVS(21), NLNRVS(6) NWB(2)	
Asteraceae	Conyza bonariensis	Flaxleaf Fleabane		WLA (41), BBSPil(5), MMVS(5), Moree(54), NWB(3), BBSpil2(1), Namoi(3)	
Asteraceae	Cotula coronopifolia	Water Buttons		WLA (1), MMVS(3)	
Asteraceae	Dittrichia graveolens	Stinkwort	15	5 WLA	
Asteraceae	Hedypnois rhagadioloides subsp.	Cretan Weed	25	WLA(18), Moree(6), NWB(1)	

Family	Scientific Name	Common Name	No Records	Dataset	
	cretica				
Asteraceae	Helianthus annuus	Common Sunflower	1	WLA	
Asteraceae	Hypochaeris glabra	Smooth Catsear	28	WLA(2), BBSPil(3), MMVS(3), Moree(2), NLNRVS(18)	
Asteraceae	Hypochaeris radicata	Catsear	40	WLA(20), MMVS(14), Moree(1), NWB(5)	
Asteraceae	Lactuca saligna	Willow-leaved Lettuce	8	WLA(1), MMVS(1), Moree(5), Namoi(1)	
Asteraceae	Lactuca serriola	Prickly Lettuce	31	WLA(18), MMVS(4), Moree(1), NLNRVS(2), NWB(4), Wombeira(2)	
Asteraceae	Leontodon taraxacoides subsp. taraxacoides	Lesser Hawkbit	1	MMVS(1)	
Asteraceae	Onopordum acanthium subsp. acanthium	Scotch Thistle	21	WLA (10), MMVS(4), NWB(7)	
Asteraceae	Picris hieracioides		1	MMVS(1)	
Asteraceae	Silybum marianum	Variegated Thistle	36	WLA(19), MMVS(6), Moree(7), NWB(3), Wombeira(1)	
Asteraceae	Sonchus asper subsp. glaucescens	Prickly Sowthistle		WLA (18), Wombeira(1)	
Asteraceae				WLA(70), BBSPil(6), BBSSF&NR(1), MMVS(41), Moree(50), NLNRVS(4), NWB(30 Wombeira(15)	
Asteraceae	Taraxacum officinale	Dandelion	21	WLA(11), NWB(8), Wombeira(2)	
Asteraceae	Urospermum picroides	False Hawkbit	1	WLA	
Asteraceae	Verbesina encelioides subsp. encelioides	Crownbeard		WLA(8), MMVS(1), NLNRVS(6), NWB(6)	
Asteraceae	Xanthium occidentale	Noogoora Burr, Cockle 113 Burr		WLA(50), MMVS(40), Moree(13), NWB(7), Namoi(3)	
Asteraceae	Xanthium orientale	Californian Burr	the second second second second	WLA (4), MMVS(1)	
Asteraceae	Xanthium spinosum	Bathurst Burr		WLA(36), MMVS(77), Moree(39) NLNRVS(2), NWB(3), Namoi(1), WFS(1)	
Solanaceae	Cestrum parqui	Green Cestrum	1	WLA	
Solanaceae	Datura ferox	Fierce Thornapple	10	WLA (6), Moree(3), Namoi(1)	
Solanaceae	Datura inoxia	Downy Thornapple		WLA	
Solanaceae	Lycium ferocissimum	African Boxthorn	112	2 WLA(65), MMVS(7), Moree(4), NWB(34), Namoi(2)	
Solanaceae	Nicotiana glauca	Tree Tobacco	14	WLA(13), MMVS(1)	
Solanaceae	Physalis ixocarpa	Ground Cherry	12	2 WLA(8), MMVS(1), Namoi(3)	
Solanaceae	Solanum nigrum	Black-berry Nightshade	62	2 WLA(29), BBSPil(2), MMVS(22), Moree(5), NWB(3), Namoi(1)	
Solanaceae	Solanum pseudocapsicum	Madeira Winter Cherry	4	1 WLA(2), NWB(2)	
Solanaceae	Solanum rostratum	Pincushion Nightshade	3	3 WLA(2), NWB(1)	
Convolvulaceae	Convolvulus arvensis			5 Moree(14), WFS(1)	
Convolvulaceae	Cuscuta campestris	Golden Dodder		7 WLA (1006), Namoi(1)	
Boraginaceae	Amsinckia calycina			1 WLA	
Boraginaceae	Amsinckia intermedia	Common Fiddleneck		I WLA	
Boraginaceae	Buglossoides arvensis	Sheepweed		I WLA	
Boraginaceae	Echium plantagineum	Patterson's Curse		0 WLA (1025), BBSPil(1), MMVS(12), NWB(2)	
Boraginaceae	Heliotropium amplexicaule	Blue Heliotrope		WLA	
Boraginaceae	Heliotropium curassavicum	Smooth Heliotrope		2 WLA	
Boraginaceae	Heliotropium europaeum	Common Heliotrope		3 WLA	
Boraginaceae	Heliotropium supinum	Prostrate Heliotrope	19	9 WLA(9), MMVS(8), NWB(2)	

Family	Scientific Name	Common Name	No Records	Dataset	
Rubiaceae				WLA (2), (2), NWB(2)	
Gentianaceae	Centaurium tenuiflorum			WLA (10), Wombeira(10)	
Asclepiadaceae	Gomphocarpus fruticosus	Narrow-leaved Cotton Bush	2	WLA(1), Namoi(1)	
Scrophulariaceae	Verbascum virgatum	Twiggy Mullein	10	WLA (3), MMVS(4), NWB(3)	
Scrophulariaceae	Veronica peregrina	Wandering Speedwell	1	WLA	
Plantaginaceae	Plantago lanceolata	Lamb's Tongues	5	WLA(2), Moree(1), Wombeira(2)	
Martyniaceae	Ibicella lutea	Yellow-flowered Devil's Claw	6	WLA(1), Moree(4), NWB(1)	
Verbenaceae	Phyla nodiflora	Carpet Weed	10013	WLA	
Verbenaceae	Phyla nodiflora var nodiflora	Lippia		MMVS(44), Moree(12), NLNRVS(3), NWB(8), Namoi(1)	
Verbenaceae	Verbena aristigera		109	WLA(101), Moree(7), NWB(1)	
Verbenaceae	Verbena bonariensis	Purpletop		WLA(2), MMVS(1), Moree(1), Namoi(1)	
Verbenaceae	Verbena hispida		2	Moree(2)	
Verbenaceae	Verbena officinalis	Common Verbena	349	WLA(142), MMVS(43), Moree(94) NLNRVS(2), NWB(29), Wombeira(39)	
Verbenaceae	Verbena rigida	Veined Verbena	4	WLA(1), BBSPil(1), NWB(1), Namoi(1)	
Verbenaceae	Verbena supina	Trailing Verbena		WLA	
Callitrichaceae	Callitriche stagnalis	Common Starwort	1	WLA	
Lamiaceae	Lamium amplexicaule	Dead Nettle	4	WLA(1), MMVS(2), NWB(1)	
Lamiaceae	Marrubium vulgare	Horehound		WLA(27), MMVS(6), Moree(1), NWB(16), Namoi(1)	
Lamiaceae	Salvia reflexa	Mintweed		WLA(3), Moree(7), Namoi(1)	
Lamiaceae	Salvia verbenaca	Wild Sage	6	WLA(3), MMVS(1), Moree(1), NWB(1)	
Lamiaceae	Stachys arvensis	Stagger Weed		WLA(1), MMVS(4), NWB(1)	
Asphodelaceae	Asphodelus fistulosus	Onion Weed		WLA	
Cyperaceae	Cyperus aggregatus		2 WLA (1), NWB(1		
Cyperaceae	Cyperus eragrostis			BBSSF&NR(1), NLNRVS(1)	
Cyperaceae	Cyperus involucratus			WLA	
Cyperaceae	Cyperus rotundus	Nutgrass		WLA (1), Namoi(1)	
Poaceae	Aira cupaniana			BBSSF&NR(1), NLNRVS(4)	
Poaceae	Alopecurus geniculatus	Marsh Foxtail		WLA	
Poaceae	Alopecurus pratensis	Meadow Foxtail		WLA (1), NWB(1)	
Poaceae	Arundo donax	Giant Reed		WLA	
Poaceae	Avena fatua	Wild Oats		WLA (1), MMVS(1), Moree(4), NWB(1)	
Poaceae	Avena ludoviciana	Ludo Wild Oats		WLA	
Poaceae	Avena sativa			Moree(1)	
Poaceae	Bromus catharticus	Prairie Grass		WLA (7), Moree(2), NWB(3), Namoi(1)	
Poaceae	Bromus diandrus	Great Brome		WLA	
Poaceae	Bromus racemosus			Moree(1)	
Poaceae	Bromus rubens	Red Brome		WLA	
Poaceae	Cenchrus ciliaris	Buffel Grass		WLA (23), Moree(6), NLNRVS(1) NWB(3), WFS(2)	
Poaceae	Cenchrus echinatus	Mossman River Grass	1	3 WLA (2), Namoi(1)	
Poaceae	Cenchrus incertus			2 WFS(2)	
Poaceae	Chloris gayana	Rhodes Grass	208	WLA (205), NWB(1), Namoi(2)	

Family	Scientific Name	Common Name	No Records	Dataset	
Poaceae	Chloris virgata	Feathertop Rhodes Grass		WLA (2), Moree(8)	
Poaceae	Cynodon incompletus		5	MMVS(5)	
Poaceae	Echinochloa crusgalli	Barnyard Grass	110	WLA (106), NWB(1), Namoi(3)	
Poaceae	Ehrharta longiflora	Annual Veldtgrass	1	WLA	
Poaceae	Eleusine indica	Crowsfoot Grass	2	WLA (1), NWB(1)	
Poaceae	Eleusine tristachya	Goose Grass	1	WLA	
Poaceae	Eragrostis cilianensis	Stinkgrass	52	WLA (7), MMVS(19), Moree(23), NWB(2), Namoi(1)	
Poaceae	Eragrostis curvula		23	Moree(23)	
Poaceae	Eragrostis pilosa		2	MMVS(1), Moree(1)	
Poaceae	Festuca pratensis		1	NLNRVS(1)	
Poaceae	Holcus lanatus	Yorkshire Fog	1	WFS(1)	
Poaceae	Hordeum glaucum	Northern Barley Grass	1	WLA	
Poaceae	Hordeum leporinum	Barley Grass	198	WLA(148), MMVS(13), Moree(18), NWB(16), WFS(1), Wombeira(2)	
Poaceae	Lamarckia aurea	Goldentop	5	WLA	
Poaceae	Lolium Ioliaceum	Stiff Ryegrass	5	WLA	
Poaceae	Lolium rigidum		1	Moree(1)	
Poaceae	Panicum capillare	Witchgrass	2	WLA(1), Wombeira(1)	
Poaceae	Panicum coloratum	Coolah Grass	2	WLA(1), Wombeira(1)	
Poaceae	Panicum coloratum var makarikariense		2	Moree(2)	
Poaceae	Panicum gilvum		1	Namoi(1)	
Poaceae	Panicum miliaceum		1	MMVS(1)	
Poaceae	Parapholis incurva	Coast Barb Grass	1	WLA	
Poaceae	Paspalum dilatatum	Paspalum	8	WLA(4), MMVS(2), Moree(1), NWB(1)	
Poaceae	Pennisetum villosum	Feathertop	1	WLA	
Poaceae	Phalaris aquatica	Phalaris	The second second second	WLA	
Poaceae	Phalaris paradoxa	Paradoxa Grass	119	WLA(109), Moree(5), NWB(3), Wombeira(2)	
Poaceae	Piptatherum miliacea	Rice Millet		WLA	
Poaceae	Poa annua	Winter Grass		WLA(2), MMVS(9)	
Poaceae	Poa pratensis	Kentucky Bluegrass	-	2 WLA(1), WFS(1)	
Poaceae	Polypogon monspeliensis	Annual Beardgrass		5 WLA(3), Wombeira(2)	
Poaceae	Rostraria cristata	Annual Cat's Tail		WLA	
Poaceae	Rostraria pumila	Roughtail		3 WLA	
Poaceae	Schismus barbatus	Arabian Grass		WLA	
Poaceae	Sorghum halepense	Johnson Grass		2 WLA(1), Namoi(1)	
Poaceae	Sporobolus indicus			3 Moree(3)	
Poaceae	Urochloa panicoides	Urochloa Grass		WLA(54), Moree(25), Namoi(2)	
Poaceae	Vulpia bromoides	Squirrel Tail Fesque		2 WLA(1), NWB(1)	
Poaceae	Vulpia muralis	Rat'sTail Fescue		2 WLA	
Poaceae	Vulpia myuros forma megalura	Rat'sTail Fescue		1 WLA	

l

Key WLA BBSPil BBSSF

Atlas of NSW Wildlife Brigalow Belt South Study - Pilliga State Forest Forestry survey of the Pilliga forests

Moree Moree Plains Grasslands survey of Moree Plains Shire and Walgett Shire east of the Barwon River NWB Northern Wheatbelt Vegetation Survey Wombeira Wombeira Landsystem Vegetation Survey NLNRVS Narran Lake Nature Reserve Vegetation Survey. MMVS Macquarie Marshes Vegetation Survey WFS Walgett fauna survey sites BrigOut Brigalow Outlier (NE of Bourke) Vegetation Survey Brigfauna Fauna sites for the Brigalow second survey, related to the Brigalow dataset from 1991. BBSPil2 Pilliga State Forest Survey - part of Brigalow Belt South Bioregional Assessment BBSSF&NR Brigalow Belt South Study - State Forest and Nature Reserves of the Dubbo region. Namoi Vegetation survey of riparian zones within the Namoi River catchment, north-west New South Wales

## APPENDIX E: Fauna other than those of Conservation Significance recorded within the DRP

I

I

Common Name	Scientific Name	No Records	Dataset
	Crinia deserticola		WLA
Plains Froglet	Crinia parinsignifera		AM (7), WLA (19), CSIRO (4), MD (52), Gwy (6)
Common Eastern Froglet	Crinia signifera		AM (31), WLA (63), Bor (15), MD (4)
Sloane's Toadlet	Crinia sloanei		AM (2), Cul (1)
	Cyclorana cultripes		AM (2), WLA (1)
	Cyclorana novaehollandiae		WLA
Water-holding Frog	Cyclorana platycephala		AM (14), WLA (37), CSIRO (3)
indicit fielding frog	Cyclorana verrucosa		AM (2), WLA (18)
Eastern Banjo Frog	Limnodynastes dumerilii		AM (1), WLA (1)
Long-thumbed Frog	Limnodynastes fletcheri		AM (91), WLA (160), CSIRO (2), MD (61), Nara, Gwy (6948)
Giant Banjo Frog	Limnodynastes interioris	1	WLA
Ornate Burrowing Frog	Limnodynastes interioris		AM (18), WLA (67), Boo
Salmon-striped Frog	Limnodynastes salmini		AM (34), WLA (96), CSIRO (9), Cul (1), Lum, Nara, Gwy (461)
Spotted Grass Frog	Limnodynastes tasmaniensis	2,954	AM (149), WLA (273), CSIRO (9), Bor (10), Boo, Cu (2), Lum, Tra (16), MD (189), Nara, Gwy (2306)
Striped Burrowing Frog	Litoria alboguttata	233	AM (12), WLA (211), CSIRO (2), Gwy (8)
Green Tree Frog	Litoria caerulea		AM (84), WLA (272), CSIRO (4), Cul (1), MD (8), Gwy (26)
	Litoria latopalmata	148	AM (12), WLA (81), CSIRO (1), Gwy (54)
Peron's Tree Frog	Litoria peronii		AM (60), WLA (447), CSIRO (4), Cul (1), Lum, Nara Gwy (14)
Desert Tree Frog	Litoria rubella	355	AM (79), WLA (267), CSIRO (7), Cul (1), Lum, Tra (1), Gwy (1)
Common Spadefoot Toad	Neobatrachus sudelli	40	AM (8), WLA (29), CSIRO (1), MD (1), Gwy (1)
Crucifix Frog	Notaden bennettii	317	AM (23), WLA (278), CSIRO (5), Bor (9), Boo, Gwy (2)
Bibron's Toadlet	Pseudophryne bibronii		Nara
	Uperoleia capitulata	22	AM (8), Bor (14)
	Uperoleia rugosa	66	AM (31), WLA (29), CSIRO (6)
Jacky Lizard	Amphibolurus muricatus		AM (1), WLA (6)
Nobbi	Amphibolurus nobbi	26	AM (7), WLA (10), CSIRO (9)
Southern Rainbow Skink	Carlia tetradactyla		CSIRO
Marbled Gecko	Christinus marmoratus	34	WLA (21), MD (13)
Carnaby's Wall Skink	Cryptoblepharus carnabyi		AM (112), WLA (131), CSIRO (10), Cul (12), Nar (1 Tra (4), MD (3), Gwy (27)
	Cryptoblepharus plagiocephalus	1	CSIRO
Central Netted Dragon	Ctenophorus nuchalis	1	WLA
Painted Dragon	Ctenophorus pictus	16	AM (2), WLA (14)
	Ctenotus allotropis		AM (5), WLA (7), CSIRO (5), Nar (1)
	Ctenotus leonhardii		AM (1), WLA (2)
	Ctenotus regius		AM (28), WLA (32), MD (1)
Striped Skink	Ctenotus robustus		AM (16), WLA (21), CSIRO (1), Lum, Tra (1)
	Ctenotus schomburgkii		WLA
Olive Legless Lizard	Delma inornata		AM (15), WLA (14), CSIRO (1), Cul (1)
	Delma tincta		AM (2), WLA (1)
Yellow-faced Whip Snake	Demansia psammophis		AM (17), WLA (3)
De Vis' Banded Snake	Denisonia devisi		AM (48), WLA (61), CSIRO (10), Cul (1), Gwy (3)
Spiny-tailed Gecko	Diplodactylus ciliaris		AM (3), WLA (5)
Eastern Spiny-tailed Gecko	Diplodactylus intermedius		AM (5), WLA (9), CSIRO (2)
	Diplodactylus steindachneri		AM (3), WLA (26), Nar (1), MD (3)
Tesselated Gecko	Diplodactylus tessellatus		AM (36), WLA (85), CSIRO (6), Cul (22), MD (3), Gwy (1)
Stone Gecko	Diplodactylus vittatus	30	AM (3), WLA (27)
Soft-tailed Gecko	Diplodactylus williamsi		AM (6), WLA (10), CSIRO (2)

Common Name	Scientific Name	No Records	Dataset
	Drysdalia rhodogaster	and the second	AM
Free Skink	Egernia striolata	275	AM (49), WLA (138), CSIRO (23), Cul (5), Nar (17), MD (10), Gwy (33)
Saw-shelled Tortoise	Elseya latisternum	1	WLA
Narrow-banded Sand Swimmer	Eremiascincus fasciolatus	5	AM (1), WLA (4)
Broad-banded Sand Swimmer	Eremiascincus richardsonii		AM (3), WLA (8), MD (3)
Barred-side Skink	Eulamprus tenuis		WLA
Red-naped Snake	Furina diadema		AM (17), WLA (21), CSIRO (1), Gwy (1)
- y	Furina ornata		AM
	Gehyra dubia		AM (25), WLA (79), Cul (1), Gwy (27)
Tree Dtella	Gehyra variegata		AM (163), WLA (116), CSIRO (28), Cul (12), Lum, Nar (11), Tra (1), MD (23), Gwy (5)
Grey Snake	Hemiaspis damelii		AM (30), WLA (39), CSIRO (12), Gwy (7)
Bynoe's Gecko	Heteronotia binoei		AM (92), WLA (167), CSIRO (6), Cul (21), Nar (1), MD (2), Gwy (59)
Grass Skink	Lampropholis delicata		WLA
	Lerista aericeps		CSIRO
	Lerista labialis		AM
	Lerista muelleri		AM (48), WLA (32), CSIRO (7), Bor (1), Cul (7)
	Lerista punctatovittata		AM (53), WLA (22), CSIRO (7), Gwy (2)
Burton's Legless Lizard	Lialis burtonis		AM (15), WLA (19), CSIRO (1), Gwy (1)
Gilbert's Dragon	Lophognathus gilberti		AM (38), WLA (20), CSIRO (5), Cul (3), Nar (1), Gw (10)
Beaded Gecko	Lucasium damaeum	79	AM (26), WLA (48), MD (5)
Grey's Skink	Menetia greyii		AM (40), WLA (36), CSIRO (9), Cul (10), Nar (1), Tra (4), MD (9)
Carpet or Diamond Python	Morelia spilota		AM (5), WLA (6)
Boulenger's Skink	Morethia adelaidensis Morethia boulengeri		7 AM (3), WLA (4) 3 AM (262), WLA (132), CSIRO (17), Bor(1), Cul (14)
			Nar (2), Tra (9), MD (36), Gwy (35)
Smooth Knob-tailed Gecko			AM (6), WLA (4)
Marbled Velvet Gecko	Oedura marmorata		AM (29), WLA (11), CSIRO (1), Cul (2), Nar (1)
Eastern Water Dragon Bearded Dragon	Physignathus lesueurii Pogona barbata		AM (36), WLA (81), CSIRO (3), Boo, Cul (2), Lum, Gwy (5)
Central Bearded Dragon	Pogona vitticeps	25	5 AM (5), WLA (17), MD (3)
Mulga Snake	Pseudechis australis		4 AM (19), WLA (13), CSIRO (5), MD (7)
Eastern Brown Snake	Pseudonaja textilis		AM (100), WLA (54), CSIRO (5), MD (1), Gwy (1)
Common Scaly-foot	Pygopus lepidopodus		4 AM (2), WLA (2)
Hooded Scaly-foot	Pygopus nigriceps	67	7 AM (32), WLA (33), CSIRO (2)
	Ramphotyphlops bituberculatus	20	6 AM (10), WLA (14), CSIRO (2)
	Ramphotyphlops ligatus		6 AM (5), WLA (1)
	Ramphotyphlops wiedii	24	4 AM (12), WLA (12)
Beaked Gecko	Rhynchoedura ornata		4 AM (6), WLA (27), Lum, Nar (1)
Coral Snake	Simoselaps australis		4 AM (6), WLA (6), CSIRO (2)
	Suta spectabilis dwyeri		1 AM (14), WLA (13), CSIRO (3), Gwy (1)
Curl Snake	Suta suta		8 AM (57), WLA (19), CSIRO (7), Cul (3), MD (1), Gw (1)
Eastern Blue-tongued Lizard	Tiliqua scincoides		4 AM (44), WLA (84), Boo, Lum, Gwy (6)
Shingleback	Trachydosaurus rugosus		3 AM (31), WLA (88), CSIRO (3), Lum, MD (10), Gwy (1)
Lined Earless Dragon	Tympanocryptis lineata		7 AM (10), WLA (23), CSIRO (2), Cul (1), Nar (1)
z	Tympanocryptis tetraporophora		4 WLA (1), CSIRO (3)
Thick-tailed Gecko	Underwoodisaurus milii	1	1 AM (5), WLA (6)
Gould's Goanna	Varanus gouldii		3 AM (13), WLA (53), CSIRO (1), Cul (1), Lum, Gwy
			(5)

I

ł

Common Name	Scientific Name	No Records	Dataset
	Varanus tristis	20	AM (12), WLA (6), CSIRO (1), Nar (1)
Lace Monitor	Varanus varius		AM (8), WLA (183), CSIRO (4), Bor(1), Boo, Cul (8) MD (8), Gwy (11)
Spiny-cheeked Honeyeater	Acanthagenys rufogularis	532	BA (314), AM (16), WLA (174), Cul (10), Nar (17), MD (1), Gwy (1)
Inland Thornbill	Acanthiza apicalis	104	BA (44), ABBBS (1), WLA (32), Cul (2), Lum, MD (25)
Yellow-rumped Thornbill	Acanthiza chrysorrhoa		BA (479), AM (4), ABBBS (11), WLA (164), CSIRO (2), Cul (1), Nar (1), MD (29)
Yellow Thornbill	Acanthiza nana	279	BA (178), ABBBS (2), WLA (86), Bor, Cul (10), Nar (3)
Brown Thornbill	Acanthiza pusilla	10	WLA
Buff-rumped Thornbill	Acanthiza reguloides		BA (7), WLA (10), Gwy (3)
Chestnut-rumped Thornbill	Acanthiza uropygialis	391	BA (208), AM (9), ABBBS (3), WLA (141), CSIRO (1), Cul (8), Lum, MD (21)
Collared Sparrowhawk	Accipiter cirrhocephalus	63	BA (48), WLA (13), Cul (2)
Brown Goshawk	Accipiter fasciatus		BA (85), WLA (18), Tra (1), MD (1)
Grey Goshawk	Accipiter novaehollandiae		BA (1), AM (1), WLA (2)
Clamorous Reed-Warbler	Acrocephalus stentoreus		BA (178), AM (5), ABBBS (1), WLA (112), MD (17), Gwy (1)
Australian Owlet-nightjar	Aegotheles cristatus	232	BA (68), AM (5), WLA (122), Cul (24), Lum, Gwy (13)
Azure Kingfisher	Alcedo azurea	7	BA (3), AM (2), WLA (2)
Australian King-Parrot	Alisterus scapularis	1	BA
Chestnut Teal	Anas castanea	63	BA (22), AM (17), WLA (22), MD (2)
Grey Teal	Anas gracilis		BA (548), AM (14), ABBBS (2), WLA (286688), Cul (3), Lum, Narw (1361), Tra (7), MD (487)
Australasian Shoveler	Anas rhynchotis	6,212	BA (84), AM (3), WLA (6052), Lum, Narw (68), MD (5)
Pacific Black Duck	Anas superciliosa	60,194	BA (589), AM (13), WLA (59432), Lum, Narw (85), Tra (25), MD (50)
Darter	Anhinga melanogaster	5,119	BA (228), AM (2), ABBBS (6), WLA (4757), Lum, Narw (118), Tra (4), MD (4)
Red Wattlebird	Anthochaera carunculata	12	BA (2), WLA (6), Bor, MD (4)
Richard's Pipit	Anthus novaeseelandiae		BA (461), AM (5), ABBBS (1), WLA (139), Cul (2), Lum, Nar (1), Tra, MD (7)
Southern Whiteface	Aphelocephala leucopsis		BA (150), AM (12), WLA (99), Cul (3), MD (40)
Red-winged Parrot	Aprosmictus erythropterus		BA (269), AM (9), WLA (272), Bor, Cul (29), Lum, Nar (10), MD (7), Gwy (2)
Wedge-tailed Eagle	Aquila audax		BA (340), AM (13), WLA (171), Mid, Cul(7), Lum, Nar (3), Tra, Gwy (2)
Intermediate Egret	Ardea intermedia		BA (76), AM (2), ABBBS (4), WLA (25492), Narw (6), Tra, Gwy (1)
White-necked Heron	Ardea pacifica		BA (657), AM (6), WLA (1641), Boo, Cul (6), Lum, Narw (15), Tra, MD (36), Gwy (3)
Black-faced Woodswallow	Artamus cinereus		BA (542), AM (30), WLA (128), CSIRO (1), Cul (15 MD (12)
Dusky Woodswallow White-breasted Woodswallow	Artamus cyanopterus Artamus leucorhynchus		BA (119), WLA (48), Boo, Cul (6), MD (7) BA (285), AM (12), WLA (178), Boo, Cul (60), Lum, Nar (2), MD (36), Gwy (1)
Little Woodswallow	Artamus minor	112	BA (28), WLA (74), Cul (4), Nar (6)
Masked Woodswallow	Artamus personatus		BA (116), AM (11), WLA (191), Cul (6), MD (1)
White-browed Woodswallow	Artamus superciliosus	1,166	BA (313), AM (16), WLA (743), Cul (89), Lum, Nar (4), MD (1)
Pacific Baza	Aviceda subcristata		BA (4), AM (1), WLA (1)
Hardhead	Aythya australis		BA (193), AM (2), WLA (17196), Lum, Narw (91), MD (45)
Mallee Ringneck	Barnardius zonarius barnardi		BA (493), AM (24), ABBBS (3), WLA (324), Mid, C (45), Lum, Nar (15), Tra (9), MD (41), Gwy (2)
Musk Duck	Biziura lobata		BA (106), AM (2), WLA (1421)
Sulphur-crested Cockatoo	Cacatua galerita		BA (239), AM (5), ABBBS (2), WLA (204), Mid, Bor Boo, Cul (2), Tra, MD (85), Gwy (1)

Common Name	Scientific Name	No Records	Dataset
Galah	Cacatua roseicapilla	3,058	BA (1160), AM (15), ABBBS (3), WLA (1341), CSIRO (2), Mid, Bor, Boo, Cul (69), Lum, Nar (16), Tra (>261), MD (188), Gwy (3)
Little Corella	Cacatua sanguinea	391	BA (95), WLA (215), CSIRO (8), MD (73)
Fan-tailed Cuckoo	Cacomantis flabelliformis		BA (35), WLA (12)
Brush Cuckoo	Cacomantis variolosus		BA (1), WLA (1)
Yellow-tailed Black- Cockatoo	Calyptorhynchus funereus		ВА
Black Honeyeater	Certhionyx niger	16	BA (5), WLA (11)
Inland Dotterel	Charadrius australis		AM (1), WLA (1), CSIRO (2)
Double-banded Plover	Charadrius bicinctus		WLA
Red-capped Plover	Charadrius ruficapillus		BA (6), WLA (442), Narw (154), MD (1)
Australian Wood Duck	Chenonetta jubata		BA (637), AM (10), ABBBS (3), WLA (26922), Boo, Cul (27), Lum, Narw (581), Tra (90), MD (248), Gwy (1)
White-backed Swallow	Cheramoeca leucosternus	90	BA (67), WLA (21), Nar (1), MD (1)
Spotted Bowerbird	Chlamydera maculata		BA (204), AM (37), ABBBS (6), WLA (49), Nar (3), Gwy (1)
Whiskered Tern	Chlidonias hybridus	4.971	BA (69), AM (3), WLA (4407), Lum, Narw (492)
Horsfield's Bronze-Cuckoo	Chrysococcyx basalis		BA (141), AM (2), ABBBS (2), WLA (36), Cul (1), Nar (2), MD (12), Gwy (1)
Shining Bronze-Cuckoo	Chrysococcyx lucidus	22	BA (7), WLA (8), MD (7)
Black-eared Cuckoo	Chrysococcyx osculans		BA (16), AM (1), WLA (8), MD (1)
Brown Songlark	Cinclorhamphus cruralis		BA (161), AM (3), WLA (48), MD (2)
Rufous Songlark	Cinclorhamphus mathewsi		BA (278), AM (15), ABBBS (1), WLA (69), CSIRO (1), MD (3)
Swamp Harrier	Circus approximans	130	BA (95), WLA (35)
Spotted Harrier	Circus assimilis		BA (104), WLA (17), Tra, MD (1)
Golden-headed Cisticola	Cisticola exilis		BA (51), ABBBS (3), WLA (16)
Banded Stilt	Cladorhynchus leucocephalus		2 BA (1), WLA (1)
White-browed Treecreeper	Climacteris affinis		BA (5), AM (1), WLA (10), Cul (4)
Brown Treecreeper	Climacteris picumnus		BA (479), AM (33), ABBBS (1), WLA (234), CSIRO (1), Boo, Cul (51), Nar (8), MD (57), Gwy (1)
Grey Shrike-thrush	Colluricincla harmonica	802	2 BA (444), AM (4), WLA (189), CSIRO (1), Boo, Cul (40), Lum, Nar (17), MD (105), Gwy (2)
Ground Cuckoo-shrike	Coracina maxima	181	BA (129), AM (2), WLA (50)
Black-faced Cuckoo-shrike		1,032	BA (743), AM (5), WLA (193), Bor, Boo, Cul (22), Nar (16), Tra, MD (49), Gwy (4)
White-bellied Cuckoo- shrike	Coracina papuensis	167	BA (84), AM (1), WLA (58), Cul (10), Nar (5), MD (9)
Cicadabird	Coracina tenuirostris	2	2 WLA
White-winged Chough	Corcorax melanorhamphos	1,296	BA (581), AM (28), WLA (544), Bor, Boo, Cul (12), Lum, Nar (1), Tra (52), MD (77), Gwy (1)
White-throated Treecreeper	Cormobates leucophaeus	13	BA (4), AM (4), ABBBS (3), WLA (2)
Little Crow	Corvus bennetti		BA (101), WLA (184), CSIRO (4), Cul (2), MD (8)
Australian Raven	Corvus coronoides	1,664	BA (732), AM (12), WLA (378), CSIRO (1), Bor, Cul (44), Lum, Nar (9), Tra (1), MD (193), Gwy (5)
Little Raven	Corvus mellori	1,272	2 BA (92), WLA (1112), CSIRO (3), Mid, Cul (4), Tra (>61)
Torresian Crow	Corvus orru	9	9 BA (1), AM (3), WLA (5)
King Quail	Coturnix chinensis		I WLA
Stubble Quail	Coturnix pectoralis	95	5 BA (56), AM (16), WLA (23)
Pied Butcherbird	Cracticus nigrogularis		BA (1012), AM (25), ABBBS (1), WLA (231), CSIRO (2), Mid, Bor, Cul (26), Lum, Nar (14), Tra (7), MD (15), Gwy (2)
Grey Butcherbird	Cracticus torquatus	698	BBA (484), AM (6), ABBBS (2), WLA (145), Bor, Cul (16), Nar (5), Tra, MD (31), Gwy (2)
Pallid Cuckoo	Cuculus pallidus	275	2 BA (209), AM (4), WLA (55), MD (4)
Black Swan	Cygnus atratus		1 BA (298), AM (2), ABBBS (2), WLA (24331), Lum, Narw (355), Tra, MD (43)
Laughing Kookaburra	Dacelo novaeguineae	91	7 BA (650), AM (14), ABBBS (1), WLA (189), Mid, Bor,

ł

1

Common Name	Scientific Name	No Records	Dataset
			Boo, Cul (11), Lum, Nar (2), Tra (1), MD (45), Gwy (4)
Varied Sittella	Daphoenositta chrysoptera	37	BA (10), AM (1), WLA (24), CSIRO (3)
Wandering Whistling-Duck	Dendrocygna arcuata		BA (1), AM (2), WLA (39)
Plumed Whistling-Duck	Dendrocygna arcuata Dendrocygna eytoni		BA (76), AM (4), WLA (29719), Lum, Tra (15)
Mistletoebird	Dicaeum hirundinaceum	23,014	BA (379), AM (4), WLA (29719), Eufli, Ha (13) BA (379), AM (7), WLA (99), CSIRO (1), Mid, Cul
			(22), Nar (9), MD (18), Gwy (3)
Spangled Drongo	Dicrurus bracteatus		WLA
Emu	Dromaius novaehollandiae	3,257	BA (597), AM (14), WLA (2583), Mid, Bor, Cul (53) Lum, MD (5), Gwy (5)
Little Egret	Egretta garzetta	1.550	BA (79), WLA (1470), CSIRO (1)
White-faced Heron	Egretta novaehollandiae		BA (790), AM (6), WLA (3363), Cul (7), Lum, Narw (159), Tra (1), MD (36), Gwy (2)
Black-shouldered Kite	Elanus axillaris	211	BA (254), AM (4), WLA (48), Mid, Tra, MD (5)
Black-fronted Dotterel	Elseyornis melanops		BA (345), AM (14), ABBBS (6), WLA (2011), Boo,
Blue-faced Honeyeater	Entomyzon cyanotis	461	Cul (9), Lum, Narw (19), MD (32) BA (337), AM (7), WLA (103), Cul (5), Tra (3), MD
Eastern Yellow Robin			(3), Gwy (3) BA (40), AM (3), ABBBS (3), WLA (22), Bor, Lum,
	Eopsaltria australis		Nar (2)
White-fronted Chat	Epthianura albifrons	250	BA (99), AM (8), WLA (140), Lum, Nar (3)
Orange Chat	Epthianura aurifrons	56	WLA
Crimson Chat	Epthianura tricolor	170	BA (63), AM (7), WLA (100)
Red-kneed Dotterel	Erythogonys cinctus	2,881	BA (111), AM (6), WLA (2606), CSIRO (1), Narw (142), MD (15)
Spotted Nightjar	Eurostopodus argus	24	BA (14), WLA (10), Lum
Dollarbird	Eurystomus orientalis		BA (107), ABBBS (1), WLA (15)
Brown Falcon	Falco berigora		BA (412), AM (4), ABBBS (1), WLA (119), CSIRO (2), Bor, Cul (1), Lum, Nar (1), Tra, MD (2)
Nankeen Kestrel	Falco cenchroides	1,180	BA (944), AM (19), ABBBS (1), WLA (179), CSIRC (1), Cul (26), Nar (6), Tra (1), MD (2), Gwy (1)
Australian Hobby	Falco longipennis	210	BA (157), WLA (50), Bor, Cul (1), Nar (1), Tra, Gw (1)
Peregrine Falcon	Falco peregrinus	51	BA (27), AM (1), ABBBS (1), WLA (18), CSIRO (2) Tra (1), MD (1)
Black Falcon	Falco subniger	76	BA (52), WLA (24)
Eurasian Coot	Fulica atra	95,389	BA (243), AM (6), ABBBS (1), WLA (94757), Lum,
Duelos Meerben	Collinula topohroso	014	Narw (341), Tra (1), MD (40) BA (143), AM (1), WLA (762), MD (8)
Dusky Moorhen Black-tailed Native-hen	Gallinula tenebrosa Gallinula ventralis		BA (132), AM (4), WLA (5761), Lum, Narw (1733),
			Tra (3), MD (86)
Buff-banded Rail	Gallirallus philippensis		BA (1), AM (3), WLA (12)
Diamond Dove	Geopelia cuneata		BA (66), AM (7), WLA (62), Lum, MD (15)
Bar-shouldered Dove	Geopelia humeralis	184	BA (104), AM (1), WLA (72), Nar (6), Gwy (1)
Peaceful Dove	Geopelia striata	823	BA (472), AM (12), WLA (284), Bor, Boo, Cul (11) Nar (4), MD (39), Gwy (1)
Western Gerygone	Gerygone fusca	201	BA (111), AM (3), ABBBS (2), WLA (34), Bor, Boo Cul (1), Lum, MD (50)
White-throated Gerygone	Gerygone olivacea	20	BA (7), WLA (10), Mid, Boo, Gwy (3)
Little Lorikeet	Glossopsitta pusilla		2 BA
Magpie-lark	Grallina cyanoleuca		BA (1266), AM (14), ABBBS (7), WLA (674), CSIF (1), Bor, Cul (53), Lum, Nar (10), Tra (14), MD (17 Gwy (4)
Australian Magpie	Gymnorhina tibicen	1,862	2 BA (1172), AM (9), ABBBS (3), WLA (436), CSIR( (2), Mid, Bor, Boo, Cul (83), Lum, Nar (20), Tra (3 MD (99), Gwy (3)
Whistling Kite	Haliastur sphenurus	731	BA (471), AM (8), ABBBS (1), WLA (217), CSIRO (2), Cul (7), Lum, Nar (4), MD (25)
Little Eagle	Hieraaetus morphnoides	200	DBA (132), WLA (45), Bor, Boo, Nar (1), MD (21), Gwy (1)
Black-winged Stilt	Himantopus himantopus	11,038	5 BA (188), AM (4), WLA (10189), Lum, Narw (649) Tra (5)

I

I

I

I

Common Name	Scientific Name	No Records	Dataset
Fairy Martin	Hirundo ariel	and the second s	BA (322), WLA (428), CSIRO (1), Cul (2), MD (55)
Welcome Swallow	Hirundo neoxena		BA (678), AM (6), ABBBS (1), WLA (1037), Cul (30) Lum, Nar (3), Tra (>30), MD (49), Gwy (1)
Tree Martin	Hirundo nigricans	849	BA (452), AM (2), WLA (310), Cul (18), Nar (5), MD (61), Gwy (1)
Chestnut-rumped Heathwren	Hylacola pyrrhopygia	2	BA
White-winged Triller	Lalage sueurii	343	BA (223), AM (23), WLA (91), Bor, Lum, MD (6)
Silver Gull	Larus novaehollandiae		BA (158), AM (1), ABBBS (1), WLA (3585), Narw (21), MD (6)
Franklin's Gull	Larus pipixcan	1	WLA
Yellow-faced Honeyeater	Lichenostomus chrysops	11	BA (5), AM (2), ABBBS (3), WLA (1)
Fuscous Honeyeater	Lichenostomus fuscus		BA (1), AM (1), Gwy (1)
White-eared Honeyeater	Lichenostomus leucotis		BA (2)
Yellow-plumed Honeyeater	Lichenostomus ornatus		BA (4), AM (1), WLA (15)
White-plumed Honeyeater	Lichenostomus penicillatus	2,528	BA (760), AM (40), ABBBS (10), WLA (1017), Mid, Bor, Cul (220), Lum, Nar (25), Tra (21), MD (435)
Grey-fronted Honeyeater	Lichenostomus plumulus	5	BA (1), AM (3), MD (1)
Singing Honeyeater	Lichenostomus virescens		BA (202), AM (6), WLA (63), Boo, Cul (2), Nar (2), MD (1)
Brown Honeyeater	Lichmera indistincta	19	BA (6), WLA (7), Boo, MD (6)
Chestnut-breasted Mannikin	Lonchura castaneothorax		WLA
Pink-eared Duck	Malacorhynchus membranaceus	40,321	BA (104), AM (4), WLA (38863), Lum, Narw (1325), MD (25)
Superb Fairy-wren	Malurus cyaneus	487	BA (143), AM (4), ABBBS (20), WLA (139), MD (179), Gwy (2)
Variegated Fairy-wren	Malurus lamberti	509	BA (223), ABBBS (1), WLA (129), Mid, Cul (8), Nar (11), MD (137)
White-winged Fairy-wren	Malurus leucopterus	495	BA (311), AM (11), ABBBS (60), WLA (106), Cul (1) Nar (6), MD (16)
Splendid Fairy-wren	Malurus splendens	49	BA (9), AM (1), WLA (35), Nar (4)
Yellow-throated Miner	Manorina flavigula	1,673	BA (861), AM (30), ABBBS (8), WLA (631), CSIRO (5), Cul (111), Nar (7), MD (20)
Noisy Miner	Manorina melanocephala	1,190	BA (442), AM (5), ABBBS (57), WLA (314), Mid, Bo Boo, Lum, Tra (>179), MD (187), Gwy (6)
Little Grassbird	Megalurus gramineus	134	BA (86), AM (7), ABBBS (2), WLA (39)
Tawny Grassbird	Megalurus timoriensis	5	5 BA
Brown-headed Honeyeater	Melithreptus brevirostris	122	2 BA (32), AM (1), ABBBS (3), WLA (31), Lum, MD (55)
White-naped Honeyeater	Melithreptus lunatus	3	WLA (1), Boo, Tra (1), Gwy (1)
Budgerigar	Melopsittacus undulatus		BA (81), AM (10), WLA (2040), CSIRO (1), Cul (4), Nar (2), MD (8)
Rainbow Bee-eater	Merops ornatus	555	5 BA (197), AM (54), WLA (295), Boo, Cul (1), Lum, MD (7), Gwy (1)
Jacky Winter	Microeca fascinans	756	BA (439), AM (9), ABBBS (3), WLA (194), CSIRO (2), Mid, Bor, Boo, Cul (46), Lum, Nar (16), MD (46 Gwy (1)
Black Kite	Milvus migrans	573	BA (326), AM (2), ABBBS (7), WLA (195), Tra, MD (42), Gwy (1)
Singing Bushlark	Mirafra javanica	173	BA (111), AM (5), WLA (54), CSIRO (2), Cul (1)
Satin Flycatcher	Myiagra cyanoleuca		5BA (2), WLA (3)
Restless Flycatcher	Myiagra inquieta		7 BA (418), AM (11), WLA (106), Cul (14), Nar (6), M (2)
Leaden Flycatcher	Myiagra rubecula	1.	1 BA (3), WLA (7), MD (1)
Plum-headed Finch	Neochmia modesta		5 BA (47), WLA (398)
Red-browed Finch	Neochmia temporalis		7 BA (1), AM (3), ABBBS (2), WLA (1)
Blue-winged Parrot	Neophema chrysostoma		5 BA (3), WLA (2)
Green Pygmy-Goose	Nettapus pulchellus		2WLA
Southern Boobook	Ninox novaeseelandiae		2 BA (76), ABBBS (3), WLA (38), CSIRO (1), Bor, Cu (2), Lum, MD (2), Gwy (1)

l

Common Name	Scientific Name	No Records	Dataset
Blue Bonnet	Northiella haematogaster		BA (679), AM (33), WLA (389), CSIRO (16), Cul (5), Lum, Nar (1), Tra (18), MD (39), Gwy (3)
Nankeen Night Heron	Nycticorax caledonicus	19,573	BA (142), AM (5), ABBBS (2), WLA (19409), Cul (2) Narw (10), MD (2), Gwy (1)
Cockatiel	Nymphicus hollandicus	1,420	BA (717), AM (16), WLA (660), CSIRO (2), Cul (13) Lum, Nar (9), Tra (21), Gwy (3)
Crested Pigeon	Ocyphaps lophotes	1,783	BA (1009), AM (42), ABBBS (3), WLA (507), Mid, Bor, Boo, Cul (66), Lum, Nar (12), Tra (58), MD (80) Gwy (6)
Crested Bellbird	Oreoica gutturalis	311	BA (168), AM (2), WLA (105), Cul (20), Lum, Nar (3), MD (13)
Rufous Whistler	Pachycephala rufiventris	510	BA (337), AM (1), ABBBS (2), WLA (134), Mid, Cul (8), Lum, Nar (3), Tra (1), MD (22), Gwy (2)
Spotted Pardalote	Pardalotus punctatus	36	BA (27), WLA (9)
Yellow-rumped Pardalote	Pardalotus punctatus xanthopygus		BA
Striated Pardalote	Pardalotus striatus	650	BA (474), AM (3), ABBBS (3), WLA (120), CSIRO (1), Bor, Cul (5), Nar (7), MD (37)
Australian Pelican	Pelecanus conspicillatus	50,481	BA (385), AM (4), ABBBS (6), WLA (45620), Boo, Cul (1), Lum, Narw (4230), Tra (1), MD (234)
Red-capped Robin	Petroica goodenovii	418	BA (223), AM (9), ABBBS (4), WLA (120), Boo, Cul (3), Lum, Nar (6), MD (53)
Scarlet Robin	Petroica multicolor	3	BA (2), WLA (1)
Flame Robin	Petroica phoenicea	4	BA (1), AM (3)
Great Cormorant	Phalacrocorax carbo		BA (315), ABBBS (103), WLA (2346), CSIRO (2), Cul (1), Narw (310), MD (249)
Little Pied Cormorant	Phalacrocorax melanoleucos		BA (340), AM (5), WLA (14819), Narw (3), Tra (2), MD (16)
Little Black Cormorant	Phalacrocorax sulcirostris		BA (313), AM (3), ABBBS (1), WLA (14135), Narw (28), Tra (21), MD (159)
Pied Cormorant	Phalacrocorax varius		BA (121), ABBBS (82), WLA (1095), Lum, Narw (781), MD (28)
Common Bronzewing	Phaps chalcoptera		BA (121), ABBBS (2), WLA (109), Cul (12), Lum, Nar (4), MD (13), Gwy (1)
Little Friarbird	Philemon citreogularis		BA (375), AM (9), WLA (227), CSIRO (1), Mid, Bor Cul (17), Lum, Nar (15), Tra (3), MD (126)
White-fronted Honeyeater	Phylidonyris albifrons		BA (9), WLA (8)
Yellow-billed Spoonbill	Platalea flavipes		BA (502), AM (4), ABBBS (2) WLA (9431), Lum, Narw (267), Tra (6), MD (28), Gwy (2)
Royal Spoonbill	Platalea regia		BA (164), AM (1), ABBBS (3), WLA (10948), Lum, Narw (124), Tra (3), MD (3)
Pale-headed Rosella	Platycercus adscitus		BA (72), AM (2), WLA (99), Mid, Bor, Cul (4), Lum, Nar (1), Gwy (3)
Crimson Rosella	Platycercus elegans		BA (1), WLA (1)
Yellow Rosella	Platycercus elegans flaveolus		BA (24), WLA (12)
Eastern Rosella	Platycercus eximius		BA (60), AM (4), ABBBS (2), WLA (19), CSIRO (2) Tra (19), Gwy (2)
Striped Honeyeater	Plectorhyncha lanceolata		BA (288), AM (13), ABBBS (2), WLA (91), Bor, Cul (5), Lum, Nar (5)
Tawny Frogmouth	Podargus strigoides		BA (150), AM (4), WLA (48), Boo, Cul (12), Lum, Tra, MD (1), Gwy (8)
Great Crested Grebe	Podiceps cristatus		BA (56), AM (2), WLA (469)
Hoary-headed Grebe	Poliocephalus poliocephalus		BA (122), AM (1), WLA (9881), Narw (51), Tra, MD (9)
Chestnut-crowned Babbler	Pomatostomus ruficeps		BA (120), AM (9), WLA (52), MD (18)
White-browed Babbler	Pomatostomus superciliosus		BA (69), AM (1), WLA (552), Mid, Cul (3), Lum, ME (11)
Purple Swamphen	Porphyrio porphyrio		BA (126), AM (1), WLA (8740), Narw (2), Tra (1), MD (1)
Australian Spotted Crake	Porzana fluminea	16	BA (4), AM (6), WLA (5), Narw (1)
Baillon's Crake	Porzana pusilla		BA (3), AM (7), WLA (8)
Spotless Crake	Porzana tabuensis		I BA (5), WLA (6)

I

I

Common Name	Scientific Name	No Records	Dataset
Red-rumped Parrot	Psephotus haematonotus		BA (720), AM (15), ABBBS (4), WLA (559), CSIRO (1), Mid, Bor, Boo, Cul (114), Nar (1), Tra (28), MD (267), Gwy (3)
Mulga Parrot	Psephotus varius	179	BA (61), AM (10), WLA (83), Cul (7), Lum, Nar (2), MD (16)
Chirruping Wedgebill	Psophodes cristatus	84	BA (41), AM (1), WLA (39), MD (3)
Red-necked Avocet	Recurvirostra novaehollandiae		BA (16), AM (1), WLA (13321), Lum, Narw (411), MD (5)
Grey Fantail	Rhipidura fuliginosa	301	BA (199), ABBBS (13), WLA (77), CSIRO (3), Bor, Cul (3), Lum, Nar (1), Tra (4), Gwy (1)
Willie Wagtail	Rhipidura leucophrys	1,758	BA (1059), AM (13), ABBBS (3), WLA (444), Bor, Boo, Cul (56), Lum, Nar (23), Tra (7), MD (148), Gwy (5)
Rufous Fantail	Rhipidura rufifrons	2	BA (1), WLA (1)
Channel-billed Cuckoo	Scythrops novaehollandiae		BA (2), WLA (1)
White-browed Scrubwren	Sericornis frontalis		ABBBS
Weebill	Smicrornis brevirostris	630	BA (337), AM (10), ABBBS (1), WLA (121), CSIRO (5), Cul (19), Nar (1), MD (134), Gwy (2)
Gull-billed Tern	Sterna nilotica	1,549	BA (22), WLA (1527)
Australian Pratincole	Stiltia isabella	66	BA (37), AM (2), WLA (29)
Pied Currawong	Strepera graculina	27	BA (23), AM (1), WLA (3)
Apostlebird	Struthidea cinerea	1,932	BA (724), AM (48), ABBBS (23), WLA (1004), CSIRO (1), Mid, Bor, Cul (11), Lum, Tra (69), MD (47), Gwy (5)
Australasian Grebe	Tachybaptus novaehollandiae	3,912	BA (258), AM (6), WLA (3541), Lum, Narw (99), Tra (8)
Australian Shelduck	Tadorna tadornoides		BA (51), ABBBS (1), WLA (1272), MD (23)
Double-barred Finch	Taeniopygia bichenovii		BA (242), AM (9), ABBBS (8), WLA (211), Bor, Gwy (2)
Zebra Finch	Taeniopygia guttata		BA (320), AM (12), ABBBS (12), WLA (305), Nar (1), Tra, Gwy (1)
Australian White Ibis	Threskiornis molucca		BA (385), AM (6), WLA (580284), CSIRO (4), Cul (1), Lum, Narw (48), Tra, MD (78), Gwy (1)
Straw-necked Ibis	Threskiornis spinicollis	862,349	BA (512), AM (5), ABBBS (6), WLA (861628), CSIRO (12), Lum, Narw (177), Tra, MD (8), Gwy (1)
Forest Kingfisher	Todiramphus macleayii	1	WLA
Red-backed Kingfisher	Todiramphus pyrrhopygia		BA (92), AM (10), WLA (15), MD (7)
Sacred Kingfisher	Todiramphus sanctus		BA (322), AM (7), ABBBS (2), WLA (107), CSIRO (3), Boo, Cul (9), Lum, MD (8), Gwy (3)
Scaly-breasted Lorikeet	Trichoglossus chlorolepidotus		5 WLA
Rainbow Lorikeet	Trichoglossus haematodus		BA (2), WLA (2)
Painted Button-quail	Turnix varia		BA (1), AM (1), WLA (1)
Little Button-quail	Turnix velox	36	BA (13), AM (2), WLA (21)
Barn Owl Masked Lapwing	Tyto alba Vanellus miles		BA (38), AM (2), WLA (24), CSIRO (1), Tra, Gwy (5) BA (562), AM (7), WLA (4262), Mid, Lum, Narw
Banded Lapwing	Vanellus tricolor	880	(284), Tra (14), MD (48), Gwy (1) BA (226), AM (6), WLA (628), Cul (1), Lum, Narw
0:1	7	-	(14), MD (5)
Silvereye Gould's Wattled Bat	Zosterops lateralis Chalinolobus gouldii		BA (30), ABBBS (10), WLA (30), Mid, MD (1) AM (88), WLA (48), Cul (4), Nar (4), MD (58), Gwy
Water Rat	Hydromys chrysogaster	E	(3) BAM (5), WLA (38), Cul (1), MD (10), Gwy (4)
Northern Brown Bandicoot	Isoodon macrourus		5 AM (2), WLA (3), Cur (1), MD (10), Gwy (4)
	Macropus fuliginosus	000	2 WLA (311), CSIRO (4), MD (67)
Western Grey Kangaroo Eastern Grey Kangaroo	Macropus fuliginosus Macropus giganteus	1,750	DAM (14), WLA (1420), CSIRO (4), Mid (67) Cul (207), Lum, Nar (18), MD (15), Gwy (17)
Common Wallaroo	Macropus robustus	3	5 WLA (19), CSIRO (3), Tra (1), MD (11), Gwy (1)
Red-necked Wallaby	Macropus rufogriseus		3 WLA(3), Mid
Red Kangaroo	Macropus rufus		3 AM (22), WLA (630), CSIRO (142), Boo, Cul (25),
5			Lum, Nar (6), MD (3), Gwy (5)

ľ

I

I

Common Name	Scientific Name	No Records	Dataset
Little Mastiff-bat	Mormopterus planiceps	31	AM (4), WLA (22), MD (4), Gwy (1)
	Mormopterus sp. (big penis)	1	WLA
	Mormopterus sp. (little penis)	58	WLA (51), MD (7)
White-striped Mastiff-bat	Nyctinomus australis	76	AM (50), WLA (14), MD (12)
Lesser Long-eared Bat	Nyctophilus geoffroyi	127	AM (29), WLA (71), Cul (10), Nar (2), MD (10), Gwy (5)
Paucident Planigale	Planigale gilesi	55	AM (13), WLA (26), CSIRO (3), Cul (8), MD (5)
Narrow-nosed Planigale	Planigale tenuirostris		AM (5), WLA (21), CSIRO (5), Cul (7), Nar (6), Gwy (2)
Little Red Flying-fox	Pteropus scapulatus	5,719	AM (2), WLA (5716), Gwy (1)
Western Broad-nosed Bat	Scotorepens balstoni	45	AM (4), WLA (36), Nar (1), MD (2), Gwy (2)
Little Broad-nosed Bat	Scotorepens greyii	97	AM (22), WLA (50), Cul (15), MD (9), Gwy (1)
Fat-tailed Dunnart	Sminthopsis crassicaudata	146	AM (59), WLA (64), CSIRO (3), Cul (15), Lum, Nar (4), Tra (1)
Common Dunnart	Sminthopsis murina	4	AM (2), WLA (2)
Short-beaked Echidna	Tachyglossus aculeatus	47	WLA (40), Boo, Cul (1), Lum, Nar (1), MD (2), Gwy (3)
Little Forest Eptesicus	Vespadelus vulturnus	117	AM (20), WLA (34), Cul (14), Nar (9), MD (33), Gwy (7)
Common Wombat	Vombatus ursinus	1	WLA

WLA = Atlas of NSW Wildlife

AM = Australian Museum

CSIRO = CSIRO dataset

BA = Birds Australia

ABBBS = Australian Bird and Bat Banding Scheme

Mid = Midkin NR Flora Fauna Survey

Bor = Boronga NR Biodiversity Survey

Boo = Boomi and Boomi West NRs Survey

Cul = Culgoa and Birrie River Floodplain Vertebrate Fauna Survey

Lum = Lumeah (Narran Lake NR) Biodiversity Survey

Nar = Vertebrate Fauna Survey of Narran River Floodplain

Narw = Narran Lake NR Waterbird Monitoring Program

Tra = Trangle Agricultural Research Centre - Faunal Biodiversity Survey

MD = Murray Darling Water Management Action Plan - Natural Resources Study (Note: records may have been detected outside the DRP)

Nara = Narran Lake Amphibian Survey

Gwy = Fauna Survey for the Gwydir Watercourse

## Appendix F – Waterbird Survey Data for Menindee Lakes and Macquarie Marshes (Kingsford et al)

## **Menindee Lakes Data**

Common	1983	1984	1985	1986	1987	1988	1989	1990	1991	1992	1993	1995	1996	1997	1998	1999	2000	• · · · · · · · · · · · · · · · · · · ·		Smallest Value	Year Recorded		Year Recorded
Name	S9-5-49										2004 B-3485		這個的語言			0.0							
Australasian Shoveler			2					24	4	2		22		71		20		-	145		1985, 1992	71	
Australian Pelican	1574	1798	2946	276	2900	1128	134	384	969	573	1020	163	282	410	306	190	183	414	15650	134	1989	2946	1985
Australian Shelduck	178		7	4	19	-	7	8	5	220	20	279	2	144	114	6			1013	2	1996	279	1995
Australian White									2	1		4		2					9	1	1992	4	1995
Australian Wood Duck	76		533		100				57	257	80				25	50			1178	25	1998	533	1985
Banded Lapwing					6														6	6	1987	6	1987
Banded Stilt												82							82	82	1995	82	1995
Black Swan	52	584	12	18	166	7	7	41	33	68		1360	40	12	193	34	1	9	2637	1	2000	1360	1995
Black-tailed Native-hen			690					4	61			1743		11	4	88			2601	4	1990, 1998	1743	1995
Black-winged Stilt			1		10				45	4		1690							1750	1	1985	1690	1995
Caspian Tern			70		14					44	1	158	8		14				309	1	1993	158	1995
Darter	16	11	48		2	5	7		6	11		2	12	27		8	6	19	180	2	1987, 1995	48	1985
Egrets		3	59	2					120	22		142	4	72		4	4	30	462	2	1986	142	1995
Eurasian Coot	36	2414	207		2780			29	27	55		1655		224	14	60		84	7585	14	1998	2780	1987
Freckled Duck	2	20								27		3		11		2			90	2	1983, 1999	27	1992
Glossy Ibis	32											231							263	32	1983	231	1995
Great Cormorant	292	259	3	48	628	292	33	10	92	36	13	3	2	3	4	14	10	33	1775	2	1996	628	1987
Great Crested Grebe		34	11				4				1	3							53	1	1993	34	1984
Great Egret			3			1		5		3	2					20	17	2	53	1	1988	20	1999
Grey Teal	202	962	273	8	50	7	18	108	605	452	276	44923		151	2	842	28	70	48977	2	1998	44923	1995

	1983	1984	1985	1986	1987	1988	1989	1990	1991	1992	1993	1995	1996	1997	1998	1999	2000	2001	Total Individuals	Smallest Value	Year Recorded		Year Recorded
Name		(h) Adapting	100.34(1000)						0000000	13		17		and the second second			2		32	A CONTRACTOR OF	2000	17	1995
Gull-billed Tern	17	486					5	190	10			1138		110	9			5			1989, 2001	1138	
Hardhead	48		839	650	885	221	20	2	570			1100	32	27	10		7	1175			1990	3164	
Little Black	48	3104	039	050	000	221	20	2	570	LLL			02							=			
Cormorant	1017	36		73	625		8	3	34	104			15	53	71	116	16	12	2513	3	1990	1347	1983
	1347	30		13	025		0	5	04	104										-			
Cormorant		10							2	2		126							140	2	1991, 1992	126	1995
Masked		10							-	-		120								_			
Lapwing	- 1	6	_		8		2	-	10						-				27	1	1983	10	1991
Musk Duck	6	132			0		35	48	353	418		472		109	6	72	-	72			1987	472	
Pacific Black Duck	0	132	47		4		35	40	333	410		472		100									
Pied Cormorant		907	1650	42	624	256	72	105	176	68	1465	92	106	123	4	32	218	227	6167	4	1998	1650	1985
Pink-eared	11	312						4	197		169	13832		167		280		250	15671	4	1990	13832	1995
Duck		0.1					1																
Purple												709							709	709	1995	709	1995
Swamphen			i																				
Red-necked		-	144						46			2220							2410	46	1991	2220	1995
Avocet																							
Royal Spoonbill	48		4					1	3					5					61		1990	48	
Silver Gull	340	399	148	86	138	36	7	61	127	65	55	742	84	2		12	27	2	2001		1997, 2001	742	
Small Grebes	1							12											13		1983	12	
Small Waders			5		200				13			5798		7					6023		1985	5798	
Straw-necked		6		4		1		4								0	20	3	38	1	1988	20	2000
Ibis		-							-							2			2	2	1999	2	1999
Terns	16	-	10		90	32		-			1	62				60			271		1993	90	1987
Whiskered Tern	10	6			30	<u>JZ</u>		19	1	1		3					1		34		1987, 1991,	19	
White-faced		0						13				Ŭ	-		. 3						1992, 2000		
Heron								13	6										19	6	1991	13	1990
White-necked								.0						í									
Heron Yellow-billed	35		28	12	280		6	3	101	7	17	503	2	10		12	3	4	1023	2	1996	503	1995
Spoonbill	35		20	12	200		Ĭ	Ű		L I													
Grand Total	4330	11549	8214	1223	9530	1986	365	1078	3675	3154	3120	78177	591	1751	776	2148	543	2411	134621	365	1989	78177	1995

## Macquarie Marshes Data

Common Name	1983	1984	1985	1986	1987	1988	1989	1990	1991	1992	1993	1994	1995	1996	1997	1998	1999	2000	2001	Total Individuals	Smallest Count	Year Recorded	Largest Count	Year Recorded
Australasian Shoveler	312	29	32					49					4	50						476		1995		
Australian Pelican	171		9	486	245	74	62			1303		8	42		150		5	3	110	2668	3		1303	
Australian Shelduck										21									40	61	21	1992	40	
Australian White Ibis	6739	560	23	623	963	3411	667	1369	84	31	66	4	32	507		94	5	3	46	15227	3	2000	6739	
Australian Wood Duck		1180	82	91		497	1751	99	140	211	399		44		200		60	13	5	4772	5	2001	1751	1989
Black Swan	2652	88	46		264	224	214	24	42	21		5				67		21	18	3686	5	1994	2652	
Black-winged Stilt	624	2242	105	1960		298	390	149												5768				
Brolga						49	50													99				
Caspian Tern							25					1								25			25	
Darter	15	29		151	37	49	25					2					5		5	328			151	1986
Dusky Moorhen	15							24												39	15	1983	24	1990
Earets	2464	324	42	167	491		592	199	-	63	66	19	32	127	1010	322	100	4	54	6076	4	2000	2464	1983
Eurasian Coot	1201		9	212	377	1269	768				33	0	4	2532	_			10	75	6490	4	1995	2532	1996
Freckled Duck	15																			15			15	
Glossy Ibis	5460	177	19	167	207	49	176	995		21			40		700	148			88	8247	19	1985	5460	
Great Cormorant	31									105										136	31	1983	105	1992
Great Crested Grebe		118				49			1											167	49	1988	118	1984
Great Egret		236				24	25	74	14				12	278	10				8	681	8	2001	278	1996
Grey Teal	16754	48881	214	4651	321	1244	3401	2639	84	2172	1165	90	348			215		101	98	82378	84	1991	48881	1984
Gull-billed Tern														50						50	50	1996	50	1996
Hardhead	1794	2065			37	24										27		21	8	3976	8	2001	2065	1984
Little Black Cormorant	15	236		106		248	88	24								13		5	38				248	

Common Name	1983	1984	1985	1986	1987	1988	1989	1990	1991	1992	1993	1994	1995	1996	1997	1998	1999	2000	2001	Total Individuals	Smallest Count	Year Recorded	Largest Count	Year Recorded
Little Pied Cormorant		88			1011000		12	49			66				10				4	229	4	2001	88	1984
Magpie Goose														25						25			25	
Masked Lapwing			19				12	1145								40				1216	12			
Musk Duck	46					174														220				
Pacific Black Duck	6006	1239	174	197	226	323	1549	2539		339	632	5	190	304	3500	107	55	6	35	17426	5	1994	6006	1983
Pied Cormorant					100		25	248											10	283	10	2001	248	1990
Pink-eared Duck				60																60				
Plumed Whistling-duck	93												1	50		536				679				
Purple Swamphen	15		6							31	133	5 - 5 11							2	187	2		133	
Royal Spoonbill		59					25			10	33	4	54	25			5		2	217	2	2001	59	1984
Silver Gull	62																			62	62			
Small Grebes	15			15			50						28							108				
Straw-necked	10155	11269		7341	4876	273	2507	4955			1198			4736		362		19	15	47706			11269	
Whiskered Tern	1060	2389		303			50							506						4308	50	1989	2389	1984
White-faced Heron	31	118		15	18		163	348	14	10			2	25		27		8		779	2	1995	348	1990
White-necked Heron	46	324		334	94	24	88	248	14		199			2304	10	13	20	3	45	3766	3	2000	2304	1996
Yellow-billed Spoonbill	78	59	32	212	75		88	622	42	254	99	11	60	330	10	40	75	6	216	2309	6	2000	622	2 1990
Totals	55869	71710	812	17091	8231	8303	12803	15799	434	4602	4089	148	892	11849	5600	2011	330	223	922	221718	148	1994	71710	1984

## APPENDIX G: Invertebrates recorded within the DRP

I

I

I

I

I

I

I

I

I

I

Таха	No Records	Dataset
Phylum Platyhelminthes		for an en announce and there are 20. — a contraction and are seen as a contract of any other and a series of a
Class Temnocephalidea		
Temnocephala sp.	1	Bray, 1994
Temnocephalidea sp.	3	Bray, 1994
Phylum Nemertea		
Class Nematoda		
Nematoda sp.	11	Bray, 1994
Phylum Mollusca		
Class Bivalvia		
Corbiculina australis	4	Bray, 1994
Sphaerium tasmanicum	7	Bray, 1994
Sphaerium sp.	25	Sheldon, 1995
Class Gastropoda		
Austropeplea lessoni	14	Bray, 1994
Austropeplea tomentosa	21	Bray, 1994
Ferrissia petterdi	17	Bray, 1994
Ferrissia spp.	534	Sheldon, 1995
Gyraulus meridionalis	764	Bray, 1994
Physastra sp.	1	Bray, 1994
Segnitila victoriae	88	Bray, 1994
Physa / Isidorella sp.	1,205	Bray, 1994 (1197), Sheldon, 1995 (8)
Physa acuta	168	Sheldon, 1995
Gastropoda sp.	1	Bray, 1994
Phylum Annelida		
Class Hirudinea		
Hirudinea sp.	3	Bray, 1994
Class Oligochaeta		
Branchiura sowerbyi	3	Bray, 1994
Dero sp.	2	Bray, 1994
Oligochaeta sp.	9,645	Bray, 1994 (9515), Sheldon, 1995 (130)
Annelida sp.	2	Bray, 1994
Phylum Rotifer		
Class Monogononta		
Order Ploimida		
Family Brachionidae		
Brachionus urceolatus		Jenkins and Briggs, 1995
Brachionus novaezealandia		Jenkins and Briggs, 1995
Brachionus lyratus		Jenkins and Briggs, 1995
Brachionus angulatus		Jenkins and Briggs, 1995
Keratella sp.		Jenkins and Briggs, 1995
Family Asplanchnidae		
Asplancha sieboldi		Jenkins and Briggs, 1995
Family Lecanidae		
Lecane s. str. papuana		Jenkins and Briggs, 1995
Order Gnesiotrocha		
Family Testudinellidae		
Testudinella patina		Jenkins and Briggs, 1995
Phylum Arthropoda		

Таха	No Records	Dataset
Class Arachnida		
Hydracarina sp.	74	Bray, 1994 (72), Sheldon, 1995 (2)
Araneae sp.	74	Bray, 1994
Class Crustacea		
Subclass Branchiopoda		
Order Cladocera		
Conchostraca sp.	7	Bray, 1994
Cladocera sp.	961	Bray, 1994
Suborder Anomopoda		
Family Daphniidae		
Daphnia carinata	ND	Jenkins and Briggs, 1995
Ceriodaphnia sp.		Jenkins and Briggs, 1995
Family Macrothrichidae		
Macrothrix cf. indistincta	ND	Jenkins and Briggs, 1995
Family Moinidae		
Moina cf. tenuicornis	ND	Jenkins and Briggs, 1995
Moina cf. micrura		Jenkins and Briggs, 1995
Moina sp.		Jenkins and Briggs, 1995
Family Chydoridae		
Pleuroxus sp.	ND	Jenkins and Briggs, 1995
Alona sp.		Jenkins and Briggs, 1995
Biapertua rigidicaudis		Jenkins and Briggs, 1995
Leberis cf aenigmatosa	10 P.	Jenkins and Briggs, 1995
Order Ctenopoda		
Family Sididae		
Diaphanosoma sp.	ND	Jenkins and Briggs, 1995
Subclass Ostracoda		
Ostracoda sp.	382	Bray, 1994
Subclass Copepoda		
Boeckella cf symmetrica	ND	Jenkins and Briggs, 1995
Boeckella triarticulata		Jenkins and Briggs, 1995
Cyclopoid copepod	198	Bray, 1994
Calanoid copepod	244	Bray, 1994
Subclass Malacostraca		
Order Isopoda		
Austroargathona sp.	47	Bray, 1994
Austroargathona picta	326	Sheldon, 1995
Order Decapoda		
Caradinia mccullochi	153	Sheldon, 1995
Parataya australiensis	115	Bray, 1994 (41), Sheldon, 1995 (74)
Macrobrachium cf australiense	2,216	Bray, 1994 (277), Sheldon, 1995 (1939)
Cherax destructor	244	Bray, 1994 (223), Sheldon, 1995 (21)
Class Insecta		
Order Collembola		
Collembola sp 1	529	Bray, 1994
Collembola sp 2	2	Bray, 1994
Collembola sp 3	2	Bray, 1994
Collembola sp.	2	Bray, 1994
Order Ephemeroptera		
Family Letophlebildae		

Таха	No Records	Dataset
Atalophlebia cf MMBW sp 1	271	Bray, 1994
Atalophlebia australis	7	Sheldon, 1995
Immature Atalophlebia sp.	22	Bray, 1994
Letophlebiidae sp.	1	Bray, 1994
Family Caenidae		
Tasmanocoenis tillyardi	614	Bray, 1994
Tasmanocoenis arcuata	410	Sheldon, 1995
Immature Tasmanocoenis sp.	19	Bray, 1994
Immature Caenidae	52	Bray, 1994
Family Baetidae		
Cloeon sp.	837	Bray, 1994 (93), Sheldon, 1995 (744)
Baetidae spp.	1	Bray, 1994
Order Odonata		
Suborder Zygoptera		
Family Gomphidae		
Austrogomphus sp.	6	Sheldon, 1995
Family Coenagrionidae		
Ischnura aurora aurora	18	Bray, 1994
Ischnura heterostica	19	Bray, 1994
Xanthagrion erythroneurum	48	Sheldon, 1995
Austragrion watsoni	64	Sheldon, 1995
Calagrion billinghursti	1	Sheldon, 1995
Immature Ischnura sp.	68	Bray, 1994
Immature Coenagrionidae	21	Bray, 1994
Immature Zygopteran	2	Bray, 1994
Tiny Zygoptera	201	Sheldon, 1995
Family Lestidae		
Austolestes analis / leda	1	Bray, 1994
Suborder Anisoptera		
Family Aeschnidae		
Hemianax papuensis	4	Bray, 1994
Aeschnidae sp.	1	Bray, 1994
Family Corduliidae		Diay, 1994
Hemicordulia tau	18	Bray, 1994
Immature Cordullidae	4	Bray, 1994
Order Hemiptera		Bidy, 1004
Family Hydrometridae		
Hydrometra sp.	1	Bray, 1994
Family Gerridae		Diay, 1994
Gerridae sp.	25	Sheldon, 1995
Gerridae sp 1	5	Bray, 1994
Gerridae sp 2	1	Bray, 1994 Bray, 1994
Family Veliidae		Diay, 1997
Microvelia oceanica	24	Bray, 1994
Microvelia sp.	24	Sheldon, 1995
Veliidae sp 1	3	
		Bray, 1994
Veliidae sp 2 Veliidae sp 3	1	Bray, 1994
Vellidae sp 3	3	Bray, 1994
•		Bray, 1994
Veliidae sp 6	6	Bray, 1994

State State

I

I

I

I

I

I

I

۱

I

Таха	No Records	Dataset
Family Hebridae		
Hebrus sp 2	2	Bray, 1994
Family Mesoveliidae		
Mesovelia sp 1	96	Sheldon, 1995
Mesoveliidae sp 1	5	Bray, 1994
Mesoveliidae sp 2	9	Bray, 1994
Mesoveliidae sp 4	7	Bray, 1994
Mesoveliidae sp 5	62	Bray, 1994
Vesoveliidae sp	1	Bray, 1994
Family Corixidae		
Agraptocorixa sp	157	Bray, 1994 (14), Sheldon, 1995 (143)
Micronecta major	846	Bray, 1994
Micronecta spp.	6,557	Sheldon, 1995
Sigara sp	44	Bray, 1994 (31), Sheldon, 1995 (13)
Family Naucoridae		
Naucoris congrex	19	Bray, 1994
Naucoris sp 2	22	Bray, 1994
Family Belostimatidae		
Belostimatidae sp 1	16	Bray, 1994
Belostimatidae sp 2	81	Bray, 1994
Family Notonectidae		
Anisops spp.	330	Bray, 1994 (147), Sheldon, 1995 (183)
Family Pleidae		
Plea sp.	2	Bray, 1994
Hemipteran sp.	17	Bray, 1994
Order Diptera		
Family Tipulidae		
Tipulidae sp 1	8	Bray, 1994
Tipulidae sp 2	3	Bray, 1994
Tipulidae sp 3	2	Bray, 1994
Family Simulidae		
Simulium ornatipes	48	Bray, 1994
Immature Simuliidae sp	17	Bray, 1994
Family Culicidae		
Culicini sp.	5	Bray, 1994
Culicidae sp	7	Bray, 1994 (1), Sheldon, 1995 (6)
Family Ceratopogonidae		
Bezzia sp.	459	Sheldon, 1995
Family Psychodidae		
Psychodidae sp	17	Bray, 1994
Family Chironomidae		
Subfamily Tanypodinae		
Ablabesmyia sp.	160	Bray, 1994 (97), Sheldon, 1995 (63)
Clinotanypus sp.	1	Bray, 1994
Coelopynia pruinosa	3	Bray, 1994
Coelopynia sp.	624	Sheldon, 1995
Larsia sp.	47	Bray, 1994
Monopelopia sp.	3	Bray, 1994
Paramerina sp.	542	Bray, 1994
Procladius sp.	395	Bray, 1994 (142), Sheldon, 1995 (253)

Таха	No Record	
Tanypodinae sp	2	Bray, 1994
Subfamily Orthocladiinae		
Corynoneura sp.	81	Bray, 1994
Cricotopus spp.	362	Sheldon, 1995
Cricotopus / Paratrichocladius sp.	87	Bray, 1994
Nanocladius sp	94	Bray, 1994
Parakiefferiella sp.	148	Bray, 1994 (76), Sheldon, 1995 (72)
Paralimnophyes sp.	4	Bray, 1994
Parametriconemus sp.	8	Bray, 1994
Rheocricotopus sp.	312	Bray, 1994
Thienmanniella sp.	14	Bray, 1994
Immature Orthocladiinae sp.	5	Bray, 1994
Subfamily Chironominae	****	
Cladotanytarsus sp.	165	Bray, 1994 (31), Sheldon, 1995 (134)
Paratanytarsus sp.	16	Bray, 1994
Rheotanytarsus sp.	78	Bray, 1994
Tanytarsus sp.	941	Bray, 1994 (773), Sheldon, 1995 (168)
Virgatanytarsus sp.	1	Sheldon, 1995
Immature Tanytarsini	3	Bray, 1994
Chironomus sp.	942	Bray, 1994 (931), Sheldon, 1995 (11)
Chironomus cloacalis	30	Sheldon, 1995
Cladopelma sp.	233	Bray, 1994 (26), Sheldon, 1995 (207)
Cryptochironomus sp.	116	Bray, 1994 (48), Sheldon, 1995 (68)
Stenochironomus sp.	45	Sheldon, 1995
Dicrotendipes sp.	2,243	Bray, 1994 (311), Sheldon, 1995 (1932)
Dicrotendipes conjunctus	301	Sheldon, 1995
Harnischia sp.	72	Bray, 1994 (71), Sheldon, 1995 (1)
Kiefferulus martini	7	Bray, 1994 (1), Sheldon, 1995 (6)
Kiefferulus sp.	8,118	Bray, 1994
Microchironomus sp.	27	Bray, 1994
Parachironomus sp.	357	Bray, 1994 (156), Sheldon, 1995 (201)
Paracladopelma sp.	1	Bray, 1994 (150), Sheldon, 1993 (201) Bray, 1994
Paratendipes sp.	38	Sheldon, 1995
Paratenuipes sp. Polypedilum nubifer	142	Bray, 1994
**		Bray, 1994 Bray, 1994
Polypedilum prasiogaster	6	
Polypedilum sp. Chironominae sp	2	Bray, 1994 (226), Sheldon, 1995 (185)
Chironomid pupa		Bray, 1994 Bray, 1994
Tiny Chironomids	415	
Family Ceratopogonidae	43	Sheldon, 1995
, , , ,		Brow 1004
Ceratopogoninae sp 1	41	Bray, 1994
Ceratopogoninae sp 2	251	Bray, 1994
Ceratopogoninae sp 3	2	Bray, 1994
Ceratopogoninae sp 4	4	Bray, 1994
Forcipomylinae sp 2	3	Bray, 1994
Forcipomylinae sp 3	1	Bray, 1994
Family Stratiomyidae		<b>D</b> 1001
Stratiomyidae sp 1	13	Bray, 1994
Stratiomyidae sp 2	2	Bray, 1994

I

I

I

I

Гаха	No Recor	ds Dataset
Tabanidae sp	5	Bray, 1994 (3), Sheldon, 1995 (2)
<sup>2</sup> amily Empididae		
Empidiae sp.	140	Bray, 1994 (112), Sheldon, 1995 (28)
Family Sciomyzidae	4	Bray, 1994
Sciomyzidae sp.	16	Bray, 1994
Family Muscidae		
Muscidae sp 1	2	Bray, 1994 (1), Sheldon, 1995 (1)
Muscidae sp 2	3	Bray, 1994
Muscidae sp 3	5	Bray, 1994
Muscidae pupa	5	Bray, 1994
Famiy Ephydridae		
Ephydridae sp.	14	Bray, 1994
Ephydridae pupa	7	Bray, 1994
Immature Dipteran Iarvae	2	Bray, 1994
Dipteran pupa	86	Bray, 1994
Order Lepidoptera		
Pyralidae MDFRC sp 7		
Pyralidae sp 2	42	Bray, 1994
Pyralidae sp 3	1	Bray, 1994
Order Trichoptera		
Family Hydroptilidae		·····
Hellyethira simplex	15	Bray, 1994
Orthotrichia sp.	1	Bray, 1994
Hydroptilidae pupa	1	Bray, 1994
Family Ecnomidae		
Ecnomus cygnitus	134	Bray, 1994
Ecnomus pansus	289	Bray, 1994
Ecnomus turgidus	43	Bray, 1994
Economus sp.	202	Sheldon, 1995
Immature Ecnomus sp.	55	Bray, 1994
Family Hydropsychidae		
Cheumatopsyche sp 2	4	Bray, 1994
Cheumatopsyche sp.	8	Sheldon, 1995
Family Leptoceridae	Ŭ	
Oecetis sp.	608	Bray, 1994 (5), Sheldon, 1995 (603)
Triaenodes sp.	9	Bray, 1994
Triplectides australis	231	Bray, 1994 (46), Sheldon, 1995 (185)
Notolina spira	1	Sheldon, 1995
Immature Triplectides sp.	3	Bray, 1994
Immature Leptoceridae sp	2	Bray, 1994
Immature Limnnephiloidea	1	Bray, 1994
Order Coleoptera		
Family Carabidae		
Carabidae sp 1 (A)	4	Bray, 1994
Carabidae sp 2 (A)	4	Bray, 1994
Carabidae sp 2 (A) Carabidae sp 3 (A)	1	Bray, 1994
Carabidae sp 3 (A)	1	Bray, 1994
Carabidae sp 4 (A) Carabidae sp (A)	1	Bray, 1994
Carabidae sp (L)	1	Bray, 1994
Family Haliplidae		Uray, 1004

Таха	No Reco	ords Dataset
Haliplus sp.	1	Bray, 1994
Family Dytiscidae		
Allodessus bistrigatus (A)	13	Bray, 1994
Allodessus sp.	21	Sheldon, 1995
Antiporus gilberti (A)	6	Bray, 1994 (4), Sheldon (2)
Antiporus femoralis	18	Sheldon, 1995
Cybister tripunctatus (L)	5	Bray, 1994
Eretes sp. (L)	1	Sheldon, 1995
Hydaticus pulcher	1	Bray, 1994
Hydrovatus armstongi (A)	4	Bray, 1994
Hydrovatus opacus (A)	8	Bray, 1994
Laccophilus sp. (A)	2	Bray, 1994
Limbodessus compactus (A)	49	Bray, 1994
Limbodessus sp. 1 (A)	1	Bray, 1994
Liodessus praelargus (A)	5	Bray, 1994
Liodessus sp.	25	Bray, 1994 (23), Shledon, 1995 (2)
Megaporus sp.	12	Bray, 1994 (1), Sheldon, 1995 (11)
Paroster sp.	31	Sheldon, 1995
Platynectes decempunctatus var polygrammus (A)	1	Bray, 1994
Rhantus suturalis (A)	9	Bray, 1994
Rhantus suturalis (L)	2	Bray, 1994
Sternopriscus multimaculatus (A)	4	Bray, 1994
Dytiscidae sp (L)	29	Bray, 1994
Family Gyrinidae		
Macrogyrus sp. (L)	1	Sheldon, 1995
Family Hydraenidae		
Hydraena sp.	29	Sheldon, 1995
Hydraena sp 1 (A)	47	Bray, 1994
Hydraena sp 2 (A)	16	Bray, 1994
Ochthebius sp (A)	29	Bray, 1994 (26), Sheldon, 1995 (3)
Hydraenidae sp (L)	3	Bray, 1994
Family Staphylinidae		
Staphylinidae sp 1 (A)	23	Bray, 1994
Staphylinidae sp 2 (A)	7	Bray, 1994
Staphylinidae sp 3 (A)	11	Bray, 1994
Staphylinidae sp 4 (A)	4	Bray, 1994
Staphylinidae sp 5 (A)	1	Bray, 1994
Staphylinidae sp 6 (A)	4	Bray, 1994
Staphylinidae sp 7 (A)	1	Bray, 1994
Staphylinidae sp 8 (A)	1	Bray, 1994
Staphylinidae sp 9 (A)	1	Bray, 1994
Staphylinidae sp 10 (A)	1	Bray, 1994
Staphylinidae sp 11 (A)	1	Bray, 1994
Staphylinidae sp 12 (A)	1	Bray, 1994
Staphylinidae sp (A)	4	Bray, 1994
Family Hydrophilidae		
Berosus approximans (A)	13	Bray, 1994
Berosus discolor (A)	1	Bray, 1994
Berosus majusculus (A)	31	Bray, 1994

1

I

I

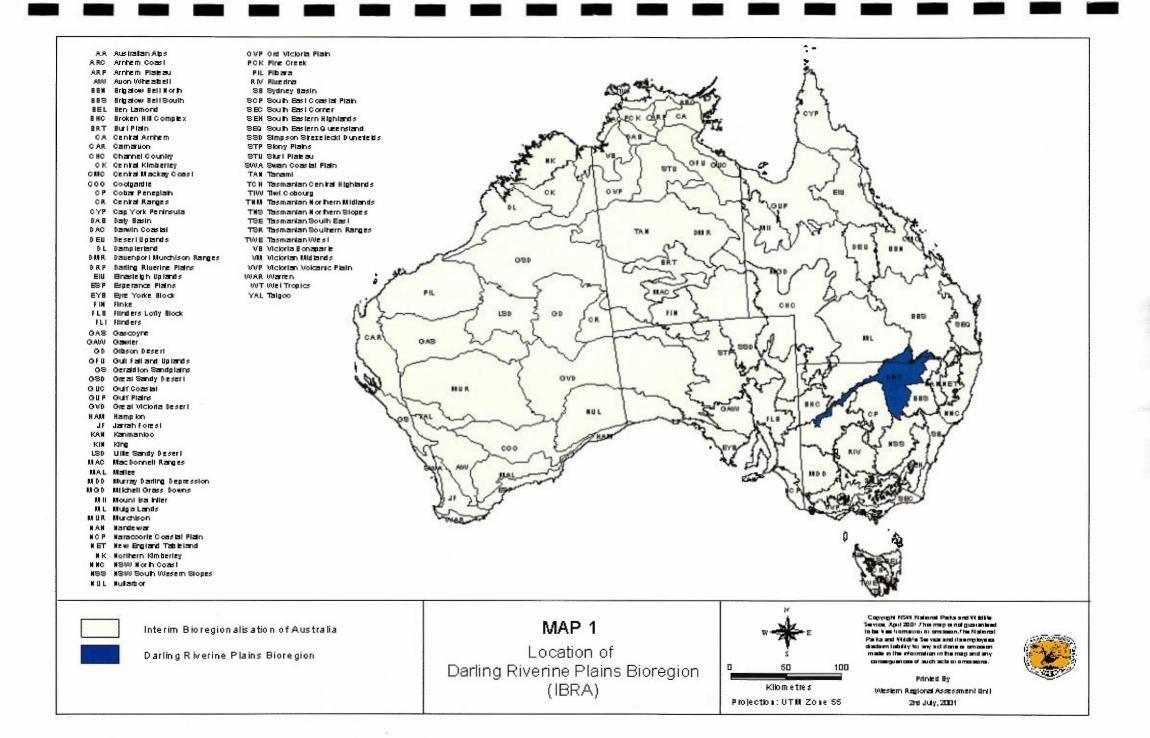
I

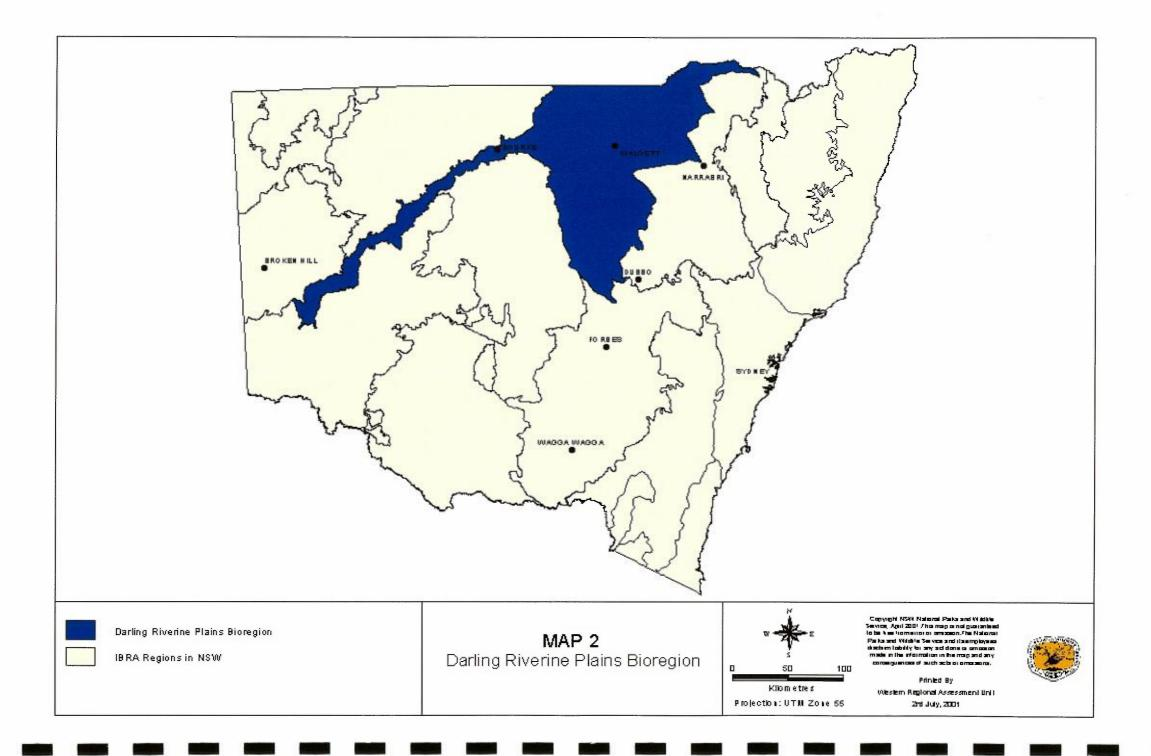
I

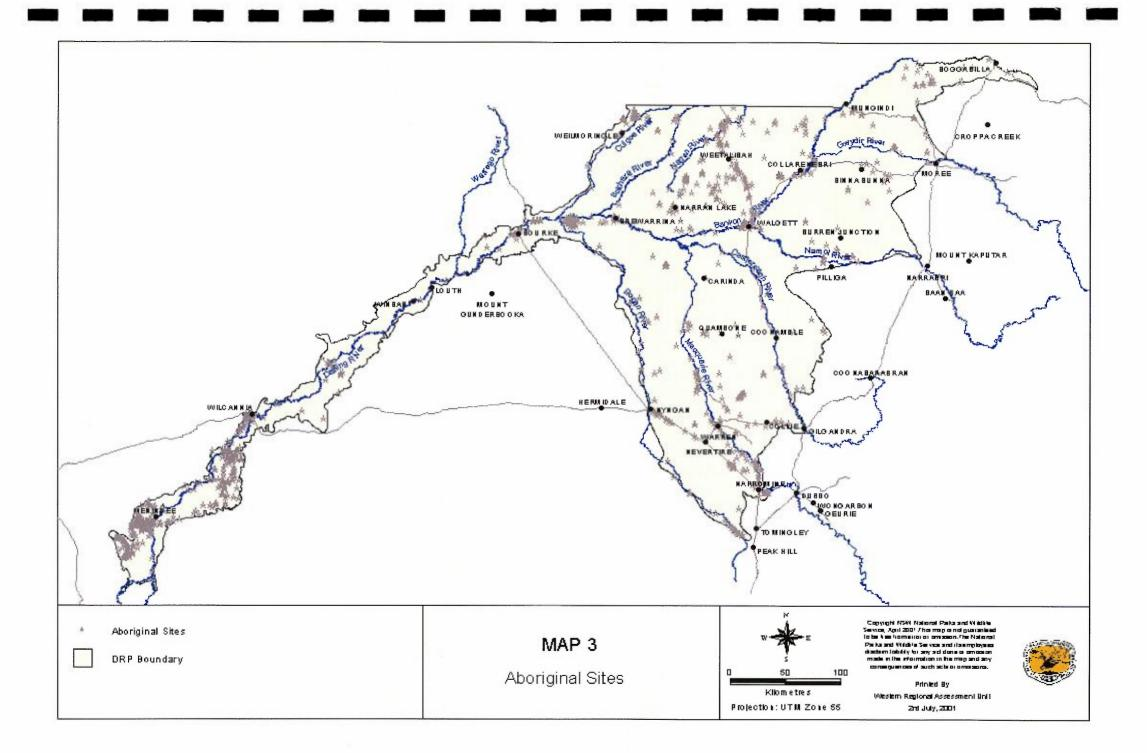
I

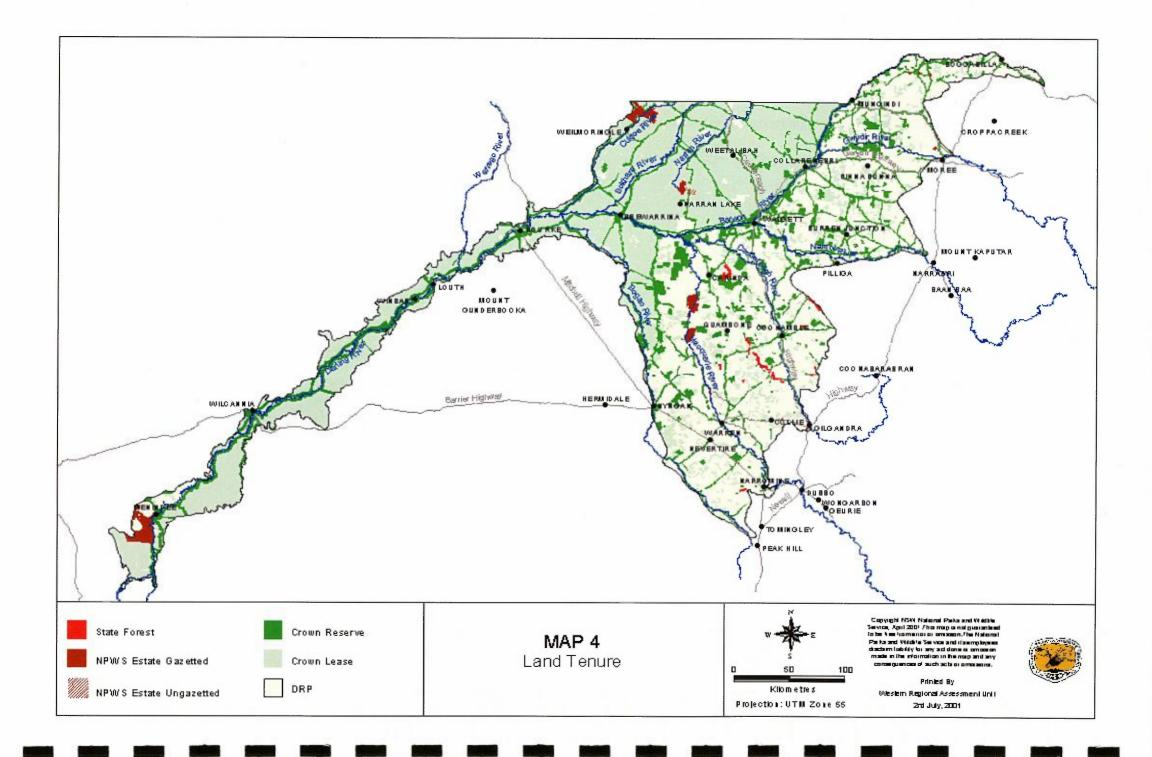
ø

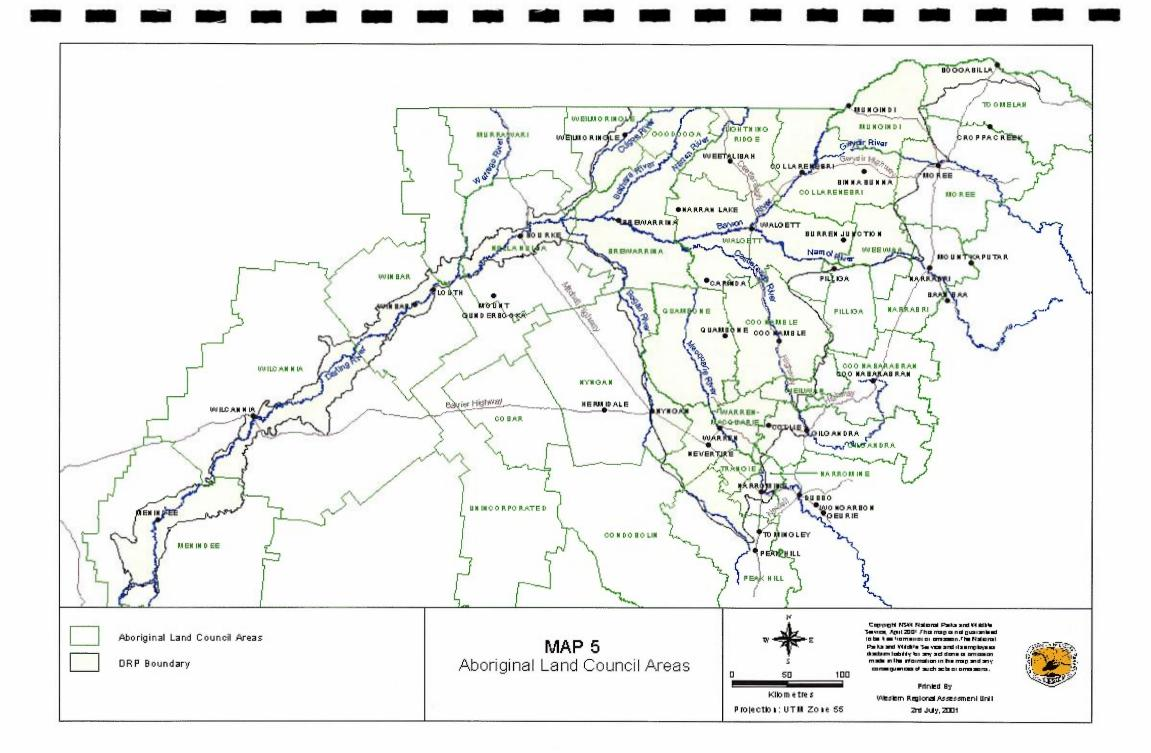
Taxa	No Records	Dataset
Berosus sp 4 (A)	1	Bray, 1994
Berosus sp.	68	Bray, 1994 (67), Sheldon, 1995 (1)
Enochrus sp.	4	Sheldon, 1995
Enochrus sp 1 (A)	9	Bray, 1994
Enochrus sp 2 (A)	37	Bray, 1994
Helochares nr sp (mareensis) (A)	36	Bray, 1994
Hydrochus cf MDFRC sp 2 (A)	94	Bray, 1994
Hydrophilus sp (A)	1	Bray, 1994
Limnoxenus zealandicus (A)	7	Bray, 1994
Paracymus pygmaeus (A)	24	Bray, 1994
Paracymus sp.	27	Sheldon, 1995
Spercheus sp (A)	3	Bray, 1994
Sternolophus marginicollis (A)	2	Bray, 1994
Hydrophilidae sp (L)	67	Bray, 1994 (64), Sheldon, 1995 (3)
Family Brentidae		
Brentidae sp 1 (A)	8	Bray, 1994
Brentidae sp (L)	5	Bray, 1994
Family Curculionidae		
Curculionidae sp 1 (A)	5	Bray, 1994
Curculionidae sp 2 (A)	1	Bray, 1994
Curculionidae sp 3 (A)	1	Bray, 1994
Curculionidae sp 4 (A)	18	Bray, 1994
Curculionidae sp 5 (A)	3	Bray, 1994
Curculionidae sp 6 (A)	1	Bray, 1994
Curculionidae sp 7 (A)	1	Bray, 1994
Curculionidae sp 8 (A)	2	Bray, 1994
Curculionidae sp (L)	1	Bray, 1994
Family Chrysomelidae		
Chrysomelidae sp 1 (A)	199	Bray, 1994
Chrysomelidae sp 2 (A)	12	Bray, 1994
Chrysomelidae sp 3 (A)	26	Bray, 1994
Chrysomelidae sp 4 (A)	2	Bray, 1994
Chrysomelidae sp 5 (A)	1	Bray, 1994
Chrysomelidae sp 6 (A)	1	Bray, 1994
Chrysomelidae sp (L)	36	Bray, 1994
Family Scirtidae		
Scirtidae sp 3 (A)	1	Bray, 1994
Scirtidae sp 4 (A)	1	Bray, 1994
Scirtidae sp (L)	1	Bray, 1994
Family Elmidae		
Elmidae sp (L)	1	Bray, 1994
Coxelmis sp. (L)	7	Sheldon, 1995
Coleopteran sp (A)	7	Bray, 1994
Coleopteran sp (L)	2	Bray, 1994

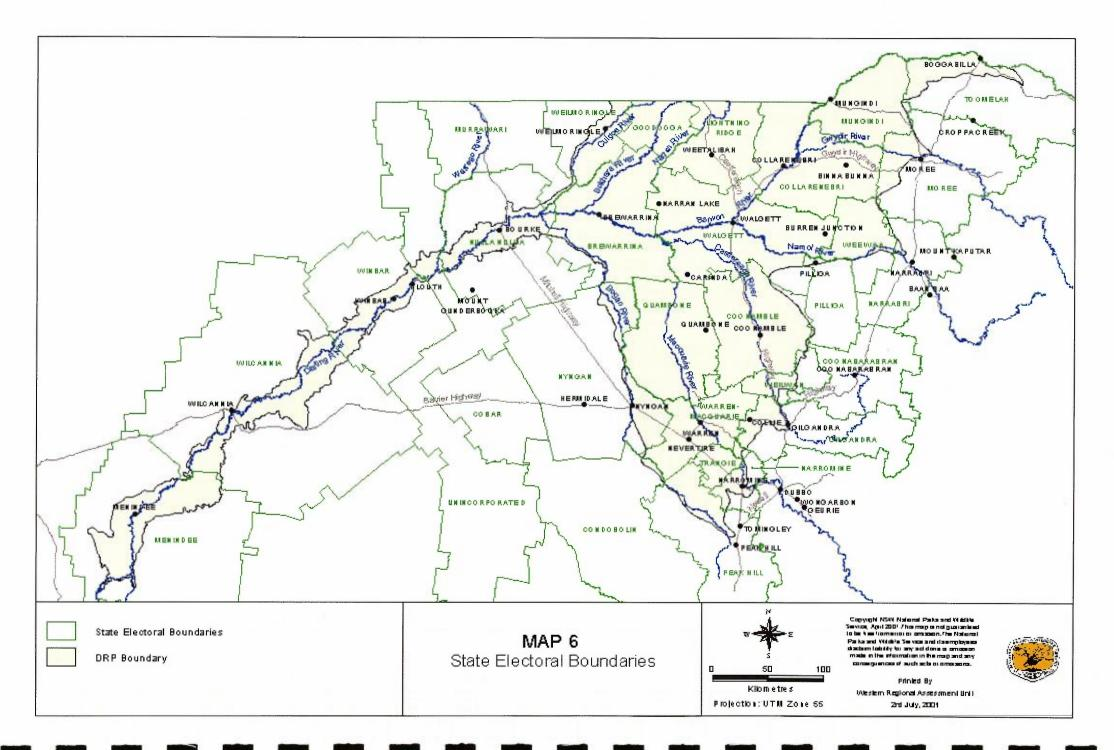


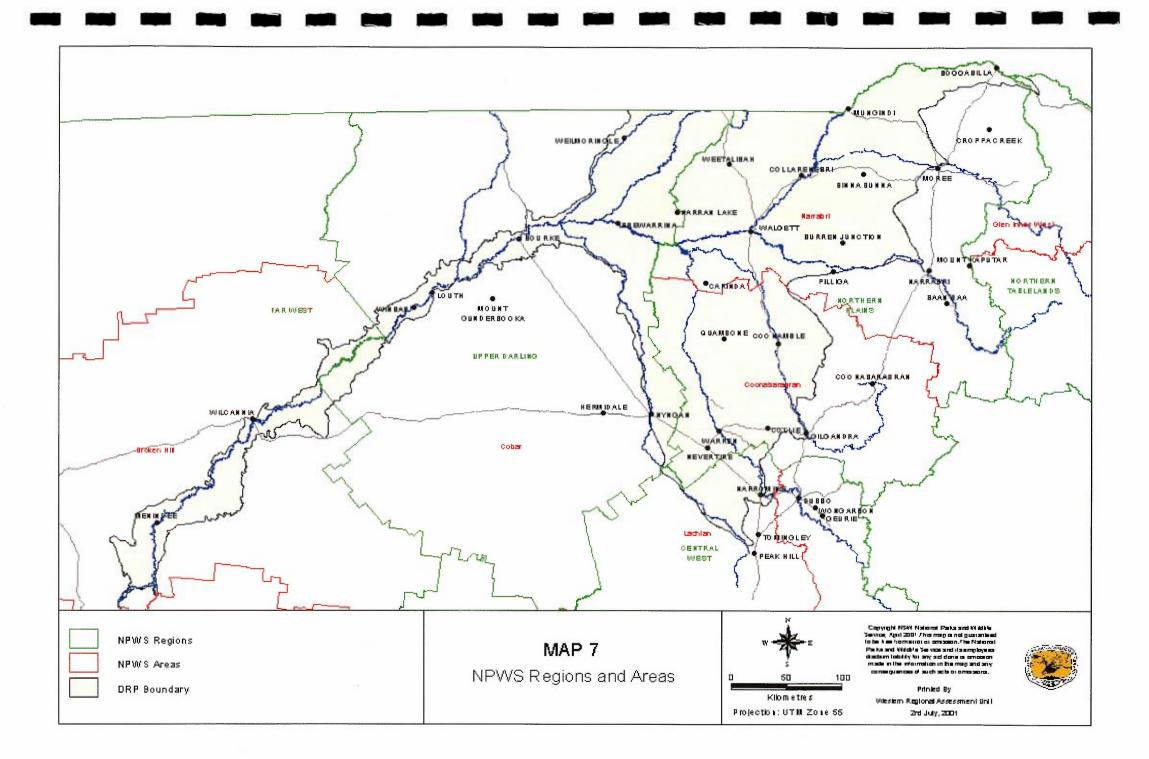


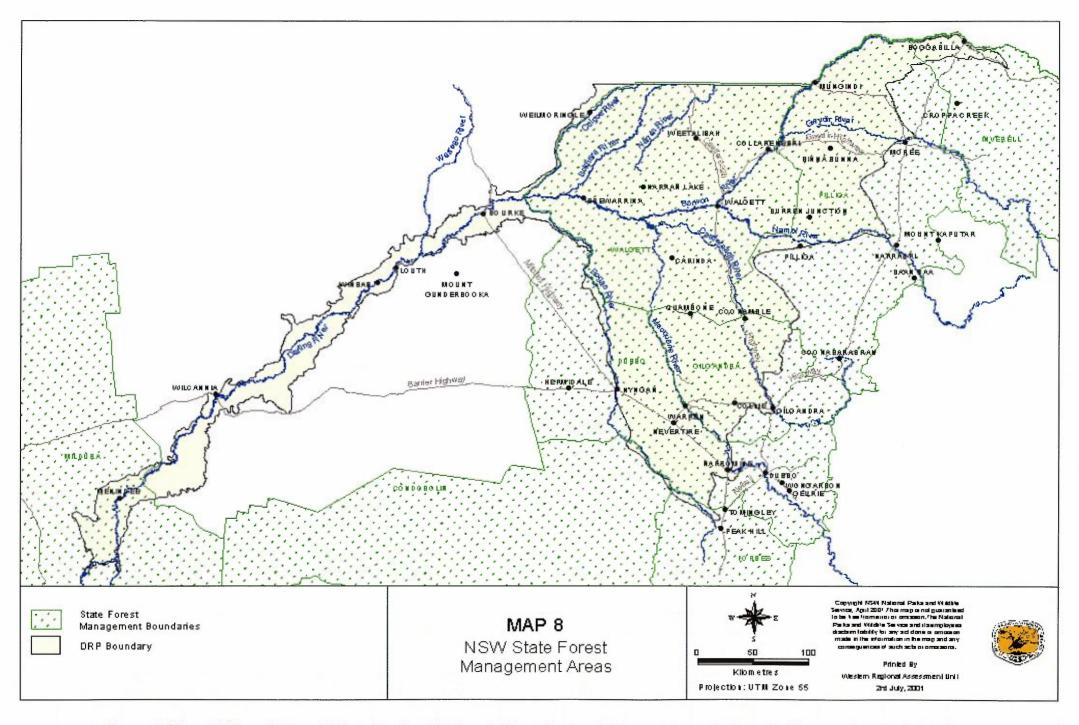


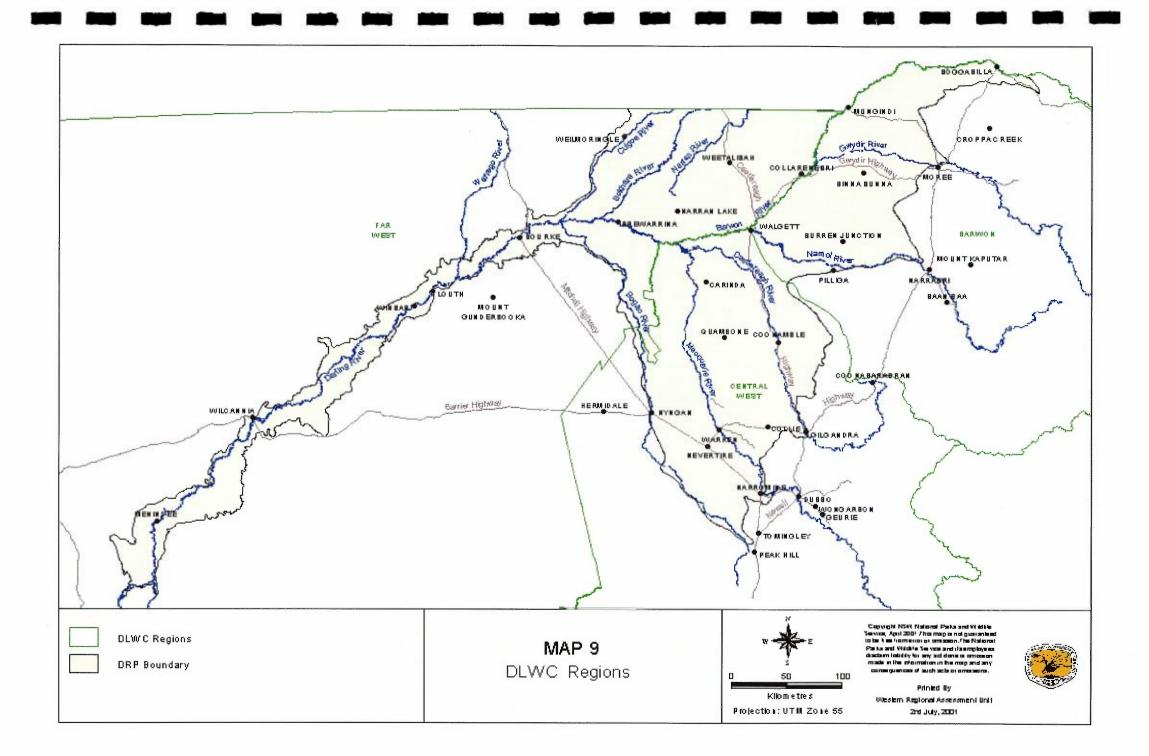


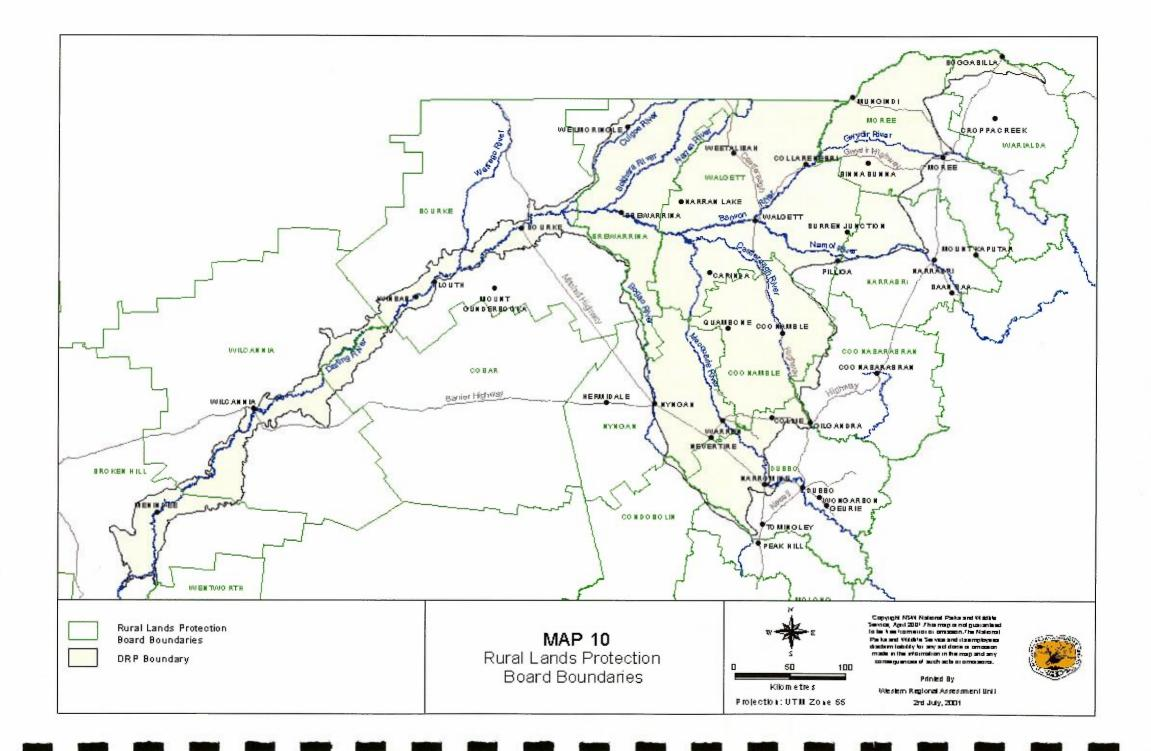


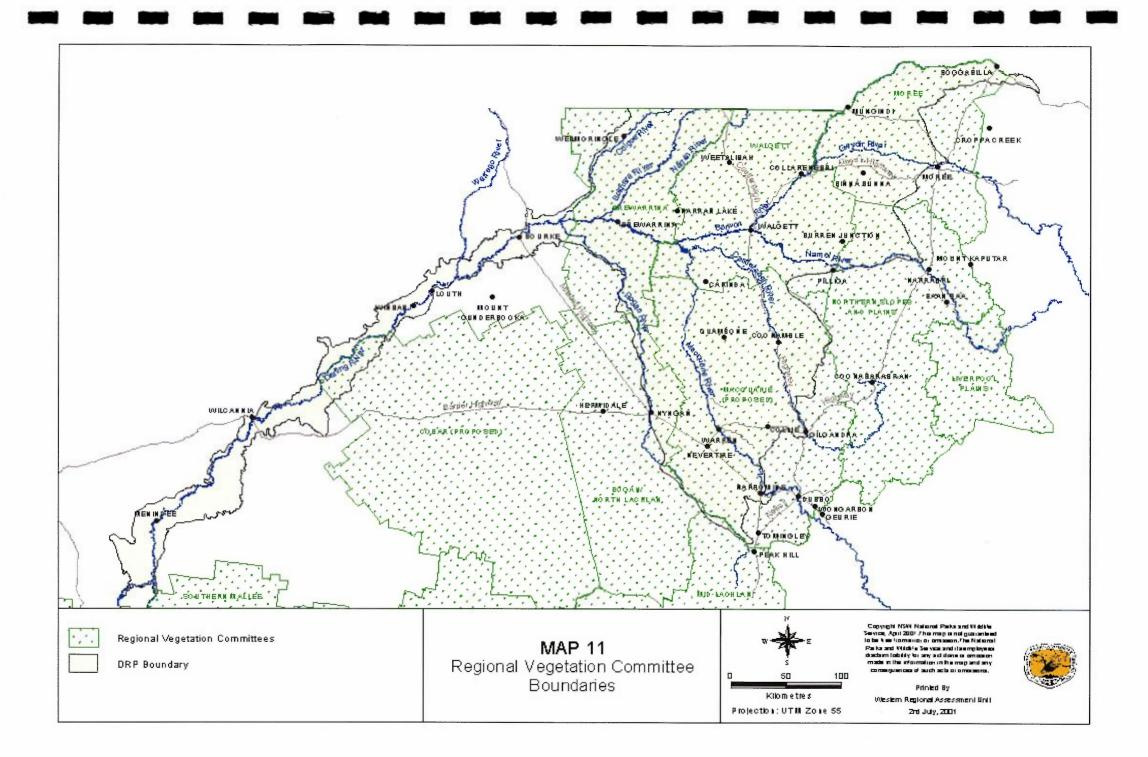


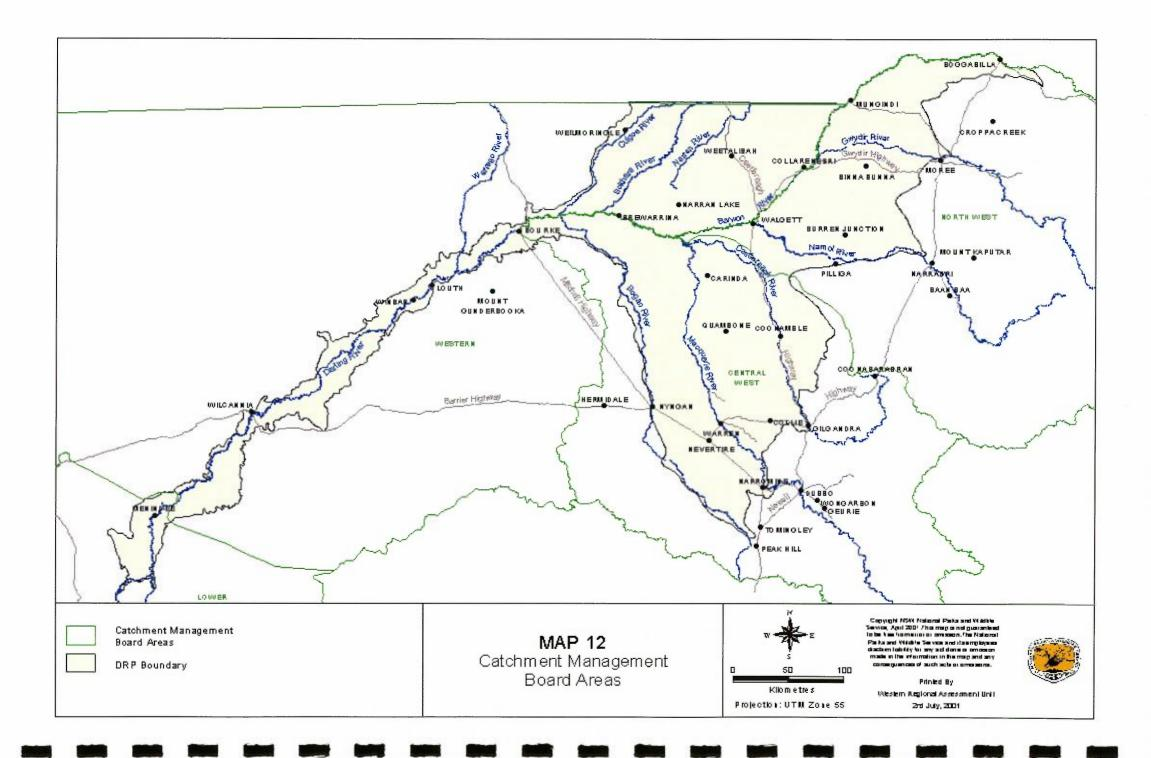


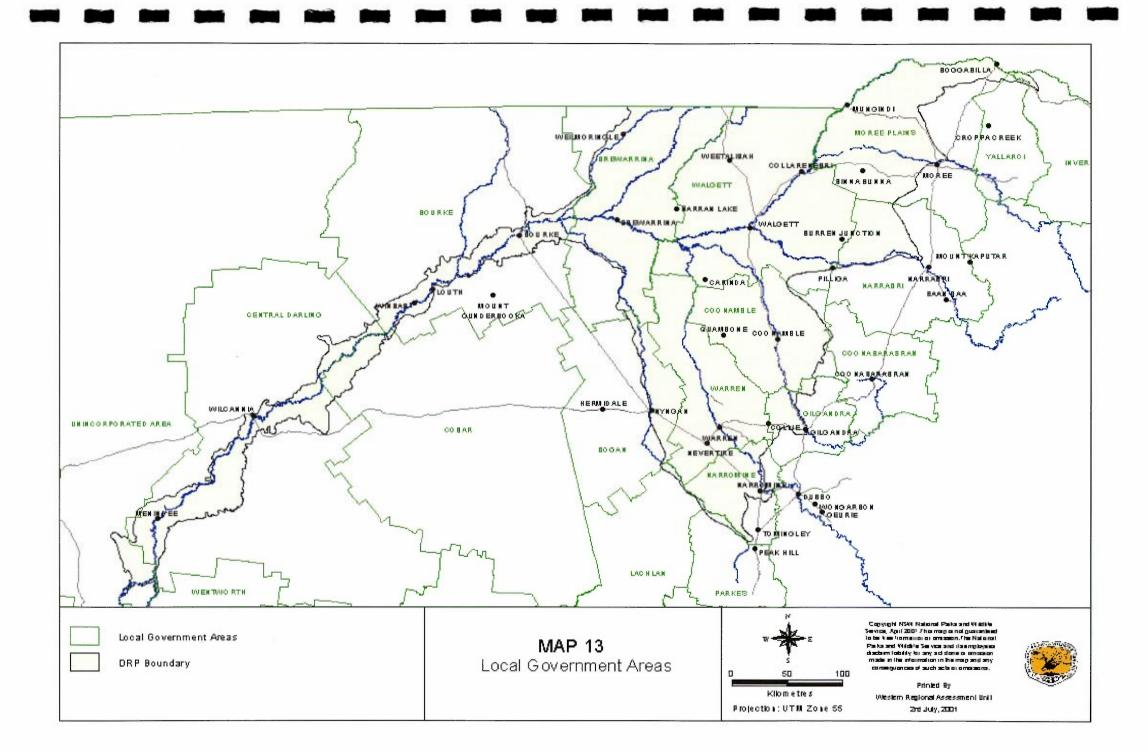


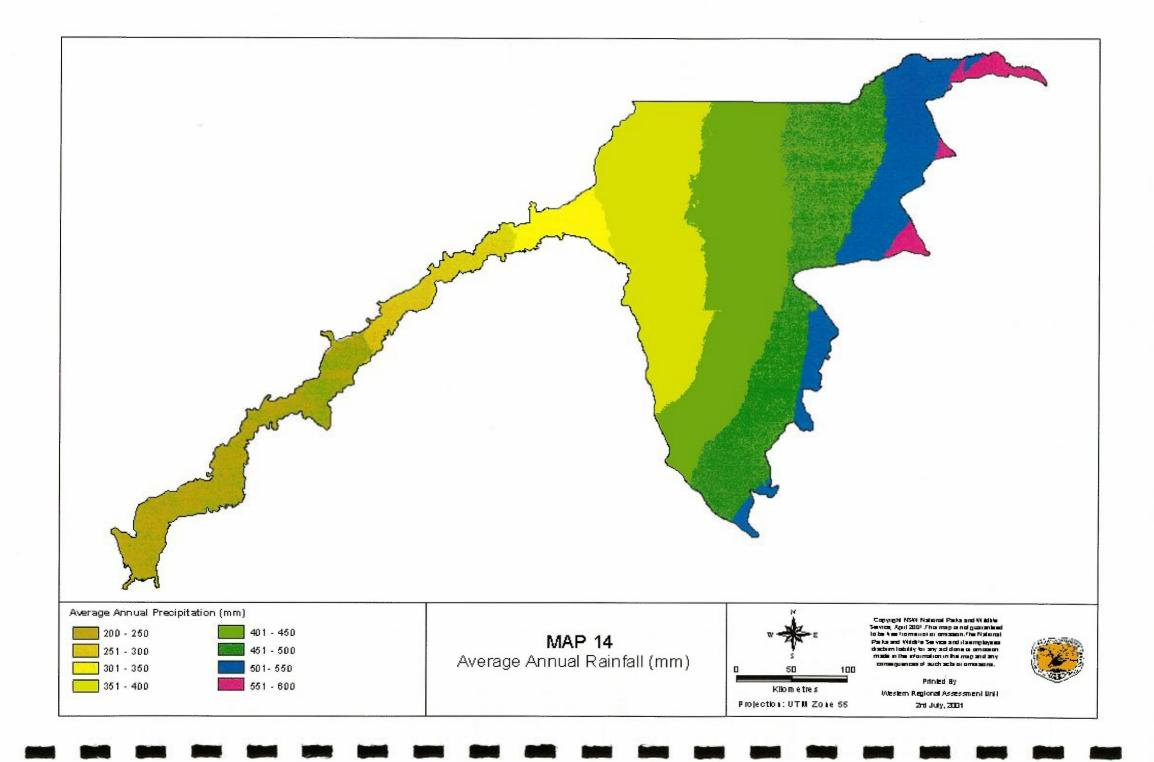


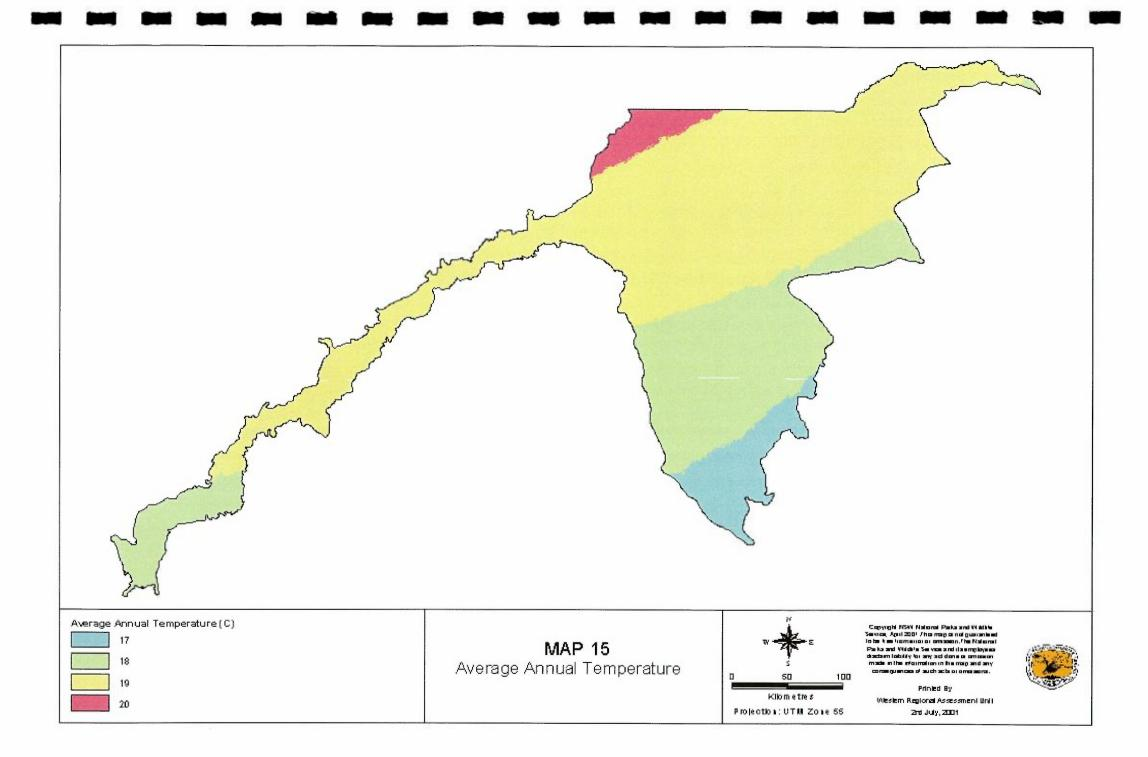


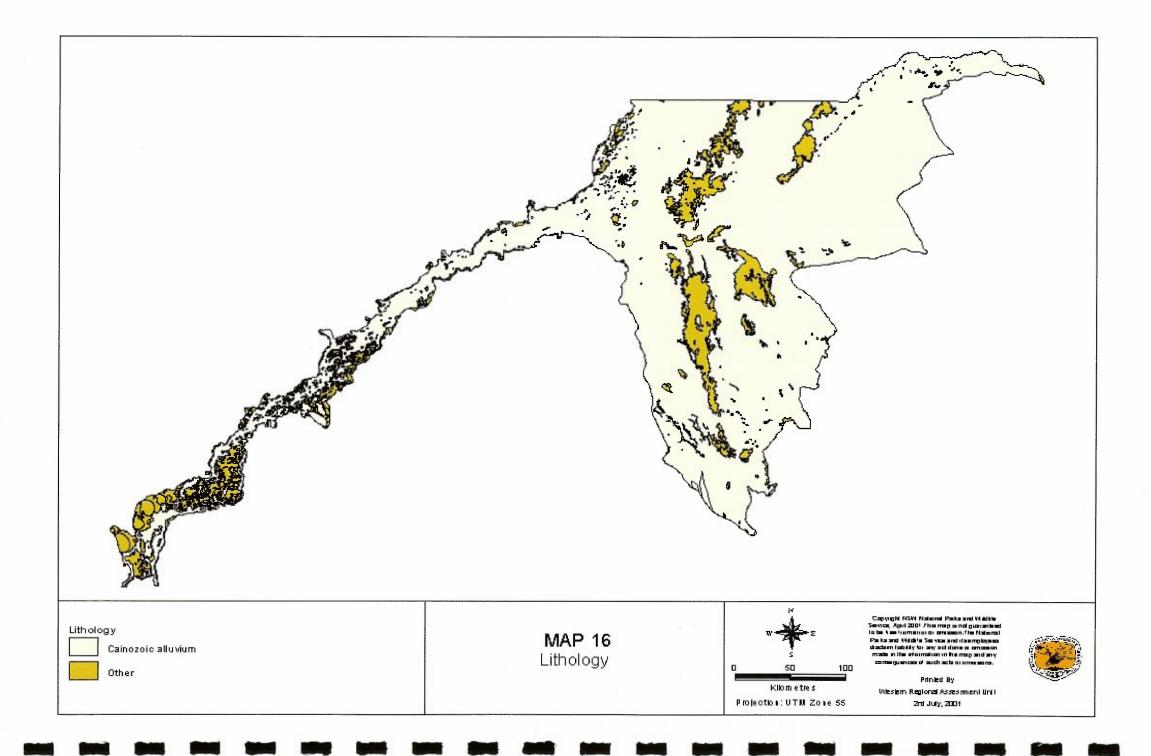


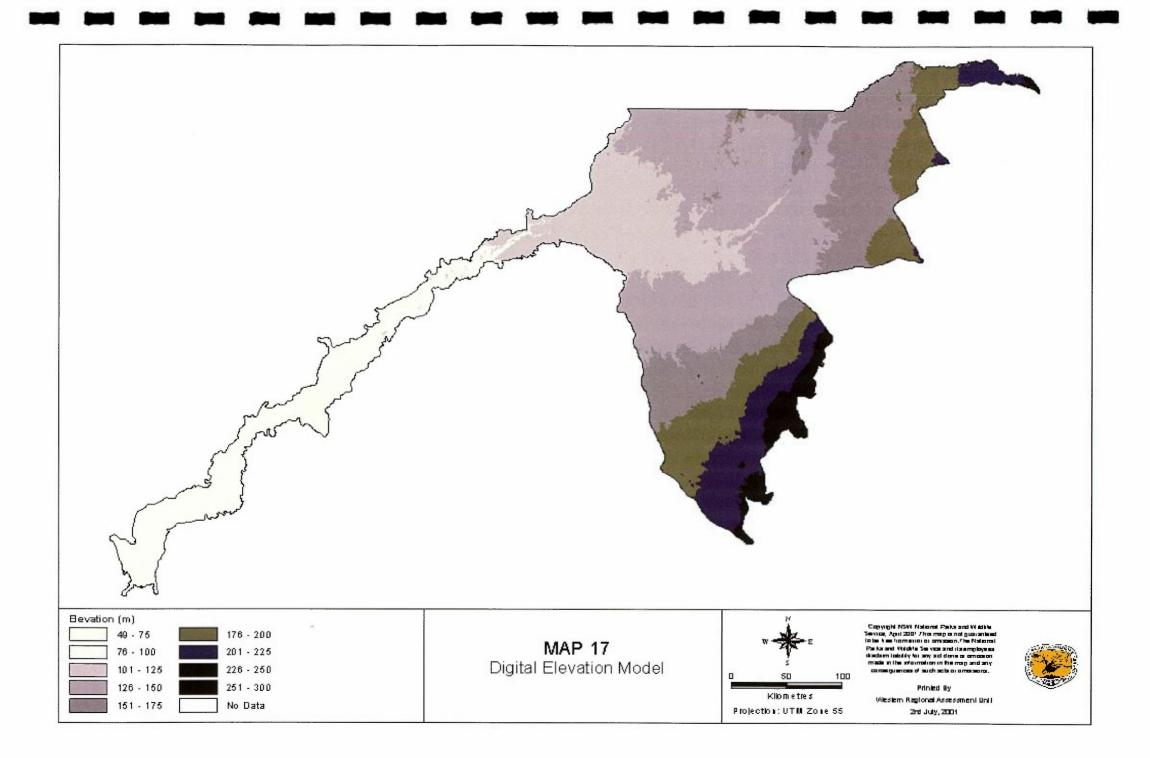


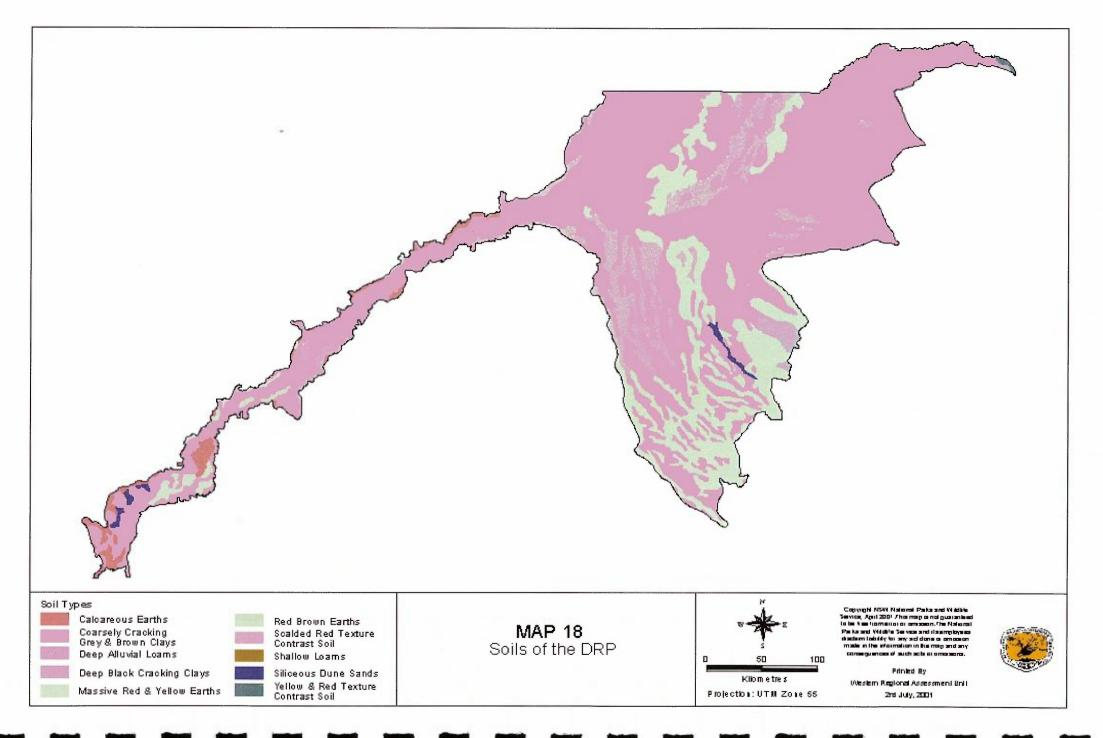


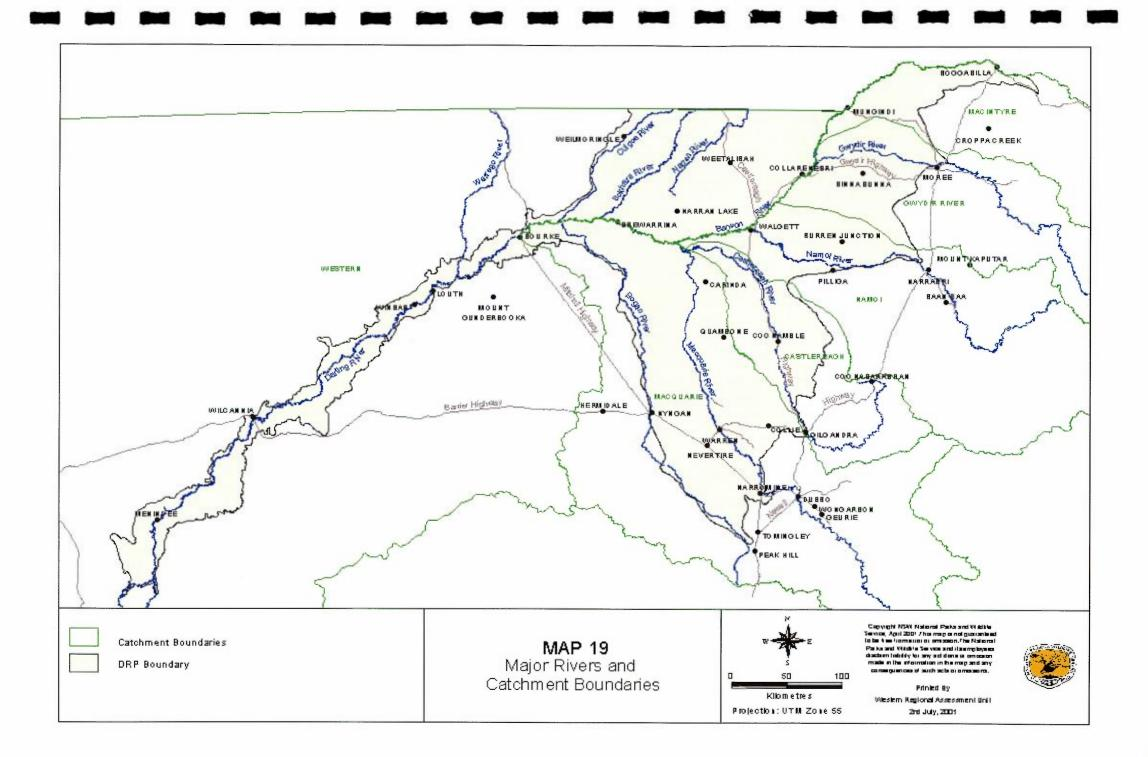


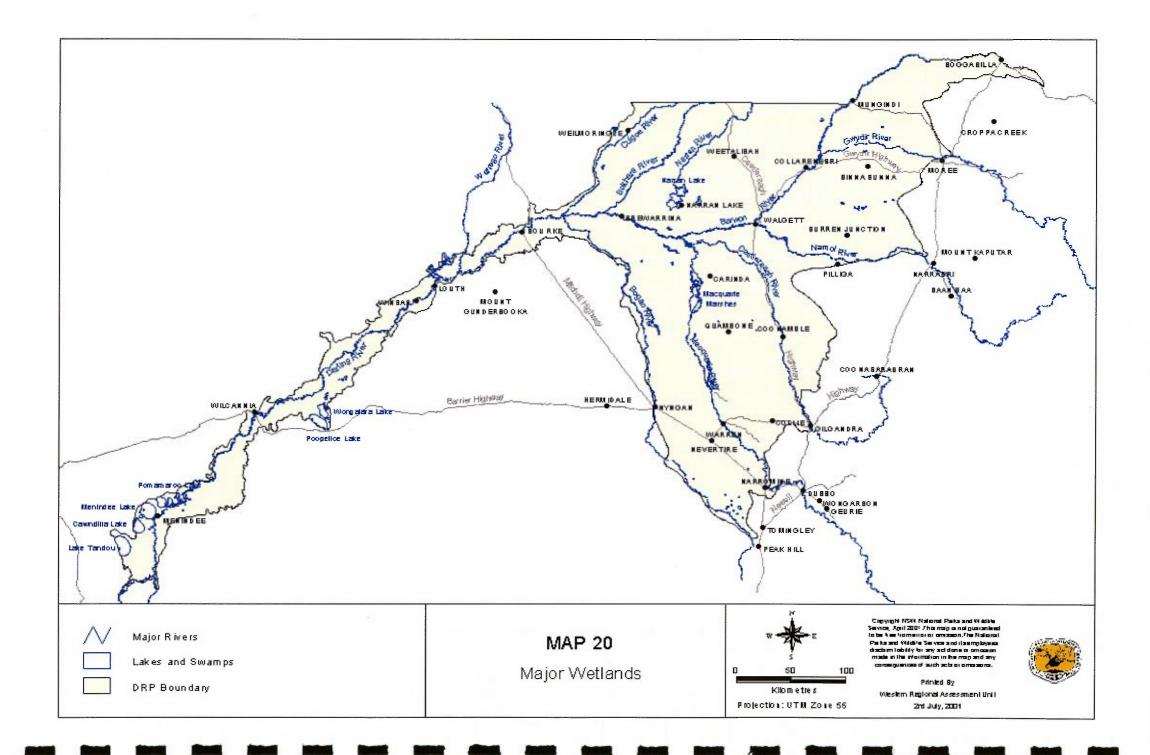


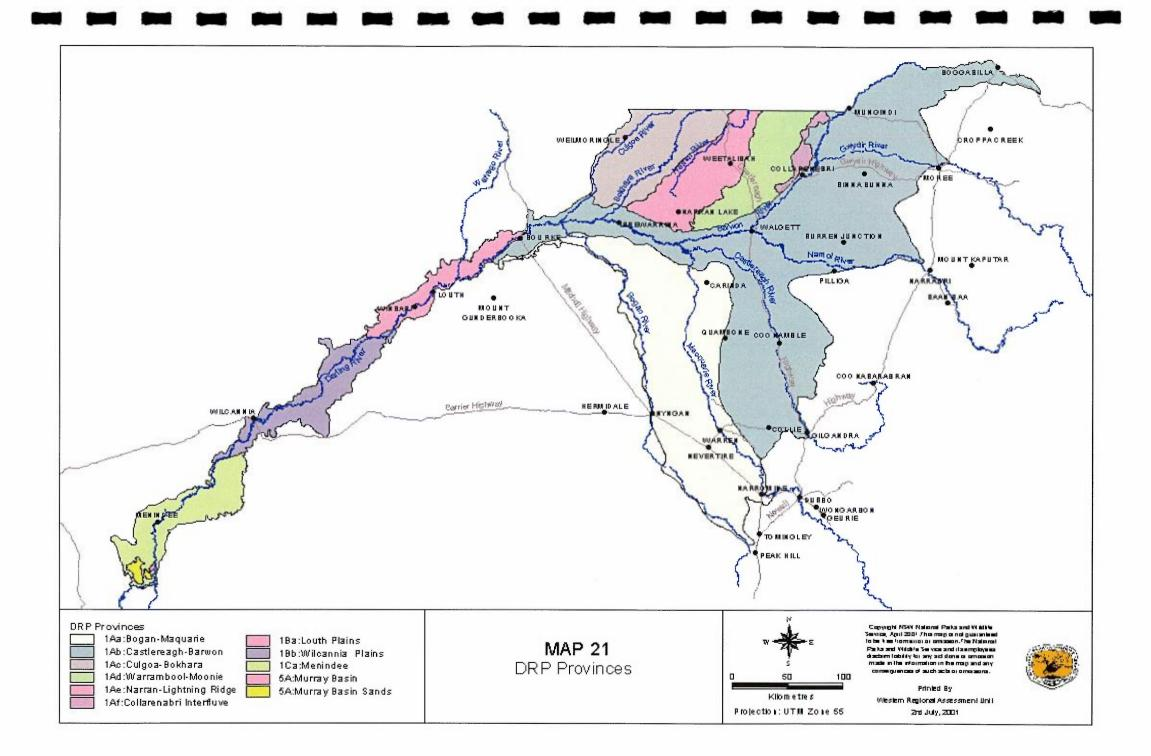


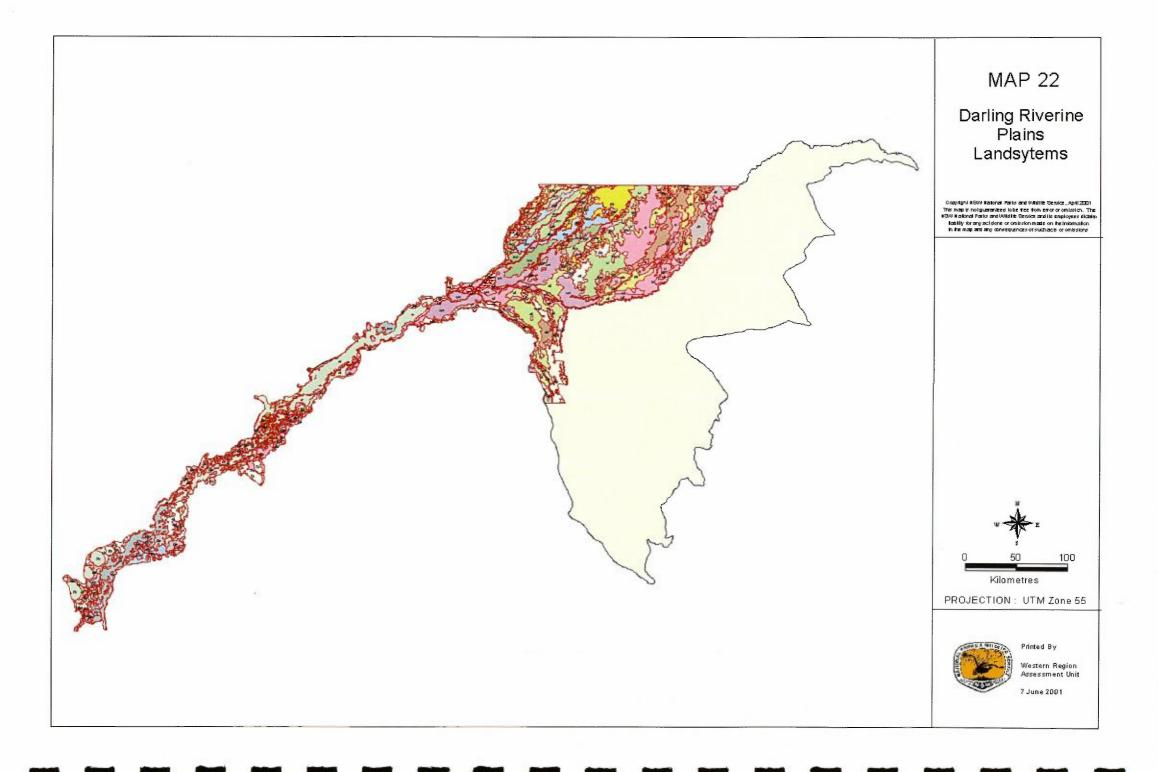


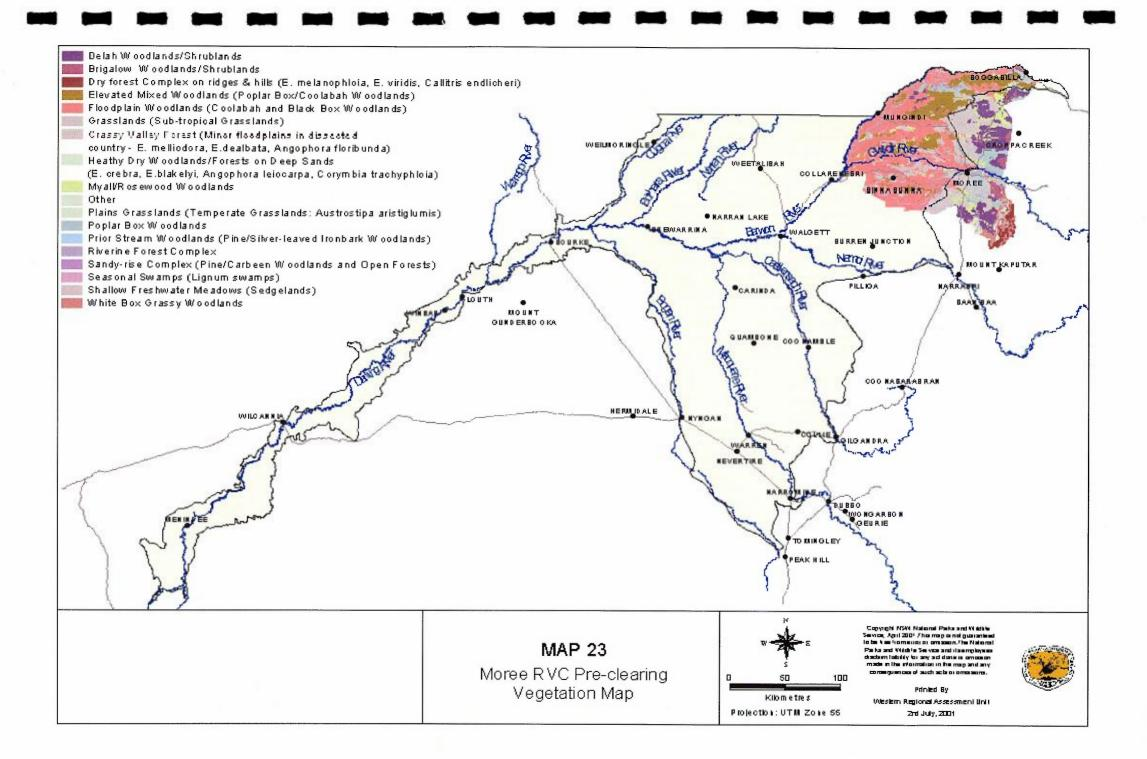


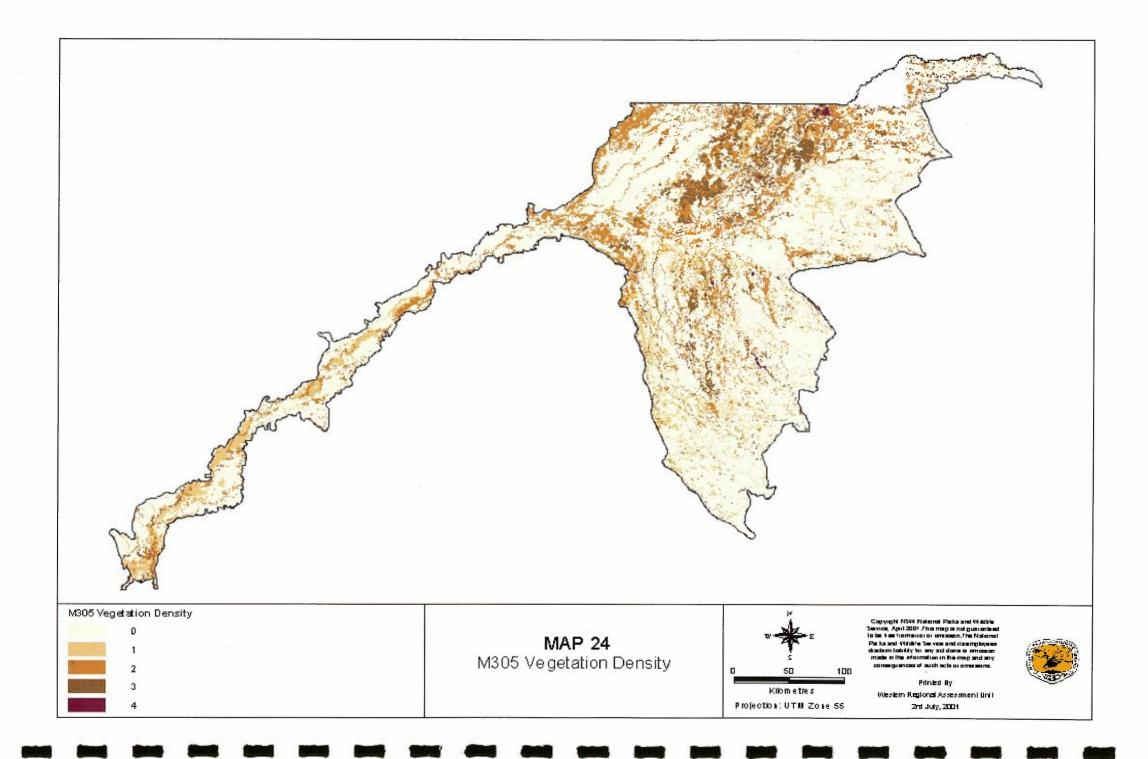


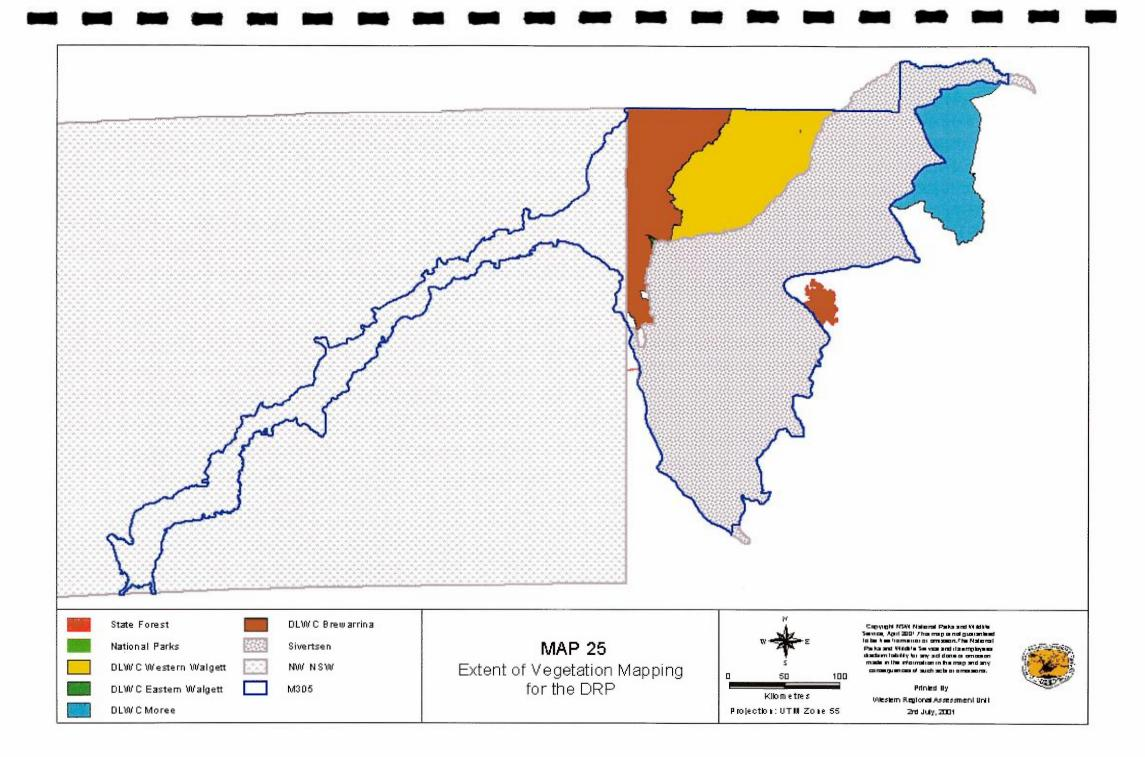


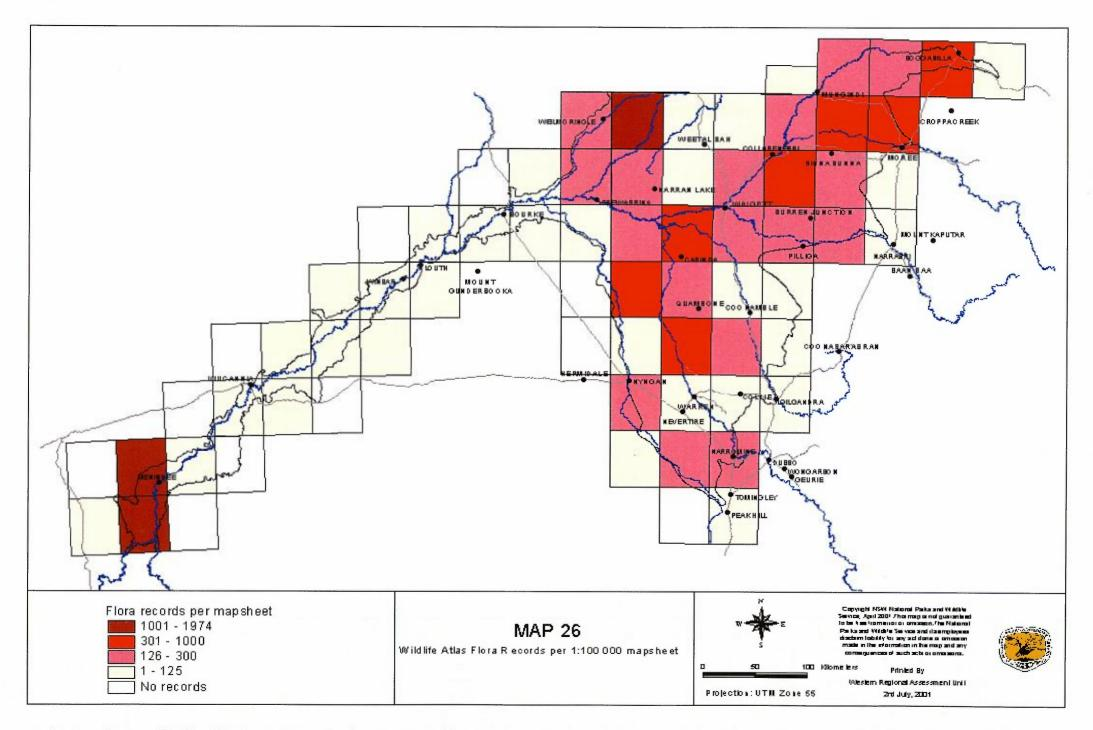












.

