BASIC ASSESSMENT FOR THE PROPOSED AGGENEYS 2 SEF AND ASSOCIATED INFRASTRUCTURE:

FAUNA & FLORA SPECIALIST STUDY





PRODUCED FOR SAVANNAH ENVIRONMENTAL



Simon.Todd@3foxes.co.za
March 2019

EXECUTIVE SUMMARY

ABO Wind Aggeneys 2 PV (Pty) Ltd is proposing the establishment of a 100MW commercial Photovoltaic (PV) solar energy facility (SEF) and associated infrastructure, called Aggeneys 2, on the Remainder of the Farm Bloemhoek 61, situated in the Namakwa Municipality in the Northern Cape Province near Aggeneys. As the site falls within the Springbok REDZ, a Basic Assessment (BA) process is required for authorisation. Savannah Environmental has appointed 3Foxes Biodiversity Solutions to provide a specialist terrestrial biodiversity EIA study of the project site as part of the required BA process.

A field assessment as well as a desktop review of the available ecological information for the area was conducted in order to identify and characterise the ecological features of the project site. The vegetation of the Aggeneys project site consists of Bushmanland Arid grassland which is a very extensive vegetation type. As Bushmanland Arid Grassland is one of the most extensive vegetation types in South Africa, the loss of habitat within this vegetation type due to renewable energy development is not considered a significant threat at this point. However, as there are numerous planned renewable energy facilities in the area, a major concern associated with the development would be around the impacts on landscape connectivity more locally. The major corridors of the area, such as the Koa River valley south of the site and the mountain chain north of the site would however not be impacted by the current development and are also still largely free from development impact more generally. The location of the current project adjacent to the Loop 10 road is also a mitigating circumstance which would serve to reduce the cumulative impact associated with the current development.

In terms of fauna, there are few species of conservation concern that are likely to be present or abundant at the site and the primary impact of the development on fauna would be some habitat loss for the more common resident species. As such, no high long-term post-mitigation impacts on fauna are expected to occur as a result of the Aggeneys 2 development. Overall, there are no potential impacts associated with the proposed development that are considered to be of high significance and which cannot be mitigated to an acceptable level. As such, there are no fatal flaws or other major impediments from an ecological perspective that should prevent the development from going ahead.

Impact Statement

The development footprint of the Aggeneys 2 facility is restricted to low and moderate sensitivity habitat associated with Bushmanland Arid Grassland which is a highly extensive vegetation type typically with low levels of diversity. There are no highly sensitive features within the development footprint and the affected area is considered suitable for development. As such, there are no impacts associated with the Aggeneys 2 facility that cannot be mitigated to a low level. Although cumulative impacts in the wider Aggeneys area are currently on the increase due to the expansion of the mine at Black Mountain and the proliferation of solar PV

facilities in the area, these still occupy a small proportion of the wider area and the contribution of the current development to cumulative impact would be low and is considered acceptable. As such there are no fatal flaws or high post-mitigation impacts that should prevent the development from proceeding. Based on the layout provided for the assessment, the Aggeneys 2 facility can be supported from a terrestrial ecology point of view.

CONTENTS

Execu	tive S	ummary	.2
Conte	nts		.4
Compl	iance	with Appendix 6 of the 2014 EIA Regulations, as Amended	.6
Short	CV/St	ummary of Expertise – Simon Todd	.7
Specia	alist D	eclaration	.8
1	INTE	RODUCTION	.9
Scope	of S	itudy	.9
1.1	Asse	essment Approach & Philosophy	11
1.2	Rele	evant Aspects of the Development	13
2	MET	HODOLOGY	14
2.1	Data	a Sourcing and Review	14
2.2		Visits & Field Assessment	
2.3		sitivity Mapping & Assessment	
2.4	San	npling Limitations and Assumptions	16
3		CRIPTION OF THE AFFECTED ENVIRONMENT- BASELINE	
3.1	Broa	ad-Scale Vegetation Patterns	17
3.2	Hab	itats & Plant Communities	19
3.3	Liste	ed and Protected Plant Species	23
3.4	Fau	nal Communities	24
3.4	.1	Mammals	24
3.4	.2	Reptiles	24
3.4	.3	Amphibians	25
3.5	Criti	ical Biodiversity Areas & Broad-Scale Processes	25
3.6	Curi	rent Baseline & Cumulative Impact	28
3.7	Site	Sensitivity Assessment	29
4	IDE	NTIFICATION & NATURE OF IMPACTS	30
4.1	Ider	ntification of Potential Impacts and Damaging Activities	31
5	ASS	ESSMENT OF IMPACTS	31
5.1	Agg	eneys Development 1	32
5.1	.1	Planning & Construction Phase	32
5.1	.2	Operational Phase Impacts	34
5.1	.3	Decommissioning Phase	36
5.1	.4	Cumulative Impacts	38

Fauna & Flora Specialist BA Report

6	CONCLUSION & RECOMMENDATIONS	40
7	Activities for Inclusion the Draft EMPr	42
8	REFERENCES	46
9	Annex 1. List of Plants	47
10	Annex 2. List of Mammals	52
11	Annex 3. List of Reptiles	55
12	Annex 4. List of Amphibians	57

COMPLIANCE WITH APPENDIX 6 OF THE 2014 EIA REGULATIONS, AS AMENDED

Require	ements of Appendix 6 – GN R326 2014 EIA Regulations, 7 April 2017	Addressed in the Specialist Report	
1. (1) A specialist report prepared in terms of these Regulations must contain-			
	details of-		
,	i. the specialist who prepared the report; and	6	
	ii. the expertise of that specialist to compile a specialist report including a		
	curriculum vitae;		
b)	a declaration that the specialist is independent in a form as may be specified by		
۵,	the competent authority;	7	
c)	an indication of the scope of, and the purpose for which, the report was prepared;	Section 1	
<u> </u>	(cA) an indication of the quality and age of base data used for the specialist	Occilor 1	
		Section 2	
	report;	Section 2	
	(aD) a description of existing impacts on the city aumulative impacts of the		
	(cB) a description of existing impacts on the site, cumulative impacts of the	Section 3	
-1\	proposed development and levels of acceptable change;		
d)	the date and season of the site investigation and the relevance of the season to	Section 2.3	
- 1	the outcome of the assessment;		
e)	a description of the methodology adopted in preparing the report or carrying out	Section 2	
	the specialised process inclusive of equipment and modelling used;		
f)	details of an assessment of the specific identified sensitivity of the site related to		
	the <u>proposed</u> activity <u>or activities</u> and its associated structures and infrastructure,	Section 3	
	inclusive of a site plan identifying site alternatives;		
g)	an identification of any areas to be avoided, including buffers;	Section 3	
h)	a map superimposing the activity including the associated structures and		
	infrastructure on the environmental sensitivities of the site including areas to be	Section 3	
	avoided, including buffers;		
i)	a description of any assumptions made and any uncertainties or gaps in	Continu 0.0	
•	knowledge;	Section 2.3	
j)	a description of the findings and potential implications of such findings on the	On atlant O	
•	impact of the proposed activity or activities;	Section 3	
k)	any mitigation measures for inclusion in the EMPr;	Section 5	
1)	any conditions for inclusion in the environmental authorisation;	Section 5	
	any monitoring requirements for inclusion in the EMPr or environmental		
,	authorisation;	Section 5	
n)	a reasoned opinion-		
,	i. whether the proposed activity, activities or portions thereof should be		
	authorised;		
	(iA) regarding the acceptability of the proposed activity or activities and		
	(in) regarding the acceptability of the proposed activity of activities and	Section 6	
	ii. if the opinion is that the proposed activity, activities or portions thereof	Section 0	
	should be authorised, any avoidance, management and mitigation measures that should be included in the EMPr, and where applicable,		
	· · · · · · · · · · · · · · · · · · ·		
۵۱	the closure plan;		
0)	a description of any consultation process that was undertaken during the course	See Main Report	
	of preparing the specialist report;	•	
p)	a summary and copies of any comments received during any consultation	See Main Report	
	process and where applicable all responses thereto; and		
q)	any other information requested by the competent authority.		
	re a government notice gazetted by the Minister provides for any protocol or		
minimum information requirement to be applied to a specialist report, the requirements N/A			
as indica	ated in such notice will apply.		

SHORT CV/SUMMARY OF EXPERTISE - SIMON TODD



Simon Todd is Director and principal scientist at 3Foxes Biodiversity Solutions and has over 20 years of experience in biodiversity measurement, management and assessment. He has provided specialist ecological input on more than 200 different developments distributed widely across the country. This includes input on the Wind and Solar SEA (REDZ) as well as the Eskom Grid Infrastructure (EGI) SEA and Karoo Shale Gas SEA. He is on the National Vegetation Map Committee as representative of the Nama and Succulent Karoo Biomes. Simon Todd is a recognised ecological expert and is a past chairman and current deputy chair of the Arid-Zone Ecology Forum. He is registered with the South African Council for Natural Scientific Professions (No. 400425/11).

A selection of recent work is as follows:

Strategic Environmental Assessments

Co-Author. Chapter 7 - Biodiversity & Ecosystems - Shale Gas SEA. CSIR 2016.

Co-Author. Chapter 1 Scenarios and Activities – Shale Gas SEA. CSIR 2016.

Co-Author – Ecological Chapter – Wind and Solar SEA. CSIR 2014.

Co-Author – Ecological Chapter – Eskom Grid Infrastructure SEA. CSIR 2015.

Contributor – Ecological & Conservation components to SKA SEA. CSIR 2017.

Recent Specialist Ecological Studies in the Vicinity of the Current Site

- Kathu Solar PV Facility. Fauna and Flora EIA Process. Cape EAPrac 2015.
- Mogobe Solar PV Facility. Fauna and Flora EIA Proces. Cape EAPrac 2015.
- Logoko Solar PV Facility. Fauna and Flora EIA Proces. Cape EAPrac 2015.
- RE Capital 10 Solar Power Plant, Postmasburg. Fauna and Flora EIA Proces. Cape EAPrac 2015.
- Walk-through study of Kumba Iron Ore expansion area at Dingleton, Northern Cape. MSA Group. 2017.
- Adams PV Project EIA process and follow-up vegetation survey. Aurora Power Solutions. 2016.
- Mamatwane Compilation Yard. Fauna and Flora EIA process. ERM. 2013.
- Olifantshoek-Emil 132kV power line. Fauna and Flora BA process. Savannah Environmental 2017.

SPECIALIST DECLARATION

I, ..Simon Todd....., as the appointed independent specialist, in terms of the 2014 EIA Regulations, hereby declare that I:

- I act as the independent specialist in this application;
- I perform the work relating to the application in an objective manner, even if this results in views and findings that are not favourable to the applicant;
- regard the information contained in this report as it relates to my specialist input/study to be true and correct, and do not have and will not have any financial interest in the undertaking of the activity, other than remuneration for work performed in terms of the NEMA, the Environmental Impact Assessment Regulations, 2014 and any specific environmental management Act;
- I declare that there are no circumstances that may compromise my objectivity in performing such work;
- I have expertise in conducting the specialist report relevant to this application, including knowledge of the Act, Regulations and any guidelines that have relevance to the proposed activity;
- I will comply with the Act, Regulations and all other applicable legislation;
- I have no, and will not engage in, conflicting interests in the undertaking of the activity;
- I have no vested interest in the proposed activity proceeding;
- I undertake to disclose to the applicant and the competent authority all material information in my
 possession that reasonably has or may have the potential of influencing any decision to be taken with
 respect to the application by the competent authority; and the objectivity of any report, plan or
 document to be prepared by myself for submission to the competent authority;
- I have ensured that information containing all relevant facts in respect of the specialist input/study was distributed or made available to interested and affected parties and the public and that participation by interested and affected parties was facilitated in such a manner that all interested and affected parties were provided with a reasonable opportunity to participate and to provide comments on the specialist input/study;
- I have ensured that the comments of all interested and affected parties on the specialist input/study were considered, recorded and submitted to the competent authority in respect of the application;
- all the particulars furnished by me in this specialist input/study are true and correct; and
- I realise that a false declaration is an offence in terms of regulation 48 and is punishable in terms of section 24F of the Act.

Signature of the specialist:
Name of Specialist:Simon Todd
Date:20 March 2019

1 INTRODUCTION

ABO Wind Aggeneys 2 PV (Pty) Ltd is proposing the establishment of a 100MW commercial Photovoltaic (PV) solar energy facility (SEF) and associated infrastructure, called Aggeneys 2, on the Remainder of Farm Bloemhoek 61, in the Northern Cape Province. As the development area falls within the Springbok REDZ, a Basic Assessment (BA) process would be required for authorisation. A grid connection to the nearby Aggeneys Substation would also be required, but this will be assessed through an independent BA process. Savannah Environmental (Pty) Ltd has appointed 3Foxes Biodiversity Solutions to provide a specialist terrestrial biodiversity BA study of the project site as part of the required BA process.

The purpose of the Aggeneys 2 Terrestrial Biodiversity BA Specialist Report is to describe and detail the ecological features of the project site; provide an assessment of the ecological sensitivity of the project site; and identify the likely impacts that would be associated with the development of a solar energy facility on the project site. Two site visits as well as a desktop review of the available ecological information for the area were conducted in order to identify and characterise the ecological features of the project area. This information is used to derive an ecological sensitivity map which has been used to inform the layout of the development. Impacts are assessed for the pre-construction, construction, operation, and decommissioning phases of the development. A variety of avoidance and mitigation measures associated with each identified impact are recommended to reduce the likely impact of the development, which should be included in the EMPr for the development. The full scope of study is detailed below.

SCOPE OF STUDY

The scope of the study includes the following activities:

- a description of the environment that may be affected by the activity and the manner in which the environment may be affected by the proposed development
- a description and evaluation of environmental issues and potential impacts (incl. using direct, indirect and cumulative impacts) that have been identified
- a statement regarding the potential significance of the identified issues based on the evaluation of the issues/impacts
- an indication of the methodology used in determining the significance of potential environmental impacts
- an assessment of the significance of direct indirect and cumulative impacts in terms of the following criteria:
 - the nature of the impact, which shall include a description of what causes the effect, what will be affected, and how it will be affected

- the extent of the impact, indicating whether the impact will be local (limited to the immediate area or site of the proposed development), regional, national or international
- the duration of the impact, indicating whether the lifetime of the impact will be
 of a short-term duration (0-5 years), medium-term (5- 15 years), long-term
 (> 15 years, where the impact will cease after the operational life of the
 activity), or permanent
- o the probability of the impact, describing the likelihood of the impact actually occurring, indicated as improbable (low likelihood) probable (distinct possibility), highly probable (most likely), or definite (impact will occur regardless of any preventable measures)
- the severity/beneficial scale indicating whether the impact will be very severe/beneficial (a permanent change which cannot be mitigated/permanent and significant benefit with no real alternative to achieving this benefit), severe/beneficial (long-term impact that could be mitigated/long-term benefit), moderately severe/beneficial (medium- to long-term impact that could be mitigated/ medium- to long-term benefit), slight, or have no effect
- o the significance which shall be determined through a synthesis of the characteristics described above and can be assessed as low medium or high
- o the status which will be described as either positive, negative or neutral
- the degree to which the impact can be reversed
- o the degree to which the impact may cause irreplaceable loss of resources
- o the degree to which the impact can be mitigated
- a description and comparative assessment of all alternatives
- recommendations regarding practical mitigation measures for potentially significant impacts, for inclusion in the Environmental Management Programme (EMPr)
- an indication of the extent to which the issue could be addressed by the adoption of mitigation measures
- a description of any assumptions uncertainties and gaps in knowledge
- an environmental impact statement (EIS) which contains:
 - o a summary of the key findings of the EIA;
 - an assessment of the positive and negative implications of the proposed development;
 - a comparative assessment of the positive and negative implications of identified alternatives.

General Considerations:

- Disclose any gaps in information or assumptions made.
- Identify recommendations for mitigatory measures to minimise impacts.
- · Outline additional management guidelines.
- Provide monitoring requirements, mitigation measures and recommendations in a table format as input into the EMPr for faunal related issues.

A description of the potential impacts of the development and recommended mitigation measures are to be provided, which will be separated into the following project phases:

- Preconstruction and Construction
- Operational Phase
- Decommissioning Phase

1.1 ASSESSMENT APPROACH & PHILOSOPHY

This assessment is conducted according to the 2014 EIA Regulations (Government Notice Regulation 326, as amended) in terms of the National Environmental Management Act (Act 107 of 1998) as amended (NEMA), as well as best-practice guidelines and principles for biodiversity assessment as outlined by Brownlie (2005) and De Villiers et al. (2005). This includes adherence to the following broad principles:

- That a precautionary and risk-averse approach be adopted towards projects which may result in substantial detrimental impacts on biodiversity and ecosystems, especially the irreversible loss of habitat and ecological functioning in threatened ecosystems or designated sensitive areas: i.e. Critical Biodiversity Areas (as identified by systematic conservation plans, Biodiversity Sector Plans or Bioregional Plans) and Freshwater Ecosystem Priority Areas.
- Demonstrate how the proponent intends complying with the principles contained in section 2 of the National Environmental Management Act, 1998 (Act No. 107 of 1998), as amended (NEMA), which, amongst other things, indicates that environmental management should:
 - In order of priority aim to: avoid, minimise or remedy disturbance of ecosystems and loss of biodiversity;
 - Avoid degradation of the environment;
 - Avoid jeopardising ecosystem integrity;
 - Pursue the best practicable environmental option by means of integrated environmental management;
 - Protect the environment as the people's common heritage;
 - Control and minimise environmental damage; and

 Pay specific attention to management and planning procedures pertaining to sensitive, vulnerable, highly dynamic or stressed ecosystems.

These principles serve as guidelines for all decision-making concerning matters that may affect the environment. As such, it is incumbent upon the proponent to show how the proposed development would comply with these principles and thereby contribute towards the achievement of sustainable development as defined by the NEMA.

In order to adhere to the above principles and best-practice guidelines, the following approach forms the basis for the study approach and assessment philosophy:

The study will include data searches, desktop studies, site walkovers / field survey of the property and baseline data collection, describing:

 A description of the broad ecological characteristics of the site and its surrounds in terms of any mapped spatial components of ecological processes and/or patchiness, patch size, relative isolation of patches, connectivity, corridors, disturbance regimes, ecotones, buffering, viability, etc.

In terms of **pattern**, the following will be identified or described:

Community and ecosystem level

- The main vegetation type, its aerial extent and interaction with neighbouring types, soils or topography
- Threatened or vulnerable ecosystems (cf. SA vegetation map/National Spatial Biodiversity Assessment, fine-scale systematic conservation plans, etc)

Species level

- Red Data Book (RDB) species (giving location if possible using GPS)
- The viability of an estimated population size of the RDB species that are present (include the degree of confidence in prediction based on availability of information and specialist knowledge, i.e. High=70-100% confident, Medium 40-70% confident, Low 0-40% confident)
- The likelihood of other RDB species, or species of conservation concern, occurring in the vicinity (include degree of confidence)

Fauna

- Describe and assess the terrestrial fauna present in the area that will be affected by the proposed development.
- Conduct a faunal assessment that can be integrated into the ecological study.
- Describe the existing impacts of current land use as they affect the fauna.
- Clarify species of special concern (SSC) and that are known to be:
 - endemic to the region;

- that are considered to be of conservational concern;
- that are in commercial trade (CITES listed species);
- or, are of cultural significance.
- Provide monitoring requirements as input into the EMPr for faunal related issues.

Other pattern issues

- Any significant landscape features or rare or important vegetation associations such as seasonal wetlands, alluvium, seeps, quartz patches or salt marshes in the vicinity.
- The extent of alien plant cover of the project site, and whether the infestation is the result of prior soil disturbance such as ploughing or quarrying (alien cover resulting from disturbance is generally more difficult to restore than infestation of undisturbed sites).
- The condition of the project site in terms of current or previous land uses.

In terms of **process**, the following will be identified or described:

- The key ecological "drivers" of ecosystems on the project site and in the vicinity, such as fire.
- Any mapped spatial component of an ecological process that may occur at the project site or in its vicinity (i.e. *corridors* such as watercourses, upland-lowland gradients, migration routes, coastal linkages or inland-trending dunes, and *vegetation boundaries* such as edaphic interfaces, upland-lowland interfaces or biome boundaries).
- Any possible changes in key processes, e.g. increased fire frequency or drainage/artificial recharge of aquatic systems.
- Furthermore, any further studies that may be required during or after the EIA process will be outlined.
- All relevant legislation, permits and standards that would apply to the proposed development will be identified.
- The opportunities and constraints for proposed development will be described and shown graphically on an aerial photograph, satellite image or map delineated at an appropriate level of spatial accuracy.

1.2 RELEVANT ASPECTS OF THE DEVELOPMENT

ABO Wind Aggeneys 2 PV (Pty) Ltd is proposing to develop a 100MW solar energy facility on the Remaining Extent of the Farm Bloemhoek 61 (the project site), which is located approximately 16km east of Aggeneys in the Namakwa District Municipality in the Northern Cape Province.

The proposed project will comprise the following key infrastructure and components:

- Arrays of PV panels (static or tracking PV system) with a contracted capacity of up to 100MW.
- Mounting structures to support the PV panels.
- On-site inverters (to convert the power from Direct Current (DC) to Alternating Current (AC)), and distribution power transformers.
- An on-site substation to facilitate the connection between the project and the Eskom electricity grid.
- Cabling between the project's components (to be laid underground where practical).
- Site Offices and Maintenance Buildings, including workshop areas for maintenance and storage.
- Temporary laydown area.
- Main access road to the site, internal access roads and fencing around the development area.

2 METHODOLOGY

2.1 DATA SOURCING AND REVIEW

Data sources from the literature consulted and used where necessary in the study includes the following:

Vegetation:

- Vegetation types and their conservation status were extracted from the South African National Vegetation Map (Mucina & Rutherford 2006 and 2012 Powrie update) as well as the National List of Threatened Ecosystems (2011), where relevant.
- Information on plant species recorded for the broad area around the site was
 extracted from the SANBI POSA database hosted by SANBI. The species list was
 derived from a considerably larger area than the project site, but this is necessary
 to ensure a conservative approach as well as counter the fact that the project site
 itself or the immediate area has not been well sampled in the past.
- The IUCN conservation status of the species in the list was also extracted from the database and is based on the Threatened Species Programme, Red List of South African Plants (2018).

Ecosystem

• Critical Biodiversity Areas (CBAs) were extracted from the Northern Cape Critical Biodiversity Areas Map (Oosthuysen & Holness 2016).

- Freshwater and wetland information was extracted from the National Freshwater Ecosystem Priority Areas assessment (NFEPA) (Nel et al. 2011).
- Important catchments and protected areas expansion areas were extracted from the National Protected Areas Expansion Strategy 2008 (NPAES).

Fauna

- Lists of mammals, reptiles and amphibians which are likely to occur at the project site were derived based on distribution records from the literature and Animal Demography Unit (ADU) Virtual Museum spatial database (http://vmus.adu.org.za/).
- Literature consulted includes Branch (1988) and Alexander and Marais (2007) for reptiles, Du Preez and Carruthers (2009) for amphibians, Friedmann and Daly (2004) and Skinner and Chimimba (2005) for mammals.
- Apart from the literature sources, additional information on fauna was extracted from the Animal Demography Unit (ADU) web portal http://vmus.adu.org.za
- The faunal species lists provided are based on species which are known to occur in the broad geographical area, as well as a preliminary assessment of the availability and quality of suitable habitat at the project site.
- The conservation status of mammals is based on the IUCN Red List Categories (EWT/SANBI 2016), while reptiles are based on the South African Reptile Conservation Assessment (Bates et al. 2013) and amphibians on Minter et al. (2004) as well as the IUCN (2018).

2.2 SITE VISITS & FIELD ASSESSMENT

The site was visited initially on the 16th of June 2018 and then several site condition checks were conducted at the site to verify the field conditions and ensure that the site could be sampled at an optimal time of year as per DEA requirement. The final site visit was conducted on the 5th to 8th of April 2019. During the site visits, the different biodiversity features, habitat, and landscape units present at the site were identified and mapped in the field. Specific features visible on the satellite imagery of the site were also marked for field inspection and were verified and assessed during the site visit. Walk-through-surveys were conducted within representative areas across the different habitat units identified and all plant and animal species observed were recorded. Active searches for reptiles and amphibians were also conducted within habitats likely to harbour or be important for such. The presence of sensitive habitats such as stands of large trees, pans or rocky outcrops were noted in the field where present and recorded on a GPS.

2.3 Sensitivity Mapping & Assessment

An ecological sensitivity map of the site was produced by integrating the available ecological and biodiversity information available in the literature and various spatial databases with

mapping based on the satellite imagery as well as personal knowledge of the project site. This includes delineating different habitat units identified on the satellite imagery and assigning likely sensitivity values to the units based on their ecological properties, conservation value and the potential presence of species of conservation concern. The ecological sensitivity of the different units identified in the mapping procedure was rated according to the following scale:

- Low Areas of natural or transformed habitat with a low sensitivity where there is likely to be a negligible impact on ecological processes and terrestrial biodiversity.
 Most types of development can proceed within these areas with little ecological impact.
- Medium- Areas of natural or previously transformed land where the impacts are likely
 to be largely local and the risk of secondary impact such as erosion low. These areas
 usually comprise the bulk of habitats within an area. Development within these areas
 can proceed with relatively little ecological impact provided that appropriate mitigation
 measures are taken.
- High Areas of natural or transformed land where a high impact is anticipated due to
 the high biodiversity value, sensitivity or important ecological role of the area. These
 areas may contain or be important habitat for faunal species or provide important
 ecological services such as water flow regulation or forage provision. Development
 within these areas is undesirable and should only proceed with caution as it may not
 be possible to mitigate all impacts appropriately.
- Very High/No-Go Critical and unique habitats that serve as habitat for rare/endangered species or perform critical ecological roles. These areas are essentially no-go areas from a developmental perspective and should be avoided as much as possible.

2.4 SAMPLING LIMITATIONS AND ASSUMPTIONS

The current study included two sites visits with associated field assessment which took place across different seasons as well as a desktop study. This serves to significantly reduce the limitations and assumptions required for the study. During the period of the current assessment, the vegetation was in a reasonably good condition for sampling at the time of the first field assessment as there had been some late season rainfall prior to the initial field assessment. Although the second field assessment took place during the typical wet season for the area, conditions were relatively poor as there has been a prolonged drought in the area with very little rain in the preceding period. Although it is likely that some forbs and annuals were missed during the field assessment, there are few species of concern within the affected area and this is not seen as a significant limitation of the current study. In addition, the species of concern which occur in the area are associated with specific habitats such as quartz patches and these were not observed within the development footprint or where present were inspected in the field and were not observed to have any species of concern.

Although conditions were not ideal for the field assessment, the consultant has extensive experience in the area, having worked on most of the adjacent properties on solar or mining projects over the past few years. This information is used to inform the current study where appropriate. This serves to reduce the required assumptions for the study to an acceptable level.

In terms of fauna, there are always some limitations present due to the relatively short duration of the site visits and the difficultly in confirming the presence of many species. However, the consultant is very familiar with the fauna of the area, having worked extensively in the area on various projects over the course of several years. This includes camera trapping surveys on the adjacent properties and within similar habitats to those affected by the current study. In terms of the available databases, many remote areas have not been well-sampled in the past with the result that the species lists derived from the available spatial databases for the area do not always adequately reflect the actual fauna present at the project site. This is acknowledged as a limitation of the study, however, it is substantially reduced given the previous experience in the area. In order to further reduce this limitation, and ensure a conservative approach, the species lists derived for the project site from the literature were obtained from an area significantly larger than the project site and are likely to include a much wider array of species than actually occur at the project site. This is a cautious and conservative approach which takes the study limitations into account.

3 DESCRIPTION OF THE AFFECTED ENVIRONMENT- BASELINE

3.1 Broad-Scale Vegetation Patterns

According to the national vegetation map (Mucina & Rutherford 2006, 2012 Powrie Update), the project site is restricted to the Bushmanland Sandy Grassland vegetation type (Figure 1). However, according to the as yet unpublished 2017 Vegmap, the affected area has been reclassified as falling within the Bushmanland Arid Grassland vegetation type. As the Bushmanland Sandy Grassland vegetation type characteristically occurs on dunes or deep red sands dominated by *Stipagrostis brevifolia*, this does not align well with the features and vegetation of the development footprint and it is clear that the most recent reclassification to Bushmanland Arid Grassland can be considered the most representative interpretation of the vegetation of the affected area. Bushmanland Sandy Grassland is still present at the site but is restricted to the area south of the development footprint within the Koa River valley.

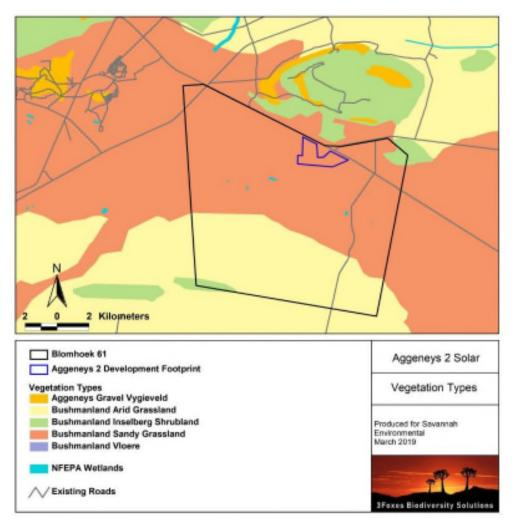


Figure 1. Broad-scale overview of the vegetation in and around the Aggeneys 2 site. The vegetation map is an extract of the national vegetation map as produced by Mucina and Rutherford (2006/2012), and also includes drainage lines and wetlands delineated under the NFEPA assessment (Nel et al. 2011). Although the map indicates that the site falls within the Bushmanland Sandy Grassland vegetation type, this is not correct and the vegetation rather consists of Bushmanland Arid Grassland.

The Bushmanland Arid Grassland vegetation type is an extensive vegetation type and is the second most extensive vegetation type in South Africa, occupying an area of 45 478 km2. It extends from the study area around Aggeneys in the east to Prieska in the west. It is associated largely with red-yellow apedal (without structure), freely drained soils, with a high base status and mostly less than 300mm deep. Due to the arid nature of the unit which receives between 70 and 200 mm annual rainfall, it has not been significantly impacted by intensive agriculture and more than 99% of the original extent of the vegetation type is still intact. Mucina & Rutherford (2006) list 6 endemic species for the vegetation type which is a

relatively low number given the extensive nature of the vegetation type. Although a description of the dominant and characteristic species associated with this vegetation type is provided in Mucina & Rutherford, this is not repeated here, as the actual vegetation as observed at the site is described in Section 3.2. Given the large extent of Bushmanland Arid Grassland, the development would not significantly impact the extent of intact habitat of this vegetation type.

Although there are a variety of other vegetation types in the area, these are outside of the development footprint and would not be directly affected by the development and as a result are not considered in any further detail here.

3.2 HABITATS & PLANT COMMUNITIES

The habitats of the broader site are described and illustrated below. This includes habitats that are not within the development footprint. These are included here in order to provide the broader context of the site and place the affected area within the proper context of the surrounding landscape.

Bushmanland Sandy Grassland Dunes

To the south of the site is the Koa River valley which consists largely of undulating red dunes. Dominant species include grasses such as *Stipagrostis ciliata*, *S.brevifolia*, *Cladoraphis spinosa*, *Leucophrys mesocoma* and *Brachiaria glomerata*; shrubs such as *Phaeoptilum spinosum*, *Rhigozum trichotomum* and *Hermannia gariepina* and forbs such as *Limeum sulcatum*, *Requienia sphaerosperma*, *Sesamum capense*, *Tribulis cristatus*, *Citrullus lanatus*, *Asparagus retrofractus* and *Gisekia pharnacioides* var *pharnacioides*. This is considered to be a sensitive habitat that is not suitable for development, firstly due to the general sensitivity of the habitat to disturbance and secondly as this is the known habitat of the Red Lark. Under the final layout assessed, the dunes are more than 1km from the development footprint and would not be affected by the development.



Figure 2. The red dunes which occur south of the development area are sensitive and not considered suitable for development and would not be affected.

Rocky Outcrops



Figure 3. The small rocky outcrop which occurs immediately north of the Aggeneys 2 footprint area and has specifically been excluded from the development footprint.

There is a small rocky outcrop north of the Aggeneys 2 footprint area which has specifically been excluded from the development footprint. Although this is small and not considered to be of particular importance within the context of the local landscape, it contributes to the diversity of the plains as it represents a small isolated island of rocky habitat that is not available elsewhere south of the Loop 10 road. It is considered to be of higher sensitivity than the surrounding plains as it is likely to be hotspot of reptile and small mammal diversity. The development layout avoids this feature and provides a sufficient buffer to allow faunal movement between the outcrop and larger rocky hills north of the site.

Sandy Plains



Figure 4. The southern parts of the Aggeneys 2 footprint consist of open plains dominated by perennial grasses with scattered woody shrubs. This is not considered to be a sensitive habitat.

Between the deep sands of the Koa River valley and the shallow pediments which occur around the base of the Gamsberg and adjacent inselbergs north of the site, is a band of shallow, relatively coarse red sands dominated by perennial grasses with scattered shrubs. This includes the southern parts of the Aggeneys 2 footprint. Dominant species include the grasses Stipagrostis ciliata, S.obtusa, S.anomala and Aristida adscenionis, and low woody shrubs such as Hermannia spinosa, Lycium cinereum, Salsola rabieana, Asparagus capensis, Galenia africana, Melolobium candicans, Eriocephalus spinescens, Zygophyllum retrofractum, Pteronia glomerata, Rhigozum trichotomum and Aptosimum spinescens. The abundance of listed or protected species within this habitat is low and apart from a low density of Hoodia gordonii, no other significant species were observed. As this habitat is widely available in the area, it

is not considered sensitive and the development of the affected area would generate low ecological impacts on local fauna and flora.

Gravel Plains



Figure 5. Looking south from near the northern boundary of the Aggeneys 2 site, showing the low vegetation cover that typically occurs on the shallow soils along the northern margin of the site.

Towards the Loop 10 road the soils of the site are shallow and usually skeletal over ferricrete, which is often exposed. The vegetation cover in this area is usually low, with large bare areas where the ferricrete is exposed. Common and dominant species include grasses such as Stipagrostis ciliata, S.obtusa, S.anomala, Aristida adscenionis and Enneapogon scaber, and low woody shrubs such as Hermannia spinosa, Lycium cinereum, Salsola rabieana, Asparagus capensis, Galenia africana, Tetragonia arbuscula, Eriocephalus spinescens, Zygophyllum retrofractum, Pteronia glomerata, Rhigozum trichotomum and Aptosimum spinescens as well as forbs such as Zygophyllum simplex, Tribulis zeyheri, Leysera tenella, Galenia sarcophylla, Hypertelis salsoloides, Sesamum capense, Gazania lichtensteinii, Augea capensis and Mesembryanthemum crystalinum. Areas of exposed ferricrete in the Agggeneys area may contain soil pockets with species of concern present such as various Conophytum or Lithops species. However, the areas of exposed ferricrete at the site were inspected in the field and no such species were observed within the development footprint, although Lithops julii subsp fulleri was observed near the Loop 10 road some distance west of the development footprint. The abundance of listed or protected species within this habitat is low and no species of concern were observed within the development footprint within this habitat.

3.3 LISTED AND PROTECTED PLANT SPECIES

Although there are a large number of listed and protected plant species known from the wider area, these are associated with specific habitats and vegetation types which do not occur within the study area. The Gamsberg as well as the other massifs and hills in the area generally contain a high abundance of species of concern, and these are often associated with the Aggeneys Gravel Vygieveld vegetation type or specific habitats such as quartzite outcrops and gravel plains. Within the site no such habitats were observed to occur and species of conservation concern present are restricted to more widespread species such as the provincially protected *Boscia foetida* subsp *foetida*, and *Hoodia gordonii*. The areas of exposed ferricrete can also frequently contain species of concern such as various *Lithops* and *Conophytum*, but no such species were observed within the development footprint, although *Lithops julii* subsp *fulleri* was observed some distance west of the Aggeneys 2 footprint area (Figure 6). Overall, the abundance of plant species of conservation concern within the site is low and no significant impacts on such species can be expected.



Figure 6. *Lithops julii* subsp *fulleri* was observed on the gravel plains near to the Loop 10 road. This area was however demarcated as a no-go area for development and the current

layout avoids this area entirely.

3.4 FAUNAL COMMUNITIES

3.4.1 Mammals

The mammalian community at the project site is likely to be of moderate to low diversity. Although more than 50 species of terrestrial mammals are known from the wider area, the extent and habitat diversity of the project site is too low to support a very wide range of mammals. Species that can be confirmed present in the area based on camera trapping and previous site visits to the area include Caracal, Black-backed Jackal, African Wildcat, Cape Fox, Chacma Baboon, Rock Hyrax, South African Ground Squirrel, Steenbok, Duiker, Springbok, Gemsbok, Cape Porcupine, Yellow Mongoose, Cape Grey Mongoose, Small-spotted Genet, Striped Polecat, Cape Hare, Springhare, Aardvark, Aardwolf and Round-eared Elephant Shrew.

Species associated with the rocky outcrops of the area include Rock Hyrax, Klipspringer, Pygmy Rock Mouse, Namaqua Rock Mouse and Western Rock Elephant Shrew. The open plains which characterise the development area are likely to be dominated by species associated with open hard or sandy ground such as various gerbils including the Hairy-footed Gerbil, Cape Hare, Steenbok, Cape Fox, Bat-eared Fox, Aardvark and Aardwolf. There are also burrows of Ground Squirrels and Yellow Mongoose at the site and these appear to be the most common fauna within the development area. There are no areas of particular significance for mammals at the site as the habitat is repetitive and broadly homogenous.

Two listed species may occur in the area, the Black-footed Cat *Felis nigripes* (Vulnerable) and Leopard *Panthera pardus* (Vulnerable). Given the extremely low cover at the site it is not likely that Leopard are present within the affected area. The habitat is however broadly suitable for the Black-footed Cat, which favours a mix of open and more densely vegetated areas. This species is however widely distributed across the arid and semi-arid areas of South Africa and the development would not amount to a significant amount of habitat loss for this species.

The major impact associated with the development of the site for mammals would be habitat loss for resident species and potentially some disruption of the broad-scale connectivity of the landscape.

3.4.2 Reptiles

Although reptile diversity in the broader area is high with as many as 60 species known from the area, only a fraction of this is likely to be present within the site. A large proportion of the reptiles of the area consist of species associated with the inselbergs and rocky hills along the Orange River and would not occur on the open plains characteristic of the site. More typical plains species are likely to dominate the study area such as Verrox's Tent Tortoise *Psammobates tentorius verroxii*, Namaqua Sand Lizard *Pedioplanis namaquensis*, Spotted Desert Lizard *Meroles suborbitalis*, Southern Rock Agama *Agama atra* and Plain Sand Lizard *Pedioplanis inornata*.

As with mammals, there are not likely to be any highly significant impacts on reptiles outside of some habitat loss resulting from the development. There are no specialized reptile habitats within the development footprint which is restricted to the open plains habitat which is widespread in the area. Some species such as geckos will probably increase within the development on account of the increased vertical structure and shelter provided by the panels and their supports and other associated buildings of the development.

3.4.3 Amphibians

Only eight frog species are known from the area around the site and even this is a gross overestimate of the number of amphibian species likely to be present within the site. There are few freshwater features present and only species able to live independently of water will be present at the site. As such the only species likely to be present within the site would be the Karoo Toad *Vandijkophrynus gariepensis*. Given the very low likely abundance of amphibians at the site, impacts on amphibians are likely to be local in extent and of low significance.

3.5 CRITICAL BIODIVERSITY AREAS & BROAD-SCALE PROCESSES

An extract of the Northern Cape Critical Biodiversity Areas map for the study area is depicted below in Figure 7. The development area lies within an Ecological Support Area, which are generally areas identified as important buffer areas for CBAs or which may be important for ecological processes such as landscape connectivity. Development within these areas should take cognisance of these factors and ensure that the overall functioning of the ESA is not compromised. In the current case, it is not clear why the area has been identified as an ESA, but presumably this is due to the large amount of CBAs in the area and the need to buffer these areas and ensure connectivity of the landscape. The area to the west of the site is the Vedanta Black Mountain "Game Camp" and is a CBA2 as is the dune system of the Koa River south of the site. To the north of the site is the Gamsberg massif and the other adjacent mountains, which are all classified as CBA1 on account of the high biodiversity value of this area. The proposed development site lies adjacent to the Loop 10 road, which would decrease its value for fauna and is within an area with low flora diversity and low abundance of species of conservation concern. As there are still extensive intact areas in the immediate area that would not be affected by development, it is highly unlikely that the development of the

Aggeneys 2 development would impact the functioning of the adjacent CBAs. As such, the development is considered acceptable in terms of its potential impact on CBAs and the broad-scale ecological functioning of the area.

In terms of conservation planning, the site does not fall within a Northern Cape Protected Area Expansion Strategy Focus Area (NC-PAES) and as such is not currently considered important for meeting conservation targets. The site does fall within the older Kamiesberg-Bushmanland-Augrabies Focus Area of the 2011 NPAES. This has however been superseded by the 2016 NPAES. While the draft 2016 NPAES policy document is publically available, the associated spatial coverages are still not currently available for public download and as result it is difficult to tell whether the site falls within the current focus areas, although it appears to fall within a gap within these areas. While there are certainly a large amount of significant biodiversity features within the wider Aggeneys area that have been earmarked for conservation area expansion, the development area falls within a low-value habitat that in its own right is clearly not a local or regional priority.

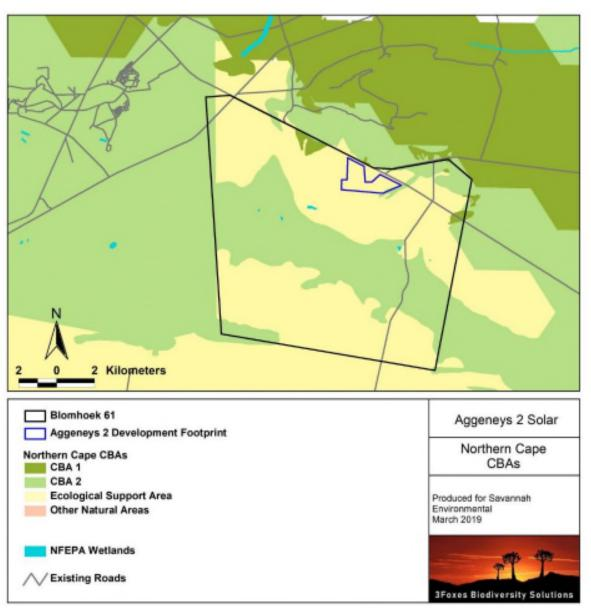


Figure 7. Extract of the Northern Cape Critical Biodiversity Areas map for the study area, showing that the site falls within an ESA but does not impact any CBAs.

3.6 CURRENT BASELINE & CUMULATIVE IMPACT

The potential for cumulative impact in the area is a potential concern given the large number of different proposed renewable energy developments in the area and the status of the area as a REDZ. Although there are currently few preferred bidders, the projects are concentrated around the Aggeneys area and in the longer-term a node of development is likely to occur in this area (Figure 88). The total estimated direct footprint of the existing approved projects is estimated at as much as 9000ha, should all proposed projects in the area get built. This is largely concentrated within the open plains habitat of the Bushmanland Arid Grassland vegetation type, which is a widespread habitat of low fauna and flora diversity. As Bushmanland Arid Grassland is one of the most extensive vegetation types in South Africa, the loss of 9000ha of this vegetation type is not significant regionally and the major concern would be around the impacts on landscape connectivity more locally. The location of the current project adjacent to the Loop 10 road is certainly a mitigating circumstance which would serve to reduce the cumulative impact associated with the development. In addition, the major corridors of the area, such as the Koa River valley south of the site and the mountain chain north of the site would not be impacted by the current development and are also still largely free from development impact more generally. As the wider area is still largely free from development, the capacity of the area to support development is still considered generally quite high and given the broad-scale that most ecological processes in this area operate over, the current levels of habitat fragmentation are still considered low and not a threat to ecological processes in the area. The contribution of the current project at 250ha is considered relatively low and would result in a low additional contribution to cumulative impact in the area and as such is considered acceptable.

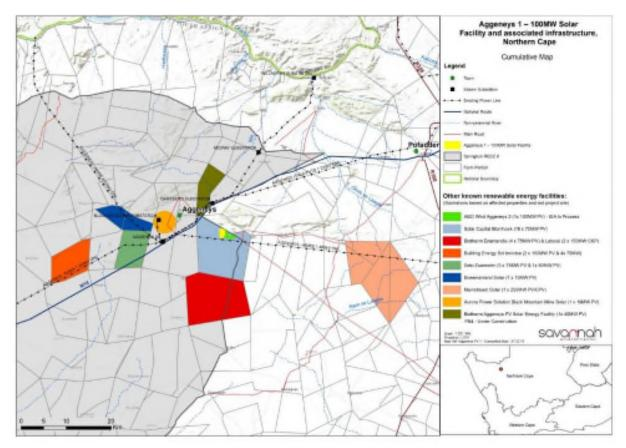


Figure 8. Map of renewable energy development facilities as well as current applications for the wider study area. It is important to note that the map indicates the affected properties and not the extent of the facilities themselves.

3.7 SITE SENSITIVITY ASSESSMENT

The sensitivity map for the development area associated with Aggeneys 2 is illustrated below in Figure 7. The development footprint is restricted to low sensitivity areas. The development area has low diversity of fauna and flora, with a low abundance of species of conservation concern and is considered suitable for the development. It is important to note that the final development area was identified based on a site screening exercise that included the whole Bloemhoek 61 property with the aim of identifying those areas where there were the least conflict with biodiversity pattern and process. Sensitive features present in the area that would not be impacted include the dune system and deep sands of the Koa River valley south of the site, the mountains north of the site and several areas of Aggeneys Gravel Vygieveld on the plains and lower slopes of the hills north and west of the site. There are no highly significant biodiversity features within the development footprint and no likely impacts associated with the development that cannot be mitigated to a low level.

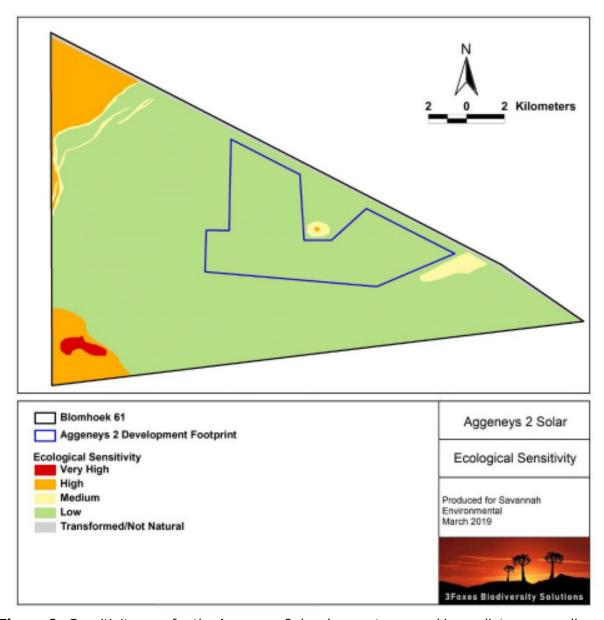


Figure 9. Sensitivity map for the Aggeneys 2 development area and immediate surroundings.

4 IDENTIFICATION & NATURE OF IMPACTS

In this section, the potential impacts and associated risk factors that may be generated by the proposed development are identified. In order to ensure that the impacts identified are broadly applicable and inclusive, all the likely or potential impacts that may be associated with the proposed development are listed. The relevance and applicability of each potential impact to the current situation are then examined in more detail in the next section.

4.1 IDENTIFICATION OF POTENTIAL IMPACTS AND DAMAGING ACTIVITIES

Potential ecological impacts resulting from the proposed development of the Aggeneys 2 development and associated infrastructure would stem from a variety of different activities and risk factors associated with the preconstruction, construction and operational phases of the project including the following:

Impacts on vegetation and protected plant species

Several protected species occur at the project site and would be impacted by the proposed development. Vegetation clearing during construction will lead to the loss of currently intact habitat within the proposed development footprint and is an inevitable consequence of the proposed development. As this impact is certain to occur it will be assessed for the construction phase as this is when the impact will occur, although the consequences will persist for a long time after construction.

Direct faunal impacts

Increased levels of noise, pollution, disturbance and human presence during construction will be detrimental to fauna. Sensitive and shy fauna would move away from the area during the construction phase as a result of the noise and human activities present, while some slow-moving species would not be able to avoid the construction activities and might be killed. Some impact on fauna is highly likely to occur during construction as well as operation and this impact will therefore be assessed for the construction phase and operational phase.

Impact on CBAs and broad-scale ecological processes

Transformation of intact habitat on a cumulative basis would contribute to the fragmentation of the landscape and would potentially disrupt the connectivity of the landscape for fauna and flora and impair their ability to respond to environmental fluctuations. Due to the presence of a number of other renewable energy and mining developments in the area, this is a potential cumulative impact of the development that is assessed.

5 ASSESSMENT OF IMPACTS

The various identified potential impacts are assessed below for the different phases of the proposed development. It is important to note that this is contingent on the layout as provided and any changes to the layout or project description would potentially invalidate the assessment.

5.1 AGGENEYS 2

The following is an assessment of the Aggeneys 2 development and associated infrastructure, for the planning and construction, operational and decommissioning phases of the proposed development.

5.1.1 Planning & Construction Phase

Impact 1. Impacts on vegetation and listed or protected plant species resulting from construction activities

Impact Nature: Impacts on vegetation will occur due to disturbance and vegetation clearing associated with the construction of the facility. In addition, there will be some loss of individuals of protected plant species.

species.				
	Without Mitigation	With Mitigation		
Extent	Local (1)	Local (1)		
Duration	Long-term (4)	Long-term (4)		
Magnitude	Moderate (5)	Moderate (4)		
Probability	Definite (5)	Definite (5)		
Significance	Medium (50)	Medium (45)		
Status	Negative	Negative		
Reversibility	Moderate	Moderate		
Irreplaceable loss of resources	Low	Low		
Can impacts be mitigated?	This impact cannot be well mitigated because the loss of vegetation and any individuals of protected species is unavoidable and is a certain outcome of the development.			
 Pre-construction walk-through of the facility's final layout in order locate species of conservation concern that can be translocated well as comply with the Northern Cape Nature Conservation Act a DENC permit conditions. Search and rescue for identified species of concern before construction. Vegetation clearing to commence only after walk-through has be conducted and necessary permits obtained. Pre-construction environmental induction for all construction staff site to ensure that basic environmental principles are adhered This includes awareness of no littering, appropriate handling pollution and chemical spills, avoiding fire hazards, remaining with the Northern Cape Nature Conservation Act and DENC permit conditions. 		concern that can be translocated as in Cape Nature Conservation Act and tified species of concern before the conservation and the conservation and tified species of concern before the construction and the construction are adhered to construction, appropriate handling of		

Contractor's Environmental Officer (EO) to provide supervision and	
oversight of vegetation clearing activities within sensitive areas.	
Vegetation clearing to be kept to a minimum. No unnecessary	
vegetation to be cleared.	
All construction vehicles should adhere to clearly defined and	
demarcated roads. No off-road driving to be allowed outside of the	
construction area.	
Temporary laydown areas should be located within previously	
transformed areas or areas that have been identified as being of low	
sensitivity. These areas should be rehabilitated after use.	
The development will contribute to cumulative impacts on habitat loss and	
transformation in the area. The affected vegetation type is however	
widespread and the contribution would be low.	
As the loss of currently intact vegetation is an unavoidable consequence	
of the development, the habitat loss associated with the development	
remains a moderate residual impact even after mitigation and avoidance	
of more sensitive areas.	

Impact 2. Direct Faunal Impacts Due to Construction Activities

Impact Nature: Disturbance, transformation and loss of habitat will have a negative effect on resident fauna during construction. Due to noise and operation of heavy machinery, faunal disturbance will extend well beyond the footprint and extend into adjacent areas. This will however be transient and restricted to the construction phase.

	Without Mitigation	With Mitigation
Extent	Local (1)	Local (1)
Duration	Short-term (2)	Short-term (2)
Magnitude	Low to Medium (5)	Low (4)
Probability	Highly Probable (4)	Highly Probable (4)
Significance	Medium (32)	Low (28)
Status	Negative	Negative
Reversibility	Moderate	Moderate
Irreplaceable loss of resources	No	No
	Although noise and disturbance generated at the site during construction	
Can impacts be mitigated?	is largely unavoidable, impacts such as those resulting from the presence	
	of construction personnel at the site can be readily mitigated.	
Mitigation	All personnel should undergo environmental induction with regards	
Mitigation	to fauna and, in particular,	awareness about not harming or

	collecting species such as snakes, tortoises and owls, which are	
	often persecuted out of superstition.	
	Any fauna threatened by the construction activities should be	
	removed to safety by an appropriately qualified environmental officer.	
	All construction vehicles should adhere to a low speed limit to avoid	
	collisions with susceptible species such as snakes and tortoises.	
	All hazardous materials should be stored in the appropriate manner	
	to prevent contamination of the site. Any accidental chemical, fuel	
	and oil spills that occur at the site should be cleaned up in the	
	appropriate manner as related to the nature of the spill.	
	If trenches need to be dug for electrical cabling or other purpose,	
	these should not be left open for extended periods of time as fauna	
	may fall in and become trapped in them. Trenches which are	
	standing open should have places where there are soil ramps	
	allowing fauna to escape the trench.	
	During the construction phase the activity would contribute to cumulative	
Cumulative Impacts	fauna disturbance and disruption in the area, but as there are still tracts	
and an analysis and passes	of intact habitat in the area, it is likely that displaced fauna will have space	
	to move about the site to avoid areas of high activity.	
	It is probable that some individuals of susceptible species will be lost to	
Residual Risks	construction-related activities despite mitigation. However, this is not	
	likely to impact the viability of the local population of any fauna species.	

5.1.2 Operational Phase Impacts

Impact 1. Faunal Impacts due to Operation

Impact Nature : The operation and presence of the facility may lead to disturbance or persecution of		
fauna within or adjacent to the	Without Mitigation	With Mitigation
Extent	Local (1)	Local (1)
Duration	Long-term (4)	Long-term (4)
Magnitude	Low (4)	Minor (2)
Probability	Probable (3)	Probable (3)
Significance	Low (27)	Low (21)
Status	Negative	Negative
Reversibility	Moderate	Moderate
Irreplaceable loss of resources	No	No

	To a large extent, but some low-level residual impact due to noise and
Can impacts be mitigated?	human disturbance during maintenance is likely.
Mitigation	 Any potentially dangerous fauna such as snakes or fauna threatened by the maintenance and operational activities should be removed to a safe location. If the site must be lit at night for security purposes, this should be done with downward-directed low-UV type lights (such as most LEDs), which do not attract insects. All hazardous materials should be stored in the appropriate manner to prevent contamination of the site. Any accidental chemical, fuel and oil spills that occur at the site should be cleaned up in the appropriate manner as related to the nature of the spill. All vehicles accessing the site should adhere to a low speed limit (30km/h max for heavy vehicles and 40km/h for light vehicles) to avoid collisions with susceptible species such as snakes and tortoises. If the facility is to be fenced, then no electrified strands should be placed within 30cm of the ground as some species such as tortoises are susceptible to electrocution from electric fences because they do not move away when electrocuted but rather adopt defensive behaviour and are killed by repeated shocks. Alternatively, the electrified strands should be placed on the inside of the fence and not the outside as is the case on the majority of already constructed PV plants.
Cumulative Impacts	The development would contribute to cumulative disturbance for fauna, but the contribution would be low for most species and is not considered highly significant.
Residual Risks	Disturbance from maintenance activities will occur at a low level with the result that disturbance would be largely restricted to the site.

Operational Phase Impact 2. Habitat Degradation due to Erosion and Alien Plant Invasion

Impact Nature: Disturbance created during construction will leave the site and its immediate surroundings vulnerable to erosion and alien plant invasion for several years into the operational phase.

surroundings varietable to crosion and alien plant invasion for several years into the operational phase.		
	Without Mitigation	With Mitigation
Extent	Local (1)	Local (1)
Duration	Medium-term (2)	Short-term (1)
Magnitude	Medium (4)	Low (3)
Probability	Likely (4)	Likely (3)
Significance	Low (28)	Low (15)
Status	Negative	Negative
Reversibility	Medium	High

Irreplaceable loss of resources	Moderate	Low
Can impacts be Yes, with proper management and avoidance, this impact can		nd avoidance, this impact can be
mitigated?	mitigated to a low level.	
Mitigation	 Erosion Management Plan and Reprovision for annual monitoring a All erosion problems observed shousing the appropriate erosion techniques. There should be follow-up reharemaining bare areas with indigentrees from the local area. Alien management at the site should be management Plan. Regular (annual) monitoring for a that no alien invasive problems disturbance, as per the Alien Man Woody aliens should be controlled 	ould be rectified as soon as possible, control structures and revegetation abilitation and revegetation of any enous perennial shrubs, grasses and ould take place according to the Alien lien plants during operation to ensure is have developed as result of the
Cumulative Impacts Erosion and alien plant invasion		ould contribute to degradation in the
	area, but as this can be well-mitigate	ed, the contribution can be minimised.
Residual Risks	Some erosion and alien plant inva-	sion is likely to occur even with the
implementation of control measures, but would have a low im effectively managed.		es, but would have a low impact if

5.1.3 Decommissioning Phase

Decommissioning Phase Impact 1. Habitat Degradation due to Erosion and Alien Plant Invasion

Impact Nature: Disturbance created during decommissioning will leave the site vulnerable to erosion and alien plant invasion for several years.

and allen plant invasion for several years.		
	Without Mitigation	With Mitigation
Extent	Local (1)	Local (1)
Duration	Long-term (4)	Long-term (3)
Magnitude	Medium (4)	Low (3)
Probability	Likely (4)	Likely (3)
Significance	Medium (32)	Low (21)
Status	Negative	Negative

Reversibility	Low	High		
Irreplaceable loss of resources	Moderate	Low		
Can impacts be	Yes, with proper management ar	nd avoidance, this impact can be		
mitigated?	mitigated to a low level.			
Mitigation				
Cumulative Impacts	·	uld contribute to degradation in the		
	area, but as this can be well-mitigated, the contribution can be minimised.			
Residual Risks	•	sion is likely to occur even with the		
	implementation of control measures, but would have a low impact if			
	effectively managed.			

Decommissioning Phase Impact 2. Direct Faunal Impacts Due to Decommissioning Activities

Impact Nature: Due to disturbance, noise and the operation of heavy machinery, faunal disturbance due to decommissioning will extend beyond the footprint and impact adjacent areas to some degree. This will however be transient and restricted to the period while machinery is operational. In the long term, decommissioning should restore the ecological functioning and at least some habitat value to the affected areas.

	Without Mitigation With Mitigation	
Extent	Local (1)	Local (1)
Duration	Short-term (2)	Short-term (2)

Magnitude	Low (4)	Low (3)			
Probability	Highly Probable (4)	Probable (3)			
Significance	Low (28)	Low (18)			
Status	Negative	Negative			
Reversibility	Moderate	Moderate			
Irreplaceable loss of resources	No	No			
Can impacts be mitigated?	Although the noise and disturbance generated at the site during decommissioning is probably largely unavoidable, this will be transient and ultimately the habitat should be restored to something useable by the local fauna.				
Mitigation	 All personnel should undergo environmental induction with regards to fauna and, in particular, awareness about not harming or collecting species such as snakes, tortoises and owls, which are often persecuted out of superstition. Any fauna threatened by the decommissioning activities should be removed to safety by an appropriately qualified environmental officer. All vehicles should adhere to a low speed limit to avoid collisions with susceptible species such as snakes and tortoises. All hazardous materials should be stored in the appropriate manner to prevent contamination of the site and ultimately removed from the site as part of decommissioning. Any accidental chemical, fuel and oil spills that occur at the site should be cleaned up in the appropriate manner as related to the nature of the spill. The site should be rehabilitated with locally occurring species to 				
Cumulative Impacts	During the decommissioning, the associated disturbance would contribute to cumulative fauna disturbance and disruption in the area, but this would be transient and not of long-term impact.				
Residual Risks	Although some components of disturbance cannot be avoided, the site itself would have low faunal abundance at decommissioning and no significant residual impacts are likely.				

5.1.4 Cumulative Impacts

The following are the cumulative impacts that are assessed as being a likely consequence of the development of the Aggeneys 2 facility. This is assessed in context of the extent of the current site, other developments in the area as well as general habitat loss and transformation resulting from mining, agriculture and other activities in the area.

Cumulative Impact 1. Reduced ability to meet conservation obligations & targets due to cumulative habitat loss

Nature: The development of Aggeneys 2 will contribute to cumulative habitat loss and other cumulative impacts in the wider Aggeneys area.

	Overall impact of the proposed project considered in isolation	Cumulative impact of the project and other projects in the area			
Extent	Local (1) Local (2)				
Duration	Long-term (4)	Long-term (4)			
Magnitude	Low (3)	Low (5)			
Probability	Improbable (2)	Probable (3)			
Significance	Low (16)	Medium (33)			
Status	Negative	Negative			
Reversibility	Moderate	Moderate			
Irreplaceable loss of resources	Low	Low			
Can impacts be mitigated	To some degree, but the majority of the impact results from the presence of the facility which cannot be mitigated.				

Mitigation:

- Ensure that the fencing around the facility is friendly with fauna and avifauna. This includes not having any electrified strands within 30cm of the ground as well as implementing a design that prevents fauna and avifauna from becoming trapped between the inner and outer layer of the fence as this has been demonstrated to be a common impact associated with existing PV plants.
- Ensure that an alien management plan and erosion management plan compiled for each project are effectively implemented at the site.

Cumulative Impact 2. Negative impact on broad-scale ecological processes

Impact Nature: Development of the Aggeneys 2 plant may impact on broad-scale ecological processes such as the ability of fauna to disperse.

	Overall impact of the proposed project considered in isolation and other projects in the area	
Extent	Local (1)	Local (1)
Duration	Long-term (4)	Long-term (4)
Magnitude	Low (3)	Low (5)

Probability	Improbable (2)	Probable (3)		
Significance	Low (16)	Low (30)		
Status	Negative	Negative		
Reversibility	Moderate	Moderate		
Irreplaceable loss of resources	Low			
Can impacts be	Only partly as a significant proport	tion of the impact results from the		
mitigated?	presence and operation of the facility	which cannot be well mitigated.		
	• Ensure that the mitigation hierarch	y is applied with a particular emphasis		
	on reducing the development footprint, rehabilitating disturbed areas			
	and minimising degradation around the site.			
Mitigation	An open space management plan should be developed for the site, which			
	should include management of biodiversity within the affected areas, as			
	well as that in the adjacent areas around the facility under the control of			
	the developer.			
	The presence of the facility will represent an obstacle for some fauna which			
Residual Risks	would contribute to fragmentation in the area.			

6 CONCLUSION & RECOMMENDATIONS

Although there is variety of sensitive features within the wider area, the vegetation of the Aggeneys 2 project site consists of Bushmanland Arid Grassland which is an extensive vegetation type which is not threatened and has experienced little transformation to date. The potential for cumulative impact in the area is however a concern given the large number of different proposed renewable energy developments in the area. As Bushmanland Arid Grassland is one of the most extensive vegetation types in South Africa, the loss of habitat within this vegetation type due to renewable energy development is not significant regionally and the major concern would be around the impacts on landscape connectivity more locally. The major corridors of the area, such as the Koa River valley south of the site and the mountain chain north of the site would not be impacted by the current development and are also still largely free from development impact more generally. As a result, the current levels of habitat fragmentation are still considered low and not a threat to ecological processes in the area. The location of the current project adjacent to the Loop 10 road is also a mitigating circumstance which would serve to reduce the cumulative impact associated with the current development.

In terms of fauna, there are few species of conservation concern that are likely to be present or abundant at the site and the primary impact of the development on fauna would be some habitat loss for the more common resident species. As such, no high long-term post-mitigation impacts on fauna are expected to occur as a result of the Aggeneys 2 development. Overall, there are no potential impacts associated with the proposed development that are

considered to be of high significance and which cannot be mitigated to an acceptable level. As such, there are no fatal flaws or other major impediments that should prevent the development from going ahead.

In terms of the on-site substation locations, both are situated within very similar plains habitat. As a result, there are no specific preferences with regards to the two substation alternatives. As a result, the direct, indirect and cumulative impacts associated with both alternatives will be similar. Both alternatives are located within a relatively uniform habitat type with no identified sensitive ecological features and, as such, both alternatives will have low ecological impacts.

Impact Statement

The development footprint of Aggeneys 2 is restricted to low and moderate sensitivity habitat associated with Bushmanland Arid Grassland which is a highly extensive vegetation type typically with low levels of diversity. There are no highly sensitive features within the development footprint and the affected area is considered suitable for development. As such, there are no impacts associated with the Aggeneys 2 facility that cannot be mitigated to a low level. Although cumulative impacts in the wider Aggeneys area are currently on the increase due to the expansion of the mine at Black Mountain and the proliferation of solar PV facilities in the area, these still occupy a small proportion of the wider area and the contribution of the current development to cumulative impact would be low and is considered acceptable. As such there are no fatal flaws or high post-mitigation impacts that should prevent the development from proceeding. Based on the layout provided for the assessment, the Aggeneys 2 facility can be supported from a terrestrial ecology point of view.

7 Activities for Inclusion In the Draft EMPr

An Environmental Management Programme (EMPr) provides a link between the predicted impacts and mitigation measures recommended within the EIA and the implementation and operational activities of a project. As the construction and operation of the Aggeneys 2 PV plant may impact the environment, activities which pose a threat should be managed and mitigated so that unnecessary or preventable environmental impacts do not result. The primary objective of the EMPr is to detail actions required to address the impacts identified in the EIA during the establishment, operation and rehabilitation of the proposed infrastructure. The EMPr provides an elaboration of how to implement the mitigation measures documented in the EIA. As such the purpose of the EMPr can be outlined as follows:

- To outline mitigation measures and environmental specifications which are required to be implemented for the planning, establishment, rehabilitation and operation/maintenance phases of the project in order to minimise and manage the extent of environmental impacts.
- To ensure that the establishment and operation phases of the wind farm do not result in undue or reasonably avoidable adverse environmental impacts, and ensure that any potential environmental benefits are enhanced.
- To identify entities who will be responsible for the implementation of the measures and outline functions and responsibilities.
- To propose mechanisms for monitoring compliance, and preventing long-term or permanent environmental degradation.
- To facilitate appropriate and proactive response to unforeseen events or changes in project implementation that were not considered in the EIA process.

Below are the ecologically-orientated measures that should be implemented as part of the EMPr for the development to reduce the significance or extent of the above impacts. The measures below do not exactly match with the impacts that have been identified, as certain mitigation measures, such as limiting the loss of vegetation may be effective at combating several different impacts, such as erosion, faunal impact etc.

Construction Phase Activities

Objective: Lim	it disturbance	of	vegetation	and	loss	of	protected	flora	during
construction									

Potential Impact	Loss of plant cover leading to erosion as well as loss of faunal habitat and loss of specimens of protected plants.		
Activity/risk source	Vegetation clearing for the following » Clearing for infrastructure establishment. » Access roads. » Laydown areas. » Construction Camps.		
Mitigation: Target/Objective	» Low footprint and low impact on terrestrial environment.» Low impact on protected plant species.		

Mitiga	tion: Action/control	Responsibility	Timeframe
*	Preconstruction walk-through of PV Plant and access road footprints to identify protected species and obtain information to inform a preconstruction Search and Rescue operation.		
*	Obtain relevant permits from the Department of Agriculture, Forestry and Fisheries (DAFF) and the Northern Cape Department of Environment and Nature Conservation (DENC) prior to any construction activities at the site.		
*	Affected individuals of selected (i.e. those that are of high conservation value or which have a high probability of surviving translocation) protected species which cannot be avoided should be translocated to a safe area on the site prior to construction. This does not include woody species which cannot be translocated and where these are protected by DAFF a permit for their destruction would be required.	Management/ECO	Construction & Operation
*	Erosion control measures should be implemented in areas where slopes have been disturbed.		
*	Revegetation of cleared areas or monitoring to ensure that recovery is taking place.		
*	Alien plant clearing where necessary.		

Pe	rformance
In	dicator

- » Vegetation loss restricted to infrastructure footprint.
- » Impact on protected plant species reduced to some degree through Search and Rescue.
- » Permit obtained to destroy or translocate affected individuals of protected species.

	ECO to monitor construction to ensure that:
	» Vegetation is cleared only within essential areas.
Monitoring	» Erosion risk is maintained at an acceptable level through flow
	regulation structures where appropriate and the maintenance of
	plant cover wherever possible.

Objective: Limit direct and indirect terrestrial faunal impacts during construction				
Project component/s	Construction activities especially the following: > Vegetation clearing. > Human presence. > Operation of heavy machinery.			
Potential Impact	Disturbance of faunal communities due to construction as well as poaching and hunting risk from construction staff.			
Activity/risk source	» Habitat transformation during construction.» Presence of construction crews.» Operation of heavy vehicles.			
Mitigation: Target/Objective	Low faunal impact during construction.			

Mitigatio	on: Action/contro	ol .	Responsibility	Timeframe
	Environmental in staff.	duction for all construction		
C		nd enforce ban on hunting, all plants and animals or their		
S	should be remove	ntered during construction ed to safety by the ECO or other person, or allowed to passively		
» / (f » /	(40km/h max) or faunal collisions a All night-lighting	here to low speed limits In the site, to reduce risk of In second is well as reduce dust. In should use low-UV type lights	Management/ECO	Construction
i	(such as most LE insects. The ligh are directed dowl amounts of light			
Performance Indicator > Low mortality of fauna due to activities. > No poaching etc of fauna by construction. > Removal to safety of fauna e			construction personn	el during

Monitoring

Monitoring for compliance during the construction phase. All incidents to be noted.

Operational Phase Activities

OBJECTIVE: Limit	OBJECTIVE: Limit the ecological footprint of the PV Plant						
Project component/s	Presence and operation of the facility including » Movement of vehicles to and from the site. » Presence of the PV infrastructure and site fencing.						
Potential Impact	» Alien plant invasion» Erosion» Pollution» Faunal Impacts						
Activity/risk source	 Alien plant invasion in and around the road. Unregulated runoff from the access road. Human presence during road maintenance activities Pollution from maintenance vehicles due to oil or fuel leaks etc. Maintenance activities which may lead to negative impacts such as pollution, herbicide drift etc. 						
Mitigation: Target/Objective	Low ecological footprint of the PV Plant during operation.						

Mitigation: Action/c	ontrol	Responsibility	Timeframe		
_	should be by manual clearing and not be used except to control alien ibed manner.	Management/ Contractor	Operation		
clearing as needed	for alien plant species - with follow up - or as per the frequency stated in the agement plan to be developed for the	Management/ Contractor	Operation		
•	on for erosion or water flow regulation ow up remedial action where problems	Management/ Contractor	Operation		
Performance Indicator	» No erosion problems at the site» Low abundance of alien plants.				
 Annual monitoring with records of alien species presence and clearing actions. Annual monitoring with records of erosion problems and mitigation actions taken with photographs. 					

8 REFERENCES

- Alexander, G. & Marais, J. 2007. *A Guide to the Reptiles of Southern Africa*. Struik Nature, Cape Town.
- Bates, M.F., Branch, W.R., Bauer, A.M., Burger, M., Marais, J., Alexander, G.J. & de Villiers, M. S. 2014. Atlas and Red List of the Reptiles of South Africa, Lesotho and Swaziland. Strelitzia 32. SANBI, Pretoria.
- Branch W.R. 1998. Field guide to snakes and other reptiles of southern Africa. Struik, Cape Town.
- Du Preez, L. & Carruthers, V. 2009. *A Complete Guide to the Frogs of Southern Africa*. Struik Nature., Cape Town.
- EWT & SANBI, 2016. Red List of Mammals of South Africa, Lesotho and Swaziland. EWT, Johannesburg.
- Marais, J. 2004. Complete Guide to the Snakes of Southern Africa. Struik Nature, Cape Town.
- Nel, J.L., Murray, K.M., Maherry, A.M., Petersen, C.P., Roux, D.J., Driver, A., Hill, L., Van Deventer, H., Funke, N., Swartz, E.R., Smith-Adao, L.B., Mbona, N., Downsborough, L. and Nienaber, S. (2011). Technical Report for the National Freshwater Ecosystem Priority Areas project. WRC Report No. K5/1801.
- Minter LR, Burger M, Harrison JA, Braack HH, Bishop PJ & Kloepfer D (eds). 2004. Atlas and Red Data book of the frogs of South Africa, Lesotho and Swaziland. SI/MAB Series no. 9. Smithsonian Institution, Washington, D.C.
- Mucina L. & Rutherford M.C. (eds) 2006. *The Vegetation of South Africa, Lesotho and Swaziland*. Strelitzia 19. South African National Biodiversity Institute, Pretoria.
- Oosthuysen, E. & Holness, S. 2016. Northern Cape Critical Biodiversity Areas (CBA) Map. Northern Cape Department of Environment and Nature Conservation & Nelson Mandela Metropolitan University. Available at SANBI BGIS http://bgis.sanbi.org/.
- Skinner, J.D. & Chimimba, C.T. 2005. The mammals of the Southern African Subregion. Cambridge University Press, Cambridge.

9 Annex 1. List of Plants

List of plant species known from the broad area around the Enamandla site, based on observations from the site as well as the SANBI SIBIS database.

Family	Species	IUCN	Family	Species	IUCN
ACANTHACEAE	Acanthopsis hoffmannseggiana	LC	ACANTHACEAE	Barleria rigida	LC
ACANTHACEAE	Blepharis mitrata	LC	ACANTHACEAE	Justicia thymifolia	LC
ACANTHACEAE	Monechma mollissimum	LC	ACANTHACEAE	Monechma spartioides	LC
ACANTHACEAE	Petalidium setosum	LC	AIZOACEAE	Aizoon asbestinum	LC
AIZOACEAE	Galenia africana	LC	AIZOACEAE	Galenia crystallina var. crystallina	LC
AIZOACEAE	Galenia fruticosa	LC	AIZOACEAE	Galenia papulosa	LC
AIZOACEAE	Galenia sarcophylla	LC	AIZOACEAE	Tetragonia arbuscula	LC
AIZOACEAE	Tetragonia reduplicata	LC	AIZOACEAE	Trianthema parvifolia var. parvifolia	LC
AMARANTHACEAE	Amaranthus praetermissus	LC	AMARANTHACEAE	Hermbstaedtia glauca	LC
AMARANTHACEAE	Sericocoma avolans	LC	AMARYLLIDACEAE	Brunsvigia comptonii	LC
AMARYLLIDACEAE	Brunsvigia herrei	VU	AMARYLLIDACEAE	Brunsvigia namaquana	DDT
AMARYLLIDACEAE	Hessea speciosa	LC	ANACARDIACEAE	Ozoroa dispar	LC
ANACARDIACEAE	Searsia burchellii	LC	ANACARDIACEAE	Searsia populifolia	LC
APOCYNACEAE	Fockea comaru	LC	APOCYNACEAE	Hoodia alstonii	LC
APOCYNACEAE	Hoodia gordonii	DDD	APOCYNACEAE	Microloma incanum	LC
APOCYNACEAE	Microloma sagittatum	LC	APOCYNACEAE	Pachypodium namaquanum	LC
APOCYNACEAE	Sarcostemma pearsonii	LC	APOCYNACEAE	Stapelia similis	LC
ASPARAGACEAE	Asparagus capensis var. capensis	LC	ASPHODELACEAE	Haworthia venosa subsp. tessellata	LC
ASPHODELACEAE	Trachyandra jacquiniana	LC	ASPHODELACEAE	Trachyandra laxa var. laxa	LC
ASTERACEAE	Arctotis erosa	LC	ASTERACEAE	Arctotis hirsuta	LC
ASTERACEAE	Arctotis leiocarpa	LC	ASTERACEAE	Berkheya canescens	LC
ASTERACEAE	Berkheya fruticosa	LC	ASTERACEAE	Berkheya spinosissima subsp. spinosissima	LC
ASTERACEAE	Cineraria canescens var. canescens	LC	ASTERACEAE	Dicoma capensis	LC
ASTERACEAE	Didelta carnosa var. carnosa	LC	ASTERACEAE	Dimorphotheca polyptera	LC
ASTERACEAE	Dimorphotheca sinuata	LC	ASTERACEAE	Eriocephalus ambiguus	LC
ASTERACEAE	Eriocephalus microphyllus var. pubescens	LC	ASTERACEAE	Eriocephalus scariosus	LC
ASTERACEAE	Eriocephalus spinescens	LC	ASTERACEAE	Euryops multifidus	LC
ASTERACEAE	Euryops subcarnosus subsp. vulgaris	LC	ASTERACEAE	Felicia hirsuta	LC
ASTERACEAE	Felicia muricata subsp.	LC	ASTERACEAE	Felicia namaquana	LC
ASTERACEAE	muricata Foveolina dichotoma	LC	ASTERACEAE	Gazania lichtensteinii	LC
ASTERACEAE	Geigeria pectidea	LC	ASTERACEAE	Geigeria vigintisquamea	LC
ASTERACEAE	Gorteria corymbosa	LC	ASTERACEAE	Gorteria diffusa subsp. diffusa	LC
ASTERACEAE	Gymnodiscus linearifolia	LC	ASTERACEAE	Helichrysum herniarioides	LC
ASTERACEAE	Helichrysum micropoides	LC	ASTERACEAE	Helichrysum pulchellum	LC
ASTERACEAE	Helichrysum pumilio subsp.	LC	ASTERACEAE	Helichrysum tomentosulum subsp.	LC
ASTERACEAE	pumilio Helichrysum zeyheri	LC	ASTERACEAE	aromaticum Hirpicium alienatum	LC
ASTERACEAE	Hirpicium echinus	LC	ASTERACEAE	Hirpicium integrifolium	LC
ASTERACEAE	Ifloga molluginoides	LC	ASTERACEAE	Kleinia cephalophora	LC
ASTERACEAE	Kleinia longiflora	LC		Nidorella resedifolia subsp. resedifolia	LC

ASTERACEAE	Oncosiphon piluliferum	LC	ASTERACEAE	Osteospermum karrooicum	LC
ASTERACEAE	Osteospermum muricatum subsp. muricatum	LC	ASTERACEAE	Osteospermum pinnatum var. pinnatum	LC
ASTERACEAE	Othonna abrotanifolia	LC	ASTERACEAE	Othonna arbuscula	LC
ASTERACEAE	Othonna furcata	LC	ASTERACEAE	Othonna sedifolia	LC
ASTERACEAE	Pegolettia retrofracta	LC	ASTERACEAE	Pentzia argentea	LC
ASTERACEAE	Pentzia globosa	LC	ASTERACEAE	Pentzia lanata	LC
ASTERACEAE	Pteronia glauca	LC	ASTERACEAE	Pteronia glomerata	LC
ASTERACEAE	Pteronia mucronata	LC	ASTERACEAE	Pteronia scariosa	LC
ASTERACEAE	Pteronia sordida	LC	ASTERACEAE	Pteronia unguiculata	LC
ASTERACEAE	Senecio bulbinifolius	LC	ASTERACEAE	Senecio eenii	LC
ASTERACEAE	Senecio niveus	LC	ASTERACEAE	Senecio pinguifolius	LC
ASTERACEAE	Senecio sarcoides	LC	ASTERACEAE	Senecio sisymbriifolius	LC
ASTERACEAE	Tripteris aghillana var. aghillana	LC	ASTERACEAE	Tripteris sinuata var. sinuata	LC
ASTERACEAE	Ursinia nana subsp. nana	LC	ASTERACEAE	Ursinia speciosa	LC
ASTERACEAE	Vernonia obionifolia subsp. obionifolia	LC	BIGNONIACEAE	Rhigozum trichotomum	LC
BORAGINACEAE	Codon royenii	LC	BORAGINACEAE	Heliotropium tubulosum	LC
BORAGINACEAE	Trichodesma africanum	LC	BRASSICACEAE	Heliophila carnosa	LC
BRASSICACEAE	Heliophila deserticola var. deserticola	LC	BRASSICACEAE	Heliophila deserticola var. micrantha	LC
BRASSICACEAE	Heliophila lactea	LC	BRASSICACEAE	Heliophila trifurca	LC
BRASSICACEAE	Lepidium trifurcum	LC	BURSERACEAE	Commiphora gracilifrondosa	LC
CAMPANULACEAE	Wahlenbergia meyeri	LC	CAMPANULACEAE	Wahlenbergia prostrata	LC
CAPPARACEAE	Boscia foetida subsp. foetida	LC	CAPPARACEAE	Cleome paxii	LC
CARYOPHYLLACEAE	Dianthus micropetalus	LC	CARYOPHYLLACEAE	Dianthus namaensis var. dinteri	LC
CHENOPODIACEAE	Salsola kalaharica	LC	CHENOPODIACEAE	Salsola rabieana	LC
CHENOPODIACEAE	Salsola tuberculata	LC	COLCHICACEAE	Ornithoglossum dinteri	LC
COLCHICACEAE	Ornithoglossum vulgare	LC	CRASSULACEAE	Adromischus diabolicus	Rare
CRASSULACEAE	Adromischus nanus	LC	CRASSULACEAE	Cotyledon orbiculata var. oblonga	LC
CRASSULACEAE	Cotyledon orbiculata var. orbiculata	LC	CRASSULACEAE	Crassula brevifolia subsp. brevifolia	LC
CRASSULACEAE	Crassula campestris	LC	CRASSULACEAE	Crassula corallina subsp. macrorrhiza	LC
CRASSULACEAE	Crassula cotyledonis	LC	CRASSULACEAE	Crassula deltoidea	LC
CRASSULACEAE	Crassula exilis subsp. exilis	Rare	CRASSULACEAE	Crassula exilis subsp. sedifolia	LC
CRASSULACEAE	Crassula garibina subsp. garibina	LC	CRASSULACEAE	Crassula macowaniana	LC
CRASSULACEAE	Crassula muscosa var. muscosa	LC	CRASSULACEAE	Crassula sericea var. sericea	LC
CRASSULACEAE	Crassula subaphylla var. subaphylla	LC	CRASSULACEAE	Crassula tenuipedicellata	LC
CRASSULACEAE	Crassula tomentosa var. glabrifolia	LC	CRASSULACEAE	Tylecodon reticulatus subsp. phyllopodium	LC
CRASSULACEAE	Tylecodon reticulatus subsp. reticulatus	LC	CRASSULACEAE	Tylecodon rubrovenosus	LC
CUCURBITACEAE	Coccinia rehmannii	LC	CUCURBITACEAE	Corallocarpus dissectus	LC
CUCURBITACEAE	Cucumis rigidus	LC	CUCURBITACEAE	Trochomeria debilis	LC
CYPERACEAE	Cyperus indecorus var. namaquensis	LC	CYPERACEAE	Isolepis hemiuncialis	LC
EBENACEAE	Diospyros austro-africana var. rubriflora	LC	EBENACEAE	Diospyros ramulosa	LC
EUPHORBIACEAE	Euphorbia dregeana	LC	EUPHORBIACEAE	Euphorbia gariepina subsp. gariepina	LC
EUPHORBIACEAE	Euphorbia mauritanica var. mauritanica	LC	EUPHORBIACEAE	Euphorbia spinea	LC
FABACEAE	Acacia erioloba	Declining	FABACEAE	Crotalaria meyeriana	LC
FABACEAE	Crotalaria pearsonii	Rare	FABACEAE	Crotalaria virgultalis	LC

FABACEAE	Indigastrum argyroides	LC	FABACEAE	Indigofera pechuelii	LC
FABACEAE	Lessertia depressa	LC	FABACEAE	Lotononis falcata	LC
FABACEAE	Lotononis fruticoides	LC	FABACEAE	Lotononis platycarpa	LC
FABACEAE	Lotononis rabenaviana	LC	FABACEAE	Melolobium microphyllum	LC
FABACEAE	Parkinsonia africana	LC	FABACEAE	Pomaria lactea	LC
FABACEAE	Requienia sphaerosperma	LC	FABACEAE	Tephrosia dregeana var. dregeana	LC
FABACEAE	Tephrosia limpopoensis	LC	GERANIACEAE	Monsonia parvifolia	LC
GERANIACEAE	Pelargonium carnosum subsp. carnosum	LC	GERANIACEAE	Pelargonium crithmifolium	LC
GERANIACEAE	Pelargonium spinosum	LC	GERANIACEAE	Pelargonium xerophyton	LC
GERANIACEAE	Sarcocaulon crassicaule	LC	GISEKIACEAE	Gisekia africana var. africana	LC
HYACINTHACEAE	Albuca namaquensis	LC	HYACINTHACEAE	Albuca setosa	LC
HYACINTHACEAE	Albuca spiralis	LC	HYACINTHACEAE	Daubenya namaquensis	Thr*
HYACINTHACEAE	Dipcadi gracillimum	LC	HYACINTHACEAE	Drimia intricata	LC
HYACINTHACEAE	Lachenalia polypodantha	Rare	HYACINTHACEAE	Lachenalia undulata	LC
HYACINTHACEAE	Massonia bifolia	LC	HYACINTHACEAE	Ornithogalum glandulosum	LC
HYACINTHACEAE	Ornithogalum pruinosum	LC	HYACINTHACEAE	Ornithogalum subcoriaceum	LC
HYDNORACEAE	Hydnora africana	LC	IRIDACEAE	Ferraria variabilis	LC
IRIDACEAE	Gladiolus orchidiflorus	LC	IRIDACEAE	Gladiolus saccatus	LC
IRIDACEAE	Hesperantha rupicola	LC	IRIDACEAE	Lapeirousia littoralis subsp. littoralis	LC
IRIDACEAE	Lapeirousia plicata subsp. plicata	LC	IRIDACEAE	Moraea unguiculata	LC
IRIDACEAE	Tritonia karooica	LC	LAMIACEAE	Acrotome pallescens	LC
LAMIACEAE	Salvia garipensis	LC	LAMIACEAE	Stachys flavescens	LC
LAMIACEAE	Stachys rugosa	LC	MALVACEAE	Hermannia affinis	LC
MALVACEAE	Hermannia confusa	LC	MALVACEAE	Hermannia disermifolia	LC
MALVACEAE	Hermannia gariepina	LC	MALVACEAE	Hermannia minutiflora	LC
MALVACEAE	Hermannia spinosa	LC	MALVACEAE	Hermannia stricta	LC
MALVACEAE	Hermannia tomentosa	LC	MALVACEAE	Hermannia vestita	LC
MALVACEAE	Hibiscus elliottiae	LC	MENISPERMACEAE	Antizoma miersiana	LC
MESEMBRYANTHEMACEAE	Antimima tuberculosa	LC	MESEMBRYANTHEMACEAE	Arenifera stylosa	LC
MESEMBRYANTHEMACEAE	Aridaria noctiflora subsp. straminea	LC	MESEMBRYANTHEMACEAE	Aspazoma amplectens	LC
MESEMBRYANTHEMACEAE	Brownanthus arenosus	LC	MESEMBRYANTHEMACEAE	Brownanthus nucifer	LC
MESEMBRYANTHEMACEAE	Brownanthus schenckii	LC	MESEMBRYANTHEMACEAE	Cephalophyllum fulleri	Rare
MESEMBRYANTHEMACEAE	Cephalophyllum	LC	MESEMBRYANTHEMACEAE	Cephalophyllum staminodiosum	Rare
MESEMBRYANTHEMACEAE	parvibracteatum Cheiridopsis denticulata	LC	MESEMBRYANTHEMACEAE	Conicosia elongata	LC
MESEMBRYANTHEMACEAE	Conophytum burgeri	EN	MESEMBRYANTHEMACEAE	Conophytum calculus subsp. vanzylii	LC
MESEMBRYANTHEMACEAE	Conophytum limpidum	NT	MESEMBRYANTHEMACEAE	Conophytum marginatum subsp.	LC
MESEMBRYANTHEMACEAE	Conophytum maughanii subsp.	LC	MESEMBRYANTHEMACEAE	haramoepense Conophytum praesectum	LC
MESEMBRYANTHEMACEAE	maughanii Conophytum ratum	VU	MESEMBRYANTHEMACEAE	Conophytum tantillum subsp.	Rare
MESEMBRYANTHEMACEAE	Delosperma subincanum	LC	MESEMBRYANTHEMACEAE	eenkokerense Dinteranthus puberulus	LC
MESEMBRYANTHEMACEAE	Drosanthemum albens	LC	MESEMBRYANTHEMACEAE	Drosanthemum breve	DDT
MESEMBRYANTHEMACEAE	Drosanthemum godmaniae	DDT	MESEMBRYANTHEMACEAE	Drosanthemum hispidum	LC LC
MESEMBRYANTHEMACEAE	Drosanthemum karrooense	LC	MESEMBRYANTHEMACEAE	Drosanthemum lique	LC
MESEMBRYANTHEMACEAE	Drosanthemum luederitzii	LC	MESEMBRYANTHEMACEAE	Drosanthemum subcompressum	LC
		LC		·	LC
MESEMBRYANTHEMACEAE	Ebracteola fulleri	LC	MESEMBRYANTHEMACEAE	Hereroa pallens	LC

MESEMBRYANTHEMACEAE	Hereroa teretifolia	LC	MESEMBRYANTHEMACEAE	Ihlenfeldtia excavata	LC
MESEMBRYANTHEMACEAE	Ihlenfeldtia vanzylii	LC	MESEMBRYANTHEMACEAE	Lapidaria margaretae	LC
MESEMBRYANTHEMACEAE	Lithops julii subsp. fulleri	LC	MESEMBRYANTHEMACEAE	Lithops olivacea	VU
MESEMBRYANTHEMACEAE	Mesembryanthemum crystallinum	LC	MESEMBRYANTHEMACEAE	Mesembryanthemum guerichianum	LC
MESEMBRYANTHEMACEAE	Phyllobolus latipetalus	LC	MESEMBRYANTHEMACEAE	Phyllobolus lignescens	LC
MESEMBRYANTHEMACEAE	Phyllobolus oculatus	LC	MESEMBRYANTHEMACEAE	Prenia tetragona	LC
MESEMBRYANTHEMACEAE	Psilocaulon articulatum	LC	MESEMBRYANTHEMACEAE	Psilocaulon coriarium	LC
MESEMBRYANTHEMACEAE	Psilocaulon subnodosum	LC	MESEMBRYANTHEMACEAE	Ruschia aggregata	DDT
MESEMBRYANTHEMACEAE	Ruschia centrocapsula	LC	MESEMBRYANTHEMACEAE	Ruschia cradockensis subsp. triticiformis	LC
MESEMBRYANTHEMACEAE	Ruschia divaricata	LC	MESEMBRYANTHEMACEAE	Ruschia kenhardtensis	LC
MESEMBRYANTHEMACEAE	Ruschia muricata	LC	MESEMBRYANTHEMACEAE	Ruschia robusta	LC
MESEMBRYANTHEMACEAE	Ruschia spinosa	LC	MESEMBRYANTHEMACEAE	Schwantesia marlothii	LC
MESEMBRYANTHEMACEAE	Schwantesia ruedebuschii	LC	MESEMBRYANTHEMACEAE	Stomatium fulleri	LC
MESEMBRYANTHEMACEAE	Trichodiadema littlewoodii	LC	MESEMBRYANTHEMACEAE	Trichodiadema obliquum	DDT
MOLLUGINACEAE	Hypertelis salsoloides var. salsoloides	LC	MOLLUGINACEAE	Limeum aethiopicum var. intermedium	LC
MOLLUGINACEAE	Limeum arenicolum	LC	MOLLUGINACEAE	Limeum myosotis var. myosotis	LC
MOLLUGINACEAE	Pharnaceum croceum	LC	MOLLUGINACEAE	Pharnaceum viride	LC
MOLLUGINACEAE	Psammotropha obtusa	LC	MOLLUGINACEAE	Suessenguthiella scleranthoides	LC
MONTINIACEAE	Montinia caryophyllacea	LC	MORACEAE	Ficus cordata subsp. cordata	LC
MORACEAE	Ficus ilicina	LC	NEURADACEAE	Grielum humifusum var. humifusum	LC
NEURADACEAE	Grielum sinuatum	LC	OXALIDACEAE	Oxalis annae	LC
PEDALIACEAE	Rogeria longiflora	LC	PLUMBAGINACEAE	Dyerophytum africanum	LC
POACEAE	Aristida adscensionis	LC	POACEAE	Aristida congesta subsp. congesta	LC
POACEAE	Aristida diffusa subsp. burkei	LC	POACEAE	Aristida engleri var. engleri	LC
POACEAE	Brachiaria glomerata	LC	POACEAE	Cenchrus ciliaris	LC
POACEAE	Cladoraphis spinosa	LC	POACEAE	Ehrharta calycina	LC
POACEAE	Ehrharta pusilla	LC	POACEAE	Enneapogon cenchroides	LC
POACEAE	Enneapogon desvauxii	LC	POACEAE	Enneapogon scaber	LC
POACEAE	Eragrostis nindensis	LC	POACEAE	Fingerhuthia africana	LC
POACEAE	Leucophrys mesocoma	LC	POACEAE	Panicum arbusculum	LC
POACEAE	Schmidtia kalahariensis	LC	POACEAE	Stipagrostis amabilis	LC
POACEAE	Stipagrostis anomala	LC	POACEAE	Stipagrostis brevifolia	LC
POACEAE	Stipagrostis ciliata var. capensis	LC	POACEAE	Stipagrostis obtusa	LC
POACEAE	Stipagrostis uniplumis var. uniplumis	LC	POLYGALACEAE	Polygala leptophylla var. armata	LC
POLYGALACEAE	Polygala pungens	LC	POLYGALACEAE	Polygala seminuda	LC
PORTULACACEAE	Anacampseros baeseckei	LC	PORTULACACEAE	Anacampseros filamentosa subsp. namaquensis	LC
PORTULACACEAE	Avonia albissima	LC	PORTULACACEAE	Avonia herreana	VU
PORTULACACEAE	Avonia papyracea subsp. namaensis	LC	PORTULACACEAE	Avonia papyracea subsp. papyracea	LC
PORTULACACEAE	Avonia quinaria subsp. alstonii	LC	PORTULACACEAE	Avonia recurvata subsp. recurvata	LC
PORTULACACEAE	Ceraria fruticulosa	LC	PORTULACACEAE	Ceraria namaquensis	LC
PORTULACACEAE	Portulaca kermesina	LC	RUBIACEAE	Anthospermum spathulatum subsp. spathulatum	LC
RUBIACEAE	Kohautia caespitosa subsp. brachyloba	LC	SANTALACEAE	Thesium lineatum	LC
SAPINDACEAE	Pappea capensis	LC	SCROPHULARIACEAE	Aptosimum procumbens	LC
SCROPHULARIACEAE	Aptosimum spinescens	LC	SCROPHULARIACEAE	Aptosimum tragacanthoides	LC

Fauna & Flora Specialist BA Report

SCROPHULARIACEAE	Hebenstretia parviflora	LC	SCROPHULARIACEAE	Jamesbrittenia aridicola	LC
SCROPHULARIACEAE	Jamesbrittenia ramosissima	LC	SCROPHULARIACEAE	Manulea nervosa	LC
SCROPHULARIACEAE	Peliostomum leucorrhizum	LC	SCROPHULARIACEAE	Zaluzianskya diandra	LC
SCROPHULARIACEAE	Zaluzianskya sanorum	LC	SOLANACEAE	Lycium cinereum	LC
SOLANACEAE	Solanum burchellii	LC	SOLANACEAE	Solanum giftbergense	LC
SOLANACEAE	Solanum namaquense	LC	URTICACEAE	Forsskaolea candida	LC
VERBENACEAE	Chascanum garipense	LC	VISCACEAE	Viscum rotundifolium	LC
ZYGOPHYLLACEAE	Augea capensis	LC	ZYGOPHYLLACEAE	Sisyndite spartea	LC
ZYGOPHYLLACEAE	Tribulus pterophorus	LC	ZYGOPHYLLACEAE	Tribulus terrestris	LC
ZYGOPHYLLACEAE	Zygophyllum retrofractum	LC	ZYGOPHYLLACEAE	Zygophyllum simplex	LC

10 Annex 2. List of Mammals

List of mammals which are likely to occur in the vicinity of the Enamandla site based on the literature. Habitat notes and distribution records are based on Skinner & Chimimba (2005), while conservation status is from the IUCN Red Lists 2015 and South African Red Data Book for Mammals (Friedmann & Daly 2004).

Scientific Name Common Name		Status	Habitat	Likelihood				
Macroscledidea (Eleph	nant Shrews):							
Macroscelides proboscideus	Round-eared Elephant Shrew	LC	Species of open country, with preference for shrub bush and sparse grass cover, also occur on hard gravel plains with sparse boulders for shelter, and on loose sandy soil provided there is some bush cover	High				
Elephantulus rupestris	Western Rock Elephant Shrew	LC	Rocky koppies, rocky outcrops or piles of boulders where these offer sufficient holes and crannies for refuge.	Low				
Tubulentata:	Tubulentata:							
Orycteropus afer	Aardvark	LC	Wide habitat tolerance, being found in open woodland, scrub and grassland, especially associated with sandy soil	Confirmed				
Hyracoidea (Hyraxes)								
Procavia capensis	Rock Hyrax	LC	Outcrops of rocks, especially granite formations and dolomite intrusions in the Karoo. Also erosion gullies	Low				
Lagomorpha (Hares a	nd Rabbits):							
Pronolagus rupestris	Smith's Red Rock Rabbit	LC	Confined to areas of krantzes, rocky hillsides, boulder-strewn koppies and rocky ravines	Low				
Lepus capensis	Cape Hare	LC	Dry, open regions, with palatable bush and grass	High				
Rodentia (Rodents):								
Hystrix africaeaustralis	Cape Porcupine	LC	Catholic in habitat requirements.	Confirmed				
Petromus typicus	Dassie Rat	LC	Mountainous regions and inselbergs, where they are confined to rocky outcrops and live in crevices or piles of boulders	High				
Xerus inauris	South African Ground Squirrel	LC	Open terrain with a sparse bush cover and a hard substrate	Confirmed				
Graphiurus platyops	Rock Dormouse	LC	Rocky terrain, under the exfoliation on granite bosses, and in piles of boulders	Low				
Rhabdomys pumilio	Four-striped Grass Mouse	LC	Essentially a grassland species, occurs in wide variety of habitats where there is good grass cover.	High				
Thallomys paedulcus	Acacia Tree Rat	LC	Associated with stands of Acacia woodland	Low				

Thallomys nigricauda	Black-tailed Tree Rat	LC	Associated with stands of Acacia woodland	Low
Aethomys namaquensis	Namaqua Rock Mouse	LC	Catholic in their habitat requirements, but where there are rocky koppies, outcrops or boulderstrewn hillsides they use these preferentially	Low
Parotomys brantsii	Brants' Whistling Rat	LC	Associated with a dry sandy substrate in more arid parts of the Nama-karoo and Succulent Karoo. Species selects areas of low percentage of plant cover and areas with deep sands.	High
Parotomys littledalei	Littledale's Whistling Rat	LC	Riverine associations or associated with Lycium bushes or Psilocaulon absimile	High
Desmodillus auricularis	Cape Short-tailed Gerbil	LC	Tend to occur on hard ground, unlike other gerbil species, with some cover of grass or karroid bush	High
Gerbillurus paeba	Hairy-footed Gerbil	LC	Gerbils associated with Nama and Succulent Karoo preferring sandy soil or sandy alluvium with a grass, scrub or light woodland cover	High
Gerbillurus tytonis	Dune Hairy-footed Gerbil	LC	Hot dry areas on shifting red sand dunes	High
Gerbilliscus leucogaster	Bushveld Gerbil	LC	Predominantly associated with light sandy soils or sandy alluvium	Moderate
Gerbilliscus brantsii	Higheld Gerbil	LC	Sandy soils or sandy alluvium with some cover of grass, scrub or open woodland	Moderate
Saccostomus campestris	Pouched Mouse	LC	Catholic habitat requirements, commoner in areas where there is a sandy substrate.	High
Malacothrix typica	Gerbil Mouse	LC	Found predominantly in Nama and Succulent Karoo biomes, in areas with a mean annual rainfall of 150-500 mm.	High
Petromyscus collinus	Pygmy Rock Mouse	LC	Arid areas on rocky outcrops or koppies with a high rock cover	Low
Primates:				
Papio ursinus	Chacma Baboon	LC	Can exploit fynbos, montane grasslands, riverine courses in deserts, and simply need water and access to refuges.	Low
Cercopithecus mitis	Vervet Monkey	LC	Most abundant in and near riparian vegetation of savannahs	Low
Eulipotyphla (Shrews)	:			
Crocidura cyanea	Reddish-Grey Musk Shrew	LC	Occurs in relatively dry terrain, with a mean annual rainfall of less than 500 mm. Occur in karroid scrub and in fynbos often in association with rocks.	High
Carnivora:				
Proteles cristata	Aardwolf	LC	Common in the 100-600mm rainfall range of country, Nama-	High
				53

			Karoo, Succulent Karoo Grassland and Savanna biomes	
Caracal caracal	Caracal	LC	Caracals tolerate arid regions, occur in semi-desert and karroid conditions	High
Felis silvestris	African Wild Cat	LC	Wide habitat tolerance.	High
Panthera pardus	Leopard	NT	Wide habitat tolerance, associated with areas of rocky koppies and hills, mountain ranges and forest	Low
Felis nigripes	Black-footed cat	VU	Associated with arid country with MAR 100-500 mm, particularly areas with open habitat that provides some cover in the form of tall stands of grass or scrub.	High
Genetta genetta	Small-spotted genet	LC	Occur in open arid associations	High
Suricata suricatta	Meerkat	LC	Open arid country where substrate is hard and stony. Occur in Nama and Succulent Karoo but also fynbos	Confirmed
Cynictis penicillata	Yellow Mongoose	LC	Semi-arid country on a sandy substrate	Confirmed
Herpestes pulverulentus	Cape Grey Mongoose	LC	Wide habitat tolerance	High
Atilax paludinosus	Marsh Mongoose	LC	Associated with well-watered terrain, living in close association with rivers, streams, marshes, etc. Associated with open country, open	Low
Vulpes chama	Cape Fox	LC	grassland, grassland with scattered thickets and coastal or semi-desert scrub	High
Canis mesomelas	Black-backed Jackal	LC	Wide habitat tolerance, more common in drier areas.	High
Otocyon megalotis	Bat-eared Fox	LC	Open country with mean annual rainfall of 100-600 mm	High
Aonyx capensis	African Clawless Otter	LC	Predominantly aquatic and do not occur far from permanenet water	Low
Ictonyx striatus	Striped Polecat	LC	Widely distributed throughout the sub-region	High
Rumanantia (Antelope):			
Tragelaphus strepsiceros	Greater Kudu	LC	Broken, rocky terrain with a cover of woodland and a nearby water supply.	Low
Oryx gazella	Gemsbok	LC	Open arid country	Confirmed
Sylvicapra grimmia	Common Duiker	LC	Presence of bushes is essential	High
Antidorcas marsupialis	Springbok	LC	Arid regions and open grassland.	Confirmed
Raphicerus campestris	Steenbok	LC	Inhabits open country,	Confirmed
Oreotragus oreotragus	Klipspringer	LC	Closely confined to rocky habitat.	Low

11 Annex 3. List of Reptiles

List of reptiles which are likely to occur at the Enamandla site, based on the ReptileMap database of the ADU. Conservation status is from Bates et al. (2014).

Family	Genus	Species	Subspecies	Common name	Red list category	No. records
Agamidae	Agama	atra		Southern Rock Agama	Least Concern	2
Agamidae	Agama	knobeli		Knobel's Rock Agama	Not listed	1
Colubridae	Dasypeltis	scabra		Rhombic Egg-eater	Least Concern	2
Colubridae	Dipsina	multimaculata		Dwarf Beaked Snake	Least Concern	3
Colubridae	Telescopus	beetzii		Beetz's Tiger Snake	Least Concern	2
Cordylidae	Karusasaurus	polyzonus		Karoo Girdled Lizard	Least Concern	2
Cordylidae	Platysaurus	capensis		Namaqua Flat Lizard	Least Concern	1
Elapidae	Aspidelaps	lubricus	lubricus	Coral Shield Cobra	Not listed	6
Elapidae	Naja	nigricincta	woodi	Black Spitting Cobra	Least Concern	1
Elapidae	Naja	nivea		Cape Cobra	Least Concern	2
Gekkonidae	Chondrodactylus	angulifer	angulifer	Common Giant Ground Gecko	Least Concern	4
Gekkonidae	Chondrodactylus	bibronii		Bibron's Gecko	Least Concern	7
Gekkonidae	Goggia	lineata		Striped Pygmy Gecko	Least Concern	4
Gekkonidae	Pachydactylus	goodi		Good's Gecko	Vulnerable	1
Gekkonidae	Pachydactylus	latirostris		Quartz Gecko	Least Concern	8
Gekkonidae	Pachydactylus	weberi		Weber's Gecko	Least Concern	1
Gerrhosauridae	Cordylosaurus	subtessellatus		Dwarf Plated Lizard	Least Concern	1
Lacertidae	Meroles	suborbitalis		Spotted Desert Lizard	Least Concern	7
Lacertidae	Nucras	tessellata		Western Sandveld Lizard	Least Concern	1
Lacertidae	Pedioplanis	lineoocellata	lineoocellata	Spotted Sand Lizard	Least Concern	1
Lacertidae	Pedioplanis	namaquensis		Namaqua Sand Lizard	Least Concern	8
Lamprophiidae	Boaedon	capensis		Brown House Snake	Least Concern	3
Lamprophiidae	Psammophis	namibensis		Namib Sand Snake	Least Concern	1
Lamprophiidae	Psammophis	notostictus		Karoo Sand Snake	Least Concern	1
Lamprophiidae	Pseudaspis	cana		Mole Snake	Least Concern	1
Scincidae	Acontias	namaquensis		Namaqua Legless Skink	Least Concern	1
Scincidae	Acontias	tristis		Namaqua Dwarf Legless Skink	Least Concern	23
Scincidae	Trachylepis	occidentalis		Western Three- striped Skink	Least Concern	1
Scincidae	Trachylepis	sulcata	sulcata	Western Rock Skink	Least Concern	2
Scincidae	Trachylepis	variegata		Variegated Skink	Least Concern	2
						55

Fauna & Flora Specialist BA Report

Testudinidae	Homopus	signatus		Speckled Padloper	Vulnerable	1
Testudinidae	Psammobates	tentorius	verroxii	Verrox's Tent Tortoise	Not listed	13
Typhlopidae	Rhinotyphlops	schinzi		Schinz's Beaked Blind Snake	Least Concern	1
Viperidae	Bitis	arietans	arietans	Puff Adder	Least Concern	1
Viperidae	Bitis	caudalis		Horned Adder	Least Concern	2

12 Annex 4. List of Amphibians

List of amphibians which are likely to occur in the vicinity of the site. Based on the Frogmap database, while conservation status is from the IUCN Red Lists 2014 and Minter et al. (2004).

Family	Genus	Species	Common name	Red list category	No. records
Bufonidae	Vandijkophrynus	gariepensis	Karoo Toad (subsp. gariepensis)	Not listed	2
Bufonidae	Vandijkophrynus	robinsoni	Paradise Toad	Least Concern	10
Microhylidae	Phrynomantis	annectens	Marbled Rubber Frog	Least Concern	7
Pipidae	Xenopus	laevis	Common Platanna	Least Concern	1
Pyxicephalidae	Amietia	fuscigula	Cape River Frog	Least Concern	4
Pyxicephalidae	Cacosternum	namaquense	Namaqua Caco	Least Concern	3
Pyxicephalidae	Strongylopus	springbokensis	Namaqua Stream Frog	Vulnerable	2
Pyxicephalidae	Tomopterna	delalandii	Cape Sand Frog	Least Concern	3