WIND GARDEN WIND FARM NEAR MAKHANDA (GRAHAMSTOWN):

FAUNA & FLORA SPECIALIST IMPACT ASSESSMENT REPORT





PRODUCED FOR SAVANNAH ENVIRONMENTAL



Simon.Todd@3foxes.co.za January 2021

CONTENTS

	A) (COMPLIANCE WITH APPENDIX 6 OF THE EIA REGULATIONS, 2014 AS AMENDED	4
Sh	ort C	V/Summary of Expertise – Simon Todd	6
,	SPEC	IALIST DECLARATION	8
Ex	ecutiv	ve Summary	9
1	Intr	oduction	11
	1.1	Scope of Study	11
	1.2	Assessment Approach & Philosophy	12
	1.3	Relevant Aspects of the Development	13
2	Me	thodology	15
	2.1	Data Sourcing and Review	15
	2.2	Site Visits & Field Assessment	16
:	2.3	Sensitivity Mapping & Assessment	16
	2.4	Limitations & Assumptions	19
3	Des	scription of the Affected Environment	19
	3.1	Broad-Scale Vegetation Patterns	19
	3.2	Fine-Scale Vegetation Patterns	
	J.2		21
	3.3	Listed Plant Species	
;		C C	29
	3.3	Listed Plant Species	29 30
	3.3 3.4	Listed Plant Species	29 30 32
	3.3 3.4 3.5 3.6	Listed Plant Species Cumulative Impacts Faunal Communities	29 30 32 37
	3.3 3.4 3.5 3.6 Wir	Listed Plant Species Cumulative Impacts Faunal Communities Critical Biodiversity Areas & Broad-Scale Processes	29 30 32 37 40
4	3.3 3.4 3.5 3.6 Wir	Listed Plant Species Cumulative Impacts Faunal Communities Critical Biodiversity Areas & Broad-Scale Processes nd Garden Sensitivity Assessment	29 30 32 37 40 42
4	3.3 3.4 3.5 3.6 Wir Imp 5.1	Listed Plant Species Cumulative Impacts Faunal Communities Critical Biodiversity Areas & Broad-Scale Processes nd Garden Sensitivity Assessment pacts and Issues Identification	29 30 32 37 40 42 42
4 5 6	3.3 3.4 3.5 3.6 Wir Imp 5.1	Listed Plant Species Cumulative Impacts Faunal Communities Critical Biodiversity Areas & Broad-Scale Processes and Garden Sensitivity Assessment bacts and Issues Identification Identification of Potential Impacts	29 30 32 37 40 42 42 43
4 5 6	3.3 3.4 3.5 3.6 Wir Imp 5.1 Ass	Listed Plant Species Cumulative Impacts Faunal Communities Critical Biodiversity Areas & Broad-Scale Processes and Garden Sensitivity Assessment bacts and Issues Identification Identification of Potential Impacts sessment of Impacts	29 30 32 37 40 42 42 43 43
4 5 6	3.3 3.4 3.5 3.6 Wir Imp 5.1 Ass 6.1	Listed Plant Species Cumulative Impacts Faunal Communities Critical Biodiversity Areas & Broad-Scale Processes of Garden Sensitivity Assessment bacts and Issues Identification Identification of Potential Impacts Sessment of Impacts Construction Phase	29 30 32 37 40 42 42 43 43 43
4 5 6	3.3 3.4 3.5 3.6 Wir Imp 5.1 Ass 6.1 6.2	Listed Plant Species Cumulative Impacts Faunal Communities Critical Biodiversity Areas & Broad-Scale Processes d Garden Sensitivity Assessment bacts and Issues Identification Identification of Potential Impacts Sessment of Impacts Construction Phase Operation Phase Impacts	29 30 32 37 40 42 42 43 43 43 46 50
4 5 6	3.3 3.4 3.5 3.6 Wir Imp 5.1 Ass 6.1 6.2 6.3 6.4	Listed Plant Species Cumulative Impacts Faunal Communities Critical Biodiversity Areas & Broad-Scale Processes d Garden Sensitivity Assessment bacts and Issues Identification Identification of Potential Impacts Sessment of Impacts Construction Phase Operation Phase Impacts Decommissioning Phase Impacts	29 30 32 40 40 42 42 43 43 43 46 50 53

9	Annex 1. List of Plant SCC5	7
10	Annex 2. List of Mammals5	8
11	Annex 3. List of Reptiles6	0
12	Annex 4. List of Amphibians6	2

a) COMPLIANCE WITH APPENDIX 6 OF THE EIA REGULATIONS, 2014 AS AMENDED

Requir 2017	ements of Appendix 6 – GN R326 2014 EIA Regulations, 7 April	Addressed in the Specialist Report
	A specialist report prepared in terms of these Regulations must contain-	-
b)	details of-	
	i. the specialist who prepared the report; and	6
	ii. the expertise of that specialist to compile a specialist report	
	including a curriculum vitae;	
c)	a declaration that the specialist is independent in a form as may be	7
	specified by the competent authority;	,
d)	an indication of the scope of, and the purpose for which, the report was	Section 1
	prepared;	
	(cA) an indication of the quality and age of base data used for the	Castian 2
	specialist report;	Section 2
	(cB) a description of existing impacts on the site, cumulative impacts of	Section 3
	the proposed development and levels of acceptable change;	Section 5
e)	5	Section 2.3
	season to the outcome of the assessment;	
f)	a description of the methodology adopted in preparing the report or	
	carrying out the specialised process inclusive of equipment and modelling	Section 2
	<u>used;</u>	
g)	details of an assessment of the specific identified sensitivity of the site	
	related to the <u>proposed</u> activity <u>or activities</u> and its associated structures	Section 3
	and infrastructure, inclusive of a site plan identifying site alternatives;	
h)	an identification of any areas to be avoided, including buffers;	Section 3
i)	a map superimposing the activity including the associated structures and	
	infrastructure on the environmental sensitivities of the site including areas	Section 3
	to be avoided, including buffers;	
j)	a description of any assumptions made and any uncertainties or gaps in	Section 2.2
	knowledge;	Section 2.3
k)	a description of the findings and potential implications of such findings on	Castion 2
	the impact of the proposed activity or activities;	Section 3
I)	any mitigation measures for inclusion in the EMPr;	Section 7
m)	any conditions for inclusion in the environmental authorisation;	Section 5
n)	any monitoring requirements for inclusion in the EMPr or environmental	
	authorisation;	Section 7
0)	a reasoned opinion-	
	i. whether the proposed activity, activities or portions thereof	
	should be authorised;	
	(iA) regarding the acceptability of the proposed activity or activities	Section 6
	and	
	ii. if the opinion is that the proposed activity, <u>activities</u> or portions	

mitigation measures that should be included in the EMPr, and		
where applicable, the closure plan;		
p) a description of any consultation process that was undertaken during the	Cae Main Danast	
course of preparing the specialist report;	See Main Report	
q) a summary and copies of any comments received during any consultation	Cae Main Danast	
process and where applicable all responses thereto; and	See Main Report	
r) any other information requested by the competent authority.		
2) Where a government notice gazetted by the Minister provides for any protocol		
or minimum information requirement to be applied to a specialist report, the	N/A	
requirements as indicated in such notice will apply.		



Short CV/Summary of Expertise – Simon Todd

Simon Todd is Director and principal scientist at 3Foxes Biodiversity Solutions and has over 20 years of experience in biodiversity measurement, management and assessment. He has provided specialist ecological input on more than 200 different developments distributed widely across the country, but with a focus on the three Cape provinces. This includes input on the Wind and Solar SEA (REDZ) as well as the Eskom Grid Infrastructure (EGI) SEA and Karoo Shale Gas SEA. He is on the National Vegetation Map Committee as representative of the Nama and Succulent Karoo Biomes. Simon Todd is a recognised ecological expert and is a past chairman and current deputy chair of the Arid-Zone Ecology Forum. He is registered with the South African Council for Natural Scientific Professions (No. 400425/11).

Skills & Primary Competencies

- Research & description of ecological patterns & processes in Nama Karoo, Succulent Karoo, Thicket, Arid Grassland, Fynbos and Savannah Ecosystems.
- Ecological Impacts of land use on biodiversity
- Vegetation surveys & degradation assessment & mapping
- Long-term vegetation monitoring
- Faunal surveys & assessment.
- GIS & remote sensing

Tertiary Education:

- 1992-1994 BSc (Botany & Zoology), University of Cape Town
- 1995 BSc Hons, Cum Laude (Zoology) University of Natal
- 1996-1997- MSc, Cum Laude (Conservation Biology) University of Cape Town

Employment History

• 2009 – Present – Sole Proprietor of Simon Todd Consulting, providing specialist ecological services for development and research.

- 2007 Present Senior Scientist (Associate) Plant Conservation Unit, Department of Botany, University of Cape Town.
- 2004-2007 Senior Scientist (Contract) Plant Conservation Unit, Department of Botany, University of Cape Town
- 2000-2004 Specialist Scientist (Contract) South African National Biodiversity Institute
- 1997 1999 Research Scientist (Contract) South African National Biodiversity Institute

A selection of recent work is as follows:

Strategic Environmental Assessments

Co-Author. Chapter 7 - Biodiversity & Ecosystems - Shale Gas SEA. CSIR 2016.

Co-Author. Chapter 1 Scenarios and Activities – Shale Gas SEA. CSIR 2016.

Co-Author – Ecological Chapter – Wind and Solar SEA. CSIR 2014.

Co-Author – Ecological Chapter – Eskom Grid Infrastructure SEA. CSIR 2015.

Contributor – Ecological & Conservation components to SKA SEA. CSIR 2017.

Recent Specialist Ecological Studies in the Vicinity of the Current Site

- Environmental Impact Assessment for the Proposed Komsberg East and Komsberg West Wind Farms and Associated Grid Connection Infrastructure: Fauna & Flora Specialist Impact Assessment. Arcus Consulting 2014.
- Proposed Rietkloof & Brandvallei Wind Farms and Associated Grid Connection Infrastructure: Fauna & Flora Specialist Impact Assessment Report. EOH 2016.
- Proposed Gunstfontein Wind Farm and Associated Grid Connection Infrastructure: Fauna & Flora Specialist Impact Assessment Report. Savannah Environmental 2016.
- Mainstream South Africa Dwarsrug Wind Energy Facility: Fauna & Flora Specialist Impact Assessment Report. Sivest 2014.
- Phezukomoya and San Kraal Wind Energy Facilities and associated grid connection. Fauna and Flora specialist studies. Arcus Consulting 2018.
- Kokerboom Wind Energy Facilities (1-4) and associated grid connections. Fauna and Flora specialist studies. Aurecon 2017.

SPECIALIST DECLARATION

I, ..Simon Todd....., as the appointed independent specialist, in terms of the 2014 EIA Regulations, hereby declare that I:

- •
- I act as the independent specialist in this application;
- I perform the work relating to the application in an objective manner, even if this results in views and findings that are not favourable to the applicant;
- regard the information contained in this report as it relates to my specialist input/study to be true and correct, and do not have and will not have any financial interest in the undertaking of the activity, other than remuneration for work performed in terms of the NEMA, the Environmental Impact Assessment Regulations, 2014 as amended and any specific environmental management Act;
- I declare that there are no circumstances that may compromise my objectivity in performing such work;
- I have expertise in conducting the specialist report relevant to this application, including knowledge of the Act, Regulations and any guidelines that have relevance to the proposed activity;
- I will comply with the Act, Regulations and all other applicable legislation;
- I have no, and will not engage in, conflicting interests in the undertaking of the activity;
- I have no vested interest in the proposed activity proceeding;
- I undertake to disclose to the applicant and the competent authority all material information in my
 possession that reasonably has or may have the potential of influencing any decision to be taken with
 respect to the application by the competent authority; and the objectivity of any report, plan or
 document to be prepared by myself for submission to the competent authority;
- I have ensured that information containing all relevant facts in respect of the specialist input/study was
 distributed or made available to interested and affected parties and the public and that participation by
 interested and affected parties was facilitated in such a manner that all interested and affected parties
 were provided with a reasonable opportunity to participate and to provide comments on the specialist
 input/study;
- I have ensured that the comments of all interested and affected parties on the specialist input/study were considered, recorded and submitted to the competent authority in respect of the application;
- all the particulars furnished by me in this specialist input/study are true and correct; and
- I realise that a false declaration is an offence in terms of regulation 48 and is punishable in terms of section 24F of the Act.

Fredd.

Signature of the specialist:

Name of Specialist: ____Simon Todd_____

Date: _____26 January 2021______

EXECUTIVE SUMMARY

Wind Garden (Pty) Ltd is proposing the development of a commercial wind farm and associated infrastructure on a site located approximately 17km north-west of Makhanda (previously known as Grahamstown) within the Makana Local Municipality and the Sarah Baartman District Municipality in the Eastern Cape Province. A preferred project site with an extent of ~4336ha has been identified by Wind Garden (Pty) Ltd as a technically suitable area for the development of the Wind Garden Wind Farm with a contracted capacity of up to 264MW that can accommodate up to 47 turbines. As part of the required BA process, this ecological specialist study details the ecological characteristics of the site and provides an assessment of the likely ecological impacts associated with the development of the Wind Garden Wind Farm (a wind energy facility (WEF)). Impacts are assessed for the construction, operation, and decommissioning phases of the development and a variety of mitigation and avoidance measures are recommended to reduce the impact of the development on the receiving environment.

A site visit and desktop review of the available ecological information for the area was conducted in order to identify and characterise the ecological features of the site and inform an ecological sensitivity map for the site, which has been used to guide development at the site. The Wind Garden Wind Farm site falls largely within the Albany Broken Veld and Bhisho Thornveld vegetation types, with some Kowie Thicket in the north of the site. The field assessment revealed that while the mapping of these vegetation types in the VegMap is broadly representative, they tend to interdigitate far more than mapped and a fine-scale vegetation map which corrects these errors was produced to inform the current study.

In terms of fauna, there are several listed mammals which occur in the area and which would potentially be impacted by the development. This includes the Brown Hyena, Serval, African Clawless Otter, African Striped Weasel, Blue Duiker, Black-footed Cat, Leopard and Mountain Reedbuck. Of greatest potential concern are the Mountain Reedbuck and Black-footed Cat which are the only two listed mammals which are likely to maintain free-ranging populations within the affected area within habitats that would potentially be affected by the development. Both have large national and provincial distribution ranges and it is highly unlikely that the development would compromise the local or regional populations of these two species. There are no listed amphibians or reptiles which are known to occur in the vicinity of the site. Although there are a variety of listed plant species that occur in the wider area around the Wind Garden site, it is not likely that the development would significantly impact these listed species as they are all known from outside of the site and there are currently no known populations from within the site itself. However, it is recommended that the development is subject to a preconstruction walk-through of the development footprint and if any listed species are found to be present within the affected areas, it is likely these can be avoided through turbine or road micro-siting.

In terms of CBAs, there is a single turbine within a CBA 1 and seven turbines within CBA 2 areas, with the majority of the remainder of the site being an ESA. The CBAs within the site are based largely on broad-scale ecological patterns and processes such as transitions between vegetation types. The development of the wind farm would add to transformation in the area and increase fragmentation of the landscape to some degree. However, the total footprint is however low (<80ha) and very unlikely to compromise the overall ecological functioning of the affected CBAs and the receiving landscape in general. Since, the CBAs are not based on the known presence of specific biodiversity features of high value, the wind farm is considered largely compatible with biodiversity maintenance in the area and as such, the potential impact on the affected CBAs and ESAs is considered acceptable.

In terms of cumulative impacts, it is only the proposed Fronteer Wind Farm that would contribute directly to cumulative impact in the same area and habitats as the Wind Garden Wind Farm project. The footprint of each project is less than 70ha each, with the result that the total expected footprint in the area from wind energy development would be less than 150ha. This is not considered highly significant in context of the receiving environment which is still largely intact with all affected vegetation types being classified as Least Concern and each being still more than 80% intact. As such, the contribution of the Wind Garden Wind Farm site to cumulative impact on the area is considered acceptable.

Impact Statement

There are no impacts associated with the Wind Garden Wind Farm that cannot be mitigated to an acceptable level and as such, the assessed layout is considered acceptable. With the application of relatively simple mitigation and avoidance measures, the impact of the Wind Garden Wind Farm on the local environment can be reduced to an acceptable magnitude. The contribution of the Wind Garden Wind Farm development to cumulative impact in the area would be low and is considered acceptable. Overall, there are no specific long-term impacts likely to be associated with the development of the Wind Garden Wind Farm that cannot be reduced to a low significance. As such, there are no fatal flaws associated with the development and no terrestrial ecological considerations that should prevent it from proceeding.

1 INTRODUCTION

Wind Garden (Pty) Ltd is proposing the development of a commercial wind farm and associated infrastructure on a site located approximately 17km north-west of Makhanda (previously knonw as Grahamstown) within the Makana Local Municipality and the Sarah Baartman District Municipality in the Eastern Cape Province. A preferred project site with an extent of ~4336ha has been identified by Wind Garden (Pty) Ltd as a technically suitable area for the development of the Wind Garden Wind Farm with a contracted capacity of up to 264MW that can accommodate up to 47 turbines. The entire project site is located within the Cookhouse Renewable Energy Development Zone (REDZ). Due to the location of the project site within the REDZ, a Basic Assessment (BA) process will be undertaken in accordance with GN114 as formally gazetted on 16 February 2018. Wind Garden (Pty) Ltd has appointed Savannah Environmental as the independent Environmental Assessment Practitioner (EAP) to undertake the required environmental authorisation process for the proposed Wind Garden Wind Farm. Savannah Environmental has, in turn, appointed 3Foxes Biodiversity Solutions to provide a terrestrial fauna and flora specialist impact assessment study of the proposed development as part of the BA process.

The purpose of the terrestrial fauna and flora specialist Basic Assessment study is to describe and detail the ecological features of the proposed site, provide an assessment of the ecological sensitivity of the site, and identify and assess the likely impacts associated with the proposed development of a wind energy facility on the site. A desktop review of the available ecological information for the area as well as a number of site visits and a field assessment is used to identify and characterise the ecological features of the site. This information is used to derive an ecological sensitivity map that presents the ecological constraints for development at the site. Impacts are assessed for the construction, operation, and decommissioning phases of the development. Cumulative impacts on the broader area are also considered and assessed. A variety of avoidance and mitigation measures associated with each identified impact are recommended to reduce the likely impact of the development. The full scope of study is detailed in Section 1.1 below.

1.1 SCOPE OF STUDY

The scope of the study includes the following activities:

- a description of the environment that may be affected by a specific activity and the manner in which the environment may be affected by the proposed project;
- a description and evaluation of environmental issues and potential impacts (including assessment of direct, indirect and cumulative impacts) that have been identified;

- a statement regarding the potential significance of the identified issues based on the evaluation of the issues/impacts;
- an indication of the methodology used in determining the significance of potential environmental impacts;
- an assessment of the significance of direct, indirect and cumulative impacts of the development;
- a description and comparative assessment of all alternatives including cumulative impacts;
- recommendations regarding practical mitigation measures for potentially significant impacts, for inclusion in the Environmental Management Programme (EMPr);
- an indication of the extent to which the issue could be addressed by the adoption of mitigation measures;
- a description of any assumptions uncertainties and gaps in knowledge; and
- an environmental impact statement which contains:
 - o a summary of the key findings of the environmental impact assessment;
 - o an assessment of the positive and negative implications of the proposed activity; and
 - a comparative assessment of the positive and negative implications of identified alternatives.

General Considerations for the study included the following:

- Disclose any gaps in information (and limitations in the study) or assumptions made.
- Identify recommendations for mitigation measures to minimize impacts.
- Outline additional management guidelines.
- Provide monitoring requirements, mitigation measures and recommendations in a table format as input into the EMPr for faunal or flora related issues.
- The assessment of the potential impacts of the development and the recommended mitigation measures provided have been separated into the following project phases:
 - Pre-construction
 - Construction
 - Operation
 - Decommissioning

1.2 ASSESSMENT APPROACH & PHILOSOPHY

This assessment is conducted according to the 2014 EIA Regulations (Government Notice Regulation 982) in terms of the National Environmental Management Act (Act 107 of 1998) as amended (NEMA), as well as the recently promulgated notice issued in terms of NEMA, *"National Environmental Management Act, 1998 (Act No. 107 Of 1998): Procedures to be followed for the*

assessment and minimum criteria for reporting of identified environmental themes in terms of section 24(5)(a) and (h) and 44 of the National Environmental Management Act, 1998, when applying for environmental authorisation [G 43110 - GN 320][']. The applicable site verification report as required, is included under Annex 5 of this report and the required Protocols for the assessment and reporting of environmental impacts on terrestrial animal species, plant species and terrestrial biodiversity are provided in Annex 6-8. It should however be noted that this assessment does not need to be aligned with the protocols, since the DEA has indicated that irrespective of whether an EA application for a development has been submitted, if an assessment started before the protocols came into effect on 9 May 2020 the protocols are not applicable and the assessment should adhere Appendix 6 of the EIA regulations. Since this assessment of this report is aligned to be compliant to Appendix 6 and protocols.

In terms of NEMA, this report assesses how the proponent intends to comply with the principles contained in Section 2 of NEMA, which amongst other things, indicates that environmental management should:

- (In order of priority) aim to: avoid, minimise or remedy disturbance of ecosystems and loss of biodiversity;
- Avoid degradation of the environment;
- Avoid jeopardising ecosystem integrity;
- Pursue the best practicable environmental option by means of integrated environmental management;
- Protect the environment as the people's common heritage;
- Control and minimise environmental damage; and
- Pay specific attention to management and planning procedures pertaining to sensitive, vulnerable, highly dynamic or stressed ecosystems.

1.3 RELEVANT ASPECTS OF THE DEVELOPMENT

The Wind Garden Wind Farm project area is located approximately 17 km north west of Makhanda (measured from the centre of the site) within the Makana Local Municipality and the Sarah Baartman District Municipality in the Eastern Cape Province. A preferred project site with an extent of ~4336ha has been identified by Wind Garden (Pty) Ltd as a technically suitable area for the development of the Wind Garden Wind Farm with a contracted capacity of up to 264MW that can accommodate up to 47 turbines. The entire project site is located within the Cookhouse Renewable Energy Development Zone (REDZ). The Wind Garden Wind Farm project site is proposed to accommodate the following infrastructure, which will enable the wind farm to supply a contracted capacity of up to 264MW:

- Up to 47 wind turbines with a maximum hub height of up to 120m. The tip height of the turbines will be up to 200m;
- A 132kV switching station and a 132/33kV on-site collector substation to be connected via a 132kV overhead power line (twin turn dual circuit). The wind farm will be connected to the national grid through a connection from the 132/33kV collector substation via the 132kV power line which will connect to the 132kV switching station that will loop in and loop out of the existing Poseidon – Albany 132kV line;
- Concrete turbine foundations and turbine hardstands;
- Temporary laydown areas which will accommodate the boom erection, storage and assembly area;
- Cabling between the turbines, to be laid underground where practical;
- Access roads to the site and between project components with a width of approximately 4,5m;
- A temporary concrete batching plant;
- Staff accommodation (temporary); and
- Operation and Maintenance buildings including a gate house, security building, control centre, offices, warehouses, a workshop and visitors centre.

A development envelope for the placement of the wind energy facility infrastructure (i.e. development footprint) has been identified within the project site and assessed as part of the BA process. The development envelope is ~3400ha in extent and the much smaller development footprint of ~66.6ha will be placed and sited within the development envelope.

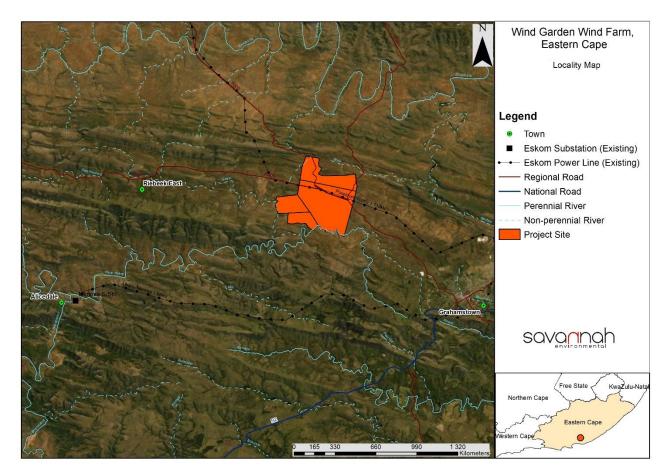


Figure 1. Location map of the Wind Garden Wind Farm, shwing the location between the towns of Riebeek East and Grahamstown/Makhanda.

2 METHODOLOGY

2.1 DATA SOURCING AND REVIEW

Data sources from the literature consulted and used where necessary in the study includes the following:

Vegetation:

- Vegetation types and their conservation status were extracted from the South African National Vegetation Map (Mucina and Rutherford 2012 and SANBI 2018 update).
- Information on plant and animal species recorded for the wider area was extracted from the SABIF/SIBIS database hosted by SANBI. Data was extracted for a significantly larger area than the study area, but this is necessary to ensure a conservative approach as well as counter the fact that the site itself has not been well sampled in the past.

• The IUCN conservation status of the species in the list was also extracted from the database and is based on the Threatened Species Programme, Red List of South African Plants (2021).

Ecosystem:

- Freshwater and wetland information was extracted from the 2018 NBA and the National Freshwater Ecosystem Priority Areas assessment, NFEPA (Nel et al. 2011).
- Critical Biodiversity Areas in the study area were obtained from the 2019 Eastern Cape Biodiversity Plan (Desmet & Hawley 2019).

Fauna

- Lists of mammals, reptiles and amphibians which are likely to occur at the site were derived based on distribution records from the literature and the ADU databases (ReptileMap, Frogmap and MammalMap) http://vmus.adu.org.za.
- Literature consulted includes Branch (1988) and Alexander and Marais (2007) for reptiles, Du Preez and Carruthers (2009) for amphibians, EWT & SANBI (2016) and Skinner and Chimimba (2005) for mammals.
- The faunal species lists provided are based on species which are known to occur in the broad geographical area, as well as an assessment of the availability and quality of suitable habitat at the site.
- The conservation status of mammals is based on the IUCN Red List Categories (EWT/SANBI 2016), while reptiles are based on the South African Reptile Conservation Assessment (Bates et al. 2013) and amphibians on Minter et al. (2004) as well as the IUCN (2018).

2.2 SITE VISITS & FIELD ASSESSMENT

The Wind Garden Wind Farm site was visited and sampled over four days from the 30th June to 3rd of July 2020 for the current study. During the site visit, the different biodiversity features, habitat, and landscape units present at the site were identified, mapped and characterised in the field. Specific features visible on the satellite imagery of the site were also marked for field inspection and were verified and assessed during the site visit. Walk-through-surveys were conducted within representative areas across the different habitat units identified and all plant and animal species observed were recorded.

2.3 SENSITIVITY MAPPING & ASSESSMENT

An ecological sensitivity map of the site was produced by integrating the results of the site visits with the available ecological and biodiversity information in the literature and various spatial databases as described above. As a starting point, sensitive features such as wetlands, drainage lines, rocky hills or quartz outcrops were mapped and buffered where appropriate to comply with legislative requirements or ecological considerations. Additional sensitive areas were then identified and delineated based on the results of the field assessment and satellite imagery of the site. All the different layers created were then merged to create a single coverage. The ecological sensitivity of the different units identified in the mapping procedure was rated according to the scale as indicated below.

- Low Areas of natural or transformed habitat with a low sensitivity where there is likely to be a negligible impact on ecological processes and terrestrial biodiversity. Most types of development can proceed within these areas with little ecological impact.
- **Medium** Areas of natural or previously transformed land where the impacts are likely to be largely local and the risk of secondary impact such as erosion low. These areas usually comprise the bulk of habitats within an area. Development within these areas can proceed with relatively little ecological impact provided that appropriate mitigation measures are taken.
- High Areas of natural or transformed land where a high potential impact is anticipated due to the high biodiversity value, sensitivity or important ecological role of the area. These areas may contain or be important habitat for faunal species or provide important ecological services such as water flow regulation or forage provision. Development within these areas is usually constrained to some degree and should only proceed with caution (such as specific consideration of the footprint within these areas and field verification of the acceptability of development within these potentially sensitive areas) as it may not be possible to mitigate all impacts appropriately.
- Very High Critical and unique habitats that serve as habitat for rare/endangered species or perform critical ecological roles. These areas are essentially no-go areas from a developmental perspective and should be avoided as much as possible.

Limits of Acceptable Change

Over and above the ecological sensitivity mapping, a further level of impact reduction is applied by using limits of acceptable change within each of these sensitivity ratings. Limits of acceptable change for each sensitivity category are indicated below and refer to the extent of on-site habitat loss within each sensitivity category that is considered acceptable before significant ecological impact that is difficult to mitigate and which may compromise the development is likely to occur. This provides a guide for the developer in terms of ensuring that the spatial distribution of impact associated with the development is appropriate with respect to the sensitivity of the site. In addition, it provides a benchmark against which impacts can be assessed and represents an explicit threshold that when exceeded indicates that potentially unacceptable impacts may have occurred. In terms of this latter criterion, exceeding the limits of acceptable change for either High or Very High sensitivity areas is considered to represent an immediate fatal flaw, while the limits within either Low or Medium sensitivity areas could potentially be exceeded, provided that the total footprint in these two areas combined does not exceed the overall combined acceptable loss within these classes. However, in the latter case, this would raise significant concern regarding the suitability of the development and the exact spatial configuration of the development and the likely impacts on ecological processes would need to be considered.

It is important to note that irrespective of the limits of acceptable change and whether the development is within the limits, the specialist may still identify areas within the site that are unacceptable for development and will require the turbines and/or infrastructure to be moved outside these areas.

Table 1. Limits of acceptable change associated with the wind farm development, within each of the sensitivity categories as defined below.

Sensitivity	Acceptable	Description				
Sensitivity	Loss	Description				
Low	10%	Units with a low sensitivity where there is likely to be a low impact on ecological processes and terrestrial biodiversity. This category represents transformed or natural areas where the impact of				
	1076	development is likely to be local in nature and of low significance with standard mitigation measures.				
Medium	Areas of natural or previously transformed land where the impacts are likely to be largely local and the risk of secondary impacts such as erosion low. Development within these areas can proceed with relatively little ecological impact provided that appropriate mitigation measures are taken.					
High	2%	Areas of natural or transformed land where a high impact is anticipated due to the high biodiversity value, sensitivity or important ecological role of the area. Development within these areas is undesirable and should only proceed with caution. Where roads are required through these areas, existing access roads should preferably be used as this reduces both the impact and the footprint of any access roads.				
Very High/No Go	<0.5%	Critical and unique habitats that serve as habitat for rare/endangered species or perform critical ecological roles. These areas are essentially no-go areas from a developmental perspective and should be avoided as much as possible. Where linear Very High sensitivity features need to be traversed, existing roads or disturbance footprints should be used as far as possible.				

2.4 LIMITATIONS & ASSUMPTIONS

The current study is based on a detailed field assessment as well as an associated desktop study. The conditions at the time of the site visit were acceptable for the field assessment. Although it was the drier winter months, this followed a late wet season with the result that the vegetation of the site was still in an adequate condition for the field assessment with the majority of species present still identifiable. As a result, the vegetation surveys conducted at the site are considered reliable and the species lists obtained for the site are considered comprehensive, with few species that would not have been present at the time of the field assessment. As a result of the timing and favourable conditions associated with the site visits, there are few significant limitations with regards to the results of the field assessment for vegetation. The presence of some fauna is difficult to verify in the field as these may be shy or rare and their potential presence at the site must be evaluated based on the literature and available databases. In many cases, these databases are not intended for fine-scale use and the reliability and adequacy of these data sources relies heavily on the extent to which the area has been sampled in the past. Many remote areas have not been well sampled with the result that the species lists derived for the area do not always adequately reflect the actual fauna and flora present at the site. In order to reduce this limitation, and ensure a conservative approach, the species lists derived for the site from the literature were obtained from an area significantly larger than the study site.

3 DESCRIPTION OF THE AFFECTED ENVIRONMENT

3.1 BROAD-SCALE VEGETATION PATTERNS

The national vegetation map (Mucina & Rutherford 2006, SANBI 2018 update) for the study area is depicted below in Figure 2. The majority of the Wind Garden Wind Farm site is mapped as falling within the Albany Broken Veld and Bhisho Thornveld vegetation types, with a smaller proportion of Kowie Thicket in the north of the site. All three of these vegetation types are classified as Least Threatened and have not experienced a high degree of transformation. Although the dominant and characteristic species associated with each of these vegetation types is described in Mucina & Rutherford, these lists are not repeated here as the actual vegetation as observed at the site is described in the next section.

Albany Broken Veld is part of the Nama Karoo Biome and occurs in the Eastern Cape Province from north of the Zuurberg Mountains and south of Middlewater, Ripon and the area around the confluence of the Great and Little Fish Rivers and extending eastwards, north of the mountain ridges around Riebeeck East to the Carlisle Bridge area and south of these ridges in the upper Bushmans River Valley past Alicedale and up the New Years River Valley. It is associated with low mountain ridges and hills with an open grassy karroid dwarf shrubland with scattered low trees (*Boscia oleoides, Euclea undulata, Pappea capensis, Schotia afra* var. *afra*) with a matrix

of dwarf shrubs (*Becium burchellianum*, *Chrysocoma ciliata*) and grasses (*Eragrostis obtusa*). Albany Broken Veld is classified as Least Threatened as less than 5% has been lost to transformation.

Bhisho Thornveld occurs in the Eastern Cape from near Mthatha in a band parallel to but inland on the coast to north of East London, turning to run along the southern side of the Amathole Mountains as far as Fort Beaufort. It also occurs on the dissected hills and low mountains around Makhanda (Grahamstown), especially to the southwest, and in a few fragments in valleys northeast of the Amathole Mountains. It is associated with undulating to moderately steep slopes, sometimes in shallow, incised drainage valleys. It comprises an open savannah characterised by small trees of *Acacia natalitia* with a short to medium, dense, sour grassy understorey, usually dominated by *Themeda triandra* when in good condition. A diversity of other woody species also occur, often increasing under conditions of overgrazing.

Kowie Thicket occurs in the Eastern Cape Province along the river valleys of the Bushmans, Kariega, Kowie, Kleinemonde and Kap Rivers from near the Great Fish River Mouth to Kentonon-Sea, extending inland up these valleys past Makhanda (Grahamstown) to just past Riebeeck East and Alicedale to north of the Zuurberg. Kowie Thicket is usually associated with steep and north-facing (dry) slopes. It consists of thickets dominated by succulent euphorbias and aloes with a thick understorey composed of thorny shrubs, woody lianas (*Capparis, Secamone, Rhoicissus, Aloe*), and shrubby succulents (*Crassulaceae, Asphodelaceae*). Moister south-facing slopes support thorny thickets dominated by low evergreen trees (*Cussonia, Euclea, Hippobromus, Pappea, Ptaeroxylon, Schotia*) and shrubs (*Azima, Carissa, Gymnosporia, Putterlickia*) with fewer succulent shrubs and trees. The herbaceous layer is poorly developed.

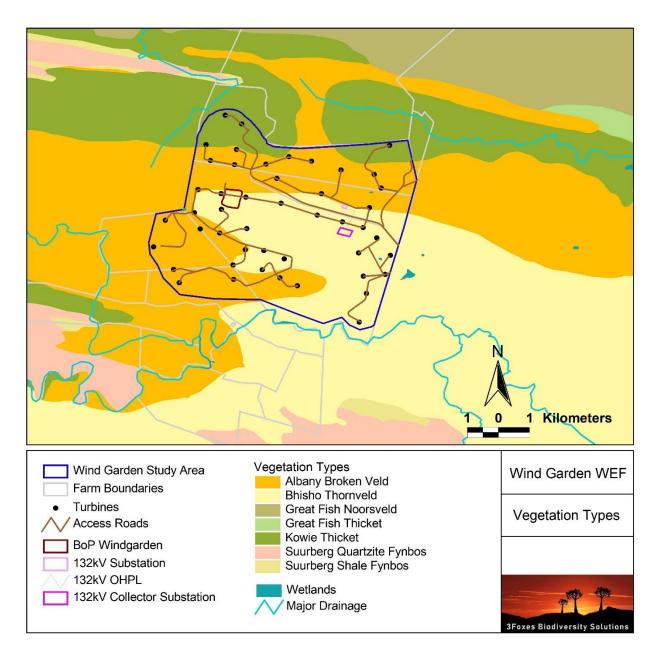


Figure 2. The 2018 update of the national vegetation map for the study area showing that the majority of the Wind Garden site consists of Albany Broken Veld and Bhisho Thornveld.

3.2 FINE-SCALE VEGETATION PATTERNS

The site visit revealed that the VegMap provides a relatively coarse reflection of the vegetation of the site, which is much more heterogenous than the Vegmap suggests. The primary drivers of vegetation differentiation at the site include elevation, substrate and aspect. In addition, the Vegmap does not map fine-scale features such as drainage lines and pans which also have

different vegetation communities from the surrounding habitats. The various plant communities that were recognised at the site are mapped (Figure 3) and then described below.

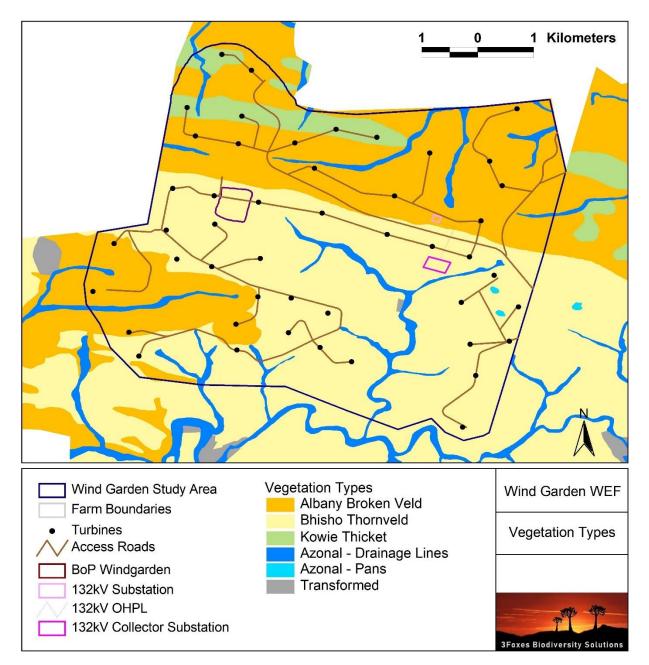


Figure 3. Fine-scale vegetation map of the Wind Garden Wind Farm site, illustrating the different vegetation types and habitats present at the site and their distribution.

Albany Broken Veld

The warmer aspects and elevations of the site, especially in the centre and north of the site are generally composed of Albany Broken Veld. Although some areas show signs of degradation, this is generally considered to represent a moderately sensitive vegetation type. There are however some habitats present such as guartzite ridges that are considered to be of high sensitivity. In addition, Albany Broken Veld grades to some degree at least with both Bhisho Thornveld and Kowie Thicket. This is most obvious with Bhisho Thornveld, where there are frequent patches of thicket in favourable habitats or bush clumps scattered within the more typical open grassland of the Bhisho Thornveld. Within the site, typical and characteristic species include trees such as Acacia natalitia, Euclea undulata, Pappea capensis, Schotia afra var. afra, Boscia oleoides and Cussonia spicata. Common and dominant sharubs include Grewia robusta, Lycium cinereum, Putterlickia pyracantha, Rhigozum obovatum, Rhus incisa var. effusa, Asparagus striatus, A. suaveolens, Becium burchellianum, Chrysocoma ciliata, Selago fruticosa, Eriocephalus ericoides subsp. ericoides, Felicia filifolia, F. muricata, Gnidia cuneata, Helichrysum dregeanum, Hermannia linearifolia, Indigofera sessilifolia, Pentzia incana and Rosenia humilis. Succulent shrubs present include Cotyledon campanulata, Drosanthemum lique, Euphorbia meloformis, E.stellata and Mestoklema tuberosum. Forbs and herbs present include Gazania krebsiana, Hermannia pulverata, Hibiscus pusillus, Bulbine frutescens and Drimia anomala. Perennial and annual grasses dominate between the bush clumps and include Aristida congesta, Eragrostis obtusa, Sporobolus fimbriatus, Tragus berteronianus, Cynodon incompletus, Digitaria eriantha, Ehrharta calycina, Eragrostis curvula, Setaria sphacelate and Tragus koelerioides. No listed species were observed within this vegetation type within the site, although given the extent of the site, it is still possible that such species are occasionally present.



Figure 4. Typical Albany Broken Veld within the Wind Garden Wind Farm site, with the alien invasive *Opuntia ficus-indica* being prominent, while the larger trees consist largely of *Pappea capensis* and *Euclea undulata*.



Figure 5. Looking northwards over the northern extent of the site from near the R400, showing the Albany Broken Veld on the low hills which characterise the northern extent of the site.

Bhisho Thornveld

The gentle hills and open plains of the central and southern parts of the site consist of Bhisho Thornveld. The extent of woody plant cover within this vegetation type varies significantly, from open areas largely devoid of trees on the higher-elevation plains and hills of the site, to quite well-wooded valleys and slopes which are wetter or better protected from fire. In general, the areas of Bhisho Thornveld are considered moderate to low sensitivity, while higher sensitivity areas include localised steep slopes and fire-protected rocky outcrops. Typical and dominant species include *Acacia natalita*, *Chrysocoma ciliata*, *Felicia muricata*, *Eragrostis plana*, *Heteropogon contortus*, *Hyparrhenia hirta*, *Sporobolus africanus*, *Themeda triandra*, *Cynodon dactylon*, *Digitaria eriantha*, *Eragrostis chloromelas*, *E.curvula*, *Commelina africana*, *Helichrysum nudifolium*, *H.rugulosum* and *Moraea polystachya*. There are occasional bush clumps present within many areas of Bhisho Thornveld within the site. The species associated with these bush clumps are species associated with the adjacent Albany Broken Veld and are usually composed of species such as *Euclea undulata*, *Pappea capensis*, *Cussonia spicata*, *Carissa bispinosa*, *Grewia robusta* and *Putterlickia pyracantha*.



Figure 6. The Bhisho Thornveld at the Wind Garden Wind Farm site is generally open in structure and dominated by perennial grasses with scattered shrubs and occasional bush clumps.



Figure 7. Typical example of the open plains consisting of Bhisho Thornveld on the central hills of the Wind Garden site, with occasional *Aloe ferox*.

Kowie Thicket

Kowie Thicket is restricted to the slopes and hills of the northern extent of the site and mixes with Albany Broken Veld on aspects and soils less favourable for Kowie Thicket. This pattern is also likely exacerbated by overgrazing of intact thicket transforming it to state more similar to Albany Broken Veld. Dominant and characteristic species observed within the site include *Euphorbia triangularis*, *Aloe* speciosa, *Schotia* afra var. afra, *Acacia* natalitia, *Cussonia* spicata, *Elaeodendron* croceum, *Maytenus* undata, *Pappea* capensis, *Ptaeroxylon* obliquum, *Sideroxylon inerme*, *Azima* tetracantha, *Gymnosporia* polyacantha, *Allophylus* decipiens, *Carissa* bispinosa subsp. bispinosa, *Clausena* anisata, *Ehretia* rigida, *Euclea* undulata, *Grewia* occidentalis, *Gymnosporia* heterophylla, *Mystroxylon* aethiopicum, *Olea* europaea subsp. africana, *Putterlickia pyracantha*, *Rhus* longispina, *R.* lucida, Crassula cultrata, Portulacaria afra, Cotyledon orbiculata, *C.velutina*, *C.tetragona*, *Kalanchoe* rotundifolia, *Mestoklema* tuberosum, *Pelargonium* peltatum, *Sarcostemma* viminale, *Plumbago* auriculata, *Asparagus* aethiopicus, *Jasminum* angulare, *Rhoicissus* digitata, Cynodon dactylon, *C.incompletus*, *Eragrostis* curvula, Sporobolus fimbriatus, *Themeda* triandra, *Eragrostis* obtusa, *Panicum* maximum, Sansevieria aethiopica and *S.hyacinthoides*.



Figure 8. Example of Kowie Thicket vegetation from the Wind Garden site, dominated by *Euphorbia, Searsia longispina, Cussonia spicata*,

Azonal Habitats

Although there are no large drainage systems or perennial rivers within the site, there are numerous minor drainage lines present with associated vegetation. Species present along the drainage lines include *Acacia natalita*, *Searsia pyroides* var. *gracilis*, *Cyperus textilis*, *Sporobolus fimbriatus*, *Limonium* sp., *Phragmites australis*, *Galenia sarcophylla* and *Cynodon incompletus*. The drainage lines are considered important habitats for fauna and flora and should be avoided as much as possible. There are also a few small pans present on the site, usually on the top of the low hills. These represent important breeding sites for amphibians and species observed around the pans include Bubbling Kassinia, Snoring Puddle Frog, Bronze Caco and Common Caco. The pans are also considered very high sensitivity, and should not be directly impacted by the development. It is recommended that the pans are buffered by 100m from development impact, if such buffering is not already recommended by the freshwater specialist study for the project.



Figure 9. Example of a minor drainage line from the Wind Garden Wind Farm site. The bed is open and dominated by grasses and sedges, while the banks are dominated by low trees and shrubs.



Figure 10. Example of a small natural pan on the top of one of the hills of the Wind Garden site. These represent important features of the landscape for fauna and flora and should be avoided.

3.3 LISTED PLANT SPECIES

Based on the SANBI POSA records for the site and surrounding area, 14 species of conservation concern are potentially present on the site. These are listed below in Table 2 and while the majority of these species are associated with the wetter fynbos and high elevation grasslands that occur towards Makhanda (Grahamstown), there are several that potentially occur within the site. Although none of these species were observed within the site, such species are by their nature rare and their presence within the site cannot be completely excluded. Species of concern that are potentially present include *Brachystelma luteum* (VU), *Eriospermum bracteatum* (VU), *Apodolirion macowanii* (VU), *Ornithogalum britteniae* (VU) and *Agathosma bicornuta* (EN). It is not likely that the development would significantly impact any of these listed species as they are all known from outside of the site and there are currently no known populations from within the site. However, it is recommended that the development is subject to a preconstruction walk-through of the development footprint and if any listed species are found to be present in the affected areas, it is likely most can be avoided through turbine or road micro-siting and those that cannot can be translocated to safety if necesary.

Table 2. List of plant species of conservation concern that are known to occur in the wider area around the site and their potential to be present within the site based on their recorded distribution and habitat requirements.

Family	Genus	Species		Subsp.	Status	Comment
Asphodelaceae	Aloe	micracantha			NT	Restricted to Fynbos. Not likely to occur within the Wind Garden site.
Iridaceae	Gladiolus	huttonii			VU	Fynbos and sandy soils only. Not likely to occur within the Wind Garden site as the required habitat is not present.
Apocynaceae	Brachystelma	luteum			VU	Occurs in Grahamstown Grassland Thicket, Albany Valley Thicket habitat types. It is associated with rocky grassland and may occur in the south of the site.
Orchidaceae	Disa	lugens	var.	lugens	VU	Cape Peninsula to Somerset East and Cathcart. Not likely to occur within the Wind Garden site. Existing observations are from the grasslands near Makhanda (Grahamstown).
Ruscaceae	Eriospermum	bracteatum			VU	Occurs in the Makhanda (Grahamstown) district within the Grahamstown Grassland Thicket habitat type. Known from two locations and potentially threatened by harvesting for medicinal use, invasive alien plants and crop cultivation. The observation from near the site is along the R350 east of the site. Potentially present on the site.
Amaryllidaceae	Apodolirion	macowanii			VU	There is a population on the farm Slaaikraal outside Makhanda

				(Grahamstown). It is possibly more common than collections indicate, as the species is cryptic and easily overlooked. The known locations are east of the Wind Garden site, but it is possible that it may occur in the south of the site.
Ericaceae	Erica	glumiflora	VU	Wilderness to East London and extending inland around Makhanda (Grahamstown). Associated with Fynbos vegetation and would not occur within the site.
Hyacinthaceae	Ornithogalum	britteniae	VU	Known from one location on Table Farm near Makhanda (Grahamstown). Potentially threatened by trampling by livestock. The known location is outside of the Wind Garden site. Flat rocky areas in karroid scrub. Possibly present within the south of the site.
Aizoaceae	Corpuscularia	lehmannii	CR	Coega to Port Elizabeth. Not likely to occur within the Wind Garden site.
lsoetaceae	lsoetes	wormaldii	CR	The only known population occurs in a small wetland on a privately owned farm near Makhanda (Grahamstown). The observation is from Strowan Farm, well east of the site.
Rutaceae	Agathosma	gonaquensis	CR	Uitenhage to Port Elizabeth. Not likely to occur within the site.
Hyacinthaceae	Lachenalia	convallarioides	CR	Suurberg Quartzite Fynbos. South-facing rocky quartzite outcrops, 17-1800 m. Not likely to occur within the site.
Anacardiaceae	Searsia	albomarginata	CR	Known from fewer than 50 mature individuals from an EOO of 27 km ² . Albany, west of Makhanda (Grahamstown). Grassy fynbos in rocky, red sandstone soils. Not likely to occur within the site.
Rutaceae	Agathosma	bicornuta	EN	Saltaire Karroid Thicket, Grahamstown Grassland Thicket, Albany Bontveld. Transition between grassy fynbos (on Ecca quartz) and Nama Karoo (on Dwyka formation) on south-facing ridges. Potentially occurs in the north of the site within the areas of Kowie Thicket.

3.4 CUMULATIVE IMPACTS

Where other renewable energy developments occur within 30km of a site, a cumulative impact assessment is required. This includes a general assessment of cumulative impact as well as an assessment of different potential cumulative impact sources and an indication of the size or extent of the identified cumulative impact.

In terms of existing impacts in the area, there is currently only the existing Waainek Wind Energy Facility near Makhanda (Grahamstown) and then the various operational facilities north of the site near Cookhouse. In terms of planned projects, there is the Fronteer WEF adjacent to the Wind Garden site, which is currently also in process. The other large planned and authorised projects in the wider area are near Cookhouse and between Cookhouse and Riebeek East. Apart from some impact on Albany Broken Veld, these other developments are within different habitats and vegetation types to the Wind Garden site and as a result, cumulative impacts from these other developments do not contribute directly to the same habitats and plant communities as the Wind Garden site. Thus, in terms of cumulative impacts, it is really only the planned Fronteer Wind Energy Facility that would contribute directly to cumulative impact in the same area and habitats as the Wind Garden project. The footprint of each project is less than 80ha each, with the result that the total expected footprint in the area from wind energy development would be less than 150ha. This is not considered highly significant in context of the receiving environment which is still largely intact with all affected vegetation types being classified as Least Concern and each being still more than 80% intact.

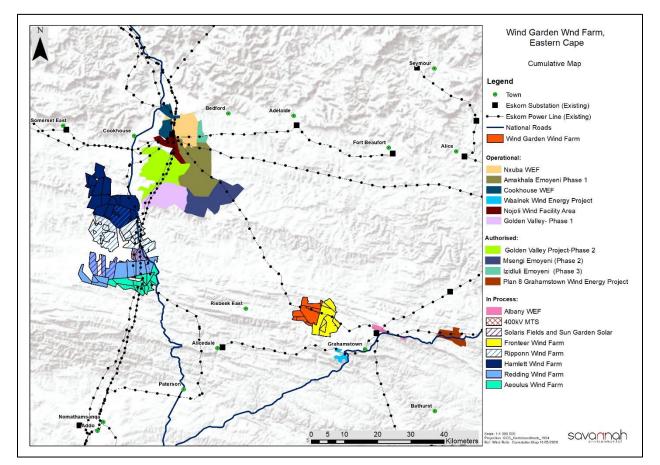


Figure 11. Map of other renewable energy projects known from the vicinity of the Wind Garden Wind Farm. The facilities to the north west of the site are considered to occur in a different environment to the

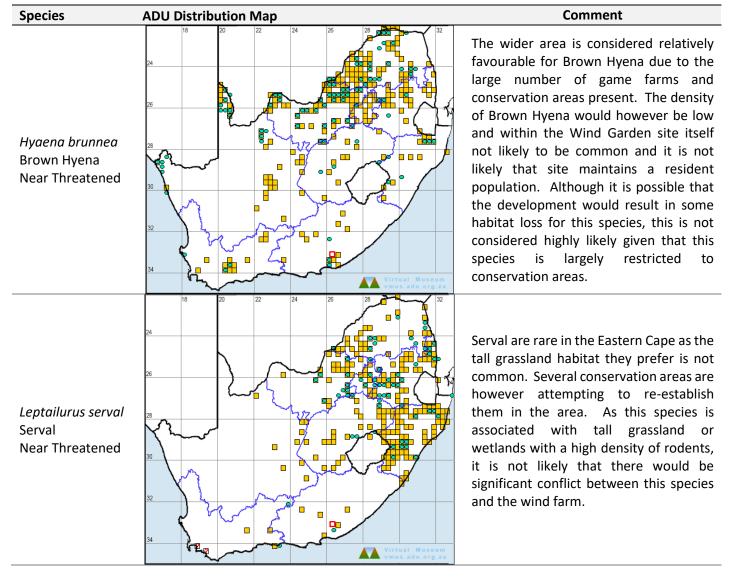
current site and as such do not contribute significantly to cumulative impact on the habitats affected by the Wind Garden and adjacent Frontier WEFs.

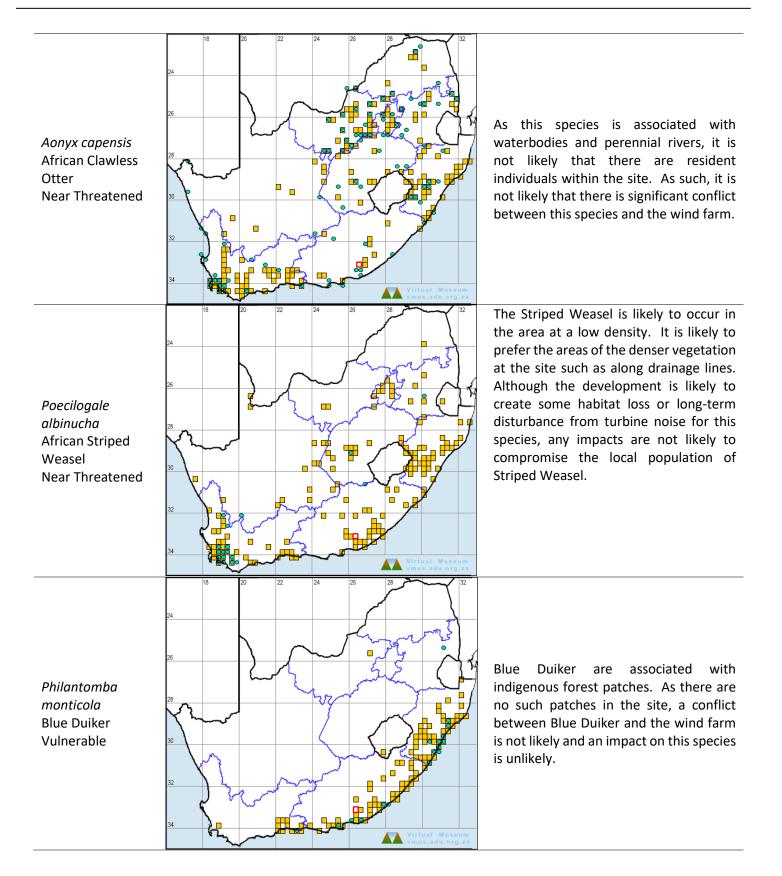
3.5 FAUNAL COMMUNITIES

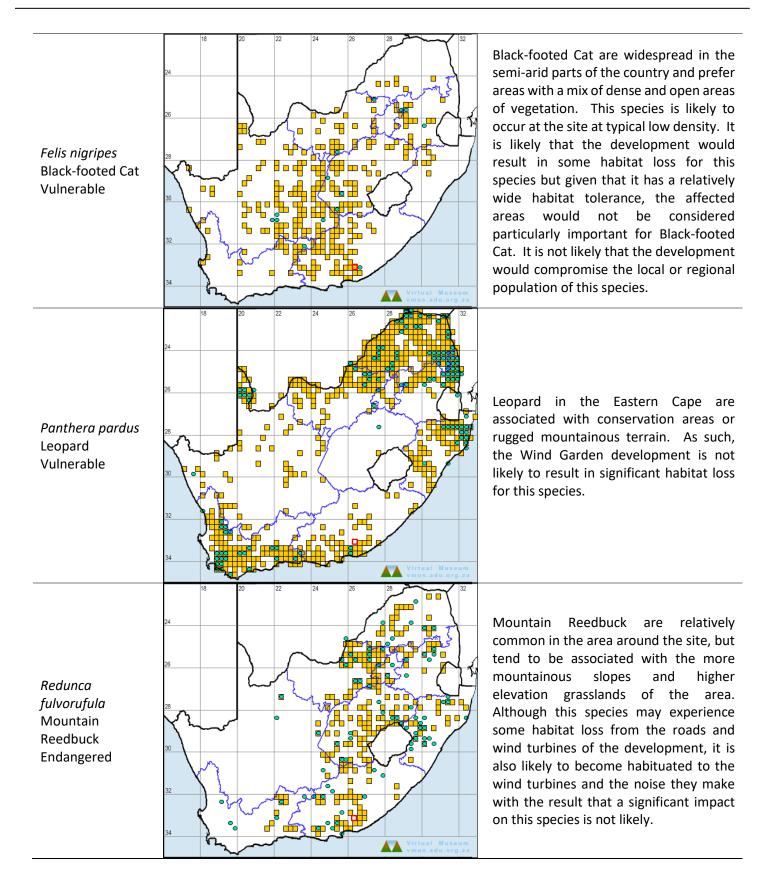
Mammals

As many as 50 different naturally-occurring mammal species have been recorded from the vicinity of the Wind Garden site (Appendix 2). Common species observed during the site visit include Steenbok, Common Duiker, Kudu, Cape Porcupine, South African Ground Squirrel, Springhare, Aardvark, Grey Mongoose, Yellow Mongoose, Cape Hare, Bat-eared Fox, Vervet Monkey, Chacma Baboon, Suricate, Caracal and Black-backed Jackal. There is also a lot of game farming in the area, with the result that there are also many introduced or farmed species present in the area, but as these populations are mostly maintained and managed by the landowners, they are not considered further here. Apart from the above common species, there are also several redlisted mammals which are confirmed present in the area or which may be present. These are detailed below in Table 2 and include Brown Hyena, Serval, African Clawless Otter, African Striped Weasel, Blue Duiker, Black-footed Cat, Leopard and Mountain Reedbuck. The majority of these species occur in the wider area at a low density and do not have well-established populations outside of conservation areas and larger game farms. Of greatest potential concern is likely to be the Mountain Reedbuck and Black-footed Cat which are the only two listed species likely to maintain free-ranging populations within the affected area within habitats that would potentially be affected by the development. However, both have large national and provincial distribution ranges and it is highly unlikely that the development would compromise the local or regional populations of these two species. The other listed species may be present in the wider area but are habitat specialists and are not likely to occur regularly within the affected areas of the wind farm. In general, the major long-term impacts of the development would be less than 80ha of habitat loss for the resident mammals and some disturbance associated with noise and human activity associated with turbine construction and operation.

Table 2. Red-listed mammals which potentially occur at the Wind Garden site with their distribution map in the country according to the ADU database and their likelihood of being impacted by the development.







Reptiles

Based on the ADU database, sixty reptile species have been recorded from the area around the Wind Garden site. This is a relatively high total, indicating that reptile diversity in the area is guite high and can be ascribed to the high diversity of habitats in the area, but also suggests that the area has been relatively well sampled. Common species observed during the site visit or on previous projects in the immediate area include Thin-tailed Legless Skink, Southern Rock Agama, Cape Girdled Lizard, Spotted Gecko, Leopard Tortoise, Rock Monitor and Puff Adder. The drainage lines with dense riparian vegetation and the rocky hills and especially those with large rocky outcrops are considered to represent the most important reptile habitat at the site. Although no listed species are known from the area, the Albany Sandveld Lizard Nucras taeniolata is a narrow endemic that was previously listed as Near Threatened but as of 2017 has been assessed as being of Least Concern. This species has a distribution range of 15453 km² and occurs in the Eastern Cape Province in the Algoa Bay region (Bates et al. 2014). Distribution extends from the Double Drift Game Reserve in the north, southwards through the Albany district to just north of Port Elizabeth, and westwards through Addo Elephant National Park to Groendal Wilderness Area and the Gamtoos Valley near Thornhill (Bates et al. 2014). According to the SANBI species account for this species, Nucras taeniolata is well represented in several existing protected areas and a number of mega-conservancy networks and park expansions are earmarked for the region in which it occurs (http://speciesstatus.sanbi.org/assessment/last-assessment/176/). The species is therefore likely to maintain a viable long-term presence in spite of habitat transformation, assuming that the protected areas are not impacted by anthropogenic activities.

In terms of the likely impacts of the development on reptiles, habitat loss is not likely to be highly significant as the direct footprint of the development is not likely to exceed 80 hectares and this would not be highly significant in context of the affected habitats and the reptile community present. In some situations, the loss of vegetation cover associated with roads and other cleared areas can generate significant impact on reptiles as they may be vulnerable to predation while crossing such cleared areas, but as the site is semi-arid, plant cover is variable and the majority of reptile species present are not likely to be particularly affected by the wind farm roads.



Figure 12. Reptiles observed at the site include, from top left, the Rock Monitor, Spotted Grass Snake (Skaapsteker) and Thin-tailed Legless Skink.

3.6 CRITICAL BIODIVERSITY AREAS & BROAD-SCALE PROCESSES

An extract of the 2019 Eastern Cape Biodiversity Plan for the study area is illustrated below (Figure 13). This biodiversity assessment identifies CBAs which represent biodiversity priority areas which should be maintained in a natural to near natural state. The CBA maps indicate the most efficient selection and classification of land portions requiring safeguarding in order to maintain ecosystem functioning and meet national biodiversity objectives. The majority of the site is classified as ESA, while there is a small extent of CBA 1 within the central part of the site and some CBA 2 in the south and west of the site. The areas classified as "other natural areas" are simply natural areas that do not fall into any of the other categories and are not required to meet any targets. The reasons layer associated with the CBA map indicates that the CBA 1 is based on the presence of two vegetation types (Albany Broken Veld and Kowie Thicket) as well as the presence of a listed reptile, which although not specified can be assumed to be the Albany Sandveld Lizard. Although this reptile was previously listed as Near Threatened, it has been down listed to Least Concern in the most recent assessment. The CBA 2 in the west of the site

is based on the presence of two vegetation types (Albany Broken Veld and Bhisho Thornveld), while the CBA 2 in the south of the site is due to the presence of the same two vegetation types as well as the presence of a listed plant species which isn't identified.

Based on the above information, the CBAs within the site are based largely on ecological processes such as transitions between vegetation types. The development of the wind farm would add to transformation in the area and increase fragmentation of the landscape to some degree. However, the total footprint is however low and very unlikely to compromise the overall ecological functioning of the affected CBAs and the landscape in general. Since, the CBAs are not based on the known presence of specific biodiversity features of high value, the wind farm is considered largely compatible with biodiversity maintenance in the area and as such, the potential impact on the affected CBAs and ESAs is considered acceptable. In addition, the 2016 NPAES does not include any focus areas near to the site and the closest expansion focus areas are around the Great Fish River Nature Reserve more than 20km to the northeast.

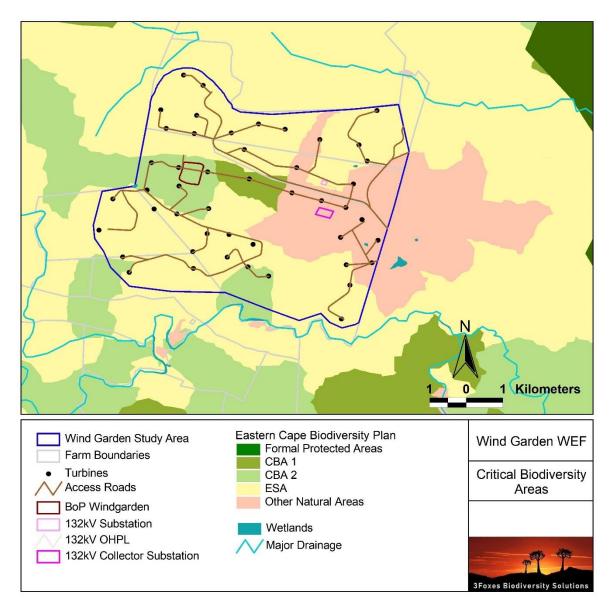


Figure 13. Extract of the Eastern Cape Biodiversity Plan for the study area, showing that the CBA 1 in the centre of the site and the CBA 2 areas in the west and south of the site.

Amphibians

Amphibian diversity within the Wind Garden site is likely to be relatively low. A total of 15 species are known from the area according to the ADU database and includes no species of conservation concern. Within the site, the ephemeral pans, farm dams and larger ephemeral drainage lines are the most important habitats for amphibians. Species observed in the area include Raucous Toad, Bubbling Kassinia, Common Platanna, Bronze Caco and Common River Frog. The amphibian community can be broadly divided into those species strongly associated with water bodies such as River Frogs and Platanna and those species which are able to range more freely

such as toads and Caco's which may breed in streams and ponds, but are more terrestrial in nature. As the development would avoid riparian habitats, the former group are not likely to be significantly affected by the development, while the latter group would likely experience some habitat loss and disturbance associated with the development. However, overall, impacts on amphibians are likely to be local in nature and it is not likely that the local population of any resident species would be compromised by the development.

4 WIND GARDEN SENSITIVITY ASSESSMENT

The sensitivity map for the study area is depicted below in Figure 14. The majority of the site consists of open grasslands and low shrublands considered to be of low sensitivity. The northern extent of the site where the density of woody species and thicket communities are, is of higher sensitivity and is considered to be broadly more sensitive than the southern part of the site. Features that have been classified as high sensitivity include the quartzite ridges that characterise the northern part of the site; steep slopes and ridges across the site and the high elevation plateaus and mountain peaks in the south of the site. Across the site, the drainage lines are considered to be of a very high sensitivity and should be avoided as much as possible. Under the layout provided for the assessment, there are no turbines within the very high sensitivity areas. Although there is a small footprint from the development access roads within the very high sensitivity areas, this is along an existing road and is considered acceptable.

Sensitivity	Acceptable Loss (%)	Site Extent (ha)	Acceptable Loss (Ha)	Development Footprint (Ha)	Actual Loss (%)
Low	10%	1562	156	54.5	3.49
Medium	5%	1325	66	29.0	2.19
High	2%	434	8.68	5.2	1.2
Very High/No- Go	<1%	90	0.9	0.04	0.044

Table 3. The extent of the development footprint within the different sensitivity categories of the site.

The extent of the development footprint within each of the sensitivity classes is indicated above in Table 3. The extent of the footprint within each class is well within the specified acceptable limits and as such, there are no fatal-flaws from a purely technical standpoint in terms of the sensitivity mapping. Although there is some footprint within the Very High sensitivity areas, this is along existing alignments and actual habitat loss in these areas would be very low. The acceptability of the development must also be considered overall in terms of general ecological and cumulative impacts. However, given the avoidance of sensitive features at the site under the layout and the relatively low total estimated footprint, these are also within acceptable limits and no high post-mitigation impacts are likely to occur as a result of the development.

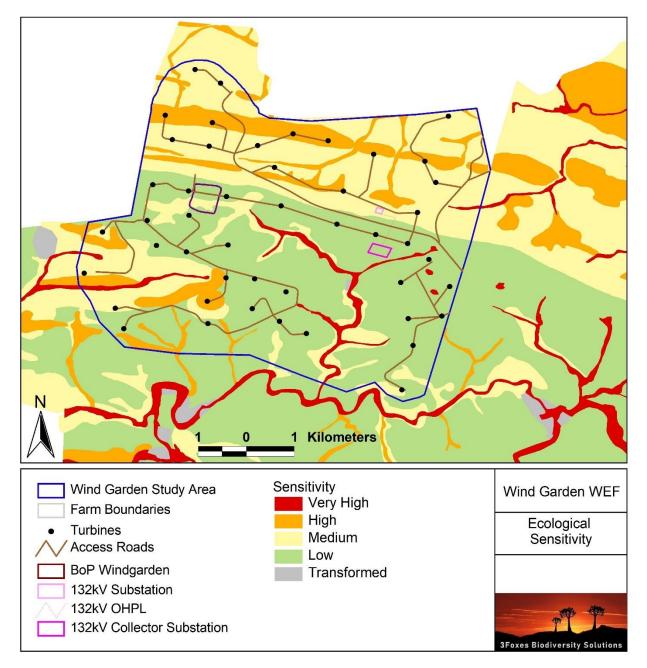


Figure 14. Ecological sensitivity map for the Wind Garden study area, showing the draft turbine layout for the Wind Garden Wind Farm development.

5 IMPACTS AND ISSUES IDENTIFICATION

The development of the Wind Garden Wind Farm, is likely to result in a variety of impacts, associated largely with the disturbance, loss and transformation of intact vegetation and faunal habitat to hard infrastructure such as turbine foundations and service areas, roads, operations buildings etc. The following impacts are identified as the major impacts that are likely to be associated with the development and which are assessed for the Wind Garden Wind Farm, for the preconstruction, construction and operation phases of the development.

5.1 IDENTIFICATION OF POTENTIAL IMPACTS

The likely impacts on the terrestrial ecology of the site resulting from the development of the Wind Garden Wind Farm are identified and discussed below with reference to the characteristics and features of the site. The major risk factors and contributing activities associated with the development are identified and briefly outlined and summarised below before the impacts are assessed

Impact 1. Impacts on vegetation and listed or protected plant species

The development would require vegetation clearing for turbines, roads and other hard infrastructure. Apart from the direct loss of vegetation within the development footprint, listed and protected species may also be impacted. These impacts would occur during the construction phase of the development, with additional vegetation impacts during operation likely to be relatively low. This impact is therefore assessed for the construction phase only.

Impact 2. Direct Faunal Impacts

Increased levels of noise, pollution, disturbance and human presence during construction will be detrimental to fauna. Sensitive and shy fauna are likely to move away from the area during the construction phase as a result of the noise and human activities present, while some slow-moving species would not be able to avoid the construction activities and might be killed if proper management and monitoring is not in place. Traffic at the site during all phases of the project would pose a risk of collisions with fauna. Slower types such as tortoises, snakes and certain mammals would be most susceptible and the impact would be largely concentrated to the construction phase when vehicle activity was high. Some mammals and reptiles would be vulnerable to illegal collection or poaching during the construction phase as a result of the large number of construction personnel that are likely to be present. During the operation phase, noise generated by the operation of the turbines is likely to negatively affect at least some fauna. Faunal impacts will therefore be assessed during the construction and operation phase of the facility.

Impact 3. Increased Erosion Risk

The large amount of disturbance created during construction would leave the site vulnerable to wind and water erosion. Soil disturbance associated with the development will render the impacted areas vulnerable to erosion and measures to limit erosion will need to be implemented. This impact is likely to manifest during construction and would persist into the operation phase and should therefore be assessed for both phases.

Impact 4. Alien Plant Invasion

The disturbance associated with the construction phase of the project will render the disturbed areas vulnerable to alien plant invasion. Some woody aliens are already present in the area and additional alien plant invasion following construction is highly likely and regular alien plant clearing activities would be required. Once the natural vegetation has returned to the disturbed areas, the site will be less vulnerable to alien plant invasion, however, the roadsides and turbine service areas are likely to remain foci of alien plant invasion for years. This impact would manifest during the operation phase, although some of the required measures to reduce this impact are required during construction.

Impact 5. Cumulative Impact 1. Impacts on CBAs and broad-scale ecological processes

The development will contribute to cumulative impacts on CBA's, habitat loss in the area and potentially the ability to meet future conservation targets. In addition, the presence of the wind turbines and daily operational activities at the site may deter certain species from the area, resulting in a loss in broad-scale landscape connectivity. This impact would persist for the life of the facility and is thus assessed for the operation phase of the wind farm.

6 ASSESSMENT OF IMPACTS

An assessment of the likely extent and significance of each impact identified above is made below for each phase of the development.

6.1 CONSTRUCTION PHASE

Without mitigationWith mitigationExtentLocal (2)Local (2)DurationLong-term (3)Long-term (3)MagnitudeModerate to high (7)Moderate (6)ProbabilityDefinite (5)Probable (3)	Nature: Vegetation clearing for access roads, turbines and their service areas and other infrastructure will impact on vegetation and protected plant species.			
DurationLong-term (3)Long-term (3)MagnitudeModerate to high (7)Moderate (6)		Without mitigation	With mitigation	
Magnitude Moderate to high (7) Moderate (6)	Extent	Local (2)	Local (2)	
	Duration	Long-term (3)	Long-term (3)	
ProbabilityDefinite (5)Probable (3)	Magnitude	Moderate to high (7)	Moderate (6)	
	Probability	Definite (5)	Probable (3)	

Impact 1. Impacts on vegetation and protected plant species

Significance	Medium (60)	33 (Medium)
Status (positive or negative)	Negative	Negative
Reversibility	This impact is not highly reversible as it would take a long time for any cleared areas to return to their former state and rehabilitation of arid environments is difficult.	
Irreplaceable loss of resources?	This impact is not highly reversible as it would take a long time for any cleared areas to return to their former state and rehabilitation of arid environments is very difficult.	
Can impacts be mitigated?	Yes	

Mitigation:

Mitigation measures to reduce residual risk or enhance opportunities:

- 1) There should be no turbines within the Very High Sensitivity areas (as has been achieved under the assessed layout).
- 2) The footprint within ephemeral drainage lines should be minimized as much as possible.
- 3) Pre-construction walk-though of the approved development footprint must be undertaken to ensure that sensitive habitats and species are avoided where possible.
- 4) Ensure that laydown and other temporary infrastructure is placed within low sensitivity areas, preferably previously transformed areas, if possible.
- 5) Minimise the development footprint as far as possible and rehabilitate disturbed areas that are not required for the operation phase of the development.
- 6) A large proportion of the impact of the development stems from the access roads and the number of roads should be reduced to the minimum possible and routes should also be adjusted to avoid areas of high sensitivity as far as possible. Crossings of drainage features is considered acceptable contingent on the input of the freshwater specialist in this regard.
- 7) Pre-construction environmental induction for all construction staff on site to ensure that basic environmental principles are adhered to. This includes topics such as no littering, appropriate handling of pollution and chemical spills, avoiding fire hazards, minimizing wildlife interactions, remaining within demarcated construction areas etc.
- B) Demarcate all areas to be cleared with construction tape or other appropriate and effective means.
 However, caution should be exercised to avoid using material that might entangle fauna.

Cumulative impacts:

The clearing would contribute to cumulative vegetation impacts in the area. The development footprint is however less than 70ha and given the intact nature of the surrounding area and the current low level of existing transformation impacts, the contribution of the Wind Garden Wind Farm to cumulative impact in the area is considered to be local in nature of a relatively low magnitude.

Residual Risks:

Since vegetation clearing is an inevitable consequence of the development, this component of the development impact cannot be entirely mitigated and some residual habitat loss equivalent to the footprint of the development will remain.

Impact 2. Impacts on fauna due to construction phase activities

Nature: Increased levels of noise, pollution, disturbance and human presence during construction will be detrimental to fauna. Sensitive and shy fauna are likely to move away from the area during the construction phase as a result of the noise and human activities present, while some slow-moving species would not be able to avoid the construction activities and might be killed if proper management and monitoring is not in place.

	Without mitigation	With mitigation
Extent	Local (2)	Local (2)
Duration	Short-term (2)	Short-term (2)
Magnitude	Moderate (6)	Moderate (5)
Probability	Highly Likely (4)	Probable (3)
Significance	Medium (40)	27 (Low)
Status (positive or negative)	Negative	Negative
Reversibility	Noise and disturbance are largely reversible but habitat loss due to transformation of intact habitat is not considered easily reversible.	
Irreplaceable loss of resources?	It is not likely that there would be significant irreplaceable loss of resources in terms of fauna.	
Can impacts be mitigated?	Yes	

Mitigation:

Mitigation measures to reduce residual risk or enhance opportunities:

- 1) Pre-construction walk-through of the facility to micro-site roads and turbines.
- 2) During construction any fauna directly threatened by the construction activities should be removed to a safe location by the ECO or other suitably qualified person.
- The illegal collection, hunting or harvesting of any plants or animals at the site should be strictly forbidden.
 Personnel should not be allowed to wander off of the construction site.
- 4) No fires should be allowed within the site as there is a risk of runaway veld fires.
- 5) No fuelwood collection should be allowed on-site.
- 6) If any parts of the site such as construction camps must be lit at night, this should be done with low-UV type lights (such as most LEDs) as far as practically possible, which do not attract insects and which should be directed downwards.
- 7) All hazardous materials should be stored in the appropriate manner to prevent contamination of the site. Any accidental chemical, fuel and oil spills that occur at the site should be cleaned up in the appropriate manner as related to the nature of the spill.
- 8) No unauthorized persons should be allowed onto the site and site access should be strictly controlled.
- 9) All construction vehicles should adhere to a low-speed limit (40km/h for cars and 30km/h for trucks) to avoid collisions with susceptible species such as snakes and tortoises and rabbits or hares. Speed limits should apply within the facility as well as on the public gravel access roads to the site.
- 10) All personnel should undergo environmental induction with regards to fauna and in particular awareness about not harming or collecting species such as snakes, tortoises and snakes which are often persecuted out of fear or superstition.

Cumulative impacts:

The clearing would contribute to cumulative habitat loss for fauna in the area, but this would be largely local in nature.

Residual Risks:

Noise and disturbance would be transient and largely reversible but habitat loss due to transformation of intact habitat would be permanent.

6.2 **OPERATION PHASE IMPACTS**

Impact 3. Impacts on fauna due to operation phase activities

Nature: Fauna will be negatively affected by the operation of the wind farm due to the human disturbance, the presence of vehicles on the site and possibly by noise generated by the wind turbines as well.

	Without mitigation	With mitigation
Extent	Local (2)	Local (2)
Duration	Long-term (3)	Long-term (3)
Magnitude	Medium Low (4)	Low (3)
Probability	Highly Likely (4)	Probable (3)
Significance	Medium (36)	24 (Low)
Status (positive or negative)	Negative	Negative
Reversibility	Noise and disturbance are generally reversible impacts that would occur on an more or less persistent basis during the life of the wind farm, but cease thereafter.	
Irreplaceable loss of resources?	It is not likely that there would be significant irreplaceable loss of resources in terms of fauna.	
Can impacts be mitigated?	Yes	

Mitigation:

- 1) Management of the site should take place within the context of an Open Space Management Plan.
- 2) No unauthorized persons should be allowed onto the site.
- 3) Any potentially dangerous fauna such as snakes or fauna threatened by the maintenance and operational activities should be removed to a safe location.
- 4) The collection, hunting or harvesting of any plants or animals at the site should be strictly forbidden by anyone except landowners or other individuals with the appropriate permits and permissions where required.
- 5) If any parts of the site need to be lit at night for security purposes, this should be done with downwarddirected low-UV type lights (such as most LEDs) as far as possible, which do not attract insects.
- 6) All hazardous materials should be stored in the appropriate manner to prevent contamination of the site. Any accidental chemical, fuel and oil spills that occur at the site should be cleaned up in the appropriate manner as related to the nature of the spill.

- 7) All vehicles accessing the site should adhere to a low-speed limit (40km/h max) to avoid collisions with susceptible species such as snakes and tortoises.
- 8) If parts of the facility such as the substation are to be fenced, then no electrified strands should be placed within 30cm of the ground as some species such as tortoises are susceptible to electrocution from electric fences as they do not move away when electrocuted but rather adopt defensive behavior and are killed by repeated shocks. Alternatively, the electrified strands should be placed on the inside of the fence and not the outside.

Cumulative impacts:

The habitat loss resulting from hard infrastructure would contribute to cumulative habitat loss for fauna in the area, but this would be largely local in nature.

Residual Risks:

Noise and disturbance are not avoidable during the operation of the wind farm with the result that some residual disturbance, expressed as habitat degradation for affected fauna will occur during operation of the facility.

Impact 4. Increased Erosion Risk

Nature: Following construction, the site will be highly vulnerable to soil erosion due to the disturbance created and likely low natural revegetation of disturbed areas.

	Without mitigation	With mitigation
Extent	Local (2)	Local (1)
Duration	Long-term (4)	Medium-term (4)
Magnitude	Moderate (5)	Low (2)
Probability	Probable (3)	Improbable (2)
Significance	Medium (33)	14 (Low)
Status (positive or negative)	Negative	Negative
Reversibility	Reversibility would be high for mild erosion, but would become increasingly low with increasing severity of erosion.	
Irreplaceable loss of resources?	Large amounts of erosion would result in some irreplaceable loss of topsoil and ecosystem productivity, but with mitigation there would be no significant loss of resources.	
	no significant loss of resources.	

- 1) Erosion management at the site should take place according to the Erosion Management Plan and Rehabilitation Plan.
- 2) All roads and other hardened surfaces should have runoff control features which redirect water flow and dissipate any energy in the water which may pose an erosion risk.

- Regular monitoring for erosion after construction to ensure that no erosion problems have developed as result of the disturbance must be undertaken, as per the Erosion Management and Rehabilitation Plans for the project.
- 4) All erosion problems observed must be rectified as soon as possible, using the appropriate erosion control structures and revegetation techniques.
- 5) All cleared areas must be revegetated with indigenous perennial shrubs and succulents from the local area. These can be cut when dry and placed on the cleared areas if natural recovery is slow.

Cumulative impacts:

Erosion would contribute to cumulative ecosystem degradation in the area, but with mitigation, this impact can be avoided.

Residual Risks:

Some low-level erosion due to wind and water impacts is likely to occur despite erosion control measures. With the effective implementation of the recommended mitigation, the magnitude of this residual impact can however be reduced to a low level.

Impact 5. Alien plant invasion risk

Nature: Following construction, the site will be highly vulnerable to alien plant invasion due to disturbance and the increased runoff created by the hard infrastructure. Drainage lines and other wetter areas are likely to be particularly vulnerable.

	Without mitigation	With mitigation
Extent	Local (2)	Local (1)
Duration	Long-term (4)	Medium-term (3)
Magnitude	Moderate (4)	Low (2)
Probability	Probable (3)	Improbable (2)
Significance	Medium (30)	12 (Low)
Status (positive or negative)	Negative	Negative
Reversibility	Reversibility would be high for mild infestation, but would become increasingly low with extensive invasion.	
Irreplaceable loss of resources?	It is not likely that there would be significant irreplaceable loss of resources if this impact is managed.	
Can impacts be mitigated?	Yes	

Mitigation:

- 1) Wherever excavation is necessary, topsoil should be set aside and replaced after construction to encourage natural regeneration of the local indigenous species.
- 2) Due to the disturbance at the site as well as the increased runoff generated by the hard infrastructure, alien plant species are likely to be a long-term problem at the site and a long-term control plan will need

to be implemented. Problem plant species are already present in the area and are likely to increase rapidly if not controlled.

- 3) Regular monitoring for alien plants within the development footprint as well as adjacent areas which receive runoff from the facility must be undertaken as these are also likely to be prone to invasion problems.
- Regular alien clearing should be conducted using the best-practice methods for the species concerned.
 The use of herbicides should be avoided as far as possible.

Cumulative impacts:

Alien invasion would contribute to cumulative ecosystem degradation in the area, but with mitigation, this impact can be avoided.

Residual Risks:

Although some alien plant invasion is likely to occur at the site, with mitigation, there would be minimal residual impact.

Impact 6. Impact on CBAs and broad-scale ecological processes

Nature: Transformation and presence of the facility will contribute to cumulative habitat loss within the affected CBA 1, CBA 2 and wider ESA and may compromise the overall ecological functioning of the CBAs and their long-term biodiversity value.

	Without mitigation	With mitigation
Extent	Local (2)	Local (2)
Duration	Long-term (4)	Long-term (4)
Magnitude	Moderate (5)	Moderate (4)
Probability	Highly Likely (4)	Likely (3)
Significance	Medium (44)	Low (30)
Status (positive or negative)	Negative	Negative
Reversibility	Moderate	Moderate
Irreplaceable loss of resources?	No	No
Can impacts be mitigated?	Yes	
Mitigation		

Mitigation:

- 1) Minimise the development footprint within the high sensitivity areas.
- 2) There should be an integrated management plan for the development area during operation, which is beneficial to fauna and flora.
- All disturbed areas that are not used such as excess road widths, should be rehabilitated with locally occurring shrubs and grasses after construction to reduce the overall footprint of the development.

4) Noise and disturbance on the site should be kept to a minimum during operation and maintenance activities.

Residual Impacts:

Habitat loss within the CBAs and ESAs cannot be fully mitigated and the noise and disturbance generated by the turbines during operation cannot be avoided with the result that some residual disturbance, expressed as habitat degradation for affected fauna will occur during operation of the facility within the CBAs.

6.3 DECOMMISSIONING PHASE IMPACTS

	Without mitigation With mitigation	
Extent	Local (2)	Local (2)
Duration	Short-term (2)	Short-term (2)
Magnitude	Moderate (5)	Low (2)
Probability	Highly probable (4) Probable (3)	
Significance	Medium (36) 18 (Low)	
Status (positive or negative)	Negative	Negative
Reversibility	Noise and disturbance would be of relatively short duration and are considered reversible.	
Irreplaceable loss of resources?	It is not likely that there would be significant irreplaceable loss of resources in terms of fauna.	
Can impacts be mitigated?	Yes	

Impact 7. Impacts on fauna due to decommissioning phase activities

Mitigation:

Mitigation measures to reduce residual risk or enhance opportunities:

1) Any potentially dangerous fauna such as snakes or fauna threatened by the decommissioning activities should be removed to a safe location prior to the commencement of decommissioning activities.

2) All hazardous materials should be stored in the appropriate manner to prevent contamination of the site. Any accidental chemical, fuel and oil spills that occur at the site should be cleaned up in the appropriate manner as related to the nature of the spill.

- 3) All vehicles accessing the site should adhere to a low speed limit (40km/h max) to avoid collisions with susceptible species such as snakes and tortoises.
- 4) No excavated holes or trenches should be left open for extended periods as fauna may fall in and become trapped.
- 5) All above-ground infrastructure should be removed from the site. Below-ground infrastructure such as cabling can be left in place if it does not pose a risk, as removal of such cables may generate additional disturbance and impact, however, this should be in accordance with the facilities' decommissioning and recycling plan, and as per the agreements with the landowners concerned.

Cumulative impacts:

There would be transient contribution to cumulative disturbance impacts, but this would cease after decommissioning.

Residual Risks:

Noise and disturbance during decommissioning would be unavoidable, but would be transient and ultimately the site would be restored to a near-natural state.

Impact 8. Increased Erosion Risk due to Decommissioning

	Without mitigation	Without mitigation With mitigation		
Extent	Local (2)	Local (1)		
Duration	Long-term (4)	Medium-term (3)		
Magnitude	Moderate (5)	Minor (2)		
Probability	Probable (3) Improbable (2)			
Significance	Medium (33) Low (12)			
Status (positive or negative)	Negative	Negative		
Reversibility	Reversibility would be high for mild erosion, but would become increasingly low with increasing severity of erosion.			
Irreplaceable loss of resources?	It is not likely that there would be significant irreplaceable loss of resources if this impact is managed.			
Can impacts be mitigated?	Yes			

- 1) Any roads that will not be rehabilitated should have runoff control features which redirect water flow and dissipate any energy in the water which may pose an erosion risk.
- 2) There should be regular monitoring for erosion for at least 5 years after decommissioning by the applicant to ensure that no erosion problems develop as a result of the disturbance, and if they do, to immediately implement erosion control measures.
- 3) All erosion problems observed should be rectified as soon as possible, using the appropriate erosion control structures and revegetation techniques.

4) All disturbed and cleared areas should be revegetated with indigenous perennial shrubs and grasses from the local area.

Cumulative impacts:

Erosion would contribute to cumulative ecosystem degradation in the area, but with mitigation, this impact can be avoided.

Residual Risks:

Some low-level erosion due to wind and water impacts are likely to occur following decommissioning despite erosion control measures. With the effective implementation of the recommended mitigation, the magnitude of this residual impact can however be reduced to a low level.

Impact 9. Alien plant invasion risk following decommissioning

Nature: Following decommissioning, the site will be highly vulnerable to alien plant invasion due to the large amount of disturbance generated by decommissioning. Disturbed areas, drainage lines and other wetter areas are likely to be particularly vulnerable.

	Without mitigation	With mitigation
Extent	Local (1)	Local (1)
Duration	Long-term (4)	Long-term (4)
Magnitude	Moderate (4)	Low (2)
Probability	Probable (3)	Improbable (2)
Significance	Low (27)	Low (14)
Status (positive or negative)	Negative	Negative
Reversibility	Reversibility would be high for mild infestation, but would become increasingly low with extensive invasion.	
Irreplaceable loss of resources?	It is not likely that there would be significant irreplaceable loss of resources if this impact is managed.	
Can impacts be mitigated?	Yes	

Mitigation:

- 1) Wherever excavation is necessary, topsoil should be set aside and replaced after construction to encourage natural regeneration of the local indigenous species.
- 2) Due to the disturbance at the site as well as the increased runoff generated by the hard infrastructure, alien plant species are likely to be a long-term problem at the site and a long-term control plan will need to be implemented. Problem plant species are already present in the area and are likely to increase rapidly if not controlled.
- 3) Regular monitoring for alien plants within the development footprint as well as adjacent areas which receive runoff from the facility must be undertaken as these are also likely to be prone to invasion problems.

Regular alien clearing should be conducted using the best-practice methods for the species concerned.
 The use of herbicides should be avoided as far as possible.

Cumulative impacts:

Alien invasion would contribute to cumulative ecosystem degradation in the area, but with mitigation, this impact can be avoided.

Residual Risks:

Although some alien plant invasion is likely to occur at the site, with mitigation, there would be minimal residual impact.

6.4 CUMULATIVE IMPACTS

Impact 10. Cumulative ecolo	gical impacts due to wind energy	development in the area.
impact for camalative coole	great impacte date to imita energy	

Nature:				
Wind energy development in the wider area around the site will generate cumulative impacts on habitat				
loss and fragmentation for fauna a	oss and fragmentation for fauna and flora.			
	Overall impact of the proposed project considered in isolation	<i>Cumulative impact of the project and other projects in the area</i>		
Extent	Local (1)	Local (2)		
Duration	Long-term (4)	Long-term (4)		
Magnitude	Low (3)	Moderate (4)		
Probability	Probable (3)	Probable (3)		
Significance	Low (24)	Medium (30)		
Status (positive or negative)	Negative	Negative		
Reversibility	Moderate	Low		
Irreplaceable loss of resources?	No	Yes		
Can impacts be mitigated?	Yes	Yes		

Mitigation:

- 1) Minimise habitat loss and degradation within high-value faunal habitats such as drainage lines.
- 2) Promote sustainable land use practices in the area and especially on wind farm properties to improve the quality of the habitat for fauna and flora.
- 3) Ensure that alien species of flora as well as fauna are managed to ensure that they do not have a broadly negative impact.

Residual Impacts:

The wind farm developments in the area will generate some residual impact through noise, disturbance and habitat loss. There is however currently only one operational wind farm in the area and the additional contribution of the current project to residual impact would be relatively low.

7 CONCLUSION & RECOMMENDATIONS

The Wind Garden Wind Farm site falls largely within the Albany Broken Veld and Bhisho Thornveld vegetation types, with some Kowie Thicket in the north of the site. The field assessment revealed that while the mapping of these vegetation types in the VegMap is broadly representative, they tend to interdigitate far more than mapped and a fine-scale vegetation map which corrects these errors was produced to inform the current study.

In terms of fauna, there are several listed mammals which occur in the area and which would potentially be impacted by the development. This includes the Brown Hyena, Serval, African Clawless Otter, African Striped Weasel, Blue Duiker, Black-footed Cat, Leopard and Mountain Reedbuck. Of greatest potential concern are the Mountain Reedbuck and Black-footed Cat which are the only two listed mammals which are likely to maintain free-ranging populations within the affected area within habitats that would potentially be affected by the development. Both have large national and provincial distribution ranges and it is highly unlikely that the development would compromise the local or regional populations of these two species. There are no listed amphibians or reptiles which are known to occur in the vicinity of the site. Although there are a variety of listed plant species that occur in the wider area around the Wind Garden Wind Farm site, few of these would occur within the site itself due to the limited range of habitats present within the site. There are however a few listed plant species including Brachystelma luteum (VU), Eriospermum bracteatum (VU), Apodolirion macowanii (VU), Ornithogalum britteniae (VU) and Agathosma bicornuta (EN) that may occur within the site. It is not likely that the development would significantly impact these listed species as they are all known from outside of the site and there are currently no known populations from within the site itself. However, it is recommended that the development is subject to a pre-construction walk-through of the development footprint and if any listed species are found to be present within the affected areas, it is likely these can be avoided through turbine or road micro-siting.

In terms of CBAs, there is a single turbine within a CBA 1 and seven turbines within CBA 2 areas, with the majority of the remainder of the site being an ESA. The CBAs within the site are based largely on broad-scale ecological patterns and processes such as transitions between vegetation types. The development of the wind farm would add to transformation in the area and increase fragmentation of the landscape to some degree. However, the total footprint is however low (<80ha) and very unlikely to compromise the overall ecological functioning of the affected CBAs and the receiving landscape in general. Since, the CBAs are not based on the known presence of specific biodiversity features of high value, the wind farm is considered largely compatible with biodiversity maintenance in the area and as such, the potential impact on the affected CBAs and ESAs is considered acceptable.

In terms of cumulative impacts, it is only the planned Fronteer Wind Farm that would contribute directly to cumulative impact in the same area and habitats as the Wind Garden Wind Farm project. The footprint of each project is less than 80ha each, with the result that the total expected footprint in the area from wind energy development would be less than 160ha. This is not considered highly significant in context of the receiving environment which is still largely intact with all affected vegetation types being classified as Least Concern and each being still more than 80% intact. As such, the contribution of the Wind Garden Wind Farm site to cumulative impact on the area is considered acceptable.

Impact Statement

There are no impacts associated with the Wind Garden Wind Farm that cannot be mitigated to an acceptable level and as such, the assessed layout is considered acceptable. With the application of relatively simple mitigation and avoidance measures, the impact of the Wind Garden Wind Farm on the local environment can be reduced to an acceptable magnitude. The contribution of the Wind Garden Wind Farm development to cumulative impact in the area would be low and is considered acceptable. Overall, there are no specific long-term impacts likely to be associated with the development of the Wind Garden Wind Farm that cannot be reduced to a low significance. As such, there are no fatal flaws associated with the development and no terrestrial ecological considerations that should prevent it from proceeding.

8 REFERENCES

Alexander, G. & Marais, J. 2007. *A Guide to the Reptiles of Southern Africa*. Struik Nature, Cape Town.

Branch W.R. 1998. *Field guide to snakes and other reptiles of southern Africa*. Struik, Cape Town.

Bates, M.F., Branch, W.R., Bauer, A.M., Burger, M., Marais, J., Alexander, G.J. & de Villiers, M. S. 2013. Atlas and Red List of the Reptiles of South Africa, Lesotho and Swaziland. Strelitzia 32. SANBI, Pretoria.

Department of Environmental Affairs and Tourism, 2007. National Environmental Management: Biodiversity Act, 2004 (Act 10 of 2004): Publication of lists of Critically Endangered, Endangered, Vulnerable and Protected Species. Government Gazette, Republic of South Africa.

Du Preez, L. & Carruthers, V. 2009. *A Complete Guide to the Frogs of Southern Africa*. Struik Nature., Cape Town.

Ennen, J. R., Lovich, J. E., Meyer, K. P., Bjurlin, C., & Arundel, T. R. (2012). Nesting ecology of a population of Gopherus agassizii at a utility-scale wind energy facility in southern California. Copeia, 2012(2), 222-228.

Lovich, J. E., Ennen, J. R., Madrak, S., Meyer, K., Loughran, C., Bjurlin, C. U. R. T. I. S., ... & Groenendaal, G. M. (2011). Effects of wind energy production on growth, demography and survivorship of a desert tortoise (Gopherus agassizii) population in southern California with comparisons to natural populations. Herpetological Conservation and Biology, 6(2), 161-174.

Minter LR, Burger M, Harrison JA, Braack HH, Bishop PJ & Kloepfer D (eds). 2004. *Atlas and Red Data book of the frogs of South Africa, Lesotho and Swaziland*. SI/MAB Series no. 9. Smithsonian Institution, Washington, D.C.

Mucina L. & Rutherford M.C. (eds) 2006. *The Vegetation of South Africa, Lesotho and Swaziland*. Strelitzia 19. South African National Biodiversity Institute, Pretoria.

Nel, J.L., Murray, K.M., Maherry, A.M., Petersen, C.P., Roux, D.J., Driver, A., Hill, L., Van Deventer, H., Funke, N., Swartz, E.R., Smith-Adao, L.B., Mbona, N., Downsborough, L. and Nienaber, S. (2011). Technical Report for the National Freshwater Ecosystem Priority Areas project. WRC Report No. K5/1801.

Skinner, J.D. & Chimimba, C.T. 2005. The mammals of the Southern African Subregion. Cambridge University Press, Cambridge.

9 ANNEX 1. LIST OF PLANT SCC

Plant species of conservation concern known from the vicinity of the Wind Garden study site, based on the SANBI POSA database. Conservation status is from the South African Red Data List of Plants 2021.

Family	Genus	Species		Subspecies	Status
Asphodelaceae	Aloe	micracantha			NT
Iridaceae	Gladiolus	huttonii			VU
Apocynaceae	Brachystelma	luteum			VU
Orchidaceae	Disa	lugens	var.	lugens	VU
Ruscaceae	Eriospermum	bracteatum			VU
Amaryllidaceae	Apodolirion	macowanii			VU
Ericaceae	Erica	glumiflora			VU
Hyacinthaceae	Ornithogalum	britteniae			VU
Aizoaceae	Corpuscularia	lehmannii			CR
Isoetaceae	Isoetes	wormaldii			CR
Rutaceae	Agathosma	gonaquensis			CR
Hyacinthaceae	Lachenalia	convallarioides			CR
Anacardiaceae	Searsia	albomarginata			CR
Rutaceae	Agathosma	bicornuta			EN

10 ANNEX 2. LIST OF MAMMALS

List of mammals which are likely to occur in the broad vicinity of the Wind Garden study area. Conservation status is from SANBI/EWT 2016 mammal species assessment.

Scientific Name	Common Name	Status	Records
Cryptomys hottentotus	Southern African Mole-rat	Least Concern (2016)	1
Georychus capensis	Cape Mole-rat	Least Concern (2016)	1
Antidorcas marsupialis	Springbok	Least Concern (2016)	4
Connochaetes gnou	Black Wildebeest	Least Concern (2016)	2
Oryx gazella	Gemsbok	Least Concern (2016)	1
Philantomba monticola	Blue Duiker	Vulnerable (2016)	1
Raphicerus melanotis	Cape Grysbok	Least Concern (2016)	13
Redunca arundinum	Southern Reedbuck	Least Concern (2016)	1
Redunca fulvorufula	Mountain Reedbuck	Least Concern	22
Sylvicapra grimmia	Bush Duiker	Least Concern (2016)	41
Syncerus caffer	African Buffalo	Least Concern (2008)	26
Taurotragus oryx	Common Eland	Least Concern (2016)	23
Tragelaphus scriptus	Bushbuck	Least Concern	92
Tragelaphus strepsiceros	Greater Kudu	Least Concern (2016)	28
Canis mesomelas	Black-backed Jackal	Least Concern (2016)	1
Otocyon megalotis	Bat-eared Fox	Least Concern (2016)	1
Vulpes chama	Cape Fox	Least Concern (2016)	2
Chlorocebus pygerythrus	Vervet Monkey	Least Concern (2016)	10
Papio ursinus	Chacma Baboon	Least Concern (2016)	3
Amblysomus hottentotus	Hottentot Golden Mole	Least Concern (2016)	8
Equus zebra zebra	Cape Mountain Zebra	Least Concern (2016)	2
Acinonyx jubatus	Cheetah	Vulnerable (2016)	4
Caracal caracal	Caracal	Least Concern (2016)	2
Felis nigripes	Black-footed Cat	Vulnerable (2016)	10
Leptailurus serval	Serval	Near Threatened (2016)	1
Panthera pardus	Leopard	Vulnerable (2016)	3
Graphiurus murinus	Forest African Dormouse	Least Concern	2
Graphiurus ocularis	Spectacled African Dormouse	Least Concern	1
Hyaena brunnea	Brown Hyena	Near Threatened (2015)	7
Proteles cristata	Aardwolf	Least Concern (2016)	3
Hystrix africaeaustralis	Cape Porcupine	Least Concern	1
Lepus saxatilis	Scrub Hare	Least Concern	5
Pronolagus rupestris	Smith's Red Rock Hare	Least Concern (2016)	1
Aethomys namaquensis	Namaqua Rock Mouse	Least Concern	1
Mastomys natalensis	Natal Mastomys	Least Concern (2016)	1
Otomys irroratus	Southern African Vlei Rat (Fynbos type)	Least Concern (2016)	4
Otomys saundersiae	Saunders' Vlei Rat	Least Concern	1
, Rhabdomys pumilio	Xeric Four-striped Grass Rat	Least Concern (2016)	2

Aonyx capensis	African Clawless Otter	Near Threatened (2016)	1
			-
lctonyx striatus	Striped Polecat	Least Concern (2016)	2
Mellivora capensis	Honey Badger	Least Concern (2016)	9
Poecilogale albinucha	African Striped Weasel	Near Threatened (2016)	3
Orycteropus afer	Aardvark	Least Concern (2016)	1
Procavia capensis	Cape Rock Hyrax	Least Concern (2016)	1
Crocidura flavescens	Greater Red Musk Shrew	Least Concern (2016)	22
Myosorex varius	Forest Shrew	Least Concern (2016)	1
Suncus infinitesimus	Least Dwarf Shrew	Least Concern (2016)	8
Phacochoerus africanus	Common Warthog	Least Concern (2016)	43
Potamochoerus larvatus	Bush-pig	Least Concern (2016)	1
Genetta genetta	Common Genet	Least Concern (2016)	1

11 ANNEX 3. LIST OF REPTILES

List of reptiles which are likely to occur in the broad vicinity of the Wind Garden site, based on records from the SARCA database, conservation status is from Bates et al. 2014.

Scientific Name	Common name	Status	Records
Agama aculeata aculeata	Common Ground Agama	Least Concern (SARCA 2014)	1
Agama atra	Southern Rock Agama	Least Concern (SARCA 2014)	24
Bradypodion ventrale	Eastern Cape Dwarf Chameleon	Least Concern (SARCA 2014)	18
Crotaphopeltis hotamboeia	Red-lipped Snake	Least Concern (SARCA 2014)	11
Dasypeltis inornata	Southern Brown Egg-eater	Least Concern (SARCA 2014)	4
Dasypeltis scabra	Rhombic Egg-eater	Least Concern (SARCA 2014)	8
Dispholidus typus typus	Boomslang	Least Concern (SARCA 2014)	17
Philothamnus occidentalis	Western Natal Green Snake	Least Concern (SARCA 2014)	11
Philothamnus semivariegatus	Spotted Bush Snake	Least Concern (SARCA 2014)	6
Chamaesaura anguina anguina	Cape Grass Lizard	Least Concern (SARCA 2014)	5
Cordylus cordylus	Cape Girdled Lizard	Least Concern (SARCA 2014)	34
Pseudocordylus microlepidotus fasciatus	Karoo Crag Lizard	Least Concern (SARCA 2014)	5
Hemachatus haemachatus	Rinkhals	Least Concern (SARCA 2014)	6
Naja nivea	Cape Cobra	Least Concern (SARCA 2014)	8
Chondrodactylus bibronii	Bibron's Gecko	Least Concern (SARCA 2014)	3
Goggia essexi	Essex's Pygmy Gecko	Least Concern (SARCA 2014)	15
Lygodactylus capensis	Common Dwarf Gecko	Least Concern (SARCA 2014)	1
Pachydactylus maculatus	Spotted Gecko	Least Concern (SARCA 2014)	22
Pachydactylus mariquensis	Marico Gecko	Least Concern (SARCA 2014)	4
Gerrhosaurus flavigularis	Yellow-throated Plated Lizard	Least Concern (SARCA 2014)	6
Nucras lalandii	Delalande's Sandveld Lizard	Least Concern (SARCA 2014)	2
Nucras taeniolata	Albany Sandveld Lizard	Near Threatened (SARCA 2014)	7
Pedioplanis burchelli	Burchell's Sand Lizard	Least Concern (SARCA 2014)	5
Pedioplanis lineoocellata pulchella	Common Sand Lizard	Least Concern (SARCA 2014)	9
Tropidosaura montana rangeri	Ranger's Mountain Lizard		7
Aparallactus capensis	Black-headed Centipede- eater	Least Concern (SARCA 2014)	7
Boaedon capensis	Brown House Snake	Least Concern (SARCA 2014)	15
Duberria lutrix lutrix	South African Slug-eater	Least Concern (SARCA 2014)	12
Homoroselaps lacteus	Spotted Harlequin Snake	Least Concern (SARCA 2014)	15
Lamprophis aurora	Aurora House Snake	Least Concern (SARCA 2014)	2
Lamprophis fuscus	Yellow-bellied House Snake	Least Concern (SARCA 2014)	7

	Lycodonomorphus inornatus	Olive House Snake	Least Concern (SARCA 2014)	6
	Lycodonomorphus laevissimus	Dusky-bellied Water Snake	Least Concern (SARCA 2014)	10
	Lycodonomorphus rufulus	Brown Water Snake	Least Concern (SARCA 2014)	14
	Lycophidion capense capense	Cape Wolf Snake	Least Concern (SARCA 2014)	7
	Prosymna sundevallii	Sundevall's Shovel-snout	Least Concern (SARCA 2014)	4
	Psammophis crucifer	Cross-marked Grass Snake	Least Concern (SARCA 2014)	11
	Psammophis notostictus	Karoo Sand Snake	Least Concern (SARCA 2014)	7
	Psammophylax rhombeatus	Spotted Grass Snake	Least Concern (SARCA 2014)	23
	Pseudaspis cana	Mole Snake	Least Concern (SARCA 2014)	1
	Leptotyphlops nigricans	Black Thread Snake	Least Concern (SARCA 2014)	8
	Pelomedusa galeata	South African Marsh Terrapin	Not evaluated	7
	Acontias gracilicauda	Thin-tailed Legless Skink	Least Concern (SARCA 2014)	8
	Acontias meleagris	Cape Legless Skink	Least Concern (SARCA 2014)	4
	Acontias orientalis	Eastern Legless Skink	Least Concern (SARCA 2014)	18
	Scelotes caffer	Cape Dwarf Burrowing Skink	Least Concern (SARCA 2014)	11
	Trachylepis capensis	Cape Skink	Least Concern (SARCA 2014)	8
	Trachylepis homalocephala	Red-sided Skink	Least Concern (SARCA 2014)	5
	Trachylepis varia sensu stricto	Common Variable Skink		9
	Trachylepis variegata	Variegated Skink	Least Concern (SARCA 2014)	2
	Chersina angulata	Angulate Tortoise	Least Concern (SARCA 2014)	11
	Homopus areolatus	Parrot-beaked Tortoise	Least Concern (SARCA 2014)	12
	Psammobates tentorius tentorius	Karoo Tent Tortoise		12
	Stigmochelys pardalis	Leopard Tortoise	Least Concern (SARCA 2014)	9
	Afrotyphlops bibronii	Bibron's Blind Snake	Least Concern (SARCA 2014)	5
	Rhinotyphlops lalandei	Delalande's Beaked Blind Snake	Least Concern (SARCA 2014)	8
	Varanus albigularis albigularis	Rock Monitor	Least Concern (SARCA 2014)	9
	Varanus niloticus	Water Monitor	Least Concern (SARCA 2014)	6
	Bitis arietans arietans	Puff Adder	Least Concern (SARCA 2014)	31
	Causus rhombeatus	Rhombic Night Adder	Least Concern (SARCA 2014)	14
1				

12 ANNEX 4. LIST OF AMPHIBIANS

List of amphibians which are likely to occur in in the broad vicinity of the Wind Garden site. Conservation status is from the Minter et al. 2004 or more recent 2017 SANBI assessments.

Scientific Name	Common Name	Status	Records
Breviceps adspersus	Bushveld Rain Frog	Least Concern	4
Sclerophrys capensis	Raucous Toad	Least Concern	21
Sclerophrys pardalis	Eastern Leopard Toad	Least Concern	5
Vandijkophrynus gariepensis gariepensis	Karoo Toad (subsp. gariepensis)	Least Concern	6
Hyperolius marmoratus	Painted Reed Frog	Least Concern	15
Kassina senegalensis	Bubbling Kassina	Least Concern	18
Semnodactylus wealii	Rattling Frog	Least Concern	12
Phrynobatrachus natalensis	Snoring Puddle Frog	Least Concern	1
Xenopus laevis	Common Platanna	Least Concern	5
Amietia delalandii	Delalande's River Frog	Least Concern (2017)	13
Amietia poyntoni	Poynton's River Frog	Least Concern (2017)	1
Cacosternum boettgeri	Common Caco	Least Concern (2013)	21
Cacosternum nanum	Bronze Caco	Least Concern (2013)	13
Strongylopus fasciatus	Striped Stream Frog	Least Concern	8
Tomopterna tandyi	Tandy's Sand Frog	Least Concern	2