REPORT ON THE TERRESTRIAL ECOLOGY (FLORA AND FAUNA)

Basic Assessment report for the proposed development of the 325 MW Kudusberg Wind Energy Facility located west of the R354 Between Matjiesfontein and Sutherland in the Northern and Western Cape



Report prepared for: CSIR – Environmental Management Services P O Box 17001 Congella, Durban, 4013 South Africa Report prepared by: Ekotrust cc (CK90/05465/23) 7 St George Street, Lionviham Somerset West 7130 South Africa

OCTOBER 2018

CONTENTS

EXECUTIVE SUMMARY	i
SPECIALISTS DECLARATION	iv
TERMS OF REFERENCE	v
LIMITATIONS, ASSUMPTIONS & UNCERTAINTIES	vi
ACRONYMS	vii
ABBREVIATIONS	vii
GLOSSARY	viii
LIST OF FIGURES	ix
LIST OF TABLES	xi
COMPLIANCE WITH APPENDIX 6	xii
1. INTRODUCTION	1
2. APPROACH AND METHODS	4
3. REGULATORY FRAMEWORK	8
4. ENVIRONMENTAL DESCRIPTION	12
5. VEGETATION	24
6. FLORA	36
7. FAUNA	44
8. ECOLOGICAL SENSITIVITY ANALYSIS	46
9. KEY ISSUES AND POTENTIAL IMPACTS	51
10. ASSESSMENT OF SIGNIFICANCE OF ENVIRONMENTAL IMPACTS AND IDENTIFICA	TION OF
MANAGEMENT ACTIONS	54
11. IMPACT ASSESSMENT SUMMARY	71
12. CONCLUSIONS	77
13. INPUT INTO THE ENVIRONMENTAL MANAGEMENT PROGRAMME	79
14. ADDENDUM: REVISED LAYOUT PLAN	82
ACKNOWLEDGEMENTS	84
REFERENCES AND BIBILIOGRAPHY	85
APPENDIX A: PLANT SPECIES CHECKLIST	90

APPENDIX B: ANIMAL SPECIES CHECKLISTS	102
APPENDIX C: DIFFERENTIAL TABLE OF VEGETATION	117
APPENDIX D: TERRAIN OF SOME OF THE SUBSTATIONS AND CONSTRUCTION SITES	121
APPENDIX E: ACCESS ROAD TO KUDUSBERG SITE FROM THE NORTH	123
APPENDIX F: SPECIALISTS CV AND EXPERTISE	129

EXECUTIVE SUMMARY

The proposed Kudusberg Wind Energy Facility (WEF) is located southwest of Sutherland, and lies partly in the Northern Cape and partly in the Western Cape. The area falls within the Cape Winelands and Namaqua District Municipalities. The total area covered by the study site is approximately 30 000 ha, when considering the extent of affected cadastral units. The Kudusberg Wind Farm (Pty) Ltd proposes to develop a 325 megawatt (MW) WEF, consisting of a maximum of 56 turbines. The proposed facility is located within the Komsberg Renewable Energy Development Zone (REDZ 2), one of the eight REDZ formally gazetted in South Africa for development of solar and wind energy generation facilities.

The core area of the development site occupies some 19 300 ha and is located between 32° 47' 18.0" S and 32° 56' 02" S latitude; 20° 11' 24" E and 20° 24' 56" E longitude and occurs in the 3220 CC and 3220 CD topocadastral quarter degree grids. It occupies the slopes and broad ridges of mountain ranges bordering the southern Tanqua Karoo as well as the southern and southeastern slopes of the Klein-Roggeveldberge and Komsberg below the Roggeveld section of the Great Escarpment, facing the Moordenaars Karoo. Geologically, the region is almost entirely covered by greenish-grey mudstone and subordinate sandstone. The altitude ranges from 800 m along the Gatsrivier in the west of the site to 1367 m on Oliviersberg. The region is drained by seven rivers, mostly in a westerly and northerly direction. Annual rainfall in the region is approximately 250 mm and falls mainly from March to August. Winter temperatures are generally low and frost is a common occurrence.

The aim of this study, as part of a Basic Assessment, was to assess the terrestrial ecology of the study area with reference to fauna and flora and to evaluate the impact of the proposed development on the biodiversity. The study commenced as a desktop study, followed by field-based surveys from 17 to 20 July 2018 and again from 5 to 13 September 2018. During the first site visit, field surveys consisted of sampling the different vegetation types (habitats) on site based on a stratification of satellite images including a brief survey of fauna in the area. The vegetation was classified and a vegetation map produced. Checklists of fauna and flora present as well as potentially present on site were compiled, including listing of rare, threatened and/or protected species. The sensitivity of the area and the possible impacts of the development on the biodiversity of the area were assessed. The second site visit focused on searching for Species of Conservation Concern within the footprint of the development to improve micro-siting of the infrastructure.

According to Mucina and Rutherford (2006) the Koedoesberge-Moordenaars Karoo (SKv 6) and the Central Mountain Shale Renosterveld (FRs 5) cover the study site. The vegetation occurs at the transition between the Fynbos Biome and the Succulent Karoo Biome and elements of both biomes are therefore represented. Van der Merwe *et al.* (2008a, 2008b) described six vegetation units for the study area. The current brief vegetation survey classified the study area into six physiognomic-floristic habitat types, (1) cliffs; (2) the mountain crests, upper plateaux and upper slopes; (3) the midslopes and mid-plateaux; (4) footslopes and lower plateaux; (5) plains; and (6) drainage lines (mountain streams and rivers in the valleys).

The study area has been very poorly collected botanically. In the two quarter degree grids in which the study area falls (3220 CC and 3220 DD) only 131 plant taxa are listed in the SANBI database. The list based on the four quarter degree grids 3220 CA; 3220 CB; 3220 CC and 3220 CD amounts to 255 plant taxa. However, with the inclusion of plant taxa from two major botanical studies in the region and the current site survey, a total of 792 taxa could be present in the study area. Twenty-seven of these 792 plant species are classified as threatened according the IUCN Red List Categories. Two of the species are classified as Critically Endangered; five as Endangered; and twenty-one as Vulnerable. The threatened species are dominated by geophytic species (50% of all threatened species listed for the study area), in particular of the family Iridaceae. According to the lists of

protected flora in the Northern Cape, 354 of the 792 species were classified as either Schedule 1 (Specially Protected Species) or Schedule 2 (Protected Species). In total 223 species qualified as protected in the Western Cape province. Twenty-two of the species potentially on site (Appendix A) qualify as CITES Appendix II species. Although the study area does not fall in the Hantam – Roggeveld Centre of Endemism, 8% of the species recorded on site are listed as endemic or near-endemic to the Centre. There are no nationally protected tree species on site.

Fifty-seven mammal species occur/could potentially occur on the site. Among the listed mammal species only three have a threatened status.

- The riverine rabbit, *Bunolagus monticularis*, is listed as Critically Endangered, however there is a low likelihood of it being affected by the development, since the habitat of the riverine rabbit is in the dense riparian vegetation, on alluvial soils, along seasonal rivers and the development is primarily on the crests of the mountains.
- The leopard Panthera pardus (Vulnerable) is known to occur in the area, and
- The black-footed cat *Felis nigripes* (Vulnerable) has a high likelihood of occurrence.

For the 3220 grid, 50 reptile species are listed that could possibly occur at the study site. None of the reptiles have a threatened status. Six frog species, none of them threatened, could potentially occur in the study area. Lists for butterflies (77 species), lacewings (25 species) and dragonflies (12 species) are provided. None of these groups contain any threatened species although *Lepidochrysops bacchus* (butterfly) is classified as Schedule 2 in the Western Cape. Six scorpion species could potentially occur on site.

The study area is not located in a Protected Area, although a small section in the southeast falls marginally within a zone earmarked for the National Protected Areas Expansion Strategy (NPAES). **Two turbines lie in this area earmarked for NPAES.** Small sections of the study area are classified as **Critical Biodiversity Areas** (CBAs) in the Western Cape (2017 version) and this does **affect the position of six turbines**. A seventh turbine falls partially into a CBA. Most of the development in the Western Cape lies in Other Natural Areas (ONAs), with some Ecological Support Areas (ESAs) being impacted. In the Northern Cape, parts of the development fall in ESAs and the rest in ONAs. It should be noted that the mapping of CBAs, ESAs and ONAs for the Western Cape has changed markedly since 2010. According to the previous mapping almost the entire WEF development in the Western Cape would have been located in a CBA, which is no longer the case.

The ecological sensitivity of the Komsberg REDZ was evaluated in the Strategic Environmental Asssessment (SEA) on renewable energy, based on a large number of environmental parameters. The resultant sensitivity map showed that almost the entire study area had a High sensitivity, with the Oliviersberg and all water courses with a Very High sensitivity. Four turbines at Oliviersberg are located in the Very High sensitivity zone of the SEA (CSIR, 2015). It should however, be noted that the 2010 Western Cape CBA mapping was used for the scoring of the area in the SEA and not the revised CBA delineation of 2017. In the current assessment, the locations of the four turbines on Oliviersberg were no longer classified as 'Very High', but was reduced to 'Moderate'. One turbine was slightly moved to avoid the trigonometric beacon.

The sensitivity map compiled in the current study (considering a number of biodiversity and ecological parameters) scored the mountain crest habitat, that will be affected most severely by the development, as moderate. Considering the current sensitivity map of the plant associations the improved micro-siting of eight turbines or their crane pads is called for (1, 3, 31, 35, 37, 42, 22 and 36). In the revised layout provided on 15 October 2018 these turbines/associated crane pads were all repositioned to avoid the Very High sensitivity features.

A full assessment of the direct, and indirect impacts during the construction, operational and decommissioning phases of the development is provided. The construction phase will have the largest impact on the environment. Overall, the roads, loss of vegetation and resulting erosion will have the highest associated impacts. Faunal behaviour will be affected by a loss of habitat, altered physical conditions of the habitat, increased human presence, increased noise and light levels, and habitat dissection.

Mitigation measures and their monitoring are described for each impact.

The main recommendations arising from this report are briefly summarized below:

- The layout (provided in July 2018) would cause the irreversible/largely irreversible loss of approximately 126 ha of natural vegetation within the direct footprint of the development. In spite of the total loss of the vegetation within the 126 ha footprint, large portions of the crest and midslope habitats still remain unaffected to ensure that ecological patterns or processes continue without being adversely affected.
- The development falls in an area that is partly contained in a CBA. A CBA should be kept in a natural or near-natural state, with no further loss of habitat or land-use change permitted. Only low-impact, biodiversity-sensitive land-use is considered appropriate. Ideally, development of CBAs should be avoided and if this cannot be done then the mitigation hierarchy should be applied. If the impact cannot be avoided or reduced to a residual low significance level a biodiversity offset needs to be considered as a last resort.
- The current layout lies predominantly in a **moderate** sensitivity zone (see Sensitivity analysis in Chapter 8).
- After mitigation measures have been applied, most of the impacts had a low or very low score.
- The preferred option for the construction camp is option 2. Option 3 was found to be flawed by the heritage specialists and option 1 was in a visual very high sensitivity zone and furthermore contained a rocky sheet.
- The preferred option for the substation is option 3, followed by option 1 (option 2 was withdrawn).
- The preferred northern access route is the western one (Alternative 1), which could follow an existing track and is also shorter than the eastern route (Alternative 2). None of the Alternatives were considered flawed.

SPECIALIST DECLARATION

We, Noel van Rooyen and Gretel van Rooyen, as the appointed independent specialists, in terms of the 2014 EIA Regulations, hereby declare that we:

- act as independent specialists in this application;
- perform the work relating to the application in an objective manner, even if this results in views and findings that are not favourable to the applicant;
- regard the information contained in this report, as it relates to our specialist input/study, to be true and correct;
- do not have and will not have any financial interest in the undertaking of the activity, other than remuneration for work performed in terms of the NEMA, the Environmental Impact Assessment Regulations 2014, and amendments 2017, and any specific environmental management act;
- declare that there are no circumstances that may compromise our objectivity in performing such work;
- have expertise in conducting the specialist report relevant to this application, including knowledge of the Act, Regulations and any guidelines that have relevance to the proposed activity;
- will comply with the Act, Regulations and all other applicable legislation;
- have no, and will not engage in, conflicting interests in the undertaking of the activity;
- have no vested interest in the proposed activity proceeding;
- undertake to disclose to the applicant and the competent authority all material information in our
 possession that reasonably has or may have the potential of influencing any decision to be taken with
 respect to the application by the competent authority; or the objectivity of any report, plan or document
 to be prepared by us for submission to the competent authority; and
- realise that a false declaration is an offence in terms of regulation 48 and is punishable in terms of section 24F of the Act.

Indemnity and conditions relating to this report:

The observations, findings, recommendations and conclusions provided in the current report are based on the compilers' best scientific and professional knowledge and other available information. If new information should become available Ekotrust cc reserves the right to modify aspects of the report. This report (hard copy and/or electronic) must not be amended or extended without the prior written consent of the author. Furthermore, any recommendations, statements or conclusions drawn from or based on this report must make reference to the report. If these recommendations, statements or conclusions form part of a main report relating to the current investigation, this report must be included in its entirety (as an Appendix).

Although Ekotrust cc has exercised due care in preparing this report, it accepts no liability, and by receiving this document, the client indemnifies Ekotrust cc against all actions, claims, demands, losses, liabilities, costs, damages and expenses arising from or in connection with services rendered, and by the use of the information contained in this document.

Mukooyan

Signature of specialists:

Name of specialist:

Dr N van Rooyen

Date:

18 October 2018

M. W. van Kooyen

Prof. MW van Rooyen

18 October 2018

TERMS OF REFERENCE AS PROVIDED BY CSIR

- Describe the terrestrial ecological features of the project area, with focus on features that are potentially impacted by the proposed project. The description should include the major habitat forms within the study site, giving due consideration to terrestrial ecology (flora and fauna), Species of Conservation Concern (SCC) or Protected Species. It is important to note that parts of the Kudusberg WEF site fall a Critical Biodiversity Area (CBA) (2017 CBA datasets) with minor sections considered focus areas in the National Protected Areas Expansion Strategy (NPAES, 2016);
- Consider seasonal changes and long-term trends, such as due to climate change;
- List all Species of Conservation Concern or Protected Species that occur or could potentially occur on site;
- Map the sensitive ecological features within the proposed project area, showing any "no-go" areas (i.e. "very high" sensitivity). Specify set-backs or buffers, and provide reasons for these recommendations.
- Map the extent of disturbance and transformation of the site;
- Identify and assess the potential impacts of the project on the terrestrial environment and provide mitigation measures to include in the environmental management plan; and
- The assessment should be based on existing information, national and provincial databases, SANBI mapping, mapping in the Wind and Solar SEA (CSIR, 2015), professional experience and field work conducted.

LIMITATIONS, ASSUMPTIONS AND UNCERTAINTIES

The following assumptions, limitations or uncertainties are listed regarding the ecological assessment of the Kudusberg site:

- Two site visits were conducted: the first from 17 to 20 July 2018 and the second from 5 to 13 September 2018. The timing of these site visits coincided quite well with the flowering time of most of the SCC (see section 6. Flora).
- The area has been poorly collected and the list of plant species that could potentially occur on site was therefore taken from a far broader area than the study site.
- The terrain is fairly inaccessible with few roads to the crests where most of the development is planned.
- Rare and threatened plant and animal species are usually not easily spotted and can easily be missed.
- The site layout was presented as Google .kml images but the proposed roads were not finalised at the time of the site visits.
- It should be borne in mind that the sensitivity map provided in the SEA (CSIR, 2015) was based on an earlier version of the mapping of CBAs in the Western Cape. The SEA sensitivity map is therefore noted, but the sensitivity map produced in this study is used as benchmark.
- Cumulative impacts are assessed by adding expected impacts from this proposed development to existing and proposed developments with similar impacts in a 50 km radius of the site. The existing and proposed developments that were taken into consideration for cumulative impacts include:
 - Brandvalley WEF;
 - o Esizayo WEF
 - Gunstfontein WEF NC;
 - Hidden Valley WEF NC;
 - Karreebosch Wind Farm NC & WC;
 - Konstabel Renewable Energy;
 - Maralla East;
 - Maralla West;
 - Perdekraal Renewable Energy Western Cape;
 - Rietkloof WEF;
 - Rietrug WEF NC;
 - Roggeveld WEF WC & NC;
 - Rondekop WEF
 - Sutherland Wind Farm NC & WC;
 - o Suurplaat WEF NC & WC; and
 - Witberg WEF WC.

ACRONYMS

AIS	Alien and Invasive species
BA	Basic Assessment
BAR	Basic Assessment Report
СВА	Critical Biodiversity Area
CBD	Convention on Biodiversity
CITES	Convention on the International Trade in Endangered Species of Wild Fauna and Flora
CSIR	Council for Scientific and Industrial Research
DAFF	Department of Agriculture, Forestry and Fisheries
DEA	Department of Environmental Affairs
DEA&DP	Department of Environmental Affairs and Development Planning
DWS	Department of Water and Sanitation
EA	Environmental Authorisation
EAP	Environmental Assessment Practitioner
ECO	Environmental Control Officer
EIA	Environmental Impact Assessment
EIAR	Environmental Impact Assessment Report
EMPr	Environmental Management Plan Report
ESA	Ecological Support Area
IUCN	International Union for the Conservation of Nature
I&APs	Interested and Affected Parties
GIS	Geographical Information System
NC	Northern Cape province
NEMA	National Environmental Management Act
NEM:BA	National Environmental Management: Biodiversity Act
NCNCA	Northern Cape Nature Conservation Act
NPAES	National Protected Area Expansion Strategy
ONA	Other Natural Areas
PA	Protected Area
REDZ	Renewable Energy Development Zone
SEA	Strategic Environmental Assessment
SANBI	South African National Biodiversity Institute
ToPS	Threatened and Protected Species
ToR	Terms of Reference
WC	Western Cape province
WCNECO	Western Cape Nature and Environmental Conservation Ordinance
WEF	Wind Energy Facility

ABBREVIATIONS

%	Percentage
MW	Megawatt
kV	Kilovolt
V	Volt
cm	centimetres
m	metres
km	kilometres
kg	kilogram

GLOSSARY

	Definitions
Alternative	A possible course of action, in place of another, that would meet the same purpose and need (of the proposal). Alternatives can refer to any of the following but are not limited to: alternative sites for development, alternative projects for a particular site, alternative site layouts, alternative designs, alternative processes and alternative materials.
Category 1a Listed Invasive Species	Species listed by notice in terms of section 70(1)(a) of the act, as a species that must be combatted or eradicated. These species are contained in Notice 3 of the AIS list, which is referred to as the National List of Invasive Species. Landowners are obliged to take immediate steps to control Category 1a species.
Category 1b Listed Invasive Species	Species listed by notice in terms of section 70(1)(a) of the act, as species that must be controlled or 'contained'. These species are contained in Notice 3 of the AIS list, which is referred to as the National List of Invasive Species. However, where an Invasive Species Management Programme has been developed for a Category 1b species, then landowners are obliged to "control" the species in accordance with the requirements of that programme.
Category 2 Listed Invasive Species	Species which require a permit to carry out a restricted activity e.g. cultivation within an area specified in the Notice or an area specified in the permit, as the case may be. Category 2 includes plant species that have economic, recreational, aesthetic or other valued properties, notwithstanding their invasiveness. It is important to note that a Category 2 species that falls outside the demarcated area specified in the permit, becomes a Category 1b invasive species. Permit-holders must take all the necessary steps to prevent the escape and spread of the species.
Category 3 Listed Invasive Species	A species listed by notice in terms of section 70(1)(a) of the act, as species which are subject to exemptions in terms of section 71(3) and prohibitions in terms of section 71A of the act, as specified in the notice. Category 3 species are less-transforming invasive species which are regulated by activity. The principal focus with these species is to ensure that they are not introduced, sold or transported. However, Category 3 plant species are automatically Category 1b species within riparian and wetland areas.
Exempted Alien Species	An alien species that is not regulated in terms of this statutory framework - as defined in Notice 2 of the AIS List.
Prohibited Alien Species	An alien species listed by notice by the Minister, in respect of which a permit may not be issued as contemplated in section 67(1) of the act. These species are contained in Notice 4 of the AIS List, which is referred to as the List of Prohibited Alien Species.
Mitigate	The implementation of practical measures to reduce adverse impacts or enhance beneficial impacts of an action.
"No-Go" option	The "no-go" development alternative option assumes the site remains in its current state, i.e. there is no construction of a WEF and associated infrastructure in the proposed project area.
Wind measuring mast	A mast installed prior to wind farm development to monitor wind speed and direction.

LIST OF FIGURES

Figure 1: Figure 2:	Layout of the proposed 325 MW Kudusberg Wind Energy Facility project with access roads Schematic representation of the relationship between the various IUCN Red List Categories	6
Figure 3. Figure 4.	Site location of the proposed Kudusberg WEF Topocadastral map indicating the approximate location of the core Kudusberg WEF site (site	
Figure 5.	outlined in red). Satellite image indicating the approximate location of the core Kudusberg WEF site (site outlined in red)	
Figure 6.	in red) Slope categories in the vicinity of the Kudusberg WEF (site outlined in red) (daffarcgis.nda.agric.za)	
Figure 7.	Catchments in the Kudusberg region (site outlined in red) (daffarcgis.nda.agric.za)	
Figure 8.	Climate diagram for Sutherland. Months on x-axis are from July to June. When the rainfall curve	
U	is below the temperature curve it indicates a dry period	16
Figure 9.	Climate diagram for Touws River. Months on x-axis are from July to June. When the rainfall curve	
	is below the temperature curve it indicates a dry period	16
Figure 10.	Geology of the Kudusberg WEF region (site outlined in red).	19
Figure 11.	Land Types in the vicinity of the Kudusberg WEF (site outlined in red)	20
Figure 12	a. Critical Biodiversity Areas (dark green), Ecological Support Areas (beige) and Other Natural	
	Areas identified (yellow) in the study area (Northern Cape) (biodiversityadvisor.sanbi.org)	21
	b. Critical Biodiversity Areas (dark green), Ecological Support Areas (beige) and Other Natural	
	Areas (white) identified in the study area (Western Cape) according to the CBA mapping in 2010	
	(biodiversityadvisor.sanbi.org; Kirkwood et al., 2010).	21
	c. Critical Biodiversity Areas (green), Ecological Support Areas (light blue) and Other Natural	
	Areas (lime green) identified in the study area (Western Cape) according to the CBA mapping in	
	2017 (biodiversityadvisor.sanbi.org; Pool-Stanvliet et al., 2017).	22
Figure 13:	Simplified Absolute Sensitivity map for Kudusberg WEF as scored in the Strategic Environmental	
	Assessment (Skowno et al., 2015). Development infrastructure in yellow and roads in red	23
Figure 14.	Areas earmarked for the National Protected Area Expansion Strategy in the vicinity of the	
	Kudusberg WEF (site outlined in red)	23
Figure 15.	Vegetation types in the vicinity of the Kudusberg WEF (indicated in red) (Mucina and Rutherford, 2006)	24
Figure 16.	Vegetation map of the Kudusberg WEF region (Van der Merwe <i>et al.</i> , 2008a, 2008b) (site outlined in red)	26
Figure 17.	Vegetation map of the Kudusberg WEF	28
Figure 18.	Typical landscape of the Kudusberg WEF in the Koedoesberg – Oliviersberg region	28
Figure 19	a. An example of the cliffs along the midslopes of the mountains (Association 1)	29
	b. Association 1: The typical habitat along the cliffs in the region	30
Figure 20	a. Association 2: Dwarf shrubs on the mountain crests dominated by leaf-succulents of the	
	Mesembryanthemaceae, e.g. Ruschia divaricata and Leipoldtia schultzei and various Pteronia	
	spp	30
	b. Association 2: Typical dwarf shrub vegetation of the mountain crests and plateaux with	
	Ruschia spinosa, Euryops lateriflorus and Dicerothamnus rhinocerotis some of the prominent	
	species	31
Figure 21.	Association 3: Rocky midslopes with dwarf shrubs dominating the landscape. Euryops multifidus,	
	Eriocephalus decussatus and Ruschia spinosa are some of the prominent species.	32
Figure 22	a. Association 4: Gentle footslopes with Leipoldtia schultzei, Felicia filifolia and Chrysocoma	
	ciliata the prominent species.	32
	b. Association 4: Euphorbia mauritanica and Pelargonium magenteum characterise the lower	
	north-facing slopes of the mountains	33
Figure 23.	Northern plains dominated by the dwarf shrub Pteronia pallens.	33
Figure 24.	a. Some tree cover occurs along the rivers in the valleys with Searsia lancea, Vachellia karroo and	
	Searsia undulata the prominent species	34
	b. Trees and shrubs are less prominent along the rocky drainage lines higher up the mountain	
	slopes	34

Figure 25.	Sensitivity map of the Kudusberg WEF.	
Figure 25.	Sensitivity map of the Kudusberg WEF.	

LIST OF TABLES

Table 1:	Maximum rainfall (mm) in 24 hours, highest maximum and lowest monthly minimum rainfall at Sutherland: 32° 23' S; 20° 40' E; 1459 m (Weather Bureau 1998)	17
Table 2:	Maximum rainfall (mm) in 24 hours, highest maximum and lowest monthly minimum rainfall at Touws River: 33° 23' S; 20° 02' E; 771 m (Weather Bureau 1998)	
Table 3:	Temperature data (°C) for Sutherland: 32° 23' S; 20° 40' E; 1459 m (Weather Bureau 1998)	17
Table 4:	Temperature data (°C) for Touws River: 33° 23' S; 20° 02' E; 771 m (Weather Bureau 1998	17
Table 5:	Mean days with thunder, hail and fog per month; cloud cover at 14:00 and percentage relative air humidity at 08:00 and 14:00 at Sutherland: 32° 23′ S; 20° 40′ E; 1459 m (Weather Bureau	
	1988, 1998)	18
Table 6:	Mean days with thunder, hail and fog per month; cloud cover at 14:00 and percentage relative air humidity at 08:00 and 14:00 at Touws River: 33° 23′ S; 20° 02′ E; 771 m (Weather Bureau	
	1998)	18
Table 7:	List of Critically Endangered, Endangered and Vulnerable species which could possibly occur in the study area (distribution according to Red List of Threatened Plants redlist.sanbi.org; accessed	
	9 August 2018)	37
Table 8:	Sensitivity of the plant associations	49
Table 9.	Impact assessment summary table for the Construction Phase	72
Table 10.	Impact assessment summary table for the Operational Phase	74
Table 11.	Impact assessment summary table for the Decommissioning Phase	75
Table 12.	Cumulative impact assessment summary table	76

COMPLIANCE WITH APPENDIX 6 OF THE 2014 EIA REGULATIONS AND AMENDMENTS

Require	ments of Appendix 6 – GN R326 EIA Regulations of 7 April 2017	Addressed in the Specialist Report
L. (1) A s a)	specialist report prepared in terms of these Regulations must contain- details of-	See Appendix F with CVs
	 the specialist/s who prepared the report; and the expertise of the specialist/s to compile a specialist report including a <i>curriculum vitae</i>/s; 	
b)	a declaration that the specialists are independent in a form as may be specified by the competent authority;	See Specialist Declaration (p. iv)
c)	an indication of the scope of, and the purpose for which, the report was prepared;	Terms of Reference; 2 Introduction
	(A) an indication of the quality and age of base data used for the specialist report;	 Approach and methods Limitations, Assumptions uncertainties
	(B) a description of existing impacts on the site, cumulative impacts of the proposed development and levels of acceptable change;	9. Key issues & potential impacts;10. Assessment of impacts11. Impact assessment summary
d)	the duration, date and season of the site investigation and the relevance of the season to the outcome of the assessment;	 Approach and methods Flora
e)	a description of the methodology adopted in preparing the report or carrying out the specialised process inclusive of equipment and modelling used;	2. Approach and methods
f)	details of an assessment of the specific identified sensitivity of the site related to the proposed activity or activities and its associated structures and infrastructure, inclusive of a site plan identifying site alternatives;	8. Ecological Sensitivity Analysis
g)	an identification of any areas to be avoided, including buffers;	8. Sensitivity map
h)	a map superimposing the activity including the associated structures and infrastructure on the environmental sensitivities of the site including areas to be avoided, including buffers;	8. Sensitivity map
i)	a description of any assumptions made and any uncertainties or gaps in knowledge;	Assumptions, limitations & uncertainties
j)	a description of the findings and potential implications of such findings on the impact of the proposed activity, including identified alternatives on the environment or activities;	10. Assessment of impact 11. Impact assessment summary
k)	any mitigation measures for inclusion in the EMPr;	10. Assessment of impact 13. Input into EMPr
I)	any conditions for inclusion in the environmental authorisation (EA);	10. Assessment of impact
m)	any monitoring requirements for inclusion in the EMPr or environmental authorisation;	13. Input into the EMPr
n)	 a reasoned opinion- i. as to whether the proposed activity, activities or portions thereof should be authorised; (A) regarding the acceptability of the proposed activity or activities; and ii. if the opinion is that the proposed activity, activities or portions thereof should be authorised, any avoidance, management and mitigation measures that should be included in the EMPr, and where applicable, the closure plan; 	 Assessment of impact Impact assessment summary Conclusions Input into EMPr
о)	a description of any consultation process that was undertaken during the course of preparing the specialist report;	n.a.
p)	a summary and copies of any comments received during any consultation process and where applicable all responses thereto; and	To be provided by CSIR
q)	any other information requested by the competent authority.	n.a.
	re a government notice <i>gazetted</i> by the Minister provides for any protocol or minimum tion requirement to be applied to a specialist report, the requirements as indicated in such	n.a.

1. INTRODUCTION

1.1 Scope and Objectives

The Kudusberg Wind Farm (Pty) Ltd proposes to develop a 325 megawatt (MW) Wind Energy Facility (WEF) near Sutherland, in the Northern and Western Cape provinces, South Africa. The proposed facility is located within the Witzenberg and Karoo Hoogland local municipalities, which fall within the Cape Winelands and Namakwa District Municipalities respectively.

The proposed facility is located within the Komsberg Renewable Energy Development Zone (REDZ 2), one of the eight REDZ formally gazetted in South Africa for development of solar and wind energy generation facilities. In line with the gazetted process for projects located within REDZ, the Kudusberg WEF will be subject to a Basic Assessment (BA) process instead of a full Environmental Impact Assessment (EIA) process in terms of the National Environmental Management Act (Act 107 of 1998) (NEMA, 1998), EIA Regulations (NEMA, 2014; NEMA, 2017).

1.2 Project Description

The Kudusberg WEF will have an energy generation capacity of up to 325 megawatt (MW) and will consist of the following components:

- Up to 56 wind turbines, each with a capacity of between 3 MW and 6.5 MW. Turbine foundations will be up to 30 m in diameter and up to 5 m in depth and hub height of each turbine will be up to 140 m and its rotor diameter up to 180 m. Permanently compacted, hardstanding, laydown areas of 90 m x 50 m will be prepared for each wind turbine (total footprint 25.2 ha) during construction and for ongoing maintenance purposes for the lifetime of the turbines. Electrical transformers (690 V/33 kV) will be erected adjacent to each turbine to step up the voltage to 33 kV. The typical footprint of these transformers is 2 m x 2 m, but can be up to 10 m x 10 m at certain locations. Wherever feasible underground 33 kV cabling will be buried along access roads between turbines, with overhead 33 kV lines grouping turbines to crossing valleys and ridges outside of the road footprints to get to the onsite 33/132 kV substation.
- Internal access roads up to 12 m wide, including structures for storm water control, are required to
 access each turbine and the substation, with a total footprint of about 82.44 ha. Where possible,
 existing roads will be upgraded. Turns will have a radius of up to 50 m for abnormal loads (especially
 turbine blades) to access the various turbine positions.
- One 33/132 kV on-site substation is planned and three alternative sites have been proposed. The total footprint of this onsite substation will be approximately 2.25 ha.
- Up to 4 x 140 m tall (depending on the final hub height) wind measuring lattice masts, strategically placed within the wind farm development footprint to collect data on wind conditions during the operational phase, have been erected.
- A construction camp (~12.6 ha), consisting of an on-site concrete batching plant for use during the construction phase, offices and administration will be constructed. During the operational phase, the camp will be used as offices and operations and maintenance buildings.
- Fencing will be limited to the construction camp, batching plant and substation. The entire WEF will not be fenced off. The height of fences is anticipated to be up to 4 m.
- Temporary infrastructure to obtain water from available local sources/existing or new boreholes including a potential temporary above ground pipeline (approximately 35 cm diameter) to feed water

to the on-site batching plant will be erected. Water will potentially be stored in temporary water storage tanks. The necessary approvals from the DWS will be applied for separately.

Several of the components have alternatives. The proposed site was selected through an environmental and social pre-feasibility assessment and no further site location alternatives other than Kudusberg will be considered in this process. Based on the hilly to mountainous terrain, the climatic conditions and current land use being agricultural, it was determined that the Kudusberg site would be best-suited for a WEF, instead of any other type of renewable energy technology.

One turbine layout is to be assessed for Kudusberg WEF based on 56 wind turbines with associated crane pad areas. The proposed layout will be amended, as needed, based on specialist input and input from I&APs.

The proposed access to the site is from the tarred R354 connecting Matjiesfontein and Sutherland, turning west onto the district gravel road DR02249 and then heading southwest onto the R356 (MR00319) provincial gravel road from where the main access road (MN04469/OG51) branches off towards the south. The upgrade of the DR02249 and R356 public roads may involve the upgrade of any watercourse crossings to facilitate the abnormal loads to be transported to site, especially for tower sections, nacelles and blades. The intersections between DR02249 and R354 as well as DR02249 and the R356 will have to be widened to a curve radius of 50 m in order to facilitate safe passage of the very long low bed trailers used for blade transportation. The upgrade of the MN04469/OG51 is anticipated to include limited widening, straightening of curves and the installation of culverts or bridges at watercourse crossings. The two access road alternatives branch off from the MN04469 to connect to the new wind farm road network between the turbines on the ridges. Access road alternative 1 is the western route and is approximately 4.6 km long, almost all of which follows an existing jeep track. Access road alternative 2 is the eastern route of 5.7 km, almost all of which would be a new road. Each road section will be buffered by approximately 200 m in order to allow for incremental alternatives i.e. reroute within the buffer in order to avoid any sensitive features identified during the detailed specialist assessments.

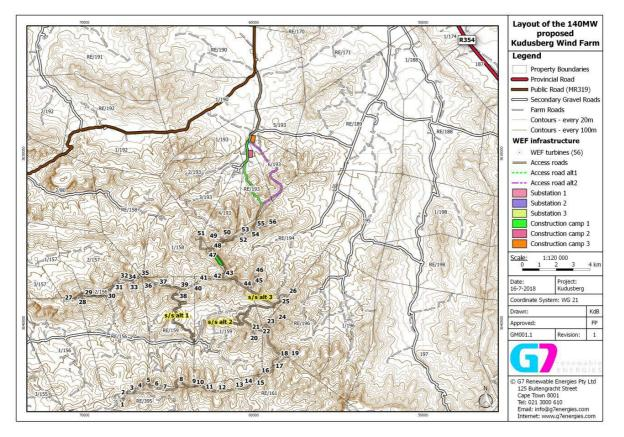
Three alternative construction camp locations, including the area required for a batching plant, are considered. Construction camp 1 is located on a flat high-lying area between turbines 43 and 47; Construction camp 2 is located adjacent to and east of the MN04469 public road on the remainder of the farm Urias Gat 193; and Construction camp 3 is located adjacent to and east of the MN04469 public road on portion 6 of the farm Urias Gat 193.

Three onsite 33/132 kV substation location alternatives are considered. Substation alternative 1 is located south of turbine 38 and north of turbine 9; Substation alternative 2 is located south of turbine 42 and north of turbine 13; and Substation alternative 3 is located southeast of turbine 44.

It is mandatory to consider the "no-go" option in the BA process. The "no-go" development alternative option assumes the site remains in its current state, i.e. there is no construction of a WEF and associated infrastructure in the proposed project area.

1.3 Process

The proposed WEF is to be located within the Komsberg REDZ (REDZ 2) (published in terms of Section 24(3) of the National Environmental Management Act, 1998 (NEMA) in GN R114 of 16 February 2018), known as Komsberg. In terms of the National Environmental Management Act (Act 107 of 1998, as amended) (NEMA) and the 2014 NEMA EIA Regulations promulgated in Government Gazette 40772 and Government Notice (GN) R326, R327, R325 and R324 on 7 April 2017, wind and solar PV projects located within REDZs are subject to a BA and reduced decision-making period by the authorities. A BA Process, contemplated in terms of Regulation



19 and 20 of the Environmental Impact Assessment Regulations, 2014, is required to obtain Environmental Authorisation (EA) for this large scale WEF, as required in terms of NEMA.

Figure 1: Layout of the proposed 325 MW Kudusberg Wind Energy Facility project with access roads (Figure as provided by G7 Renewable Energies Pty Ltd). Location of substation alternatives highlighted in yellow.

2. APPROACH AND METHODOLOGY

2.1 Approach

The study commenced as a desktop study, followed by field-based surveys from 17 to 20 July 2018 and a follow-up survey from 5 to 13 September 2018. The focus of the first site visit (17-20 July) was to conduct surveys for the classification of the vegetation into plant associations (plant communities) and at the same time to search for Species of Conservation Concern (SCC). The second site visit (5-13 September) focused on searching for SCC. To accomplish this, most of the planned roads, turbine locations, crane pads, construction camps and substations (as indicated in the layout of July 2018) was traversed on foot.

Hard copy and digital information from spatial databases, such as the geological survey maps (3220 Sutherland), Land Type maps (3220 Sutherland), daffarcgis.nda.agric.za, topocadastral maps (3220 CC Pienaarsfontein and 3220 CD Oliviersberg), vegetation types (Mucina & Rutherford 2006), NewPosa database of SANBI, and databases of the Animal Demography Unit, University of Cape Town, were sourced to provide information on topography, geology, land types, broad vegetation types, flora and fauna of the study area. Information on the climate was sourced from the Weather Bureau (1988, 1998).

Satellite images (Google Earth) were used to identify broad habitat types on site. The vegetation survey consisted of visiting the habitat types and systematically recording plant species on site, and estimating their coverabundance. Physical habitat features were noted. A checklist of the plant species on site was compiled (see Appendix A). During the site visit, digital photographs were taken, and representative photographs of the different plant associations are included in the report. The site was also surveyed for rare, threatened and/or endemic plant species during the site visit.

The animal survey was limited to day-time visual assessments of the site. Animal species present on the site were mainly attained by means of direct or indirect sighting methods (animals, spoor, burrows, scats, sounds), whilst traversing the site by vehicle or on foot. Threatened species are generally uncommon and/or localised and the survey may have been insufficient to record their presence at or near the development.

2.2 Data analyses

A classification of the vegetation data was done with the TURBOVEG and JUICE computer programmes (Hennekens and Schaminee, 2001, Tichy *et al.*, 2011). A differential table of the vegetation was compiled (Appendix C) and the different plant associations were described.

2.3 Plant species checklists

The checklist in Appendix A was compiled from various sources. All plant species (the term species is used here in a general sense to denote species, subspecies and varieties) recorded during the site visit are listed in the checklist. A plant species checklist of the 3220CA, CB, CC and CD quarter degree grids was obtained from the NewPosa database of the South African National Biodiversity Institute (newposa.sanbi.org) and is also included in Appendix A. Additionally, the species listed by Van der Merwe *et al.* (2008a, 2008b) and Clark *et al.* (2011) are incorporated in the species list.

The checklist in Appendix A is considered to represent the most up to date information on the species that could **potentially** occur on site.

2.4 Red Data plant species

The Red Data status, conservation and protected status of all plant species provided in Appendix A were determined from available literature and Acts, e.g. NEM:BA (2013), NCNCA (2009), WCNECO (1974, as amended 2000) and CITES (2017). The two site visits covered the flowering times of most of the SCC.

2.5 Fauna

Species lists (the term species is used here in a general sense to denote species, subspecies and varieties) of the faunal component were sourced from the Animal Demography Unit, University of Cape Town website (adu.uct.ac.za) and consulting of available databases and/or relevant literature, e.g. Skinner and Chimimba (2005) and Alexander and Marais (2007), to determine the diversity, conservation status and distribution of relevant faunal species. Bird and bat species are assessed by other specialists.

2.6 Sensitivity assessment

A sensitivity assessment of each plant association was done and a rating awarded. A sensitivity map was drawn based on a number of criteria discussed (see section 8 Ecological Sensitivity Analysis for full methodology).

2.7 Impact assessment

An assessment of the ecological impacts and their significance on the terrestrial system, is discussed and mitigation measures proposed. The impact assessment was based on the criteria and methodology outlined in the BA Report (CSIR, in preparation).

2.8 Sources of information

Vegetation:

- Vegetation types occurring in the area were obtained from Mucina and Rutherford (2006);
- Conservation status of the vegetation types was obtained from Mucina and Rutherford (2006) and the National List of Threatened Ecosystems (NEMA, 2011);
- A finer scale vegetation mapping of the area was obtained from Van der Merwe *et al.* (2008a, 2008b);
- Information on endemic or near-endemic species to the Hantam Roggeveld Centre of Endemism (Van Wyk and Smith, 2001) was obtained from Clark *et al.* (2011);
- A plant species checklist of the 3220CA, CB, CC and CD quarter degree grids was obtained from the NewPosa database of the South African National Biodiversity Institute (SANBI) (Appendix A).
- The IUCN Red List Category for the plant species was extracted from the Threatened Species Programme (Red List of South African plants version 2017.1).

Fauna

 Lists of mammals, reptiles, frogs, butterflies, lacewings and dragonflies were extracted from the Animal Demography Unit, University of Cape Town website (<u>http://vmus.adu.org.za</u>) and supplemented by information gathered in Bates *et al.* (2014) for reptiles; Skinner and Chimimba (2005) for mammals; and Mecenero *et al.* (2013) for butterflies. The reptile list was furthermore verified and expanded by Mr Marius Burger (sungazer@iafrica.com), a renowned herpetologist.

• The IUCN Red List Category for the animal species was extracted from Bates *et al.* (2014) for reptiles; Skinner and Chimimba (2005) for mammals; and Mecenero *et al.* (2013) for butterflies. No IUCN Categories are however available for lacewings.

Other

- The website of the National Protected Areas Expansion Strategy (NPAES) was consulted for possible inclusion of the site into a protected area in future.
- The Northern and Western Cape Biodiversity Area Maps were consulted for inclusion of the site into a Critical Biodiversity Area or Ecological Support Area (biodiversityadvisor.sanbi.org).

2.9 IUCN Classification into threatened and non-threatened categories

For the IUCN Categories, the following definitions were applied (see Figure 2). The colours in Figure 2 were applied to the checklist of plants and animals in Appendices A and B.

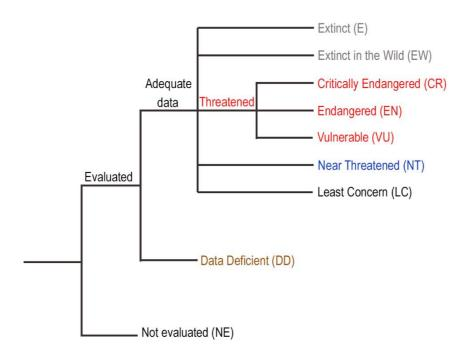


Figure 2: Schematic representation of the relationship between the various IUCN Red List Categories.

2.9.1 Threatened Species and Species of Conservation Concern (SCC)

Extinct Categories:

- Extinct (E): A species is Extinct when there is no reasonable doubt that the last individual has died. Species should be classified as Extinct only once exhaustive surveys throughout the species' known range have failed to record an individual.
- Extinct in the Wild (EW): A species is Extinct in the Wild when it is known to survive only in cultivation

or as a naturalized population (or populations) well outside the past range.

Threatened Categories:

- **Critically Endangered (CR):** A species is Critically Endangered when the best available evidence indicates that it meets at least one of the five IUCN criteria for Critically Endangered, indicating that the species is facing an extremely high risk of extinction.
- Endangered (EN): A species is Endangered when the best available evidence indicates that it meets at least one of the five IUCN criteria for Endangered, indicating that it is facing a very high risk of extinction.
- Vulnerable (VU): A species is Vulnerable when the best available evidence indicates that it meets at least one of the five IUCN criteria for Vulnerable, indicating that it is facing a high risk of extinction.

2.9.2 Not Threatened Categories but of conservation concern:

- Near Threatened (NT): A species is Near Threatened when available evidence indicates that it nearly meets any of the IUCN criteria for Vulnerable, and is therefore likely to become at risk of extinction in the near future.
- Data Deficient (DD): A taxon is Data Deficient when there is inadequate information to make a direct, or indirect, assessment of its risk of extinction based on its distribution and/or population status. A taxon in this category may be well studied, and its biology well known, but appropriate data on abundance and/or distribution are lacking.

2.9.3 Not Threatened Categories:

- Least Concern (LC): A species is Least Concern when it has been evaluated against the IUCN criteria and does not qualify for any of the above categories. Species classified as Least Concern are considered at low risk of extinction. Widespread and abundant species are typically classified in this category.
- Not Evaluated (NE): A taxon is Not Evaluated when it is has not yet been evaluated against the five IUCN criteria. This category often applies to alien species.

2.9.4 Additional Categories identified by the Threatened Species Programme in South Africa

- **Critically Rare:** A species is Critically Rare when it is known to occur at a single site, but is not exposed to any direct or plausible potential threat and does not otherwise qualify for a category of threat according to one of the five IUCN criteria.
- **Rare:** A species is Rare when it meets at least one of four South African criteria for rarity, but is not exposed to any direct or plausible potential threat and does not qualify for a category of threat according to one of the five IUCN criteria. The four criteria are as follows:
 - Restricted range: Extent of Occurrence (EoO) <500 km², OR
 - Habitat specialist: Species is restricted to a specialized microhabitat so that it has a very small Area of Occupancy (AoO), typically smaller than 20 km², OR
 - Low densities of individuals: Species always occurs as single individuals or very small subpopulations (typically fewer than 50 mature individuals) scattered over a wide area, OR
 - \circ ~ Small global population: Less than 10 000 mature individuals.

3. REGULATORY FRAMEWORK

3.1 Introduction

The White Paper on the conservation and sustainable use of South Africa's biodiversity and the National Environmental Management Act (Act No. 107 of 1998) specify that due care must be taken to conserve and avoid negative impacts on biodiversity and that the sustainable, equitable and efficient use of biological resources must be promoted. Various acts provide control over natural resources in terms of their conservation, the use of biological resources and avoidance of negative impacts on biodiversity. Some international conventions are also relevant to sustainable development.

3.2 Natural resources

Terrestrial and other ecosystems and their associated species are widely used for commercial, semicommercial and subsistence purposes through both formal and informal markets. While some of this use is well managed and/or sustainable, much is thought to be unsustainable. "Use" in this case refers to direct use, such as collecting, harvesting, hunting and fishing for human consumption and production, as well as more indirect use such as ecotourism and wildlife ranching.

3.3 Convention on Biodiversity (CBD)

South Africa became a signatory to the United Nations Convention on Biological Diversity (CBD) in 1993, which was ratified in 1995. The CBD requires signatory states to implement objectives of the Convention, which are the conservation of biodiversity; the sustainable use of biological resources and the fair and equitable sharing of benefits arising from the use of genetic resources. According to Article 14 (a) of the CBD, each Contracting Party, as far as possible and as appropriate, must introduce appropriate procedures, such as environmental impact assessments of its proposed projects that are likely to have significant adverse effects on biological diversity, to avoid or minimize these effects and, where appropriate, to allow for public participation in such procedures.

3.4 National Environmental Management Act (Act No. 107 of 1998) (NEMA)

NEMA is the framework environmental management legislation, enacted as part of the government's mandate to ensure every person's constitutional right to an environment that is not harmful to his or her health or wellbeing. It is administered by DEA but several functions have been delegated to the provincial environment departments. One of the purposes of NEMA is to provide for co-operative environmental governance by establishing principles for decision-making on matters affecting the environment. The Act further aims to provide for institutions that will promote cooperative governance and procedures for coordinating environmental functions exercised by organs of state and to provide for the administration and enforcement of other environmental management laws.

This report considers the Environmental Impact Assessment (EIA) Regulations of 2014 (NEMA, 2014) as amended in 2017 (NEMA, 2017), under the National Environmental Management Act, (Act No. 107 of 1998). According to these Regulations under Listing Notice 1 (GRN No. 327), Listing Notice 2 (GRN No 325) and Listing Notice 3 (GRN No 324), the activities listed are identified as activities that may require Environmental Authorisation prior to commencement of that activity and to identify competent authorities in terms of sections 24(2) and 24D of the Act.

3.5 National Environmental Management: Biodiversity Act (Act No. 10 of 2004) (NEM:BA)

As the principal national act regulating biodiversity protection, NEM:BA, which is administered by DEA, is concerned with the management and conservation of biological diversity, as well as the use of indigenous biological resources in a sustainable manner. The term biodiversity according to the Convention on Biodiversity (CBD) refers to the variability among living organisms from all sources including, *inter alia* terrestrial, marine and other aquatic ecosystems and the ecological complexes of which they are part; this includes diversity in genes, species and ecosystems.

Threatened ecosystems

Section 53 of NEM:BA lists the threatened status of ecosystems, i.e. critically endangered ecosystems, endangered ecosystems, and vulnerable ecosystems. The list of threatened ecosystems was published in 2011 (NEM:BA, 2011). Thirty-four percent of South Africa's 440 terrestrial ecosystems are considered threatened. Of these, 5% are critically endangered (mostly in fynbos and forest biomes), 13% are endangered (mostly in the grassland and savanna biomes), and 16% are vulnerable (mostly in the fynbos and grassland biomes).

Threatened or Protected Species (ToPS) Regulations

Section 56 of NEM:BA makes provision for the declaration of species which are of such high conservation value, national importance or are considered threatened that they need protection, i.e. critically endangered species, endangered species and vulnerable species. Lists of species that are threatened or protected, and associated activities that are prohibited and/or exempted from restriction were published in the Government Gazette Vol 574, No 36375 of 16 April 2013 (NEM:BA, 2013). Any proposed development involving one or more threatened or protected species and/or prohibited/restricted activities will require a permit in term of these Threatened or Protected Species (ToPS) Regulations of 2013, as read with NEM:BA.

Alien and Invasive Species (AIS) Regulations

Chapter 5 of NEM:BA provides for the protection of biodiversity from alien and invasive species. The act defines alien species and provides lists of invasive species in regulations. The Alien and Invasive Species (AIS) Regulations, in terms of Section 97(1) of NEM:BA, was published in Government Notice R598 in Government Gazette 37885 in 2014 (NEM:BA, 2014). The Alien and Invasive Species (AIS) lists were subsequently published in Government Notice R 864 of 29 July 2016 (NEM:BA, 2016).

In terms of the aforementioned legislation, the following categories of declared alien and invasive plants are recognised in South Africa (see Glossary for explanations):

- 1. Exempted Alien Species
- 2. Prohibited Alien Species
- 3. Category 1a Listed Invasive Species
- 4. Category 1b Listed Invasive Species
- 5. Category 2 Listed Invasive Species
- 6. Category 3 Listed Invasive Species

3.6 The National Environmental Management: Protected Areas Act (Act No. 57 of 2003) (NEM:PAA)

NEM:PAA provides for the protection and conservation of ecologically viable areas representative of South Africa's biological diversity and its natural landscapes and seascapes; for the establishment of a national

register of all national, provincial and local protected areas; for the management of those areas in accordance with national norms and standards; for intergovernmental co-operation and public consultation in matters concerning protected areas; and for matters in connection therewith.

3.7 National Environmental Management: Air Quality Act (Act No. 39 of 2004) (NEM:AQ)

According to the Regulations promulgated in terms of the National Environmental Management: Air Quality Act, atmospheric emissions produced by any activity, i.e. agricultural, commercial or industrial, and that is disposed of into the atmosphere requires an application for an atmospheric emission license (AEL) issued by the relevant competent authority.

3.8 National Forests Act (Act No. 84 of 1998) (NFA)

The National Forest Act makes provision for the declaration of for example specially protected areas, forest nature reserves, forest wilderness areas and protected woodlands. A list of declared protected tree species in terms of the NFA was published in 2017 (NFA, 2017). In terms of section 15(1) of this act, no person may cut, disturb, damage or destroy any protected tree or possess, collect, remove, transport, export, purchase, sell, donate or in any other manner acquire or dispose of any protected tree or any product derived from a protected tree, except under a license or exemption granted by the Minister to an applicant and subject to such period and conditions as may be stipulated. The competent authority responsible for considering and issuing the license will be the national Department of Agriculture, Forestry and Fisheries (DAFF).

3.9 National Water Act (Act No. 36 of 1998) (NWA)

The National Water Act places strong emphasis on sustainable use of water resources, and its purpose as per Subsection 2(g) of the NWA includes protecting aquatic and associated ecosystems and their biological diversity. A person may be authorised to use water:

- If the water use is permissible in terms of Schedule 1 of the NWA, or
- As a continuation of an existing lawful use, or
- If authorised by a General Authorisation (GA), or
- If licensed to do so in terms of the NWA i.e. Water Use License (WUL).

A separate aquatic impact assessment has been undertaken to inform the Kudusberg wind farm.

3.10 Conservation of Agricultural Resources Act (Act No. 43 of 1983) (CARA)

The objectives of the Conservation of Agricultural Resources Act are to provide for the conservation of the natural agricultural resources by the maintenance of the production potential of the land, by combating and preventing erosion and weakening or destruction of the water resources, and by protecting natural vegetation and combating weeds and invader plants. In order to achieve the objectives, certain control measures are prescribed to which land users must comply. The activities mentioned relate to:

- the cultivation of virgin soil;
- the irrigation of land;
- the prevention or control of waterlogging or salinisation of land;
- the utilisation and protection of vleis, marshes and water courses;
- the regulation of the flow pattern of run-off water;

- the utilisation and protection of vegetation; and
- the restoration or reclamation of eroded land.

3.11 Convention on the International Trade in Endangered Species of Wild Fauna and Flora (CITES)

CITES is an international agreement to which countries adhere voluntarily. The aim is to ensure that international trade in specimens of wild animals and plants does not threaten their survival. The species covered by CITES are listed in three appendices reflecting the degree of protection that the species needs. Appendix I includes species that are threatened with extinction and trade in these species is permitted only in exceptional circumstances. Appendix II lists species that are not necessarily now threatened with extinction but that may become so unless trade is closely controlled. Appendix III lists species that are protected in at least one country that has asked other CITES parties for assistance in controlling the trade (Website: www.cites.org).

4. ENVIRONMENTAL DESCRIPTION

4.1 Location

The site is located southwest of Sutherland, and lies partly in the Northern Cape and partly in the Western Cape. The area falls within the Cape Winelands and Namaqua District Municipalities. The total area covered by the study site is approximately 30 000 ha, when considering the extent of affected cadastral units (Figure 3). The core area where most of the proposed development will occur area is approximately 19 300 ha (Figures 4 - 5). The topocadastral quarter degree grid references are 3220 CC PIENAARSFONTEIN and 3220 CD OLIVIERSBERG. The site is located between 32° 47' 18.0" S and 32° 56' 02" S latitude; 20° 11' 24" E and 20° 24' 56" E longitude.

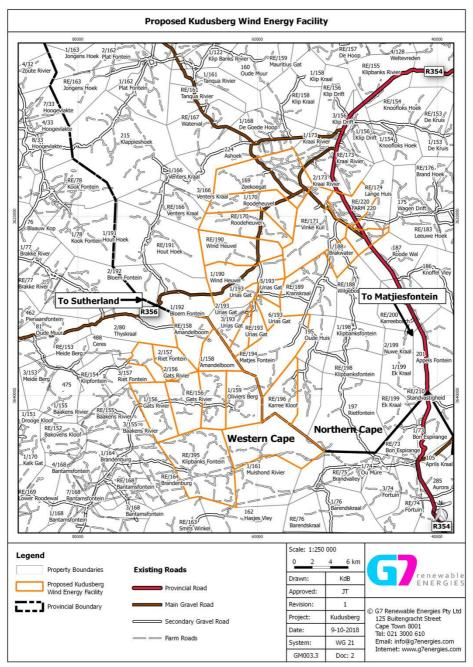


Figure 3. Site location of the proposed Kudusberg WEF (Figure as provided by G7 Renewable Energies Pty Ltd).

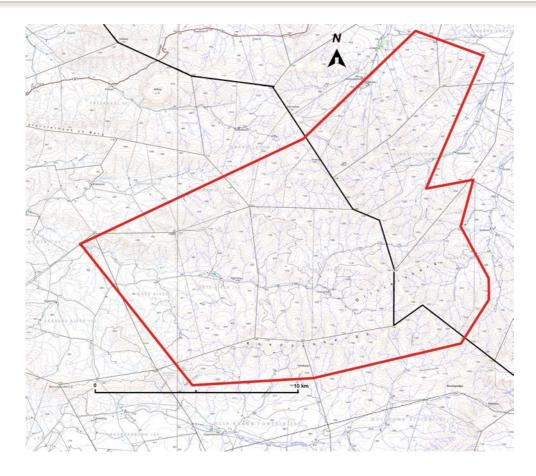


Figure 4. Topocadastral map indicating the location of the core Kudusberg WEF site (site outlined in red).



Figure 5. Satellite image indicating the approximate location of the core Kudusberg WEF site (site outlined in red).

4.2 Terrain morphology and drainage

The site occurs on the slopes and broad ridges of low mountain ranges bordering the southern Tanqua Karoo, such as the Kudusberge and Oliviersberg south of the Roggeveld section of the Great Escarpment, facing the Moordenaars Karoo. The landscape is undulating to hilly in the valleys. The altitude ranges from 800 m along the Gatsrivier in the west of the site to 1367.2 m on Oliviersberg. Other high points are the 1366 m to the north of the Oliviersberg and 1254 m on the Koedoesberge in the south (Figure 6).

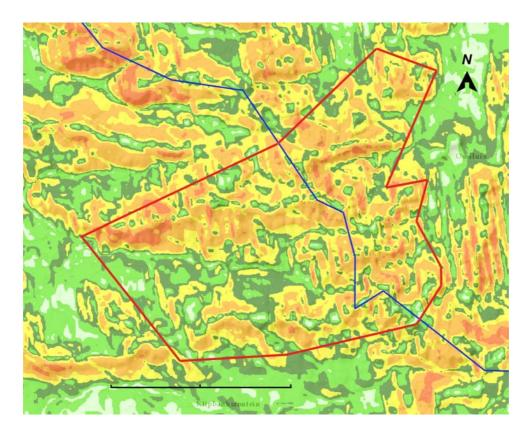


Figure 6. Slope categories in the vicinity of the Kudusberg WEF (site outlined in red) (daffarcgis.nda.agric.za). Legend:

Grey	-	slope ≤2%;	Light green	-	slope >2-5%;
Dark green	-	slope >5-8%;	Yellow	-	slope >8-12%;
Light orange	-	slope >12-20%;	Dark orange	-	slope >20%.

The region is drained by seven rivers, mostly in a westerly and northerly direction (Figure 7). The Muishondrivier in the south, Gatsrivier in the centre, Jakkalsrivier and Brakrivier in the north and northwest of the site, drain the area towards the west and northwest, while the Kareekloofrivier, Uriasgatrivier and Wilgebosrivier drain the region northeast and northwards.

The site falls in primary catchment E, secondary catchment E2, tertiary catchment E22 and E23 and the quaternary catchments E23A, E23B, E23H, E23G and E22B (Figure 7).

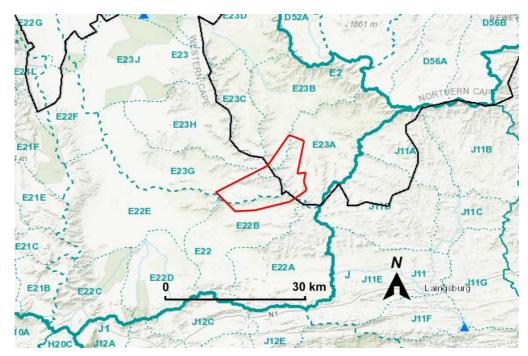


Figure 7. Catchments in the Kudusberg region (site outlined in red) (daffarcgis.nda.agric.za).

4.3 Climate

4.3.1 Regional climate

The following summary of the regional climate in the Koedoesberge-Moordenaars Karoo is provided by Mucina and Rutherford (2006). The mean annual precipitation is approximately 206 mm with a peak in March and an annual precipitation coefficient of variation of 37%, which indicates the unpredictable nature of the rainfall. Mean annual potential evaporation is 2425 mm, while the mean annual soil moisture stress is 80%. The mean annual temperature is 15.8°C and frost is frequent in winter at a mean of 30 days per annum.

4.3.2 Rainfall

The mean annual rainfall as measured at Sutherland is 266 mm (Table 1, Figure 8). The total annual rainfall at Sutherland during dry and wet years respectively may range from 132 mm to 467 mm, indicating a high variation in the annual rainfall and therefore a rainfall scenario that is highly unpredictable (Table 1). The rainy season at Sutherland is predominantly from March to August when about 63% of the annual rainfall occurs. The wettest months are March and June and the driest period is from September to February, when less than 20 mm of rain per month is recorded. The maximum rainfall measured over a 24-hour period at Sutherland was 86 mm, recorded in March. Highest monthly rainfall recorded was 115 mm, measured in January (Table 1).

The mean annual rainfall as measured at Touws River to the southwest is 256 mm per annum (Table 2, Figure 9). The total annual rainfall at Touws River during dry and wet years respectively may range from 134 mm to 339 mm, indicating a high variation in the annual rainfall and therefore a rainfall scenario that is unpredictable (Table 2). The rainy season at Touws River is predominantly from March to August when about 68% of the annual rainfall occurs. The wettest months are April and June and the driest period is from September to February, when less than 20 mm of rain per month is recorded. The maximum rainfall measured over a 24-hour period at Touws River was 73 mm in April. Highest monthly rainfall recorded was 107 mm, also measured in April (Table 2).

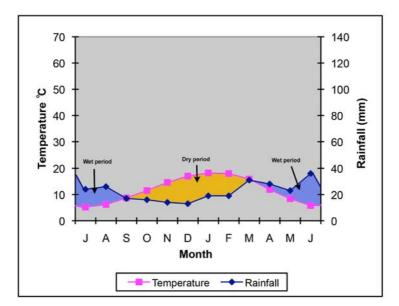


Figure 8. Climate diagram for Sutherland. Months on X-axis are from July to June. When the rainfall curve is below the temperature curve it indicates a dry period.

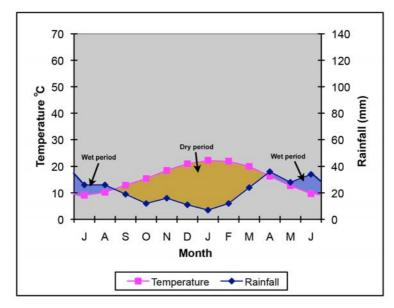


Figure 9. Climate diagram for Touws River. Months on X-axis are from July to June. When the rainfall curve is below the temperature curve it indicates a dry period.

4.3.3 Temperature

The mean annual temperature for Sutherland is 11.8°C (Table 3) with the extreme maximum and minimum temperatures 35.5°C and -13.6°C respectively. The mean daily maximum for January is 27.1°C and for July it is 12.8°C, whereas the mean daily minimum for January is 9.2°C and for July it is -2.4°C. Frost may occur anytime throughout the year.

The mean annual temperature for Touws River is 15.8°C (Table 4) with the extreme maximum and minimum temperatures 40.7°C and -5.6°C respectively. The mean daily maximum for January is 30.6°C and for July it is 15.7°C, whereas the mean daily minimum for January is 13.6°C and for July it is 2.6°C. Frost may occur from April to October.

Table 1: Maximum rainfall (mm) in 24 hours, highest maximum and lowest monthly minimum rainfall at Sutherland: 32° 23' S; 20° 40' E; 1459 m (Weather Bureau 1998)

	Jan	Feb	Mar	Apr	May	Jun	Jul	Aug	Sep	Oct	Nov	Dec	Year
*Max	62	39	86	47	41	49	38	24	19	22	31	31	86
*High	115	93	88	103	87	110	86	103	79	47	72	72	467
*Low	0	0	0	2	1	0	2	3	0	0	0	0	132
Mean	19	19	31	28	23	36	24	26	17	16	14	13	266

*Max = maximum rainfall recorded in 24 hours

*High = highest monthly and annual maximum rainfall (mm)

*Low = lowest monthly and annual minimum rainfall (mm)

*Mean = mean monthly and annual rainfall (mm)

Table 2: Maximum rainfall (mm) in 24 hours, highest maximum and lowest monthly minimum rainfall at Touws River: 33° 23' S; 20° 02' E; 771 m (Weather Bureau 1998)

	Jan	Feb	Mar	Apr	May	Jun	Jul	Aug	Sep	Oct	Nov	Dec	Year
*Max	48	25	52	73	36	32	39	22	51	22	33	19	73
*High	57	50	81	107	85	74	62	68	57	37	59	42	339
*Low	0	0	0	0	5	0	2	5	2	0	0	0	134
*Mean	7	12	24	36	28	34	26	26	19	12	16	11	256

*Max = maximum rainfall recorded in 24 hours

*High = highest monthly and annual maximum rainfall (mm)

*Low = lowest monthly and annual minimum rainfall (mm)

*Mean = mean monthly and annual rainfall (mm)

Table 3: Temperature data (°C) for Sutherland: 32° 23' S; 20° 40' E; 1459 m (Weather Bureau 1998)

	1												1
	Jan	Feb	Mar	Apr	May	Jun	Jul	Aug	Sep	Oct	Nov	Dec	Year
Max	27.1	26.9	24.6	20.3	16.2	12.7	12.8	14.1	17.2	20.4	23.6	25.9	20.2
*Max	35.5	35	33.7	30.1	27.5	21.0	21.2	24.0	29.8	32.8	34.5	34.7	35.5
Min	9.2	9.2	7.2	3.6	0.6	-1.2	-2.4	-1.6	0.2	2.6	5.7	8.0	3.4
*Min	0.1	-1.0	-3.0	-8.8	-9.9	-12.8	-13.6	-13.6	-11.6	-9.4	-4.0	-2.5	-13.6
Mean	18.2	18.0	15.9	11.9	8.4	5.8	5.2	6.2	8.7	11.5	14.6	17.0	11.8

*Max = maximum rainfall recorded in 24 hours

*High = highest monthly and annual maximum rainfall (mm)

*Low = lowest monthly and annual minimum rainfall (mm)

*Mean = mean monthly and annual rainfall (mm)

Table 4: Temperature data (°C) for Touws River: 33° 23' S; 20° 02' E; 771 m (Weather Bureau 1998)

	Jan	Feb	Mar	Apr	May	Jun	Jul	Aug	Sep	Oct	Nov	Dec	Year
Max	30.6	30.0	28.0	23.8	19.5	15.9	15.7	17.3	20.2	23.3	26.6	29.1	23.3
*Max	39.0	40.3	38.0	35.0	31.1	24.0	24.9	28.5	33.4	35.8	40.7	39.0	40.7
Min	13.7	13.9	12.1	8.8	5.8	3.4	2.6	3.4	5.6	7.5	10.4	12.9	8.3
*Min	6.7	5.4	3.0	0.5	-2.2	-5.6	-5.0	-5.0	-2.3	-0.5	2.5	2.7	-5.6
Mean	22.2	21.9	20.0	16.3	12.7	9.7	9.1	10.2	12.9	15.4	18.5	21.0	15.8

*Max = mean daily maximum temperature for the month

*Max = extreme maximum temperature recorded per month

*Min = mean daily minimum temperature for the month

*Min = extreme minimum temperature recorded per month

4.3.4 Thunder, snow, hail, fog, cloudiness and relative air humidity

At Sutherland, thunder is heard mainly in February on a mean of 10.8 days per year. Snow may occur from April to October on a mean of 5.7 days per year. Hail is a rare occurrence but may occur during most months. Fog

may occur in winter on a mean of 5.0 days per year. Cloud cover at 14:00 is the highest in April and May and in September and October (3.0 - 3.1 eights) and the lowest in December and January (2.1 - 2.3 eights) (Table 5). The highest mean relative air humidity (%) at 08:00 occurs during the autumn and winter months (March to August; 84 - 86%) and the lowest relative air humidity at 14:00 (31 - 32%) occurs in summer (January and February) (Table 5, Weather Bureau 1988, 1998).

Table 5: Mean days with thunder, hail and fog per month; cloud cover at 14:00 and percentage relative air humidity at 08:00 and 14:00 at Sutherland: 32° 23' S; 20° 40' E; 1459 m (Weather Bureau 1988, 1998)

		Day	s with	Cloud	Relative air hu	umidity (%)	
	Thunder	Snow	Hail	Fog	(1 – 8)	08:00	14:00
Jan	1.4	0.0	0.2	0.0	2.1	67	31
Feb	2.1	0.0	0.0	0.0	2.4	72	32
Mar	1.9	0.0	0.1	0.4	2.6	80	36
Apr	1.3	0.2	0.1	1.0	3.1	86	41
May	0.7	0.4	0.0	0.6	3.0	84	44
Jun	0.4	1.1	0.1	0.6	2.9	85	50
Jul	0.3	1.3	0.0	1.3	2.4	84	46
Aug	0.3	1.9	0.1	0.6	2.7	84	44
Sep	0.5	0.4	0.0	0.4	3.0	81	38
Oct	0.6	0.4	0.0	0.1	3.1	72	35
Nov	0.9	0.0	0.1	0.0	2.8	64	32
Dec	0.4	0.0	0.0	0.0	2.3	62	32
Year	10.8	5.7	0.7	5.0	2.7	77	39

At Touws River, thunder is heard mainly in November and February at a mean of 5.2 days per year. Snow is a rare occurrence but may occur in July on a mean of 0.1 days per year. Hail is also a rare occurrence. Fog may occur in winter on a mean of 1.3 days per year. Cloud cover at 14:00 is the highest from April to October (3.0 - 3.3 eights) and the lowest in January (1.9 eights) (Table 6). The highest mean relative air humidity (%) at 08:00 occurs during autumn, winter and spring months (March to September; 82 – 86%) and the lowest relative air humidity at 14:00 (28 – 31%) occurs in summer (November to January) (Table 6, Weather Bureau 1988, 1998).

Table 6: Mean days with thunder, hail and fog per month; cloud cover at 14:00 and percentage relative air humidity at 08:00 and 14:00 at Touws River: 33° 23' S; 20° 02' E; 771 m (Weather Bureau 1998)

		Day	s with		Cloud	Relative air hu	umidity (%)
	Thunder	Snow	Hail	Fog	(1 – 8)	08:00	14:00
Jan	0.3	0.0	0.0	0.0	1.9	74	28
Feb	0.9	0.0	0.0	0.0	2.1	78	31
Mar	0.4	0.0	0.0	0.0	2.3	82	31
Apr	0.7	0.0	0.0	0.0	3.1	84	36
May	0.3	0.0	0.0	0.3	3.2	82	40
Jun	0.1	0.0	0.1	0.1	3.1	83	47
Jul	0.1	0.1	0.0	0.4	3.0	85	46
Aug	0.3	0.0	0.0	0.3	3.1	86	43
Sep	0.4	0.0	0.1	0.1	3.3	83	36
Oct	0.7	0.0	0.0	0.1	3.1	75	31
Nov	1.0	0.0	0.1	0.0	2.9	70	29
Dec	0.0	0.0	0.0	0.0	2.4	70	29
Year	5.2	0.1	0.3	1.3	2.8	80	36

4.4 Geology

The geology of the site is depicted in the 1:250 000 geological map 3220 Sutherland (Figure 10). The region is almost entirely covered by greenish-grey mudstone and subordinate sandstone of the Abrahamskraal Formation (Pa) of the Beaufort Group. While the steep upper slopes, cliffs and crests of the region consist mainly of sandstone, the middle and lower slopes are dominated by mudstone and subordinate sandstones. Some minor east-west trending fold axes and minor faults occur in the region.

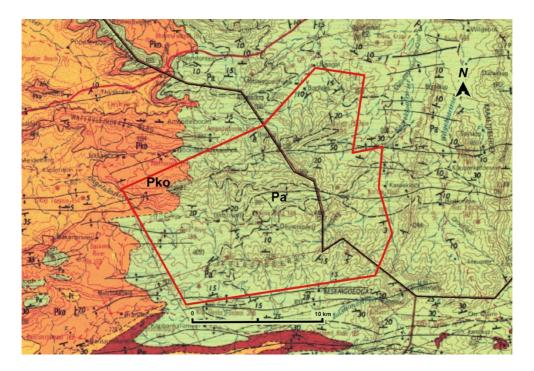


Figure 10. Geology of the Kudusberg WEF region (site outlined in red).

Legend:

Pa (pale green) = Abrahamskraal Formation (Adelaide Subgroup, Lower Beaufort Group) consisting of mudrock and subordinate sandstone.

Pko (orange - in northwest of study region) = Koedoesberg Formation and Waterford Formation consisting of grey sandstone with alternating thin siltstone beds and shale.

4.5 Land Types

Land Types denote areas that display a marked degree of uniformity with respect to terrain form, soil pattern and climate. A terrain unit within a Land Type is any part of the land surface with homogeneous form and slope. Terrain unit 1 represents a crest, 2 = scarp, 3 = midslope, 4 = footslope and 5 = valley bottom.

The site falls mainly in the Fc 269 Land Type (Figure 10) while smaller portions of the Fc 274, Fc 291 and Fc 293 Land Types are also present on site. Other land types in the region include the Fc 295 and Ib 232 Land Types. The Fc Land Types are characterised by Glenrosa and/or Mispah soil forms (other soils may occur) and lime is generally present in the landscape.

The Fc 269 Land Type covers 1495 km² in the region. Terrain units 1, 2, 3, 4 and 5 are distinguished in the Fc 269 Land Type covering 10%, 1%, 69%, 15% and 5% of the landscape. Slopes range from 2 - 5% in terrain unit 1, > 100% in terrain unit 2, 25 - 80% in terrain unit 3, 2 - 6% in terrain unit 4 and 0 - 4% in terrain unit 5. Rocks

cover 50% of terrain unit 1, 100% of terrain unit 2, 40% of terrain unit 3, 10% of terrain unit 4 and 30% of terrain unit 5. The A-horizon consists of fine sand to sandy loam soils, while sandy clay-loam to clayey soils may occur in the B-horizon. The soils are derived from mudstone, siltstone and sandstone of the Beaufort Group and sandstone, siltstone and shale of the Ecca Group, Karoo Sequence. It is important to note that crests (where the bulk of the proposed developed will occur) cover only approximately 10% of the landscape.

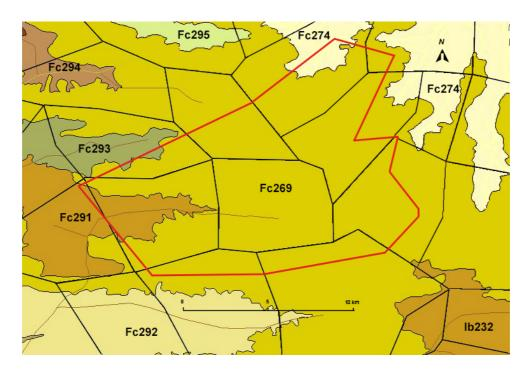


Figure 11. Land Types in the vicinity of the Kudusberg WEF (site outlined in red).

4.6 Critical Biodiversity Areas (CBAs), Ecological Support Areas (ESAs) and Other Natural Areas (ONAs)

Critical Biodiversity Areas are areas required to meet biodiversity targets for ecosystems, species or ecological processes. An ESA is not essential for meeting biodiversity targets but plays an important role in supporting the ecological functioning in a CBA.

In the Northern Cape there is only a small area classified as a CBA, with most of the area classified as an ESA and small sections classified as ONAs (Namakwa Biodiversity Sector Plan 2016) (Figure 12).

Mapping of the CBAs in the Western Cape changed quite markedly from 2010 to 2017 (Figure 12b & c). In 2010 almost the entire section of the Kudusberg site, located in the Western Cape, was classified as a CBA (biodiversityadvisor.sanbi.org; Kirkwood *et al.*, 2010), whereas the area covered by a CBA in 2017 is substantially smaller and covers isolated patches in the northern, western and central sections of the site. Rivers and streams were mapped as ESAs in the Western Cape in 2017.

Furthermore, mapping of the Northern Cape and Western Cape CBAs and ESAs do not appear to match and different criteria were obviously applied.

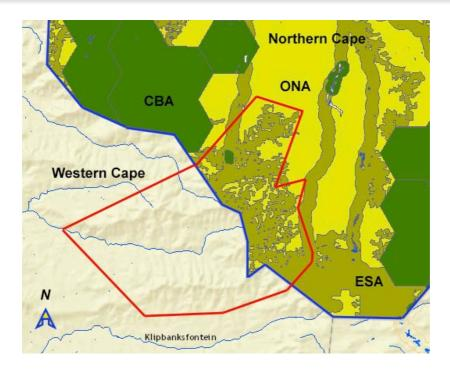


Figure 12a. Critical Biodiversity Areas (dark green), Ecological Support Areas (olive green) and Other Natural Areas identified (yellow) in the study area (Northern Cape) (biodiversityadvisor.sanbi.org).



Figure 12b. Critical Biodiversity Areas (dark green), Ecological Support Areas (olive green) and Other Natural Areas (white) identified in the study area (Western Cape) according to the CBA mapping in 2010 (biodiversityadvisor.sanbi.org; Kirkwood *et al.*, 2010). The 2010 mapping of CBAs is not used in the current report. The SEA Sensitivity map (CSIR, 2015) was however based on this outdated mapping.

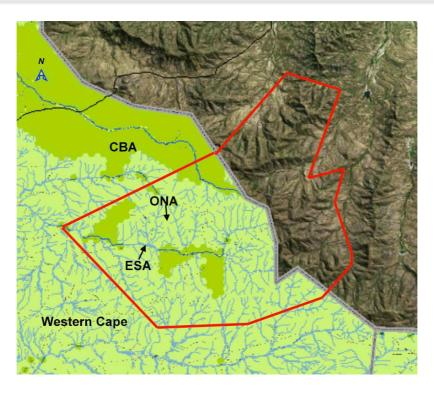


Figure 12c. Critical Biodiversity Areas (green), Ecological Support Areas (light blue) and Other Natural Areas (lime green) identified in the study area (Western Cape) according to the CBA mapping in 2017 (biodiversityadvisor.sanbi.org; Pool-Stanvliet *et al.*, 2017).

4.7 Sensitivity mapping according to the SEA

In the SEA for wind and solar photovoltaic energy in South Africa, the terrestrial and aquatic sensitivity in the Komsberg REDZ was scored by taking the following parameters into account (Skowno *et al.*, 2015):

- Land cover;
- Aquatic features and associated buffers;
- Protected areas;
- SKEP Expert Derived Priority Areas;
- Riverine rabbit habitat;
- Topographic features;
- NPAES priority areas;
- Sensitive vegetation;
- Regional endemism;
- Western Cape Critical Biodiversity Areas; and
- Namakwa Critical Biodiversity Areas.

The absolute sensitivity map for the study area indicated that the rivers in the area were scored 16-21 (blue, red and purple), the Oliviersberg has a score of 11 (salmon), while the remainder of the mountainous areas were scored as 6-9 (light and dark green). The plains were scored 1 (lime green) (Figure 13). All scores above 10 were regarded as very high; those from 6 - 10 were high; those from 1 - 5 were medium; and a score of 0 was classified as low (Figure 13).

Although the one criterium included in the SEA sensitivity map is outdated (Western Cape Critical Biodiversity Areas), the other criteria are still relevant and consequently useful information can still be gleaned from the

map.

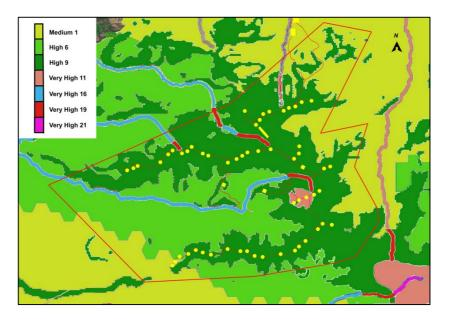


Figure 13: Simplified Absolute Sensitivity map for Kudusberg WEF as scored in the Strategic Environmental Assessment (Skowno *et al.,* 2015). Development infrastructure in yellow and roads in red.

4.8 Mapping of National Protected Area Expansion Strategy (NPAES)

Only a small portion in the southwestern part of the study area falls into an area earmarked for further expansion of National Protected Areas (NPAES 2010) (Figure 14).

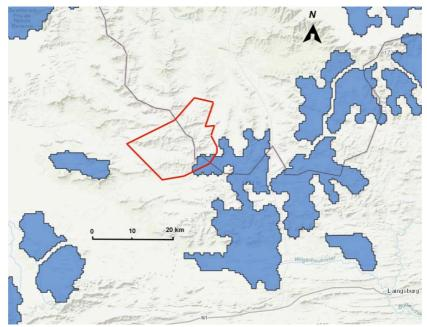


Figure 14. Areas earmarked for the National Protected Area Expansion Strategy in the vicinity of the Kudusberg WEF (site outlined in red).

5. VEGETATION

5.1 Introduction

Phytogeographically, the study area falls in the Cape and the Karoo – Namib Regional Centres of Endemism (White, 1983). The vegetation types in the region fall in the Succulent Karoo and Fynbos Biomes (Rutherford and Westfall, 1986; Mucina and Rutherford, 2006), and specifically in the Karoo Renosterveld Bioregion (F09) and Rainshadow Valley Karoo Bioregion (SKv).

5.2. Vegetation types (Mucina and Rutherford, 2006)

Various vegetation types occur in the region of which the Koedoesberge-Moordenaars Karoo (SKv 6) and the Central Mountain Shale Renosterveld (FRs 5) cover the study site (Mucina and Rutherford, 2006) (Figure 15).

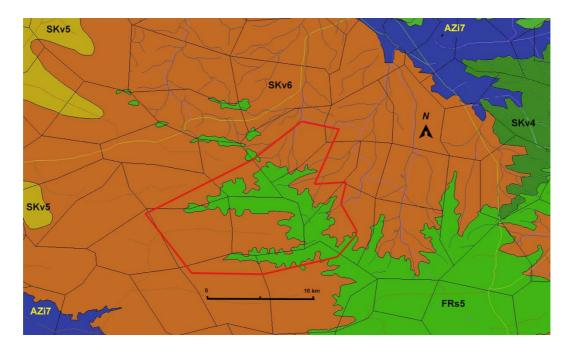


Figure 15. Vegetation types in the vicinity of the Kudusberg WEF (indicated in red) (Mucina and Rutherford, 2006). SKv4 = Tanqua Escarpment Shrubland; SKv5 = Tanqua Karoo; SKv6 = Koedoesberge – Moordenaars Karoo; AZi7 = Tanqua Wash Riviere; FRs5 = Central Mountain Shale Renosterveld.

Koedoesberge – Moordenaars Karoo (SKv 6)

This vegetation type occurs on the low mountain ranges bordering the southern Tanqua Karoo in the vicinity of Laingsburg and Merweville. The slightly undulating to hilly landscape is covered by low succulent scrub and some tall shrubs. The geology consists mainly of mudstone, but also shale and sandstone of the Beaufort and Ecca Groups (Mucina and Rutherford, 2006).

The succulent shrubs are represented by *Hereroa odorata, Antimima fergusoniae, Mesembryanthemum noctiflorum, Crassula nudicaulis, Euphorbia rhombifolia, Hoodia gordonii, Monsonia crassicaule* and *Tylecodon reticulatus.* Dwarf shrubs include *Pteronia incana, Aptosimum spinescens, Asparagus capensis, Chrysocoma ciliata, Eriocephalus africanus, Felicia filifolia, Justicia spartioides, Pteronia glauca* and *Tetraena retrofracta.*

Geophytes are represented by Drimia intricata, Geissorhiza karooica and Romulea eustinii. The grass layer consists of Aristida adscensionis, Aristida diffusa, Ehrharta calycina, Enneapogon scaber, Fingerhuthia africana, Stipagrostis ciliata and Stipagrostis obtusa. A number of endemic species occur in this vegetation types, e.g. Antimima karroidea, Calamophyllum teretiusculum, Drosanthemum comptonii, Lachenalia comptonii and Strumaria undulata (Mucina and Rutherford, 2006).

The vegetation type is regarded as "least threatened" and only a small portion is conserved in the Gamkapoort Nature Reserve.

Central Mountain Shale Renosterveld (FRs 5)

This vegetation type is located on the southern and southeastern slopes of the Klein-Roggeveldberge and Komsberg below the Roggeveld section of the Great Escarpment, facing the Moordenaars Karoo. The terrain consists of slopes and broad ridges of low mountains and escarpments, with tall shrubs dominated by renosterbos and other non-succulent Karoo shrubs and with a rich geophytic flora. The soils are clayey and derived from mudstones and subordinate sandstone of the Beaufort Group (Mucina and Rutherford, 2006).

The shrubland is dominated by *Dicerothamnus rhinocerotis*. Other shrub and dwarf shrub species include *Amphiglossa tomentosa, Asparagus capensis, Chrysocoma ciliata, Diospyros austro-africana,* various *Eriocephalus* spp., *Euryops imbricatus, Felicia muricata, Galenia africana, Helichrysum dregeanum, Lycium cinereum, Nenax microphylla, Pentzia incana, Osteospermum sinuatum* and *Roepera spinosa*. Succulent shrubs and herbs are represented by *Delosperma subincanum, Euphorbia stolonifera, Tylecodon reticulatus, Tylecodon wallichii, Crassula muscosa* and *Curio radicans*. The forb layer is characterised by *Dianthus caespitosus, Heliophila pendula* and *Osteospermum acanthospermum. Bulbine asphodelioides, Drimia intricata, Othonna auriculifolia* and *Oxalis obtusa* are prominent geophytes in this vegetation type. The conspicuous grass species include *Ehrharta calycina, Karroochloa purpurea* and *Tenaxia (=Merxmuellera)* spp. (Mucina and Rutherford, 2006).

The vegetation type is regarded as "least threatened" and none is conserved in statutory or private conservation areas. It does not appear to have any endemic species.

5.3 Vegetation units (associations, sub-associations and variants) (Van der Merwe *et al.*, 2008a, 2008b)

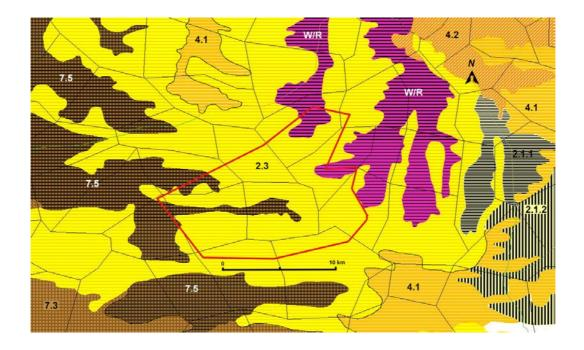
The vegetation of the Hantam – Tanqua – Roggeveld subregion was described by Van der Merwe *et al.* (2008a, 2008b) (Figure 16). The vegetation occurs at the transition between the Fynbos Biome and the Succulent Karoo Biome and elements of both biomes are represented in the subregion.

The Fynbos Biome related vegetation units that are found in the study area include:

- 1. *Galenia africana Dicerothamnus rhinocerotis* Mountain Renosterveld (Variant 2.1.1)
- 2. Oedera genistifolia Dicerothamnus rhinocerotis Mountain Renosterveld (Variant 2.1.2)
- 3. *Tenaxia (=Merxmuellera) stricta Dicerothamnus rhinocerotis* Mountain Renosterveld (Subassociation 2.3)

The Succulent Karoo Biome related vegetation units that are found in the study area include:

- 4. *Montinia caryophyllacea Pteronia glauca* Roggeveld Escarpment Karoo (Subassociation 4.1)
- 5. *Galenia africana Pteronia glauca* Escarpment Karoo (Subassociation 4.2)
- 6. Malephora crassa Mesembryanthemum noctiflorum Tanqua Karoo (Subassociation 7.3)



7. Ruschia intricata – Mesembryanthemum noctiflorum Tanqua Karoo (Subassociation 7.5).

Figure 16. Vegetation map of the Kudusberg WEF region (Van der Merwe *et al.*, 2008a, 2008b) (site outlined in red).

Legend:

2.1.1 = Galenia africana – Dicerothamnus rhinocerotis Mountain Renosterveld

- 2.1.2 = Oedera genistifolia Dicerothamnus rhinocerotis Mountain Renosterveld
- 2.3 = Tenaxia (=Merxmuellera) stricta Dicerothamnus rhinocerotis Mountain Renosterveld
- 4.1 = Montinia caryophyllacea Pteronia glauca Roggeveld Escarpment Karoo
- 4.2 = Galenia africana Pteronia glauca Escarpment Karoo
- 7.3 = Malephora crassa Mesembryanthemum noctiflorum Tanqua Karoo
- 7.5 = Ruschia intricata Mesembryanthemum noctiflorum Tanqua Karoo
- W/R = Windheuwel/Rooiheuwel mosaic

The Windheuwel/Rooiheuwel mosaic (W/R) is spatially diverse and consists of vegetation units 4.1, 4.2 on the rocky ridges and 7.3 on the brackish plains.

A brief description of the vegetation units, according to Van der Merwe (2008a; 2008b), in the study area is presented below:

1. Galenia africana – Dicerothamnus rhinocerotis Mountain Renosterveld (Variant 2.1.1)

This vegetation unit is floristically very diverse and occurs on the mudstones of the Beaufort Group and the shales of the Ecca Group (Figure 16). It occurs on undulating terrain at an altitude ranging from 600 m to 1300 m above sea level. A high shrub cover is present, resulting primarily from the presence of *Dicerothamnus rhinocerotis* as well as the diagnostic species *Galenia africana*. Various annual species such as *Cotula nudicaulis, Polycarena aurea, Erodium cicutarium, Leysera tenella* and the annual grass *Bromus pectinatus* are present.

2. Oedera genistifolia – Dicerothamnus rhinocerotis Mountain Renosterveld (Variant 2.1.2)

This variant occurs on the mudstones of the Beaufort Group in the Klein Roggeveld Mountains (Figure 16). It is

found at altitudes from 1000 m to 1300 m above sea level on level terrain to gentle slopes. The high shrub cover is primarily the result of the presence of *Dicerothamnus rhinocerotis* as well as *Oedera genistifolia* and *Euryops lateriflorus*. *Tenaxia (Merxmuellera) stricta* dominates the grass component of this variant.

3. *Tenaxia (=Merxmuellera) stricta – Dicerothamnus rhinocerotis* Mountain Renosterveld (Subassociation 2.3)

This vegetation unit is located in the Roggeveld Mountains and includes the higher-lying vegetation of the Koedoesberg and Basterberg Mountains and according to Figure 16 covers most of the site. It occurs on the mudstones of the Beaufort Group and the shales of the Ecca Group, and occasionally on dolerites. The high-lying gentle to moderately steep slopes are covered with stones and boulders. The altitude ranges from 900 to 1600 m above sea level. The renosterbos, *Dicerothamnus rhinocerotis*, the grass, *Tenaxia stricta*, and the dwarf shrub, *Chrysocoma ciliata*, are the dominant species. Other species present include *Asparagus capensis*, *Euryops lateriflorus* and *Eriocephalus ericoides*.

4. *Montinia caryophyllacea – Pteronia glauca* Roggeveld Escarpment Karoo (Subassociation 4.1)

This vegetation unit (part of the W/R mosaic which occurs in the north and northeast of the site) characterises the rocky west-facing slopes of the Roggeveld Mountains and occurs at intermediate altitudes of 700 to 1100 m above sea level (Figure 16). It occurs on gentle to moderate, and sometimes steep slopes with a high rock cover. The vegetation is characterised by a high shrub cover, while grasses and annuals are usually absent. The vegetation is dominated by *Pteronia glauca*, with *Montinia caryophyllacea* and *Tylecodon wallichii* the other prominent species.

5. *Galenia africana – Pteronia glauca* Escarpment Karoo (Subassociation 4.2)

This vegetation unit (part of the W/R mosaic) is located on the rocky slopes of the Hantam Mountain, the Platberg escarpment and the slopes where the Roggeveld and Klein Roggeveld Mountains meet (Figure 16). It is also found between the Roggeveld and Koedoesberg Mountains in the vicinity of the farms Windheuwel and Rooiheuwel at altitudes ranging from 700 to 1200 m above sea level. Ecca shales and dolerite intrusions predominate in this vegetation unit. The shrub cover is high while the grass and annual forb components are not well represented. *Pteronia glauca, Pentzia incana, Eriocephalus ericoides, Osteospermum sinuatum* and *Galenia africana* are the prominent species in this unit.

6. *Malephora crassa – Mesembryanthemum noctiflorum* Tanqua Karoo (Subassociation 7.3)

This vegetation unit (part of the W/R mosaic occurring in the north and northeast of the site) is found predominantly on brackish plains at the southern extreme of the Tanqua Basin, i.e. Ceres Karoo, and between the Roggeveld and Koedoesberg Mountains. Shales of the Ecca Group and Dwyka tillites are found in these areas. The altitude ranges from 200 to 1000 m above sea level. The shrub cover is moderate while grasses and annual forbs are mostly absent. Prominent species include *Malephora crassa, Atriplex lindleyi, Ruschia intricata, Mesembryanthemum noctiflorum, Salsola tuberculata* and *Pteronia pallens*.

7. Ruschia intricata – Mesembryanthemum noctiflorum Tanqua Karoo (Subassociation 7.5)

This vegetation unit is located at the foothills of the Koedoesberg Mountains on Ecca shales and occurs in the central valley in the study site. The level to gently sloping ridges, have a low rock cover. The shrub cover is moderate while grasses and annual forbs are usually absent. The dominant species are *Ruschia intricata* and *Mesembryanthemum noctiflorum*.

5.4 Plant associations on the Kudusberg study site

The vegetation at the site was surveyed 17 to 20 July and 5 to 13 September 2018 and classified into associations, subassociations and variants (Appendix C; Figure 17). Six physiognomic terrain types were identified that are floristically identifiable, i.e. (1) cliffs; (2) the mountain crests, upper plateaux and upper slopes; (3) the midslopes and mid-plateaux; (4) footslopes and lower plateaux; (5) plains; and (6) drainage lines (mountain streams and rivers in the valleys).

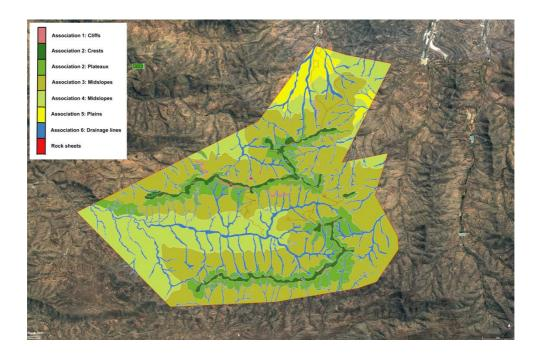


Figure 17. Vegetation map of the Kudusberg WEF.



Figure 18. Typical landscape of the Kudusberg WEF in the Koedoesberg – Oliviersberg region.

Overall, the vegetation of the mountains on site is dominated by leaf succulents and karroid dwarf shrubs such as Ruschia spp., Eriocephalus spp., Pteronia spp., Euryops spp., Crassula spp., Pelargonium spp., Tylecodon spp., Amphiglossa tomentosa, Leipoldtia schultzei, Pentzia incana, Hirpicium alienatum, Asparagus capensis, Galenia africana and Hermannia cuneifolia (Figure 18).

The rivers and streams are characterised by trees and shrubs such as *Searsia lancea, Vachellia karoo, Lycium cinereum, Diospyros austro-africana* and *Searsia undulata*. Other prominent species include *Galenia africana, Salvia disermas, Melianthus comosus, Chrysocoma ciliata, Stachys rugosa, Berkheya heterophylla, Ehrharta longiflora* and *Ehrharta delicatula*.

The different plant associations and subassociations of the Kudusberg site are described below (see Appendix C for the diagnostic table):

1. Searsia undulata cliffs

Along the mountain slopes and along the major drainage lines, rocky cliffs that are poorly covered by vegetation occur locally (Figure 19a & b). Many of the plant species also occur on other rocky outcrops in the area. Plant species recorded include *Searsia undulata*, *Diospyros austro-africana*, *Dicerothamnus rhinocerotis*, *Tenaxia stricta*, *Wiborgia sericea*, *Eriocephalus africanus*, *Pteronia incana*, *Ruschia intricata*, *Amphiglossa tomentosa*, *Aloe microstigma* and *Euryops lateriflorus*.



Figure 19a. An example of the cliffs along the midslopes of the mountains (Association 1).



Figure 19b. Association 1: The typical habitat along the cliffs in the region.

2. *Ruschia divaricata* mountain crests/plateaux

The mountain crests, plateaux and upper slopes are characterised by many leaf succulents of the Aizoaceae such as *Mesembryanthemum* spp., *Ruschia* spp. and *Leipoldtia schultzei* (Figure 20a & b). Other prominent species include *Dicerothamnus rhinocerotis, Eriocephalus* spp., *Amphiglossa tomentosa, Pteronia* spp., *Pelargonium* spp., *Euryops lateriflorus, Euryops imbricatus, Tylecodon wallichii, Tylecodon reticulatus, Babiana cuneata, Euphorbia stolonifera, Asparagus capensis* and *Wiborgia sericea*.



Figure 20a. Association 2: Dwarf shrubs on the mountain crests dominated by leaf-succulents of the Mesembryanthemaceae, e.g. *Ruschia divaricata* and *Leipoldtia schultzei* and various *Pteronia* spp.



Figure 20b. Association 2: Typical dwarf shrub vegetation of the mountain crests and plateaux with *Ruschia spinosa, Euryops imbricatus* and *Dicerothamnus rhinocerotis* some of the prominent species.

Three subassociations are distinguished:

2a. Dicerothamnus rhinocerotis – Ruschia divaricata upper mountain crests/plateaux

This subassociation occurs at high altitudes and is characterised by *Dicerothamnus rhinocerotis, Pteronia incana, Ruschia spinosa, Tylecodon* spp., *Drimia capensis, Rosenia oppositifolia, Pteronia* spp., *Babiana cuneata* and *Euryops lateriflorus*. Three variants are distinguished in this subassociation but are not described (see Appendix C).

2b. Antimima spp. – Ruschia divaricata mountain crests/plateaux

This subassociation occurs on the crest/plateaux and prominent species include *Ruschia centrocapsula, Ruschia divaricata, Antimima spp., Ruschia spinosa, Tylecodon reticulatus, Euryops lateriflorus, Crassula vaillantii, Stomatium villetii* and *Ehrharta calycina*.

2c. Felicia filifolia – Ruschia divaricata mountain crests/plateaux and upper slopes

On some of the mountain plateaux and crests the species diversity is relatively low with many species of higher altitudes that are not present. Prominent species include *Ruschia divaricata, Euphorbia loricata, Felicia filifolia, Cotyledon orbiculata, Euphorbia rhombifolia, Crassula deltoidea, Pelargonium abrotanifolia* and *Othonna rechingerii.*

3. *Lapeirousia plicata – Euryops multifidus* midslopes to upper slopes

Plant species prominent in the vegetation on the terraces and midslopes include: *Lapeirousia plicata, Euryops multifidus, Eriocephalus purpureus, Felicia filifolia, Pteronia glauca, Gazania heterochaeta, Monsonia crassicaule, Amphiglossa tomentosum, Aptosimum spinescens, Eriospermum capense, Crassula deltoidea, Ruschia spinosa, Leipoldtia schultzei* and Galenia africana (Figure 21).



Figure 21. Association 3: Rocky midslopes with dwarf shrubs dominating the landscape. *Euryops multifidus, Eriocephalus decussatus* and *Ruschia spinosa* are some of the prominent species.

4. Leipoldtia schultzei – Euphorbia mauritanica lower slopes

The vegetation on the lower slopes of the mountains is characterised by species such as *Euphorbia* mauritanica, Aloe microstigma, Searsia undulata, Felicia filifolia, Crassula umbella, Cotyledon orbiculata, Pelargonium magenteum, Chrysocoma ciliata, Nenax cinerea, Galenia africana, Leipoldtia schultzei and Ruschia spinosa (Figure 22a & b).



Figure 22a. Association 4: Gentle footslopes with *Leipoldtia schultzei, Felicia filifolia* and *Chrysocoma ciliata* the prominent species.



Figure 22b. Association 4: *Euphorbia mauritanica* and *Pelargonium magenteum* characterise the lower north-facing slopes of the mountains.

5. *Pteronia pallens* plains

These plains occur in the north along the northern access route and are dominated by *Pteronia pallens* and *Ruschia spinosa*. Other species of note include *Tylecodon wallichii*, *Vachellia karroo*, *Lycium horridum*, *Pentzia incana* and *Galenia africana* (Figure 23).



Figure 23. Northern plains dominated by the dwarf shrub *Pteronia pallens*.

6. Searsia lancea - Vachellia karroo drainage lines



Figure 24a. Some tree cover occurs along the rivers in the valleys with *Searsia lancea, Vachellia karroo* and *Searsia undulata* the prominent species.



Figure 24b. Trees and shrubs are less prominent along the rocky drainage lines higher up the mountain slopes.

The rivers in the valleys are differentiated by the presence of trees such as *Searsia lancea, Vachellia karoo, Lycium cinereum, Diospyros austro-africana* and *Searsia undulata* (Figure 24a & b). Other prominent species include *Galenia africana, Salvia disermas, Melianthus comosus, Arctotheca calendula, Pteronia* spp., *Chrysocoma ciliata, Stachys rugosa, Berkheya heterophylla, Gomphocarpus fruticosus, Oxalis pes-caprae, Ursinia nana,* and the grasses *Fingerhuthia africana, Ehrharta longiflora and Ehrharta delicatula*.

5.5 Sensitivity of vegetation to climate change

Information as to how the vegetation in the study area will respond to climate change is currently still lacking. Higher temperatures and reduced rainfall would probably negatively affect SCC. In mountainous landscapes, such as the Kudusberg site, there are generally many small microhabitats where a favourable microclimate for a particular species might be available. For example, Scherrer and Körner (2011) found that local plant distribution patterns were associated with topographically induced mosaics of micro-climates. In afromontane regions, they suggested that suitable topohabitats can provide microclimate refugia over relative short distances and in spatially small areas for a species. This would imply that vegetation change due to climate change will be a fairly slow process in such regions.

6. FLORA

6.1 Threats

Loss of habitat is regarded as the foremost cause of loss of biodiversity. Development (or change in land use) usually contributes to habitat loss and degradation in many biodiversity important areas. Much of the impact can be minimized through careful planning and avoidance of sensitive areas.

6.2 Vegetation types

Both major vegetation units occurring on site are classified as "Least Threatened" by Mucina and Rutherford (2006) and NEM:BA (2011).

6.3 Checklist

The study area has been very poorly collected botanically. In the two quarter degree grids in which the study area falls (3220 CC and 3220 DD) only 131 plant taxa are listed on the South African Biodiversity Institute's website (SANBI: newposa.sanbi.org – accessed 25 July 2018). Among the reasons for the poor collection are the lack of access routes and the absence of conservation areas, since most botanical specimens are collected along roads or in conservation areas. The list provided in Appendix A, therefore includes the four quarter degree grids 3220 CA; 3220 CB; 3220 CC and 3220 CD to provide a more representative list of species that could potentially occur in the study area. These four grid squares combined, list 255 species.

Two previous major botanical studies were conducted in the general area, *viz.* the study by Van der Merwe *et al.* (2008a, 2008b) and the study by Clark *et al.* (2011). Van der Merwe *et al.* (2008a, 2008b) classified the vegetation of the entire Roggeveld, Tanqua and Hantam area and the species list generated for the Koedoesberge and Oliviersberg region (88 taxa) were extracted and included in the list in Appendix A. In their study Clark *et al.* (2011) provided a checklist of plant species for the Roggeveld – Komsberg Escarpment (486 taxa) and reviewed the endemics and near-endemics of the Hantam – Roggeveld Centre of Endemism.

Including all species/taxa from the above-mentioned degree squares, the studies by Van der Merwe *et al.* (2008a, 2008b), Clark *et al.* (2001) and the current site visit (333 taxa recorded), a total of 792 taxa could be present in the study area (Appendix A).

At the time of the first site visit (17 - 20 July 2018) a relatively small percentage of the species were flowering and consequently the identification of many species was hampered. The second site visit was undertaken from 5 - 13 September 2018, and between these two site visits the flowering times of most of the SCC were covered (see section 6.4 for flowering times). Some species, however, do only flower from October onwards.

6.4 Threatened and rare plant species

Red Data Lists are a source of information for decision-makers. Where possible, species threatened by habitat destruction need to be conserved through mechanisms that conserve the entire ecosystem.

The Threatened Species Programme website (redlist.sanbi.org) of SANBI; the National Forests Act (Act No. 84 of 1998); the National Environmental Management: Biodiversity Act (Act No. 10 of 2004); CITES (2017)

appendices; and the lists of protected species of the Northern Cape Nature Conservation Act (Act No. 9 of 2009); and the Western Cape Nature and Environmental Conservation Ordinance, 1974 (No. 19 of 1974, as amended 2000) were consulted to classify the species in the study area into the relevant IUCN or protected categories (Appendix A).

6.4.1 Threatened IUCN Categories

Twenty-seven plant species are classified as threatened according the IUCN Red List Categories (version 3.1). These species (the term species is used here in a general sense to denote species, subspecies and varieties) are listed in Table 7, together with the reasons given for the classification by the Threatened Species Programme and an evaluation of the likelihood of occurrence in the study site, based on available knowledge of the distribution pattern of the species. Two of the species are classified as Critically Endangered; five as Endangered; and twenty-one as Vulnerable.

The threatened species listed in Table 7 are dominated by geophytic species (50% of all threatened species listed for the study area) in particular of the family Iridaceae. With the exception of *Oxalis lineolata* and *Mesembryanthemum tenuiflorum* none of these species have been recorded in the four quarter degree grids closest to the study site (3220 CA; 3220 CB; 3220 CC and 3220 CD). The rest of the threatened species in Table 7 (except for *Mesembryanthemum tenuiflorum*) were all recorded by Clark *et al.* (2011) for the Roggeveld – Komsberg escarpment lying to the north of the study area. *Mesembryanthemum tenuiflorum* was listed by Van der Merwe *et al.* (2008). Due to the poor collection in the vicinity of the study site, knowledge as to whether these species do in fact occur in the study area is currently not available. After considering the known distribution of these species, it was presumed that only one Endangered and 11 Vulnerable species listed in Table 7 was likely to occur in the study area. None of the IUCN 'threatened' species were encountered during the site visits. The flowering times of most of these species were covered by the field visits to the study area, or alternatively the species could easily be identified without flowers e.g. *Cliffortia arborea*.

Critically Endangered:	Justification for classification	Flowering	
		time	occurrence and
			whether the species was encountered
D 1 11:0		6 0 1	during the site visits
Romulea albiflora	Known from three collections from one continuous subpopulation. Part of the	Sep - Oct	Unlikely;
IRIDACEAE	subpopulation was lost to cereal cultivation and the rest occurs on the edge of a		known distribution is
	ploughed field. There are fewer than 250 mature individuals extant and decline		further north.
	due to crop cultivation is continuing.	_	Not recorded.
Secale strictum subsp.	A range-restricted species that was once common on the Roggeveld, but is now	Dec	Unlikely;
africanum	known from one subpopulation on a farm, where there are fewer than 50 mature		known distribution is
POACEAE	individuals. This taxon has experienced severe declines due to overgrazing and		further north.
	poor veld management. It is cultivated and several attempts are being made to		Not recorded.
	reintroduce it to other properties on the Roggeveld.		
Endangered:			
Daubenya aurea	Plants at four to five locations continue to decline due to ongoing expansion of	Sep	Unlikely;
HYACINTHACEAE	crop cultivation and overgrazing.		known distribution is
			further north.
			Not recorded.
Ixia thomasiae	A rare, and highly restricted species, known from two to three locations and	Sep - Nov	Unlikely;
IRIDACEAE	declining due to ongoing habitat loss to crop cultivation.		known distribution is
			further north.
			Not recorded.
Oxalis lineolata	A range-restricted species and only known from three locations, within a small	May - Jun	Unlikely;
OXALIDACEAE	area around Doornbosch. There is continuous decline as a result of habitat loss		known distribution is
	due to expanding crop cultivation. The species is estimated to have a population		further northwest.
	size between 150-300 individuals.		Not recorded.
Oxalis marlothii	A range-restricted species, occurring at two to three locations and declining due	Sep - Oct	Possible; known

Table 7: List of Critically Endangered, Endangered and Vulnerable species which could possibly occur in the study area (distribution according to Red List of Threatened Plants redlist.sanbi.org; accessed 9 August 2018)

OXALIDACEAE	to ongoing habitat loss and degradation.		distribution is quite
			close to study site. Not recorded.
Polhillia involucrata FABACEAE	A range-restricted Roggeveld endemic, this species has been recorded from three subpopulations that occur at two locations. Habitat loss in the past has occurred due to crop cultivation and livestock grazing. Being highly palatable, this species continues to experience ongoing decline as a result of overgrazing.	Jan	Unlikely; known distribution is further north. Not recorded.
Vulnerable:			
Asparagus mollis ASPARAGACEAE	A rare and poorly known species with a restricted range. There are fewer than 10 locations, and it continues to decline due to ongoing habitat loss in the Overberg. Subpopulations in the northern part of the range are not threatened only the population in the Overberg is threatened.	Jan	Not threatened in current study area. Not recorded.
Carex acocksii CYPERACEAE	One known location is potentially threatened by livestock overgrazing.	Oct – Nov	Unlikely; known distribution quite far north of the study site. Not recorded.
Cliffortia arborea ROSACEAE	Fewer than 10 known locations. Continues to decline due to inappropriate fire management and harvesting for firewood.	Oct - Dec	Could possibly occur. Not recorded.
Delosperma sphalmanthoides AIZOACEAE	A rare, localized habitat specialist, known from two to three locations and potentially threatened by habitat degradation due to overstocking of rangelands for livestock.	Aug	Could possibly occur; known distribution is further east. Not recorded.
Diascia lewisiae SCROPHULARIACEAE	Known from five small subpopulations that together consist of fewer than 1000 mature individuals. Four of the five subpopulations occur on private land and are potentially threatened by crop cultivation and road widening.	Aug - Sep	Unlikely; known distribution far north- west of study site. Not recorded.
Geissorhiza spiralis IRIDACEAE	Three known locations are potentially threatened by livestock overgrazing and soil erosion.	Jul - Sep	Could possibly occur; known distribution is further north. Not recorded.
Gethyllis pectinata IRIDACEAE	Known from one location. Potentially threatened by overgrazing and illegal bulb collecting.	Dec	Unlikely; known distribution quite far northwest of study site. Not recorded.
Helictotrichon barbatum POACEAE	Known from three disjunct locations and potentially threatened by overgrazing.	Nov	Could possibly occur, but preferred habitat is lower mountain slopes, where WEF development is limited. Not recorded.
Helictotrichon namaquense POACEAE	Acocks (1990) indicates that this taxon had a very similar distribution to <i>H. barbatum</i> occurring on all the Karoo mountains i.e. Bokkeveld, Kamiesberg, Roggeveld and Hantamsberg, but stated that it had disappeared from much of its range due to overgrazing. The species was rediscovered in 1986 in the Roggeveld where it was common along the roadside verges but declining due to being heavily grazed.	Sep	Could possibly occur. Not recorded.
Hesperantha hantamensis IRIDACEAE	Known from one location. Even though locally common and partly conserved in a nature reserve, it was and remains potentially threatened by dam expansion and road widening.	Jul - Sep	Unlikely, known distribution quite far northwest of the study site. Not recorded.
Hesperantha purpurea IRIDACEAE	Known from the type locality. Threatened by livestock overgrazing and trampling.	Sep	Unlikely; known distribution quite far northwest of the study site. Not recorded.
Ixia rivulicola IRIDACEAE	A localized habitat specialist, and potentially threatened by habitat degradation and disturbance due to crop cultivation and dam construction.	Oct - Nov	known distribution is further north. Not recorded.
Jamesbrittenia incisa SCROPHULARIACEAE	Known from seven locations. Declining in habitat quality and number of mature individuals due to livestock grazing.	Sep	Unlikely; known distribution is further north and east. Not recorded.
Lachenalia longituba HYACINTHACEAE	A range-restricted and localized habitat specialist, known from five locations and potentially threatened by habitat loss and degradation.	Apr - Jun	Could possibly occur. However, occurs in seasonally wet, boggy sites – a habitat that would have been

			highlighted in aquatic study. Not recorded.
Lachenalia schelpei HYACINTHACEAE	Known from one location. Not currently declining but potentially threatened by crop cultivation and overgrazing by goats.	Jun - Sep	Unlikely; known distribution is further north. Not recorded.
Lotononis venosa FABACEAE	Few known locations. Some of the habitat has been transformed for crop cultivation in the past. Further agricultural expansion and overgrazing by livestock are potential threats.	Sep	Could possibly occur. Not recorded.
Mesembryanthemum tenuiflorum AIZOACEAE	Habitat at five to 10 locations is declining due to mining.	Aug	Unlikely Not recorded.
Octopoma nanum AIZOACEAE	A localized habitat specialist with fewer than 10 known locations and declining due to overgrazing by livestock and game.	Nov	Could possibly occur. Found on flats and gentle slopes with loamy soils and sparse quartz grave. Not recorded.
Romulea hallii IRIDACEAE	A Roggeveld endemic known from two locations. It is potentially threatened by road maintenance and expansion and livestock overgrazing.	Jul - Aug	Could possibly occur. Not recorded.
Romulea membranacea IRIDACEAE	Known from six locations, five of which are threatened by rapidly expanding rooibos tea cultivation.	Jul - Aug	Unlikely; known distribution is further northwest. Not recorded.
Romulea multifida IRIDACEAE	Known from three locations. Potentially threatened by crop cultivation.	Aug	Could possibly occur. Not recorded.

6.4.2 Not threatened IUCN categories but of Conservation Concern

Near Threatened:

Nine species with a Near Threatened status have been recorded in the vicinity of the study area. Among the Near Threatened plant species 80% are geophytic, with most of these geophytes belonging to the Iridaceae.

Ehrharta eburnea	Poaceae	Flowering: Sep- Nov
Geissorhiza karooica (observed on site)	Iridaceae	Flowering: Aug - Sep
Lachenalia whitehillensis (observed on site)	Hyacinthaceae	Flowering: Oct
Manulea incana	Scrophulariaceae	Flowering: Sep - Oct
Pauridia alticola	Hypoxidaceae	Flowering: Jun - Sep
Romulea komsbergensis	Iridaceae	Flowering: Aug - Sep
Romulea subfistulosa	Iridaceae	Flowering: Aug - Oct
Romulea syringodeoflora	Iridaceae	Flowering: Oct
Romulea unifolia	Iridaceae	Flowering: Aug - Sep

Data Deficient:

Twelve species are classified as being Data Deficient, either due to information lacking on the abundance or due to taxonomic difficulties.

Antimima subtruncata	Aizoaceae	Flowering: Sep
Drosanthemum eburneum	Aizoaceae	Flowering: Aug - Sep
Gethyllis uteana	Amaryllidaceae	Flowering: ?
Hesperantha karooica	Iridaceae	Flowering: Sep
Hoodia gordonii (reported on site by landowner)	Apocynaceae	Flowering: Jul - Aug
Ornithogalum niveum	Hyacinthaceae	Flowering: ?
Oxalis hirsuta	Oxalidaceae	Flowering: ?
Oxalis pardalis	Oxalidaceae	Flowering: May - Jun
Pteronia quinqueflora	Asteraceae	Flowering: Jul
Senecio erysimoides	Asteraceae	Flowering: ?

Zaluzianskya marlothii Zaluzianskya sutherlandica Scrophulariaceae Scrophulariaceae Flowering: Oct Flowering: Sep

6.4.3 Not threatened categories recognized by the South African Threatened Species Programme

The species listed in these two categories are not classified as threatened according to the IUCN classification, but are considered to be of conservation concern in a South African context. Two species were classified as Critically Rare and 22 as Rare. Once again geophytes constitute a large proportion of these species.

Critica	ally Rare:		
A	ntimima androsacea	Aizoaceae	Flowering: Aug
Μ	loraea marginata	Iridaceae	Flowering: Nov
Rare:			
A	dromischus humilis	Crassulaceae	Flowering: Mar
A	nisodontea procumbens	Malvaceae	Flowering: ?
A	ntimima emarcescens	Aizoaceae	Flowering: Aug - Sep
Ba	abiana virginea	Iridaceae	Flowering: Jul - Oct
В	ulbine torta (observed on site)	Asphodelaceae	Flowering: Jul - Sep
Cl	leretum lyratifolium (observed on site)	Aizoaceae	Flowering: Aug - Sep
Сі	rassula roggeveldii	Crassulaceae	Flowering: Aug- Oct
Сі	rassula vestita	Crassulaceae	Flowering: Jun - Sep
D	evia xeromorpha	Iridaceae	Flowering: Dec - Jan
Er	riocephalus grandiflorus (observed on site)	Asteraceae	Flowering: Jul - Sep
Ει	uryops marlothii	Asteraceae	Flowering: Jul - Sep
H	esperantha teretifolia	Iridaceae	Flowering: Sep
lx	ia brevituba	Iridaceae	Flowering: Sep
M	1oraea contorta (observed on site)	Iridaceae	Flowering: Sep
\boldsymbol{N}	1oraea fenestrata	Iridaceae	Flowering: Aug - Sep
\boldsymbol{N}	1oraea virgata subsp. karooica	Iridaceae	Flowering: Nov
Pe	ectinaria articulata (A Pectinaria sp. was observed on		
	site, but none of the specimens were flowering)	Apocynaceae	Flowering: May - Nov
Pe	elargonium torulosum	Geraniaceae	Flowering: Nov
R	uschia ceresiana	Aizoaceae	Flowering: ?
St	trumaria karrooica	Amaryllidaceae	Flowering: Mar - Apr
Za	aluzianskya inflata	Scrophulariaceae	Flowering: Jul - Sep
Za	aluzianskya mirabilis	Scrophulariaceae	Flowering: Aug - Sep

Although the loss of a Species of Conservation Concern generally does not alter the patterns or processes of natural systems, in the sense that environmental functions and processes temporarily or permanently cease, the loss of a species is nevertheless regarded as of great biological importance.

6.5 Northern Cape Nature Conservation Act 2009 (Act No. 9 of 2009) (NCNCA)

Lists of Schedules 1 and 2 Flora were consulted to classify the species possibly present at the study site into these categories (Appendix A). Overall, 356 species were classified as either Schedule 1 (Specially protected species) or Schedule 2 (Protected species). The remainder of the species are classified as Schedule 3 (common

indigenous plant species), and 30 species were classified as exotic species although only two species are declared alien invasive species.

- Schedule 1 Specially protected species: 18 species (2% of all species on site)
- Schedule 2 Protected species:
 338 species (43% of all species on site)
- **Comment:** In the NCNCA (2009) (and to a lesser extent WCNECO (2000)), a number of families and genera, for example the family Aizoaceae, (formerly Mesembryanthemaceae) and genera such as *Lessertia, Nemesia, Manulea* and *Oxalis* are listed as either Specially Protected Species or Protected Species. This blank classification may be because of the presence of one or two species of vulnerable or higher status in the genus. Unfortunately, this then includes many species that are either common, or even weedy, e.g. *Galenia africana, Cleretum papulosum, Euphorbia mauritanica* or *Oxalis pes-caprae* that do not need to be awarded special conservation status. Nevertheless, permit applications should be done as required by the Northern Cape Department of Environment and Nature Conservation for all listed species.
- 6.6 Western Cape Nature and Environmental Conservation Ordinance, 1974 (No. 19 of 1974, as amended in 2000) (WCNECO)

In total 222 species (28% of all species on site) (Appendix A) qualified as protected according to the Western Cape Nature and Environmental Conservation Ordinance of 1974, as amended in 2000).

6.7 National Environmental Management: Biodiversity Act (Act No. 10 of 2004) (ToPS lists)

Only two plant species are ToPS-listed for the region, *Romulea albiflora* and *Secale strictum* subsp. *africanum* (Appendix A). None of these species were encountered during the site visits.

6.8 CITES classification (2017 lists)

Appendix I lists species that are threatened with extinction and CITES prohibits international trade in specimens of these species except when the purpose of the import is not commercial, for instance for scientific research. Appendix II lists species that are not necessarily now threatened with extinction but that may become so unless trade is closely controlled. Appendix III is a list of species included at the request of a Party that already regulates trade in the species and that needs the cooperation of other countries to prevent unsustainable or illegal exploitation.

Twenty-two of the species on site (Appendix A) qualify as CITES Appendix II species, this represents 3% of the species on site.

6.9 Centre of Endemism

The term endemic refers to a species that is restricted in its distribution and therefore occurs only in a specific

region. The Hantam – Roggeveld Centre of Endemism (Van Wyk and Smith, 2001) comprises the Hantamberge in the Calvinia District; the Roggeveldberge in the Middelpos and Sutherland Districts; the Komsberg in the Sutherland District; and the western and central Nuweveldberge in the Fraserburg and Merweville Districts. This area is a centre of diversity for the Asteraceae, especially for the genus *Euryops*. Annual Scrophulariaceae are also well represented with several endemic species in the genera *Diascia, Cromidon* and *Zaluzianskya*. Numerous *Selago* species are also local endemics. Most of the endemics however belong to the monocotyledons and are geophytes, particularly in the genera *Hesperantha, Ixia, Babiana, Daubenya, Romulea* and *Lachenalia*. Other families that include many endemics are the Aizoaceae, Oxalidaceae and Poaceae.

According to Mucina and Rutherford (2006) the core vegetation types of the Hantam – Roggeveld Centre of Endemism include the Nieuwoudtville Shale Renosterveld, Roggeveld Shale Renosterveld, Nieuwoudtville – Roggeveld Dolerite Renosterveld, Hantam Plateau Dolerite Renosterveld, Hantam Karoo and Roggeveld Karoo. They proposed the inclusion of the Koedoesberge – Moordenaars Karoo vegetation unit, and the areas adjoining the Tanqua Basin, into this centre.

According to the delineation of the Hantam – Roggeveld of Centre of Endemism by Van Wyk and Smith (2001), the study area does not fall in this centre. However, 150 species (20% of all species on site) possibly occurring in the study area are listed as endemic or near-endemic to the Hantam – Roggeveld Centre of Endemism, as delineated by Clark *et al.* (2011). Twenty-six of the listed endemic species were recorded in the study area in the current study (8% of the species recorded on site). The list is likely to expand substantially after the area has been more fully explored botanically and would probably warrant the inclusion of the Koedoesberge, Oliviersberge and other mountains in the study site in the Hantam – Roggeveld Centre of Endemism. A broader delineation of the centre was also proposed by Mucina and Rutherford (2006) who suggested including the Koedoesberge – Moordenaars Karoo vegetation type into the centre.

6.10 Protected trees (National Forest Act, Act No. 84 of 1998) (NFA 2017)

There are no nationally protected tree species on site.

6.11 Alien (exotic) species

The following 30 species are exotic, with two species classified as Category 1b species:

	U , , ,
Alyssum minutum	Brassicaceae
Amsinckia retrorsa	Boraginaceae
Aster squamatus	Asteraceae
*Atriplex lindleyi subsp. inflata	Amaranthaceae
Atriplex nummularia	Amaranthaceae
Avena barbata	Poaceae
Bromus diandrus	Poaceae
Bromus tectorum	Poaceae
Buglossoides arvensis	Boraginaceae
Capsella bursa-pastoris	Brassicaceae
Carex divisa	Cyperaceae
Chenopodium album	Amaranthaceae
Chenopodium murale	Amaranthaceae
Hordeum murinum subsp. glaucum	Poaceae
Hordeum murinum subsp. leporinum	Poaceae
Lolium temulentum var. temulentum	Poaceae

Malva parviflora Malvaceae Medicago laciniata var. laciniata Fabaceae Medicago polymorpha Fabaceae Polypogon monspeliensis Poaceae *Salsola kali Amaranthaceae Scleranthus annuus Caryophyllaceae Silene cretica Caryophyllaceae Sisymbrium orientale Brassicaceae Sonchus asper subsp. asper Asteraceae Stellaria media Caryophyllaceae Torilis arvensis Apiaceae Vulpia brunoides Poaceae Vulpia muralis Poaceae Vulpia myuros Poaceae *Listed as Category 1b declared invasive species.

7. FAUNA

7.1 Introduction

Lists of animals that could occur or possibly occur on site were sourced from the Animal Demography Unit, University of Cape Town (adu.uct.ac.za) and supplemented by literature such as Mills and Hes (1997), Friedmann and Daly (2004), Skinner and Chimimba (2005) and Bates *et al.* (2014). Animal lists for the full 3220 degree grid were generated. It should be noted that birds, bats and aquatic fauna are not reported on in this report, although a list of the frogs and toads and dragonflies is provided.

7.2 Mammals

Fifty-seven mammal species occur/could potentially occur on the site (Appendix B). These include:

1 golden mole; 3 elephant shrews; 1 aardvark; 1 hyrax; 4 hares and rabbits; 15 rodents; 2 primates; 2 shrews; 18 carnivores; 9 even-toed ungulates; and 1 odd-toed ungulate.

Since the full 3220 grid contains a more diverse array of habitats, not all species are likely to occur in the study area. An estimate of the likelihood of occurrence for the species is indicated in Appendix B. Among the listed mammal species only three have a threatened status.

- The riverine rabbit, *Bunolagus monticularis*, is listed as Critically Endangered, however there is a low likelihood of it being affected by the development, since the habitat of the riverine rabbit is in the riparian vegetation, on alluvial soils, along seasonal rivers and **the development is primarily on the crests of the mountains.** Populations of the riverine rabbit occur between Sutherland and Fraserburg, to the north of the study site, and near Touwsriver, to the southwest. It has also been found in the Anysberg Nature Reserve where it preferred plains with cropland that had been abandoned about 10 years previously. Recent surveys on the Anysberg Nature Reserve could however not verify that the riverine rabbit was still on the reserve.
- The leopard Panthera pardus (Vulnerable) is known to occur in the area, and
- The black-footed cat *Felis nigripes* (Vulnerable) has a high likelihood of occurrence.

Eleven of the species are classified as Specially Protected Species according to NCNCA (19% of all mammal species) and 32 as Protected Species (56%) (Appendix B). The Specially Protected Species are predominantly carnivores, while all moles, elephant shrews, even-toed undulates and most rodents have a Protected Species status.

According to WCNECO only one species (riverine rabbit) is classified as an Endangered Wild Animal (1.8% of all mammal species) and 12 as Protected Wild Animal (21%) (Appendix B). Most of the Protected Wild Animals are even-toed ungulates or carnivores.

7.3 Reptiles

For the 3220 grid, 50 reptiles are listed that could possibly occur at the study site (Appendix B). These include: 3 chelonians;

28 lizards (comprising):
 2 agamas;
 1 chameleon;
 5 cordylids;
 10 gekkos;
 3 gerrhosaurids;
 4 typical lizards;
 3 skinks; and
19 snakes

None of the reptiles have a threatened status and none are classified as Specially Protected Species by NCNCA or Endangered Wild Animals by WCNECO (Appendix B). Seventy-two percent of the reptiles are Protected Species in the Northern Cape (36 of all reptile species) and 70% in the Western Cape (35 of all reptile species).

7.4 Frogs

Six frog species, none of them threatened, could potentially occur in the study area (Appendix B).

7.5 Invertebrates

Lists for butterflies (77 species), lacewings (25 species) and dragonflies (12 species) are provided in Appendix B. None of these groups contain any threatened species although *Lepidochrysops bacchus* (butterfly) is classified as Schedule 2 in the Western Cape Ordinance (WCNECO, 1974, as amended 2000).

Five scorpion species could potentially occur on site (Appendix B).

8. ECOLOGICAL SENSITIVITY ANALYSIS

8.1 Introduction

Sensitivity is the vulnerability of a habitat to any impact, for example a dune, wetland or ridge system would be more vulnerable to development than would a sandy plain. Several features of the site were identified and assessed to derive a sensitivity score:

- threatened status of the regional vegetation type wherein the proposed site is situated;
- percentage of red list plant species per association;
- sensitivity according to the percentage of the association contained in a CBA, ESA and ONA;
- percentage of provincially protected plant species per association;
- percentage of endemic plant species per association (endemic to vegetation type or centre of endemism);
- conservation value of association (habitat) or site;
- degree of connectivity and/or fragmentation of the habitat;
- soil erosion potential; and
- resilience (this is a measure of the ability of a particular habitat/plant community to recover after an impact, i.e. high resilience infers low rating).

An **overall sensitivity model** (Table 8) was developed for each plant association on site. This was achieved by weighting each criterion and calculating the sum for the association, which reflects the sensitivity and sensitivity ranking. The parameters that were used to allocate the sensitivity rating were the following:

- 1. **Threatened status of the ecosystem** (depends on the percentage area intact, or degree of transformation) (Driver *et al.*, 2005, Mucina and Rutherford, 2006, NEM:BA, 2011). The ecosystems are classified into the following categories:
 - Low sensitivity: If "Least Threatened", the vegetation type has most of its habitat intact, i.e. more than 80%; or the vegetation type is adequately statutory or formally conserved in parks and reserves.
 - Moderate sensitivity: If "Vulnerable", the vegetation type has from 60% to 80% of the ecosystem intact; less than 40% has been transformed which could result in some ecosystem functioning being altered, and/or the ecosystem is statutory poorly conserved. For example, the vegetation type is rich in plant species but is not a pristine example of a vegetation type, therefore some transformation or disturbance occurred, such as human structures and degraded veld due to overgrazing and/or bush encroachment.
 - High sensitivity: If "Endangered", the vegetation type has from 40% to 60% of the ecosystem intact; or 40% to 60% transformed due to disturbance, cultivation or alien species; or the ecosystem is statutory poorly conserved e.g. less than about 3% conserved.
 - Very high sensitivity: If "Critically Endangered", the vegetation type has only 16% to 36% of the ecosystem intact. The richer the ecosystem is in terms of species, the higher the percentage threshold.

Category ratin	ng:	
Low	(LT)	= 1
Moderate	(VU)	= 2
High	(EN)	= 3
Very high	(CE)	= 4

2. **Percentage of red list plant species** (listed higher than 'least concern', LC) (Threatened species Programme, 2017). The rating is determined by the presence of rare flora in a plant community (calculated as percentage of the mean number of species per association).

None	(0%)	= 0
Low	(>0-2%)	= 1
Moderate	(>2-5%)	= 2
High	(>5%)	= 3

3. Percentage of association contained in a CBA, ESA and ONA

Category rating:	
Low – almost entire association in a ONA	= 1
Medium – almost entire association in a ESA	= 2
High <50% of association in a CBA	= 3
Very High > 50% of association in a CBA	= 4

4. **Presence of Northern Cape and/or Western Cape protected plant species** (Northern Cape Nature Conservation Act, Act No. 9 of 2009; Western Cape Nature and Environmental Conservation Ordinance, 1974 (No. 19 of 1974, as amended in 2000) (WCNECO, 1974). The rating depends on the number of protected species in relation to the total plant species per association.

Category	ratina:
cuttyory	ruung.

None	(0%)	= 0
Low	(>0 - 5%)	= 1
Moderate	(>5 – 10%)	= 2
High	(>10%)	= 3

5. Percentage of plant species endemic to the Hantam – Roggeveld Centre of Endemism (Clark et al., 2011). The presence of endemic species should be considered as none, low, moderate to high, depending on the availability of habitat in the community. The number of species is expressed as a percentage of the number of species per community.

Category rating:		
None	(0%)	= 0
Low	(>0 - 2%)	= 1
Moderate	(2–5%)	= 2
High	(>5%)	= 3

6. **Conservation value of the terrain type and/or habitat.** The assessment should be seen in the context of the presence of representative habitat in the broader region or in conservation areas.

Category rating:	
Low	= 1
Moderate	= 2
High	= 3

7. **Degree of connectivity and/or fragmentation of the ecosystem.** The degree of connectivity with surrounding or adjacent natural areas and/or fragmentation of plant communities, is indicated as low,

moderate or high, e.g. high connectivity with surrounding similar habitat, or low fragmentation of habitat is considered as having a low rating.

Category rating (note reverse order): Low = 3 Moderate = 2 High = 1

8. **Erosion potential of the soil.** The erosion potential of the soil is indicated as low, moderate or high, e.g. coarse sandy soils on plains have a low erosion potential.

= 1
= 2
= 3

9. **Resilience** is a measure of the ability of a particular habitat/plant community to recover after an impact, i.e. high resilience infers low rating.

Category rating (note reverse order):		
Low	= 3	
Moderate	= 2	
High	= 1	

8.2 Weighting of sensitivity criteria

Threatened status of the vegetation type	= x5
Percentage of red list plant species	= x4
Percentage of association contained in a CBA, ESA and ONA	= x3
Percentage of Northern Cape or Western Cape protected species	= x4
Percentage of endemic species	= x2
Conservation value (habitat)	= x4
Degree of connectivity/fragmentation of habitat	= x2
Erosion	= x2
Resilience	= x3

8.3 Sensitivity rating

= very low	(VL)	(rating scale = 1)
= low	(L)	(rating scale = 2)
= moderate	(M)	(rating scale = 3)
= high	(H)	(rating scale = 4)
= very high	(VH)	(rating scale = 5)
	= low = moderate = high	= low (L) = moderate (M) = high (H)

In general, these sensitivity ratings are interpreted as follows:

- Very low sensitivity means that a minimum score is allocated to almost all the sensitivity criteria used. It is usually applicable to habitats that have been transformed, especially by human activities. New WEF structures can be placed here.
- Low sensitivity means the sensitivity should not have an influence on the decision about the project. However, any protected species may not be removed/destroyed without a permit. New WEF structures can be placed here, subject to the relevant mitigation measures being implemented.
- **Moderate** means a sensitivity rating that is real and sufficiently important to require management, e.g. mitigation measures, management or protection of the rare/threatened fauna and flora, protection of a specific habitat on the property and/or rehabilitation.
- **High** means a sensitivity rating where the habitat should be excluded from any development. This would imply no turbines, crane pads, construction camps or substations. Roads should be restricted to a minimum, but are essential to reach the mountain crests where the bulk of the development will occur. Wherever possible, existing roads should be used, but if new roads are essential, it is imperative that the mitigation measures are implemented.
- Very high means a sensitivity rating that should influence the decision whether or not to proceed with the project. These areas exclude all turbines, crane pads, construction camp, substation and roads.

	Plant associations					
	1	2	3	4	5	6
Threatened status (x5)	5	5	5	5	5	5
% Red Listed species (x4)	0	0	0	0	0	0
Area contained in CBA, ESA or ONA (x3)	3	3	9	9	3	9
% NCNCA and WCNECO species (x4)	8	12	12	12	12	12
% Endemic species (x2)	0	2	2	4	0	6
Conservation value (x4)	12	12	12	8	4	12
Connectivity (x2)	6	2	2	2	2	2
Erosion (x2)	2	4	6	4	2	4
Resilience (x3)	9	9	9	9	6	6
Sum:	45	49	57	53	34	56
Sensitivity rating:	М	М	Н	М	L	Н

Table 8: Sensitivity of the plant associations (see Figure 25)

The study site is located in a remote area and covers the mountains and valleys of the Koedoesberg – Oliviersberg region. The area in general is in good condition with minimal disturbance. The high sensitivity rankings are largely the result of the high levels of protected species.

- Association 1: Cliffs This association had a **Moderate** sensitivity. The cliffs however, represent essential habitat (refugia) for many faunal species and should not form part of the development (see Section 9 12 on Impacts). The development should be able to proceed by avoiding the cliff habitat.
- Association 2: Crest This association had a Moderate sensitivity. The WEF (roads and turbines) will
 primarily occupy this habitat.
- Association 3: Midslopes The association had a **High** sensitivity. The roads leading to the mountain crests will inevitably pass through Association 3.
- Association 4: Footslopes The association had a **Moderate** sensitivity. Some roads leading to the mountain crests will pass through this association.
- Association 5: Plains This association had a **Low** sensitivity. Some roads leading to the mountain crests will pass through this association and the preferred construction site lies in this association.

Association 6: Rivers and streams – This association had a High sensitivity. The roads leading to the mountain crests will have to cross some rivers and streams. A buffer of 32 m from the water course should always be applied when planning the roads. The recommendations of the aquatic specialists should be followed where rivers and streams and their buffer zones are concerned.

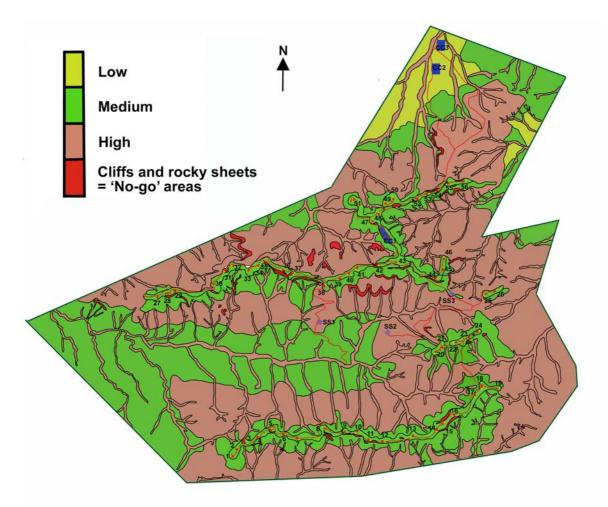


Figure 25. Sensitivity map of the Kudusberg WEF.

Considering the sensitivity map of the study site (Figure 25); the sensitivity map provided in the SEA Report (CSIR, 2015) (Figure 13); the CBA map of the Western Cape (Figure 12c); and the NPAES (Figure 14) some turbines might need to be relocated:

- Turbines 1, 3, 31, 35, 37, 42 lie partially on rocky sheets (Figure 25). A slight re-alignment of the turbines should be possible.
- Turbine 22 lies on the peak of Oliviersberg, where the trigonometric beacon is situated. A slight realignment of turbine 22 should avoid the beacon.
- Turbine 36 lies in the buffer area of one of the vernal pools.
- Construction Site 1 includes a rocky sheet and would therefore not be a preferred option (Figure 25).
- Turbines 9, 10 (partially), 27, 28, 29, 34 and 51 lie in a CBA (Western Cape).
- Furthermore, turbines 17 and 19 lie in an NPAES zone. These turbines however lie on the boundary of the area earmarked for NPAES and are located in a cadastral unit with a very small proportion being part of the NPAES.

9. IDENTIFICATION OF KEY ISSUES AND POTENTIAL IMPACTS

9.1. Key issues identified

The development of the proposed Kudusberg WEF may negatively impact the fauna and flora of the site in various ways. The current report does not address the avifauna and bats, nor the wetland component. These components will be discussed in separate specialist reports.

The potential key botanical issues include:

- The lack of background information to compile a checklist of the study area as well as to compile a list of SCC;
- Clearing of natural vegetation and potential loss of threatened, protected and endemic species;
- A large impact of road construction on vegetation and terrain;
- Most of the development occurs in a **Moderate** sensitivity zone, but several of the roads cross **High** sensitivity zones.
- The location of some of the turbines currently falls in 'no-go' areas (see Sensitivity Analysis), but improved micro-siting should be able to rectify this (accomplished in revised layout 15 October 2018);
- Increased dust deposition;
- Possible establishment of alien vegetation;
- Increased erosion (wind and water) and water run-off;
- Changes in local habitat features and ecological processes at the proposed substation, construction camp, crane pads and due to roads.

The potential key faunal issues include:

- Loss of faunal habitat and consequently loss of species;
- Increases in noise and light levels could potentially cause changes in behavioural patterns of animals;
- Increase in road traffic and concomitant road kills;
- Faunal mortalities as a result of soil compaction and construction activities;
- Soil compaction may hamper subsoil movement of some animals, e.g. mole rats;
- Increased human activities may cause animals to migrate.

Overall key impact identified:

• Loss of an unspoilt wilderness area and its potential as an untouched conservation area with a high ecotourism value.

9.2 Identification of Potential Impacts

The potential impacts for the different phases of the project, identified during the BA assessment, are listed below.

9.2.1 Construction phase

Direct impacts:

- The clearing of natural vegetation;
- The loss of threatened, protected and endemic individual plants/animals;

- Loss of faunal habitat and refugia due to clearing of vegetation and human activities close to rocky outcrops;
- Direct faunal mortalities due to construction, road works and increased traffic;
- Increased noise levels due to heavy machinery;
- Increased dust deposition may harm physiological processes of plants;
- Loss of certain plant/animal species due to collection (poaching) as a result of increased accessibility of the area;

Indirect impacts:

- Establishment of alien vegetation as a result of the clearing of the indigenous vegetation;
- Changed competitive hierarchies of plant species may lead to changes in species composition of communities;
- Changes in behavioural patterns of some animal species;
- Animals may be forced to migrate, which will negatively affect territorial animals such as the steenbok and klipspringer;
- Possible ingestion of waste material or ensnarement of animals;
- Increased erosion and water run-off, especially on the slopes due to vegetation clearance, road building and the compaction of the crane pads; and
- Siltation of drainage lines.

9.2.2 Operational phase

Direct impacts:

- Disturbance during the operational phase will be limited. Nevertheless, ongoing maintenance and associated disturbance may prevent natural vegetation from establishing on denuded areas;
- The loss of threatened, protected and endemic individual plants/animals might continue albeit at a very reduced rate; and
- Direct faunal mortalities (road kills).

Indirect impacts:

- Establishment of alien vegetation as a result of ongoing disturbance;
- Changed competitive hierarchies of plant species may lead to changes in species composition of communities;
- Changes in behavioural patterns of some animal species;
- Animals may be forced to migrate, which will negatively affect territorial animals such as the steenbok and klipspringer;
- Increased erosion and water run-off, especially on the slopes due to vegetation clearance, road building and the compaction of the crane pads; and
- Siltation of drainage lines.

9.2.3 Decommissioning phase

Direct impacts:

- The clearance of natural vegetation due to removal of infrastructure and building of a decommissioning site;
- The loss of threatened, protected and endemic individual plants/animals; and
- Increased dust deposition.

Indirect impacts:

• Establishment of alien vegetation as a result of the clearing of the indigenous vegetation;

- Changed competitive hierarchies of plant species may lead to changes in species composition of communities;
- Changes in behavioural patterns of some animal species;
- Animals may be forced to migrate, which will negatively affect territorial animals such as the steenbok;
- Possible ingestion or ensnarement of animals due to waste material lying around;
- Increased erosion and water run-off will continue due to vegetation clearance for road building; and
- Siltation of drainage lines.

9.2.4 Cumulative impacts:

- Cumulative habitat loss;
- Impact on broad-scale ecological processes;
- Biodiversity loss;
- Transformation of intact habitat within a CBA. Such CBAs are areas required to meet biodiversity targets for ecosystems, species or ecological processes and as such development in the areas is discouraged.
- Transformation of habitat within an ESA. ESAs are areas that are not essential for meeting biodiversity targets, but play an important role in supporting the ecological functioning in a CBA;
- May affect the suitability of the area for inclusion in NPAES; and
- Loss of wilderness character; ecotourism opportunities and the potential of an unspoilt conservation area.

10. ASSESSMENT OF SIGNIFICANCE OF ENVIRONMENTAL IMPACTS AND IDENTIFICATION OF MANAGEMENT ACTIONS

10.1 Introduction

Based on the site visits and literature review, the terrestrial ecological study assessed the potential impacts during the various phases of the proposed project on the receiving environment.

10.2 Site visits

The first site visit was undertaken in mid-winter (17 - 20 July 2018) and the second site visit in spring (5 - 13 September 2018). These two site visits covered the flowering times of most of the SCC (see Table 7 for more information on flowering times).

The most sensitive habitats identified were the cliffs, rocky sheets, drainage lines and their catchments. The majority of the development footprint lies within the mountain crest habitat and according to the Land Type maps this habitat type occupies only 10% of the Fc 269 Land Type that covers most of the study site.

10.2.1 Construction camp alternatives

Three alternative sites for the construction camp were assessed.

- The preferred location for the construction camp from a terrestrial ecological viewpoint would be Construction Camp 3. This site lies on a degraded part of the farm Urias Gat, and would cause the least loss of near pristine vegetation and undisturbed animal habitat. Increased noise and light levels would also have the least impact on animal populations. The heritage specialists have however found this site unacceptable due to the presence of graves.
- Construction Site 2 lies in the vicinity of Camp 3. It is more diverse botanically and would require more levelling to make it suitable.
- Construction Site 1 lies high up on a plateau in the mountainous section of the terrain. It is less disturbed than the other two options and furthermore contains a rocky sheet.
- Considering all information, construction camp 2 is thus preferred, followed by construction camp 1.

10.2.2 Substation alternatives

Two alternative sites for the substation were assessed (Substation 2 is apparently no longer an option).

- The preferred option for the substation would be along the planned route needed to access the turbines. This would be Substation 3.
- Although there is an existing track to Substation 1, it traverses a steep incline and would need major upgrading.
- None of the substation alternatives are flawed, but substation 3 is preferred, followed by substation 1.

10.2.3 Access road alternatives

- The preferred access road is Alternative 1 because it follows an existing track and is shorter than Alternative 2.
- Alternative 2 is however not flawed and could proceed should Alternative 1 no longer be available.

10.2.4 Intersection between R354 and DR02249

• The widening of this intersection to a curve radius of 50 m would largely occur in an area that has already been disturbed i.e. the road reserve, the site of an old kraal and a borrow pit.

10.3 Impacts during the construction phase and their significance

Each of the impacts is briefly described in terms of the nature; significance without mitigation; proposed mitigation measures; and the significance of the impact with the mitigation measures applied. The potential impacts identified in this specialist study were assessed on the basis of the methodology outlined in the BA Report. The criteria used for the assessment are scale (extent), duration, severity (consequence), probability, significance (derived from severity and probability) and direction.

Overall, the roads will have the largest negative impact on the site.

10.3.1 Direct impacts during the construction phase

The clearing of natural vegetation

Nature: Natural vegetation will be cleared for new access roads, upgrading of existing tracks, construction site, substation, turbines and crane pads. The removal of natural vegetation, in most instances near pristine vegetation, will result in many negative effects. The loss of the vegetation may cause a loss of individuals of threatened, protected and endemic species, it will also be accompanied by a loss of faunal habitat. Overall, this may lead to a loss of biodiversity. Vegetation loss is also invariably associated with increased water run-off and erosion, both water and wind erosion.

Vegetation clearance will inevitably occur at the turbine locations, crane pads, roads, construction and substation sites and the loss of vegetation at these sites will be permanent with no mitigation possible. At the footprint, the severity of the impact is therefore extreme. Beyond the footprint, environmental functions and processes should however, not be altered.

Some destruction of the vegetation adjacent to the footprint will also inevitably occur when preparing the sites. Unnecessary clearing of vegetation beyond the footprint of the development can however, largely be avoided.

Proposed mitigation measures:

- Vegetation clearance should be confined to the footprint of the development and unnecessary clearance should be avoided.
- Footprints of the turbines, crane pads, roads, construction and substation locations should be clearly demarcated.
- No collection of 'fuelwood' should be allowed on site.

Parameter	Without mitigation	With mitigation
Extent	Site specific	Site specific
Duration	Long-term to permanent	Long-term to permanent
Severity	Severe to extreme	Severe
Probability	Very likely	Likely
Significance	High to very high (on footprint,	High
	however beyond footprint,	
	environmental functions and	
	processes should not be altered.)	
Confidence level	High	High

Significance without and with mitigation measures (assessment refers to the footprint):

The loss of Species of Conservation Concern (SCC)

Nature: The loss of the vegetation for new access roads, upgrading of existing tracks, construction site, substation, turbines and crane pads may cause a loss of individuals of SCC. The two site visits (during the design phase) did not reveal the presence of any species with a **IUCN threatened status**, although some SCC with a non-threatened status (NT or DD species and those classified by SANBI as Rare or Critically Rare) were observed. Most of these **non-threatened SCCs** occur as scattered individuals and cannot be avoided. Permits need to be obtained for their destruction.

Proposed mitigation measures:

• Placement of infrastructure should be done in such a way that no species with a **IUCN threatened status** are affected. A site visit or walk-through prior to construction of the access roads, construction site, substation, turbines and crane pads (final layout) to assess the presence of threatened SCC is proposed.

Significance without and with mitigation measures (assessment refers to the footprint):

Parameter	Without mitigation	With mitigation
Extent	Site specific	Site specific
Duration	Long-term to permanent	Long-term
Severity	Moderate	Moderate
Probability	Likely	Likely
Significance	Low	Low
Confidence level	High	Medium

The loss of faunal habitat

Nature: The loss of the vegetation for new access roads, upgrading of existing tracks, construction site, substation site, turbines and crane pads will also be accompanied by a loss of faunal habitat.

Proposed mitigation measures:

- Vegetation clearance should be confined to the footprint of the development and unnecessary clearance should be avoided. However, at the footprint vegetation clearance is inevitable and cannot be mitigated.
- Footprints of the turbines, crane pads, roads, construction and substation locations should be clearly demarcated prior to clearing to limit the impact of loss of faunal habitat.
- The cliffs and rocky sheets are no-go areas and should be avoided entirely.

Significance without and with mitigation measures:

Parameter	Without mitigation	With mitigation
Extent	Site specific	Site specific
Duration	Long-term to permanent	Medium term
Severity	Substantial	Moderate
Probability	Very likely	Unlikely
Significance	Moderate	Low
Confidence level	High	High

Direct faunal mortalities

Nature: Faunal mortalities may be caused by groundworks at the footprint of the infrastructure, construction vehicles or other operational activities and waste material. In particular slow-moving species such as tortoises, might be prone to these mortalities. Faunal mortalities may also be caused by electrical fences, should they be erected around the construction site and substation. Fatalities might also arise when animals ingest waste material or become ensnared in wires.

Proposed mitigation measures:

- Construction crew, in particular the drivers, should undergo environmental training to increase their awareness of environmental concerns. All construction contractors and crew should attend and pass an induction course. Although all road kills cannot be avoided, the increased awareness of drivers should be able to reduce the number of fatalities.
- Proper waste management procedures should be in place to avoid waste lying around and where possible to remove all waste material from the site.
- Electrical fences should be erected according to the norms and standards of the Nature Conservation Authorities in the Western and Northern Cape.
- Night driving should be limited.
- Speed limits should be set on all roads on site.
- No dogs or other pets should be allowed on site with the exception of those belonging to the landowners.

Significance without and with mitigation measures:

Parameter	Without mitigation	With mitigation
Extent	Site specific	Site specific
Duration	Short-term	Short-term
Severity	Moderate to Substantial	Moderate
Probability	Likely	Likely
Significance	Low to Moderate	Low
Confidence level	High	Medium
confidence level	i ligit	Medium

Loss of animal refugia

Nature: Animal refugia in some specialized habitats may be compromised by access routes. The cliffs, rocky outcrops and rock sheets are favoured habitat for many of the reptiles since they offer protection from predators. Destruction of these habitats will be associated with a reduction in the populations of these species.

Proposed mitigation measures:

• Development should avoid cliffs, rocky outcrops and rock sheets.

Significance without and with mitigation measures:

Parameter	Without mitigation	With mitigation
Extent	Site specific	Site specific
Duration	Permanent	Medium term
Severity	Substantial	Slight
Probability	Likely	Unlikely
Significance	Moderate	Very low
Confidence level	High	Medium

Increased dust deposition

Nature: Increased dust deposition may harm physiological processes of plants and a reduction in the photosynthetic capacity of the plants may occur.

Proposed mitigation measures:

- Excessive dust can be reduced by spraying water onto the soil to control dust generation. Other suitable dust control mitigation measures can also be considered.
- Increased dust levels are largely temporary and primarily applicable to the construction (and decommissioning) phases.

Significance without and with mitigation measures:

Parameter	Without mitigation	With mitigation
Extent	Site specific	Site specific
Duration	Short-term	Short-term
Severity	Moderate	Slight
Probability	Likely	Unlikely
Significance	Low	Very low
Confidence level	High	Medium

Loss of certain plant and animal species due to collection (poaching)

Nature: Some plant and animal species in the region are sought after by plant and animal collectors. As a result of the improved access (roads) to the area, illegal collection of plant and animal species may occur.

Proposed mitigation measures:

- Construction crew should undergo environmental training, by way of an induction course, to increase their awareness of environmental concerns.
- All instances of illegal collection should be reported to the Nature Conservation Authorities.
- Access to the site could be strictly regulated.

Significance without and with mitigation measures:

Parameter	Without mitigation	With mitigation
Extent	Site specific	Site specific
Duration	Long-term	Long-term
Severity	Moderate	Slight
Probability	Unlikely	Unlikely
Significance	Low	Very low
Confidence level	High	Medium

Increased noise and light levels

Nature: Construction activities will increase noise and light levels at the site. The elevated noise and light levels may alter the behavioural patterns of some animals.

Proposed mitigation measures:

- Suitable mitigation to reduce construction noise as per recommendations of the noise specialist, should be implemented.
- The SANS standards should be adhered to.
- Appropriate lighting should be installed to minimize negative effects on nocturnal animals.
- No construction should be done at night.

Significance without and with mitigation measures:

Parameter	Without mitigation	With mitigation
Extent	Site specific	Site specific
Duration	Short-term	Short-term
Severity	Substantial	Moderate
Probability	Likely	Likely
Significance	Moderate	Low
Confidence level	High	Medium

10.3.2 Indirect impacts during the construction phase

Establishment of alien vegetation

Nature: As a result of the loss of indigenous vegetation and resulting degradation, alien species might invade the area. Alien invasive species are currently not common in the area, with only two declared invasive species recorded (*Salsola kali* and *Atriplex lindleyi* subsp. *inflata*). Increased vehicle traffic, and import of soil may however facilitate the introduction of seeds of alien species. Infestation by invasive alien species may cause changes to the structure and functioning of the ecosystem and often exacerbates the further loss of indigenous vegetation.

Proposed mitigation measures:

- Implement a monitoring program for the early detection of alien invasive plant species and a control program to combat declared alien invasive plant species should be employed.
- No alien species should be used in rehabilitation.

Significance without and with mitigation measures:

Parameter	Without mitigation	With mitigation
Extent	Local	Local
Duration	Long-term	Long-term
Severity	Moderate	Slight
Probability	Likely	Unlikely
Significance	Low	Very low
Confidence level	Medium	Medium

Changes in animal behaviour

Nature: The increased human presence and/or construction operations will increase noise levels as well as light levels at night. The increased human presence, elevated noise and light levels, loss of animal habitat and compaction of soils may alter the behavioural patterns of some animals. Some of these changes may favour certain species and negatively affect others and consequently change the composition of the animal communities. Some of these changes could possibly increase levels of predation. Territorial species such as steenbok, grey duiker and klipspringer will be negatively affected as well as species that live or move in the soil. These species might undergo a reduction in their population size.

Proposed mitigation measures:

- Development should avoid cliffs and rocky sheets. The locations of the cliffs and rocky sheets have been identified and provided as a .kmz file.
- Soil compaction should be kept to a minimum by restricting driving to designated roads.
- Construction crew should undergo environmental training, by way of an induction course, to increase their awareness of environmental concerns.
- Appropriate lighting should be installed to minimize negative effects on nocturnal animals.
- No construction should be done at night, as far as possible.
- Suitable mitigation to reduce construction noise as per recommendations of the noise specialist, should be implemented.
- Both increased noise and light levels are temporary and should normalize once all construction has ceased.

Significance without and with mitigation measures:

Parameter	Without mitigation	With mitigation
Extent	Site specific	Site specific
Duration	Long-term	Short- to Long-term
Severity	Substantial	Moderate
Probability	Likely	Unlikely
Significance	Moderate	Low
Confidence level	Medium	Medium

Changes in community structure of plants

Nature: The vegetation clearance, soil compaction and high levels of disturbance will alter the physical character of a habitat. Some species will be more negatively affected than others and competitive hierarchies may change and consequently the composition of the plant communities may change. Pioneer species could increase.

Proposed mitigation measures:

- Soil compaction should be kept to a minimum by restricting driving to designated roads.
- Vegetation clearing and other disturbance should be restricted to the footprint of the development.
- Construction crew should undergo environmental training, by way of an induction course, to increase their awareness of environmental concerns.

Significance without and with mitigation measures:

Parameter	Without mitigation	With mitigation
Extent	Site specific	Site specific
Duration	Long-term	Long-term
Severity	Substantial	Moderate
Probability	Likely	Likely
Significance	Moderate	Low
Confidence level	High	Medium

Increased erosion and water run-off

Nature: Increased erosion (water and wind) and water run-off will be caused by the clearing of the indigenous vegetation and compaction of soil. The roads up the mountain slopes will be the main source of disturbance and erosion if not properly constructed and provided with water run-off structures. The construction site, substation site and crane pads will furthermore be levelled and compacted causing additional run-off and erosion. Increased run-off and erosion could affect hydrological processes in the area and will change water and silt discharge into the streams.

Proposed mitigation measures:

- Clearing of vegetation, compaction and levelling should be restricted to the footprint of the proposed development.
- A suitably qualified person should plan, design and supervise the proper construction of roads to minimize the impact on the environment.
- Roads should be provided with run-off structures.
- Roads should be designed to reduce the risk of erosion, in particular on 'High' sensitivity midslopes.

Parameter	Without mitigation	With mitigation
Extent	Local to regional	Site specific
Duration	Long-term	Long-term
Severity	Severe	Moderate
Probability	Likely	Likely
Significance	High	Low
Confidence level	Medium	Medium

10.4 Impacts during the operational phase and their significance

10.4.1 Direct impacts during the operational phase

The clearing or disturbance of natural vegetation

Nature: Clearing or disturbance of natural vegetation should be limited during the operational phase, although some removal might still arise due to maintenance activities.

Proposed mitigation measures:

- Vegetation clearance should be avoided wherever possible and new areas should not be denuded.
- Driving should be restricted to designated roads.

Significance without and with mitigation measures:

Parameter	Without mitigation	With mitigation
Extent	Site specific	Site specific
Duration	Long-term	Short-term
Severity	Moderate	Slight
Probability	Likely	Likely
Significance	Low	Very low
Confidence level	Medium	Medium

Direct faunal mortalities

Nature: Faunal mortalities may be caused by maintenance vehicles or other maintenance activities and waste. Faunal mortalities may also be caused by electrical fences, should they be erected around the construction site and substation. In particular slow-moving species such as tortoises, might be prone to road mortalities. Fatalities might also arise when animals ingest waste material or become ensnared in wires.

Proposed mitigation measures:

- Maintenance crew should undergo environmental training, by way of an induction course, to increase their awareness of environmental concerns.
- All excess wires and waste material should be removed from the site.
- Electrical fences should be erected according to the norms and standards of the Nature Conservation Authorities in the Western and Northern Cape.
- Night driving should be limited as far as possible.
- Speed limits should apply on all roads on site.

Parameter	Without mitigation	With mitigation
Extent	Site specific	Site specific
Duration	Long-term	Long-term
Severity	Moderate	Slight
Probability	Likely	Likely
Significance	Low	Very low
Confidence level	Medium	Medium

Increased noise levels

Nature: Turbines will increase noise levels on site during the operational phase. The elevated noise levels may alter the behavioural patterns of some sensitive animal species.

Proposed mitigation measures:

• Follow mitigation measures proposed by noise specialist and adhere to SANS standards.

Significance without and with mitigation measures:

Parameter	Without mitigation	With mitigation
Extent	Site specific	Site specific
Duration	Long-term	Long-term
Severity	Moderate	Moderate
Probability	Likely	Likely
Significance	Low	Low
Confidence level	Medium	Medium

Loss of certain plant and animal species due to collection (poaching)

Nature: Some plant and animal species in the region are sought after by plant and animal collectors. As a result of the improved access to the area, illegal collection of plant and animal species may occur.

Proposed mitigation measures:

- Limit or control access to the site from the north.
- Maintenance crews and operational staff should undergo environmental training, by way of an induction course, to increase their awareness of environmental concerns.
- All instances of illegal collection should be reported to the Nature Conservation Authorities.

Significance without and with mitigation measures:

Parameter	Without mitigation	With mitigation
Extent	Site specific	Site specific
Duration	Long-term	Long-term
Severity	Moderate	Slight
Probability	Unlikely	Unlikely
Significance	Low	Very low
Confidence level	Medium	Medium

10.4.2 Indirect impacts during the operational phase

Establishment of alien vegetation

Nature: As a result of the loss of indigenous vegetation and resulting degradation, alien species might invade the area. Increased vehicle traffic and import of soils may facilitate the introduction of seeds of alien species. Infestation by invasive alien species may eventually cause changes to the structure and functioning of the ecosystem and often exacerbates the further loss of indigenous vegetation.

Proposed mitigation measures:

- Implement a monitoring program for the early detection of alien invasive plant species.
- A control program to combat declared alien invasive plant species should be employed.
- No alien species should be used in rehabilitation.

Significance without and with mitigation measures:

Parameter	Without mitigation	With mitigation
Extent	Local	Site specific
Duration	Long-term	Long-term
Severity	Moderate	Slight
Probability	Likely	Likely
Significance	Low	Very low
Confidence level	Medium	Medium

Changes in animal behaviour

Nature: The loss of vegetation cover, compacting of soils, increased noise levels and the increased human presence will alter animal behavioural patterns by making certain sites unavailable, making roads difficult to traverse, and increasing levels of predation. Some animal species will be more severely affected than others. See examples under construction. These species might undergo a reduction in their population size. However, no new vegetation loss is anticipated during the operational phase and impacts on animal behaviour that are relevant during the operational stage are the residual impacts that could not be mitigated during the construction phase. Many of the smaller animals might return after the construction phase.

Proposed mitigation measures:

- Development should avoid cliffs and rocky sheets demarcated as no-go areas in the accompanying .kmz file.
- Soil compaction should be kept to a minimum by restricting driving to designated roads.
- Operation crew should undergo environmental training, by way of an induction course, to increase their awareness of environmental concerns.
- Appropriate lighting should be installed to minimize negative effects on nocturnal animals.

Significance without and with mitigation measures:

Parameter	Without mitigation	With mitigation
Extent	Site specific	Site specific
Duration	Long-term	Short- to Long-term
Severity	Substantial	Moderate
Probability	Likely	Unlikely
Significance	Moderate	Low
Confidence level	Medium	Medium

Increased erosion and water run-off

Nature: Increased erosion and water run-off will be caused by the clearing of the indigenous vegetation and soil disturbance during the construction phase. Where compaction occurred, the vegetation will not re-establish easily and increased run-off and erosion will continue. Increased run-off and erosion could affect hydrological processes in the area and will change water discharge into the streams and increase silt load. However, no new roads are to

be constructed in the operational phase as part of the wind farm and impacts due to increased erosion and water run-off during the operational stage will largely be the residual impacts that could not be mitigated.

Proposed mitigation measures:

- Proper road maintenance procedures should be in place.
- Should new sections of the road be needed a suitably qualified person should plan, design and supervise the proper construction of roads.

Significance without and with mitigation measures:

Parameter	Without mitigation	With mitigation
Extent	Site specific to Local	Site specific
Duration	Long-term	Long-term
Severity	Substantial	Moderate
Probability	Likely	Likely
Significance	Moderate	Low
Confidence level	High	Medium

10.5 Impacts during the decommissioning phase and their significance

10.5.1 Direct impacts during the decommissioning phase

The clearing of natural vegetation

Nature: Natural vegetation will be cleared for a new 'construction' camp. Some roads verges might also have to be cleared again.

Proposed mitigation measures:

- Vegetation clearance should be confined to the decommissioning camp and unnecessary clearance should be avoided.
- The site of the decommissioning camp should be the same as the original construction camp.
- Furthermore, no new access routes should be established but existing roads should be used.
- No collection of 'fuelwood' should be allowed on site.
- Areas where infrastructure was removed should be rehabilitated.

Parameter	Without mitigation	With mitigation
Extent	Site specific	Site specific
Duration	Short-term	Short-term
Severity	Moderate	Slight
Probability	Likely	Likely
Significance	Low	Very low
Confidence level	High	Medium

Direct faunal mortalities

Nature: Faunal mortalities may be caused by vehicles or other decommissioning activities and waste. In particular slow-moving species such as tortoises, might be prone to road mortalities. Fatalities might also arise when animals ingest waste material or become ensnared in it.

Proposed mitigation measures:

- Decommissioning crew should undergo environmental training, by way of an induction course, to increase their awareness of environmental concerns. Although all faunal mortalities by construction vehicles cannot be avoided, the increased awareness of drivers should be able to reduce the number of fatalities.
- Night driving should be restricted as far as possible.
- Speed limits should be set on all roads on site.
- Proper waste management procedures should be in place and no material should be left on site. Proper waste management should reduce the instances of ensnarement or ingestion of foreign material.
- All material brought in for the construction of the WEF should be removed.

Significance without and with mitigation measures:

Parameter	Without mitigation	With mitigation
Extent	Site specific	Site specific
Duration	Short-term	Short-term
Severity	Moderate	Slight
Probability	Likely	Likely
Significance	Low	Very low
Confidence level	Medium	Medium

Increased dust deposition

Nature: Increased dust deposition may harm physiological processes of plants. Increased dust levels are largely temporary.

Proposed mitigation measures:

• Excessive dust can be reduced by spraying water onto the soil to control dust. Other suitable dust control mitigation measures can also be considered.

Parameter	Without mitigation	With mitigation
Extent	Site specific	Site specific
Duration	Short-term	Short-term
Severity	Moderate	Slight
Probability	Likely	Likely
Significance	Low	Very low
Confidence level	High	Medium

10.5.2 Indirect impacts during the decommissioning phase

Changes in animal behaviour

Nature: The increased human presence and decommissioning operations will increase road traffic, noise levels as well light levels at night. The influences may alter the behavioural patterns of some animals. These will be transient impacts and will discontinue as soon as the decommissioning is completed. See construction and operational phases for examples.

Proposed mitigation measures:

- Decommissioning crew should undergo environmental training to increase their awareness of environmental concerns.
- Soil compaction should be kept to a minimum by restricting driving to designated roads.
- Appropriate lighting should be installed to minimize negative effects on nocturnal animals.
- No decommisioning should be done at night.
- Noise levels due to decommissioning cannot be mitigated. Both increased noise and light levels are temporary and should normalize once all decommissioning has ceased.

Significance without and with mitigation measures:

Parameter	Without mitigation	With mitigation
Extent	Site specific	Site specific
Duration	Short-term	Short-term
Severity	Substantial	Moderate
Probability	Likely	Likely
Significance	Moderate	Low
Confidence level	Medium	Medium

Increased erosion and water run-off

Nature: Some of the existing roads might have to be upgraded and increased erosion and water run-off will be caused by the clearing of the indigenous vegetation and soil disturbance during the decommissioning phase. Increased run-off and erosion could affect hydrological processes in the area and will change water discharge into the streams and increase silt load.

Proposed mitigation measures:

- No new roads should be built as part of the decommissioning of the wind farm.
- Proper road maintenance procedures should be in place.

Parameter	Without mitigation	With mitigation
Extent	Site specific to Local	Site specific
Duration	Long-term	Long-term
Severity	Moderate	Slight
Probability	Likely	Likely
Significance	Low	Very low
Confidence level	Medium	Low

10.6 Cumulative impacts

Cumulative impacts were evaluated in the light of the large number of proposed wind energy facilities in a 50 km radius of the Kudusberg WEF.

Vegetation loss and habitat destruction

Nature: Vegetation loss and habitat destruction of particularly the mountain crest vegetation, around which most of the developments are centred, will occur. The habitat destruction will lead to changes in the physical features of the habitat, with concomitant changes in ecological processes. Secondary vegetation will develop at sites where the vegetation was cleared or the soil compacted. The species composition of the associations may change and alien species might invade. Vegetation loss will also constitute the loss of animal habitat. A rough estimate indicates that within the Kudusberg WEF site the mountain crest habitat covers only approximately 10% of the total area (according to land type data). Considering all the developments in the region, the WEFs will cause a severe impact on the mountain crest habitat and its associated fauna and flora.

Possibilities for mitigation are limited because the vegetation loss is essential for the construction of roads, turbines, construction and substation sites and crane pads.

Proposed mitigation measures:

• All projects should adhere to the site-specific recommendations of the ecologists to ensure that all facilities mitigate impacts where possible. The Kudusberg WEF is to adhere to the mitigation measures proposed in this report.

Significance without and with mitigation measures:

Parameter	Without mitigation	With mitigation
Extent	Regional	Regional
Duration	Long-term	Long-term
Severity	Severe	Substantial
Probability	Very likely	Likely
Significance	High	Moderate
Confidence level	High	Medium

Loss of Species of Conservation Concern (SCC)

Nature: The loss of vegetation might cause the loss of SCC especially since the WEF developments occur over such a large area. This would primarily be applicable to threatened and rare plant species that have a restricted distribution range. No threatened SCCs were recorded during the two site visits. Some individuals classified as Near Threatened, Data Deficient or those classified as Rare by SANBI will however be lost.

Proposed mitigation measures:

• Once the final layout is available, a site visit or walk-through prior to construction of the access roads, construction site, substation, turbines and crane pads to assess the presence of threatened SCC is proposed. Placement of infrastructure should be done in such a way that no threatened SCCs are affected.

Significance without and with mitigation measures:

Parameter	Without mitigation	With mitigation
Extent	Regional	Regional
Duration	Long-term	Long-term
Severity	Substantial	Moderate
Probability	Likely	Likely
Significance	Moderate	Low
Confidence level	High	Medium

Dissection of mountain crest habitat

Nature: Dissection of the mountain crest habitat by a network of roads. Some burrowing animal species will find traversing these compacted roads difficult and levels of predation on these species might increase.

Possibilities for mitigation are limited because the road network is essential for the development.

Proposed mitigation measures:

- Do not place fences along the roads
- Use existing roads as much as possible

Significance without and with mitigation measures:

Parameter	Without mitigation	With mitigation
Extent	Regional	Regional
Duration	Long-term	Long-term
Severity	Substantial	Substantial
Probability	Likely	Likely
Significance	Moderate	Moderate
Confidence level	High	Medium

Turbine noise

Nature: Turbines will increase noise levels above current levels. These increased noise levels might affect animal behaviour and might result in changes in faunal composition. The turbine noise would affect the entire mountain crest habitat in the region, reducing the possibilities of migration for animal species sensitive to the noise.

Proposed mitigation measures:

• The mitigation measures as indicated by the noise specialist must be adhered to.

Parameter	Without mitigation	With mitigation
Extent	Regional	Regional
Duration	Long-term	Long-term
Severity	Moderate	Moderate
Probability	Likely	Likely
Significance	Low	Low
Confidence level	High	Medium

Compromising integrity of CBA, ESA and NPAES

Nature: According to the 2017 mapping of CBAs in the Western Cape, the site is contained largely within an ESA and partly in a CBA. Development within CBAs is not encouraged as such development may result in biodiversity loss and therefore compromise the integrity of the CBA. Development is only permitted in a CBA on condition approval is granted by the relevant competent authority. The loss of the area might also have an effect on the future suitability of the terrain as protected area, although only a small portion of the site is contained in an area earmarked for the National Protected Area Expansion Strategy. Considering the large number of developments in the region, all CBAs in the region could be compromised and consequently the biodiversity target for ecosystems could be affected.

Proposed mitigation measures:

• The turbines falling within CBAs could possibly be moved to alternative locations that are outside the CBAs.

Significance without and with mitigation measures:

Parameter	Without mitigation	With mitigation
Extent	Regional	Regional
Duration	Long-term	Long-term
Severity	Severe	Slight
Probability	Likely	Likely
Significance	High	Low
Confidence level	High	Medium

Increased erosion and water run-off

Nature: Increased water run-off and erosion will alter hydrological processes and might affect catchments and downstream habitats especially since increased erosion and water run-off will occur on all mountain slopes in the area.

Proposed mitigation measures:

- A suitably qualified person should plan, design and supervise the proper construction of roads to minimize the impact on the environment.
- Roads should be provided with run-off structures.
- Roads should be designed to reduce the risk of erosion, in particular in the midslope habitat that has a 'High' sensitivity.

Parameter	Without mitigation	With mitigation
Extent	Regional	Regional
Duration	Long-term	Long-term
Severity	Substantial	Moderate
Probability	Likely	Likely
Significance	Moderate	Low
Confidence level	High	Medium

11. IMPACT ASSESSMENT SUMMARY

Tables 9 to 12 provide a summary of all terrestrial ecological impacts identified resulting from the proposed Kudusberg WEF.

Table 9. Impact assessment summary table for the Construction Phase

Impact pathway	Nature of potential impact/risk	Status1	Extent2	Duration3	Consequence	Probability	Reversibility of impact	Irreplaceability of receiving environment/ resource	Significance of impact/risk = consequence x probability (before mitigation)	Can impact be avoided?	Can impact be managed or mitigated?	Potential mitigation measures	Significance of residual risk/ impact (after mitigation)	Ranking of impact/ risk	Confidence level before mitigation
						TE	RRESTRI	AL ECOLOGY	1						
						cc	ONSTRUC	TION PHASE	<u> </u>						
							Direct	Impacts							
Habitat loss	Clearing of natural vegetation	Negative	Site specific	Long-term to permanent	Severe - extreme	Very likely	Low	Moderate	High – very high	No	Partly	 Confine clearance to footprint of development. Demarcate all footprints clearly. No fuelwood collection. 	High within the footprint, but sufficient crest habitat available for ecological patterns and processes to continue unaltered.	2	High
Biodiversity loss	Loss of Species of Conservation Concern	Negative	Site specific	Long-term to permanent	Moderate	Likely	Low	High	Low	Yes	Yes	 Location of footprint such that no threatened SCC are affected. A walk-through prior to construction of the access roads, construction site, substation, turbines and crane pads to assess the presence of threatened SCC is proposed 	Low	4	High
Habitat loss	Loss of faunal habitat	Negative	Site specific	Long-term to permanent	Substantial	Very likely	Low	Moderate	Moderate	Yes	Yes	 Confine clearance to footprint of development. Demarcate all footprints clearly. The cliffs and rocky sheets are no- go areas and should be avoided entirely. No pets on site, except those of landowners. 	Low	4	High
Biodiversity loss	Direct faunal mortalities	Negative	Site specific	Short-term	Moderate to substantial	Likely	Low	High	Low - moderate	Partially	Yes	Environmental training of construction crew. Proper waste management procedures. Electrical fences to standards of conservation authorities. Limited night driving. Speed limits.	Low	4	High
Habitat loss	Loss of animal refugia	Negative	Site specific	Permanent	Substantial	Likely	Low	High	Moderate	Yes	Yes	 Development should avoid cliffs and rocky sheets. 	Very low	5	High

1 Status: Positive (+); Negative (-)

2 Site; Local (<10 km); Regional (<100); National; International
3 Very short-term (instantaneous); Short-term (<1yr); Medium-term (1-10 years); Long-term (project duration); Permanent (beyond project decommissioning)

Impact pathway	Nature of potential impact/risk	Status1	Extent2	Duration3	Consequence	Probability	Reversibility of impact	Irreplaceability of receiving environment/ resource	Significance of impact/risk = consequence x probability (before mitigation)	Can impact be avoided?	Can impact be managed or mitigated?	Potential mitigation measures	Significance of residual risk/ impact (after mitigation)	Ranking of impact/ risk	Confidence level before mitigation
Disturbance	Increased dust deposition	Negative	Site specific	Short-term	Moderate	Likely	High	Low	Low	No	Yes	 Apply suitable dust control measures 	Very low	5	High
Species loss	Loss of animal and plant species by illegal collecting	Negative	Site specific	Long-term	Moderate	Unlikely	Low	High	Low	No	Yes	Strict access control. Report instances to nature conservation authorities. Environmental training of construction crew.	Very low	5	High
Disturbance	Increased noise and light levels	Negative	Site specific	Short-term	Substantial	Likely	High	Low	Moderate	No	Partly	 Apply suitable mitigation as recommended by noise specialist Appropriate lighting should be installed to minimize negative effects on nocturnal animals Adhere to SANS lighting and noise standards No construction at night. 	Low	4	High
							Indirect	Impacts							
Disturbance	Establishment of alien vegetation	Negative	Local	Long-term	Moderate	Likely	High	Low	Low	Yes	Yes	 Initiate an Invasive Alien Species Programme. No alien species should be used for rehabilitation. 	Very low	5	Medium
Faunal ecology	Changes in animal behaviour	Negative	Site specific	Long-term	Substantial	Likely	High	Low	Moderate	No	Yes	 No development on cliffs and rocky sheets. Restrict soil compaction to footprint. Environmental training of construction crew. Appropriate lighting should be applied. No construction at night. 	Low	4	Medium
Vegetation ecology	Changes in community composition of plants	Negative	Site specific	Long-term	Substantial	Likely	Moderate	Low	Moderate	No	Yes	 Restrict soil compaction and vegetation clearance to footprint. Environmental training of construction crew. 	Low	4	High
Hydrology	Increased erosion and water run-off	Negative	Local to Regional	Long-term	Severe	Likely	Low	Moderate	High	No	Yes	 Planning, design and supervision of all roads by suitably qualified person. Roads must have water run-off structures. Roads to be planned to avoid risk of erosion. Restrict activities to footprint 	Low	4	Medium

Table 10. Impact assessment summary table for the Operational Phase

Impact pathway	Nature of potential impact/risk	Status	Extent	Duration	Consequence	Probability	Reversibility of impact	Irreplaceability of receiving environment/ resource	Significance of impact/risk = consequence x probability (before mitigation)	Can impact be avoided?	Can impact be managed or mitigated?	Potential mitigation measures	Significance of residual risk/ impact (after mitigation)	Ranking of impact/ risk	Confidence level
						TE	RRESTRI	AL ECOLOG	Y						
						C	PERATIC	NAL PHASE							
							Direct	Impacts	1	1	1	1			
Habitat loss	Clearing and disturbance of natural vegetation	Negative	Site specific	Long-term	Moderate	Likely	Low	Moderate	Low	Yes	Yes	 Driving should be restricted to existing roads. Avoid clearance of new areas. 	Very low	5	Medium
Biodiversity loss	Direct faunal mortalities	Negative	Site specific	Long-term	Moderate	Likely	Low	High	Low	Yes	Yes	 Restrict driving at night. Environmental training of maintenance crew. All waste material removed from site. Maintain electrical fences according the accepted standards. Apply speed limits on roads. 	Very low	5	Medium
Disturbance	Increased noise levels	Negative	Site specific	Long-term	Moderate	Likely	High	Low	Low	No	No	 Follow mitigation measures proposed by noise specialist and adhere to the SANS standards 	Low	4	Medium
Biodiversity loss	Loss of animal and plant species by illegal collecting	Negative	Site specific	Long-term	Moderate	Unlikely	Low	High	Low	No	Yes	Strict access control. Report instances to nature conservation authorities. Environmental training of maintenance and operational crew.	Very low	5	Medium
			,				Indirec	t Impacts							
Disturbance	Establishment of alien vegetation	Negative	Local	Long-term	Moderate	Likely	High	Low	Low	Yes	Yes	 Initiate an Invasive Alien Species Programme. No alien species should be used for rehabilitation. 	Very low	5	Medium
Faunal ecology	Changes in animal behaviour	Negative	Site specific	Long-term	Substantial	Likely	High	Low	Moderate	No	Yes	 No development on cliffs and rock sheets. Restrict soil compaction to footprint. Environmental training of maintenance and operational crew. Appropriate lighting. 	Low	4	Medium
Hydrology	Increased erosion and water run-off	Negative	Site specific to local	Long-term	Substantial	Likely	Low	Moderate	Moderate	No	Yes	 Planning, design and supervision of all roads by suitably qualified person. Roads must have water run-off structures. Proper road maintenance procedures should be in place 	Low	4	Medium

Table 11. Impact assessment summary table for the Decommissioning Phase

Impact pathway	Nature of potential impact/risk	Status ⁴	Extent ⁵	Duration ⁶	Consequence	Probability	Reversibility of impact	Irreplaceability of receiving environment/ resource	Significance of impact/risk = consequence x probability (before mitigation)	Can impact be avoided?	Can impact be managed or mitigated?	Potential mitigation measures	Significance of residual risk/ impact (after mitigation)	Ranking of impact/ risk	Confidence level
						TER	ESTRIAL EC	OLOGY							
						DECON	MISSIONI	NG PHASE							
							Direct Impa	icts							
Habitat loss	Clearing and disturbance of natural vegetation	Negative	Site specific	Short-term	Moderate	Likely	Moderate	Moderate	Low	Yes	Yes	 Clearance should be limited to decommissioning camp. Decommissioning camp should be at same location as construction camp. Driving should be restricted to existing roads. Rehabilitation of areas where infrastructure was removed. No fuelwood collection. 		5	High
Biodiversity loss	Direct faunal mortalities	Negative	Site specific	Short-term	Moderate	Likely	Low	Moderate	Low	No	Yes	 Restrict driving at night. Environmental training of decommissioning crew. All material brought in for WEF should be removed again. 	Very low	5	Medium
Disturbance	Increased dust deposition	Negative	Site specific	Short-term	Moderate	Likely	High	Low	Low	No	Yes	 Apply suitable dust control measures. 	Very low	5	High
			1			l	ndirect Imp	acts	,			1	Į		
Faunal ecology	Changes in animal behaviour	Negative	Site specific	Short-term	Substantial	Likely	High	Low	Moderate	No	Yes	 Driving only on designated roads. Restrict soil compaction to footprint. Environmental training of decommissioning crew. Appropriate lighting. Apply mitigation measures proposed by noise specialist. 	Low	4	Medium
Hydrology	Increased erosion and water run-off	Negative	Site specific to local	Long-term	Moderate	Likely	Low	Moderate	Low	No	Yes	I. No new roads to be constructed. Very low 2. Proper road maintenance Very low		5	Medium

⁴ Status: Positive (+); Negative (-)

⁵ Site; Local (<10 km); Regional (<100); National; International 6 Very short-term (instantaneous); Short-term (<1yr); Medium-term (1-10 years); Long-term (project duration); Permanent (beyond project decommissioning)

Table 12. Cumulative impact assessment summary table

Impact pathway	Nature of potential impact/risk	Status	Extent	Duration	Consequence	Probability	Reversibility of impact	Irreplaceability of receiving environment/ resource	Significance of impact/risk = consequence x probability (before mitigation)	Can impact be avoided?	Can impact be managed or mitigated?	Potential mitigation measures	Significance of residual risk/ impact (after mitigation)	Ranking of impact/ risk	Confidence level
						TERF	RESTRIAL EC	OLOGY							
						CUN	IULATIVE IN	ЛРАСТЅ							
Habitat loss	Vegetation loss and habitat destruction	Negative	Regional	Long-term	Severe	Very likely	Low	High	High	No	No or partly	1. All projects should adhere to the site-specific recommendations of the ecologist to ensure that all facilities mitigate impacts where possible. The Kudusberg WEF is to adhere to the mitigation measures proposed in this report.	Moderate	3	High
Biodiversity loss	Loss of Species of Conservation Concern	Negative	Regional	Long-term	Substantial	Likely	Low	High	Moderate	Yes	Yes	 Once the final layout is available, a site visit or walk- through prior to construction to the access roads, construction site, substation, turbines and crane pads to assess the presence of threatened SCC is proposed. 	Low	4	High
Disturbance	Dissection of mountain crest habitat	Negative	Regional	Long-term	Substantial	Likely	Moderate	Moderate	Moderate	No	No or only partly	 No fences along roads. Use existing roads where possible. 	Moderate	3	High
Disturbance	Turbine noise	Negative	Regional	Long-term	Moderate	Likely	High	Low	Low	No	No	1. SANS standards must be adhered to.	Low	4	High
Conservation	Compromising integrity of CBA, ESA and NPAES	Negative	Regional	Long-term	Severe	Likely	Low	High	High	No	No or partly	 The relocation of those turbines falling in a CBA could be investigated. 	Low	4	High
Disturbance	Increased erosion and water run-off	Negative	Regional	Long-term	Substantial	Likely	Low	Moderate	Moderate	No	Yes	 A suitably qualified person should plan, design and supervise the proper construction of roads to minimize the impact on the environment. Roads should be provided with run-off structures. Broads should avoid steep slopes 	Low	4	High

12. CONCLUSIONS

The main conclusions arising from this report are briefly summarized below:

- The current layout (provided in July 2018) would cause the irreversible loss of approximately 126 ha of natural vegetation within the direct footprint of the development:
 - a. turbine footprint 4 ha;
 - b. crane pads 25 ha;
 - c. roads 82 ha;
 - d. construction site 12.5 ha; and
 - e. substation 2.25 ha.
- In spite of the total loss of the vegetation within the 126 ha footprint, large portions of the crest and midslope habitats still remain unaffected to ensure that ecological patterns or processes continue without being adversely affected.
- The current layout for the turbines and crane pads fall predominantly in a **moderate** sensitivity zone (see Sensitivity analysis in Figure 25). However, several roads lie in a **high** sensitivity zone.
- After mitigation actions have been applied, most of the impacts had a low or very low score.
- It is imperative that the turbines (1, 3, 31, 35, 37, 42, 22 and 36) falling partially or entirely in no-go areas (very high sensitivity) identified in the current study should be repositioned so as to avoid these areas. In most instances, this would merely imply micro-siting. Since the distance between the Kudusberg WEF turbines is generally quite large, the adjacent turbine locations will probably not be affected. Similarly, the high sensitivity zones of the other specialist studies, should be taken into consideration, when designing the final layout. NOTE: These turbines have all been repositioned in the revised layout (15 October 2018) to avoid the very high sensitivity areas.
- The development falls in an area that is partly contained in a CBA with seven turbines falling in the CBA. Critical Biodiversity Areas should be kept in a natural or near-natural state, with no further loss of habitat or land-use change permitted. Only low-impact, biodiversity-sensitive land-use is considered appropriate. Ideally, development of CBAs should be avoided and if this cannot be done then the mitigation hierarchy should be applied, which implies that if the impact cannot be avoided or reduced to a residual low significance level following mitigation, a biodiversity offset needs to be considered as a last resort. However, it should also be taken into consideration that the proposed facility is located within the Komsberg Renewable Energy Development Zone (REDZ 2), one of the eight REDZ formally gazetted in South Africa for development of solar and wind energy generation facilities.
- The lack of baseline data on plant diversity complicated the current study in the sense that there was no clear indication of which SCC could possibly occur on the site. The list of potential SCCs that were compiled for the current study was probably too broad, with many species probably having a low likelihood of occurring at the site. Two site visits were conducted to search for SCC within the development footprint.
- The percentage protected plant species on site (45% for the Northern Cape; 28% for the Western Cape), was exceptionally high. **Permits are needed for the loss of protected species.** Furthermore, the protected species are sometimes those with the highest cover values.
- The preferred option for the construction camp is option 2. Option 3 was found to be flawed by the heritage specialists and option 1 was in a visual very high sensitivity zone and furthermore contained a rocky sheet.
- The preferred option for the substation is option 3, followed by option 1 (option 2 was withdrawn by the landowner).
- The preferred northern access route is the western one (Alternative 1), which could follow an existing track and is also shorter than the eastern route (Alternative 2). None of the options are flawed.

Provided all mitigation measures, proposed by the various specialists, are applied and all very high sensitivity zones identified by the specialists are avoided, the project could be approved. The Northern and Western Cape Nature Conservation Authorities and DEA will however have to advise on how to deal with those turbines falling in the CBAs and NPAES and the large proportion of the provincially protected plant species that are affected.

13. INPUT INTO THE ENVIRONMENTAL MANAGEMENT PROGRAMME

Impact	Mitigation /	Mitigation /		Monitorin	g
	Management Objectives	Management Actions	Methodology	Frequency	Responsibility
	<u>I</u>	A. TERRESTRIAL ECOLO	GY IMPACTS	<u> </u>	1
A. DESIGN P	PHASE				
Potential impact on terrestrial ecology as a result of the proposed Kudusberg WEF and associated infrastructure.	Avoid or minimize impacts on terrestrial ecology on site. This is particularly important regarding the placement of the infrastructure to reduce the chances of SCC loss, avoiding cliffs and rocky sheets and road design to minimize erosion.	Ensure that the design of the WEF takes the sensitivity mapping of the ecological assessment into account to avoid and reduce impacts on Species and Habitats of Conservation Concern. Results of site visit to locate SCC should also be considered. Demarcation of CBA should inform design.	Ensure that this is taken into consideration during the planning and design phase.	During design cycle and before construction commences.	Project Developer and Appointed Ecological Specialist.
B. CONSTRUC	TION PHASE		<u> </u>		<u> </u>
Clearance of vegetation	Confine vegetation clearance to footprint and minimize disturbance of adjacent areas.	Demarcate all infrastructure sites clearly to avoid unnecessary clearance of the vegetation. Restrict driving to designated roads. Permits have to be obtained for the removal of NCNCA and WCNCA protected species.	Ensure that mitigation measures are enforced.	Every three months	The Environmental Control Officer (ECO) should monitor and report any incidences to the Holder of the EA
Impact on animal behaviour	Avoid or minimize impacts that could potentially affect animal behaviour.	Restrict night driving during construction phase. Proper waste management procedures should be put in place. Ensure electrical fences are built according to standards of Nature Conservation Authorities. Appropriate lighting to be installed in construction camp to minimize effect on nocturnal animals.	Ensure compliance with these mitigation measures.	Every three months	The ECO should monitor and report to the Holder of the EA.
Illegal collecting of animals/plants	Avoid loss of SCC through illegal collecting.	Ensure proper access control of the site. Staff and contractor training and education programmes.	Implement proper site access control.	Every three months	The ECO should monitor and report to the Holder of the EA.
Increased dust levels	Avoid or minimize increased dust levels.	Dust control measures should be implemented.	Ensure that dust control measures are in place.	Every three months	The ECO should monitor and report to the Holder of the EA.
lien species Avoid invasion by alie nvasion species.		Implement a monitoring program for the early detection of alien invasive plant species. A control program to combat declared alien invasive plant species should be employed.	Ensure implementation of a control programme to combat alien invasive plants.	Every three months	The ECO should monitor and report to the Holder of the EA.

Impact	Mitigation /	Mitigation /		Monitorin	g
	Management Objectives	Management Actions	Methodology	Frequency	Responsibility
C. OPERATIO	NAL PHASE	·			•
Clearance of vegetation	Minimize disturbance and clearance of vegetation.	Restrict driving to designated roads.	Ensure that mitigation measures are enforced.	Every six months	The ECO should monitor and report to the Holder of the EA.
Impact on animal behaviour	Avoid or minimize impacts that could potentially affect animal behaviour.	Restrict night driving during operational phase. Proper waste management procedures should be put in place. Ensure electrical fences are maintained according to standards of Nature Conservation Authorities. Appropriate lighting to be installed in construction camp.	Ensure compliance with these mitigation measures.	Every six months	The ECO should monitor and report to the Holder of the EA.
Illegal collecting of animals/plants	Avoid loss of SCC through illegal collecting.	Ensure proper access control.	Implement proper site access control.	Every six months	The ECO should monitor and report to the Holder of the EA.
Alien species invasion	Avoid invasion by alien species.	Implement a monitoring program for the early detection of alien invasive plant species and a control program to combat declared alien invasive plant species should be employed.	Ensure implementation of a control programme to combat alien invasive plants.	Every six months	The ECO should monitor and report to the Holder of the EA.
C. DECOMMIS	SSIONING PHASE	1	1		I
Clearance of vegetation	Minimize disturbance and clearance of vegetation.	Restrict driving to designated roads. No new roads to be built. Decommissioning camp to be located at the construction camp site. Any areas that will be denuded as a result of activities on site, should be re-vegetated (rehabilitated) as soon as possible to prevent soil erosion and establishment of alien invasive plant species. No alien species should be used in landscaping or rehabilitation on the sites.		Every three months	The ECO should monitor and report to the Holder of the EA.
Impact on animal behaviour	Avoid or minimize impacts that could potentially affect animal behaviour.	No night driving during decommissioning phase. Proper waste management procedures should be put in place. All material brought in for the development should be removed.	Ensure compliance with these mitigation measures.	Every three months	The ECO should monitor and report to the Holder of the EA.
Increased dust levels	Avoid or minimize increased dust levels.	Dust control measures should be implemented.	Ensure that dust control measures are in place.	Every three months	The ECO should monitor and report to the Holder of the EA.

Impact	Mitigation /	Mitigation /		Monitorin	g
	Management Objectives Management Actions	Methodology	Frequency	Responsibility	
Alien species invasion	Avoid invasion by alien species.	Implement a monitoring program for the early detection of alien invasive plant species and a control program to combat declared alien invasive plant species should be employed.	Ensure implementation of a control programme to combat alien invasive plants.	months	The ECO should monitor and report to the Holder of the EA.

14. ADDENDUM: REVISED LAYOUT PLAN

All turbines that were partially or entirely located on rocky sheets or cliffs were moved to avoid the 'Very High' sensitive feature.

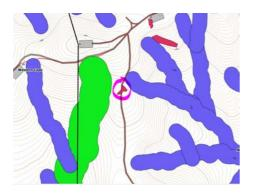
- Turbine #1: The crane pad was moved north of the turbine to avoid the area with a 'Very High' sensitivity. The turning roads have the same configuration than previously, but due to the rotation of the crane pad, it no longer overlaps with the sensitive area. No relocation of the turbine was needed.
- Turbine #3: The crane pad was moved to the east of the turbine and the road was moved south of the sensitive area. No relocation of the turbine was needed.
- Turbine #31: The crane pad was rotated towards the north and the access road shifted north to avoid crossing the sensitive area. No relocation of the turbine was needed.
- Turbine #35: The crane pad was rotated in order to avoid the sensitive area, but due to the complexity of the topography on the peak, its surface has been slightly increased to accommodate the turn for trucks. The turbine was shifted to the northwest.
- Turbine #36: The crane pad was rotated and the road rerouted to avoid the buffer zone of the vernal pool.
- Turbine #37: The crane pad was shifted southwest of the turbine and was rotated.
- Turbine #42: The crane pad was moved east of the turbine and the road shifted slightly south to accommodate the new crane pad.
- Turbine #22 was moved southward by 12 m. Road and crane pad have not been modified.

Changes to construction camp 1 and 2 as well as the common northern access road and Alternative 1 do not cross any of the features of 'Very High' sensitivity identified in the current report on the Kudusberg Terrestrial Ecology:

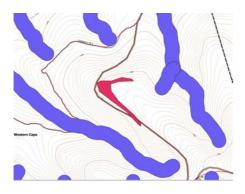
- Access road alternative 1 was rerouted to avoid heritage buffers.
- Layout of construction camp 1 and 2 was adjusted.
- Common northern access road was rerouted to avoid the farmstead buffer.

In four instances the revised road layout still either crossed or touched on a feature with very high sensitivity. These cases are explained below (colour codes; blue = buffers around small drainage lines; green = buffer around rivers; brown lines = rerouted roads; red lines = old road routes; red fill = very high ecology feature):

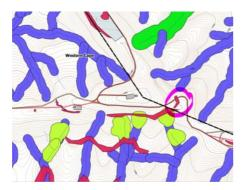
Case 1: This is not actually a rocky sheet or cliff, it is a patch with grey slate chips. These patches often contain two SCC viz. *Geissorhiza karooica* (Near Threatened) and *Zaluzianskya mirabilis* (Rare). Whenever these species occurred in this habitat, they were however, quite numerous. The road cannot be routed around the very high sensitive ecology feature (circled in pink) since the topography on that section is too steep. Rerouting will lengthen the road and cause more vegetation clearance and would additionally involve crossing of drainage lines. The current position of the road does therefore seem to be the most appropriate option.



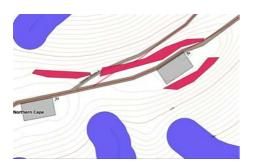
Case 2: The cliff has been mapped in red. The road crosses at a section that is less steep and there does not appear to be a suitable alternative since rerouting to the north or south involve extensive blasting to build the road. Should the road construction proceed all other mitigation measures regarding building of roads, mentioned in the impact assessment (Sections 10 and 11), should be applied.



Case 3: The road crosses the one end of a rocky sheet and once again there does not seem to be a suitable alternative with less impact to the environment or alternatively impacting one of the wetlands. Should the road construction proceed all other mitigation measures regarding building of roads, mentioned in the impact assessment (Sections 10 and 11), should be applied.



Case 5: The red areas mapped are cliffs. The road has been rerouted to follow the gap between the two cliffs. Should the road construction proceed all other mitigation measures regarding building of roads, mentioned in the impact assessment (Sections 10 and 11), should be applied.



ACKNOWLEDGEMENTS

- The authors would like to express their gratitude to Helga van der Merwe for assisting with some of the plant identifications.
- Marius Burger is thanked for his assistance with the reptile and amphibian lists for the area.
- The Compton Herbarium is thanked for making use of their facilities.
- John Manning at the Compton Herbarium is thanked for his assistance with some of the plant identifications.

REFERENCES AND BIBLIOGRAPHY

- ACOCKS, J.P.H. 1988. Veld Types of South Africa. 3rd edition. *Memoirs of the Botanical Survey of South Africa* 57: 1 146.
- ADAMS, J. 1976. *Wild flowers of the Northern Cape*. The Department of Nature and Environmental Conservation of the Provincial Administration of the Cape of Good Hope, Cape Town.
- ALEXANDER, G. & MARAIS, J. 2007. A guide to the reptiles of southern Africa. Struik Nature, Cape Town.
- ALMOND, J.E. 2010. Palaeontological Impact Assessment: Desktop study. Proposed Suurplaat Wind Energy Facility near Sutherland, Western Cape & Northern Cape provinces. Natura Viva cc, Cape Town.
- BIOTA, 2010. Biodiversity in southern Africa. Vol 1: patterns at local scale the BIOTA observatories. Eds: N. Jurgens, D.H. Haarmeyer, J. Luther-Mosebach, J. Dengler, M. Finckh & U. Schmiedel. Biocentre Klein Flottbek and Botanical Garden. University of Hamburg.
- BRANCH, W.R. 1998. Field guide to the snakes and other reptiles of southern Africa. Struik Publishers, Cape Town.
- BRANCH, B. 2008. Tortoises, terrapins & turtles of Africa. Struik Publishers, Cape Town.
- BROMILOW, C. 2010. Probleemplante en Indringeronkruide van Suid-Afrika. Briza Publications, Pretoria.
- BROWNLIE, S. 2005. Guideline for involving biodiversity specialists in EIA processes. CSIR Report No ENV-S-C
 2005 053 C. Department of Environmental Affairs & Development Planning. Provincial Government of the Western Cape, Cape Town.
- BRUYNS, P.V. 2005. Stapeliads of southern Africa and Madagascar. Volumes 1 & 2. Umdaus Press, Pretoria.
- CARA. 1983. *Conservation of Agricultural Resources Act* (No 43 of 1983), as amended 2001. Government Printer, Pretoria.
- CARRUTHERS, V. 2001. Frogs and frogging in southern Africa. Struik Publishers, Cape Town.
- CITES. 2017. APPENDICES I, II & III
- CLARK, V.R., BARKER, N.P. & MUCINA, L. 2011. The Roggeveldberge Notes on a botanically hot area on a cold corner of the southern Great Escarpment, South Africa. *South African Journal of Botany* 77: 112 126.
- COATES-PALGRAVE, K. & COATES-PALGRAVE, M. 2003. *Trees of southern Africa*. 3rd edition. Struik, Cape Town.
- COETZEE, K. 2005. *Caring for natural rangelands*. Pietermaritzburg: The University of KwaZulu-Natal Press, Pietermaritzburg.
- COETZEE, K. 2016. Practical techniques for habitat & wildlife management. New Voices Publishing Services, Cape Town.
- COUNCIL FOR GEOSCIENCE. 1983. Geological map SUTHERLAND 3220. 1: 250 000. Government Printer, Pretoria.
- COURT, D. 2010. Succulent flora of southern Africa. Third revised edition. Struik Nature. Cape Town.
- COWLING, R.M., RICHARDSON, D.M. & PIERCE, S.M. (Eds). 1997. Vegetation of southern Africa. University Press, Cambridge.
- CSIR in preparation. BA report for Kudusberg WEF.
- DAFF. 2017. Notice of the list of protected tree species under the National Forest Act 1998 (Act No. 84 of 1998). Government Gazette No. 41100, 8 September 2017.
- DEAT. 2007. *Strategic Environmental Assessment Guideline*. Integrated Environmental Guideline Series 4, Department of Environmental Affairs and Tourism (DEAT), Pretoria, South Africa.
- DEA. 2016. Distribution maps of mammals of South Africa. Website: <u>www.environment.gov.za/</u> distributionmapsmammalssouthafrica. Department of Environmental Affairs (DEA).
- DEAT. 2007. *Strategic Environmental Assessment Guideline*. Integrated Environmental Guideline Series 4, Department of Environmental Affairs and Tourism (DEAT), Pretoria, South Africa.
- DEAT. 2008. The National Protected Area Expansion Strategy 2008-2012: A framework for implementation. SANBI. Department of Environmental Affairs & Tourism.
- DEA&DP. 2007. Provincial guideline on biodiversity offsets. Revised draft, edition 2. Department of

Environmental Affairs & Development Planning. Provincial Government of the Western Cape, Cape Town.

- DESMET, P. & MARSH A. 2008. Namakwa District Biodiversity Sector Plan. Available from BGIS at http://bgis.sanbi.org/namakwa/project.asp
- DE VILLIERS, C.C., DRIVER, A., CLARK, B., EUSTON-BROWN, D.I.W., DAY, E.G., JOB, N, HELME, N.A., HOLMES, P.M., BROWNLIE, S. and REBELO, A.B. 2005. *Fynbos Forum Ecosystem Guidelines for Environmental Assessment in the Western Cape.* Fynbos Forum and Botanical Society of South Africa, Kirstenbosch.
- DE WITT, M., MUNSTER, F. & JAYIYA, T. 2006. *Provincial guideline on biodiversity offsets*. Department of Environmental Affairs and Development Planning. Western Cape, Cape Town.
- DRIVER A., SINK, K.J., NEL, J.N., HOLNESS, S., VAN NIEKERK, L., DANIELS, F., JONAS, Z., MAJIEDT, P.A., HARRIS, L.
 & MAZE, K. 2012. National Biodiversity Assessment 2011: An assessment of South Africa's biodiversity and ecosystems. Synthesis Report. South African National Biodiversity Institute and Department of Environmental Affairs, Pretoria.

DUNCAN, D. 2012. The genus Lachenalia. Kew Publishing, Kew.

DU PLESSIS, S.F. 1969. The past and present geographical distribution of the Perissodactyla and Artiodactyla in southern Africa. MSc dissertation. University of Pretoria, Pretoria.

DU PREEZ, L. & CARRUTHERS, V. 2009. A complete guide to the frogs of southern Africa. Struik Nature, Cape Town.

DWAF. 2005. *Environmental Best Practice Specifications: Operation Integrated Environmental Management.* Sub-Series No. IEMS. Department of Water Affairs and Forestry. Pretoria.

DWAF. 2006. Guide to the National Water Act. Department of Water Affairs and Forestry, Pretoria.

ESLER, K., MILTON, S.J. & DEAN, R.J. 2006. Karoo veld – ecology and management. Briza Publications, Pretoria.

- EWT. 2012. The Red Data Book of Mammals of South Africa: a conservation assessment. Endangered Wildlife Trust, South Africa.
- FISH, L., MASHAU, A.C., MOEAHA, M.J. & NEMBUDANI, M.T. 2015. Identification guide to southern African grasses. *Strelitzia* 36. SANBI, Pretoria.
- FRIEDMAN, Y. & DALY, B. (Eds). 2004. *Red Data book of the mammals of South Africa: a conservation assessment.* CBSG Southern Africa, Conservation Breeding Specialist Group (SSC/IUCN), Endangered Wildlife Trust, South Africa.
- GERBER, A., CILLIERS, C.J., VAN GINKEL, C. & GLEN, RENE. 2004. Aquatic plants. Department of Water Affairs and Forestry.
- GLEN, H. & VAN WYK, A.E. 2016. Guide to trees introduced into southern Africa. Struik Nature, Cape Town.
- GOLDBLATT, P. & MANNING, J.C. 2007. A revision of the southern African genus *Babiana*, Iridaceae: Crocoideae. Strelitzia 18: 1 98.
- HAMMER, S. 1993. The genus Conophytum: a conograph. Succulent Plant Publications, Pretoria.

HARTMANN, H.E.K. 2002. Illustrated handbook of succulent plants. AIZOACEAE A-Z. Springer-Verlag, Berlin.

- HENDERSON, L. 2001. *Alien weeds and invasive plants*. Plant Protection Research Institute Handbook no. 12, Agricultural Research Council, Pretoria.
- HENNEKENS, S.M. & SCHAMINEE, J.H.J. 2001. TURBOVEG: A comprehensive database management system for vegetation data. *Journal of Vegetation Science* 12: 589-591.
- HERRE, H. 1971. The genera of the Mesembryanthemaceae. Tafelberg Uitgewers, Cape Town.
- HOLNESS, S. & OOSTHUYSEN, E. 2016. Critical Biodiversity Areas of the Northern Cape, Technical Report. DENC, Springbok.
- JACOBSEN, N. 2005. Remarkable reptiles of South Africa. Briza, Pretoria.
- KIRKWOOD, D., PENCE, G.Q. & VON HASE, A. 2010 Western Cape Biodiversity Framework: Critical Biodiversity Areas and Ecological Support Areas of the Western Cape. A C.A.P.E. Land-use planning project.
- KRUGER, G.P. 1983. *Terreinmorfologiese kaart van suidelike Afrika*. Navorsingsinstituut vir Grond en Besproeiing. Department of Agriculture, Pretoria.
- LAND TYPE SURVEY STAFF. 1986. Land types of the map 3220 Sutherland. Memoirs of the Agricultural Natural Resources of South Africa No 3. Soil and Irrigation Research Institute, Department of Agriculture &

Water Supply (DAWS), Pretoria.

LEEMING, J. Scorpions of southern Africa. 2003. Struik Publishers, Cape Town.

- LE ROUX, P.M., KOTZE, C.D., NEL, G.P. & GLEN, H.F. 1994. *Bossieveld grazing plants of the Karoo and karoolike areas*. Bulletin 428. Department of Agriculture, Pretoria.
- MANNING, J. 2003. Wildflowers of South Africa. Briza, Pretoria.
- MILLS, G. & HES, L. 1997. The complete book of southern African mammals. Struik Winchester, Cape Town.
- MUCINA, L. & RUTHERFORD, M.C. (Eds). 2006. *Vegetation of South Africa, Swaziland and Lesotho*. Strelitzia 19. South African National Biodiversity Institute (SANBI), Pretoria.
- NCNCA. 2009. Northern Cape Nature Conservation Act (Act No. 9 of 2009). *Provincial Gazette Extraordinary,* Vol 17, No. 1374, 21 January 2010. Kimberley.
- NEMA. 1998. National Environmental Management Act (Act No. 107 of 1998). Department of Environmental Affairs, Pretoria.
- NEMA. 2014. Environmental Impact Assessment Regulations, 2014. National Environmental Management Act (Act No. 107 of 1998). Government Notice R. 982 and Listings Notices R. 983, R. 984 & R.985. Government Gazette Vol. 594, No. 38282 of 4 December 2014.
- NEMA. 2017. Amendments to the Environmental Impact Assessment Regulations, 2014. Listing Notices GRN 324, 325, 326 & 327. Government Gazette No. 40772, 7 April 2017. Department of Environmental Affairs, Pretoria.
- NEM:BA. 2004. National Environmental Management: Biodiversity Act (Act No. 10 of 2004). Government Printer, Pretoria.
- NEM:BA. 2011. National Environmental Management Act: Biodiversity Act (Act No. 10 of 2004) National list of ecosystems that are threatened and in need of protection. *Government Gazette* No. 34809, 9 December 2011. Department of Environmental Affairs, Pretoria.
- NEM:BA. 2013. National Environmental Management Act: Biodiversity Act (Act No 10 of 2004). Draft legislation and ToPS lists Part 1: *Threatened or protected species regulations.* Part 2: Publication of lists of species that are threatened or protected, activities that are prohibited and exemption from restriction. *Government Gazette* Vol. 574, No 36375, 16 April 2013. Department of Environmental Affairs. Pretoria.
- NEM:BA. 2014a. National Environmental Management: Biodiversity Act (Act No. 10 of 2004): Alien and Invasive Species Regulations in terms of Section 97(1) of the Government Notice R598 in Government Gazette 37885 dated 1 August 2014. Department of Environmental Affairs, Pretoria.
- NEM:BA. 2014b. Norms and Standards for Biodiversity Management Plans for Ecosystems. National Environmental Management: Biodiversity Act (Act No. 10 of 2004). Government Notice No. 83 in Government Gazette No 37302 of 7 February 2014.
- NEM:BA. 2016. National Environmental Management: Biodiversity Act (Act No. 10 of 2004) Alien and Invasive Species lists. Government Gazette, No 40166, 29 July 2016, published in terms of the Alien and Invasive Species Regulations of 2014, as read with NEM:BA, 2004. Department of Environmental Affairs, South Africa.
- NEM:PAA. 2003. The National Environmental Management: Protected Areas Act (Act No. 10 of 2003). Department of Environmental Affairs, South Africa.
- NFA. 1998. National Forests Act (Act No. 84 of 1998). Department of Agriculture, Forestry and Fisheries. Government Printer, Pretoria.
- NFA. 2017. Notice of the list of protected tree species under the National Forest Act, 1998 (Act No. 84 of 1998). Department of Agriculture, Forestry and Fisheries. Government Printer, Pretoria.
- NWA. 1998. National Water Act (Act No. 36 of 1998). Department of Water Affairs. Government Printer, Pretoria.
- PASSMORE, N.I. & CARRUTHERS, V.C. 1995. South African frogs: a complete guide. Witwatersrand University Press, Johannesburg.
- POOL-STANVLIET, R., DUFFEL-CANHAM, A., PENCE, G. & SWART, R. 2017. Western Cape Biodiversity Spatial *Plan Handbook.* CapeNature, Stellenbosch.

RAIMONDO, D., VON STADEN, L., FODEN, W., VICTOR, J.E., HELME, N.A., TURNER, R.C., KAMUNDI, D.A. & MANYAMA, P.A. (Eds). 2009. *Red lists of South African plants 2009. Strelitzia* 25. SANBI, Pretoria.

ROUGET, M., REYERS, B., JONAS, Z., DESMET, P., DRIVER, A., MAZE, K., EGOH, B. & COWLING, R.M. 2004. South African National Spatial Biodiversity Assessment 2004: Technical Report. Volume 1: Terrestrial Component. Pretoria: South African National Biodiversity Institute.

RUTHERFORD, M.C. & WESTFALL, R.H. 1994. *Biomes of southern Africa: an objective categorization*. Mem. Bot. Surv. Sth Afr. 63. 2nd edition. NBI, Pretoria.

SCHERRER, D., KÖRNER, C., 2011. Topographically controlled thermal-habitat differentiation buffers alpine plant diversity against climate warming. *Journal of Biogeography* 38: 406–416.

SKEAD, C.J. 2011. Historical incidence of the larger land mammals in the broader Northern and Western Cape. 2nd edition. Centre for African Conservation Ecology, NMMU, Port Elizabeth.

SKOWNO, A., TODD, S., SNADDON, K. & EWART-SMITH, J. 2015. Strategic Environmental Assessment for Wind and Solar Photovoltaic Energy in South Africa. Terrestrial and Aquatic Biodiversity Scoping Assessment Specialist Report. Appendix 4. ECOSOL GIS & Freshwater Consulting Group. CSIR & Department of Environmental Affairs.

SHEARING, D. & VAN HEERDEN, K. 1994. *Karoo. South African wild flower guide 6*. Botanical Society of South Africa. Cape Town.

SKINNER, J.D. & CHIMIMBA, C.T. 2005. *The mammals of the southern African subregion*. Cambridge University Press, Cambridge.

SKOWNO, A.L., HOLNESS, S.D. & DESMET, P. 2009. *Biodiversity assessment of the Central Karoo District Municipality*. DEAP Report EADPo5/2008.

SSA. 1980. *Stratigraphy of South Africa*. Handbook 8. Part 1. Pretoria: Government Printer.

SWANEPOEL, T. & BUNGARTZ, L. 2012. *Final Environmental Impact Report*. Proposed Renewable Energy Facility at the Perdekraal Site 2, Western Cape. Mainstream SA.

TICHY, L. 2002. JUICE, Software for vegetation classification. Journal of Vegetation Science 13: 451-453.

TICHY, L., HOLT, J. & NEJEZCHLEBOVA, M. 2011. JUICE program for management, analysis and classification of ecological data. Vegetation Science Group, Masaryk University, Brno.

TODD, S. 2013. Environmental impact assessment for the proposed Phase 1 of the Roggeveld Wind Energy Facility and associated grid connection infrastructure: Fauna & Flora specialist report for EIA. Simon Todd Consulting. Produced for Savannah Environmental (Pty) Ltd.

TOPOCADASTRAL MAP. 2008. 3220 CC PIENAARSFONTEIN. Government Printer, Pretoria.

TOPOCADASTRAL MAP. 2008. 3220 CC OLIVIERSBERG. Government Printer, Pretoria.

VAN DER MERWE, H. 2009. Patterns of plant diversity in the Hantam-Tanqua-Roggeveld subregion of the Succulent Karoo, South Africa. PhD thesis. University of Pretoria, Pretoria.

VAN DER MERWE, H. 2010. Wild flowers of the Roggeveld and Tanqua. Van der Merwe, Pretoria.

VAN DER MERWE, H., VAN ROOYEN, M.W. & VAN ROOYEN, N. 2008a. The vegetation of the Hantam-Tanqua-Roggeveld subregion, South Africa. Part 1: Fynbos Biome related vegetation. *Koedoe* 50: 61-81.

VAN DER MERWE, H., VAN ROOYEN, M.W. & VAN ROOYEN, N. 2008b. Vegetation of the Hantam-Tanqua-Roggeveld subregion, South Africa. Part 2. Succulent Karoo biome related vegetation. *Koedoe* 50: 160-183.

VAN JAARSVELD, E. & KOUTNIK, D. 2004. Umdaus Press, Hatfield.

VAN JAARSVELD, E., VAN WYK, B-E & SMITH, G. 2000. Vetplante van Suid-Afrika. Tafelberg Uitgewers, Cape Town.

VAN OUDTSHOORN, F. 2012. Guide to grasses of southern Africa. 3rd Edition. Briza, Pretoria.

VAN WYK, A.E. & SMITH, G.F. 1998. Regions of Floristic Endemism in southern Africa. Umdaus Press, Pretoria.

VAN WYK, A.E. & VAN WYK, P. 1997. Trees of southern Africa. Struik, Cape Town.

VAN WYK, B-E & SMITH, G. 1996. Guide to the Aloes of South Africa. Briza, Pretoria.

VAN WYK, B-E. & GERICKE, N. 2000. Peoples Plants. Briza, Pretoria.

VLOK, J. & VLOK, A. 2010. Plants of the Klein Karoo. Umdaus Press, Hatfield.

WBCSD. 2014. Biodiversity Management Plan (BMP) - guidance. Cement Sustainability Initiative (CSI)World

Business Council for Sustainable Development (WBCSD). Switzerland.

WEATHER BUREAU. 1988. Climate of South Africa. WB 40. Government Printer, Pretoria.

WEATHER BUREAU. 1998. Climate of South Africa. Government Printer, Pretoria.

- WCNECO. 1974. Western Cape Nature And Environmental Conservation Ordinance. 1974 (No. 19 OF 1974) as amended by the Western Cape Nature Conservation Laws Amendment Act, No. 3 of 2000. Province of Western Cape.
- WHITE, F. (1983). The vegetation of Africa. A descriptive memoir to accompany the UNESCO/AETFAT/UNSO vegetation map of Africa. Paris: UNESCO.

APPENDIX A

PLANT SPECIES CHECKLIST

CR = Critically Endangered; EN = Endangered; VU = Vulnerable; LC = Least concern; NT – Near Threatened; DD = Data Deficient; LC = Least Concern; Crit Rare = Critically Rare

Current study - refers to this report on the Kudusberg WEF

3220C - refers to the checklist for the 3220C quarter degree obtained from the NewPosa website of SANBI

NCNCA – Northern Cape Nature Conservation Act

WCNECO = Western Cape Nature and Environmental Conservation Ordinance

CITES = Convention on the International Trade in Endangered Species of Wild Fauna and Flora

ToPS = Threatened and Protected Species

		IUCN Threatened		Endemic or Near endemic	Current study	3220C	Van der Merwe <i>et al.</i> (2008a, 2008b)	Clark <i>et al</i> . (2011)	NCNCA	WCNECO	CITES	TOPS
Genus	Family	=					Vai	0				
Adenogramma glomerata	Crassulaceae	LC					х					
Adromischus humilis	Crassulaceae	RARE				x			2			
Adromischus marianiae var.												
immaculatus	Crassulaceae	NE				х			2			
Adromischus roaneanus	Crassulaceae	LC				х			2			
Aethephyllum pinnatifidum	Aizoaceae	LC						х	2			
Afroscirpoides dioeca	Cyperaceae	LC						х				
Agathosma sp. nov."roggeveldensis"	Rutaceae	-	End					х	2			
Albuca canadensis	Hyacinthaceae	LC			х							
Albuca concordiana	Hyacinthaceae	LC			х	х		х				
Albuca cooperi	Hyacinthaceae	LC						х				
Albuca namaquensis	Hyacinthaceae	LC				х		х				
Albuca sauveolens	Hyacinthaceae	LC						х				
Albuca setosa	Hyacinthaceae	LC						х				
Albuca spiralis	Hyacinthaceae	?			х							
Albuca viscosa	Hyacinthaceae	LC						х				
Allium synnotii	Alliaceae	LC						x				
Aloe microstigma	Asphodelaceae	LC			х			~	2	4	Ш	
Aloinopsis malherbei	Aizoaceae	LC	End		~			х	2	4		
Aloinopsis spathulata	Aizoaceae	LC	End					x	2	4		
Alonsoa unilabiata	Scrophulariaceae	LC	LIIG		х	х		x	2	-		
Alyssum minutum	Brassicaceae	*			x	^		x				
Amellus strigosus	Asteraceae	LC			^			x				
Amellus tridactylus subsp. olivaceus	Asteraceae	LC				х		^				
Amphiglossa tomentosa	Asteraceae	LC			x	^						
Ampingiossa tomentosa Amsinckia retrorsa	Boraginaceae	*			x							
		LC			x			х	2	4	П	
Anacampseros retusa Anginon fruticosum	Anacampserotaceae	LC			x	х			2	4		
	Apiaceae	LC						х	2			
Anginon verticillatum	Apiaceae					х			Z			
Anisodontea procumbens	Malvaceae	RARE				х						
Anisodontea triloba	Malvaceae	LC			х			х	~			
Annesorhiza altiscapa	Apiaceae	LC			х	х			2			
Anthospermum monticola	Rubiaceae	LC						х				
Anthospermum spathulatum subsp.	D 1 '	10										
spathulatum	Rubiaceae	LC CRIT						x				
Antimima androsacea	Aizoaceae	RARE	End					х	2	4		
Antimima cf. loganii	Aizoaceae	-						х	2	4		
Antimima dekenahi	Aizoaceae	LC	End					х	2	4		
Antimima distans	Aizoaceae	LC	Near	End				х	2	4		
Antimima emarcescens	Aizoaceae	RARE	End					х	2	4		
Antimima granitica	Aizoaceae	LC					х		2	4		
Antimima ivori	Aizoaceae	LC	End					х	2	4		
Antimima lokenbergensis	Aizoaceae	LC	End					х	2	4		
Antimima prolongata	Aizoaceae	LC	End		х			х	2	4		
Antimima stayneri	Aizoaceae	LC	End			х			2	4		

Antimima subtruncata	Aizoaceae	DD	Near End				х	2	4	
Antimima viatorum	Aizoaceae	LC					х	2	4	
Aptosimum indivisum	Scrophulariaceae	LC		х			х			
Aptosimum spinescens	Scrophulariaceae	LC		х						
Arctotheca calendula	Asteraceae	LC		х		х	х			
Arctotheca prostrata Arctotis acaulis	Asteraceae	LC LC		v			X			
Arctotis accouis Arctotis arctotoides	Asteraceae Asteraceae	LC		х			x x			
Arctotis diffusa	Asteraceae	LC					x			
Arctotis drigei	Asteraceae	LC		х	x		~			
Arctotis fastuosa	Asteraceae	LC		x						
Arctotis subacaulis	Asteraceae	LC		х	х					
Arctotis sulcocarpa	Asteraceae	LC	End		х		х			
Aristea cuspidata	Iridaceae	LC			х					
Aristida adscensionis	Poaceae	LC		х			х			
Aspalathus acicularis subsp. acicularis	Fabaceae	LC					х	2		
Asparagus asparagoides	Asparagaceae	LC		х			х			
Asparagus burchellii	Asparagaceae	LC					х			
Asparagus capensis	Asparagaceae	LC LC		х		х	х			
Asparagus declinatus Asparagus exuvialis	Asparagaceae Asparagaceae	NE		х			x x			
Asparagus fasciculatus	Asparagaceae	LC		^	х		^			
Asparagus ferox	Asparagaceae	LC			^		х			
Asparagus juniperoides	Asparagaceae	LC		х			A			
Asparagus microraphis	Asparagaceae	LC					х			
Asparagus mollis	Asparagaceae	VU					x			
Asparagus mucronatus	Asparagaceae	LC					х			
Asparagus multituberosus	Asparagaceae	LC		х						
Asparagus retrofractus	Asparagaceae	LC		х	х		х			
Asparagus rubicundis	Asparagaceae	LC					х			
Asplenium cordatum	Aspleniaceae	LC *		х	х		х			
Aster squamatus	Asteraceae						х			
Astroloba cf. foliolosa Astroloba bullulata	Asphodelaceae Asphodelaceae	LC LC		х	v			2		
Astroioba banalata Athanasia flexuosa	Asteraceae	LC			x x			Z		
Atriplex lindleyi	Chenopodiaceae	*			X	х				
Atriplex nummularia	Amaranthaceae	*		х						
Avena barbata	Poaceae	*					х			
Babiana cuneata	Iridaceae	LC		х	х			2	4	
Babiana flabellifolia	Iridaceae	LC	Near End				х	2	4	
Babiana mucronata subsp. mucronata	Iridaceae	LC			х			2	4	
Babiana praemorsa	Iridaceae	LC	End				х	2	4	
Babiana scariosa	Iridaceae	LC			х			2	4	
Babiana spathacea	Iridaceae	LC	End		х		x	2	4	
Babiana symmetrantha Babiana virginea	Iridaceae Iridaceae	LC RARE	End End				x	2 2	4 4	
Ballota africana	Lamiaceae	LC	Ellu	x	x		x x	2	4	
Bartholina etheliae	Orchidaceae	LC		^	x		^	2	4	Ш
Berkheya cardopatifolia	Asteraceae	LC			X		х	-	•	
Berkheya carlinifolia	Asteraceae	LC					x			
Berkheya heterophylla	Asteraceae	LC		х						
Berkheya onobromoides	Asteraceae	LC		х						
Berkheya spinosa	Asteraceae	LC					х			
Berkheya spinosissima subsp.										
namaensis var. namaensis	Asteraceae	NE			х		х			
Bolandia elongata	Asteraceae	LC					х			
Bolandia cf pedunculosa Bromus diandrus	Asteraceae	-								
Bromus pectinatus	Poaceae Poaceae	LC		x		x	x x			
Bromus tectorum	Poaceae	*		^		^	x			
Brownanthus vaginatus	Aizoaceae	LC				x	~	2	4	
Brunsvigia bosmaniae	Amaryllidaceae	LC			х		х	2	4	
Brunsvigia comptonii	Amaryllidaceae	LC					х	2	4	
Brunsvigia sp.	Amaryllidaceae	-		х	х			2	4	
Buglossoides arvensis	Boraginaceae	*			х					
Bulbine abyssinica	Asphodelaceae	LC		х				2		
Bulbine asphodeloides	Asphodelaceae	LC					х	2		
Bulbine longifolia	Asphodelaceae	LC			x			2		
Bulbine praemorsa Bulbine succulenta	Asphodelaceae Asphodelaceae	LC LC		x	х	v		2 2		
שמושוויב שנכעוצוונע	Asphouelacede	LC		х		х		2		

Dulling to the	A	DADE						2	
Bulbine torta Bulbinella elegans	Asphodelaceae Asphodelaceae	RARE LC	Near End	x x	x x		x x	2 2	
Bulbinella latifolia subsp. latifolia	Asphodelaceae	LC		x	^		x	2	
Bulbinella nutans	Asphodelaceae	LC		x			x	2	
Bulbinella triquetra	Asphodelaceae	LC		^	x		^	2	
Calobota pungens	Fabaceae	LC		х	^			2	
Capsella bursa-pastoris	Brassicaceae	*		x			х		
Carex acocksii	Cyperaceae	VU	End	^			x	2	
Carex divisa	Cyperaceae	*	LIIU				x	2	
Cenchrus ciliaris	Poaceae	LC					x		
Cephalophyllum sp.	Aizoaceae	-		х		x	^	2	4
Cerastium capense	Caryophyllaceae	LC		^		^	x	2	-
Chaenostoma caeruleum	Scrophulariaceae	LC		х			^		
Chaenostoma violaceum	Scrophulariaceae	LC		^			x		
Chaetobromus involucratus subsp.	Scrophulanaceae	LC					^		
dregeanus	Poaceae	LC					х		
Chamarea sp.	Apiaceae	-			x		^	2	
Cheilanthes capensis	Pteridaceae	LC		х	x		x	2	
Cheilanthes hastata	Pteridaceae	LC		^	x		x		
Cheilanthes induta	Pteridaceae	LC			^		x		
Cheiridopsis namaquensis	Aizoaceae	LC		v	v		x	2	4
Chenopodium album	Chenopodiaceae	*		х	х			Z	4
1	Chenopodiaceae	*					x		
Chenopodium murale							x		
Chlorophytum undulatum	Agavaceae	LC		x			х		
Chrysocoma ciliata	Asteraceae	LC		х	х	х	х		
Cineraria alchemilloides subsp	A -+								
alchemilloides	Asteraceae	LC					х		
Cineraria platycarpa	Asteraceae	LC			х				
Cineraria vallis-pacis	Asteraceae	LC					х	~	
Cleretum bellidiforme	Aizoaceae	LC					х	2	4
Cleretum booysenii	Aizoaceae	LC					х	2	4
Cleretum lyratifolium	Aizoaceae	RARE		х			х	2	4
Cleretum maughanii	Aizoaceae	LC				х		2	4
Cleretum papulosum subsp.	A:=======	LC						2	4
papulosum Cliffortia arboroa	Aizoaceae		End	х			х		4
Cliffortia arborea	Rosaceae	VU	End				X	1	
Cliffortia hantamensis	Rosaceae	LC					x		
Cliffortia ramosissima	Rosaceae	LC					х		
Codon royenii	Boraginaceae	LC					х	~	
Colchicum coloratum	Colchicaceae	?		х			х	2	
Colchicum coloratum subsp. burchellii	Colchicaceae	LC			х			2	
Colchicum crispum	Colchicaceae	LC	End				х	2	
Colchicum cuspidatum	Colchicaceae	LC	End	х			х	2	
Colchicum cf eucomoides	Colchicaceae			х				2	
Colchicum hantamense	Colchicaceae	LC	End				х	2	
Colchicum cf. latifolium	Colchicaceae	-		х				2	
Colchicum praeirroratum	Colchicaceae	LC	End				х	2	
Colchicum volutare	Colchicaceae	LC		х	х			2	
Conium sphaerocarpum	Apiaceae	LC					х	2	
Conophytum sp	Aizoaceae	-		х				2	4
Conyza scabrida	Asteraceae	NE					х		
Cotula coronopifolia	Asteraceae	LC		х			х		
Cotula leptalea	Asteraceae	LC		х					
Cotula microglossa	Asteraceae	LC		х		х	х		
Cotula nudicaulis	Asteraceae	LC		х		х			
Cotyledon orbiculata	Crassulaceae	LC		х			х	2	
Crassula alpestris	Crassulaceae	LC				х		2	
Crassula barbata	Crassulaceae	LC		х				2	
Crassula columnaris subsp. columnaris	Crassulaceae	LC		х	х			2	
Crassula corallina	Crassulaceae	LC					х	2	
Crassula cf. cotyledonis	Crassulaceae	LC		х				2	
Crassula cultrata	Crassulaceae	LC					х	2	
Crassula deltoidea	Crassulaceae	LC		х	х			2	
Crassula dependens	Crassulaceae	LC					х	2	
Crassula glomerata	Crassulaceae	LC		х				2	
Crassula muscosa	Crassulaceae	NE		х				2	
Crassula natans var. natans	Crassulaceae	LC					х	2	
Crassula nemorosa	Crassulaceae	LC					x	2	
Crassula pageae	Crassulaceae	LC		х	х			2	
Crassula pyramidalis	Crassulaceae	LC		x				2	
c. acoura pyrannaano		10		^				2	

Crassula roggeveldii	Crassulaceae	RARE	End		х		х	2		
Crassula rupestris	Crassulaceae	LC		х				2		
Crassula sarcocaulis subsp. sarcocaulis	Crassulaceae	LC		х			х	2		
Crassula sebaeoides	Crassulaceae	LC		х				2		
Crassula subaphylla	Crassulaceae	LC		х				2		
Crassula thunbergiana subsp.										
thunbergiana	Crassulaceae	LC		х	х			2		
Crassula tomentosa var. glabrifolia	Crassulaceae	NE			х			2		
Crassula umbella	Crassulaceae	LC		х				2		
Crassula vestita	Crassulaceae	RARE	End				х	2		
Crassula cf. vaillantii	Crassulaceae	-		х				2		
Cromidon austerum	Scrophulariaceae	LC	Near End				х			
Cromidon corrigioloides	Scrophulariaceae	LC		х			х			
Cromidon decumbens	Scrophulariaceae	LC	Near End		х		х			
Cromidon plantaginis	Scrophulariaceae	LC	Near End				х			
Cromidon varicalyx	Scrophulariaceae	LC	End			х	х			
Cucumis sp.	Cucurbitaceae	-		х						
Curio radicans	Asteraceae	LC		х			х			
Cyanella hyacinthoides L.	Tecophilaeaceae	LC					х	2		
Cyanella lutea	Tecophilaeaceae	LC		х	х		х	2		
Cyphia digitata	Lobeliaceae	LC		х		х				
Cysticapnos vesicaria subsp. vesicaria	Fumariaceae	LC		х	х		х			
Daubenya alba	Hyacinthaceae	NE	End				х	2		
Daubenya aurea	Hyacinthaceae	EN	End				х	2	4	
Delosperma subincanum	Aizoaceae	LC					x	2	4	
Delosperma acocksii	Aizoaceae	LC	End				x	2	4	
Delosperma sp.	Aizoaceae	-			х			2	4	
Delosperma sphalmantoides	Aizoaceae	vu	End		~		x	2	4	
Deverra denudata	Apiaceaee	LC		х						
Devia xeromorpha	Iridaceae	RARE	End	~			x	2	4	
Dianthus laingsburgensis	Caryophyllaceae	LC	2.1.0				x	-	•	
Dianthus namaensis	Caryophyllaceae	LC		х			~			
Diascia cardiosepala	Scrophulariaceae	LC	End	~			х	2	4	
Diascia dissimulans	Scrophulariaceae	LC	End				x	2	4	
Diascia floribunda (unresolved name)	Scrophulariaceae	?	End				x	2	4	
Diascia fragrans	Scrophulariaceae	LC	End		х		^	2	4	
Diascia hexensis	Scrophulariaceae	LC	LIIU		x			2	4	
Diascia lewisiae	Scrophulariaceae	VU	End		^		x	2	4	
Diascia macrophylla	Scrophulariaceae	LC	End	v	v		^	2	4	
Diascia macroprisita Diascia nana	Scrophulariaceae	LC	End	x x	x x		х	2	4	
Diascia parviflora	Scrophulariaceae	LC	LIIU				x	2	4	
Diascia sacculata		LC		х	x		x	2	4	
Diascia sacculata Diascia sp.	Scrophulariaceae	LC			x			2	4	
Diascia sp. Dicerothamnus rhinocerotis	Scrophulariaceae	LC			х	.,	.,	Z	4	
	Asteraceae			х		х	х			
Dicoma capensis	Asteraceae	LC			х					
Dicoma picta	Asteraceae	LC		х						
Didelta spinosa	Asteraceae	LC				х				
Dimorphotheca cuneata	Asteraceae	LC		х		х	х			
Dimorphotheca sinuata	Asteraceae	LC				х				
Dipcadi brevifolium	Hyacinthaceae	LC		х						
Diospyros austro-africana	Ebenaceae	LC		х			х	_		
Disa conferta	Orchidaceae	LC			х			2	4	II
Dischisma sp.	Scrophulariaceae	-			х					
Disperis purpurata subsp. purpurata	Orchidaceae	LC		х	х		х	2	4	Ш
Dodonaea viscosa var. angustifolia	Sapindaceae	LC					х			
Drimia capensis	Hyacinthaceae	LC		х	х					
Drimia marginata	Hyacinthaceae	LC	Near End				х			
Drimia physodes	Hyacinthaceae	LC					х			
Drosanthemum eburneum	Aizoaceae	DD	End		х		х	2	4	
Drosanthemum floribundum	Aizoaceae	LC	End		х		х	2	4	
Drosanthemum hispidum	Aizoaceae	LC					х	2	4	
Drosanthemum latipetalum	Aizoaceae	LC				х		2	4	
Ehrharta calycina	Poaceae	LC		х			х			
Ehrharta delicatula	Poaceae	LC		х			х			
Ehrharta eburnea	Poaceae	NT	End				х			
Ehrharta longiflora	Poaceae	LC		х	х		х			
Ehrharta melicoides	Poaceae	LC		х		х	х			
Ehrharta triandra	Poaceae	LC					x			
Empodium plicatum	Hypoxidaceae	LC			х		х			
Enneapogon scaber	Poaceae	LC			x		x			

Galenia fruticosaAizoaceaeLCxx24Galenia filiformisAizoaceaeLCx24Galenia sarcophyllaAizoaceaeLCx24Galenia sarcophyllaAizoaceaeLCx24Galenia secundaAizoaceaeLCx24Galeomma oculus-catiAsteraceaeLCx24Galium spurium subsp. africanumRubiaceaeLCEndxx2Gazania heterochaetaAsteraceaeLCxxx4Gazania lichtensteiniiAsteraceaeLCxxx4Gazania rigidaAsteraceaeLCxxx4Geissorhiza cantharophilaIridaceaeLCxx24Geissorhiza heterostylaIridaceaeLCxx24Geissorhiza spiralisIridaceaeVUx24Gethyllis pectinataAmaryllidaceaeVUx24	Erica sp.	Ericaceae	-			x					
Ericocpholas decusatasAsteraceaeLCxxEricocepholas marcaphyllusAsteraceaeLCxxxEricocepholas purpuresAsteraceaeLCxxxxEricocepholas purpuresAsteraceaeLCxxxxEricocepholas purpuresRuscaceae-xxxxEricogermun concenseRuscaceaeLCxxxxEricogermun paradoxumGeraniaceaeLCLCxxx2Erodium cicutariumGeraniaceaeLCxxx2Euconis reginHyacinthaceaeLCxxx2EuphorbiocaeLCxxx2EuphorbiocaeeLCxxx2EuphorbiocaeeLCxxx2EuphorbiocaeeLCxxx2EuphorbiocaeeLCxxx2EuphorbiocaeeLCxxx2EuphorbiocaeeLCxxx2EuphorbiocaeeLCxxxxEuphorbiaceaeLCxxxxEuphorbiaceaeLCxxxxEuphorbiaceaeLCxxxxEuphorbiaceaeLCxxxxEuphorbiaceaeLCxxxxEuph					х	х	х	х			
Ericocaphalus grandifloussAsteraceaeRARExxEricocaphalus microphyllusAsteraceaeLCEndxxxxxEriosepmunu capenseRuscaceae?xxxxxxxEriosepmunu facilicomeRuscaceae.xxxxxxxEriospermun paradoxumRuscaceaeLCxxxxxzzEriospermun fanimarginatumGeraniaceaeLCxxxz2Eudolum nocktaturiuGeraniaceaeLCxxz22Euphorbia orlinticaeEuphorbiaceaeLCxxz22Euphorbia orlinticaeEuphorbiaceaeLCxxz22Euphorbia orlinticaeEuphorbiaceaeLCxxz22Euphorbia orlinticaeEuphorbiaceaeLCxxz22Euphorbia orlinticaeEuphorbiaceaeLCxxxz22Euphorbia orlinticasAsteraceaeLCxxxxz22Euphorbia orlinticasAsteraceaeLCxxxxxz22Euphorbia orlinticasAsteraceaeLCxxxxxxxxxxxxxxxxxxx <td>Eriocephalus africanus</td> <td>Asteraceae</td> <td>LC</td> <td></td> <td>х</td> <td></td> <td></td> <td></td> <td></td> <td></td> <td></td>	Eriocephalus africanus	Asteraceae	LC		х						
Ericoepholus murcapenyureusAsteraceaeLCxxxEriospermum capenseRuscaceaexxxxxEriospermum capenseRuscaceaexxxxxEriospermum paradoxumRuscaceaeLCxxxxEriospermum lanimarginatumGeraniaceaeLCxxxzEradium cicutariumGeraniaceaeLCxxz2Euconis regiaHyacinthaceaeLCxxz2Euphorbio civitatiEuphorbiaceaeLCxxz2Euphorbio muricataEuphorbiaceaeLCxxz2Euphorbio muricataEuphorbiaceaeLCxxz2Euphorbio muricataEuphorbiaceaeLCxxz2Euryops inbricatusAsteraceaeLCxxz2Euryops inbricatusAsteraceaeLCxxxzEuryops morbihiAsteraceaeLCxxxz2Euryops morbihiAsteraceaeLCxxxxzEuryops morbihidaAsteraceaeLCxxxxzEuryops morbihiAsteraceaeLCxxxxzEuryops morbihiAsteraceaeLCxxxxzEuryops morbihiAstera	Eriocephalus decussatus	Asteraceae	LC		Х		х				
Ericepolus purpureus Asteraceae LC End x x x x Eriospermum cf. alcicorne Ruscaceae - x x x Eriospermum paradoxum Ruscaceae LC x x x Eriospermun inimiarginitum Geraniaceae LC x x x Eriodium moschatum Geraniaceae LC Na x z Euconis regio Hyacinthaecae LC Na x z Euphorbia criata Euphorbiaceae LC Na x z Euphorbia multiceps Euphorbiaceae LC x x z Euphorbia multiceps Euphorbiaceae LC x x z Euphorbia multiceps Euphorbiaceae LC x x z Euphorbia creace LC x x x z Euphorbia creace LC x x x z Euphorbia creace LC <t< td=""><td>Eriocephalus grandiflorus</td><td>Asteraceae</td><td>RARE</td><td></td><td>х</td><td>х</td><td></td><td></td><td></td><td></td><td></td></t<>	Eriocephalus grandiflorus	Asteraceae	RARE		х	х					
Eriospermum capenseRuscaceae?xEriospermum paradoxumRuscaceaeLCxxEriospermum lanimarginatumRuscaceaeLCxxEriodum cicutariumGeraniaceaeLCxxzErodum moschatumGeraniaceaeLCxxzEuconis regiaHyacinthaceaeLCxxz2Euphorbia contratumEuphorbiaceaeLCxxz2Euphorbia contratuEuphorbiaceaeLCxxz2Euphorbia muritanicaEuphorbiaceaeLCxxz2Euphorbia muritanicaEuphorbiaceaeLCxxz2Euphorbia muritanicaEuphorbiaceaeLCxxz2Euphorbia muritanicaEuphorbiaceaeLCxxz2Euphorbia tombifoliaEuphorbiaceaeLCxxz2Euphorbia tombifoliaEuphorbiaceaeLCxxz2Europas mutifidusAsteraceaeLCxxz2Europas mutifidusAsteraceaeLCxxz2Europas mutifidusAsteraceaeLCxxz2Europas mutifidusAsteraceaeLCxxz2Europas mutifidusAsteraceaeLCxxz2Europas mutifidusAsteraceaeLCxx<	Eriocephalus microphyllus	Asteraceae	LC		х		х				
Eriospermum cipenseRuscaceae?xEriospermum lanimarginatumRuscaceaeLCxxEriospermum lanimarginatumGeraniaceaeLCxxErodium cicutariumGeraniaceaeLCxx2Euconis regiaHyacinthaceaeLCxx2Euphorbio rylindricaEuphorbiaceaeLCxx2Euphorbio rotatEuphorbiaceaeLCxx2Euphorbio muritanicaEuphorbiaceaeLCxx2Euphorbio muritanicaEuphorbiaceaeLCxx2Euphorbio muritanicaEuphorbiaceaeLCxx2Euphorbia onuticataEuphorbiaceaeLCxx2Euphorbia onuticataEuphorbiaceaeLCxx2Euryops imbricatusAsteraceaeLCxxxEuryops indicitatisAsteraceaeLCxxxEuryops multifidusAsteraceaeLCxxxEuryops multifidusAsteraceaeLCxxxEuryops multifidusAsteraceaeLCxxxEuryops multifidusAsteraceaeLCxxxEuryops multifidusAsteraceaeLCxxxEuryops multifidusAsteraceaeLCxxxElicia dustratisAsteraceaeLCxxxElicia dustra		Asteraceae	LC	End	х	х	х	х			
Ériospermum paradoxum Ruscaceae - x Eriospermun paradoxum Ruscaceae LC x x Eriospermun paradoxum Geraniaceae LC x x z Erodium cicutarium Geraniaceae LC x x z Erodium cicutarium Geraniaceae LC x x z Euphorbia regia Hyacinthaceae LC Near End x z z Euphorbia foricata Euphorbiaceae LC X x z z Euphorbia muritarica Euphorbiaceae LC x x z z Euphorbia fonomificia Euphorbiaceae LC x x z z Euphorbia fonomificia Euphorbiaceae LC x x z z Euphorbia fonomificia Asteraceae LC x x z z Euphorbia fonomifica Asteraceae LC x x z z <tr< td=""><td></td><td></td><td>2</td><td></td><td></td><td></td><td></td><td></td><td></td><td></td><td></td></tr<>			2								
Eriospermum jaradaxumRuscaceaeLCxEriospermum laninarginatumGeraniaceaeLCEndxxErodium ciutariumGeraniaceae*xxzEccomis regiaHyacintaceaeLCNear Endx2Euphorbia civitariumEuphorbiaceaeLCNear Endx2Euphorbia civitariumEuphorbiaceaeLCxx2Euphorbia civitariumEuphorbiaceaeLCxx2Euphorbia muritariaEuphorbiaceaeLCxx2Euphorbia muritariaEuphorbiaceaeLCxx2Euphorbia muritariaEuphorbiaceaeLCxx2Euphorbia muritariaEuphorbiaceaeLCxx2Euphorbia tombifoliaEuphorbiaceaeLCxx2Euryops imbricatusAsteraceaeLCxxx1Euryops imbricatusAsteraceaeLCxxxxEuryops imbricatusEuryops multifulusAsteraceaeLCxxxxxFelicia diadiaEuryops multifulusAsteraceaeLCxxxxFelicia diadiaEuryops multifulusAsteraceaeLCxxxxFelicia diadiaEuryops multifulusAsteraceaeLCxxxxFelicia diadiaFelicia dustralAsteraceaeLCxx											
Eriospernum lanimarginatum Ruscaceae LC Ka X Erodium moschatum Geraniaceae * X X Z Eucomis regia Hyacinthaceae LC X X Z Euphorbia cita Euphorbiaceae LC Near End X Z Euphorbia citata Euphorbiaceae LC Near End X Z Euphorbia muritatica Euphorbiaceae LC X X Z Euphorbia muritatica Euphorbiaceae LC X X Z Euphorbia muritatica Euphorbiaceae LC X X Z Euphorbia muritatia Euphorbiaceae LC X X Z Euphorbia tostoinfera Euphorbiaceae LC X X Z Euryops muritatus Asteraceae LC X X X Z Euryops sp. nov. (Nordenstam, pers. Steraceae LC X X Z Euryops sp. nov. (Nordenstam, pers. Steraceae LC X X Z Felicia ditiduia											
Erodium cicutarium Geraniaceae LC x x x Erodium moschatum Geraniaceae * x 2 Eucomis regia Hyacinthaceae LC Nar 2 Euphorbia cylindrica Euphorbiaceae LC Nar X 2 Euphorbia muritarica Euphorbiaceae LC X X 2 Euphorbia solonifera Euphorbiaceae LC X X X 2 Euryops mintridus Asteraceae LC X Z Euphorbia conininininininininin				E a d	x						
Eradium maschatum Geraniaceae * x z Eucomis regia Hyacinthaceae LC x x 2 Euphorbia criata Euphorbiaceae LC x x 2 Euphorbia criata Euphorbiaceae LC x x 2 Euphorbia muticata Euphorbiaceae LC x x 2 Euphorbia muticata Euphorbiaceae LC x x 2 Euphorbia stolonifera Euphorbiaceae LC x x 2 Euphorbia stolonifera Euphorbiaceae LC x x x 2 Euryops intrifious Asteraceae LC x x x x x Euryops sp. nov. (Nordenstam, pers. x </td <td></td> <td></td> <td></td> <td>End</td> <td></td> <td></td> <td></td> <td></td> <td></td> <td></td> <td></td>				End							
Loudin Modulation Operatinateset X X Z E Euphorbia cylindrica Euphorbia cese LC Near End X Z Euphorbia foricata Euphorbia cese LC X X Z Euphorbia munitatica Euphorbia cese LC X X Z Euphorbia munitatica Euphorbia cese LC X X Z Euphorbia munitatica Euphorbia cese LC X X Z Euphorbia foria foria Euphorbia cese LC X X Z Euphorbia foria Euphorbia cese LC X X X Z Euryops multifidus Asteraceae LC X X X X Z Euryops multifidus Asteraceae LC X X X X Z Euryops multifidus Asteraceae LC X X X Z Euryops multifidus Asteraceae LC X X							х	х			
Euphorbia circataEuphorbiaceaeLCNear Endx22Euphorbia nutrataricaEuphorbiaceaeLCxxx2Euphorbia muticepsEuphorbiaceaeLCxxx2Euphorbia muticepsEuphorbiaceaeLCxx22Euphorbia numicataEuphorbiaceaeLCxx22Euphorbia consolitationaEuphorbiaceaeLCxx22Euphorbia consolitationaEuphorbiaceaeLCxx22Euryops annusAsteraceaeLCxx <td></td> <td></td> <td></td> <td></td> <td>Х</td> <td></td> <td></td> <td></td> <td></td> <td></td> <td></td>					Х						
Euphorbia.Euphorbia.Cxx2ZEuphorbia multicapsEuphorbiaceaeLCxxx2Euphorbia multicapsEuphorbiaceaeLCxx2Euphorbia multicapsEuphorbiaceaeLCxx2Euphorbia multicapsEuphorbiaceaeLCxx2Euphorbia stoloniferaEuphorbiaceaeLCxx2Euphorbia tenoxAsteraceaeLCxxx2Euryops multicausAsteraceaeLCxxxxxEuryops multifuusAsteraceaeLCxxxxxxEuryops multifuusAsteraceaeLCxxx<	Eucomis regia	Hyacinthaceae	LC					х	2		
Euphorbia mauritanicaEuphorbiaceaeLCxxx2Euphorbia multicepsEuphorbiaceaeLCx2Euphorbia nombifolaEuphorbiaceaeLCxx2Euphorbia chombifolaEuphorbiaceaeLCxx2Euphorbia chombifolaEuphorbiaceaeLCxx2Eurpors annuusAsteraceaeLCxxx2Euryops minitatusAsteraceaeLCxxxxxEuryops minitatusAsteraceaeLCxxxxxxEuryops montatiAsteraceaeLCxxxxxxxEuryops montatifiAsteraceaeLCxxxxxxxEuryops profitifusAsteraceaeLCxxxxxxxFelicia difigioAsteraceaeLCxxxxxxxxFelicia difigioAsteraceaeLCxxx </td <td>Euphorbia cylindrica</td> <td>Euphorbiaceae</td> <td>LC</td> <td>Near End</td> <td></td> <td></td> <td></td> <td>х</td> <td>2</td> <td></td> <td>Ш</td>	Euphorbia cylindrica	Euphorbiaceae	LC	Near End				х	2		Ш
Euphorbia:reageLCX2Euphorbia:reageLCXX2Euphorbia:reageLCXX2Euphorbia:reageLCXX2Euphorbia:reageLCXX2Euphorbia:reageLCXX2Euryops imbricatusAsteraceaeLCXXXEuryops imbricatusAsteraceaeLCXXXEuryops marithiAsteraceaeLCXXXEuryops marithiAsteraceaeLCXXXEuryops marithiAsteraceaeLCXXXEuryops marithiAsteraceaeLCXXXEuryops marithiAsteraceaeLCXXXXEuryops marithiAsteraceaeLCXXXXEuryops marithiAsteraceaeLCXXXXFelicia dustralisAsteraceaeLCXXXXFelicia dustralisAsteraceaeLCXXXXFelicia duricatAsteraceaeLCXXXXFelicia duricatAsteraceaeLCXXXXFelicia duricatAsteraceaeLCXXXXFelicia duridaAsteraceaeLCXXXXFelicia duricatAsteraceaeLCXXXZ4 </td <td>Euphorbia loricata</td> <td>Euphorbiaceae</td> <td>LC</td> <td></td> <td>х</td> <td></td> <td></td> <td>х</td> <td>2</td> <td></td> <td>П</td>	Euphorbia loricata	Euphorbiaceae	LC		х			х	2		П
Euphorbia:reageLCX2Euphorbia:reageLCXX2Euphorbia:reageLCXX2Euphorbia:reageLCXX2Euphorbia:reageLCXX2Euphorbia:reageLCXX2Euryops imbricatusAsteraceaeLCXXXEuryops imbricatusAsteraceaeLCXXXEuryops marithiAsteraceaeLCXXXEuryops marithiAsteraceaeLCXXXEuryops marithiAsteraceaeLCXXXEuryops marithiAsteraceaeLCXXXEuryops marithiAsteraceaeLCXXXXEuryops marithiAsteraceaeLCXXXXEuryops marithiAsteraceaeLCXXXXFelicia dustralisAsteraceaeLCXXXXFelicia dustralisAsteraceaeLCXXXXFelicia duricatAsteraceaeLCXXXXFelicia duricatAsteraceaeLCXXXXFelicia duricatAsteraceaeLCXXXXFelicia duridaAsteraceaeLCXXXXFelicia duricatAsteraceaeLCXXXZ4 </td <td>Euphorbia mauritanica</td> <td>Euphorbiaceae</td> <td>LC</td> <td></td> <td>х</td> <td></td> <td>х</td> <td>х</td> <td>2</td> <td></td> <td>П</td>	Euphorbia mauritanica	Euphorbiaceae	LC		х		х	х	2		П
Euphorbia muricataEuphorbiaceaeLCxx2Euphorbia cloniferaEuphorbia ceaeLCx2Euphorbia tenaxEuphorbia ceaeLCx2Euryops annusAsteraceaeLCxx2Euryops imbricatusAsteraceaeLCxxxxEuryops imbricatusAsteraceaeLCxxxxxEuryops marlathiiAsteraceaeLCxxxxxxEuryops subtriffurusAsteraceaeLCxxxxxxEuryops subtriffusAsteraceaeLCxxxxxxEuryops sp. nov. (Nordenstam, pers			IC		x				2		Ш
Euphorbia chombifoliaEuphorbiaceaeLCxz2Euphorbia coloniferaEuphorbiaceaeLCxx2Euphorbia tenaxEuphorbiaceaeLCxx2Euryops annuusAsteraceaeLCxxx2Euryops inbricatusAsteraceaeLCxxxxxEuryops marlothiAsteraceaeRAEEndxxxxxEuryops marlothiAsteraceaeLCxxxxxxxEuryops sp. nov. (Nordenstam, pers.Cxx <t< td=""><td></td><td>•</td><td></td><td></td><td></td><td>x</td><td></td><td>x</td><td></td><td></td><td>11</td></t<>		•				x		x			11
Euphorbia stoloniferaEuphorbiaceaeLCxx2Euphorbia tenaxEuphorbiaceaeLCxz2Euryops nonuusAsteraceaeLCxxxzEuryops inbricatusAsteraceaeLCxxxxzEuryops mariothiAsteraceaeRAREEndxxxzzEuryops multiflausAsteraceaeLCxxxxzzEuryops multiflausAsteraceaeLCxxxxzzEuryops trifidusAsteraceaeLCxxxxzzFelicia durgeiAsteraceaeLCxxxxzzFelicia dubiaAsteraceaeLCxxxzzzFelicia dubiaAsteraceaeLCxxxzzzFelicia dubiaAsteraceaeLCxxxzzzFelicia dubiaAsteraceaeLCxxxzzzFelicia dubiaAsteraceaeLCxxxzzzFelicia dubiaAsteraceaeLCxxxzzzFelicia dubiaAsteraceaeLCxxxzzzFelicia dubiaAsteraceaeLCxxxzzzFelicia dubia <t< td=""><td></td><td></td><td></td><td></td><td>v</td><td>^</td><td></td><td>~</td><td></td><td></td><td></td></t<>					v	^		~			
Euphorbia tenaxEuphorbiaceaeLCx2Euryops monuusAsteraceaeLCxxxEuryops minifeatusAsteraceaeLCxxxxEuryops minifeatusAsteraceaeLCxxxxxEuryops minifeatusAsteraceaeLCxxxxxxEuryops minifeatusAsteraceaeLCxxxxxxxEuryops sp. nov. (Nordenstam, pers.Cxx <td></td>											
Euryops annuusAsteraceaeLCxxEuryops imbricatusAsteraceaeLCxxxEuryops marlothiiAsteraceaeLCxxxEuryops marlothiiAsteraceaeRAREEndxxEuryops molifidusAsteraceaeLCxxxEuryops nov. (Nordenstam, pers.comm.)AsteraceaeLCxxxEuryops rov. (Nordenstam, pers.comm.)AsteraceaeLCxxxFelicia dustralisAsteraceaeLCxxxFelicia dustralisAsteraceaeLCxxxxFelicia dustralisxxFelicia dustralisAsteraceaeLCxxxFelicia dustralisxxFelicia durigatiAsteraceaeLCxxxxFelicia dustraliaxxxFelicia muricataAsteraceaeLCxxxxFelicia dustraliaxxxxxxFelicia acotrataAsteraceaeLCxxx </td <td></td> <td>•</td> <td></td> <td></td> <td>х</td> <td></td> <td>x</td> <td></td> <td></td> <td></td> <td>11</td>		•			х		x				11
Euryops imbricatusAsteraceaeLCxxxxEuryops notrolthiiAsteraceaeLCxxxxEuryops moltifidusAsteraceaeRAREEndxxEuryops sp. nov. (Nordenstam, persxxxEuryops trifidusAsteraceaeLCxxxEuryops trifidusAsteraceaeLCxxxxFelicia dustralisAsteraceaeLCxxxxFelicia dustralisAsteraceaeLCxxxxFelicia dustralisAsteraceaeLCxxxxFelicia dustralisAsteraceaeLCxxxxxFelicia filifolaAsteraceaeLCxxxxxxFelicia dustralisAsteraceaeLCxxxxxxxFelicia dustratiaAsteraceaeLCxxxxxxxxFelicia dorotaAsteraceaeLCxxxxxxxxxFelicia oatoraAsteraceaeLCxxxxxxxxxxxxxxxxxxxxxxxxxxxxxxxxxxxxxx <td< td=""><td></td><td></td><td></td><td></td><td></td><td>х</td><td></td><td></td><td>2</td><td></td><td>Ш</td></td<>						х			2		Ш
Euryops lateriflorusAsteraceaeLCxxxxxEuryops marlothiiAsteraceaeRAREEndxxxEuryops marlothiiAsteraceaeLCxxxEuryops sp. nov. (Nordenstam, pers.xxxxxxEuryops trifldusAsteraceaeLCxxxxxFelicia australisAsteraceaeLCxxxxxxFelicia dregeiAsteraceaeLCxxxxxxxFelicia dilifoliaAsteraceaeLCxxxxxxxFelicia hirisutaAsteraceaeLCxxxxxxxFelicia odorataAsteraceaeLCxxxxxxxFelicia odorataAsteraceaeLCxxxxxxxFelicia odorataAsteraceaeLCxxxxxxxxFelicia odorataAsteraceaeLCxxxxxxxxxFelicia odorataAsteraceaeLCxxxxxxxxxxxxxxxxxxxxxxxxxxxxxxxxxx <td< td=""><td>Euryops annuus</td><td>Asteraceae</td><td>LC</td><td></td><td></td><td></td><td>х</td><td></td><td></td><td></td><td></td></td<>	Euryops annuus	Asteraceae	LC				х				
Euryops marlothiiAsteraceaeRAREEndxxEuryops prov. (Nordenstam, pers.AsteraceaeLCxxxcomm.)AsteraceaeLCxxxEuryops prov. (Nordenstam, pers.KateraceaeLCxxxEuryops trifidusAsteraceaeLCxxxxFelicia dustralisAsteraceaeLCxxxxFelicia dustralisAsteraceaeLCxxxxFelicia dustralisAsteraceaeLCxxxxFelicia dustraAsteraceaeLCxxxxFelicia macronhizaAsteraceaeLCxxxxFelicia moronhizaAsteraceaeLCxxxxFelicia odorataAsteraceaeLCxxxxFelicia cobridaAsteraceaeLCxxxxFelicia cobridaAsteraceaeLCxxxxFelicia cobridaAsteraceaeLCxxxxxFelicia cobridaAsteraceaeLCxxxxxFelicia diricanaPoaceaeLCxxxxxxFockae comruApocynaceaeLCxxxx24Galenia fiftionsAizoaceaeLCxxx24Galen	Euryops imbricatus	Asteraceae	LC		х			х			
Euryops multifidusAsteraceaeLCxxxEuryops sp. nov. (Nordenstam, pers.Asteraceae-xxEuryops trifidusAsteraceaeLCxxxFelicia dustralisAsteraceaeLCxxxFelicia degeiAsteraceaeLCxxxxFelicia dubiaAsteraceaeLCxxxxFelicia dibiaAsteraceaeLCxxxxFelicia dubiaAsteraceaeLCxxxxFelicia dubiaAsteraceaeLCxxxxFelicia muricataAsteraceaeLCxxxxFelicia odorataAsteraceaeLCxxxxFelicia scabridaAsteraceaeLCxxxxFestuca scabraPoaceaeLCxxxxFockea comaruApocynaceaeLCxxxz4Galenia difinisAizoaceaeLCxxz4Galenia difinisAizoaceaeLCxxz4Galenia fulformisAizoaceaeLCxxz4Galenia fulformisAizoaceaeLCxxz4Galenia fulformisAizoaceaeLCxxz4Galenia fulformisAizoaceaeLCxxz4 <tr<< td=""><td>Euryops lateriflorus</td><td>Asteraceae</td><td>LC</td><td></td><td>х</td><td>х</td><td>х</td><td>х</td><td></td><td></td><td></td></tr<<>	Euryops lateriflorus	Asteraceae	LC		х	х	х	х			
Euryops multifidusAsteraceaeLCxxxEuryops sp. nov. (Nordenstam, pers.Asteraceae-xxEuryops trifidusAsteraceaeLCxxxFelicia dustralisAsteraceaeLCxxxFelicia degeiAsteraceaeLCxxxxFelicia dubiaAsteraceaeLCxxxxFelicia dibiaAsteraceaeLCxxxxFelicia dubiaAsteraceaeLCxxxxFelicia dubiaAsteraceaeLCxxxxFelicia muricataAsteraceaeLCxxxxFelicia odorataAsteraceaeLCxxxxFelicia scabridaAsteraceaeLCxxxxFestuca scabraPoaceaeLCxxxxFockea comaruApocynaceaeLCxxxz4Galenia difinisAizoaceaeLCxxz4Galenia difinisAizoaceaeLCxxz4Galenia fulformisAizoaceaeLCxxz4Galenia fulformisAizoaceaeLCxxz4Galenia fulformisAizoaceaeLCxxz4Galenia fulformisAizoaceaeLCxxz4 <tr<< td=""><td>Euryops marlothii</td><td>Asteraceae</td><td>RARE</td><td>End</td><td></td><td></td><td></td><td>х</td><td></td><td></td><td></td></tr<<>	Euryops marlothii	Asteraceae	RARE	End				х			
Euryops sp. nov. (Nordenstam, pers.comm.)Asteraceae-×Euryops trifidusAsteraceaeLC××Felicia dustralisAsteraceaeLC××Felicia dugeiAsteraceaeLC×××Felicia dubiaAsteraceaeLC×××Felicia dubiaAsteraceaeLC×××Felicia filifoliaAsteraceaeLC×××Felicia macrothizaAsteraceaeLC×××Felicia morothizaAsteraceaeLC×××Felicia ovataAsteraceaeLC×××Felicia ovataAsteraceaeLC×××Felicia ovataAsteraceaeLC×××Felicia ovataAsteraceaeLC×××Felicia ovataAsteraceaeLC×××Fockea comaruApocynaceaeLC×××Fockaa comaruApocynaceaeLC××24Galenia affinisAizoaceaeLC××24Galenia affinisAizoaceaeLC××24Galenia filiformisAizoaceaeLC××24Galenia filiformisAizoaceaeLC××24Galenia filiformisAizoaceaeLC××24Galenia filiformis		Asteraceae	LC		х	x					
comm.)Asteraceae.xEuryops trifidusAsteraceaeLCxxFelicia australisAsteraceaeLCxxxFelicia dustralisAsteraceaeLCxxxFelicia dubiaAsteraceaeLCxxxxFelicia filifoliaAsteraceaeLCxxxxFelicia filifoliaAsteraceaeLCxxxxFelicia muricataAsteraceaeLCxxxxFelicia ovataAsteraceaeLCxxxxFelicia odorataAsteraceaeLCxxxxFelicia sacbridaAsteraceaeLCxxxxFestuca scabraPoaceaeLCxxxxzForskoolea candidaUrticaceaeLCxxxz4Galenia afinisAizoaceaeLCxxxz4Galenia afinisAizoaceaeLCxxxz4Galenia fifuisAizoaceaeLCxxz4Galenia fifioranAsteraceaeLCxxz4Galenia fifinisAizoaceaeLCxxz4Galenia fifinisAizoaceaeLCxxz4Galenia fifioranAsteraceaeLCxxz4Galenia fi											
Euryops trifidusAsteraceaeLCxxxFelicia australisAsteraceaeLCxxxxFelicia dubiaAsteraceaeLCxxxxFelicia filifoliaAsteraceaeLCxxxxFelicia filifoliaAsteraceaeLCxxxxFelicia filifoliaAsteraceaeLCxxxxFelicia durarchizaAsteraceaeLCxxxxFelicia aucritaAsteraceaeLCxxxxFelicia aucritaAsteraceaeLCxxxxFelicia aotartaAsteraceaeLCxxxxFelicia cobridaAsteraceaeLCxxxxxFelicia sobridaAsteraceaeLCxxxxxxFestuca scabraPoaceaeLCxxxxxxxFocka comaruApocynaceaeLCxxxxz4Galenia africanaAizoaceaeLCxxxz4Galenia africanaAizoaceaeLCxxxz4Galenia africanaAizoaceaeLCxxxz4Galenia africanaAizoaceaeLCxxxz4Galenia filiformisAizoaceaeLCx		Asteraceae	_					v			
Felicia autralisAsteraceaeLCxxxxFelicia dregeiAsteraceaeLCxxxFelicia dubiaAsteraceaeLCxxxFelicia difigliaAsteraceaeLCxxxFelicia hirsutaAsteraceaeLCxxxFelicia duriaAsteraceaeLCxxxFelicia dararonhizaAsteraceaeLCxxxFelicia odorataAsteraceaeLCxxxFelicia odorataAsteraceaeLCxxxFelicia scabridaAsteraceaeLCxxxFelicia scabridaAsteraceaeLCxxxxFestuca scabraPoaceaeLCxxxxxFoxeanaAsteraceaeLCxxxxxFockea comaruApocynaceaeLCxxxx4Galenia afriisAizoaceaeLCxxx24Galenia africanaAizoaceaeLCxxx24Galenia filiformisAizoaceaeLCxxx24Galenia filiformisAizoaceaeLCxx24Galenia filiformisAizoaceaeLCxx24Galenia scundaAizoaceaeLCxx24Galenia											
Felicia dubiaAsteraceaeLCxFelicia dubiaAsteraceaeLCxFelicia filifoliaAsteraceaeLCxxxFelicia filifoliaAsteraceaeLCxxxFelicia hirsutaAsteraceaeLCxxxFelicia muricataAsteraceaeLCxxxFelicia odorataAsteraceaeLCxxxFelicia odorataAsteraceaeLCxxxFelicia ovataAsteraceaeLCxxxFelicia scabridaAsteraceaeLCxxxFestuca scabraPoaceaeLCxxxxFockea comaruApocynaceaeLCxxxxFoveolina dichotomaAsteraceaeLCxxx24Galenia affinisAizoaceaeLCxxx24Galenia afficanaAizoaceaeLCxx24Galenia afficanaAizoaceaeLCxx24Galenia filiformisAizoaceaeLCxx24Galenia filiformisAizoaceaeLCxx24Galeina secundaAizoaceaeLCxx24Galeina secundaAizoaceaeLCxx24Galeina secundaAizoaceaeLCxx24<											
Felicia dubiaAsteraceaeLCxxxFelicia filifoliaAsteraceaeLCxxxxFelicia filifoliaAsteraceaeLCxxxxFelicia hirsutaAsteraceaeLCxxxxFelicia macrorhizaAsteraceaeLCxxxxFelicia dorataAsteraceaeLCxxxxxFelicia covataAsteraceaeLCxxxxxFelicia cobridaAsteraceaeLCxxxxxxFestuca scabraPoaceaeLCxxxxxxFockea comaruApocynaceaeLCxxxxxxFoveolina dichotomaAsteraceaeLCxxx24Galenia affinisAizoaceaeLCxxx24Galenia futicosaAizoaceaeLCxx24Galenia futicosaAizoaceaeLCxx24Galenia saccophyllaAizoaceaeLCxxx24Galeina secundaAizoaceaeLCxx24Galeina secundaAizoaceaeLCxx24Galeina futicosaAizoaceaeLCxx24Galeina secundaAizoaceaeLCxx2					х		x	х			
Felicia filifoliaAsteraceaeLCxxxxFelicia hirsutaAsteraceaeLCxxxxFelicia marcorhizaAsteraceaeLCxxxxFelicia muricataAsteraceaeLCxxxxFelicia odorataAsteraceaeLCxxxxFelicia odorataAsteraceaeLCxxxxFelicia odorataAsteraceaeLCxxxxFelicia scabridaAsteraceaeLCxxxxFestuca scabraPoaceaeLCxxxxxFockea comaruApocynaceaeLCxxxxxxFoveolina dichotomaAsteraceaeLCxxxxxz4Galenia offinisAizoaceaeLCxxxx24Galenia filiformisAizoaceaeLCxxxx24Galenia filiformisAizoaceaeLCxxxx24Galenia filiformisAizoaceaeLCxxxxx4Galenia filiformisAizoaceaeLCxxxx4Galenia filiformisAizoaceaeLCxxxx4Galenia filiformisAizoaceaeLCxxxx4 </td <td></td> <td></td> <td></td> <td></td> <td></td> <td>х</td> <td></td> <td></td> <td></td> <td></td> <td></td>						х					
Felicia hirsutaAsteraceaeLCxxFelicia marcarhizaAsteraceaeLCxxFelicia marcataAsteraceaeLCxxFelicia odorataAsteraceaeLCxxFelicia odorataAsteraceaeLCxxFelicia odorataAsteraceaeLCxxFelicia scabridaAsteraceaeLCxxFestuca scabraPoaceaeLCxxzFockea comaruApocynaceaeLCxxzForsskaolea candidaUrticaceaeLCxxzGalenia affinisAizoaceaeLCxxz4Galenia affinisAizoaceaeLCxxz4Galenia frucosaAizoaceaeLCxxz4Galenia filformisAizoaceaeLCxxz4Galenia filformisAizoaceaeLCxxz4Galenia filformisAizoaceaeLCxxz4Galenia secundaAizoaceaeLCxxz4Galenia secundaAsteraceaeLCxxz4Galenia secundaAsteraceaeLCxxz4Galenia filformisAsteraceaeLCxxz4Galenia secundaAsteraceaeLCxxz4Galenia secundaAsteracea		Asteraceae				х					
Felicia macrorhizaAsteraceaeLCxxFelicia muricataAsteraceaeLCxFelicia dorataAsteraceaeLCxFelicia ovataAsteraceaeLCxFelicia cabridaAsteraceaeLCxFelicia cabridaAsteraceaeLCxFestuca scabraPoaceaeLCxxFockea comaruApocynaceaeLCxxFoxealoina dichotomaAsteraceaeLCxxFoveolina dichotomaAsteraceaeLCxxGalenia affinisAizoaceaeLCxxxGalenia filiormisAizoaceaeLCxxxGalenia filiformisAizoaceaeLCxxx24Galenia filiformisAizoaceaeLCxxx24Galenia filiformisAizoaceaeLCxxx24Galenia filiformisAizoaceaeLCxxx24Galenia secundaAizoaceaeLCxxx24Galeinia secundaAizoaceaeLCxxx24Galeinia secundaAizoaceaeLCxxx24Galeinia secundaAizoaceaeLCxxx24Galeinia secundaAizoaceaeLCxxx24Galeinia secundaAizoaceae<	Felicia filifolia	Asteraceae	LC		х		х	х			
Felicia municataAsteraceaeLCxFelicia odorataAsteraceaeLCxxFelicia ovataAsteraceaeLCxxFelicia scabridaAsteraceaeLCxxFestuca scabraPoaceaeLCxxFingerhuthia africanaPoaceaeLCxxFockea comaruApocynaceaeLCxxFockea condidaUrticaceaeLCxxForsskaolea candidaUrticaceaeLCxxGalenia affinisAizoaceaeLCxx2Galenia affinisAizoaceaeLCxx2Galenia filoromaAsteraceaeLCxx2Galenia filoromaAizoaceaeLCxx2Galenia filoromaAizoaceaeLCxx2Galenia filoromisAizoaceaeLCxx2Galenia secundaAizoaceaeLCxx2Galenia secundaAsteraceaeLCxx2Galeina secundaAsteraceaeLCxx2Galeina secundaAsteraceaeLCxx2Galeina secundaAsteraceaeLCxx2Galeinia secundaAsteraceaeLCxx2Galeinia secundaAsteraceaeLCxx2Gazania heterochaetaAsteraceaeLCxx2 </td <td>Felicia hirsuta</td> <td>Asteraceae</td> <td>LC</td> <td></td> <td>х</td> <td></td> <td></td> <td>х</td> <td></td> <td></td> <td></td>	Felicia hirsuta	Asteraceae	LC		х			х			
Felicia odorataAsteraceaeLCxxFelicia ovataAsteraceaeLCxxFelicia scabridaAsteraceaeLCxxFestuca scabraPoaceaeLCxxFingerhuthia africanaPoaceaeLCxxFockea comaruApocynaceaeLCxxForsskaolea candidaUrticaceaeLCxxForsskaolea candidaUrticaceaeLCxxGalenia affinisAizoaceaeLCxxGalenia affinisAizoaceaeLCxx2Galenia afficanaAizoaceaeLCxx2Galenia futicosaAizoaceaeLCxx2Galenia futicosaAizoaceaeLCxx2Galenia futicosaAizoaceaeLCxx2Galenia secundaAizoaceaeLCxx2Galenia secundaAsteraceaeLCxx2Gazania heterochaetaAsteraceaeLCxxxGazania igidaAsteraceaeLCxx2Gazania igidaAsteraceaeLCxx2Gazania igidaAsteraceaeLCxx2Gazania igidaAsteraceaeLCxx2Gazania heterochaetaAsteraceaeLCxx2Geissorhiza cantharophilaIridaceaeLCx<	Felicia macrorhiza	Asteraceae	LC		х			х			
Felicia ovataAsteraceaeLCxxFelicia scabridaAsteraceaeLCxxxFestuca scabraPoaceaeLCxxxxFingerhuthia africanaPoaceaeLCxxxz24Fockea comaruApocynaceaeLCxxxz24Forskaolea candidaUrticaceaeLCxxxz24Galenia affinisAizoaceaeLCxxx24Galenia afficanaAizoaceaeLCxxx24Galenia filiformisAizoaceaeLCxxx24Galenia filiformisAizoaceaeLCxx24Galenia futicosaAizoaceaeLCxx24Galenia saconhyllaAizoaceaeLCxx24Galeinia secundaAizoaceaeLCxx24Galeini secundaAizoaceaeLCxx24Galeini secundaAizoaceaeLCxx24Galeini secundaAizoaceaeLCxx24Galeini secundaAizoaceaeLCxx24Galeini secundaAizoaceaeLCxx24Galeini secundaAsteraceaeLCxx24Galium spuriu	Felicia muricata	Asteraceae	LC		х						
Felicia ovataAsteraceaeLCxxFelicia scabridaAsteraceaeLCxxxFestuca scabraPoaceaeLCxxxxFingerhuthia africanaPoaceaeLCxxxz24Fockea comaruApocynaceaeLCxxxz24Forskaolea candidaUrticaceaeLCxxxz24Galenia affinisAizoaceaeLCxxx24Galenia afficanaAizoaceaeLCxxx24Galenia filiformisAizoaceaeLCxxx24Galenia filiformisAizoaceaeLCxx24Galenia futicosaAizoaceaeLCxx24Galenia saconhyllaAizoaceaeLCxx24Galeinia secundaAizoaceaeLCxx24Galeini secundaAizoaceaeLCxx24Galeini secundaAizoaceaeLCxx24Galeini secundaAizoaceaeLCxx24Galeini secundaAizoaceaeLCxx24Galeini secundaAizoaceaeLCxx24Galeini secundaAsteraceaeLCxx24Galium spuriu	Felicia odorata	Asteraceae	IC		x	x					
Felicia scabridaAsteraceaeLCxFestuca scabraPoaceaeLCxxFingerhuthia africanaPoaceaeLCxxxFockea comaruApocynaceaeLCxxxForsskaolea candidaUrticaceaeLCxxxGalenia affinisAizoaceaeLCxxx24Galenia affinisAizoaceaeLCxxx24Galenia affinisAizoaceaeLCxxx24Galenia filiformisAizoaceaeLCxxx24Galenia filiformisAizoaceaeLCxxx24Galenia filiformisAizoaceaeLCxx24Galenia secundaAizoaceaeLCxx24Galeinia secundaAizoaceaeLCxx24Galeinia secundaAizoaceaeLCxx24Galeinma oculus-catiAsteraceaeLCxx24Gazania heterochaetaAsteraceaeLCxxx24Gazania igidaAsteraceaeLCxxx24Gazania iserrataAsteraceaeLCxxx24Geissorhiza cantharophilaIridaceaeLCxxx24 <tr <tr="">Gazania iserrataAsteraceae<</tr>								x			
Festuca scabraPoaceaeLCxFingerhuthia africanaPoaceaeLCxxxFockea comaruApocynaceaeLCxx24Forsskalolea candidaUrticaceaeLCxxx24Forsskalolea candidaUrticaceaeLCxxx24Galenia dichotomaAsteraceaeLCxxx24Galenia difinisAizoaceaeLCxx24Galenia africanaAizoaceaeLCxx24Galenia fruticosaAizoaceaeLCxx24Galenia sarcophyllaAizoaceaeLCxx24Galenina secundaAizoaceaeLCxx24Galeonma oculus-catiAsteraceaeLCxx24Gazania lichtensteiniiAsteraceaeLCxxx24Gazania lichtensteiniiAsteraceaeLCxxx4Gazania serrataAsteraceaeLCxxx24Geissorhiza cantharophilaIridaceaeLCxxx24Geissorhiza katrooicaIridaceaeLCxx24Gazania figidaAsteraceaeLCxx24Geissorhiza katrooicaIridaceaeLCxx24Gei											
Fingerhuthia africanaPoaceaeLCxxxxFockea comaruApocynaceaeLCx24Forsskaolea candidaUrticaceaeLCxx24Forsskaolea candidaUrticaceaeLCxxx24Galenia dichotomaAsteraceaeLCxxx24Galenia difinisAizoaceaeLCxxx24Galenia fricanaAizoaceaeLCxxx24Galenia filiformisAizoaceaeLCxxx24Galenia sarcophyllaAizoaceaeLCxxx24Galenia secundaAizoaceaeLCxxx24Galenia secundaAizoaceaeLCxxx24Galeonma oculus-catiAsteraceaeLCxxxx24Galaium spurium subsp. africanumRubiaceaeLCxx								^			
Fockea comaruApocynaceaeLCx24Forsskaolea candidaUrticaceaeLCxxxForselina dichotomaAsteraceaeLCxx24Galenia affinisAizoaceaeLCxx24Galenia afficanaAizoaceaeLCxxx24Galenia fruticosaAizoaceaeLCxxx24Galenia fruticosaAizoaceaeLCxxx24Galenia fruticosaAizoaceaeLCxxx24Galenia fruticosaAizoaceaeLCxxx24Galenia filiformisAizoaceaeLCxx24Galenia secundaAizoaceaeLCxx24Galenia secundaAizoaceaeLCxx24Galenia secundaAizoaceaeLCxx24Galenia secundaAsteraceaeLCxx24Galenia secundaAsteraceaeLCxxx24Galenia serrataAsteraceaeLCxxx24Gazania rigidaAsteraceaeLCxx24Geissorhiza cantharophilaIridaceaeLCxx24Geissorhiza karrooicaIridaceaeLCxx24G							x				
Forsskaolea candidaUrticaceaeLCxxFoveolina dichotomaAsteraceaeLCxxxGalenia affinisAizoaceaeLCxxx24Galenia africanaAizoaceaeLCxxx24Galenia fruicosaAizoaceaeLCxxx24Galenia filiformisAizoaceaeLCxxx24Galenia sacophyllaAizoaceaeLCxx24Galenia secundaAizoaceaeLCxx24Galeonma oculus-catiAsteraceaeLCxx24Galium spurium subsp. africanumRubiaceaeLCxxxx24Gazania heterochaetaAsteraceaeLCxxxxxxxxGazania irigidaAsteraceaeLCxxxxxxxxxGeissorhiza cantharophilaIridaceaeLCxxx244Geissorhiza karrooicaIridaceaeVUxxx24Gethyllis pectinataAmaryllidaceaeLCxxx24Gatious dolichosiphonIridaceaeVUxx24Gatious dolichosiphonIridaceaeLCxx24Gethyllis uteanaAmaryllidaceaeLC </td <td></td> <td></td> <td></td> <td></td> <td></td> <td>х</td> <td></td> <td>х</td> <td>-</td> <td></td> <td></td>						х		х	-		
Foveolina dichotomaAsteraceaeLCxxGalenia affinisAizoaceaeLCxx24Galenia africanaAizoaceaeLCxxx24Galenia fruticosaAizoaceaeLCxxx24Galenia fruticosaAizoaceaeLCxxx24Galenia fruticosaAizoaceaeLCxx24Galenia sarcophyllaAizoaceaeLCxx24Galenia secundaAizoaceaeLCxx24Galeonma oculus-catiAsteraceaeLCxx24Galaonma oculus-catiAsteraceaeLCxxx24Gazania heterochaetaAsteraceaeLCxxxxxxGazania lichtensteiniiAsteraceaeLCxxxxxxxGazania serrataAsteraceaeLCxxx24Geissorhiza cantharophilaIridaceaeLCxxx24Geissorhiza heterostylaIridaceaeLCxxx24Geissorhiza spiralisIridaceaeVUxx24Gethyllis pectinataAmaryllidaceaeVUEndxx24Gethyllis ueanaAmaryllidaceaeLCEndxx24 <td></td> <td></td> <td></td> <td></td> <td>х</td> <td></td> <td></td> <td></td> <td>2</td> <td>4</td> <td></td>					х				2	4	
Galenia affinisAizoaceaeLCxxz24Galenia africanaAizoaceaeLCxxxx24Galenia fruticosaAizoaceaeLCxxx24Galenia filiformisAizoaceaeLCxxx24Galenia sarcophyllaAizoaceaeLCxxx24Galenia secundaAizoaceaeLCxxx24Galeomma oculus-catiAsteraceaeLCxxx24Galium spurium subsp. africanumRubiaceaeLCEndxxx24Gazania heterochaetaAsteraceaeLCxxxxx4Gazania ilichtensteiniiAsteraceaeLCxxxxxxxGazania rigidaAsteraceaeLCxxxxxxxxGeissorhiza cantharophilaIridaceaeLCxxx24Geissorhiza karrooicaIridaceaeVUEndxx24Gethyllis pectinataAmaryllidaceaeVUEndxx24Gethyllis uteanaAmaryllidaceaeVUEndxx24Gelaiolus dolichosiphonIridaceaeVUEndxx24Galionus dolichosiphonIridaceaeVUEn	Forsskaolea candida	Urticaceae	LC					х			
Galenia africanaAizoaceaeLCxxxxx24Galenia fulicosaAizoaceaeLCxxx24Galenia fuliformisAizoaceaeLCxx24Galenia sarcophyllaAizoaceaeLCxx24Galenia sarcophyllaAizoaceaeLCxx24Galenia secundaAizoaceaeLCxx24Galeomma oculus-catiAsteraceaeLCEndxx24Galium spurium subsp. africanumRubiaceaeLCxxxx24Gazania heterochaetaAsteraceaeLCxxxxx4Gazania lichtensteiniiAsteraceaeLCxxxxxxxGazania serrataAsteraceaeLCxxxx24Geissorhiza cantharophilaIridaceaeLCxxx24Geissorhiza karrooicaIridaceaeLCxxx24Gethyllis pectinataAmaryllidaceaeVUEndxx24Gethyllis uteanaAmaryllidaceaeLCEndxx24Geladiolus dolichosiphonIridaceaeLCEndx24Gazania figionIridaceaeLCEndx24Geladiolus dolich	Foveolina dichotoma	Asteraceae	LC		х		х				
Galenia futicosaAizoaceaeLCxx24Galenia filiformisAizoaceaeLCx24Galenia sarcophyllaAizoaceaeLCxx24Galenia sarcophyllaAizoaceaeLCxx24Galenia secundaAizoaceaeLCxx24Galeomma oculus-catiAsteraceaeLCEndxx24Galium spurium subsp. africanumRubiaceaeLCxxxxx4Gazania heterochaetaAsteraceaeLCxxxxxxxGazania lichtensteiniiAsteraceaeLCxxxxxxxxxxxxGazania serrataAsteraceaeLCxxxx244Geissorhiza cantharophilaIridaceaeLCxxx244Geissorhiza karrooicaIridaceaeLCxxx244Geissorhiza spiralisxx244Gethyllis pectinataAmaryllidaceaeVUEndxx244Gethyllis uteanaAmaryllidaceaeLCEndxx244Gethyllis uteanaAmaryllidaceaeLCEndxx244Geladiolus dolichosiphoniridaceaeLCEndxx244<	Galenia affinis	Aizoaceae	LC			х			2	4	
Galenia futicosaAizoaceaeLCxx24Galenia filiformisAizoaceaeLCx24Galenia sarcophyllaAizoaceaeLCxx24Galenia sarcophyllaAizoaceaeLCxx24Galenia secundaAizoaceaeLCxx24Galeomma oculus-catiAsteraceaeLCEndxx24Galium spurium subsp. africanumRubiaceaeLCxxxx7Gazania heterochaetaAsteraceaeLCxxxxxxxGazania lichtensteiniiAsteraceaeLCxxxxxxxxGazania serrataAsteraceaeLCxxxx24Geissorhiza cantharophilaIridaceaeLCxxxz4Geissorhiza heterostylaIridaceaeLCxxx24Geissorhiza biralisIridaceaeNTxx24Gethyllis pectinataAmaryllidaceaeVUEndxx24Gethyllis teanaAmaryllidaceaeLCEndxx24Geladiolus dolichosiphonIridaceaeLCEndx24Galian i filsIridaceaeLCEndx24Geladiolus dolichosiphonIridaceaeVU<	Galenia africana	Aizoaceae	LC		х	х	х	х	2	4	
Galenia filiformisAizoaceaeLCx24Galenia sarcophyllaAizoaceaeLCxx24Galenia secundaAizoaceaeLCxx24Galeomma oculus-catiAsteraceaeLCEndxx24Galium spurium subsp. africanumRubiaceaeLCEndxxxx4Gazania heterochaetaAsteraceaeLCxxxxxxxGazania lichtensteiniiAsteraceaeLCxxxxxxxGazania rigidaAsteraceaeLCxxxxxxxxGaissorhiza cantharophilaIridaceaeLCxxx24Geissorhiza heterostylaIridaceaeLCxxx24Geissorhiza spiralisIridaceaeVUxx24Gethyllis pectinataAmaryllidaceaeVUxx24Gethyllis teanaAmaryllidaceaeLCEndxx24Gladiolus dolichosiphonIridaceaeLCEndxx24	-	Aizoaceae	LC			x	х		2	4	
Galenia sarcophyllaAizoaceaeLCxx24Galenia secundaAizoaceaeLCx24Galeomma oculus-catiAsteraceaeLCEndxx24Galium spurium subsp. africanumRubiaceaeLCEndxxxxxGazania heterochaetaAsteraceaeLCxxxxxxxGazania lichtensteiniiAsteraceaeLCxxxxxxxGazania rigidaAsteraceaeLCxxxxxxxxGazania serrataAsteraceaeLCxxx24Geissorhiza cantharophilaIridaceaeLCxxx24Geissorhiza heterostylaIridaceaeNTxx24Geissorhiza spiralisIridaceaeVUxx24Gethyllis pectinataAmaryllidaceaeVUEndxx24Gethyllis uteanaAmaryllidaceaeLCEndxx24Gladiolus dolichosiphonIridaceaeLCXx24	-				v	~	~				
Galenia secundaAizoaceaeLCx24Galeomma oculus-catiAsteraceaeLCEndxxxGalium spurium subsp. africanumRubiaceaeLCxxxxGazania heterochaetaAsteraceaeLCxxxxGazania lichtensteiniiAsteraceaeLCxxxxGazania rigidaAsteraceaeLCxxxxGazania serrataAsteraceaeLCxxxzGeissorhiza cantharophilaIridaceaeLCxxx24Geissorhiza heterostylaIridaceaeNTxx24Geissorhiza spiralisIridaceaeVUxx24Gethyllis pectinataAmaryllidaceaeLCEndxx24Gethyllis teanaAmaryllidaceaeLCEndxx24Gladiolus dolichosiphonIridaceaeLCKx24					^		v	v			
Galeomma oculus-catiAsteraceaeLCEndxxGalium spurium subsp. africanumRubiaceaeLCxxGazania heterochaetaAsteraceaeLCxxGazania lichtensteiniiAsteraceaeLCxxGazania rigidaAsteraceaeLCxxGazania serrataAsteraceaeLCxxGeissorhiza cantharophilaIridaceaeLCxxIridaceaeLCxx24Geissorhiza karrooicaIridaceaeNTxx24Gethyllis pectinataAmaryllidaceaeVUxx24Gethyllis roggeveldensisAmaryllidaceaeLCEndxx24Geladiolus dolichosiphonIridaceaeLCEndxx24							x	x			
Galium spurium subsp. africanumRubiaceaeLCxxGazania heterochaetaAsteraceaeLCxxGazania lichtensteiniiAsteraceaeLCxxGazania rigidaAsteraceaeLCxxGazania serrataAsteraceaeLCxxGeissorhiza cantharophilaIridaceaeLCxxGeissorhiza heterostylaIridaceaeLCxx2Geissorhiza karrooicaIridaceaeNTxx2Gethyllis pectinataAmaryllidaceaeVUxx2Gethyllis roggeveldensisAmaryllidaceaeLCEndxx2Gatiolus dolichosiphonIridaceaeLCKx24						х			2	4	
Gazania heterochaetaAsteraceaeLCxGazania lichtensteiniiAsteraceaeLCxxGazania rigidaAsteraceaeLCxxGazania serrataAsteraceaeLCxxGeissorhiza cantharophilaIridaceaeLCxx2Geissorhiza heterostylaIridaceaeLCxx24Geissorhiza karrooicaIridaceaeNTxx24Geissorhiza spiralisIridaceaeVUxx24Gethyllis pectinataAmaryllidaceaeVUEndx24Gethyllis roggeveldensisAmaryllidaceaeLCEndxx24Geladiolus dolichosiphonIridaceaeLCEndx24				End	х			х			
Gazania lichtensteiniiAsteraceaeLCxxGazania rigidaAsteraceaeLCxxGazania serrataAsteraceaeLCxxGeissorhiza cantharophilaIridaceaeLCxx2Geissorhiza heterostylaIridaceaeLCxx24Geissorhiza karrooicaIridaceaeNTxx24Geissorhiza spiralisIridaceaeNTxx24Gethyllis pectinataAmaryllidaceaeVUEndx24Gethyllis roggeveldensisAmaryllidaceaeLCEndxx24Geladiolus dolichosiphonIridaceaeDDx24	Galium spurium subsp. africanum	Rubiaceae	LC		х			х			
Gazania rigidaAsteraceaeLCxxGazania serrataAsteraceaeLCxxGeissorhiza cantharophilaIridaceaeLCxx24Geissorhiza heterostylaIridaceaeLCxx24Geissorhiza karrooicaIridaceaeNTxx24Geissorhiza spiralisIridaceaeNTxx24Gethyllis pectinataAmaryllidaceaeVUEndx24Gethyllis roggeveldensisAmaryllidaceaeLCEndxx24Gethyllis uteanaAmaryllidaceaeLCEndx24Gladiolus dolichosiphonIridaceaeLCx24	Gazania heterochaeta	Asteraceae	LC		х						
Gazania serrataAsteraceaeLCxGeissorhiza cantharophilaIridaceaeLCxx24Geissorhiza heterostylaIridaceaeLCxxx24Geissorhiza karrooicaIridaceaeNTxx24Geissorhiza spiralisIridaceaeNTxx24Gethyllis pectinataAmaryllidaceaeVUEndx24Gethyllis roggeveldensisAmaryllidaceaeLCEndx24Gethyllis uteanaAmaryllidaceaeDDx24Gladiolus dolichosiphonIridaceaeLCx24	Gazania lichtensteinii	Asteraceae	LC		х		х				
Gazania serrataAsteraceaeLCxGeissorhiza cantharophilaIridaceaeLCxx24Geissorhiza heterostylaIridaceaeLCxxx24Geissorhiza karrooicaIridaceaeNTxx24Geissorhiza spiralisIridaceaeNTxx24Gethyllis pectinataAmaryllidaceaeVUEndx24Gethyllis roggeveldensisAmaryllidaceaeLCEndx24Gethyllis uteanaAmaryllidaceaeDDx24Gladiolus dolichosiphonIridaceaeLCx24											
Geissorhiza cantharophilaIridaceaeLCxx24Geissorhiza heterostylaIridaceaeLCxxx24Geissorhiza karrooicaIridaceaeNTxx24Geissorhiza spiralisIridaceaeVUxx24Gethyllis pectinataAmaryllidaceaeVUEndx24Gethyllis roggeveldensisAmaryllidaceaeLCEndx24Gethyllis uteanaAmaryllidaceaeLCEndx24Gladiolus dolichosiphonIridaceaeLCx24								x			
Geissorhiza heterostylaIridaceaeLCxx24Geissorhiza karrooicaIridaceaeNTxx24Geissorhiza spiralisIridaceaeVUx24Gethyllis pectinataAmaryllidaceaeVUEndx24Gethyllis roggeveldensisAmaryllidaceaeLCEndx24Gethyllis uteanaAmaryllidaceaeLCEndx24Gladiolus dolichosiphonIridaceaeLCx24					v	v		~	c	л	
Geissorhiza karrooicaIridaceaeNTxx24Geissorhiza spiralisIridaceaeVUx24Gethyllis pectinataAmaryllidaceaeVUEndx24Gethyllis roggeveldensisAmaryllidaceaeLCEndxx24Gethyllis uteanaAmaryllidaceaeDDx24Gladiolus dolichosiphonIridaceaeLCx24											
Geissorhiza spiralisIridaceaeVUx24Gethyllis pectinataAmaryllidaceaeVUEndx24Gethyllis roggeveldensisAmaryllidaceaeLCEndxx24Gethyllis uteanaAmaryllidaceaeDDx24Gladiolus dolichosiphonIridaceaeDDx24	-					х					
Gethyllis pectinataAmaryllidaceaeVUEndx24Gethyllis roggeveldensisAmaryllidaceaeLCEndxx24Gethyllis uteanaAmaryllidaceaeDDx24Gladiolus dolichosiphonIridaceaeLCx24					х					-	
Gethyllis roggeveldensisAmaryllidaceaeLCEndxx24Gethyllis uteanaAmaryllidaceaeDDx24Gladiolus dolichosiphonIridaceaeLCx24	Geissorhiza spiralis							х			
Gethyllis uteanaAmaryllidaceaeDDx24Gladiolus dolichosiphonIridaceaeLCx24	Gethyllis pectinata	Amaryllidaceae	VU	End				х	2	4	
Gethyllis uteanaAmaryllidaceaeDDx24Gladiolus dolichosiphonIridaceaeLCx24	Gethyllis roggeveldensis	Amaryllidaceae	LC	End		х		х	2	4	
Gladiolus dolichosiphon Iridaceae LC x 2 4										4	
								x			
	-					v		~			
Gladiolus karooica Iridaceae LC x 2 4						^				4	
				Find							
				End		х				4	
,	-							х		4	
Gladiolus permeabilis Iridaceae LC x x 2 4	Gladiolus permeabilis	Iridaceae	LC		х	х			2	4	

Gladiolus pritzelii Gladiolus splendens	Iridaceae Iridaceae	LC LC	Near End Near End	x	x		x x	2 2	4 4	
Gladiolus uysiae	Iridaceae	LC	Near End	x	x		^	2	4	
Gladiolus venustus	Iridaceae	LC		x	x		х	2	4	
Gnidia sp.	Thymelaeaceae	-			x					
Gomphocarpus cancellatus	Apocynaceae	LC					х	2	4	
Gomphocarpus fruticosus	Apocynaceae	LC		х				2	4	
Gomphostigma incomptum	Scrophulariaceae	LC					х			
Gomphostigma virgatum	Scrophulariaceae	LC					х			
Gorteria diffusa	Asteraceae	LC				х				
Haemanthus barkerae	Amaryllidaceae	LC					х	2	4	
Haemanthus coccineus	Amaryllidaceae Aizoaceae	LC LC	End	х	х		х	2 2	4 4	
Hammeria gracilis Hammeria meleagris	Aizoaceae	LC	Ena		x		x x	2	4	
Haworthia arachnoidea var.	Alzoaceae				^		^	2	4	
arachnoidea	Asphodelaceae	NE			x			2	4	
Haworthia semiviva	Asphodelaceae	LC	End				х	2	4	
Haworthiopsis granulata	Asphodelaceae	LC			х			2		
Hebenstretia robusta	Scrophulariaceae	LC		х	х					
Helichrysum aureofolium	Asteraceae	IC		х						
Helichrysum asperum	Asteraceae	IC		х		х				
Helichrysum cf. tysonii	Asteraceae	-					х			
Helichrysum hamulosum	Asteraceae	LC		х			х			
Helichrysum hebelepis	Asteraceae	LC LC			x					
Helichrysum herniarioides Helichrysum leontonyx	Asteraceae Asteraceae	LC		х	x x					
Helichrysum obtusum	Asteraceae	LC		x	^	x				
Helichrysum revolutum	Asteraceae	LC		x	x	~	х			
Helichrysum trilineatum	Asteraceae	LC					x			
Helictotrichon barbatum	Poaceae	VU	Near End				x			
Helictotrichon namaquense	Poaceae	VU	End				x			
Heliophila amplexicaule	Brassicaceae	LC		х						
Heliophila carnosa	Brassicaceae	LC		х			х			
Heliophila crithmifolia	Brassicaceae	LC			х					
Heliophila pectinata	Brassicaceae	LC			х		х			
Heliophila pubescens	Brassicaceae Brassicaceae	LC LC	End				х			
Heliophila suavissima Heliophila suborbicularis	Brassicaceae	LC					x x			
Heliophila thunbergii	Brassicaceae	LC					x			
Heliophila variabilis	Brassicaceae	LC		х			~			
Hemimeris centrodes	Scrophulariaceae	LC	End	x	х		х			
Hemimeris racemosa	Scrophulariaceae	LC					х			
Hemimeris sabulosa	Scrophulariaceae	LC					х			
Hermannia althaeifolia	Malvaceae	LC		х			х			
Hermannia cernua	Malvaceae	LC					х			
Hermannia coccocarpa	Malvaceae	LC		х			х			
Hermannia cuneifolia	Malvaceae	LC		х	х	х	х			
Hermannia desertorum Hermannia grandiflora	Malvaceae Malvaceae	LC LC			х		v			
Hermannia incana	Malvaceae	LC		х	х		х			
Hermannia jacobeifolia	Malvaceae	LC			~		х			
Hermannia johanssenii	Malvaceae	LC	End				x			
Hermannia sp.	Malvaceae	-			х					
Hesperantha acuta	Iridaceae	LC			х			2	4	
Hesperantha acuta subsp. acuta	Iridaceae	LC			х		х	2	4	
Hesperantha bachmannii	Iridaceae	LC		х	х		х	2	4	
Hesperantha cucullata	Iridaceae	LC	Near End	х	х		х	2	4	
Hesperantha hantamensis	Iridaceae	VU	End				x	2	4	
Hesperantha humilis	Iridaceae	LC	F 1		х		х	2	4	
Hesperantha karooica Hesperantha marlethii	Iridaceae Iridaceae	DD LC	End				X	2 2	4 4	
Hesperantha marlothii Hesperantha palustris	Iridaceae	?			х		х	2	4	
Hesperantha pilosa	Iridaceae	LC		x	x			2	4	
Hesperantha pseudopilosa	Iridaceae	LC	Near End	~	~		х	2	4	
Hesperantha purpurea	Iridaceae	VU	End				x	2	4	
Hesperantha quadrangula	Iridaceae	LC	End				х	2	4	
Hesperantha radiata	Iridaceae	LC					х	2	4	
Hesperantha sp.	Iridaceae	-			х			2	4	
Hesperantha teretifolia	Iridaceae	RARE	End				х	2	4	
Hirpicium alienatum	Asteraceae	LC		х		х	х			

Holothrix secunda Holothrix villosa var. villosa Hoodia gordonii Hordeum murinum subsp. glaucum Hordeum murinum subsp. leporinum Huernia humilis Hyobanche rubra Hypotanche sanguinea Hyparrhenia hirta Ifloga decumbens Ifloga sp. Indigofera heterophylla Indigofera meyeriana Isolepis angelica Isolepis brevicaulis Isolepis brevicaulis Isolepis costata Ixia brevituba Ixia curvata Ixia lacerata Ixia marginifolia Ixia rapunculoides Ixia rivulicola Ixia sobolifera subsp. sobolifera	Orchidaceae Orchidaceae Apocynaceae Poaceae Poaceae Apocynaceae Orobanchaceae Orobanchaceae Poaceae Asteraceae Asteraceae Fabaceae Fabaceae Cyperaceae Cyperaceae Cyperaceae Iridaceae Iridaceae Iridaceae Iridaceae Iridaceae Iridaceae Iridaceae	LC LC DD * LC LC LC LC LC LC LC LC LC LC LC LC LC	End End End	x x x x x x	x x x x x x		x x x x x x x x x x x x x x x x x	2 2 1 2 2 2 2 2 2 2	4 4 4 4 4 4 4 4	
Hoodia gordonii Hordeum murinum subsp. glaucum Hordeum murinum subsp. leporinum Huernia humilis Hyobanche rubra Hyobanche sanguinea Hyparrhenia hirta Ifloga decumbens Ifloga sp. Indigofera heterophylla Indigofera meyeriana Isolepis angelica Isolepis brevicaulis Isolepis costata Ixia brevituba Ixia curvata Ixia lacerata Ixia marginifolia Ixia rapunculoides Ixia rivulicola Ixia sobolifera subsp. sobolifera	Apocynaceae Poaceae Poaceae Apocynaceae Orobanchaceae Orobanchaceae Poaceae Asteraceae Asteraceae Fabaceae Cyperaceae Cyperaceae Cyperaceae Iridaceae Iridaceae Iridaceae Iridaceae Iridaceae Iridaceae Iridaceae Iridaceae Iridaceae	DD * * LC LC LC LC LC LC LC LC LC LC LC LC LC	End	x x x	x x x x		x x x x x x x x x x x x x	1 2 2 2 2 2	4 4 4 4 4 4 4 4 4 4 4 4 4 4 4 4 4 4 4 4	
Hordeum murinum subsp. glaucum Hordeum murinum subsp. leporinum Huernia humilis Hyobanche rubra Hyobanche sanguinea Hyparrhenia hirta Ifloga decumbens Ifloga sp. Indigofera heterophylla Indigofera meyeriana Isolepis angelica Isolepis brevicaulis Isolepis costata Ixia brevituba Ixia curvata Ixia lacerata Ixia marginifolia Ixia rapunculoides Ixia rivulicola Ixia sobolifera subsp. sobolifera	Poaceae Poaceae Apocynaceae Orobanchaceae Poaceae Asteraceae Asteraceae Fabaceae Cyperaceae Cyperaceae Cyperaceae Iridaceae Iridaceae Iridaceae Iridaceae Iridaceae Iridaceae Iridaceae Iridaceae Iridaceae Iridaceae	* LC LC LC LC LC LC LC LC LC LC LC LC LC	End	x x x	x x x		x x x x x x x x x x x x x	2 2 2 2 2	4 4 4 4 4	
Hordeum murinum subsp. leporinum Huernia humilis Hyobanche rubra Hyobanche sanguinea Hyparrhenia hirta Ifloga decumbens Ifloga sp. Indigofera heterophylla Indigofera meyeriana Isolepis angelica Isolepis brevicaulis Isolepis costata Ixia brevituba Ixia curvata Ixia lacerata Ixia marginifolia Ixia rapunculoides Ixia rivulicola Ixia sobolifera subsp. sobolifera	Poaceae Apocynaceae Orobanchaceae Poaceae Asteraceae Asteraceae Fabaceae Cyperaceae Cyperaceae Cyperaceae Iridaceae Iridaceae Iridaceae Iridaceae Iridaceae Iridaceae Iridaceae Iridaceae Iridaceae Iridaceae	* LC LC LC LC LC LC LC LC LC LC	End	x x x	x x x		x x x x x x x x x x x x	2 2 2	4 4 4 4	
Huernia humilis Hyobanche rubra Hyobanche sanguinea Hyparrhenia hirta Ifloga decumbens Ifloga sp. Indigofera heterophylla Indigofera meyeriana Isolepis angelica Isolepis brevicaulis Isolepis brevicaulis Isolepis costata Ixia brevituba Ixia curvata Ixia lacerata Ixia marginifolia Ixia rapunculoides Ixia rivulicola Ixia sobolifera subsp. sobolifera	Apocynaceae Orobanchaceae Orobanchaceae Poaceae Asteraceae Asteraceae Fabaceae Cyperaceae Cyperaceae Cyperaceae Iridaceae Iridaceae Iridaceae Iridaceae Iridaceae Iridaceae Iridaceae Iridaceae Iridaceae Iridaceae	LC LC LC LC LC LC LC LC LC LC LC LC LC L	End	x x	x x x		x x x x x x x x x x x	2 2 2	4 4 4 4	
Hyobanche rubra Hyobanche sanguinea Hyparrhenia hirta Ifloga decumbens Ifloga sp. Indigofera heterophylla Indigofera meyeriana Isolepis angelica Isolepis brevicaulis Isolepis costata Ixia brevituba Ixia curvata Ixia lacerata Ixia marginifolia Ixia rapunculoides Ixia rivulicola Ixia sobolifera subsp. sobolifera	Orobanchaceae Orobanchaceae Poaceae Asteraceae Asteraceae Fabaceae Cyperaceae Cyperaceae Cyperaceae Iridaceae Iridaceae Iridaceae Iridaceae Iridaceae Iridaceae Iridaceae Iridaceae Iridaceae Iridaceae	LC LC LC LC LC LC LC LC LC LC LC LC LC L	End	x x	x x x		× × × × × × ×	2 2 2	4 4 4 4	
Hyobanche sanguinea Hyparrhenia hirta Ifloga decumbens Ifloga sp. Indigofera heterophylla Indigofera meyeriana Isolepis angelica Isolepis brevicaulis Isolepis costata Ixia brevituba Ixia curvata Ixia lacerata Ixia marginifolia Ixia rapunculoides Ixia rivulicola Ixia sobolifera subsp. sobolifera	Orobanchaceae Poaceae Asteraceae Asteraceae Fabaceae Cyperaceae Cyperaceae Iridaceae Iridaceae Iridaceae Iridaceae Iridaceae Iridaceae Iridaceae Iridaceae Iridaceae Iridaceae Iridaceae	LC LC LC LC LC LC LC LC LC LC LC LC LC L	End	x x	x x x		x x x x x x x x	2 2	4 4 4	
Hyparrhenia hirta Ifloga decumbens Ifloga sp. Indigofera heterophylla Indigofera meyeriana Isolepis angelica Isolepis brevicaulis Isolepis costata Ixia brevituba Ixia curvata Ixia lacerata Ixia marginifolia Ixia rapunculoides Ixia rivulicola Ixia sobolifera subsp. sobolifera	Poaceae Asteraceae Asteraceae Fabaceae Cyperaceae Cyperaceae Cyperaceae Iridaceae Iridaceae Iridaceae Iridaceae Iridaceae Iridaceae Iridaceae Iridaceae Iridaceae Iridaceae	LC LC LC LC LC LC LC LC LC LC LC LC LC L	End	x x	x x x		x x x x x x x x	2 2	4 4 4	
Ifloga decumbens Ifloga sp. Indigofera heterophylla Indigofera meyeriana Isolepis angelica Isolepis brevicaulis Isolepis costata Ixia brevituba Ixia curvata Ixia lacerata Ixia marginifolia Ixia rapunculoides Ixia rivulicola Ixia sobolifera subsp. sobolifera	Asteraceae Asteraceae Fabaceae Fabaceae Cyperaceae Cyperaceae Iridaceae Iridaceae Iridaceae Iridaceae Iridaceae Iridaceae Iridaceae Iridaceae Iridaceae Iridaceae Iridaceae	LC - LC LC LC LC LC LC LC LC LC LC LC	End	x	x x x		x x x x x x	2 2	4 4 4	
Ifloga sp. Indigofera heterophylla Indigofera meyeriana Isolepis angelica Isolepis brevicaulis Isolepis costata Ixia brevituba Ixia curvata Ixia lacerata Ixia marginifolia Ixia rapunculoides Ixia rivulicola Ixia sobolifera subsp. sobolifera	Asteraceae Fabaceae Fabaceae Cyperaceae Cyperaceae Iridaceae Iridaceae Iridaceae Iridaceae Iridaceae Iridaceae Iridaceae Iridaceae Iridaceae Iridaceae	LC LC LC LC LC LC LC LC LC VU LC	End	x	x x x		x x x x x	2 2	4 4 4	
Indigofera heterophylla Indigofera meyeriana Isolepis angelica Isolepis brevicaulis Isolepis costata Ixia brevituba Ixia curvata Ixia lacerata Ixia marginifolia Ixia rapunculoides Ixia rivulicola Ixia sobolifera subsp. sobolifera	Fabaceae Fabaceae Cyperaceae Cyperaceae Iridaceae Iridaceae Iridaceae Iridaceae Iridaceae Iridaceae Iridaceae Iridaceae Iridaceae	LC LC LC LC LC LC LC LC LC VU LC	End	x	x x x		x x x x	2 2	4 4 4	
Indigofera meyeriana Isolepis angelica Isolepis brevicaulis Isolepis costata Ixia brevituba Ixia curvata Ixia lacerata Ixia marginifolia Ixia rapunculoides Ixia rivulicola Ixia sobolifera subsp. sobolifera	Fabaceae Cyperaceae Cyperaceae Cyperaceae Iridaceae Iridaceae Iridaceae Iridaceae Iridaceae Iridaceae Iridaceae Iridaceae Iridaceae	LC LC LC LC LC LC LC LC LC VU LC	End		x x x		x x x x	2 2	4 4 4	
Isolepis angelica Isolepis angelica Isolepis costata Ixia brevituba Ixia curvata Ixia lacerata Ixia marginifolia Ixia rapunculoides Ixia rivulicola Ixia sobolifera subsp. sobolifera	Cyperaceae Cyperaceae Cyperaceae Iridaceae Iridaceae Iridaceae Iridaceae Iridaceae Iridaceae Iridaceae Iridaceae Iridaceae	LC LC LC RARE LC LC LC LC LC VU LC	End		x x		x x x x	2 2	4 4 4	
Isolepis brevicaulis Isolepis costata Ixia brevituba Ixia curvata Ixia lacerata Ixia marginifolia Ixia rapunculoides Ixia rivulicola Ixia sobolifera subsp. sobolifera	Cyperaceae Cyperaceae Iridaceae Iridaceae Iridaceae Iridaceae Iridaceae Iridaceae Iridaceae Iridaceae Iridaceae	LC LC RARE LC LC LC LC LC VU LC	End	x	x		x x x	2 2	4 4 4	
Isolepis costata Ixia brevituba Ixia curvata Ixia lacerata Ixia marginifolia Ixia rapunculoides Ixia rivulicola Ixia sobolifera subsp. sobolifera	Cyperaceae Iridaceae Iridaceae Iridaceae Iridaceae Iridaceae Iridaceae Iridaceae Iridaceae Iridaceae	LC RARE LC LC LC LC VU LC	End	x	x		x x	2 2	4 4 4	
Ixia brevituba Ixia curvata Ixia lacerata Ixia marginifolia Ixia rapunculoides Ixia rivulicola Ixia sobolifera subsp. sobolifera	Iridaceae Iridaceae Iridaceae Iridaceae Iridaceae Iridaceae Iridaceae Iridaceae Iridaceae	RARE LC LC LC LC VU LC	End	x			x x	2 2	4 4 4	
lxia curvata Ixia lacerata Ixia marginifolia Ixia rapunculoides Ixia rivulicola Ixia sobolifera subsp. sobolifera	Iridaceae Iridaceae Iridaceae Iridaceae Iridaceae Iridaceae Iridaceae Iridaceae	LC LC LC VU LC	End	x			х	2 2	4 4 4	
Ixia lacerata Ixia marginifolia Ixia rapunculoides Ixia rivulicola Ixia sobolifera subsp. sobolifera	Iridaceae Iridaceae Iridaceae Iridaceae Iridaceae Iridaceae Iridaceae	LC LC VU LC	End	x				2	4 4	
Ixia marginifolia Ixia rapunculoides Ixia rivulicola Ixia sobolifera subsp. sobolifera	Iridaceae Iridaceae Iridaceae Iridaceae Iridaceae Iridaceae	LC LC VU LC		x			v		4	
Ixia marginifolia Ixia rapunculoides Ixia rivulicola Ixia sobolifera subsp. sobolifera	Iridaceae Iridaceae Iridaceae Iridaceae Iridaceae Iridaceae	LC LC VU LC		x			v			
Ixia rapunculoides Ixia rivulicola Ixia sobolifera subsp. sobolifera	Iridaceae Iridaceae Iridaceae Iridaceae Iridaceae	LC VU LC		x				-		
<mark>lxia rivulicola</mark> lxia sobolifera subsp. sobolifera	Iridaceae Iridaceae Iridaceae Iridaceae	VU LC		~			x	2	4	
Ixia sobolifera subsp. sobolifera	Iridaceae Iridaceae Iridaceae	LC	LIIG				x	2	4	
	Iridaceae Iridaceae						x	2	4	
Ixia thomasiae	Iridaceae		End				x	2	4	
Ixia trifolia		LC	LIIU		x		x	2	4	
Jamesbrittenia incisa		VU	End		^			2	4	
	Scrophulariaceae						х			
Jamesbrittenia thunbergii	Scrophulariaceae	LC	Near End		х			2		
Lachenalia bolusii	Hyacinthaceae	LC		х				2	4	
Lachenalia comptonii	Hyacinthaceae	LC		х	х		х	2	4	
Lachenalia congesta	Hyacinthaceae	?	End				х	2	4	
Lachenalia isopetala	Hyacinthaceae	LC	End				х	2	4	
Lachenalia longituba	Hyacinthaceae	VU					х	2	4	
	Hyacinthaceae	LC	End	х			х	2	4	
Lachenalia multifolia	Hyacinthaceae	LC					х	2	4	
Lachenalia schelpei	Hyacinthaceae	VU	End				х	2	4	
Lachenalia sp. nov.	Hyacinthaceae	-					х	2	4	
Lachenalia whitehillensis	Hyacinthaceae	NT	End	х	х		х	2	4	
Lacomucina lineata	Santalaceae	LC		х		х	х			
Lampranthus sp.	Aizoaceae	-		х	х			2	4	
Lapeirousia montana	Iridaceae	LC	End		х		х	2	4	
Lapeirousia oreogena	Iridaceae	LC	End				х	2	4	
Lapeirousia plicata	Iridaceae	LC		х				2	4	
Lasiopogon muscoides	Asteraceae	LC		х						
Lasiospermum brachyglossum	Asteraceae	LC		х						
Lasiospermum pedunculare	Asteraceae	LC		х			х			
Lasiospermum poterioides	Asteraceae	LC	End				х			
Leipoldtia schultzei	Aizoaceae	LC		х	х	х	х	2	4	
Leipoldtia sp.	Aizoaceae	-		х	х			2	4	
Lepidium transvaalense	Brassicaceae	LC					х			
Lessertia annularis	Fabaceae	LC			х					
Lessertia falciformis	Fabaceae	LC			x					
Lessertia frutesens	Fabaceae	LC		х	~		х	1		
Leucospermum oleifolium	Proteaceae	LC		~	x		~	-		
Leysera gnaphaloides	Asteraceae	LC		х	^	х	х			
Leysera tenella	Asteraceae	LC		x	x					
•					x	х	х			
Limosella sp.	Scrophulariaceae	-		х						
Lithospermum scabrum	Boraginaceae	LC		х			х			
Lobostemon echioides	Boraginaceae	LC *					х			
Lolium temulentum var. temulentum	Poaceae						х			
Lophochloa pumila	Poaceae	NE			х					
Lotononis falcata	Fabaceae	LC			х					
Lotononis leptoloba	Fabaceae	LC		х	х					
, ,	Fabaceae	LC		х	х					
Lotononis pungens	Fabaceae	LC					х			
Lotononis sparsiflora	Fabaceae	LC			х					
Lotononis venosa	Fabaceae	VU	End				х			
Ludwigia octovalvis	Fabaceae	LC					х			
Lycium amoenum	Solanaceae	LC		х	х		х			
Lycium cinereum	Solanaceae	LC		х			х			

Lyckum oxycapumSolanaceaeLCxxxLyckum oyycapumSolanaceaeLCxxxLyckum oylca ScrophulariaceaeLCxxxLyperio tarvifforaScrophulariaceaeLCxxxMalephora crassaAizacceaeLCxxxz24Mancholmys olikonsAmarantaceaeLCxxz24Manuka dinanaScrophulariaceaeLCxxz2Manuka dinanaScrophulariaceaeLCxx22Massonia depressaHyacinthaceaeLCxxz4Medicago polymarphaFabaceae*xxz4Melanthas connausMelianthaceaeLCxxz24Melanthas connausMelianthaceaeLCxxz24Melanthas connausMelianthaceaeLCxxz24Melanthas connausMelianthaceaeLCxxz24MelanthaceaeLCxxz244MelanthaceaeLCxxz24MelanthaceaeLCxxz24MelanthaceaeLCxxz24MelanthaceaeLCxxz24Mesembryonthermum anduliaAitoaceae <t< th=""><th></th><th></th><th></th><th></th><th></th><th></th><th></th><th></th><th></th><th></th></t<>										
Lycin terministica Scrophulariacee LC x x Lyperio terministica Scrophulariacee LC x x x Moleghora tristis Scrophulariacee LC x x x x Monead of, cheronthus Amaranthaceae LC x x z z Monulea of, cheronthus Scrophulariaceae LC x x z z Monulea of, cheronthus Scrophulariaceae LC x x z z Massonia chinata Hyacinthaceae LC x x z z Melicaphoarda graminea Indaceae LC x x z z Melianthus major Melianthaceae LC x x z z Meleshohyanthemum christillum Aizoaceae LC E x z z Meleshohyanthemum christillum Aizoaceae LC K x z z Meleshohyanthemum christillum <t< td=""><td>•</td><td>Solanaceae</td><td></td><td></td><td>х</td><td>х</td><td></td><td>х</td><td></td><td></td></t<>	•	Solanaceae			х	х		х		
Lyperia trisulfara Scrophulariaceae LC x x x x z Molephara crissa Atroaceae LC x x x z z Molephara crissa Atroaceae LC x x z z Monuea dinora Scrophulariaceae LC x x z z Manuea dinora Scrophulariaceae LC x x z z Massonia depressa Hyacinthaceae LC x x z z Meleiapta graminea Iridaceae LC x x z z Meleinthus consous Melianthaceae LC x x z z Meleinthus consous Melianthaceae LC x x z z 4 Meleinthus consous Melianthaceae LC x x z 4 Meleinthus consous Melianthaceae LC x x z 4					х	х		х		
Lyperior tristis Scraphulariaceae LC x x x 2 4 Malacphar crasan Aixacaea LC x x x 2 4 Manachi ad, cheiranthus Scraphulariaceae x x x 2 Manuka diondra Scraphulariaceae LC x x x 2 Manuka diondra Scraphulariaceae LC x x x 2 Massonia celinata Hyacinthaceae LC x x x 2 Massonia celinata Hyacinthaceae LC x x x 2 Massonia celinata Hyacinthaceae LC x x x 2 Medicago laciniata var. Jaciniata Fabaceae C X x x 2 Medicago laciniata var. Jaciniata Fabaceae LC x x x 2 Medicago laciniata var. Jaciniata Fabaceae LC x x x 2 Medicago laciniata var. Jaciniata Fabaceae LC x x x 2 Medicago laciniata var. Jaciniata Fabaceae LC x x x 2 Medicago laciniata var. Jaciniata Fabaceae LC x x x 2 Medicago laciniata var. Jaciniata Fabaceae LC x x x 2 Medicanonadiran Halanthaceae LC x x x 2 Medicantus major Melianthaceae LC x x x 2 Melianthus major Melianthaceae LC x x 2 Melianthus major Melianthaceae LC x x 2 Mesembryanthemum anabile Aixaceae LC x x 2 Mesembryanthemum coriorium Aixaceae LC x 2 Mesembryanthemum coriorium Aixaceae LC x 2 Mesembryanthemum dividi Aixaceae LC x 2 Mesembryanthemum anabile Aixaaceae LC x 2 Mesembryanthemum anabile Aixaaceae LC x 2 Mesembryanthemum anabile Aixaaceae LC x 2 Mesembryanthemum anacidum Aixaaceae LC x 2 Mesembryanthemum muticum Aixaaceae LC x 2 Mesembryanthemum muticum Aixaaceae LC x 2 Mesembryanthemum functum Aixaaceae LC x 2 Mesembrya		Solanaceae	LC		х			х		
Matespannal matespannal set of the set of t	Lyperia tenuiflora	Scrophulariaceae	LC			х				
Mole partificatMalvaceae*××Mannacharrys oblicansAmarantaceaeLC××2Manule of, cheiranthusScrophulariaceaeDDEnd×2Massonia edinataScrophulariaceaeDDEnd×2Massonia edinataScrophulariaceaeDDEnd×2Massonia edinataHyacinthaceaeLC××2Melicago lacinitato ver, lacinitatFabaceae*××2MelianthaceaeLC×××24MelianthaceaLC×××24Melianthas majorMelianthaceaeLC××24Mesembryanthemum corioriumAizoaceaeLC××24Mesembryanthemum corioriumAizoaceaeLC××24Mesembryanthemum corioriumAizoaceaeLC××24Mesembryanthemum corioriumAizoaceaeLC××24Mesembryanthemum andifloruAizoaceaeLC××24Mesembryanthemum andiflorumAizoaceaeLC××24Mesembryanthemum andiflorumAizoaceaeLC××24Mesembryanthemum andiflorumAizoaceaeLC××24Mesembryanthemum andiflorumAizoaceaeLC××24Mesembryanthemum an	Lyperia tristis	Scrophulariaceae	LC		х			х		
Manu and a set of the	Malephora crassa	Aizoaceae	LC				х	х	2	4
Monchlamys albicons Amaranthaceae LC x Value Manule of chronithus Scrophulariaceae DD End x 2 Manule a diandra Scrophulariaceae DD End x 2 Massonia derinata Hyacinthaceae LC x x 1 Medicago lacinata var. Icinitata Fabaceae * x 2 4 Medicago hacinata var. Icinitata Fabaceae LC x x 2 4 Melanthus comosus Melanthaceae LC x x 2 4 Melanthus comosus Melanthaceae LC x x 2 4 Melanthus major Melanthaceae LC x x 2 4 Mesembryonthemum oranicinu Altoaceae LC x 2 4 Mesembryonthemum oranicinu Altoaceae LC x 2 4 Mesembryonthemum oranicinu Altoaceae LC x 2 4 </td <td>Malva parviflora</td> <td>Malvaceae</td> <td>*</td> <td></td> <td>х</td> <td></td> <td></td> <td></td> <td></td> <td></td>	Malva parviflora	Malvaceae	*		х					
Monulea of cheiranthusScrophulariaceaeKVVV <td></td> <td>Amaranthaceae</td> <td>LC</td> <td></td> <td>х</td> <td></td> <td></td> <td></td> <td></td> <td></td>		Amaranthaceae	LC		х					
Monules diandra Scrophulariaceae LC x 2 z Massonia definata Scrophulariaceae LC x x z Massonia chinata Hyacinthaceae LC x x z Medicago lacinata Fabaceae * x z 4 Medicago lacinata var. laciniata Fabaceae LC x x z 4 Melianthus camosus Melianthaceae LC x x z 4 Melianthus major Melianthaceae LC x z 2 4 Mesembryanthemum condicions Fabaceae LC x z 2 4 Mesembryanthemum contarium Aitoaceae LC x z 2 4 Mesembryanthemum contarium Aitoaceae LC x z 4 Mesembryanthemum contarium Aitoaceae LC x z 4 Mesembryanthemum contarium Aitoaceae LC x z		Scrophulariaceae								
Massonia cehnata Scraphulariaceae DD End x 2 Massonia cehnata Hyacinthaceae LC x x X Medicago polymorpha Fabaceae * x X Medicago polymorpha Fabaceae * x X Melianthus comosus Melianthaceae LC x X Melianthus mojor Melianthaceae LC x X Melianthus mojor Melianthaceae LC x X Metholong/folia subsp. copensis Lamiaceae LC x Z 4 Mesembryanthemum curvistalium Aizoaceae LC X Z 4 Mesembryanthemum emarculum Aizoaceae LC X Z 4	-		IC		~			v	2	
Massonia depressoHyacinthaceaeLCxxMassonia echinataHyacinthaceaeLCxxMedicago locinata var. laciniataFabaceae*xzMedicago polymorphaFabaceae*xz4Medisopherula gramineaIridaceaeLCxxz4Melanthus comosusMelianthaceaeLCxxz4Melanthus comosusMelianthaceaeLCxxz4Melenthus majorMelianthaceaeLCxxz4Mesembryanthemum contariumAitoaceaeLCxz24Mesembryanthemum corrariumAitoaceaeLCxz24Mesembryanthemum corrariumAitoaceaeCxz24Mesembryanthemum gurcidumAitoaceaeLCxz24Mesembryanthemum gurcidumAitoaceaeLCxz24Mesembryanthemum gurcidumAitoaceaeLCxz24Mesembryanthemum gurcidumAitoaceaeLCxz24Mesembryanthemum gurcidumAitoaceaeLCxz24Mesembryanthemum gurcidumAitoaceaeLCxz24Mesembryanthemum gurcidumAitoaceaeLCxz24Mesembryanthemum gurcidumAitoaceaeLCxz24 <t< td=""><td></td><td>•</td><td></td><td>End</td><td></td><td></td><td></td><td></td><td></td><td></td></t<>		•		End						
Massenbyontherum neurofabraHyainthaceaeLCxxMedicago lokiniato var. laciniatoFabaceae*xxz4Medicapo loymorphoFabaceaeLCxxz4MelanthacsonousMelianthaceaeLCxxz4Melanthas majorMelianthaceaeLCxxz4Melanthas majorMelianthaceaeLCxxz24Mesenbyontherum andianteAizoaceaeLCRxz24Mesembyontherum andianteAizoaceaeLCxx224Mesembyontherum andianteAizoaceaeLCxz24Mesembryontherum andianteAizoaceaeLCxz24Mesembryontherum and anceAizoaceaeLCxz24Mesembryontherum anceAizoaceaeLCxxz24Mesembryontherum		the second se		LIIU	v				2	
Medicago lacinitar or lacinizato Fabaceae * × × Medicago polymorpho Fabaceae * × × 2 4 Melionthus comosus Melianthaceae LC × × × 2 4 Melionthus mojor Melianthaceae LC ×		,						х		
Interview No. No. Medicago biolinato vin. No. Indu. 10 Fabaceae t X Z 4 Medicaphoerula graminea Iridaceae LC X X Z 4 Melianthus comosus Melianthaceae LC X X X X Melianthaceae LC X X Z 4 Melianthus comosus Melianthaceae LC End X Z 4 Mesembryonthemum amabile Aizoaceae LC End X Z 4 Mesembryonthemum amabile Aizoaceae LC X Z 4 Mesembryonthemum enarcidum Aizoaceae LC X Z 4 Mesembryonthemum granilicule Aizoaceae LC X Z 4 Mesembryonthemum granilicule Aizoaceae LC X Z 4 Mesembryonthemum granilicule Aizoaceae LC X Z 4 Mesembryonthemum mitolum Aizoaceae		,			х					
Intellaging armine Indiaceae LC x X 2 4 Melianthus comosus Melianthaceae LC x x x 2 4 Melianthus comosus Melianthaceae LC x <td></td> <td></td> <td></td> <td></td> <td></td> <td>х</td> <td></td> <td></td> <td></td> <td></td>						х				
Melianthus conousMelianthaceaeLCxMelianthus majorMelianthaceaeLCxxMelianthus majorFabaceaeLCxxMesembryanthemum moliantimAizoaceaeLCEndx24Mesembryanthemum coriariumAizoaceaeLCxx24Mesembryanthemum coriariumAizoaceaeLCxx24Mesembryanthemum granulicauleAizoaceaeLCxx24Mesembryanthemum granulicauleAizoaceaeLCxx24Mesembryanthemum granulicauleAizoaceaeLCxx24Mesembryanthemum granulicauleAizoaceaeLCxx24Mesembryanthemum granulicauleAizoaceaeLCxx24Mesembryanthemum subtruncatumAizoaceaeLCxx24Mesembryanthemum subtruncatumAizoaceaeLCxx24Mesembryanthemum subtruncatumAizoaceaeLCxx24Mesembryanthemum tetragonumAizoaceaeLCxx24Mesembryanthemum tetragonumAizoaceaeLCxx24Moream systituturApocynaceaeLCxx24Moreand granuthemum tetragonumAizoaceaeLCxx24Morean arbiyanthemum tetragonumAizoaceaeLC <td></td>										
Melianthus majorMelianthaceaeLC××Melianthus majorFabaceaeLC×××Methal anglidios subs. copensisLamiaceaeLCEnd××24Mesembryanthemum anabileAizoaceaeLCEnd××24Mesembryanthemum crystallinumAizoaceaeLC××24Mesembryanthemum emarcidumAizoaceaeLC××24Mesembryanthemum emarcidumAizoaceaeLC××24Mesembryanthemum emarcidumAizoaceaeLC××24Mesembryanthemum guerichianumAizoaceaeLC××24Mesembryanthemum guerichianumAizoaceaeLC××24Mesembryanthemum signens subspPentogonumAizoaceaeLC××24Mesembryanthemum signens subspAizoaceaeLC××24Mesembryanthemum tetragonumAizoaceaeLC××24Mesembryanthemum tetragonumAizoaceaeLC××24Mesembryanthemum tetragonumAizoaceaeLC××24Mesembryanthemum tetragonumAizoaceaeLC××24Mesembryanthemum tetragonumAizoaceaeLC××24Mesembryanthemum tetragonumAizoaceaeLC××2 </td <td></td> <td></td> <td></td> <td></td> <td></td> <td></td> <td></td> <td>х</td> <td>2</td> <td>4</td>								х	2	4
Melolobium conditions Fabaceae LC x x Mentha longifolia subsp. capensis Lamiaceae LC x x Mesembryanthemum coriarium Aizoaceae LC r x 2 4 Mesembryanthemum coriarium Aizoaceae LC x x 2 4 Mesembryanthemum coriarium Aizoaceae LC x x 2 4 Mesembryanthemum emacridum Aizoaceae LC x x 2 4 Mesembryanthemum granulicaule Aizoaceae LC x x 2 4 Mesembryanthemum granulicaule Aizoaceae LC x x 2 4 Mesembryanthemum nyinceum Aizoaceae LC x x 2 4 Mesembryanthemum splendens subsp Jizoaceae LC x x 2 4 Mesembryanthemum subtruncatum Aizoaceae LC x x 2 4 Mesembryanthemum subtruncatum Aizoaceae LC x x 2 4 M	Melianthus comosus	Melianthaceae	LC		х					
Mentha longifolia subsp. capensisLamiaceaeLCxxxxz4Mesembryanthemum anobileAlzoaceaeLCEndxz4Mesembryanthemum crystallinumAlzoaceaeLCxz24Mesembryanthemum nerycidumAlzoaceaeLCxz24Mesembryanthemum genrcidumAlzoaceaeLCxz24Mesembryanthemum genrcidumAlzoaceaeLCxz24Mesembryanthemum guerichionumAlzoaceaeLCxz24Mesembryanthemum guerichionumAlzoaceaeLCxxz24Mesembryanthemum nodifformAlzoaceaeLCxxz24Mesembryanthemum nodifformAlzoaceaeLCxxz24Mesembryanthemum nodifformAlzoaceaeLCxz24Mesembryanthemum nodifformAlzoaceaeLCxz24Mesembryanthemum terufforumAlzoaceaeLCxz24Mesembryanthemum terufforumAlzoaceaeLCxz24Mesembryanthemum terufforumAlzoaceaeLCxz24Mesembryanthemum terufforumAlzoaceaeLCxz24Mesembryanthemum terufforumAlzoaceaeLCxz24Mesembryanthemum terufforumAl	Melianthus major	Melianthaceae	LC					х		
Mesembryonthemum coriariumAizoaceaeLCEndx24Mesembryonthemum coriariumAizoaceaeLCxx24Mesembryonthemum minteriAizoaceaeLCxx24Mesembryonthemum meurycidumAizoaceaeLCxx24Mesembryonthemum granulcauleAizoaceaeLCxx24Mesembryonthemum granulcauleAizoaceaeLCxx24Mesembryonthemum granulcauleAizoaceaeLCxx24Mesembryonthemum granulcauleAizoaceaeLCxx24Mesembryonthemum noliforumAizoaceaeLCxx24Mesembryonthemum splenders subsppentagonumAizoaceaeLCxx24Mesembryonthemum tenufforumAizoaceaeLCxx24Mesembryonthemum tenufforumAizoaceaeLCxx24Mesembryonthemum tenufforumAizoaceaeLCxx24Morae agritotumAizoaceaeLCxx24Morae agritotumAizoaceaeLCxx24Mesembryonthemum tenufforumAizoaceaeLCxx24Morae agritotumAizoaceaeLCxx24Morae agritotumAizoaceaeLCxx24Mo	Melolobium candicans	Fabaceae	LC			х		х		
Mesembryanthemum crystallinumAizoaceaeLCx24Mesembryanthemum direiAizoaceaeLCx24Mesembryanthemum emarcidumAizoaceaeLCx24Mesembryanthemum emarcidumAizoaceaeLCx24Mesembryanthemum gurcidiamAizoaceaeLCx24Mesembryanthemum gurcidiamAizoaceaeLCx24Mesembryanthemum gurcidiamAizoaceaeLCx24Mesembryanthemum gurcidiamAizoaceaeLCx24Mesembryanthemum nudifarumAizoaceaeLCx24Mesembryanthemum nudifarumAizoaceaeLCx24Mesembryanthemum nudifarumAizoaceaeLCx24Mesembryanthemum nuteruafiorumAizoaceaeLCx24Mesembryanthemum teruaforumAizoaceaeLCx24Mesembryanthemum teruaforumAizoaceaeLCx24Mesembryanthemum teruaforumAizoaceaeLCx24Mesembryanthemum teruaforumAizoaceaeLCx24Mesembryanthemum teruaforumAizoaceaeLCx24Mesembryanthemum teruaforumAizoaceaeLCx24Mesembryanthemum teruaforumAizoaceaeLCx24Micoiona sogiticitumAporpaceaeLCx <td>Mentha longifolia subsp. capensis</td> <td>Lamiaceae</td> <td>LC</td> <td></td> <td></td> <td>х</td> <td></td> <td>х</td> <td></td> <td></td>	Mentha longifolia subsp. capensis	Lamiaceae	LC			х		х		
Mesembryanthemum crystallinumAizoaceaeLCx24Mesembryanthemum menarcidumAizoaceaeLCx24Mesembryanthemum menarcidumAizoaceaeCx24Mesembryanthemum menarcidumAizoaceaeLCx24Mesembryanthemum gurycidumAizoaceaeLCx24Mesembryanthemum gurycidumAizoaceaeLCx24Mesembryanthemum guerichianumAizoaceaeLCx24Mesembryanthemum guerichianumAizoaceaeLCx22Mesembryanthemum nodifarumAizoaceaeLCx22Mesembryanthemum nodifarumAizoaceaeLCx22Mesembryanthemum nodifarumAizoaceaeLCx224Mesembryanthemum nodifarumAizoaceaeLCx224Mesembryanthemum tenufforumAizoaceaeLCx224Mesembryanthemum tenufforumAizoaceaeLCx224Mesembryanthemum tenufforumAizoaceaeLCxx224Mesembryanthemum tenufforumAizoaceaeLCxx24Mesembryanthemum tenufforumAizoaceaeLCxx24Mesembryanthemum tenufforumAizoaceaeLCxx24Michoipsis cissampelinaAstaraceaeLCx<	Mesembryanthemum amabile	Aizoaceae	LC	End				х	2	4
Mesembryanthemum crystallinumAizoaceaeLC×24Mesembryanthemum dinteriAizoaceaeLC×24Mesembryanthemum aurycidumAizoaceaeLC×24Mesembryanthemum granulicauleAizoaceaeLC×24Mesembryanthemum granulicauleAizoaceaeLC×24Mesembryanthemum junceumAizoaceaeLC×24Mesembryanthemum nodiflorumAizoaceaeLC×24Mesembryanthemum nodiflorumAizoaceaeLC×24Mesembryanthemum subtruncatumAizoaceaeLC×24Mesembryanthemum subtruncatumAizoaceaeLC×24Mesembryanthemum tetragonumAizoaceaeLC×24Mesembryanthemum tetragonumAizoaceaeLC×24Mesembryanthemum tetragonumAizoaceaeLC×24MoracoagitatumApocynaceaeLC××24Moraca agitatumApocynaceaeLC××24Moraca agitatumApocynaceaeLC××24Moraca cosicaulisGeraniaceaeLC××24Moraca consifuatIridaceaeLC××24Moraca consifuatIridaceaeLC××24Moraca fieldigiIridaceaeLC <td< td=""><td>,</td><td>Aizoaceae</td><td>IC</td><td></td><td></td><td>x</td><td></td><td></td><td>2</td><td>4</td></td<>	,	Aizoaceae	IC			x			2	4
Mesembryanthemum dinteriAizoaceaeLCxx24Mesembryanthemum emarcidumAizoaceaeCxx24Mesembryanthemum granulicauleAizoaceaeLCx24Mesembryanthemum granulicauleAizoaceaeLCx24Mesembryanthemum guncenAizoaceaeLCx24Mesembryanthemum nitidumAizoaceaeLCx24Mesembryanthemum splendens subspBizoaceaeLCx24Mesembryanthemum splendens subspMacaceaeLCx24Mesembryanthemum splendens subspAizoaceaeLCx24Mesembryanthemum splendens subspAizoaceaeLCx24Mesembryanthemum teut/forumAizoaceaeLCx24Mesembryanthemum teut/forumAizoaceaeLCx24Mikaniopis CisampelinaAsteraceaeLCxx24Mononia crassiculisGeraniaceaeLCxx24Moraea amabilisIridaceaeLCxx24Moraea cingtaIridaceaeLCxx24Moraea cingtaIridaceaeLCxx24Moraea amabilisIridaceaeLCxx24Moraea cingtaIridaceaeLCxx24Moraea cingtaIridace	,					~		x		
Mesembryanthemum emarcidumAizoaceae?xx24Mesembryanthemum quorichianumAizoaceaeLCx24Mesembryanthemum guerichianumAizoaceaeLCx24Mesembryanthemum guerichianumAizoaceaeLCx24Mesembryanthemum nichuceumAizoaceaeLCx24Mesembryanthemum nichumAizoaceaeLCxx24Mesembryanthemum nodiflorumAizoaceaeLCxx24Mesembryanthemum subtruncatumAizoaceaeLCxx24Mesembryanthemum subtruncatumAizoaceaeLCxx24Mesembryanthemum tetragonumAizoaceaeLCxx24Mesembryanthemum tetragonumAizoaceaeLCxx24Microloma sagitatumApocynaceaeLCxx24Monsonia crassicaulisGeraniaceaeLCxx24Moraea cingitatumApocynaceaeLCxx24Moraea cingitatuIridaceaeLCxx24Moraea cingitatuIridaceaeLCxx24Moraea cingitatuIridaceaeLCxx24Moraea cingitatIridaceaeLCxx24Moraea cingitaIridaceaeLCxx2						v		^		
Mesembryanthemum eurycidumAizoaceaeLCx24Mesembryanthemum granulicauleAizoaceaeLCxx24Mesembryanthemum granulicauleAizoaceaeLCxx24Mesembryanthemum nitidumAizoaceaeLCxx24Mesembryanthemum nitidumAizoaceaeLCxx24Mesembryanthemum splendens subsppentoganumAizoaceaeLCxx24Mesembryanthemum subtrunctumAizoaceaeLCxx24Mesembryanthemum tenufforumAizoaceaeLCxx24Mesembryanthemum tenufforumAizoaceaeLCxx24Mesembryanthemum tenufforumAizoaceaeLCxx24Mesembryanthemum tenufforumAizoaceaeLCxxx24Mikaniopsis cissampelinaAsteraceaeLCxxx24Monsonia crassicaulisGeraniaceaeLCxxx24Moraea ambilisIridaceaeLCxx24Moraea constiIridaceaeLCxx24Moraea constiIridaceaeLCxx24Moraea constiIridaceaeLCxx24Moraea constiIridaceaeLCxx24Moraea cons					.,					
Mesembryanthemum granulicauleAizoaceaeLCx24Mesembryanthemum gueichianumAizoaceaeLCx24Mesembryanthemum nitidumAizoaceaeLCx24Mesembryanthemum nitidumAizoaceaeLCxx24Mesembryanthemum notiforumAizoaceaeLCxx24Mesembryanthemum subtruncatumAizoaceaeLCxx24Mesembryanthemum subtruncatumAizoaceaeLCxx24Mesembryanthemum tertagonumAizoaceaeLCxx24Mesembryanthemum tertagonumAizoaceaeLCxx24Microloms sagittatumApocynaceaeLCxx24Microloms sagittatumApocynaceaeLCxx24Monsonia crassicaulisGeraniaceaeLCxx24Moraea amabilisIridaceaeLCxx24Moraea amabilisIridaceaeLCxx24Moraea coliataIridaceaeLCxx24Moraea amabilisIridaceaeLCxx24Moraea amabilisIridaceaeLCxx24Moraea amabilisIridaceaeLCxx24Moraea amabilisIridaceaeLCxx24<	,				х					
Mesembryanthemum junceum Aizoaceae LC x 2 4 Mesembryanthemum junceum Aizoaceae LC x 2 4 Mesembryanthemum nodiflorum Aizoaceae LC x x 2 4 Mesembryanthemum nodiflorum Aizoaceae LC x x z 2 4 Mesembryanthemum subtruncatum Aizoaceae LC x x 2 4 Mesembryanthemum tenufforum Ajzoaceae LC x x 2 4 Micanojas cissampelina Asteraceae LC x x x 1						х				
Mesembryanthemum nitidum Aizoaceae LC x X 2 4 Mesembryanthemum nitidum Aizoaceae LC x x 2 4 Mesembryanthemum splendens subsp pentagonum Aizoaceae LC x x 2 4 Mesembryanthemum subtruncatum Aizoaceae LC x x 2 4 Mesembryanthemum tenuifforum Aizoaceae LC x x 2 4 Mesembryanthemum tertagonum Aizoaceae LC x x 2 4 Mesembryanthemum tertagonum Aizoaceae LC x x 2 4 Mesembryanthemum tertagonum Aizoaceae LC x x 2 4 Microloms sajittatum Apocynaceae LC x x x 2 4 Mononia crassicaulis Geraniaceae LC x x x 1 4 Mononia crassicaulis Iridaceae LC x x 2 4 Moraea cobili Iridaceae LC	,							х		
Mesembryanthemum nodifforum Mesembryanthemum nodifforumAizoaceae AizoaceaeLCxxxz24Mesembryanthemum splendens subsp pentagonumAizoaceaeLCxxz24Mesembryanthemum subtrunctum AizoaceaeAizoaceaeLCxxz24Mesembryanthemum subtrunctum AizoaceaeAizoaceaeLCxxz24Mesembryanthemum tetragonum AizoaceaeAizoaceaeLCxxz24Mesembryanthemum tetragonum AizoaceaeAizoaceaeLCxxz24Microloma sgritatum Monsonia cf. salmonifloraGeraniaceaeLCxxz24Monsonia cf. salmonifloraGeraniaceaeLCxxxz4Moraea cuibidatIridaceaeLCxxxz4Moraea cuibidatIridaceaeLCxxz4Moraea cuibidataIridaceaeLCxxz4Moraea cuibidataIridaceaeLCxxz4Moraea cuibidataIridaceaeLCxxz4Moraea cuibidataIridaceaeLCxxz4Moraea cuibidataIridaceaeLCxxz4Moraea falcifoliaIridaceaeLCxxz24Moraea falcifoliaIridaceae </td <td>Mesembryanthemum guerichianum</td> <td>Aizoaceae</td> <td></td> <td></td> <td></td> <td></td> <td>х</td> <td></td> <td></td> <td></td>	Mesembryanthemum guerichianum	Aizoaceae					х			
Mesembryanthemum nodiflorum Mesembryanthemum splendens subsp pentagonumAizoaceae AizoaceaeLCxxxz24Mesembryanthemum subtruncatum AizoaceaeAizoaceaeLCxz24Mesembryanthemum teutiflorum AizoaceaeAizoaceaeLCxz24Mesembryanthemum tetragonum AizoaceaeAizoaceaeLCxz24Mesembryanthemum tortuosum AizoaceaeAizoaceaeLCxxz24Mikaniopsis cissampelina AsteraceaeAsteraceaeLCxxz24Monsonia crassiculis Montinia carosphyllaceaGeraniaceaeLCxxxz4Moraea amabilisIridaceaeLCxxxz24Moraea constra Moraea cipadaIridaceaeLCxxxz24Moraea cospidataIridaceaeLCxxxz4Moraea cospidataIridaceaeRARExx24Moraea cospidataIridaceaeLCxxz4Moraea fistulosaIridaceaeLCxxz4Moraea cospidataIridaceaeLCxxz4Moraea cospidataIridaceaeLCxxz4Moraea fistulosaIridaceaeLCKxz24Moraea fistulosa </td <td>Mesembryanthemum junceum</td> <td>Aizoaceae</td> <td>LC</td> <td></td> <td></td> <td>х</td> <td></td> <td></td> <td>2</td> <td>4</td>	Mesembryanthemum junceum	Aizoaceae	LC			х			2	4
Mesembryanthemum splendens subspAizoaceaeLCx24Mesembryanthemum subtruncatumAizoaceaeLCx24Mesembryanthemum tenuiflorumAizoaceaeLCx24Mesembryanthemum tertagonumAizoaceaeLCx24Mesembryanthemum tertagonumAizoaceaeLCx24Microloma sagittatumApocynaceaeLCxx22Minanopsis cissampelinaAsteraceaeLCxx24Monsonia crassicaulisGeraniaceaeLCxx24Monsonia dr. salmonifloraGeraniaceaeLCxx24Moraea amabilisIridaceaeLCxx24Moraea cilataIridaceaeLCxx24Moraea cilataIridaceaeLCxx24Moraea constiIridaceaeLCxx24Moraea constiaIridaceaeLCxx24Moraea constiaIridaceaeLCxx24Moraea fistubasIridaceaeLCxx24Moraea fistubasIridaceaeLCxx24Moraea fistubasIridaceaeLCxx24Moraea fistubasIridaceaeLCxx24Moraea fistubasIridaceaeLC </td <td>Mesembryanthemum nitidum</td> <td>Aizoaceae</td> <td>LC</td> <td></td> <td></td> <td>х</td> <td></td> <td></td> <td>2</td> <td>4</td>	Mesembryanthemum nitidum	Aizoaceae	LC			х			2	4
pentagonumAizoaceaeLCx24Mesembryonthemum subtruncatumAizoaceaeLCx24Mesembryonthemum tertagonumAizoaceaeLCx24Mesembryonthemum tertagonumAizoaceaeLCx24Microloma sagittatumApocynaceaeLCxx24Mikoniopsis cissampelinaAsteraceaeLCxx24Monochma spartioidesAcathaceaeLCxxx1Monsonia (rassicaulisGeraniaceaeLCxxx24Monorae amabilisIridaceaeLCxxx24Moraea cillataIridaceaeLCxxx24Moraea constiIridaceaeLCxxx24Moraea constiIridaceaeLCxx24Moraea constiIridaceaeLCxx24Moraea constiIridaceaeLCxx24Moraea constiIridaceaeLCxx24Moraea fistulosaIridaceaeLCxx24Moraea fistulosaIridaceaeLCxx24Moraea fistulosaIridaceaeRAREx24Moraea fistulosaIridaceaeLCxx24Moraea fistulosaIridaceae <td< td=""><td>Mesembryanthemum nodiflorum</td><td>Aizoaceae</td><td>LC</td><td></td><td>х</td><td>х</td><td>х</td><td></td><td>2</td><td>4</td></td<>	Mesembryanthemum nodiflorum	Aizoaceae	LC		х	х	х		2	4
pentagonumAizoaceaeLCx24Mesembryanthemum subtruncatumAizoaceaeLCx24Mesembryanthemum tenuiflorumAizoaceaeLCx24Mesembryanthemum tertagonumAizoaceaeLCx24Microloma sagittatumApocynaceaeLCxx24Mikaniopsis cissampelinaAsteraceaeLCxx24Monochma spartioidesAcanthaceaeLCxxx24Monsonia crassicaulisGeraniaceaeLCxxx<	Mesembryanthemum splendens subsp									
Mesembryanthemum subtruncatumAizoaceaeLCx24Mesembryanthemum tertuifforumAizoaceaeUx24Mesembryanthemum tortuosumAizoaceaeLCxx24Microloma sagittatumApocynaceaeLCxxx24Mikaniopsis cissampelinaAsteraceaeLCxxxx24Mikaniopsis cissampelinaAsteraceaeLCxxxx24Monechma spartioldesAcanthaceaeLCxxx </td <td></td> <td>Aizoaceae</td> <td>LC</td> <td></td> <td></td> <td>х</td> <td></td> <td></td> <td>2</td> <td>4</td>		Aizoaceae	LC			х			2	4
Mesembryanthemum tenuiflorumAizoaceaeVUx24Mesembryanthemum tetragonumAizoaceaeLCxx24Microloma sagittatumApocynaceaeLCxx24Mikrolopsis cissampelinaAsteraceaeLCxxx24Miknolopsis cissampelinaAsteraceaeLCxxx24Monsonia crassicaulisGeraniaceaeLCxxxxxxMonsonia crassicaulisGeraniaceaeLCxxx24Moraea amabilisIridaceaeLCxxx24Moraea canabilisIridaceaeLCxx24Moraea constriaIridaceaeLCxx24Moraea crispaIridaceaeLCxx24Moraea crispaIridaceaeLCxx24Moraea fistulosaIridaceaeLCxx24Moraea fistulosaIridaceaeLCxx24Moraea miniataIridaceaeRARExx24Moraea miniataIridaceaeLCxx24Moraea miniataIridaceaeLCKx24Moraea miniataIridaceaeLCKx24Moraea miniataIridaceaeLCKx2<		Aizoaceae	LC			х			2	4
Mesembryanthemum tetragonum Mesembryanthemum tortuosumAizoaceaeLCx24Mesembryanthemum tortuosumAizoaceaeLCxx24Microloma sagittatumApocynaceaeLCxx24Mikaniopsis cissampelinaAsteraceaeLCxx24Monechma spartioidesAcanthaceaeLCxxx24Monsonia crassicaulisGeraniaceaeLCxxx		Aizoaceae	VU				×		2	4
Mesembryanthemum tortuosumAizoaceaeLCxx24Microloma sagittatumApocynaceaeLCxxx24Mikaniopsis cissampelinaAsteraceaeLCxxx24Monechma spartioidesAcanthaceaeLCxx						v	~			
Microloma sagittatumApocynaceaeLCxxx24Mikaniopsis cissampelinaAsteraceaeLCxxxxxxMonacchma spartioidesAcanthaceaeLCxxxxxxxMonsonia crassicaulisGeraniaceaeLCxx <t< td=""><td>,</td><td></td><td></td><td></td><td>v</td><td></td><td></td><td></td><td></td><td></td></t<>	,				v					
Mikaniopsis cissampelina Monechma spartioidesAsteraceae AcanthaceaeLC×Monechma spartioidesAcanthaceaeLC××Monsonia crassicaulisGeraniaceaeLC××Monsonia crassicaulisGeraniaceaeLC×××Montinia caryophyllaceaMontiniaceaeLC×××24Moraea amabilisIridaceaeLC×××24Moraea contotaIridaceaeLC×××24Moraea cookiiIridaceaeLC××24Moraea coskiiIridaceaeLC××24Moraea coskiiIridaceaeLC××24Moraea fancifoliaIridaceaeLC××24Moraea fancifoliaIridaceaeLC××24Moraea fancifoliaIridaceaeLC××24Moraea fistulosaIridaceaeLC××24Moraea miniataIridaceaeLCEnd×24Moraea rijstulosaIridaceaeLCN×24Moraea rijstulosaIridaceaeLCEnd×24Moraea rijstulosaIridaceaeLCN×24Moraea rijstulosaIridaceaeLCN×24Moraea subsp. karooicaIridaceae<										
Monechna spartioidesAcanthaceaeLCxxMonsonia crassicaulisGeraniaceaeLCxxxMonsonia f. salmonifloraGeraniaceaeLCxxxMontinia caryophyllaceaMontiniaceaeLCxxx24Moraea amabilisIridaceaeLCxxx24Moraea contortaIridaceaeLCxx24Moraea cookiiIridaceaeLCxx24Moraea cospidataIridaceaeLCxx24Moraea cuspidataIridaceaeLCxx24Moraea falcifoliaIridaceaeLCxx24Moraea falcifoliaIridaceaeLCxx24Moraea falcifoliaIridaceaeLCxx24Moraea fistulosaIridaceaeRAREx24Moraea ripitataIridaceaeRARExx24Moraea ripitataIridaceaeLCkxx24Moraea ripitataIridaceaeLCNxx24Moraea ripitataIridaceaeLCNxx24Moraea ripitataIridaceaeLCNxx24Moraea ripitataIridaceaeLCNxx24Moraea ripitata					х			х	2	4
Monsonia crassicaulisGeraniaceaeLCxxxMonsonia cf. salmonifloraGeraniaceaeLCxxxxMontinia caryophyllaceaMontiniaceaeLCxxxz4Moraea amabilisIridaceaeLCxxx24Moraea ciliataIridaceaeLCxxz24Moraea cookiiIridaceaeLCxxz24Moraea cookiiIridaceaeLCxxz24Moraea cospidataIridaceaeLCxxz24Moraea falcifoliaIridaceaeLCxxz24Moraea falcifoliaIridaceaeLCxxz24Moraea falcifoliaIridaceaeLCxxz24Moraea falcifoliaIridaceaeLCxxz24Moraea fistulosaIridaceaeLCxxz24Moraea marginataIridaceaeLCNear Endxz24Moraea origata subsp. karooicaIridaceaeLCNear Endxz24Moraea origata subsp. karooicaIridaceaeLCNear Endxz24Moraea origata subsp. karooicaIridaceaeLCNear Endxz24Moraea origata subsp. karooicaIridace						х				
Monsonia cf. salmoniflora Montinia caryophyllaceaGeraniaceae MontiniaceaeLCxxxxMoraea amabilisIridaceaeLCxxx24Moraea amabilisIridaceaeLCxxx224Moraea ciliataIridaceaeLCxxx224Moraea contortaIridaceaeLCxxx224Moraea coshiIridaceaeLCxxx224Moraea coshiaIridaceaeLCxxx224Moraea cuspidataIridaceaeLCxx224Moraea fistulosaIridaceaeLCxx24Moraea fistulosaIridaceaeLCxx24Moraea fistulosaIridaceaeLCEndx24Moraea miniataIridaceaeLCEndx24Moraea reflexaIridaceaeLCNear Endx224Muraltia horridaPolygalaceaeLCxx224Muraltia spinosaPolygalaceaeLCxx224Moraea reflexaIridaceaeLCxx224Muraltia horridaPolygalaceaeLCxx222Nemesia aureaScrophulariaceaeLC </td <td></td> <td></td> <td></td> <td></td> <td></td> <td></td> <td></td> <td>х</td> <td></td> <td></td>								х		
Montinia caryophyllaceaMontiniaceaeLCxxxz4Moraea amabilisIridaceaeLCxxx24Moraea contortaIridaceaeLCxx24Moraea contortaIridaceaeLCxx24Moraea contortaIridaceaeLCxx24Moraea cospidataIridaceaeLCxx24Moraea cuspidataIridaceaeLCxx24Moraea falcifoliaIridaceaeLCxx24Moraea falcifoliaIridaceaeLCxx24Moraea falcifoliaIridaceaeRAREx224Moraea fistulosaIridaceaeLCEndx24Moraea marginataIridaceaeLCEndx24Moraea miniataIridaceaeLCNaxx24Moraea origta subsp. karooicaIridaceaeLCNaxx24Moraea virgata subsp. karooicaIridaceaeLCEndxx24Muraltia horridaPolygalaceaeLCxx24Muraltia spinosaPolygalaceaeLCxx24Muraltia spinosaPolygalaceaeLCxx24Muraltia spinosaPolygalaceaeLCxx	Monsonia crassicaulis		LC		х			х		
Moraea amabilisIridaceaeLCxx24Moraea coliataIridaceaeLCxx24Moraea contortaIridaceaeRARExx24Moraea cookiiIridaceaeLCxx24Moraea cookiiIridaceaeLCxx24Moraea cospidataIridaceaeLCxx24Moraea cuspidataIridaceaeLCxx24Moraea falcifoliaIridaceaeLCxx24Moraea falcifoliaIridaceaeRAREx24Moraea falcifoliaIridaceaeRAREx24Moraea fistulosaIridaceaeRARExx24Moraea marginataIridaceaeRARExx24Moraea marginataIridaceaeLCNear Endxx24Moraea reflexaIridaceaeLCNear Endxx24Moraea reflexaIridaceaeLCNear Endx24Muraltia horridaPolygalaceaeLCxx24Muraltia spinosaPolygalaceaeLCxx24Muraltia spinosaPolygalaceaeLCxx24Muraltia spinosaPolygalaceaeLCxx22Nemesia alisocarpaScrophulariaceae<		Geraniaceae	LC		х					
Moraea ciliataIridaceaeLCxx24Moraea contortaIridaceaeRARExx24Moraea cookiiIridaceaeLCxx24Moraea cookiiIridaceaeLCxx24Moraea crispaIridaceaeLCxx24Moraea crispaIridaceaeLCxx24Moraea falcifoliaIridaceaeLCxx24Moraea falcifoliaIridaceaeRAREx24Moraea fistulosaIridaceaeLCEndx24Moraea fistulosaIridaceaeRAREEndx24Moraea fistulosaIridaceaeLCEndx24Moraea reflexaIridaceaeLCNear Endx24Moraea reflexaIridaceaeLCNear Endx24Moraea reflexaIridaceaeLCEndx24Muraltia horridaPolygalaceaeLCxx24Muraltia nacrocarpaPolygalaceaeLCxx24Muraltia spinosaPolygalaceaeLCxx24Nemesia alisocarpaScrophulariaceaeLCxx24Nemesia aliejoldtiiScrophulariaceaeLCxx22Nemesia aliejoldtiiScrophulariacea	Montinia caryophyllacea	Montiniaceae	LC			х	х	х		
Moraea contortaIridaceaeRARExx24Moraea cookiiIridaceaeLCxx24Moraea crispaIridaceaeLCxx24Moraea cuspidataIridaceaeLCxx24Moraea falcifoliaIridaceaeLCxx24Moraea falcifoliaIridaceaeLCxx24Moraea fanestrataIridaceaeRAREx24Moraea fistulosaIridaceaeRAREx24Moraea marginataIridaceaeRAREEndx24Moraea miniataIridaceaeLCNear Endx24Moraea reflexaIridaceaeLCNear Endx24Moraea reflexaIridaceaeLCNear Endx24Moraea reflexaIridaceaeLCEndx24Muraltia horridaPolygalaceaeLCxx24Muraltia spinosaPolygalaceaeLCxx24Nemesia anisocarpaScrophulariaceaeLCxx24Nemesia alispespalaScrophulariaceaeLCxx24Moraea iplotdiiiScrophulariaceaeLCxx24Moraea reflexaLxxx24Muraltia spinosaPolygalaceaeLC <td>Moraea amabilis</td> <td>Iridaceae</td> <td>LC</td> <td></td> <td>х</td> <td>х</td> <td></td> <td></td> <td>2</td> <td>4</td>	Moraea amabilis	Iridaceae	LC		х	х			2	4
Moraea contortaIridaceaeRARExx24Moraea cookiiIridaceaeLCxx24Moraea crispaIridaceaeLCxx24Moraea cuspidataIridaceaeLCxx24Moraea falcifoliaIridaceaeLCxx24Moraea falcifoliaIridaceaeLCxx24Moraea fanestrataIridaceaeRAREx24Moraea fistulosaIridaceaeRAREx24Moraea marginataIridaceaeLCEndx24Moraea offlexianaIridaceaeLCNear Endx24Moraea miniataIridaceaeLCNear Endxx24Moraea reflexaIridaceaeLCNear Endxxx24Moraea reflexaIridaceaeLCNear Endxxx24Moraea reflexaIridaceaeLCNear Endxx24Muraltia horridaPolygalaceaeLCKx24Muraltia spinosaPolygalaceaeLCxx24Nemesia anisocarpaScrophulariaceaeLCxx22Nemesia alisocarpaScrophulariaceaeLCxx22Nemesia alipoldtiiScrophulariaceaeLCxx<	Moraea ciliata	Iridaceae	LC			х		х	2	4
Moraea cookiiIridaceaeLCxx24Moraea crispaIridaceaeLCxx24Moraea cuspidataIridaceaeLCxx24Moraea falcifoliaIridaceaeLCxx24Moraea fancifoliaIridaceaeLCxx24Moraea fancestrataIridaceaeLCEndx24Moraea fistulosaIridaceaeLCEndx24Moraea marginataIridaceaeLCEndx24Moraea miniataIridaceaeLCNear Endxx24Moraea reflexaIridaceaeLCNear Endxx24Moraea reflexaIridaceaeLCNear Endxxx24Moraea virgata subsp. karooicaIridaceaeRAREEndxx24Muraltia horridaPolygalaceaeLCxxx24Muraltia spinosaPolygalaceaeLCxx224Nemesia alipoldtiiScrophulariaceaeLCxx24Nemesia alipoldtiiScrophulariaceaeLCxx24Moraea reflexaLridaceaeRAREEndx24Muraltia horridaPolygalaceaeLCxx24Nemesia alipoldtiiScrophulariac	Moraea contorta	Iridaceae	RARE		х	х			2	4
Moraea crispaIridaceaeLCxxz24Moraea cuspidataIridaceaeLCxxx24Moraea falcifoliaIridaceaeLCxx24Moraea fanctifoliaIridaceaeRAREx24Moraea fistulosaIridaceaeRAREx24Moraea fistulosaIridaceaeLCEndx24Moraea fistulosaIridaceaeLCEndx24Moraea marginataIridaceaeRAREEndx24Moraea miniataIridaceaeLCNear Endxx24Moraea reflexaIridaceaeLCNear Endxx24Moraea reflexaIridaceaeLCNear Endxx24Moraea virgata subsp. karooicaIridaceaeLCNaxx24Muraltia horridaPolygalaceaeLCEndxx24Muraltia spinosaPolygalaceaeLCxx22Nemesia anisocarpaScrophulariaceaeLCxx22Nemesia alipoldtiiScrophulariaceaeLCxx22Nemesia platysepalaScrophulariaceaeLCxx22Nemesia platysepalaScrophulariaceaeLCxx22Nemas cinereaRubiaceae <t< td=""><td>Moraea cookii</td><td></td><td>LC</td><td></td><td></td><td></td><td></td><td>х</td><td>2</td><td>4</td></t<>	Moraea cookii		LC					х	2	4
Moraea cuspidataIridaceaeLCxx24Moraea falcifoliaIridaceaeLCx24Moraea fenestrataIridaceaeRAREx24Moraea fistulosaIridaceaeLCEndx24Moraea fistulosaIridaceaeLCEndx24Moraea marginataIridaceaeRAREEndx24Moraea miniataIridaceaeLCNear Endxx24Moraea pritzelianaIridaceaeLCNear Endxxx24Moraea reflexaIridaceaeLCNear Endxxx24Moraea virgata subsp. karooicaIridaceaeLCEndxx24Muraltia horridaPolygalaceaeLCxxx24Muraltia spinosaPolygalaceaeLCxx24Nemesia anisocarpaScrophulariaceaeLCxx24Nemesia leipoldtiiScrophulariaceaeLCxx22Nemesia leipoldtiiScrophulariaceaeLCxx22Nemesia leipoldtiiScrophulariaceaeLCxx22Nenax cinereaRubiaceaeLCxx24Octopoma nanumAizoaceaeLCxx24Oedera genistifoliaAsteraceae <td></td> <td></td> <td></td> <td></td> <td>v</td> <td>v</td> <td></td> <td>~</td> <td></td> <td></td>					v	v		~		
Moraea faicifoliaIridaceaeLCx24Moraea fenestrataIridaceaeRAREx24Moraea fistulosaIridaceaeLCEndx24Moraea fistulosaIridaceaeLCEndx24Moraea marginataIridaceaeLCNax24Moraea miniataIridaceaeLCxxx24Moraea pritzelianaIridaceaeLCNear Endxxx24Moraea reflexaIridaceaeLCNear Endxxx24Moraea reflexaIridaceaeLCEndxx24Moraea virgata subsp. karooicaIridaceaeLCEndxx24Muraltia horridaPolygalaceaeLCxx24Muraltia spinosaPolygalaceaeLCxx24Nemesia anisocarpaScrophulariaceaeLCxx22Nemesia platysepalaScrophulariaceaeLCxx22Nemesia leipoldtiiScrophulariaceaeLCxx22Nenax cinereaRubiaceaeLCxx24Octopoma nanumAizoaceaeLCxx24Oedera genistifoliaAsteraceaeLCxx24Muraltia spinosaPolygalaceaeLC <td< td=""><td>•</td><td></td><td></td><td></td><td></td><td></td><td></td><td></td><td></td><td></td></td<>	•									
Moraea finestrataIridaceaeRAREx24Moraea fistulosaIridaceaeLCEndx24Moraea fistulosaIridaceaeRAREEndx24Moraea marginataIridaceaeRAREEndx24Moraea miniataIridaceaeLCNear Endxx24Moraea pritzelianaIridaceaeLCNear Endxxx24Moraea reflexaIridaceaeLCNear Endxxx24Moraea virgata subsp. karooicaIridaceaeRAREEndx24Muraltia horridaPolygalaceaeLCxx24Muraltia spinosaPolygalaceaeLCxx24Nemesia anisocarpaScrophulariaceaeLCxx22Nemesia platysepalaScrophulariaceaeLCxx22Nemesia leipoldtiiScrophulariaceaeLCxx22Nemesia leipoldtiiScrophulariaceaeLCxx22Nenax cinereaRubiaceaeLCxx24Octopoma nanumAizoaceaeLCxx24Oedera genistifoliaAsteraceaeLCxx24	-					^				
Moraea fistulosaIridaceaeLCEndx24Moraea marginataIridaceaeRAREEndx24Moraea miniataIridaceaeLCxxx24Moraea pritzelianaIridaceaeLCNear Endxxx24Moraea reflexaIridaceaeLCNear Endxxx24Moraea virgata subsp. karooicaIridaceaeRAREEndxx24Muraltia horridaPolygalaceaeLCxx24Muraltia spinosaPolygalaceaeLCxx24Nemesia anisocarpaScrophulariaceaeLCxx22Nemesia alusepalaScrophulariaceaeLCxx22Nemesia leipoldtiiScrophulariaceaeLCxx22Nemesia leipoldtiiScrophulariaceaeLCxx22Nemesia nisocarpaRubiaceaeLCxx22Nemesia leipoldtiiScrophulariaceaeLCxx22Nemax cinereaRubiaceaeLCxx24Octopoma nanumAizoaceaeLCxx24Oedera genistifoliaAsteraceaeLCxx24					х					
CRITCRITMoraea marginataIridaceaeRAREEndx24Moraea miniataIridaceaeLCNear Endxxx24Moraea pritzelianaIridaceaeLCNear Endxxx24Moraea reflexaIridaceaeLCEndxx24Moraea virgata subsp. karooicaIridaceaeRAREEndx224Muraltia horridaPolygalaceaeLCxx224Muraltia spinosaPolygalaceaeLCxx24Nemesia anisocarpaScrophulariaceaeLCxx22Nemesia alueaScrophulariaceaeLCxx22Nemesia leipoldtiiScrophulariaceaeLCxx22Nemesia leipoldtiiScrophulariaceaeLCxx22Nenax cinereaRubiaceaeLCxx22Nenax microphyllaRubiaceaeLCxx24Octopoma nanumAizoaceaeLCxx24Oedera genistifoliaAsteraceaeLCxx24						х				
Moraea marginataIridaceaeRAREEndx24Moraea miniataIridaceaeLCxxxx24Moraea pritzelianaIridaceaeLCNear Endxxxx24Moraea reflexaIridaceaeLCEndxxx24Moraea virgata subsp. karooicaIridaceaeRAREEndxx24Muraltia horridaPolygalaceaeLCEndxx24Muraltia spinosaPolygalaceaeLCxx24Nemesia anisocarpaScrophulariaceaeLCxx22Nemesia alueaScrophulariaceaeLCxx22Nemesia leipoldtiiScrophulariaceaeLCxx22Nemesia leipoldtiiScrophulariaceaeLCxx22Nenax cinereaRubiaceaeLCxx22Octopoma nanumAizoaceaeLCxx24Oedera genistifoliaAsteraceaeLCxx24	Moraea fistulosa	Iridaceae		End				х	2	4
Moraea miniataIridaceaeLCxxxz24Moraea pritzelianaIridaceaeLCNear Endxxxz24Moraea reflexaIridaceaeLCEndxxz24Moraea virgata subsp. karooicaIridaceaeRAREEndxz24Muraltia horridaPolygalaceaeLCxxz24Muraltia spinosaPolygalaceaeLCxxz24Nemesia anisocarpaScrophulariaceaeLCxxz22Nemesia platysepalaScrophulariaceaeLCxx222Nemesia leipoldtiiScrophulariaceaeLCxx222Nemesia leipoldtiiScrophulariaceaeLCxx222Nemesia leipoldtiiScrophulariaceaeLCxx222Nemesia niarcophyllaRubiaceaeLCxx222Nemax cinereaRubiaceaeLCxx222Octopoma nanumAizoaceaeVUxx24Oedera genistifoliaAsteraceaeLCxxx24Moradi a servereaLCxxx24NenaxXXXXXXXXNenaxXX<										
Moraea pritzelianaIridaceaeLCNear Endxxx24Moraea reflexaIridaceaeLCEndx24Moraea virgata subsp. karooicaIridaceaeRAREEndx24Muraltia horridaPolygalaceaeLCxx24Muraltia macrocarpaPolygalaceaeLCxx24Muraltia spinosaPolygalaceaeLCxx24Nemesia anisocarpaScrophulariaceaeLCxx22Nemesia platysepalaScrophulariaceaeLCxx22Nemesia leipoldtiiScrophulariaceaeLCxx22Nemesia leipoldtiiScrophulariaceaeLCxx22Nemesia nisocarpaRubiaceaeLCxx22Nemesia platysepalaScrophulariaceaeLCxx22Nenax cinereaRubiaceaeLCxx24Octopoma nanumAizoaceaeVUx24Oedera genistifoliaAsteraceaeLCxxx24	Moraea marginata	Iridaceae	RARE	End				х	2	4
Moraea reflexaIridaceaeLCEndx24Moraea virgata subsp. karooicaIridaceaeRAREEndx24Muraltia horridaPolygalaceaeLCx24Muraltia macrocarpaPolygalaceaeLCxx24Muraltia spinosaPolygalaceaeLCxx24Nemesia anisocarpaScrophulariaceaeLCxx22Nemesia azureaScrophulariaceaeLCxx22Nemesia platysepalaScrophulariaceaeLCxx22Nemesia leipoldtiiScrophulariaceaeLCxx22Nemesia nisocarpaRubiaceaeLCxx22Nemesia platysepalaScrophulariaceaeLCxx22Nenax cinereaRubiaceaeLCxx24Octopoma nanumAizoaceaeVUx24Oedera genistifoliaAsteraceaeLCxx24	Moraea miniata	Iridaceae	LC		х	х		х	2	4
Moraea virgata subsp. karooicaIridaceaeRAREEndx24Muraltia horridaPolygalaceaeLCxxxxxxMuraltia macrocarpaPolygalaceaeLCxxx2xMuraltia spinosaPolygalaceaeLCxx2xNemesia anisocarpaScrophulariaceaeLCxx2xNemesia azureaScrophulariaceaeLCxx2x2Nemesia platysepalaScrophulariaceaeLCxx2x2Nemesia leipoldtiiScrophulariaceaeLCxx2xx2Nenax cinereaRubiaceaeLCxxxxxxxxOctopoma nanumAizoaceaeVUxxx24Oedera genistifoliaAsteraceaeLCxxxxx4	Moraea pritzeliana	Iridaceae	LC	Near End	х	х		х	2	4
Moraea virgata subsp. karooicaIridaceaeRAREEndx24Muraltia horridaPolygalaceaeLCxxxxxxMuraltia macrocarpaPolygalaceaeLCxxx2xMuraltia spinosaPolygalaceaeLCxx2xNemesia anisocarpaScrophulariaceaeLCxx2xNemesia azureaScrophulariaceaeLCxx2x2Nemesia platysepalaScrophulariaceaeLCxx2x2Nemesia leipoldtiiScrophulariaceaeLCxx2xx2Nenax cinereaRubiaceaeLCxxxxxxxxOctopoma nanumAizoaceaeVUxxx24Oedera genistifoliaAsteraceaeLCxxxxx4	Moraea reflexa	Iridaceae	LC	End				х	2	4
Muraltia horridaPolygalaceaeLCxMuraltia macrocarpaPolygalaceaeLCxMuraltia spinosaPolygalaceaeLCxNemesia anisocarpaScrophulariaceaeLCx2Nemesia azureaScrophulariaceaeLCx2Nemesia platysepalaScrophulariaceaeLCx2Nemesia leipoldtiiScrophulariaceaeLCx2Nemesia leipoldtiiScrophulariaceaeLCx2Nenesa neesaRubiaceaeLCxx2Nenax cinereaRubiaceaeLCxx2Octopoma nanumAizoaceaeVUx24Oedera genistifoliaAsteraceaeLCxxx		Iridaceae	RARE	End				х	2	4
Muraltia macrocarpaPolygalaceaeLCxMuraltia spinosaPolygalaceaeLCxNemesia anisocarpaScrophulariaceaeLCx2Nemesia azureaScrophulariaceaeLCx2Nemesia platysepalaScrophulariaceaeLCx2Nemesia leipoldtiiScrophulariaceaeLCx2Nemesia leipoldtiiScrophulariaceaeLCx2Nemesia leipoldtiiScrophulariaceaeLCx2Nenax cinereaRubiaceaeLCxx2Nenax microphyllaRubiaceaeLCxx2Octopoma nanumAizoaceaeVUx24Oedera genistifoliaAsteraceaeLCxxx										
Muraltia spinosaPolygalaceaeLCxNemesia anisocarpaScrophulariaceaeLCxx2Nemesia azureaScrophulariaceaeLCxx2Nemesia platysepalaScrophulariaceaeLCxx2Nemesia leipoldtiiScrophulariaceaeLCx2Nemesia leipoldtiiScrophulariaceaeLCx2Nenesa cinereaRubiaceaeLCxx2Nenax microphyllaRubiaceaeLCxx2Octopoma nanumAizoaceaeVUx24Oedera genistifoliaAsteraceaeLCxxx						v		~		
Nemesia anisocarpaScrophulariaceaeLCxx2Nemesia azureaScrophulariaceaeLCx2Nemesia platysepalaScrophulariaceaeLCx2Nemesia leipoldtiiScrophulariaceaeLCx2Nemesia leipoldtiiScrophulariaceaeLCx2Nenax cinereaRubiaceaeLCxx2Nenax microphyllaRubiaceaeLCxx2Octopoma nanumAizoaceaeVUx24Oedera genistifoliaAsteraceaeLCxxx										
Nemesia azureaScrophulariaceaeLCx2Nemesia platysepalaScrophulariaceaeLCx2Nemesia leipoldtiiScrophulariaceaeLCx2Nenax cinereaRubiaceaeLCxx2Nenax microphyllaRubiaceaeLCxx4Octopoma nanumAizoaceaeVUx24Oedera genistifoliaAsteraceaeLCxxx	-								2	
Nemesia platysepalaScrophulariaceaeLCx2Nemesia leipoldtiiScrophulariaceaeLCx2Nenax cinereaRubiaceaeLCxxxNenax microphyllaRubiaceaeLCxxxOctopoma nanumAizoaceaeVUx24Oedera genistifoliaAsteraceaeLCxxx	•				Х	х				
Nemesia leipoldtiiScrophulariaceaeLCx2Nenax cinereaRubiaceaeLCxxxNenax microphyllaRubiaceaeLCxxxOctopoma nanumAizoaceaeVUx24Oedera genistifoliaAsteraceaeLCxxx								х		
Nenax cinereaRubiaceaeLCxxNenax microphyllaRubiaceaeLCxOctopoma nanumAizoaceaeVUx2Oedera genistifoliaAsteraceaeLCxx	Nemesia platysepala	Scrophulariaceae	LC					х	2	
Nenax microphyllaRubiaceaeLCxOctopoma nanumAizoaceaeVUx2Oedera genistifoliaAsteraceaeLCxxx	Nemesia leipoldtii	Scrophulariaceae	LC		х				2	
Octopoma nanumAizoaceaeVUx24Oedera genistifoliaAsteraceaeLCxxx	Nenax cinerea	Rubiaceae	LC		х			х		
Octopoma nanumAizoaceaeVUx24Oedera genistifoliaAsteraceaeLCxxx	Nenax microphylla	Rubiaceae	LC					х		
Oedera genistifolia Asteraceae LC x x x	Octopoma nanum	Aizoaceae	VU					x	2	4
					х		х	х		
Oncosiphon grandiflorum Asteraceae LC x	Oncosiphon grandiflorum		LC							

Oncosiphon piluliferum	Asteraceae	LC					х		
Oncosiphon suffruticosum	Asteraceae	LC		х			х		
Ophioglossum sp.				х					
Ornithogalum corticatum	Hyacinthaceae	LC	End		х		х	2	
Ornithogalum dubium	Hyacinthaceae	LC		х	х			2	
Ornithogalum hispidum subsp.								2	
hispidum Omithe and une an endature	Hyacinthaceae	LC LC		х			x	2 2	
Ornithogalum maculatum Ornithogalum multifolium	Hyacinthaceae Hyacinthaceae	LC		х			х	2	
Ornithogalum niveum	Hyacinthaceae	DD		~			х	2	
Ornithogalum pruinosum	Hyacinthaceae	LC					x	2	
Ornithogalum pullatum	Hyacinthaceae	LC	End				x	2	
Ornithogalum rupestre	Hyacinthaceae	LC					x	2	
Ornithogalum strictum	Hyacinthaceae	LC					х	2	
Ornithoglossum undulatum	Colchicaceae	LC		х	х			2	
Ornithoglossum vulgare	Colchicaceae	LC		х				2	
Osteospermum aghillana	Asteraceae	LC		х					
Osteospermum incanum	Asteraceae	LC					х		
Osteospermum rigidum	Asteraceae	LC					х		
Osteospermum scariosum	Asteraceae	LC		х		х	х		
Osteospermum sinuatum	Asteraceae	LC LC		х	х	x			
Osteospermum sinuatum var lineare Osteospermum sp.	Asteraceae Asteraceae	-			x	х	х		
Osteospermum spinescens	Asteraceae	LC			^		х		
Othonna auriculifolia	Asteraceae	LC		x		х	^		
Crassothonna cylindrica	Asteraceae	LC		x		~			
Crassothonna rechingeri	Asteraceae	LC		x					
Crassothonna sedifolia	Asteraceae	LC		х					
Oxalis capillacea	Oxalidaceae	LC			х			2	
Oxalis heterophylla	Oxalidaceae	LC					х	2	
Oxalis hirsuta	Oxalidaceae	DD	End				х	2	
Oxalis lineolata	Oxalidaceae	EN			х			2	
Oxalis marlothii	Oxalidaceae	EN	End				x	2	
Oxalis melanosticta	Oxalidaceae	LC	F 1	х	х		х	2	
Oxalis neglecta (unresolved name)	Oxalidaceae	-	End			.,	x	2	
Oxalis obtusa Oxalis odorata	Oxalidaceae Oxalidaceae	LC LC	End	х		х	x x	2 2	
Oxalis palmifrons	Oxalidaceae	LC	Enu	х			x	2	
Oxalis pardalis	Oxalidaceae	DD		^	x		^	2	
Oxalis per-caprae var. pes-caprae	Oxalidaceae	LC		х	~		х	2	
Oxalis pocockiae	Oxalidaceae	LC					x	2	
Oxalis purpurea	Oxalidaceae	LC					х	2	
Oxalis sp. aff. strigosa	Oxalidaceae	-	End				х	2	
Oxalis sp. no. 1	Oxalidaceae	-					х	2	
Parapholis incurva	Poaceae	NE			х				
Pauridia alticola	Hypoxidaceae	NT					х		
Pauridia capensis	Hypoxidaceae	LC		х			х		
Pauridia sp.	Hypoxidaceae			х					
Pauridia ovata	Hypoxidaceae	LC			х				
Pauridia serrata Pectinaria articulata	Hypoxidaceae	LC RARE	End	v			X	2	4
Pectinaria longipes subsp. longipes	Apocynaceae Apocynaceae	LC	End	х			x x	2	4
Peersia macradenia	Aizoaceae	LC	LIIU		x		^	2	4
Pelargonium abrotanifolium	Geraniaceae	LC		х	x		х	1	
Pelargonium carnosum subsp									
carnosum	Geraniaceae	LC		х	х			1	
Pelargonium crithmifolium	Geraniaceae	LC		х	х		х	1	
Pelargonium githagineum	Geraniaceae	LC	End				х	1	
Pelargonium grandicalcaratum	Geraniaceae	LC		х				1	
Pelargonium hystrix	Geraniaceae	LC			х			1	
Pelargonium karooicum	Geraniaceae	LC		х				1	
Pelargonium longiflorum	Geraniaceae	NE		х					
Pelargonium magenteum	Geraniaceae	LC		x	х		х	1	
Pelargonium minimum	Geraniaceae	LC		х				1	
Pelargonium punctatum Pelargonium sp	Geraniaceae Geraniaceae	LC -			v		х	1 1	
Pelargonium sp. Pelargonium torulosum	Geraniaceae	RARE			х		х	1	
Pellaea rufa	Pteridaceae	LC					x	-	
Pentameris airoides subsp. airoides	Poaceae	LC		х	х		x		
Pentameris sp.	Poaceae	-		x	-				
·									

Pentameris triseta	Poaceae	LC					v				
Pentzia incana	Asteraceae	LC		х		x	x x				
Pentzia sphaerocephala	Asteraceae	LC				x					
Pentzia spinescens	Asteraceae	LC				х	х				
Pharnaceum aurantium	Molluginaceae	LC		х		х	х				
Pharnaceum incanum Phragmites australis subsp. altissimus	Molluginaceae Poaceae	LC LC		x			x x				
Phyllopodium anomalum	Scrophulariaceae	LC		x	х		x	2			
Piaranthus geminatus subsp.	berophulunuccuc	20			~			-			
geminatus	Apocynaceae	LC			х			2	4		
Piaranthus parvulus	Apocynaceae	LC						2	4		
Plantago cafra	Plantaginaceae	LC		х	х		х				
Poa bulbosa Polhillia involucrata	Poaceae Fabaceae	LC EN	End		х		x x	2			
Polycarena aurea	Scrophulariaceae	LC	Near End	×		x	x	2			
Polycarena sp.	Scrophulariaceae	-		λ	х	Λ	~				
Polygala cf. ephedroides	Polygalaceae	-					х				
Polygala scabra	Polygalaceae	LC		х		х					
Polypogon monspeliensis	Poaceae	*					х				
Pseudognaphalium luteo-album subsp. luteo-album	Astorosoo	10									
Pseudoschoenus inanis	Asteraceae Cyperaceae	LC LC					x x				
Pteronia aspalatha	Asteraceae	LC		х			~				
Pteronia ciliata	Asteraceae	LC		х							
Pteronia divaricata	Asteraceae	LC					х				
Pteronia empetrifolia	Asteraceae	LC		х	х						
Pteronia glabrata	Asteraceae	LC				х					
Pteronia glauca	Asteraceae	LC		x							
Pteronia glomerata Pteronia incana	Asteraceae Asteraceae	LC LC		x x	x x	х	x x				
Pteronia membranacea	Asteraceae	LC		^	x		^				
Pteronia oblanceolata	Asteraceae	LC		х	x						
Pteronia pallens	Asteraceae	LC		х	х	х	х				
Pteronia quinqueflora	Asteraceae	DD					х				
Pteronia sordida	Asteraceae	LC		х							
Pterygodium catholicum	Orchidaceae	LC		х						11	
Pterygodium deflexum Pterygodium hallii	Orchidaceae Orchidaceae	LC LC		х	x		x x			 	
Pterygodium schelpei	Orchidaceae	LC		^	x		x				
Pterygodium volucris	Orchidaceae	LC			x					П	
Quaqua arenicola	Apocynaceae	LC	End				х	2	4		
Quaqua parviflora subsp. gracilis	Apocynaceae	LC	End		х			2	4		
Ranunculus aquatilis	Ranunculaceae	-					х				
Ranunculus multifidus Restio distractus	Ranunculaceae Restionaceae	LC					x				
Restio laniger	Restionaceae	LC LC					x x				
Rhynchopsidium sessiliflorum	Asteraceae	LC		х	x		~				
Roepera pygmaea	Zygophyllaceae	LC		х			х				
Romulea alba	Iridaceae	-					х	2	4		
Romulea albiflora	Iridaceae	CR	End				x	2	4		Crit end
Romulea atrandra var. atrandra	Iridaceae	LC		x	х		х	2	4		
Romulea austinii Romulea diversiformis	Iridaceae Iridaceae	LC LC	End	х	x		x	2 2	4 4		
Romulea hallii	Iridaceae	VU	End		^		x	2	4		
Romulea hantamensis	Iridaceae	LC	End				x	2	4		
Romulea komsbergensis	Iridaceae	NT	End				x	2	4		
Romulea luteoflora	Iridaceae	LC					х	2	4		
Romulea membranacea	Iridaceae	VU	Near End				x	2	4		
Romulea monadelpha	Iridaceae	LC	Near End				х	2	4		
Romulea multifida Romulea subfistulosa	Iridaceae Iridaceae	VU NT	End End				X X	2 2	4 4		
Romulea syringodeoflora	Iridaceae	NT	End		x		x	2	4		
Romulea tetragona var. tetragona	Iridaceae	LC	Near End	х	~		x	2	4		
Romulea tortuosa	Iridaceae	LC			х		x	2	4		
Romulea unifolia	Iridaceae	NT	End				x	2	4		
Rosenia glandulosa	Asteraceae	LC	End	х			х				
Rosenia oppositifolia	Asteraceae	LC		x		х	х				
Rosenia spinescens Rumex cordatus	Asteraceae	LC LC		х			x				
Rumex coraatus Ruschia acocksii	Polygonaceae Aizoaceae	LC	End				x x	2	4		
		20					~	-			

Ruschia altigena	A iza20220	LC					v	2	4	
Ruschia cf. crassa	Aizoaceae Aizoaceae	-		x			х	2	4	
Ruschia cf. unca	Aizoaceae	-		x				2	4	
Ruschia campestris	Aizoaceae	LC	End				х	2	4	
Ruschia centrocapsula	Aizoaceae	LC		х			х	2	4	
Ruschia ceresiana Ruschia cradockensis	Aizoaceae Aizoaceae	RARE LC			х	x		2 2	4 4	
Ruschia divaricata	Aizoaceae	LC		x		x	х	2	4	
Ruschia hamata	Aizoaceae	LC		λ			x	2	4	
Ruschia intricata	Aizoaceae	LC		х		х		2	4	
Ruschia putterillii	Aizoaceae	LC					х	2	4	
Ruschia sp.	Aizoaceae	-		х	х			2	4	
Ruschia spinosa	Aizoaceae	LC		х		.,	х	2	4	
Salsola aphylla Salsola kali	Amaranthaceae Amaranthaceae	LC *		x		х	х			
Salsola tuberculata	Amaranthaceae	LC		x		х	~			
Salvia disermas	Lamiaceae	LC		х	х					
Salvia verbenaca	Lamiaceae	LC		х	х					
Schinus molle	Anacardiaceae	*		х						
Schismus barbatus	Poaceae	LC			х		х			
Schismus scaberrimus Schismus schismoides	Poaceae Poaceae	LC LC		v		v	х			
Scleranthus annuus	Caryophyllaceae	*		x x		х	х			
Searsia burchellii	Ebenaceae	LC		x		х				
Searsia lancea	Ebenaceae	LC		х			х			
Searsia longispina	Anacardiaceae	*								
Searsia undulata	Ebenaceae	-		х						
Secale strictum subsp. africanum	Poaceae	CR LC	End				x	1	4	crit end
Selago albida Selago centralis	Scrophulariaceae Scrophulariaceae	LC			x x					
Selago florifera	Scrophulariaceae	LC	End		^		х			
Selago gloiodes	Scrophulariaceae	LC			х					
Selago pinguicula	Scrophulariaceae	LC			х		х			
Selago polygala	Scrophulariaceae	LC		х	х		х			
Selago rigida	Scrophulariaceae	LC	End		x					
Selago sp. Selago spectabilis	Scrophulariaceae Scrophulariaceae	- LC	End	х	х		x			
Selago subspinosa	Scrophulariaceae	LC	End	x	х		x			
Senecio arenarius	Asteraceae	LC	2.1.0	A	~	х	~			
Senecio abbreviatus	Asteraceae	LC			х					
Senecio burchellii	Asteraceae	LC					х			
Senecio cardaminifolius	Asteraceae	LC		х		х				
Senecio cinerascens Senecio erosus	Asteraceae Asteraceae	LC LC		х		v	х			
Senecio erysimoides	Asteraceae	DD			x	х				
Senecio hastatus	Asteraceae	LC			~		х			
Septulina glauca	Loranthaceae	LC		х			х			
Silene cretica	Caryophyllaceae	*		х			х			
Sisymbrium orientale	Brassicaceae	*			х					
Solanum tomentosum	Solanaceae Asteraceae	LC *					X			
Sonchus asper subsp. asper Spiloxene sp. nov	Hypoxidaceae	-	End	x			x x			
Stachys aurea	Lamiaceae	LC	Near End	λ			x			
Stachys lamarckii	Lamiaceae	LC		х			х			
Stachys linearis	Lamiaceae	LC					х			
Stachys rugosa	Lamiaceae	LC		х	х	х	х			
Stapelia surrecta	Apocynaceae	LC LC	Near End				х	2	4	
Steirodiscus capillaceus Stellaria media	Asteraceae Caryophyllaceae	*			х		x			
Stilpnogyne bellidioides	Asteraceae	LC					x			
Stipagrostis namaquensis	Poaceae	LC		х			х			
Stoeberia utilis	Aizoaceae	LC		х	х			2	4	
Stomatium resedolens	Aizoaceae	LC	End				х	2	4	
Stomatium villetii	Aizoaceae	LC	End Noor Frid	х			x	2	4	
Strumaria discifera subsp. discifera Strumaria karooica	Amaryllidaceae Amaryllidaceae	LC RARE	Near End End				x X	2 2	4 4	
Strumaria picta	Amaryllidaceae	LC	End				x	2	4	
Syncarpha staehelina	Asteraceae	LC			х		-			
Tenaxia dura	Poaceae	LC	Near End				х			
Tenaxia stricta	Poaceae	LC		х			х			

Tetraena retrofracta	Zygophyllaceae	LC				х			
Tetragonia echinata	Zygophyllaceae	LC		х					
Tetragonia fruticosa	Aizoaceae	LC		х		х		2	4
Tetragonia glauca	Aizoaceae	LC			х			2	4
Tetragonia microptera	Aizoaceae	LC				х		2	4
Tetragonia spicata	Aizoaceae	LC					х	2	4
Themeda triandra	Poaceae	LC					х		
Thesium dissitiflorum	Santalaceae	LC		х					
Thesium imbricatum	Santalaceae	LC					х		
Trachyandra flexifolia	Asphodelaceae	LC		х	х			2	
Trachyandra jacquiniana	Asphodelaceae	LC			х			2	
Trachyandra thyrsoidea	Asphodelaceae	LC					х	2	
Trianthema parvifolia	Aizoaceae	LC		х					
Tribolium hispidum	Poaceae	LC				х			
Tribolium purpureum	Poaceae	LC					х		
Tribolium utriculosum	Poaceae	LC		х	х				
Trichodesma africanum	Boraginaceae	LC			х				
Trichodiadema setuliferum	Aizoaceae	LC					х	2	4
Trichogyne cf. polynemoides	Asteraceae	-		х					
Trigonocapnos lichtensteinii	Fumariaceae	LC		х	х				
Tritonia cf. karooica	Iridaceae	-		х				2	4
Troglophyton acocksianum	Asteraceae	LC	Near End				х	2	
Troglophyton capillaceum subsp.									
capillaceum	Asteraceae	LC					х		
Tromotriche thudichumii	Apocynaceae	LC	End				х	2	4
Tylecodon paniculatus	Crassulaceae	LC		х			х	2	
Tylecodon reticulatus	Crassulaceae	LC		х				2	
Tylecodon ventricosus	Crassulaceae	LC					х	2	
Tylecodon wallichii	Crassulaceae	LC		х		х		2	
Ursinia anthemoides	Asteraceae	LC		х	х				
Ursinia anthemoides subsp. versicolor	Asteraceae	LC			х				
Ursinia calenduliflora	Asteraceae	LC		х		х			
Ursinia chrysanthemoides	Asteraceae	LC		х					
Ursinia nana subsp. nana	Asteraceae	LC		х	х	х			
Ursinia pilifera	Asteraceae	LC		х	х	х			
Ursinia sp. nov. "roggeveldensis"	Asteraceae	-	End				х		
Urtica lobulata	Urticaceae	LC					х		
Vachellia karroo	Fabaceae	LC		х			х		
Vellereophyton dealbatum	Asteraceae	LC					х		
Veronica anagallis-aquatica	Plantaginaceae	LC					х		
Viscum capense	Santalaceae	LC		х					
Viscum hoolei	Santalaceae	LC					х		
Vulpia bromoides	Poaceae	NE			х				
Vulpia muralis	Poaceae	NE			х				
Vulpia myuros	Poaceae	*					х		
Wahlenbergia annularis	Campanulaceae	LC		х					
Wahlenbergia nodosa	Campanulaceae	LC		х			х		
Wiborgia sericea	Fabaceae	LC		х	х		х		
Xenoscapa fistulosa	Iridaceae	LC		х	х		х		
Zaluzianskya acutiloba	Scrophulariaceae	LC	End				х		
Zaluzianskya bella	Scrophulariaceae	LC			х		х		
Zaluzianskya capensis	Scrophulariaceae	LC	F 1				х		
Zaluzianskya chasmanthiflora	Scrophulariaceae	?	End				х		
Zaluzianskya cohabitans	Scrophulariaceae	LC	End	х			х		
Zaluzianskya inflata Zaluzianskya marlathii	Scrophulariaceae	RARE	End	х			X		
Zaluzianskya marlothii Zaluzianskya minima	Scrophulariaceae	DD	End	•			X		
Zaluzianskya minima Zaluzianskya minahilis	Scrophulariaceae	LC	End	х			х		
Zaluzianskya mirabilis Zaluzianskya nomosioidos	Scrophulariaceae	RARE	End	х	x		• •		
Zaluzianskya nemesioides Zaluzianskya podupsylaris	Scrophulariaceae	?	End	•			x		
Zaluzianskya peduncularis	Scrophulariaceae	LC		х			х		
Zaluzianskya pumila Zaluzianskya sutharlandica	Scrophulariaceae	LC	End		х				
Zaluzianskya sutherlandica Zantodoschia gothionica	Scrophulariaceae	DD LC	enu				X		
Zantedeschia aethiopica	Araceae	LU					х		

APPENDIX B

ANIMAL SPECIES LISTS ACCORDING TO THE 3220 DEGREE GRID (ADU DATABASE)

Mammals

Scientific name	English common name	Habitat notes	Likelihood of occurrence	IUCN category*	NCNCA*	WCNECO
ORDER: Afrosoricida (Golden moles	5)					
FAMILY: Chrysochloridae						
Amblysomus corriae	Fynbos Golden Mole	Restricted to forest, fynbos and renosterveld.	Low	NT	PS	
ORDER: Macroscelidea (Elephant sh	nrews)					
FAMILY: Macroscelididae						
Elephantulus edwardii	Cape rock Elephant-Shrew	Succulent and Nama-Karoo; rocky slopes, small rocky outcrops, and hard sandy ground.	High	LC	PS	
Elephantulus rupestris	Western Rock Elephant Shrew	Confined to rocky habitats with sufficient places for refuge.	High	LC	PS	
Macroscelides proboscideus	Round-eared Elephant-Shrew	Succulent and Nama-Karoo and Kalahari; preference for bush cover and sparse grass cover; boulders or bush cover is essential.	High	LC	PS	
ORDER: Tubulidentata						
FAMILY: Orycteropodidae						
Orycteropus afer	Aardvark	Wide habitat tolerance; open woodland, scrub and grassland; especially sandy habitats.	Confirmed	LC		PWA
ORDER: Hyracoidea (Hyraxes)						
FAMILY: Procaviidae						

Annologies monticularisRiverine RabbitConfined to riparian bush on the narrow alluvial frage open ardic conditions in Nama-Karoo and Succulent Karoo, platable bush and grass.LowCRSPSEWAepus copensisCape HareKaroo, platable bush and grass.HighLCPSPSepus saxatilisScrub HareSavana woodland, scrub and grassland; common in agriculturally developed areas.HighLCPSPSepus saxatilisScrub HareConfined to rocky habitats.HighLCPSPSPSRDER: Rodentis (Rodents)Sandy solls to more compact solls such as schists and stony solls. Common on granitic sands and alluvium.HighLCPS	Procavia capensis	Rock Hyrax	Rocky habitats; especially granite formations; also dolerite intrusions.	Confirmed	LC	PS	
Annologies monticularisRiverine RabbitConfined to riparian bush on the narrow alluvial frage open ardic conditions in Nama-Karoo and Succulent Karoo, platable bush and grass.LowCRSPSEWAepus copensisCape HareKaroo, platable bush and grass.HighLCPSPSepus saxatilisScrub HareSavana woodland, scrub and grassland; common in agriculturally developed areas.HighLCPSPSepus saxatilisScrub HareConfined to rocky habitats.HighLCPSPSPSRDER: Rodentis (Rodents)Sandy solls to more compact solls such as schists and stony solls. Common on granitic sands and alluvium.HighLCPS	ORDER: Lagomorpha (Hares and ra	abbits)					
unologues monticularisRiverine Rabbitof seasonally dry water courses in Nama-Karoo and SucculentLowCRSNEVAopper and conditions in Nama-Karoo and SucculentHighLCPSPSepus copensisSarvan a woodland, scrub and grass.HighLCPSPSepus soxotilisScrub HareSarvan a woodland, scrub and grass.HighLCPSPSepus soxotilisScrub HareSarvan a woodland, scrub and grass.HighLCPSPSrenologues rupestrisSmith's Red Rock rabbitConfined to rocky habitats.HighLCPSPSRDEE: Rodentia (Rodents)Sardy solis to more compact solis such as schists and and even vertical faxes; sometimes arboreal; and even vertical faxes; sometimes arboreal; and even vertical faxes; sometimes arboreal; energing and even vertical faxes; sometimes arboreal; and even vertical faxes; sometimes arboreal; and even vertical faxes; sometimes arboreal; energing and even vertical faxes; sometimes arboreal; and even vertical faxes; sometimes arboreal; and even vertical faxes; sometimes arboreal; arbor babitats, but preference for rocky outcrops and highLCPSPSAMULY: HystricidaeSacciated with rocky areas on mountain slops; fairly tighLowLCPSPSAnd LY: HystricidaeSacciated with rocky areas on mountain slops; fairly tighLowLCPSPSAnticatamys grantiGape Spiny MouseRestricted to the Karoo; associated with rocky terns and tighLCPSPSAlteadamys nomaquensisNama-Karoo and Succu	FAMILY: Leporidae						
genus copensisCape HareKaroo; palatable bush and grass.uSavana woodland, scrub and grassland; common in agriculturally developed areas.HighLCPSepus saxatilisSmith's Red Rock rabbitConfined to rocky habitats.HighLCPSRDEER: Rodentia (Rodents)Smith's Red Rock rabbitConfined to rocky habitats.HighLCPSRDEER: Rodentia (Rodents)Sandy soils to more compact soils such as schists and stony soils. Common on granitic sands and alluvium.HighLCPSAMILY: BathyergidaeNot common on granitic sands and alluvium.HighLCPSAMILY: GliridaeNot common on granitic sands and alluvium.MTPSAMILY: HystridaeOccurring in most habitat types in South Africa; generally absent from forest.ConfirmedLCPSAMILY: HystridaeCape Spiny MouseAssociated with rocky areas on mountain slopes; fairly life alturates; syncheticed to the Karoo; associated with rocky terrain. All habitats, proference for rocky outcrops and highHighLCPSAMILY: MystridaeCape Spiny MouseRestricted to the Karoo; associated with rocky terrain. All habitats, proference for rocky outcrops and builder-strewn hilisidesHighLCPSAMILY: HystridaeCape Spiny MouseNama, Karoo and Succulent Karoo; preference for rocky outcrops and builder-strewn hilisidesHighLCPSAMILY: HystridaeCape Spiny MouseNama, Karoo and Succulent Karoo; preference for rocky outcrops and builder-strewn hilisideHighLCPS<	Bunolagus monticularis		of seasonally dry water courses in the central Karoo. Open arid conditions in Nama-Karoo and Succulent				EWA
epus soxatilisScrub Hareagriculturally developed areas.righLCrisronologus rupestrisSmith's Red Rock rabbitConfined to rocky habitats.HighLCPSRDEER: Rodentia (Rodents)AMILY: BathyergidaeAMILY: GathyergidaeAMILY: GiridaeAMILY: GiridaeCape PorcupineCape PorcupineCape PorcupineCape Spiny MouseAnd sociated with rocky areas on mountain slopes; fairly like altridues; Fundos endencisAMILY: MuridaeCare Spiny MouseAmiles randing and Rock MouseMicaelamys namaquensisItaelamys namaquensisNamaqua Rock MouseItaelamys namaquensisHairy-footed GerbilNortural and stress rifters of south Africa)Low to absentLicaelamys namaquensisNamaqua Rock MouseBush viei ratMothy stress and rivers or fringes as sociated with rocky areas on mountain slopes; fairly licaelamys namaquensisNamaqua Rock MouseBush viei ratMothy stress and rivers or fringes sociated with rocky areas on mountain slopes; fairly licaelamys namaquensisNamaqua Rock MouseBush viei ratMama-Karco and Succulent Karco; preference for soddy 	Lepus capensis	Cape Hare					
Initial site index region Commend of dexy matrices. Commend of dexy matrices. RRDER: Rodentia (Rodents) AMILY: Bathyergidae ryptomys hottentotus African Mole-rat Sandy soils to more compact soils such as schists and story soils. Common on granitic sands and alluvium. High LC PS AMILY: Bathyergidae Nocturnal and terrestrial; can move rapidly on rocks and even vertical faxes; sometimes aboreal; irraphiurus ocularis High NT PS AMILY: Hystricidae Occurring in most habitat types in South Africa; generally absent from forest. Confirmed LC PS AMILY: Muridae Occurring in most habitat types in South Africa; generally absent from forest. Confirmed LC PS AMILY: Muridae Associated with rocky areas on mountain slopes; fairly high altitude; Fynbos endemics Low LC PS Iticaelamys granti Grant's Rock Mouse Restricted to the Karoo; associated with rocky terrain. All habitats, but preference for rocky outrops and builder-sterven hillisdes High LC PS Iterabiliscus paeba Hairy-footed Gerbil soil or sandy alluvium; grass, scruto or open wool ropen wool rop	Lepus saxatilis	Scrub Hare		High	LC	PS	
AMILY: Bathyergidae Sandy soils to more compact soils such as schists and runner spidly on rocks and even vertical faxes; sometimes arboreal; and sole arboreal; and even vertical faxes; sometimes arboreal; and sole arboreal; and even vertical faxes; sometimes arboreal; and even vertical faxes; sometimes arboreal; and tere vertical faxes; sometimes arboreal; and tere vertical faxes; sometimes arboreal; and the sometimes arboreal; and the sole arboreal; and the sore preference for deel arboreal; and the sol	Pronolagus rupestris	Smith's Red Rock rabbit	Confined to rocky habitats.	High	LC	PS	
And the properties of the propertis of the properties of the properi	ORDER: Rodentia (Rodents)						
Inpy tormys hottentotusAfrican Mole-ratstony soils. Common on granitic sands and alluvium.HighLLPSAMILY: GliridaeNatural and terrestrial; can move rapidly on rocks and even vertical faxes; sometimes arboreal; and even vertical faxes; sometimes arboreal; comptinurus ocularisHighNTPSAMILY: HystricidaeSpectacled DormouseAssociated with sandstones of Cape Fold Mountains.ConfirmedLCPSAMILY: MuridaeSepe PorcupineGene PorcupineSepe Spiny MouseAssociated with rocky areas on mountain slopes; fairly high altitudes; Fynbos endemicsLowLCPSAGalary s ausa and alluvium; grass, scrub or open woodland. Inicaelamys namaquensisAmaqua Rock MouseRestricted to the Karoo; associated with rocky uterops and HighHighLCPSAttras and fivers or finges of swamps. troma-Karoo and Succulent Karoo; preference for sandy Mostly grasslad; abundant in damp soils of viels; alon Mostly grasslad; abundant in damp soils of viels; alon Mostly grasslad; abundant in damp soils of viels; alon Mostly grasslad; abundant in damp soils. Mam-Karoo and Succulent Karoo; preference for deep Mam-Karoo and	FAMILY: Bathyergidae						
Nocturnal and terrestrial; can move rapidly on rocks and event evitical faxes; sometimes arboreal; and event evitical faxes; sometimes arboreal; and event evitical faxes; sometimes arboreal; highHighNTPSAMILY: HystricidaeCocurring in most habitat types in South Africa; generally absent from forest.ConfirmedLCPSAMILY: MuridaeSosociated with rocky areas on mountain slopes; fairly high altitudes; Fynbos endemicsLowLCPScomys subspinosusCape Spiny MouseAssociated with rocky areas on mountain slopes; fairly high altitudes; Fynbos endemicsHighLCPSdicaelamys grantiGrant's Rock MouseRestricted to the Karoo; associated with rocky terrain. All habitats, but preference for rocky outcrops and Mostly grassland; albundar, stores on and alluvium; grass, scrub or open woodland. Mostly grassland; albundar in damp soils of viels, alongHighLCPSthomys unisulcatusViei RatStreams and rivers or fringes of swamps. streams and rivers or fringes of swamps. Moard albuoider, sterem for genere for deep and albunder. Mostly grassland; albundar in damp soils of viels, along mana-Karoo and Succulent Karoo; preference for deep Mostly grassland; abundar in damp soils of viels, along Mostly grassland;	Cryptomys hottentotus	African Mole-rat		High	LC	PS	
and even vertical faxes; sometimes arboreal; High NT PS AMILY: Hystricidae Associated with sandstones of Cape Fold Mountains. MILY: Hystricidae AVILY: Hystricidae Confirmed LC PS AMILY: Hystricidae Confirmed LC PS AMILY: Muridae Spectacled Nouse Associated with rocky areas on mountain slopes; fairly high altitudes; Fynbos endemics Low LC PS AMILY: Muridae Cape Spiny Mouse Associated with rocky areas on mountain slopes; fairly high altitudes; Fynbos endemics High LC PS Aticaelamys granti Grant's Rock Mouse Restricted to the Karoo; associated with rocky terrain. All habitats, but preference for rocky outcrops and boulder-strewn hillsides High LC PS Aticaelamys namaquensis Namaqua Rock Mouse Nama-Karoo and Succulent Karoo; preference for sandy Mostly grassland; abundant in damp solis of vleis, along High LC PS Atomys unisulcatus Uei Rat Streams and rivers or fringes of swamps. Shrub and fynbos; associated with nocky outcrops; Nama-Karoo and Succulent Karoo; preference for deep Nama-Karoo and Succulent Karoo; preference for deep	FAMILY: Gliridae						
Aystrix africaeaustralisCape PorcupineOccurring in most habitat types in South Africa; generally absent from forest.ConfirmedLCPSAMILY: MuridaeAssociated with rocky areas on mountain slopes; fairly high altitudes; Fynbos endemicsLowLCPS <i>comys subspinosus</i> Cape Spiny MouseAssociated with rocky areas on mountain slopes; fairly high altitudes; Fynbos endemicsLowLCPS <i>licaelamys granti</i> Grant's Rock MouseAestricted to the Karoo; associated with rocky terrain. All habitats, but preference for rocky outcrops and boulder-strewn hillsidesHighLCPS <i>licaelamys namaquensis</i> Namaqua Rock Mouseboulder-strewn hillsides Nama-Karoo and Succulent Karoo; preference for sandy boulder-strewn hillsidesHighLCPS <i>tomys irroratus</i> Vlei Ratstreams and rivers or fringes of swamps. Shrub and fynbos; associated with rocky outcrops; generally avoid damp places; select medium soils. Nama-Karoo and Succulent Karoo; preference for deep generally avoid damp places; select medium soils. Nama-Karoo and Succulent Karoo; preference for deep arotomys brantsiiMediumLCPSAtomys unisulcatusBush vlei rat Brants's Whistling RatShrub and fynbos; associated with rocky outcrops; generally avoid damp places; preference for deep andy soil; annual rainfall < 300 mm.	Graphiurus ocularis	Spectacled Dormouse	and even vertical faxes; sometimes arboreal;	High	NT	PS	
Aystrix africaeaustralisCape PorcupineOccurring in most habitat types in South Africa; generally absent from forest.ConfirmedLCPSAMILY: MuridaeAssociated with rocky areas on mountain slopes; fairly high altitudes; Fynbos endemicsLowLCPS <i>comys subspinosus</i> Cape Spiny MouseAssociated with rocky areas on mountain slopes; fairly high altitudes; Fynbos endemicsLowLCPS <i>licaelamys granti</i> Grant's Rock MouseAestricted to the Karoo; associated with rocky terrain. All habitats, but preference for rocky outcrops and boulder-strewn hillsidesHighLCPS <i>licaelamys namaquensis</i> Namaqua Rock Mouseboulder-strewn hillsides Nama-Karoo and Succulent Karoo; preference for sandy boulder-strewn hillsidesHighLCPS <i>tomys irroratus</i> Vlei Ratstreams and rivers or fringes of swamps. Shrub and fynbos; associated with rocky outcrops; generally avoid damp places; select medium soils. Nama-Karoo and Succulent Karoo; preference for deep generally avoid damp places; select medium soils. Nama-Karoo and Succulent Karoo; preference for deep arotomys brantsiiMediumLCPSAtomys unisulcatusBush vlei rat Brants's Whistling RatShrub and fynbos; associated with rocky outcrops; generally avoid damp places; preference for deep andy soil; annual rainfall < 300 mm.							
Associated with rocky areas on mountain slopes; fairly high altitudes; Fynbos endemicsLowLCPSAccount of the stand Account of th	Hystrix africaeaustralis	Cape Porcupine		Confirmed	LC	PS	
comys subspinosusCape Spiny Mousehigh altitudes; Fynbos endemicsLowLCPSAlicaelamys grantiGrant's Rock MouseRestricted to the Karoo; associated with rocky terrain. All habitats, but preference for rocky outcrops and boulder-strewn hillsidesHighLCLCAlicaelamys namaquensisNamaqua Rock Mouseboulder-strewn hillsides Nama-Karoo and Succulent Karoo; preference for sandy Mostly grassland; abundant in damp soils of vleis, along Now to absentHighLCPSOtomys irroratusVlei Ratstreams and rivers or fringes of swamps. Shrub and fynbos; associated with rocky outcrops; Mama-Karoo and Succulent Karoo; preference for deep Mostly grassland; abundant in damp soils. Nama-Karoo and Succulent Karoo; preference for deep arotomys brantsiiLCPSPotomys unisulcatusBush vlei rat Brants's Whistling RatSandy soil; annual rainfall < 300 mm.	FAMILY: Muridae						
All habitats, but preference for rocky outcrops and High LC All habitats, but preference for soulder-strewn hillsides High LC Namaqua Rock Mouse Nama-Karoo and Succulent Karoo; preference for sandy High LC Nama-Karoo and Succulent Karoo; preference for sandy High LC PS Nostly grassland; abundant in damp soils of vleis, along Low to absent LC PS Dtomys irroratus Vlei Rat streams and rivers or fringes of swamps. Low to absent LC PS Dtomys unisulcatus Bush vlei rat generally avoid damp places; select medium soils. Medium LC PS narotomys brantsii Brants's Whistling Rat sandy soil; annual rainfall < 300 mm.	Acomys subspinosus	Cape Spiny Mouse		Low	LC	PS	
Alicaelamys namaquensisNamaqua Rock Mouseboulder-strewn hillsidesHighLCSerbilliscus paebaHairy-footed Gerbilsoil or sandy alluvium; grass, scrub or open woodland. Mostly grassland; abundant in damp soils of vleis, along Shrub and fynbos; associated with rocky outcrops; Shrub and fynbos; associated with rocky outcrops; Nama-Karoo and Succulent Karoo; preference for deep About to absentHighLCPSDowns unisulcatusBush vlei rat Brants's Whistling Ratgenerally avoid damp places; select medium soils. Nama-Karoo and Succulent Karoo; preference for deep HighHighLCPSHighLC	Micaelamys granti	Grant's Rock Mouse	Restricted to the Karoo; associated with rocky terrain.	High	LC		
Nama-Karoo and Succulent Karoo; preference for sandy soil or sandy alluvium; grass, scrub or open woodland. Mostly grassland; abundant in damp soils of vleis, along streams and rivers or fringes of swamps.HighLCPSNow to absentLCPSNow to absentLCPSNome-Karoo and Succulent Karoo; preference for sandy streams and rivers or fringes of swamps.Low to absentLCPSNow to absentLCPSNome-Karoo and Succulent Karoo; preference for deep Nama-Karoo and Succulent Karoo; preference for deep Nama-Karoo and Succulent Karoo; preference for deep arotomys brantsiiHighLCPSHabdomys pumilioFour-striped Grass mouseWide variety of habitats; preferably grassland.HighLCPS	Micaelamys namaquensis	Namagua Rock Mouse		High	LC		
Detomys irroratusVlei Ratstreams and rivers or fringes of swamps.Low to absentLCPSDetomys unisulcatusBush vlei ratgenerally avoid damp places; select medium soils. Nama-Karoo and Succulent Karoo; preference for deep sandy soil; annual rainfall < 300 mm.MediumLCPSHighLCPSHabdomys pumilioFour-striped Grass mouseWide variety of habitats; preferably grassland.HighLCPS	Gerbilliscus paeba	Hairy-footed Gerbil	soil or sandy alluvium; grass, scrub or open woodland.	High	LC	PS	
Detomys unisulcatusBush vlei ratgenerally avoid damp places; select medium soils. Nama-Karoo and Succulent Karoo; preference for deep sandy soil; annual rainfall < 300 mm.HighLCPShabdomys pumilioFour-striped Grass mouseWide variety of habitats; preferably grassland.HighLCPS	Otomys irroratus	Vlei Rat	streams and rivers or fringes of swamps.	Low to absent	LC	PS	
arotomys brantsiiBrants's Whistling Ratsandy soil; annual rainfall < 300 mm.HighLCPShabdomys pumilioFour-striped Grass mouseWide variety of habitats; preferably grassland.HighLCPS	Otomys unisulcatus	Bush vlei rat	generally avoid damp places; select medium soils.	Medium	LC	PS	
indudoniys punnio rour-scriped Grass mouse while variety of nabitats, preferably grassiand.	Parotomys brantsii	Brants's Whistling Rat		High	LC	PS	
AMILY: Nesomvidae	Rhabdomys pumilio	Four-striped Grass mouse	Wide variety of habitats; preferably grassland.	High	LC	PS	
	FAMILY: Nesomyidae						

Dendromus melanotis Grey Climbing Mouse Arida areas; associated with rocky outcrops or koppies, especially with rocky overhangs, crannies or cracks. High Petromyscus collinus Pygmy Rock Mouse especially with rocky overhangs, crannies or cracks. Low Saccostomus campestris Pouched Mouse Wide range of habitats Low Steatomys krebsii Kreb's Fat Mouse Sandy substrate or alluvium; arid regions. Low ORDER: Primates	LC LC LC LC LC LC LC	PS PS	
Petromyscus collinusPygmy Rock Mouseespecially with rocky overhangs, crannies or cracks.HighSaccostomus campestrisPouched MouseWide range of habitatsLowSteatomys krebsiiKreb's Fat MouseSandy substrate or alluvium; arid regions.LowORDER: Primates			
Sutcisional Statistics Podulied Nodel Wide haige of Naturals Steatomys krebsil Kreb's Fat Mouse Sandy substrate or alluvium; arid regions. Low ORDER: Primates E E E FAMILY: Cercopithecidae Most abundant in savanna and associated with riverine habitat. Low to absent Chlorocebus pygerythrus Vervet Monkey Most abundant in savanna and associated with riverine habitat. Low to absent Papio hamadryas ursinus Chacma Baboon Fynbos, Savanna and Karoo Biomes. Confirmed ORDER: Eulipotyphia (Shrews) E E E FAMILY: Soricidae Image of the abitat regions; dense ground level vegetation and leaf litter. High Myosorex varius Forest Shrew grassland. Low ORDER: Carnivora (Carnivores) E E E FAMILY: Canidae Image of the abitat range; Savanna, Nama-Karoo and Confirmed Canis mesomelas Black-backed Jackal Succulent Karoo Biomes. Confirmed Vulpes chama Cape Fox Arid to regions; often in open scrub in Medium High			
ORDER: Primates Most abundant in savanna and associated with riverine habitat. Low to absent Chlorocebus pygerythrus Vervet Monkey habitat. Low to absent Papio hamadryas ursinus Chacma Baboon Fynbos, Savanna and Karoo Biomes. Confirmed ORDER: Eulipotyphla (Shrews) FAMILY: Soricidae Keddish-grey Musk Shrew Arid to relatively arid regions; dense ground level vegetation and leaf litter. High Myosorex varius Forest Shrew grassland. Low Low ORDER: Carnivora (Carnivores) FAMILY: Canidae Low Low Canis mesomelas Black-backed Jackal Succulent Karoo Biomes. Confirmed Vulpes chama Cap Fox Wide habitat range; Savanna, Nama-Karoo and Succulent Karoo Biomes. Confirmed	LC LC LC	PS	
FAMILY: Cercopithecidae Most abundant in savanna and associated with riverine habitat. Low to absent Chlorocebus pygerythrus Chacma Baboon Fynbos, Savanna and Karoo Biomes. Confirmed ORDER: Eulipotyphla (Shrews) F FAMILY: Soricidae Kori do relatively arid regions; dense ground level vegetation and leaf litter. High Crocidura cyanea Reddish-grey Musk Shrew Arid to relatively arid regions; dense ground level vegetation and leaf litter. High Myosorex varius Forest Shrew grassland. Low ORDER: Carnivora (Carnivores) F Koit densely vegetated habitats; typically dense moist grassland. Low Confirmed Succulent Karoo Biomes. Confirmed Koit densely vegetated habitats; typically dense moist grassland. Low Vulpes chama Black-backed Jackal Succulent Karoo Biomes. Confirmed Vulpes chama Cape Fox Karoo regions. Medium	LC		
Chlorocebus pygerythrusVervet MonkeyMost abundant in savanna and associated with riverine habitat.Low to absentPapio hamadryas ursinusChacma BaboonFynbos, Savanna and Karoo Biomes.ConfirmedORDER: Eulipotyphla (Shrews)FAMILY: Soricidae	LC		
Chlorocebus pygerythrusVervet Monkeyhabitat.Low to absentPapio hamadryas ursinusChacma BaboonFynbos, Savanna and Karoo Biomes.ConfirmedORDER: Eulipotyphla (Shrews)FAMILY: SoricidaeCrocidura cyaneaReddish-grey Musk ShrewArid to relatively arid regions; dense ground level vegetation and leaf litter. Moist densely vegetated habitats; typically dense moist grassland.High LowORDER: Carnivora (Carnivores)Image: ConfirmedLowFAMILY: CanidaeVide habitat range; Savanna, Nama-Karoo and Succulent Karoo Biomes.ConfirmedCanis mesomelasBlack-backed JackalSucculent Karoo Biomes.ConfirmedVulpes chamaCape FoxOpen country; often in degraded, overgrazed areas. Arsoo regions.High Medium	LC		
ORDER: Eulipotyphla (Shrews) FAMILY: Soricidae Crocidura cyanea Reddish-grey Musk Shrew Myosorex varius Forest Shrew ORDER: Carnivora (Carnivores) FAMILY: Canidae Canis mesomelas Black-backed Jackal Otocyon megalotis Bat-eared Fox Vulpes chama Cape Fox Karoo regions.	LC		
FAMILY: Soricidae Arid to relatively arid regions; dense ground level vegetation and leaf litter. Moist densely vegetated habitats; typically dense moist grassland. High Crocidura cyanea Forest Shrew Forest Shrew Low ORDER: Carnivora (Carnivores) Forest Shrew Vide habitat range; Savanna, Nama-Karoo and Succulent Karoo Biomes. Confirmed Ganis mesomelas Black-backed Jackal Succulent Karoo Biomes. Confirmed Vulpes chama Cape Fox Ario to regions. High			
Crocidura cyaneaReddish-grey Musk ShrewArid to relatively arid regions; dense ground level vegetation and leaf litter. Moist densely vegetated habitats; typically dense moist grassland.High LowMyosorex variusForest ShrewLowORDER: Carnivora (Carnivores)FAMILY: CanidaeVide habitat range; Savanna, Nama-Karoo and Succulent Karoo Biomes.ConfirmedOtocyon megalotisBlack-backed JackalOpen country; often in degraded, overgrazed areas. Associated with open country; often in open scrub in 			
Crocidura cyanea Reddish-grey Musk Shrew vegetation and leaf litter. High Myosorex varius Forest Shrew grassland. Low ORDER: Carnivora (Carnivores) F Kanage (Carnivores) Low FAMILY: Canidae Wide habitat range; Savanna, Nama-Karoo and Succulent Karoo Biomes. Confirmed Otocyon megalotis Bat-eared Fox Open country; often in degraded, overgrazed areas. High Vulpes chama Cape Fox Karoo regions. Medium			
Myosorex varius Forest Shrew grassland. ORDER: Carnivora (Carnivores) FAMILY: Canidae Canis mesomelas Black-backed Jackal Otocyon megalotis Bat-eared Fox Vulpes chama Cape Fox	LC		
FAMILY: Canidae Wide habitat range; Savanna, Nama-Karoo and Confirmed Canis mesomelas Black-backed Jackal Succulent Karoo Biomes. Confirmed Otocyon megalotis Bat-eared Fox Open country; often in degraded, overgrazed areas. High Vulpes chama Cape Fox Karoo regions. Medium			
FAMILY: Canidae Wide habitat range; Savanna, Nama-Karoo and Confirmed Canis mesomelas Black-backed Jackal Succulent Karoo Biomes. Confirmed Otocyon megalotis Bat-eared Fox Open country; often in degraded, overgrazed areas. High Vulpes chama Cape Fox Karoo regions. Medium			
Canis mesomelasBlack-backed JackalWide habitat range; Savanna, Nama-Karoo and Succulent Karoo Biomes.ConfirmedOtocyon megalotisBat-eared FoxOpen country; often in degraded, overgrazed areas. Associated with open country; often in open scrub in Karoo regions.High Medium			
Vulpes chama Cape Fox Cape Fox Karoo regions.	LC		
Vulpes chama Cape Fox Karoo regions.	LC	SPS	PWA
FAMILY: Felidae	LC	SPS	
TAIMET.TERUde			
Caracal Caracal Caracal Semi-desert and karroid areas. landowners	LC		
Arid regions; open country with some scrub or grass for High Felis nigripes Black-footed Cat cover.	VU	SPS	PWA
Felis silvestris African wild cat of cover . Iandowners	LC	SPS	
Wide habitat tolerance; associated with rocky koppies, Confirmed by Panthera pardus Leopard mountain ranges and forests. landowners	VU	SPP	PWA
FAMILY: Herpestidae			
Atilax paludinosusClose association with streams, rivers, marshes, swamps or vleis.Low to absent			

Cynictis penicillata	Yellow Mongoose	Arid Karoo; open country with sandy substrate.	High	LC		
Galerella pulverulentus	Cape Gray Mongoose	Wide habitat tolerance.	High	LC		
FAMILY: Mustelidae						
Aonyx capensis	Cape Clawless Otter	Always close to water; rivers, lakes, swamps, dams and move freely up tributaries into small streams.	Low	NT	PS	
Ictonyx striatus	Striped Polecat	Wide habitat tolerance; associated with drainage lines in desert.	High	LC	SPS	
Mellivora capensis	Honey Badger	Wide range of habitats.	High	LC	SPS	
Poecilogale albinucha	African Striped Weasel	Mostly Savanna species; associated with moist grassland.	Low	NT	SPS	
FAMILY: Viverridae						
Genetta genetta	Genets		High	LC	PS	
Genetta tigrina	South African large spotted genet	Fynbos and Savanna Biomes; Associated with riverine habitat particularly in arid regions.	Confirmed by landowners	LC	PS	
ORDER: Artiodactyla						
FAMILY: Bovidae						
Antidorcas marsupialis	Springbok	Arid regions; open grassland	Confirmed	LC	PS	PWA
Connochaetes taurinus taurinus	Blue wildebeest	Savanna woodland.	If present, then introduced	LC	PS	
Damaliscus pygargus phillipsi	Blesbok	Plateau grassland.	If present, then introduced	LC	PS	
Oreotragus oreotragus	Klipspringer	Confined to rocky habitats.	Confirmed by landowners	LC	PS	PWA
Oryx gazella	Gemsbok	Open arid country; open savanna or grassland.	If present, then introduced	LC	PS	
Pelea capreolus	Grey Rhebok	Rocky hills, rocky slopes and mountain plateaux with good grass cover.	Confirmed by landowners	NT	PS	PWA
Raphicerus campestris	Steenbok	Open vegetation with grass, scattered bush or scrub for cover and forbs for food.	Confirmed	LC	PS	PWA
Sylvicapra grimmia	Common Duiker	Presence of bushes is essential; they provide food and shelter.	Confirmed by landowners	LC	PS	PWA
Tragelaphus strepsiceros	Greater Kudu	Savanna woodland.	Confirmed by landowners	LC	PS	PWA
ORDER: Perissodactyla						
FAMILY: Equidae						
Equus quagga	Plains Zebra	Savanna habitat; partial to open woodland, open scrub and grassland.	If present, then introduced	LC	PS	

Some species that could additionally occur

FAMILY: Hyaenidae

TAIMET. Hydemade						
Para hyaena brunnea	Brown hyaena	Nama-Karoo, Succulent Karoo, desert in dry grassland and savanna	Low	NT	SPS	PWA
Proteles cristatus	Aardwolf	Nama-Karoo, Succulent Karoo in grassland and savanna	Medium	LC	SPS	PWA

Reptiles

Scientific name	English common name	Habitat notes	IUCN*	Occurrence #	NCNCA*	WCNECO *
ORDER: TESTUDINATA (CHELONIANS)						
FAMILY: Testudinidae						
Chersina angulata	Angulate Tortoise	Widespread and common in a variety of habitats	LC	2	PS	PWA
Chersobius boulengeri	Karoo Dwarf Tortoise	Dolerite ridges and rocky outcrops of the southern Succulent Karoo and Nama-Karoo biomes	NT	1	PS	PWA
Psammobates tentorius	Tent Tortoise	Widespread, but usually at low densities; occurs in arid regions.	LC	2	PS	PWA
ORDER: SQUAMATA SUB-ORDER:LACERTILIA (LIZARDS)						
FAMILY: Agamidae						
Agama atra	Southern Rock Agama	Widespread and common in a variety of rocky habitats	LC	2	PS	PWA
Agama hispida	Spiny Ground Agama	Found predominantly in sparse-vegetated areas of Fynbos and Succulent Karoo	LC	2	PS	PWA
FAMILY: Chamaeleonidae						
Bradypodion gutturale	Little Karoo Dwarf Chameleon	Occurs mainly in fynbos, renosterveld and karroid vegetation.	LC	1	PS	PWA
FAMILY: Cordylidae						
Cordylus cordylus	Cape Girdled Lizard	Rupicolous, occurring in diverse habitats from coastal rock to mountain top	LC	1	PS	PWA
Cordylus minor	Western Dwarf Girdled Lizard	Rocky outcrops	LC	1	PS	PWA
Karusasaurus polyzonus	Karoo Girdled Lizard	Widespread and common in a variety of habitats in the western and central karroid areas	LC	2	PS	PWA
Ouroborus cataphractus	Armadillo Girdled Lizard	Rock crevices, especially sandstone	LC	2	PS	PWA
Pseudocordylus microlepidotus namaquensis	Nuweveldberg Crag Lizard	Boulders on upper slopes and summits of Nuweveld- and Komsberge in Fynbos and montane grassland	LC	1	PS	PWA
FAMILY: Gekkonidae						
Chondrodactylus a. angulifer	Common Giant Ground Gecko	Burrows in loosely compacted sand in the sparsely vegetated, sandy valleys of the western arid region	LC	1	PS	PWA
Chondrodactylus bibronii	Bibron's Gecko	Widespread and common in rocky outcrops throughout the Karoo region	LC	2	PS	PWA
Goggia hewitti	Hewitt's Dwarf Leaf-toed Gecko	Rock outcrops and exfoliating flakes on shale and sandstone outcrops with low vegetation cover	LC	1	PS	PWA

Pachydactylus capensis	Cape Gecko	Widespread and common in a range of open habitats	LC	3	PS	PWA
Pachydactylus formosus	Southern Rough Gecko	Mesic habitats that provide rocky crevices for retreats, and especially common in montane habitats	LC	1	PS	PWA
Pachydactylus geitje	Ocellated Gecko	Widespread and common predominantly in Fynbos but also adjacent Succulent Karoo – present	LC	2	PS	PWA
Pachydactylus kladaroderma	Thin-skinned Gecko	Relatively broad range of habitats in largely inaccessible mountainous terrain – likely	LC	2	PS	PWA
Pachydactylus mariquensis	Marico Gecko	Widespread and common in sandy habitats with open vegetation	LC	2	PS	PWA
Pachydactylus oculatus	Golden Spotted Gecko	Widespread and common in rocky habitats with karroid vegetation	LC	2	PS	PWA
Pachydactylus purcelli	Purcell's Gecko	Rocky habitats in semi-arid regions	LC	2	PS	PWA
FAMILY: Gerrhosauridae						
Cordylosaurus subtessellatus	Dwarf Plated Lizard	Succulent and other karroid vegetation on small rocky outcrops in arid areas	LC	1	PS	PWA
Gerrhosaurus typicus	Karoo Plated Lizard	Succulent and Nama-Karoo Biomes and renosterveld part of the Fynbos Biome	LC	1	PS	PWA
Tetradactylus tetradactylus	Cape Long-tailed Seps	Widespread in fynbos, montane grassland and scrub vegetation often on mountain plateaux	LC	1	PS	PWA
FAMILY: Lacertidae						
Nucras tessellata	Western Sandveld Lizard	Wide distribution in rocky terrain	LC	1	PS	PWA
Pedioplanis burchelli	Burchell's Sand Lizard	Widespread and abundant in rocky areas	LC	2	PS	PWA
Pedioplanis laticeps	Karoo Sand Lizard	Compacted, well-vegetated soils in Succulent Karoo and montane grassland in open areas with stones	LC	1	PS	PWA
Pedioplanis lineoocellata pulchella	Common Sand Lizard	Widespread and abundant in a wide range of habitats	LC	2	PS	PWA
FAMILY: Scincidae						
Trachylepis capensis	Cape Skink	Widespread and abundant in a wide range of habitats	LC	2	PS	PWA
Trachylepis 108ulcate sulcata	Western Rock Skink	Widespread in western and central parts of South Africa. Found in arid savanna, karroid veld and desert	LC	2	PS	PWA
Trachylepis variegata	Variegated Skink	Widespread and common mainly in rocky areas	LC	2	PS	PWA

SUB-ORDER: SERPENTES (SNAKES)				
FAMILY: Leptotyphlopidae				
Leptotyphlops nigricans	Black Thread Snake	Endemic to Western and Eastern Cape	LC	1

Namibiana gracilior	Slender Thread Snake	Succulent Karoo and Fynbos biomes	LC	2		
FAMILY: Typhlopidae						
Rhinotyphlops lalandei	Delalande's Beaked Blind Snake	Widespread and common	LC	2		
FAMILY: Colubridae						
Dasypeltis scabra	Rhombic Egg-eater	Widespread and abundant in a wide range of habitats	LC	2		
FAMILY: Lamprophiidae						
Boaedon capensis	Brown House Snake	Widespread and abundant in a wide range of habitats	LC	2		
Dipsina multimaculata	Dwarf Beaked Snake	Nama-Karoo, Succulent Karoo Savanna and Desert biomes	LC	1		
Lamprophis fiskii	Fisk's Snake	Wide variety of terrestrial habitats throughout western South Africa, especially rocky and sandy areas in arid regions	LC	1	SP	PWA
Lamprophis guttatus	Spotted Rock Snake	Widespread in rocky habitats	LC	2	SP	PWA
Lycodonomorphus rufulus	Brown Water Snake	Widespread and common associated with aquatic habitats	LC	1	SP	
Prosymna sundevallii	Sundevall's Shovel-snout	Widespread and common in a wide range of habitats	LC	1	SP	PWA
Psammophis crucifer	Cross-marked Grass Snake	Widespread and common in a wide range of habitats	LC	1		
Psammophis notostictus	Karoo Sand Snake	Widespread and common in arid scrubland, karroid bushveld and fynbos vegetation	LC	2		
Psammophylax rhombeatus rhombeatus	Spotted Skaapsteker	Widespread and common in a wide range of habitats	LC	2		
Pseudaspis cana	Mole Snake	Widespread and common in a wide range of habitats	LC	1	SP	PWA
FAMILY: Elapidae						
Aspidelaps lubricus lubricus	Coral Shield Cobra	Widespread and common in a variety of habitats from rocky outcrops to sandy plains	LC	2		
Naja nigricincta woodi	Black Spitting Cobra	Arid rocky regions	LC	1		
Naja nivea	Cape Cobra	Widespread and abundant in open grassland, fynbos and karroid vegetation	LC	1		
FAMILY: Viperidae						
Bitis arietans arietans	Puff Adder	Widespread and abundant in a wide range of habitats	LC	3		
Bitis rubida	Red Adder	Rocky mountain slopes in the Succulent Karoo and Fynbos biomes	LC	2		

*IUCN category: NT = Near Threatened; LC = Least Concern

NCNCA: PS = Protected species; SPS = Specially Protected Species

WCNECO: EWA = Endangered Wild Animal; PWA = Protected Wild Animal

#1 = possible occurrence, but with low likelihood of actual occurrence; 2 = probable occurrence and high likelihood of actual occurrence. 3 = actual occurrence confirmed

Frogs

SCIENTIFIC NAME	ENGLISH COMMON NAME	HABITAT NOTES	Occurrence	IUCN CATEGORY*	NCNCA*	WCNECO*
FAMILY: Pyxicephalidae						
Amietia poyntoni	Poynton's River Frog	It is an adaptable species requiring permanent water for breeding. It occurs in grassland, forests, savanna and agricultural land. It prefers shallow water, including wetlands, ponds, dams, streams and rivers, and breeds in still water and on the edges of streams	1 (2 only if permanent waterbody is present)	LC	PS	PWA
Cacosternum karooicum	Karoo Caco	Arid regions; small streams and man-made dams.	2	LC	PS	PWA
Tomopterna delalandii	Cape Sand Frog	Lowlands in Fynbos and Succulent Karoo	2	LC	PS	PWA
FAMILY: Bufonidae						
Sclerophrys capensis	Raucous Toad	It is a species of fynbos, grassland, dry thicket forest, savanna and agricultural land. It breeds in dams, ponds, and pools in streams, tending to favour permanent water.	1	LC	PS	PWA
Vandijkophrynus gariepensis gariepensis	Karoo Toad	Karoo scrub	2	LC	PS	PWA
FAMILY: Pipidae						
Xenopus laevis	Common Platanna	Wide habitat tolerance more or less permanent water	1 (2 only if permanent waterbody is present)	LC	PS	PWA

*IUCN category: LC = Least Concern

NCNCA: PS = Protected species; SPS = Specially Protected Species

WCNECO: EWA = Endangered Wild Animal; PWA = Protected Wild Animal

#1 = possible occurrence, but with low likelihood of actual occurrence; 2 = probable occurrence and high likelihood of actual occurrence. 3 = actual occurrence confirmed

Lacewings

Family	Scientific name
Ascalaphidae	Bubomyiella pygmaea
Ascalaphidae	Melambrotus papio
Ascalaphidae	Neomelambrotus densinervis
Ascalaphidae	Proctolyra brincki
Ascalaphidae	Proctolyra hessei
Chrysopidae	Dichochrysa tacta
Myrmeleontidae	Centroclisis sp.
Myrmeleontidae	Centroclisis maligna
Myrmeleontidae	Creoleon sp.
Myrmeleontidae	Cymothales illustris
Myrmeleontidae	Myrmeleon sp.
Myrmeleontidae	Myrmeleon doralice
Myrmeleontidae	Myrmeleon obscurus
Myrmeleontidae	Nannoleon sp.
Myrmeleontidae	Nannoleon michaelseni
Myrmeleontidae	Nemoleon delicatus
Myrmeleontidae	Nesoleon boschimanus
Myrmeleontidae	Neuroleon chloranthe
Myrmeleontidae	Obus capensis
Myrmeleontidae	Palpares speciosus
Myrmeleontidae	Pamexis karoo
Nemopteridae	Nemia costalis
Nemopteridae	Nemia karrooa
Nemopteridae	Nemopterella sp.
Psychopsidae	Silveira jordani

Butterflies

Family	Scientific name	Common name	Red list category
ranny	Scientific name	common name	Red list category
GEOMETRIDAE	Drepanogynis sp.		
GEOMETRIDAE	Pseudomaenas intricata		Not Threatened (NT)
GEOMETRIDAE	Scotopteryx sp.		
HESPERIIDAE		Grassveld sandman	Least Concern (CARCA 2012)
	Spialia agylla agylla		Least Concern (SABCA 2013)
HESPERIIDAE	Spialia agylla bamptoni	Grassveld sandman	Least Concern (SABCA 2013)
HESPERIIDAE	Spialia ferax	Common sandman	Least Concern (SABCA 2013)
HESPERIIDAE	Spialia nanus	Dwarf sandman	Least Concern (SABCA 2013)
HESPERIIDAE	Spialia spio	Mountain sandman	Least Concern (SABCA 2013)
LASIOCAMPIDAE	Streblote sp.		
LYCAENIDAE	Aloeides apicalis	Pointed copper	Least Concern (SABCA 2013)
LYCAENIDAE	Aloeides aranda	Aranda copper	Least Concern (SABCA 2013)
LYCAENIDAE	Aloeides arida	Arid copper	Least Concern (SABCA 2013)
LYCAENIDAE	Aloeides damarensis damarensis	Damara copper	Least Concern (SABCA 2013)
LYCAENIDAE	Aloeides depicta	Depicta copper	Least Concern (SABCA 2013)
LYCAENIDAE	Aloeides juana	Juana copper	Least Concern (SABCA 2013)
LYCAENIDAE	Aloeides kaplani	Kaplan's copper	Least Concern (SABCA 2013)
LYCAENIDAE	Aloeides pallida pallida	Giant copper	Least Concern (SABCA 2013)
LYCAENIDAE	Aloeides pierus	Dull copper	Least Concern (SABCA 2013)
LYCAENIDAE	Aloeides thyra thyra	Red copper	Least Concern (SABCA 2013)
LYCAENIDAE	Aloeides vansoni	Van Son's copper	Least Concern (SABCA 2013)
LYCAENIDAE	Anthene definita definita	Common hairtail	Least Concern (SABCA 2013)
LYCAENIDAE	Argyraspodes argyraspis	Warrior silver-spotted copper	Least Concern (SABCA 2013)
LYCAENIDAE	Azanus jesous	Topaz babul blue	Least Concern (SABCA 2013)
LYCAENIDAE	Azanus ubaldus	Velvet-spotted babul blue	Least Concern (SABCA 2013)
LYCAENIDAE	Brephidium metophis	Tinktinkie blue	Least Concern (SABCA 2013)
LYCAENIDAE	Cacyreus dicksoni	Dickson's geranium bronze	Least Concern (SABCA 2013)

LYCAENIDAE	Cacyreus fracta fracta	Water geranium bronze	Least Concern (SABCA 2013)
LYCAENIDAE	Cacyreus lingeus	Bush bronze	Least Concern (SABCA 2013)
LYCAENIDAE	Chrysoritis azurius	Azure opal	Least Concern (SABCA 2013)
LYCAENIDAE	Chrysoritis beaufortia charlesi	Beaufort opal	Least Concern (SABCA 2013)
LYCAENIDAE	Chrysoritis beaufortia sutherlandensis	Beaufort opal	Least Concern (SABCA 2013)
LYCAENIDAE	Chrysoritis chrysantas	Karoo opal	Least Concern (SABCA 2013)
LYCAENIDAE	Chrysoritis chrysaor	Burnished opal	Least Concern (SABCA 2013)
LYCAENIDAE	Chrysoritis felthami dukei	Feltham's opal	Least Concern (SABCA 2013)
LYCAENIDAE	Chrysoritis midas	Midas opal	Least Concern (SABCA 2013)
LYCAENIDAE	Chrysoritis pan lysander	Lysander opal	Least Concern (SABCA 2013)
LYCAENIDAE	Chrysoritis turneri turneri	Turner's opal	Least Concern (SABCA 2013)
LYCAENIDAE	Chrysoritis turneri wykehami	Wykeham's opal	Least Concern (SABCA 2013)
LYCAENIDAE	Chrysoritis violescens	Violescent opal	Least Concern (SABCA 2013)
LYCAENIDAE	Eicochrysops messapus messapus	Cupreous blue	Least Concern (SABCA 2013)
LYCAENIDAE	Harpendyreus notoba	Salvia mountain blue	Least Concern (SABCA 2013)
LYCAENIDAE	Lampides boeticus	Pea blue	Least Concern (SABCA 2013)
LYCAENIDAE	Lepidochrysops bacchus	Wineland blue	Least Concern (SABCA 2013)
LYCAENIDAE	Lepidochrysops jamesi jamesi	James's blue	Least Concern (SABCA 2013)
LYCAENIDAE	Lepidochrysops ketsi ketsi	Ketsi blue	Least Concern (SABCA 2013)
LYCAENIDAE	Lepidochrysops mcgregori	McGregor's blue	Least Concern (SABCA 2013)
LYCAENIDAE	Lepidochrysops ortygia	Koppie blue	Least Concern (SABCA 2013)
LYCAENIDAE	Leptomyrina lara	Cape black-eye	Least Concern (SABCA 2013)
LYCAENIDAE	Leptotes pirithous pirithous	Common zebra blue	Least Concern (SABCA 2013)
LYCAENIDAE	Lycaena clarki	Eastern sorrel copper	Least Concern (SABCA 2013)
LYCAENIDAE	Phasis clavum erythema	Namagua arrowhead	Least Concern (SABCA 2013)
LYCAENIDAE	Phasis pringlei	Pringle's arrowhead	Least Concern (SABCA 2013)
LYCAENIDAE	Thestor pringlei	Pringle's skolly	Least Concern (SABCA 2013)
LYCAENIDAE	Thestor protumnus aridus	Boland skolly	Least Concern (SABCA 2013)
LYCAENIDAE	Trimenia argyroplaga argyroplaga	Large silver-spotted copper	Least Concern (SABCA 2013)
LYCAENIDAE	Trimenia macmasteri macmasteri	McMaster's silver-spotted	Least Concern (SABCA 2013)
LYCAENIDAE	Trimenia wykehami	Wykeham's silver-spotted	Least Concern (SABCA 2013)

		copper	
LYCAENIDAE	Tylopaedia sardonyx sardonyx	King copper	Least Concern (SABCA 2013)
LYCAENIDAE	Virachola antalus	Brown playboy	Least Concern (SABCA 2013)
LYCAENIDAE	Zizeeria knysna knysna	African grass blue	Least Concern (SABCA 2013)
NYMPHALIDAE	Melampias huebneri huebneri	Boland brown	Least Concern (SABCA 2013)
NYMPHALIDAE	Pseudonympha southeyi wykehami	Southey's brown	Least Concern (SABCA 2013)
NYMPHALIDAE	Pseudonympha trimenii namaguana	Trimen's brown	Least Concern (SABCA 2013)
NYMPHALIDAE	Stygionympha robertsoni	Robertson's hillside brown	Least Concern (SABCA 2013)
NYMPHALIDAE	Tarsocera dicksoni	Dickson's widow	Least Concern (SABCA 2013)
NYMPHALIDAE	Tarsocera fulvina	Karoo widow	Least Concern (SABCA 2013)
NYMPHALIDAE	Tarsocera namaquensis	Namaqua widow	Least Concern (SABCA 2013)
NYMPHALIDAE	Tarsocera southeyae	Southey's widow	Least Concern (SABCA 2013)
NYMPHALIDAE	Torynesis hawequas	Hawequas widow	Least Concern (SABCA 2013)
NYMPHALIDAE	Torynesis mintha mintha	Mintha widow	Least Concern (SABCA 2013)
NYMPHALIDAE	Vanessa cardui	Painted lady	Least Concern (SABCA 2013)
PAPILIONIDAE	Papilio demodocus demodocus	Citrus swallowtail	Least Concern (SABCA 2013)
PIERIDAE	Belenois aurota	Brown-veined white	Least Concern (SABCA 2013)
PIERIDAE	Colias electo electo	African clouded yellow	Least Concern (SABCA 2013)
PIERIDAE	Colotis euippe omphale	Smoky orange tip	Least Concern (LC)
PIERIDAE	Pontia helice helice	Common meadow white	Least Concern (SABCA 2013)
SATURNIIDAE	Imbrasia tyrrhea		Not listed

Dragonflies

Family	Scientific name	Common name	Red list category
Aeshnidae	Anax imperator	Blue Emperor	LC
Aeshnidae	Zosteraeschna minuscula	Friendly Hawker	LC
Coenagrionidae	Africallagma glaucum	Swamp Bluet	LC
Coenagrionidae	Ischnura senegalensis	Tropical Bluetail	LC
Coenagrionidae	Pseudagrion citricola	Yellow-faced Sprite	LC
Libellulidae	Crocothemis erythraea	Broad Scarlet	LC
Libellulidae	Orthetrum caffrum	Two-striped Skimmer	LC
Libellulidae	Orthetrum chrysostigma	Epaulet Skimmer	LC
Libellulidae	Orthetrum trinacria	Long Skimmer	LC
Libellulidae	Sympetrum fonscolombii	Red-veined Darter or Nomad	LC
Libellulidae	Trithemis arteriosa	Red-veined Dropwing	LC
Libellulidae	Trithemis kirbyi	Orange-winged Dropwing	LC

Scorpions

Family	Scientific name	NCNCA
BUTHIDAE	Parabuthus capensis	
BUTHIDAE	Parabuthus granulatus	
BUTHIDAE	Uroplectes carinatus	
HORMURIDAE	Hadogenes weygoldti	PS
SCORPIONIDAE	Opistophthalmus sp.	PS
SCORPIONIDAE	Opistophthalmus pallipes	PS

APPENDIX C

DIFFERENTIAL TABLE OF THE VEGETATION OF THE KUDUSBERG WEF

Vegetation unit numbers	1	I						2							I		3					4			5	I	6		L
		1			2	la					2	b	2	2c	1														L
Sample plot numbers	1			2	2			1				1		2	- C	2			L				2	2	2			1	÷
	7	3	8	0	1	Ι	2	4	6 9	9	3	5	9	6	0	3	1	2	L	4	5	4	5	7	2	6	7	8	I.
Massonia depressa	+	i			ı.	ī				I			ı						1						+	1			i.
Crassula tomentosa	+	1.		·	· ·	÷	·	•		· ·	+	•	· ·	:	· ·	•		·		·	·	:	•				:	:	ł.
Berkheya onobromoides	+	i.				i				.	+		.		ί.														i.
Ehrharta melicoides	+	į .			İ.	Ì				. İ			ί.		į .				Ì										Ĺ
Curio radicans	+	.			.	Τ			•	.		•	.		.			•	- 1				•			.			L
Ursinia anthemoides	+	ŀ	•	•	•	1	·	÷	•	·	•	·	ļ .		·	•	•	•		•	•	•	·	•	•	•	•	•	ļ.
Dianthus sp.	+	.	·	·	.	-	·	·	•	•	·	•	.	·		·	·	·		·	·	·	·	•	•	•	·	·	ļ.
Chaenostoma caerulea	+	· ·	·	·	I ·	I	·	·	•	•	•	•	I •	·	· ·	•	•	•		•	•	•	·	•	•	•	•	•	1
Ursinia calenduliflora		ı .	+	+	Ι.	T				.			Ι.		Ι.		+		. 1					.		Ι.			i.
Stoeberia cf. utilis		+	+			i				.					Ϊ.				F								+		i.
Anacampseros cf retusa		+			.	Ι													I.
Helichrysum obtusum		+			.	Ι		•	•	.		•	.		.	•			.				·			•	•		L
Conophytum sp.	•	+	•	•	.	!	·	•	•	·	•	•	.	·	! •	•	·	·	.	•	·	·	·	•	•	•	•	·	ļ.
Arctotis acaulis	•	·	+	·	.	-	·	•	•	•	·	•	.	·		•	·	·	.	·	·	·	·	•	•	•	•	·	!
Cleretum lyratifolium Galenia meziana	•	·	++	•	·	ł	•	•	•	•	•	:	·	:		•	•	:		•	•	·	·	•	·	•	•	•	ł
Lycium amoenun	:	11	+	:	· ·	ł		·		· .	·	•	. .	÷	1.	•		•		•	÷	:		÷	÷		:	:	Ľ
Pelargonium carnosum			+			i				.					Ϊ.														i.
Romulea atrandra		ί.	+		Ι.	Ì				.			Ι.		į .				. İ										İ.
Rosenia oppositifolia	•	Ι.	+		.	Τ			•	.	1	•	.		.			•	- 1				•			.			L
Mesembryanthemum emarcidum	•	·	+	•	.	1	•	•	•	·	•	•	.	•	ļ .	•	·	•		•	•	·	•	•	•		•	•	ļ.
Tetragonia sp.	•	·	1	•	.	-	·	·	•	·	•	•	.	·	.	•	·	·	.	•	•	·	·	•	•	•	•	•	ļ.
Cucumis sp. Asparagus cf. africanus	•	·	+	+			·	•	•	•	•	•	·		·	•	•	•		•	•	•	·	•	·	•	•	•	ł
Ruschia sp.	•		•	+		÷	÷	:		· .	:	:	· ·	:		•	:	•		•	:	:	•				•	:	ł.
	-	· ['			-		-	-				-	-	-		-	-	-	-	-			-		1
Heliophila carnosa	+	.	+	+	.	Τ						Ľ
Tenaxia stricta	+	.	+	1	.	Τ			•	.		+	.		.			•	- 1				•			.			L
						7																							
Crassula cf. sarcocaulis	•	.	·		+	· ·	·	•	•	·	·	·	.	·	1 - C	•	·	·		·	·	·	·	•	•		·	·	ļ.
Gnidia sp. Hebenstretia robusta	•		·	•	+ +	· ·	·	•	•	•	·	·	·	•		·	·		.	•	·	·	·	•	•	•	·	·	ł
Lachenalia bolusii	•		•	·	+	Ľ	·	•		· 1	•	·		•		•	·	•		•	•	·	•		•	•	·	•	ł
Cotula microglossa		1.			+	li.				.					1.														i.
-																													
Lithospermum scabrum	+	+	+	+	+	· ·			•	.		•	.		.										•		•		I.
Eriocephalus africanus	+		+	•	+	Ι	•	•	•	.	•	·	.	+	.	•	·	·	.	•	•	•	·			•	·	•	
						. [
Drimia capensis Felicia cf. ovata	•	·	•	·		-	+		+ +	+	•	•		·		•	·	·	.	•	•	·	·	•	•		•	•	ļ.
Crassothonna sedifolia	•		·	·		ł	·	+	+ +	· +	·	·		·		•	·	·		·	·	•	·	• +		•	·	·	ł
Drimia sp.		i.			.	i	+			.			.		ί.						÷								i.
Calobota pungens		į.			.	i	+			. i			.		į.				. i										i.
Felicia hirsuta		.			.	1		+	•	.		•				I.
Oxalis palmifrons	•	•		·	.		•	+	•	•	•	•	.	•	•	•	•	•		•		•	•	•	•	•	•	•	
cf. <i>Limosella</i> sp.	•	.	•	·	.	1	·	·	+ .	·	•	·	.	•	.	•	·	·	.	•	•	•	·	•	•		•	•	Ļ
Pauridia capensis	•	·	·	•	I ·	1	•	•	+	<u> </u>	•	•	۱ ·	•	I •	·	·	•	- 1	·	·	·	·	•	•	•	•	·	I.
Dicerothamnus rhinocerotis	+	+	b	а	a	1	+		+ +	+			I						. 1					. 1		1			i.
Pteronia incana	+	+	b	+	+	i	1			· +	:				ί.		÷			+							:		i -
Drosanthemum sp.		ί.	+		.	i	+			۰I			ί.		i i	•			, i										i -
Cephalophyllum sp.		.			+					+		•	.		۱.	•			- 1			•		.	•	۰ ا			L

cf. <i>Cynanchum</i> sp.	+			
Lotononis leptoloba	.				.					.	+		.		.					l .						Ι.		
Crassula vaillantii		+	.		.											.		
Eriospermum alcicorne	.				.					.		+		
<i>Eriospermum</i> sp.					.	_				.		+	.		.					.						Ι.		
Stomatium villetii		.			.	. 1				.		+		
Wahlenbergia nodosa		İ .			Ì.					. İ		+	į.		İ.											İ.		
Selago subspinosa		i .			Ι.	Ì				. İ		+	İ .		j.											į .		
Pteronia sordida	-	•	·	•	.		+		·		+		.		ļ .		•		·	.	•		•	·	•	ļ .	•	•
Asparagus juniperoides	•	•	·	•	.			+	•	.	+		.	•	۱.	•	·	•	•	•	·	·	·	•	•	۱.	·	•
<i>Pteronia</i> sp. (aromatic)		Ι.			+	- 1		+	1	+		+	Ι.	+	Ι.					Ι.						ι.		+
Romulea cf. austinii				•	; +								ί.		Ϊ.											ί.		
												_																
Ehrharta calycina		·	+	•	+	•	•	•		·		+	.		ļ .		•		•			•	•	•	•	+	•	•
Euphorbia cf. stolonifera	•	•	+	+	.		•	+		•			.	•		•	·	•	•	•	•	·	·	·	•	•	•	•
Mesembryanthemaceae (creeping)	•	1	а	·	+	-	•	·	·	+	•	+	.	•	.	•	·	·	·	l .	·	·	·	·	•	·	·	•
Trichogyne polycnemoides	•	+	•	•	.		•	•	·	.	•	+	.	•	.	•	•	•	•	· ·		•	•		•	·	•	•
Antimima sp.		+		+	.			•	+	.	+	+	.	•	.	•	•	•	•	•		•	+	•		.	•	•
Ruschia intricata	+				.		+		1	1		+	.		Ι.		+			.								
Pelargonium sp. 1 (creeper)	+				+								· .				т			· ·								:
5 1 (1 /	· · ·				•																				•			
Amellus sp.	.	•		•	.			•		·			+		1.	•			•	•			•		•	ļ .		
Euphorbia loricata	•	•	•	•	.		•	•	·	.	•	•	+		.	•	•	•	•	· ·		•	•		•	·	•	•
Ursinia chrysanthemoides	.	•			.		•	•	•	.			+		.					.						·	•	
A <i>lbuca</i> sp.	+	.					l .						Ι.		
Helichrysum hebelepis					.					.			.	+	.					.						Ι.		
Lotononis sp. 2	•	۱.		•	.		•	•		.			.	+	Ι.	•			•	۰ ا			•		•	Ι.		
Lapeirousia plicata													+		. –	+	+											
	•	•	·	•	· ·		•	•	•	· ¦	•	·	T		· ·				+	.	·	·	·	·	·	1 1	•	Ŧ
Aptosimum spinescens	•	•	·	·	·		•	·	•	· ¦	•	·	.	•			+		•	•	·	·	·	·	·	! ·	·	·
Lacomucina lineatum	•	•	·	·	· ·		•	·	•	· !	•	·	.	•			+		•	.	·	·	·	·	·	! ·	·	·
Crassula muscosa	•		·	·			•	·	·	•	•	·	.	·	· ·	·	·		+	·	·	·	·	·	•	! ·	·	·
Oxalis melanosticta	•	.	·	•	.		•	·	·	•	•	•	.	•	.		+	+	•	.	+	·	·	·	•	.	·	·
Othonna sp.	•	•	·	·	.		•	·	·	·	•	•	.	•	+		·	·	•	•	·	·	·	·	•	·	·	·
Aptosimum indivisum	•	•	•	•	.		•	·	·	.	•	·	.	•	.	+	•	•		.	•	·	•	·	•	·	•	•
Bulbine praemorsa	.	•		•	.			•	•	.	•		.		.	+				l .		•	•	•		·	•	
Schismus schismoides	.	•		•	.			•	•	.	•		.		.	+				l .		•	•	•		·	•	
Trachyandra sp. 2		1.	+				l .						Ι.		
Lasiospermum sp.						+			.						.		
Lotononis parviflora					.					.			.		1.		+			.						Ι.		
Lotononis sp. 1					.					.			.		1.		+			.						Ι.		
Monsonia salmoniflora			1.			+		.						.		
Tetragonia arbuscula		į .			Ι.					. İ			į.		i .											į.		
		_																										
Euryops multifidus Buschia divarisata	•	·	a	a	.		+	a 1	•	1	+	•	+ -		a		+		+	+	•	•	•	•	÷	·	•	•
Ruschia divaricata	•	11:	+	+	a		+	Т	:	+ 	+	:	a		+		·			.	·	·	·	·	+	1 •	·	·
		+	+	+	+	• !	+	·		+	•	+	.				·		+	•	·	·	·	·	•	1.	•	·
Amphiglossa tomentosa									+	+	•	·	·		1.	+	·		+	.	•	•	·	·	•	1 •	•	•
Amphiglossa tomentosa Babiana cuneata		+	+	+	· ·		+	·							+	•	+	+				•		·	•	•	·	·
Amphiglossa tomentosa Babiana cuneata Pelargonium grandicalcaratum					+	-	+	•	•	. i	•	·	·	·												•		
Amphiglossa tomentosa Babiana cuneata Pelargonium grandicalcaratum Pelargonium crithmifolium	•	+	+	+	+ +	- -	+ +		•	. .	•	•	. +	•		•	+		+	•		•	•	·				
Amphiglossa tomentosa Babiana cuneata Pelargonium grandicalcaratum Pelargonium crithmifolium Wiborgia sericea			+		+ + 1	- -	+ +	•		•		· ·	+	+		+ +	. .	•	•	•	•		·		
Amphiglossa tomentosa Babiana cuneata Pelargonium grandicalcaratum Pelargonium crithmifolium Wiborgia sericea Colchicum cf. latifolium		+	+	+	. + + 1 .	- -	+ +					•	•	. . .	+	+ +	+	+	•	•
Amphiglossa tomentosa Babiana cuneata Pelargonium grandicalcaratum Pelargonium crithmifolium Wiborgia sericea Colchicum cf. latifolium Crassula columnaris		+	+	+	+ + 1 .	-	+ +			· · · ·		•	•	+				+	+		
Amphiglossa tomentosa Babiana cuneata Pelargonium grandicalcaratum Pelargonium crithmifolium Wiborgia sericea Colchicum cf. latifolium Crassula columnaris Crassula pyramidalis		+	+ + +	+	· + 1 1 .		+ +			· · · ·			•	+				+ +	+					• • •	. . .		
Amphiglossa tomentosa Babiana cuneata Pelargonium grandicalcaratum Pelargonium crithmifolium Niborgia sericea Colchicum cf. latifolium Crassula columnaris Crassula pyramidalis		+ 1 . +	+ + +	+	· + 1 . .	-	+ +	· · · ·		· · · · ·			. .	+				+ +	+ +								
Amphiglossa tomentosa Babiana cuneata Pelargonium grandicalcaratum Pelargonium crithmifolium Niborgia sericea Colchicum cf. latifolium Crassula columnaris Crassula pyramidalis Fetragonia fruticosa		+ 1 + +	+ +	+		-	+ +	· · · ·	· · · ·	· · · · · ·		+	. .	+			+	+ +	+ + + +		
Amphiglossa tomentosa Babiana cuneata Pelargonium grandicalcaratum Pelargonium crithmifolium Wiborgia sericea Colchicum cf. latifolium Crassula columnaris Crassula pyramidalis Tetragonia fruticosa Oxalis sp. 2	· · · ·	· + 1 + + ·	· + + · ·	+			+ +	· · · ·		· · · · · ·		+		+			+	+ +	+ + + +	. .								
Amphiglossa tomentosa Babiana cuneata Pelargonium grandicalcaratum Pelargonium crithmifolium Wiborgia sericea Colchicum cf. latifolium Crassula columnaris Crassula pyramidalis Tetragonia fruticosa Oxalis sp. 2 Pteronia cf. glomerata		· + 1 · + + · · ·	· + + · + · + · +	+ + · · +		+ +	· · · · ·	· · · ·			+		· · · · · · · · · · · · · · · · · · ·			+	+ + · ·	+ + + + +	. . .								
Amphiglossa tomentosa Babiana cuneata Pelargonium grandicalcaratum Wiborgia sericea Colchicum cf. latifolium Crassula columnaris Crassula pyramidalis Tetragonia fruticosa Oxalis sp. 2 Pteronia cf. glomerata Othonna auriculifolia		· + 1 + + ·	· + + · + · + · + ·	· + + · · · + + +		+ +			· · · · · · · ·		+		· · · · · · · · · · · · · · · · · · ·	- - - - - - -	· · · ·	· + · · ·	+ + · · ·	+ + + + +				· · · ·					
Amphiglossa tomentosa Babiana cuneata Pelargonium grandicalcaratum Pelargonium crithmifolium Wiborgia sericea Colchicum cf. latifolium Crassula columnaris Crassula pyramidalis Tetragonia fruticosa Oxalis sp. 2 Pteronia cf. glomerata Othonna auriculifolia		· + 1 · + + · · ·	+ + + +	· + + · · · + + +		+ + - - - - - - - - - - - - - - - - - -		· · · · ·			+		· · · · · · · · · · · · · · · · · · ·		· · · ·	· + · · ·	+ + · ·	+ + + + +	. . .			• • • • • • • •	- - - - -				
Amphiglossa tomentosa Babiana cuneata Pelargonium grandicalcaratum Pelargonium crithmifolium Wiborgia sericea Colchicum cf. latifolium Crassula columnaris Crassula pyramidalis Tetragonia fruticosa Oxalis sp. 2 Pteronia cf. glomerata Othonna auriculifolia Crassula cf. cotyledonis		· + 1 + + ·	· + + · + · + · + ·	· + + · · · + + +			•	· · · · · ·	. .		+ +		· + · · · · · + · ·	- - - - - - -	· · · ·	· + · · · · ·	+ + · · ·	+ + + + + +		•		· · · · · · · · · · · · · · · · · · ·	· · · · ·			· · · · · · · · ·	•
Amphiglossa tomentosa Babiana cuneata Pelargonium grandicalcaratum Pelargonium crithmifolium Wiborgia sericea Colchicum cf. latifolium Crassula columnaris Crassula pyramidalis Tetragonia fruticosa Oxalis sp. 2 Pteronia cf. glomerata Othonna auriculifolia Crassula cf. cotyledonis Crassula umbella		· + 1 + + ·	· + + · + · + · + ·	· + + · · · + + +			•	· · · · · ·	·		+ +		+ - - + +	- - - - - - -	· · · ·	· + · · ·	+ + +	+ · · + · · + · · · ·	•		· · · · · · · · · · · · · · · · · · ·				· · · · · · · · · · · · · · · · · · ·	· · · · · · · · · · · · · · · · · · ·
Amphiglossa tomentosa Babiana cuneata Pelargonium grandicalcaratum Pelargonium crithmifolium Wiborgia sericea Colchicum cf. latifolium Crassula columnaris Crassula pyramidalis Tetragonia fruticosa Oxalis sp. 2 Pteronia cf. glomerata Othonna auriculifolia Crassula cf. cotyledonis Crassula umbella Hermannia amoena		· + 1 + + ·	· + + · + · + · + ·	· + + · · · + + +					· <u>· </u> + ·	· · · · · · · · · · · · · · · · · · ·	· · · · · · · · · · · · · · · · · · ·		+ · · + · · · · ·		· · · · · · · ·	· + · · · · · · · ·	+ + · · ·	+ + + + + +		· · · · ·	· · · · · · · · · · · · · · · · · · ·				· · · · · · · · · ·	· · · · · · · · · · · · · · · · · · ·
Amphiglossa tomentosa Babiana cuneata Pelargonium grandicalcaratum Pelargonium crithmifolium Wiborgia sericea Colchicum cf. latifolium Crassula columnaris Crassula pyramidalis Tetragonia fruticosa Oxalis sp. 2 Pteronia cf. glomerata Othonna auriculifolia Crassula cf. cotyledonis Crassula umbella		· + 1 + + ·	· + + · + · + · + ·	· + + · · · + + +		· · · · · · · · · · · · · · · · · · ·	· · + ·	· · · · · · · · · · · · · · · · · · ·	· · · · · · · · · · · · · · · · · · ·		+ +		· · · · · · · · · · · · · · · · · · ·	· + · · · · · · · ·	+ + · · ·	+ + + + + +							· · · · · · · · · · · · ·	· · · · ·

Eriocephalus purpureus				.		.					+	1			+			+ .		.			.
Euphorbia mauritanica				.		.					1.		. +		.		а	. +		.			.
Aloe microstigma	+			.		į .							. +		j .			+ +	li -				. İ.
Pelargonium karooicum				. i		i.						+			i .		+ -	+ .	11				.i
Pelargonium magenteum				Ì		i									1		+						
Asparagus sp.			•	ì	÷	; ;							+ .		+				11			•	
Lampranthus sp.	•	•	•	·	•		• •	•				+	. +		1	•		+ .		•	•	•	· -
	•	·	•	•	·		• •	•		:					1 .	·	•			•	·	·	·
Lotononis cf. falcata	•	·	•	·	•	ŀ	• •	•				÷	. +		1 .	·	•	. +		·	·	•	·
Albuca spiralis	•	•	·	•	·	Ι.	• •	·			.	+		•	•	•	•	. +		·	•	·	•
																			-				
Felicia filifolia	•	•	+	.	•	.	• •	•		a +	+	•	+ +	+	+	+	+ ·	+ +		•	•	•	•
Gazania heterochaeta				.		.				+ .		+	+ .	+	· ·	•		+ .					.
Monsonia crassicaule				.		.				+ .		+	+ +		.		+		1				.
Cotyledon orbiculata				.		.				. +	.			+	.		+	. +		.			.
Euphorbia rhombifolia				.		.				. +	.				1.			+ +	1				.
Heliophila cf. carnosa				.		ί.				. +	1.		+ .		Í.			. +	1	+			. 1
Leysera gnaphalodes				. i		i.				. +	ί.				i.			+.	li -				. i
Hermannia coccocarpa				Ì		ί.				+ .								. +					
nenna coccea pa			•	•	•	· ·	• •	•			<u> </u>	· ·	<u>· ·</u>	· ·	<u> </u>	-	· ·		<u> </u>			•	· ·
Puschia controcancula						. —					-	1	1		1 1				٦.				
Ruschia centrocapsula	•	•	·	· !	·		+ +		+ +		.				+					•	·	·	•
Euphorbia cf. tenax	•	·	•	·	•	+	. +	+			•	+	+ +	•	•	•	+			·	·	•	•
																			-				
Eriocephalus decussatus	•	•	•	a	+	a	+ 1		.+		1		+ +		a	•		+ .		•		•	•
Hirpicium alienatum		+		+	+	.	. +	+	+ .	+ +		+	+ +		· ·	•	+ ·	+ +					.
Eriocephalus grandiflora				+		+	+ +	+		. +		+	+ 1		.			+.	1				.
Eriospermum capense			+	.		+	. +		.+		+	+	+ +	+	+		+		1	.			.
Eriocephalus microphyllus	.		+	.		+			1 .	+ +	.		a +	+	+			+ .		.			.
Pelargonium abrotanifolia		+	+	.		Ι.			1 .		+		. +		+		+		1	.			.
Selago polygala		+	+	. i		i.			+ .	+ +	i		. +		i .			. +	li -				.i
Osteospermum sinuata			+	Ì	+	+				, + .	+		+ +					+ .					
Crassula deltoidea	•	+	•	·			• •	•	+ +	+ +	+		+ +		1.1	•		· ·		•	•	•	· -
Ornithoglossum undulatum	•	т	•	: 1	•		• •	•		T T 	T	т			1 .	•		. + + +		•	·	•	· -
-	•	ŀ	•	+ 	•	ŀ	• •	•			· ·	÷	. +	+	1 :	·	• •			·	·	•	·
Roepera pygmaeum	·	•	•	+	·	! •	• •	•	+ .			+	• •	·	+	·	•		11	·	·	•	· !
Crassula subaphylla	·	•	•	+	•	.	• •	•			+	·	• •		•	·		+ .		•	•	•	•
Bulbine torta	•	•	•	+	•	.	• •	•			•	+	• •	+	.	•	• •	+ .		•	•	•	•
Haemanthus coccineus				+		.	+ .				· .				1								
											_			•	-	•	•			•	•		
							-								1 -	•	•		_	•	·		
Pteronia pallens				.		<u> </u>							<u></u>		<u> </u>		<u>.</u>	<u></u> 	ינ ור	3			.
				· .							.	+								3 +		•	·
Bulbine sp.		•	•	· ·							.	+	· ·						i.	+	•	•	· ·
Bulbine sp. Ifloga glomerata	•			 	•				+	 				•	 	Ì	+ +			· ·
Bulbine sp. Ifloga glomerata Mesembryanthemum nodiflorum				. . .				•	 			+	 					 	I	+ + +			· · ·
Bulbine sp. Ifloga glomerata Mesembryanthemum nodiflorum Pelargonium sp. 2	•	· · ·		· · ·		 		 	 		+	 					 		+ + + +			· · ·
Bulbine sp. Ifloga glomerata Mesembryanthemum nodiflorum	•			· · · ·		. . .	 		 			+	 					 		+ + +		
Bulbine sp. Ifloga glomerata Mesembryanthemum nodiflorum Pelargonium sp. 2 Schismus barbatus				· ·			 					+	 					 		+ + + +			· · · · ·
Bulbine sp. Ifloga glomerata Mesembryanthemum nodiflorum Pelargonium sp. 2 Schismus barbatus Tylecodon reticulatus		· · · ·		· ·		· · · · · · · · · · · ·		 	 	+	· · · · · · · · ·				· · · · · · · · ·		+ + + + +			· · · ·
Bulbine sp. Ifloga glomerata Mesembryanthemum nodiflorum Pelargonium sp. 2 Schismus barbatus Tylecodon reticulatus Cheiridopsis namaquensis				· ·		+ · · · ·	· · · · · · · · · · · ·				+ .	· · · · · · · · ·		+ + + +		
Bulbine sp. Ifloga glomerata Mesembryanthemum nodiflorum Pelargonium sp. 2 Schismus barbatus Tylecodon reticulatus				· ·		· · · · · · · · · · · ·		 	 	+ · · · ·	· · · · · · · · ·					· · · · · · · · ·		+ + + + +		· · · ·	· · · · · · · · ·
Bulbine sp. Ifloga glomerata Mesembryanthemum nodiflorum Pelargonium sp. 2 Schismus barbatus Tylecodon reticulatus Cheiridopsis namaquensis				· ·		· · · · · · · · · · · ·		 	 		+ · · · ·	· · · · · · · · · · · ·				+ .	· · · · · · · · ·		+ + + + + +		· · · · · · · · · · · · · · · · · · ·	· · · · · · ·
Bulbine sp. Ifloga glomerata Mesembryanthemum nodiflorum Pelargonium sp. 2 Schismus barbatus Tylecodon reticulatus Cheiridopsis namaquensis				· ·		· · · · · · · · · · · · · · · · · · ·		 	 		+ · · · + +	· · · · · · · · · · · ·	· · · · ·		· · · ·	+ .	· · · · · · · · ·		+ + + + + +		· · · · · · · · ·	
Bulbine sp. Ifloga glomerata Mesembryanthemum nodiflorum Pelargonium sp. 2 Schismus barbatus Tylecodon reticulatus Cheiridopsis namaquensis Microloma sagittatum		•		· · ·			· · · · · · · · · · · · · · · · · · ·	· · · ·	 	 		+ · · · + +	· · · · · · · · · · · · + + · +	· · · · · ·		b	+ .	· · · · · · · · ·		+ + + + + +		· · · · · · · · · · ·	
Bulbine sp. Ifloga glomerata Mesembryanthemum nodiflorum Pelargonium sp. 2 Schismus barbatus Tylecodon reticulatus Cheiridopsis namaquensis Microloma sagittatum Ruschia spinosa		1		· · ·			· · · · · · · · · · · · · · · · · · ·		 	 		+ + + +	 + + + . b a	· · · · · ·	b	· · · · · · · · · · · · · · · · · · ·	· · · · · · · · ·		+ + + + + -		· · · · · · · · · · · · · · · · · · ·	
Bulbine sp. Ifloga glomerata Mesembryanthemum nodiflorum Pelargonium sp. 2 Schismus barbatus Tylecodon reticulatus Cheiridopsis namaquensis Microloma sagittatum Ruschia spinosa Tylecodon wallichii Leipoldtia schultzei		1 +		· · ·			· · · · · · · · · · · · · · · · · · ·	· · · · · ·	 + + 			+ · · + + +	· · · · · · · · · · · ·	· · · · · · · · · · · · · · · · · · ·		· · · · · · · · · · · · · · · · · · ·	· · · · · · · · · · · ·		+ + + + + + + + + + + + + + + + + + +		· · · · · · · · · · · · · · · · · · ·	
Bulbine sp. Ifloga glomerata Mesembryanthemum nodiflorum Pelargonium sp. 2 Schismus barbatus Tylecodon reticulatus Cheiridopsis namaquensis Microloma sagittatum Ruschia spinosa Tylecodon wallichii Leipoldtia schultzei Pteronia glauca		+ + 1		· · ·			· · · · · · · · · · · · · · · · · · ·	· · · · · ·	 	 		+ · · + + + 1 1	· ·	· · · · · · ·		· · · · · · · · · · · · · · · · · · ·	· · · · · · · · · · · · · · ·		+ + + + + + + + + + + + + + + + + + +		· · · · · · · · · · · · · · · · · · ·	
Bulbine sp. Ifloga glomerata Mesembryanthemum nodiflorum Pelargonium sp. 2 Schismus barbatus Tylecodon reticulatus Cheiridopsis namaquensis Microloma sagittatum Ruschia spinosa Tylecodon wallichii Leipoldtia schultzei Pteronia glauca Othonna rechingeri		+ + 1 +		· · ·			· · · · · · · · · · · · · · · · · · ·	· · · · · ·	 	 		+ + + + 1 1 +	· ·	· · · · · · · · · · · · ·		· · · · · · · · · · · · · · · · · · ·	· · · · · · · · · · · · · · ·		+ + + + + + + + + + + + + + + + + + +		· · · · · · · · · · · · · · · · · · ·	
Bulbine sp. Ifloga glomerata Mesembryanthemum nodiflorum Pelargonium sp. 2 Schismus barbatus Tylecodon reticulatus Cheiridopsis namaquensis Microloma sagittatum Ruschia spinosa Tylecodon wallichii Leipoldtia schultzei Pteronia glauca Othonna rechingeri Felicia cf. rogersii		+ + 1		· · ·			· · · · · · · · · · · · · · · · · · ·	· · · · · ·	 	 		+ + + + 1 1 +	· ·	· · · · · · · · · · · · ·		+ + a 1	· ·		+ + + + + + + + + + + + + + + + + + +		· · · · · · · · · · · · · · · · · · ·	
Bulbine sp. Ifloga glomerata Mesembryanthemum nodiflorum Pelargonium sp. 2 Schismus barbatus Tylecodon reticulatus Cheiridopsis namaquensis Microloma sagittatum Ruschia spinosa Tylecodon wallichii Leipoldtia schultzei Pteronia glauca Othonna rechingeri		+ + 1 +		· · ·			· · · · · · · · · · · · · · · · · · ·	· · · · · ·	 	 		+ + + + 1 1 +	<pre> + + + . b a + + + 1 + . .</pre>	· · · · · · · · · · · · ·		+ + a 1	· · · · · · · · · · · · · · ·		+ + + + + + + + + + + + + + + + + + +		· · · · · · · · · · · · · · · · · · ·	
Bulbine sp. Ifloga glomerata Mesembryanthemum nodiflorum Pelargonium sp. 2 Schismus barbatus Tylecodon reticulatus Cheiridopsis namaquensis Microloma sagittatum Ruschia spinosa Tylecodon wallichii Leipoldtia schultzei Pteronia glauca Othonna rechingeri Felicia cf. rogersii Tylecodon paniculatus		+ + 1 +	· · · · · · · · · · · · · · · · · · ·	· · · · · · · · · ·	· · · · · · ·	+ + + + + + +	· · + · · · · · · · · · · · · · · · · ·	 	 	 	+ · · + + + 1 1 + ·	· ·	· · · · · ·		· · · · · · · · · · · · · · · · · · ·	· ·		+ + + + + + + + + + + + + + + + + + +		· · · · · · · · · · · · · · · · · · ·	
Bulbine sp. Ifloga glomerata Mesembryanthemum nodiflorum Pelargonium sp. 2 Schismus barbatus Tylecodon reticulatus Cheiridopsis namaquensis Microloma sagittatum Ruschia spinosa Tylecodon wallichii Leipoldtia schultzei Pteronia glauca Othonna rechingeri Felicia cf. rogersii Tylecodon paniculatus Euryops lateriflorus		+ + 1 +	· · · · · · · · · · · · · · · · · · ·	· · · · a + + + + 1	· · · · · · · · · · · · · · · · · · ·		· ·	· · · · · · · · · · · · · · · · · · ·	 	 . + . + . + + a + + + a + + 		+ + + + 1 1 +	· ·	· · · · · · · · · · · · · · · · · · ·		· · · · · · · · · · · · · · · · · · ·	· · · · · · · · · · · · · · · · · · ·		+ + + + + + + + + + + + + + + + + + +		· · · · · · · · · · · · · · · · · · ·	
Bulbine sp. Ifloga glomerata Mesembryanthemum nodiflorum Pelargonium sp. 2 Schismus barbatus Tylecodon reticulatus Cheiridopsis namaquensis Microloma sagittatum Ruschia spinosa Tylecodon wallichii Leipoldtia schultzei Pteronia glauca Othonna rechingeri Felicia cf. rogersii Tylecodon paniculatus		+ + 1 +	· · · · · · · · · · · · · · · · · · ·	· · · · · · · · · ·	· · · · · · ·	+ + + + + + +	· · · · · · · · · · · · · · · · · · ·	 	 . + . + . + + a + + + a + + 		+ + + + 1 1 +	· ·	· · · · · · · · · · · · · · · · · · ·		· · · · · · · · · · · · · · · · · · ·	· ·		+ + + + + + + + + + + + + + + + + + +		· · · · · · · · · · · · · · · · · · ·	
Bulbine sp. Ifloga glomerata Mesembryanthemum nodiflorum Pelargonium sp. 2 Schismus barbatus Tylecodon reticulatus Cheiridopsis namaquensis Microloma sagittatum Ruschia spinosa Tylecodon wallichii Leipoldtia schultzei Pteronia glauca Othonna rechingeri Felicia cf. rogersii Tylecodon paniculatus Euryops lateriflorus Asparagus capensis		+ + 1 +	· · · · · · · · · · · · · · · · · · ·	· · · · a + + + + 1	· · · · · · · · · · · · · · · · · · ·		· ·	· · · · · · · · · · · · · · · · · · ·	 	 . + . + . + + a + + + a + + 		+ + + + 1 1 +	· ·	· · · · · · · · · · · · · · · · · · ·		· · · · · · · · · · · · · · · · · · ·	· · · · · · · · · · · · · · · · · · ·		+ + + + + + + + + + + + + + + + + + +		· · · · · · · · · · · · · · · · · · ·	
Bulbine sp. Ifloga glomerata Mesembryanthemum nodiflorum Pelargonium sp. 2 Schismus barbatus Tylecodon reticulatus Cheiridopsis namaquensis Microloma sagittatum Ruschia spinosa Tylecodon wallichii Leipoldtia schultzei Pteronia glauca Othonna rechingeri Felicia cf. rogersii Tylecodon paniculatus Euryops lateriflorus		+ + 1 +	· · · · · · · · · · · · · · · · · · ·	· · · · a + + + + 1	· · · · · · · · · · · · · · · · · · ·		· ·	· · · · · · · · · · · · · · · · · · ·	 	 . + . + . + + a + + + a + + 		+ + + + 1 1 +	· ·	· · · · · · · · · · · · · · · · · · ·		· · · · · · · · · · · · · · · · · · ·	· · · · · · · · · · · · · · · · · · ·		+ + + + + + + + + + + + + + + + + + +		· · · · · · · · · · · · · · · · · · ·	· · · · · · · · · ·
Bulbine sp. Ifloga glomerata Mesembryanthemum nodiflorum Pelargonium sp. 2 Schismus barbatus Tylecodon reticulatus Cheiridopsis namaquensis Microloma sagittatum Ruschia spinosa Tylecodon wallichii Leipoldtia schultzei Pteronia glauca Othonna rechingeri Felicia cf. rogersii Tylecodon paniculatus Euryops lateriflorus Asparagus capensis		+ + 1 +	· · · · · · · · · · · · · · · · · · ·	· · · · a + + + + 1	· · · · · · · · · · · · · · · · · · ·		· ·	· · · · · · · · · · · · · · · · · · ·	 	$ \ \cdot \ \cdot \\ \ \cdot \ \cdot \ \ \cdot \\ \ \cdot \ \cdot \ \ \cdot \ \ \cdot \\ \ \cdot \ \cdot \ \ \cdot \ \ \cdot \ \ \cdot \ \ \cdot \ \ \cdot \ \ \cdot \ \ \cdot \ \ \cdot \ \ \cdot \ \ \cdot \ \ \cdot \ \ \cdot \ \ \cdot \ \ \cdot \ \ \ \cdot \$		+ + + + 1 1 +	· ·	· · · · · · · · · · · · · · · · · · ·		· · · · · · · · · · · · · · · · · · ·	· · · · · · · · · · · · · · · · · · ·		+ + + + + + + + + + + + + + + + + + +		· · · · · · · · · · · · · · · · · · ·	· · · · · · · · · ·
Bulbine sp. Ifloga glomerata Mesembryanthemum nodiflorum Pelargonium sp. 2 Schismus barbatus Tylecodon reticulatus Cheiridopsis namaquensis Microloma sagittatum Ruschia spinosa Tylecodon wallichii Leipoldtia schultzei Pteronia glauca Othonna rechingeri Felicia cf. rogersii Tylecodon paniculatus Euryops lateriflorus Asparagus capensis Searsia lancea		+ + 1 +	· · · · · · · · · · · · · · · · · · ·	· · · · a + + + + 1	· · · · · · · · · · · · · · · · · · ·		· ·	· · · · · · · · · · · · · · · · · · ·	 	$ \ \cdot \ \cdot \\ \ \cdot \ \cdot \ \cdot \\ \ \cdot \ \cdot \ \cdot \\ \ \cdot \ \cdot \ \cdot \\ \ \cdot \ \cdot \ \cdot \\ \ \cdot \ \cdot \ \cdot \ \cdot \ \cdot \\ \ \cdot \ \cdot \ \cdot \ \cdot \ \cdot \ \cdot \ \cdot \ \cdot \ \cdot \$		+ + + + 1 1 +	· ·	· · · · · · · · · · · · · · · · · · ·		· · · · · · · · · · · · · · · · · · ·	· · · · · · · · · · · · · · · · · · ·		+ + + + + + + + + + + + + + + + + + +			
Bulbine sp. Ifloga glomerata Mesembryanthemum nodiflorum Pelargonium sp. 2 Schismus barbatus Tylecodon reticulatus Cheiridopsis namaquensis Microloma sagittatum Ruschia spinosa Tylecodon wallichii Leipoldtia schultzei Pteronia glauca Othonna rechingeri Felicia cf. rogersii Tylecodon paniculatus Euryops lateriflorus Asparagus capensis Searsia lancea Salvia disermas Melianthus comosus		+ + 1 +	· · · · · · · · · · · · · · · · · · ·	· · · · a + + + + 1	· · · · · · · · · · · · · · · · · · ·		· ·	· · · · · · · · · · · · · · · · · · ·	 	$ \ \cdot \ \cdot \\ \ \cdot \ \cdot \ \cdot \\ \ \cdot \ \cdot \ \cdot \\ \ \cdot \ \cdot \ \cdot \\ \ \cdot \ \cdot \ \cdot \\ \ \cdot \ \cdot \ \cdot \ \cdot \ \cdot \\ \ \cdot \ \cdot \ \cdot \ \cdot \ \cdot \ \cdot \ \cdot \ \cdot \ \cdot \$		+ + + + 1 1 +	· ·	· · · · · · · · · · · · · · · · · · ·		· · · · · · · · · · · · · · · · · · ·	· · · · · · · · · · · · · · · · · · ·		+ + + + + + + + + + + + + + + + + + +	· · · · · · · · · · · · · · · · · · ·	1	+ +
Bulbine sp. Ifloga glomerata Mesembryanthemum nodiflorum Pelargonium sp. 2 Schismus barbatus Tylecodon reticulatus Cheiridopsis namaquensis Microloma sagittatum Ruschia spinosa Tylecodon wallichii Leipoldtia schultzei Pteronia glauca Othonna rechingeri Felicia cf. rogersii Tylecodon paniculatus Euryops lateriflorus Asparagus capensis Searsia lancea Salvia disermas Melianthus comosus Arctotheca calendula		+ + 1 +	· · · · · · · · · · · · · · · · · · ·	· · · · a + + + + 1	· · · · · · · · · · · · · · · · · · ·		· ·	· · · · · · · · · · · · · · · · · · ·	 	 		+ + + + 1 1 +	· ·	· · · · · · · · · · · · · · · · · · ·		· · · · · · · · · · · · · · · · · · ·	· · · · · · · · · · · · · · · · · · ·		+ + + + + + + + + + + + + + + + + + +	· · · · · · · · · · · · · · · · · · ·	1 +	+
Bulbine sp. Ifloga glomerata Mesembryanthemum nodiflorum Pelargonium sp. 2 Schismus barbatus Tylecodon reticulatus Cheiridopsis namaquensis Microloma sagittatum Ruschia spinosa Tylecodon wallichii Leipoldtia schultzei Pteronia glauca Othonna rechingeri Felicia cf. rogersii Tylecodon paniculatus Euryops lateriflorus Asparagus capensis Searsia lancea Salvia disermas Melianthus comosus Arctotheca calendula Stachys rugosa		+ + 1 +	· · · · · · · · · · · · · · · · · · ·	· · · · a + + + + 1	· · · · · · · · · · · · · · · · · · ·		· ·	· · · · · · · · · · · · · · · · · · ·	 	$ \ \cdot \ \cdot \\ \ \cdot \ \cdot \ \cdot \\ \ \cdot \ \cdot \ \cdot \\ \ \cdot \ \cdot \ \cdot \\ \ \cdot \ \cdot \ \cdot \\ \ \cdot \ \cdot \ \cdot \ \cdot \ \cdot \\ \ \cdot \ \cdot \ \cdot \ \cdot \ \cdot \ \cdot \ \cdot \ \cdot \ \cdot \$		+ + + + 1 1 +	· ·	· · · · · · · · · · · · · · · · · · ·		· · · · · · · · · · · · · · · · · · ·	· · · · · · · · · · · · · · · · · · ·		+ + + + + + + + + + + + + + + + + + +	· · · · · · · · · · · · · · · · · · ·	1	+ + +
Bulbine sp. Ifloga glomerata Mesembryanthemum nodiflorum Pelargonium sp. 2 Schismus barbatus Tylecodon reticulatus Cheiridopsis namaquensis Microloma sagittatum Ruschia spinosa Tylecodon wallichii Leipoldtia schultzei Pteronia glauca Othonna rechingeri Felicia cf. rogersii Tylecodon paniculatus Euryops lateriflorus Asparagus capensis Searsia lancea Salvia disermas Melianthus comosus Arctotheca calendula Stachys rugosa Berkheya heterophylla		+ + 1 +	· · · · · · · · · · · · · · · · · · ·	· · · · a + + + + 1	· · · · · · · · · · · · · · · · · · ·		· ·	· · · · · · · · · · · · · · · · · · ·	 	 		+ + + + 1 1 +	· ·	· · · · · · · · · · · · · · · · · · ·		· · · · · · · · · · · · · · · · · · ·	· · · · · · · · · · · · · · · · · · ·		+ + + + + + + + + + + + + + + + + + +	· · · · · · · · · · · · · · · · · · ·	1 + +	+ +
Bulbine sp. Ifloga glomerata Mesembryanthemum nodiflorum Pelargonium sp. 2 Schismus barbatus Tylecodon reticulatus Cheiridopsis namaquensis Microloma sagittatum Ruschia spinosa Tylecodon wallichii Leipoldtia schultzei Pteronia glauca Othonna rechingeri Felicia cf. rogersii Tylecodon paniculatus Euryops lateriflorus Asparagus capensis Searsia lancea Salvia disermas Melianthus comosus Arctotheca calendula Stachys rugosa Berkheya heterophylla Pteronia sp. 2		+ + 1 +	· · · · · · · · · · · · · · · · · · ·	· · · · a + + + + 1	· · · · · · · · · · · · · · · · · · ·		· ·	· · · · · · · · · · · · · · · · · · ·	 	 		+ . + + + 1 1 +	· ·	· · · · · · · · · · · · · · · · · · ·		· · · · · · · · · · · · · · · · · · ·	· · · · · · · · · · · · · · · · · · ·		+ + + + + + + + + + + + + + + + + + +	· · · · · · · · · · · · · · · · · · ·	1 +	+ + +
Bulbine sp. Ifloga glomerata Mesembryanthemum nodiflorum Pelargonium sp. 2 Schismus barbatus Tylecodon reticulatus Cheiridopsis namaquensis Microloma sagittatum Ruschia spinosa Tylecodon wallichii Leipoldtia schultzei Pteronia glauca Othonna rechingeri Felicia cf. rogersii Tylecodon paniculatus Euryops lateriflorus Asparagus capensis Searsia lancea Salvia disermas Melianthus comosus Arctotheca calendula Stachys rugosa Berkheya heterophylla Pteronia sp. 2 Aristida adscensionis		+ + 1 +	· · · · · · · · · · · · · · · · · ·	· · · · a + + + + 1	· · · · · · · · · · · · · · · · · · ·		· ·	· · · · · · · · · · · · · · · · · · ·	 	$\begin{vmatrix} & \cdot & \cdot \\ & \cdot & \cdot \\ & \cdot & \cdot \\ & \cdot & \cdot \\ & \cdot & \cdot$		+ + + + 1 1 +	· ·	· · · · · · · · · · · · · · · · · · ·		· · · · · · · · · · · · · · · · · · ·	· · · · · · · · · · · · · · · · · · ·		+ + + + + + + + + + + + + + + + + + +		1 + +	+ + +
Bulbine sp.Ifloga glomerataMesembryanthemum nodiflorumPelargonium sp. 2Schismus barbatusTylecodon reticulatusCheiridopsis namaquensisMicroloma sagittatumRuschia spinosaTylecodon wallichiiLeipoldtia schultzeiPteronia glaucaOthonna rechingeriFelicia cf. rogersiiTylecodon paniculatusEuryops lateriflorusAsparagus capensisSearsia lanceaSalvia disermasMelianthus comosusArctotheca calendulaStachys rugosaBerkheya heterophyllaPteronia sp. 2Aristida adscensionisCotula coronopifolia		+ + 1 +	· · · · · · · · · · · · · · · · · ·	· · · · a + + + + 1	· · · · · · · · · · · · · · · · · · ·		· ·	· · · · · · · · · · · · · · · · · · ·	 	. .		+ . + + + 1 1 +	· ·	· · · · · · · · · · · · · · · · · · ·		· · · · · · · · · · · · · · · · · · ·	· · · · · · · · · · · · · · · · · · ·		+ + + + + + + + + + + + + + + + + + +	· · · · · · · · · · · · · · · · · · ·	1 + +	+ + +
Bulbine sp. Ifloga glomerata Mesembryanthemum nodiflorum Pelargonium sp. 2 Schismus barbatus Tylecodon reticulatus Cheiridopsis namaquensis Microloma sagittatum Ruschia spinosa Tylecodon wallichii Leipoldtia schultzei Pteronia glauca Othonna rechingeri Felicia cf. rogersii Tylecodon paniculatus Euryops lateriflorus Asparagus capensis Searsia lancea Salvia disermas Melianthus comosus Arctotheca calendula Stachys rugosa Berkheya heterophylla Pteronia sp. 2 Aristida adscensionis		+ + 1 +	· · · · · · · · · · · · · · · · · ·	· · · · a + + + + 1	· · · · · · · · · · · · · · · · · · ·		· ·	· · · · · · · · · · · · · · · · · · ·	 	$\begin{vmatrix} & \cdot & \cdot \\ & \cdot & \cdot \\ & \cdot & \cdot \\ & \cdot & \cdot \\ & \cdot & \cdot$		+ . + + + 1 1 +	· ·	· · · · · · · · · · · · · · · · · · ·		· · · · · · · · · · · · · · · · · · ·	· · · · · · · · · · · · · · · · · · ·		+ + + + + + + + + + + + + + + + + + +		1 + +	+ + +

Cyperus sp.		.			.	T								1		+		
Leysera tenella		İ .			Ι.	İ				Ι.								Í.					÷.		+		. li
Selago cf. albida		i.			İ.	i				i.			.					. i					÷.		+		. li
Wahlenbergia sp. 2					İ.	i				İ.								- i					÷		+		. li
Amsinckia retrorsa						i																	÷			+	
Erodium cicutarium	•	· ·	•	•		÷	• •	•	•		•			•	•	•	•	1	•	•	• •	•	1	•	•	+	·
Ballota africana	·	•	•	•		1	• •	•	•		•			•	•	•	•	•	•	•	• •	•	1	·	-		+
	·	•	·	•	· ·		• •	•	•	· ·	·		·	•	·	·	•	•	•	•	• •	·	4	·	•		
Gomphocarpus fruticosus	·	•	·	·	·	-	• •	•	•	ŀ	·		·	•	·	·	•	· !	•	•		·	4	·	•		+
Lasiopogon micropoides	·	•	·	·	ŀ·	!	• •	•	•	ŀ·	·	:	•	·	·	·	•	• !	•	•		·	1	·	•		+
Senecio cardaminifolius	•	•	·	·	·		• •	•	•	·	•	·	•	•	·	·	•	• !	•	•		•	1	•	•		+
Zaluzianskya minima	•	•	·	·	.	Ι	• •	•	·	.	·	.	•	•	·	·	•	·	•	•		·		·	•	•	+
																							-				
Vachellia karroo					.			•							+		а	1
Lycium horridum					.			•							+		+	.
Ruschia barnardii										+		+	
Moraea miniata		l .			Ι.	1				.		Ι.	.					1						+			+
Oxalis sp. 1		ί.			İ.	i				İ.		İ.	.			+		. i		+			i.			+	. li
·					•	•						•															<u> </u>
Chrysocoma ciliata		1	+			I.				1		I.	.					, I	+	b ·	+	+	1		1	1	+
Searsia undulata	+	1	'	·	¦ .	1	• •	•	•	¦ .	•	:		•	:	+	•		т		 + +	. '	1	• +	1		+
Oxalis pes-caprae	т		·	•	1 ·	1	• •	•	•		•			•		'						•	1.1		• +		+
	·	•	·	·	·	-	• •	•	•	ŀ	·	•	·	•	·	·	•		·		+ .	·	4	+	+	+	*
Nenax microphylla	·	•	·	·	! •	!	• •	•	•	·	+	! •	•	·	·	·	•	• !	•	+ •	+ .	+	1	·	+	•	·
Nemesia anisocarpa	•	•	·	·	·	1	• •	•	·	·	·	·	•	•	·	·	•	•	•	• •	+ .	·		+	•	+	·
Crassula rupestris	•	•	·	•	.	Ι		•	·	.	•	.	•	•	·	·	•	·	•	• •	+ .	+		•	•	•	+
Ehrharta delicatula		•			.			•	•	.		.	.				•	. I	+							+	+
Rhynchopsidium sessiliflorum					.			•		.		.	.					- I				+				+	+
Zaluzianskya cohabitans				 •	+.			.			+
																		-									
Ehrharta longiflora		Ι.			+	Ι	+ .			Ι.		.	.				+	.		а					+	1	+
Pentzia incana		ί.			il.	i	+ .			İ.		İ.	+		+		+	. i	+		+ .		÷.	+	+		. li
Oxalis obtusa		i.			il.	i	. +		+	i.		:	+				+	. i	+	а	. +		÷				. li -
	•	1.1	•	•	: I	÷		:	-		+							1		ŭ	•	•	1.1	•	•	•	
Friospermum paradovum																					+						
Eriospermum paradoxum Helichrysum leontonyx		•	•	•		ł	• •	+	•	·		·	•	•	+	_	•	•	•	•	. +	•••	-	•	•	•	
Helichrysum leontonyx	•	.	•	•	+		· ·	+			•		•	•		• +	• •	- 11			. + 	· .			+		
		.		• • •	1		· · · ·		+	. . .			·	•			• • +	- 11	•	+	. + 	· .		• • •	+	•	• •
Helichrysum leontonyx Cyphia digitata			•		+		· ·				•	+	.			+	+	- 11				· . ·			•		. .
Helichrysum leontonyx Cyphia digitata Galenia africana			· · ·		+		+ .		+ +			+	. 1			+	+ 1	. .		+ ·	+ +	· .		+	+ 1	а	1
Helichrysum leontonyx Cyphia digitata Galenia africana Heliophila variabilis		+	+		+ + .		· · · · · · · · ·				•	+	. 1 .			+	+	. .		+ ·		· .		+	•	a	+
Helichrysum leontonyx Cyphia digitata Galenia africana Heliophila variabilis Hermannia cuneifolia		1	+ +	· · ·	+		+ .					+ + . +	. 1			+ + +	+ 1	. .		+ ·	+ +	· . ·		• • • •	•	a	
Helichrysum leontonyx Cyphia digitata Galenia africana Heliophila variabilis Hermannia cuneifolia Lessertia frutescens		+	+		+ + .		+ .			· · · · ·		+ + . +	. 1 .			+ + +	+ 1	. .		+ ·	+ +	· . · · ·		+	•	a	+
Helichrysum leontonyx Cyphia digitata Galenia africana Heliophila variabilis Hermannia cuneifolia Lessertia frutescens Ursinia nana		+	+ +		+ + .		+ .			· · · · · ·		+ + . + +	1 . +			+ + + +	+ 1	. . + .		+ ·	+ +	· . · · · · · · + ·		• • • • • •	•	a	+
Helichrysum leontonyx Cyphia digitata Galenia africana Heliophila variabilis Hermannia cuneifolia Lessertia frutescens Ursinia nana Lycium cinereum		+	+ +		+ + .		+ .			· · · · · ·		+ + . + +	1 +			+ + + +	+ -	. . + .		+ ·	+ +	· . · ·		• • • • • •	•	a +	+
Helichrysum leontonyx Cyphia digitata Galenia africana Heliophila variabilis Hermannia cuneifolia Lessertia frutescens Ursinia nana		+	+ + + +		+ + .		+ .			· · · · · · ·		+ + . + + .	1 +			+ + + +	+ +	. . + .		+ ·	+ +	· · · · · · · · · · · · · · · · · · ·		• • • • • • • • •	•	a +	+ + ·
Helichrysum leontonyx Cyphia digitata Galenia africana Heliophila variabilis Hermannia cuneifolia Lessertia frutescens Ursinia nana Lycium cinereum		+	+ + + +		+ + .		+ .		+ + · · +		+ + + + + .	1 +	+ 		+ + + + + +	+	· · · · · · ·	+ · · · · · · · · · · · · · · · · · · ·	+ ·	+ + + . . + 	· + · + ·			1 + + +	a + +	+ + ·
Helichrysum leontonyx Cyphia digitata Galenia africana Heliophila variabilis Hermannia cuneifolia Lessertia frutescens Ursinia nana Lycium cinereum Tetragonia echinata		+	+ + + + +		+ + .		+ . + . + .		+ + · · +		+ + + + + .	1 +	+ 	• • • • • • •	+ + + + + +	+	· · · · · · ·	+ · · · · · · · · · · · · · · · · · · ·	+ · · · + +	+ + + . . + 	· + · + ·			1 + + +	a + +	+ + · · +
Helichrysum leontonyx Cyphia digitata Galenia africana Heliophila variabilis Hermannia cuneifolia Lessertia frutescens Ursinia nana Lycium cinereum Tetragonia echinata Cleretum papulosum		+	+ + + + +		+ + .		+ . + . + .		+ + · · +			1 +	+ 	· · · · · ·	+ + + + + +	+ + + + + + + + + + + + + + + + + + + +	· · · · · · ·	+ · · · · · · · · · · · · · · · · · · ·	+ · · · + +	+ + + . . + 	· + · + ·			1 + + +	a + + +	+ + · · +
Helichrysum leontonyx Cyphia digitata Galenia africana Heliophila variabilis Hermannia cuneifolia Lessertia frutescens Ursinia nana Lycium cinereum Tetragonia echinata Cleretum papulosum Diospyros austro-africana		+	+ + + + +		+ + .		+ . + . + .		+ + · · +		· · · · ·		· 1 · · · · · · · ·	+ + 	· · · · · · · · · · · · · · · · · · ·	+ + + + + + +	+ + + + + + + + + + + + + + + + + + + +	· · · · · · · ·	+ · · · · · · · · · · · · · · · · · · ·	+ · · · + +	+ + + . . + 	· + · + ·			1 + + + +	a + + +	+ + + + + +
Helichrysum leontonyx Cyphia digitata Galenia africana Heliophila variabilis Hermannia cuneifolia Lessertia frutescens Ursinia nana Lycium cinereum Tetragonia echinata Cleretum papulosum Diospyros austro-africana Asparagus retrofractus	+	+	+ + + + +		+ + .		+ . + . + . + .		+ + - + -		· · · · ·		· 1 · · · · · · · ·	+ + 	· · · · · · · · ·	+ + + + + + + + + + + + + + + + + + + +	+	· · · · · · · ·	+ · · · · · · · · · · · · · · · · · · ·	+ · · · + +	+ + + . . + 	· + · + ·		+	1 + + +	a • + + + +	+ + + + + +
Helichrysum leontonyx Cyphia digitata Galenia africana Heliophila variabilis Hermannia cuneifolia Lessertia frutescens Ursinia nana Lycium cinereum Tetragonia echinata Cleretum papulosum Diospyros austro-africana	+ +	+	+ + + + +		+ + .		+ . + . + . + .		+ + - + -		· · · · ·	+ + + + + . . .	· 1 · · · · · · ·	+ - - - - - - - -	· · · · · · · · ·	+ + + + + + + + + + + + + + + + + + + +	+	· · · · · · · ·	+ · · · · · · · · · · · · · · · · · · ·	+ · · · + +	+ + + . . + 	· + · + ·		+	1 + + +	a • + + + +	+ + + + + + +
Helichrysum leontonyx Cyphia digitata Galenia africana Heliophila variabilis Hermannia cuneifolia Lessertia frutescens Ursinia nana Lycium cinereum Tetragonia echinata Cleretum papulosum Diospyros austro-africana Asparagus retrofractus Helichrysum revolutum	+ +	+	+ + + + +		+ + .		+ . + . + . + .		+ + - + -		· · · · ·	+ +	· 1 · · · · · · ·	+ - - - - - - - -	· · · · · · · ·	+ + + + + + + + + + + + + + + + + + + +	+	· · · · · · · ·	+ · · · · · · · · · · · · · · · · · · ·	+ · · · + +	+ + + . . + 	· + · + ·		+	1 + + +	a • + + + +	+ + + + + + +
Helichrysum leontonyx Cyphia digitata Galenia africana Heliophila variabilis Hermannia cuneifolia Lessertia frutescens Ursinia nana Lycium cinereum Tetragonia echinata Cleretum papulosum Diospyros austro-africana Asparagus retrofractus Helichrysum revolutum	+ +		+ + + + +		+ + .		+ . + . + . + .		+ + - + -		· · · · ·	+ +	· 1 · · · · · · · ·	+ - - - - - - - -	· · · · · · · · · · ·	+ + + + + + + + + + + + + + + + + + + +	+	· · · · · · · ·	+ · · · · · · · · · · · · · · · · · · ·	+ · · · + +	+ + + . . + 	· + · + ·		+	1 + + +	a • + + + +	+ + + + + + +
Helichrysum leontonyx Cyphia digitata Galenia africana Heliophila variabilis Hermannia cuneifolia Lessertia frutescens Ursinia nana Lycium cinereum Tetragonia echinata Cleretum papulosum Diospyros austro-africana Asparagus retrofractus Helichrysum revolutum Cyanella sp. Manochlamys albicans	+ +		+ + + + +		+ + .		+ . + . + . + .		+ + - + -		· · · · ·	+ +	1 	+ - - - - - - - -	· · · · · · · ·	+ + + + + + + + + + + + + + + + + + + +	+	· · · · · · · ·	+ · · · · · · · · · · · · · · · · · · ·	+ · · · + +	+ + + . . + 	· + · + ·		+	1 + + +	a • + + + +	+ + + + + + +
Helichrysum leontonyx Cyphia digitata Galenia africana Heliophila variabilis Hermannia cuneifolia Lessertia frutescens Ursinia nana Lycium cinereum Tetragonia echinata Cleretum papulosum Diospyros austro-africana Asparagus retrofractus Helichrysum revolutum Cyanella sp. Manochlamys albicans Pelargonium minimum	+ +		+ + + + +		+ + .		+ . + . + . + .		+ + - + -		· · · · ·	+ +	· 1 · · · · · · · ·	+ - - - - - - - -	· · · · · · · · · · ·	+ + + + + + + + + + + + + + + + + + + +	+	· · · · · · · ·	+ · · · · · · · · · · · · · · · · · · ·	+ · · · + +	+ + + . . + 	· + · + ·		+	1 + + +	a • + + + +	+ + + + + + +
Helichrysum leontonyx Cyphia digitata Galenia africana Heliophila variabilis Hermannia cuneifolia Lessertia frutescens Ursinia nana Lycium cinereum Tetragonia echinata Cleretum papulosum Diospyros austro-africana Asparagus retrofractus Helichrysum revolutum Cyanella sp. Manochlamys albicans Pelargonium minimum Colchicum cuspidata	+ +		+ + + + +		+ + .		+ . + . + . + .		+ + - + -		· · · · ·	+ +	· 1 · · · · · · · ·	+ - - - - - - -	· · · · · · · · · · · · · · · · · · ·	+ + + + + + + + + + + + + + + + + + + +	+	· · · · · · · ·	+ · · · · · · · · · · · · · · · · · · ·	+ · · · + +	+ + + . . + 	· + · + ·		+	1 + + +	a • + + + +	+ + + + + + +
Helichrysum leontonyx Cyphia digitata Galenia africana Heliophila variabilis Hermannia cuneifolia Lessertia frutescens Ursinia nana Lycium cinereum Tetragonia echinata Cleretum papulosum Diospyros austro-africana Asparagus retrofractus Helichrysum revolutum Cyanella sp. Manochlamys albicans Pelargonium minimum Colchicum cuspidata Ornithoglossum vulgare	+ +		+ + + + +		+ + .		+ . + . + . + .		+ + - + -		· · · · ·	+ +	· 1 · · · · · · · ·	+ - - - - - - -	· · · · · · · · · · ·	+ + + + + + + + + + + + + + + + + + + +	+	· · · · · · · ·	+ · · · · · · · · · · · · · · · · · · ·	+ · · · + +	+ + + . . + 	· + · + ·		+	1 + + +	a • + + + +	+ + + + + + +
Helichrysum leontonyx Cyphia digitata Galenia africana Heliophila variabilis Hermannia cuneifolia Lessertia frutescens Ursinia nana Lycium cinereum Tetragonia echinata Cleretum papulosum Diospyros austro-africana Asparagus retrofractus Helichrysum revolutum Cyanella sp. Manochlamys albicans Pelargonium minimum Colchicum cuspidata Ornithoglossum vulgare Plantago cafra	+ +		+ + + + +		+ + .		+ . + . + . + .		+ + - + -		· · · · ·	+ +	· 1 · · · · · · · ·	+ - - - - - - -	· · · · · · · · · · · · · · · · · · ·	+ + + + + + + + + + + + + + + + + + + +	+	· · · · · · · ·	+ · · · · · · · · · · · · · · · · · · ·	+ · · · + +	+ + + . . + 	· + · + ·		+	1 + + +	a • + + + +	+ + + + + + +
Helichrysum leontonyx Cyphia digitata Galenia africana Heliophila variabilis Hermannia cuneifolia Lessertia frutescens Ursinia nana Lycium cinereum Tetragonia echinata Cleretum papulosum Diospyros austro-africana Asparagus retrofractus Helichrysum revolutum Cyanella sp. Manochlamys albicans Pelargonium minimum Colchicum cuspidata Ornithoglossum vulgare Plantago cafra Mesembryanthemum noctiflorum	+ +		+ + + + +		+ + .		+ . + . + . + .		+ + - + -		· · · · ·	+ +	· 1 · · · · · · · ·	+ - - - - - - -	· · · · · · · · · · · · · · · · · · ·	+ + + + + + + + + + + + + + + + + + + +	+	· · · · · · · ·	+ · · · · · · · · · · · · · · · · · · ·	+ · · · + +	+ + + . . + 	· + · + ·		+	1 + + +	a • + + + +	+ + + + + + +
Helichrysum leontonyx Cyphia digitata Galenia africana Heliophila variabilis Hermannia cuneifolia Lessertia frutescens Ursinia nana Lycium cinereum Tetragonia echinata Cleretum papulosum Diospyros austro-africana Asparagus retrofractus Helichrysum revolutum Cyanella sp. Manochlamys albicans Pelargonium minimum Colchicum cuspidata Ornithoglossum vulgare Plantago cafra Mesembryanthemum noctiflorum Colchicum volutare	+ +		+ + + + +		+ + .		+ . + . + . + .		+ + - + -		· · · · ·	+ +	· 1 · · · · · · · ·	+ - - - - - - -	· · · · · · · · · · · · · · · · · · ·	+ + + + + + + + + + + + + + + + + + + +	+	· · · · · · · ·	+ · · · · · · · · · · · · · · · · · · ·	+ · · · + +	+ + + . . + 	· + · + ·		+	1 + + +	a • + + + +	+ + + + + + +
Helichrysum leontonyx Cyphia digitata Galenia africana Heliophila variabilis Hermannia cuneifolia Lessertia frutescens Ursinia nana Lycium cinereum Tetragonia echinata Cleretum papulosum Diospyros austro-africana Asparagus retrofractus Helichrysum revolutum Cyanella sp. Manochlamys albicans Pelargonium minimum Colchicum cuspidata Ornithoglossum vulgare Plantago cafra Mesembryanthemum noctiflorum Colchicum volutare Asparagus asparagoides	+ +		+ + + + +		+ + .		+ . + . + . + .		+ + - + -		· · · · ·	+ +	· 1 · · · · · · · ·	+ - - - - - - - -	· · · · · · · · · · · · · · · · · · ·	+ + + + + + + + + + + + + + + + + + + +	+	· · · · · · · ·	+ · · · · · · · · · · · · · · · · · · ·	+ · · · + +	+ + + . . + 	· + · + ·		+	1 + + +	a • + + + +	+ + + + + + +
Helichrysum leontonyx Cyphia digitata Galenia africana Heliophila variabilis Hermannia cuneifolia Lessertia frutescens Ursinia nana Lycium cinereum Tetragonia echinata Cleretum papulosum Diospyros austro-africana Asparagus retrofractus Helichrysum revolutum Cyanella sp. Manochlamys albicans Pelargonium minimum Colchicum cuspidata Ornithoglossum vulgare Plantago cafra Mesembryanthemum noctiflorum Colchicum volutare	+ +		+ + + + +		+ + .		+ . + . + . + .		+ + - + -		· · · · ·	+ +	· 1 · · · · · · · ·	+ - - - - - - - -	· · · · · · · · · · · · · · · · · · ·	+ + + + + + + + + + + + + + + + + + + +	+	· · · · · · · ·	+ · · · · · · · · · · · · · · · · · · ·	+ · · · + +	+ + + . . + 	· + · + ·		+	1 + + +	a • + + + +	+ + + + + + +
Helichrysum leontonyx Cyphia digitata Galenia africana Heliophila variabilis Hermannia cuneifolia Lessertia frutescens Ursinia nana Lycium cinereum Tetragonia echinata Cleretum papulosum Diospyros austro-africana Asparagus retrofractus Helichrysum revolutum Cyanella sp. Manochlamys albicans Pelargonium minimum Colchicum cuspidata Ornithoglossum vulgare Plantago cafra Mesembryanthemum noctiflorum Colchicum volutare Asparagus asparagoides	+ +		+ + + + +		+ + .		+ . + . + . + .		+ + - + -		· · · · ·	+ +	· 1 · · · · · · · ·	+ - - - - - - - -	· · · · · · · · · · · · · · · · · · ·	+ + + + + + + + + + +	+	· · · · · · · ·	+ · · · · · · · · · · · · · · · · · · ·	+ · · · + +	+ + + . . + 	· + · + ·		+	1 + + +	a • + + + +	+ + + + + + +
Helichrysum leontonyx Cyphia digitata Galenia africana Heliophila variabilis Hermannia cuneifolia Lessertia frutescens Ursinia nana Lycium cinereum Tetragonia echinata Cleretum papulosum Diospyros austro-africana Asparagus retrofractus Helichrysum revolutum Cyanella sp. Manochlamys albicans Pelargonium minimum Colchicum cuspidata Ornithoglossum vulgare Plantago cafra Mesembryanthemum noctiflorum Colchicum volutare Asparagus asparagoides Fingerhuthia africana	+ +		+ + + + +		+ + .		+ . + . + . + .		+ + - + -		· · · · ·	+ + <td< th=""><th>· 1 · · · · · · · ·</th><th>+ - - - - - - - -</th><th>· · · · · · · · · · · · · · · · · · ·</th><th>+ + + + + + + + + + +</th><th>+</th><th>· · · · · · · · </th><th>+ · · · · · · · · · · · · · · · · · · ·</th><th>+ · · · + +</th><th>+ + + . . + </th><th>· + · + ·</th><th></th><th>+</th><th>1 + + +</th><th>a • + + + +</th><th>+ + + + + + + </th></td<>	· 1 · · · · · · · ·	+ - - - - - - - -	· · · · · · · · · · · · · · · · · · ·	+ + + + + + + + + + +	+	· · · · · · · ·	+ · · · · · · · · · · · · · · · · · · ·	+ · · · + +	+ + + . . + 	· + · + ·		+	1 + + +	a • + + + +	+ + + + + + +
Helichrysum leontonyxCyphia digitataGalenia africanaHeliophila variabilisHermannia cuneifoliaLessertia frutescensUrsinia nanaLycium cinereumTetragonia echinataCleretum papulosumDiospyros austro-africanaAsparagus retrofractusHelichrysum revolutumCyanella sp.Manochlamys albicansPelargonium minimumColchicum cuspidataOrnithoglossum vulgarePlantago cafraMesembryanthemum noctiflorumColchicum volutareAsparagus asparagoidesFingerhuthia africanaStachys lamarckiiPentameris airoides	+ +		+ + + + +		+ + .		+ . + . + . + .		+ + - + -		· · · · ·	+ + <td< th=""><th></th><th>+ - - - - - - - -</th><th>· · · · · · · · · · · · · · · · · · ·</th><th>+ + + + + + + + + + +</th><th>+</th><th>· · · · · · · · </th><th>+ · · · · · · · · · · · · · · · · · · ·</th><th>+ · · · + +</th><th>+ + + . . + </th><th>· + · + ·</th><th></th><th>+</th><th>1 + + +</th><th>a • + + + +</th><th>+ + + + + + + </th></td<>		+ - - - - - - - -	· · · · · · · · · · · · · · · · · · ·	+ + + + + + + + + + +	+	· · · · · · · ·	+ · · · · · · · · · · · · · · · · · · ·	+ · · · + +	+ + + . . + 	· + · + ·		+	1 + + +	a • + + + +	+ + + + + + +
Helichrysum leontonyxCyphia digitataGalenia africanaHeliophila variabilisHermannia cuneifoliaLessertia frutescensUrsinia nanaLycium cinereumTetragonia echinataCleretum papulosumDiospyros austro-africanaAsparagus retrofractusHelichrysum revolutumCyanella sp.Manochlamys albicansPelargonium minimumColchicum cuspidataOrnithoglossum vulgarePlantago cafraMesembryanthemum noctiflorumColchicum volutareAsparagus asparagoidesFingerhuthia africanaStachys lamarckii	+ +		+ + + + +		+ + .		+ . + . + . + .		+ + - + -		· · · · ·	+ + <td< th=""><th></th><th>+ - - - - - - - -</th><th>· · · · · · · · · · · · · · · · · · ·</th><th>+ + + + + + + + + + +</th><th>+</th><th>· · · · · · · · </th><th>+ · · · · · · · · · · · · · · · · · · ·</th><th>+ · · · + +</th><th>+ + + . . + </th><th>· + · + ·</th><th></th><th>· · · · · · · · · · · · · · · · · · ·</th><th>1 + + +</th><th>a • + + + +</th><th>+ + + + + + + </th></td<>		+ - - - - - - - -	· · · · · · · · · · · · · · · · · · ·	+ + + + + + + + + + +	+	· · · · · · · ·	+ · · · · · · · · · · · · · · · · · · ·	+ · · · + +	+ + + . . + 	· + · + ·		· · · · · · · · · · · · · · · · · · ·	1 + + +	a • + + + +	+ + + + + + +

APPENDIX D

TERRAIN OF SOME OF THE SUBSTATIONS AND CONSTRUCTION SITES



Figure D1: Terrain at Substation 1 (mid-plateau).



Figure D2: Terrain at Substation 2 (mid-plateau).



Figure D3: Near Substation 3 (upper-plateau).



Figure D4: Construction site 3 (plains).



Figure D5: Construction site 2 (plains).



Figure D6: Mountain crest with one of the four communication towers.

APPENDIX E

ACCESS ROAD TO KUDUSBERG SITE FROM THE NORTH

Pictures are taken every few hundred metres from the turn-off at the northern R356 road between Sutherland and Ceres, southwards towards the Koedoesberg and Oliviersberg mountain ranges. The current road ends at the communication tower. The road runs next to the drainage line on the plains with a few crossings of the line.



P1 Plain at start of proposed access road.



P2 Plain.



P3 Plain next to drainage line.



P4 Plain.



P5 Crossing of drainage line.



P6 Plain.



Ρ7 Plain.



P8 Plain.



Crossing of drainage line.



P10 Plain.



P11 Plain.



P12 Plain.




P13 Plain.



P14 Plain before crossing of drainage line.



P15 Plain.



Lower slope.



P17 Midslope.



P18 Upper plateau.



P19 Upper slope and plateau.



P20 End of current access road to plateau with wind measurement mast.

APPENDIX F

SPECIALISTS CVs AND EXPERTISE

Curriculum vitae: Noel van Rooyen

1. Curriculum Vitae

Surname	Van Rooyen
First names	Noel
ID number	501225 5034 084
Citizenship	South African
	Ekotrust CC
	7 St George Street
Business address	Lionviham 7130
	Somerset West
	South Africa
Mobile	082 882 0886
e-mail	noel@ekotrust.co.za
Current position	Member of Ekotrust cc
Professional registration	Botanical Scientist : Pr.Sci.Nat; Reg no. 401430/83

Academic qualifications include BSc (Agric), BSc (Honours), MSc (1978) and DSc degrees (1984) in Plant Ecology at the University of Pretoria, South Africa. Until 1999 I was Professor in Plant Ecology at the University of Pretoria and at present I am a member of Ekotrust cc.

2. Publications

I am the author/co-author of 123 peer reviewed research publications in national and international scientific journals and was supervisor or co-supervisor of 9 PhD and 33 MSc students. More than 300 projects were undertaken by Ekotrust cc as consultant over a period of more than 28 years.

Books

VAN ROOYEN, N. 2001. *Flowering plants of the Kalahari dunes*. Ekotrust CC, Pretoria. (In collaboration with H. Bezuidenhout & E. de Kock).

Author/co-author of various chapters on the Savanna and Grassland Biomes in: (1) LOW, B. & REBELO, A.R. 1996. *Vegetation types of South Africa, Lesotho and Swaziland*, Department of Environmental Affairs and Tourism, Pretoria. (2) KNOBEL, J. (Ed.) 1999, 2006. *The Magnificent Natural Heritage of South Africa*. (Chapters on the Kalahari and Lowveld). (3) VAN DER WALT, P.T. 2010. **Bushveld.** Briza, Pretoria. (Chapter on

Sour Bushveld). (4) BOTHMA, J. du P. & DU TOIT, J.G. (Eds). 2016. *Game Ranch Management*. 5th edition. Van Schaik, Pretoria.

Co-editor: BOTHMA, J. du P. & VAN ROOYEN, N. (eds). 2005. *Intensive wildlife production in southern Africa*. Van Schaik, Pretoria.

3. Ekotrust CC: Core Services

Ekotrust CC specializes in vegetation surveys, classification and mapping, wildlife management, wildlife production and economic assessments, vegetation ecology, veld condition assessment, carrying capacity, biodiversity assessments, rare species assessments, carbon pool assessments and alien plant management.

4. Examples of research projects

Numerous vegetation surveys and vegetation impact assessments for Baseline, Scoping and Environmental Impact Assessments (EIA's) were made both locally and internationally.

Numerous projects have been undertaken in game ranches and conservation areas covering aspects such as vegetation surveys, range condition assessments and wildlife management. Of note is the Kgalagadi Transfrontier Park; iSimangaliso Wetland Park, Ithala Game Reserve, Phinda Private Game Reserve, Mabula Game Reserve, Tswalu Kalahari Desert Reserve, Maremani Nature Reserve and Associate Private Nature Reserve (previously Timbavati, Klaserie & Umbabat Private Game Reserve).

Involvement in various research programmes: vegetation of the northern Kruger National Park, Savanna Ecosystem Project at Nylsvley, Limpopo; Kuiseb River Project (Namibia); Grassland Biome Project; Namaqualand and Kruger Park Rivers Ecosystem research programme.

5. Selected references of projects done by Ekotrust CC

- VAN ROOYEN, N., THERON, G.K., BREDENKAMP, G.J., VAN ROOYEN, M.W., DEUTSCHLäNDER, M. & STEYN, H.M. 1996. *Phytosociology, vegetation dynamics and conservation of the southern Kalahari*. Final report: Department of Environmental Affairs & Tourism, Pretoria.
- VAN ROOYEN, N. 1999 & 2017. The vegetation types, veld condition and game of Tswalu Kalahari Desert Reserve.
- VAN ROOYEN, N. 2000. Vegetation survey and mapping of the Kgalagadi Transfrontier Park. Peace Parks Foundation, Stellenbosch.
- VAN ROOYEN, N, VAN ROOYEN, M.W. & GROBLER, A. 2004. Habitat evaluation and stocking rates for wildlife and livestock PAN TRUST Ranch, Ghanzi, Botswana.
- VAN ROOYEN, N. 2004. Vegetation and wildlife of the Greater St Lucia Wetland Park, KZN.
- VAN ROOYEN, N. & VAN ROOYEN, M.W. 2008. Vegetation classification, habitat evaluation and wildlife management of the proposed Royal Big Six Nsubane-Pongola Transfrontier Park, Swaziland. Ekotrust cc.
- VAN ROOYEN, N., VAN DER MERWE, H. & Van Rooyen, M.W. 2011. The vegetation of Vaalputs. Report to NECSA.
- VAN ROOYEN, M.W. & VAN ROOYEN, N. 2013. Carbon in the woody vegetation in the Mayoko area, epublic of Congo. Report to Flora, Fauna & Man Ecological Consultants.
- VAN ROOYEN, M.W. & VAN ROOYEN, N. 2013. Resource assessment of *Elephantorrhiza elephantina* on farms (or portions) of Abbey, Tweed, Concordia and Bellville, Northern Cape. Report to CSIR.
- VAN ROOYEN, M.W. & VAN ROOYEN, N. & VAN DEN BERG, H. 2016. Kathu Bushveld study: Research offset for first development phase of Adams Solor Energy Facility. Project conducted for Department of Environment and Nature Conservation Northern Cape (DENC) and the Department of Agriculture, Forestry and Fisheries (DAFF).
- VAN ROOYEN, N. & VAN ROOYEN, M.W. 2016. Ecological evaluation of the farm Springbokoog in the Van Wyksvlei region of Northern Cape, including a habitat assessment for the introduction of black

rhinoceros. Ekotrust cc.

1. Selected publications

- VAN ROOYEN, N. 1978. A supplementary list of plant species for the Kruger National Park from the Pafuri area. *Koedoe* 21: 37 46.
- VAN ROOYEN, N., THERON, G.K. & GROBBELAAR, N. 1981. A floristic description and structural analysis of the plant communities of the Punda Milia Pafuri Wambiya area in the Kruger National Park, Republic of South Africa. 2. The sandveld communities. *JI S. Afr. Bot.* 47: 405 449.
- VAN ROOYEN, N., THERON, G.K. & GROBBELAAR, N. 1986. The vegetation of the Roodeplaat Dam Nature Reserve. 4. Phenology and climate. *S. Afr. J. Bot*. 52: 159 166.
- VAN ROOYEN, N., BREDENKAMP, G.J. & THERON, G.K. 1991. Kalahari vegetation: Veld condition trends and ecological status of species. *Koedoe* 34: 61 72.
- VAN ROOYEN, N. BREDENKAMP, G.J., THERON, G.K., BOTHMA, J. DU P. & LE RICHE, E.A.N. 1994. Vegetational gradients around artificial watering points in the Kalahari Gemsbok National Park. *J. Arid Environ*. 26: 349-361.
- STEYN, H.M., VAN ROOYEN, N., VAN ROOYEN, M.W. & THERON, G.K. 1996. The phenology of Namaqualand ephemeral species: the effect of sowing date. *J. Arid Environ*. 32: 407 420.
- JELTSCH, F., MILTON, S.J., DEAN, W.R.J. & VAN ROOYEN, N. 1997. Analyzing shrub encroachment in the southern Kalahari: a grid-based modelling approach. *Journal of Applied Ecology* 34 (6): 1497 1509.
- VAN ROOYEN, N. & VAN ROOYEN, M.W. 1998. Vegetation of the south-western arid Kalahari: an overview. *Trans. Roy. Soc. S. Afr.* 53: 113 -140.
- DE VILLIERS, A.J., VAN ROOYEN, M.W., THERON, G.K. & VAN ROOYEN, N. 1999. Vegetation diversity of the Brand-se-Baai coastal dune area, West Coast, South Africa: a pre-mining benchmark survey for rehabilitation. *Land Degradation & Development* 10: 207 224.
- VAN ESSEN, L.D., BOTHMA, J. DU P., VAN ROOYEN, N. & TROLLOPE, W.S.W. 2002. Assessment of the woody vegetation of Ol Choro Oiroua, Masai Mara, Kenya. *Afr. J. Ecol.* 40: 76 83.
- MATTHEWS, W.S., VAN WYK, A.E., VAN ROOYEN, N. & BOTHA, G.A. 2003. Vegetation of the Tembe Elephant Park, Maputaland, South Africa. *South African Journal of Botany* 67: 573-594.
- BOTHMA, J. DU P., VAN ROOYEN, N. & VAN ROOYEN, M.W. 2004. Using diet and plant resources to set wildlife stocking densities in African savannas. *Wildlife Society Bulletin* 32 (3): 840-851.
- VAN ROOYEN, M.W., THERON, G.K., VAN ROOYEN, N., JANKOWITZ, W.J. & MATTHEWS, W.S. 2004. Mysterious circles in the Namib Desert: review of hypotheses on their origin. *Journal of Arid Environments* 57: 467-48.
- STEENKAMP, J.C. VOGEL, A., VAN ROOYEN, N., & VAN ROOYEN, M.W. 2008. Age determination of *Acacia* erioloba trees in the Kalahari. *Journal of Arid Environments* 72: 302 313.
- VAN DER MERWE, H., VAN ROOYEN, M.W. & VAN ROOYEN, N. 2008. Vegetation of the Hantam-Tanqua-Roggeveld subregion, South Africa Part 2. Succulent Karoo Biome-related vegetation. *Koedoe* 50: 160-183.
- VAN ROOYEN, M.W., VAN ROOYEN, N. & BOTHMA, J. DU P. 2008. Landscapes in the Kalahari Gemsbok National Park, South Africa. *Koedoe:* 50: 32-41.
- VAN ROOYEN, M.W., HENSTOCK, R., VAN ROOYEN. N. & VAN DER MERWE, H. 2010. Plant diversity and flowering displays on old fields in the arid Namaqua National Park, South Africa. *Koedoe* 52: Art. #1004, 7 pages. DOI: 10.4102/koedoe.v52i1.1004.
- VAN ROOYEN, M.W., LE ROUX, A., GELDENHUYS, C., VAN ROOYEN, N., BROODRYK, N. & VAN DER MERWE, H. 2015. Long-term vegetation dynamics (40 yr) in the Succulent Karoo South Africa: effects of rainfall and grazing. *Applied Vegetation Science* 18: 311-322.
- VAN ROOYEN, M.W., VAN ROOYEN, N., ORBAN, B., GAUGRIS, B., MOUTSAMBOTÉ, J.M., NSONGOLA' G. & MIABANGANA, E.S. 2016. Floristic composition, diversity and stand structure of the forest communities in the Kouilou Département, Republic of Congo. *Tropical Ecology*: 54: 805-824.

Curriculum vitae: Gretel van Rooyen

Surname	Van Rooyen	Maiden name	Rösch					
First names	Margaretha Wilhelmine							
ID number	5004130033084	Citizenship	South African					
Home address	7 St George Street Lionviham 7130 Somerset West	Work address	Department of Botany University of Pretoria Pretoria 0002 South Africa					
Mobile	072 0253386							
e-mail	gretel@ekotrust.co.za							
Current position	Honorary Professor in Plant E Scientific advisor - Ekotrust c							
Academic qualifications	BSc; BSc (Hons), HNOD, MSc (Botany), PhD (Plant ecology)							

1. Biographical information

2. Publications

I am author / co-author of more than 100 peer reviewed research publications and have presented / copresented more than 100 posters or papers at international and national conferences. Five PhD-students and 29 Masters students have completed their studies under my supervision / co-supervision. I have co-authored a book as part of a series on the Adaptations of Desert Organisms by Springer Verlag (Van Rheede van Oudtshoorn, K. & Van Rooyen, M.W. 1999. Dispersal biology of desert plants. Springer Verlag, Berlin) and two wildflower guides (Van Rooyen, G., Steyn, H. & De Villiers, R. 1999. Cederberg, Clanwilliam and Biedouw Valley. Wild Flower Guide of South Africa no 10. Botanical Society of South Africa, Kirstenbosch, and Van der Merwe, H. & Van Rooyen, G. Wild flowers of the Roggeveld and Tanqua). I have also contributed to six chapters in the following books: (i) Dean, W.R.J. & Milton, S.J. (Eds) The Karoo: Ecological patterns and processes. Cambridge University Press, Cambridge. pp. 107-122; (ii) Knobel, J. (ed.) The magnificent heritage of South Africa. Sunbird Publishing, Llandudno. pp. 94-107; (iii)Hoffman, M.T., Schmiedel, U., Jürgens, N. [Eds]: Biodiversity in southern Africa. Vol. 3: Implications for landuse and management: pp. 109–150, Klaus Hess Publishers, Göttingen & Windhoek; (iv) Schmiedel, U., Jürgens, N. [Eds]: Biodiversity in southern Africa. Vol. 2: Patterns and processes at regional scale: pp. 222-232, Klaus Hess Publishers, Göttingen & Windhoek; (v) Stoffberg, H., Hindes, C. & Muller, L. South African Landscape Architecture: A Compendium and A Reader. Chapter 10, pp. 129 – 140; and (vi) Stoffberg, H., Hindes, C. & Muller, L. South African Landscape Architecture: A Compendium and A Reader. Chapter 11, pp. 141 – 146.

3. Projects

Over the past 40 years my research has centred around the population biology, vegetation dynamics and classification of the vegetation in the Succulent Karoo (Namaqualand, Tanqua, Hantam, Roggeveld), Kalahari (arid grassland) and Namib Desert in Namibia. All three regions are relevant to the current project area.

3. Selected project references

VAN ROOYEN, N., THERON, G.K., BREDENKAMP, G.J., VAN ROOYEN, M.W., DEUTSCHLÄNDER, M. & STEYN, H.M. 1996. *Phytosociology, vegetation dynamics and conservation of the southern Kalahari*. Final report on a project executed on behalf of the Department of Environmental Affairs & Tourism, Pretoria.

- VAN ROOYEN, M.W., THERON, G.K. & VAN ROOYEN, N. 1997. Studies on the ephemerals of Namaqualand.
 Report on a project executed on behalf of the Department of Environmental Affairs and Tourism 1994 – 1996.
- VAN ROOYEN, M.W. 2000. Effect of disturbance on the annual vegetation in Namaqualand. Final Report for South African National Parks on Skilpad Disturbance Plots.
- VELDSMAN, S. & VAN ROOYEN, M.W. 2003. An analysis of the vegetation of the Witsand Nature Reserve. Report to Northern Cape Nature Conservation.
- VAN ROOYEN, N. & VAN ROOYEN, M.W. 2004. Vegetation of the Langer Heinrich area, Swakopmund, Namibia. Report to SoftChem.
- VAN ROOYEN, N, VAN ROOYEN, M.W. & GROBLER, A. 2004. Habitat evaluation and stocking rates for livestock and wildlife - PAN TRUST RANCH, Ghanzi, Botswana. Report to People and Nature TRUST, Botswana.
- VAN ROOYEN, M.W, VAN ROOYEN, N., BOTHMA, J. DU P. & VAN DEN BERG, H.M. 2007. Landscapes in the Kalahari Gemsbok National Park, South Africa. Report to SANParks.
- UYS, N. & VAN ROOYEN, M.W. 2008. The status of *Aloe dichotoma* subsp. *dichotoma* (quiver tree) populations in Goegap Nature Reserve. Report to Northern Cape Nature Conservation.
- VAN ROOYEN, N. VAN DER MERWE, M.W. & VAN ROOYEN, M.W. 2011. The vegetation, veld condition and wildlife of Vaalputs. Report to NECSA.
- VAN ROOYEN, N., VAN ROOYEN, M.W. & VAN DER MERWE, H. 2012. The vegetation of Ratelkraal, Northern Cape. Report to Northern Cape Nature Conservation.
- VAN ROOYEN, N., & VAN ROOYEN, M.W. 2013. Vegetation of the Ongolo and Tumas sites of Reptile Uranium Namibia (RUN), Swakopmund, Namibia. Ekotrust cc, Pretoria.
- VAN ROOYEN, M.W., VAN ROOYEN, N. & GAUGRIS, J.Y. 2018. Vegetation, plants and habitats of the Dish Mountain Project, Ethiopia. Biodiversity Baseline Report by FLORA FAUNA & MAN, Ecological Services Ltd.

4. Selected research publications

- VAN ROOYEN, M.W., GROBBELAAR, N. & THERON, G.K. 1979. Phenology of the vegetation in the Hester Malan Nature Reserve in the Namaqualand Broken Veld: 2. The therophyte population. *Journal of South African Botany* 45: 433 - 452.
- THERON, G.K., VAN ROOYEN, N. & VAN ROOYEN, M.W. 1980. The vegetation of the Lower Kuiseb River. *Madoqua* 11: 327-345.
- VAN ROOYEN, M.W., THERON, G.K. & GROBBELAAR, N. 1990. Life forms and dispersal spectra of the Namagualand flora. *Journal of Arid Environments* 19: 133-145.
- VAN ROOYEN, M.W., GROBBELAAR, N., THERON, G.K. & VAN ROOYEN, N. 1991. The ephemerals of Namaqualand: Effects of photoperiod, temperature and moisture stress on development and flowering of three species. *Journal of Arid Environments* 20: 15 - 29.
- BENEKE, K., VAN ROOYEN, M.W., THERON, G.K. & VAN DE VENTER, H.A. 1993. Fruit polymorphism in ephemeral species of Namaqualand: III. Germination differences between polymorphic diaspores. *Journal of Arid Environments* 24: 333-344.
- STEYN, H.M., VAN ROOYEN, N., VAN ROOYEN, M.W. & THERON, G.K. 1996. The prediction of phenological stages in four Namaqualand ephemeral species using thermal unit indices. *Israel Journal of Plant Sciences* 44: 147-160.
- VAN ROOYEN, N. & VAN ROOYEN, M.W. 1998. Vegetation of the south-western arid Kalahari: an overview. *Transactions of the Royal Society of South Africa* 53: 113-140.
- DE VILLIERS, A.J., VAN ROOYEN, M.W., THERON, G.K. & VAN ROOYEN, N. 1999. Vegetation diversity of the Brand-se-Baai coastal dune area, West Coast, South Africa: a pre-mining benchmark survey for rehabilitation. *Land Degradation and Development* 10: 207-224.
- DE VILLIERS, A.J., VAN ROOYEN, M.W. & THERON, G.K. 2002. Germination strategies of Strandveld Succulent Karoo plant species for revegetation purposes. II. Dormancy-breaking treatments. *Seed Science & Technology* 30: 35-49.
- VAN ROOYEN, M.W. 2002. Management of the old field vegetation in the Namaqua National Park, South Africa: conflicting demands of conservation and tourism. *Geographical Journal* 168: 211-223.
- DE VILLIERS, A.J., VAN ROOYEN, M.W. & THERON, G.K. 2004. The restoration of Strandveld Succulent Karoo degraded by mining: an enumeration of topsoil seed banks. *South African Journal of Botany* 70: 1-9.

- VAN ROOYEN, M.W., THERON, G.K., VAN ROOYEN, N., JANKOWITZ, W.J. & MATTHEWS, W.S. 2004. Mysterious circles in the Namib Desert: review of hypotheses on their origin. *Journal of Arid Environments* 57: 467-48.
- STEENKAMP, C.J., VOGEL, J.C., FULS, A., VAN ROOYEN, N., & VAN ROOYEN, M.W. 2008. Age determination of *Acacia erioloba* trees in the Kalahari. *Journal of Arid Environments* 72: 302 313.
- VAN ROOYEN, M.W., VAN ROOYEN, N. & BOTHMA, J. DU P. 2008. Landscapes in the Kalahari Gemsbok National Park, South Africa. *Koedoe* 50: 32-41.
- VAN DER MERWE, H., VAN ROOYEN, M.W. & VAN ROOYEN, N. 2008a. The vegetation of the Hantam-Tanqua-Roggeveld subregion, South Africa. Part 1: Fynbos Biome related vegetation. *Koedoe* 50: 61-81.
- VAN DER MERWE, H., VAN ROOYEN, M.W. & VAN ROOYEN, N. 2008b. The vegetation of the Hantam-Tanqua-Roggeveld subregion, South Africa. Part 2: Succulent Karoo Biome related vegetation. *Koedoe* 50: 160-183.
- VAN ROOYEN, M.W., HENSTOCK, R., VAN ROOYEN. N. & VAN DER MERWE, H. 2010. Plant diversity and flowering displays on old fields in the arid Namaqua National Park, South Africa. *Koedoe* 52: Art. #1004, 7 pages. DOI: 10.4102/koedoe.v52i1.1004.
- WESULS, D., STROHBACH, M., HORN, A., KOS, M., ZIMMERMANN, J., HOFFMANN, J., GELDENHUYS, C., DREBER, N., KELLERMANN, L., VAN ROOYEN, M.W., POSCHLOD, P. 2010. Plant functional traits and types as a tool to analyse landuse impacts on vegetation. In: Schmiedel, U., Jürgens, N. [Eds.]: *Biodiversity in southern Africa. Volume 2: Patterns and processes at regional scale:* 222-232, Klaus Hess Publishers, Göttingen & Windhoek.
- DREBER, N., OLDELAND, J. & VAN ROOYEN, M.W. 2011. Impact of severe grazing on soil seed bank composition and its implications for rangeland regeneration in arid Namibia. *Agriculture, Ecosystems and Environment* 141: 399-409.
- NAUDE, Y., VAN ROOYEN, M.W. & ROHWER, E.R. 2011. Evidence for a geochemical origin of the mysterious circles in the Pro-Namib desert. *Journal of Arid Environments* 75: 446-456.
- VAN ROOYEN, M.W., VAN ROOYEN, N. & STOFFBERG, G.H. 2013. Carbon sequestration potential of post-mining reforestation activities on the KwaZulu-Natal coast, South Africa. Forestry 86: 211-233.
- VAN ROOYEN, M.W., LE ROUX, A., GELDENHUYS, C., VAN ROOYEN, N., BROODRYK, N. & VAN DER MERWE, H. 2015. Long-term vegetation dynamics (40 yr) in the Succulent Karoo South Africa: effects of rainfall and grazing. *Applied Vegetation Science* 18: 311-322.
- LAUCHLAN H.F., PITHER, J., JENTSCH, A., STERNBERG, M., ZOBEL, M., ASKARIZADEH, D., BARTHA, S., BEIERKUHNLEIN, C., BENNETT, J., BITTEL, A., BOLDGIV, B., BOLDRINI, I.I., BORK, E., BROWN, L., CABIDO, M., CAHILL, J., CARLYLE, C.N., CAMPETELLA, G., CHELLI, S., COHEN, O., CSERGO, A., DÍAZ, S., ENRICO, L., ENSING, D., FIDELIS, A., FOSTER, B., GARRIS, H., GOHEEN, J.R., HENRY, H.A.L., HOHN, M., JOURI, M.H., KLIRONOMOS, J., KOOREM, K., LKHAGVA, A., LODGE, R.L., LONG, R., PETE MANNING, P., RANDALL MITCHELL, R., MOORA, M., MÜLLER, S.C., NABINGER, C., NASERI, K., OVERBECK, G.E., PALMER, T.M., PARSONS, S., PESEK, M., PILLAR, V.D., PRINGLE, R.M., ROCCAFORTE, K., SCHMIDT, A., SHANG, Z., STAHLMANN, R., STOTZ, G., SUGIYAMA, S., SZENTES, S., THOMPSON, D., TUNGALAG, R., UNDRAKHBOLD, S., VAN ROOYEN, M., WELLSTEIN, C., WILSON, J.B., ZUPO, T. 2015. Worldwide Evidence of the Unimodal Relationship Between Productivity and Plant Species Richness. *Science* 349: 302 – 305.
- VAN ROOYEN, M.W., VAN ROOYEN, N., ORBAN, B., GAUGRIS, B., MOUTSAMBOTÉ, J.M., NSONGOLA' G. & MIABANGANA, E.S. 2016. Floristic composition, diversity and stand structure of the forest communities in the Kouilou Département, Republic of Congo. *Tropical Ecology* 54: 805-824.