SCREENING REPORT FOR AN ENVIRONMENTAL AUTHORIZATION AS REQUIRED BY THE 2014 EIA REGULATIONS – PROPOSED DEVELOPMENT FOOTPRINT ENVIRONMENTAL SENSITIVITY

.....

EIA Reference number:

Project name: Pienaarspoort Substations

Project title: Pienaarspoort Wind Energy Facilities Grid Connections

Date screening report generated: 13/07/2022 23:32:14

Applicant: ABO Wind renewable energies (Pty) (Ltd)

Compiler: Lehlogonolo Chuene

PHULNE **Compiler signature:**

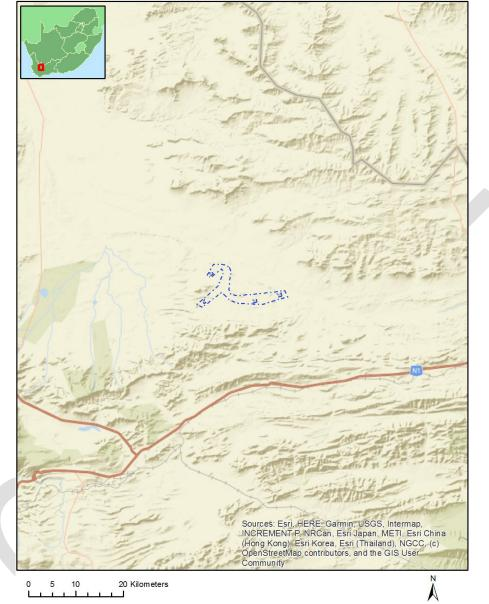
Application Category: Utilities Infrastructure | Electricity | Distribution and Transmission | Substation

Table of Contents

Proposed Project Location3
Orientation map 1: General location3
Map of proposed site and relevant area(s)4
Cadastral details of the proposed site4
Wind and Solar developments with an approved Environmental Authorisation or applications under consideration within 30 km of the proposed area5
Environmental Management Frameworks relevant to the application5
Environmental screening results and assessment outcomes5
Relevant development incentives, restrictions, exclusions or prohibitions
Map indicating proposed development footprint within applicable development incentive, restriction, exclusion or prohibition zones
Proposed Development Area Environmental Sensitivity7
Specialist assessments identified
Results of the environmental sensitivity of the proposed area10
MAP OF RELATIVE AGRICULTURE THEME SENSITIVITY
MAP OF RELATIVE ANIMAL SPECIES THEME SENSITIVITY11
MAP OF RELATIVE AQUATIC BIODIVERSITY THEME SENSITIVITY
MAP OF RELATIVE ARCHAEOLOGICAL AND CULTURAL HERITAGE THEME SENSITIVITY
MAP OF RELATIVE CIVIL AVIATION THEME SENSITIVITY14
MAP OF RELATIVE DEFENCE THEME SENSITIVITY
MAP OF RELATIVE PALEONTOLOGY THEME SENSITIVITY
MAP OF RELATIVE PLANT SPECIES THEME SENSITIVITY
MAP OF RELATIVE TERRESTRIAL BIODIVERSITY THEME SENSITIVITY

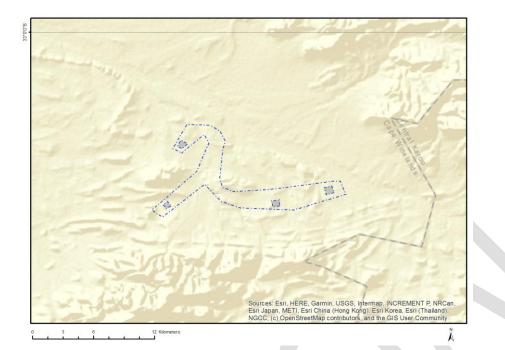
Proposed Project Location

Orientation map 1: General location



General Orientation: Pienaarspoort Substations

Map of proposed site and relevant area(s)



Cadastral details of the proposed site

Property details:

No	Farm Name	Farm/ Erf	Portion	Latitude	Longitude	Property
		No				Туре
1		251	0	33°8'55.87S	20°5'44.61E	Farm
2		250	0	33°8'54.48S	20°9'52.62E	Farm
3	LOWER STINKFONTEIN	245	0	33°4'28.49S	20°6'44.71E	Farm
4	UPPER STINKFONTEIN	246	0	33°6'4.68S	20°9'14.21E	Farm
5	BRUWELS FONTEIN	249	0	33°8'8.59S	20°14'7.76E	Farm
6	LOWER STINKFONTEIN	245	0	33°5'33.46S	20°6'1.46E	Farm Portion
7		250	0	33°9'1.28S	20°8'44.57E	Farm Portion
8	UPPER STINKFONTEIN	246	0	33°6'33.46S	20°9'31.98E	Farm Portion
9		251	0	33°8'43.94S	20°5'12.7E	Farm Portion
10	BRUWELS FONTEIN	249	0	33°7'25.47S	20°13'30.94E	Farm Portion
11		251	1	33°9'20.08S	20°6'49.3E	Farm Portion
12		250	1	33°8'38.51S	20°11'4.75E	Farm Portion

Development footprint¹ vertices:

¹ "development footprint", means the area within the site on which the development will take place and incudes all ancillary developments for example roads, power lines, boundary walls, paving etc. which require vegetation clearance or which will be disturbed and for which the application has been submitted.

Footprint	Latitude	Longitude
1	33°6'55.2S	20°13'12.52E
1	33°6'51.07S	20°13'37.25E
1	33°7'8.66S	20°13'44.66E
1	33°7'13.84S	20°13'19.94E
1	33°6'55.2S	20°13'12.52E
2	33°7'30.4S	20°10'25.36E
2	33°7'27.29S	20°10'50.39E
2	33°7'43.6S	20°10'52.24E
2	33°7'45.93S	20°10'29.07E
2	33°7'30.4S	20°10'25.36E
3	33°7'40.49S	20°4'40.52E
3	33°7'31.95S	20°4'55.36E
3	33°7'43.6S	20°5'6.48E
3	33°7'51.35S	20°4'50.72E
3	33°7'40.49S	20°4'40.52E
4	33°5'4.42S	20°5'26.88E
4	33°4'48.1S	20°5'38E
4	33°4'58.98S	20°5'58.39E
4	33°5'11.41S	20°5'41.7E
4	33°5'4.42S	20°5'26.88E

Wind and Solar developments with an approved Environmental Authorisation or applications under consideration within 30 km of the proposed area

.

No	EIA Reference No	Classification	Status of application	Distance from proposed area (km)
1	14/12/16/3/3/1/2281	Solar PV	Approved	16.1
2	14/12/16/3/3/1/2274	Solar PV	Approved	10.7
3	14/12/16/3/3/1/2279	Solar PV	Approved	16.1
4	14/12/16/3/3/1/2280	Solar PV	Approved	16.1
5	14/12/16/3/3/1/2275	Solar PV	Approved	20.6
6	14/12/16/3/3/2/2009	Solar PV	Approved	21.4
7	14/12/16/3/3/1/2273	Solar PV	Approved	10.7
8	14/12/16/3/3/1/2278	Solar PV	Approved	16.1
9	14/12/16/3/3/1/2276	Solar PV	Approved	20.6
10	14/12/16/3/3/1/2277	Solar PV	Approved	20.6

Environmental Management Frameworks relevant to the application

No intersections with EMF areas found.

Environmental screening results and assessment outcomes

The following sections contain a summary of any development incentives, restrictions, exclusions or prohibitions that apply to the proposed development footprint as well as the most environmental sensitive features on the footprint based on the footprint sensitivity screening results for the application classification that was selected. The application classification selected for this report is:

Utilities Infrastructure | Electricity | Distribution and Transmission | Substation.

Page 5 of 18

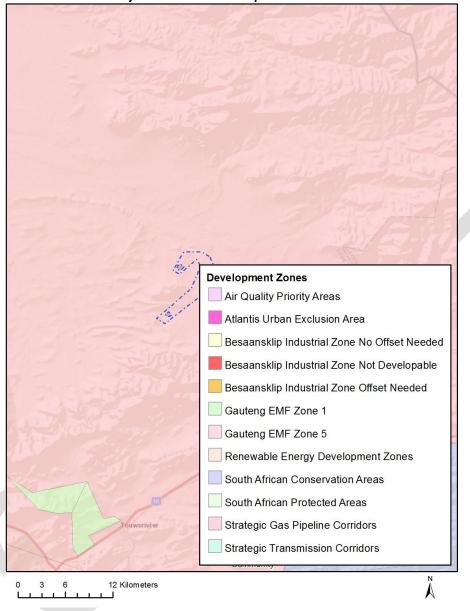
Disclaimer applies 13/07/2022

Relevant development incentives, restrictions, exclusions or prohibitions

The following development incentives, restrictions, exclusions or prohibitions and their implications that apply to this footprint are indicated below.

Incentiv	Implication
е,	
restrictio	
n or	
prohibiti	
on	
Strategic	https://screening.environment.gov.za/ScreeningDownloads/DevelopmentZones/Co
Transmissi	mbined EGI.pdf
on	
Corridor-	
Central	
corridor	
Renewable	https://screening.environment.gov.za/ScreeningDownloads/DevelopmentZones/Co
energy	mbined_REDZ.pdf
developme	
nt zones 2-	
Komsberg	
Strategic	https://screening.environment.gov.za/ScreeningDownloads/DevelopmentZones/Co
Gas	mbined GAS.pdf
Pipeline	
Corridors-	
Phase 9:	
Inland	
Corridor	
from	
Saldanha	
to Coega	

Map indicating proposed development footprint within applicable development incentive, restriction, exclusion or prohibition zones



Project Location: Pienaarspoort Substations

Proposed Development Area Environmental Sensitivity

The following summary of the development footprint environmental sensitivities is identified. Only the highest environmental sensitivity is indicated. The footprint environmental sensitivities for the proposed development footprint as identified, are indicative only and must be verified on site by a suitably qualified person before the specialist assessments identified below can be confirmed.

Theme	Very High sensitivity	High sensitivity	Medium sensitivity	Low sensitivity
Agriculture Theme			Х	
Animal Species Theme		Х		
Dage 7 of 19				vicelaimer applies

Aquatic Biodiversity Theme	Х			
Archaeological and Cultural				Х
Heritage Theme				
Civil Aviation Theme			Х	
Defence Theme				Х
Paleontology Theme		Х		
Plant Species Theme			Х	
Terrestrial Biodiversity Theme	Х			

Specialist assessments identified

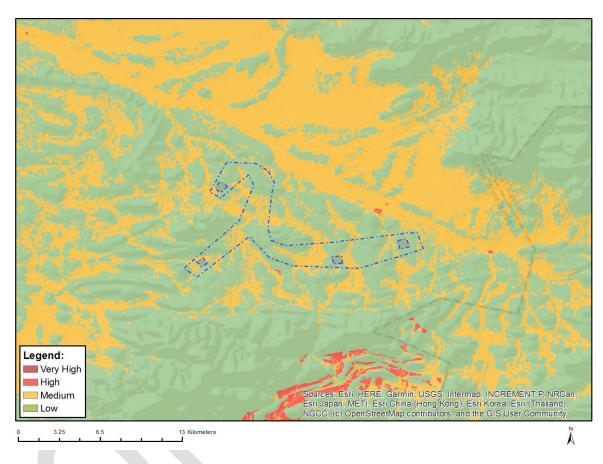
Based on the selected classification, and the environmental sensitivities of the proposed development footprint, the following list of specialist assessments have been identified for inclusion in the assessment report. It is the responsibility of the EAP to confirm this list and to motivate in the assessment report, the reason for not including any of the identified specialist study including the provision of photographic evidence of the footprint situation.

	-	
Ν	Speci	Assessment Protocol
ο	alist	
	asses	
	smen	
	t	
1	Agricul	https://screening.environment.gov.za/ScreeningDownloads/AssessmentProtocols/
	tural	Gazetted General Agriculture Assessment Protocols.pdf
	Impact	
	Assess	
_	ment	
2	Archae	https://screening.environment.gov.za/ScreeningDownloads/AssessmentProtocols/
	ologica I and	Gazetted_General_Requirement_Assessment_Protocols.pdf
	Cultura	
	I	
	Heritag	
	е	
	Impact	
	Assess	
	ment	
3	Palaeo ntology	https://screening.environment.gov.za/ScreeningDownloads/AssessmentProtocols/
	Impact	Gazetted General Requirement Assessment Protocols.pdf
	Assess	
	ment	
4	Terrest	https://screening.environment.gov.za/ScreeningDownloads/AssessmentProtocols/
	rial	Gazetted Terrestrial Biodiversity Assessment Protocols.pdf
	Biodive	
	rsity	
	Impact Assess	
	ment	
5	Aquati	https://screening.environment.gov.za/ScreeningDownloads/AssessmentProtocols/
	c	Gazetted Aquatic Biodiversity Assessment Protocols.pdf
	Biodive	
	rsity	
	Impact	
	Assess	
6	ment Geotec	https://corponing.onvironmont.gov.zo/CorponingDovumloods/AccessmontDrotocols/
0	hnical	https://screening.environment.gov.za/ScreeningDownloads/AssessmentProtocols/
	Assess	Gazetted General Requirement Assessment Protocols.pdf
Dad	783655	Disclaimer annlies

	ment	
7	Plant Species Assess ment	https://screening.environment.gov.za/ScreeningDownloads/AssessmentProtocols/ Gazetted Plant Species Assessment Protocols.pdf
8	Animal Species Assess ment	https://screening.environment.gov.za/ScreeningDownloads/AssessmentProtocols/ Gazetted Animal Species Assessment Protocols.pdf

Results of the environmental sensitivity of the proposed area.

The following section represents the results of the screening for environmental sensitivity of the proposed footprint for relevant environmental themes associated with the project classification. It is the duty of the EAP to ensure that the environmental themes provided by the screening tool are comprehensive and complete for the project. Refer to the disclaimer.

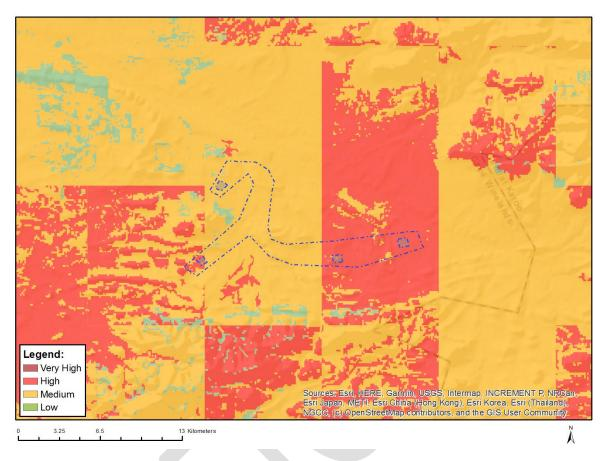


MAP OF RELATIVE AGRICULTURE THEME SENSITIVITY

Very High sensitivity	High sensitivity	Medium sensitivity	Low sensitivity
		х	

Sensitivity	Feature(s)
Low	Land capability;01. Very low/02. Very low/03. Low-Very low/04. Low-Very low/05. Low
Medium	Land capability;06. Low-Moderate/07. Low-Moderate/08. Moderate

MAP OF RELATIVE ANIMAL SPECIES THEME SENSITIVITY

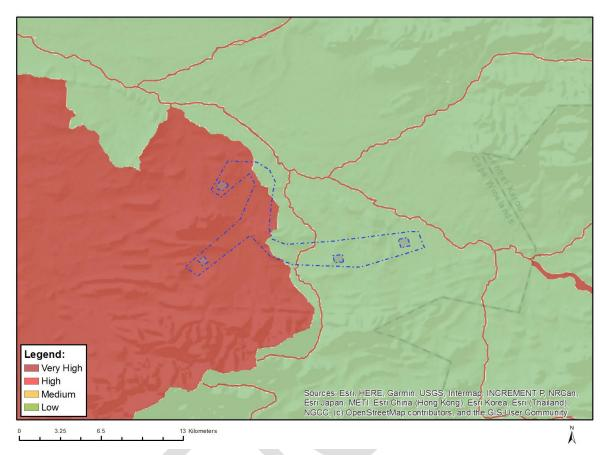


Where only a sensitive plant unique number or sensitive animal unique number is provided in the screening report and an assessment is required, the environmental assessment practitioner (EAP) or specialist is required to email SANBI at <u>eiadatarequests@sanbi.org.za</u> listing all sensitive species with their unique identifiers for which information is required. The name has been withheld as the species may be prone to illegal harvesting and must be protected. SANBI will release the actual species name after the details of the EAP or specialist have been documented.

Very High sensitivity	High sensitivity	Medium sensitivity	Low sensitivity
	X		

Sensitivity	Feature(s)	
High	Aves-Neotis ludwigii	
High	Aves-Falco biarmicus	
Medium	Aves-Neotis ludwigii	
Medium	Aves-Afrotis afra	
Medium	Mammalia-Bunolagus monticularis	

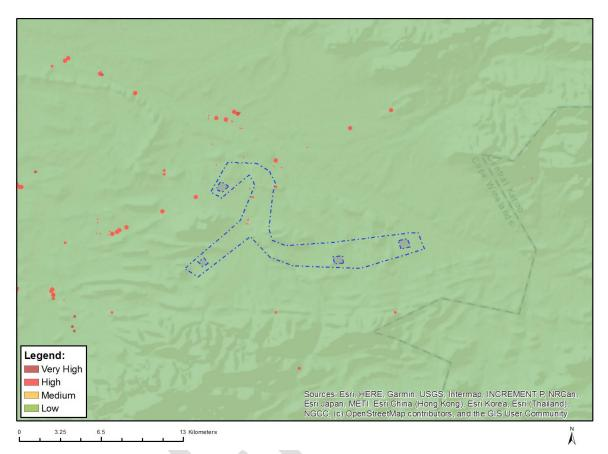
MAP OF RELATIVE AQUATIC BIODIVERSITY THEME SENSITIVITY



Very High sensitivity	High sensitivity	Medium sensitivity	Low sensitivity
X			

Sensitivity	Feature(s)
Low	Low sensitivity
Very High	Freshwater ecosystem priority area quinary catchments

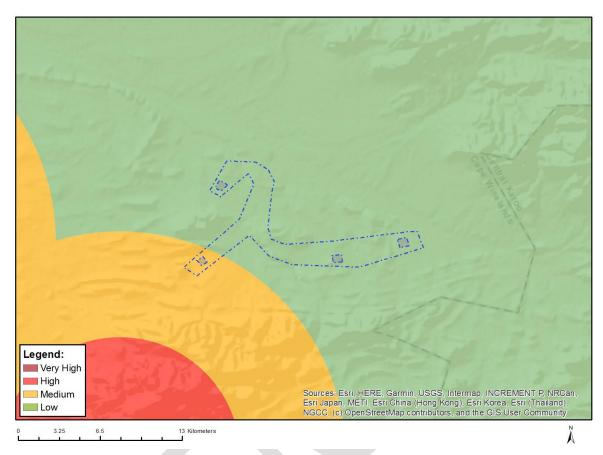
MAP OF RELATIVE ARCHAEOLOGICAL AND CULTURAL HERITAGE THEME SENSITIVITY



Very High sensitivity	High sensitivity	Medium sensitivity	Low sensitivity
			Х

Sensitivity	Feature(s)
Low	Low sensitivity

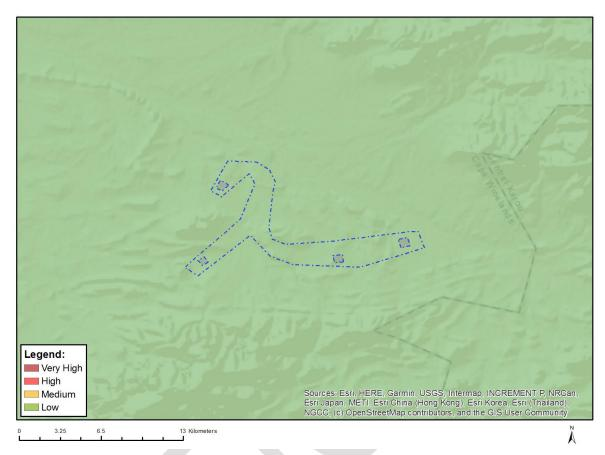
MAP OF RELATIVE CIVIL AVIATION THEME SENSITIVITY



Very High sensitivity	High sensitivity	Medium sensitivity	Low sensitivity
		Х	

Sensitivity	Feature(s)
Low	Low sensitivity
Medium	Between 8 and 15 km of other civil aviation aerodrome

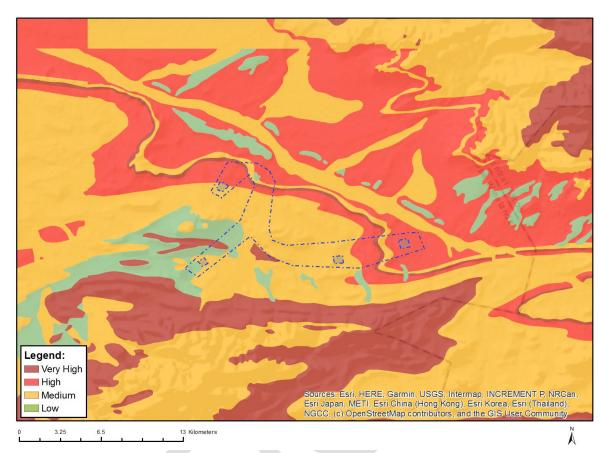
MAP OF RELATIVE DEFENCE THEME SENSITIVITY



Very High sensitivity	High sensitivity	Medium sensitivity	Low sensitivity
			Х

Sensitivity	Feature(s)
Low	Low Sensitivity

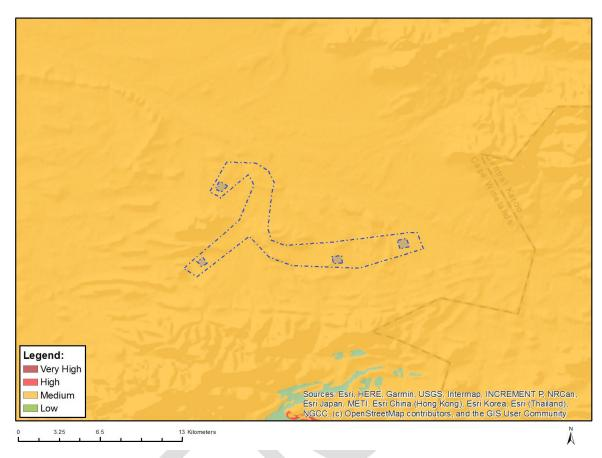
MAP OF RELATIVE PALEONTOLOGY THEME SENSITIVITY



Very High sensitivity	High sensitivity	Medium sensitivity	Low sensitivity
	Х		

Sensitivity	Feature(s)
High	Features with a High paleontological sensitivity
Medium	Features with a Medium paleontological sensitivity

MAP OF RELATIVE PLANT SPECIES THEME SENSITIVITY

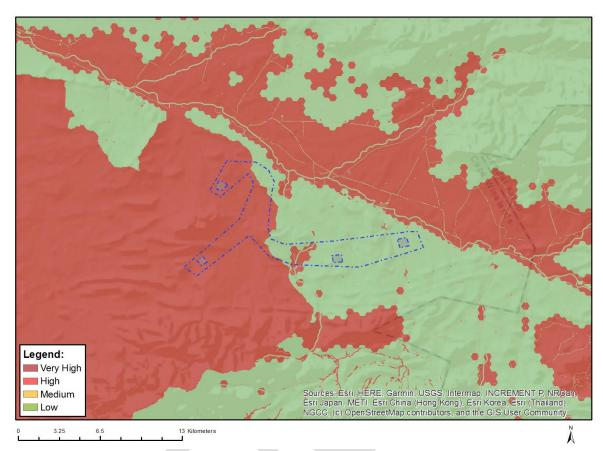


Where only a sensitive plant unique number or sensitive animal unique number is provided in the screening report and an assessment is required, the environmental assessment practitioner (EAP) or specialist is required to email SANBI at <u>eiadatarequests@sanbi.org.za</u> listing all sensitive species with their unique identifiers for which information is required. The name has been withheld as the species may be prone to illegal harvesting and must be protected. SANBI will release the actual species name after the details of the EAP or specialist have been documented.

Very High sensitivity	High sensitivity	Medium sensitivity	Low sensitivity
		Х	

Sensitivity	Feature(s)	
Medium	Sensitive species 651	
Medium	Braunsia stayneri	
Medium	Sensitive species 607	
Medium	Calobota elongata	
Medium	Eriocephalus grandiflorus	
Medium	Sensitive species 275	
Medium	Octopoma nanum	

MAP OF RELATIVE TERRESTRIAL BIODIVERSITY THEME SENSITIVITY



Very High sensitivity	High sensitivity	Medium sensitivity	Low sensitivity
X			

Sensitivity	Feature(s)	
Low	Low Sensitivity	
Very High	FEPA Subcatchments	