


24 MIDLOTHIAN ROSLIN & DRYDEN TOWER

Distance: 4½ miles/7.25km Time: 2 hours Grade: Moderate





CHOSEN BY... KEITH FERGUS The majority of people visiting

the village of Roslin will immediately head for Rosslyn Chapel. Yet the surrounding landscape is home to several fascinating structures such as the Battle of Roslin Memorial, Dryden Tower and Bilston Viaduct. Add to this good paths, attractive woodland and scenic countryside and a thoroughly enjoyable walk lies ahead.

Start

Begin from Roslin, beside War Memorial at corner of Penicuik Road and Manse Road. Follow Manse Road northeast away from village centre to its end after which road narrows. Watch out for traffic on this tree-lined road as it continues through quiet countryside, all the way to Battle of Roslin Memorial. Monument commemorates the victory of 8000 Scots over an English force of around 30,000 on 24th February 1303.

2½ mile/0.75km
Take the path to the
L of memorial signposted
Bilston 1¼ miles and follow
this northwest through lovely
beech woodland. Beyond
gate keep on to 3-way fork,
take centre path, again for
Bilston, continue above
gorge to farm track, which
culminates at B7006.

PLAN YOUR WALK



ROUTE

Start/parking Car park, Penicuik Road, Roslin NT273633, EH25 9LD Is it for me? Woodland and countryside paths and tracks, minor roads Stiles None

PLANNING

Nearest town Roslin Refreshments The Roslin Inn. Roslin


The Roslin Inn, Roslin (Tel: 0131 4402384)

Public toilets None
Public transport Buses
from Edinburgh and
Penicuik to Roslin
Mans OS Explorer 344:

Maps OS Explorer 344; Landranger 66

1¼ miles/2km

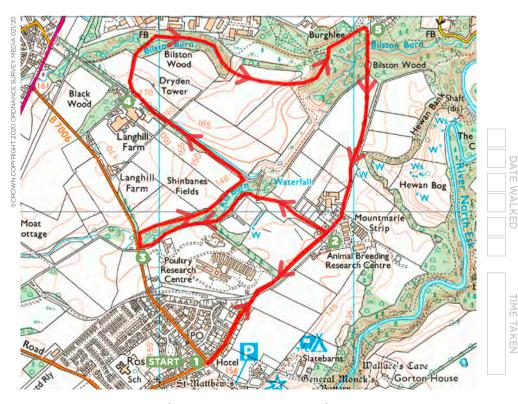
Just before B7006, turn R onto path that heads back into woodland. Cross footbridge, walk to L of burn all the way to junction. Turn L onto a fenced grassy track, climb gently through gorgeous countryside with great views of Pentland



24 MIDLOTHIAN ROSLIN & DRYDEN TOWER



OS Explorer map 344 Buy maps at: ordnancesurvev.co.uk/shop



Hills and across Midlothian. Ahead is the striking outline of Dryden Tower. Once through gate, just before Langhill Farm, turn R then L through another gate after which path passes near to Dryden Tower.

Beyond farm go through two gates on either side of track after which another path (wavmarked for Loanhead

2 miles/3.25km

Railway Path ¾ mile) descends to junction. Go R for Bilston Viaduct back into woodland, cross bridge over Bilston Burn then at junction turn R. After another 150m bear L up steep flight of steps out of woodland to small industrial site. Wide track continues east passing two paths on L. Take third path then at junction keep R. Track, which soon narrows to path, ends beside Bilston Viaduct.

31/4 miles/5.25km

Turn R, cross this 19th century structure, which offers superb views down into the gorge below. At viaduct's far end turn L onto path signed for Polton, which extends to farm track. Here turn R. Once through gate, road heads past Dryden Farm to Roslin Memorial from where steps are retraced back to start.

VIEW THE WALK ON OS MAPS ONLINE:

Ifto.com/cwroutes
IN ASSOCIATION WITH



