# **Thermal/Oasis Active Transportation Project**

Project Number D0-0013

**RIVERSIDE COUNTY, CALIFORNIA** 

# Draft Initial Study with Proposed Mitigated Negative Declaration



Prepared for:
County of Riverside Transportation Department
3525 14th Street
Riverside, CA 92501

Prepared by:
Dokken Engineering
110 Blue Ravine Road, Suite 200
Folsom, CA 95630



March 2023



#### General Information about this Document

#### What's in this document:

The County of Riverside (County) has prepared this Initial Study/proposed Mitigated Negative Declaration (IS/MND). This IS/MND examines the potential environmental impacts of the proposed Project located in the communities of Thermal and Oasis in eastern Coachella Valley, Riverside County. The County is the lead agency under the California Environmental Quality Act (CEQA). The document describes the Project being proposed, the existing environment that could be affected by the Project, the potential impacts from the Project, and the proposed avoidance, minimization and/or mitigation measures. The County will oversee the ciruclation of this document.

#### What you should do:

Please read this document. Additional copies of this document as well as the technical studies are available for review at the County of Riverside Transportation Department. An electronic copy of the Initial Study and technical studies may be viewed online at the following website:

#### https://rcprojects.org/thermaloasis

A 30-day public circulation period will begin March 24, 2023 and ends April 24, 2023. If you have any comments regarding the proposed Project, or if you have concerns you would like addressed, please send your written comments and/or request no later than April 24, 2023.

Submit comments via postal mail or email to the following address and/or email no later than April 24, 2023:

County of Riverside Transportation Department Attn: Don Copeland, Senior Transportation Planner 3525 14<sup>th</sup> Street, Riverside, CA 92501 <a href="mailto:dcopelan@rivco.org">dcopelan@rivco.org</a>

A Public Meeting is scheduled for this project on Thursday, April 6, 2023 from 5:00 PM to 7:00 PM and will provide an opportunity for you to ask questions and provide comments regarding the project. The meeting will be held at the Desert Mirage High School's Theater Room located at 86150 66th Avenue, Thermal, CA 92274. Signs will be placed in the parking lot directing the public to the meeting room. In compliance with the Americans with Disabilities Act (ADA), persons with disabilities may request reasonable accommodations, including auxiliary aids and services at no cost to participate in the meeting by contacting Don Copeland at (951) 955-6759 or <a href="decopelan@rivco.org">deopelan@rivco.org</a> at least 3 business days before the scheduled event or use the California Relay Service 1 (800) 735-2929 (TTY), 1 (800) 735-2929 (Voice) or 711. This document is available in alternate formats upon request.

#### What happens next:

After comments are received from the public and reviewing agencies, the County may: (1) give environmental approval to the proposed Project, (2) undertake additional environmental studies, (3) abandon the Project, or (4) decide to modify the proposed Project under consideration based on comments received. If the Project is given environmental approval and funding is appropriated, the County could design and construct all or part of the Project.

THIS PAGE LEFT BLANK INTENTIONALLY

# Proposed Mitigated Negative Declaration Pursuant to: Division 13, Public Resources Code

Project Proponent:	County of Riverside Transportation Department 3525 14 <sup>th</sup> Street
	Riverside, CA 92501
Project Title:	Thermal/Oasis Active Transportation Project
Project Location:	The Project is located in the unincorporated communities of Thermal and Oasis in Riverside County. The general route runs along 66 <sup>th</sup> Avenue, Pierce Street, 74 <sup>th</sup> Avenue and Harrison street, with an additional segment extending north along Harrison Street to Echols Road. The trail may also be placed along a Coachella Valley Water District (CVWD) canal on top of the adjacent levee at the intersection of Fillmore Street and 66th Avenue to its connection on Pierce Street. The Project will be approximately 14 miles.
Project Description:	The County of Riverside, in cooperation with the California Department of Transportation, proposes to construct approximately 14 miles of multi-function trail and sidewalk infrastructure in the communities of Thermal and Oasis in the eastern Coachella Valley, Riverside County.
	The proposed multi-function trail is a paved 10-foot-wide asphalt path situated primarily within road right of way with a minimum 5-foot buffer from the adjacent travel lanes. The proposed concrete sidewalk will be 6-foot-wide with adjacent street-side curb constructed at the edge of the existing travel lane.
Findings:	Pursuant to the provisions of the California Environmental Quality Act (CEQA), the County has determined that a Mitigated Negative Declaration is the appropriate environmental document for the proposed Project. This Initial Study examines the environmental impacts of the Project. The Project will not result in any potentially significant impacts with the inclusion of the proposed avoidance, minimization, and mitigation measures, which reduce potential adverse impacts to less than significant levels. Therefore, the County has prepared a Proposed Mitigated Negative Declaration with mitigation measures in accordance with the provisions of CEQA.
Mitigation Measures	A list of all measures to be implemented for this project has been included below. These measures are also included in Sections I through XXI of this Initial Study, and in Appendix A (Mitigation Monitoring and Reporting Program). Measures have been arranged to indicate if they are Avoidance and Minimization Measures or Mitigation Measures.

#### **Avoidance and Minimization Measures**

AQ-1: The Wind Erosion Control Best Management Practice (BMP) (WE-1) from Caltrans' Construction Site Best Management Practices Manual will be implemented as follows:

- Water shall be applied by means of pressure-type distributors or pipelines equipped with a spray system or hoses and nozzles that will ensure even distribution.
- All distribution equipment shall be equipped with a positive means of shutoff.
- Unless water is applied by means of pipelines, at least one mobile unit shall be available at all times to apply water or dust palliative to the project.
- If reclaimed water is used, the sources and discharge must meet California Department of Health Services water reclamation criteria and the Regional Water Quality Control Board requirements. Non-potable water shall not be conveyed in tanks or drainpipes that will be used to convey potable water and there shall be no connection between potable and non-potable supplies. Non-potable tanks, pipes and other conveyances shall be marked "NON-POTABLE WATER – DO NOT DRINK."
- Materials applied as temporary soil stabilizers and soil binders will also provide wind erosion control benefits.

BIO-1: Contract specifications will include the following BMPs, where applicable, to reduce erosion during construction:

- Implementation of the Project shall require approval of a site-specific Storm Water Pollution Prevention Plan (SWPPP) or Water Pollution Control Program (WPCP) that would implement effective measures to protect regional water quality, which may include a hazardous spill prevention plan and additional erosion prevention techniques;
- Existing vegetation will be protected in place where feasible to provide an effective form of erosion and sediment control;
- Soil exposure must be minimized through the use of temporary BMPs, groundcover, and stabilization measures;
- The contractor must conduct periodic maintenance of erosion and sediment-control measures.

BIO-2: Vehicle maintenance, staging and storing equipment, materials, fuels, lubricants, solvents, and other possible contaminants must remain outside of sensitive habitat marked with high-visibility fencing. Any necessary equipment washing must occur where the water cannot flow into sensitive habitat communities.

BIO-3: Equipment will be checked daily for leaks and will be well maintained to prevent lubricants and any other deleterious materials from entering waterways within the BSA.

BIO-4: The 68th Avenue riverine channel and 66th Avenue canal shall be established as an Environmentally Sensitive Area (ESA). Prior to ground disturbance, the Project limits adjacent to the jurisdictional feature shall be marked off with high visibility orange fencing (ESA Fencing) to prevent encroachment into the ESA. Construction equipment, materials, and personnel shall not be permitted beyond the ESA fencing.

BIO-6: Every individual working on the Project must attend a biological awareness training session delivered by a qualified biologist prior to working within the Project area. This training program shall include information regarding special status species, including the burrowing owl and Couch's spadefoot toad.

The training shall include species identification characteristics, BMPs to be implemented, project-specific avoidance measures that must be followed, and the steps necessary if the species is encountered at any time.

BIO-7: Prior to construction activities beginning, a preconstruction survey for burrowing owl in accordance with CDFW guidelines and the CVMSHCP must be conducted by a qualified biologist. The preconstruction survey should be conducted within a 500-foot buffer zone around the Project impact area and within 30 days before ground disturbing construction begins. If no burrows or burrowing owls are detected, no further avoidance or mitigation measures are required. If burrows are detected but determined to be inactive, exclusion methods will be implemented to prevent owls from occupying the burrows during Project activities. If burrowing owls are detected, a no-disturbance buffer should be established and marked with high visibility ESA fencing. The no-disturbance buffer should be 250 feet during the breeding season (February 1st through August 31st) and 160 feet during the non-breeding season.

BIO-8: If work is to occur during the breeding season (February 1st through August 31st), then occupied burrows will be protected by a buffer zone marked by high visibility ESA fencing. The biologist shall consult with CDFW to determine the appropriate buffer size. If construction must occur within the approved buffer zone, then that work must be conducted outside of the breeding season unless the biologist determines that the birds have not begun egg laying or that juveniles have fledged the burrow and are capable of independent survival. The biologist may also coordinate with CDFW to determine if burrow relocation would be viable. If burrow relocation is determined to be appropriate, the biologist must prepare a burrowing owl relocation plan to be approved by CDFW prior to relocation taking place.

BIO-9: Prior to the start of construction activities, the Project limits in the vicinity of desert scrub vegetation associated with the 68th Avenue riverine channel and the 66th Avenue canal shall be marked with high visibility ESA fencing or staking to ensure construction will not further encroach into these habitats. The fencing shall be inspected by the Contractor before the start of each workday and maintained by the Contractor until completion of the Project. The Project biologist will periodically inspect the ESA to ensure sensitive locations remain undisturbed.

BIO-10: If a Couch's spadefoot toad is identified within Project limits all work must stop in that vicinity until the individual leaves the Project area of its own accord. If the Couch's spadefoot toad is found buried underground during ground disturbance activities or within water sources impacted during construction, an appropriate buffer and sound restrictions shall be determined in coordination with CDFW and marked with high visibility ESA fencing.

BIO-11: If removal of desert scrub vegetation is necessary for Project activities, vegetation will be trimmed rather than fully removed in areas, where feasible.

BIO-12: If removal of desert scrub vegetation is required for Project activities within the vicinity of water sources, the Project biologist must inspect the vegetation immediately prior to removal and must remain onsite during all vegetation clearing.

BIO-13: The Project biologist will periodically monitor construction within the vicinity of natural habitats, including desert scrub and riverine channels, to ensure that vegetation removal, BMPs, and all avoidance and minimization measures are properly constructed and followed.

BIO-14: If palm tree removal is required, prior to tree removal the Project biologist will conduct surveys to determine if the trees designated for removal are potentially suitable bat habitat. Potential "bat habitat trees" typically are mature trees with features such as dead palm fronds, open cavities, crevices or loose bark. If any such trees are to be removed, the Project biologist will monitor the two-step tree removal process, as outlined in BIO-15. Any "bat habitat trees" identified that are not to be removed will be protected in place with ESA fencing.

BIO-15: To minimize direct mortality to any roosting bats, each date palm/palm tree requiring removal must be trimmed using a two-step process conducted over two consecutive days. Contractor will only trim the outermost fronds for each individual tree on the first day; innermost fronds shall not be trimmed. No more than 50% of the palm fronds will be removed from each tree during day 1. On the second day the remaining fronds on each tree must be removed.

All fronds must be manually removed/trimmed using chainsaws. No use of dozers, backhoes, cranes, or other heavy equipment is permitted. Should bats emerge during the tree trimming, trimming activities must temporarily cease at the individual tree until bats are no longer actively emerging from the tree. A survey within 2 weeks of tree removal will be conducted to detect if bats are using trees for roosting. If bats are using trees for roosting, trees must be removed during March 1 – April 15 or August 31 – October 15.

#### **Invasive Species**

BIO-16: Prior to arrival at the Project site and prior to leaving the Project site, construction equipment that may contain invasive plants and/or seeds will be cleaned to reduce the spreading of noxious weeds.

BIO-17: If hydroseed and plant mixes are used during or postconstruction, plant species must consist of a biologist approved plant palate seed mix of native species sourced locally to the Project area. Migratory Bird Act

BIO-18: Prior to vegetation removal or initial ground disturbance during the nesting bird season (February 1st through August 31st) a pre-construction nesting bird survey must be conducted by a Project biologist prior to the start of work. The nesting bird survey must include the Project area plus a 300-foot buffer. Within 2 weeks of the nesting bird survey, all areas surveyed by the biologist must be cleared by the contractor or a supplemental nesting bird survey is required.

A minimum 300-foot no work buffer will be established around any active nests of a raptor species. A 100-foot no work buffer will be established around any active nests for other migratory birds. If an active nest is discovered during construction, the contractor must immediately stop work in the nesting area until the appropriate buffer is established. The contractor is prohibited from conducting work that could disturb the birds (as determined by a Project biologist and in coordination with wildlife agencies) in the buffer area until a qualified biologist determines the young have fledged. A reduced buffer can be established if determined appropriate by a Project biologist and approved by CDFW.

#### General Wildlife

BIO-19: The contractor must dispose of all food-related trash in closed containers and must remove it from the Project area each day during construction. Construction personnel must not feed or attract wildlife to the Project area.

BIO-20: The contractor must not apply rodenticide or herbicide within the BSA during construction.

BIO-21: All construction crew members will allow subterranean wildlife enough time to escape initial clearing and grubbing activities.

CR-1: Prior to commencement of construction activities, there will be a pre-construction meeting in which the construction staff, County designated archaeologist/consultant, and Resident Engineer (RE) will meet to conduct preconstruction archaeological resource sensitivity and awareness training. This meeting will ensure that all parties are aware of the sensitivity of the area, can identify potential archaeological resources encountered during construction, and understand the regulatory requirements and protocols relating to the inadvertent discovery of archaeological resources and/or human remains during ground disturbing activities. This training will be provided to all construction crew working on the Project, throughout the duration of the Project.

CR-2: If an archaeological resource(s) is discovered within the project footprint, ground disturbing activities shall be suspended 60 feet around the resource(s). An archaeologist, who meets the Secretary of Interior Standards for an archaeologist, shall assess the discovery, and if the discovery involves Native American cultural resources, the Torres-Martinez Desert Cahuilla Indians will be notified to assess the discovery. The archaeologist, a representative of the Torres-Martinez Desert Cahuilla Indians, the County of Riverside Transportation Department, and property owner, if applicable, shall confer regarding the identification, significance, and treatment of the resource. If the resource is determined to be a significant archaeological resource or a Tribal Cultural Resource, work shall not resume in the area until the appropriate avoidance, preservation, or mitigation effort has been completed. If the resource is determined to not be a significant archaeological resource or a Tribal Cultural Resource, then work can resume upon confirmation and approval of the archaeologist, or the Torres-Martinez Desert Cahuilla Indians, should the discovery involve Native American cultural resources

CR-3: Section 5097.94 of the Public Resources Code and Section 7050.5 of the California Health and Safety Code protect Native American burials, skeletal remains and grave goods, regardless of age and provide method and means for the appropriate handling of such remains. If human remains are encountered, work should halt in that vicinity and the county coroner should be notified immediately. At the same time, an archaeologist should be contacted to evaluate the situation. If the human remains are of Native American origin, the coroner must notify the Native American Heritage Commission (NAHC) within 24 hours of such identification. Further provisions of PRC 5097.98 are to be followed as applicable.

GEO-1: The pre-construction training shall include a summary of the potential to encounter paleontological resources and provide information on identifying paleontological resources. paleontological resources are encountered during ground-disturbing activities and excavations on the Project site, ground-disturbing activities will be temporarily redirected from the vicinity of the find. A Paleontologist will evaluate the resource, and if it determined to require protection, the paleontologist shall develop a plan of mitigation which shall include salvage excavation and removal of the find, removal of sediment from around the specimen (in the laboratory), research to identify and categorize the find, curation in the find a local qualified repository, and preparation of a report summarizing the find.

CC-1: The Project would incorporate the use of energy-efficient lighting, such as LED traffic signals. LED bulbs last five to six years, compared to the one-year average lifespan of the incandescent bulbs previously used. The LED bulbs themselves consume 10 percent of the electricity of traditional lights, which will also help reduce the Project's CO2 emissions.

HAZ-1: As is the case for any project that proposes excavation, the potential exists for unknown hazardous contamination to be revealed during project construction. If soil contaminated by hazardous waste is discovered during construction, proper hazardous waste handling and emergency procedures under 40 CFR § 262 and Division 4.5 of Title 22 CA Code of Regs shall be followed.

HAZ-2: To avoid impacts from pavement striping during construction it is recommended that testing and removal requirements for yellow striping and pavement marking materials be performed in accordance with Caltrans Standard Special Provisions for REMOVE TRAFFIC STRIPE AND PAVEMENT MARKINGS.

HAZ-3: Any leaking transformers observed during the course of the Project should be considered a potential polychlorinated biphenyl (PCB) hazard. A detailed inspection of individual electrical transformers was not conducted for this Phase I Environmental Site Assessment. However, should leaks from electrical transformers (that will either remain within the construction limits or will require removal and/or relocation) be encountered during construction, the transformer fluid should be sampled and analyzed by qualified personnel for detectable levels of PCB's. Should PCBs be detected, the transformer should be removed and disposed of in accordance with Title 22, Division 4.5 of the California Code of Regulations and any other appropriate regulatory agency. Any stained soil encountered below electrical transformers with detectable levels of PCB's should also be handled and disposed of in accordance with Title 22, Division 4.5 of the California Code of Regulations and any other appropriate regulatory agency.

HAZ-4: Any chemically treated wood must be treated as TWW and disposed of as hazardous waste. For the TWW, the DTSC regulations §66261.9.5 provide alternative management standards (AMS) for TWW. Caltrans 2015 Special Standard Provision (SSP) for TWW, SSP 14-11.14, is based on DTSCs AMS regulations. This SSP directs the Contractor to follow the AMS including providing training to all personnel that may come in contact with TWW. This training must include, at a minimum, safe handling, sorting and segregating, storage, labeling (including date), and proper disposal methods.

HAZ-5: Perform an ADL investigation in areas with exposed soil in the construction area within 50 ft of the Project area to determine the possible presence and levels of ADL from motor vehicle exhaust emissions. This investigation should be implemented before construction and documented as part of the Phase II ISA.

HAZ-6: A Site Investigation is recommended for asbestos, ACMs, or lead-based paints in the existing bridges and/or culverts that will be potentially disturbed during construction. This investigation should be implemented during Final Design/PS&E and documented as part of the Phase II ISA. Any results would be included in the bid documents before construction.

NOI-1: The Contractor shall abide by the following for construction activities:

- Equip an internal combustion engine with the manufacturer-recommended muffler.
- Do not operate an internal combustion engine on the job site without the appropriate muffler.

TRA-1: Temporary impacts to traffic flow as a result of construction activities would be minimized through construction phasing and signage. If it is determined that detours would be necessary due to road closures during construction for a period of longer than 5 days, a traffic management plan (TMP) would be prepared.

#### **Mitigation Measures**

BIO-5: The Project will obtain a Section 401 Water Quality Certification from the Regional Water Quality Control Board and/or U.S. Environmental Protection Agency, for impacts within tribal lands, Section 404 Nationwide Permit from the U.S. Army Corps of Engineers, and a Section 1602 Lake and Streambed Alteration Agreement from the California Department of Fish and Wildlife. Permanent impacts will require compensatory mitigation for jurisdictional waters. Compensation can be a combination of enhancement, restoration, and/or rehabilitation. Compensation can also occur through the purchase of credits through a local in-lieu fee program or other agency-approved mitigation provider of federal and

state jurisdictional water resources. Final mitigation ratios and mitigation types will be determined during the permitting process. Burrowing Owl

TRBL-1: The Torres-Martinez Desert Cahuilla Indians will be notified by the County of Riverside Transportation Department of the anticipated construction schedule so that the Torres-Martinez Desert Cahuilla Indians have the opportunity to schedule and provide a Tribal monitor to observe grading activities within the areas identified by the Torres-Martinez Desert Cahuilla Indians Cultural Committee as sensitive for subsurface indigenous resources. These areas consist of the following:

- Harrison Street, between the northern limit of the Project and 66th Avenue
- Harrison Street, between Polk Street and 70th Avenue
- Harrison Street, near its intersection with Middleton Street
- Harrison Street, at its intersection with 68th Avenue
- 66th Avenue, between Harrison Street and Filmore Street
- Middleton Street, between Harrison Street and Tyler Street

TRBL-2: In the event that Native American cultural resources are inadvertently discovered during the course of grading for this Project within land owned by the Torres-Martinez Desert Cahuilla Indians, the County of Riverside Transportation Department shall relinquish ownership of all cultural resources to the Torres-Martinez Desert Cahuilla Indians, including sacred items, burial goods, and all archaeological artifacts and non-human remains. If cultural resources are discovered outside of land owned by the Torres-Martinez Desert Cahuilla Indians, the County of Riverside Transportation Department shall coordinate redeposition or relinquishment of the artifacts with the Torres-Martinez Desert Cahuilla Indians and the landowner.

A copy of the IS/MND is available for review at the following locations:

- County of Riverside Transportation Department, 3525 14th Street, Riverside, 92501; and
- Mecca Library, 91260 66<sup>th</sup> Ave, Mecca, California 92254

and at the County of Riverside Transportation Department website:

https://rcprojects.org/thermaloasis

Non Rulincki

3/22/23

∕y∕an Bulinski

Date

Environmental Project Manager

an Bulinski

County of Riverside Transportation Department

THIS PAGE LEFT BLANK INTENTIONALLY

# TABLE OF CONTENTS

Project Description	1
Purpose and Need	
Permits and Approvals Needed	2
Environmental Factors Potentially Affected	35
CEQA Environmental Checklist	
I. AESTHETICS	36
II. AGRICULTURE AND FOREST RESOURCES	38
III. AIR QUALITY	56
IV. BIOLOGICAL RESOURCES	67
V. CULTURAL RESOURCES	118
VI. TRIBAL CULTURAL RESOURCES	141
VII. ENERGY	
VIII. GEOLOGY AND SOILS	150
IX. GREENHOUSE GAS EMISSIONS	
X. HAZARDS AND HAZARDOUS MATERIALS	158
XI. HYDROLOGY AND WATER QUALITY	177
XII. LAND USE AND PLANNING	
XIII. MINERAL RESOURCES	191
XIV. NOISE	
XV. POPULATION AND HOUSING	
XVI. PUBLIC SERVICES	
XVII. RECREATION	
XVIII. TRANSPORTATION	
XVIX. UTILITIES AND SERVICE SYSTEMS	201
XX. WILDFIRE	
XXI. MANDATORY FINDINGS OF SIGNIFICANCE	
List of Preparers	207
References	208

### **List of Appendices**

Appendix A Mitigation Monitoring and Reporting Program

Appendix B Air Quality Road Construction Emissions Model

Appendix C NRCS-CPA-106 Form

Appendix D CNDDB, USFWS, CNPS, and CDFW Special Status Species Table

Appendix E AB 52 Native American Correspondence Log

Appendix F Acronyms

## **List of Technical Studies (Bound Under Separate Cover)**

Natural Environment Study

Historic Property Survey Report/Archaeological Survey Report/Extended Phase I Report/Historic Resources Evaluation Report/Finding of Effect (Not For Public Distribution)

Initial Site Assessment for Hazardous Waste

Water Quality Assessment Report

Visual Impact Assessment Memorandum

Farmland Impact Memorandum

Location Hydraulic Study

List of Figures	
Figure 1. Vicinity Map	4
Figure 2. Project Location	5
Figure 3. Project Features	7
Figure 4. Farmland Impacts	41
Figure 5. Prime Farmlands	
Figure 6. South Coast Air Basin and Air Quality Monitoring Station	57
Figure 7. Land Cover Types within the Biological Study Area	
Figure 8. Jurisdictional Waters	
Figure 9. Project Impacts to Waters	97
Figure 10. APE Limits	126
Figure 11. California Greenhouse Gas Inventory by Economic Sector	155
Figure 12. Known Hazardous Waste Sites	
Figure 13. FEMA Firmette Map	188
List Of Tables	
Table 1. Ambient Air Quality Standards	60
Table 2. Attainment for the Salton Sea Air Basin	
Table 3. South Coast Air Quality Management District Thresholds of Significance	
Table 4. Road Construction Emissions Model Compared To Thresholds of Significance	
Table 5. Construction CO <sub>2</sub> Emissions Compared to Threshold of Significance	156
Table 6. REC Evidence	
Table 7. Construction Equipment Noise Emission Levels	192

#### Introduction

The County of Riverside (County) has prepared this Draft Initial Study (IS) with Proposed Mitigation Negative Declaration (MND) in support of the proposed Thermal/Oasis Active Transportation Project (Project). The County is the lead agency under CEQA. The Project is located on Torres-Martinez Desert Cahuilla Indian tribal land. The County of Riverside will use this IS/MND to determine if the proposed Project would result in significant effects to the environment.

This document has been completed in accordance with the requirements set forth in the CEQA of 1970 Division 13 of the Public Resources Code, the CEQA Regulations 40 CFR part 1500-15008 and the CEQA Guidelines, Title 14 CCR 15000.

This IS/MND provides a detailed description of the proposed Project and provides an analysis of the potential environmental consequences and a discussion of impact avoidance and mitigation measures associated with the proposed Project. Consistent with the requirements of CEQA, the County of Riverside will review and analyze the environmental consequences associated with the proposed Project, and either determine that a proposed MND is appropriate under CEQA, or request that an Environmental Impact Report (EIR) be prepared.

#### **Project Description**

The County, in cooperation with the California Department of Transportation (Caltrans), proposes to construct approximately 14 miles of multi-function trail and sidewalk infrastructure in the communities of Thermal and Oasis in the eastern Coachella Valley, Riverside County. The project area is also within tribal land of the Torres-Martinez Desert Cahuilla Indians (TMDCI). The general route is a multi-function trail loop that runs along 66th Avenue, Pierce Street, 74th Avenue and Harrison Street, with an additional segment extending north along Harrison Street to Echols Road. and a sidewalk along Middleton Street between Harrison Street and 66th Avenue. An additional sidewalk would supplement the multi-function trail on the portion of 66th Avenue between Harrison Street and Tyler Street. Along a portion of 66th Avenue the trail alignment is anticipated to occupy a raised access path along an existing irrigation channel, owned and operated by the Coachella Valley Water District (CVWD) outside of the road right of way. The trail may also be placed along a CVWD canal on top of the adjacent levee at the intersection of Fillmore Street and 66th Avenue to its connection on Pierce Street, pending approval from CVWD to utilize this access road for the trail alignment. The project area encompasses both the potential trail alignment along the CVWD levee access road and the area along 66th Avenue and Pierce Street in the event that the trail cannot be placed adjacent to the canal. Similarly, the project area extends along Middleton Street, south of Harrison Street in the event the sidewalk is extended along this area to provide additional access to this commercial and residential area.

The proposed multi-function trail is a paved 10-foot-wide asphalt path situated primarily within road right of way with a minimum 5-foot buffer from the adjacent travel lanes. The proposed concrete sidewalk will be 6-foot-wide with adjacent street-side curb constructed at the edge of the existing travel lane.

Several crossings will be required at intersecting streets and driveways along the multi-function trail route. All crossings will be at-grade and controlled in accordance with existing traffic control measures, unless specific safety concerns dictate otherwise. Although the preferred multi-function trail route is planned along the inside of the overall street loop to minimize arterial street crossings, it is anticipated that the alignment may shift outside the loop in places. Any street crossings will be at-grade and appropriate traffic control will be installed.

Multiple channel or drainage crossings will be required for the multi-function trail to traverse existing irrigation channels and drainage paths. Whether by bridge, culvert extensions or low water crossings, hydraulic impact to the existing facilities will be minimized. Bridges and other elevated crossings will be light-duty and will avoid the use of piers within waterways.

Drainage improvements will be designed to maintain current drainage patterns. The current drainage is typically comprised of half-street cross fall runoff which will be collected between the roadway and the trail and conveyed past the trail via culverts or at-grade crossings. No regional drainage facilities are anticipated to be impacted and no significant new drainage facilities are expected to be constructed.

Most of the multi-function trail alignment along Harrison Street, Pierce Street, and 74<sup>th</sup> Avenue will require earth fill to raise the trails to elevations appropriate for public use. The alignment along 66<sup>th</sup> Avenue likely will require less fill material but is not anticipated to require significant soil removal. It is expected that the project will require a net import of soil material. A potential borrow site has been identified on the southeast side of 68<sup>th</sup> Avenue and Pierce Street.

The project will require sliver right-of-way acquisition from numerous parcels along the project alignment to accommodate the multi-function trail and sidewalk. Temporary construction easements during construction would also be acquired from property owners. Areas of the project within the tribal boundaries of the Torres-Martinez Desert Cahuilla Indians will require right-of-way for the project to be negotiated with both the Bureau of Indian Affairs and the tribe.

Relocation and/or modification of existing utilities may be required at various locations throughout the project, including Imperial Irrigation District (IID) electric facilities, CVWD water and sanitary sewer facilities, CVWD irrigation facilities, CVWD/Caltrans drainage facilities, Frontier Communications telephone facilities and Charter Communications cable facilities. In areas where existing pole line alignments are in close proximity to street rights of way, minor street alignment shifts may be necessary to avoid major pole line relocations.

#### **Purpose and Need**

The purpose of the Project is to accommodate and promote multi-modal mobility by creating an ADA-compliant pedestrian/bicycle facility in the communities of Thermal and Oasis. Additionally, it is to enhance pedestrian and bicycle safety in the Project area by providing a separate multi-modal trail from vehicular traffic.

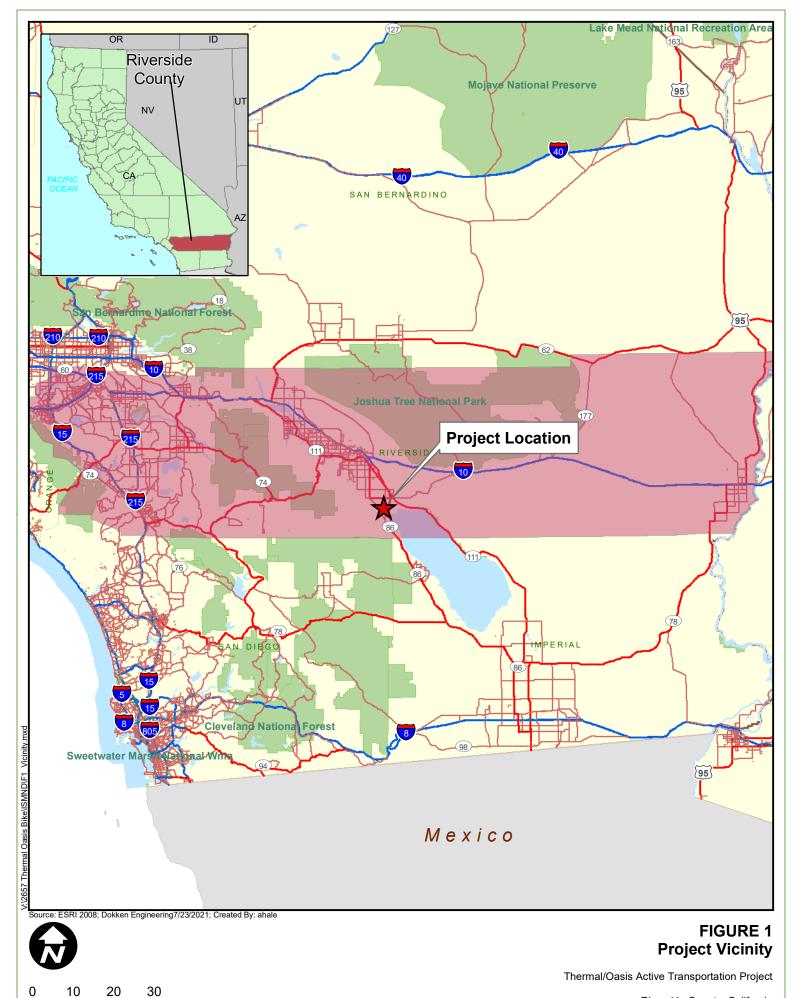
Pedestrians and bicyclists currently use the paved shoulder or unpaved area directly adjacent to roadways within the Project area as their path of travel in proximity to vehicular traffic. The Project is needed because the transportation network in the predominantly rural, agricultural area, lacks consistent pedestrian or bicycle facilities.

#### **Permits and Approvals Needed**

The following consultations and environmental permits will be obtained prior to the start of construction.

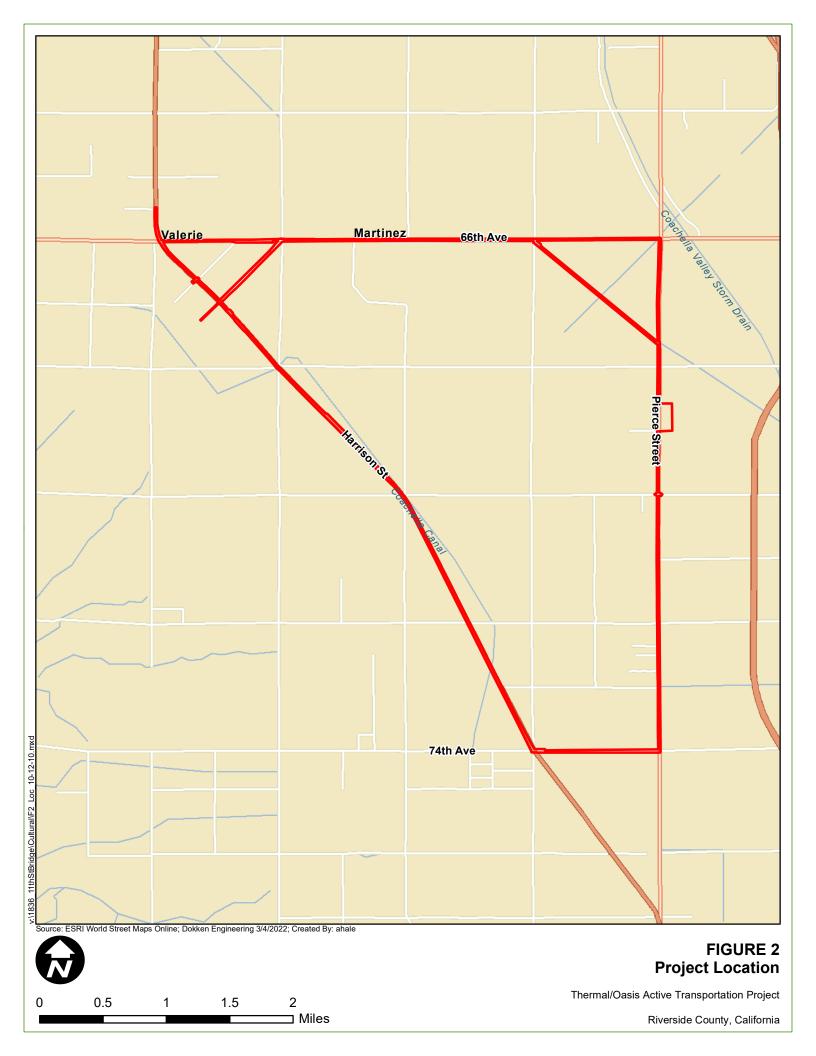
Agency	Permit/Approval	Status
Colorado River Regional Water Quality Control Board	Section 401 Water Quality Certification	Anticipated 2023

U.S. Environmental Protection Agency	Section 401 Water Quality Certification	Anticipated 2023
U.S. Army Corps of Engineers	Section 404 Nationwide Permit	Anticipated 2023
California Department of Fish and Wildlife	Section 1602 Streambed Alteration Agreement	Anticipated 2023
Bureau of Indian Affairs	NEPA Categorical Exclusion	Approved January 2022
Bureau of Indian Affairs	Right-of-Way Approval	Anticipated 2023

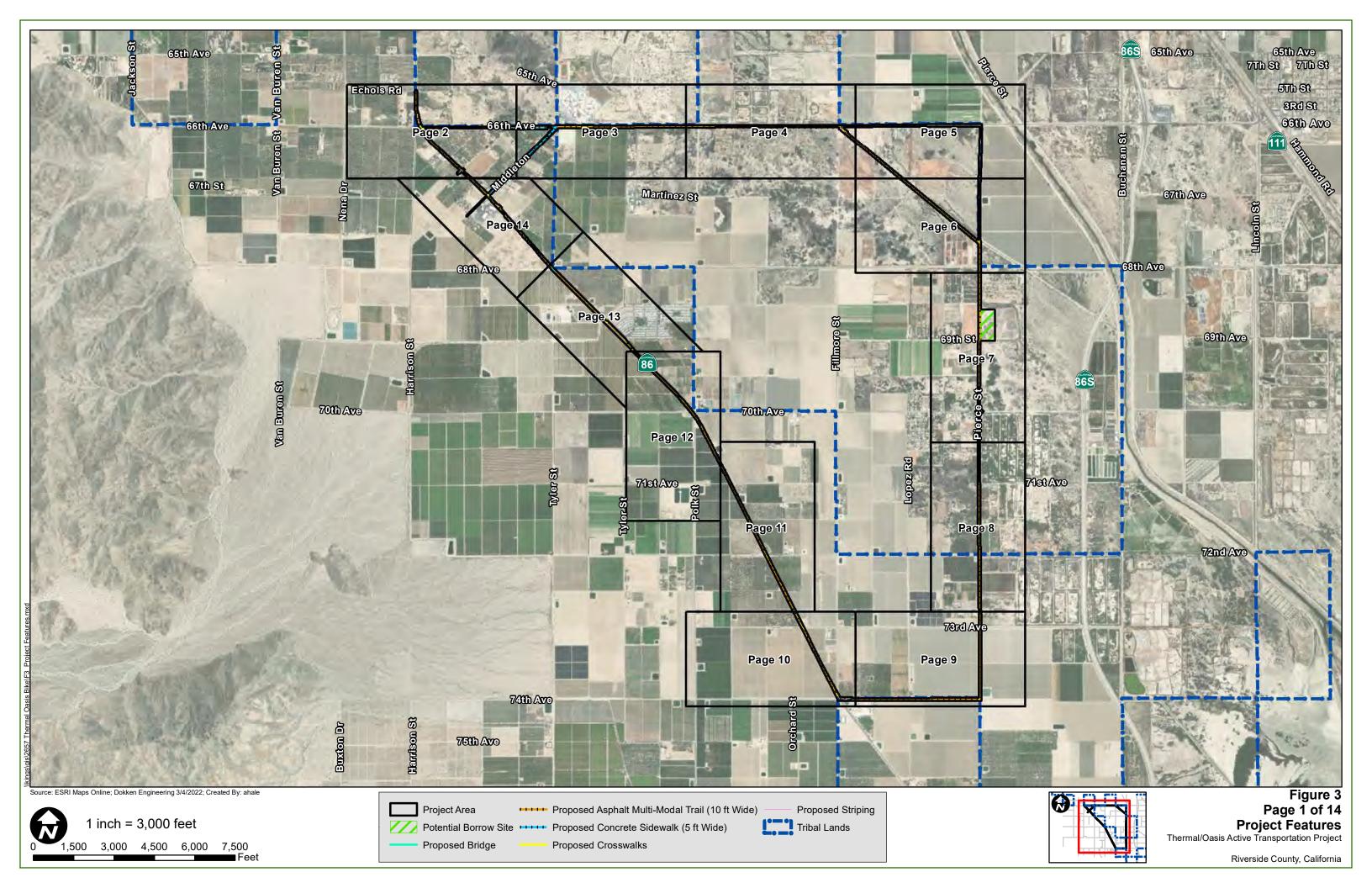


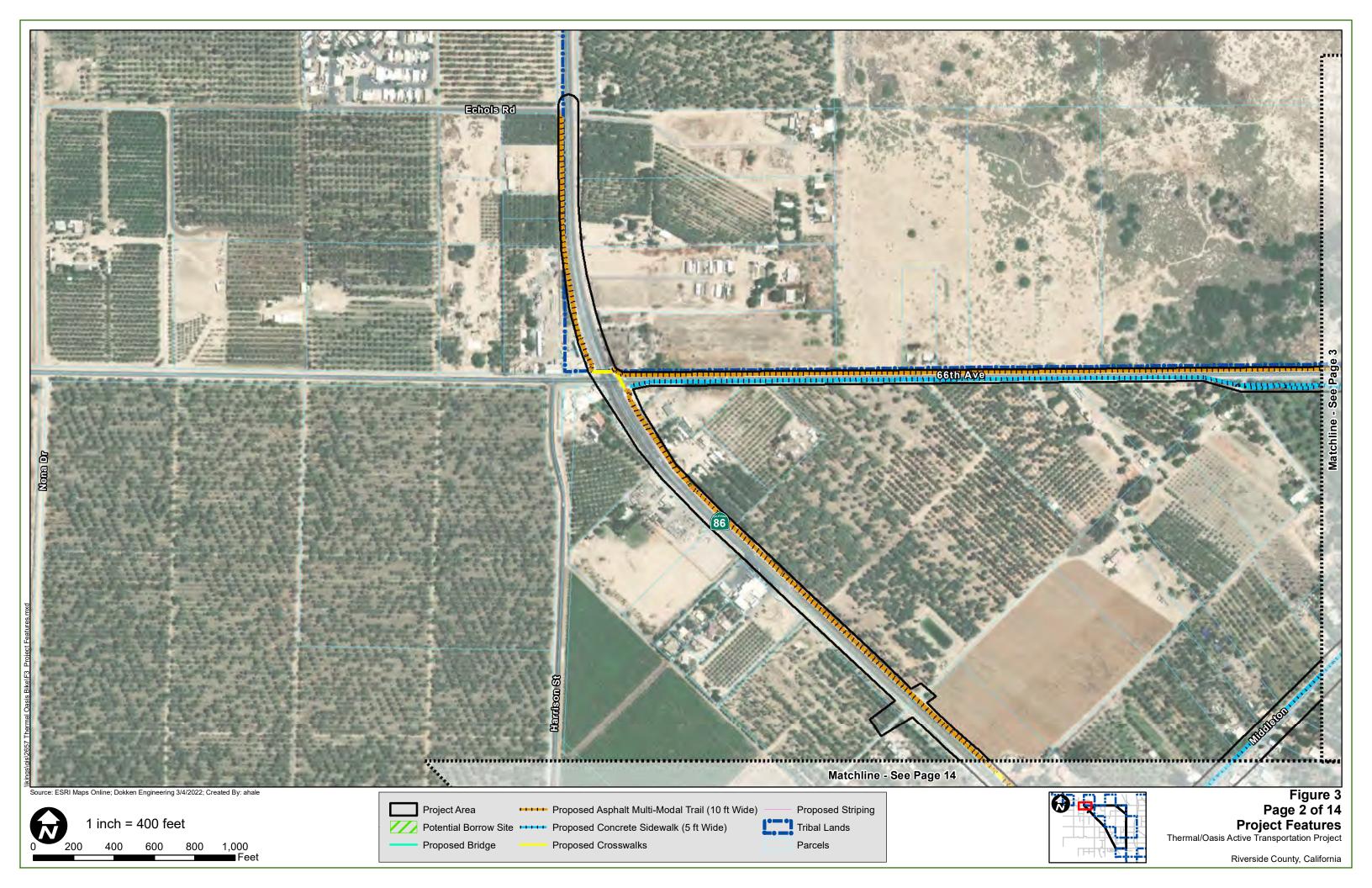
Miles

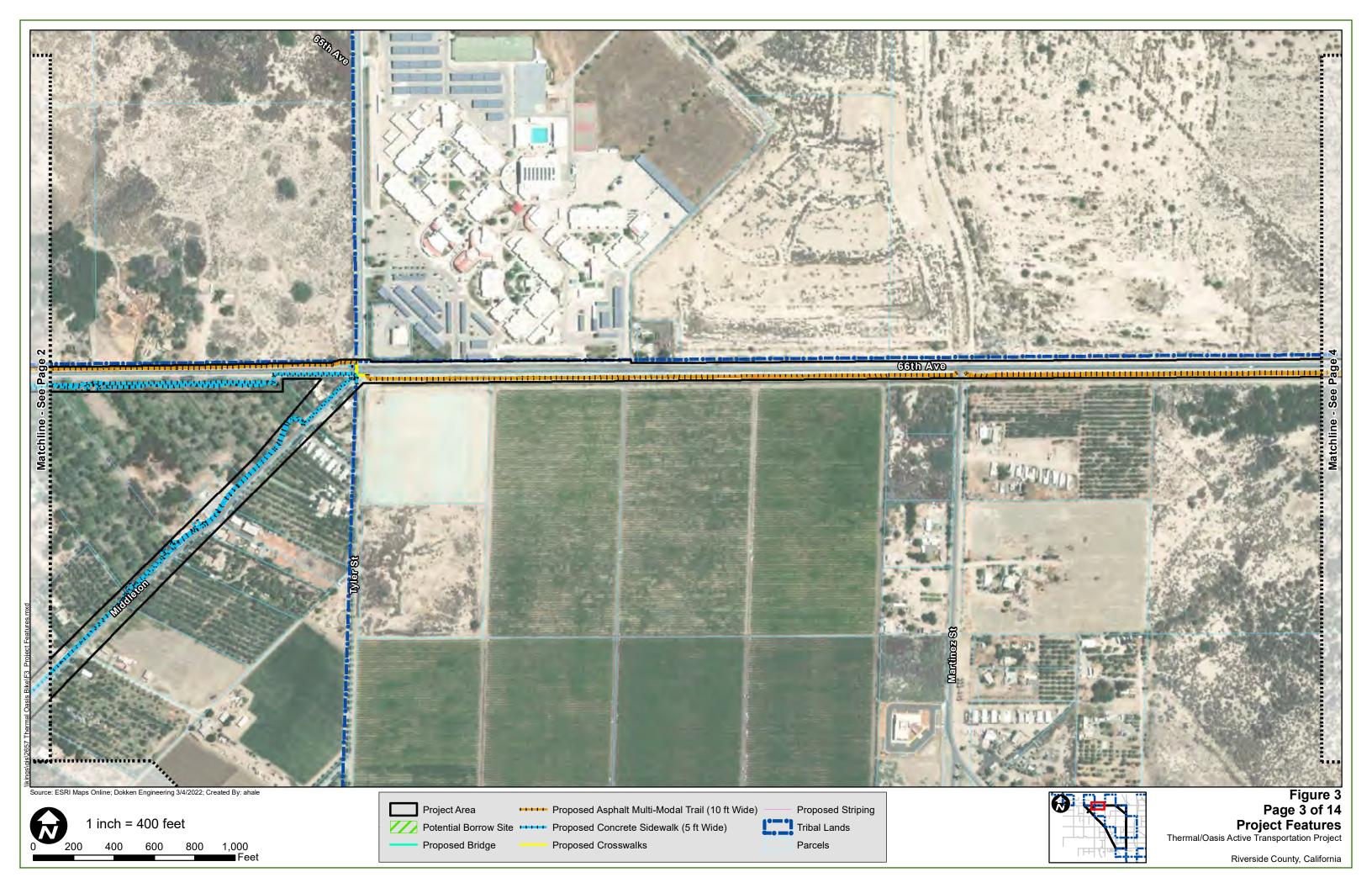
Riverside County, California

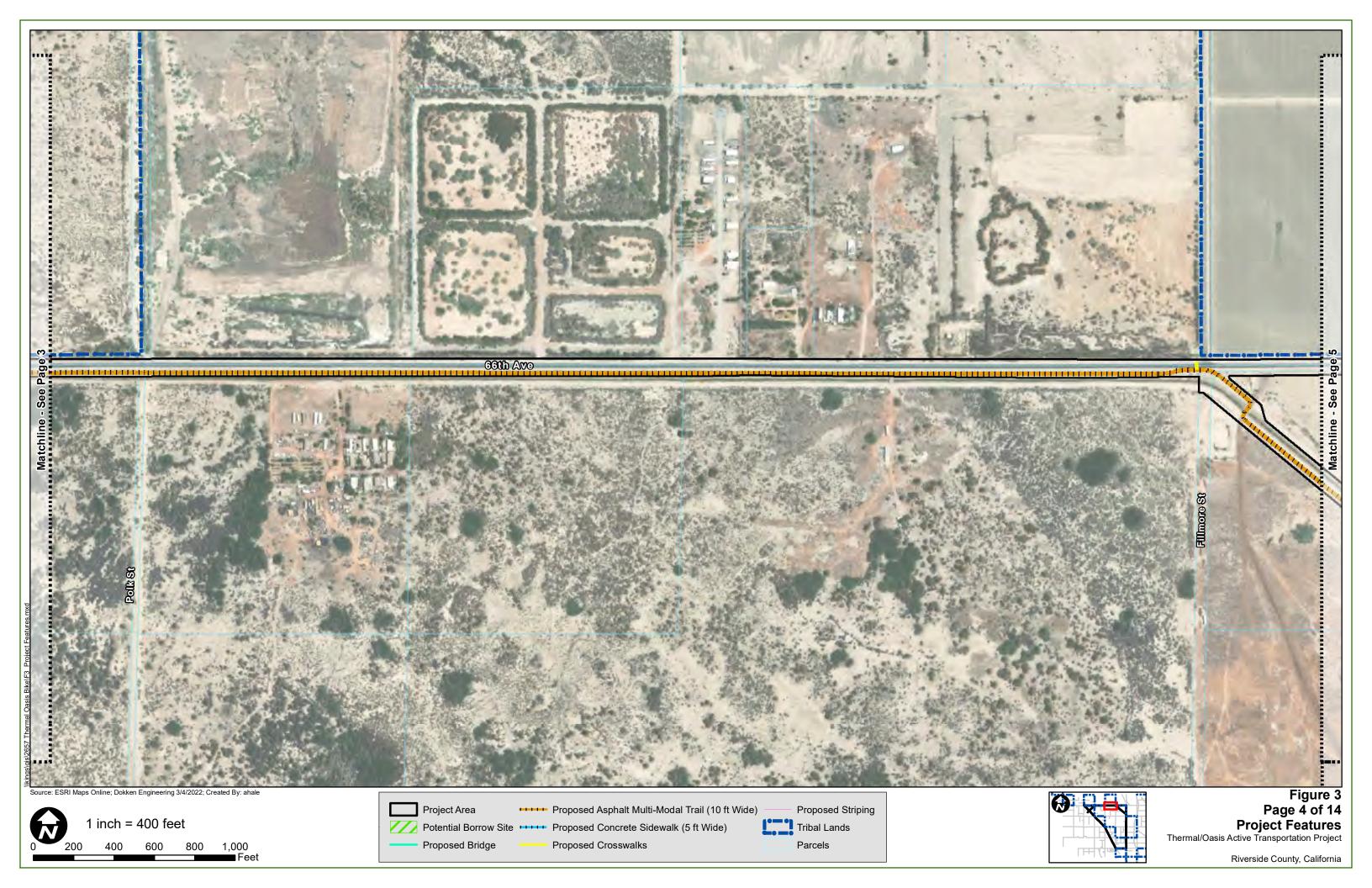


[THIS PAGE IS INTENTIONALLY LEFT BLANK]

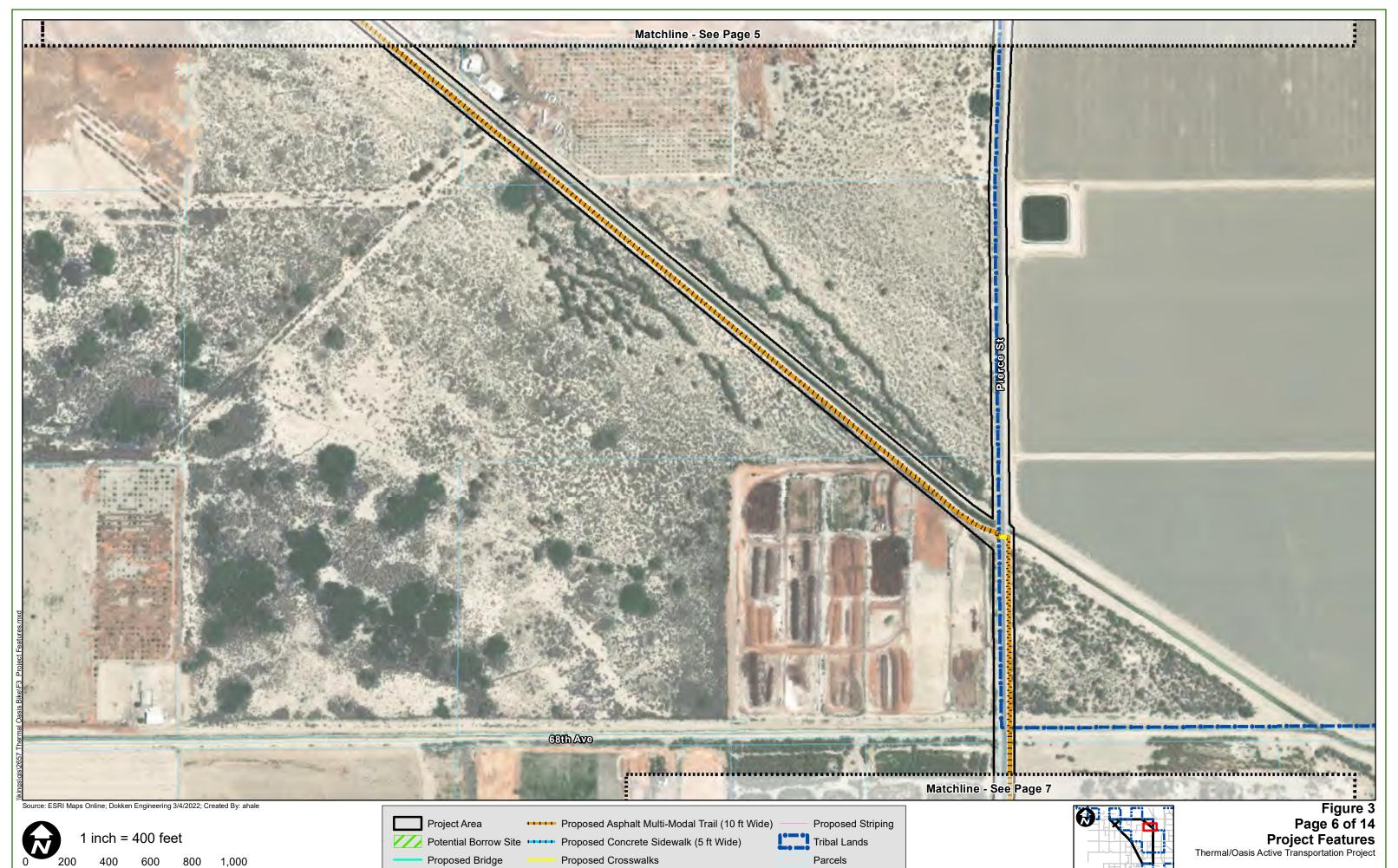




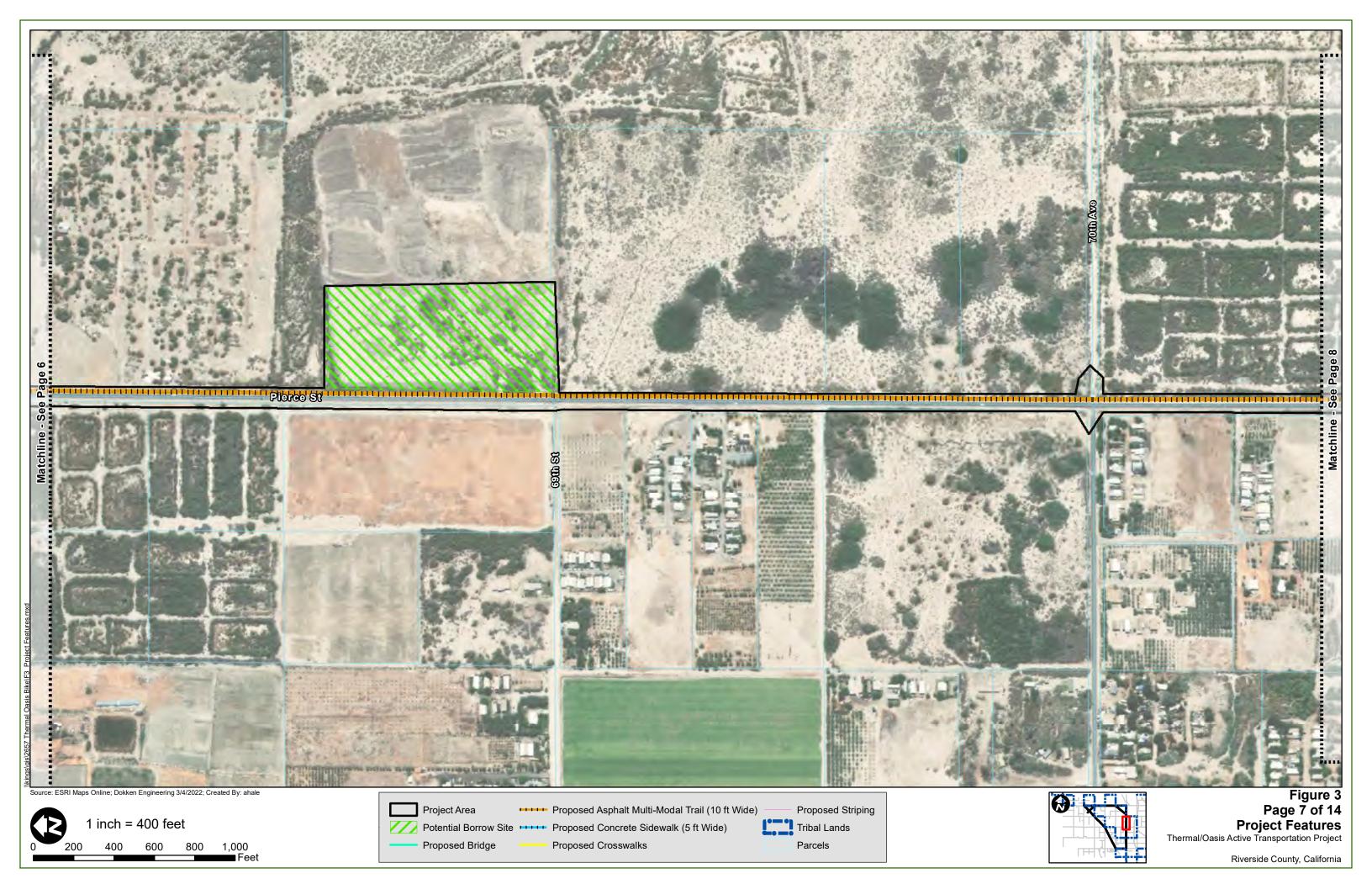





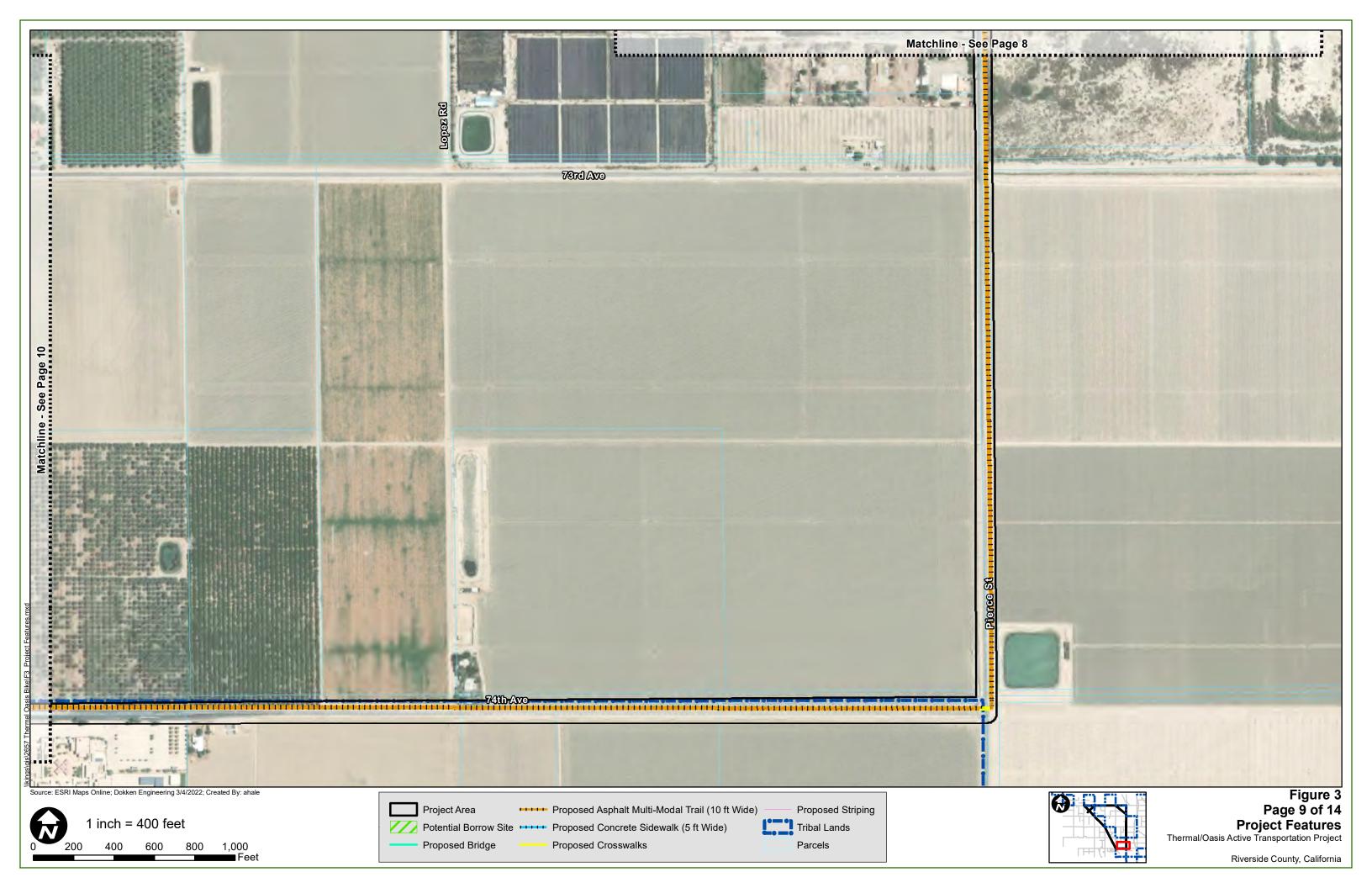


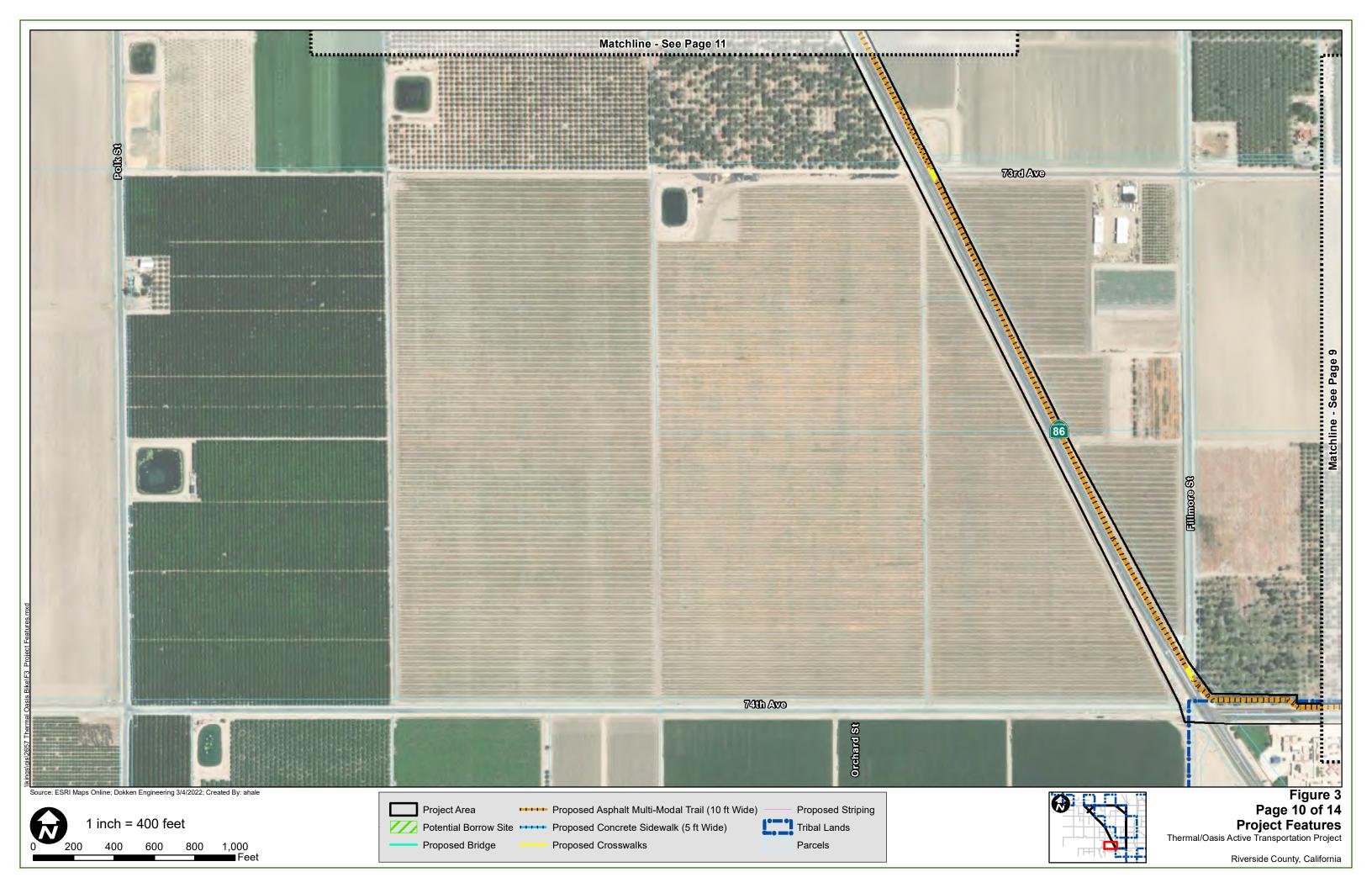


Riverside County, California



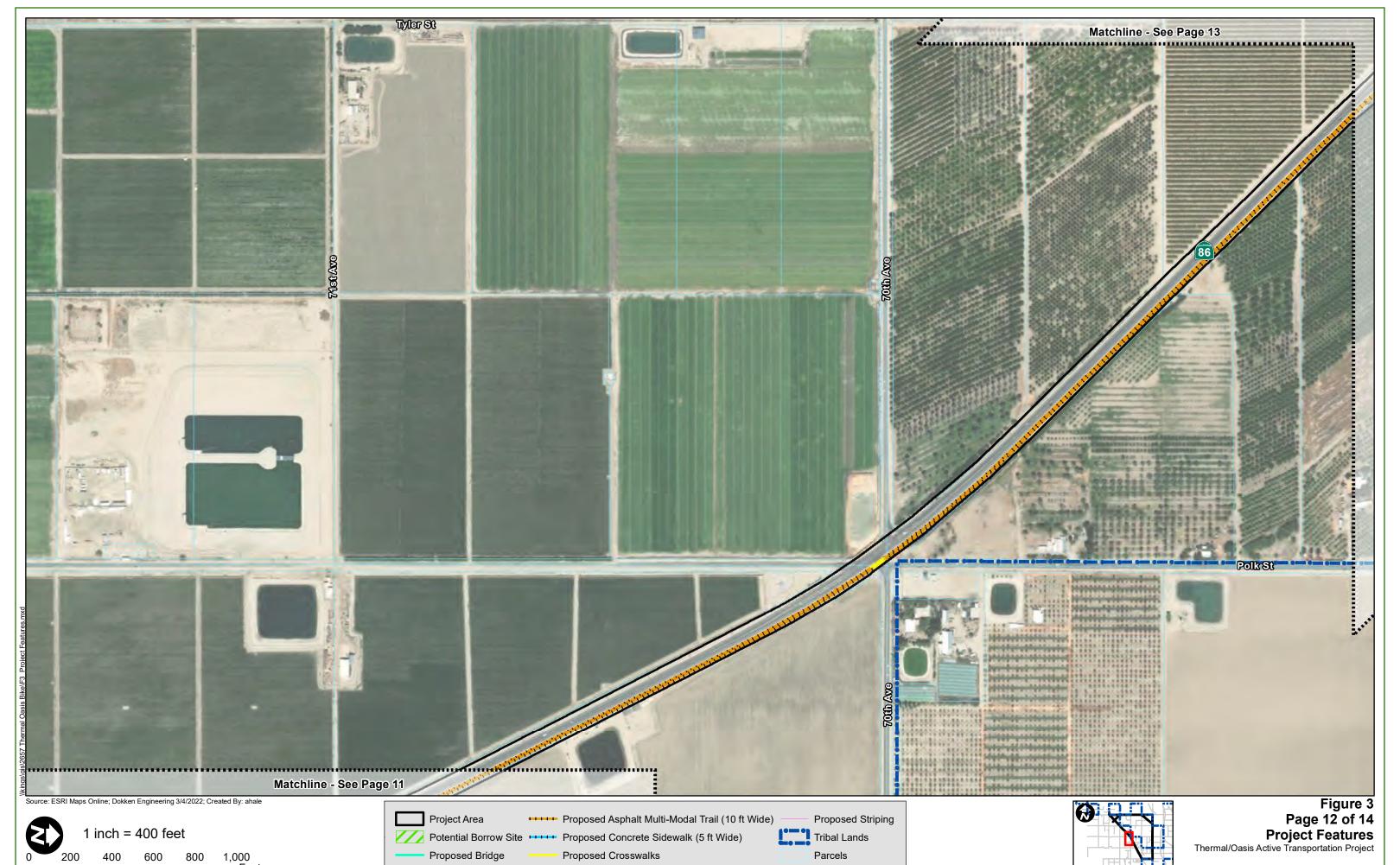




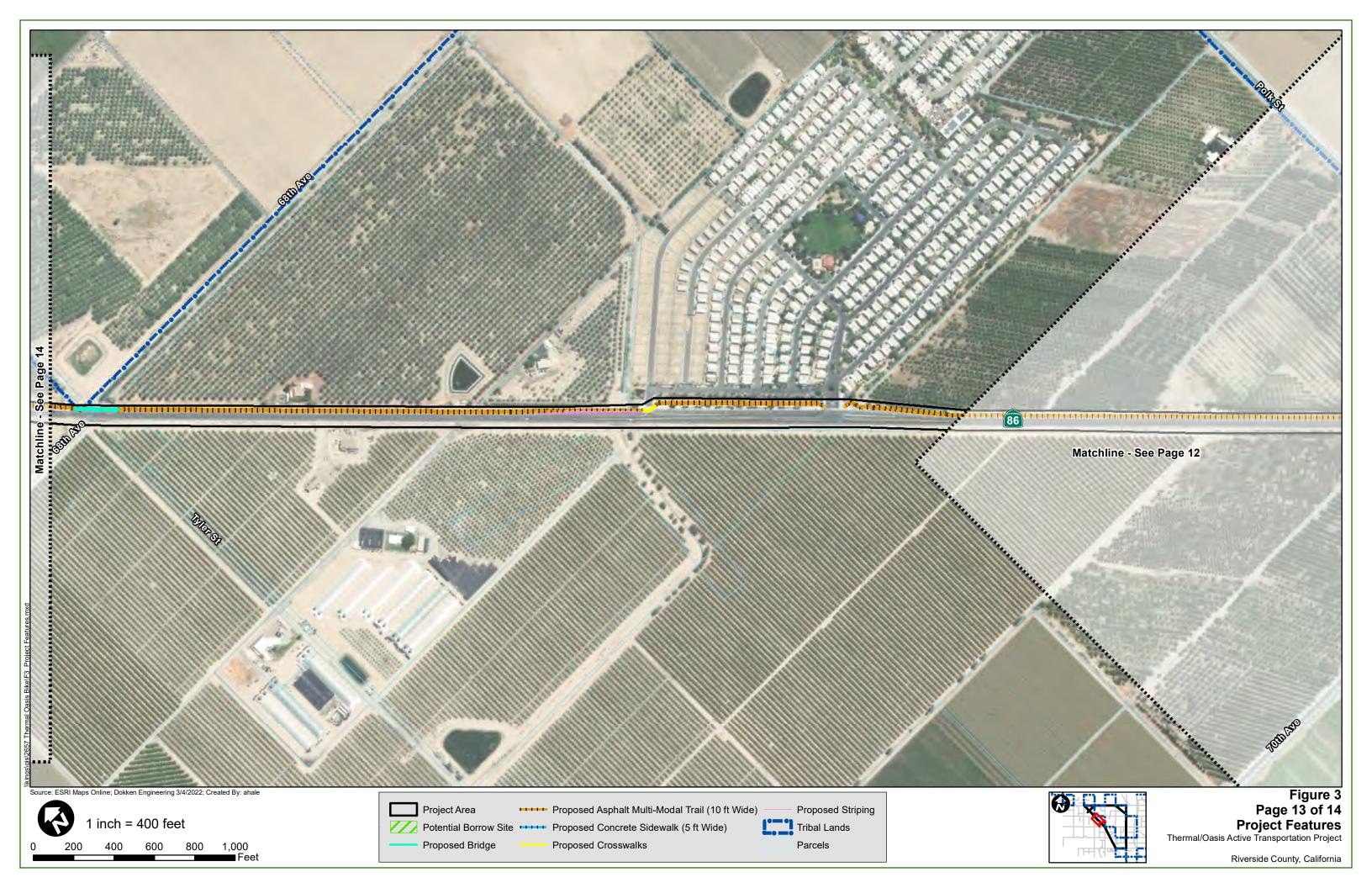


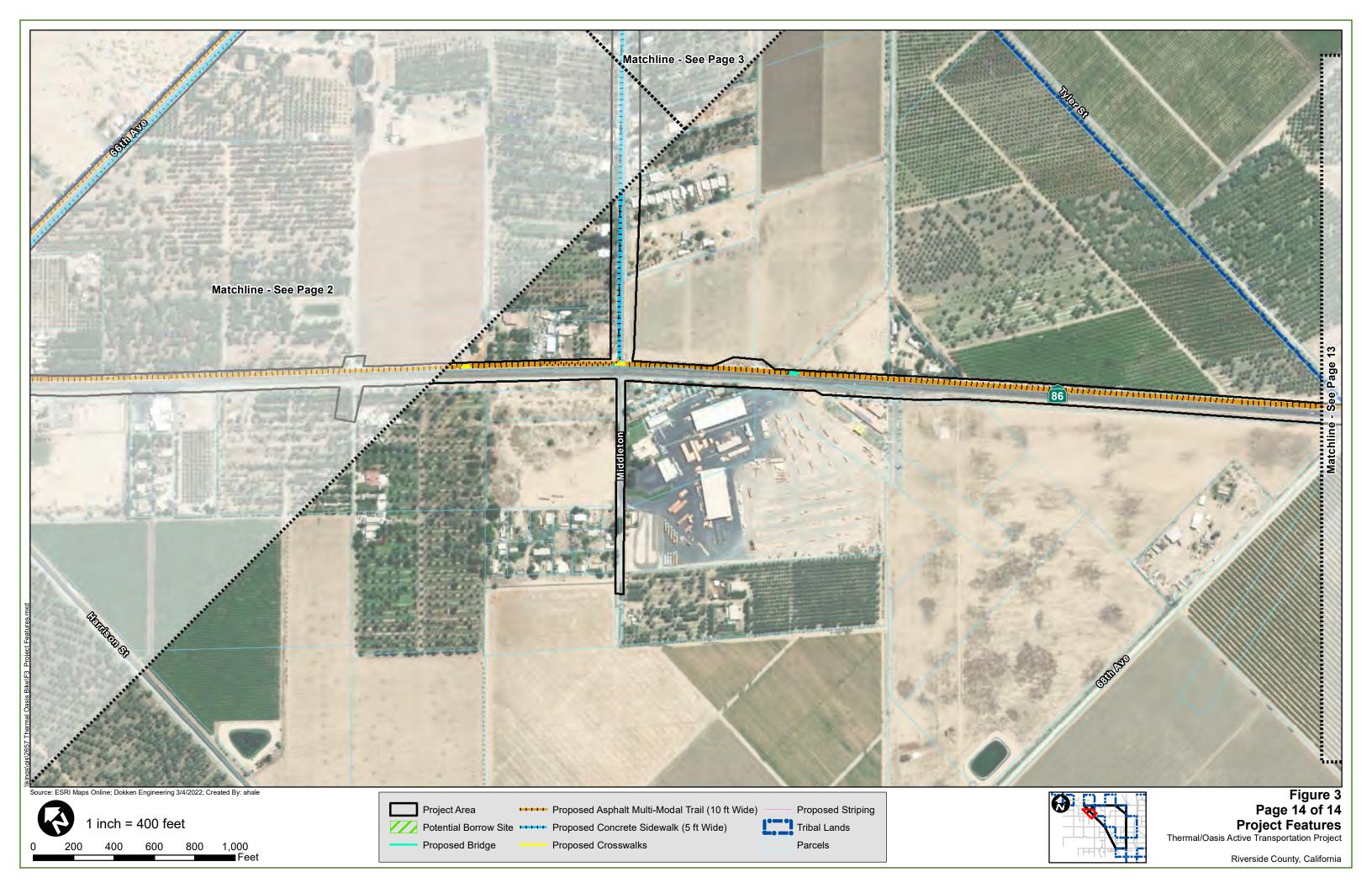


Riverside County, California



Riverside County, California





## **Environmental Factors Potentially Affected**

The environmental factors checked below would be potentially affected by this Project, with Less Than Significant Impact with Mitigation Incorporated, as indicated by the checklist on the following pages.

$\boxtimes$	Aesthetics	$\boxtimes$	Agriculture and Forestry	$\boxtimes$	Air Quality
$\boxtimes$	Biological Resources	$\boxtimes$	Cultural Resources	$\boxtimes$	Tribal Cultural Resources
$\boxtimes$	Energy	$\boxtimes$	Geology/Soils	$\boxtimes$	Greenhouse Gas Emissions
$\boxtimes$	Hazards and	$\boxtimes$	Hydrology/Water Quality		Land Use/Planning
	Hazardous Materials				_
	Mineral Resources	$\boxtimes$	Noise		Population/Housing
$\boxtimes$	Public Services		Recreation	$\boxtimes$	Transportation
$\boxtimes$	Utilities/Service		Wildfire	$\boxtimes$	Mandatory Findings of
	Systems				Significance

- 1. The proposed project would have no effect on: Land Use and Planning, Mineral Resources, Population and Housing, Recreation, and Wildfire.
- In addition, the proposed project would have no significant effect on: Aesthetics, Agriculture and Forest Resources, Air Quality, Cultural Resources, Energy, Geology, Soils, and Paleontological Resources, Greenhouse Gas Emissions, Hazards and Hazardous Materials, Hydrology and Water Quality, Noise, Public Services, Transportation, and Utilities and Service Systems.
- 3. The proposed project would have less-than-significant effects with mitigation for Biological Resources, Tribal Cultural Resources, and Mandatory Findings of Significance. Mitigation measures for impacts on these resource areas are identified in Sections IV, Section VI, and Section XXI of this Initial Study, and in Appendix A (Mitigation Monitoring and Reporting Program).

#### **CEQA Environmental Checklist**

This checklist identifies physical, biological, social and economic factors that might be affected by the proposed Project. In many cases, background studies performed in connection with the Projects indicate no impacts. A NO IMPACT answer in the last column reflects this determination. Where there is a need for clarifying discussion, the discussion is included either following the applicable section of the checklist or is within the body of the environmental document itself. The questions in this form are intended to encourage the thoughtful assessment of impacts and do not represent thresholds of significance.

I. AESTHETICS:  Except as provided in Pubic Resources Code Section 21099, would the project:	Potentially Significant Impact	Less Than Significant with Mitigation Incorporated	Less Than Significant Impact	No Impact
a) Have a substantial adverse effect on a scenic vista?				$\boxtimes$
b) Substantially damage scenic resources, including, but not limited to, trees, rock outcroppings, and historic buildings within a state scenic highway?				
c) In non-urbanized areas, substantially degrade the existing visual character or quality public views of the site and its surroundings? (Public views are those that are experienced from publicly accessible vantage point). If the project is in an urbanized areas, would the project conflict with applicable zoning and other regulations governing scenic quality?				
d) Create a new source of substantial light or glare which would adversely affect day or nighttime views in the area?				

**Source(s):** Visual Impact Assessment, Thermal/Oasis Active Transportation Project (March 2021 & Riverside County General Plan (2020)

### **Findings of Fact:**

- a-b) **No Impact.** The County does not have officially-designated scenic vistas; however, the County has identified low-lying valleys, mountain ranges, rock formations, rivers, and lakes as part of their abundant natural visual resources as identified in the Land Use Element of the County General Plan. There are no rock outcroppings, mature native trees, historic buildings, or other unusual or unique features within the Project site. No impacts to scenic vistas or scenic resources are anticipated.
- c) Less Than Significant Impact. The proposed Project does not include major vertical features or other visual intrusions that would block views of the surrounding suburban setting of natural features. Proposed vertical elements would be minor, consisting of pedestrian signage and indications of pedestrian crossings adjacent to the existing roadways. During construction, motorists and neighboring residents may observe heavy construction equipment, temporary traffic control features, lighting, and construction workers. Visual effects due to Project construction would be short-term and would cease to persist upon Project completion. Impacts will be less than significant.
- d) No Impact. The proposed Project would not create a new source of substantial light or glare that would adversely affect day or nighttime views in the area. The proposed multiuse trail is designated for use between dawn and dusk, negating the need for trail lighting. However, there will be lighting at street crossings for safety. Additionally, recreational users may access the trail at night and use headlamps or flashlights while on the trail.

These light sources would not be expected to adversely affect nighttime views. There would be no impacts.

# **Avoidance, Minimization, and/or Mitigation Measures**

No impacts have been identified; therefore, no mitigation measures are required.

II. AGRICULTURE AND FOREST RESOURCES:  In determining whether impacts to agricultural resources are significant environmental effects, lead agencies may refer to the California Agricultural Land Evaluation and Site Assessment Model (1997) prepared by the California Dept. of Conservation as an optional model to use in assessing impacts on agriculture and farmland. In determining whether impacts to forest resources, including timberland, are significant environmental effects, lead agencies may refer to information compiled by the California Department of Forestry and Fire Protection regarding the state's inventory of forest land, including the Forest and Range Assessment Project and the Forest Legacy Assessment Project; and the forest carbon measurement methodology provided in Forest Protocols adopted by the California Air Resources Board. Would the project:	Potentially Significant Impact	Less Than Significant with Mitigation Incorporated	Less Than Significant Impact	No Impact
a) Convert Prime Farmland, Unique Farmland, or Farmland of Statewide Importance (Farmland), as shown on the maps prepared pursuant to the Farmland Mapping and Monitoring Program of the California Resources Agency, to non-agricultural use?				
b) Conflict with existing zoning for agricultural use, or a Williamson Act contract?				$\boxtimes$
c) Conflict with existing zoning for, or cause rezoning of, forest land (as defined in Public Resources Code section 12220(g)), timberland (as defined by Public Resources Code section 4526), or timberland zoned Timberland Production (as defined by Government Code section 51104(g))?				
d) Result in the loss of forest land or conversion of forest land to non-forest use?				$\boxtimes$
e) Involve other changes in the existing environment which, due to their location or nature, could result in conversion of Farmland, to non-agricultural use or conversion of forest land to non-forest use?				

**Source(s):** Farmland Impact Memorandum, Thermal/Oasis Active Transportation Project (March 2021).

## **Findings of Fact:**

a) Less Than Significant Impact. To identify Prime and Unique Farmland within the Project area, a Natural Resource Conservation Service (NRCS) NRCS-CPA-106 Form was completed for the Project and submitted to the NRCS for review, refer to Appendix C. The Project area is approximately 212 acres. Within the Project area, the soils mapped by NRCS are classified as approximately 45.2 acres of farmland of statewide importance, 84.4 acres of prime farmland if irrigated, 74.7 acres of prime farmland if irrigated and drained, and 3.5 acres of prime farmland if irrigated and reclaimed of excess salts and sodium. The Project area is along the shoulders of existing roads; however, due to the way NRCS classifies soils, this land is still considered potentially prime farmland. The total number of acres of suitable soils to be directly converted is 18.1 acres, with an additional 1.7 acres of indirectly converted suitable soils due to the proposed access needed that would result in some land being nonfarmable (Figure 4. Farmland Impacts).

The lands to be converted are along the shoulders of existing roads and are largely unused for agricultural purposes. Lands utilized for agricultural purposes begin outside of the roadway shoulders, with the majority of these lands unaffected by the proposed Project. It is anticipated the Project would not convert any parcels currently utilized for agricultural purposes to a non-agricultural use, nor would the Project prevent future agricultural use on these parcels as this Project is a multi-use trail and sidewalk Project. The Project anticipates sliver acquisitions along the shoulders of existing roads between the roadway and agricultural use.

Part IV of the form indicates that NRCS has determined that the Project area will have impacts to Prime and Unique Farmland, Farmland of Statewide and Local Importance compared to farmland within Riverside County. This evaluation received a relative value of the farmland (Part V) score of 88 points, which is high and indicates that the farmland within the Project area has high farmland value.

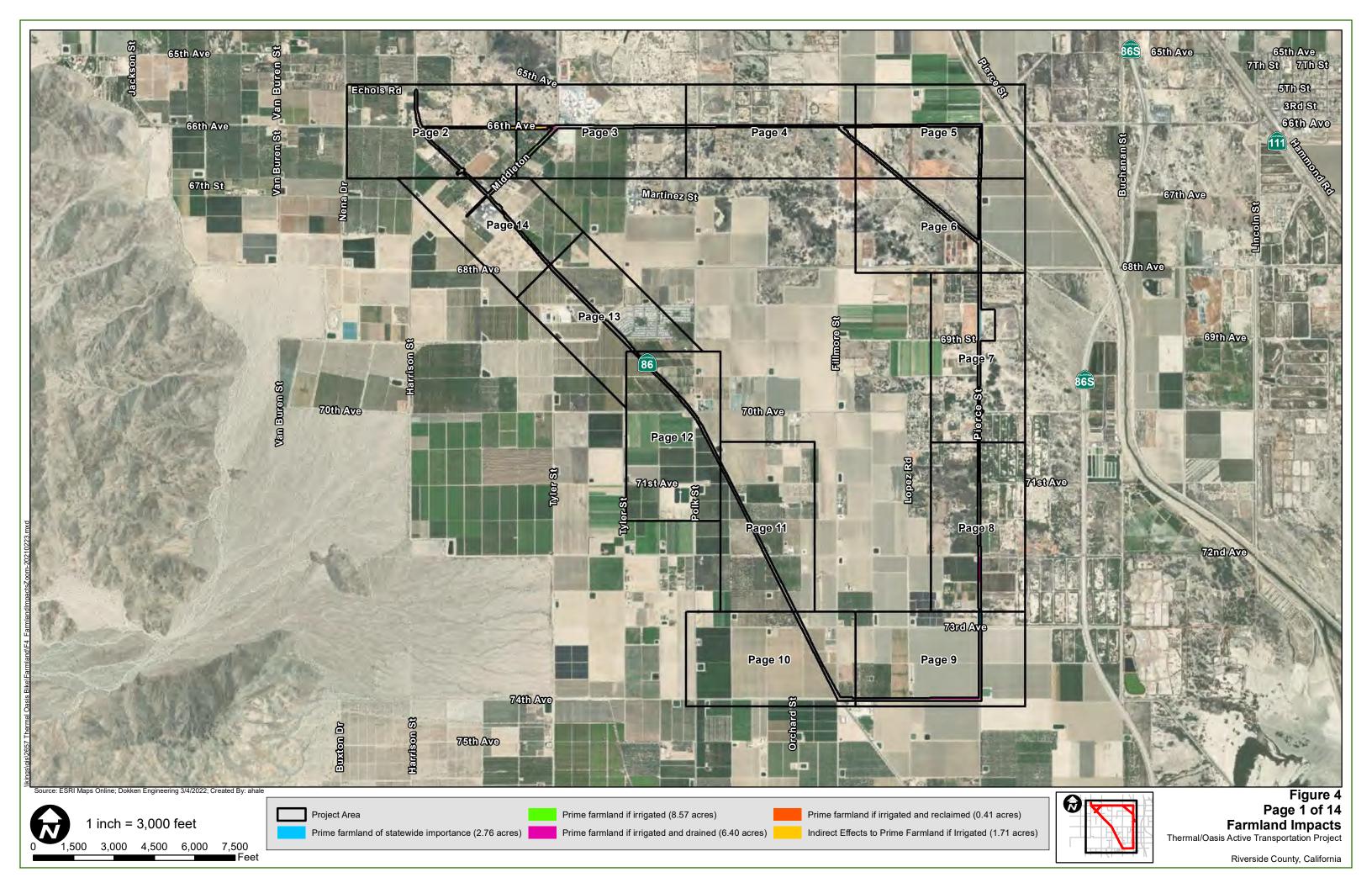
The corridor assessment portion of the form (Part VI) reflects the general suitability of farmland in the proposed Project corridor for protection/preservation. The total site assessment score for the proposed Project is moderate (88 points), which indicates that the impacts to farmland located within Project corridor needed to be evaluated.

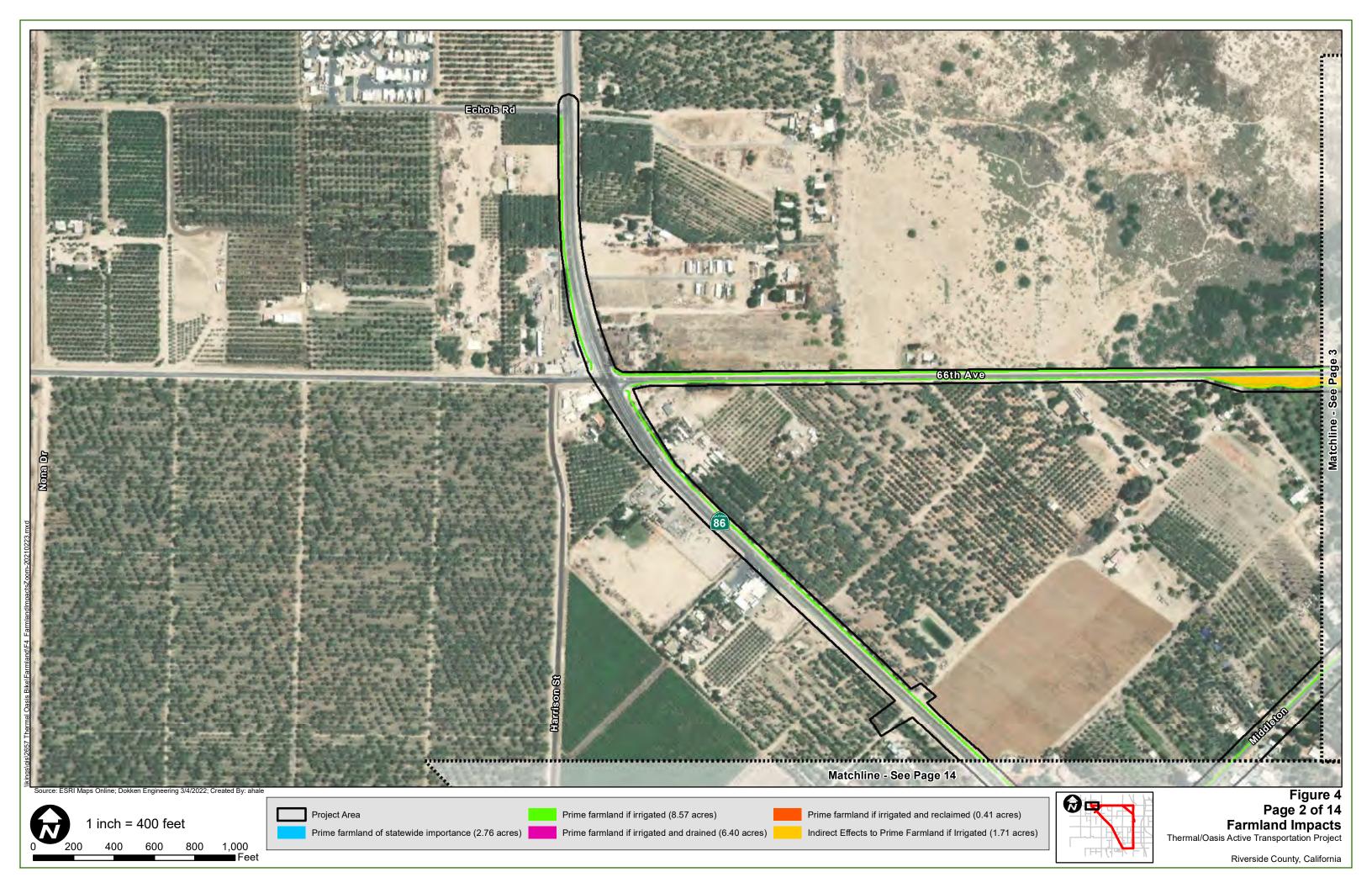
The total points equal to 176, as found in Part VII of the form. This is a combination of the relative value of the farmland and total corridor assessment. The threshold for consideration of avoidance alternatives for impacts to farmlands is a score of 160 or higher. As the score is 176, evaluation of impacts to farmlands or avoidance alternatives is recommended. Figure 5. Prime Farmlands indicates the Project area is comprised entirely of prime farmlands, and any Project design changes or alternatives would continue to impact prime farmlands. Although the assessment indicates the Project does have potential to impact farmlands, avoidance alternatives are not feasible for the Project as all lands surrounding the Project area are classified as prime farmlands and any realignment or redesign of the trail would continue to be classified as an impact to prime farmlands. Evaluation of the proposed multi-modal trail and sidewalk improvements indicate the proposed Project features would be constructed in the shoulders of existing roadway and areas where no active farming or agricultural use would occur as it is designated as County road right-of-way; therefore, the Project will have a less than significant impact on farmlands.

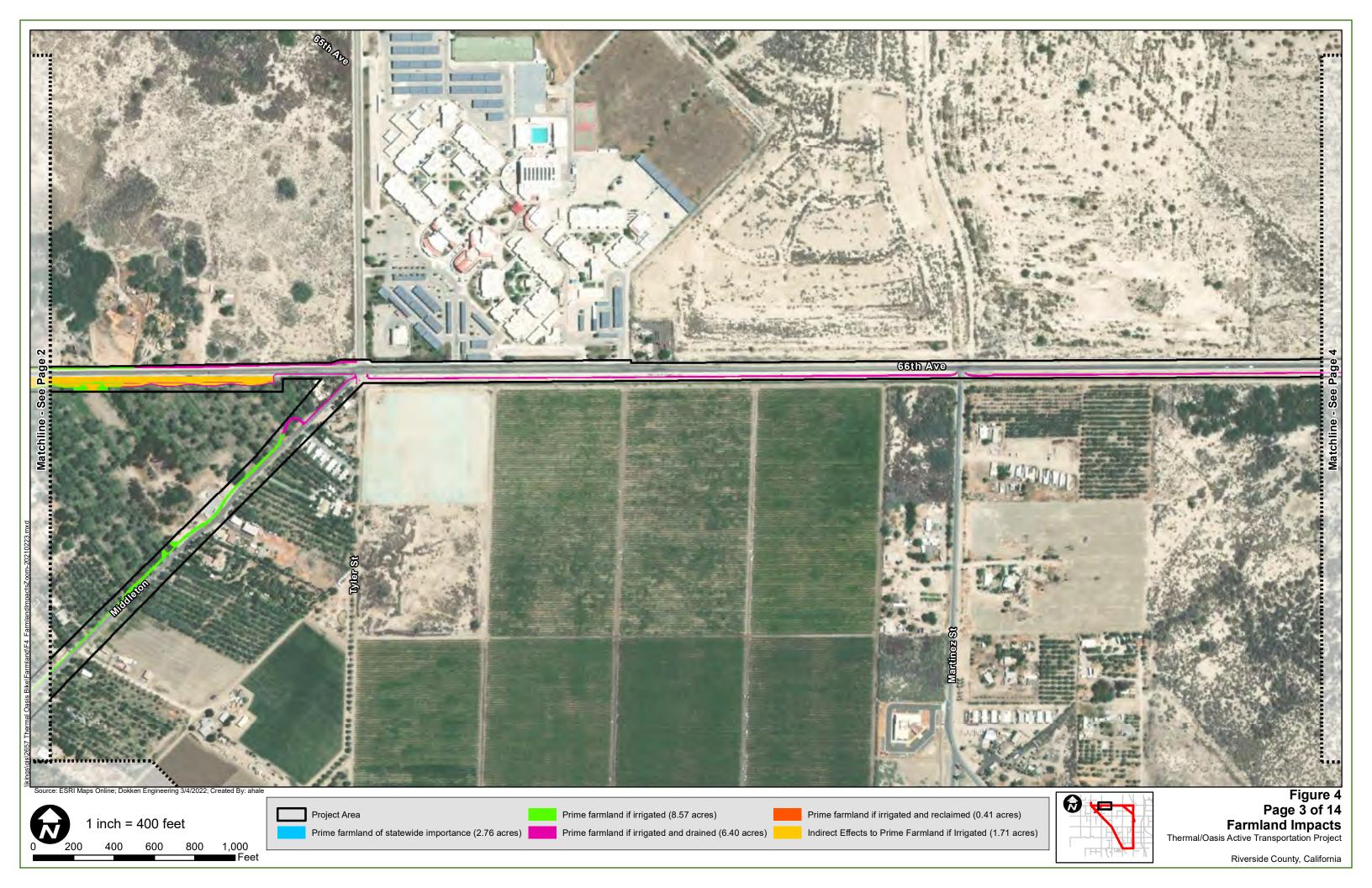
- b) **No Impact.** The Project is not located within Williamson Act contract lands or within proximity to these types of lands.
- c & d) **No Impact.** There are no forest lands or timberlands (or lands zoned as such) in the Project area. The Project would not result in the loss of forest land or conversion of forest land to non-forest use.
- e) Less Than Significant Impact. Areas within the Project area are classified as farmland of statewide importance, prime farmland if irrigated, prime farmland if irrigated and drained, and prime farmland if irrigated and reclaimed of excess salts and sodium (Figure 5. Prime Farmlands). However, the majority of the Project area is along the shoulders of existing roads and agricultural uses occur outside of the roads. Therefore, there will be a less than significant impact. No forest land is in the Project area.


## Avoidance, Minimization, and/or Mitigation Measures


No impacts have been identified; therefore, no mitigation measures are required.

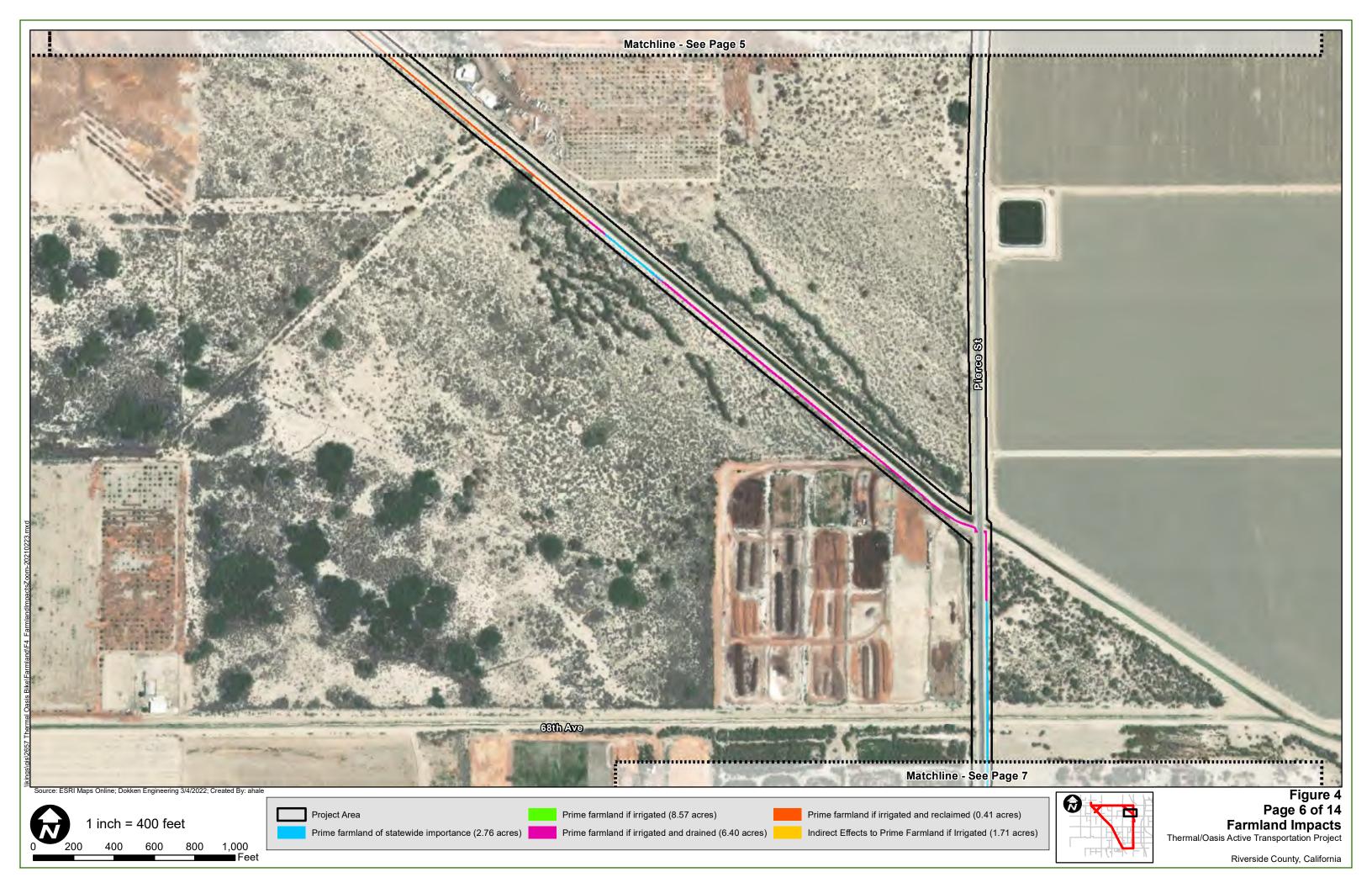


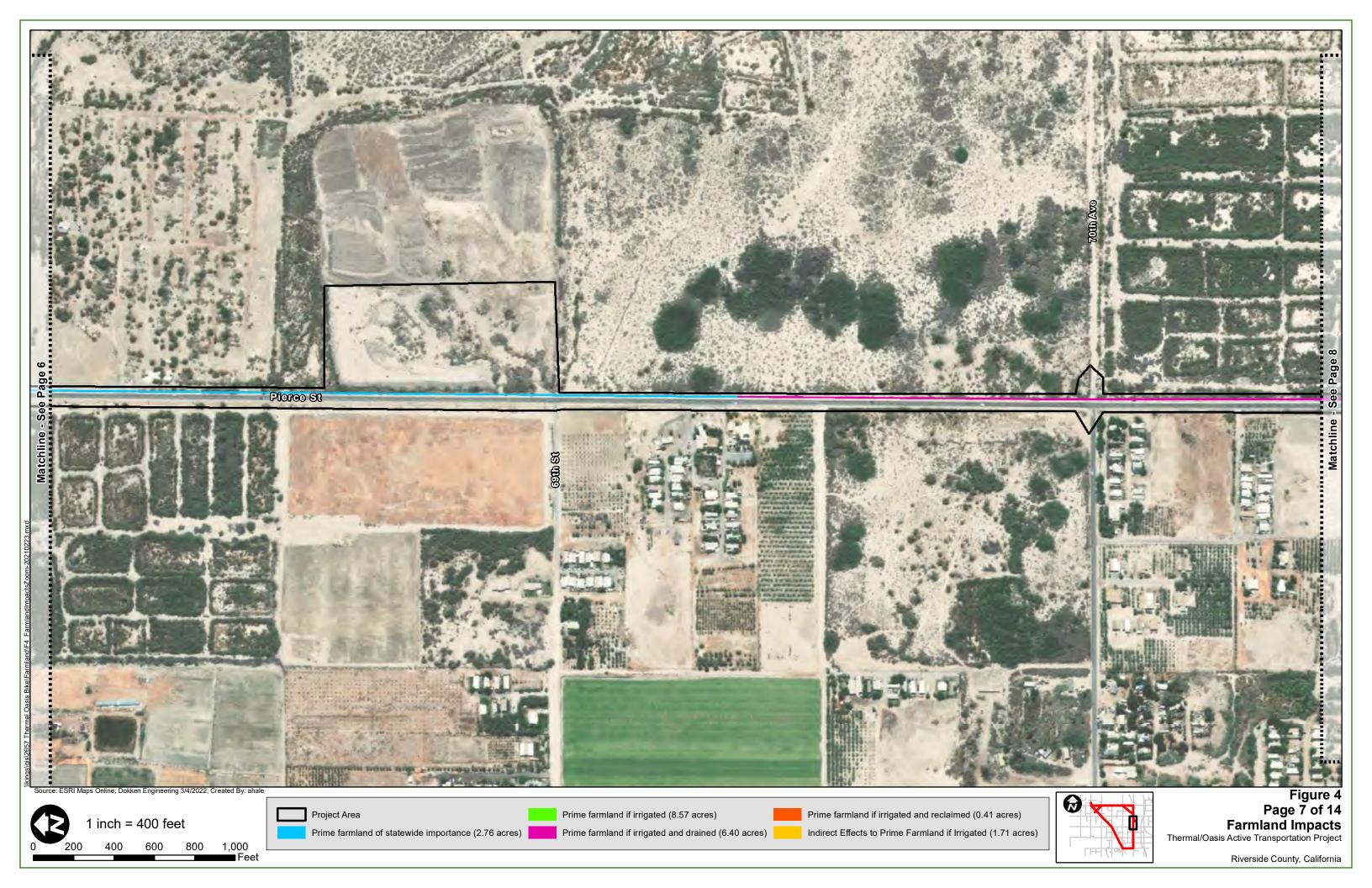


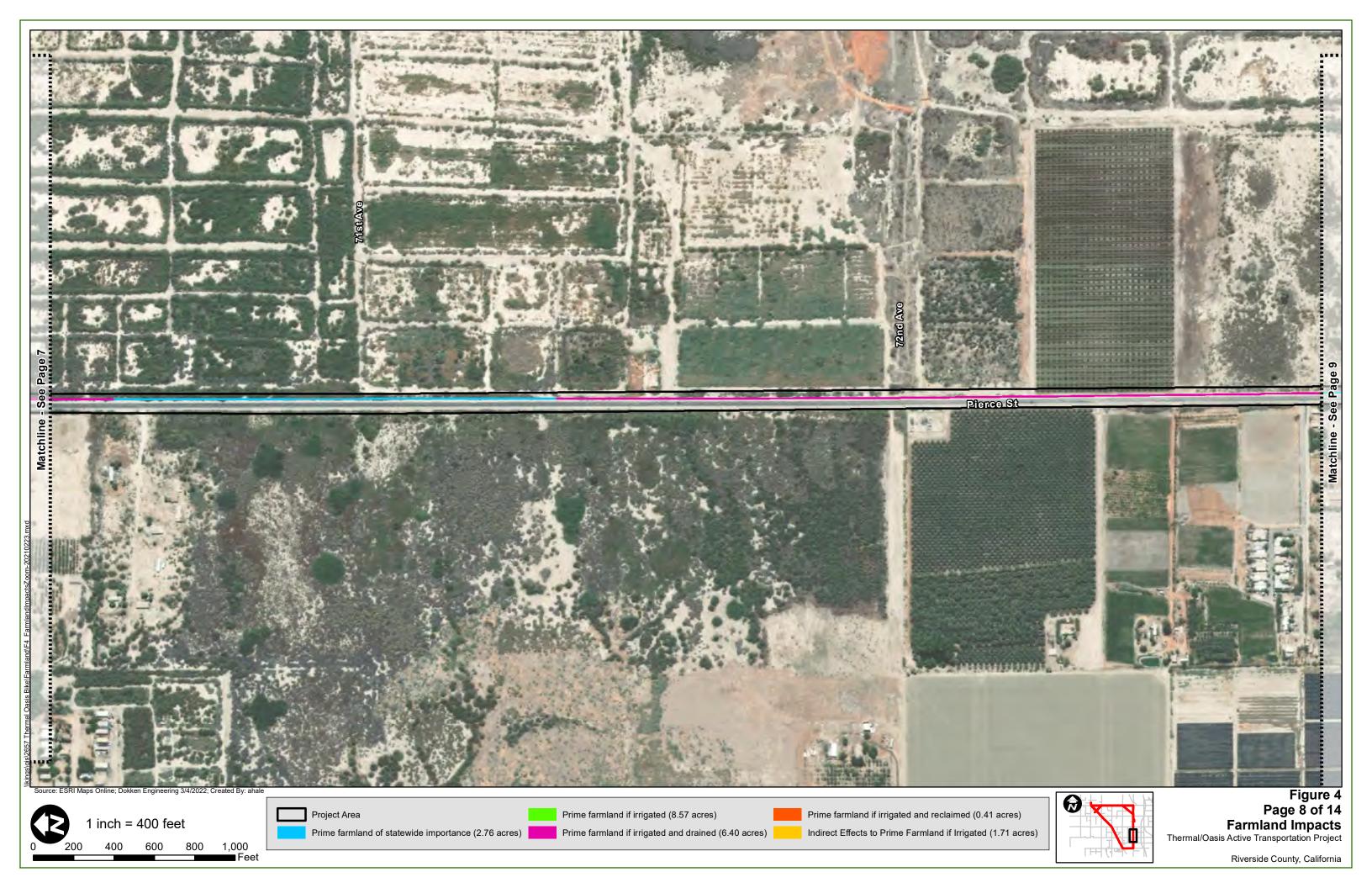


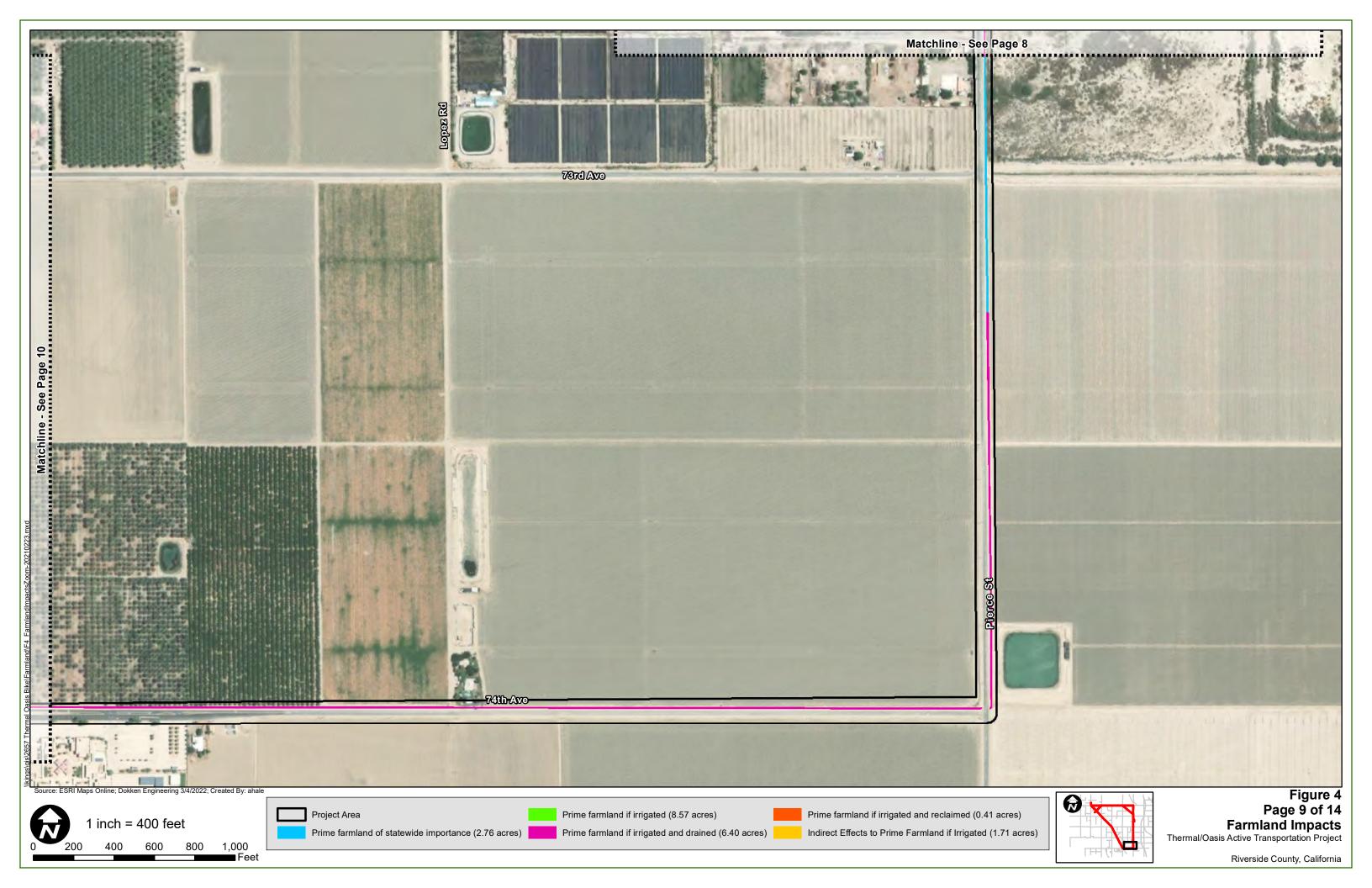


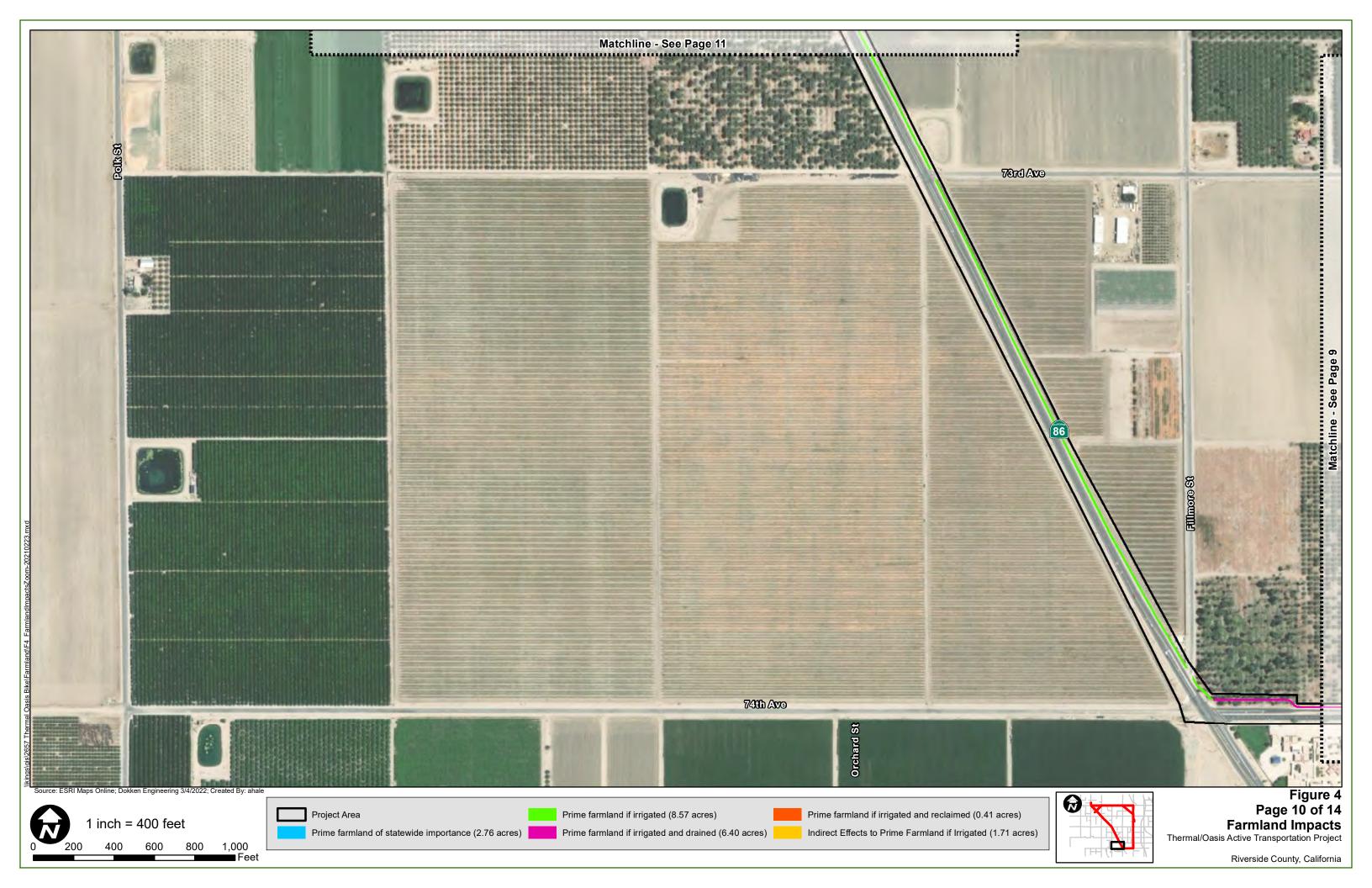


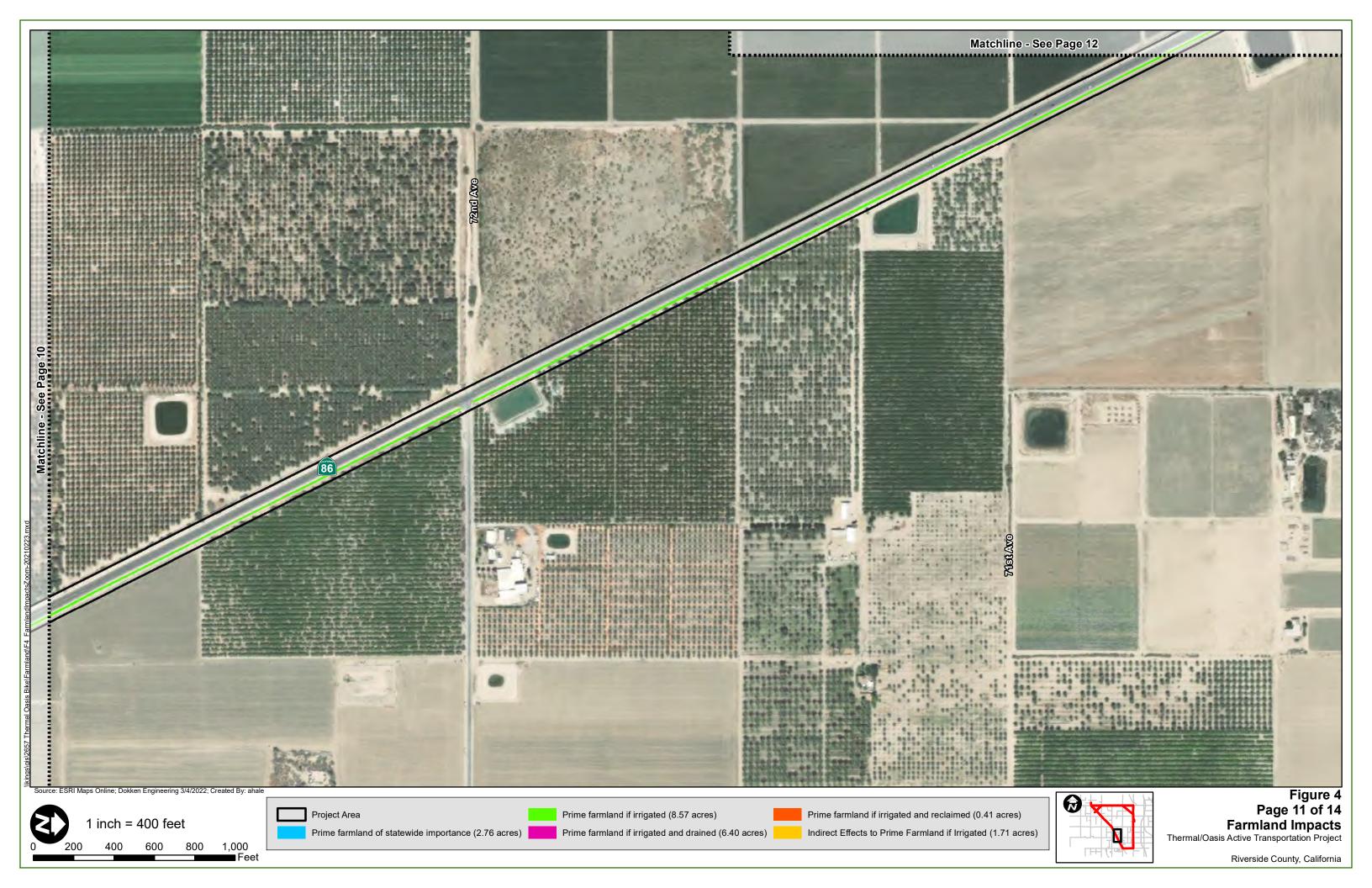







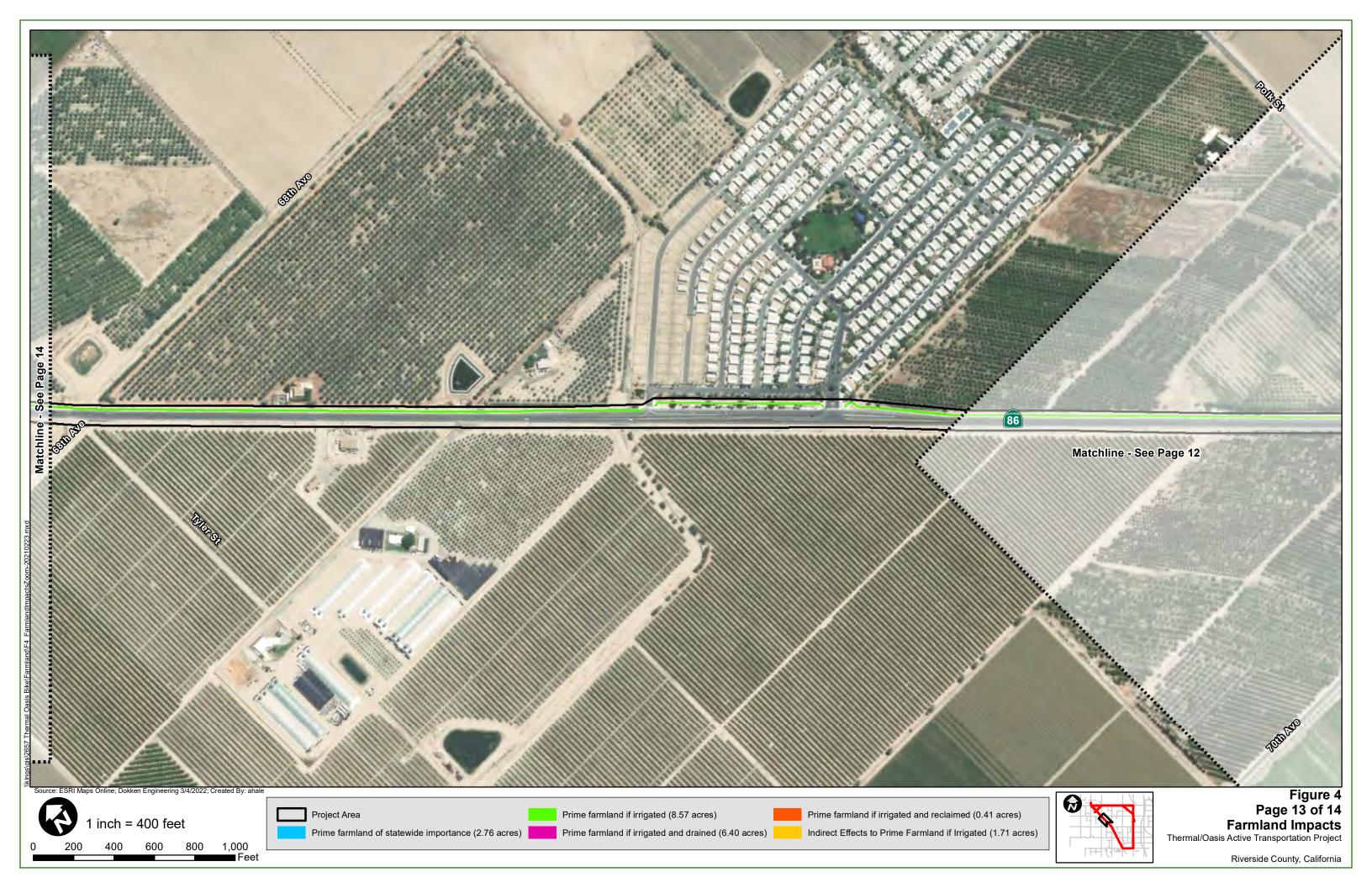


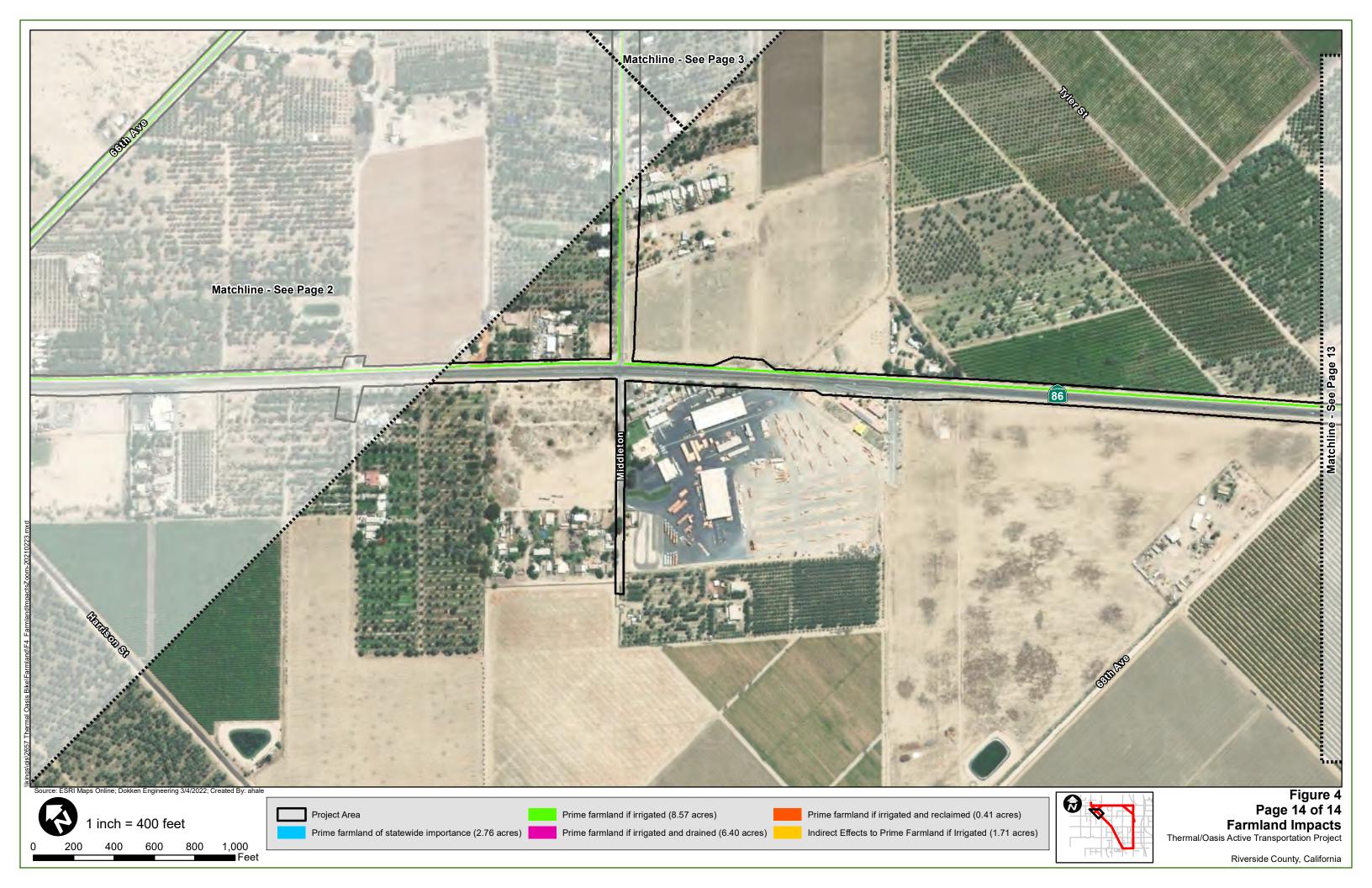


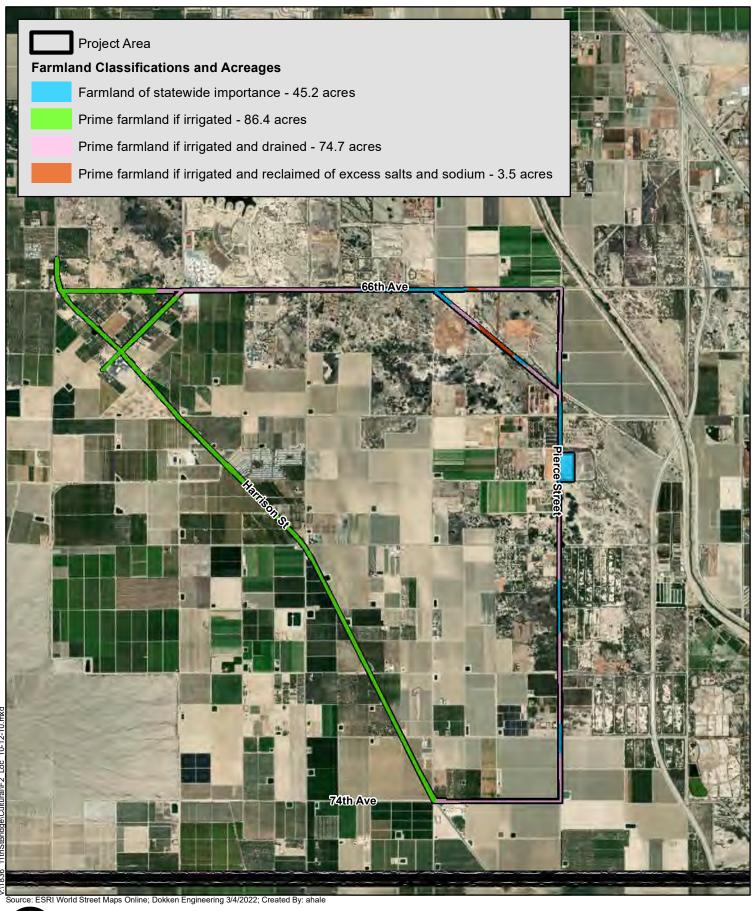




Riverside County, California







0.5

1.5

Miles

# FIGURE 5 Prime Farmland

Thermal/Oasis Active Transportation Project

Riverside County, California

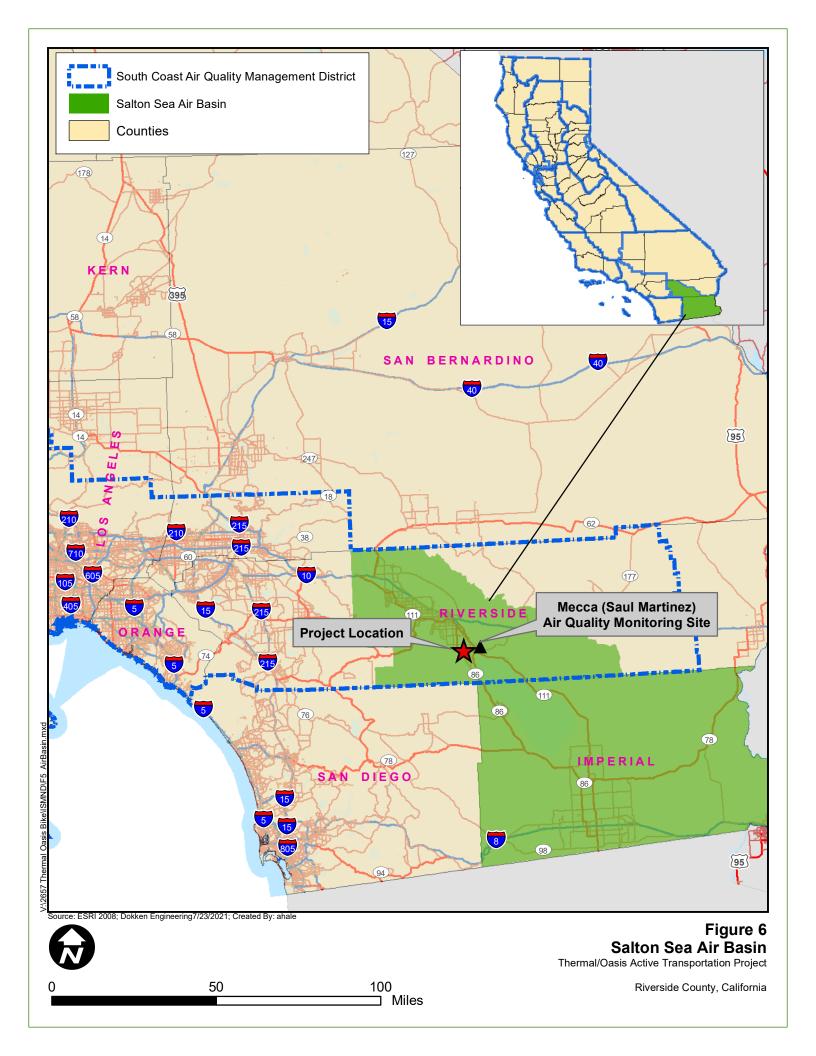
III. AIR QUALITY:  Where available, the significance criteria established by the applicable air quality management district or air pollution control district may be relied upon to make the following determinations. Would the project:	Potentially Significant Impact	Less Than Significant with Mitigation Incorporated	Less Than Significant Impact	No Impact
a) Conflict with or obstruct implementation of the applicable air quality plan?				$\boxtimes$
b) Result in a cumulatively considerable net increase of any criteria pollutant for which the project region is non- attainment under an applicable federal or state ambient air quality standard?				
c) Expose sensitive receptors to substantial pollutant concentrations?			$\boxtimes$	
d) Result in other emissions (such as those leading to odors) adversely affecting a substantial number of people?			$\boxtimes$	

**Source(s):** South Coast Air Quality Management District Air Quality Management Plan (2016) & South Coast Air Quality Management District Annual Air Quality Monitoring Network Plan (2020).

# **Findings of Fact:**

# **Affected Environment**

The Thermal/Oasis Active Transportation Project site is located within Riverside County, an area within the Salton Sea Air Basin (SSAB). Air quality regulation in the SSAB is administered by South Coast Air Quality Management District (SCAQMD). **Figure 6** shows SSAB, SCAQMD jurisdiction, and the nearest air quality monitoring station to the Project site. The SCAQMD is the agency responsible for monitoring and regulating air pollutant emissions from stationary, area, and indirect sources within the Salton Sea Air Basin. The SCAQMD also has responsibility for monitoring air quality and setting and enforcing limits for source emissions. The California Air Resources Board (CARB) is the agency with the legal responsibility for regulating mobile source emissions. The SCAQMD is precluded from such activities under State law. The SCAQMD is the agency responsible for preparing regional air quality plans under the state and federal Clean Air Acts.



# THIS PAGE LEFT BLANK INTENTIONALLY

Existing air quality conditions in the Project area can be characterized in terms of the ambient air quality standards that the state of California (California Ambient Air Quality Standards [CAAQS]) and the federal government National Ambient Air Quality Standards (NAAQS) have established for several different pollutants. For some pollutants, separate standards have been set for different measurement periods. Most standards have been set to protect public health. For some pollutants, standards have been based on other values (such as protection of crops, protection of materials, or avoidance of nuisance conditions). Table 1 shows the state and federal standards for a variety of pollutants. SCAQMD operates 39 permanent air monitoring stations throughout the management district. The federal and state governments have established ambient air quality standards for six criteria pollutants: ozone, CO, NO2, SO2, particulate matter (PM2.5 and PM10), and lead. Within the SCAQMD, ozone and PM2.5 and PM10 are considered pollutants of concern.

SCAQMD prepares an Air Quality Management Plan (AQMP) to describe air pollution control strategies to be implemented by counties or regions classified as nonattainment areas in order to bring the area into compliance with the requirements of federal and State air quality standards. The AQMP utilizes local planning agencies future projections identified in their General Plans to determine control strategies for regional compliance status, and identifies projects potentially causing a significant impact on air quality which would impede fulfilling compliance of the federal and State air quality standards. Projects consistent with the local General Plan are generally considered consistent with the AQMP, as the AQMP is based on projections from local General Plans. Additionally, the estimated pollutants emitted from any project must not exceed any significance threshold set by the SCAQMD or cause a significant impact on air quality for any individual project to be determined consistent with the AQMP. If significance thresholds are exceeded, the project can be considered consistent with the AQMP by implementing feasible mitigation measures to reduce a project's impact level from significant to less than significant under CEQA.

Under NAAQS, the Project is located in an area that is in non-attainment for 8-hour ozone and PM10. It is in attainment or unclassified for other Federal criteria pollutants. Under CAAQS, the Project is located in an area that is in non-attainment for 8-hour ozone, 1-hour ozone, and PM10. It is in attainment or unclassified for other State criteria pollutants. Table 1 summarizes the ambient air quality classifications for the Project location. Table 2 shows attainment for the SSAB.

The SSAB has a hot, dry, desert climate. Precipitation is approximately 3.55 inches annually and occurs mostly in the winter months from active frontal systems and occasionally in summer months from thunderstorms. The Project site is at an elevation of approximately 170 feet above sea level. The average maximum temperature annually is 89 degrees Fahrenheit and the average minimum temperature annually is 56 degrees Fahrenheit (U.S. Climate Data, 2021).

**Table 1. Ambient Air Quality Standards** 

	Averaging	California S	tandards 1	Nat	tional Standards	2
Pollutant	Time	Concentration <sup>3</sup>	Method <sup>4</sup>	Primary 3,5	Secondary 3,6	Method 7
0(0.)8	1 Hour	0.09 ppm (180 µg/m³)	Ultraviolet	-	Same as	Ultraviolet
Ozone (O <sub>3</sub> ) <sup>8</sup>	8 Hour	0.070 ppm (137 μg/m <sup>3</sup> )	Photometry	0.070 ppm (137 μg/m <sup>3</sup> )	Primary Standard	Photometry
Respirable	24 Hour	50 μg/m <sup>3</sup>	Gravimetric or	150 μg/m <sup>3</sup>	Same as	Inertial Separation
Particulate Matter (PM10) <sup>9</sup>	Annual Arithmetic Mean	20 μg/m <sup>3</sup>	Beta Attenuation	1=0	Primary Standard	and Gravimetric Analysis
Fine Particulate	24 Hour	1	-	35 µg/m <sup>3</sup>	Same as Primary Standard	Inertial Separation
Matter (PM2.5) <sup>9</sup>	Annual Arithmetic Mean	12 μg/m³	Gravimetric or Beta Attenuation	12.0 µg/m³	15 µg/m³	and Gravimetric Analysis
	1 Hour	20 ppm (23 mg/m <sup>3</sup> )		35 ppm (40 mg/m <sup>3</sup> )	12	Non-Dispersive Infrared Photometry (NDIR)
Carbon Monoxide	8 Hour	9.0 ppm (10 mg/m³)	Non-Dispersive Infrared Photometry	9 ppm (10 mg/m <sup>3</sup> )	1=1	
(CO)	8 Hour (Lake Tahoe)	6 ppm (7 mg/m <sup>3</sup> )	(NDIR)	ne ne		(NDIK)
Nitrogen	1 Hour	0.18 ppm (339 μg/m³)	Gas Phase	100 ppb (188 µg/m³)	-	Gas Phase
Dioxide (NO <sub>2</sub> ) <sup>10</sup>	Annual Arithmetic Mean	0.030 ppm (57 µg/m³)	Chemiluminescence	0.053 ppm (100 μg/m³)	Same as Primary Standard	Chemiluminescence
	1 Hour	0.25 ppm (655 µg/m³)	n³) 75	75 ppb (196 μg/m³)	7-3	Ultraviolet Flourescence; Spectrophotometry (Pararosaniline Method)
Sulfur Dioxide	3 Hour	1		-	0.5 ppm (1300 µg/m³)	
(SO <sub>2</sub> ) <sup>11</sup>	24 Hour	0.04 ppm (105 μg/m³)	Fluorescence	0.14 ppm (for certain areas) <sup>11</sup>	-	
11	Annual Arithmetic Mean	0		0.030 ppm (for certain areas) <sup>11</sup>	_ n=r-1	
	30 Day Average	1.5 µg/m <sup>3</sup>		-	-	
Lead <sup>12,13</sup>	Calendar Quarter	-	Atomic Absorption	1.5 µg/m³ (for certain areas) <sup>12</sup>	Same as	High Volume Sampler and Atomic Absorption
	Rolling 3-Month Average	-		0,15 µg/m³	Primary Standard	1000
Visibility Reducing Particles <sup>14</sup>	8 Hour	See footnote 14	Beta Attenuation and Transmittance through Filter Tape		No	
Sulfates	24 Hour	25 μg/m³	Ion Chromatography		National	
Hydrogen Sulfide	1 Hour	0.03 ppm (42 μg/m³)	Ultraviolet Fluorescence		Standards	
Vinyl Chloride <sup>12</sup>	24 Hour	0.01 ppm (26 μg/m³)	Gas Chromatography			

For more information please call ARB-PIO at (916) 322-2990

California Air Resources Board (5/4/16)

#### (Table 1, continued)

- 1. California standards for ezone, carbon monoxide (except 8-hour Lake Taboe), sulfir dioxide (1 and 24 hour), nitrogen dioxide; and particulate matter (PM10, PM2.5, and visibility reducing particles), are values that are not to be exceeded. All others are not to be equated or exceeded. California ambient air quality standards are listed in the Table of Standards in Section 70200 of Title 17 of the California Code of Regulations.
- 2. National standards (other than ozone, particulate matter, and those based on annual arithmetic mean) are not to be exceeded more than once a year. The ozone standard is attained when the fourth highest 8-bour concentration measured at each site in a year, averaged over three years, is equal to or less than the standard. For PM10, the 24-bour standard is attained when the expected number of days per calendar year with a 24-bour average concentration above 150 µg/m² is equal to or less than one. For PM2.5, the 24-bour standard is attained when 98 percent of the daily concentrations, averaged over three years, are equal to or less than the standard. Contact the U.S. EPA for further clarification and current national policies.
- 5. Concentration expressed first in unit4 in which it was promulgated. Equivalent units given in parentheses are based upon a reference temperature of 25°C and a reference pressure of 760 torr. Most measurements of air quality are to be corrected to a reference temperature of 25°C and a reference pressure of 760 torr, ppm in this table refers to ppm by volume, or micromoles of pollutant per mole of gas.
- Any equivalent measurement method which can be shown to the sansfaction of the ARD to give equivalent results at or near the level of the air quality standard may be used.
- 5. National Primary Standards: The levels of air quality necessary, with an adequate margin of safety to protect the public health.
- National Secondary Standards: The levels of air quality necessary to project the public welface from any known or underputed adverse
  effects of a pollutant.
- 7. Reference method as doscribed by the U.S. FPA. An "equivalent method" of measurement may be used but must have a "consistent relationship to the reference method" and must be approved by the U.S. EPA.
- 8. On October 1, 2015, the national 8-hour ozone primary and secondary standards were lowered from 0.075 to 0.070 ppm.
- 9. On December 14, 2012, the national annual PM2.5 primary standard was lowered from 15 µg/m<sup>2</sup> to 12.0 µg/m<sup>2</sup>. The existing national 24-hour PM2.5 standards (primary and secondary) were retained at 35 µg/m<sup>2</sup>, as was the annual secondary standard of 15 µg/m<sup>2</sup>. The existing 24-hour PM10 standards (primary and secondary) of 150 µg/m<sup>2</sup> also were retained. The form of the annual primary and secondary standards is the annual mean, averaged over 3 years.
- 10. To attain the 1-hour national standard, the 3-year average of the annual 98th percentile of the 1-hour daily maximum concentrations at each site must not exceed 100 ppb. Note that the national 1-hour standard is in units of parts per billion (ppb). California standards are in units of parts per million (ppm). To directly compare the national 1-hour standard to the California standards the units can be converted from ppb to ppm. In this case, the national standard of 100 ppb is identical to 0.100 ppm.
- 11. On June 2, 2010, a new 1-hour SO<sub>2</sub> standard was established and the existing 24-hour and annual primary standards were revoked. To attain the 1-hour daily maximum concentrations at each site roust not exceed 75 ppb. The 1971 SO<sub>2</sub> national standards (24-hour and annual) remain in effect until one year after an area is designated for the 2010 standard, except that in areas designated nonattainment for the 1971 standards, the 1971 standards remain in effect until implementation plans to attain or maintain the 2010 standards are approved.
  - Note that the 1-hour national standard is in units of parts per billion (ppb). California standards are in units of parts per million (ppm). To directly compare the 1-hour national standard to the California standard the units can be converted to ppm. In this case, the national standard of 75 ppb is identical to 0.075 ppm.
- 12. The ARB has identified lead and vmyl chloride as 'toxic air contaminants' with no threshold level of exposure for adverse health effects determined. These actions allow for the implementation of control measures at levels below the ambient concentrations specified for these pollutants.
- 13 The national standard for lead was revised on October 15, 2008 to a rolling 3-month average. The 1978 lead standard (15 µg/m av a quarterly average) remains in effect until one year after an area is designated for the 2008 standard, except that in areas designated nonaltainment for the 1978 standard, the 1978 standard remains in effect until implementation plans to attain or maintain the 2008 standard are approved.
- 14. In 1989, the ARB converted both the general statewide 10-mile visibility standard and the Lake Tahoe 30-mile visibility standard to instrumental equivalents, which are "extinction of 0.23 per kilometer" and "extinction of 0.07 per kilometer" for the statewide and Lake Tahoe Air Basin standards, respectively.

For more information please call ARB-PRO at (916) 322-2990

California Air Resources Board (5/4/16)

Table 2. Attainment for the Salton Sea Air Basin

Pollutant	Attainment Status	
Poliulani	Federal	State
O <sub>3</sub> –8-hour	Nonattainment (Extreme)	Nonattainment
O <sub>3</sub> –1-hour	Attainment	Nonattainment
PM <sub>10</sub>	Nonattainment (Serious)	Nonattainment
PM <sub>2.5</sub>	Attainment	Attainment
СО	Attainment	Attainment
NO <sub>2</sub>	Attainment	Attainment
SO <sub>2</sub>	Unclassifiable/Attainment	Attainment
Sulfates	No Federal Standard	Attainment
Lead	Attainment	Attainment
Hydrogen Sulfide	No Federal Standard	Attainment
Sources: NAAQ	S and CAAQS Attainment Status, SCAQMD 2016	

#### Standards (CAAQS) Attainment Status for Salton Sea Air Basin

The State CEQA Guidelines further state that the significance criteria established by the applicable air quality management or air pollution control district may be relied on to make the determinations above. The SCAQMD has specified significance thresholds (SCAQMD 2016) to determine whether mitigation is needed for project-related air quality impacts. The SCAQMD's thresholds of significance for construction- and operation-related emissions are presented in Table 3.

Table 3. South Coast Air Quality Management District Thresholds of Significance

abic o. ooutii ooust r	an equality management bistrict fine	Silvius of Orginilounice				
	Thresholds of Significance					
Pollutant	Construction (pounds per day)	Operation (pounds per day)				
$NO_x$	100 lbs/day	55 lbs/day (0.0275 tons/day)				
VOC	75 lbs/day	55 lbs/day (0.0275 tons/day)				
PM <sub>10</sub>	150 lbs/day	150 lbs/day (0.075 tons/day)				
PM <sub>2.5</sub>	55 lbs/day	55 lbs/day (0.0275 tons/day)				
SO <sub>x</sub>	150 lbs/day	150 lbs/day (0.075 tons/day)				
СО	550 lbs/day	550 lbs/day (0.275 tons/day)				
Lead	3 lbs/day	3 lbs/day (0.001 tons/day)				
Source: SCAOMD	Significance Thresholds 2019 htt	n://www.agmd.gov/docs/default-				

Source: SCAQMD Significance Thresholds 2019. http://www.aqmd.gov/docs/default-source/ceqa/handbook/scaqmd-air-quality-significance-thresholds.pdf?sfvrsn=2

# Asbestos

Exposure and disturbance of rock and soil that contains asbestos can result in the release of fibers to the air and consequent exposure to the public. Asbestos most commonly occurs in

ultramafic rock that has undergone partial or complete alteration to serpentine rock (proper rock name serpentinite) and often contains chrysotile asbestos. In addition, another form of asbestos, tremolite, can be found associated with ultramafic rock, particularly near faults. Sources of asbestos emissions include: unpaved roads or driveways surfaced with ultramafic rock, construction activities in ultramafic rock deposits, or rock quarrying activities where ultramafic rock is present. Based on the map of naturally-occurring asbestos locations contained in *A General Location Guide for Ultramafic Rocks in California – Areas More Likely to Contain Naturally Occurring Asbestos* (California Department of Conservation, Division of Mines and Geology 2000), major ultramafic rock formations are not found within proximity to the proposed Project site.

# **Environmental Consequences**

# a) No Impact.

The SCAQMD is required to produce air quality management plans directing how the SSAB's air quality will be brought into attainment with the national and state ambient air quality standards. The most recent air quality management plan is 2016 Air Quality Management Plan. The purpose of the 2016 Air Quality Management Plan is to achieve and maintain both the national and state ambient air quality standards described above.

In order to determine if a project is consistent with the 2016 Air Quality Management Plan, the SCAQMD has established consistency criterion which are defined in Chapter 12, Sections 12.2 and 12.3 of the SCAQMD's CEQA Air Quality Handbook and are discussed below.

**Consistency Criterion No. 1:** The proposed project will not result in an increase in the frequency or severity of existing air quality violations or cause or contribute to new violations, or delay the timely attainment of air quality standards or the interim emissions reductions specified in the 2016 Air Quality Management Plan.

Consistency Criterion No. 1 refers to violations of the CAAQS and NAAQS. As evaluated under Issue (b) below, the Project would not exceed regional or localized significance thresholds for any criteria pollutant during construction or during long-term operation. Accordingly, the project's regional and localized emissions would not contribute substantially to an existing or potential future air quality violation or delay the attainment of air quality standards.

**Consistency Criterion No. 2:** The proposed project will not exceed the assumptions in the 2016 Air Quality Management Plan.

The 2016 Air Quality Management Plan demonstrates that the applicable ambient air quality standards can be achieved within the timeframes required under federal law. Growth projections from local general plans adopted by cities in the district are provided to the Southern California Association of Governments (SCAG), which develops regional growth forecasts, which are then used to develop future air quality forecasts for the AQMP.

The Air Quality Elements of the County of Riverside General Plan emphasize several approaches for improving air quality within the County. The proposed Project is in line with improving air quality within the County since the multi-modal trail will serve as an

alternative to driving in the area as it will enhance pedestrian and bicycle safety. Therefore, the proposed Project would not increase emissions nor would the proposed Project prevent the goals outlined in the County's General Plan from being reached. It is determined that the Project is consistent with the AQMP; therefore, the Project would not conflict with or obstruct implementation of the AQMP.

# b ) Less Than Significant Impact.

#### **Construction Emissions**

Construction and grading would not occur in an area with ultramafic rock that could be a source of emissions of naturally-occurring asbestos. Major ultramafic rock formations are not found in Riverside County (California Department of Conservation, Division of Mines and Geology 2000).

During construction, short-term degradation of air quality may occur due to the release of particulate emissions (airborne dust) generated by excavation, grading, hauling, and other various activities. Emissions from construction equipment also are anticipated and would include CO, NOx, volatile organic compounds (VOCs), directly-emitted particulate matter ( $PM_{10}$  and  $PM_{2.5}$ ), and toxic air contaminants such as diesel exhaust particulate matter. Ozone is a regional pollutant that is derived from NOx and VOCs in the presence of sunlight and heat.

Site preparation and construction would involve clearing, cut-and-fill activities, grading, and paving trail surfaces. Construction-related effects on air quality from most highway projects would be greatest during the site preparation phase because most engine emissions are associated with the excavation, handling, and transport of soils to and from the site. If not properly controlled, these activities would temporarily generate PM<sub>10</sub> and PM<sub>2.5</sub>, and small amounts of CO, SO<sub>2</sub>, NOx, and VOCs. Sources of fugitive dust would include disturbed soils at the construction site and trucks carrying uncovered loads of soils. Unless properly controlled, vehicles leaving the site would deposit mud on local streets, which could be an additional source of airborne dust after it dries. PM<sub>10</sub> emissions would vary from day to day, depending on the nature and magnitude of construction activity and local weather conditions. PM<sub>10</sub> emissions would depend on soil moisture, silt content of soil, wind speed, and the amount of equipment operating. Larger dust particles would settle near the source, while fine particles would be dispersed over greater distances from the construction site.

Construction air quality impacts are generally attributable to dust generated by equipment and vehicles. Fugitive dust is emitted both during construction activity and as a result of wind erosion over exposed earth surfaces. Clearing and earth moving activities do comprise major sources of construction dust emissions, but traffic and general disturbances of soil surfaces also generate significant dust emissions. Further, dust generation is dependent on soil type and soil moisture.

Adverse effects of construction activities include increased dust-fall and locally elevated levels of total suspended particulate. Dust-fall can be a nuisance to neighboring properties or previously completed developments surrounding or within the Project area and may require frequent washing during the construction period. Further, asphalt-paving materials

used during construction will present temporary, minor sources of hydrocarbons that are precursors of ozone.

The Project's construction emissions were estimated using the Roadway Construction Emissions Model by the Sacramento Metropolitan Air Quality Management District (SMAQMD 2017), which can be used to assist roadway project proponents with determining the emission impacts of their projects in the SCAQMD. As summarized in Table 4, construction activities from the Project would not exceed emission thresholds established by the SCAQMD.

Table 4. Road Construction Emissions Model Compared to Thresholds of Significance

	Thresholds of Significance				
Pollutant	Road Construction Emissions Model Estimates	SCAQMD Threshold (pounds per day)			
NO <sub>x</sub>	64 lbs/day	100 lbs/day			
VOC	7 lbs/day	75 lbs/day			
PM <sub>10</sub>	18 lbs/day	150 lbs/day			
PM <sub>2.5</sub>	6 lbs/day	55 lbs/day			
SO <sub>x</sub>	0.1 lbs/day	150 lbs/day			
CO	56 lbs/day	550 lbs/day			

Source: Modeling using the Roadway Construction Emissions Model 8.1.0 (Sacramento Metropolitan Air Quality Management District 2017).

As shown in Table 4 above, construction emissions will not exceed SCAQMD thresholds. To avoid and minimize impacts to applicable air quality plans, violation of air quality standards, or increase of criteria pollutants for which the Project region is in nonattainment during construction, the Project will implement measure **AQ-1** which would ensure that impacts related to air quality would be less than significant with mitigation incorporated.

c, d) Less Than Significant Impact. The Project would have less than significant impact on exposing sensitive receptors to substantial pollutant concentrations and creating objectionable odors. Some phases of construction, particularly asphalt paving, would result in short-term odors in the immediate area of each paving site(s). Such odors would be quickly dispersed below detectable thresholds as distance from the site(s) increases. Although the Desert Mirage High School, Oasis Elementary School, and homes adjacent to the proposed trail are sensitive receptors, construction would be temporary in nature and with the inclusion of measure AQ-1, these impacts will be minimized.

#### **Avoidance, Minimization, and/or Mitigation Measures**

All of the construction impacts to air quality are short-term in duration and, therefore, will not result in adverse or long-term impacts. Implementation of the following Avoidance and Minimization Measure **AQ-1** below will minimize any air quality impacts resulting from construction activities:

# **Avoidance and Minimization Measure**

- **AQ-1**: The Wind Erosion Control Best Management Practice (BMP) (WE-1) from Caltrans' Construction Site Best Management Practices Manual will be implemented as follows:
  - Water shall be applied by means of pressure-type distributors or pipelines equipped with a spray system or hoses and nozzles that will ensure even distribution.
  - All distribution equipment shall be equipped with a positive means of shutoff.
  - Unless water is applied by means of pipelines, at least one mobile unit shall be available at all times to apply water or dust palliative to the project.
  - If reclaimed water is used, the sources and discharge must meet California Department of Health Services water reclamation criteria and the Regional Water Quality Control Board requirements. Non-potable water shall not be conveyed in tanks or drain pipes that will be used to convey potable water and there shall be no connection between potable and non-potable supplies. Non-potable tanks, pipes and other conveyances shall be marked "NON-POTABLE WATER – DO NOT DRINK."
  - Materials applied as temporary soil stabilizers and soil binders will also provide wind erosion control benefits.

IV. BIOLOGICAL RESOURCES: Would the project:	Potentially Significant Impact	Less Than Significant with Mitigation Incorporated	Less Than Significant Impact	No Impact
a) Have a substantial adverse effect, either directly or through habitat modifications, on any species identified as a candidate, sensitive, or special status species in local or regional plans, policies, or regulations, or by the California Department of Fish and Game or U.S. Fish and Wildlife Service?				
b) Have a substantial adverse effect on any riparian habitat or other sensitive natural community identified in local or regional plans, policies, regulations or by the California Department of Fish and Game or US Fish and Wildlife Service?				
c) Have a substantial adverse effect on state or federally protected wetlands (including, but not limited to, marsh, vernal pool, coastal, etc.) through direct removal, filling, hydrological interruption, or other means?				
d) Interfere substantially with the movement of any native resident or migratory fish or wildlife species or with established native resident or migratory wildlife corridors, or impede the use of native wildlife nursery sites?				
e) Conflict with any local policies or ordinances protecting biological resources, such as a tree preservation policy or ordinance?				
f) Conflict with the provisions of an adopted Habitat Conservation Plan, Natural Community Conservation Plan, or other approved local, regional, or state habitat conservation plan?				

**Source(s):** Natural Environment Study, Thermal/Oasis Active Transportation Project (March 2021).

# **Findings of Fact:**

# **Regulatory Setting**

This section describes the federal, state, and local plans, policies, and laws that are relevant to biological resources within the Biological Study Area (BSA) described in detail in the Affected Environment section below. "Special status species" include any species that has been afforded special recognition by federal, state or local resources agencies (e.g., U.S. Fish and Wildlife Service [USFWS], California Department of Fish and Wildlife [CDFW], etc.), and/or resource conservation organizations (e.g., California Native Plant Society [CNPS]). The term "special-

status species" excludes those avian species solely identified under Section 10 of the Migratory Bird Treaty Act (MBTA) for federal protection. MBTA Section 10 protected species are afforded avoidance and minimization measures per state and federal requirements. The project's California Natural Diversity Database (CNDDB), USFWS, CNPS, and CDFW Special Status Species Table is included in Appendix D.

# Federal Regulations

# Federal Endangered Species Act

The Federal Endangered Species Act (FESA) of 1973 (16 U.S.C. section 1531 et seq.) provides the conservation of endangered and threatened species listed pursuant to Section 4 of the Act (16 U.S.C. section 1533) and the ecosystems upon which they depend. These species and resources have been identified by the USFWS or the National Oceanic and Atmospheric Administration National Marine Fisheries Service (NMFS).

# Clean Water Act

The Clean Water Act (CWA) was enacted as an amendment to the Federal Water Pollutant Control Act of 1972, which outlined the basic structure for regulating discharges of pollutants to Waters of the U.S. The CWA serves as the primary Federal law protecting the quality of the nation's surface waters, including lakes, rivers, and coastal wetlands. The CWA empowers the U.S. Environmental Protection Agency (EPA) to set national water quality standards and effluent limitations, and includes programs addressing both point-source and non-point-source pollution. Point-source pollution originates or enters surface waters at a single, discrete location, such as an outfall structure or an excavation or construction site. Non-point-source pollution originates over a broader area and includes urban contaminants in storm water runoff and sediment loading from upstream areas. The CWA operates on the principle that all discharges into the nation's waters are unlawful unless they are specifically authorized by a permit; permit review is CWA's primary regulatory tool.

#### Section 401

The Regional Water Quality Control Board (RWQCB) has jurisdiction under Section 401 of CWA and regulates any activity which may result in a discharge to Waters of the U.S. The RWQCB also asserts authority over "waters of the State" under waste discharge requirements pursuant to the Porter-Cologne Water Quality Control Act.

#### Section 404

The U.S. Army Corps of Engineers (USACE) regulates discharges of dredged or fill material into waters of the U.S, which include those tidal and non-tidal waters listed in 33 Code of Federal Regulations (CFR) 328.3 These waters include wetlands and non-wetland bodies of water that meet specific criteria, including a direct or indirect connection to interstate commerce. USACE regulatory jurisdiction pursuant to Section 404 of the CWA is founded on a connection, or nexus, between the water body in question and interstate commerce. This connection may be direct (through a tributary system linking a stream channel with traditional navigable waters used in interstate or foreign commerce) or may be indirect (through a nexus identified in USACE regulations).

# Executive Order 13112: Prevention and Control of Invasive Species

Executive Order (EO) 13112 (signed February 3, 1999) directs all Federal agencies to prevent and control introductions of invasive species in a cost-effective and environmentally sound manner. The EO and directives from the FHWA require consideration of invasive species in NEPA

analyses, including their identification and distribution, their potential impacts, and measures to prevent or eradicate them.

#### Executive Order 13186: Migratory Bird Treaty Act

EO 13186 (signed January 10, 2001) directs each Federal agency taking actions that could adversely affect migratory bird populations to work with USFWS to develop a Memorandum of Understanding that will promote the conservation of migratory bird populations. Protocols developed under the Memorandum of Understanding will include the following agency responsibilities:

- Avoid and minimize, to the maximum extent practicable, adverse impacts on migratory bird resources when conducting agency actions;
- Restore and enhance habitat of migratory birds, as practicable; and
- Prevent or abate the pollution or detrimental alteration of the environment for the benefit of migratory birds, as practicable.

The EO is designed to assist Federal agencies in their efforts to comply with the MBTA (50 CFR 10 and 21) and does not constitute any legal authorization to take migratory birds. Take is defined under the MBTA as "the action of or attempt to pursue, hunt, shoot, capture, collect, or kill" (50 CFR 10.12) and includes intentional take (i.e., take that is the purpose of the activity in question) and unintentional take (i.e., take that results from, but is not the purpose of, the activity in question).

# **State Regulations**

# California Endangered Species Act

The California Endangered Species Act (CESA) (California Fish and Game (CFG) Code Section 2050 et seq.) requires CDFW to establish a list of endangered and threatened species (Section 2070) and to prohibit the incidental taking of any such listed species except as allowed by the Act (Sections 2080-2089). In addition, CESA prohibits take of candidate species (under consideration for listing).

CESA also requires CDFW to comply with CEQA (Pub. Resources Code Section 21000 et seq.) when evaluating incidental take permit applications (CFG Code Section 2081(b) and California Code Regulations, Title 14, section 783.0 et seq.), and the potential impacts the project or activity for which the application was submitted may have on the environment. CDFW's CEQA obligations include consultation with other public agencies which have jurisdiction over the project or activity [California Code Regulations, Title 14, Section 783.5(d)(3)]. CDFW cannot issue an incidental take permit if issuance would jeopardize the continued existence of the species [CFG Code Section 2081(c); California Code Regulations, Title 14, Section 783.4(b)].

#### Section 1602: Streambed Alteration Agreement

Under CFG Code 1602, public agencies are required to notify CDFW before undertaking any project that would "divert or obstruct the natural flow of, or substantially change or use any material from the bed, channel, or bank or, any river, stream, or lake, or deposit or dispose of debris, waste, or other material containing crumbled, flaked, or ground pavement where it may pass into any river, stream, or lake." Preliminary notification and project review generally occurs following the environmental review phase. When an existing fish or wildlife resource may be substantially adversely affected, CDFW is required to propose reasonable project changes to

protect the resources. These modifications are formalized in a Streambed Alteration Agreement that becomes part of the plans, specifications, and bid documents for the project.

# Section 3503 and 3503.5: Bird and Raptors

CFG Code Section 3503 prohibits the destruction of bird nests and Section 3503.5 prohibits the killing of raptor species and destruction of raptor nests. Trees and shrubs are present in and adjacent to the BSA and could contain nesting sites.

# Section 3513: Migratory Birds

CFG Code Section 3513 prohibits the take or possession of any migratory non-game bird as designated in the MBTA or any part of such migratory non-game bird except as provided by rules and regulations adopted by the Secretary of the Interior under provisions of the MBTA.

# **Local Regulations**

# County of Riverside General Plan

The Project occurs within the jurisdiction of the Eastern Coachella Valley Area Plan, a component of the County of Riverside 2015 General Plan. This Project has been designed to be consistent with the County of Riverside 2015 General Plan. Impacts to biological resources will be avoided and minimized to the maximum extent practicable. Coordination with appropriate regulatory agencies including Coachella Valley Association of Governments (CVAG), CDFW, USFWS, and USACE will ensure impacts to sensitive resources are minimized or mitigated for, as appropriate. The County of Riverside will incorporate specific requirements of the Coachella Valley Multiple Species Habitat Conservation Plan (CVMSHCP) into design plans. With the implementation of Project measures, Caltrans Standard BMPs, permit conditions, and Project design, the Project is in conformance with the following Policies and Codes: Circulation Element Policy 20.7 (Environmental Considerations), Land Use Element Policy 4.1 (Project Design), Multipurpose Open Space Element Policy 9.3 (Vegetation), Eastern Coachella Valley Area Plan Policy 4.1 (Light Pollution).

# Coachella Valley Multiple Species Habitat Conservation Plan

The County of Riverside is a participant of the CVMSHCP. The Project is located within the regulatory boundary of the CVMSHCP but is completely outside the limits of any designated conservation areas, including the Conservation Area of the CVMSHCP. The CVMSHCP was created to enhance and maintain biological diversity and ecosystem processes while allowing future economic growth. The CVMSHCP provides comprehensive compliance with Federal and State endangered species laws and standardizes 27 Covered Species mitigation/compensation measures for a streamlined regulatory process (CVAG 2007). To mitigate take of Covered Species, the CVMSHCP protects and manages desired habitats within designated Conservation Areas.

#### **Affected Environment**

The BSA was defined as the proposed Project impact area and an approximately 50-foot buffer to capture all areas that may be temporarily or permanently disturbed by the project. The total area of the BSA is approximately 426 acres. The BSA mainly encompasses roadways within the Project vicinity and spans approximately 4 miles from west to east, and approximately 4 miles from north to south (**Figure 7. Land Cover Types within the BSA**). The land use in the area is mostly Tribal Lands, along with Agriculture, Medium Density Residential, Commercial Retail, Public Facilities, and Medium High Density Residential (County of Riverside 2020). The BSA is highly fragmented by agricultural operations and roadways.

Literature review, habitat assessments and biological surveys determined that the BSA was potentially suitable for the following sensitive species to occur: Couch's spadefoot toad (*Scaphiopus couchii*), Burrowing owl (*Athene cunicularia*), and western yellow bat (*Lasiurus xanthinus*). All the mentioned special status wildlife species have the potential to occur within the BSA based on nearby known occurrences and presence of suitable habitat within and/or adjacent to the BSA. No special status plant species were determined to have potential of occurring within the BSA.

# **Threatened and Endangered Species**

There are no documented threatened or endangered species within the BSA.

# Non-Listed Special Status Species

Species discussed in this section are not listed as threatened or endangered under the FESA or CESA but are protected by CFG Code. The following special status species have been determined to have the potential of occurring within the BSA and may be affected by the proposed project.

#### Couch's spadefoot toad

The Couch's spadefoot toad (*Scaphiopus couchii*) is a small nocturnal toad that is listed as a CDFW Species of Special Concern (SSC). It is a terrestrial amphibian, spending most of its life buried in the ground, emerging during spring and summer rains in order to breed in temporary pools. The species inhabits arid and semi-arid areas in the southwest, in association with desert riparian, palm oasis, desert succulent shrub, and desert scrub habitats. The main threats contributing to Couch's spadefoot decline are urbanization and agriculture; however, irrigation can increase the availability of temporary pools that can be used for breeding. Due to this, the species can also be found in agricultural areas.

#### **Burrowing Owl**

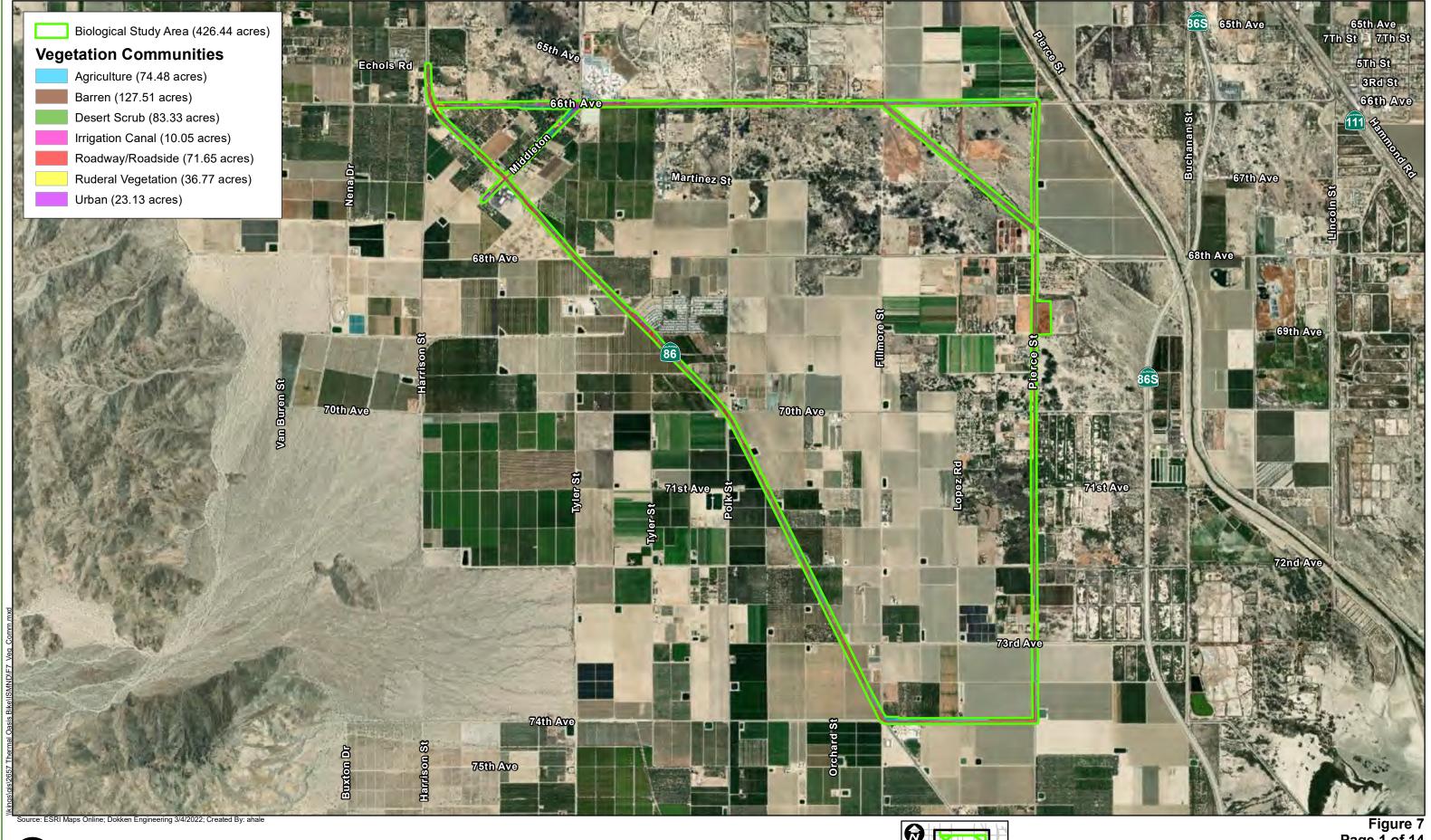
The burrowing owl (*Athene cunicularia*) is an underground-nesting owl species listed as a CDFW SSC. It is a small, brown owl with white spotting and bright yellow eyes. The species is found in open habitats, such as grasslands, deserts, agricultural areas, and disturbed open areas. It is often associated with other sparsely vegetated communities such as open shrub stages of pinyon-juniper woodland and ponderosa pine forests. The species nests in burrows from March through August, either constructing new burrows or inhabiting abandoned small mammal burrows. Burrowing owl nests can be identified by the presence of owl excrement, pellets, debris, grass, and feathers in the vicinity of a burrow. Human development threatens burrowing owl populations by reducing available nesting habitat and decreasing rodent populations, which serve as the owl's main food source.

#### Western vellow bat

The western yellow bat (*Lasiurus xanthinus*) is a bat species that is listed as a CDFW SSC. It is known to roost and form maternity colonies in trees and palms. The species has been found in valley foothill riparian, desert riparian, desert wash, and palm oasis communities. Western yellow bats are year-long residents of California, found from Los Angeles to San Bernardino Counties, south to the Mexican border.

Thermal/Oasis Active Transportation Project Draft IS/MND

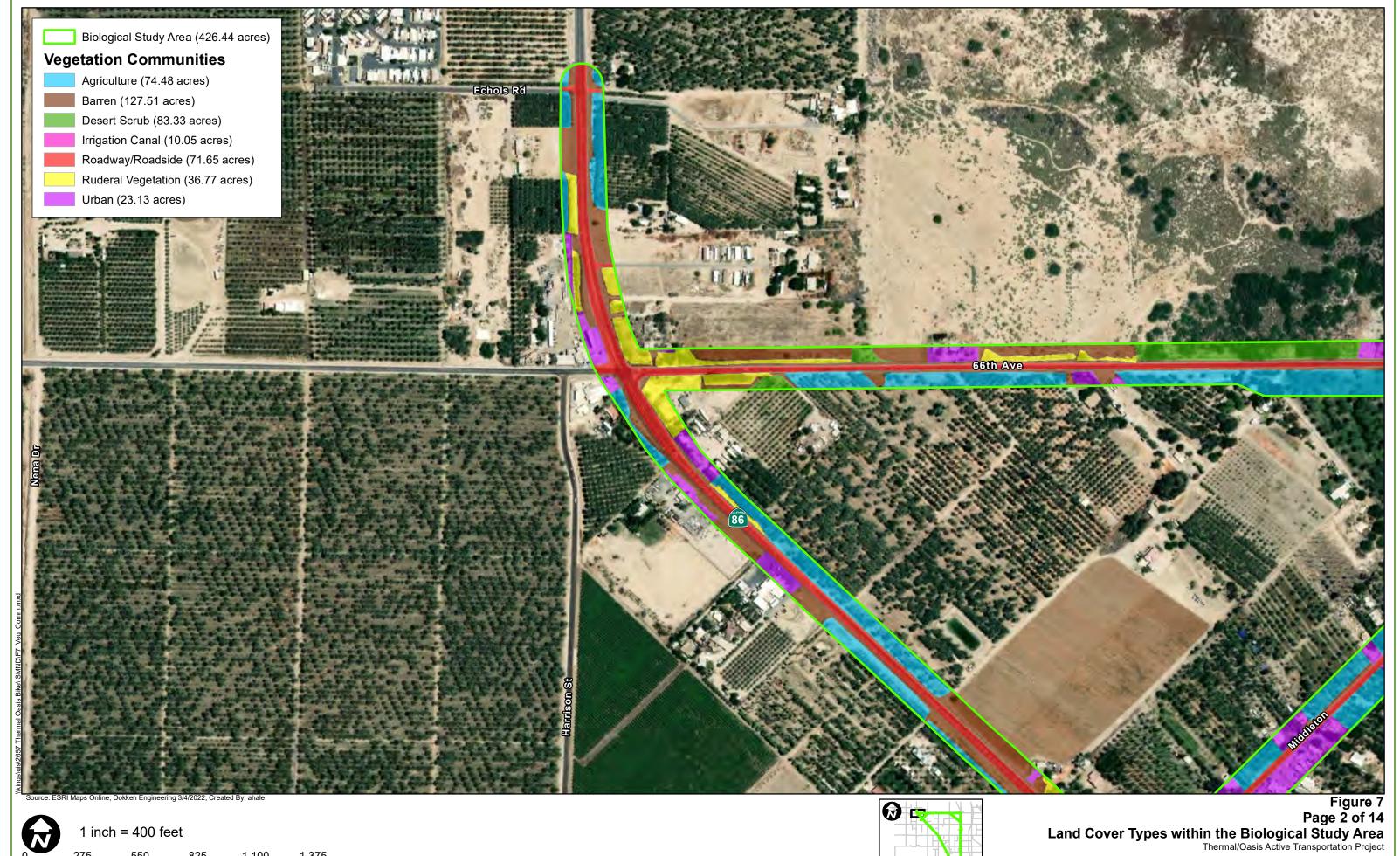
[THIS PAGE IS INTENTIONALLY LEFT BLANK]



1 inch = 3,000 feet 10,000 Feet 4,000 6,000 8,000

Page 1 of 14 Land Cover Types within the Biological Study Area
Thermal/Oasis Active Transportation Project

Riverside County, California



Riverside County, California

275 550 825 1,100 1,375 Feet



1 inch = 400 feet 1,100 1,375 Feet

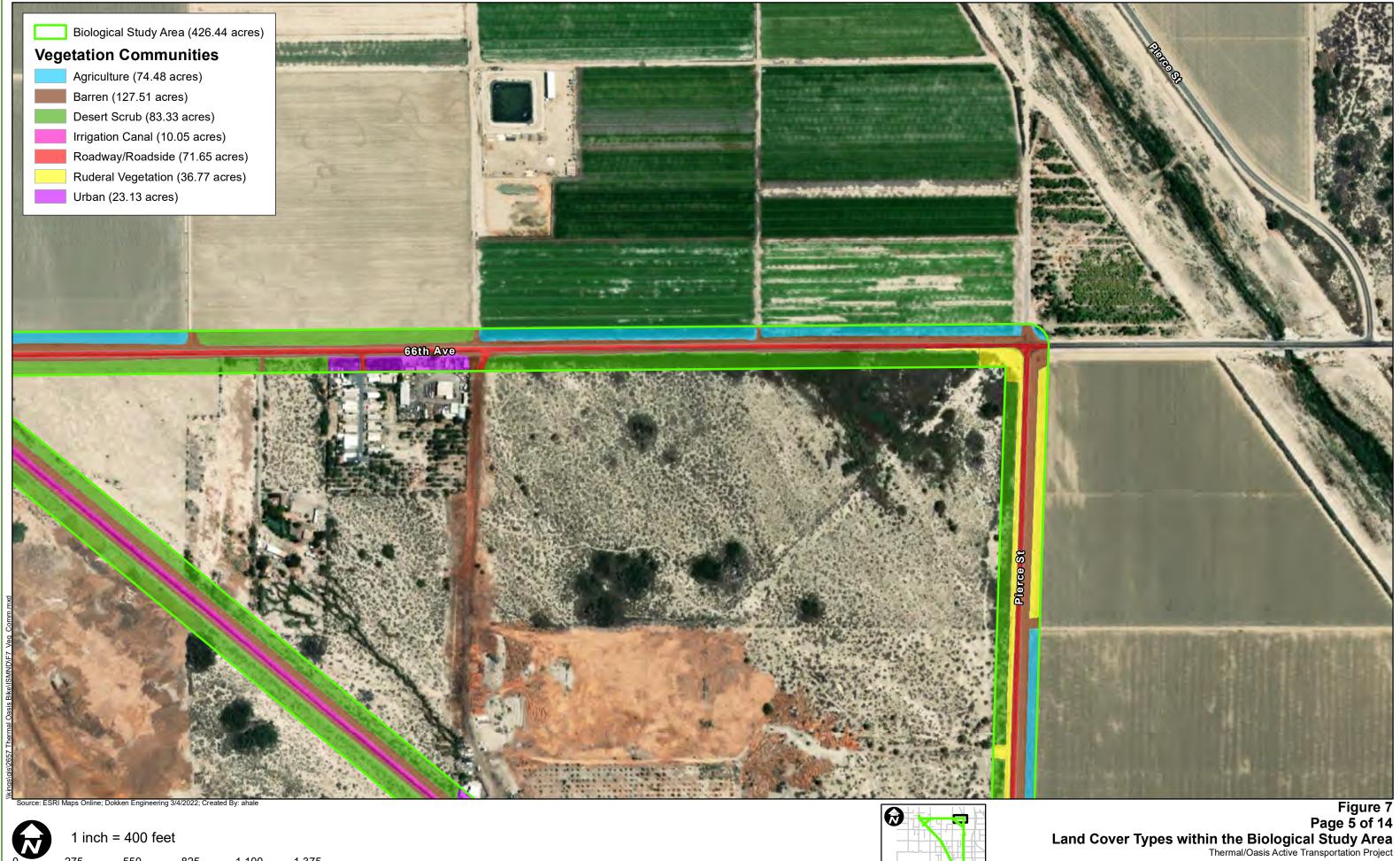
Figure 7
Page 3 of 14
Land Cover Types within the Biological Study Area
Thermal/Oasis Active Transportation Project

Riverside County, California



1,100 1,375 Feet

Page 4 of 14
Land Cover Types within the Biological Study Area
Thermal/Oasis Active Transportation Project



Riverside County, California

0 275 550 825 1,100 1,375 Feet



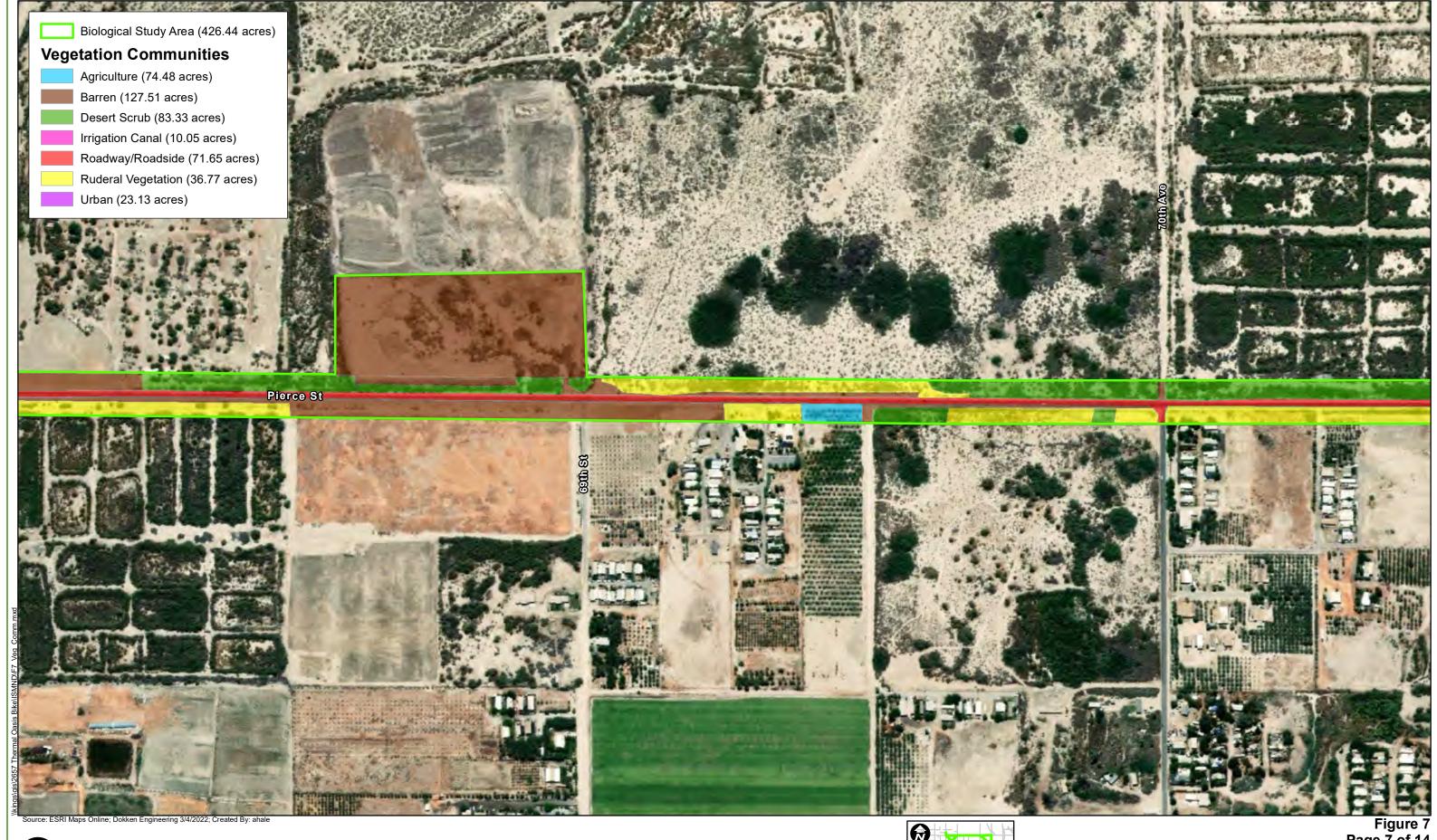
75 550 825 1,100 1,375 Feet



Page 6 of 14

Land Cover Types within the Biological Study Area

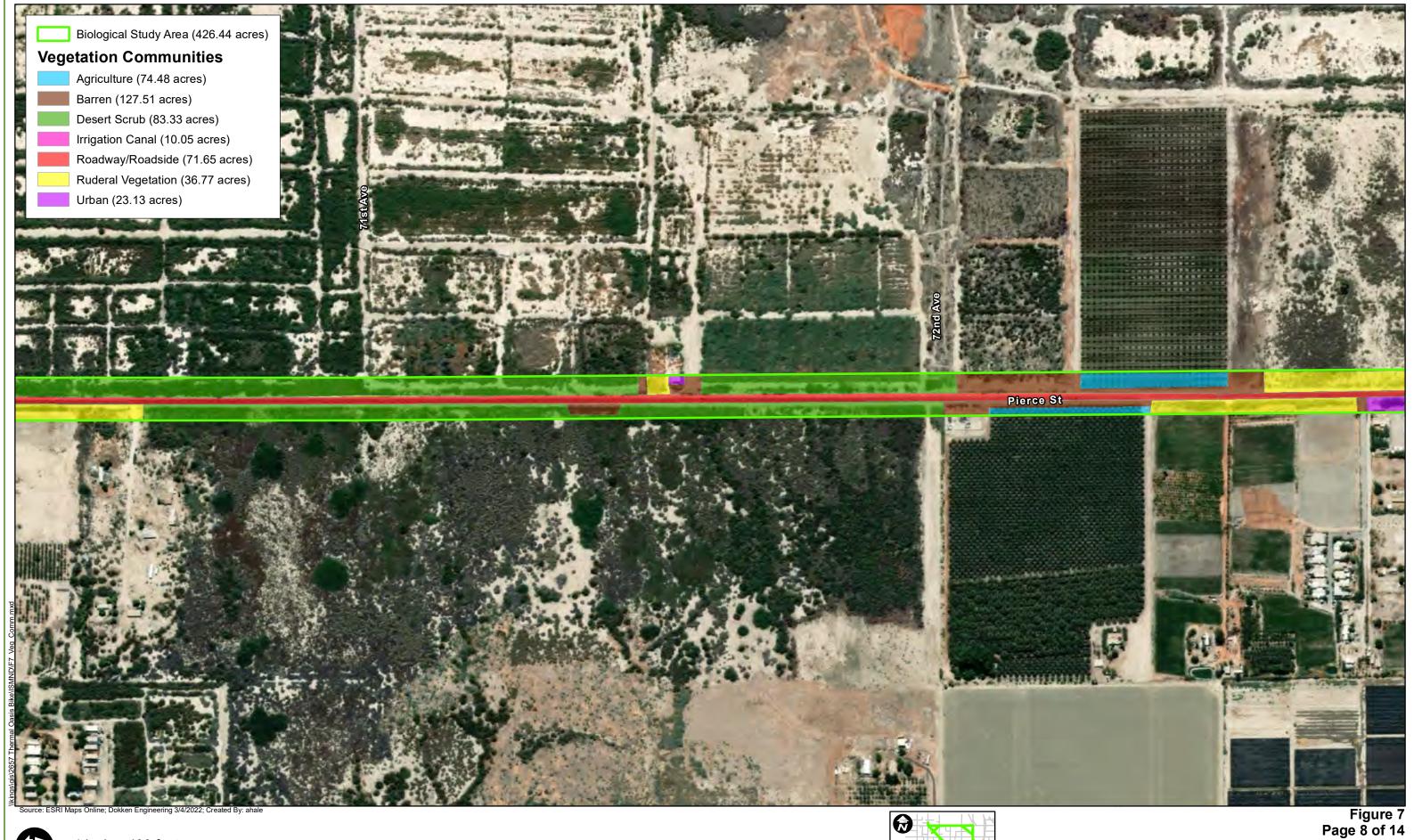
Thermal/Oasis Active Transportation Project



275 550 825 1,100 1,375 Feet

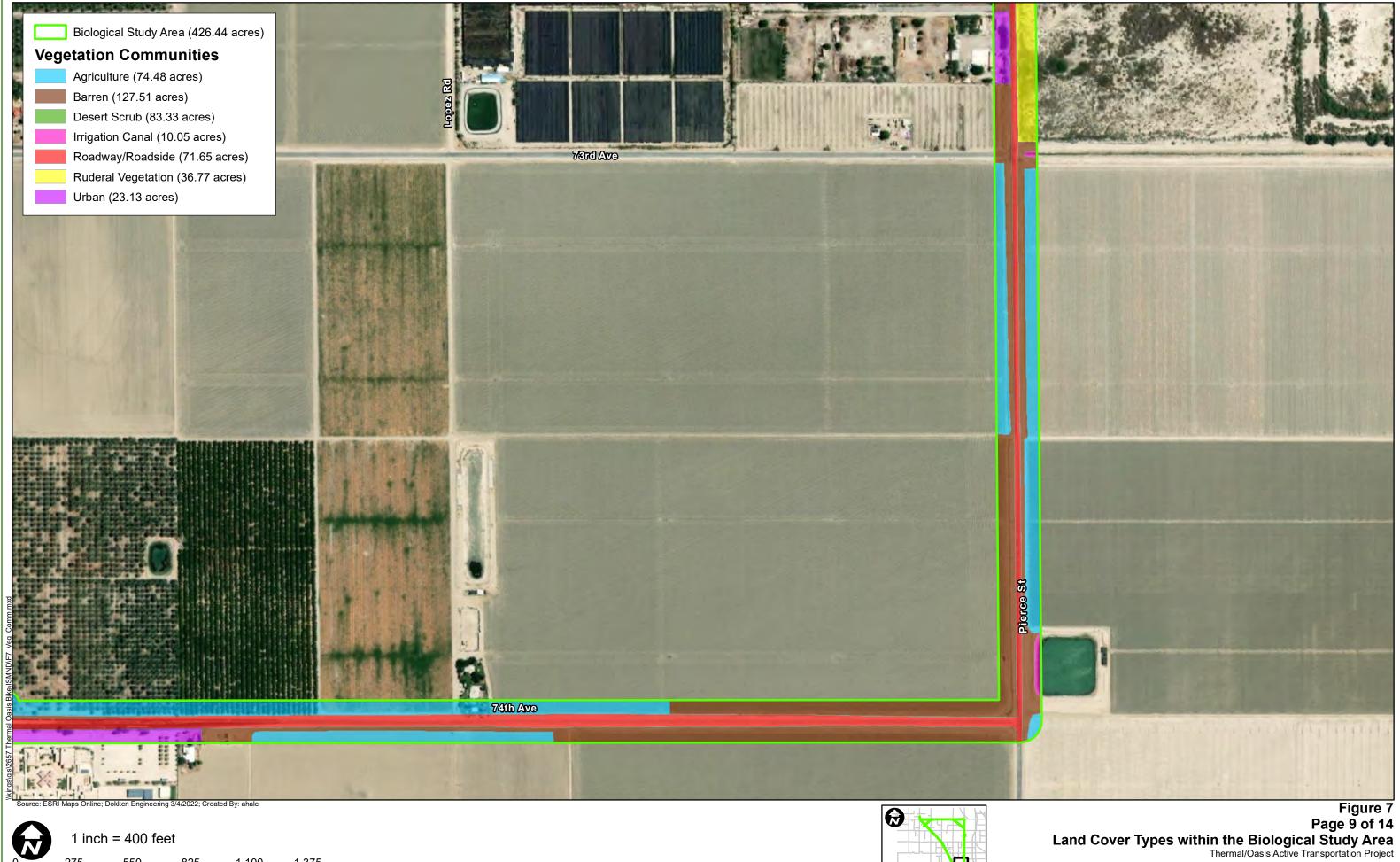


Figure 7
Page 7 of 14
Land Cover Types within the Biological Study Area
Thermal/Oasis Active Transportation Project



1,375 Feet 1,100

Page 8 of 14
Land Cover Types within the Biological Study Area
Thermal/Oasis Active Transportation Project



1,100 1,375 Feet



1,100


Figure 7 Page 10 of 14 Land Cover Types within the Biological Study Area
Thermal/Oasis Active Transportation Project



1,100



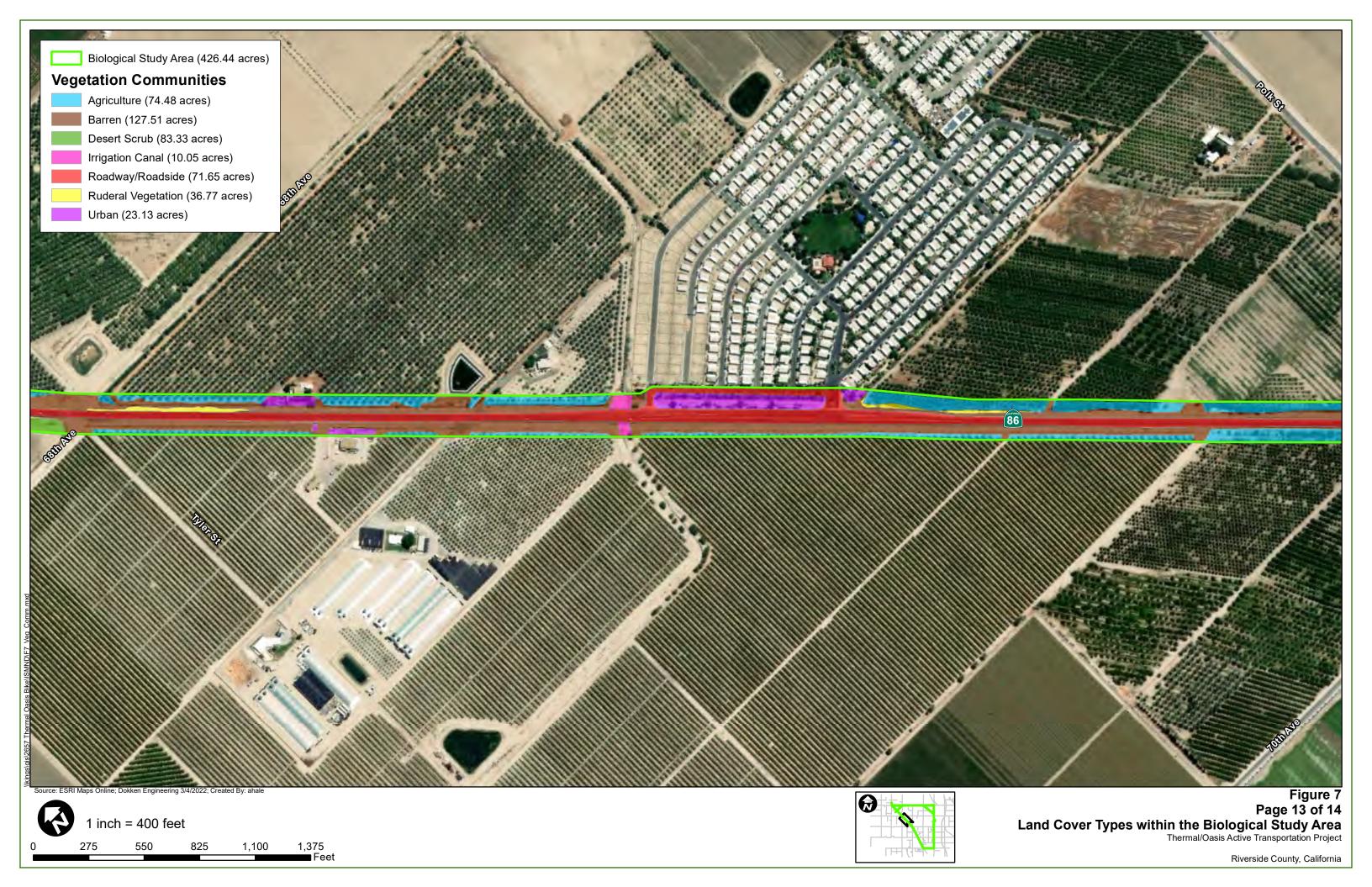
Figure 7 Page 11 of 14 Land Cover Types within the Biological Study Area
Thermal/Oasis Active Transportation Project

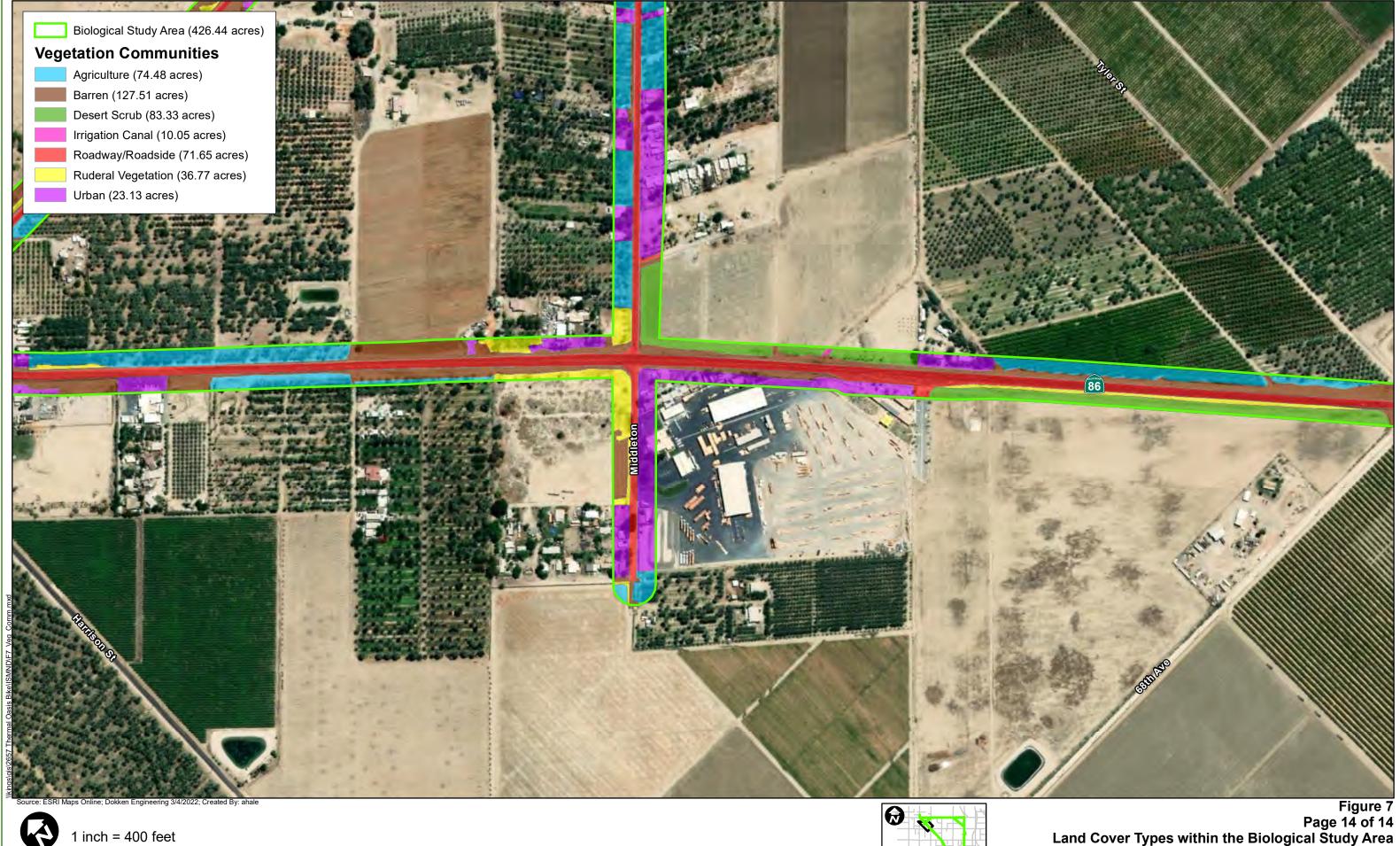


1,100 1,375 Feet



Page 12 of 14 Land Cover Types within the Biological Study Area
Thermal/Oasis Active Transportation Project





1,100 1,375 Feet

Figure 7
Page 14 of 14
Land Cover Types within the Biological Study Area
Thermal/Oasis Active Transportation Project

## **Environmental Consequences**

a) Less Than Significant Impact. The Project would have less than significant impact on special status species. The following sensitive species occur within the BSA:

### Survey Results for Burrowing Owl

No burrowing owls were identified during the June 3, 2020 biological survey. The BSA is adjacent to open areas with desert, agricultural, and disturbed habitats in which the species is known to occur. There are 21 CNDDB occurrences of the species within a 10-mile radius of the Project area. The nearest, most recent documented CNDDB occurrence within a 10-mile radius of the Project area is approximately 2.0 miles northeast of the Project area (2007). This occurrence assumes the existence of a breeding pair in the area, as an adult and juvenile were flushed from their burrow when the occurrence was described. As the Project area contains and is adjacent to open desert and agricultural habitat and the species has been found in similar, nearby areas, the species may be present within the Project area. However, the Project will only impact the area directly adjacent to a roadway and the species is less likely to nest directly adjacent to a highly trafficked, disturbed area. Due to the proximity of the Project area to a roadway, the species is considered to have a low to moderate potential of occurring within the BSA, despite there being potentially suitable habitat in the area.

### Project Impacts to Burrowing Owl

There is a low to moderate potential for burrowing owls to occur within the BSA given the surrounding local, recent occurrences and the presence of suitable habitat within and directly adjacent to the BSA. Potential temporary impacts to the species include noise generated from construction activities. Potential permanent impacts to the species include destruction of burrows or burrow entrances and degradation of adjacent foraging habitat.

Typical multi-function trail construction includes clearing and grubbing, grading, paving, and striping. Commonly used construction equipment for multi-function trail construction may include a backhoe, excavator, cement truck, paver, rollers, motor grader, dump truck and light hand tools. Noise impacts will be short-term and are not anticipated to substantially impact the species in a way that would cause take of an individual. The Project would adhere to all local and state noise ordinances.

The Project is adjacent to potential burrowing owl burrow and foraging habitat, however the Project will only require ground disturbance or vegetation removal along the edges of desert scrub habitat, where it is immediately adjacent to the roadway and barren areas. Furthermore, burrows were not observed during general biological surveys in Project impact areas. Avoidance and minimization efforts will be implemented to further ensure that there are no impacts to the species.

Overall, with the incorporation of the following avoidance and minimization measures, **BIO-1** through **BIO-4** and **BIO-6** through **BIO-8**, take of the species is not anticipated.

# Survey Results for Couch's spadefoot toad

No Couch's spadefoot toads were identified during the June 3, 2020 biological survey. The BSA is adjacent to desert scrub habitat in which the species is known to occur. The nearest, most recent documented CNDDB occurrence of the species is located approximately 1.9 miles east of the Project area (2007). This occurrence is described as one adult found in flooded desert scrub in a mixed disturbed and natural area. There is

another CNDDB occurrence of the species within a 10-mile radius of the Project area, approximately 9.9 miles east of the Project area. As the Project area contains and is adjacent to desert scrub habitat and the species has been found in similar, nearby areas, the species may be present within the Project area. However, the Project will only impact the area directly adjacent to a roadway and the species is less likely to inhabit any habitat that is so close to a highly trafficked, disturbed area. Due to the proximity of the Project area to a roadway, the species is considered to have a low to moderate potential of occurring within the BSA, despite there being potentially suitable habitat in the area.

# Project Impacts to Couch's spadefoot toad

There is a low to moderate potential for Couch's spadefoot toad to occur within the BSA given the surrounding local, recent occurrences and the presence of suitable habitat within and directly adjacent to the BSA. Potential temporary impacts to the species include noise and vibrations generated from construction activities. Potential permanent impacts to the species include degradation of water sources and surrounding vegetation used for breeding or foraging.

Typical multi-function trail construction includes clearing and grubbing, grading, paving and striping. Commonly used construction equipment for multi-function trail construction may include a backhoe, excavator, cement truck, paver, rollers, motor grader, dump truck and light hand tools. Noise and vibration impacts will be short-term and are not anticipated to substantially impact the species in a way that would cause take of an individual. The Project would adhere to all local and state noise ordinances.

The Project will not require ground disturbance or vegetation removal within areas that provide suitable habitat for the species. Furthermore, there have been no recent occurrences of the species within the Project limits and the species was not observed during biological surveys.

Overall, with the incorporation of the following avoidance and minimization measures, BIO-9 through BIO-13 and BIO-19 through BIO-21, take of the species is not anticipated.

## Survey Results for Western Yellow Bat

No western yellow bats were identified during the June 3, 2020 biological survey. The BSA is adjacent to desert scrub and desert riparian habitat in which the species is known to occur. In addition, the BSA contains and is adjacent to agriculturally grown palm trees. There are no recent (<20 years) CNDDB occurrences within a 10-mile radius of the Project area, and the nearest historic (1976) occurrence of the species is approximately 2.2 miles south of the Project area. There are four more occurrences of the species within a 10-mile radius of the Project area; however, these occurrences are from the years 1976-1987. As the Project area contains and is adjacent to desert scrub habitat and mature palm trees, the species may be present within the Project area. However, due to the agricultural use of the land containing suitable roosting trees and the lack of recent occurrences, the species is considered to have a low to moderate potential of occurring within the BSA.

### Project Impacts to Western Yellow Bat

There is a low to moderate potential for western yellow bat to occur within the BSA given the surrounding local, recent occurrences and the presence of habitat within and directly adjacent to the BSA. Potential temporary impacts to the species include noise and vibration generated from construction activities. Potential permanent impacts to the species include removal of palm trees that may be used for roosting and potential impacts

to water sources.

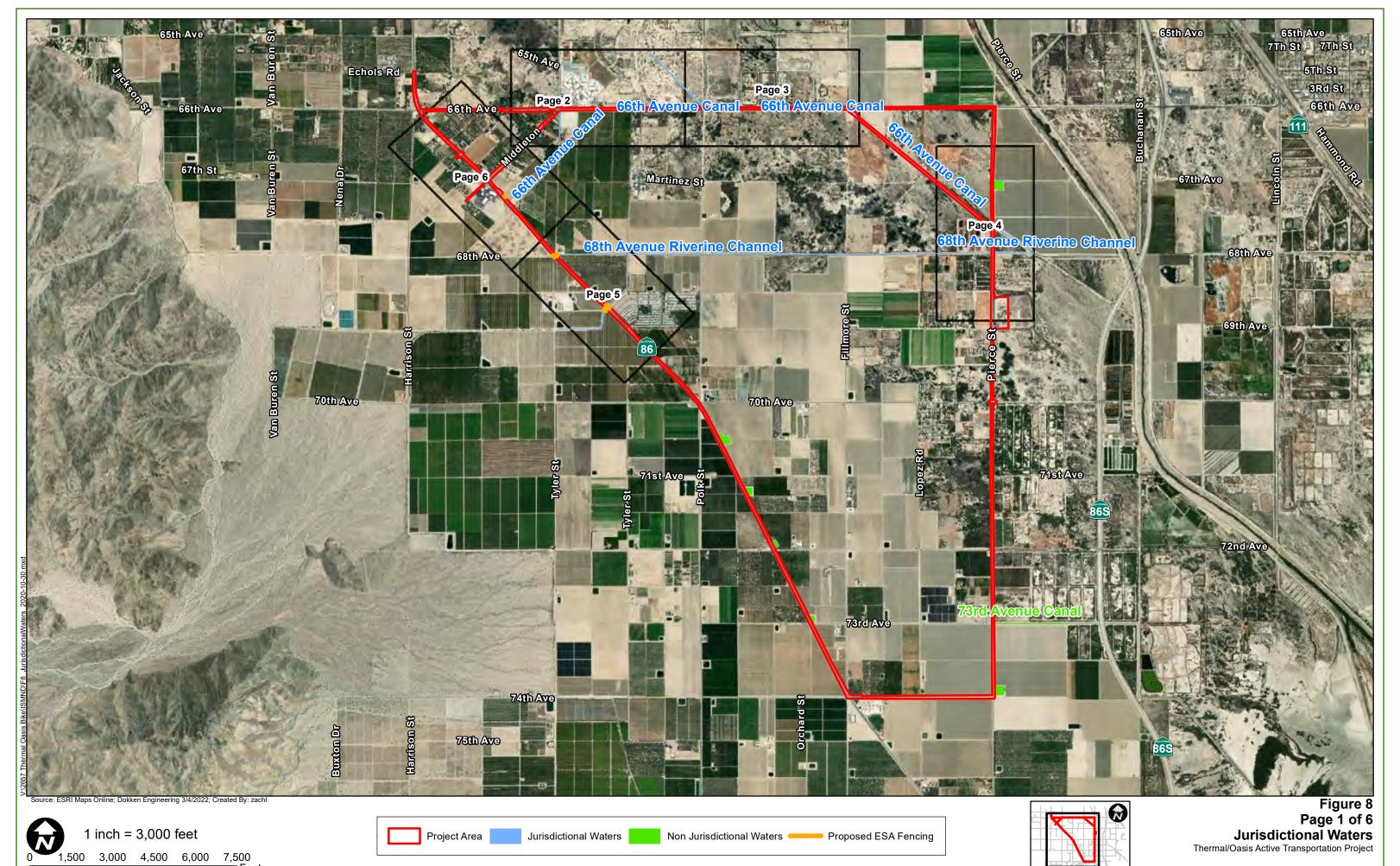
Typical multi-function trail construction includes clearing and grubbing, grading, paving and striping. Commonly used construction equipment for multi-function trail construction may include a backhoe, excavator, cement truck, paver, rollers, motor grader, dump truck, light hand tools, and survey equipment. Noise impacts will be short-term and are not anticipated to substantially impact the species in a way that would cause take of an individual. The Project would adhere to all local and state noise ordinances.

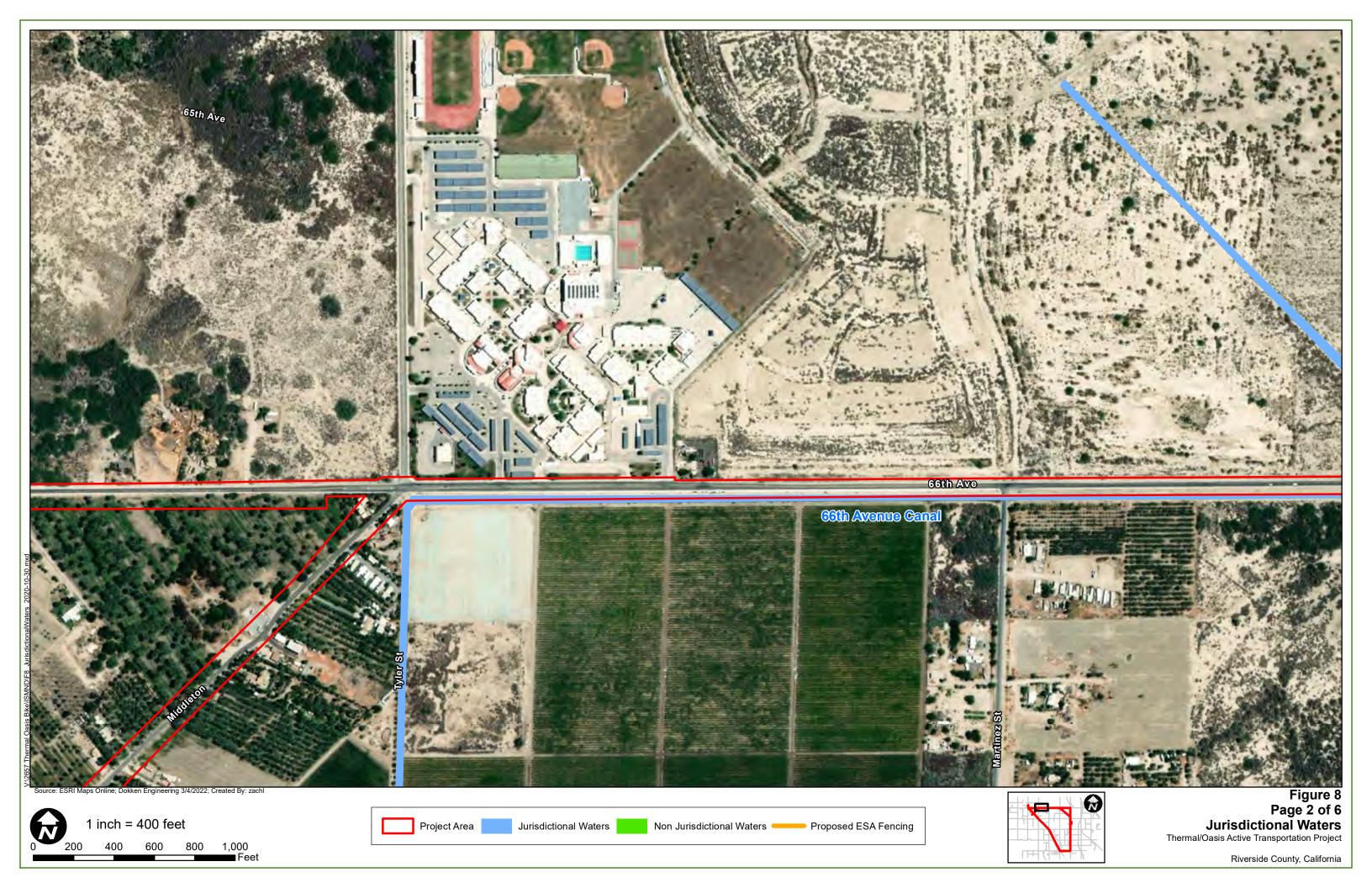
If Project activities require the removal of any palm trees within the BSA, then measures **BIO-14** and **BIO-15** will be implemented in order to avoid take and mitigate for any impacts to the western yellow bat. If Project activities will not require the removal of any palm trees, then with the inclusion of general measures **BIO-1** through **BIO-4**, take of the species is not anticipated.

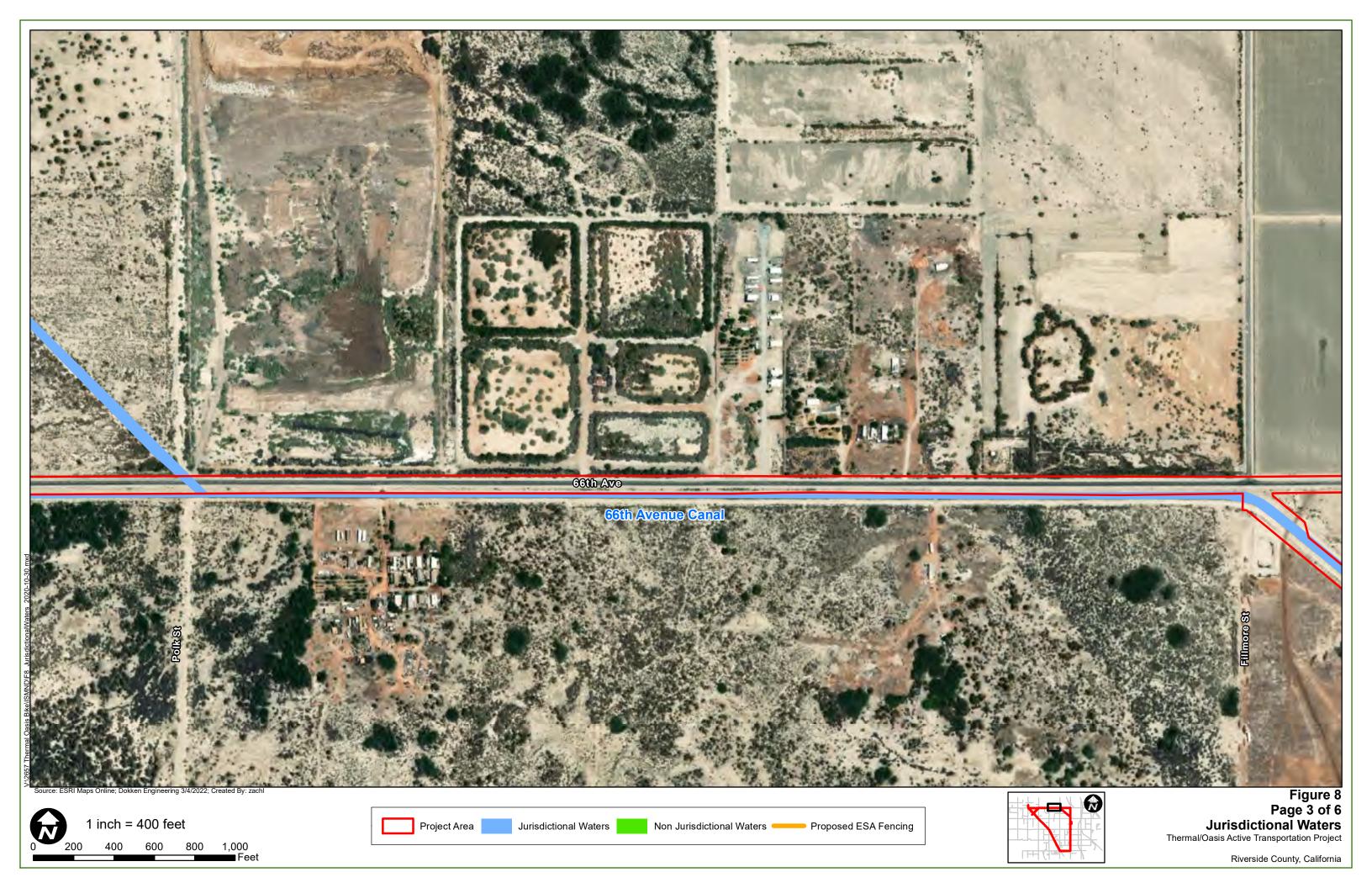
- b) **No Impact**. Based on literature and field research, there are no natural communities of special concern within the BSA.
- Less than Significant with Mitigation Incorporated. The proposed Project will have no c) impacts to state or federally protected wetlands. There are a total of eight water features within the Project area, three unnamed channels and five small man-made water basins. For the purposes of this IS/MND, the channels are referred to as the 73rd Avenue canal, 68th Avenue riverine channel, and the 66th Avenue canal. Biological surveys determined that the 68th Avenue riverine channel and the 66th Avenue canal are considered jurisdictional Waters of the U.S. and State (Figure 8. Jurisdictional Waters). There are approximately 10.05 acres of jurisdictional waters within the BSA. The 73<sup>rd</sup> Avenue canal and all five surface water basins were determined to be non-jurisdictional. The Project would permanently impact approximately 0.01 acres and temporarily impact approximately 0.06 acres of the 66th Avenue Canal due to the construction of the trail over the existing canals, which is under purview of the U.S. Army Corps of Engineers, U.S. Environmental Protection Agency/Regional Water Quality Control Board, and California Department of Fish and Wildlife. The Project has been designed to minimize permanent hydraulic impacts to the aquatic resources within the BSA. Crossings over the other channels within the BSA would be required for construction of the project; however, they would be light duty, avoid impacts to the hydraulic function of the existing channels, and avoid placement of new piers within waterways. Construction and staging activities on these crossings would occur in adjacent barren or roadway areas, avoiding impacts to the channels (Figure 9. Project Impacts to Waters). While much of this impact will be temporary, some permanent impacts are anticipated and will be reduced with BMPs, complying with all permit conditions specified in the Section 401 Water Quality Certification from the Regional Water Quality Control Board and/or U.S. Environmental Protection Agency, for impacts within tribal lands, Section 404 Nationwide Permit from the U.S. Army Corps of Engineers, and a Section 1602 Lake and Streambed Alteration Agreement from the California Department of Fish and Wildlife during the permitting phase of the proposed Project, and with avoidance, minimization, and mitigation measures BIO-1 through BIO-5.

Thermal/Oasis Active Transportation Project Draft IS/MND

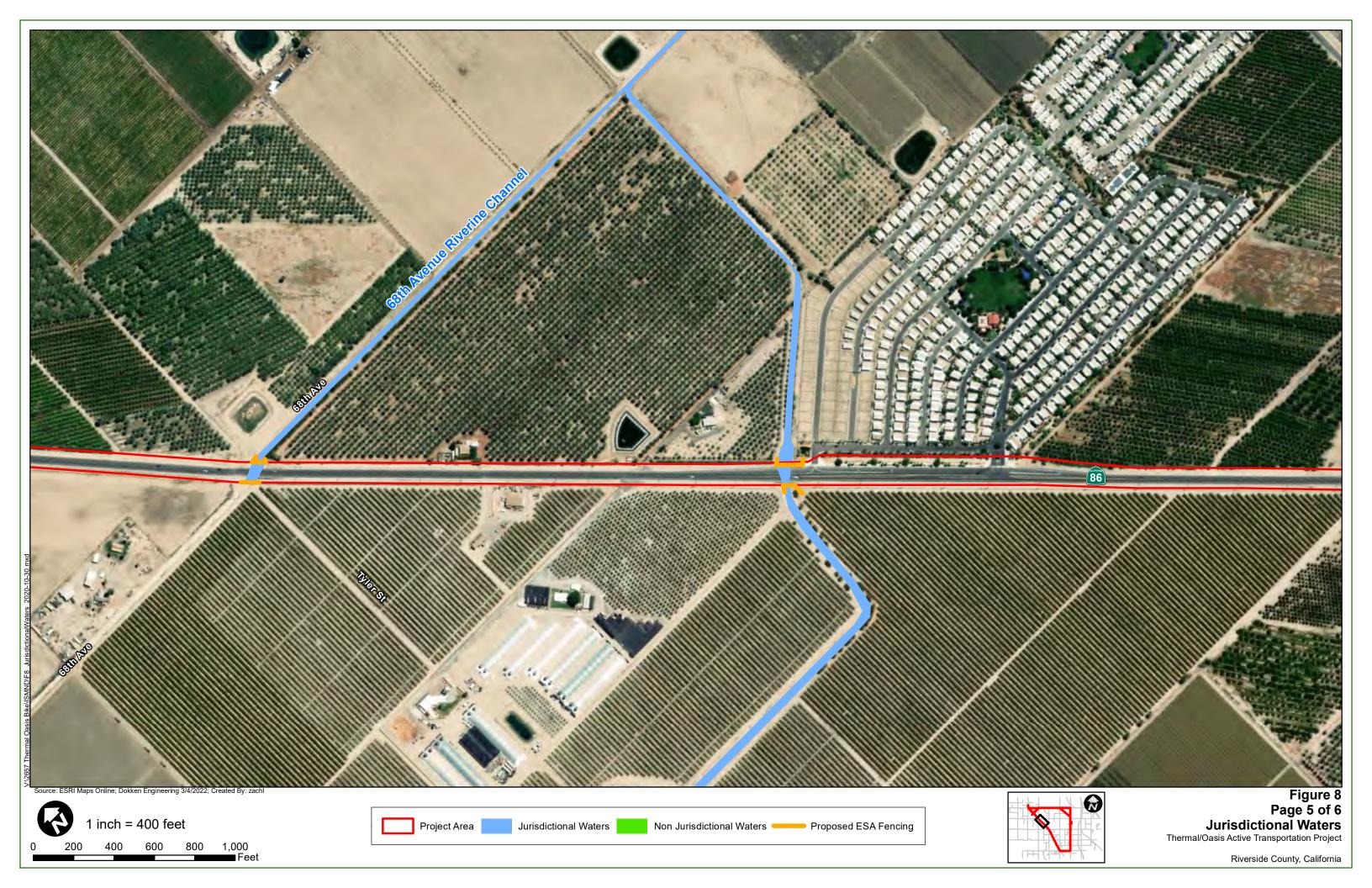
[THIS PAGE IS INTENTIONALLY LEFT BLANK]



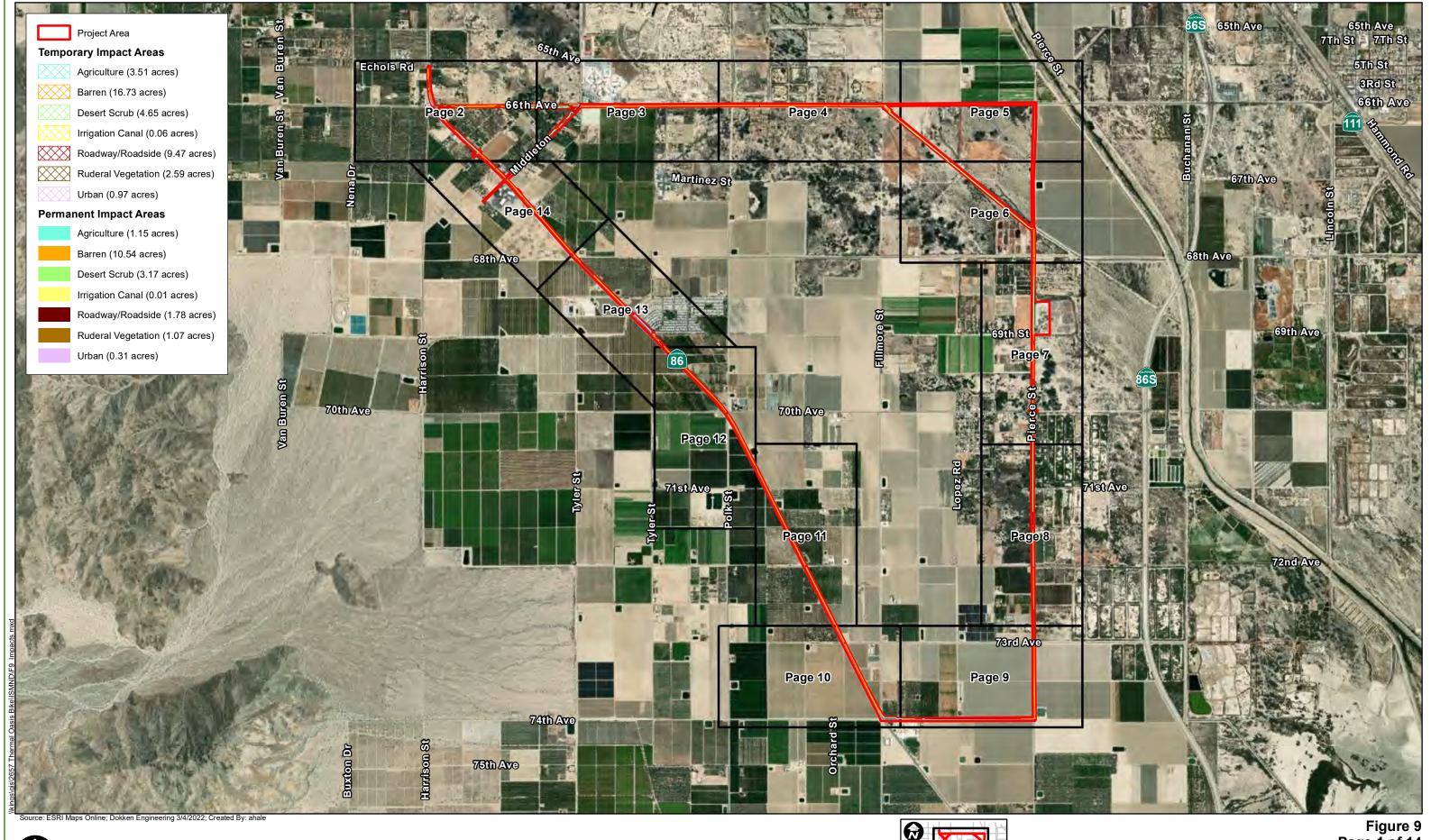












1 inch = 3,000 feet 2,000 4,000 6,000 8,000 10,000 Feet

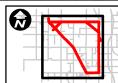
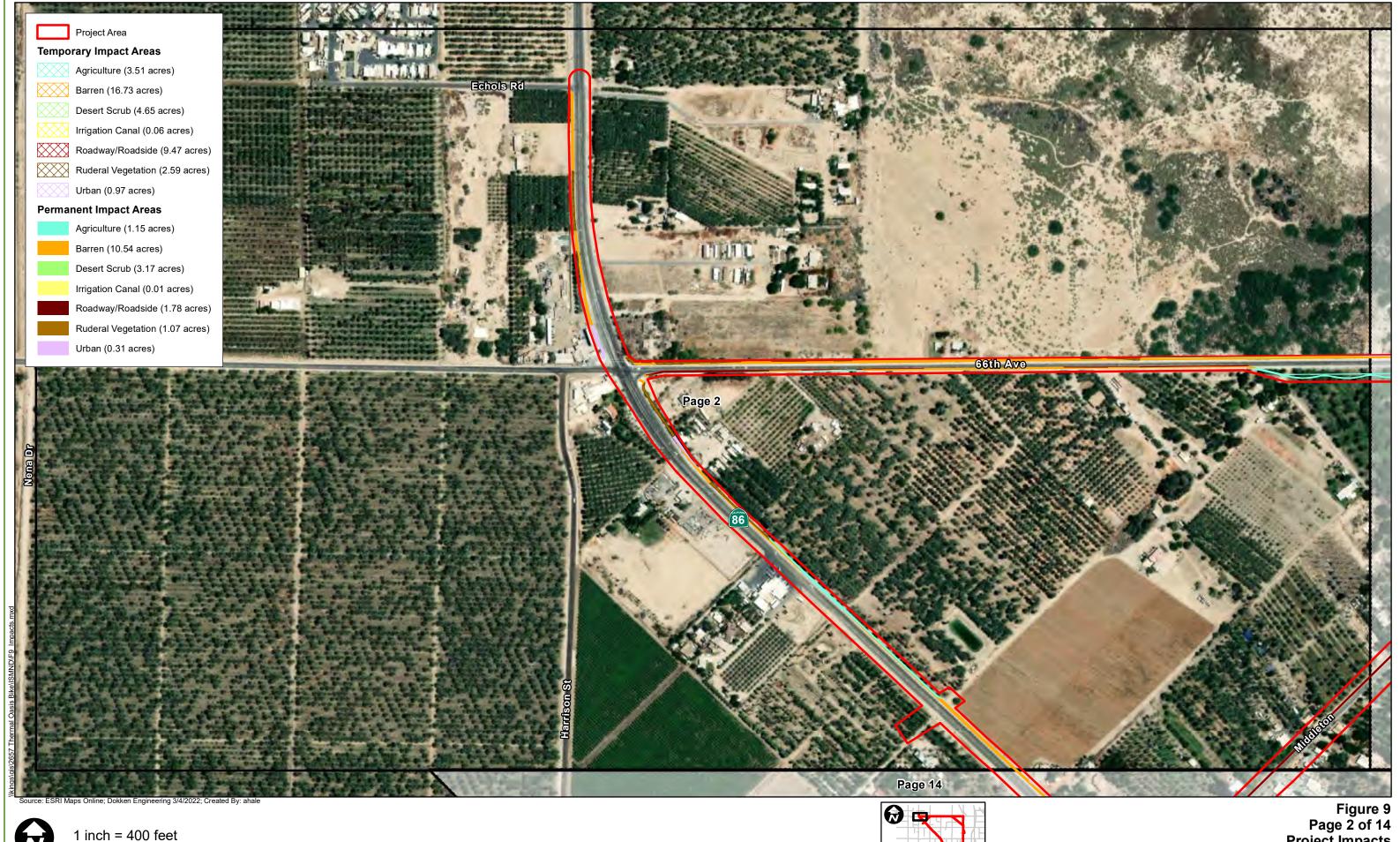


Figure 9 Page 1 of 14 Project Impacts

Thermal/Oasis Active Transportation Project



1,375 Feet 550 825 1,100

**Project Impacts** 

Thermal/Oasis Active Transportation Project



275 550 825 1,100 1,375 Feet



Figure 9
Page 3 of 14
Project Impacts

Thermal/Oasis Active Transportation Project

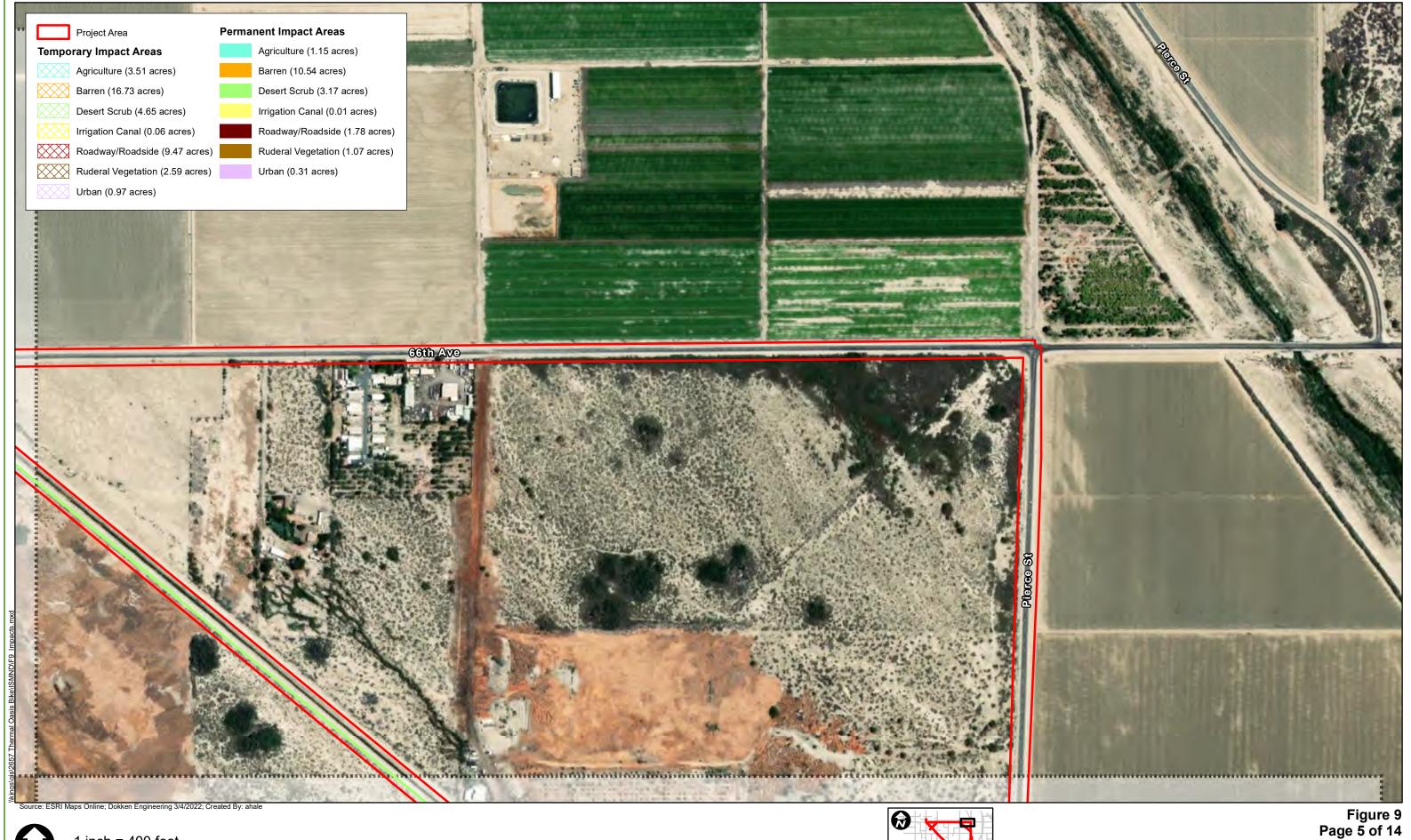


275 550 825 1,100 1,375 Feet



Figure 9 Page 4 of 14 Project Impacts

Thermal/Oasis Active Transportation Project




825 1,375 Feet 1,100



**Project Impacts** 

Thermal/Oasis Active Transportation Project



75 550 825 1,100 1,375 Feet



Figure 9 Page 6 of 14 Project Impacts

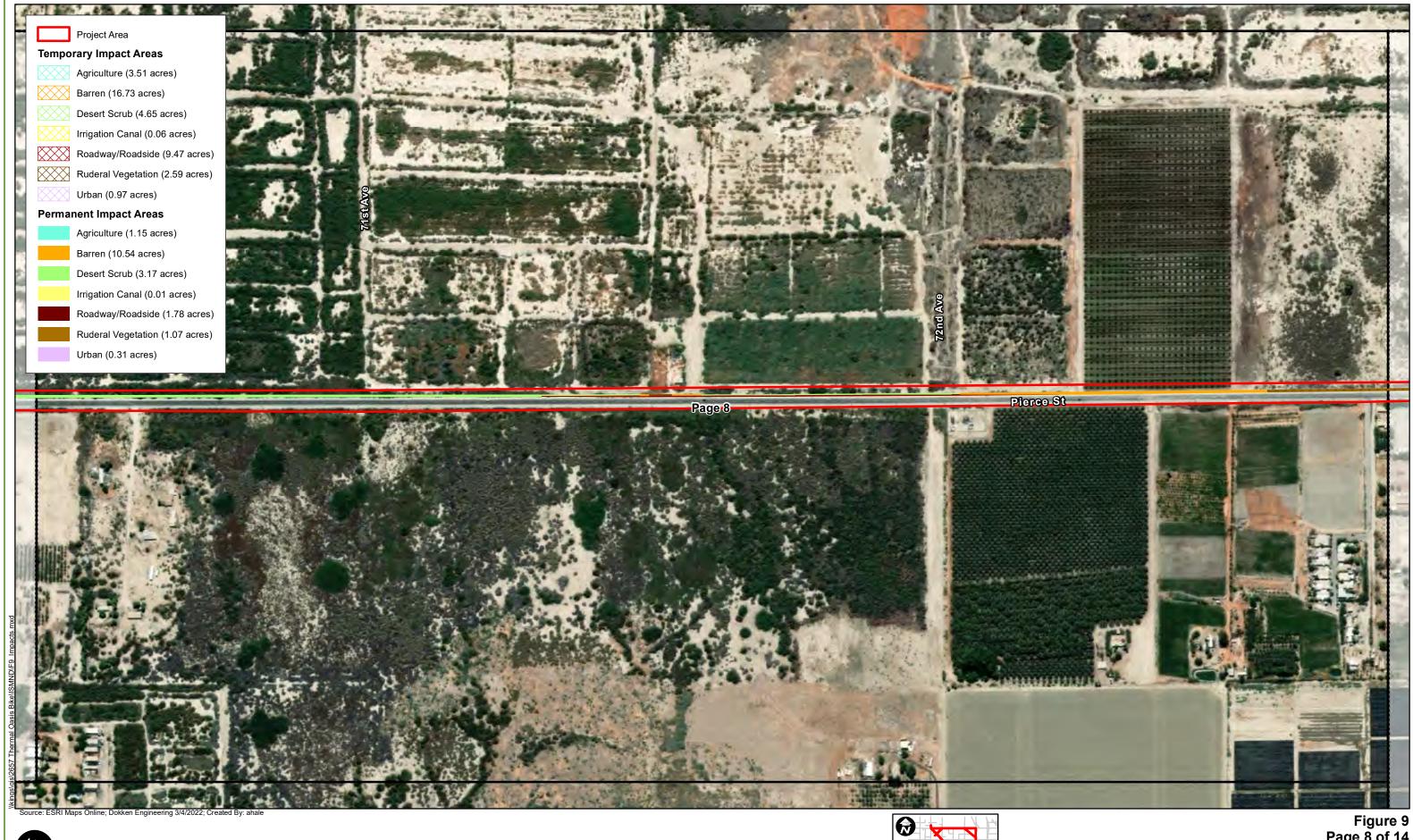
Thermal/Oasis Active Transportation Project



1,100 1,375 Feet 550 825

Figure 9 Page 7 of 14 **Project Impacts** 

Thermal/Oasis Active Transportation Project



1,375 Feet 550 825 1,100

Page 8 of 14 **Project Impacts** 

Thermal/Oasis Active Transportation Project



550 825 1,100 1,375 Feet



Page 9 of 14 **Project Impacts** 

Thermal/Oasis Active Transportation Project



550 825 1,375 Feet 1,100

**Project Impacts** 

Thermal/Oasis Active Transportation Project




275 550 825 1,100 1,375 Feet



Figure 9 Page 11 of 14 Project Impacts

Thermal/Oasis Active Transportation Project

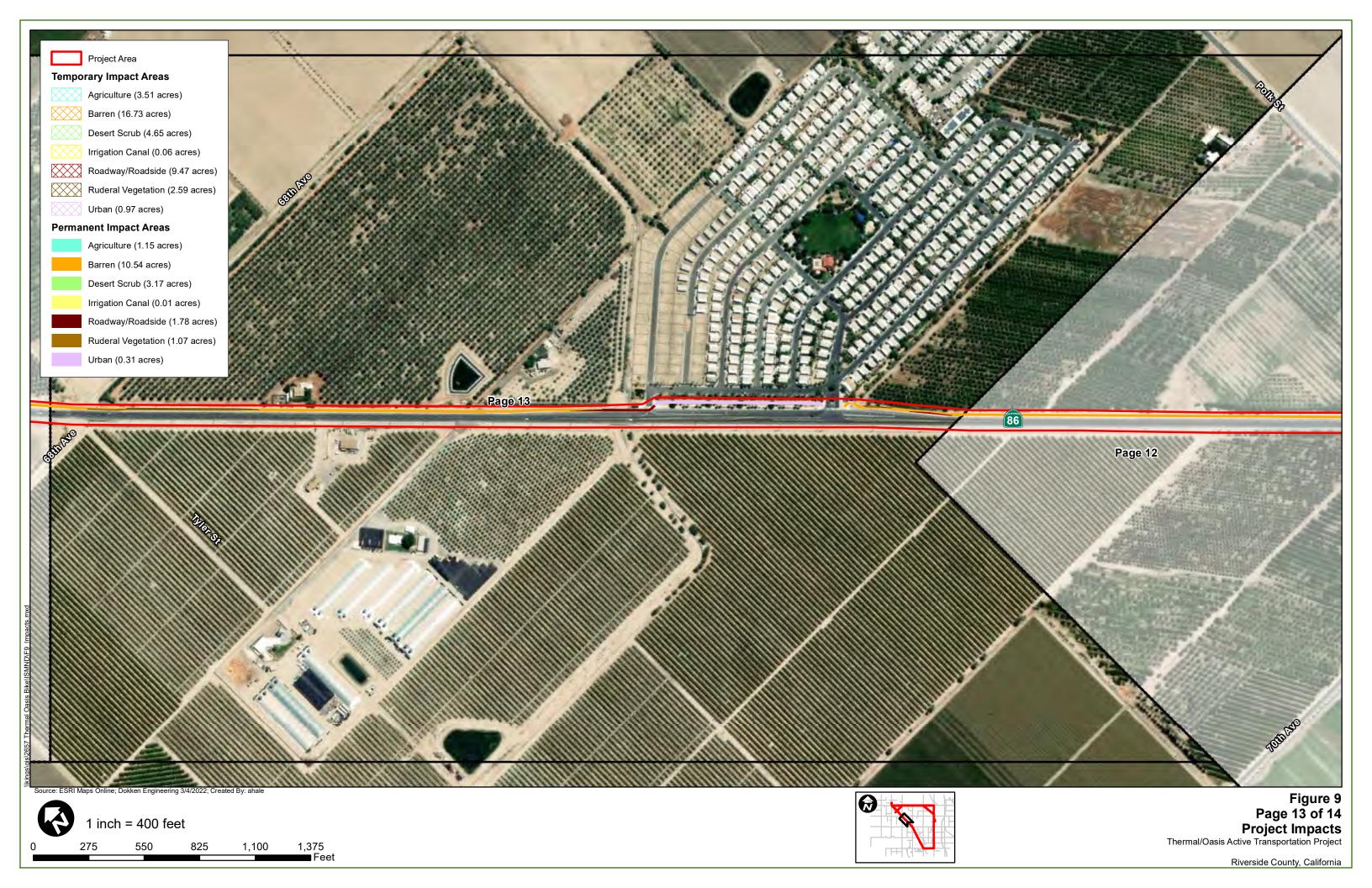


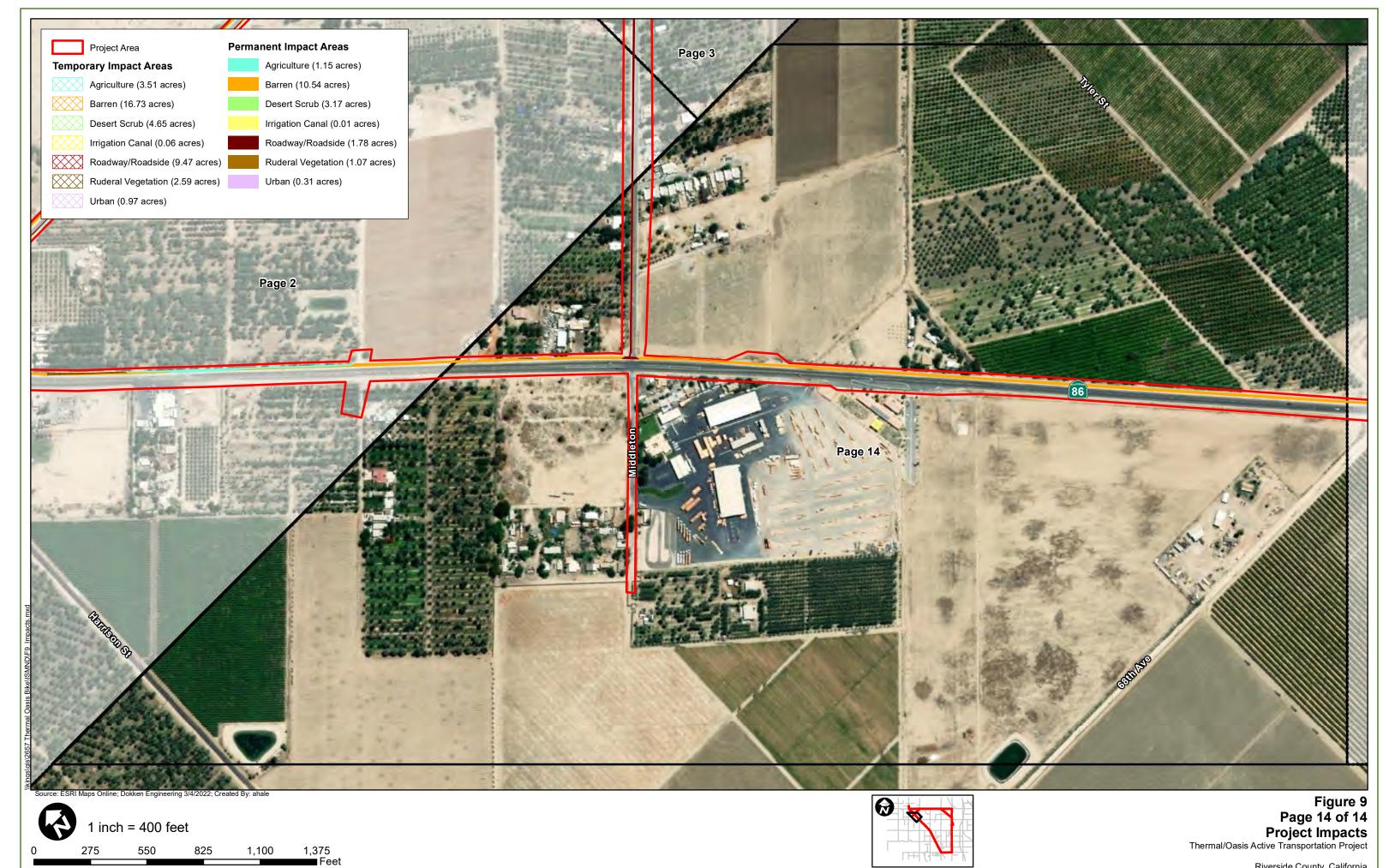
275 550 825 1,100 1,375



Figure 9 Page 12 of 14 Project Impacts

Thermal/Oasis Active Transportation Project





- d) Less than Significant Impact. As documented in the Natural Environment Study (2020), fish species are presumed absent in the BSA. Interference with the movement of migratory fish would not occur. Native birds, protected under the MBTA and similar provisions under CFG Code, currently nest or have the potential to nest within the BSA. During biological surveys, habitat for nesting birds was identified within the BSA, including desert scrub habitat. Avoidance and minimization measure BIO-18 has been incorporated into the Project design to avoid impacts to protected migratory birds to the greatest extent practicable.
- e) **No Impact**. The Project is not anticipated to conflict with any local policies or ordinances protecting biological resources within the Project area.
- f) **No Impact.** The County is a participant of the CVMSHCP. The Project is located within the regulatory boundary and is completely outside the limits of any designated conservation areas, including the Conservation Area of the CVMSHCP. The Project is covered under Section 7.1 *Covered Activities Outside Conservation Areas* of the CVMSHCP which includes development permitted or approved by Local Permittees to construct new projects that are included in the County's adopted Trails Master Plan and other plans adopted by the County. The Project is included in the *Neighborhood Mobility Plan for the Communities of Thermal and Oasis*, which was approved by the County of Riverside Transportation Department in 2018, and therefore considered a covered project by the CVMSHCP. There will be no impacts to the species covered by the plan. The Project will not conflict with any provisions of CVMSHCP.

## Avoidance, Minimization, and/or Mitigation Measures

## Jurisdictional Waters

The following avoidance and minimization efforts will be implemented to reduce potential impacts to jurisdictional waters.

### Avoidance and Minimization Measures

- **BIO-1:** Contract specifications will include the following BMPs, where applicable, to reduce erosion during construction:
  - Implementation of the Project shall require approval of a site-specific Storm Water Pollution Prevention Plan (SWPPP) or Water Pollution Control Program (WPCP) that would implement effective measures to protect regional water quality, which may include a hazardous spill prevention plan and additional erosion prevention techniques;
  - Existing vegetation will be protected in place where feasible to provide an effective form of erosion and sediment control;
  - Soil exposure must be minimized through the use of temporary BMPs, groundcover, and stabilization measures;
  - The contractor must conduct periodic maintenance of erosion and sediment-control measures.
- **BIO-2:** Vehicle maintenance, staging and storing equipment, materials, fuels, lubricants, solvents, and other possible contaminants must remain outside of sensitive habitat

- marked with high-visibility fencing. Any necessary equipment washing must occur where the water cannot flow into sensitive habitat communities.
- **BIO-3:** Equipment will be checked daily for leaks and will be well maintained to prevent lubricants and any other deleterious materials from entering waterways within the BSA.
- BIO-4: The 68<sup>th</sup> Avenue riverine channel and 66<sup>th</sup> Avenue canal shall be established as an Environmentally Sensitive Area (ESA). Prior to ground disturbance, the Project limits adjacent to the jurisdictional feature shall be marked off with high visibility orange fencing (ESA Fencing) to prevent encroachment into the ESA. Construction equipment, materials, and personnel shall not be permitted beyond the ESA fencing.

The Project would incorporate **BIO-1** through **BIO-4** in order to ensure that temporary impacts to jurisdictional waters are in fact temporary. In addition, any permanent impacts to waters that may occur would require mitigation via the purchase of aquatic resource credits. The following mitigation measure would be implemented to mitigate for any permanent loss of jurisdictional waters, specifically the 66th Avenue Canal.

#### Mitigation Measures

BIO-5: The Project will obtain a Section 401 Water Quality Certification from the Regional Water Quality Control Board and/or U.S. Environmental Protection Agency, for impacts within tribal lands, Section 404 Nationwide Permit from the U.S. Army Corps of Engineers, and a Section 1602 Lake and Streambed Alteration Agreement from the California Department of Fish and Wildlife. Permanent impacts will require compensatory mitigation for jurisdictional waters. Compensation can be a combination of enhancement, restoration, and/or rehabilitation. Compensation can also occur through the purchase of credits through a local in-lieu fee program or other agency-approved mitigation provider of federal and state jurisdictional water resources. Final mitigation ratios and mitigation types will be determined during the permitting process.

# Burrowing Owl (Avoidance and Minimization Measures)

**BIO-6:** Every individual working on the Project must attend a biological awareness training session delivered by a qualified biologist prior to working within the Project area. This training program shall include information regarding special status species, including the burrowing owl and Couch's spadefoot toad.

The training shall include species identification characteristics, BMPs to be implemented, project-specific avoidance measures that must be followed, and the steps necessary if the species is encountered at any time.

**BIO-7:** Prior to construction activities beginning, a preconstruction survey for burrowing owl in accordance with CDFW guidelines and the CVMSHCP must be conducted by a qualified biologist. The preconstruction survey should be conducted within a 500-foot buffer zone around the Project impact area and within 30 days before ground disturbing construction begins. If no burrows or burrowing owls are detected, no further avoidance or mitigation measures are required. If burrows are detected but determined to be inactive, exclusion methods will be implemented to prevent owls from occupying the burrows during Project activities. If burrowing owls are detected, a no-disturbance buffer should be established and marked with high visibility ESA fencing. The no-disturbance buffer should be 250 feet

- during the breeding season (February 1<sup>st</sup> through August 31<sup>st</sup>) and 160 feet during the non-breeding season.
- **BIO-8:** If work is to occur during the breeding season (February 1<sup>st</sup> through August 31<sup>st</sup>), then occupied burrows will be protected by a buffer zone marked by high visibility ESA fencing. The biologist shall consult with CDFW to determine the appropriate buffer size. If construction must occur within the approved buffer zone, then that work must be conducted outside of the breeding season unless the biologist determines that the birds have not begun egg laying or that juveniles have fledged the burrow and are capable of independent survival. The biologist may also coordinate with CDFW to determine if burrow relocation would be viable. If burrow relocation is determined to be appropriate, the biologist must prepare a burrowing owl relocation plan to be approved by CDFW prior to relocation taking place.

# Coach's Spadefoot toad (Avoidance and Minimization Measures)

- **BIO-9:** Prior to the start of construction activities, the Project limits in the vicinity of desert scrub vegetation associated with the 68<sup>th</sup> Avenue riverine channel and the 66<sup>th</sup> Avenue canal shall be marked with high visibility ESA fencing or staking to ensure construction will not further encroach into these habitats. The fencing shall be inspected by the Contractor before the start of each workday and maintained by the Contractor until completion of the Project. The Project biologist will periodically inspect the ESA to ensure sensitive locations remain undisturbed.
- **BIO-10:** If a Couch's spadefoot toad is identified within Project limits all work must stop in that vicinity until the individual leaves the Project area of its own accord. If the Couch's spadefoot is found buried underground during ground disturbance activities or within water sources impacted during construction, an appropriate buffer and sound restrictions shall be determined in coordination with CDFW and marked with high visibility ESA fencing.
- **BIO-11:** If removal of desert scrub vegetation is necessary for Project activities, vegetation will be trimmed rather than fully removed in areas, where feasible.
- **BIO-12:** If removal of desert scrub vegetation is required for Project activities within the vicinity of water sources, the Project biologist must inspect the vegetation immediately prior to removal and must remain onsite during all vegetation clearing.
- **BIO-13:** The Project biologist will periodically monitor construction within the vicinity of natural habitats, including desert scrub and riverine channels, to ensure that vegetation removal, BMPs, and all avoidance and minimization measures are properly constructed and followed.

#### Western Yellow Bat (Avoidance and Minimization Measures)

**BIO-14:** If palm tree removal is required, prior to tree removal the Project biologist will conduct surveys to determine if the trees designated for removal are potentially suitable bat habitat. Potential "bat habitat trees" typically are mature trees with features such as dead palm fronds, open cavities, crevices or loose bark. If any such trees are to be removed, the Project biologist will monitor the two-step tree removal process, as outlined in **BIO-**

- **15**. Any "bat habitat trees" identified that are not to be removed will be protected in place with ESA fencing.
- **BIO-15**: To minimize direct mortality to any roosting bats, each date palm/palm tree requiring removal must be trimmed using a two-step process conducted over two consecutive days. Contractor will only trim the outermost fronds for each individual tree on the first day; innermost fronds shall not be trimmed. No more than 50% of the palm fronds will be removed from each tree during day 1. On the second day the remaining fronds on each tree must be removed.

All fronds must be manually removed/trimmed using chainsaws. No use of dozers, backhoes, cranes, or other heavy equipment is permitted. Should bats emerge during the tree trimming, trimming activities must temporarily cease at the individual tree until bats are no longer actively emerging from the tree. A survey within 2 weeks of tree removal will be conducted to detect if bats are using trees for roosting. If bats are using trees for roosting, trees must be removed during March 1 – April 15 or August 31 – October 15.

## <u>Invasive Species (Avoidance and Minimization Measures)</u>

- **BIO-16:** Prior to arrival at the Project site and prior to leaving the Project site, construction equipment that may contain invasive plants and/or seeds will be cleaned to reduce the spreading of noxious weeds.
- **BIO-17:** If hydroseed and plant mixes are used during or post-construction, plant species must consist of a biologist approved plant palate seed mix of native species sourced locally to the Project area.

### Migratory Bird Act (Avoidance and Minimization Measures)

**BIO-18:** Prior to vegetation removal or initial ground disturbance during the nesting bird season (February 1<sup>st</sup> through August 31<sup>st</sup>) a pre-construction nesting bird survey must be conducted by a Project biologist prior to the start of work. The nesting bird survey must include the Project area plus a 300-foot buffer. Within 3-5 days of the nesting bird survey, all areas surveyed by the biologist must be cleared by the contractor or a supplemental nesting bird survey is required.

A minimum 300-foot no work buffer will be established around any active nests of a raptor species. A 100-foot no work buffer will be established around any active nests for other migratory birds. If an active nest is discovered during construction, the contractor must immediately stop work in the nesting area until the appropriate buffer is established. The contractor is prohibited from conducting work that could disturb the birds (as determined by a Project biologist and in coordination with wildlife agencies) in the buffer area until a qualified biologist determines the young have fledged. A reduced buffer can be established if determined appropriate by a Project biologist and approved by CDFW.

#### General Wildlife (Avoidance and Minimization Measures)

**BIO-19:** The contractor must dispose of all food-related trash in closed containers and must remove it from the Project area each day during construction. Construction personnel must not feed or attract wildlife to the Project area.

- **BIO-20:** The contractor must not apply rodenticide or herbicide within the BSA during construction.
- **BIO-21:** All construction crew members will allow subterranean wildlife enough time to escape initial clearing and grubbing activities.

V. CULTURAL RESOURCES: Would the project:	Potentially Significant Impact	Less Than Significant with Mitigation Incorporated	Less Than Significant Impact	No Impact
a) Cause a substantial adverse change in the significance of a historical resource pursuant to §15064.5?				$\boxtimes$
b) Cause a substantial adverse change in the significance of an archaeological resource pursuant to §15064.5?				
c) Disturb any human remains, including those interred outside of dedicated cemeteries?			$\boxtimes$	

**Source(s):** Historic Property Survey Report/Archaeological Survey Report/Extended Phase I Report/Historic Resources Evaluation Report/Finding of Effect, Thermal/Oasis Active Transportation Project (November 2022).

## **Findings of Fact:**

# **Regulatory Setting**

The CEQA Guidelines Section §15064.5(a) and the Public Resources Code (PRC) 5024(a),(b) and (d) require consideration of potential project impacts to "unique" archaeological sites that do not qualify as historical resources. The statutory requirements for unique archaeological sites that do not qualify as historical resources are established in PRC Section 21083.2. These two PRC sections operate independently to ensure that significant potential impacts on historical and archaeological resources are considered as part of a CEQA project's environmental analysis. Historical resources, as defined in the CEQA regulations, include:

- 1) Cultural resources listed in or eligible for listing in the California Register of Historical Resources (California Register);
- 2) Cultural resources included in a local register of historical resources;
- 3) Any object, building, structure, site, area, place, record, or manuscript which a lead agency determines to be historically significant or significant in one of several historic themes important to California history and development.

Under CEQA, a project may have a significant effect on the environment if the project could result in a substantial adverse change in the significance of a historical resource, meaning the physical demolition, destruction, relocation, or alteration of the resource would be materially impaired. This would include any action that would demolish or adversely alter the physical characteristics of a historical resource that conveys its historic significance and qualify it for inclusion in the California Register or in a local register or survey that meets the requirements of PRC Section 5020.1(I) and 5024.1(g). PRC Section 5024 also requires state agencies to identify and protect state-owned resources that meet National Register of Historic Place (NRHP) listing criteria. Sections 5024(f) and 5024.5 require state agencies to provide notice to and consult with the State Historic

Preservation Office (SHPO) before altering, transferring, relocation, or demolishing state-owned historical resources that are listed on or are eligible for inclusion in the NRHP or are registered or eligible for registration as California Historical Landmarks. Also, CEQA and the CEQA Guidelines also recommend provisions be made for the accidental discovery of archaeological sites, historical resources, or Native American human remains during construction (PRC Section 21083.2(i) CCR Section 15064.5[d and f]).

The National Historic Preservation Act (NHPA) of 1966, as amended, sets forth national policy and procedures for historic properties, defined as districts, sites, buildings, structures, and objects included in or eligible for listing in the NRHP. Section 106 of the NHPA requires federal agencies to take into account the effects of their undertakings on historic properties and to allow the Advisory Council on Historic Preservation (ACHP) the opportunity to comment on those undertakings, following regulations issued by the ACHP (36 Code of Federal Regulations [CFR] 800).

### **Affected Environment**

The Area of Potential Effect (APE) was established as the area of direct and indirect effects and includes all Project prescribed construction areas, borrow sites, utility relocations, and staging areas. The APE consists of approximately 212 acres and encompasses County right-of-way (ROW), Torres-Martinez Desert Cahuilla Indians (TMDCI) owned property, and privately owned property within which all Project implementation / construction activities will occur. The vertical extent of the APE is anticipated to be 2 feet or less throughout most of the Project but may extend to a maximum of 10 feet below surface in discrete locations to facilitate canal/waterway crossings (**Figure 10. APE Limits**).

### **Environmental Consequences**

a) **No Impact.** Efforts to identify resources eligible for either the CRHR or the NRHP in the APE included background research, a search of site records and survey reports on file at the Eastern Information Center (EIC), coordination with Native American representatives, and a pedestrian surface survey. The following discussion details how cultural resources were identified and how their significance was assessed.

#### Records Search

The record search conducted at the EIC in 2020 identified 23 previously recorded resources located within or adjacent to the APE, including the Martinez Historical District (MHD), a prehistoric isolate, and 21 sites documenting historic infrastructure elements including a driveway, stormwater drainage ditch, a portion of an irrigation lateral canal, and segments of extant street/roadway. Additional research identified two historic-era bridges within the APE, which include the Moyne Ditch Bridge (Bridge No. 56C0580) and Lencho Ditch Bridge (Bridge No. 56C0581). Both bridges were previously evaluated and determined to not be eligible for the NRHP or CRHR.

Of the 21 historic-era infrastructure resources, 18 are minor road segments. These road segments are short (approx. 50 feet) segments of minor roads that intersect with the main highways in the Project area. The minor roadway segments are not likely to have a significant and important association with a historic event or person, or to represent an important work of engineering or design. As these minor roadway segments did not have a reasonable potential for historic significance under any of the established NRHP and CRHR criteria and as they would not be impacted by the Project, they were not evaluated.

The remaining 3 resources include a segment of Echols Road west of Harrison Street, the Avenue 66 Stormwater Drainage Ditch, and Moyne Stormwater Drainage Ditch. Echols Road was previously evaluated and determined ineligible for the NRHP and CRHR. The two ditches did not have previous evaluations and are discussed below.

The MHD is comprised of both prehistoric and historic contributing elements and was listed on the NRHP in1973 under Criterion C, as the historic buildings represent a specific type and period of construction in the early 1900s, and under Criterion D, for the MHD's potential to yield important archaeological data. As it is listed on the NRHP, it is also considered eligible for the CRHR under Criterion 3 (embodies the distinctive characteristics of a type, period, region or method of construction) and under Criterion 4(potential to yield important archaeological data). As such, it is considered a historical resource for the purposes of CEQA. As plotted by the EIC, the northern boundary of the rectangularly shaped MHD parallels 66th Avenue, lying an average of 60 feet south of the APE, while the southwestern corner of the district boundary marginally overlaps a 780 square foot portion of the APE along the margin of Harrison Street. It appears likely that this particular plotting for the district is inaccurate, instead belonging slightly more north and east. If so, it may be that the MHD boundary line avoids Harrison Street, but instead lies adjacent the southern APE boundary along 66th Avenue. In any event, it is a distinction without a difference, as the nearest MHD contributing resource to the boundary overlap between the MHD and APE lies some 3,840 feet to the northeast. In fact, all recorded resources composing the MHD lie at least 2,075 feet distant from any part of the APE.

#### Consultation

In addition to the EIC records search, consultation with the TMDCI also occurred. During this consultation, the TMDCI identified four areas within and adjacent to the APE which the TMDCI consider sensitive for the presence of cultural resources, in addition to the MHD. The TMDCI's oral tradition identifies these areas as Awilsīhiwiniva (the Willow Tree), Puichekiva (Road Runner's House), Palhíliwit (Wide Water), and the Bradshaw Trail. The TMDCI's oral tradition conveyed that the settlement pattern within the Coachella Valley consisted of individual extended family living together within their own cluster of houses. This family unit generally consisted of a patriarch and his married son or group of brothers. Ceremonial occasions brought together a number of associated lineages. In this sense, the people of the valley floor were ikwanit, or 'bound together', meaning that if one village experienced an event, such as a death, the "net", or ceremonial leader of the village would travel to the other nearby villages to relay this news and the villages would come together and be bound in grief. Based on the TMDCl's oral tradition, these four areas are being considered eligible for both the NRHP and the CRHR, for the purposes of this Project only, under Criteria A/1 (association with events that have made significant contribution to the broad patterns of our history) and Criterion D/4 (potential to yield important archaeological data). As these resources are being considered eligible for the NRHP and the CRHR, they are considered historical resources, for the purposes of this Project only.

#### Pedestrian Survey

A pedestrian surface survey of the entire APE was conducted by Dokken Engineering archaeologists Michelle Campbell and Namat Hosseinion (both Principal Investigators in Prehistoric and Historical Archaeology) in 2020. All observed surface exposures and cut banks were inspected for the presence of archaeological deposits, including historic artifacts, archaeological features, and/or anthropogenic soils. Except for the previously

recorded prehistoric isolate, all previously documented historic-era resources identified by the EIC records search were rediscovered during the pedestrian survey and their existing documentation found to be accurate. No additional cultural resources were observed within or adjacent to the APE as a result of the pedestrian survey.

## Extended Phase I Investigation

While no Native American cultural resources were identified during the pedestrian survey, due to the heightened subsurface archaeological resource potential expressed by the TMDCI, an Extended Phase I (XPI) presence/absence archaeological investigation was completed in 2022. At the request of the TMDCI, the XPI efforts occurred within the portions of the APE which overlapped or were adjacent to the MHD and the four areas of cultural concern identified by the TMDCI. The XPI efforts sought to determine if there were buried archaeological resources located within the vertical APE.

A total of 114 shovel test probes (STPs) were excavated as part of the XPI investigations. No Native American cultural resources or indications of buried resources were identified in any of the 114 STPs. Historic-era artifacts were encountered in two STPs, which consisted of three amber glass fragments from a single artifact, a clear bottle lip/neck fragment with continuous threads, and a bottle base with a maker's mark that was in use from 1925-1988. These artifacts are considered isolates and do not constitute an archaeological site. No components of the MHD, Awilsīhiwiniva (the Willow Tree), Puichekiva (Road Runner's House), Palhíliwit (Wide Water), or the Bradshaw Trail were identified within the APE.

### Architectural Historian Survey and Evaluations

In addition to the archaeological investigations, a field survey was conducted by Amanda Duane, Senior Architectural Historian, and Audrey von Ahrens, Associate Architectural Historian, in 2021. The purpose of this field survey was to identify buildings and/or structures located within the APE that were more than 45 years of age that would require evaluation for historic significance. The architectural survey resulted in recordation/evaluation of the following:

- SR 195/Pierce Street/Avenue 66 (newly recorded segment)
- Harrison Street (old SR 86) (newly recorded segment)
- Avenue 66 Stormwater Drainage Ditch
- Moyne Stormwater Drainage Ditch

## SR 195/Pierce Street/Avenue 66

The segment of SR 195/Pierce Street/Avenue 66 was completed in circa 1936 as a connection between what was US 99 near Oasis and SR 111 near Mecca via what is now Pierce Street and Avenue 66, and on to what was US 60/70 (now I-10) via Box Canyon Road. As part of the larger State and US highway system, SR 195 facilitated truck transport of goods, increased personal mobility via automobile, and functioned as part the country's national security and military infrastructure. However, although SR 195 was part of the early State Highway system, there is no evidence to suggest that this route held a place of special significance within that historically important process. Therefore, this road segment does not appear to qualify for the NRHP or the CRHR under Criterion A/1. There is no evidence to suggest this evaluated portion of SR 195 was associated with the lives of any historically significant persons. Therefore, the roadway segment does not appear to qualify for the NRHP or the CRHR under Criterion B/2. Further, the roadway is an example of standardized engineering and design and is not known to be associated with

the work of a master engineer or builder and does not possess high artistic value. It is also not unique for its engineering features. Therefore, the roadway segment property does not appear to qualify for the NRHP or the CRHR under Criterion C/3. The highway was considered for Criterion D for the potential to yield or likelihood to yield information important to prehistory or history. In order for buildings, structures, and objects to be eligible under this criterion, they "would need to be, or must have been, the principal source of important information." This is not the case with this property. Therefore, it does not appear to qualify for the NRHP or CRHR under Criterion D/4. As the road segment does not appear eligible for listing in either the NRHP or the CRHR, it is not considered a historical resource.

#### Harrison Street

Harrison Street (old SR 86) through the communities of Coachella and Oasis was assessed under NRHP and CRHR Criterion A/1 for its potential significance as part of a historic trend that may have made a significant contribution to the broad patterns of our history. In 1909, the California State Legislature passed an \$18 million bond issue to construct a network of 34 highways throughout the state. Present-day Harrison Street was first constructed as LRN 26 in 1916 as part of the segment from Indio to El Centro. According to historic photographs, it consisted of a graded dirt road approximately one-lane in width. LRN 26 was renumbered as part of US Highway 99 (US 99) in 1926, along with other portions of LRN 26 and LRN 4. The route was designated as US 99 until 1964, when the highway's southern terminus was moved to Los Angeles. The route with LRN 26 was renumbered as CA 86. It was then renamed Harrison Street in 2012 when a new CA 86 on a different route was created.

Present-day Harrison Street was initially constructed as part of the larger State and US highway system. First constructed as part of LRN 26, later incorporated as part of US 99, then established as SR 86 and eventually relinquished to local control, there is no evidence to suggest that the route held a place of special significance during any of its iterations. Other than a few roadside stops of convenience to automobile travelers on the highway, there is no evidence to suggest that it was particularly influential in the development of the area. Furthermore, even if it were considered significant, the integrity of design, materials, and workmanship has been so substantially diminished that it would not retain sufficient integrity to convey any significance it may have. Therefore, Harrison Street does not appear to qualify for the NRHP or CRHR under Criterion A/1.

Harrison Street was also considered under NRHP/CRHR Criterion B/2 for its association with the lives of persons significant in our past; however, there is no evidence to suggest Harrison Street in any of its iterations was associated with the lives of any historically significant persons. Therefore, the resource does not appear to qualify for the NRHP or CRHR under Criterion B/2. Regarding NRHP and CRHR Criterion C/3, Harrison Street is an example of standardized engineering and design and is not known to be associated with the work of a master engineer or builder and does not possess high artistic value. It is not unique for its engineering features. Further, the overall design, materials and workmanship have been altered over the years. Therefore, the property does not appear to qualify for the NRHP or the CRHR under Criterion C/3. Last, the street doesn't appear eligible for the NRHP or CRHR under Criterion D/4, as it doesn't appear to be or have been the principal source of important information." As the road segment does not appear eligible for listing in either the NRHP or the CRHR, it is not considered a historical resource.

# Avenue 66 Stormwater Drainage Ditch

The Avenue 66 Stormwater Drainage Ditch was assessed under NRHP and CRHR Criterion A/1 for its potential significance as part of a historic trend that may have made a significant contribution to the broad patterns of our history. The context considered was the Coachella Valley Water District (CVWD) and the development of Thermal and Oasis. Around the turn of the century, farms established by early settlers were prone to damage from periodic flooding. Farmers attempted to protect their land from flooding by building levees; however, these efforts were not organized and often caused inadvertent damage to surrounding properties. This prompted the formation of the Coachella Valley Stormwater District (CVSD) in 1915. In addition to the unpredictable floods, the development in the area was also beginning to strain the area's natural artesian wells, creating a need for a new water supply. In response to this separate issue, the Coachella Valley Water District (CVWD) was established in 1918. Both agencies began implementing projects to provide consistent water supply and to also prevent damaging flood events. CVSD was later merged with CVWD, which allowed one agency to manage all water issues in the area.

The Avenue 66 Stormwater Drainage Ditch was completed circa 1930-1941 and drains to the larger Coachella Valley Stormwater Channel (CVSC), which was previously evaluated and determined ineligible for listing in the NRHP due to a lack of significance and integrity. As an ubiquitous and minor feature of the larger system that was determined ineligible, it stands to reason that the subject stormwater drainage ditch, is also not eligible for listing in the NRHP or CRHR. There is no evidence to suggest that it held a place of special significance above that of the larger CVSC system. Therefore, the ditch does not appear to qualify for the NRHP or the CRHR under Criterion A/1. There is also no evidence to suggest the stormwater drainage ditch was associated with the lives of any historically significant persons. Therefore, the Avenue 66 Stormwater Drainage Ditch does not appear to qualify for the NRHP or CRHR under Criterion B/2. The ditch does not represent an important example of a property type or construction method, nor is it recognized as a structure of high artistic or aesthetic value. It is a typical and ubiquitous design which has also undergone constant repairs, maintenance, widenings, and realignments. Therefore, the Avenue 66 Stormwater Drainage Ditch does not appear to qualify for the NRHP or CRHR under Criterion C/3. Last, the ditch doesn't appear eligible for the NRHP or CRHR under Criterion D/4, as it doesn't appear to be or have been the principal source of important information." As the ditch segment does not appear eligible for listing in either the NRHP or the CRHR, it is not considered a historical resource.

#### Moyne Stormwater Drainage Ditch

The Moyne Stormwater Drainage Ditch was assessed under NRHP and CRHR Criterion A/1 for its potential significance as part of a historic trend that may have made a significant contribution to the broad patterns of our history. The context considered was the CVWD and the development of Thermal and Oasis. The Moyne Stormwater Drainage Ditch was completed circa 1930-1941 and drains to the larger CVSC, which as mentioned was previously evaluated and determined ineligible for listing in the NRHP due to a lack of significance and integrity. As an ubiquitous and minor feature of the larger system that was determined ineligible, it stands to reason that the subject stormwater drainage ditch, is also not eligible for listing in the NRHP or CRHR. There is no evidence to suggest that it held a place of special significance above that of the larger CVSC system. Therefore, the ditch does not appear to qualify for the NRHP or the CRHR under Criterion A/1. There is also no evidence to suggest the stormwater drainage ditch was associated with the lives of any historically significant persons. Therefore, the Moyne Stormwater Drainage Ditch

does not appear to qualify for the NRHP or CRHR under Criterion B/2. The ditch does not represent an important example of a property type or construction method, nor is it recognized as a structure of high artistic or aesthetic value. It is a typical and ubiquitous design which has also undergone constant repairs, maintenance, widenings, and realignments. Therefore, the Moyne Stormwater Drainage Ditch does not appear to qualify for the NRHP or CRHR under Criterion C/3. Last, the ditch doesn't appear eligible for the NRHP or CRHR under Criterion D/4, as it doesn't appear to be or have been the principal source of important information." As the ditch segment does not appear eligible for listing in either the NRHP or the CRHR, it is not considered a historical resource.

# Project Impacts to Historical Resources

As a result of the cultural resource identification efforts, 5 resources were found to be eligible for the CRHR, and therefore considered historical resources:

- Martinez Historic District/MHD
- Awilsīhiwiniva (the Willow Tree)
  - o Considered a historical resource for the purposes of this Project only
- Puichekiva (Road Runner's House)
  - o Considered a historical resource for the purposes of this Project only
- Palhíliwit (Wide Water)
  - o Considered a historical resource for the purposes of this Project only
- Bradshaw Trail
  - Considered a historical resource for the purposes of this Project only

Due to the XPI and pedestrian survey efforts, no component of any of the 5 historical resources were identified within the APE. Therefore, no impact would occur to historical resources.

b) Less Than Significant Impact. Current knowledge of the geologic history of the region provides a strong basis for assessing the potential for discovering buried archaeological sites. Efforts to identify potential archaeological resources in the APE were conducted similarly to the historic resources and included background research, a search of site records and survey reports on file at the EIC, coordination with Native American representatives, and a pedestrian surface survey. Archaeological site sensitivity in the general area is moderate to high. The APE lies within Ancient Lake Cahuilla during the Holocene—an extremely valuable and convenient resource for the surrounding Native American population. The lake not only provided a stable source of water in an arid environment, but also yielded a number of important aquatic food resources. Local prehistoric populations likely utilized the area occupying the current APE extensively over time as the ancient lake shoreline expanded and receded. In the post-contact period, the area was utilized for agriculture.

Given that the APE lies predominately within the right of way (ROW) of transportation, utility, and irrigation corridors subject to frequent and repeated disturbance associated with roadway construction and maintenance, the likelihood of an intact prehistoric archaeological site present within the APE is low. Historic archaeological sites associated with infrastructure development and agriculture are more likely to remain, though these too have been subject to previous disturbances.

While the area within and adjacent to the APE has been developed for roadways, agriculture, and other developments, these activities would most likely have only impacted surface or near surface archaeological sites. Older surfaces that may contain archaeological sites may still be preserved beneath ancient lakebed deposits. Given overall disturbance within the APE, and the relatively shallow depth of disturbance associated with Project implementation throughout the bulk of the project, the likelihood of the Project encountering archaeological resources is low overall.

In areas where Project prescribed excavations may expand below the ubiquitous disturbance associated with common roadway construction (i.e. prescribed crossings) the potential for the Project to encounter subsurface archaeological deposits can reasonably be expected to increase. However, because these locations are anticipated to be both few and proportionally small in scale, the overall likelihood of the Project encountering subsurface cultural deposits associated with transitory site types is still expected to be low.

While the above discussion indicates that the APE appears to have experienced extensive surface and near surface disturbances, consultation with the TMDCI did result in the identification of several areas of concern based on the Tribe's oral history. To determine whether there were any components of these resources present within the APE, a pedestrian survey and XPI investigation were completed. The pedestrian survey was completed in 2020 and did not identify any Native American resources within the APE. The 2022 executed XPI presence/absence archaeological investigation occurred within the portions of the APE which overlapped or were adjacent to the MHD and the four areas of cultural concern identified by the TMDCI, as requested by the TMDCI.

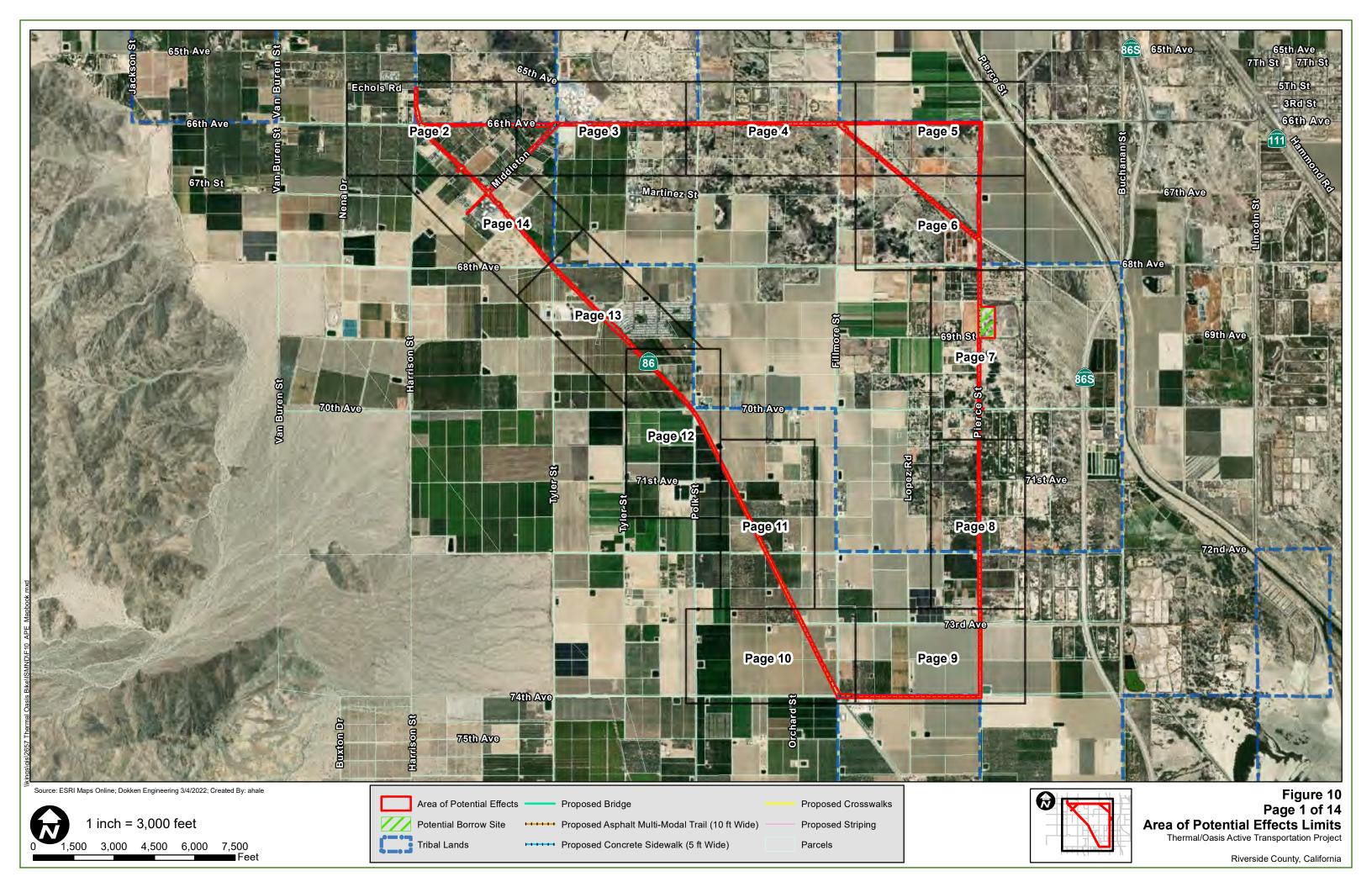
A total of 114 STPs were excavated as part of the XPI investigations. No Native American cultural resources or indications of buried resources were identified in any of the 114 STPs. Historic-era artifacts were encountered in two STPs, which consisted of three amber glass fragments from a single artifact, a clear bottle lip/neck fragment with continuous threads, and a bottle base with a maker's mark that was in use from 1925-1988. These artifacts are considered isolates and do not constitute an archaeological site.

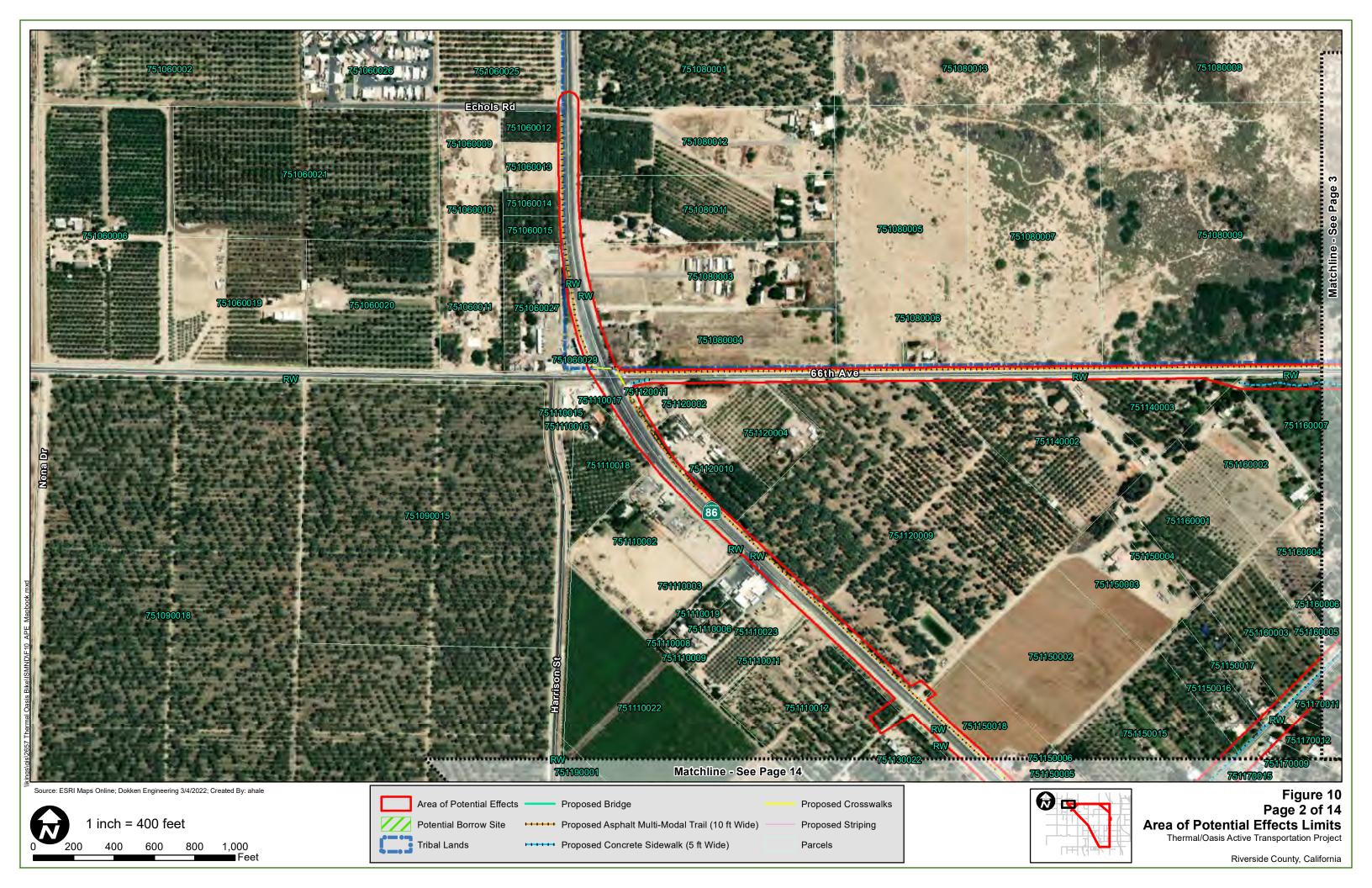
The XPI testing also revealed that many areas contained subsurface occurrences of concrete and asphalt debris, and in some circumstances old sections of the roadway were also encountered. These occurrences, combined with visual observation of buried utilities and other near surface disturbances related to agricultural and housing development and roadway grading/fill, confirm that the vertical APE is heavily disturbed. Based on the evidence of extensive subsurface ground disturbance and the negative results of the XPI investigations, the sensitive areas delineated by the TMDCI in the APE have no potential for the presence of *in-situ* archaeological sites.

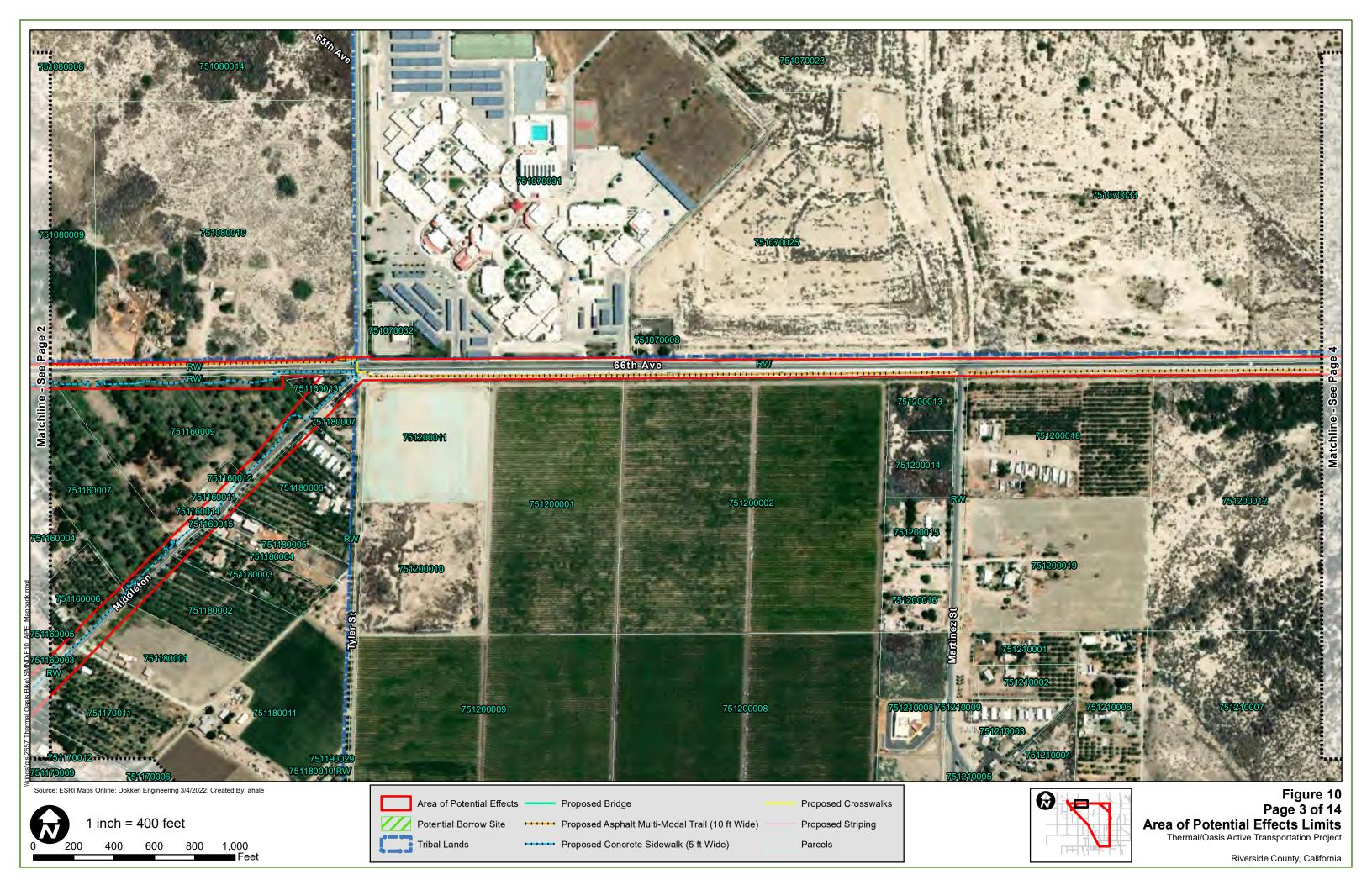
While there were no archaeological sites or components of the MHD, Awilsīhiwiniva (the Willow Tree), Puichekiva (Road Runner's House), Palhíliwit (Wide Water), or the Bradshaw Trail identified within the APE, and while the overall APE has a low potential to contain archaeological sites based on the extensive past ground disturbances, with any Project involving ground disturbance, there is a chance of discovering archaeological resources. Implementation of Avoidance and Minimization Measures **CR-1** through **CR-3** would reduce any impacts to archaeological resources.


Thermal/Oasis Active Transportation Project Draft IS/MND

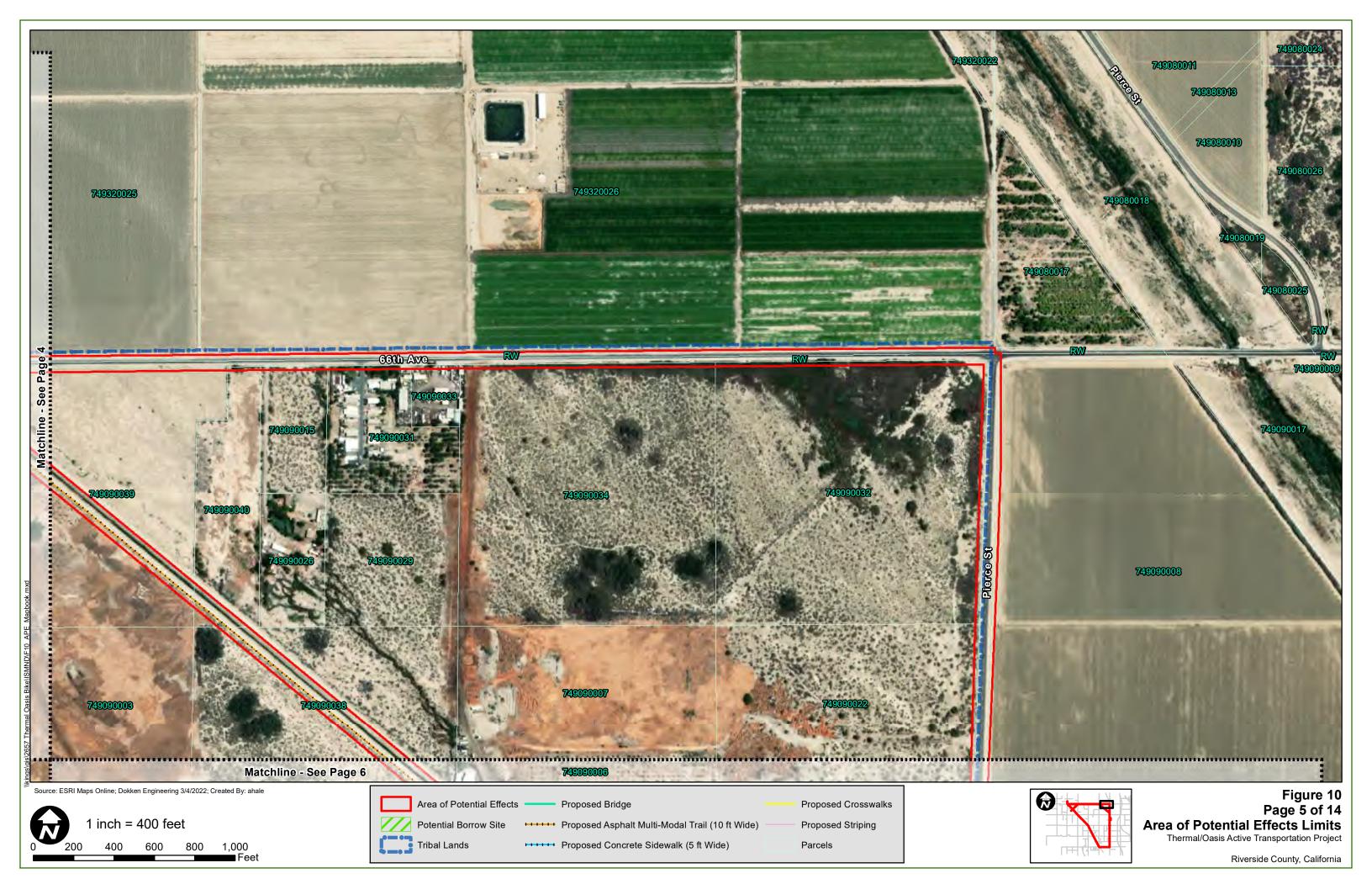
[THIS PAGE IS INTENTIONALLY LEFT BLANK]




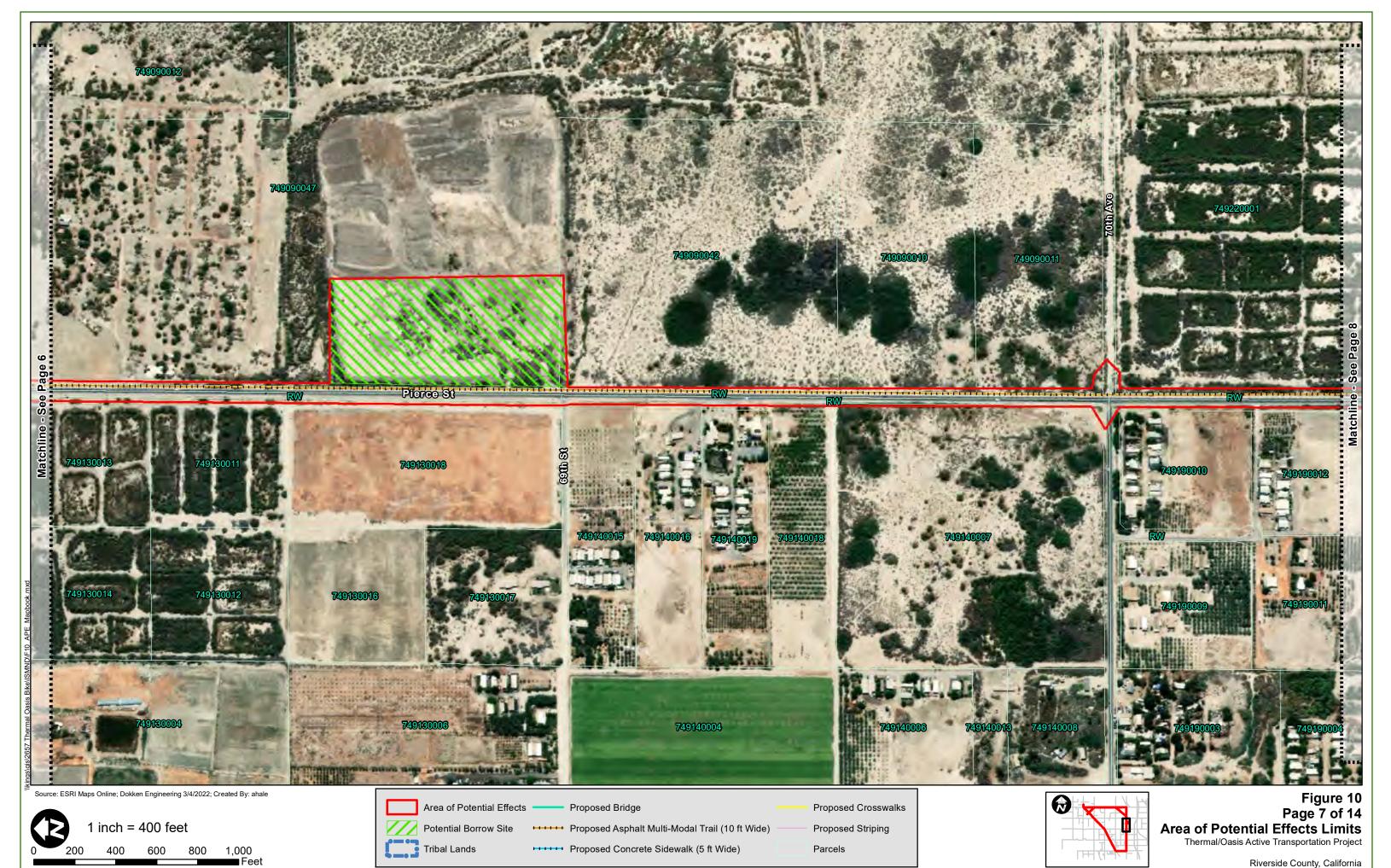





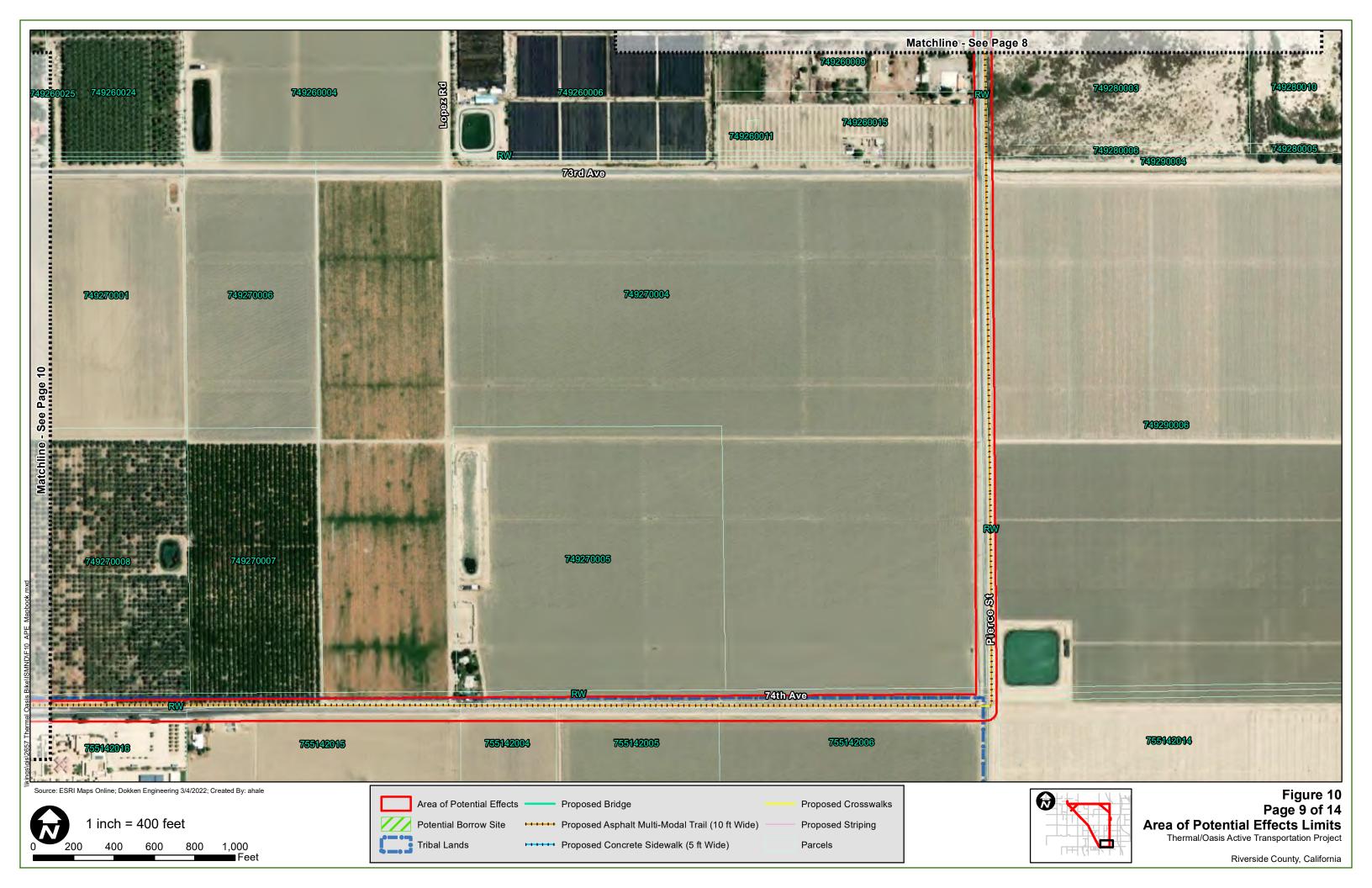


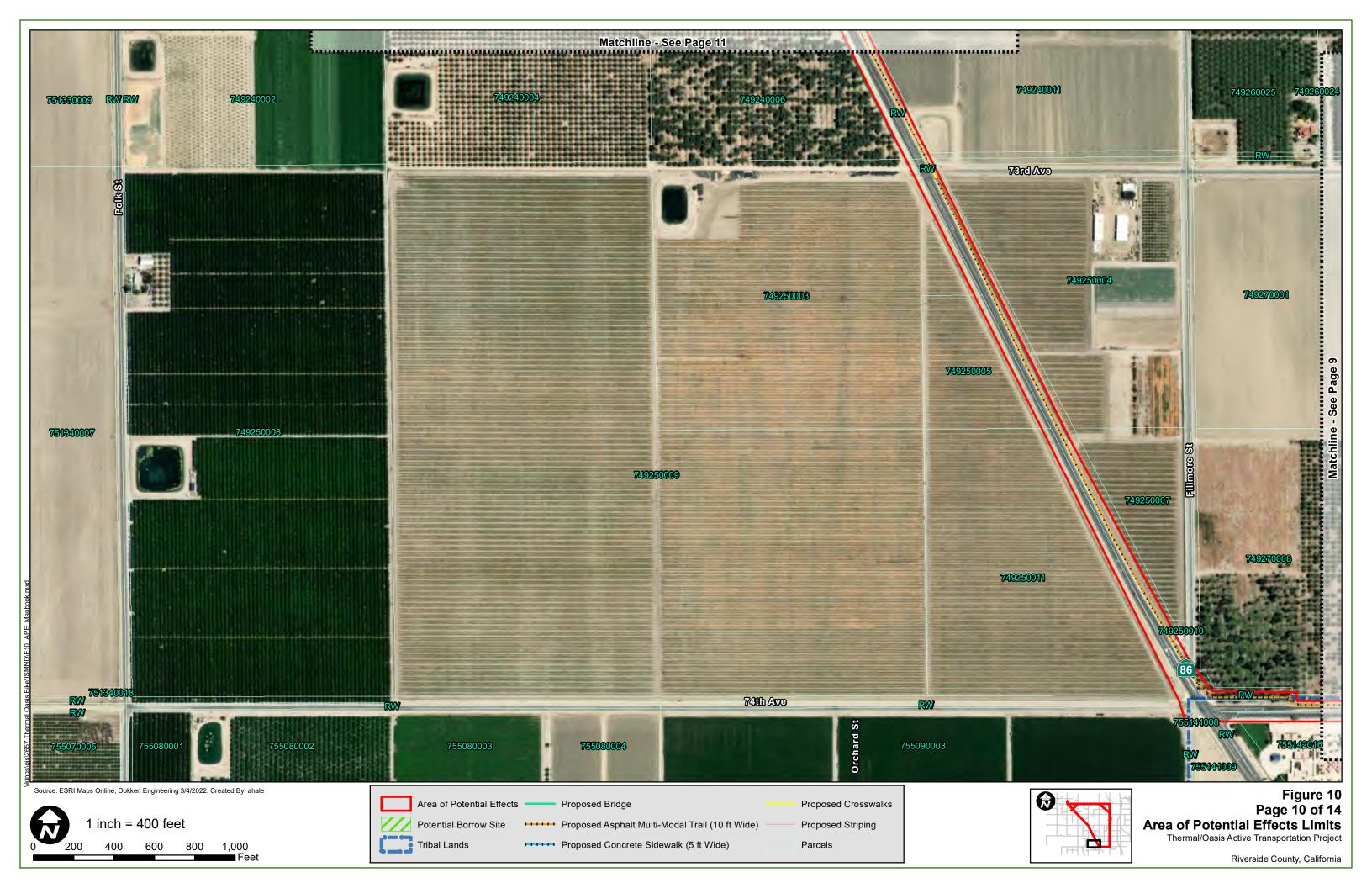


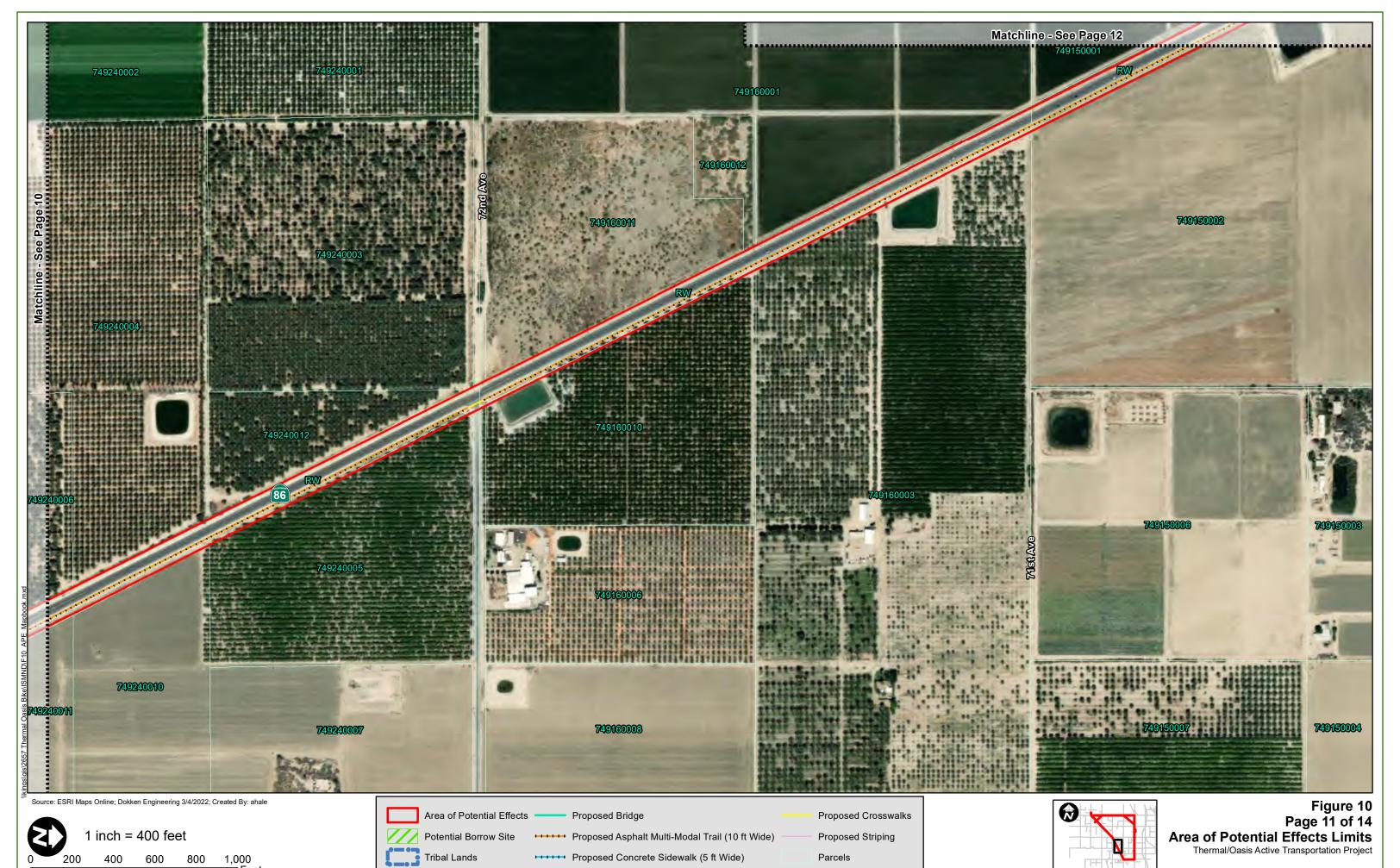


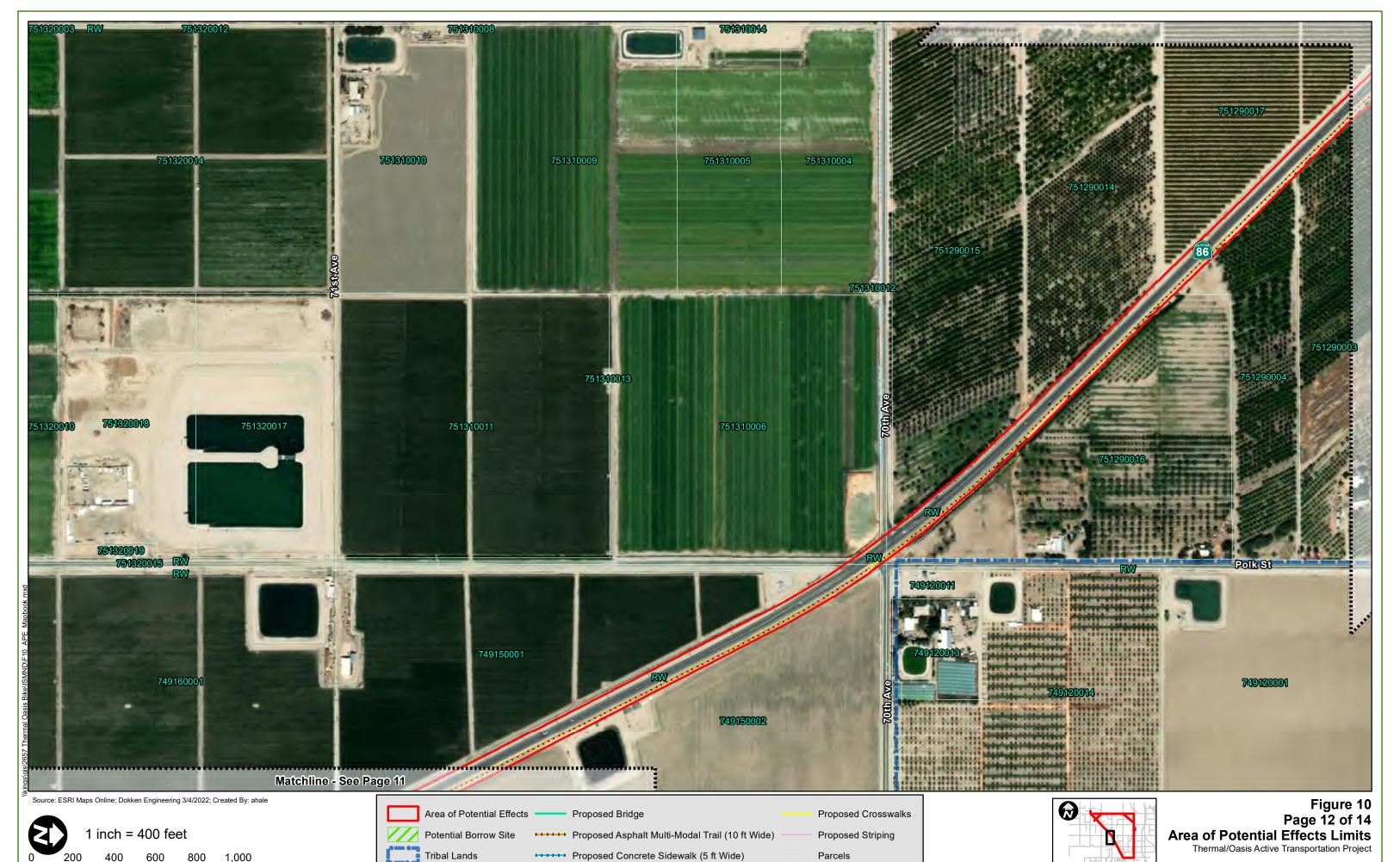


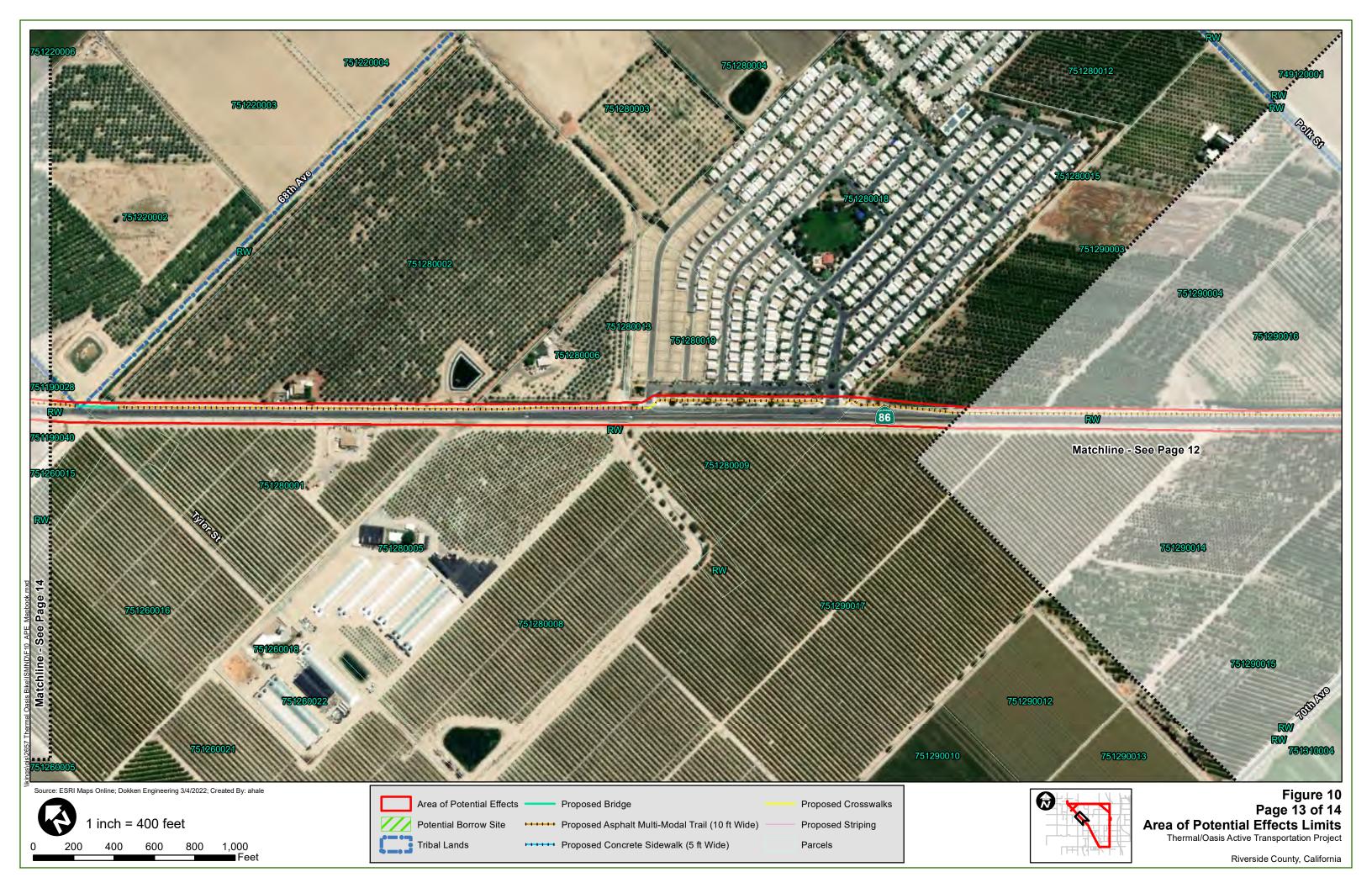


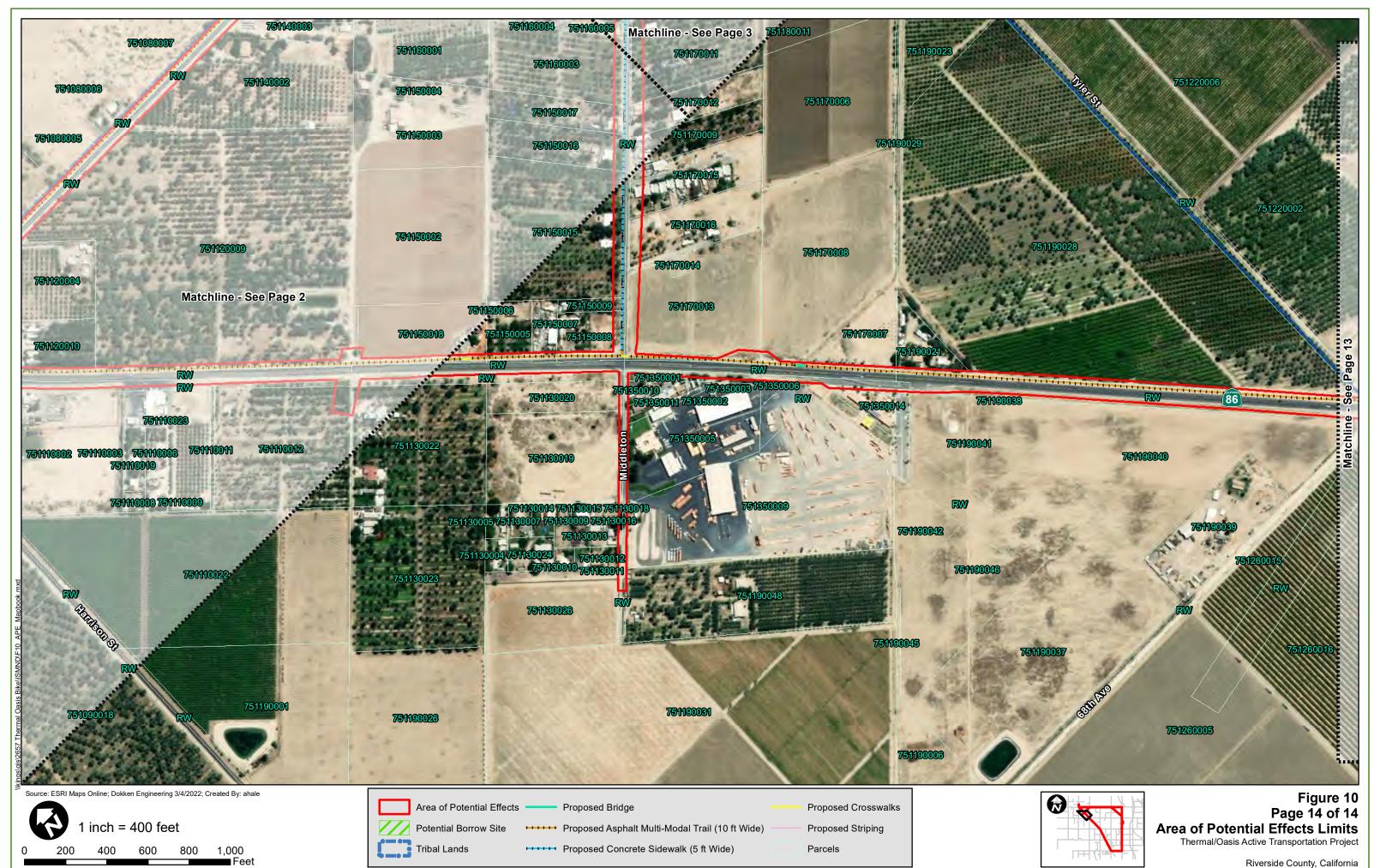












c) Less Than Significant Impact. As stated above, given overall disturbance within the APE, and the relatively shallow depth of disturbance associated with Project implementation throughout the bulk of the project, and the negative results of the pedestrian survey and the XPI investigation, the likelihood of the Project encountering intact buried deposits is low overall. However, as with any Project requiring ground disturbance, there is always the possibility that unmarked burials may be unearthed during construction. Measures CR-1 and CR-3 would further avoid effects on human remains.

#### **Avoidance, Minimization, and/or Mitigation Measures**

The following Avoidance and Minimization Measures **CR-1** through **CR-3** would be implemented to reduce the potential for impacts related to undiscovered archaeological resources and human remains.

#### **Avoidance and Minimization Measures**

- CR-1: Prior to commencement of construction activities, there will be a pre-construction meeting in which the construction staff, County designated archaeologist/consultant, and Resident Engineer (RE) will meet to conduct preconstruction archaeological resource sensitivity and awareness training. This meeting will ensure that all parties are aware of the sensitivity of the area, can identify potential archaeological resources encountered during construction, and understand the regulatory requirements and protocols relating to the inadvertent discovery of archaeological resources and/or human remains during ground disturbing activities. This training will be provided to all construction crew working on the Project, throughout the duration of the Project.
- CR-2: If an archaeological resource(s) is discovered within the project footprint, ground disturbing activities shall be suspended within 60 feet around the resource(s). An archaeologist, who meets the Secretary of Interior Standards for an archaeologist, shall assess the discovery, and if the discovery involves Native American cultural resources, the Torres-Martinez Desert Cahuilla Indians will be notified to assess the discovery. The archaeologist, a representative of the Torres-Martinez Desert Cahuilla Indians, the County of Riverside Transportation Department, and property owner, if applicable, shall confer regarding the identification, significance, and treatment of the resource. If the resource is determined to be a significant archaeological resource or a Tribal Cultural Resource, work shall not resume in the area until the appropriate avoidance, preservation, or mitigation effort has been completed. If the resource is determined to not be a significant archaeological resource or a Tribal Cultural Resource, then work can resume upon confirmation and approval of the archaeologist, or the Torres-Martinez Desert Cahuilla Indians, should the discovery involve Native American cultural resources.
- **CR-3:** Section 5097.94 of the Public Resources Code and Section 7050.5 of the California Health and Safety Code protect Native American burials, skeletal remains and grave goods, regardless of age and provide method and means for the appropriate handling of such remains. If human remains are encountered, work should halt in that vicinity and the county coroner should be notified immediately. At the same time, an archaeologist should be contacted to evaluate the situation. If the human remains are of Native American origin, the coroner must notify the Native American Heritage Commission (NAHC) within 24 hours of such identification. Further provisions of PRC 5097.98 are to be followed as applicable.

VI. TRIBAL CULTURAL RESOURCES:  Would the project cause a substantial adverse change in the significance of a tribal cultural resource, defined in Public Resources Code section 21074 as either a site, feature, place, cultural landscape that is geographically defined in terms of the size and scope of the landscape, sacred place, or object with cultural value to a California Native American tribe, and that is:	Potentially Significant Impact	Less Than Significant with Mitigation Incorporated	Less Than Significant Impact	No Impact
a) Listed or eligible for listing in the California Register of Historical Resources, or in a local register of historical resources as defined in Public Resources Code section 5020.1(k), or				
b) A resource determined by the lead agency, in its discretion and supported by substantial evidence, to be significant pursuant to criteria set forth in subdivision (c) of Public Resources Code Section 5024.1. In applying the criteria set forth in subdivision (c) of Public Resource Code Section 5024.1, the lead agency shall consider the significance of the resource to a California Native American tribe.				

**Source(s):** Historic Property Survey Report/Archaeological Survey Report/Extended Phase I Report/Historic Resources Evaluation Report/Finding of Effect, Thermal/Oasis Active Transportation Project (November 2022) and AB52 Native American Consultation Log (December 2022).

### **Regulatory Setting**

Effective July 1, 2015, CEQA was revised to include early consultation with California Native American tribes and consideration of tribal cultural resources (TCRs). These changes were enacted through Assembly Bill 52 (AB 52). By including TCRs early in the CEQA process, AB 52 intends to ensure that local and Tribal governments, public agencies, and project proponents would have information available, early in the project planning process, to identify and address potential adverse impacts to TCRs. CEQA now establishes that a "project with an effect that may cause a substantial adverse change in the significance of a TCR is a project that may have a significant effect on the environment" (PRC § 21084.2).

To help determine whether a project may have such an adverse effect, the PRC requires a lead agency to consult with any California Native American tribe that requests consultation and is traditionally and culturally affiliated with the geographic area of a proposed project. That consultation must take place prior to the determination of whether a negative declaration, mitigated negative declaration, or environmental impact report is required for a project (PRC § 21080.3.1). Consultation must consist of the lead agency providing formal notification, in writing, to the tribes that have requested notification or proposed projects within their traditionally and culturally affiliated area. AB 52 stipulates that the NAHC shall assist the lead agency in identifying the California Native American tribes that are traditionally and culturally affiliated within the project

area. If the tribe wishes to engage in consultation on the project, the tribe must respond to the lead agency within 30 days of receipt of the formal notification. Once the lead agency receives the tribe's request to consult, the lead agency must then begin the consultation process within 30 days. If a lead agency determines that a project may cause a substantial adverse change to TCRs, the lead agency must consider measures to mitigate that impact. Consultation concludes when either: 1) the parties agree to measures to mitigate or avoid a significant effect, if a significant effect exists, on a TCR, or 2) a party, acting in good faith and after reasonable effort, concludes that mutual agreement cannot be reached (PRC § 21080.3.2). Under existing law, environmental documents must not include information about the locations of an archaeological site or sacred lands or any other information that is exempt from public disclosure pursuant to the Public Records act. TCRs are also exempt from disclosure. The term "tribal cultural resource" refers to sites, features, places, cultural landscapes, sacred places, and objects with cultural value to a California Native American tribe that are either of the following:

- Included or determined to be eligible for inclusion in the California Register of Historical Resources
- Included in a local register of historical resources as defined in subdivision (k) of California PRC Section 5020.1
- A resource determined by a California lead agency, in its discretion and supported by substantial evidence, to be significant pursuant to criteria set forth in subdivision (c) of the PRC Section 5024.1.

#### **Affected Environment**

The APE was established as the area of direct and indirect effects and includes all Project prescribed construction areas and utility relocations. The APE consists of approximately 212 acres. The vertical extent of the APE is anticipated to be 2 feet or less throughout most of the Project but may extend to a maximum of 10 feet below surface in discrete locations to facilitate crossing (**Figure 10. APE Limits**).

Consultation with Native American groups occurred during the Section 106 process required under NEPA through Caltrans and during the AB 52 process required under CEQA through the County. This section discussion is focused on the consultation efforts conducted under AB 52.

TCR identification efforts were conducted to determine whether a TCR, as defined by PRC § 21074, would be impacted by the Project. These efforts included background research, a search of archaeological site records and cultural survey reports on file at the EIC, literature and map review, a review of the Sacred Lands File by the NAHC, efforts to coordinate with Native American Tribal Governments, and a pedestrian field survey.

On July 6, 2020, initial consultation letters were sent to the Native American individuals on the AB 52 list provided by the County. Letters were sent to the following tribal representatives:

- Augustine Band of Cahuilla Mission Indians; Chairperson, Amanda Vance (July 6, 2020)
- Cabazon Band of Mission Indians; Chairperson, Doug Welmas (July 6, 2020)
- Soboba Band of Luiseño Indians; Chairperson, Scott Cozart & Tribal Historic Preservation Officer, Joseph Ontiveros (July 6, 2020)
- Torres-Martinez Desert Cahuilla Indians; Cultural Resource Coordinator, Michael Mirelez & Chair of Cultural Committee, Gary Resvaloso (July 6, 2020)

• Twenty-Nine Palms Band of Mission Indians; Chairperson, Darrell Mike & Tribal Historic Preservation Officer, Anthony Madrigal (July 6, 2020)

The letters provided a summary of the Project and requested information regarding comments or concerns the Native American community might have about the Project and whether any traditional cultural properties, TCRs, or other resources of significance would be affected by implementation of the Project. The letters also stated that if the tribes would like to consult under AB 52, they would have to respond within 30 days, pursuant to PRC 21080.3.1(d). Below is a list of the current status of all the tribal representatives contacted:

<u>Augustine Band of Cahuilla Mission Indians; Chairperson, Amanda Vance.</u> No response to the initial letter was received. A follow up email was sent on August 20, 2020 and on September 25, 2020. A final letter was mailed via certified mail on August 17, 2021, informing the tribe that consultation was going to be closed out if no response from the tribe was received within 30 days. No response has been received to date and consultation is considered complete.

Cabazon Band of Mission Indians; Chairperson, Doug Welmas. A response was received on July 14, 2020 from Recording Admin/Office Manager, Nancy Markwardt, stating that there was no presence of Native American resources that may be impacted by the proposed Project. No further consultation will occur.

Soboba Band of Luiseño Indians; Chairperson, Scott Cozart & Tribal Historic Preservation Officer, Joseph Ontiveros. No response to the initial letter was received. A follow up email was sent on August 20, 2020. A response was received from Tribal Historic Preservation Officer, Joseph Ontiveros, saying that the Soboba Band of Luiseño Indians will defer to the Torres-Martinez Desert Cahuilla Indians, as the Project falls within their reservation and traditional use area. No further consultation will occur.

<u>Torres-Martinez Desert Cahuilla Indians; Cultural Resource Coordinator, Michael Mirelez.</u> No response to the initial letter was received. A follow up email was sent on August 20, 2020 and on September 25, 2020. No response was received from Michael Mirelez, as he was no longer the point of contact for the Torres-Martinez Desert Cahuilla Indians. For response received from the Torres-Martinez Desert Cahullia Indians, please see response from Mr. Gary Resvaloso below.

Torres-Martinez Desert Cahuilla Indians; Chair for the Cultural Committee, Gary Resvaloso. After learning that Mr. Mirelez was no longer the point of contact for the Torres-Martinez Desert Cahuilla Indians, a follow-up email with notification letter attached was sent to the Cultural Committee main email address on March 10, 2021. A response was received the same day from Mary Belardo stating that the email was forwarded to Chair Gary Resvaloso. An email with the initial notification letter attached was then forwarded to Chair Gary Resvaloso. In September 2021, the tribe's Cultural Committee requested a meeting with the County to discuss the Project. During the months of September through November 2021, continued coordination resulted in the tribe requesting an investigation via shovel test pits occur to determine if cultural resources would be impacted during construction of the Project. The tribe approved the investigation plan in February 2022 and the Extended Phase I study occurred between March 21 through March 24, 2022. Due to the negative results for Native American cultural resources in the Extended Phase I study, a final letter was mailed via certified mail on June 30, 2022. The letter informed the tribe that the measures TRBL-1 and TRBL-2 would be incorporated into the Project to ensure that there are no significant impacts to unidentified subsurface indigenous resources within the Tribal Cultural Resource areas. Further, consultation was going to be closed out if no response from the tribe

was received within 30 days. No response has been received to date and consultation under AB 52 was considered complete.

Additionally, electronic copies of the draft cultural reports, including the HPSR, ASR, XPI report, and Finding of Effect, were sent to the TMDCI via email on October 12, 2022. The TMDCI requested a presentation of the reports which was held on November 4, 2022. The presentation included an overview of the Project, a history of consultation, the results of the ground surface survey throughout the entire APE, and the results of the XPI subsurface excavations. The presentation stressed that no indigenous resources were discovered during the surface survey or subsurface survey. Furthermore, it was stated that the narrow and shallow APE seems to consist of modern surfaces and that its highly likely that any older/paleo surface had been removed due to the previous roadway and utility corridor disturbances. Older/paleo surfaces may still remain but such surfaces are likely well below the 2 foot deep APE. The presentation concluded that as the shallow APE does not appear to contain older/paleo surfaces and as no indigenous resources were identified in the XPI probes or during the surface survey of the APE, that the Project would not impact any indigenous resources within the areas defined by the Committee as sensitive.

The Cultural Committee had no comments on the cultural reports, surface survey, XPI efforts, XPI results, or the conclusion that as the shallow/narrow APE appears to contain modern surfaces, the Project is not anticipated to impact indigenous resources.

Twenty-Nine Palms Band of Mission Indians; Chairperson, Darrell Mike & Tribal Historic Preservation Officer, Anthony Madrigal. No response to the initial letter was received. A follow up email was sent on August 20, 2020 and on September 25, 2020. A final letter was mailed via certified mail on August 17, 2021, informing the tribe that consultation was going to be closed out if no response from the tribe was received within 30 days. No response has been received to date and consultation is considered complete.

#### **Environmental Consequences**

- a & b) Less Than Significant with Mitigation Incorporated. During the Project's Native American consultation, the TMDCI Cultural Committee expressed concern regarding the Project's potential to impact Native American resources. The TMDCI identified four areas within and adjacent to the APE which the TMDCI consider sensitive for the presence of cultural resources, in addition to the Martinez Historical District (MHD):
  - Martinez Historic District/MHD
  - Awilsīhiwiniva (the Willow Tree)
  - Puichekiva (Road Runner's House)
  - Palhíliwit (Wide Water)
  - Bradshaw Trail

The TMDCl's oral tradition conveyed that the settlement pattern within the Coachella Valley consisted of individual extended families living together within their own cluster of houses. This family unit generally consisted of a patriarch and his married son or group of brothers. Ceremonial occasions brought together a number of associated lineages. In this sense, the people of the valley floor were ikwanit, or 'bound together', meaning that if one village experienced an event, such as a death, the "net", or ceremonial leader of the village would travel to the other nearby villages to relay this news and the villages would come together and be bound in grief. Based on the TMDCl's oral tradition, the Awilsīhiwiniva

(the Willow Tree), Puichekiva (Road Runner's House), Palhíliwit (Wide Water), and the Bradshaw Trail are being considered eligible for both the NRHP and the CRHR, for the purposes of this Project only, under Criteria A/1 (association with events that have made significant contribution to the broad patterns of our history) and Criterion D/4 (potential to yield important archaeological data). As these resources are being considered eligible for the NRHP and the CRHR, they are considered historical resources, for the purposes of this Project only, and are therefore also considered Tribal Cultural Resources.

The MHD is comprised of both prehistoric and historic contributing elements and was listed on the NRHP in1973 under Criterion C, as the historic buildings represent a specific type and period of construction in the early 1900s, and under Criterion D, for the MHD's potential to yield important archaeological data. As the MHD is listed on the NRHP, it is also considered eligible for the CRHR under Criterion 3 (embodies the distinctive characteristics of a type, period, region or method of construction) and 4(potential to yield important archaeological data). As such, it is considered a historical resource for the purposes of CEQA and is therefore considered a Tribal Cultural Resource.

To determine whether the Project would impact any of these five Tribal Cultural Resources, a pedestrian surface survey and an extended Phase I (XPI) presence/absence archaeological investigation was completed. The pedestrian survey occurred in 2020 and did not find any Native American cultural resources within the APE. The XPI was completed in 2022 and at the request of the TMDCI, the XPI efforts occurred within the portions of the APE which overlapped or were adjacent to the MHD and the four areas of cultural concern identified by the TMDCI.

A total of 114 shovel test probes (STPs) were excavated as part of the XPI investigations. No Native American cultural resources or indications of buried resources were identified in any of the 114 STPs. Historic-era artifacts were encountered in two STPs, which consisted of three amber glass fragments from a single artifact, a clear bottle lip/neck fragment with continuous threads, and a bottle base with a maker's mark that was in use from 1925-1988. These artifacts are considered isolates and do not constitute an archaeological site. No components of the MHD, Awilsīhiwiniva (the Willow Tree), Puichekiva (Road Runner's House), Palhíliwit (Wide Water), or the Bradshaw Trail were identified within the APE.

Due to the XPI and pedestrian survey efforts, no component of any of the 5 Tribal Cultural Resources were identified within the APE; therefore, the Project is not anticipated to cause adverse impact to these 5 Tribal Cultural Resources.

Further, based on the geological review of the area, the pedestrian survey, and the XPI results, confirmed that the APE has been subject to extensive ground disturbance associated with infrastructure construction and maintenance, along with adjacent residential, commercial, and agricultural developments. These extensive disturbances, combined with the Project's shallow vertical APE, result in a very low potential to encounter subsurface archaeological resources which could be considered Tribal Cultural Resources. However, with any Project involving ground disturbance, there is a chance of discovering subsurface Native American resources which could be considered significant to a California Native American tribe or other resources in the California Register that meet the Public Resource Code Section 5024.1 subdivision (c) criteria. The proposed Project will incorporate measures CUL-1 through CUL-3 and TRBL-1 and TRBL-2 to ensure that there are no significant impacts to unidentified subsurface indigenous resources within the

Tribal Cultural Resource areas identified by the TMDCI Cultural Committee. Refer to **Appendix E** for a summary of consultation efforts with the Native American community under AB 52. Implementation of measures would reduce this impact to a less than significant with mitigation incorporated.

# Avoidance, Minimization, and/or Mitigation Measures

The proposed Project will incorporate Avoidance and Minimization Measures **CR-1** through **CR-3** listed below and in Section V for Cultural Resources and the following Mitigation Measures **TRBL-1** and **TRBL-2** to ensure that there are no significant impacts to unidentified subsurface indigenous resources within the Tribal Cultural Resource areas identified by the Committee:

### **Avoidance and Minimization Measures**

- CR-1: Prior to commencement of construction activities, there will be a pre-construction meeting in which the construction staff, County designated archaeologist/consultant, and Resident Engineer (RE) will meet to conduct preconstruction archaeological resource sensitivity and awareness training. This meeting will ensure that all parties are aware of the sensitivity of the area, can identify potential archaeological resources encountered during construction, and understand the regulatory requirements and protocols relating to the inadvertent discovery of archaeological resources and/or human remains during ground disturbing activities. This training will be provided to all construction crew working on the Project, throughout the duration of the Project.
- CR-2: If an archaeological resource(s) is discovered within the project footprint, ground disturbing activities shall be suspended within 60 feet around the resource(s). An archaeologist, who meets the Secretary of Interior Standards for an archaeologist, shall assess the discovery, and if the discovery involves Native American cultural resources, the Torres-Martinez Desert Cahuilla Indians will be notified to assess the discovery. The archaeologist, a representative of the Torres-Martinez Desert Cahuilla Indians, the County of Riverside Transportation Department, and property owner, if applicable, shall confer regarding the identification, significance, and treatment of the resource. If the resource is determined to be a significant archaeological resource or a Tribal Cultural Resource, work shall not resume in the area until the appropriate avoidance, preservation, or mitigation effort has been completed. If the resource is determined to not be a significant archaeological resource or a Tribal Cultural Resource, then work can resume upon confirmation and approval of the archaeologist, or the Torres-Martinez Desert Cahuilla Indians, should the discovery involve Native American cultural resources.
- **CR-3:** Section 5097.94 of the Public Resources Code and Section 7050.5 of the California Health and Safety Code protect Native American burials, skeletal remains and grave goods, regardless of age and provide method and means for the appropriate handling of such remains. If human remains are encountered, work should halt in that vicinity and the county coroner should be notified immediately. At the same time, an archaeologist should be contacted to evaluate the situation. If the human remains are of Native American origin, the coroner must notify the Native American Heritage Commission (NAHC) within 24 hours of such identification. Further provisions of PRC 5097.98 are to be followed as applicable.

# **Mitigation Measures**

- TRBL-1: The Torres-Martinez Desert Cahuilla Indians will be notified by the County of Riverside Transportation Department of the anticipated construction schedule so that the Torres-Martinez Desert Cahuilla Indians have the opportunity to schedule and provide a Tribal monitor to observe grading activities within the areas identified by the Torres-Martinez Desert Cahuilla Indians Cultural Committee as sensitive for subsurface indigenous resources. These areas consist of the following:
  - Harrison Street, between the northern limit of the Project and 66th Avenue
  - Harrison Street, between Polk Street and 70th Avenue
  - Harrison Street, near its intersection with Middleton Street
  - Harrison Street, at its intersection with 68<sup>th</sup> Avenue
  - 66<sup>th</sup> Avenue, between Harrison Street and Filmore Street
  - Middleton Street, between Harrison Street and Tyler Street
- TRBL-2: In the event that Native American cultural resources are inadvertently discovered during the course of grading for this Project within land owned by the Torres-Martinez Desert Cahuilla Indians, the County of Riverside Transportation Department shall relinquish ownership of all cultural resources to the Torres-Martinez Desert Cahuilla Indians, including sacred items, burial goods, and all archaeological artifacts and non-human remains. If cultural resources are discovered outside of land owned by the Torres-Martinez Desert Cahuilla Indians, the County of Riverside Transportation Department shall coordinate redeposition or relinquishment of the artifacts with the Torres-Martinez Desert Cahuilla Indians and the landowner.

VII. ENERGY: Would the project:	Potentially Significant Impact	Less Than Significant with Mitigation Incorporated	Less Than Significant Impact	No Impact
a) Result in potentially significant environmental impact due to wasteful, inefficient, or unnecessary consumption of energy resources, during project construction or operation?				
b) Conflict with or obstruct a state or local plan for renewable energy or energy efficiency?				

**Source(s):** Eastern Coachella Valley Area Plan (2020), Riverside County General Plan (2020) & Riverside County Climate Action Plan Update (2019).

# **Findings of Fact:**

#### Regulatory Background

#### Riverside County 2015 Climate Action Plan

Following the state's adopted AB 32 GHG reduction target, Riverside County has set a goal to reduce emissions back to 1990 levels by the year 2020. This target was calculated as a 15% decrease from 2008 levels, as recommended in the AB 32 Scoping Plan. The estimated community-wide emissions for the year 2020, based on population and housing growth projections associated with the assumptions used in the proposed General Plan Update, are 12,129,497 MT CO<sub>2</sub>e. In order to reach the reduction target, Riverside County must offset this growth in emissions and reduce community-wide emissions to 5,960,998 MT CO<sub>2</sub>e by the year 2020 (Riverside County CAP 2019).

#### **Environmental Consequences**

a) Less Than Significant Impact. Construction of the proposed Project will not result in a potential significant environmental impact due to wasteful, inefficient, or unnecessary consumption of energy resources. As discussed in Section IX for Greenhouse Gases, the on-site construction equipment for the proposed Project is anticipated to emit 529 metric tons of greenhouse gases (GHG) during construction, less than 0.01% of the annual GHG emissions during construction within Riverside County. Construction activities will include minor earthwork and would require minimal electricity consumption. It is not anticipated that the Project would result in potentially significant environmental impact due to wasteful, inefficient, or unnecessary consumption of energy resources, during Project construction.

During operation of the trail, the main source of energy consumption will be associated with lights on the trail crosswalk; however, the Project would incorporate the use of energy-efficient lighting, such as LED traffic signals, per Measure **CC-1**. LED bulbs last five to six years, compared to the one-year average lifespan of the incandescent bulbs previously used. The LED bulbs themselves also consume 10 percent of the electricity of traditional lights, which will also help reduce the project's energy consumption.

b) **No Impact.** Riverside County CAP has set a goal to reduce emissions back to 1990 levels by the year 2020. GHG emissions associated with the Project will occur over the short-term from construction activities. The on-site construction equipment for the proposed Project is anticipated to emit 529 metric tons of GHG during construction, less than 0.01% of the annual GHG emissions during construction within Riverside County (Section IX, GHG Emissions, Table 5). Additionally, the Project proposes to construct a new trail and sidewalk adjacent to the roadway to provide an alternative transportation option for people in the community. Operation of the multi-modal trail would not increase GHG emissions. Therefore, it will not conflict with any plan, including the Riverside County Climate Action Plan, for renewable energy or energy efficiency.

### Avoidance, Minimization, and/or Mitigation Measures

The Avoidance and Minimization Measure **CC-1** listed below and in Section IX for Greenhouse Gas Emissions will be implemented to reduce potential impacts to energy resources.

#### Avoidance and Minimization Measure

**CC-1:** The Project would incorporate the use of energy-efficient lighting, such as LED traffic signals. LED bulbs last five to six years, compared to the one-year average lifespan of the incandescent bulbs previously used. The LED bulbs themselves consume 10 percent of the electricity of traditional lights, which will also help reduce the Project's CO<sub>2</sub> emissions.

VIII. GEOLOGY, SOILS AND PALEONTOLOGICAL RESOURCES: Would the project:	Potentially Significant Impact	Less Than Significant with Mitigation Incorporated	Less Than Significant Impact	No Impact
a) Directly or indirectly potential substantial ac involving:	lverse effects,	including the risk o	of loss, injury,	or death
i) Rupture of a known earthquake fault, as delineated on the most recent Alquist-Priolo Earthquake Fault Zoning Map issued by the State Geologist for the area or based on other substantial evidence of a known fault? Refer to Division of Mines and Geology Special Publication 42?				
ii) Strong seismic ground shaking?				$\boxtimes$
iii) Seismic-related ground failure, including liquefaction?				$\boxtimes$
iv) Landslides?				$\boxtimes$
b) Result in substantial soil erosion or the loss of topsoil?			$\boxtimes$	
c) Be located on a geologic unit or soil that is unstable, or that would become unstable as a result of the project, and potentially result in on- or off-site landslide, lateral spreading, subsidence, liquefaction or collapse?				
d) Be located on expansive soil, as defined in Table 18-1-B of the Uniform Building Code (1994), creating substantial direct or indirect risks to life or property?				
e) Have soils incapable of adequately supporting the use of septic tanks or alternative waste water disposal systems where sewers are not available for the disposal of waste water?				
f) Directly or indirectly destroy a unique paleontological resource or site or unique geologic feature?				

**Source(s):** Eastern Coachella Valley Area Plan (2020), Riverside County General Plan (2020) & NRCS Soil Report (July 2020)

### **Findings of Fact:**

a (i-iv) **No Impact.** The Project would not expose people or structures to potential substantial adverse effects, involving rupture of a known fault, strong seismic ground shaking, seismic-related ground failure, or landslides. According to the Department of Conservation Seismic Hazard Zones Map, no fault zone crosses or occurs within the Project area. The nearest active fault zone is the San Andres Fault approximately 6 miles east. The Coachella Valley segment of the San Andreas Fault "extends from the San Gorgonio Pass

to the Salton Sea". This segment "has not produced large, surface rupturing earthquakes in historic times" (County of Riverside 2020). The potential for surface fault rupture adversely affecting the Project is considered low. Furthermore, design and construction in accordance with Caltrans' design criteria will ensure that substantial impacts due to seismic forces and displacements are avoided or minimized to the extent feasible. According to the Eastern Coachella Valley Area Plan, the Project location falls within the High, Moderate, and Low Liquefaction Zones. However, with adherence to Caltrans' design criteria and construction standards, there would be no impacts from ground shaking, liquefaction, landslides.

- b) Less Than Significant Impact. The NRCS identifies soils within the proposed Project vicinity as Coachella fine sand, 0 to 2 percent slopes, Coachella fine sand, wet, 0 to 2 percent slopes, Coachella fine sandy loam, 0 to 2 percent slopes, Gilman fine sandy loam, 0 to 2 percent slopes, Gilman fine sandy loam, moderately fine substratum, 0 to 2 percent slopes, Indio very fine sandy loam, wet and Salton silty clay loam (NRCS 2020). Erosion potential is generalized information based NRCS soil survey data. The erodibility factor for the east side of this soil is K=0.37, indicating that it is moderately susceptible to detachment and may produce moderate runoff and to the west, K=0.1, indicating that it is easily detached (NRCS 2020). Erosion due to surface runoff is not expected in paved and/or properly sloped areas with controlled surface drainage facilities. Grading and earthwork during construction may result in erosion and sedimentation. Erosion and loss of topsoil would be minimized through implementation of the SWPPP. This would incorporate erosion control methods as detailed in measure BIO-1 listed in Section IV for Biological Resources.
- c) Less Than Significant Impact. Topography of the Project area is relatively flat, with slopes ranging from 0 to 2 percent, so the Project would not result in on or off-site landslides. Soils within the Project area are predominantly well- drained sandy loam. Geology consists of a series of overlapping alluvial deposits, displaced by fault activity from several portions of the San Andreas fault, which runs northwest through the Coachella Valley. Much of the area was formerly the lakebed of Lake Cahuilla, a prehistoric freshwater lake fed by the Colorado River. The area around the ancient lakebed is composed of varying alluvial deposits caused by years of lake level fluctuation (USGS 2020). According to the Eastern Coachella Valley Area Plan, the Project area is defined as having a low to high potential for liquefaction susceptibility. However, with adherence to Caltrans' seismic design criteria and construction standards, impacts from on-or off-site landslide, lateral spreading, subsidence, liquefaction or collapse is not anticipated.
- d) **No Impact.** Expansive soils contain significant amounts of clay particles that have the ability to give up water (shrink) or take on water (swell). When these soils swell, the change in volume can exert significant pressures on loads that are placed on them, and can result in structural distress and/or damage. According to the NRCS Soil Report, soils with high shrink or swell potential do not occur near the Project site. Therefore, soils at the proposed Project site are anticipated to be non-expansive and no impacts are expected.
- e) **No Impact.** The Project does not include septic tanks or an alternative wastewater disposal system on the site.
- f) Less Than Significant. Paleontological record searches were conducted at the Division of Earth Sciences of the San Bernardino County Museum and the Natural History Museum

of Los Angeles County. These record search results can be provided at the request of Qualified Individuals, including contractors and environmental consultants, as the results are not available for general public release. While the majority of the Project area is mapped as being located within an area identified as potentially having high paleontological sensitivity based on the soils and geological conditions in the Riverside County General Plan, the record search results indicated that no fossils within similar sediments have been discovered within the Project area or within a 10-mile radius of the Project area. The nearest fossils discovered the Project area were approximately 10 feet below the ground surface within silty fine sand. Other fossils were discovered 6-10 feet below the ground surface within the Pleistocene sedimentary deposits. Due to the minor earthwork associated with construction of the Project, it is unlikely to encounter any resources except during work on any needed bridges to construct the abutments. Due to the low potential to discover paleontological resources, measure GEO--1 will be implemented to avoid and minimize any unanticipated discoveries during construction. Therefore, impacts related to paleontological resources are anticipated to be Less than Significant.

### Avoidance, Minimization, and/or Mitigation Measures

The Avoidance and Minimization Measures **GEO-1**, and **BIO-1** listed below and in Section VI for Biological Resources, will be implemented to reduce potential impacts to geology, soils, and paleontological resources.

#### **Avoidance and Minimization Measures**

- GEO-1: The pre-construction training shall include a summary of the potential to encounter paleontological resources and provide information on identifying paleontological resources. If paleontological resources are encountered during ground-disturbing activities and excavations on the Project site, ground-disturbing activities will be temporarily redirected from the vicinity of the find. A Paleontologist will evaluate the resource, and if it determined to require protection, the paleontologist shall develop a plan of mitigation which shall include salvage excavation and removal of the find, removal of sediment from around the specimen (in the laboratory), research to identify and categorize the find, curation in the find a local qualified repository, and preparation of a report summarizing the find.
- **BIO-1:** Contract specifications will include the following BMPs, where applicable, to reduce erosion during construction:
  - Implementation of the Project shall require approval of a site-specific Storm Water Pollution Prevention Plan (SWPPP) or Water Pollution Control Program (WPCP) that would implement effective measures to protect regional water quality, which may include a hazardous spill prevention plan and additional erosion prevention techniques;
  - Existing vegetation will be protected in place where feasible to provide an effective form of erosion and sediment control;
  - Soil exposure must be minimized through the use of temporary BMPs, groundcover, and stabilization measures;
  - The contractor must conduct periodic maintenance of erosion and sediment-control measures.

IX. GREENHOUSE GAS EMISSIONS: Would the project:	Potentially Significant Impact	Less Than Significant with Mitigation Incorporated	Less Than Significant Impact	No Impact
a) Generate greenhouse gas emissions, either directly or indirectly, that may have a significant impact on the environment?				
b) Conflict with an applicable plan, policy or regulation adopted for the purpose of reducing the emissions of greenhouse gases?				

**Source(s):** South Coast Air Quality Management District Air Quality Management Plan (2016), Riverside County Climate Action Plan (2019) & Eastern Coachella Valley Area Plan (2020)

# **Findings of Fact:**

#### Regulatory Background

While climate change has been a concern since at least 1988, as evidenced by the establishment of the United Nations and World Meteorological Organization's Intergovernmental Panel on Climate Change (IPCC), the efforts devoted to GHG emissions reduction and climate change research and policy have increased dramatically in recent years. These efforts are primarily concerned with the emissions of GHG related to human activity that include CO<sub>2</sub>, CH<sub>4</sub>, NO<sub>x</sub>, nitrous oxide, tetrafluoromethane, hexafluoroethane, sulfur hexafluoride, HFC-23 (fluoroform), HFC-134a (s, s, s, 2 –tetrafluoroethane), and HFC-152a (difluoroethane).

In 2002, with the passage of Assembly Bill 1493 (AB 1493), California launched an innovative and pro-active approach to dealing with GHG emissions and climate change at the state level. AB 1493 requires the CARB to develop and implement regulations to reduce automobile and light truck GHG emissions. These stricter emissions standards were designed to apply to automobiles and light trucks beginning with the 2009-model year; however, in order to enact the standards California needed a waiver from the EPA. The waiver was denied by the EPA in December 2007 and efforts to overturn the decision had been unsuccessful. See California v. Environmental Protection Agency, 9th Cir. Jul. 25, 2008, No. 08-70011. On January 26, 2009, it was announced that EPA would reconsider their decision regarding the denial of California's waiver. On May 18, 2009, President Obama announced the enactment of a 35.5 mpg fuel economy standard for automobiles and light duty trucks which took effect in 2012. On June 30, 2009, EPA granted California the waiver. California is expected to enforce its standards for 2009 to 2011 and then look to the federal government to implement equivalent standards for 2012 to 2016. The granting of the waiver will also allow California to implement even stronger standards in the future.

On June 1, 2005, Governor Arnold Schwarzenegger signed Executive Order S-3-05. The goal of this Executive Order is to reduce California's GHG emissions to: 1) 2000 levels by 2010, 2) 1990 levels by the 2020 and 3) 80 percent below the 1990 levels by the year 2050. In 2006, this goal was further reinforced with the passage of Assembly Bill 32 (AB 32), the Global Warming Solutions Act of 2006. AB 32 sets the same overall GHG emissions reduction goals while further mandating that CARB create a plan, which includes market mechanisms, and implement rules to achieve "real, quantifiable, cost-effective reductions of greenhouse gases." Executive Order S-

20-06 further directs state agencies to begin implementing AB 32, including the recommendations made by the state's Climate Action Team.

With Executive Order S-01-07, Governor Schwarzenegger set forth the low carbon fuel standard for California. Under this executive order, the carbon intensity of California's transportation fuels is to be reduced by at least 10 percent by 2020.

Climate change and GHG reduction is also a concern at the federal level; however, at this time, no legislation or regulations have been enacted specifically addressing GHG emissions reductions and climate change. California, in conjunction with several environmental organizations and several other states, sued to force the EPA to regulate GHG as a pollutant under the Clean Air Act (Massachusetts vs. [EPA] et al., 549 U.S. 497 (2007). The court ruled that GHG does fit within the Clean Air Act's definition of a pollutant, and that the EPA does have the authority to regulate GHG. Despite the Supreme Court ruling, there are no promulgated federal regulations to date limiting GHG emissions. <sup>1</sup>

On December 7, 2009, the EPA Administrator signed two distinct findings regarding greenhouse gases under section 202(a) of the Clean Air Act:

- Endangerment Finding: The Administrator finds that the current and projected concentrations of the six key well-mixed greenhouse gases--carbon dioxide (CO<sub>2</sub>), methane (CH<sub>4</sub>), nitrous oxide (N<sub>2</sub>O), hydrofluorocarbons (HFCs), perfluorocarbons (PFCs), and sulfur hexafluoride (SF6)--in the atmosphere threaten the public health and welfare of current and future generations.
- Cause or Contribute Finding: The Administrator finds that the combined emissions of these well-mixed greenhouse gases from new motor vehicles and new motor vehicle engines contribute to the greenhouse gas pollution which threatens public health and welfare.

These findings do not themselves impose any requirements on industry or other entities. However, this action is a prerequisite to finalizing the EPA's proposed greenhouse gas emission standards for light-duty vehicles, which were jointly proposed by EPA and the Department of Transportation's National Highway Safety Administration on September 15, 2009.<sup>2</sup>

According to Recommendations by the Association of Environmental Professionals on How to Analyze GHG Emissions and Global Climate Change in CEQA Documents (March 5, 2007), an individual project does not generate enough GHG emissions to significantly influence global climate change. Rather, global climate change is a cumulative impact. This means that a project may participate in a potential impact through its incremental contribution combined with the contributions of all other sources of GHG. In assessing cumulative impacts, it must be determined if a project's incremental effect is "cumulatively considerable." See CEQA Guidelines sections 15064(h)(1) and 15130. To make this determination the incremental impacts of the project must be compared with the effects of past, current, and probable future projects. To gather sufficient information on a global scale of all past, current, and future projects in order to make this determination is a difficult if not impossible task.

<sup>&</sup>lt;sup>1</sup> http://www.epa.gov/climatechange/endangerment.html

<sup>&</sup>lt;sup>2</sup> https://grist.org/article/epa-greenhouse-gases-threaten-public-health-and-the-environment/

As part of its supporting documentation for the Climate Change Scoping Plan, CARB recently released an updated version of the GHG inventory for California (2020). Figure 12 is a graph from that update that shows the total GHG emissions for California for 2018 by Economic Sector.

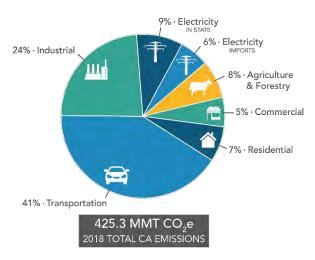


Figure 11. California Greenhouse Gas Inventory by Economic Sector Source: https://www.arb.ca.gov/cc/inventory/data/data.htm

On May 13, 2010, the USEPA issued a Final Rule that establishes a common sense approach to addressing greenhouse gas emissions from stationary sources under the Clean Air Act (CAA) permitting programs. The rule is in its second phase, which continues through June 2013. In this phase, new construction projects that exceed a CO<sub>2</sub>e threshold of 100,000 tons per year and modifications of existing facilities that increase CO<sub>2</sub>e emissions by at least 75,000 tons per year are subject to permitting requirements. Additionally, operating facilities that emit at least 100,000 tons per year are subject to Title V permitting requirements for GHGs (USEPA 2010a). New and existing industrial facilities that meet or exceed that threshold require a permit under the New Source Review Prevention of Significant Deterioration (PSD) and Title V Operating Permit programs.

#### Riverside County 2015 Climate Action Plan

Following the state's adopted AB 32 GHG reduction target, Riverside County has set a goal to reduce emissions back to 1990 levels by the year 2020. This target was calculated as a 15% decrease from 2008 levels, as recommended in the AB 32 Scoping Plan. The estimated community-wide emissions for the year 2020, based on population and housing growth projections associated with the assumptions used in the proposed General Plan Update, are 12,129,497 MT CO<sub>2</sub>e. In order to reach the reduction target, Riverside County must offset this growth in emissions and reduce community-wide emissions to 5,960,998 MT CO<sub>2</sub>e by the year 2020 (Riverside County CAP 2019).

# Affected Environment

GHG emissions for transportation projects can be divided into those produced during construction and those produced during operations. Construction GHG emissions include emissions produced as a result of material processing, emissions produced by onsite construction equipment, and emissions arising from traffic delays due to construction. These emissions will be produced at

different levels throughout the construction phase; their frequency and occurrence can be reduced through innovations in plans and specifications and by implementing better traffic management during the construction phase. With innovations such as longer-life pavement, improved traffic management plans, and changes in materials, the GHG emissions produced during construction can be mitigated to some degree by longer intervals between maintenance and rehabilitation events. Additionally, the Project will formalize existing walking paths and trails adjacent to roadways by constructing new sidewalks and a multi-modal trail. By providing an alternative to driving, operation of the multi-modal trail would not increase GHG emissions. As discussed in Section III, Air Quality, construction of the Project would be in compliance with applicable air quality rules.

# **Environmental Consequences**

a) Less Than Significant Impact. Construction in Riverside County contributes approximately 110,000 metric tons of GHG every year (SCAG 2012). The on-site construction equipment for the proposed Project is anticipated to emit 529 metric tons of GHG during construction, less than 0.01% of the annual GHG emissions during construction within Riverside County (Table 5).

Table 5. Construction CO<sub>2</sub> Emissions Compared to Threshold of Significance

Greenhouse Gas	Road Construction Emissions Model Estimates (metric tons/year)	U.S. EPA Threshold (metric tons/year)	
CO <sub>2</sub>	529 metric tons total for the project	75,000 <sup>3</sup>	

Source: Modeling using the *Roadway Construction Emissions Model* 8.1.0 (Sacramento Metropolitan Air Quality Management District 2017).

https://www.epa.gov/sites/production/files/2015-12/documents/ghgpermittingguidance.pdf

With innovations such as longer-life pavement, improved traffic management plans, and changes in materials, the GHG emissions produced during construction can be mitigated to some degree by longer intervals between maintenance and rehabilitation events. Per measure **CC-1**, construction activities will be in compliance with the SCAQMD. Additionally, the Project will formalize existing walking paths and trails adjacent to roadways by constructing new sidewalks and a multi-modal trail. Operation of the multi-modal trail would not increase GHG emissions.

b) **No Impact.** The proposed Project would not conflict with any plan, regulation, or policy adopted for the purpose of reducing the emissions of greenhouse gases. The proposed Project will construct a new multi-modal trail, making it more accessible for people to walk or bike instead of driving.

Riverside County CAP has set a goal to reduce emissions back to 1990 levels by the year 2020. GHG emissions associated with the Project will occur over the short-term from construction activities. The on-site construction equipment for the proposed Project is anticipated to emit 529 metric tons of GHG during construction, less than 0.01% of the

<sup>&</sup>lt;sup>3</sup> Per the U.S. EPA, modifications of existing facilities that increase CO<sub>2</sub>e emissions by at least 75,000 tons per year are subject to permitting requirements. Additionally, operating facilities that emit at least 100,000 tons per year are subject to Title V permitting requirements for GHGs (USEPA 2010a).

annual GHG emissions during construction within Riverside County (see Table 5 above). Additionally, the Project proposes to construct a new trail and sidewalk adjacent to the roadway to provide an alternative transportation option for people in the community. Operation of the multi-modal trail would not increase GHG emissions. Therefore, it will not conflict with an applicable plan, policy or regulation, including the Riverside County Climate Action Plan, adopted for the purpose of reducing the emissions of greenhouse gases.

#### **Avoidance and Minimization Measures**

Although the proposed Project will not exceed U.S. EPA thresholds, Riverside County is committed to reducing greenhouse gas emissions consistent with the Riverside County Climate Action Plan. As demonstrated above, the Project will be in compliance with goals set fourth in the Riverside County Climate Action Plan by creating an alternative transportation option for people to utilize in place of driving a vehicle. Regardless, the following Avoidance and Minimization Measure **CC-1** will be included in the Project to further reduce any potential GHG emissions and potential climate change impacts from the Project:

#### Avoidance and Minimization Measure

**CC-1:** The Project would incorporate the use of energy-efficient lighting, such as LED traffic signals. LED bulbs last five to six years, compared to the one-year average lifespan of the incandescent bulbs previously used. The LED bulbs themselves consume 10 percent of the electricity of traditional lights, which will also help reduce the Project's CO<sub>2</sub> emissions.

X. HAZARDS AND HAZARDOUS MATERIALS: Would the project:	Potentially Significant Impact	Less Than Significant with Mitigation Incorporated	Less Than Significant Impact	No Impact
a) Create a significant hazard to the public or the environment through the routine transport, use, or disposal of hazardous materials?				
b) Create a significant hazard to the public or the environment through reasonably foreseeable upset and accident conditions involving the release of hazardous materials into the environment?				
c) Emit hazardous emissions or handle hazardous or acutely hazardous materials, substances, or waste within one-quarter mile of an existing or proposed school?			$\boxtimes$	
d) Be located on a site which is included on a list of hazardous materials sites compiled pursuant to Government Code Section 65962.5 and, as a result, would it create a significant hazard to the public or the environment?				
e) For a project located within an airport land use plan or, where such a plan has not been adopted, within two miles of a public airport or public use airport, would the project result in a safety hazard or excessive noise for people residing or working in the project area?				
f) Impair implementation of or physically interfere with an adopted emergency response plan or emergency evacuation plan?			$\boxtimes$	
g) Expose people or structures, either directly or indirectly, to a significant risk of loss, injury or death involving wildland fires?				

**Source(s):** Hazardous Waste Initial Site Assessment, Thermal/Oasis Active Transportation Project (July 2021).

### **Findings of Fact:**

#### **Regulatory Setting**

Hazardous materials and wastes are regulated by many state and federal laws. These include not only specific statutes governing hazardous waste, but also a variety of laws regulating air and water quality, human health and land use.

Hazardous waste in California is regulated primarily under the authority of the federal Resource Conservation and Recovery Act of 1976, and the California Health and Safety Code. Other California laws that affect hazardous waste are specific to handling, storage, transportation, disposal, treatment, reduction, cleanup and emergency planning. These include the

Comprehensive Environmental Response, Compensation, and Liability Act of 1980, CWA, CAA, the Occupational Safety and Health Act of 1970, and the Toxic Substances Control Act of 1976.

Worker health and safety and public safety are key issues when dealing with hazardous materials that may affect human health and the environment. Proper disposal of hazardous material is vital if it is disturbed during project construction.

### **Affected Environment**

The proposed Project area was evaluated for the presence of Recognized Environmental Conditions (RECs) and/or Activity and Use Limitations (AULs), which are:

REC: "...the presence or the likely presence of any hazardous substances or petroleum hydrocarbons on the (Subject Property) that indicate an existing release, a past release, or a material threat of a release of any hazardous substances or petroleum hydrocarbons into structures or into the ground, groundwater, or surface water of the subject property."

AUL: "...an explicit recognition by a federal, tribal, state, or local agency that residual levels of hazardous substances or petroleum hydrocarbons may be present on the property, and that unrestricted use of the property may not be acceptable."

# **Environmental Consequences**

- a) **No Impact.** The proposed Project is the construction of a multi-use trail. No additional transport, use, or disposal of hazardous materials is anticipated as a result of the project.
- b) Less than Significant Impact. Based on the Hazardous Waste Initial Site Assessment (ISA) (July 2021) for the proposed Project and visual site surveys, the following, Table 6 describes evidence of the potential RECs on the properties assessed for this ISA (Subject Properties).

Upset and accident conditions involving the release of hazardous materials into the environment would not be significant based on background research of hazardous materials in the Project vicinity and implementation of avoidance and minimization measures **HAZ-1** through **HAZ-6**.

Table 6. REC Evidence

Location Description of

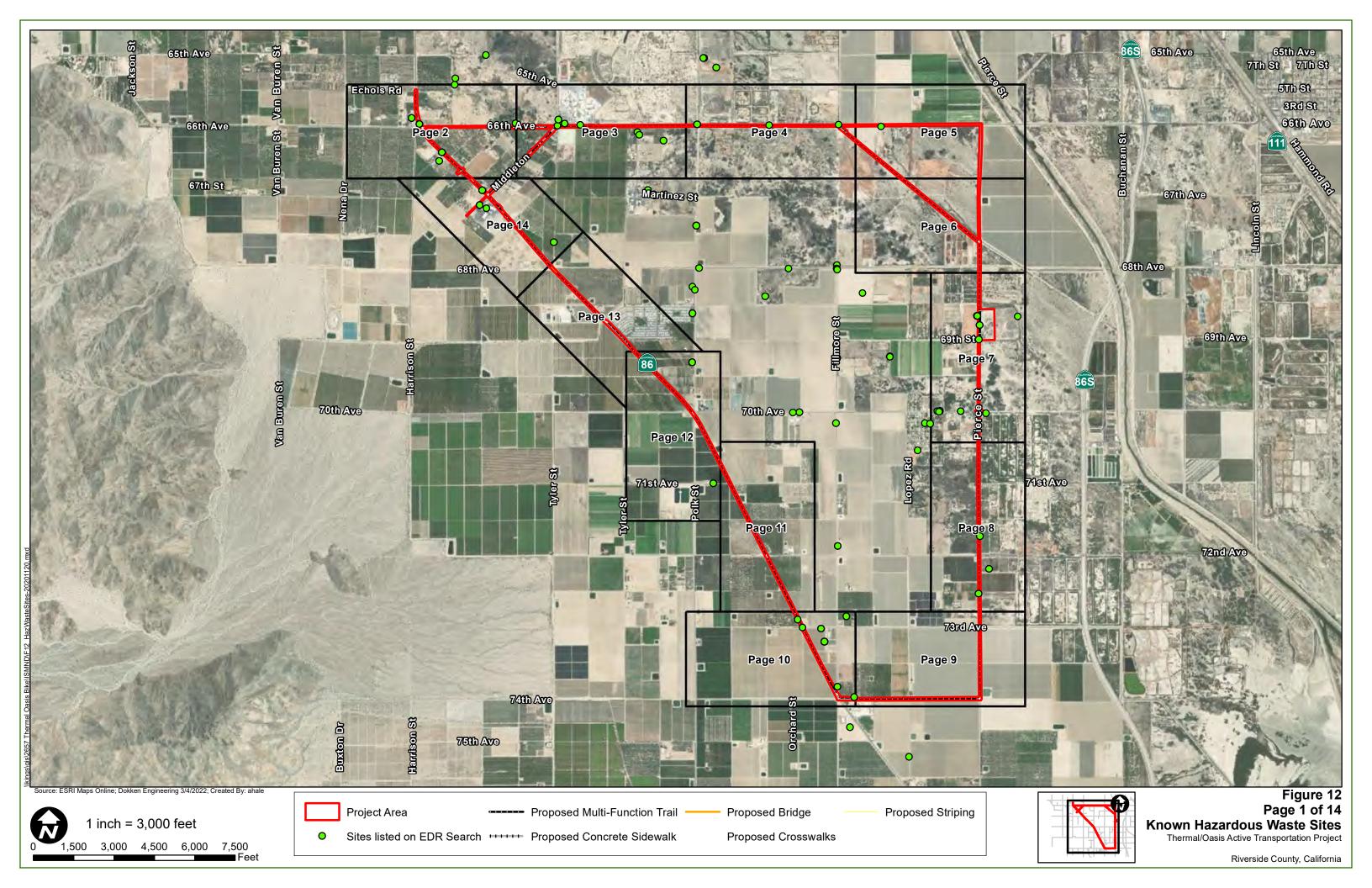
Location	Description of REC Evidence Found
Existing roadways within Project boundaries	Potential lead and heavy metals associated with pavement striping. Implementation of improvements may require the removal and disposal of yellow traffic stripe and pavement marking materials (paint, thermoplastic, permanent tape, and temporary tape). Yellow paints made prior to 1995 may exceed hazardous waste criteria under Title 22, California Code of Regulations, and require disposal in a Class I disposal site.

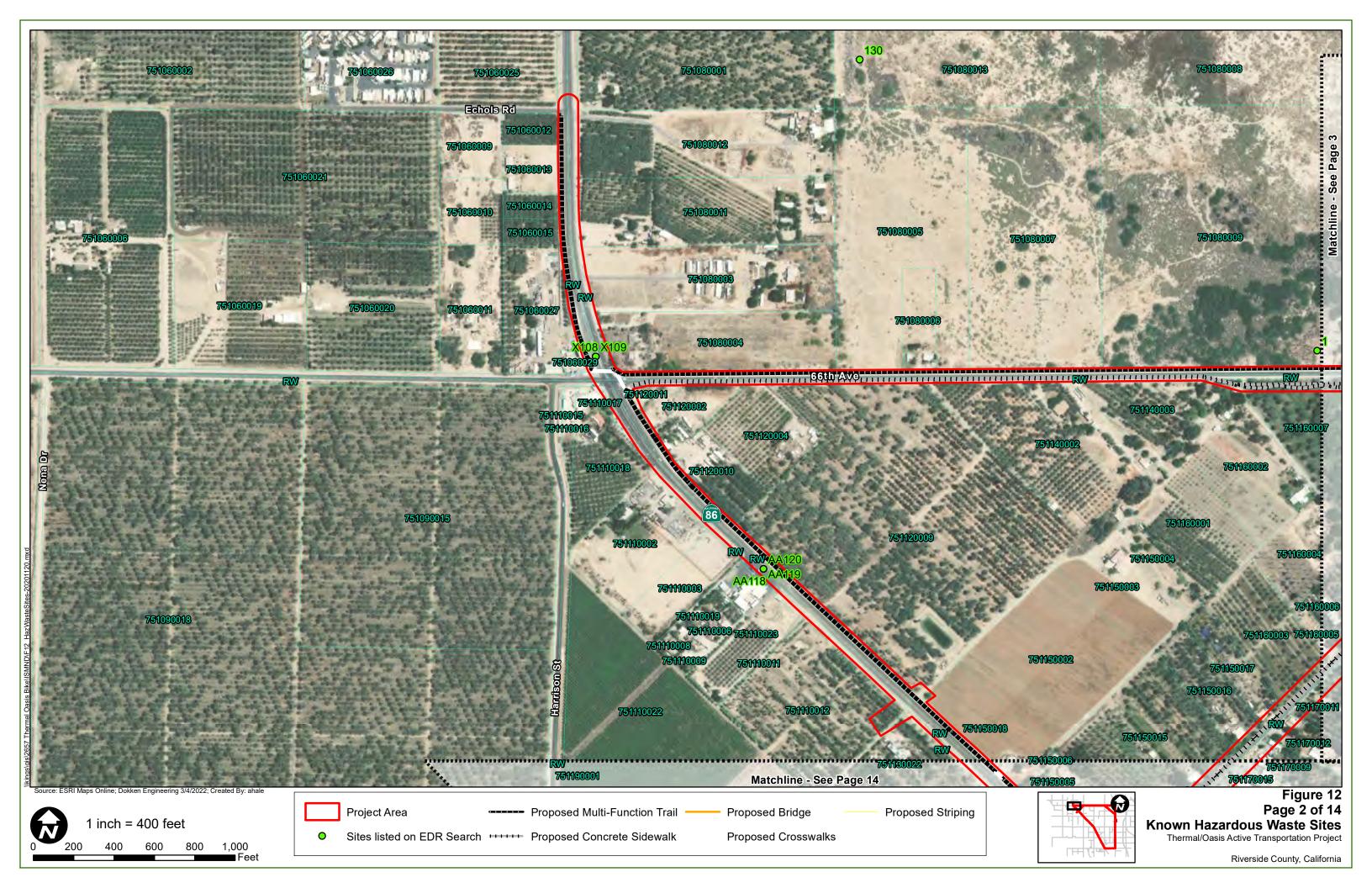
Location	Description of REC Evidence Found
Roadway shoulders within the Project boundaries	Potential contaminated soils associated with aerially deposited lead. Implementation of improvements may require the disturbance and removal of contaminated soils. Further sampling and analysis of soil will be initiated during PS&E to determine the extent of lead-contaminated soils.
Agricultural parcels	Potential for pesticides and herbicides that may have likely been applied over many years. It is possible that residuals of these chemicals can build up in the surface soil. If soils are to be exported off-site, the upper 24 inches of soil in these agricultural areas should be screened for residuals and handled in accordance with Riverside County Environmental Health Division Guidelines.
Bridges/Culverts	The structural elements of bridges and culverts, including concrete, were potentially formed with asbestos containing material. Any structural concrete to be disturbed by the Project would require testing for asbestos containing materials. Similarly, bridges and culverts to be disturbed may have been built using lead-containing paint, and any paint to be disturbed would require testing for hazardous levels of lead.
Treated Wood Debris	The Project area contains pressure treated wood posts which could potentially be disturbed during construction. Any treated wood encountered would be required to be disposed of as a hazardous waste.

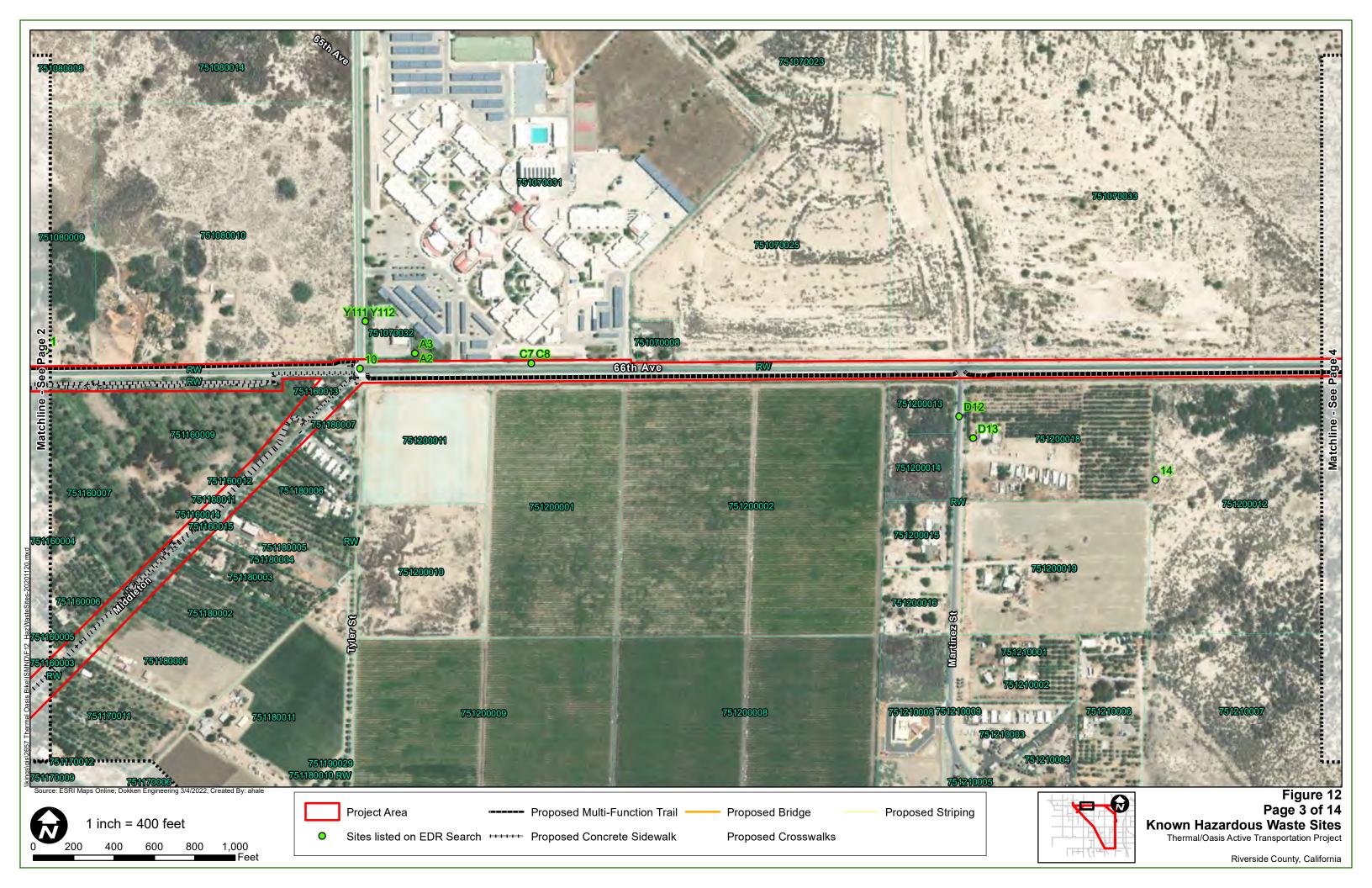
A detailed ISA Study Area Map showing the known hazardous waste sites are shown in Figure 12.

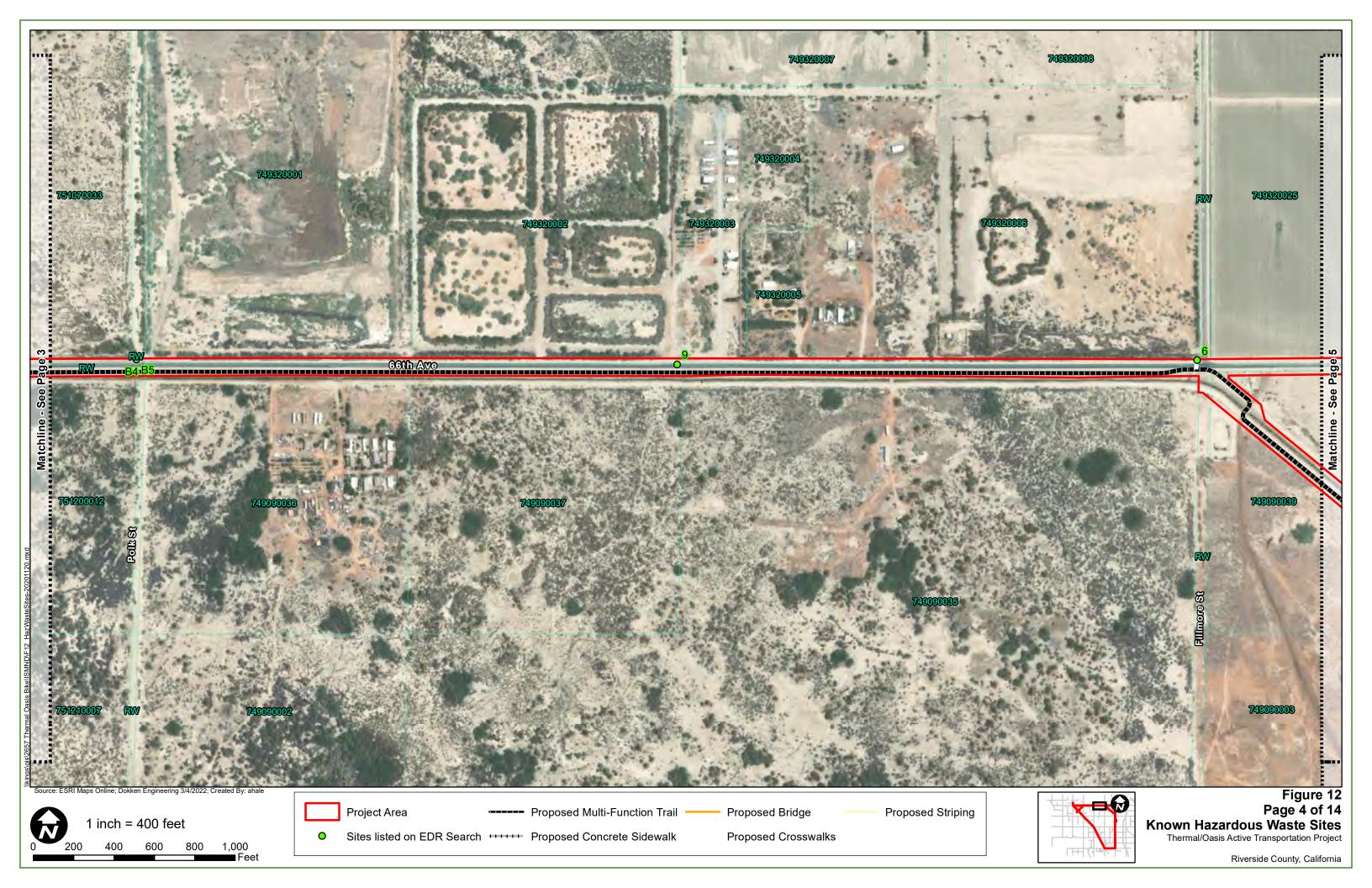
Thermal/Oasis Active Transportation Project Draft IS/MND

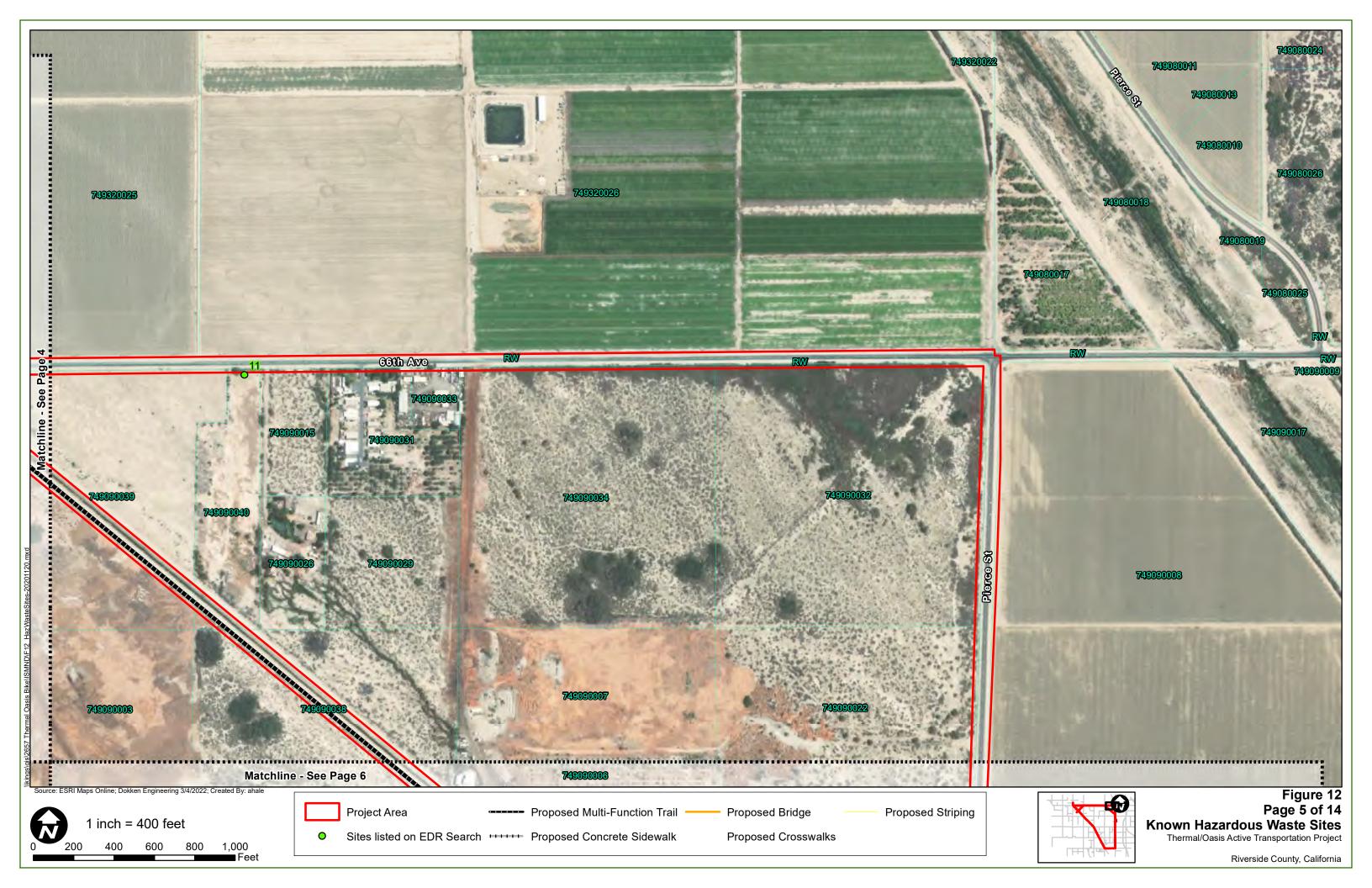
[THIS PAGE IS INTENTIONALLY LEFT BLANK]

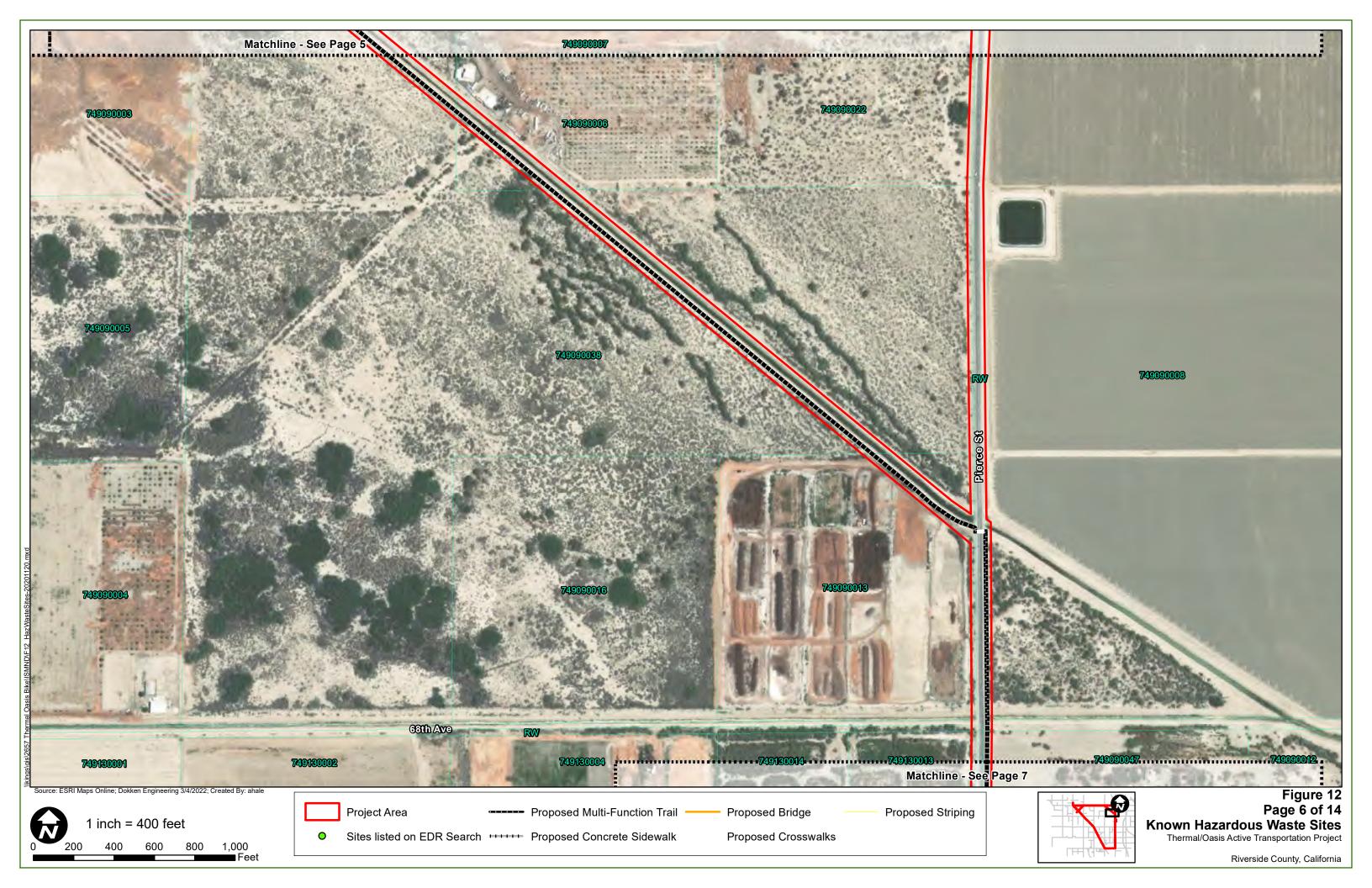


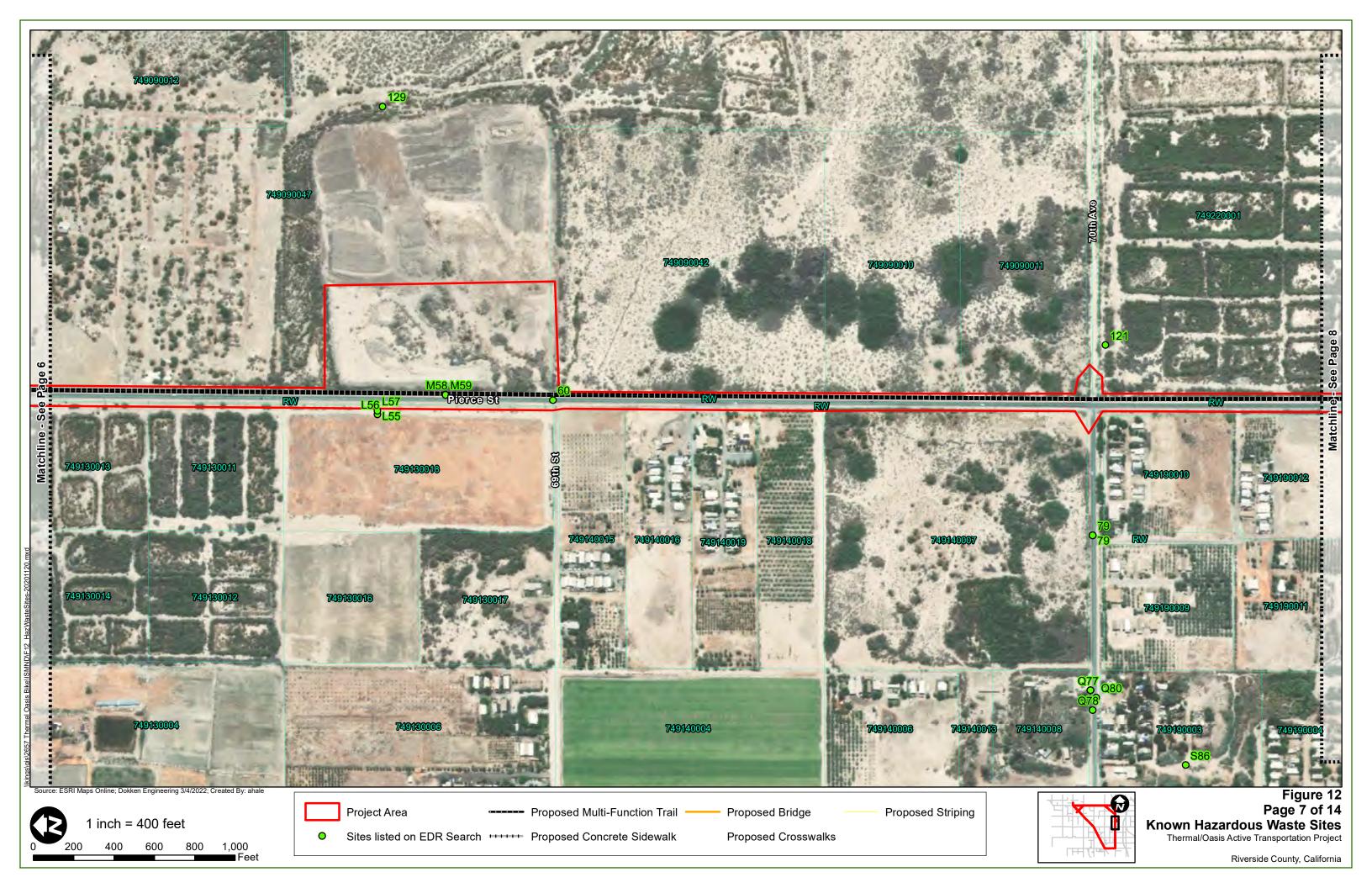


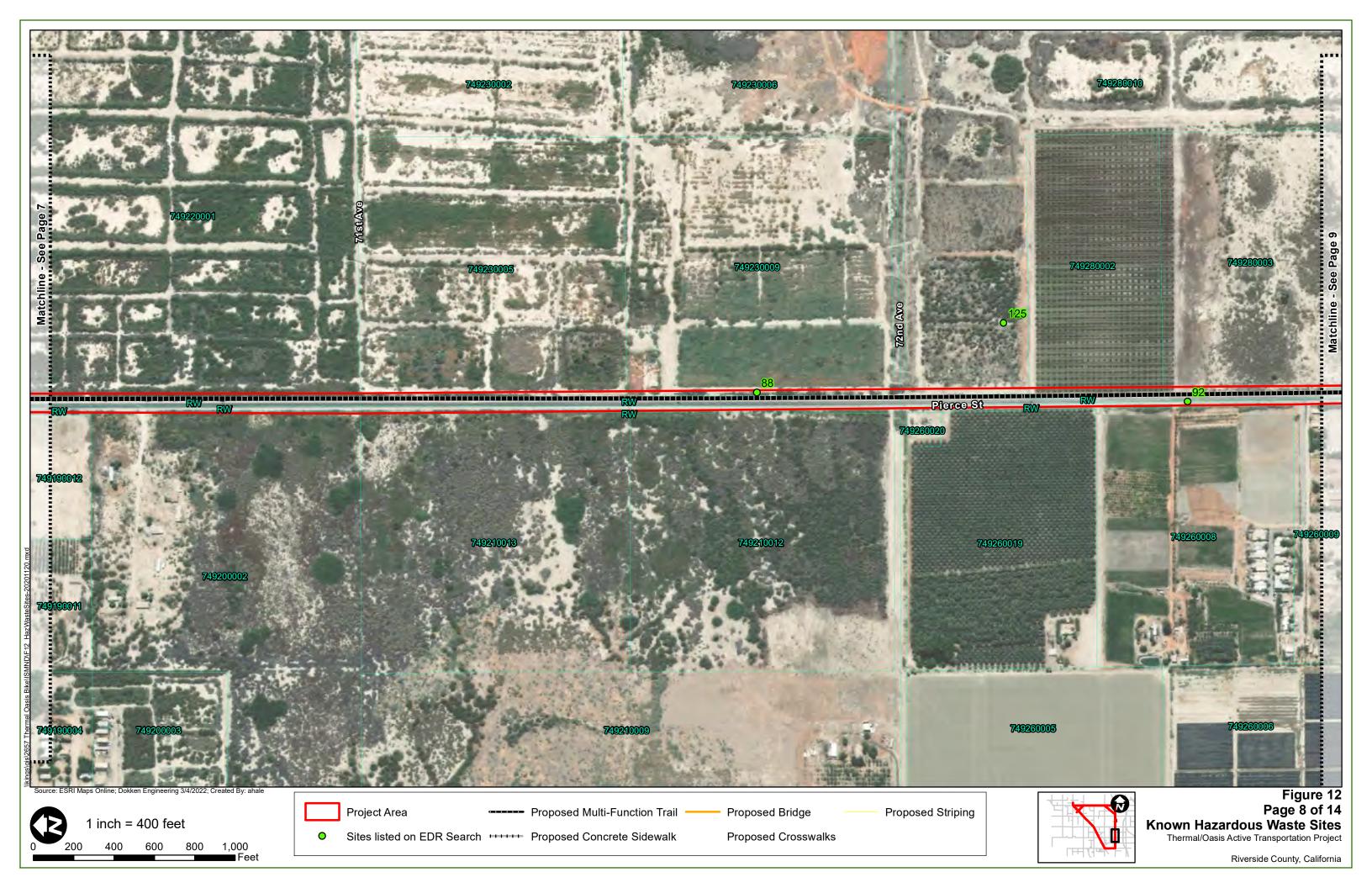


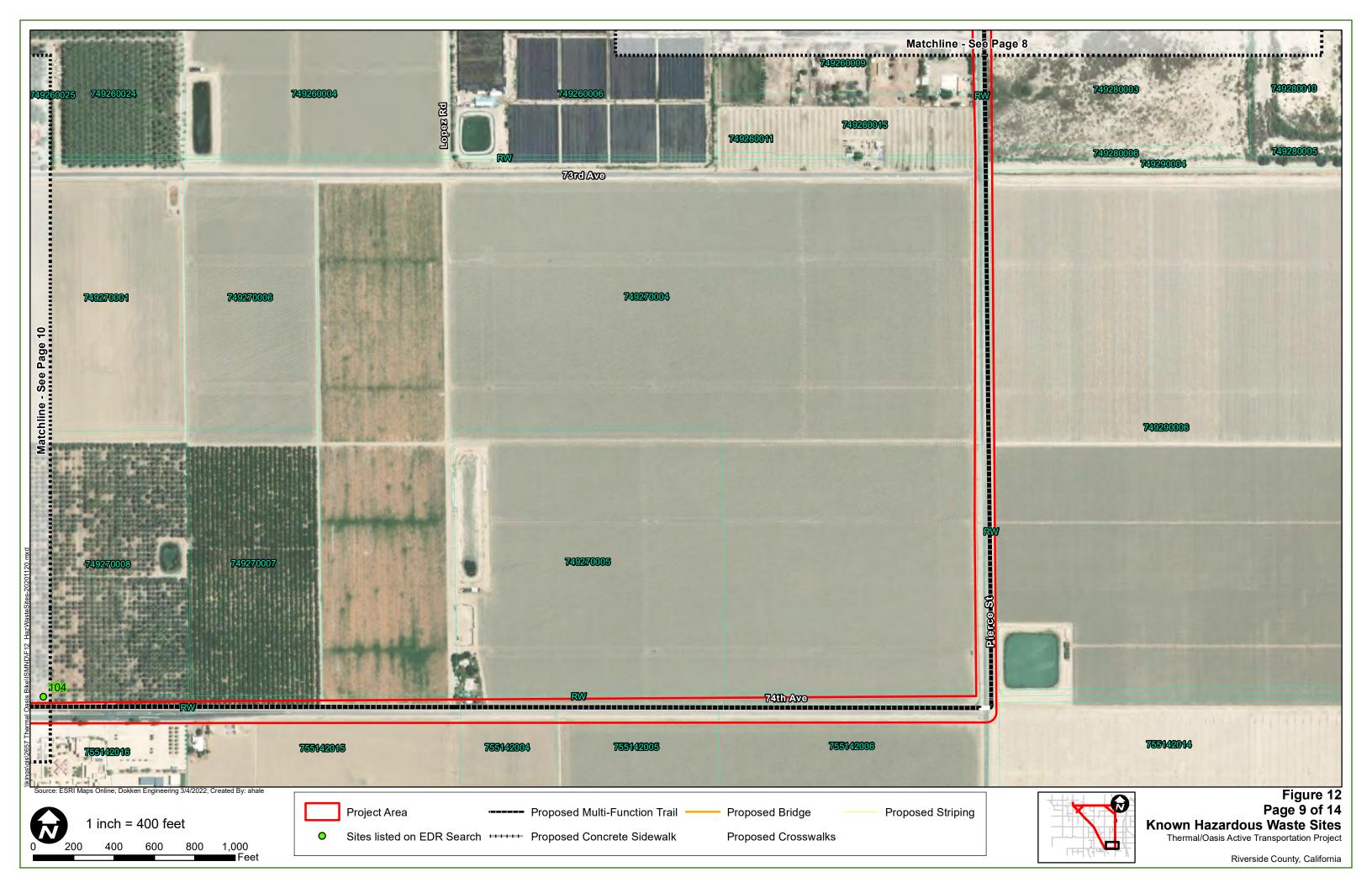


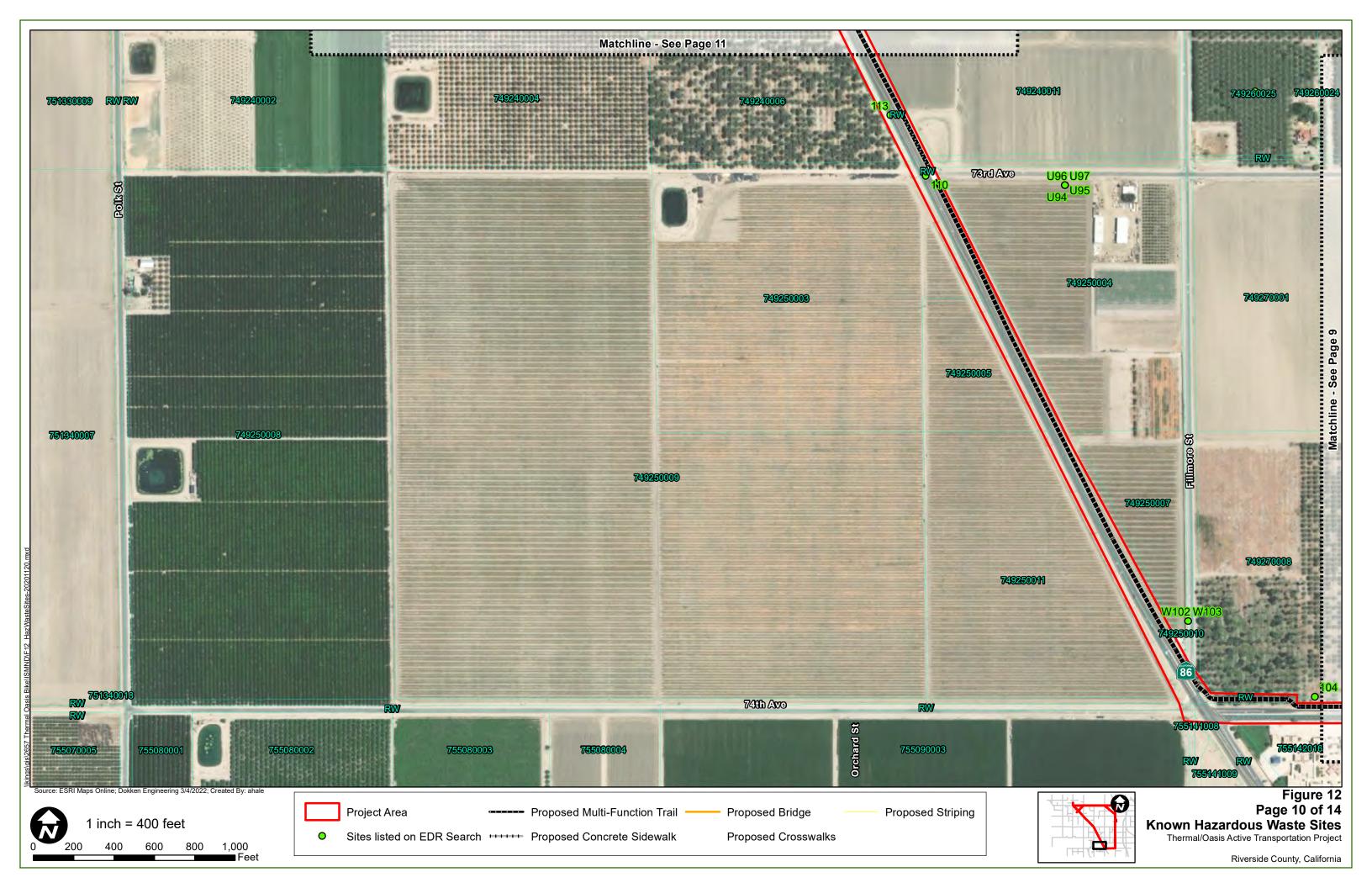


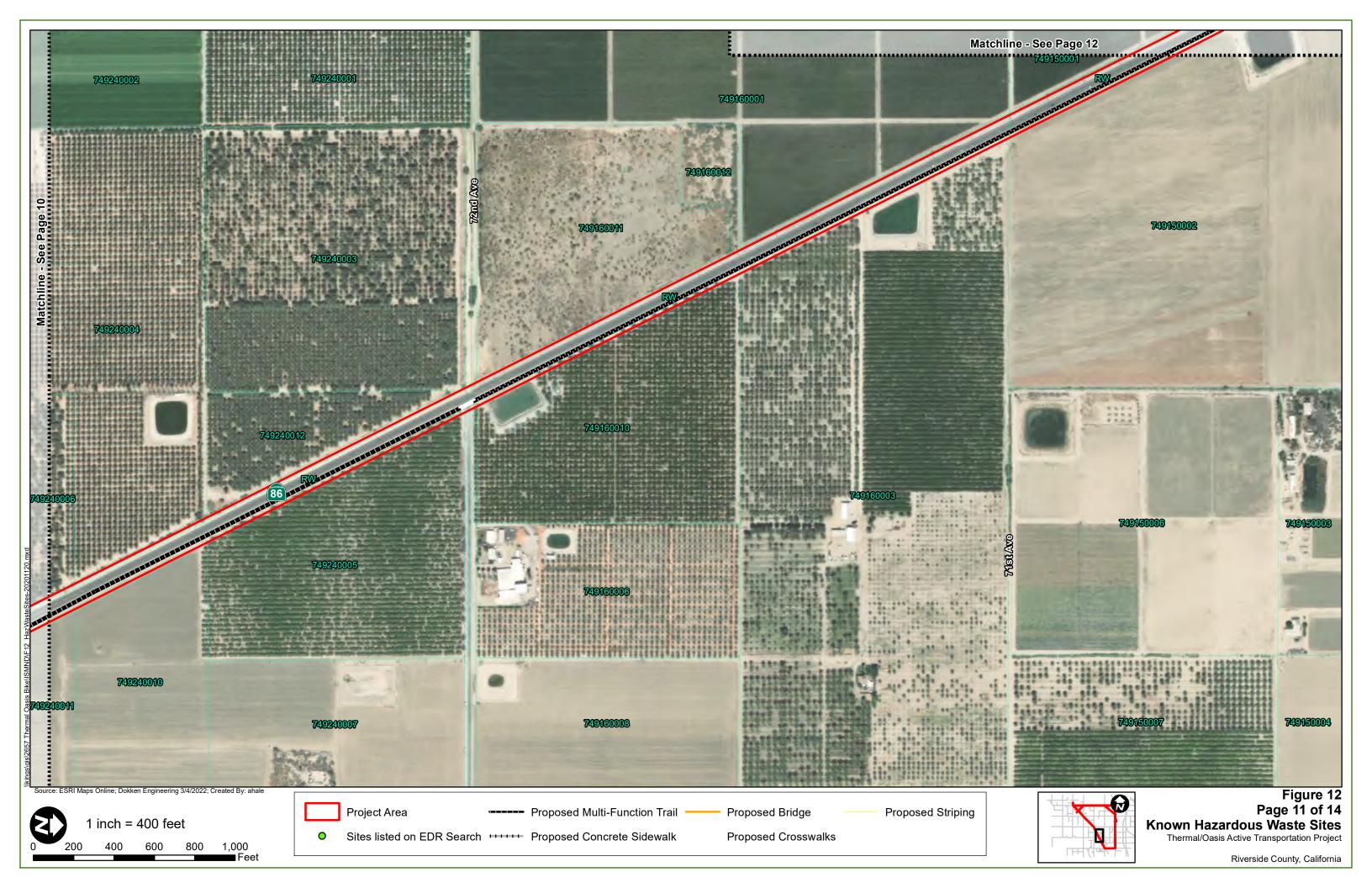


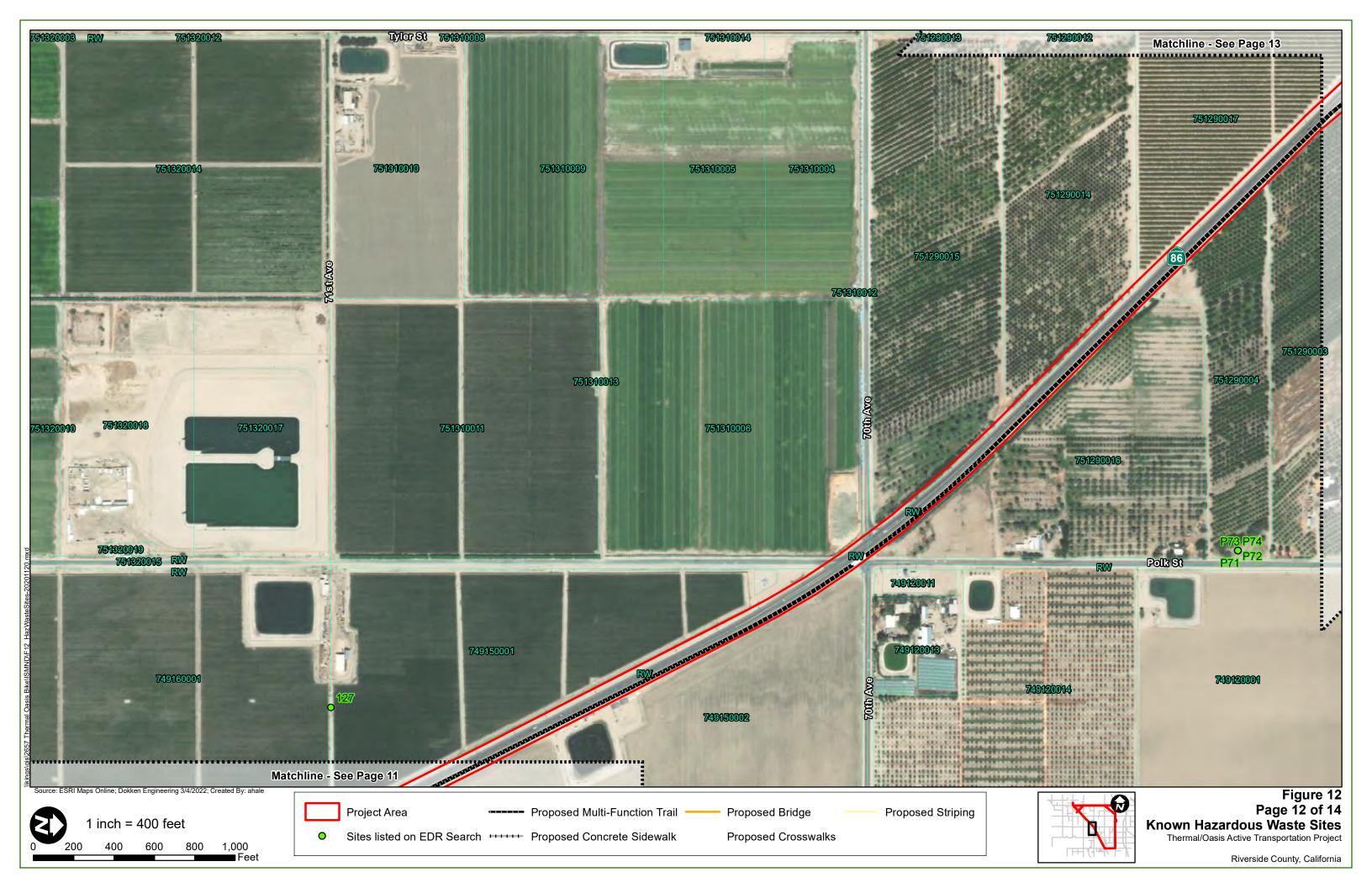


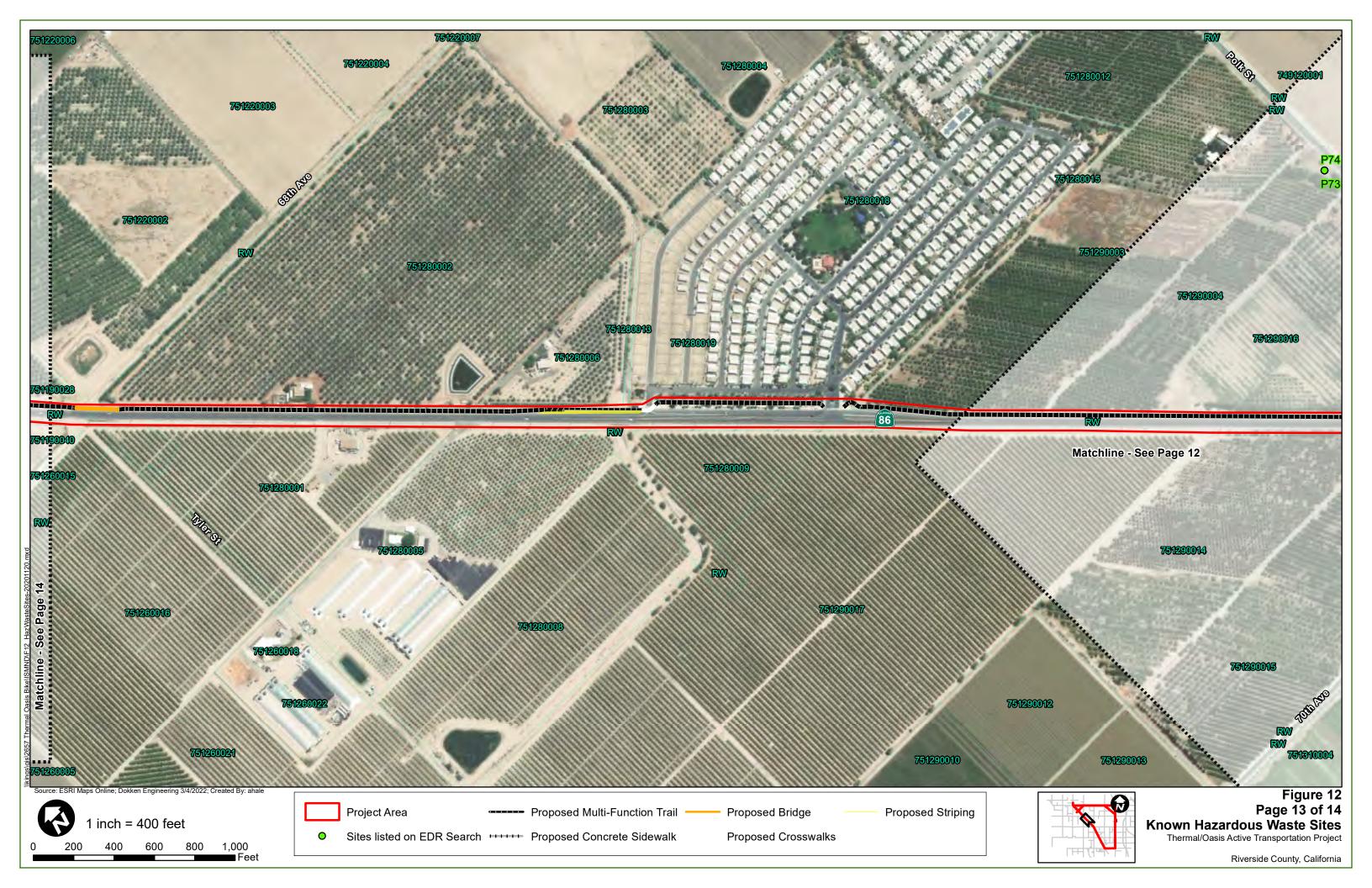


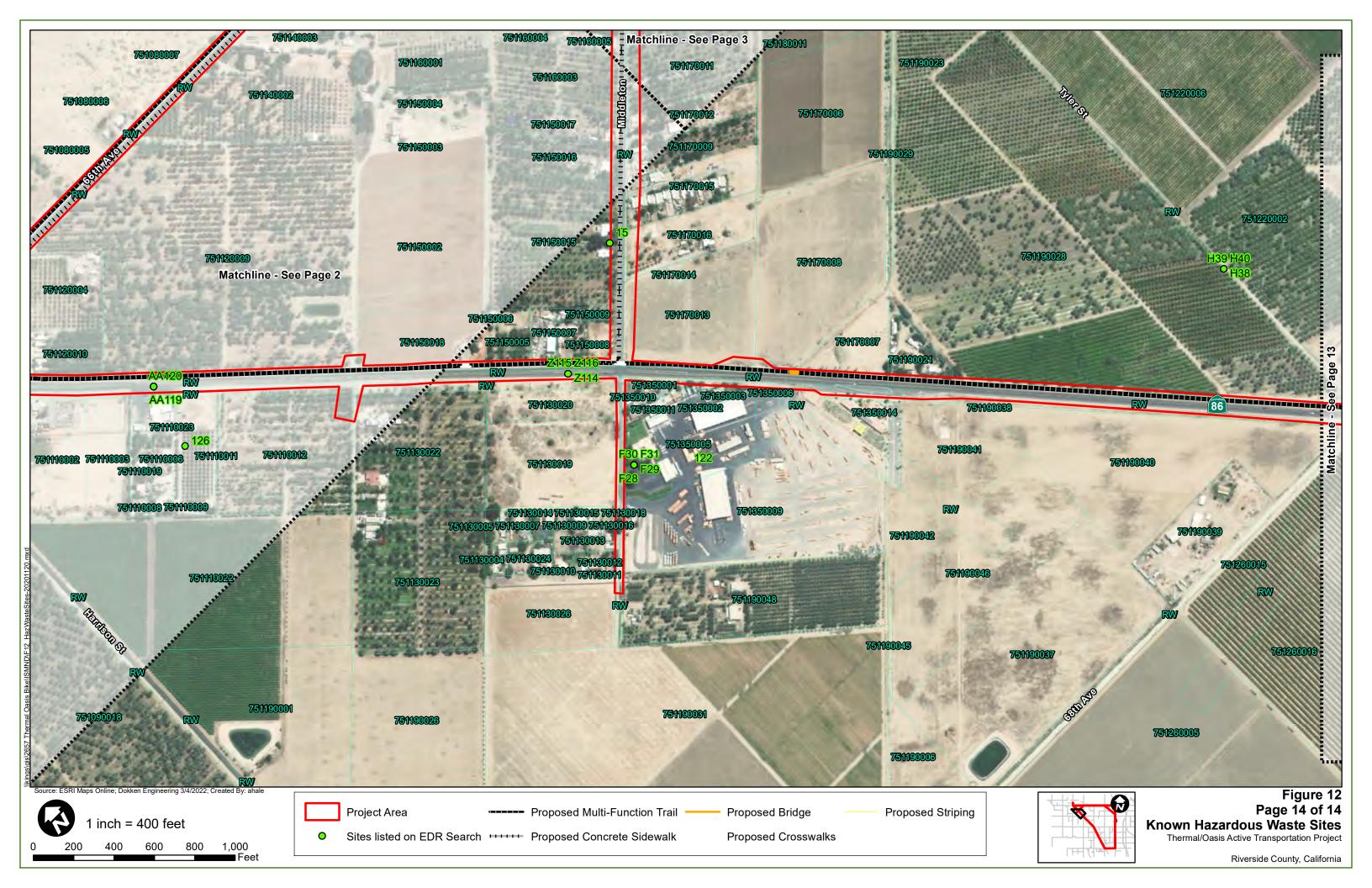












- c) Less than Significant Impact. The northwest portion of the Project site is adjacent to Desert Mirage High School and the southwest portion of the Project site is adjacent to Oasis Elementary School. Construction activities would not involve handling or transportation of hazardous materials. However, the potential to encounter unforeseen hazardous materials does exist; therefore, it would be a less-than-significant impact in regards to exposure of existing contaminated soil during construction activities.
- d) **No Impact.** The proposed Project is not on a site included in the list of hazardous materials sites compiled pursuant to Government Code Section 65962.5, which is also known as the Cortese List. No sites in the Cortese List are in this area of Riverside County (EnviroStor 2021).
- e) Less Than Significant Impact. A small portion of the Project area is within the Jacqueline Cochran Airport Influence Area and is classified as Compatibility Zone D. Within this zone, it is prohibited to have highly sensitive outdoor nonresidential uses and hazards to flight. Examples of highly noise-sensitive outdoor nonresidential uses that should be prohibited include amphitheaters and drive-in theaters. The proposed Project does not fit this classification. Additionally, hazards to flight include physical (e.g., tall objects), visual, and electronic forms of interference with the safety of aircraft operations. Land use development that may cause the attraction of birds to increase is also prohibited. The proposed Project will not construct anything that is classified as a hazard to flight. Since a majority of the Project area is outside the Jacqueline Cochran Airport Influence Area, the Project will have a less than significant impact on exposing people to a safety hazard or excessive noise levels.
- f) Less Than Significant Impact. There will be temporary lane and road closures during construction. Response times may be affected during construction. TRA-1 would be implemented to minimize any potential impacts to emergency service access.
- g) **No Impact.** The Project would not cause people or structures to be exposed to a significant risk of loss, injury, or death involving wildland fires either directly or indirectly.

#### **Avoidance, Minimization, and/or Mitigation Measures**

The Avoidance and Minimization Measures **HAZ-1** through **HAZ-6**, and **TRA-1** listed below and in Section XVIII for Transportation, will be implemented to reduce potential impacts hazardous waste resources.

### Avoidance and Minimization Measures

- HAZ-1: As is the case for any project that proposes excavation, the potential exists for unknown hazardous contamination to be revealed during project construction. If soil contaminated by hazardous waste is discovered during construction, proper hazardous waste handling and emergency procedures under 40 CFR § 262 and Division 4.5 of Title 22 CA Code of Regs shall be followed.
- HAZ-2: To avoid impacts from pavement striping during construction it is recommended that testing and removal requirements for yellow striping and pavement marking materials be performed in accordance with Caltrans Standard Special Provisions for REMOVE TRAFFIC STRIPE AND PAVEMENT MARKINGS.

**HAZ-3**:

Any leaking transformers observed during the course of the Project should be considered a potential polychlorinated biphenyl (PCB) hazard. A detailed inspection of individual electrical transformers was not conducted for this Phase I Environmental Site Assessment. However, should leaks from electrical transformers (that will either remain within the construction limits or will require removal and/or relocation) be encountered during construction, the transformer fluid should be sampled and analyzed by qualified personnel for detectable levels of PCB's. Should PCBs be detected, the transformer should be removed and disposed of in accordance with Title 22, Division 4.5 of the California Code of Regulations and any other appropriate regulatory agency. Any stained soil encountered below electrical transformers with detectable levels of PCB's should also be handled and disposed of in accordance with Title 22, Division 4.5 of the California Code of Regulations and any other appropriate regulatory agency.

HAZ-4:

Any chemically treated wood must be treated as TWW and disposed of as hazardous waste. For the TWW, the DTSC regulations §66261.9.5 provide alternative management standards (AMS) for TWW. Caltrans 2015 Special Standard Provision (SSP) for TWW, SSP 14-11.14, is based on DTSCs AMS regulations. This SSP directs the Contractor to follow the AMS including providing training to all personnel that may come in contact with TWW. This training must include, at a minimum, safe handling, sorting and segregating, storage, labeling (including date), and proper disposal methods.

**HAZ-5**:

Perform an ADL investigation in areas with exposed soil in the construction area within 50 ft of the Project area to determine the possible presence and levels of ADL from motor vehicle exhaust emissions. This investigation should be implemented before construction and documented as part of the Phase II ISA.

HAZ-6:

A Site Investigation is recommended for asbestos, ACMs, or lead-based paints in the existing bridges and/or culverts that will be potentially disturbed during construction. This investigation should be implemented during Final Design/PS&E and documented as part of the Phase II ISA. Any results would be included in the bid documents before construction.

TRA-1:

Temporary impacts to traffic flow as a result of construction activities would be minimized through construction phasing and signage. If it is determined that detours would be necessary due to road closures during construction for a period of longer than 5 days, a traffic management plan (TMP) would be prepared.

XI. HYDROLOGY AND WATER QUALITY: Would the project:	Potentially Significant Impact	Less Than Significant with Mitigation Incorporated	Less Than Significant Impact	No Impact
a) Violate any water quality standards or waste discharge requirements or otherwise substantially degrade surface or ground water quality?				
b) Substantially decrease groundwater supplies or interfere substantially with groundwater recharge such that the project may impede sustainable groundwater management of the basin?				
c) Substantially alter the existing drainage pattern of the site or area, including through the alteration of the course of a stream or river or through the addition of impervious surfaces, in a manner which would:				
(i) result in substantial erosion or siltation on- or off-site;				
(ii) substantially increase the rate or amount of surface runoff in a manner which would result in flooding on- or off-site;				
(iii) create or contribute runoff water which would exceed the capacity of existing or planned stormwater drainage systems or provide substantial additional sources of polluted runoff;				
(iv) impede or redirect flood flows?			$\boxtimes$	
d) In flood hazard, tsunami, or seiche zones, risk release of pollutants due to project inundation?			$\boxtimes$	
e) Conflict with or obstruct implementation of a water quality control plan or sustainable groundwater management plan?				

**Source(s):** Water Quality Assessment Report, Thermal/Oasis Active Transportation Project (June 2021).

## **Findings of Fact:**

# **Regulatory Setting**

**Tribal Regulations** 

# Section 518(e) of the Clean Water Act

Section 518(e) required the U.S. Environmental Protection Agency (EPA) to issue regulations to specify how the U.S. EPA would treat tribes in a manner similar to states for certain Clean Water Act (CWA) programs, including the water quality standards (WQS) program. 40 CFR Part 131

contains the requirements and procedures for U.S. EPA to promulgate water quality standards for tribes; for the U.S. EPA to approve or disapprove tribal applications for treatment as State status to develop U.S. EPA-approved for water quality standards. For Indian Country in the State of California, the U.S. EPA is the permitting authority for Construction General Permit No. CAR12000I, which became effective on February 16, 2012. Operators of the construction project need to obtain coverage under this permit when a project will disturb one or more acres of land, or will disturb less than one acre of land but is a part of a common plan of development or sale that will ultimately disturb one or more acres of land; or a project discharges have been designated by the U.S. EPA as needing a permit under Section 122.26(a)(1)(v) or Section 122.26(b)(15)(ii).

## Federal Regulations

#### Clean Water Act

In 1972 Congress amended the Federal Water Pollution Control Act, making the addition of pollutants to the waters of the U.S. from any point source unlawful unless the discharge is in compliance with a National Pollutant Discharge Elimination (NPDES) permit. Known today as the CWA, Congress has amended it several times. In the 1987 amendments, Congress directed dischargers of storm water from municipal and industrial/construction point sources to comply with the NPDES permit scheme. Important CWA sections are:

- Sections 303 and 304 require states to promulgate water quality standards, criteria, and guidelines.
- Section 401 requires an applicant for a federal license or permit to conduct any activity, which may result in a discharge to waters of the U.S., to obtain certification from the State that the discharge will comply with other provisions of the act. (Most frequently required in tandem with a Section 404 permit request. See below).
- Section 402 establishes the NPDES, a permitting system for the discharges (except for dredge or fill material) of any pollutant into waters of the U.S. The Federal Environmental Protection Agency delegated to the California State Water Resources Control Board (SWRCB) the implementation and administration of the NPDES program in California. The SWRCB established nine RWQCBs. The SWRCB enacts and enforces the Federal NPDES program and all water quality programs and regulations that cross Regional boundaries. The nine RWQCBs enact, administer and enforce all programs, including NPDES permitting, within their jurisdictional boundaries. Section 402(p) requires permits for discharges of stormwater from industrial, construction, and Municipal Separate Storm Sewer Systems (MS4s).
- Section 404 establishes a permit program for the discharge of dredge or fill material into waters of the U.S. This permit program is administered by the USACE.
- Section 408 establishes a permit program for all requests to modify, alter, or occupy any
  existing USACE-constructed public works project, including dams, basins, levees,
  channels, navigational channels, and any other local flood protection works constructed
  by the USACE.

The objective of the CWA is "to restore and maintain the chemical, physical, and biological integrity of the Nation's waters."

The USACE issues two types of 404 permits: General and Individual. There are two types of General permits: Regional and Nationwide permits. Regional permits are issued for a general category of activities when they are similar in nature and cause minimal environmental effect.

Nationwide permits are issued to authorize a variety of minor project activities with no more than minimal effects.

There are also two types of Individual permits: Standard Individual permit and Letter of Permission. Ordinarily, projects that do not meet the criteria for a Nationwide Permit may be permitted under one of USACE's Individual permits. For Standard Individual permit, the USACE decision to approve is based on compliance with U.S. EPA Section 404 (b)(1) Guidelines (U.S. EPA CFR 40 Part 230), and whether permit approval is in the public interest. The 404(b)(1) Guidelines were developed by the U.S. EPA in conjunction with USACE, and allow the discharge of dredged or fill material into the aquatic system (waters of the U.S.) only if there is no practicable alternative which would have less adverse effects. The Guidelines state that USACE may not issue a permit if there is a least environmentally damaging practicable alternative (LEDPA), to the proposed discharge that would have less effects on waters of the U.S., and not have any other significant adverse environmental consequences. Per Guidelines, documentation is needed that a sequence of avoidance, minimization, and compensation measures have been followed, in that order. The Guidelines also restrict permitting activities that violate water quality or toxic effluent standards, jeopardize the continued existence of listed species, violate marine sanctuary protections, or cause "significant degradation" to waters of the U.S. In addition, every permit from the USACE, even if not subject to the 404(b)(1) Guidelines, must meet general requirements. See 33 CFR 320.4.

### **State Regulations**

### Porter-Cologne Water Quality Control Act

California's Porter-Cologne Act, enacted in 1969, provides the legal basis for water quality regulation within California. This Act requires a "Report of Waste Discharge" for any discharge of waste (liquid, solid, or gaseous) to land or surface waters that may impair beneficial uses for surface and/or groundwater of the State. It predates the CWA and regulates discharges to waters of the State. Waters of the State include more than just waters of the U.S., like groundwater and surface waters not considered waters of the U.S. Additionally, it prohibits discharges of "waste" as defined and this definition is broader than the CWA definition of "pollutant". Discharges under the Porter-Cologne Act are permitted by Waste Discharge Requirements (WDRs) and may be required even when the discharge is already permitted or exempt under the CWA.

The SWRCB and RWQCBs are responsible for establishing the water quality standards (objectives and beneficial uses) required by the CWA, and regulating discharges to ensure compliance with the water quality standards. Details regarding water quality standards in a project area are contained in the applicable RWQCB Basin Plan. In California, Regional Boards designate beneficial uses for all water body segments in their jurisdictions, and then set criteria necessary to protect these uses. Consequently, the water quality standards developed for particular water segments are based on the designated use and vary depending on such use. In addition, the SWRCB identifies waters failing to meet standards for specific pollutants, which are then state-listed in accordance with CWA Section 303(d). If a state determines that waters are impaired for one or more constituents and the standards cannot be met through point source or non-source point controls (NPDES permits or Waste Discharge Requirements), the CWA requires the establishment of Total Maximum Daily Loads (TMDLs). TMDLs specify allowable pollutant loads from all sources (point, non-point, and natural) for a given watershed.

## California Fish and Game (CFG) Code Section 1602: Streambed Alteration Agreement

Under CFG Code 1602, public agencies are required to notify the CDFW before undertaking any project that would "divert or obstruct the natural flow of, or substantially change or use any material from the bed, channel, or bank or, any river, stream, or lake, or deposit or dispose of debris, waste, or other material containing crumbled, flaked, or ground pavement where it may pass into any river, stream, or lake." Preliminary notification and project review generally occurs following the environmental review phase. When an existing fish or wildlife resource may be substantially adversely affected, CDFW is required to propose reasonable project changes to protect the resources. These modifications are formalized in a Streambed Alteration Agreement that becomes part of the plans, specifications, and bid documents for the project.

# State Water Resources Control Board and Regional Water Quality Control Boards

The SWRCB adjudicates water rights, sets water pollution control policy, and issues water board orders on matters of statewide application, and oversees water quality functions throughout the state by approving Basin Plans, TMDLs, and NPDES permits. RWCQBs are responsible for protecting beneficial uses of water resources within their regional jurisdiction using planning, permitting, and enforcement authorities to meet this responsibility.

### Municipal Separate Storm Sewer Systems (MS4)

Section 402(p) of the CWA requires the issuance of NPDES permits for five categories of storm water dischargers, including MS4s. The U.S. EPA defines an MS4 as "any conveyance or system of conveyances (roads with drainage systems, municipal streets, catch basins, curbs, gutters, ditches, human-made channels, and storm drains) owned or operated by a state, city, town, county, or other public body having jurisdiction over storm water, that are designed or used for collecting or conveying storm water." The SWRCB has identified the Department as an owner/operator of an MS4 pursuant to federal regulations. The Department's MS4 permit covers all Department rights-of-way, properties, facilities, and activities in the state. The SWRCB or the RWQCB issues NPDES permits for five years, and permit requirements remain active until a new permit has been adopted.

For local agency transportation projects off the state Highway System, the local agency (as owner of the land where the construction activity is occurring) is responsible for obtaining the NPDES permit if required and for signing statements (when necessary). The local agency should contact the appropriate RWQCB to determine what permits are required for their construction activity. The local agency is also responsible for ensuring that all permit conditions are included in the construction contract and fully implemented in the field.

On June 20, 2013, the Colorado River Basin Regional Water Quality Control Board issued a third-term area wide NPDES MS4 Permit (Order No. R7-2013-0011) to the Riverside County Flood Control and Water Conservation District (the Principal Permittees), in cooperation with the CVWD and incorporated Cities of Banning, Cathedral City, Coachella, Desert Hot Springs, Indian Wells, Indio, La Quinta, Palm Desert, Palm Springs and Rancho Mirage (Co-Permittees). The Principal Permittees and the Co-Permittees compromise the Permittees. The Permittees' stormwater programs are designed to ensure compliance with this permit.

#### Construction General Permit (CGP)

CGP (Order No. 2012-0006-DWQ, which amends Order No. 2009-0009-DWQ as amended by 2010-0014-DWQ), adopted on July 17, 2012, became effective on July 17, 2012. The permit regulates storm water discharges from construction sites which result in a Disturbed Soil Area

(DSA) of one acre or greater, and/or are smaller sites that are part of a larger common plan of development. For all projects subject to the CGP, applicants are required to develop and implement an effective SWPPP. In accordance with the Department's Standard Specifications, a WPCP is necessary for projects with DSA less than one acre.

By law, all storm water discharges associated with construction activity where clearing, grading, and excavation results in soil disturbance of at least one acre must comply with the provisions of the CGP. Construction activity that results in soil disturbances of less than one acre is subject to this CGP if there is potential for significant water quality impairment resulting from the activity as determined by the RWQCB. Operators of regulated construction sites are required to develop storm water pollution prevention plans; to implement sediment, erosion, and pollution prevention control measures; and to obtain coverage under the CGP.

The CGP separates projects into Risk Levels 1, 2, or 3. Risk levels are determined during the planning and design phases and are based on potential erosion and transport to receiving waters. Requirements apply according to the Risk Level determined. For example, a Risk Level 3 (highest risk) project would require compulsory storm water runoff pH and turbidity monitoring, and preand post-construction aquatic biological assessments during specified seasonal windows.

### Section 401 Permitting

Under Section 401 of the CWA, any project requiring a federal license or permit that may result in a discharge to a water of the United States must obtain a 401 Certification, which certifies that the project will be in compliance with State water quality standards. The most common federal permit triggering 401 Certification is a CWA Section 404 permit, issued by USACE. The 401 permit certifications are obtained from the appropriate RWQCB, dependent on the project location, and are required before USACE issues a 404 permit.

In some cases, the RWQCB may have specific concerns with discharges associated with a project. As a result, the RWQCB may issue a set of requirements known as Waste Discharge Requirements (WDRs) under the State Water Code (Porter-Cologne Act) that define activities, such as the inclusion of specific features, effluent limitations, monitoring, and plan submittals that are to be implemented for protecting or benefiting water quality. WDRs can be issued to address both permanent and temporary discharges of a project.

#### **Regional and Local Regulations**

The anti-degradation directives of Section 13000 of the Water Code and State Water Board Resolution No. 68-16 ("Statement of Policy with Respect to Maintaining High Quality Waters in California") require that high quality waters of the State shall be maintained "consistent with the maximum benefit to the people of the State." The Regional Water Board applies these directives when issuing a permit, or in an equivalent process, regarding any discharge of waste which may affect the quality of surface or groundwaters in the region.

Implementation of this policy to prevent or minimize surface and groundwater degradation is a high priority for the Board. In nearly all cases, preventing pollution before it happens is much more cost-effective than cleaning up pollution after it has occurred. Once degraded, surface water is often difficult to clean up when it has passed downstream. Likewise, cleanup of groundwater is costly and lengthy due, in part, to its relatively low assimilative capacity and inaccessibility. The prevention of degradation is, therefore, an important strategy to meet the policy's objectives.

The Regional Water Board will apply Resolution No. 68-16 in considering whether to allow a certain degree of degradation to occur or remain. In conducting this type of analysis, the Regional Water Board will evaluate the nature of any proposed discharge, existing discharge, or material change therein, that could affect the quality of waters within the region. Any discharge of waste to high quality waters must apply best practicable treatment or control not only to prevent a condition of pollution or nuisance from occurring, but also to maintain the highest water quality possible consistent with the maximum benefit to the people of the State.

Pursuant to this policy, a Report of Waste Discharge, or any other similar technical report required by the Board pursuant to Water Code Section 13267, must include information regarding the nature and extent of the discharge and the potential for the discharge to affect surface or groundwater quality in the region. This information must be presented as an analysis of the impacts and potential impacts of the discharge on water quality, as measured by background concentrations and applicable water quality objectives. The extent of information necessary will depend on the specific conditions of the discharge. For example, use of best professional judgment and limited available information may be sufficient to determine that ground or surface water will not be degraded. In addition, the discharger must identify treatment or control measures to be taken to minimize or prevent water quality degradation.

#### Colorado River Basin Water Quality Control Plan

The Water Quality Control Plan for the Colorado River Basin (Region 7) consists of the water quality goals and policies, descriptions of conditions, and discussions of solutions. It is also the basis for the Regional Board's regulatory programs. The Basin Plan establishes water quality standards for the ground and surface waters of the region. The term "water quality standards," as used in the federal Clean Water Act, includes both the beneficial uses of specific waterbodies and the levels of quality which must be met and maintained to protect those uses. The Basin Plan includes an implementation plan describing the actions by the Regional Board and others that are necessary to achieve and maintain the water quality standards.

The Regional Board regulates waste discharges to minimize and control their effects on the quality of the region's ground and surface water. Permits are issued under a number of programs and authorities. The terms and conditions of these discharge permits are enforced through a variety of technical, administrative, and legal means.

Water quality problems in the region are listed in the Basin Plan, along with the causes, where they are known. For waterbodies with quality below the levels necessary to allow all the beneficial uses of the water to be met, plans for improving water quality are included.

In some cases, it has been necessary for the Regional Board to completely prohibit the discharge of certain materials. Some types of discharges are prohibited in specific areas. Details on these prohibitions also appear in the Basin Plan.

#### Riverside County

The Colorado River Regional Water Quality Control Board (CRRWQCB) adopted the Municipal Storm Water Permit Order No. R7-2013-0011, NPDES No. CAS617002 (Permit), on June 20, 2013, to control waste discharges in urban runoff from the MS4s, also known as storm drain system, draining the watersheds in the County of Riverside (specifically the Whitewater River Watershed), including the incorporated cities of Banning, Cathedral City, Coachella, Desert Hot

Springs, Indian Wells, Indio, La Quinta, Palm Desert, Palm Springs, and Rancho Mirage, collectively known as Co-Permittees.

The Permit's intent is to regulate urban runoff within the Whitewater River Watershed, regulate the discharge of potential pollutants in urban runoff that discharged to surface waters within the Watershed, implement regulatory requirements of the Water Quality Control Plan for the Colorado River Basin Region (Basin Plan), and require preventative measures to assure maintenance of existing water quality within the region. Under the Permit, new construction is required to retain and infiltrate runoff on-site to mitigate for increased runoff and downstream impacts post-construction. In addition, the Whitewater River Region Storm Water Management Plan (SWMP) is incorporated into the Permit. The SWMP requires the implementation of appropriate Best Management Practices (BMPs) designed to prohibit Illicit Connection/Illegal Discharges (IC/IDs) and to meet Water Quality Standards (WQSs).

The Permit requires the Co-Permittees to develop a Water Quality Management Plan (WQMP), which requires identification of Hydrologic Conditions of Concern (HCOC) – sites where the hydrologic regime has been altered and construction activities have impacted downstream channels and aquatic habitats. The goal of the WQMP is to limit impacts of urban runoff in the Whitewater River Region.

The Eastern Coachella Valley Area Plan (ECVAP) outlines policies to protect water resources in the Eastern Coachella Valley area of Riverside County. Policy ECVAP 9.1 requires adherence to water resource policies outlined in the Riverside County General Plan, such as OS 3.3 and OS 3.5. Policy OS 3.3 calls for the minimization of pollutant discharges into drainages and aquifers and policy OS 3.5 requires the integration of water runoff management within proposed projects where feasible.

#### **Affected Environment**

The Whitewater River is located to the east of the Project area. This river runs north to south, draining into the Salton Sea. The Salton Sea receives inflow from the Whitewater River and a number of smaller channels, some of which may intersect the Project area. There are a total of eight water features within the Project area, three unnamed channels and five small man-made water basins. The channels are referred to as the 73<sup>rd</sup> Avenue canal, 68<sup>th</sup> Avenue riverine channel, and the 66<sup>th</sup> Avenue canal. Biological surveys determined that the 68<sup>th</sup> Avenue riverine channel and the 66<sup>th</sup> Avenue canal are considered jurisdictional Waters of the U.S. and State. The 73<sup>rd</sup> Avenue canal and all five surface water basins were determined to be non-jurisdictional.

#### **Environmental Consequences**

a) Less Than Significant Impact. By obtaining a CGP and preparing a SWPPP prior to construction, the Project will adhere to water quality standards or waste discharge requirements. In the long-term, the new trail would add impervious surfaces resulting in less natural infiltration. As a result, additional runoff could potentially cause increased erosion. This increase in impervious surfaces and potential runoff would be accommodated for in the design of the project. Drainage design for the Project would accommodate for storm water flows following the County's design standards. In the short-term, construction-related earth disturbing activities would potentially cause soil erosion and sedimentation to local waterways. Such construction activities would involve grading that would require heavy equipment such as earth moving devices. This potential impact

would be minimized through erosion control methods in the SWPPP and requirements of the NPDES CGP.

- b) **No Impact.** The Project does not propose activities requiring permanent increases in groundwater use. No new buildings that will increase water usage are proposed. The Project does not have the potential to impede sustainable groundwater management of the basin.
- c(i) Less Than Significant Impact. Construction activities associated with the Project would include disturbances to the ground surface from earthwork, grading, and some vegetation removal that would be required, which would increase the potential for slope erosion. These activities could potentially increase the amount of sediments entering the canals and eventually the Whitewater River. Runoff during the winter season is of greater concern due to the potential erosion of unprotected or graded surfaces during rain events. Sediments could potentially harm aquatic resources and water quality. Potential short-term impacts would be avoided and minimized through measures BIO-1 though BIO-4. Exposed soils would be stabilized, and construction areas would be protected to prevent sediments from entering the waterway.
- c(ii) Less Than Significant Impact. The Project would result in an increase of approximately 17 acres of paved surface area, which would contribute to an increase in the volume of storm water runoff from the multi-use trail surface that could enter the drainage system and eventually the waterways within the Project area. The project's compliance with County and State water quality and stormwater best management practices will ensure the Project avoids and/or minimizes potential water quality impacts to the greatest extent practicable, such as measures BIO-1 through BIO-4.
- c(iii) Less Than Significant Impact. The Project would result in an increase of approximately 17 acres of paved surface area which could contribute runoff water or provide additional sources of polluted runoff. Drainage improvements will be designed to maintain current drainage patterns and the proposed improvements would not exceed the capacity of existing or planned stormwater drainage systems. No regional drainage facilities are anticipated to be impacted and no significant new drainage facilities are expected to be constructed.

During construction, activities associated with the Project could potentially increase the amount of sediments entering the canals and eventually the Whitewater River due to the increased potential for slope erosion. Runoff during the winter season is of greater concern due to the potential erosion of unprotected or graded surfaces during rain events. Sediments could potentially harm aquatic resources and water quality. Potential short-term impacts would be avoided and minimized through measures **BIO-1** though **BIO-4**. Exposed soils would be stabilized, and construction areas would be protected to prevent sediments from entering the waterway.

c(iv) Less Than Significant Impact. The majority of the Project area is within FEMA Zone X 0.2% Annual Chance Flood Hazard, designated as an area of moderate flood hazard. There are small areas of the Project area that are within FEMA Zone AO and Zone AE, designated as subject to inundation by the 1-percent-annual-chance event (Figure 13. FEMA Floodplain Map). The Project proposes to construct a trail and a sidewalk, which will involve minor earthwork. The Project will require the construction of crossings over the irrigation canals that go through the Project area, but direct impacts to these water features

will be avoided to the greatest extent possible by constructing bridges, culvert extensions, and low water crossings that are light-duty and minimize in-water construction. Therefore, the proposed Project does not have the potential to impede or redirect flood flows.

d) Less Than Significant Impact. The majority of the Project area is within FEMA Zone X 0.2% Annual Chance Flood Hazard, designated as an area of moderate flood hazard. There are small areas of the Project area that are within FEMA Zone AO and Zone AE, designated as subject to inundation by the 1-percent-annual-chace event (Figure 13. FEMA Floodplain Map). Although the chance of inundation is low, measures BIO-2 through BIO-4 will reduce the risk of pollutants being released during construction if inundation does occur.

Furthermore, the southernmost portion of the Project area is located approximately 2.12 miles southeast of the Salton Sea, and is approximately 75 miles east of the ocean. As a result, the Project site is not subject to seiche, tsunami, or mudflow.

e) **No Impact.** The proposed Project does not propose activities requiring permanent increases in groundwater use and therefore would not conflict with a sustainable groundwater management plan. The Project is compliant with CRRWQCB and does not conflict or obstruct implementation of a water quality control plan.

# Avoidance, Minimization, and/or Mitigation Measures

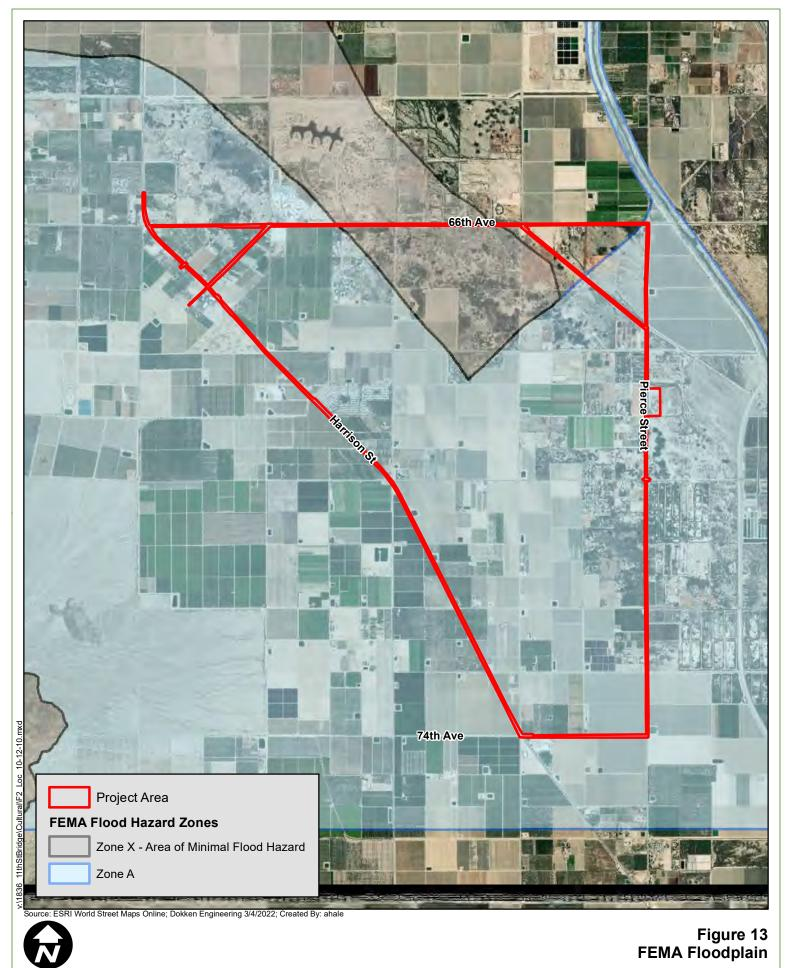
The Avoidance and Minimization Measures **BIO-1** through **BIO-3** and Mitigation Measure **BIO-4** listed below and in Section IV for Biological Resources will be implemented to reduce potential impacts to hydrology and water quality.

### Avoidance and Minimization Measures

- **BIO-1:** Contract specifications will include the following BMPs, where applicable, to reduce erosion during construction:
  - Implementation of the Project shall require approval of a site-specific Storm Water Pollution Prevention Plan (SWPPP) or Water Pollution Control Program (WPCP) that would implement effective measures to protect regional water quality, which may include a hazardous spill prevention plan and additional erosion prevention techniques;
  - Existing vegetation will be protected in place where feasible to provide an effective form of erosion and sediment control;
  - Soil exposure must be minimized through the use of temporary BMPs, groundcover, and stabilization measures;
  - The contractor must conduct periodic maintenance of erosion and sedimentcontrol measures.
- **BIO-2:** Vehicle maintenance, staging and storing equipment, materials, fuels, lubricants, solvents, and other possible contaminants must remain outside of sensitive habitat marked with high-visibility fencing. Any necessary equipment washing must occur where the water cannot flow into sensitive habitat communities.
- **BIO-3:** Equipment will be checked daily for leaks and will be well maintained to prevent lubricants and any other deleterious materials from entering waterways within the BSA.

## Mitigation Measure

BIO-4: The 68<sup>th</sup> Avenue riverine channel and 66<sup>th</sup> Avenue canal shall be established as an Environmentally Sensitive Area (ESA). Prior to ground disturbance, the Project limits adjacent to the jurisdictional feature shall be marked off with high visibility orange fencing (ESA Fencing) to prevent encroachment into the ESA. Construction equipment, materials, and personnel shall not be permitted beyond the ESA fencing.



0.5

2

1.5

Thermal/Oasis Active Transportation Project

Riverside County, California

Thermal/Oasis Active Transportation Project Draft IS/MND

[THIS PAGE IS INTENTIONALLY LEFT BLANK]

XII. LAND USE AND PLANNING: Would the project:	Potentially Significant Impact	Less Than Significant with Mitigation Incorporated	Less Than Significant Impact	No Impact
a) Physically divide an established community?				$\boxtimes$
b) Cause a significant environmental impact due to a conflict with any land use plan, policy, or regulation adopted for the purpose of avoiding or mitigating an environmental effect?				

**Source(s):** Riverside County General Plan (2020) & Neighborhood Mobility Plan for the Communities of Thermal & Oasis (2018).

### **Findings of Fact:**

- a) **No Impact.** The Project proposes to construct 14 miles of multi-function trail and sidewalk infrastructure. The entire Project area lies primarily within the ROW and would not divide an established community.
- b) **No Impact**. The Project would not conflict with applicable land use plans, policies, or regulations of an agency with jurisdiction over the Project adopted for the purpose of avoiding or mitigating an environmental effect. The Project is consistent with the County's General Plan and in compliance with the Neighborhood Mobility Plan for the Communities of Thermal & Oasis by creating a bicycling and pedestrian network in the communities of Thermal and Oasis while also creating an ADA compliant multi-modal facility.

#### **Avoidance, Minimization, and/or Mitigation Measures**

No impacts have been identified; therefore, no mitigation measures are required.

XIII. MINERAL RESOURCES: Would the project:	Potentially Significant Impact	Less Than Significant with Mitigation Incorporated	Less Than Significant Impact	No Impact
a) Result in the loss of availability of a known mineral resource that would be of value to the region and the residents of the state?				$\boxtimes$
b) Result in the loss of availability of a locally-important mineral resource recovery site delineated on a local general plan, specific plan or other land use plan?				

**Source(s):** Riverside County General Plan Environmental Impact Report (EIR) (2013) & Surface Mining and Reclamation Act (SMARA) Mineral Lands Classification Data Portal (2015).

### **Findings of Fact:**

a & b) **No Impact.** The Riverside County General Plan EIR and the SMARA Mineral Land Classification Map indicates the area surrounding the Project site and the Project site itself has been unstudied, therefore, no Mineral Resource Zone has been issued. Due to the low depth of excavation within the Project area and limited potential to impact minerals, if they exist, the Project will have no impacts to mineral resources.

### **Avoidance, Minimization, and/or Mitigation Measures**

No impacts have been identified; therefore, no mitigation measures are required.

XIV. NOISE: Would the project result in:	Potentially Significant Impact	Less Than Significant with Mitigation Incorporated	Less Than Significant Impact	No Impact
a) Generation of a substantial temporary or permanent increase in ambient noise levels in the vicinity of the project in excess of standards established in the local general plan or noise ordinance, or applicable standards of other agencies?				
b) Generation of excessive groundborne vibration or groundborne noise levels?			$\boxtimes$	
c) Be located within the vicinity of a private air strip or an airport land use plan or, where such a plan has not been adopted, within two miles of a public airport or public use airport, would the project expose people residing or working in the project area to excessive noise levels?				

Source(s): Riverside County General Plan (2020).

# **Findings of Fact:**

## **Affected Environment**

Table 7 summarizes noise levels produced by commonly used construction equipment. Individual types of construction equipment are expected to generate noise levels ranging from 74 to 96 dBA at a distance of 50 feet. The construction noise level at a given location depends on the type of construction activity, the noise level generated by that activity, and the distance and shielding between the activity and noise receivers.

**Table 7. Construction Equipment Noise Emission Levels** 

Equipment	Typical Noise Level (dBA) 50 feet from Source
Sonic Pile Driver	96
Grader	85
Bulldozers	85
Truck	88
Loader	85
Roller	74
Air Compressor	81
Backhoe	80
Pneumatic Tool	85
Paver	89
Concrete Pump	82

Source: Federal Transit Administration, 1995

Generally, noise levels at construction sites can vary from 55 dBA to a maximum of nearly 96 dBA when heavy equipment is used. Construction noise associated with this Project would be intermittent, and noise levels would vary depending on the type of construction activity. For this project, lowest construction equipment-related noise levels would be 55 dBA at a distance of 50 ft for sound from a pick-up truck. Highest noise levels would be up to 89 dBA (at a distance of 50 ft) from a paver.

#### **Environmental Consequences**

a) Less Than Significant Impact. The Project would have less than significant impact on exposure of persons to or generation of noise levels in excess of standards due to County's Ordinance No. 847.

#### **Construction Impacts**

During construction of the project, noise from construction activities may intermittently dominate the noise environment in the immediate area of construction.

Per the County's Ordinance No.847, capital improvement projects of a governmental agency are exempt from noise regulation. As described above, construction activities, especially those involving heavy equipment, would result in noise levels ranging from 70 to 89 dB at a distance of 50 feet, and noise produced by construction equipment would be reduced over distance at a rate of about 6 dB per doubling of distance.

Although temporary construction noise for capital improvement projects is exempt from local noise ordinances, the Project proposes to include construction methods, structure designs, and operational methods that would reduce the potential noise levels during construction including equipping internal combustion engines with the manufacturer-recommended muffler and not operating an internal combustion engine on the job site without the appropriate muffler; refer to **NOI-1**.

- b) Less Than Significant Impact. Exposure of groundborne vibration or groundborne noise levels would be less than significant. Construction noises in general would be temporary and intermittent.
- c) Less Than Significant Impact. A small portion of the Project area is within the Jacqueline Cochran Airport Influence Area and is classified as Compatibility Zone D. Within this zone, it is prohibited to have highly sensitive outdoor nonresidential uses and hazards to flight. Examples of highly noise-sensitive outdoor nonresidential uses that should be prohibited include amphitheaters and drive-in theaters. The proposed Project does not fit this classification. Additionally, hazards to flight include physical (e.g., tall objects), visual, and electronic forms of interference with the safety of aircraft operations. Land use development that may cause the attraction of birds to increase is also prohibited. The proposed Project will not construct anything that is classified as a hazard to flight. Since a majority of the Project area is outside the Jacqueline Cochran Airport Influence Area, the Project will have a less than significant impact on exposing people to excessive noise levels.

# Avoidance, Minimization, and/or Mitigation Measures

Avoidance and Minimization Measure **NOI-1** below is being implemented as part of the project during construction to minimize noise.

### **Avoidance and Minimization Measure**

**NOI-1:** The Contractor shall abide by the following for construction activities:

- Equip an internal combustion engine with the manufacturer-recommended muffler.
- Do not operate an internal combustion engine on the job site without the appropriate muffler.

XV. POPULATION AND HOUSING: Would the project:	Potentially Significant Impact	Less Than Significant with Mitigation Incorporated	Less Than Significant Impact	No Impact
a) Induce substantial unplanned population growth in an area, either directly (for example, by proposing new homes and businesses) or indirectly (for example, through extension of roads or other infrastructure)?				
b) Displace substantial numbers of existing people or housing, necessitating the construction of replacement housing elsewhere?				

Source(s): Riverside County General Plan (2020).

# **Findings of Fact:**

- a) **No Impact.** The Project would have no direct impact on population growth since it does not propose new homes. The Project is a multi-use trail project that would serve existing and planned population growth, reduce traffic, and would not induce population growth.
- b) **No Impact.** No impacts related to displacement of housing and people are anticipated. Sliver right-of-way is anticipated to be acquired from adjacent property owners including the Torres-Martinez Desert Cahuilla Indians; however, no relocations are anticipated.

### Avoidance, Minimization, and/or Mitigation Measures

No impacts have been identified; therefore, no mitigation measures are required.

XVI. PUBLIC SERVICES:	Potentially Significant Impact	Less Than Significant with Mitigation Incorporated	Less Than Significant Impact	No Impact			
a) Would the project result in substantial adverse physical impacts associated with the provision of new or physically altered governmental facilities, need for new or physically altered governmental facilities, the construction of which could cause significant environmental impacts, in order to maintain acceptable service ratios, response times or other performance objectives for any of the public services:							
i) Fire protection?			$\boxtimes$				
ii) Police protection?			$\boxtimes$				
iii) Schools?				$\boxtimes$			
iv) Parks?				$\boxtimes$			
v) Other public facilities?				$\boxtimes$			

Source(s): Riverside County General Plan (2020).

## **Findings of Fact:**

a (i, ii) Less Than Significant Impact. The Project would not result in the need for new public services beyond what was anticipated in the County' General Plans. The Project does not propose a new housing or commercial development requiring additional police or fire services. The proposed trail would not result in a population increase and the Project accommodates existing and planned growth per the County's General Plan.

Further, the Project would have less than significant impact on emergency access. Measure **TRA-1** in Section XVIII would be implemented to reduce temporary impacts to emergency access as a result of construction activities.

- a (iii) **No Impact.** The Project does not include a residential component; therefore, no direct increase in population would occur requiring additional school facilities. It will allow for safer routes via biking and walking to Desert Mirage High School and Oasis Elementary School.
- a (iv) **No Impact**. There are no parks within the Project area.
- a (v) No Impact. The Project will not have an impact on other public facilities.

### Avoidance, Minimization, and/or Mitigation Measures

The Avoidance and Minimization Measure **TRA-1** listed below and in Section XVIII for Transportation will be implemented to reduce potential impacts to public services.

# **Avoidance and Minimization Measure**

**TRA-1**:

Temporary impacts to traffic flow as a result of construction activities would be minimized through construction phasing and signage. If it is determined that detours would be necessary due to road closures during construction for a period of longer than 5 days, a traffic management plan (TMP) would be prepared.

XVII. RECREATION:	Potentially Significant Impact	Less Than Significant with Mitigation Incorporated	Less Than Significant Impact	No Impact
a) Would the project increase the use of existing neighborhood and regional parks or other recreational facilities such that substantial physical deterioration of the facility would occur or be accelerated?				
b) Would the project include recreational facilities or require the construction or expansion of recreational facilities which might have an adverse physical effect on the environment?				

**Source(s):** Riverside County General Plan (2020).

### **Findings of Fact:**

- a) **No Impact**. No community, regional, or other recreational facilities are within the proposed Project area. Two schools are located adjacent to the Project area. Desert Mirage High School is located on the northeast portion of the Project area and Oasis Elementary School is located in the southwestern portion. Construction will be timed to minimize impacts during school sessions. There are no other parks or recreational facilities adjacent to the Project area. The trail would encourage the use as an alternative to driving, however, it would not increase the overall number of users who could have accessed the schools before by vehicle. Therefore, the proposed Project would not cause or accelerate substantial physical deterioration of existing area parks or recreational facilities.
- No Impact. The proposed Project will construct a multi-modal trail and would provide a new recreational facility for local and regional users; however, the trail would not have any adverse physical effects on the environment., The project does not require the expansion of any nearby recreational facilities. Additionally, the Project does not create a need for construction or expansion of recreational facilities beyond what was anticipated in the County of Riverside General Plan.

#### Avoidance, Minimization, and/or Mitigation Measures

No impacts have been identified; therefore, no mitigation measures are required.

XVIII. TRANSPORTATION : Would the project:	Potentially Significant Impact	Less Than Significant with Mitigation Incorporated	Less Than Significant Impact	No Impact
a) Conflict with a program plan, ordinance or policy addressing the circulation system, including transit, roadway, bicycle and pedestrian facilities?				$\boxtimes$
b) Conflict or be inconsistent with CEQA Guidelines section 15064.3, subdivision (b)?				
c) Substantially increase hazards due to a geometric design feature (e.g., sharp curves or dangerous intersections) or incompatible uses (e.g., farm equipment)?				
d) Result in inadequate emergency access?			$\boxtimes$	

**Source(s):** Riverside County General Plan (2020), Neighborhood Mobility Plan for the Communities of Thermal and Oasis (2018) & Transportation Analysis Guidelines for Levels of Service and Vehicles Miles Traveled (2020).

#### **Findings of Fact:**

- a) **No Impact.** The Project will not conflict with a program plan, ordinance or policy addressing the circulation system, including transit, roadway, bicycle and pedestrian facilities. More specifically, the proposed Project does not conflict with the County of Riverside General Plan and was developed in accordance with the Neighborhood Mobility Plan for the Communities of Thermal and Oasis.
- b) **No Impact.** CEQA Guidelines section 15064.3, subdivision (b) requires projects to analyze changes in vehicle miles traveled (VMT) as a result of projects. The Riverside County Transportation Analysis Guidelines for Levels of Service and Vehicles Miles Traveled lists examples of projects that qualify as a non-significant transportation impact. The document lists both the "addition of new or enhanced bike or pedestrian facilities on existing streets/highways or within existing public rights-of-way" and "addition of Class I bike paths, trails, multi-use paths, or other off-road facilities that serve nonmotorized travel" as a non-significant transportation impact. The Project will construct trail and sidewalk infrastructure as an extension of the roadway. Therefore, there will be no changes to VMT. The Project would not be in conflict or be inconsistent with CEQA Guidelines section 15064.3, subdivision (b).
- c) **No Impact.** The Project would not substantially increase hazards due to design features (e.g., sharp curves or dangerous intersections) or incompatible uses (e.g., farm equipment). Design features would comply with County standards, or as appropriate, would be approved as non-standard features.

d) Less Than Significant Impact. There will be temporary lane and road closures during construction. Response times may be affected during construction. Mitigation measure, TRA-1 would be implemented to minimize any potential impacts to emergency service access.

### Avoidance, Minimization, and/or Mitigation Measures

Avoidance and Minimization Measure **TRA-1** below is a minimization measure being implemented as part of the project to minimize disruption of traffic flows during construction.

#### Avoidance and Minimization Measure

TRA-1: Temporary impacts to traffic flow as a result of construction activities would be minimized through construction phasing and signage. If it is determined that detours would be necessary due to road closures during construction for a period of longer than 5 days, a traffic management plan (TMP) would be prepared.

XVIX. UTILITIES AND SERVICE SYSTEMS: Would the project:	Potentially Significant Impact	Less Than Significant with Mitigation Incorporated	Less Than Significant Impact	No Impact
a) Require or result in the relocation or construction of new or expanded water, wastewater treatment or storm water drainage, electric power, natural gas, or telecommunications facilities, the construction or relocation of which could cause significant environmental effects?				
b) Have sufficient water supplies available to serve the project and reasonably foreseeable future development during normal, dry and multiple dry years?				$\boxtimes$
c) Result in a determination by the wastewater treatment provider which serves or may serve the project that it has adequate capacity to serve the project's projected demand in addition to the provider's existing commitments?				
d) Generate solid waste in excess of State or local standards, or in excess of the capacity of local infrastructure, or otherwise impair the attainment or solid waste reduction goals?				
e) Comply with federal, state, and local management and reduction statutes and regulations related to solid waste?				

Source(s): Riverside County General Plan (2020).

#### **Findings of Fact:**

a) Less Than Significant Impact. While the Project would include new storm water drainage to accommodate runoff from the trail, the impact would not be significant. BMPs and drainage improvements would be implemented in compliance with the NPDES General Construction Permit to minimize impacts. Permanent BMPs would also be incorporated into the Project as feasible, consistent with the Colorado River Basin Region MS4 permit. Further, implementation of Measure BIO-1 would ensure wastewater treatment or storm water drainage would not be exceeded, and impacts would be less than significant. Relocation and/or modification of existing utilities may be required at various locations throughout the project, including IID electric facilities, CVWD water and sanitary sewer facilities, CVWD/USBR irrigation facilities, CVWD/Caltrans drainage facilities, Frontier Communications telephone facilities and Charter Communications cable facilities. In areas where existing pole line alignments are in close proximity to street rights of way, minor street alignment shifts may be necessary to avoid major pole line relocations.

However, it is not anticipated that relocation of these utilities would cause significant environmental effects.

- b) **No Impact**. The Project would not result in the construction of new water or wastewater treatment facilities or expansion of existing facilities.
- c) **No Impact.** Waste water treatment is not needed for this project. As a transportation facility, only storm water would be affected.
- d) **No Impact**. The proposed Project is a multi-use trail for pedestrians and bicyclists. The Project would not generate substantial solid waste during operation. Solid waste may be generated during construction, however, the amount would not exceed landfill capacities.
- e) **No Impact.** The proposed Project would comply with federal, state, and local statutes and regulations related to solid waste.

#### Avoidance, Minimization, and/or Mitigation Measures

The Avoidance and Minimization Measure **BIO-1** listed below and in Section IV for Biological Resources will be implemented to reduce potential impacts to utilities and service systems.

#### Avoidance and Minimization Measure

- **BIO-1:** Contract specifications will include the following BMPs, where applicable, to reduce erosion during construction:
  - Implementation of the Project shall require approval of a site-specific Storm Water Pollution Prevention Plan (SWPPP) or Water Pollution Control Program (WPCP) that would implement effective measures to protect regional water quality, which may include a hazardous spill prevention plan and additional erosion prevention techniques;
  - Existing vegetation will be protected in place where feasible to provide an effective form of erosion and sediment control;
  - Soil exposure must be minimized through the use of temporary BMPs, groundcover, and stabilization measures;
  - The contractor must conduct periodic maintenance of erosion and sedimentcontrol measures.

XX. WILDFIRE:  If located in or near state responsibility areas or lands classified as very high fire hazard severity zones, would the project:	Potentially Significant Impact	Less Than Significant with Mitigation Incorporated	Less Than Significant Impact	No Impact
a) Substantially impair an adopted emergency response plan or emergency evacuation plan?				
b) Due to slope, prevailing winds, and other factors, exacerbate wildfire risks, and thereby expose project occupants to, pollutant concentrations from a wildfire or the uncontrolled spread of a wildfire?				
c) Require the installation or maintenance of associated infrastructure (such as roads, fuel breaks, emergency water sources, power lines or other utilities) that may exacerbate fire risk or that may result in temporary or ongoing impacts to the environment?				
d) Expose people or structures to significant risks, including downslope or downstream flooding or landslides, as a result of runoff, post-fire slope instability, or drainage changes?				

Source(s): Eastern Coachella Valley Area Plan (2020).

#### **Findings of Fact:**

a-d) **No Impact**. The Project is not located within a state responsibility area and is not within a designated "very high fire hazard severity" area. According to the Riverside County General Plan, the area west of Harrison Street is classified as a moderate fire hazard severity zone; however, no very high fire hazard severity areas are within or adjacent to the Project area.

#### **Avoidance, Minimization, and/or Mitigation Measures**

No impacts have been identified; therefore, no mitigation measures are required.

XXI. MANDATORY FINDINGS OF SIGNIFICANCE	Potentially Significant Impact	Less Than Significant with Mitigation Incorporated	Less Than Significant Impact	No Impact
a) Does the project have the potential to substantially degrade the quality of the environment, substantially reduce the habitat of a fish or wildlife species, cause a fish or wildlife population to drop below self-sustaining levels, threaten to eliminate a plant or animal community, substantially reduce the number or restrict the range of a rare or endangered plant or animal or eliminate important examples of the major periods of California history or prehistory?				
b) Does the project have impacts that are individually limited, but cumulatively considerable? ("Cumulatively considerable" means that the incremental effects of a project are considerable when viewed in connection with the effects of past projects, the effects of other current projects, and the effects of probable future projects)?				
c) Does the project have environmental effects which will cause substantial adverse effects on human beings, either directly or indirectly?			$\boxtimes$	

#### **Findings of Fact:**

#### **Regulatory Setting**

The CEQA Guidelines define "significant effect" as "... a substantial, or potentially substantial, adverse change in any of the physical conditions within the area affected by the Project including land, air, water, minerals, flora, fauna, ambient noise, and objects of historic and aesthetic significance. An economic or social change by itself shall not be considered a significant effect on the environment. A social or economic change related to a physical change may be considered in determining whether the physical change is significant" (CEQA Guidelines, 15382).

According to Section 15130 of the CEQA Guidelines, cumulative impacts refer to incremental effects of an individual project when viewed in connection with the effects of past projects, current projects, and probable future projects.

a) Less Than Significant with Mitigation Incorporated: As discussed in Section IV Biological Resources, less than significant impacts are anticipated with inclusion of appropriate measures, BIO-1 to BIO-21. Measure BIO-5 ensures the Project would require compensatory mitigation for any impacts to jurisdictional waters. Inclusion of these measures would ensure that the Project would not have the potential to degrade the quality of the environment, substantially reduce the habitat of a fish or wildlife species,

cause a fish or wildlife population to drop below self-sustaining levels, threaten to eliminate a plant or animal community, substantially reduce the number or restrict the range of a rare or endangered plant or animals.

Based on results of the site records, survey reports, and negative results from subsurface investigations, the Project would not eliminate important examples of the major periods of California history or prehistory. Inclusion of measures **CUL-1** through **CUL-3** and **TRBL-1** and **TRBL-2** would ensure the impacts would be less than significant.

b) Less Than Significant Impact: The proposed Project would not have impacts that are individually limited, but cumulatively considerable. A discussion of key affected resource areas follows:

Agriculture and Forest Resources: Although the Project area is within areas considered prime farmland, the lands to be converted are along the shoulders of existing roads and are largely unused for agricultural purposes. Evaluation of the proposed multi-modal trail and sidewalk improvements indicate the proposed Project features will have a less than significant impact on farmlands. Cumulative considerable impacts to agricultural and forest resources are not anticipated.

Biological Resources: The Project will comply with state and local environmental regulations. As discussed in the NES for the Project, the Project includes avoidance, minimization, and mitigation measures to reduce impacts to the biological environment. It is not expected that the Project would substantially contribute to cumulative effects to any protected species or their habitats. No additional cumulative impacts are anticipated.

Geology, Soils, and Paleontological Resources: Cumulative considerable impacts to paleontological resources are not anticipated. Although portions of the Project area are located in an area classified with having potential paleontological sensitivity, due to the minor earthwork associated with construction of this Project, it is unlikely to encounter any resources. There are also avoidance, minimization, and mitigation measures in place for unanticipated discoveries during construction.

Hazards and Hazardous Materials: As a transportation project, the Project does not consist of increased hazardous materials-related land uses. As discussed in the Hazardous Waste section, avoidance and minimization measures are recommended before and during construction. No long-term impacts are anticipated.

Hydrology and Water Quality: Cumulatively considerable impacts to water quality would not result as part of the proposed Project. The Project will follow MS4 guidelines for long-term-, post construction storm water runoff ensuring any additional stormwater would be subject to water quality treatments. No changes to water quality in the vicinity of the proposed Project is anticipated as a result of the proposed Project.

Noise: Cumulatively considerable impacts are not anticipated. Noise impacts as a result of construction would be temporary and intermittent.

Transportation: As discussed in the Traffic section of this document, the Project would not conflict with an applicable plan, ordinance or policy establishing measures of effectiveness for the performance of the circulation system. There will be temporary lane and road

closures during construction. Response times may be affected during construction. Cumulatively considerable impacts are not anticipated.

Tribal Cultural Resources: Although the Project is within the Torres-Martinez Desert Cahuilla Indians reservation and traditional use area, it is not anticipated to cause a substantial adverse change in the significance of a TCR with implementation of measures **CUL-1** through **CUL-3** and **TRBL-1** and **TRBL-2**. Cumulatively considerable impacts are not anticipated.

c) Less Than Significant. No substantial adverse effects on human beings, either directly or indirectly, are anticipated. Construction noise would be minimized through timing restrictions and a traffic control plan would be implemented to manage traffic movements and allow for emergency detour routes.

#### Avoidance, Minimization, and/or Mitigation Measures

Please see individual sections for related avoidance, minimization, and measures.

### **List of Preparers**

The following is a list of persons who participated in the Initial Study or prepared technical studies for this project.

#### **County of Riverside**

Jan Bulinski, Environmental Project Manager

Frances Segovia, Senior Transportation Planner

Don Copeland, Senior Transportation Planner

#### **Dokken Engineering**

Zach Liptak, Associate Environmental Planner. B.S. in Environmental Science; 10 years environmental planning experience. Contribution: Environmental Lead.

Namat Hosseinion, Environmental Manager. B.A. and M.A., Archaeology; 19 years environmental planning experience. Contribution: Environmental QA/QC.

Amy Dunay, Senior Environmental Planner/Archaeologist. M.A. in Archaeology; 12 years of experience in cultural resources/environmental planning. Contribution: Cultural and Tribal Cultural Resource Sections.

Aliana Hale, Environmental Planner. B.S. in Environmental Geoscience; 1 year environmental planning experience. Contribution: Author of IS/MND

Roberto Ramirez, Environmental Planner. B.S. in Environmental Studies; 3 years environmental planning experience. Contribution: Air Quality and Greenhouse Gases Sections.

### References

- California Air Resources Board. 2016. *Area Designations Maps/State and National*, <a href="http://www.arb.ca.gov/desig/adm/adm.htm">http://www.arb.ca.gov/desig/adm/adm.htm</a>
- California Air Resources Board. 2018 (accessed). *iADAM: Air Quality Data Statistics*, Palm Springs Fire Station site, <a href="http://www.arb.ca.gov/adam/index.html">http://www.arb.ca.gov/adam/index.html</a>
- California Air Resources Board. 2017. *Ambient Air Quality Standards*, <a href="http://www.arb.ca.gov/research/aaqs/aaqs2.pdf">http://www.arb.ca.gov/research/aaqs/aaqs2.pdf</a>
- California Department of Conservation, Division of Mines and Geology. 2000. A General Location Guide for Ultramafic Rocks in California Areas More Likely to Contain Naturally Occurring Asbestos, <a href="http://www.consrv.ca.gov">http://www.consrv.ca.gov</a>.
- California Department of Transportation. 2015. Surface Mining and Reclamation Act Mineral Lands Classification Data Portal, https://maps.conservation.ca.gov/cgs/informationwarehouse/mlc/.
- California Department of Transportation. 2003. Construction Site Best Management Practices (BMPs) Manual.
- California Department of Transportation. 2010. Standard Specifications.
- California Department of Transportation. 2013. CT-EMFAC2014, Version 6.0
- Dokken Engineering. Archaeological Survey Report, Thermal/Oasis Active Transportation Project (2022).
- Dokken Engineering. Farmland Impact Memorandum, Thermal/Oasis Active Transportation Project (2020).
- Dokken Engineering. Historic Property Survey Report, Thermal/Oasis Active Transportation Project (2022).
- Dokken Engineering. Initial Site Assessment for Hazardous Waste, Thermal/Oasis Active Transportation Project (2021).
- Dokken Engineering. Natural Environment Study, Thermal/Oasis Active Transportation Project (2020).
- Dokken Engineering. Visual Impact Assessment Memorandum, Thermal/Oasis Active Transportation Project (2020).

- Dokken Engineering. Water Quality Assessment Report, Thermal/Oasis Active Transportation Project (2020).
- Eastern Coachella Valley Area Plan. 2020. https://planning.rctlma.org/Portals/14/genplan/2020/ap/ECVAP 08042020.pdf
- Federal Highway Administration, 2004. FHWA Traffic Noise Model, Version 2.5
- Federal Highway Administration. 2012. *Interim Guidance Update on Mobile Source Air Toxic Analysis in NEPA*.
- General Plan for Riverside County. 2020. <a href="https://planning.rctlma.org/General-Plan-zoning/General-Plan">https://planning.rctlma.org/General-Plan-zoning/General-Plan.</a>
- Riverside County Climate Action Plan. 2019. < Riverside County Climate Action Plan>
- Riverside County Department of Transportation. 2018. Neighborhood Mobility Plan for the Communities of Thermal & Oasis. <a href="https://rctlma.org/Portals/7/documents/Trans%20Planning%20Docs/Thermal Oasis Mobility Plan Updated.pdf">https://rctlma.org/Portals/7/documents/Trans%20Planning%20Docs/Thermal Oasis Mobility Plan Updated.pdf</a>?ver=2020-06-23-153817-077&timestamp=1592952390402
- Riverside County Department of Transportation. 2020. Transportation Analysis Guidelines for Level of Service Vehicles Miles Traveled.
- Riverside County Transportation and Land Management Agency. 2003. Western Riverside County Multiple Species Habitat Conservation Plan, Volume I: The Plan, Parts 1 and 2.
- Sacramento Metropolitan Air Quality Management District. 2017. Roadway Construction Emissions Model, Version 8.1.0.
- South Coast Air Quality Management District. 2015. SCAQMD Air Quality Significance Thresholds.
- South Coast Air Quality Management District. *National Ambient Air Quality Standards (NAAQS)* and California Ambient Air Quality. February 2016. <a href="http://www.aqmd.gov/docs/default-source/clean-air-plans/air-quality-management-plans/naags-caags-feb2016.pdf">http://www.aqmd.gov/docs/default-source/clean-air-plans/air-quality-management-plans/naags-caags-feb2016.pdf</a>
- Southern California Association of Governments. 2016. 2016-2040 Regional Transportation Plan/Sustainable Communities Strategy.
- Riverside County Airport Land Use Comission. Riverside County Airport Land Use Compatibility Plan. October 2004.
- U.S. Climate Data. 2021. U.S. Climate Thermal, California. Available at: < https://www.usclimatedata.com/climate/thermal/california/united-states/usca1142> (accessed January 31, 2021).
- United States Geological Survey (USGS)

- 2020 Geology of the Coachella Valley and Salton Trough Region: <a href="http://geomaps.wr.usgs.gov/archive/socal/geology/coachella\_valley/index.html">http://geomaps.wr.usgs.gov/archive/socal/geology/coachella\_valley/index.html</a>
- South Coast Air Quality Management District. 2020. Annual Air Monitoring Netywork Plan. http://www.aqmd.gov/docs/default-source/clean-air-plans/air-quality-monitoring-network-plan-v2.pdf?sfvrsn=66

# Appendix A Mitigation Monitoring and Reporting Plan

Avoidance and Minimization Measures	Reporting	Reporting / Responsible	VERIFIC OF COME	
Avoidance and willingation weasures	Milestone	Party	Initials	Date
AIR QUALITY			•	
AQ-1: The Wind Erosion Control Best Management Practice (BMP) (WE-1) from Caltrans' Construction Site Best Management Practices Manual will be implemented as follows:		Contractor		
<ul> <li>Water shall be applied by means of pressure-type distributors or pipelines equipped with a spray system or hoses and nozzles that will ensure even distribution.</li> <li>All distribution equipment shall be equipped with a positive means of shutoff.</li> <li>Unless water is applied by means of pipelines, at least one mobile unit shall be available at all times to apply water or dust palliative to the project.</li> <li>If reclaimed water is used, the sources and discharge must meet California Department of Health Services water reclamation criteria and the Regional Water Quality Control Board requirements. Non-potable water shall not be conveyed in tanks or drain pipes that will be used to convey potable water and there shall be no connection between potable and non-potable supplies. Non-potable tanks, pipes and other conveyances shall be marked "NON-POTABLE WATER – DO NOT DRINK."</li> <li>Materials applied as temporary soil stabilizers and soil binders will also provide wind erosion control benefits.</li> </ul>				
BIOLOGICAL RESOURCES				
Jurisdictional Waters  BIO-1: Contract specifications will include the following BMPs, where applicable, to	During and after Construction	County of Riverside and Contractor		
reduce erosion during construction:  • Implementation of the Project shall require approval of a site-specific Storm Water Pollution Prevention Plan (SWPPP) or Water Pollution Control Program (WPCP) that would implement effective measures to protect regional water quality, which may include a hazardous spill prevention plan and additional erosion prevention techniques;		Contractor		

Avoidance and Minimization Measures		Reporting	Reporting / Responsible	VERIFICATION OF COMPLIANCE	
	Avoidance and willinization weasures	Milestone	Party	Initials	Date
	<ul> <li>Existing vegetation will be protected in place where feasible to provide an effective form of erosion and sediment control;</li> <li>Soil exposure must be minimized through the use of temporary BMPs, groundcover, and stabilization measures;</li> <li>The contractor must conduct periodic maintenance of erosion and sediment-control measures.</li> </ul>				
BIO-2:		Prior to and During Construction	Contractor		
BIO-3:	Equipment will be checked daily for leaks and will be well maintained to prevent lubricants and any other deleterious materials from entering waterways within the BSA.	Prior to Construction	Contractor		
BIO-4:	The 68 <sup>th</sup> Avenue riverine channel and 66 <sup>th</sup> Avenue canal shall be established as an Environmentally Sensitive Area (ESA). Prior to ground disturbance, the Project limits adjacent to the jurisdictional feature shall be marked off with high visibility orange fencing (ESA Fencing) to prevent encroachment into the ESA. Construction equipment, materials, and personnel shall not be permitted beyond the ESA fencing.	Prior to and During Construction	Contractor		
Burrowi	ing Owl	Prior to and During	Contractor and County of		
BIO-6:	Every individual working on the Project must attend a biological awareness training session delivered by a qualified biologist prior to working within the Project area. This training program shall include information regarding special status species, including the burrowing owl and Couch's spadefoot.  The training shall include species identification characteristics, BMPs to be	Construction	Riverside		
	implemented, project-specific avoidance measures that must be followed, and the steps necessary if the species is encountered at any time.				
BIO-7:	Prior to construction activities beginning, a preconstruction survey for burrowing owl in accordance with CDFW guidelines and the CVMSHCP must be conducted by a qualified biologist. The preconstruction survey should be conducted within a 500-foot buffer zone around the Project impact area and	Prior to and During Construction	Contractor and County of Riverside		

Avoidance and Minimization Measures	Reporting	Reporting / Responsible	VERIFICATION OF COMPLIANCE	
Avoidance and willimization weasures	Milestone	Party	Initials	Date
within 30 days before ground disturbing construction begins. If no burrows or burrowing owls are detected, no further avoidance or mitigation measures are required. If burrows are detected but determined to be inactive, exclusion methods will be implemented to prevent owls from occupying the burrows during Project activities. If burrowing owls are detected, a no-disturbance buff should be established and marked with high visibility ESA fencing. The no-disturbance buffer should be 250 feet during the breeding season (February 1 through August 31st) and 160 feet during the non-breeding season.	er			
BIO-8: If work is to occur during the breeding season (February 1st through August 31st), then occupied burrows will be protected by a buffer zone marked by hig visibility ESA fencing. The biologist shall consult with CDFW to determine the appropriate buffer size. If construction must occur within the approved buffer zone, then that work must be conducted outside of the breeding season unless the biologist determines that the birds have not begun egg laying or that juveniles have fledged the burrow and are capable of independent survival. To biologist may also coordinate with CDFW to determine if burrow relocation would be viable. If burrow relocation is determined to be appropriate, the biologist must prepare a burrowing owl relocation plan to be approved by CDF prior to relocation taking place.	Construction ss	Contractor and County of Riverside		
BIO-9: Prior to the start of construction activities, the Project limits in the vicinity of desert scrub vegetation associated with the 68th Avenue riverine channel and the 66th Avenue canal shall be marked with high visibility ESA fencing or staki to ensure construction will not further encroach into these habitats. The fencir shall be inspected by the Contractor before the start of each workday and maintained by the Contractor until completion of the Project. The Project biologist will periodically inspect the ESA to ensure sensitive locations remain undisturbed.	ing ng	Contractor and County of Riverside		
<b>BIO-10:</b> If a Couch's spadefoot is identified within Project limits all work must stop in t vicinity until the individual leaves the Project area of its own accord. If the Couch's spadefoot is found buried underground during ground disturbance activities or within water sources impacted during construction, an appropriate buffer and sound restrictions shall be determined in coordination with CDFW	Construction	Contractor and County of Riverside		

Avoidance and Minimization Measures	Reporting / Responsible	VERIFICATION OF COMPLIANCE		
Avoidance and willimization weasures	Milestone	Party	Initials	Date
and marked with high visibility ESA fencing.				
BIO-11: If removal of desert scrub vegetation is necessary for Project activities, vegetation will be trimmed rather than fully removed in areas, where feasible.	During Construction	Contractor and County of Riverside		
<b>BIO-12:</b> If removal of desert scrub vegetation is required for Project activities within the vicinity of water sources, the Project biologist must inspect the vegetation immediately prior to removal and must remain onsite during all vegetation clearing.	During Construction	Contractor and County of Riverside		
<b>BIO-13:</b> The Project biologist will periodically monitor construction within the vicinity of natural habitats, including desert scrub and riverine channels, to ensure that vegetation removal, BMPs, and all avoidance and minimization measures are properly constructed and followed.	During Construction	Contractor and County of Riverside		
BIO-14: If palm tree removal is required, prior to tree removal the Project biologist will conduct surveys to determine if the trees designated for removal are potentially suitable bat habitat. Potential "bat habitat trees" typically are mature trees with features such as dead palm fronds, open cavities, crevices or loose bark. If any such trees are to be removed, the Project biologist will monitor the two-step tree removal process, as outlined in BIO-15. Any "bat habitat trees" identified that are not to be removed will be protected in place with ESA fencing.	Prior to Construction	Contractor and County of Riverside		
BIO-15: To minimize direct mortality to any roosting bats, each date palm/palm tree requiring removal must be trimmed using a two-step process conducted over two consecutive days. Contractor will only trim the outermost fronds for each individual tree on the first day; innermost fronds shall not be trimmed. No more than 50% of the palm fronds will be removed from each tree during day 1. On the second day the remaining fronds on each tree must be removed.  All fronds must be manually removed/trimmed using chainsaws. No use of dozers, backhoes, cranes, or other heavy equipment is permitted. Should bats emerge during the tree trimming, trimming activities must temporarily cease at	Prior to Construction	Contractor and County of Riverside		

Avoidance and Minimization Measures	Reporting	Reporting / Responsible Party		
Avoidance and willinization weasures	Milestone		Initials	Date
the individual tree until bats are no longer actively emerging from the tree. A survey within 2 weeks of tree removal will be conducted to detect if bats are using trees for roosting. If bats are using trees for roosting, trees must be removed during March 1 – April 15 or August 31 – October 15.				
Invasive Species	During Construction	Contractor		
<b>BIO-16:</b> Prior to arrival at the Project site and prior to leaving the Project site, construction equipment that may contain invasive plants and/or seeds will be cleaned to reduce the spreading of noxious weeds.				
<b>BIO-17:</b> If hydroseed and plant mixes are used during or post-construction, plant species must consist of a biologist approved plant palate seed mix of native species sourced locally to the Project area.	During Construction	Contractor and County of Riverside		
BIO-18: Prior to vegetation removal or initial ground disturbance during the nesting bird season (February 1st through August 31st) a pre-construction nesting bird survey must be conducted by a Project biologist prior to the start of work. The nesting bird survey must include the Project area plus a 300-foot buffer. Within 3-5 days of the nesting bird survey, all areas surveyed by the biologist must be cleared by the contractor or a supplemental nesting bird survey is required. A minimum 300-foot no work buffer will be established around any active nests of a raptor species. A 100-foot no work buffer will be established around any active nests for other migratory birds. If an active nest is discovered during construction, the contractor must immediately stop work in the nesting area until the appropriate buffer is established. The contractor is prohibited from conducting work that could disturb the birds (as determined by a Project biologist and in coordination with wildlife agencies) in the buffer area until a qualified biologist determines the young have fledged. A reduced buffer can be established if determined appropriate by a Project biologist and approved by CDFW.	Prior to Construction	Contractor and County of Riverside		

Avoidance and Minimization Measures	Reporting	Reporting /	VERIFICATION OF COMPLIANCE	
Avoidance and willinization weasures	Milestone	Responsible Party	Initials	Date
General Wildlife	During Construction	Contractor		
<b>BIO-19:</b> The contractor must dispose of all food-related trash in closed containers and must remove it from the Project area each day during construction.  Construction personnel must not feed or attract wildlife to the Project area.				
<b>BIO-20:</b> The contractor must not apply rodenticide or herbicide within the BSA during construction.	During Construction	Contractor		
<b>BIO-21:</b> All construction crew members will allow subterranean wildlife enough time to escape initial clearing and grubbing activities.	During Construction	Contractor		
CULTURAL RESOURCES				
CR-1: Prior to commencement of construction activities, there will be a pre-construction meeting in which the construction staff, County designated archaeologist/consultant, and Resident Engineer (RE) will meet to conduct preconstruction archaeological resource sensitivity and awareness training. This meeting will ensure that all parties are aware of the sensitivity of the area, can identify potential archaeological resources encountered during construction, and understand the regulatory requirements and protocols relating to the inadvertent discovery of archaeological resources and/or human remains during ground disturbing activities. This training will be provided to all construction crew working on the Project, throughout the duration of the Project.	During Construction	Contractor and County of Riverside		
CR-2: If an archaeological resource(s) is discovered within the project footprint, ground disturbing activities shall be suspended 60 feet around the resource(s). An archaeologist, who meets the Secretary of Interior Standards for an archaeologist, shall assess the discovery, and if the discovery involves Native American cultural resources, the Torres-Martinez Desert Cahuilla Indians will be notified to assess the discovery. The archaeologist, a representative of the Torres-Martinez Desert Cahuilla Indians, the County of Riverside Transportation Department, and property owner, if applicable, shall confer regarding the identification, significance, and treatment of the resource. If the resource is determined to be a significant archaeological resource or a Tribal Cultural Resource, work shall not resume in the area until the appropriate avoidance, preservation, or mitigation effort has been completed. If the resource is determined to not be a significant archaeological resource or a Tribal Cultural Resource, then work can resume upon confirmation and approval of the	During Construction	Contractor and County of Riverside		

Avoidance and Minimization Measures	Reporting	Reporting / Responsible	VERIFIC OF COME	_
Avoidance and willimization weasures	Milestone	Party	Initials	Date
archaeologist, or the Torres-Martinez Desert Cahuilla Indians, should the discovery involve Native American cultural resources.				
CR-3: Section 5097.94 of the Public Resources Code and Section 7050.5 of the California Health and Safety Code protect Native American burials, skeletal remains and grave goods, regardless of age and provide method and means for the appropriate handling of such remains. If human remains are encountered, work should halt in that vicinity and the county coroner should be notified immediately. At the same time, an archaeologist should be contacted to evaluate the situation. If the human remains are of Native American origin, the coroner must notify the Native American Heritage Commission (NAHC) within 24 hours of such identification. Further provisions of PRC 5097.98 are to be followed as applicable.	During Construction	Contractor and County of Riverside		
GEOLOGY AND SOILS  GEO-1: The pre-construction training shall include a summary of the potential to encounter paleontological resources and provide information on identifying paleontological resources. If paleontological resources are encountered during ground-disturbing activities and excavations on the Project site, ground-disturbing activities will be temporarily redirected from the vicinity of the find. A Paleontologist will evaluate the resource, and if it determined to require protection, the paleontologist shall develop a plan of mitigation which shall include salvage excavation and removal of the find, removal of sediment from around the specimen (in the laboratory), research to identify and categorize the find, curation in the find a local qualified repository, and preparation of a report summarizing the find.	During Construction	Contractor and County of Riverside		
GREENHOUSE GAS EMISSIONS				
<b>CC-1:</b> The Project would incorporate the use of energy-efficient lighting, such as LED traffic signals. LED bulbs last five to six years, compared to the one-year average lifespan of the incandescent bulbs previously used. The LED bulbs themselves consume 10 percent of the electricity of traditional lights, which will also help reduce the Project's CO <sub>2</sub> emissions.	Prior to and During Construction	Contractor and County of Riverside		
HAZARDS AND HAZARDOUS WASTE		T =		Т
<ul> <li>HAZ-1: As is the case for any project that proposes excavation, the potential exists for unknown hazardous contamination to be revealed during project construction.</li> <li>If soil contaminated by hazardous waste is discovered during construction,</li> </ul>	During Construction	County of Riverside and Contractor		

Avoidance and Minimization Measures		Reporting	Reporting / Responsible	VERIFICATION OF COMPLIANCE		
	Avoidance and minimization measures	Milestone	Party	Initials	Date	
	proper hazardous waste handling and emergency procedures under 40 CFR § 262 and Division 4.5 of Title 22 CA Code of Regs shall be followed.					
HAZ-2:	recommended that testing and removal requirements for yellow striping and pavement marking materials be performed in accordance with Caltrans Standard Special Provisions for REMOVE TRAFFIC STRIPE AND PAVEMENT MARKINGS.	During Construction	County of Riverside and Contractor			
HAZ-3:	Any leaking transformers observed during the course of the Project should be considered a potential polychlorinated biphenyl (PCB) hazard. A detailed inspection of individual electrical transformers was not conducted for this Phase I Environmental Site Assessment. However, should leaks from electrical transformers (that will either remain within the construction limits or will require removal and/or relocation) be encountered during construction, the transformer fluid should be sampled and analyzed by qualified personnel for detectable levels of PCB's. Should PCBs be detected, the transformer should be removed and disposed of in accordance with Title 22, Division 4.5 of the California Code of Regulations and any other appropriate regulatory agency. Any stained soil encountered below electrical transformers with detectable levels of PCB's should also be handled and disposed of in accordance with Title 22, Division 4.5 of the California Code of Regulations and any other appropriate regulatory agency.	During Construction	County of Riverside and Contractor			
	Any chemically treated wood must be treated as TWW and disposed of as hazardous waste. For the TWW, the DTSC regulations §66261.9.5 provide alternative management standards (AMS) for TWW. Caltrans 2015 Special Standard Provision (SSP) for TWW, SSP 14-11.14, is based on DTSCs AMS regulations. This SSP directs the Contractor to follow the AMS including providing training to all personnel that may come in contact with TWW. This training must include, at a minimum, safe handling, sorting and segregating, storage, labeling (including date), and proper disposal methods.	During Construction	County of Riverside and Contractor			
HAZ-5:	Perform an ADL investigation in areas with exposed soil in the construction area within 50 ft of the Project area to determine the possible presence and levels of ADL from motor vehicle exhaust emissions. This investigation should be implemented before construction and documented as part of the Phase II ISA.	Prior to Construction	County of Riverside			

Avoidance and Minimization Measures	Reporting	Reporting / Responsible	VERIFICATION OF COMPLIANC		
Avoidance and willimization weasures	Milestone	Party	Initials	Date	
HAZ-6: A Site Investigation is recommended for asbestos, ACMs, or lead-based paints in the existing bridges and/or culverts that will be potentially disturbed during construction. This investigation should be implemented during Final Design/PS&E and documented as part of the Phase II ISA. Any results would be included in the bid documents before construction.	Prior to Construction	County of Riverside			
NOISE	<u> </u>				
NOI-1: The Contractor shall abide by the following for construction activities:	During Construction	County of Riverside and			
<ul> <li>Equip an internal combustion engine with the manufacturer-recommended muffler.</li> </ul>	t l	Contractor			
Do not operate an internal combustion engine on the job site without the appropriate muffler.					
TRANSPORTATION/TRAFFIC					
<b>TRA-1</b> : Temporary impacts to traffic flow as a result of construction activities would be minimized through construction phasing and signage. If it is determined that detours would be necessary due to road closures during construction for a period of longer than 5 days, a traffic management plan (TMP) would be prepared.	Prior to and During Construction	County of Riverside and Contractor			

Mitigation Magazza	Reporting	Reporting /	VERIFIC OF COMP	_
Mitigation Measures	Milestone	Responsible Party	Initials	Date
BIOLOGICAL RESOURCES				
BIO-5: The Project will obtain a Section 401 Water Quality Certification from the Regional Water Quality Control Board and/or U.S. Environmental Protection Agency, for impacts within tribal lands, Section 404 Nationwide Permit from the U.S. Army Corps of Engineers, and a Section 1602 Lake and Streambed Alteration Agreement from the California Department of Fish and Wildlife. Permanent impacts will require compensatory mitigation for jurisdictional waters. Compensation can be a combination of enhancement, restoration, and/or rehabilitation. Compensation can also occur through the purchase of credits through a local in-lieu fee program or other agency-approved mitigation provider of federal and state jurisdictional water resources. Final mitigation ratios and mitigation types will be determined during the permitting process.	Prior to Construction	County of Riverside		
TRIBAL CULTURAL RESOURCES				
TRBL-1: The Torres-Martinez Desert Cahuilla Indians will be notified by the County of Riverside Transportation Department of the anticipated construction schedule so that the Torres-Martinez Desert Cahuilla Indians have the opportunity to schedule and provide a Tribal monitor to observe grading activities within the areas identified by the Torres-Martinez Desert Cahuilla Indians Cultural Committee as sensitive for subsurface indigenous resources. These areas consist of the following: <ul> <li>Harrison Street, between the northern limit of the Project and 66<sup>th</sup> Avenue</li> <li>Harrison Street, between Polk Street and 70<sup>th</sup> Avenue</li> <li>Harrison Street, near its intersection with Middleton Street</li> <li>Harrison Street, at its intersection with 68<sup>th</sup> Avenue</li> <li>66<sup>th</sup> Avenue, between Harrison Street and Filmore Street</li> <li>Middleton Street, between Harrison Street and Tyler Street</li> </ul>	During Construction	Contractor and County of Riverside		
TRBL-2: In the event that Native American cultural resources are inadvertently discovered during the course of grading for this Project within land owned by the Torres-Martinez Desert Cahuilla Indians, the County of Riverside Transportation Department shall relinquish ownership of all cultural resources to the Torres-Martinez Desert Cahuilla Indians, including sacred items, burial goods, and all archaeological artifacts and non-human remains. If cultural resources are discovered outside of land owned by the Torres-Martinez Desert Cahuilla	During Construction	Contractor and County of Riverside		

Mitigation Measures	Reporting	Reporting / Responsible	VERIFICATION OF COMPLIANCE		
Willigation Weasures	Milestone	Party	Initials	Date	
Indians, the County of Riverside Transportation Department shall coordinate redeposition or relinquishment of the artifacts with the Torres-Martinez Desert Cahuilla Indians and the landowner.					

### Appendix B Air Quality Road Construction Emissions Model

### Road Construction Emissions Model, Version 9.0.0

Daily Emiss	ion Estimates for -> T	Thermal Oasis Active	Transportation		Total	Exhaust	Fugitive Dust	Total	Exhaust	Fugitive Dust					
Project Phases (Pounds)		ROG (lbs/day)	CO (lbs/day)	NOx (lbs/day)	PM10 (lbs/day)	PM10 (lbs/day)	PM10 (lbs/day)	PM2.5 (lbs/day)	PM2.5 (lbs/day)	PM2.5 (lbs/day)	SOx (lbs/day)	CO2 (lbs/day)	CH4 (lbs/day)	N2O (lbs/day)	CO2e (lbs/day)
Grubbing/Land Clearing		2.76	21.22	20.28	15.96	0.96	15.00	3.95	0.83	3.12	0.05	4,436.72	0.74	0.08	4,479.67
Grading/Excavation		6.81	56.39	63.77	17.80	2.80	15.00	5.61	2.49	3.12	0.13	11,918.20	3.03	0.16	12,040.79
Drainage/Utilities/Sub-Grade		4.75	40.44	39.54	16.86	1.86	15.00	4.79	1.67	3.12	0.09	7,946.21	1.35	0.12	8,014.48
Paving		3.10	28.76	23.08	1.24	1.24	0.00	1.07	1.07	0.00	0.06	5,085.80	0.91	0.09	5,135.40
Maximum (pounds/day)		6.81	56.39	63.77	17.80	2.80	15.00	5.61	2.49	3.12	0.13	11,918.20	3.03	0.16	12,040.79
Total (tons/construction project)		0.34	2.85	2.96	0.98	0.14	0.84	0.30	0.12	0.18	0.01	577.83	0.13	0.01	583.42
Notes:	Project Start Year ->	2022													

Project Start Year -> 2022

Project Length (months) -> 6

Total Project Area (acres) -> 197

Maximum Area Disturbed/Day (acres) -> 2

Water Truck Used? -> Yes

Total Material Imported/Exported Daily VMT (miles/day) Volume (yd<sup>3</sup>/day) Soil Asphalt Soil Hauling Asphalt Hauling Worker Commute Water Truck Grubbing/Land Clearing 0 40 663 Grading/Excavation 0 0 2,160 40 0 Drainage/Utilities/Sub-Grade 0 0 0 1,920 40 342 40 1,760

PM10 and PM2.5 estimates assume 50% control of fugitive dust from watering and associated dust control measures if a minimum number of water trucks are specified.

Total PM10 emissions shown in column F are the sum of exhaust and fugitive dust emissions shown in columns G and H. Total PM2.5 emissions shown in Column I are the sum of exhaust and fugitive dust emissions shown in columns J and K. CO2e emissions are estimated by multiplying mass emissions for each GHG by its global warming potential (GWP), 1, 25 and 298 for CO2, CH4 and N2O, respectively. Total CO2e is then estimated by summing CO2e estimates over all GHGs.

Total Emission Estimates by Phase for	-> Thermal Oasis Active	Transportation		Total	Exhaust	Fugitive Dust	Total	Exhaust	Fugitive Dust					
Project Phases (Tons for all except CO2e. Metric tonnes for CO2e)	ROG (tons/phase)	CO (tons/phase)	NOx (tons/phase)	PM10 (tons/phase)	PM10 (tons/phase)	PM10 (tons/phase)	PM2.5 (tons/phase)	PM2.5 (tons/phase)	PM2.5 (tons/phase)	SOx (tons/phase)	CO2 (tons/phase)	CH4 (tons/phase)	N2O (tons/phase)	CO2e (MT/phase)
Grubbing/Land Clearing	0.02	0.14	0.13	0.11	0.01	0.10	0.03	0.01	0.02	0.00	29.28	0.00	0.00	26.82
Grading/Excavation	0.18	1.49	1.68	0.47	0.07	0.40	0.15	0.07	0.08	0.00	314.64	0.08	0.00	288.38
Drainage/Utilities/Sub-Grade	0.11	0.93	0.91	0.39	0.04	0.35	0.11	0.04	0.07	0.00	183.56	0.03	0.00	167.95
Paving	0.03	0.28	0.23	0.01	0.01	0.00	0.01	0.01	0.00	0.00	50.35	0.01	0.00	46.12
Maximum (tons/phase)	0.18	1.49	1.68	0.47	0.07	0.40	0.15	0.07	0.08	0.00	314.64	0.08	0.00	288.38
Total (tons/construction project)	0.34	2.85	2.96	0.98	0.14	0.84	0.30	0.12	0.18	0.01	577.83	0.13	0.01	529.27

PM10 and PM2.5 estimates assume 50% control of fugitive dust from watering and associated dust control measures if a minimum number of water trucks are specified.

Total PM10 emissions shown in column F are the sum of exhaust and fugitive dust emissions shown in columns G and H. Total PM2.5 emissions shown in Column I are the sum of exhaust and fugitive dust emissions shown in columns J and K.

CO2e emissions are estimated by multiplying mass emissions for each GHG by its global warming potential (GWP), 1, 25 and 298 for CO2, CH4 and N2O, respectively. Total CO2e is then estimated by summing CO2e estimates over all GHGs.

The CO2e emissions are reported as metric tons per phase.

# Appendix C NRCS-CPA-106 Form

(Rev. 1-91)

### FARMLAND CONVERSION IMPACT RATING FOR CORRIDOR TYPE PROJECTS

PART I (To be completed by Federal Agency)			3. Date <b>2/2/2</b>	of Land Evaluation	Request		4. Sheet 1 c	of	
1. Name of Project Thermal Oasis Active Transportation Project			5. Federal Agency Involved Caltrans						
2. Type of Project Multi-Use Path and Sidewalks				6. County and State Riverside, CA					
PART II (To be completed by NRCS)			1. Date Request Received by NRCS 2/22/21			2. Person Completing Form Peter Fahnestock			
<ol> <li>Does the corridor contain prime, unique statewide or local important farmland?</li> <li>(If no, the FPPA does not apply - Do not complete additional parts of this form</li> </ol>			YES IVI NO I I			4. Acres Irrigated Average Farm Size 99			
5. Major Crop(s)  vegetables, melons, livestock, poultry, orch  6. Farmable Land in Gover  Acres: 937,530			nment Jurisdiction % 19.9		7. Amount of Farmland As Defined in FPPA Acres: 713,559 % 15.1				
8. Name Of Land Evaluation System <b>Storie</b>	Used	9. Name of Local <b>None</b>	Site Asse	essment System	nent System 10. Date Land Evaluation Returned by NRCS 2/24/21				
PART III (To be completed by Federal Agency)				Alternative Corridor For Segment  Corridor A					
A. Total Acres To Be Converted Directly				18.1					
B. Total Acres To Be Converted Indirectly, Or To Receive Services				1.7					
C. Total Acres In Corridor				195					
PART IV (To be completed by I	NRCS) Land Evaluati	on Information							
A. Total Acres Prime And Unique Farmland				16.9					
B. Total Acres Statewide And Local Important Farmland				2.9					
C. Percentage Of Farmland in County Or Local Govt. Unit To Be Converted				0.002					
D. Percentage Of Farmland in Govt. Jurisdiction With Same Or Higher Relative Va				19.3					
PART V (To be completed by NRCS) Land Evaluation Information Criterion value of Farmland to Be Serviced or Converted (Scale of 0 - 100 Points)				88					
	· · · · · · · · · · · · · · · · · · ·	T T	laximum						
PART VI (To be completed by Federal Agency) Corridor Assessment Criteria (These criteria are explained in 7 CFR 658.5(c))									
			Points	14				+	
Area in Nonurban Use     Perimeter in Nonurban Use			15 10	9	<u> </u>			+	
Perimeter in Nonurban Use     Percent Of Corridor Being Farmed			20	19					
Percent Of Corridor Being Farmed     Protection Provided By State And Local Government			20	20					
Protection Provided by State And Local Government     Size of Present Farm Unit Compared To Average			10	5					
Size of Present Farm Only Compared to Average     Creation Of Nonfarmable Farmland			25	0				1	
Creation Of Nonfarmable Farmland     Availablility Of Farm Support Services			5	5					
Non-Farm Investments  8. On-Farm Investments			20	15				1	
On-Farm investments     Effects Of Conversion On Farm Support Services			25	0				+	
Compatibility With Existing Agricultural Use			10	1				<del> </del>	
TOTAL CORRIDOR ASSESSMENT POINTS			160	88	0		0	0	
PART VII <i>(To be completed by F</i>	ederal Agency)								
Relative Value Of Farmland (From Part V)			100	88	0		0	0	
Total Corridor Assessment (From Part VI above or a local site assessment)			160	88	0		0	0	
TOTAL POINTS (Total of above 2 lines)			260	176	0		0	0	
1. Corridor Selected:	Total Acres of Farm     Converted by Proje		Date Of	Selection:	4. Was A Local Site Assessment Used?				
Corridor A 19.8			3/2/21			YES NO 🗹			
5. Reason For Selection:  Corridor A was selected a	nd no alternative c	orridors were a	analvze	ed as the proied	ct area i	s surro	unded by prim	e farmland	

Corridor A was selected and no alternative corridors were analyzed as the project area is surrounded by prime farmland and any design changes would continue to impact prime farmlands. Due to the surrounding lands all being mapped as prime farmlands as well, avoidance alternatives are not feasible for the project. Evaluation of the proposed multi-modal trail and sidewalk improvements indicate the proposed project features are not anticipated to adversely impact farmlands.

Signature of Person Completing this Part:	Zach Liptak	DATE <b>3/2/21</b>
NOTE: Complete a form for each seg	ment with more than one Alternate Corridor	

#### **CORRIDOR - TYPE SITE ASSESSMENT CRITERIA**

The following criteria are to be used for projects that have a linear or corridor - type site configuration connecting two distant points, and crossing several different tracts of land. These include utility lines, highways, railroads, stream improvements, and flood control systems. Federal agencies are to assess the suitability of each corridor - type site or design alternative for protection as farmland along with the land evaluation information.

How much land is in nonurban use within a radius of 1.0 mile from where the project is intended? More than 90 percent - 15 points 90 to 20 percent - 14 to 1 point(s) Less than 20 percent - 0 points

How much of the perimeter of the site borders on land in nonurban use? More than 90 percent - 10 points 90 to 20 percent - 9 to 1 point(s) Less than 20 percent - 0 points

How much of the site has been farmed (managed for a scheduled harvest or timber activity) more than five of the last 10 years? More than 90 percent - 20 points 90 to 20 percent - 19 to 1 point(s)

Less than 20 percent - 0 points

Is the site subject to state or unit of local government policies or programs to protect farmland or covered by private programs to protect farmland?

Site is protected - 20 points Site is not protected - 0 points

Is the farm unit(s) containing the site (before the project) as large as the average - size farming unit in the County? (Average farm sizes in each county are available from the NRCS field offices in each state. Data are from the latest available Census of Agriculture, Acreage or Farm Units in Operation with \$1,000 or more in sales.) As large or larger - 10 points

Below average - deduct 1 point for each 5 percent below the average, down to 0 points if 50 percent or more below average - 9 to 0 points

If the site is chosen for the project, how much of the remaining land on the farm will become non-farmable because of interference with land patterns?

Acreage equal to more than 25 percent of acres directly converted by the project - 25 points

Acreage equal to between 25 and 5 percent of the acres directly converted by the project - 1 to 24 point(s)

Acreage equal to less than 5 percent of the acres directly converted by the project - 0 points

Does the site have available adequate supply of farm support services and markets, i.e., farm suppliers, equipment dealers, processing and storage facilities and farmer's markets?

All required services are available - 5 points

Some required services are available - 4 to 1 point(s)

No required services are available - 0 points

Does the site have substantial and well-maintained on-farm investments such as barns, other storage building, fruit trees and vines, field terraces, drainage, irrigation, waterways, or other soil and water conservation measures?

High amount of on-farm investment - 20 points Moderate amount of on-farm investment - 19 to 1 point(s)

No on-farm investment - 0 points

Would the project at this site, by converting farmland to nonagricultural use, reduce the demand for farm support services so as to jeopardize the continued existence of these support services and thus, the viability of the farms remaining in the area? Substantial reduction in demand for support services if the site is converted - 25 points

Some reduction in demand for support services if the site is converted - 1 to 24 point(s)

No significant reduction in demand for support services if the site is converted - 0 points

Is the kind and intensity of the proposed use of the site sufficiently incompatible with agriculture that it is likely to contribute to the eventual conversion of surrounding farmland to nonagricultural use?

Proposed project is incompatible to existing agricultural use of surrounding farmland - 10 points

Proposed project is tolerable to existing agricultural use of surrounding farmland - 9 to 1 point(s)

Proposed project is fully compatible with existing agricultural use of surrounding farmland - 0 points

Appendix D

CNDDB, USFWS, CNPS, and CDFW Special Status Species Table



### California Department of Fish and Wildlife California Natural Diversity Database



**Query Criteria:** 

Quad<span style='color:Red'> IS </span>(Myoma (3311673)<span style='color:Red'> OR </span>West Berdoo Canyon (3311672)<span style='color:Red'> OR </span>Rockhouse Canyon (3311671)<span style='color:Red'> OR </span>La Quinta (3311663)<span style='color:Red'> OR </span>Indio (3311662)<span style='color:Red'> OR </span>Thermal Canyon (3311661)<span style='color:Red'> OR </span>Martinez Mtn. (3311653)<span style='color:Red'> OR </span>Valerie (3311652)<span style='color:Red'> OR </span>Mecca (3311651))

Species	Element Code	Federal Status	State Status	Global Rank	State Rank	Rare Plant Rank/CDFW SSC or FP
Abrams' spurge	PDEUP0D010	None	None	G4	S2	2B.2
Euphorbia abramsiana						
Algodones euparagia	IIHYMBC010	None	None	G1G2	S1S2	
Euparagia unidentata						
American badger	AMAJF04010	None	None	G5	S3	SSC
Taxidea taxus						
Arizona spurge	PDEUP0D060	None	None	G5	S3	2B.3
Euphorbia arizonica						
black skimmer	ABNNM14010	None	None	G5	S2	SSC
Rynchops niger						
black-crowned night heron	ABNGA11010	None	None	G5	S4	
Nycticorax nycticorax						
black-tailed gnatcatcher	ABPBJ08030	None	None	G5	S3S4	WL
Polioptila melanura						
Booth's evening-primrose	PDONA03052	None	None	G5T4	S3	2B.3
Eremothera boothii ssp. boothii						
burrowing owl	ABNSB10010	None	None	G4	S3	SSC
Athene cunicularia						
California ayenia	PDSTE01020	None	None	G4	S3	2B.3
Ayenia compacta						
California ditaxis	PDEUP08050	None	None	G5T3T4	S2?	3.2
Ditaxis serrata var. californica						
California marina	PDFAB2F031	None	None	G2G3T1T2	S2?	1B.3
Marina orcuttii var. orcuttii						
Casey's June beetle	IICOLX5010	Endangered	None	G1	S1	
Dinacoma caseyi						
chaparral sand-verbena	PDNYC010P1	None	None	G5T2?	S2	1B.1
Abronia villosa var. aurita						
cheeseweed owlfly (cheeseweed moth lacewing)	IINEU04010	None	None	G1G3	S2	
Oliarces clara						
Coachella giant sand treader cricket	IIORT22020	None	None	G1G2	S1S2	
Macrobaenetes valgum						
Coachella Valley fringe-toed lizard	ARACF15010	Threatened	Endangered	G1Q	S1	
Uma inornata						
Coachella Valley milk-vetch	PDFAB0FB97	Endangered	None	G5T1	S1	1B.2
Astragalus lentiginosus var. coachellae						



## California Department of Fish and Wildlife California Natural Diversity Database



Species	Element Code	Federal Status	State Status	Global Rank	State Rank	Rare Plant Rank/CDFW SSC or FP
Colorado Valley woodrat	AMAFF08031	None	None	G5T3T4	S1S2	
Neotoma albigula venusta						
Couch's spadefoot	AAABF01020	None	None	G5	S2	SSC
Scaphiopus couchii						
Cove's cassia	PDFAB491X0	None	None	G5	S3	2B.2
Senna covesii						
Crissal thrasher	ABPBK06090	None	None	G5	S3	SSC
Toxostoma crissale						
Deep Canyon snapdragon	PDSCR2R010	None	None	G4G5	S1	2B.3
Pseudorontium cyathiferum						
desert bighorn sheep	AMALE04013	None	None	G4T4	S3	FP
Ovis canadensis nelsoni						
Desert Fan Palm Oasis Woodland	CTT62300CA	None	None	G3	S3.2	
Desert Fan Palm Oasis Woodland						
desert pupfish	AFCNB02060	Endangered	Endangered	G1	S1	
Cyprinodon macularius						
desert slender salamander	AAAAD02042	Endangered	Endangered	G4T1	S1	
Batrachoseps major aridus						
desert spike-moss	PPSEL010G0	None	None	G4	S2S3	2B.2
Selaginella eremophila						
desert tortoise	ARAAF01012	Threatened	Threatened	G3	S2S3	
Gopherus agassizii						
Earthquake Merriam's kangaroo rat	AMAFD03144	None	None	G5T2?	S1S2	
Dipodomys merriami collinus						
ferruginous hawk	ABNKC19120	None	None	G4	S3S4	WL
Buteo regalis						
flat-seeded spurge	PDEUP0D1X0	None	None	G3	S1	1B.2
Euphorbia platysperma						
flat-tailed horned lizard	ARACF12040	None	None	G3	S2	SSC
Phrynosoma mcallii						
glandular ditaxis	PDEUP080L0	None	None	G3G4	S2	2B.2
Ditaxis claryana						
gravel milk-vetch	PDFAB0F7R0	None	None	G4G5	S2	2B.2
Astragalus sabulonum						
great blue heron	ABNGA04010	None	None	G5	S4	
Ardea herodias						
great egret	ABNGA04040	None	None	G5	S4	
Ardea alba				0-	0.4	
gull-billed tern	ABNNM08010	None	None	G5	S1	SSC
Gelochelidon nilotica	BBB			00	00	40.5
Harwood's eriastrum	PDPLM030B1	None	None	G2	S2	1B.2
Eriastrum harwoodii						



## California Department of Fish and Wildlife California Natural Diversity Database



Species         Elemet Code         Federal Status         State Status         Global Rank         State Rank         SSC of SS	Species	Element Code	Federal Status	State Status	Global Rank	State Rank	Rare Plant Rank/CDFW SSC or FP
Wisilizenia refracta ssp. refracta	•						
jumper metallic wood-boring beetle         IICOLX9100         None         None         G1         S1           Jumper metallic wood-boring beetle         IICOLX1100         None         None         G1         S1           Knull's metallic wood-boring beetle         IICOLX1100         None         None         G1         S1           Latingalius preussil var laxiflorus         PDPLMOH010         None         None         G3         S3         1B.2           Latinner's woodland-gilla         PDPLMOH010         None         None         G3         S3         SSC           Sattugilia latimeri         Le Contes thrasher         ABBRK06100         None         None         G4         S3         SSC           Toxostorma lecoriei         Ilittle-leaf elephant tree         PDBUR01020         None         None         G4         S2         2B.3           Bussen microphylla         Ilittle-leaf elephant tree         PDBUR01020         None         None         G4         S4         SSC           Bussen microphylla         ABBR01030         None         None         G4         S4         SSC           Bussen microphylla         AMACC10101         None         None         G5         S2         B2         B.5 <tr< td=""><td>•</td><td>1 DC1 1 090 13</td><td>None</td><td>NOTIC</td><td>0313:</td><td>31</td><td>20.2</td></tr<>	•	1 DC1 1 090 13	None	NOTIC	0313:	31	20.2
Muniperalia mirabilis   Muniperalia   Muniperalia mirabilis   Muniperalia mirabilis   Muniperalia mi	·	IICOL X9010	None	None	G1	S1	
		IIOOLX3010	None	None	O1	01	
	•	IICOLX1100	None	None	G1	S1	
Lanceaster milk-vetch         PDFAB0F721         None         None         G4T2         S1         1B.1           Astragalus preussii var. laxiflorus         PDPLMOH010         None         None         G3         S3         1B.2           Saltuglia latimeri         Le Conte's thrasher         ABPBK06100         None         None         G4         S3         SSC           Toxostoma lecontei         Le Conte's thrasher         ABPBK06100         None         None         G4         S2         2B.3           Bursera microphylla         BURSera microphylla         Onne         None         G4         S2         2B.3           Idea und vicianus         ABPBR01030         None         None         G4         S4         SSC           Latinis Iudovicianus         PDASTA1010         None         None         G4         S4         SSC           Latinis Iudovicianus         PDASTA1010         None         None         G2         S2         1B.2           Mecca-aster         PDASTA1010         None         None         G4         S3         SSC           Jamili Idad         AMACC10010         None         None         G5         S3         SSC           Pallid Springs pocket mouse <t< td=""><td>_</td><td>11002/11100</td><td>110110</td><td>110110</td><td>0.</td><td>01</td><td></td></t<>	_	11002/11100	110110	110110	0.	01	
	•	PDFAB0F721	None	None	G4T2	S1	1B.1
Le Conte's thrasher	Astragalus preussii var. laxiflorus						
Le Conte's thrasher	Latimer's woodland-gilia	PDPLM0H010	None	None	G3	S3	1B.2
	_						
Italie-leaf elephant tree   PDBUR01020   None   None   G4   S2   28.3     Bursera microphylla     Ioggerhead shrike   ABPBR01030   None   None   None   G4   S4   SSC     Lanius ludovicianus     Mecca-aster   Xylorhiza cognata     narrow-leaf sandpaper-plant   PDL0A04010   None   None   G4   S3   S2   B.3     Petalonyx linearis     pallid bat   AMACC10010   None   None   G5   S3   SSC     Artrozous pallidus     pallid San Diego pocket mouse   AMAFD05032   None   None   G5734   S3S4   SSC     Perognathus longimembris bangsi     Palm Springs pocket mouse   AMAFD01043   None   None   G572   S2   SSC     Perognathus longimembris bangsi     Palm Springs round-tailed ground squirrel   AMAFD05032   Endangered   Threatened   G473Q   S2   SSC     Xerospermophilus teredicaudus chlorus     Peninsular bighorn sheep DPS   AMALE04012   Endangered   Threatened   G473Q   S2   FP     Pocketed free-tailed bat   AMACD04010   None   None   G5   S4   WL     Palco mexicanus     prairie falcon   ABNKD06090   None   None   G5   S4   WL     Falco mexicanus     purple stemodia durantifolia   Rau's jaffueliobryum moss   NBMUS97010   None   None   G4   S2   S2   S8     Rau's jaffueliobryum moss   NBMUS97010   None   None   G4   S2   S2   S8     Jaffueliobryum raui   Trazorback sucker   AFCJC11010   Endangered   Endangered   G1   S1S2   FP	Le Conte's thrasher	ABPBK06100	None	None	G4	S3	SSC
Bursera microphylla     Ioggerhead shrike	Toxostoma lecontei						
Mecca-aster	little-leaf elephant tree	PDBUR01020	None	None	G4	S2	2B.3
Lanius ludovicianus         Mecca-aster         PDASTA1010         None         None         G2         S2         18.2           Xylorhiza cognata         PDLOA04010         None         None         G4         S3?         28.3           Patalonyx linearis         Patalonyx linearis         Patalonyx linearis         None         None         G5         S3         SSC           Antrozous pallidus         AMACC10010         None         None         G5134         S384         SSC           Antrozous pallidus         AMAFD05032         None         None         G5734         S384         SSC           Chaetodipus fallax pallidus         AMAFD05032         None         None         G572         S2         SSC           Palm Springs pocket mouse         AMAFD01043         None         None         G572         S2         SSC           Percognathus longimembris bangsi         Palm Springs round-tailed ground squirrel         AMAFB05161         None         None         G572Q         S2         SSC           Perimsular bighorn sheep DPS         AMALE04012         Endangered         Threatened         G473Q         S2         FP           Dovis canadensis nelsoni pop. 2         Pocketed free-tailed bat         AMACD04010         None </td <td>Bursera microphylla</td> <td></td> <td></td> <td></td> <td></td> <td></td> <td></td>	Bursera microphylla						
Mecca-aster         PDASTA1010         None         None         G2         S2         18.2           Xylorhiza cognata         narrow-leaf sandpaper-plant         PDLOA04010         None         None         G4         S3?         28.3           Petalonyx linearis         Patalonyx linearis         None         None         G5         S3         SSC           Antozous pallidus         AMACC10010         None         None         G5734         S3S4         SSC           Palm Springs pocket mouse         AMAFD05032         None         None         G572         S2         SSC           Palm Springs pocket mouse         AMAFD01043         None         None         G572         S2         SSC           Palm Springs pround-tailed ground squirrel         AMAFB05161         None         None         G572Q         S2         SSC           Vaerospermophilus tereticaudus chlorus         Peninsular bighorn sheep DPS         AMALE04012         Endangered         Threatened         G473Q         S2         FP           Ovis canadensis nelsoni pop. 2         Pocketed free-tailed bat         AMACD04010         None         None         G4         S3         SSC           Nyctinomops femorosaccus         ABNKD06090         None         None <td>loggerhead shrike</td> <td>ABPBR01030</td> <td>None</td> <td>None</td> <td>G4</td> <td>S4</td> <td>SSC</td>	loggerhead shrike	ABPBR01030	None	None	G4	S4	SSC
Xylorhiza cognata         PDLOA04010         None         None         G4         S3?         2B.3           Petalonyx linearis         PBLOA04010         None         None         G5         S3         SSC           pallid bat         AMACC10010         None         None         G5T34         S3A         SSC           Antrozous pallidus         AMAFD05032         None         None         G5T34         S3S4         SSC           Palm Springs pocket mouse         AMAFD01043         None         None         G5T2         S2         SSC           Palm Springs pocket mouse         AMAFD01043         None         None         G5T2         S2         SSC           Palm Springs round-talled ground squirrel         AMAFB05161         None         None         G5T2Q         S2         SSC           Verospermophilus tereticaudus chlorus         Peninsular bighorn sheep DPS         AMALE04012         Endangered         Threatened         G4T3Q         S2         FP           Ovis canadensis nelsoni pop. 2         Pocketed free-talled bat         AMACD04010         None         None         G4         S3         SSC           Interest along memorisaccus         ABNKD06090         None         None         G5         S4	Lanius Iudovicianus						
Patlalonyx linearis  pallid bat AMACC10010 None None G5 S3 SSC  Antrozous pallidus  pallid San Diego pocket mouse Chaetodipus fallax pallidus  Palm Springs pocket mouse AMAFD05032 None None G5734 S3S4 SSC  Perognathus longimembris bangsi  Palm Springs round-tailed ground squirrel Xerospermophilus tereticaudus chlorus  Peninsular bighorn sheep DPS AMALE04012 Endangered Threatened G473Q S2 FP  Ovis canadensis nelsoni pop. 2  pocketed free-tailed bat None None G5 S4 S4 WL  Falco mexicanus  prairie falcon  Falco mexicanus  purple stemodia durantifolia  Rau's jaffueliobryum moss  Jaffueliobryum raui  razorback sucker AMAFC10110 Endangered Endangered G1 S152 FP	Mecca-aster	PDASTA1010	None	None	G2	S2	1B.2
Petalonyx linearis  pallid bat AMACC10010 None None G5 S3 S5 S5 S5 Antrozous pallidus  pallid San Diego pocket mouse AMAFD05032 None None G5734 S354 S5 Chaetodipus fallax pallidus  Palm Springs pocket mouse AMAFD01043 None None G572 S2 S5 S5 Perognathus longimembris bangsi  Palm Springs round-tailed ground squirrel AMAFB05161 None None G572Q S2 S5 S5 Xerospermophilus tereticaudus chlorus  Peninsular bighorn sheep DPS AMALE04012 Endangered Threatened G473Q S2 FP Ovis canadensis nelsoni pop. 2  pocketed free-tailed bat AMACD04010 None None G5 S4 S3 S5 S5 Nyctinomops femorosaccus  prairie falcon ABNKD06090 None None G5 S4 S4 WL Falco mexicanus  purple stemodia durantifolia  Rau's jaffueliobryum moss Jaffueliobryum raui  razorback sucker AFCJC11010 Endangered Endangered G1 S152 FP	Xylorhiza cognata						
pallid bat Antrozous pallidus  pallid San Diego pocket mouse AMAFD05032 None None G5734 S3S4 SSC Chaetodipus fallax pallidus  Palm Springs pocket mouse AMAFD01043 None None G572 S2 SSC Perognathus longimembris bangsi  Palm Springs round-tailed ground squirrel Xerospermophilus tereticaudus chlorus  Peninsular bighorn sheep DPS AMALE04012 Endangered Threatened G473Q S2 FP Ovis canadensis nelsoni pop. 2  pocketed free-tailed bat AMACD04010 None None G5 S3 S4 WL  Falco mexicanus  purple stemodia durantifolia  Rau's jaffueliobryum moss Jaffueliobryum raui  razorback sucker San AMACD1100 Endangered Endangered G1 S1S2 FP	narrow-leaf sandpaper-plant	PDLOA04010	None	None	G4	S3?	2B.3
Antrozous pallidus  pallid San Diego pocket mouse Chaetodipus fallax pallidus  Palm Springs pocket mouse Perognathus longimembris bangsi  Palm Springs round-tailed ground squirrel Xerospermophilus tereticaudus chlorus  Peninsular bighorn sheep DPS Ovis canadensis nelsoni pop. 2  pocketed free-tailed bat Nyctinomops femorosaccus  prairie falcon Falco mexicanus  purple stemodia Stemodia durantifolia  Rau's jaffueliobryum moss Jaffueliobryum raui  razorback sucker  AMAFD05032 None None None None Se5T2 S2 S2 SSC S2 SSC AMAFB05161 None None S65T2 S2 S2 SSC SSC SSC SSC SSC SSC SSC SSC	Petalonyx linearis						
pallid San Diego pocket mouse Chaetodipus fallax pallidusAMAFD05032NoneNoneG5734S3S4SSCPalm Springs pocket mouse Perognathus longimembris bangsiAMAFD01043NoneNoneNoneG572S2SSCPalm Springs round-tailed ground squirrel Xerospermophilus tereticaudus chlorusAMAFB05161NoneNoneNoneG572QS2SSCPeninsular bighorn sheep DPS Ovis canadensis nelsoni pop. 2AMALE04012EndangeredThreatenedG473QS2FPpocketed free-tailed bat Nyctinomops femorosaccusAMACD04010NoneNoneG4S3SSCPraire falcon Falco mexicanusABNKD06090NoneNoneG5S4WLpurple stemodia 	pallid bat	AMACC10010	None	None	G5	S3	SSC
Chaetodipus fallax pallidus  Palm Springs pocket mouse	Antrozous pallidus						
Palm Springs pocket mouse Perognathus longimembris bangsiAMAFD01043NoneNoneG5T2S2SSCPalm Springs round-tailed ground squirrel Xerospermophilus tereticaudus chlorusAMAFB05161NoneNoneNoneG5T2QS2SSCPeninsular bighorn sheep DPS Ovis canadensis nelsoni pop. 2AMALE04012EndangeredThreatenedG4T3QS2FPPocketed free-tailed bat Nyctinomops femorosaccusAMACD04010NoneNoneG4S3SSCPrairie falcon Falco mexicanusABNKD06090NoneNoneG5S4WLPurple stemodia Stemodia durantifoliaPDSCR1U010NoneNoneG5S22B.1Rau's jaffueliobryum moss Jaffueliobryum rauiNBMUS97010NoneNoneG4S22B.3razorback suckerAFCJC11010EndangeredEndangeredG1S1S2FP	pallid San Diego pocket mouse	AMAFD05032	None	None	G5T34	S3S4	SSC
Perognathus longimembris bangsi  Palm Springs round-tailed ground squirrel Xerospermophilus tereticaudus chlorus  Peninsular bighorn sheep DPS AMALE04012 Endangered Threatened G4T3Q S2 FP Ovis canadensis nelsoni pop. 2  pocketed free-tailed bat AMACD04010 None None G4 S3 SSC Nyctinomops femorosaccus  prairie falcon ABNKD06090 None None G5 S4 WL Falco mexicanus  purple stemodia durantifolia  Rau's jaffueliobryum moss NBMUS97010 None None G4 S2 2B.3  Jaffueliobryum raui  razorback sucker AFCJC11010 Endangered Endangered G1 S1S2 FP	Chaetodipus fallax pallidus						
Palm Springs round-tailed ground squirrel Xerospermophilus tereticaudus chlorusAMAFB05161NoneNoneG5T2QS2SSCPeninsular bighorn sheep DPS Ovis canadensis nelsoni pop. 2AMALE04012EndangeredThreatenedG4T3QS2FPPocketed free-tailed bat Nyctinomops femorosaccusAMACD04010NoneNoneG4S3SSCPrairie falcon Falco mexicanusABNKD06090NoneNoneG5S4WLPurple stemodia Stemodia durantifoliaPDSCR1U010NoneNoneG5S22B.1Rau's jaffueliobryum moss Jaffueliobryum rauiNBMUS97010NoneNoneG4S22B.3razorback suckerAFCJC11010EndangeredEndangeredG1S1S2FP	Palm Springs pocket mouse	AMAFD01043	None	None	G5T2	S2	SSC
Xerospermophilus tereticaudus chlorusPeninsular bighorn sheep DPS Ovis canadensis nelsoni pop. 2AMALE04012EndangeredThreatenedG4T3QS2FPPocketed free-tailed bat Nyctinomops femorosaccusAMACD04010NoneNoneG4S3SSCPrairie falcon Falco mexicanusABNKD06090NoneNoneG5S4WLPurple stemodia Stemodia durantifoliaPDSCR1U010NoneNoneG5S22B.1Rau's jaffueliobryum moss Jaffueliobryum rauiNBMUS97010NoneNoneG4S22B.3razorback suckerAFCJC11010EndangeredEndangeredG1S1S2FP	Perognathus longimembris bangsi						
Peninsular bighorn sheep DPS Ovis canadensis nelsoni pop. 2  pocketed free-tailed bat Nyctinomops femorosaccus  prairie falcon Falco mexicanus  purple stemodia Stemodia durantifolia  Rau's jaffueliobryum moss Jaffueliobryum raui  razorback sucker  AMACD04010 None None None Sd G4 S3 SSC Nyctinomops femorosaccus  None Sd G5 S4 WL S2 2B.1 S1S2 FP	Palm Springs round-tailed ground squirrel	AMAFB05161	None	None	G5T2Q	S2	SSC
Ovis canadensis nelsoni pop. 2  pocketed free-tailed bat AMACD04010 None None G4 S3 SSC Nyctinomops femorosaccus  prairie falcon ABNKD06090 None None G5 S4 WL Falco mexicanus  purple stemodia Stemodia durantifolia  Rau's jaffueliobryum moss ABNUS97010 None None G4 S2 2B.3  Jaffueliobryum raui  razorback sucker AFCJC11010 Endangered Endangered G1 S1S2 FP	Xerospermophilus tereticaudus chlorus						
pocketed free-tailed bat None  AMACD04010 None None G4 S3 SSC Nyctinomops femorosaccus  prairie falcon Falco mexicanus  purple stemodia Stemodia durantifolia  Rau's jaffueliobryum moss Jaffueliobryum raui  razorback sucker  AMACD04010 None None G5 S4 WL S3 SSC WL WL S5 S4 WL S5 S2 2B.1 S1 S2 S2 S2 S2 S3 SSC WL S5 S2 S4 WL S5 S2 S2 SB.1 S1	Peninsular bighorn sheep DPS	AMALE04012	Endangered	Threatened	G4T3Q	S2	FP
Prairie falcon Falco mexicanus  Purple stemodia Stemodia durantifolia  Rau's jaffueliobryum moss Jaffueliobryum raui  Razorback sucker  ABNKD06090 None None None None S5 S4 WL WL Falco mexicanus  None None S6 S2 2B.1 S2 2B.3 S2 2B.3 S2	Ovis canadensis nelsoni pop. 2						
prairie falcon Falco mexicanus  PDSCR1U010 None None G5 S4 WL Stemodia durantifolia  Rau's jaffueliobryum moss Jaffueliobryum raui  razorback sucker  ABNKD06090 None None G5 S2 ZB.1 WL Stemodia durantifolia  None None G4 S2 ZB.3  Endangered G1 S1S2 FP	pocketed free-tailed bat	AMACD04010	None	None	G4	S3	SSC
Falco mexicanus  purple stemodia PDSCR1U010 None None G5 S2 2B.1  Stemodia durantifolia  Rau's jaffueliobryum moss NBMUS97010 None None G4 S2 2B.3  Jaffueliobryum raui  razorback sucker AFCJC11010 Endangered Endangered G1 S1S2 FP	Nyctinomops femorosaccus						
purple stemodia PDSCR1U010 None None G5 S2 2B.1 Stemodia durantifolia  Rau's jaffueliobryum moss NBMUS97010 None None G4 S2 2B.3  Jaffueliobryum raui  razorback sucker AFCJC11010 Endangered Endangered G1 S1S2 FP	•	ABNKD06090	None	None	G5	S4	WL
Stemodia durantifolia  Rau's jaffueliobryum moss  Jaffueliobryum raui  razorback sucker  NBMUS97010 None None G4 S2 2B.3  AFCJC11010 Endangered Endangered G1 S1S2 FP	Falco mexicanus						
Rau's jaffueliobryum moss  NBMUS97010 None None G4 S2 2B.3  Jaffueliobryum raui  razorback sucker AFCJC11010 Endangered Endangered G1 S1S2 FP		PDSCR1U010	None	None	G5	S2	2B.1
Jaffueliobryum raui razorback sucker AFCJC11010 Endangered Endangered G1 S1S2 FP							
razorback sucker AFCJC11010 Endangered Endangered G1 S1S2 FP		NBMUS97010	None	None	G4	S2	2B.3
xyraucnen texanus		AFCJC11010	Endangered	Endangered	G1	S1S2	FP
						0.0	
red-diamond rattlesnake ARADE02090 None None G4 S3 SSC		ARADE02090	None	None	G4	S3	SSC
Crotalus ruber	Crotalus ruber						



## California Department of Fish and Wildlife California Natural Diversity Database



Species	Element Code	Federal Status	State Status	Global Rank	State Rank	Rare Plant Rank/CDFW SSC or FP
San Bernardino milk-vetch	PDFAB0F190	None	None	G3	S3	1B.2
Astragalus bernardinus						
San Diego desert woodrat	AMAFF08041	None	None	G5T3T4	S3S4	SSC
Neotoma lepida intermedia						
Santa Rosa Mountains leptosiphon	PDPLM090J3	None	None	G4T1T2	S1S2	1B.3
Leptosiphon floribundus ssp. hallii						
singlewhorl burrobrush	PDAST50010	None	None	G5	S2	2B.2
Ambrosia monogyra						
slender cottonheads	PDPGN0G012	None	None	G3G4T3?	S2	2B.2
Nemacaulis denudata var. gracilis						
slender-stem bean	PDFAB330P0	None	None	G5	S1	2B.1
Phaseolus filiformis						
snowy egret	ABNGA06030	None	None	G5	S4	
Egretta thula						
southwestern willow flycatcher	ABPAE33043	Endangered	Endangered	G5T2	S1	
Empidonax traillii extimus						
spear-leaf matelea	PDASC0A0J0	None	None	G5	S3	2B.3
Matelea parvifolia						
spotted bat	AMACC07010	None	None	G4	S3	SSC
Euderma maculatum						
Townsend's big-eared bat	AMACC08010	None	None	G3G4	S2	SSC
Corynorhinus townsendii						
triple-ribbed milk-vetch	PDFAB0F920	Endangered	None	G2	S2	1B.2
Astragalus tricarinatus						
vermilion flycatcher	ABPAE36010	None	None	G5	S2S3	SSC
Pyrocephalus rubinus						
wavyleaf twinvine	PDASC0F020	None	None	G4	S1	2B.2
Funastrum crispum						
western mastiff bat	AMACD02011	None	None	G5T4	S3S4	SSC
Eumops perotis californicus						
western yellow bat	AMACC05070	None	None	G5	S3	SSC
Lasiurus xanthinus						
white-faced ibis	ABNGE02020	None	None	G5	S3S4	WL
Plegadis chihi						
yellow-breasted chat	ABPBX24010	None	None	G5	S3	SSC
Icteria virens						
Yuma Ridgway's rail	ABNME0501A	Endangered	Threatened	G5T3	S1S2	FP
Rallus obsoletus yumanensis						
						. =-

Record Count: 79



### United States Department of the Interior



#### FISH AND WILDLIFE SERVICE

Carlsbad Fish And Wildlife Office 2177 Salk Avenue - Suite 250 Carlsbad, CA 92008-7385 Phone: (760) 431-9440 Fax: (760) 431-5901

http://www.fws.gov/carlsbad/

In Reply Refer To: March 22, 2021

Consultation Code: 08ECAR00-2021-SLI-0137

Event Code: 08ECAR00-2021-E-01723

Project Name: Thermal Oasis Active Transportation Project

Subject: Updated list of threatened and endangered species that may occur in your proposed

project location or may be affected by your proposed project

#### To Whom It May Concern:

The enclosed species list identifies threatened, endangered, and proposed species, designated critical habitat, and candidate species that may occur within the boundary of your proposed project and/or may be affected by your proposed project. The species list fulfills the requirements of the U.S. Fish and Wildlife Service (Service) under section 7(c) of the Endangered Species Act (Act) of 1973, as amended (16 U.S.C. 1531 *et seq.*).

New information based on updated surveys, changes in the abundance and distribution of species, changed habitat conditions, or other factors could change this list. Please feel free to contact us if you need more current information or assistance regarding the potential impacts to federally proposed, listed, and candidate species and federally designated and proposed critical habitat. Please note that under 50 CFR 402.12(e) of the regulations implementing section 7 of the Act, the accuracy of this species list should be verified after 90 days. This verification can be completed formally or informally as desired. The Service recommends that verification be completed by visiting the ECOS-IPaC website at regular intervals during project planning and implementation for updates to species lists and information. An updated list may be requested through the ECOS-IPaC system by completing the same process used to receive the enclosed list.

The purpose of the Act is to provide a means whereby threatened and endangered species and the ecosystems upon which they depend may be conserved. Under sections 7(a)(1) and 7(a)(2) of the Act and its implementing regulations (50 CFR 402 *et seq.*), Federal agencies are required to utilize their authorities to carry out programs for the conservation of threatened and endangered species and to determine whether projects may affect threatened and endangered species and/or designated critical habitat.

A Biological Assessment is required for construction projects (or other undertakings having similar physical impacts) that are major Federal actions significantly affecting the quality of the human environment as defined in the National Environmental Policy Act (42 U.S.C. 4332(2) (c)). For projects other than major construction activities, the Service suggests that a biological evaluation similar to a Biological Assessment be prepared to determine whether the project may affect listed or proposed species and/or designated or proposed critical habitat. Recommended contents of a Biological Assessment are described at 50 CFR 402.12.

If a Federal agency determines, based on the Biological Assessment or biological evaluation, that listed species and/or designated critical habitat may be affected by the proposed project, the agency is required to consult with the Service pursuant to 50 CFR 402. In addition, the Service recommends that candidate species, proposed species and proposed critical habitat be addressed within the consultation. More information on the regulations and procedures for section 7 consultation, including the role of permit or license applicants, can be found in the "Endangered Species Consultation Handbook" at:

http://www.fws.gov/endangered/esa-library/pdf/TOC-GLOS.PDF

Please be aware that bald and golden eagles are protected under the Bald and Golden Eagle Protection Act (16 U.S.C. 668 *et seq.*), and projects affecting these species may require development of an eagle conservation plan

(http://www.fws.gov/windenergy/eagle\_guidance.html). Additionally, wind energy projects should follow the wind energy guidelines (http://www.fws.gov/windenergy/) for minimizing impacts to migratory birds and bats.

Guidance for minimizing impacts to migratory birds for projects including communications towers (e.g., cellular, digital television, radio, and emergency broadcast) can be found at: http://www.fws.gov/migratorybirds/CurrentBirdIssues/Hazards/towers/towers.htm; http://www.towerkill.com; and http://www.fws.gov/migratorybirds/CurrentBirdIssues/Hazards/towers/comtow.html.

We appreciate your concern for threatened and endangered species. The Service encourages Federal agencies to include conservation of threatened and endangered species into their project planning to further the purposes of the Act. Please include the Consultation Tracking Number in the header of this letter with any request for consultation or correspondence about your project that you submit to our office.

#### Attachment(s):

Official Species List

### **Official Species List**

This list is provided pursuant to Section 7 of the Endangered Species Act, and fulfills the requirement for Federal agencies to "request of the Secretary of the Interior information whether any species which is listed or proposed to be listed may be present in the area of a proposed action".

This species list is provided by:

Carlsbad Fish And Wildlife Office 2177 Salk Avenue - Suite 250 Carlsbad, CA 92008-7385 (760) 431-9440

### **Project Summary**

Consultation Code: 08ECAR00-2021-SLI-0137 Event Code: 08ECAR00-2021-E-01723

Project Name: Thermal Oasis Active Transportation Project

Project Type: TRANSPORTATION

Project Description: Thermal Oasis Active Transportation Project

Project Location:

Approximate location of the project can be viewed in Google Maps: <a href="https://www.google.com/maps/@33.5417044993619">https://www.google.com/maps/@33.5417044993619</a>,-116.14961681318425,14z



Counties: Riverside County, California

### **Endangered Species Act Species**

There is a total of 8 threatened, endangered, or candidate species on this species list.

Species on this list should be considered in an effects analysis for your project and could include species that exist in another geographic area. For example, certain fish may appear on the species list because a project could affect downstream species.

IPaC does not display listed species or critical habitats under the sole jurisdiction of NOAA Fisheries<sup>1</sup>, as USFWS does not have the authority to speak on behalf of NOAA and the Department of Commerce.

See the "Critical habitats" section below for those critical habitats that lie wholly or partially within your project area under this office's jurisdiction. Please contact the designated FWS office if you have questions.

1. NOAA Fisheries, also known as the National Marine Fisheries Service (NMFS), is an office of the National Oceanic and Atmospheric Administration within the Department of Commerce.

#### **Mammals**

NAME **STATUS** 

#### Peninsular Bighorn Sheep Ovis canadensis nelsoni

Endangered

Population: Peninsular CA pop.

There is **final** critical habitat for this species. The location of the critical habitat is not available.

Species profile: https://ecos.fws.gov/ecp/species/4970

#### **Birds**

NAME **STATUS** 

#### Least Bell's Vireo Vireo bellii pusillus

Endangered

There is **final** critical habitat for this species. The location of the critical habitat is not available.

Species profile: https://ecos.fws.gov/ecp/species/5945

#### Southwestern Willow Flycatcher *Empidonax traillii extimus*

Endangered

There is **final** critical habitat for this species. The location of the critical habitat is not available.

Species profile: https://ecos.fws.gov/ecp/species/6749

#### Yuma Ridgways (clapper) Rail Rallus obsoletus [=longirostris] yumanensis

Endangered

No critical habitat has been designated for this species.

Species profile: https://ecos.fws.gov/ecp/species/3505

### **Reptiles**

NAME STATUS

#### Coachella Valley Fringe-toed Lizard *Uma inornata*

Threatened

There is **final** critical habitat for this species. The location of the critical habitat is not available. Species profile: <a href="https://ecos.fws.gov/ecp/species/2069">https://ecos.fws.gov/ecp/species/2069</a>

#### Desert Tortoise Gopherus agassizii

Threatened

Population: Wherever found, except AZ south and east of Colorado R., and Mexico

There is **final** critical habitat for this species. The location of the critical habitat is not available.

Species profile: https://ecos.fws.gov/ecp/species/4481

#### **Fishes**

NAME STATUS

#### Desert Pupfish Cyprinodon macularius

Endangered

There is **final** critical habitat for this species. The location of the critical habitat is not available.

Species profile: https://ecos.fws.gov/ecp/species/7003

#### Razorback Sucker *Xyrauchen texanus*

Endangered

There is **final** critical habitat for this species. The location of the critical habitat is not available.

Species profile: <a href="https://ecos.fws.gov/ecp/species/530">https://ecos.fws.gov/ecp/species/530</a>

#### **Critical habitats**

THERE ARE NO CRITICAL HABITATS WITHIN YOUR PROJECT AREA UNDER THIS OFFICE'S JURISDICTION.

# Appendix E AB 52 Native American Correspondence Log

Affiliation	Name	Contact Date	Contact Type	Response
Native American Heritage Commission (NAHC)	Andrew Green	1/23/2020	Letter	Andrew Green (Staff Services Analyst / NAHC) responded on 2/5/2020 that the results of the SLF search were positive, and recommended contact with the Torres-Martinez Desert Cahuilla Indians based on the finding.
		7/6/2020	Letter	Received: 7/10/2020. To date, no response to the initial notification letter has been received.
Augustine Band of	Amanda Vance,	8/20/2020	Email	Follow-up email with notification letter attached was sent.
Cahuilla Mission Indians	Chairperson	9/25/2020	Email	Follow-up email with notification letter attached was sent.
	8/17/2021	Letter	A letter notifying the tribe that AB52 consultation was going to be closed out if no response from the tribe was received within 30 days. No response has been received to date.	
Cabazon Band of Doug Welmas, Mission Indians Chairperson	7/6/2020	Letter	Received: 7/9/2020.	
	7/14/2020	Email	Nancy Markwardt (Recording Admin/Office Manager) sent an email stating that "there is no presence of Native American resources that may be impacted by your future project for the Thermal Oasis Active Transportation Project."  No further consultation will occur.	
		7/6/2020	Letter	Received: 7/16/2020. To date, no response to the initial notification letter has been received.
		8/20/2020	Email	Follow-up email with notification letter attached was sent.
Soboba Band of Luiseno Indians	Scott Cozart, Chairperson			Mr. Ontiveros, the Tribal Historic Preservation Officer for the Soboba Band of Luiseno Indians, responded via email that the Soboba Band of Luiseno Indians will "defer to the Torres-Martinez Desert Cahuilla Indians, as the project falls within their reservation and traditional use area." Mr. Ontiveros included Mr. Mirelez, contact for the Torres-Martinez Desert Cahuilla Indians, on the email.  A reply email was sent to Mr. Ontiveros on 8/20/2020 thanking him for the reply. No further consultation will occur.

Affiliation	Name	Contact Date	Contact Type	Response
		7/6/2020	Letter	Received: 7/16/2020. To date, no response to the initial notification letter has been received.
		8/20/2020	Email	Follow-up email with notification letter attached was sent.
Soboba Band of Luiseno Indians	Joseph Ontiveros, Tribal Historic Preservation Officer	8/20/2020	Email	Mr. Ontiveros responded via email that the Soboba Band of Luiseno Indians will "defer to the Torres-Martinez Desert Cahuilla Indians, as the project falls within their reservation and traditional use area." Mr. Ontiveros included Mr. Mirelez, contact for the Torres-Martinez Desert Cahuilla Indians, on the email.  A reply email was sent to Mr. Ontiveros on 8/20/2020 thanking him for the reply. No further consultation will occur.
		7/0/0000	1 -44	
	Michael Mirelez, Cultural Resource	7/6/2020	Letter	Received: 7/13/2020.
	Condinator	8/20/2020	Email	Follow-up email with notification letter attached was sent.
	Ooordinator	9/25/2020	Email	Follow-up email with notification letter attached was sent.
Torres Martinez Desert Cahuilla Indians	Cultural Committee	3/10/2021	Email	After learning that Mr. Mirelez was no longer the point of contact, a follow-up email with notification letter attached was sent to the Cultural Committee main email address.  A response was received the same day from Mary Belardo stating that the email was forwarded to Chair Gary Resvaloso (grestmtm@gmail.com).  An email with the initial notification letter attached was then forwarded to Chair Gary Resvaloso. Gray Resvaloso later responded via email that he was not the chair, but just on the Cultural Committee, and preferred to defer to Alesia Reed, the Cultural Committee Chairwoman. Gary Resvaloso included Alesia Reed on his response email, but no further communication or response from Alesia was received.
		8/17/2021	Email	A follow-up email was sent to Alesia Reed requesting that the tribe contact the County should they wish to consult on the Project.

Affiliation	Name	Contact Date	Contact Type	Response
		8/17/2021	Letter	A letter notifying the cultural committee and Joseph D.L. Mirelez, Vice Chairman, that AB52 consultation was going to be closed out if no response from the tribe was received within 30 days.
Torres Martinez Desert Cahuilla Indians  Cultural Committee		9/2/2021	Email	An email response from Gary Wayne Resvaloso Jr. was received on September 2, 2021, which indicated the tribe wishes to meet with the County to discuss the project at their cultural committee meeting. A meeting with the tribe's cultural committee is anticipated to occur in September 2021.
	Cultural Committee	9/9/2021	Meeting	A meeting was held at the Tribal Headquarters to discuss the Project. Gary relayed that the entire Project area is sensitive for Native American cultural resources as a travel/trail corridor passed through the vicinity. Gary Resvaloso stated that there were several sites located either within or adjacent the APE and that he would ask the Cultural Committee at the next meeting (9/16/21) to provide a map to the Project team. He requested that shovel tests be utilized within the APE to test for presence/absence of Native American cultural resources and to develop a monitoring plan which included a Torres Martinez Desert Cahuilla Indian Tribe monitor and which detailed a treatment plan for any Native American resources discovered during construction.
		9/13/2021	Email	A memorandum was provided to the tribe discussing the cultural work completed to date, including a description of the proposed APE, record search results, pedestrian survey results, and tribal consultation efforts with the Torres Martinez to date. It was requested that the information be used to present the project to the Tribal Elders on 9/16/2021 and with their approval, prepare an exhibit or map documenting any known potential resources within or adjacent to the project area.
		9/22/2021	Email	An email was received from the Cultural Committee containing information regarding Traditional Cultural Resource in the area.

Affiliation	Name	Contact Date	Contact Type	Response								
		10/21/2021	Meeting	A meeting with the tribe regarding the Traditional Cultural Resources was held to discuss any potential impacts that the project may have on them. The tribe stated they will determine if it is appropriate to only implement a robust monitoring plan during construction or if they wish to move forward with testing to determine the impact this project may have.								
										11/1/2021	1/1/2021 Meeting an	A meeting was held via conference call in which the tribe determined that an shovel test pits would be required to determine impacts to potential resources. A Historical Treatment Plan was provided by the tribe to protect resources if discovered during the shovel test pits.
							1/26/2022	Email	The shovel test pit plan was provided to the tribe via email for their review and consideration.			
		2/24/2022	Meeting	A meeting was held via conference call in which the tribe approved the plan to conduct the shovel test pits to determine if any resources are present within the project area.								
Torres Martinez Desert Cahuilla Indians	Cultural Committee	3/18/2022	Email/ Phone	The TMDCI confirmed that they would provide a monitor(s) during the March 21-24 date range.								
		3/21/2022	XPI Efforts	A TMDCI tribal member did briefly arrive on March 21, 2022; however, they did not monitor the testing being conducted and left shortly thereafter.								
				3/21/2022 to 3/24/2022	XPI Efforts	No TMDCI tribal monitor met the field crew at the morning location or arrived later in the day at any of the STP locations during any of the scheduled dates.						
		6/30/2022	Letter	Due to the negative results for Native American cultural resources in the Extended Phase I study, a final letter was mailed via certified mail on June 30, 2022. The letter informed the tribe that the measures TRBL-1 and TRBL-2 would be incorporated into the project to ensure that there are no significant impacts to unidentified subsurface indigenous resources within the Tribal Cultural Resource areas. Further, consultation was going to be closed out if no response from the tribe was received within 30 days. No response has been received to date and consultation is considered complete.								

Affiliation	Name	Contact Date	Contact Type	Response
		10/12/2022	Email	An email was sent to the TMDCI with a link to all cultural documents, including the XPI Results and the Finding of Effect Report.  The Committee responded vial email that they would discuss the cultural documents during their 10/13/2022 Cultural Committee and would like the County/Caltrans to present at a future Committee meeting in October or November.  A date for November 4, 2022 was ultimately set for the presentation to the Cultural Committee.
Torres Martinez Desert Cahuilla Indians	Cultural Committee	11/4/2022	Email	Dokken Engineering, on behalf of both Caltrans District 8 and Riverside County, provided an overview of the Project, a history of consultation, the results of the ground surface survey throughout the entire APE, and the results of the XPI subsurface excavations which occurred within the areas previously delineated by the Committee as sensitive for the presence of indigenous resources. The presentation included an overview of the Project, a history of consultation, the results of the ground surface survey throughout the entire APE, and the results of the XPI subsurface excavations. The presentation stressed that no indigenous resources were discovered during the surface survey or subsurface survey. Furthermore, it was stated that the narrow and shallow APE seems to consist of modern surfaces and that its highly likely that any older/paleo surface had been removed due to the previous roadway and utility corridor disturbances. Older/paleo surfaces may still remain but such surfaces are likely well below the 2 foot deep APE. The presentation concluded that as the shallow APE does not appear to contain older/paleo surfaces and as no indigenous resources were identified in the XPI probes or during the surface survey of the APE, that the Project would not impact any indigenous resources within the areas defined by the Committee as sensitive. (continued)

Affiliation	Name	Contact Date	Contact Type	Response
Torres Martinez Desert Cahuilla Indians	Cultural Committee	11/4/2022	Email	The Cultural Committee had no comments on the cultural reports, surface survey, XPI efforts, XPI results, or the conclusion that as the shallow/narrow APE appears to contain modern surfaces, the Project is not anticipated to impact indigenous resources.
		7/6/2020	Letter	Received: 7/9/2020. To date, no response to the initial notification letter has been received.
	Darrell Mike, Chairperson	8/20/2020	Email	Follow-up email with notification letter attached was sent.
		9/25/2020	Email	Follow-up email with notification letter attached was sent.
Twenty-Nine Palms		8/17/2021	Letter	A letter notifying the tribe that AB52 consultation was going to be closed out if no response from the tribe was received within 30 days. No response has been received to date.
Band of Mission Indians	And have Mandria at	7/6/2020	Letter	Received: 7/9/2020. To date, no response to the initial notification letter has been received.
	Anthony Madrigal, Tribal Historic	8/20/2020	Email	Follow-up email with notification letter attached was sent.
	Preservation Officer	9/25/2020	Email	Follow-up email with notification letter attached was sent.
	Preservation Officer	8/17/2021	Letter	A letter notifying the tribe that AB52 consultation was going to be closed out if no response from the tribe was received within 30 days. No response has been received to date.

### Appendix F Acronyms

AULs Activity and Use Limitations

AQMP Air Quality Management Plan

AMS Alternative Management Standards

ADA Americans with Disabilities

APE Area of Potential Effects

AB 52 Assembly Bill 52

BMPs Best Management Practices

BSA Biological Study Area

CAA Clean Air Act

CARB California Air Resources Board

CAAQS California Ambient Air Quality Standards
Caltrans California Department of Transportation
CDFW California Department of Fish and Wildlife

CESA California Endangered Species Act
CEQA California Environmental Quality Act

CFG California Fish and Game

CNPS California Native Plant Society

CNDDB California Natural Diversity Database

CO<sub>2</sub> Carbon Dioxide
CWA Clean Water Act

CVAG Coachella Valley Association of Governments

CVMSHCP Coachella Valley Multiple Species Habitat Conservation Plan

CVWD Coachella Valley Water District
CFR Code of Federal Regulations

CRRWQCB Colorado River Regional Water Quality Control Board

CNEL Community Noise Equivalent Level

CGP Construction General Permit
CEQ Council of Environmental Quality

County County of Riverside

dBA Decibel A-weighted

DOI Department of Interior

ECVAP Eastern Coachella Valley Area Plan

EIC Eastern Information Center

EIR Environmental Impact Report
EPA Environmental Protection Agency
ESA Environmentally Sensitive Area

EO Executive Order

FESA Federal Endangered Species Act FONSI Finding of No Significant Impact

GHG greenhouse gases
HFC Hydrofluorocarbons

HCOC Hydrologic Conditions of Concern

IID Imperial Irrigation District
IAM Indian Affairs Manual
ISA Initial Site Assessment

IS Initial Study

IPCC Intergovernmental Panel on Climate Change

MHD Martinez Historical District

CH<sub>4</sub> Methane

MBTA Migratory Bird Treaty Act

MND Mitigated Negative Declaration

MS4 Municipal Separate Storm Sewer Systems
NEPA National Environmental Protection Act
NMFS National Marine Fisheries Service

NPDES National Pollutant Discharge Elimination System

NAHC Native American Heritage Commission

N<sub>2</sub>O nitrous oxide

NRCS Natural Resource Conservation Service

PFCs Perfluorocarbons

PCB Polychlorinated biphenyl

PSD Prevention of Significant Deterioration

PRC Public Resources Code

RECs Recognized Environmental Conditions
RWQCB Regional Water Quality Control Board

ROW Right of Way

SSAB Salton Sea Air Basin SCAB South Coast Air Basin

SCAG Southern California Association of Governments
SCAQMD South Coast Air Quality Management District

SSP Special Standard Provision

SHPO State Historic Preservation Office

SWRCB State Water Resources Control Board

SWMP Storm Water Management Plan

SWPPP Storm Water Pollution Prevention Plan SMARA Surface Mining and Reclamation Act

Project Thermal/Oasis Active Transportation Project

TMDCI Torres-Martinez Desert Cahuilla Indians

TMP Traffic Management Plan
TCRs Tribal Cultural Resources

U.S. United States

USACE United States Army Corps of Engineers

USBR US Bureau of Reclamation

USC United States Code

USFWS United States Fish and Wildlife Service

VMT Vehicle Miles Traveled

VOCs Volatile Organic Compounds
WDRs Waste Discharge Requirements
WQMP Water Quality Management Plan
WPCP Water Pollution Control Program

WQSs Water Quality Standards