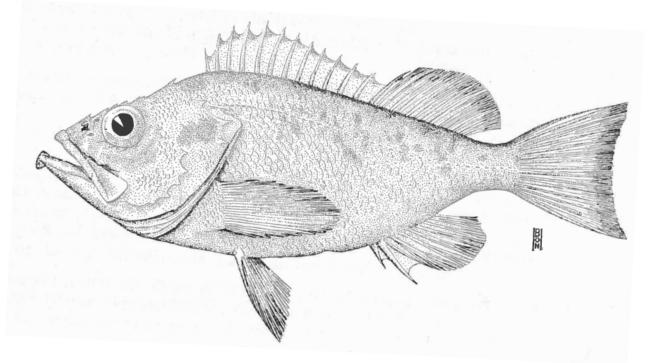
# **PACIFIC REGION**

# INTEGRATED FISHERIES MANAGEMENT PLAN

# GROUNDFISH

# **EFFECTIVE FEBRUARY 21, 2017**

VERSION 1.2



Rougheye Rockfish (Sebastes aleutianus)



Fisheries and Oceans Pé Canada Ca

Pêches et Océans Canada



This Integrated Fisheries Management Plan is intended for general purposes only. Where there is a discrepancy between the Integrated Fisheries Management Plan and the regulations, the regulations are the final authority. A description of Areas and Subareas referenced in this Integrated Fisheries Management Plan can be found in the Pacific Fishery Management Area Regulations.

This page intentionally left blank

# FOREWORD

The purpose of this Integrated Fisheries Management Plan (IFMP) is to identify the main objectives and requirements for the Groundfish fishery in the Pacific Region, as well as the management measures that will be used to achieve these objectives. This document also serves to communicate the basic information on the fishery and its management to Fisheries and Oceans Canada (DFO) staff, legislated co-management boards and other stakeholders. This IFMP provides a common understanding of the basic "rules" for the sustainable management of the fisheries resource.

This IFMP is not a legally binding instrument which can form the basis of a legal challenge. The IFMP can be modified at any time and does not fetter the Minister's discretionary powers set out in the *Fisheries Act*, *Species At Risk Act*, and *Oceans Act*. The Minister can, for reasons of conservation or for any other valid reasons, modify any provision of the IFMP in accordance with the powers granted pursuant to the *Fisheries Act*, *Species At Risk Act*, and *Oceans Act*.

Where DFO is responsible for implementing obligations under land claims agreements, the IFMP will be implemented in a manner consistent with these obligations. In the event that an IFMP is inconsistent with obligations under land claims agreements, the provisions of the land claims agreements will prevail to the extent of the inconsistency.

This IFMP is a living document that will be subjected to a review every two years for updates, with input from interested parties. Any changes required within a given fishing season will continue to be made as needed.

IFMP documents are available from the DFO Pacific Region Internet site: <u>http://www.pac.dfo-mpo.gc.ca/fm-gp/ifmp-eng.html.</u>

# **TABLE OF CONTENTS**

1.	OVER	VIEW OF THE FISHERY	6
	1.1.	History	6
	1.2.	Type of Fishery and Participants	6
	1.3.	Location of Fishery	
	1.4.	Commercial Fishing Areas	8
	1.5.	Governance	10
	1.6.	Approval Process	
2.	MANA	AGEMENT ISSUES	
3.	RESO	URCE MANAGEMENT GOAL	12
4.	LONG	TERM OBJECTIVES	12
5.	SHOR'	T TERM OBJECTIVES	12
6.		K ASSESSMENT AND STATUS	
	6.1.	Biological Synopsis	13
	6.2.	Aboriginal Traditional Knowledge/Traditional Ecological Knowledge	
	6.3.	Stock Assessment and Science Advice	
	6.4.	Precautionary Approach (PA)	
	6.5.	Research	
7.		OMIC, SOCIAL AND CULTURAL IMPORTANCE	
	7.1.	Aboriginal Food, Social, and Ceremonial Fishery	
	7.2.	Recreational Fishery	
	7.3.	Commercial Fishery	
8.	OTHE	R GROUNDFISH MANAGEMENT ISSUES	
	8.1.	Depleted Species Concerns	32
	8.2.	Oceans and Habitat Considerations	
	8.3.	Gear Impacts	
9.	ACCE	SS AND ALLOCATION	
	9.1.	Access and Allocations	
10.	COMM	IERCIAL MANAGEMENT MEASURES	
	10.1.	Commercial Sector Groups	
	10.2.	Individual Vessel Accountability and Responsibility	
	10.3.	Sector Caps	
	10.4.	Reallocations of Individual Quota	
	10.5.	Multiple Hail-outs	
	10.6.	At-Sea Monitoring	
	10.7.	In-Season Updates	
11.	SHAR	ED STEWARDSHIP ARRANGEMENTS	
	11.1.	Commercial Industry	69
	11.2.	Fisheries and Oceans Canada	69
12.	COMP	LIANCE PLAN	69
	12.1.	Overview	69
	12.2.	Enforcement Issues	70
	12.3.	Current Priorities	
	12.4.	Fishery Patrol Vessels	70
	12.5.	Air Surveillance	
13.	APPEN	NDICES	72

14. GLOSSARY7	2
---------------	---

# 1. **OVERVIEW OF THE FISHERY**

### 1.1. History

Each year Fisheries and Oceans Canada provides opportunities to First Nations for food, social and ceremonial (FSC) purposes (or domestic purposes for First Nations with modern treaties), and the commercial and recreational fisheries to harvest groundfish. First Nations, recreational, and commercial fisheries on the Pacific Coast of Canada have long harvested groundfish. Groundfish serve as a source of food, they provide jobs, income, and enjoyment for individuals, businesses, and coastal communities, and they play key roles in natural ecosystems.

# **1.2.** Type of Fishery and Participants

### 1.2.1. First Nations

In the 1990 Sparrow decision, the Supreme Court of Canada found that where an Aboriginal group has an Aboriginal right to fish for food, social, and ceremonial (FSC) purposes, it takes priority, after conservation, over other uses of the resource. Fisheries are authorized via a Communal Licence issued by the Department under the Aboriginal Communal Fishing Licences Regulations.

Also, Five Nuu-chah-nulth First Nations located on the West Coast of Vancouver Island -Ahousaht, Ehattesaht, Hesquiaht, Mowachaht/Muchalaht, and Tla-o-qui-aht (the T'aaqwiihak First Nations) - have aboriginal rights to fish for any species of fish within their Fishing Territories and to sell that fish, with the exception of Geoduck. DFO is working with the First Nations to find the manner in which the rights of the five First Nations can be accommodated and exercised without jeopardizing Canada's legislative objectives and societal interests in regulating the fishery. The outcome of these discussions could lead to in-season management changes. DFO will make every effort to advise stakeholders of any such changes in advance of changes being implemented.

The outcome of these discussions is anticipated to result in the development of demonstration fishery plans for the five Nations and may require in-season management changes. DFO will make every effort to advise stakeholders of any such fishing plans or in-season changes in advance of changes being implemented.

The Department is currently considering fishing opportunities for the Nations for the 2017-2018 season, including a Lingcod gang troll demonstration fishery. Development of a demonstration fishery is part of the broader work to implement a proposal by DFO to provide the T'aaq-wiihak Nations the opportunity to participate in both general commercial fisheries and "preferred means" fisheries. The demonstration fishery is proposed to test elements of preferred means fishing.

*Location*: Within the T'aaq-wiihak First Nations' Fishing Territories, as described by the courts (found on the West Coast of Vancouver Island, within Areas 24/124, 25/125, and portions of 26/126).

*Gear type*: Gang troll gear.

*Time frame*: Consistent with the season dates for the commercial Lingcod fishery. Exact dates will be determined based on further discussion.

*Allocation*: It is anticipated that the allocation for the demonstration fishery would draw on commercial Lingcod quota allocated to T'aaq-wiihak Nations.

*Monitoring plan*: Monitoring and fishery reporting requirements will be developed in conjunction with the Nations and will be informed by the risk-based approach described in DFO's "Strategic Framework for Fishery Monitoring and Catch Reporting in the Pacific Fisheries".

The Department and the T'aaq-wiihak Nations are also discussing the continuation of a Salmon demonstration fishery. This includes consideration of permitting the limited retention of Halibut, Lingcod, and Rockfish bycatch for sale.

It is anticipated that discussions will be ongoing. Where the Department and the T'aaqwiihak Nations reach agreement on fisheries for 2017-2018 the Department will amend this IFMP, if necessary, such that the IFMP is consistent with the agreed-to approach for the T'aaq-wiihak fishery.

## 1.2.2. Recreational

A recreational fishery may occur where authorized by a valid Tidal Waters Sport Fishing licence, which is required for the recreational harvest of all species of fish. Approximately 300,000 Tidal Waters Sport Fishing licences are sold each year. Tidal Waters Sport Fishing Licences can be purchased online by using the DFO website: http://www.pac.dfo-mpo.gc.ca/fm-gp/rec/licence-permis/index-eng.htm.

### 1.2.3. Commercial

There are seven distinct commercial groundfish sector groups: Groundfish trawl, Halibut, Sablefish, Inside Rockfish, Outside Rockfish, Lingcod, and Dogfish fisheries that are managed according to the measures set out in this management plan. The management of these sector groups is integrated, with all groups subject to 100% at-sea monitoring and 100% dockside monitoring, individual vessel accountability for all catch (both retained and released), individual transferable quotas (ITQ), and reallocation of these quotas between vessels and fisheries to cover catch of non-directed species. There are approximately 250 active commercial groundfish vessels. Information on licenced vessels is available online at the DFO website: <u>http://www.pac.dfo-mpo.gc.ca/fm-gp/licence-permis/index-eng.htm</u>.

First Nations have communal access to commercial opportunities through communal commercial licenses acquired through the Allocation Transfer Program (ATP) and Pacific Integrated Commercial Fisheries Initiative (PICFI). The Maa-nulth have an allocation for

commercial groundfish fishing outside of the Treaty as identified in the "Maa-nulth First Nation Harvest Agreement". The allocations in the Harvest Agreement do not affirm aboriginal or Treaty rights. These licences are fished in a manner that is comparable to the general commercial fishery.

1.2.4. Aquaculture

The aquaculture industry may apply to access, by scientific licence, the wild groundfish resource to assist industry broodstock development (growth and diversification). There are currently two aquaculture operations that have been issued scientific licences to access wild sablefish for broodstock. More information on the sablefish broodstock access can be found in Appendix 7 to this IFMP.

#### **1.3.** Location of Fishery

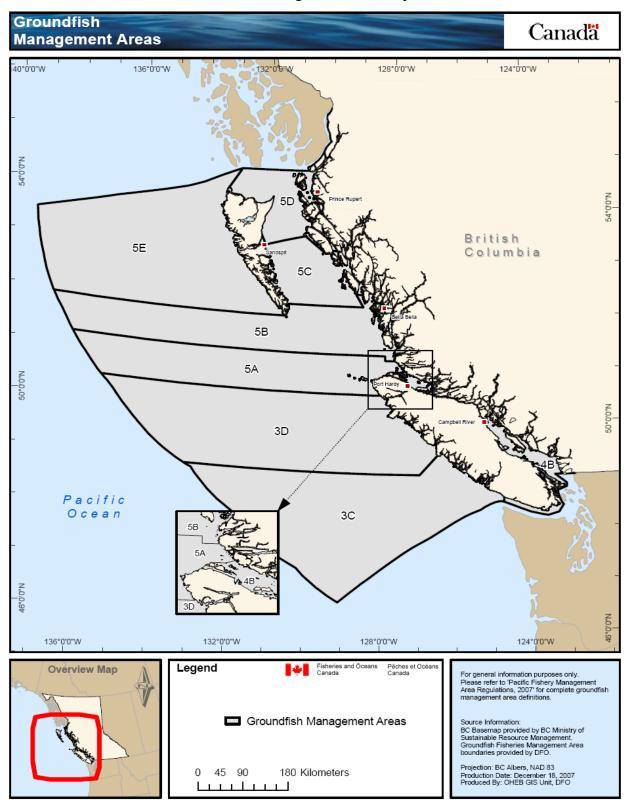
This Integrated Fisheries Management Plan (IFMP) addresses groundfish fisheries occurring in waters of the Pacific Ocean off the west coast of Canada.

#### **1.4.** Commercial Fishing Areas

Name	Area/Subarea			
3C	Areas 21, 23, 24, 121, 123, and Subareas 124-1 to 124-3 and 125-6.			
3D	Areas 25, 26,126 and Subareas 27-2 to 27-11, 124-4, 125-1 to 125-5, 127-1 and			
	127-2.			
4B	Areas 13 to 20, 28 and 29 and Subareas 12-1 to 12-13, 12-15 to 12-48.			
5A	Areas 11, 111 and Subareas 12-14, 27-1, 127-3, 127-4 and 130-1.			
5B	Areas 7 to 10, 108 to 110 and Subareas 102-3, 107-2, 107-3, 130-2 and that			
	portion of 130-3 that lies south of the parallel passing through 51 degrees, 56			
	minutes north latitude)			
5C	Areas 6, 106 and Subareas 2-1 to 2-19, 102-2 and 105-2 and 107-1.			
5D	Areas 3 to 5, 103, 104 and Subareas 1-2 to 1-5 and 101-4 to 101-10, 102-1 and			
	105-1.			
5E	Area 142 and Subareas 1-1 and 2-31 to 2-100 and 101-1 to 101-3 and that			
	portion of Subarea 130-3 that lies north of the parallel passing through 51			
	degrees 56 minutes north latitude			

Specific information on the management area boundary descriptions (latitudes and longitudes) can be found in the *Pacific Fishery Management Area Regulations*, 2007 (SOR/2007-77). These regulations can be found at:

http://laws-lois.justice.gc.ca/eng/regulations/SOR-2007-77/index.html.



1.4.1. Commercial Groundfish Management Area Map

# 1.5. Governance

- The *Fisheries Act* and the regulations made thereunder.
  - Areas and Subareas, as described in the *Pacific Fishery Management Area Regulations*, are referenced in describing Groundfish Management Areas.
  - Fishery (General) Regulations (i.e. Conditions of Licence) and the *Pacific Fishery Regulations, 1993* (i.e. open times).
  - The British Columbia Sport Fishing Regulations (1996).
  - The Aboriginal Communal Fishing Licences Regulations (1993).
- The Oceans Act.
- The Species at Risk Act.

DFO regularly works with fishery participants, Aboriginal groups, Provinces and Territories, and other stakeholders in reviewing and renewing its policy frameworks in support of a sustainable and economically viable fishery. These initiatives are designed to support DFO's vision of a credible, science-based, affordable and effective fisheries program, which contributes to the sustainable wealth of Canadians.

Current projects include:

- the expansion of efforts to manage fisheries using multi-year science advice and multi-year management plans incorporating harvest levels and other primary management measures;
- the requirement for all fishers to cover business costs related to tags, logbooks, and monitoring where they are deemed an ongoing requirement (in line with the policy that those who benefit from the use of the resource be required to assist in paying for the management of the resource);
- the implementation of a suite of services to the fishing industry including online purchasing and renewal of commercial fishing licensing services, issuance of licence conditions, approval of designations and quota transfers; and,
- legislative and policy changes with regard to use of fish or fishing gear to fund joint project agreements.

In addition to the initiatives and legislation changes summarized above, the Department's Sustainable Fisheries Framework comprises the following policy instruments for adopting an ecosystem based approach to fisheries management, including:

- A Fishery Decision-Making Framework Incorporating the Precautionary Approach;
- Policy for Managing the Impact of Fishing on Benthic Habitat, Communities and Species;
- Policy on Managing Bycatch
- Guidance on the Policy on Managing Bycatch
- Ecological Risk Assessment Framework for Cold Water Corals and Sponge Dominated Communities
- Guidance for the Development of Rebuilding Plans under the Precautionary Approach Framework: Growing Stocks out of the Critical Zone

• Policy on New Fisheries for Forage Species

Along with existing economic and shared stewardship policies, these will help the Department meet objectives for long-term sustainability, economic prosperity, and improved governance. Further information can be found at the DFO website: <a href="http://www.dfo-mpo.gc.ca/fm-gp/peches-fisheries/fish-ren-peche/sff-cpd/overview-cadre-eng.htm">http://www.dfo-mpo.gc.ca/fm-gp/peches-fisheries/fish-ren-peche/sff-cpd/overview-cadre-eng.htm</a>.

Several advisory committees and subcommittees have been established to provide advice to the Department on management of groundfish fisheries. Terms of reference, membership and meeting minutes for the Halibut Advisory Board (HAB), Groundfish Trawl Advisory Committee (GTAC), Sablefish Advisory Committee (SAC), Groundfish Hook and Line Advisory Committee (GHLAC), the Commercial Industry Caucus (CIC), and the Groundfish Integrated Advisory Board (GIAB) can be found on the Internet at: <a href="http://www.pac.dfo-mpo.gc.ca/consultation/ground-fond/index-eng.html">http://www.pac.dfo-mpo.gc.ca/consultation/ground-fond/index-eng.html</a>. For a list of members please see Appendix 11.

DFO engages in a variety of consultation, engagement and collaborative harvest planning processes with First Nations which advise DFO on groundfish management. These exchanges and involvement may include bilateral consultations, advisory processes, management boards, technical groups and other roundtable forums. Consulting is an important part of good governance, sound policy development and decision-making. It is also a component of modern treaties established between First Nations and the provincial and federal governments. In addition to good governance objectives, Canada has statutory, contractual and common law obligations to consult with Aboriginal groups.

In addition, the Sport Fishing Advisory Board provides advice to the Department on matters relating to the recreational fishery. More information on this advisory board can be found on the Internet at: <u>http://www.pac.dfo-mpo.gc.ca/consultation/smon/sfab-ccps/index-eng.html</u>.

### **1.6.** Approval Process

The Regional Director General for the Pacific Region approves this plan.

### 2. MANAGEMENT ISSUES

The Department's Groundfish Management Unit (GMU) has identified key issues facing the groundfish fisheries overall, as informed by consultations with interested parties. Groundfish management issues can be categorized under one of the following themes: science, catch monitoring and reporting, access and allocation, marine planning and governance. These key management issues informed the fisheries management objectives that follow in the subsequent sections. Since the establishment of these issues in the 2011 - 2013 IFMP, numerous subsequent discussions with the Groundfish Integrated Advisory Board (GIAB) and through other processes have reaffirmed these same key issues. Groundfish fisheries are defined as those fisheries that harvest for commercial, recreational, and food, social and ceremonial<sup>1</sup> purposes. The term "user groups" refer to all interests engaged in the harvest of groundfish resources.

# **3. RESOURCE MANAGEMENT GOAL**

The resource management goal for groundfish is to ensure the sustainable use of the groundfish resource. Each of the objectives described below, in some form, help to achieve this goal in the long term.

# 4. LONG TERM OBJECTIVES

The management issues identified in section 2 formed the basis for the development of the following long term objectives. The long term objectives were developed for the 2011-2013 Groundfish IFMP and remain relevant for this IFMP. These longer term objectives are supported by short term objectives that are described in the next section. Objectives must be specific, measurable, attainable, relevant and time-bound (SMART). The long term objectives are as follows:

- 1. By 2017, identify and begin to acquire the necessary data required to provide science advice for all groundfish species identified in the DFO groundfish stock assessment strategic plan.
- 2. By 2017, pursue accountability for total groundfish mortality (retained and released catch) for all user groups supported by scientifically defensible (accurate and precise) catch monitoring programs.
- 3. By 2017, have an agreed upon process to aid in the development of allocation arrangements between user groups for groundfish species in the future.
- 4. By 2017, develop the infrastructure to collect and analyze data to determine economic viability and social impacts of the various groundfish fisheries.

# 5. SHORT TERM OBJECTIVES

Short term objectives are reviewed annually to gauge progress and identify emerging priorities. This review occurs with input from GIAB and the public; those that are completed are removed from the list and those with work underway are updated or maintained on the list below. In the most recent review of short term objectives, GIAB recommended a workshop format with participation from all groundfish interests to evaluate progress and renew both short and long term objectives. In the interim, the short term objectives identified in the 2016-17 IFMP have been maintained. A workshop will be planned in the coming year as part of the engagement process on renewed groundfish

<sup>&</sup>lt;sup>1</sup> This includes domestic fisheries where modern treaties exist.

IFMP objectives. Existing short term objectives are below. Delivery dates for these objectives will be updated following the engagement process.

- 1. Work with GIAB sectors to identify their priority groundfish science and fisheries management projects, including those proposed for funding through alternative mechanisms (e.g., joint project agreements consistent with the use-of-fish policy, user fee amendments, etc).
- 2. Evaluate approaches used in other jurisdictions for selecting assessment tools for datalimited species. Use computer simulation to assess the applicability and performance of these approaches in the BC groundfish fishery.
- 3. Develop an inventory of current FSC groundfish catch monitoring programs and a pilot catch monitoring risk assessment for an FSC groundfish fishery.
- 4. Initiate development of tools for the recreational fishery to improve reporting of all catch (retained and released).
- 5. Initiate development of tools for First Nations fisheries to improve reporting of all catch (retained and released).
- 6. Use the GIAB to develop the appropriate consultative approach that would support achieving long term objective number 3.
- 7. Update the Fleet Financial report.
- 8. Complete a review of the sales slip program to inform a long-term plan for effectively gathering-species level price information for the region.

### 6. STOCK ASSESSMENT AND STATUS

### 6.1. Biological Synopsis

In addition to work directed at providing stock assessments, DFO staff and contracted service providers conduct routine data collection and compilation and specialized research on the general biology of groundfish in support of stock assessment. The routine work includes:

- Collection and archiving of catch data from fisher logs, observer and electronic logs and unloading slips.
- Collection of biological specimen data from dockside, at-sea and research cruise sampling.
- Archiving of biological data collected from departmental and contract sources.

### 6.2. Aboriginal Traditional Knowledge/Traditional Ecological Knowledge

Aboriginal Traditional Knowledge/Traditional Ecological Knowledge in the form of observations and comments provided by First Nations is considered in management decisions when provided.

# 6.3. Stock Assessment and Science Advice

### 6.3.1. Groundfish Stock Assessment Program

Stock assessment and research programs involving groundfish are conducted by the Department and through cooperative research programs carried out in conjunction with industry associations. Stock assessment advice has been provided for over 30 commercially exploited groundfish stocks. Science personnel, in association with DFO fishery managers and groundfish user group representatives, establish assessment priorities and timing schedules for assessments. These programs are intended to support ongoing evaluation of management measures. Opportunities for stakeholder involvement and co-operative ventures in research and assessment activities are pursued.

The 2011 – 2013 groundfish IFMP identified the prioritization and scheduling of groundfish stock assessments as an objective to be completed by 2013. DFO Science drafted a discussion paper titled "Prioritization and Scheduling of Groundfish Stock Assessments" outlining a process for this as well as a proposed assessment schedule for the 10-year period commencing 2012. The draft discussion paper was reviewed with the Groundfish Integrated Advisory Board in the spring of 2012 and was revised and completed shortly after.

The document, and the process it describes, is intended to inform work-planning for the Science Branch Groundfish Section and its research collaborators and interested parties. It focuses on that portion of the Section's workload that relates to the production of single species stock assessments. A review of the prioritization and schedule is planned for every five years, although yearly adjustments will be made as needed. The document includes:

- a groundfish species frame of more than 200 species that Science suggests fall within the research mandate of the Groundfish Section (GFS) of the DFO Science Branch, Pacific Region, and for which a stock assessment might be requested;
- a recommended separation of the frame into higher priority (Type A) and lower priority (Type B) species;
- a screening of the Type B species to identify a short list which should receive more assessment work for the 2012-2021 period;
- a draft assessment schedule of the Type A and selected Type B species for the 2012-2021 period;
- a consultative process for conducting the prioritizing and scheduling.

### 6.3.2. Canadian Science Advisory Secretariat

Science is the basis for sound decision making and DFO Science Sector provides information on the consequences of management and policy options, and the likelihood of achieving policy objectives under alternative management strategies and tactics. The

Canadian Science Advisory Secretariat (CSAS) oversees the provision of all scientific advice required by operational client sectors within the Department (Fisheries and Aquaculture Management, Oceans and Habitat Management, and Policy). In the Pacific Region, science advisory processes are managed by the Centre for Science Advice Pacific (CSAP)<sup>2</sup>.

Scientific assessments and advice respecting the assessment and management of this fishery is peer reviewed annually in Regional Peer Review meetings. Government and non-government individuals with knowledge and technical expertise pertaining to each peer review meeting are invited to contribute to the peer review and development of advice. The schedule of CSAS meetings is available online at: <u>http://www.isdm-gdsi.gc.ca/csas-sccs/applications/events-evenements/index-eng.asp</u>. General information about the CSAS Policies, Procedures, Schedule and Publications can be found at: <u>http://www.dfo-mpo.gc.ca/csas-sccs/index-eng.htm</u>.

During the 2016/17 fishing season, the Science Branch Groundfish Section scheduled a Review of International Best Practices to Assigning Groundfish Species to Tiers for the Purposes of Stock Assessment Based on Data Availability and Richness through the CSAS process. Reports from this peer review meetings are being finalised and will be available at the website link above. An evaluation of Sablefish management procedures, and assessments for Walleye Pollock and Queen Charlotte Sound Pacific Ocean Perch, as well as Pre-COSEWIC reports for Canary and Rougheye Rockfish are scheduled for 2017/18.

During the summer of 2016, DFO Science Branch underwent a re-organization to better align programs and personnel with existing and emerging governmental priorities. As a result the Groundfish Science Section ceased to exist as a distinct organizational unit. Staff have been redistributed amongst the Quantitative Assessment Methods Section, the Offshore Assessment and Monitoring Section, the Fisheries and Assessment Data Section and the Ecosystem Sciences Division. Future requests for Groundfish Science Advice will need to be ranked in a larger Multi-species assessment framework that includes salmon, herring and invertebrates as well as groundfish. Resources will be assigned to various assessment tasks based on priority. Coincident with the reorganization a redistribution of staff to new positions within the department along with numerous retirements have, in at least the short term, resulted in fewer resources being available to address groundfish science questions for Fisheries and Aquaculture Management, Oceans and Habitat Management, and Policy. DFO is however currently undergoing a National Recruiting Process and additional resources may become available in the future.

Science advice, proceedings and stock assessments/scientific evaluations resulting from CSAS meetings are available online at: <u>http://www.meds-sdmm.dfo-mpo.gc.ca/csas-</u>

<sup>&</sup>lt;sup>2</sup> Pacific Halibut and Pacific Hake are two groundfish species whose assessments are delivered outside the CSAP process. These species are each managed under the auspices of treaties between Canada and the United States, with associated annual stock assessment processes.

<u>sccs/applications/Publications/index-eng.asp</u>. The following provides a brief description of the various documents published by CSAS.

Science advice, proceedings and stock assessments/scientific evaluations resulting from of CSAS meetings are available online at: <u>http://www.meds-sdmm.dfo-mpo.gc.ca/csas-sccs/applications/Publications/index-eng.asp</u>. The following provides a brief description of the various documents published by CSAS.

• Science Advisory Reports

Science Advisory Reports (SAR) summarise the technical considerations and document the conclusions and advice developed during a CSAS science peer review process. SAR include traditional Stock Status Reports, Ecosystem Status Reports, and Habitat Status Reports, as well as advice pertaining to management strategies, frameworks and guidelines on the assessment or evaluation on specific issues, impacts of human activities on ecosystem components. Recovery assessments for species or populations are also included in this series.

• Research Documents

Research Documents are peer-reviewed, technical publications that document the scientific evidence and evaluation taken into consideration in the development of science conclusions and advice presented in Science Advisory Reports.

• Proceedings

Proceedings record the activities at CSAS peer review meetings or workshops. The Proceedings generally record decisions, recommendations, and major points of discussion at these meetings and workshops. Proceedings capture the diversity of opinion present at the meeting or workshop.

• Science Responses

The Science Responses document information and advice provided by DFO Science for issues handled via the Science Special Response Processes (SSRPs). SSRP is a streamlined peer review process that deals with urgent and unforeseen requests for advice, for situations where the timelines for providing the advice do not allow for a full peer review process, in cases where there is a clear and valid framework to provide advice or for cases where DFO is not the final decision-making body.

### 6.4. Precautionary Approach (PA)

The Department has recently begun implementation of the Sustainable Fisheries Framework (SFF), which is a toolbox of existing and new policies for DFO and other interests to sustainably manage Canadian fisheries in order to conserve fish stocks and support prosperous fisheries (<u>http://www.dfo-mpo.gc.ca/fm-gp/peches-fisheries/fish-ren-peche/sff-cpd/overview-cadre-eng.htm</u>).

Fisheries worldwide are under increasing pressure, creating challenges for policy makers, resource managers, and interested parties to make informed decisions regarding the conservation, recovery, and wise management of these resources. DFO held consultations

throughout Canada in 2007 and 2008 to develop strategies to ease ecosystem pressures and enhance the capacity of the resource to sustain growing industry needs. New conservation policies have been developed to implement the ecosystem and precautionary approaches to fisheries management. These new policies, incorporated into development of new Integrated Fisheries Management Plan (IFMP) templates, will join existing policies in a framework to promote sustainable fisheries.

The new fishery decision-making framework incorporating the precautionary approach policy (available at the weblink listed above) applies to key harvested fish stocks managed by DFO, including commercial, recreational, or food, social, and ceremonial fisheries.

The framework requires that a harvest strategy be incorporated into respective fisheries management plans to keep the removal rate moderate when the stock status is healthy, to promote rebuilding when stock status is low, and to ensure a low risk of serious or irreversible harm to the stock. It also requires a rebuilding plan when a stock reaches low levels.

In general, the precautionary approach in fisheries management is about being cautious when scientific knowledge is uncertain, and not using the absence of adequate scientific information as a reason to postpone or fail to take action to avoid serious harm to fish stocks or their ecosystem. This approach is widely accepted as an essential part of a sustainable fisheries management. Applying the precautionary approach to fisheries management decisions entails establishing a harvest strategy that:

- identifies three stock status zones healthy, cautious, and critical according to upper stock reference points and limit reference points;
- sets the removal rate at which fish may be harvested within each stock status zone; and
- adjusts the removal rate according to fish stock status variations (i.e., spawning stock biomass or another index/metric relevant to population productivity), based on pre-agreed decision rules.

All new groundfish stock assessments will be written in a manner consistent with the Department's Precautionary Approach.

### 6.5. Research

Listed below are the Department groups and processes involved in groundfish stock assessment and research.

### 6.5.1. Science Branch

A goal of the Fisheries and Oceans Canada Science Branch is to provide high quality knowledge, products and scientific advice on Canadian aquatic ecosystems and living resources, with a vision of safe, healthy, productive waters and aquatic ecosystems. Groundfish research and stock assessments are conducted jointly between the Offshore Monitoring and Assessment, Quantitative Assessment Methods, and Fisheries and Assessment Data Sections of the Aquatic Resources Research and Assessment Division in collaboration with staff in the Ecosystems Sciences Division of Science Branch.

- 6.5.2. Offshore Monitoring and Assessment
- 6.5.2.1. Synoptic Surveys

Groundfish Multi-species Hook and line surveys

The Hook and line surveys program consists of three distinct components: 1) an annual survey of the inside waters using A DFO research platform, staffed by DFO staff, 2) an Outside waters hard bottom hook and line survey supported through a use of fish agreement with Pacific Halibut Management Association (PHMA), staffed by contracted sea going technicians and 3) deployment of a third technician aboard chartered survey vessels during the International Pacific Halibut Commission's (IPHC) annual coastwide standardized stock assessment (SSA) survey.

Since 2003 the inside longline research survey has been conducted aboard the R/V CCGS Neocaligus. This survey is designed to cover the inside (Strait of Georgia) waters over two years, rotating between northern and southern portions. These surveys are conducted over hard bottom between 41 and 100 m in depth to determine the catch by species and to collect biological samples. These surveys were initiated in 2003 in Areas 12 and 13, and have alternated with more southern management areas since then.

In 2006, a research survey was initiated in collaboration with the research committee of the Pacific Halibut Management Association. This survey is part of an effort to index groundfish populations in all areas of the coast. The survey grid developed for hard bottom areas are matched alongside those developed for the coastwide trawl surveys. Data from both the longline and trawl surveys will provide coastwide abundance indices and ancillary biological data for the more commonly caught species and provide general distributional data for all the others.

Employing a depth stratified random design, hard bottom areas coastwide will be surveyed with longline gear over a two year period, alternating between northern and southern portions of Canada's Pacific coast. A target of 200 fishing sets are selected in each year and three commercial fishing vessels are chartered to fish in one of three areas within the northern or southern portion of the coast each year. The northern portion of the coast is scheduled to be surveyed in 2017.

In 2003, cooperative work with industry and the International Pacific Halibut Commission (IPHC) was initiated to collect data on catch other than halibut on the annual SSA in B.C. waters. A third technician has been employed in B.C. waters to collect hook by hook catch information as well as biologically sample rockfish species caught on the survey. Data from this survey provides an annual coastwide relative abundance index for rockfishes as well as distributional information for all other catch.

Groundfish Trawl Multi-Species Surveys

Since 2003, a series of Groundfish Trawl Multi-species surveys have been conducted jointly between the Department and the groundfish industry through the Canadian Groundfish Research and Conservation Society. The purpose of the surveys is to gather fishery independent data to provide usable relative abundance indices for as many benthic and near benthic fish species as is reasonable and obtain supporting biological samples of size and age composition.

This survey program is comprised of five area specific surveys. Three areas, the Strait of Georgia, the west coast of Vancouver Island and Hecate Strait are surveyed using the DFO research vessel the CCGS WE Ricker, staffed with DFO science personnel. The two remaining areas, Queen Charlotte Sound and the West Coast of Haida Gwaii are surveyed with chartered commercial fishing vessels supplied by industry through the CGRCS and staffed with a combination of DFO and contracted sea going personnel. Areas are surveyed on a biennial rotation with Queen Charlotte Sound and Hecate Strait being surveyed in even years and the West Coast of Vancouver Island and the west coast of Haida Gwaii being surveys in odd year. The Strait of Georgia is surveyed on a triennial rotation.

These surveys employee a depth stratified random design, target trawlable bottom coastwide and integrate with the longline hard bottom survey to provide comprehensive coverage between 50 and 500 m depth coastwide.

### 6.5.5 Sablefish Research and Assessment Survey Program

The Sablefish Research and Assessment Survey Program includes four primary components:

- A Randomized Tagging survey captures sablefish for tagging and release following an area and depth stratified randomized survey design. The catch rate data are used to derive an index of stock abundance and are a primary input to the sablefish management procedure. Tag-recoveries can be used for deriving estimates of gear selectivity, studying movement, and potentially for deriving a tagging-based index of abundance.
- An inlets survey captures sablefish for tagging and release in standardized sets at four mainland inlet localities. As with the Randomized Tagging survey, tagged sablefish captured during the survey are measured, re-tagged and released.
- A Benthic Contact project is being conducted by researchers from the Canadian Sablefish Association, Simon Fraser University, and DFO Science. The project is intended to provide quantitative estimates of the area contacted by longline trap gear using sensors that capture gear movement during a set and video cameras in high-pressure housings that capture imagery of the benthos. Prototypes of both types of equipment were first tested in 2012 and deployment is anticipated to continue through 2017, both during the annual assessment survey and at S'Gaan Kinghlas –Bowie MPA.

 A Traditional Standardized survey was conducted from 1990 – 2010 but was put into hiatus and is unlikely to be resumed. The activity required standardized sets at nine offshore fishing localities and biological sampling. One set was made in each of five depth intervals in each locality. Catch rates from these sets were used as a stock index until it was determined that the area and depth randomized survey had superior stock indexing properties. Data from this activity are used in the management strategy evaluation for sablefish to help estimate historical biomass.

# 7. ECONOMIC, SOCIAL AND CULTURAL IMPORTANCE

The purpose of this section is to provide a socio-economic overview of groundfish fisheries in British Columbia using available information. This summary addresses groundfish in the context of the Aboriginal food, social, and ceremonial fishery, the recreational fishery, and the commercial fishery including harvesting, processing, and export activity. The focus of this section is on the economic activity of the fisheries rather than measures of economic value (i.e. consumer and producer surpluses). Where available, information on the social and cultural context of the fisheries has been included; these sections may be expanded in future years, as additional information is made available. The information from 2003 to 2015 is included, although the entire period is not covered in all instances due to data limitations. DFO recognizes the unique values of each of the fisheries described here. The overview provided by this profile is intended to help build a common understanding of the socio-economic dimensions of the fisheries rather than compare the fisheries.

# 7.1. Aboriginal Food, Social, and Ceremonial Fishery

# 7.1.1 Participation

Generally, there are three categories of Aboriginal participation in fisheries – food, social, and ceremonial (FSC), commercial, and treaty.

### 7.1.1.1 Participation in the Food, Social, and Ceremonial Fishery

Section 35(1) of the Constitution Act, recognizes and affirms the existing Aboriginal and treaty rights of the Aboriginal peoples in Canada, however it does not specify the nature or content of the rights that are protected. In 1990, the Supreme Court of Canada issued a landmark ruling in the Sparrow decision. This decision found that the Musqueam First Nation has an Aboriginal right to fish for FSC purposes. The Supreme Court found that where an Aboriginal group has a right to fish for FSC purposes, it takes priority, after conservation, over other uses of the resource. The Supreme Court also indicated the importance of consulting with Aboriginal groups when their fishing rights might be affected.

The Aboriginal Fisheries Strategy (AFS) was implemented in 1992 to address several objectives related to First Nations and their access to the resource. These included:

- To provide a framework for the management of fishing by Aboriginal groups for food, social and ceremonial purposes.
- To provide Aboriginal groups with an opportunity to participate in the management of fisheries, thereby improving conservation, management and enhancement of the resource.
- To contribute to the economic self-sufficiency of Aboriginal communities.
- To provide a foundation for the development of self-government agreements and treaties.
- To improve the fisheries management skills and capacity of Aboriginal groups.

AFS fisheries agreements may identify the amounts of species including groundfish that may be fished for FSC purposes, terms and conditions that will be included in the communal fishing licence, and fisheries management arrangements. Currently approximately 58 coastal First Nations are issued communal licences by the Minister of Fisheries and Oceans that include groundfish for FSC purposes.

# 7.1.1.2 Participation in the Commercial Fishery

Aboriginal participation in the commercial fishery, either communally or individually, is described below in section 7.3.

# 7.1.1.3 Participation in Modern Aboriginal Treaties

Fisheries chapters in modern First Nation treaties may articulate a treaty fishing right for FSC purposes that are protected under Section 35 of the Constitution Act, 1982. Some modern treaty First Nations are provided commercial access either through the general commercial fishery or a Harvest Agreement. While this commercial access may be referenced in the treaty, it is not protected under the Constitution Act.

Four modern treaties (Nisga'a Final Agreement, Tsawwassen First Nation Final Agreement (TFA), Maa-nulth First Nations Final Agreement (MNA), and Tla'amin Nation Final Agreement) have been ratified in British Columbia.<sup>3</sup>

The Maa-nulth treaty includes five Nuu-cha-nulth First Nations (Ka:'yu:k't'h/Che:k'tles7eth, Huu-ay-aht, Toquaht, Uchucklesaht, Ucluelet) and came into effect in April 2011; it provides for commercial groundfish in a Harvest Agreement.

7.1.2 Social and Cultural Significance

There are approximately 204 First Nations in British Columbia, of which 187 qualify for AFS funding. Fisheries and the harvest and management of aquatic resources have particular importance to many Aboriginal communities. Many Aboriginal communities

<sup>&</sup>lt;sup>3</sup> Details of concluded final agreements can be found at <u>https://www.aadnc-aandc.gc.ca/eng/1402584983606/1402585060047</u>.

are located adjacent to key fishing sites, oceans and aquatic resources, and consider the management of these resources to be matters important to these communities. There are Aboriginal groups who are seeking greater access to economic opportunities from aquatic resources as a potential driver for economic development in their communities; more stability in FSC fisheries; a greater role in the aquatic resource and oceans management decisions that affect them; and a greater role in stewardship, including stock assessment, oceans and habitat management, conservation and protection, and recovery strategy development and implementation.

# 7.2. Recreational Fishery

Recreational, or sport fishing, is a leisure activity that may also provide food for personal use. These activities provide benefits to the individual participants as well as contribute directly and indirectly to the economy through fishery related expenditures. This section focuses primarily on economic activity rather than the economic benefits to individual anglers or businesses. Catch levels in the recreational groundfish fishery are managed using area specific openings and retention levels. There are no restrictions on the number of tidal water recreational licences.

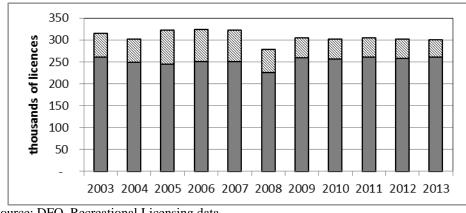
# 7.2.1 Participation

Tidal water recreational licences permit access to all marine species, including many groundfish, under the conditions described in the BC Sport Fishing Guide. The number of tidal water licences sold for access in BC decreased from around 337,000 in 2003 to a low of 300,000 in 2008 where it remained for a number of years; there was a sharp increase in 2014 to about 336,000 (Figure 1). The majority of the decline was due to a decrease in the sale of licences to non-Canadian residents, while the recent increase was due to increased sales to residents.

The National Recreational Fishing Survey is conducted every five years.<sup>4</sup> In 2010, approximately 42% of responding anglers identified Halibut as one of their top three preferred species, while 14% identified Lingcod and 7% identified rockfish in their top three (DFO internal data). This suggests that over 120,000 anglers may target groundfish species each year. Fewer BC residents place Halibut in their top three (38%), than do anglers from outside BC (52%). Resident and non-resident anglers fished an estimated 2 million days in BC tidal waters. Approximately 16% of the days fished included time fishing for halibut, while 12% and 11% included time fishing for lingcod and rockfish, respectively.

<sup>&</sup>lt;sup>4</sup> DFO. National Recreational Fishing Survey in Canada. 2010 information online at: <u>http://www.dfo-mpo.gc.ca/stats/rec/can/2010/index-eng.htm</u> and 2005 information online at: <u>http://www.dfo-mpo.gc.ca/stats/rec/can/2005/index-eng.htm</u> (accessed November 1, 2012).

# Figure 1: BC tidal water recreational fishing licences sold to Canadians (solid) and non-residents (pattern) 2003-14 (thousands of licences)



Source: DFO. Recreational Licensing data.

The number of businesses in BC that provide recreational fishing services directly to anglers (e.g. guides and charters) is unknown.

# 7.2.2 Economic Contribution

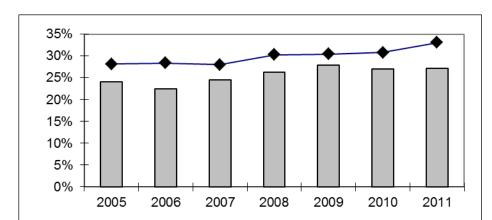
Between 2005 and 2011, the contribution of the saltwater recreational fishing sector (all species) to the real gross domestic product (GDP)<sup>5</sup> and employment in BC grew by 9% and 5% respectively (Figure 2). Based on the methodology used, of the GDP and employment attributed to the fisheries and aquaculture sectors in BC, saltwater recreational fishing accounted for 27% of GDP and 31% of employment.<sup>6</sup> The portion of this contribution that is attributable to groundfish was not determined. However, the data from the 2010 National Survey of Recreational Fishing indicates that halibut, lingcod and rockfish accounted for approximately 23% of total direct fishing expenditures and about 30% of expenditures on fishing packages in BC.

Determining the contribution of the recreational fishing sector to the economy is complicated, as some, but not all, of the GDP, employment and revenue attributable to the industry is also part of the province's tourism sector. Tourists are those people who travel 80 kilometres or more from their usual place of residence in order to participate in the activity. While many anglers live near to the coast of BC and can participate without travelling far from home, others must travel to participate in the tidal water recreational fishery and are classified as tourists. Consequently, there is significant overlap in the

<sup>6</sup> BC Stats. 2013. British Columbia's Fisheries and Aquaculture Sector: 2012 edition. Available at: <u>http://www.bcstats.gov.bc.ca/StatisticsBySubject/BusinessIndustry/FisheriesAquacultureHuntingTrapping.aspx</u> (Accessed September 2, 2014). The report includes details on data sources and limitations, which the reader should be aware of before using the data from the report. Of special note is that methods and data used to measure variables such as GDP, employment and income vary significantly between the sectors.

<sup>&</sup>lt;sup>5</sup> Gross Domestic Product includes wages to labour, owner profits and earnings, return on capital investments, changes in inventories, and depreciation on capital.

economic values for the recreational fishing sector and the tourism sector. Approximately 30% of the overall recreational fishing sector's contribution to GDP is the result of activities not directly related to fishing, but rather includes non-angling activities undertaken by tourist anglers (e.g. visiting a museum).



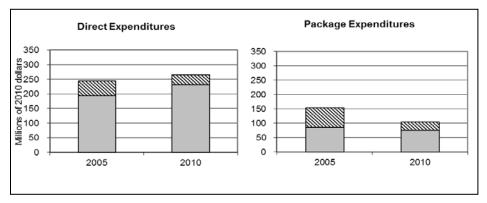
# Figure 2: Share of BC fisheries and aquaculture sector GDP (bars) and employment (line) from the saltwater recreational fishing sector, 2005-2011

Source: BC Stats. 2012. British Columbia's Fisheries and Aquaculture Sector.

The calculation of GDP used, among other data sources, expenditure estimates from the National Survey of Recreational Fishing. Expenditures by tidal water anglers in BC in constant 2010 dollars, increased from 2005 to 2010 (Figure 3). Direct expenditures increased by 8% between 2005 to 2010 period, while expenditures on packages decreased by 33% during this period. Expenditures on fishing packages by BC resident anglers has increased considerably over the past decade; in real terms, it increased by over 13% between 2005 and 2010 and BC residents are now the primary consumers of fishing trip packages in the province.

Canadian and international tourists account for approximately 25% of tidal water recreational licences purchased in BC. In 2010, 47,269 of the anglers surveyed were not from BC. Of the international visitors, 47% reported they would not have come to BC had there not been tidal water fishing opportunities, while 32% of Canadian visitors would not have come.

Figure 3: Direct and package expenditures on tidal water recreational fishing by Canadians (solid) and non-residents (pattern), 2005 and 2010 (million 2010 dollars)



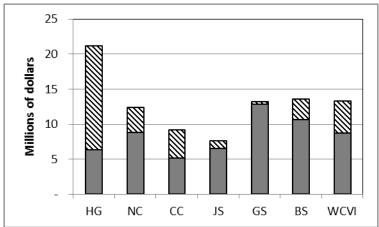
Source: DFO. National Recreational Fishing Survey in Canada.

# 7.2.3 Social and Cultural Significance

There is a lack of data on the location of recreational fishing sector dependent employment, and thus it is not possible to comment on the social significance of the fishery. However, it is recognized that recreational fishing activities - in particular, providers of fishing packages - often occur in more remote locations, providing important direct and indirect employment opportunities in these communities.

Regional estimates of angler expenditures attributable to groundfish activity illustrate differences between regions (Figure 4). In 2010, expenditures attributed to groundfish species (halibut, lingcod and rockfish) were highest in Haida Gwaii (\$21 million), where most expenditures were on packages, and lowest in the Johnston Strait area (almost \$8 million), where most expenditures were directly on fishing activity. The share of angler expenditures as a result of effort on groundfish varied between 13% (Georgia Strait) and 38% (Haida Gwaii) of the region's total direct expenditures, and 5% (Georgia Strait) and 38% (West Coast Vancouver Island) of the region's total package expenditures.

Figure 4: Angler 2010 direct expenditures (solid) and package expenditures (pattern) for groundfish (Halibut, Lingcod and rockfish) by region (millions of dollars).



**Note**: HG = Haida Gwaii; NC = North Coast; CC = Central Coast; JS = Johnston Strait; GS = Georgia Strait; BS = Barkley Sound; WCVI = West Coast Vancouver Island.Source: DFO internal analysis of National Survey of Recreational Fishing (2010).

Additional information on the history and vision for recreational fisheries can be found in the document "Vision for Recreational Fisheries in BC" (<u>http://www.pac.dfo-mpo.gc.ca/consultation/smon/sfab-ccps/docs/rec-vision-eng.pdf</u>)

# 7.3. Commercial Fishery

The economic activity generated from commercial groundfish fishing sector includes harvesting, processing (including export activities) and the retail and distribution sectors. These activities provide benefits to the individual businesses owners as well as contribute directly and indirectly to the economy through expenditures on labour, supplies and services. This section is not able to address the activities associated with the retail and distribution sectors, and thus, may underestimate the economic activity associated with commercial harvest.

# 7.3.1 Participation

The number of active vessels, and thus presumably crew, involved in the harvest of groundfish declined between 2007 and 2015, from 304 vessels to 252. In 2014, according to DMP records only 245 vessels were active in the groundfish fisheries, the lowest level during the period of analysis. While groundfish vessels operate with between one and six individuals,<sup>7</sup> it is not possible to estimate the number of unique individuals involved in the harvest of groundfish (e.g. owner-operators and hired captains and crew) and a

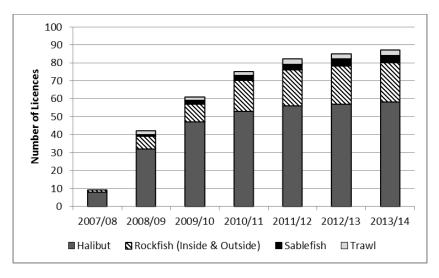
<sup>&</sup>lt;sup>7</sup> Nelson, S. 2011. Pacific Commercial Fishing Fleet: Financial Profiles for 2009. Prepared for Fisheries and Oceans Canada, Pacific Region. June. Pacific Commercial Fishing Fleets Financial Profiles Series, 2011-4. 160pp. Available at: http://www.dfo-mpo.gc.ca/Library/343762.pdf

decrease in the number of active vessels may not be associated with a decrease in full time equivalent employment.

In 2011 approximately 90 unique facilities of the 248 seafood processing facilities in BC processed some groundfish (self or custom).<sup>8</sup> Of the approximately 3,742 full time equivalent jobs allocated to the processing of wild caught fish and shellfish, about 28% (1,035) are attributed to processing halibut and other groundfish.

Aboriginal participation in the groundfish fishery may occur through communal licences, or as individual ownership of licences and vessels. Information on individual ownership is not available. Communal licences (F) identify communal Aboriginal participation within the commercial groundfish fishery and allow Aboriginal communities to designate vessels and individual fishers to carry out the fishing. The ATP and PICFI programs have been used by DFO to acquire commercial groundfish licence eligibilities (K, L, ZN, T) (Figure 5). The ATP and PICFI programs have also acquired and distributed slightly more than 16% of the total halibut quota, 15% of the sablefish quota as well as small amounts of quota for most trawl species. In 2014, PICFI allocated groundfish licences and quota in agreements with 19 Commercial Fishing Enterprises.

Figure 5: Cumulative Acquisition of Groundfish Licences by PICFI and ATP, 2007-2014



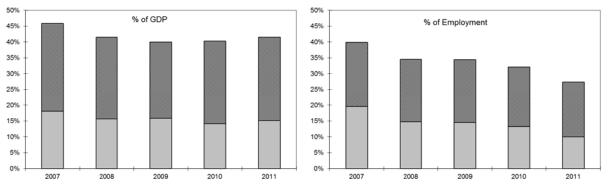
### 7.3.2 Economic Contribution

In 2011, the commercial capture fishery (excluding the retail and distribution sectors) accounted for 41% of the GDP (15% from fish harvesting and 26% from seafood processing) attributed to fisheries and aquaculture in BC (Figure 6). The commercial fishery also accounted for 27% of the employment (10% from fish harvesting and 17% from seafood processing) attributed to fisheries and aquaculture in BC based on the

<sup>&</sup>lt;sup>8</sup> BC Agriculture. 2015. 2011 Processor Employment Survey. Available at: <u>http://www2.gov.bc.ca/gov/content/industry/agriculture-seafood/statistics/industry-and-sector-profiles. Plus</u> <u>additional analysis for DFO.</u>

methodology used. The groundfish fishery was the largest component of the fish harvesting sector and was responsible for approximately 38% of the GDP for the fishing harvesting sector. There is no information on the share of processing GDP attributable to groundfish; however, over the past 5 years groundfish accounted for an average of about 38% of the wholesale value for the wild fish processing.<sup>9</sup>

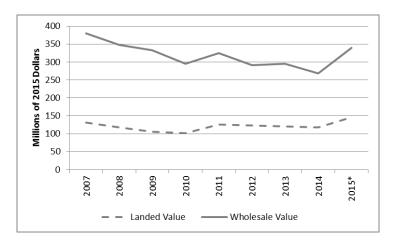
# Figure 6: Share of BC fisheries and aquaculture sector GDP and employment accounted for by capture fishing (solid bar) and fish processing (pattern bar), 2007-2011 (% of fisheries and aquaculture sector total)



Source: BC Stats. 2012. British Columbia's Fisheries and Aquaculture Sector.

The real landed value of the groundfish fishery declined from 2007 through to 2014, but appears to have increased in 2015 (Figure 7). The quantity of landings declined by over 25% during the 9-year period, while inflation adjusted average prices increased for many species (halibut, lingcod, some rockfish, sablefish) or were stable. The real wholesale value of the fishery also declined from 2007 through to 2014; although the preliminary estimate suggests an increase in 2015.

# Figure 7: Groundfish landed and wholesale inflation adjusted values, 2000-2015 (Millions of 2015 dollars)



<sup>&</sup>lt;sup>9</sup> British Columbia Seafood Industry Year in Review. Various years. BC Ministry of Environment. http://www.env.gov.bc.ca/omfd/index.html

Source: Landed value calculated from Dockside Monitoring Program landings and sales slip prices. Wholesale value from British Columbia Seafood Year in Review 2007-2014. 2015 wholesale value estimated from landed value.

The export data does not allow for identification of all groundfish species (e.g. rockfish); however, for most identifiable species there has been a decline in export values until 2014, when values increased (Figure 8). This appears to be primarily due to reduced volumes as inflation-adjusted prices were steady or increased for all species, except for cod, soles and dogfish which had price declines. BC also imports substantial quantities of groundfish. Between 2009 and 2015, the average value of imports to BC for Halibut (all species), Cod, Pollock and Sablefish, were \$45.1M, \$14.6M, \$4.1M and \$1.8M respectively (in 2015 dollars).

In August 2014, the Russian Federation imposed a one year import ban on a range of food products including fish; the ban applied to products from Canada, the United States, Australia, the European Union and Norway. Between 2007 and 2013, seafood exports from BC to Russia increased by 120%, with hake accounting for an average of 81% of the total value. During the initial year of the ban (2014), the total quantity of hake exports were down 27% from the 2013 level (Figure 9). In 2015 exports of hake to Russia were zero. A combination of new markets and additional export volume to existing markets resulted in 2015 hake export volume being only 7% lower than in 2013. However, there was a sharp decline in average export price (2015 \$ per kg), such that the inflation adjusted value in 2015 was 27% lower than in 2013.

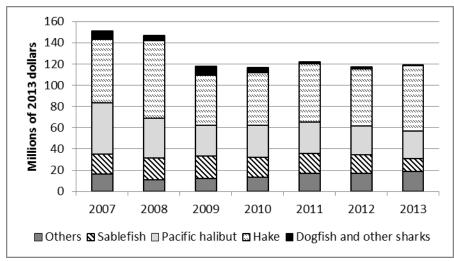


Figure 8: Value of key groundfish exports, 2007 to 2013 (in millions of 2013 dollars)

Note: Hake is sum of cusk+hake HS codes, plus hake-only HS codes. Other groundfish species includes cod other than Atlantic, flounders, lingcod, ocean perch, pollock including cusk+pollock, rays, skates, soles and other flatfish.

Source: Statistics Canada. EXIM. Accessed October 24, 2016.

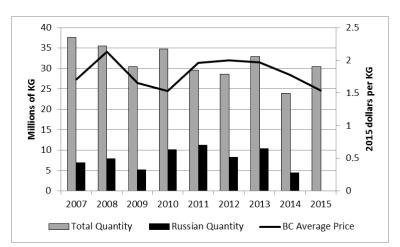


Figure 9: Hake export quantity and average export price 2007-2015

Much of the commercial groundfish fishery in BC has been managed using limited access and individual vessel-based quota, in some cases for decades. Integration of the groundfish fleets was made permanent in 2009 after being initiated in 2006. Integration allows for a combination of temporary and permanent transfers of quota allocations between licences. In response, fishing vessel owners, including individuals and processors, have developed a range of business strategies that generally include licences in multiple fisheries.

Some of these changes can be seen when looking at vessels by main fishery between 2005 and 2012; main fishery is the fishery that accounts for the largest share of the vessel revenues (Table 1). For groundfish, 2005 was pre-integration and landings and real landed value were at or near peak levels. Of the 423 vessels that participated in the groundfish fisheries, 67% (282) earned the majority of their revenue from one of the fisheries. The remainder of the vessels (141) obtained the majority of their fish harvest revenues from fisheries other than groundfish. Since 2005, harvest limits have been reduced for numerous species in response to updated information about stock status.

By 2012, the number of vessels participating in the groundfish fisheries declined to 302 and 224 of those vessels earned the majority of their revenue from groundfish. The average inflation adjusted revenue per vessel was lower, despite price increases for halibut, lingcod, and sablefish well above the rate of inflation. Vessels that obtained the majority of their revenue from groundfish trawl focused almost entirely on the trawl fishery with less than 1% of average revenues from other fisheries. Vessels that earned the majority of their revenue from the sablefish and rockfish fisheries had more diverse revenue streams. Over this period fuel and lease costs, which are significant for the groundfish fisheries, increased at rates well above the overall inflation rate. Consequently, the interplay of consolidation and changes in landings, real prices and costs contributed to varied outcomes in net income for vessels and fisheries.

### Table 1: Average Revenues per Vessel by Main Fishery<sup>a</sup>, 2005 and 2012.

	Greatest share of annual revenues from:								
	Trawl		Halibut		Sablefish		Rockfish		
	2005	2012	2005	2012	2005	2012	2005	2012	
Vessels (#)	70	54	163	131	17	22	32	17	
Avg Revenue, all fisheries		959	361	347			19	76	
'000s 2012\$ per vessel	1,358				1,770	1,173			
% from Main Fishery	69%	100%	76%	76%	88%	79%	85%	73%	
% from Other Fisheries	31%	0%	24%	24%	12%	21%	15%	27%	

<sup>a</sup>Note: Main fishery is the fishery from which a vessel receives the greatest share of revenue. Source: DFO internal data.

To address concerns regarding the financial viability of the small boat groundfish fleet, a research project has been initiated by the Canadian Fisheries Research Network. The project, will among other things, evaluate the trade-offs between economic benefits and harvest alternatives.<sup>10</sup> This research involves industry, government and academia.

For Aboriginal communities and individuals, participation in the commercial groundfish fishery provides socio-economic benefits from revenues generated by leasing, profits from harvesting and employment-generated income.

# 7.3.3 Social and Cultural Significance

There is a lack of information on communities of residence for groundfish captains and crew. Consequently, it is not possible to comment of the social significance of the groundfish harvesting sector to BC communities. In the case of processing employment, past work has suggested a strong correlation between the off-loading location of groundfish and processing employments.<sup>11</sup> There are smaller centres for which commercial fishing and fish processing are integral elements of the local economy. In some locations, groundfish represents a significant component of processing employment.<sup>12</sup>

There is a long history of commercial groundfish fishing in British Columbia. This history has been documented by several authors, although the link between current culture and the historical significant is less documented.<sup>13</sup> The industrial halibut fishery harvested halibut back to the 1880's, but the harvest was largely marketed in Seattle until

<sup>&</sup>lt;sup>10</sup> Canadian Fisheries Research Network. 2012. Project 3.3a – Applying management strategy evaluation to identify economically viable harvesting options for the B.C. small boats groundfish fleet. <u>http://www.cfrn-rcrp.ca/tiki-index.php?page=Public-Project3.3a-EN</u>. Accessed November 30, 2012. An update is not available.

<sup>&</sup>lt;sup>11</sup> Fraser and Associates. 2008. Linkages Between the Primary Fish Production and Fish Processing Sectors in British Columbia: Final phase 2 report. Prepared for the Department of Fisheries and Oceans, Pacific Region. Victoria, British Columbia.

<sup>&</sup>lt;sup>12</sup> BC STATS. (2010). Groundfish and Sardine Fisheries. Available online at:

http://www.env.gov.bc.ca/omfd/reports/ . Last accessed December 29, 2011.

<sup>&</sup>lt;sup>13</sup> For example: Forester, Joseph E. and Anne D. Forester. 1975. British Columbia's Commercial Fishing History. Hancock House Publishers Ltd., Saanichton, BC.

the arrival of the railroad.<sup>14</sup> From small shipments east in 1888, the fishery grew until it accounted for over 80% of Canadian halibut landings by the 1940s. Prince Rupert, labelled the "Halibut Capital of the World", originally shipped via steamships but switched to rail in 1913, with dozens of rail cars of iced halibut shipped each month.

The trawl fishery began with only a few nets in the early 1900s, with the otter trawl introduced in 1911. Initially most of the harvest was sold locally. The trawl fishery went through a number of periods of growth and decline, with growth during both World Wars. The WWII expansion was based largely on the development of the dogfish liver oil market. The groundfish fishery remains part of the BC coast<sup>15</sup>, with expanded methods, and provides seafood for domestic and international markets.

# 8. OTHER GROUNDFISH MANAGEMENT ISSUES

### 8.1. Depleted Species Concerns

8.1.1. Species at Risk

The *Species at Risk Act* (SARA) came into force in 2003. The purposes of the Act are "to prevent wildlife species from being extirpated or becoming extinct, and to provide for the recovery of a wildlife species that are extirpated, endangered or threatened as a result of human activity and to manage species of special concern to prevent them from becoming endangered or threatened". More information on SARA can be found at <u>www.sararegistry.gc.ca</u>.

In addition to the existing prohibitions under the *Fisheries Act*, under SARA it is illegal to kill, harm, harass, capture, take, possess, collect, buy, sell or trade any listed endangered or threatened animal or any part or derivative of an individual. These prohibitions apply unless a person is authorized, by a permit, licence or other similar document issued in accordance with SARA, to engage in an activity affecting the listed species or the residences of its individuals. Species listed as special concern are not included in these prohibitions.

Endangered, threatened, and special concern species in Pacific region currently listed under SARA can be found at <u>http://www.dfo-mpo.gc.ca/species-especes/listing-eng.htm</u>. In the Pacific Region, the following SARA-listed species may be encountered in groundfish fisheries:

- 1. Basking Shark Endangered
- 2. Blue Whale Endangered
- 3. Bluntnose Sixgill Shark Special Concern
- 4. Fin Whale Threatened

<sup>&</sup>lt;sup>14</sup> Forester, Joseph E. and Anne D. Forester. 1975. British Columbia's Commercial Fishing History. Hancock House Publishers Ltd., Saanichton, BC.

<sup>&</sup>lt;sup>15</sup> Robson, Peter A. and Michael Skog (editors). 1996. Working the Tides: A Portrait of Canada's West Coast Fishery. Harbour Publishing, Madeira Park, BC.

- 5. Green Sturgeon Special Concern
- 6. Grey Whale Special Concern
- 7. Harbour Porpoise Special Concern
- 8. Humpback Whale Threatened
- 9. Killer Whale northern resident population Threatened
- 10. Killer Whale offshore population Threatened
- 11. Killer Whale southern resident population Endangered
- 12. Killer Whale transient population Threatened
- 13. Leatherback Sea Turtle Endangered
- 14. Longspine Thornyhead Special Concern
- 15. North Pacific Right Whale Endangered
- 16. Rougheye Rockfish Types I & II Special Concern
- 17. Sea Otter Special Concern
- 18. Sei Whale Endangered
- 19. Steller Sea Lion Special Concern
- 20. Tope (Soupfin) Shark Special Concern
- 21. Yelloweye Rockfish Special Concern

Marine or anadromous species of fish designated by the Committee on the Status of Endangered Wildlife in Canada (COSEWIC) that are currently under consideration for listing under SARA include:

- Bocaccio Rockfish Endangered
- Darkblotched Rockfish Special Concern
- Quillback Rockfish Threatened
- Yellowmouth Rockfish Threatened
- North Pacific Spiny Dogfish Special Concern
- Eulachon, Fraser River Population Endangered
- Eulachon, Central Pacific Coast Population Endangered
- Eulachon, Nass/Skeena Population Special Concern
- Northern Fur Seal Threatened

### 8.1.2. Shark Codes of Conduct

Of the fourteen shark species in Canadian Pacific waters, three are listed under SARA (see above). The Basking Shark (*Cetorhinus maximus*) is listed as Endangered, and the Bluntnose Sixgill Shark (*Hexanchus griseus*) and Tope Shark (*Galeorhinus galeus*) are species of Special Concern. The primary threats to shark species have been identified as bycatch and entanglement. In order to address the conservation concerns with shark species, it is important that measures are taken to reduce the mortality of sharks resulting from these primary threats. As such, commercial fishing licences have been amended to include a Condition of Licence for Basking Sharks that specifies mitigation measures in accordance with SARA permit requirements.

Additionally, two 'Code of Conduct for Shark Encounters' documents have been developed to reduce the mortality of Basking Shark, as well as other Canadian Pacific

shark species such as Bluntnose Sixgill and Tope Shark resulting from entanglement and bycatch in commercial, aquaculture, and recreational fisheries. These guidelines include boat handling procedures during visual encounters with Basking Sharks, as well as best practices for handling Canadian Pacific shark species during entanglement encounters. These documents have been posted online and can be found at the following URL links.

Code of Conduct for Basking Sharks: <u>http://www.pac.dfo-mpo.gc.ca/fm-gp/species-especes/shark-requin/conduct\_basking-conduite\_pelerin-eng.html</u>.

Code of Conduct for Sharks: <u>http://www.pac.dfo-mpo.gc.ca/fm-gp/species-especes/shark-requin/conduct\_shark-conduite\_requin-eng.html</u>.

Industry has taken additional steps that complement these Codes of Conduct. Since the 2012/2013 season, the Groundfish trawl industry, in support of Fisheries and Oceans Canada's increased conservation efforts for some Elasmobranchs particularly those listed as SARA species has supported a prohibition on the selling and retention of Pacific Basking Shark, Tope (Soupfin) Shark or Bluntnose Sixgill Shark in the British Columbia groundfish trawl fishery.

Additionally, cognizant of the international efforts taken to protect shark species, the groundfish trawl industry has agreed to eliminate all directed fishing for shark species, other than North Pacific Spiny Dogfish, as of the 2012/2013 season.

Most current encounters of these and other shark species are not targeted, and the groundfish trawl industry has worked with the Department to develop practical measures and protocols that may minimize encounters and mortality. These protocols can be found in section 20 of the Groundfish Trawl Harvest Plan, which is Appendix 8 to this document.

Groundfish hook and line fisheries are also not permitted to retain sharks, other than North Pacific Spiny dogfish. DFO has also introduced a prohibition on shark finning. See harvest plan appendices for further details.

# 8.1.3. Whale, Leatherback Sea Turtle and Basking Shark Sightings or Entanglements

The Department welcomes assistance in the reporting of any whale, leatherback turtle or basking shark sightings or entanglement. Sightings for Basking Shark, Leatherback Sea Turtles and many whale species are infrequent in Pacific Canadian waters, and the collection of sightings data is very useful to scientists in determining population sizes and distributions of these species. Establishing this information can in turn help in recovery efforts under SARA.

To report sick, injured, distressed or dead marine mammals and sea turtles contact the DFO Marine Mammal Incident Reporting Hotline:

Toll free: 1-800-465-4336

To report whale or turtle sightings contact the BC Cetacean Sighting Network:

Toll free: 1-866-I-SAW-ONE (1-866-472-9663) Fax: (604) 659-3599 Email: sightings@vanaqua.org Internet:

To report basking shark sightings contact the Basking Shark Sightings Network: Toll free: 1-877-50-SHARK Email: <u>BaskingShark@dfo-mpo.gc.ca</u> <u>www.pac.dfo-mpo.gc.ca/SharkSightings</u>

#### 8.1.4. Whale Depredation

Depredation (the removal of fish from fishing gear) by killer whales and sperm whales has been reported in the groundfish longline fishery in British Columbia and Alaska.

Depredation is a learned behaviour that can spread throughout whale social groups and once established is impossible to eliminate. It is critical that harvesters do not encourage this learning by allowing whales to associate obtaining fish with fishing activity; encouraging this behaviour will quickly lead to significant losses for harvesters.

The most important approach to prevent this from spreading is by NOT feeding whales directly or indirectly and not hauling gear in the vicinity of killer whales and sperm whales. Typically killer whales pass quickly through an area allowing fishing to resume. It is also recommended that you advise other fish harvesters in the area if you encounter depredation. Additional tips on avoiding depredation events can be found in the DFO Marine Mammal Bulletin #2.

If you experience depredation by whales, please report the incident by email <u>MarineMammals@dfo-mpo.gc.ca</u> or by calling (604) 666-9965. Reporting all incidents will assist DFO mangers and fish harvesters in understanding this problem and help in developing strategies to avoid it.

### 8.1.5. Inshore Rockfish Conservation

In 2002, an inshore rockfish conservation strategy was established with initial measures introduced for recreational and commercial fisheries. The strategy addresses four areas under the fisheries management and stock assessment regime:

- a) Protect a part of inshore rockfish populations from harvest through the use of rockfish conservation areas.
- b) Collect information on total fishery mortalities through improved catch monitoring programs.
- c) Reduce harvests to levels that are less than the estimates of natural mortality (i.e. less than two percent).

d) Improve the ability to assess the status of inshore rockfish populations and monitor changes in abundance.

There are 164 Rockfish Conservation Areas (RCAs) in place within BC waters. The most recent additions were implemented February 1, 2007 in the Strait of Georgia area. Fish harvesters are reminded prior to fishing to check with the local DFO office to verify RCA and other closures currently in effect. A description of all RCAs can be found at: http://www.pac.dfo-mpo.gc.ca/fm-gp/maps-cartes/rca-acs/index-eng.htm.

Consultations with First Nations will continue so that management of their fisheries will be consistent with conservation objectives and Departmental obligations with respect to priority access for food, social, and ceremonial purposes.

### 8.1.6. Bocaccio and Yelloweye Rockfish Conservation

### Bocaccio

Based on updated science information and DFO's policy document "Guidance for the Development of Rebuilding Plans under the Precautionary Approach Framework", the Department set out a rebuilding plan in 2013 for stepped reductions of total annual Bocaccio mortality to a cap of 75 tonnes over 3 years (2013-14 to 2015-16) (see Appendix 9). The rebuilding plan accounts for aboriginal fishing opportunities. The Department has worked with fishing interests to develop measures that will reduce Bocaccio catch and enable stock rebuilding over the long term.

Following a 2014 review of the commercial groundfish fisheries' progress in reducing catch to meet the mortality caps, the measures for commercial groundfish fisheries were modified for the 2015/16 fishing season. Please refer to relevant conditions of licences, the Bocaccio Rebuilding Plan, and the harvest plans in the appendices of this IFMP for further information on the measures being undertaken to reduce Bocaccio catch in commercial and recreational fisheries. The Department will review the efficacy of these measures at the end of each fishing season and consider any additional measures necessary to achieve stock rebuilding.

Subsequent to the introduction of the rebuilding plan, in November 2013, the Committee On the Status of Endangered Wildlife In Canada (COSEWIC) reassessed Bocaccio as "Endangered". As such, the federal government is required to consider listing Bocaccio under SARA. This work will include engagement with stakeholders and First Nations.

### Yelloweye

Based on updated science information, the Department has set out a near term plan for stepped reductions of total Yelloweye outside population harvest from the estimated total catch mortality of 287 MT in 2014 to an annual mortality cap of 100 MT over 3 years (2016/17 to 2018/19) (see Appendix 9). This plan accounts for survey catches and aboriginal fishing opportunities.

Taking into consideration advice provided by fishing interests, the Department will continue to build upon management measures introduced in 2016 to make progress towards the mortality cap described above and has committed to future discussions in 2017 to define a more comprehensive plan for achieving the 100 MT mortality cap. 2017 management measures include a 40% reduction in the commercial groundfish TAC from 2016 (totalling an 81% reduction since 2015/16, given reductions introduced in 2016) and planned reductions in recreational fishing opportunities which will be finalised in the spring of 2017. The rebuilding plan will be updated in future years based on a review of progress against catch reduction targets.

## 8.2. Oceans and Habitat Considerations

In 1997, the Government of Canada enacted the *Oceans Act*. This legislation provides a foundation for an integrated and balanced national oceans policy framework supported by regional management and implementation strategies. In 2002, Canada's Oceans Strategy was released to provide the policy framework and strategic approach for modern oceans management in estuarine, coastal, and marine ecosystems. As set out in the *Oceans Act*, the strategy is based on the three principles of sustainable development, integrated management, and the precautionary approach.

For more information on the *Oceans Act*, please visit: <u>http://www.dfo-mpo.gc.ca/oceans/oceans-eng.htm</u>

The Oceans Act, the Canada Wildlife Act, and the National Marine Conservation Areas Act have given rise to several initiatives on the BC coast, which are listed below. As goals, objectives, and management plans are finalized for these initiatives, the Department's management of fisheries will be adapted as appropriate, in consultation with interested parties through Integrated Fisheries Management processes.

## **Canada's Marine and Coastal Areas Conservation Mandate:**

On June 8, 2016, the Minister of Fisheries, Oceans and the Canadian Coast Guard, unveiled Canada's strategy for reaching its domestic and international marine conservation targets of protecting 5% of Canada's marine and coastal areas by 2017 and 10% by 2020 (commonly referred to as Aichi Target 11). Canada's approach to achieving these marine conservation targets is guided by three foundational principles: science-based decision making; transparency; and, advancing reconciliation with Indigenous groups.

On the Pacific Coast, between now and 2020, Canada will be:

• Advancing the work already underway in areas progressing towards establishment including the proposed Hecate Strait and Queen Charlotte Sound Glass Sponge Reefs Oceans Act Marine Protected Area (MPA) and the Scott Islands marine National Wildlife Area;

- Exploring opportunities for establishing new, large Oceans Act MPAs in pristine offshore areas;
- Exploring opportunities to establish additional Oceans Act MPAs in areas under pressure from human activities through advancing MPA network development in the Northern Shelf Bioregion;
- Identifying existing and establishing new "other effective area-based conservation measures" based on advice provided by the Canadian Science Advisory Secretariat (such as fisheries closures), particularly to protect sensitive sponge and coral concentrations; and,
- Examining how to facilitate the designation process for Oceans Act MPAs, without sacrificing science or the public's opportunity to provide input.

## Pacific North Coast Integrated Management Area (PNCIMA)

An integrated management plan for the Pacific North Coast Integrated Management Area (PNCIMA) has been developed, in collaboration with the Province of British Columbia, First Nations and stakeholders to help coordinate various ocean management processes and to complement existing processes and tools including IFMPs. High level and strategic, the plan provides direction on integrated, ecosystem-based and adaptive management of marine activities and resources in the planning area as opposed to detailed operational direction for management. The plan outlines an ecosystem-based management (EBM) framework for PNCIMA that has been developed to be broadly applicable to decision-makers, regulators, community members and resource users alike, as federal, provincial and First Nations governments, along with stakeholders, move together towards a more holistic and integrated approach to ocean use in the planning area.

An electronic copy of the plan is available online at <u>www.pncima.org</u>.

## Marine Protected Area Network Planning

The Oceans Act mandates DFO with leading and coordinating the development and implementation of a national system or network of marine protected areas. The National Framework for Canada's Network of Marine Protected Areas provides strategic direction for national network design that will be composed of a number of bioregional networks. Consistent with this direction, a Canada-British Columbia Marine Protected Area Network Strategy has been developed jointly by federal and provincial agencies. This Strategy reflects the need for governments to work together to achieve common marine protection and conservation goals. The Strategy can be found at:

http://www.dfo-mpo.gc.ca/oceans/publications/bc-mpa/index-eng.html

The Province of British Columbia, the Government of Canada and 17 First Nations are working together, to implement the Strategy in the Northern Shelf Bioregion (NSB),

which extends from the top of Vancouver Island (Quadra Island/ Bute Inlet) and reaches north to the Canada - Alaska border. This bioregion has the same footprint as <u>PNCIMA</u>. Bioregional marine protected area network planning may identify new areas of interest for protection by DFO, Parks Canada Agency, Environment Canada, the Province of BC, and any other agencies with a mandate for protecting marine spaces. Sites identified for marine conservation through the network planning process will contribute to Government of Canada's commitment of protecting 10% of marine and coastal areas by 2020.

More information on MPA Network Planning can be found at:

http://www.pac.dfo-mpo.gc.ca/oceans/protection/mpa-zpm-dev-eng.html

## Marine Protected Areas (MPAs)

DFO is also responsible for designating Marine Protected Areas (MPAs) under Canada's *Oceans Act*. Under this authority, DFO has designated three MPAs in the Pacific Region.

**Endeavour Hydrothermal Vents MPA**: The Endeavour MPA was designated in 2003. The hydrothermal vents lie in waters 2,250 m deep 250 km southeast of Vancouver Island. All commercial fisheries are restricted within the Endeavour MPA.

SGaan Kinghlas-Bowie Seamount (SK-B) MPA: the SK-B MPA, designated in 2008, is 180 km west of Haida Gwaii rising from a depth of over 3,000 m to within 25 m of the sea surface, making it one of the shallowest seamounts in the north Pacific. The MPA comprises the SK-B, Hodgkins and Davidson Seamounts of the Kodiak-Bowie seamount chain and has a total area of approximately 6,131 square kilometres.

The SK-B MPA has been established to conserve and protect the unique biodiversity and biological productivity of the area's marine ecosystem. The MPA's regulations establish the outer boundary of the MPA, which includes the SG an Kinghlas-Bowie, Hodgkins and Davidson Seamounts — consisting of the seabed, the subsoil and the water column above the seabed.

The Government of Canada and the Council of the Haida Nation signed a Memorandum of Understanding in April 2007 which established the SK-B Management Board to facilitate the cooperative management and planning of the proposed MPA. As a result, DFO and the Council of the Haida Nation are collaboratively developing a management plan for the SK-B MPA which will consider advice from an advisory committee, stakeholders through existing processes, and the public. This management plan will elaborate on the regulations to implement the conservation and management objectives for the MPA and will address matters such as monitoring, enforcement and compliance.

Commercial fishing activities within the MPA are managed through the Integrated Fisheries Management process. All commercial fisheries are restricted in the SK-B MPA, except for a limited Sablefish trap fishery. Three zones are identified in this IFMP, some of which are fisheries closures which are used to manage the Sablefish fishery. Further details on the management of the Sablefish fishery in the SK-B MPA can be found in Appendix 7.

**Hecate Strait and Queen Charlotte Sound Glass Sponge Reefs MPA**: Designated in 2017, these reefs are located between Haida Gwaii and the mainland of British Columbia in Hecate Strait and Queen Charlotte Sound. The reefs are made up of large colonies of glass sponges and are estimated to be 9,000 years old. They are located at depths of 140 m to 240 m below the surface. The MPA is comprised of three individual areas known as the Northern Reef, the two Central Reefs, and the Southern Reef. Together these three areas cover approximately 2,410 km<sup>2</sup>.

For the Hecate Strait and Queen Charlotte Sound Glass Sponge Reefs, the Core Protection Zone will be closed to all fishing activity; the Adaptive Management Zone will be closed to all commercial and recreational bottom contact gear and midwater trawl; and the Vertical Adaptive Management Zone allows for specified gear types only (midwater hook and line, seine and gillnet). Further details on the locations of these areas can be found in the relevant harvest plan appendices to this IFMP and at: <u>http://dfo-mpo.gc.ca/oceans/mpa-zpm/hecate-eng.html</u>.

MPA regulations and management plans articulate any restrictions on activities taking place within the MPA, where applicable. More information on MPAs can be found at: <a href="http://dfo-mpo.gc.ca/oceans/mpa-zpm/index-eng.html">http://dfo-mpo.gc.ca/oceans/mpa-zpm/index-eng.html</a>

Work is ongoing to consider MPA designation for the Race Rocks area off Rocky Point south of Victoria (currently designated as a Provincial Ecological Reserve).

## National Marine Conservation Area Reserves (NMCARs)

**Gwaii Haanas:** Gwaii Haanas National Park Reserve, National Marine Conservation Area Reserve, and Haida Heritage Site is a 5000 km<sup>2</sup> land-and-sea protected area in the southern portion of Haida Gwaii (formerly the Queen Charlotte Islands), approximately 100 kilometres off the north coast of British Columbia. The Haida Nation declared the area a Haida Heritage Site in 1985. The terrestrial part of Gwaii Haanas was designated a National Park Reserve by the Government of Canada soon after, and the two parties have been managing the area cooperatively since 1993. In 2010, following an extensive public consultation process, the marine area of Gwaii Haanas was given the designation of National Marine Conservation Area Reserve.

Gwaii Haanas is managed by the Archipelago Management Board, a cooperative body made up of equal representation from the Government of Canada (represented by Fisheries and Oceans Canada and Parks Canada) and the Council of the Haida Nation. The Gwaii Haanas marine area is currently managed under the Interim Management Plan and Zoning Plan, which includes "balancing protection and ecologically sustainable use" in its guiding principles. The Zoning Plan identifies six areas, described in harvest plan appendices 3-8 of this IFMP, that are closed to commercial and recreational fishing.

Development of a long-term management plan for the Gwaii Haanas marine area is underway. This process will take place in consultation with the commercial and recreational fishing sectors through Fisheries and Ocean's established integrated fisheries planning and advisory processes. Annual fishing plans will be developed in consultation with stakeholders.

Users of the Gwaii Haanas marine area should be aware that adjacent land is managed under the authority of the *Canada National Parks Act* and its regulations and, as specified in the *Gwaii Haanas Agreement* (1993), there is "no extraction or harvesting by anyone of the resources of the lands and non-tidal waters of the Archipelago for or in support of commercial enterprise" (s3.3). There are specific requirements for visiting the terrestrial portion of Gwaii Haanas, and advanced planning is necessary. Please contact the Gwaii Haanas administration office at 1-877-559-8818 for further information.

Commercial and recreational fishers and harvesters are reminded that extraction of any kind (e.g., fishing, kelp harvest) is not permitted in the areas described below:

#### (1) Burnaby Narrows

Those waters of Subareas 2-13 and 2-16 inside a line commencing at 52°23.049 minutes N and 131°23.438 minutes W east to 52°23.077 minutes N and 131°22.908 minutes W, following the southern shoreline of Kat island east to 52°23.107 minutes N and 131°22.274 minutes W, then east to 52°23.295 minutes N and 131°21.34 minutes W, following the western shoreline of Burnaby Island south to 52° 20.951 minutes N and 131°20.509 minutes W, then west to 52°20.733 minutes N and 131°21.072 minutes W, and then north following the eastern shoreline of Moresby Island back to the point of commencement. [Burnaby Narrows]

## (2) Louscoone Estuary

Those waters of Subareas 2-33 and 2-34 north of a line drawn from 52°11.836 minutes N and 131°15.658 minutes W east to 52°12.271 minutes N and 131°14.594 minutes W. [Louscoone Estuary]

## (3) Flamingo Estuary

Those waters of Subarea 2-37 north of a line drawn from 52°14.456 minutes N and 131°22.234 minutes W southeast to 52°14.246 minutes N and 131°21.489 minutes W. [Flamingo Estuary]

#### (4) Gowgaia Estuary

Those waters of Subarea 2-41 east of a line drawn from 52°24.944 minutes N and 131°32.138 minutes W southeast to 52°24.238 minutes N and 131°32.024 minutes W. [Gowgaia Estuary]

#### (5) Cape Saint James

Those waters of Subareas 2-19, 102-3, 130-3 and 142-1 inside a line commencing at 51°56.523 minutes N and 131°01.522 minutes W, southwest to 51°55.627 minutes N and 131°02.574 minutes W, then southeast to 51°52.5 minutes N and 130°57.919

minutes W, then south to 51°51.676 minutes N and 130°57.805 minutes W, then southeast to 51°50.349 minutes N and 130°56.442 minutes W, then northeast to 51° 51.062 minutes N and 130°54.717 minutes W, then north to 51°53.888 minutes N and 130°55.608 minutes W, then northwest to 51°58.671 minutes N and 130°59.464 minutes W, and then west to 51°58.743 minutes N and 131°00.606 minutes W, and then following the southern shore of Kunghit Island west to the point of commencement. [Cape Saint James]

#### (6) SGang Gwaay

Those waters of Subareas 2-31 and 142-1 inside a 3km radius from the centre point on Anthony Island located at 52°05.655 minutes N and 131°13.178 minutes W. [SGang Gwaay]

Southern Strait of Georgia: Parks Canada, in partnership with the Government of British Columbia, launched a feasibility assessment for an NMCA Reserve in the southern Strait of Georgia in 2004. Since then, consultations with First Nations, key stakeholders, communities and the public have occurred. Informed by those discussions, a proposed boundary for consultation was announced by the provincial and federal Ministers of Environment in 2011. Since 2011, the two governments have been consulting with First Nations, local governments and industry. A preliminary concept is currently being developed to help advance consultations on the feasibility assessment. If the results of the feasibility assessment indicate that establishment of an NMCAR is practical and feasible, an establishment agreement between the Governments of Canada and British Columbia will be negotiated and an interim management plan developed. If the NMCAR is determined to be feasible, further consultations related to establishment agreements and Aboriginal rights will also take place with First Nations. Commercial and recreational fishing sectors, communities, landowners, recreation and environmental organizations and other stakeholders will also have opportunities to provide input to the development of the interim management plan. More information on the proposed National Marine Conservation Area Reserve in the Southern Strait of Georgia is available on the internet at: www.pc.gc.ca/eng/progs/amnc-nmca/dgs-ssg/index.aspx

## Marine National Wildlife Areas (NWAs)

Under the Canada Wildlife Act, Environment Canada may establish marine National Wildlife Areas (NWAs). The Scott Islands marine National Wildlife Area, located off the northern tip of Vancouver Island, has been proposed for designation through amendment to the Wildlife Area Regulations. DFO would continue to regulate and administer fisheries within the proposed area. Environment Canada and DFO will develop a collaborative approach and agreement regarding management of fisheries in the area. More information on the Scott Islands marine NWA can be found at: http://www.ec.gc.ca/ap-pa/?lang=En&n=90605DDB-1.

## **Cold-Water Coral and Sponge Conservation Strategy**

DFO's Pacific Region Cold-Water Coral and Sponge Conservation Strategy encompasses short and long-term goals and aims to promote the conservation, health and integrity of Canada's Pacific Ocean cold-water coral and sponge species. The Strategy also takes into consideration the need to balance the protection of marine ecosystems with the maintenance of a prosperous economy. It was created with input from stakeholders throughout the Pacific Region and will help regional partners and stakeholders to understand how DFO's existing programs and activities tie into cold-water coral and sponge conservation.

The Department, with the full support of the groundfish trawl industry, implemented measures to preserve four unique sponge reefs located in waters off central and northern British Columbia. These areas were last amended at the start of the 2007/2008 season.

These sponge reefs, discovered only recently, are some of the few known examples of living *Hexactinellid* sponge reefs in the world today. The reefs cover nearly 1,000 square kilometres of seabed in eastern Queen Charlotte Sound and Hecate Strait. These living fossil structures can reach more than 15 metres in height and are thought to be formed approximately 10,000 years ago. Due to the fragile skeleton nature of the reefs, it is believed that the sponge skeletons are susceptible to damage from physical contact by fishing gear. Additionally, the dense coverage of sponges provides habitat for a variety of invertebrate and fish species.

As part of the MPA designation process for this area, the Department is assessing potential impacts of other gear types to ensure current measures continue to provide the needed protection of the sponge reef ecosystems.

## **Strait of Georgia Sponge Reef Protection Measures**

In 2014, the Department requested that fishers using bottom-contact fishing gear (prawn trap, crab trap, shrimp trawl, groundfish trawl and hook-and-line) voluntarily avoid nine areas containing glass sponge reefs in the Strait of Georgia and Howe Sound while the Department consulted on formal protection measures for the glass sponge reefs. Consultations with First Nations, commercial, recreational fishers and conservation organizations on protection measures to protect these glass sponge reefs from direct impacts from bottom-contact fishing included formal written correspondence, workshops and bilateral meetings.

After reviewing input from the consultation process, the Department decided to proceed with formal fishery closures and adhere to a protection zone of 150 meters around all nine reefs. Effective May 28, 2015 all commercial and recreational bottom contact fishing activities for prawn, shrimp, crab and groundfish were prohibited within the areas listed below in order to protect the Strait of Georgia and Howe Sound Glass Sponge Reefs. Beginning April 1, 2016 these closures were applied to First Nations FSC fisheries. These closures will be in effect until further notice. Closure locations are set out in section 11 of Appendix 3, section 10 of Appendix 4 and section 8.5 of Appendix 8 to this IFMP.

## Habitat and Coral Protection Measures in the Groundfish Trawl Fishery

In 2012, the Canadian Groundfish Research and Conservation Society (on behalf of the British Columbia commercial groundfish trawl industry) and the Pacific Marine Conservation Caucus agreed to innovative management measures that restricted trawl fishing to provide protection of coral and sponge habitat off the west coast of Canada. The objectives were:

- To reduce and manage the catch of corals and sponges by the British Columbia groundfish bottom trawl fishery;
- To reduce the impact of the British Columbia groundfish bottom trawl fishery on low energy and low productivity environments in deep waters off of the west coast of British Columbia;
- To ensure that the British Columbia groundfish bottom trawl fishery does not disproportionately affect any one particular benthic habitat type;
- To ensure that the British Columbia groundfish bottom trawl fishery is restricted to areas previously trawled between 1996-2011; and
- To improve the performance of the British Columbia groundfish bottom trawl fishery against habitat criteria used to evaluate the sustainability of fisheries.

Specific management measures adopted included:

- Freezing the footprint of groundfish bottom trawl activities;
- Establishing a combined habitat bycatch conservation limit (HBCL) for coral and sponges;
- Allocating the HBCL among groundfish trawl licence holders and allow for transferability within specified vessel caps with the groundfish trawl fleet; and
- The establishment of an encounter protocol for trawl tows where combined coral and sponge catch exceeds 20 kg in a single tow.

The Department accepted these management measures and implemented them on April 2, 2012 for the groundfish bottom trawl fishery. Areas open and closed to the trawl fleet as a result of these measures are outlined in section 6 of Appendix 8 to this IFMP.

# Policy for Managing the Impact of Fishing on Benthic Habitat, Communities and Species

Benthic ecosystems provide habitat, support food webs and are an important source of biodiversity. They also support many aquatic species that play an important social, cultural and economic role in the lives of many Canadians. It is imperative that these ecosystems are considered when managing oceans activities, including the harvest of fisheries resources. This includes the consideration of target species, non-target species, the ecosystems of which they are a part and the impact of fishing on these ecosystems when making management decisions. This is the basis of an ecosystem approach to fisheries management, which, along with a precautionary approach, is key to the Sustainable Fisheries Framework.

To avoid serious or irreversible harm to sensitive benthic habitat, species and communities and otherwise address impacts to benthic habitat, communities and species, this policy follows a five (5) step process. Ongoing fishing activities in historically fished areas will be managed to address impacts of fishing on sensitive benthic areas through existing processes, including the advisory processes in place for the given fishery, following these steps. The management of proposed new fishing activities in frontier areas will be addressed through a separate procedure, also using these steps. For more information on this Policy, please visit the following web site:

http://www.dfo-mpo.gc.ca/fm-gp/peches-fisheries/fish-ren-peche/sff-cpd/benthi-eng.htm

## 8.3. Gear Impacts

There is growing interest in assessing and mitigating the impacts of fishing gear on the seafloor because these habitats play an important role in maintaining fish and shellfish production. Unfortunately, major gaps still exist in our knowledge of how deep-sea ecosystems respond to different types of fishing disturbances. Simon Fraser University (SFU) and Fisheries and Oceans Canada (DFO) are collaborating with fishing industry members of the BC Seafood Alliance to complete a project entitled "An exposure-response methodology for assessing the impacts of bottom-fishing gear on benthic marine ecosystems".

The overall goal of this study is to develop exposure-response models by combining spatial mapping of bottom-fishing effort intensity and habitat (the exposure) with remotely-operated vehicle surveys of habitat-forming species density (the response). This approach provides a flexible and adaptive framework that builds the necessary information to support eco-certification of British Columbia's (BC) bottom-fisheries. In addition, a better understanding of how bottom habitat responds to fishing disturbancess will help the fishing industry design operational changes that reduce or eliminate these impacts.

In 2009, the SFU/DFO/Industry team assembled information on fishing effort, bottom habitat, and biological communities in BC's offshore fishing areas and, in 2010, collaborated on a joint research cruise of Hecate Strait, B.C, collecting a combination of ROV video and still photo data, oceanographic data, benthic grab samples and acoustic multibeam bathymetry and backscatter data.

More recently, with support from the Natural Sciences and Engineering Research Council of Canada, along with funding and expertise from DFO and the Canadian Sablefish Association, a novel camera-motion sensor system was developed for assessing seabed impacts of trap gear. The systems were tested in October 2012 on the Canadian Sablefish Association's annual offshore trap survey. The resulting video and accelerometry data are being analyzed at SFU.

Gathering information on gear impacts from commercial groundfish fisheries continues to be an area of priority for both the Department and its stakeholders. This project is working towards improving data and developing management strategies to address the concerns.

## 9. ACCESS AND ALLOCATION

#### 9.1. Access and Allocations

#### 9.1.1. First Nations

Coastal First Nations harvest groundfish for FSC purposes under the *Aboriginal Communal Fishing Licences Regulations* or Treaty Harvest Agreements. In both cases, allocations are specified, and the fisheries are licenced and conducted under the authority of the Minister.

With respect to treaties, agreements are in place with the Nisga'a, Tsawwassen, Maanulth, and Tla'amin First Nations. Nisga'a, Tsawwassen, Maa-nulth, and Tla'amin First Nations Treaties came into effect on May 11, 2000, April 1, 2009, April 1, 2011, and April 5, 2016 respectively.

Under each treaty, Fisheries Operation Guidelines (FOGs) set out the operational principles, procedures and guidelines needed to assist Canada, BC, and the First Nations in implementing Fisheries Chapters of their respective treaties and managing Treaty fisheries on an annual basis. The FOGs provide guidance on how management decisions with respect to treaty fisheries will be made via the Joint Fisheries Committee (JFC), how abundance is estimated, biological and harvesting considerations, catch monitoring and reporting requirements, etc. Each year the JFC established under each treaty makes recommendations to the Minister on the issuance of specific 'Harvest Documents' to licence the fishery for Domestic (food, social and ceremonial) harvests. Domestic fisheries will be exercised within geographic areas defined in each treaty.

More information on Treaties can be found at: <u>http://www.BCtreaty.net/.</u>

9.1.1.1. Maa-nulth fisheries

Maa-nulth domestic fisheries

The Maa-nulth First Nations comprise five individual First Nations; Huu-ay-aht First Nations, Ka:'yu:'k't'h'/Che:k'tles7et'h' First Nations, Toquaht Nation, Uchucklesaht Tribe and the Yuułu?ił?ath First Nation on the west coast of Vancouver Island.

The domestic (food, social, and ceremonial) allocations for groundfish under the Maanulth First Nations Final Agreement are as follows:

1. Halibut: The Maa-nulth Fish Allocation for halibut is 26,000 pounds (net weight, dressed, head off) plus 0.39% of the Halibut Canadian Total Allowable Catch (net weight, dressed, head off).

- 2. Rockfish: The Maa-nulth Fish Allocation of Rockfish is 11,250 pounds of whole fish, plus 2.46% of the Commercial Rockfish Outside Total Allowable Catch.
- 3. Groundfish: The Maa-nulth Fish Allocation of Groundfish is 13,000 pounds of whole fish.
- 4. Sablefish: The Maa-nulth Fish Allocation for Sablefish is 0.082% of the Sablefish Canadian Total Allowable Catch.

Other groundfish species are currently unallocated species under the terms of the treaty. Unallocated species may be harvested under a Maa-nulth First Nation Fishing Right in accordance with a Harvest Document.

Maa-nulth Commercial Fisheries

In addition to the allocation of fish for domestic purposes, Maa-nulth has an allocation for commercial catch outside of the Treaty as identified in the "Maa-nulth First Nation Harvest Agreement". The allocations in the Harvest Agreement do not affirm aboriginal or Treaty rights. Fishing under the Harvest Agreement will be comparable to the requirements of the current commercial fishery.

Commercial groundfish allocations are expressed as limits (i.e., "up to" amounts) under the Harvest Agreement:

- 1. Halibut: up to 2% of the coastwide commercial halibut TAC.
- 2. Rockfish: up to 2.6178% of the commercial ZN-Outside rockfish TACs.
- 3. Sablefish: up to 0.34% of the coastwide commercial sablefish TAC.

## 9.1.1.2. Tla'amin domestic fisheries

The domestic (food, social, and ceremonial) allocations for groundfish under the Tla'amin Nation Final Agreement are as follows:

- 1. In any year, the Tla'amin Fish Allocation for the aggregate of rockfish and lingcod is a maximum of 5,000 lbs.
- 2. In any year, the Tla'amin Fish Allocation for all groundfish other than rockfish and lingcod is a maximum of 1,000 lbs.

## 9.1.1.3. Tsawwassen and Nisga'a fisheries

Groundfish are currently unallocated species under the terms of the Tsawwassen and Nisga'a treaties. As authorised by their treaties, they may harvest groundfish for domestic purposes, subject to conservation, public health, or public safety, in their respective fishing areas under the terms of annual fishing plans signed off by the treaty nations and Canada.

## 9.1.1.4. Other First Nations

In addition to fishing opportunities for FSC purposes (or domestic purposes for treaty bands), five Nuu-chah-nulth First Nations located on the West Coast of Vancouver Island - Ahousaht, Ehattesaht, Hesquiaht, Mowachaht/Muchalaht, and Tla-o-qui-aht (the T'aaq-wiihak First Nations) - have aboriginal rights to fish for any species of fish within their Fishing Territories and to sell that fish, with the exception of geoduck. DFO is working with the First Nations to find the manner in which the rights of the five First Nations can be accommodated and exercised without jeopardizing Canada's legislative objectives and societal interests in regulating the fishery. The outcome of these discussions could lead to in-season management changes.

DFO has been providing the First Nations with communal commercial groundfish fishing licences and quota. Discussions are on-going with the five First Nations regarding continuing this access for 2017 and potential demonstration fishery proposals.

#### 9.1.2. Recreational

Daily and possession limits are in place for recreational catch of groundfish species. Annual limits and size limits are also in place for several groundfish species such as lingcod and halibut. These are described in the British Columbia Tidal Waters Sport Fishing Guide available at: <u>http://www.pac.dfo-mpo.gc.ca/fm-gp/rec/index-eng.html</u>.

There are several instances where total recreational catch is managed to specified amounts. Recreational fishing for halibut is managed to an annual coastwide allocation. As a result of the Rockfish Conservation Strategy drafted in 2001, recreational catch of rockfish and lingcod in the Strait of Georgia is also managed to stay within specified amounts, referred to as "management caps". These arrangements are summarised below.

Since 2011, an optional experimental program has also been in place which allows interested recreational harvesters to temporarily transfer commercial halibut quota onto an experimental licence for the purposes of recreational fishing. This pilot program allows those who choose to participate the opportunity to fish for halibut beyond the daily, possession, size, and annual limits or beyond the season closure date for the regular recreational halibut fishery. In February 2012, the Minister announced that the Department would move forward with regulatory changes to continue this transfer mechanism for the long term.

## 9.1.2.1. Halibut Recreational Allocation

In February 2012 the Fisheries Minister announced a change to the Halibut Allocation Policy. The 2003 policy, which provided 12% of the commercial-recreational TAC to the recreational sector and 88% to the commercial sector, has been changed to allocate 15% of the commercial-recreational TAC to the recreational sector and 85% to the commercial sector. Please refer to the DFO Media webpage for more information regarding this decision: http://www.dfo-mpo.gc.ca/media-eng.htm.

Please see Appendix 6 for the 2017 recreational halibut coastwide allocation

## 9.1.2.2. Strait of Georgia Rockfish and Lingcod management caps

In response to conservation concerns for inshore rockfish and lingcod in the Strait of Georgia the Department implemented annual recreational fishery management caps intended to meet rebuilding objectives while providing opportunities to recreational anglers to retain rockfish and lingcod. In 2002, an annual management cap of 20,000 pieces of rockfish was implemented in Areas 12 to 13, and sub-Areas 20-5 to 20-7 and 29-5. In 2006, a lingcod management cap of 5,000 pieces was implemented and in 2009 it was increased to 7,000 pieces for the same areas. Areas 28 and the rest of Area 29 were closed to the retention of rockfish and lingcod.

In order to keep the recreational fishery within these caps other management measures were introduced. By 2010, the management measures included daily and possession limits of 1 and 2 respectively for both lingcod and rockfish, open times between May 1 and September 30, and an annual limit of 10 lingcod. These management measures remain in effect, and the Department monitors catch against these caps on an annual basis by reviewing catch data gathered through fishery monitoring and catch reporting programs. For further information please read *Towards an Inshore Rockfish Conservation Plan* (http://www.dfo-mpo.gc.ca/Library/315667.pdf) and the *Management Framework for Strait of Georgia Lingcod* (http://www.dfo-mpo.gc.ca/CSAS/Csas/DocREC/2005/RES2005\_048\_e.pdf).

## 9.1.3. Aquaculture

Fisheries and Oceans Canada continues to support the research and development of the aquaculture sector. The Department will provide the aquaculture industry with reasonable access, by scientific licence, to the wild groundfish resource to assist industry development (growth and diversification). Requests to access the wild resource will be contingent upon stakeholders providing detailed project proposals for review and approval by the Department.

Requests for access to the wild resource will be reviewed based on the provision of specified criteria by the proponent (see details below). Decisions will be provided in writing to the applicant. The Department may require observers on vessels conducting collection trips and dockside monitoring of all fish harvested for aquaculture purposes at the vessel's own expense.

Applications for broodstock capture should include:

- a) Proposed time and location(s) where the fish will be captured.
- b) Name, vessel registration number (VRN) and licence number of the vessel to be used.
- c) Description and location of the facility where the fish are to be held (including aquaculture permit number if a fish farm).
- d) Transplants permit application number.
- e) Detailed project description.
- f) Detailed reporting framework.

More information can be found at: <u>http://www.pac.dfo-mpo.gc.ca/aquaculture/index-eng.html</u>.

Currently, there are 4 tonnes allocated from the sablefish TAC to the aquaculture industry to support broodstock collection for sablefish aquaculture.

## 9.1.4. Annual Research Allocations

Allocations are made each year for research to account for the mortalities associated with survey catches within TACs. This includes the outside longline synoptic survey, the International Pacific Halibut Commission longline standardized stock assessment survey, the trawl multi-species surveys, and the Sablefish trap survey. In some cases, allocations may also be made in excess of forecasted survey catches to support the costs of completing select science projects. These allocations are made based on the Minister of Fisheries and Oceans' authority to allocate fish or fishing gear for the purpose of financing scientific and fisheries management activities that are described in a joint project agreement entered into with any person or body, or any federal or provincial minister, department, or agency.

In general, research allocations are deducted from the fish available to the commercial fishery, by sector, prior to the definition of commercial TACs used for the purposes of defining allocations on licences. However, the sectoral allocations based on percentage splits between commercial sectors defined in section 9.1.5 below are calculated *before* research allocations are deducted. Further details on the allocations of fish for financing scientific and management activities are identified in the relevant harvest plans appended to this plan.

Species	Trawl surveys (tonnes)	Longline surveys (tonnes)	Sablefish surveys, tagging, catch sampling (tonnes)	Total (tonnes)
Bocaccio Rockfish	0.1	0.0	0.0	0.1
Canary Rockfish	2.3	6.0	0.0	8.3
Copper, China, Tiger Rockfish	0.1	2.0	0.0	2.1
Pacific Ocean Perch	17.9	0.0	0.0	17.9
Quillback Rockfish	0.6	5.0	0.0	5.6
Redbanded Rockfish	1.9	11.0	0.0	12.9
Redstripe Rockfish	4.9	0.0	0.0	4.9
Rougheye Rockfish	1.8	20.0	0.0	21.8
Shortraker Rockfish	0.2	4.0	0.0	4.2
Silvergrey Rockfish	13.6	10.0	0.0	23.6

Widow Rockfish	0.2	0.0	0.0	0.2
Yelloweye Rockfish	0.3	3.6	0.0	3.9
Yellowmouth Rockfish	2.8	3.0	0.0	5.8
Yellowtail Rockfish	4.0	2.0	0.0	6
Shortspine Thornyheads	1.9	1.0	0.0	2.9
Longspine Thornyheads	0.0	0.0	0.0	0
Lingcod	0.8	4.5	0.0	5.3
Pacific Cod	3.6	0.0	0.0	3.6
Sablefish	2.4	0.0	60.0	62.4
English/Lemon Sole	6.3	0.0	0.0	6.3
Dover Sole	8.7	0.0	0.0	8.7
Petrale Sole	1.0	0.0	0.0	1
Rock Sole	3.5	0.0	0.0	3.5
Spiny Dogfish	5.2	0.0	0.0	5.2
Walleye Pollock	5.2	0.0	0.0	5.2
Pacific Hake	1.4	0.0	0.0	1.4
Arrowtooth Flounder	36.4	0.0	0.0	36.4
Big Skate	1.1	0.0	0.0	1.1
Longnose Skate	0.9	0.0	0.0	0.9
Pacific Halibut*	4.6	27.2	0.0	31.8

\*The halibut poundage for the groundfish trawl survey is part of the trawl fishery's halibut bycatch mortality cap. The groundfish trawl fishery has a bycatch mortality cap of 454 tonnes that is not part of the allocated commercial TAC.

## 9.1.5. Commercial

The commercial total allowable catch for various groundfish species are allocated between the different groundfish sectors. Formal discussions between the hook and line rockfish (ZN), halibut and trawl sectors were initiated in 2000 to establish individual rockfish species allocations between the sectors to modify the 1997 adopted "92/8" trawl/hook and line allocation. The agreed to allocation of groundfish species between the commercial sectors are as follows:

## 9.1.5.1. Rockfish Species

Species	Trawl %	ZN %	Halibut %
Canary	87.70%	11.77%	0.53%
Longspine Thornyhead	95.35%	2.29%	2.36%
Pacific Ocean Perch	99.98%	0.02%	0.00%
Quillback	2.56%	87.97%	9.47%
Copper, China, Tiger	2.56%	87.97%	9.47%
Redbanded	50.00%	37.50%	12.5%

Species	Trawl %	ZN %	Halibut %
Redstripe	97.23%	2.77%	0.00%
Rougheye	55.80%	41.17%	3.03%
Shortspine Thornyhead	95.40%	2.27%	2.33%
Shortraker	52.30%	43.92%	3.78%
Silvergray	88.43%	10.97%	0.60%
Widow	98.21%	1.79%	0.00%
Yelloweye	2.54%	64.34%	33.12%
Yellowmouth	96.77%	2.49%	0.74%
Yellowtail	98.91%	1.09%	0.00%

## 9.1.5.2. Non-quota Rockfish Species

Non-quota Species	Trawl %	Halibut/ZN %
Aurora Rockfish	90.00%	10.00%
Black Rockfish	14.00%	86.00%
Blue Rockfish	5.00%	95.00%
Brown Rockfish	5.00%	95.00%
Chillipepper Rockfish	65.00%	35.00%
Darkblotch Rockfish	99.00%	1.00%
Dusky Rockfish	50.00%	50.00%
Greenstripe Rockfish	96.00%	4.00%
Harlequin Rockfish	99.00%	1.00%
Bocaccio Rockfish <sup>16</sup>	93.00%	7.00%
Rosethorn Rockfish	65.00%	35.00%
Sharpchin Rockfish	99.00%	1.00%
Shortbelly Rockfish	0.00%	100.00%
Splitnose Rockfish	99.00%	1.00%
Vermillion Rockfish	1.00%	99.00%

# 9.1.5.3. Other Groundfish

Species*	Trawl %	Hook and Line / trap %
Lingcod	74.00%	26.00%
Dogfish	32.00%	68.00%
Hake, pollock, Pacific cod & sole	100.00%	0.00%
Sablefish	8.75%	91.25%

\*Halibut is not permitted for retention by trawl gear so there is no percentage of an allocation assigned to trawl.

<sup>&</sup>lt;sup>16</sup> Bocaccio is currently a quota species in the trawl fishery, but not in the hook and line fisheries.

Skates have remained an unallocated species in past allocation discussions. To accommodate the introduction of commercial TACs for Big and Longnose skates, a commercial allocation formula was introduced for these species in 2015/16. Following consultation with commercial fishery representatives and other interests, an area-based formula was defined based on 2006-2012 catch history.

	Lo	ongnose Ska	te	Big Skate				
Sector		Area			Area			
	3CD	5AB	5CDE	3CD	5AB	5CDE		
Groundfish Trawl	62.83%	32.83%	20.28%	24.55%	91.48%	92.07%		
Halibut	14.19%	48.49%	59.80%	26.72%	5.97%	6.34%		
Lingcod	0.00%	0.01%	0.00%	0.00%	0.01%	0.00%		
Rockfish Inside	0.00%	0.00%	0.00%	0.00%	0.00%	0.00%		
Rockfish Outside	1.50%	8.61%	8.53%	1.93%	1.20%	0.56%		
Sablefish	11.26%	9.47%	10.55%	4.16%	0.72%	0.95%		
Spiny Dogfish	10.22%	0.57%	0.84%	42.63%	0.62%	0.08%		

## 9.1.5.4. Commercial Total Allowable Catches

As a result of rounding, the TACs by management area do not sum to the sector totals for some species. For the exact TAC values, please contact a member of the Groundfish Management Unit, found in Appendix 1. Portions of some of the TACs listed here will be allocated for research purposes. Portions of the ZN Outside TAC exclude amounts allocated for research purposes. Details of research allocations are found in the harvest plans included as appendices to the full IFMP document.

Species	Area	Halibut (tonnes)	Sablefish (tonnes)	ZN Outside (tonnes)	ZN Inside (tonnes)	Trawl (tonnes)	Dogfish (tonnes)	Lingcod (tonnes)
Yellowtail	3C	0	0	14*	0	1,224	0	0
rockfish	3D, 5A/B, 5C/D/E	0	0	47*	0	4,216	0	0
	Sector total	0	0	60*	0	5,440	0	0
Widow rockfish	Coastwide	0	0	42*	0	2,316	0	0
	3C, 3D	1	0	30	0	615	0	0
	5A, 5B	2	0	51	0	241	0	0
Canary rockfish	5C, 5D	1	0	24	0	97	0	0
	5E	1	0	25	0	12	0	0
	Sector total	6	0	129	0	965	0	0
	3C/D	2	0	41	0	332	0	0
Silvergray	5A/B	4	0	80	0	646	0	0
rockfish	5C/D	4	0	73	0	587	0	0
	5E	3	0	47	0	382	0	0

Species	Area	Halibut (tonnes)	Sablefish (tonnes)	ZN Outside (tonnes)	ZN Inside (tonnes)	Trawl (tonnes)	Dogfish (tonnes)	Lingcod (tonnes)
	Sector total	13	0	241	0	1,945	0	0
	3C/D	0	0	0	0	750	0	0
	5A/B	0	0	0	0	1,687	0	0
Pacific ocean perch	5C	0	0	0	0	1,544	0	0
peren	5D/E	0	0	0	0	1,200	0	0
	Sector total	0	0	1	0	5,192	0	0
	3C	1	0	4	0	219	0	0
	3D, 5A/B	6	0	20	0	1,135	0	0
Yellowmouth rockfish	5C/D	4	0	13	0	685	0	0
IOCKIISII	5E	7	0	24	0	325	0	0
	Sector total	18	0	60	0	2,364	0	0
Rougheye rockfish	Coastwide	33	0	451	0	636	0	0
Shortraker rockfish	Coastwide	9	0	102	0	126	0	0
	3C	0	0	5*	0	173	0	0
	3D, 5A/B	0	0	22*	0	772	0	0
Redstripe rockfish	5C/D	0	0	9*	0	330	0	0
	5E	0	0	7*	0	246	0	0
	Sector total	0	0	43*	0	1,521	0	0

Species	Area	Halibut (tonnes)	Sablefish (tonnes)	ZN Outside (tonnes)	ZN Inside (tonnes)	Trawl (tonnes)	Dogfish (tonnes)	Lingcod (tonnes)
Shortspine thornyheads	Coastwide	17	0	17	0	735	0	0
Longspine thornyheads	Coastwide	10	0	10	0	405	0	0
Redbanded rockfish	Coastwide	74	0	210	0	295	0	0
	3C, 3D, 5A	4	0	21	0	1	0	0
	5B	9	0	10	0	1	0	0
Yelloweye	5C, 5D	9	0	16	0	1	0	0
rockfish	5E	12	0	15	0	1	0	0
	4B	1	0	0	6	0	0	0
	Sector total	35	0	66	6	3	0	0
	3C, 3D, 5A	3	0	43	0	0	0	0
	5B	3	0	28	0	0	0	0
Quillback	5C, 5D	6	0	32	0	0	0	0
rockfish	5E	4	0	6	0	0	0	0
	4B	0	0	22	22	0	0	0
	Sector total	16	0	131	22	4	0	0
Copper, China	3C, 3D, 5A	1	0	24	0	0	0	0
and Tiger	5B	1	0	7	0	0	0	0
rockfish	5C, 5D	4	0	19	0	0	0	0

Species	Area	Halibut (tonnes)	Sablefish (tonnes)	ZN Outside (tonnes)	ZN Inside (tonnes)	Trawl (tonnes)	Dogfish (tonnes)	Lingcod (tonnes)
	5E	0.3	0	1	0	0	0	0
	4B	0	0	3	3	0	0	0
	Sector total	6.3	0	54	3	1	0	0
Bocaccio rockfish	Coastwide	0	0	0	0	80	0	0
	3C/D	0	0	0	0	500	0	0
	5A/B	0	0	0	0	250	0	0
Pacific cod	5C/D/E	0	0	0	0	700	0	0
	Sector total	0	0	0	0	1,450	0	0
	3C/D	0	0	0	0	1,375	0	0
	5C/D/E	0	0	0	0	1,100	0	0
Dover sole	5A/B	0	0	0	0	598	0	0
	Sector total	0	0	0	0	3,073	0	0
	3C/D	0	0	0	0	102	0	0
	5A/B	0	0	0	0	650	0	0
Rock sole	5C/D	0	0	0	0	800	0	0
	Sector total	0	0	0	0	1,552	0	0
	3C/D, 5A/B	0	0	0	0	186	0	0
Lemon sole	5C/D/E	0	0	0	0	636	0	0

Species	Area	Halibut (tonnes)	Sablefish (tonnes)	ZN Outside (tonnes)	ZN Inside (tonnes)	Trawl (tonnes)	Dogfish (tonnes)	Lingcod (tonnes)
	Sector total	0	0	0	0	822	0	0
Petrale sole	Coastwide	0	0	0	0	900	0	0
	3C	0	0	0	0	800	0	150
	3D	0	0	0	0	440	0	360
Thered	5A, 5B	0	0	0	0	862	0	200
Lingcod	5C, 5D, 5E	0	0	0	0	580	0	420
	4B	0	0	0	0	0	0	38**
	Coastwide total	0	0	0	0	2,572	0	1,168
	3C, 3D, 5A, 5B, 5C, 5D, 5E	0	0	0	0	3,840	8,160	0
Spiny Dogfish	4B	0	0	0	0	640	1,360	0
	Coastwide total	0	0	0	0	4,480	9,520	0
Sablefish	Coastwide	0	TBD	0	0	TBD	0	0
	Gulf	0	0	0	0	1,115	0	0
Pollock	5A/B (includes Area 12)	0	0	0	0	1,790	0	0
TOHOCK	5C/D/E	0	0	0	0	1,320	0	0
	Coastwide total	0	0	0	0	4,225	0	0
II-1	Gulf	0	0	0	0	7,000	0	0
Hake	Offshore ***	0	0	0	0	30,000	0	0

Species	Area	Halibut (tonnes)	Sablefish (tonnes)	ZN Outside (tonnes)	ZN Inside (tonnes)	Trawl (tonnes)	Dogfish (tonnes)	Lingcod (tonnes)
Halibut	Coastwide	TBD	0	0	0	454****	0	0
	3C/D	13	2	1	0	12	21	0
	5A/B	22	3	4	0	341	2	0
Big skate	5C/D/E	39	6	3	0	561	1	0
	Sector total	74	11	9	0	914	24	0
	3C/D	20	16	2	0	87	14	0
T 1 (-	5A/B	47	9	8	0	32	1	0
Longnose skate	5C/D/E	51	9	7	0	17	1	0
	Sector total	168	48	25	0	195	22	0
Arrowtooth flounder	Coastwide	0	0	0	0	17,500	0	0

\* This tonnage is not allocated to individual licence holders, nor is it transferable.

\*\* The Lingcod coastwide total includes the 38 tonne allocation to cover 4B trip limits. This tonnage is not allocated to licence holders, nor is it transferable.

\*\*\* This is a notional TAC for initial licence issuance – The actual TAC will be announced in early April 2015.

\*\*\*\*The groundfish trawl fishery has a bycatch mortality cap of 454 tonnes that is not part of the allocated commercial TAC. Halibut caught while fishing under the authority of a groundfish trawl licence cannot be retained and must be returned to the water as quickly as possible.

## 9.1.5.5. Commercial Species-Area Groups

All groundfish hook and line licence holders will be permitted to hold quota for up to 40 species-area groups of holdings. Landings of other groundfish will be managed through trip limits or landings allowances. Additional species areas groups are in place for the groundfish trawl fishery and can be found in Appendix 8.

Pacific Halibut (Coastwide)	Silvergray rockfish (5E)
Sablefish (Coastwide)	Yelloweye rockfish (3C, 3D, 5A)
Lingcod (3D)	Yelloweye rockfish (5B)
Lingcod (3C)	Yelloweye rockfish (5C, 5D)
Lingcod (5A, 5B)	Yelloweye rockfish (5E)
Lingcod (5C, 5D, 5E)	Yelloweye rockfish (4B)
Dogfish (3C, 3D, 5A, 5B, 5C, 5D, 5E)	Quillback rockfish (3C, 3D, 5A)
Dogfish (4B)	Quillback rockfish (5B)
Big skate (3C, 3D)	Quillback rockfish (5C, 5D)
Big skate (5A, 5B)	Quillback rockfish (5E)
Big skate (5C, 5D, 5E)	Quillback rockfish (4B)
Longnose skate (3C, 3D)	Copper, China and Tiger rockfish (3C, 3D, 5A)
Longnose skate (5A, 5B)	Copper, China and Tiger rockfish (5B)
Longnose skate (5C, 5D, 5E)	Copper, China and Tiger rockfish (5C, 5D)
Canary rockfish (3C, 3D)	Copper, China and Tiger rockfish (5E)
Canary rockfish (5A, 5B)	Copper, China and Tiger rockfish (4B)
Canary rockfish (5C, 5D)	Rougheye rockfish (Coastwide)
Canary rockfish (5E)	Redbanded rockfish (Coastwide)
Silvergray rockfish (3C, 3D)	Shortraker rockfish (Coastwide)
Silvergray rockfish (5A, 5B)	Shortspine thornyhead (Coastwide)
Silvergray rockfish (5C, 5D)	

# 9.1.5.6. Outgoing Commercial Sector Caps

The following caps are the amount of quota species, in pounds, permitted to leave a sector. These values represent initial caps established at the outset of the 2017/18 fishing season. The values can change regularly. Please consult the DFO website for the most current figures: <u>http://www.pac.dfo-mpo.gc.ca/fm-gp/commercial/ground-fond/publications-en.html</u>.

			Sector (Outgoing)							
Species	Area	Halibut (pounds)	Sablefish (pounds)	ZN Outside (pounds)	ZN Inside (pounds)	Trawl (pounds)	Dogfish (pounds)	Lingcod (pounds)		
	3C, 3D	2,309	No Limit	51,248	0	103,460	No Limit	No Limit		
Conomy realifish	5A, 5B	3,948	No Limit	87,632	0	50,706	No Limit	No Limit		
Canary rockfish	5C, 5D	1,830	No Limit	40,598	0	19,841	No Limit	No Limit		
	5E	1,904	No Limit	42,378	0	7,111	No Limit	No Limit		
	3C	No Limit	No Limit	No Limit	0	226,367	No Limit	328,799		
Lingood	3D	No Limit	No Limit	No Limit	0	93,699	No Limit	789,119		
Lingcod	5A, 5B	No Limit	No Limit	No Limit	0	351,680	No Limit	440,920		
	5C, 5D, 5E	No Limit	No Limit	No Limit	0	443,835	No Limit	925,930		
Pacific Halibut	Coastwide	893,863	No Limit	No Limit	No Limit	0	No Limit	No Limit		
	3C, 3D, 5A	5,691	No Limit	94,987	0	0	No Limit	No Limit		
	5B	5,769	No Limit	4,362	0	0	No Limit	No Limit		
Quillback rockfish	5C, 5D	14,147	No Limit	69,807	0	0	No Limit	No Limit		
	5E	7,933	No Limit	14,278	0	0	No Limit	No Limit		
	4B	No Limit	0	0	2,677	0	0	0		

				Se	ector (Outgoir	ng)		
Species	Area	Halibut (pounds)	Sablefish (pounds)	ZN Outside (pounds)	ZN Inside (pounds)	Trawl (pounds)	Dogfish (pounds)	Lingcod (pounds)
	3C, 3D, 5A	3,201	No Limit	53,430	0	0	No Limit	No Limit
	5B	1,353	No Limit	14,586	0	0	No Limit	No Limit
Copper, China and Tiger rockfish	5C, 5D	8,670	No Limit	42,785	0	0	No Limit	No Limit
inger rocknish	5E	597	No Limit	1,075	0	0	No Limit	No Limit
	4B	No Limit	0	0	323	0	0	0
Rougheye rockfish	Coastwide	73,129	No Limit	993,633	0	744,322	No Limit	No Limit
Sablefish	Coastwide	No Limit	590,127	No Limit	0	42,873	No Limit	No Limit
Shortraker rockfish	Coastwide	19,301	No Limit	224,263	0	69,999	No Limit	No Limit
Shortspine thornyhead	Coastwide	38,462	No Limit	37,496	0	381,843	No Limit	No Limit
Redbanded rockfish	Coastwide	162,500	No Limit	487,500	0	585,000	No Limit	No Limit
	3C, 3D	3,091	No Limit	56,519	0	23,104	No Limit	No Limit
Silvergrey rockfish	5A, 5B	6,031	No Limit	110,258	0	45,480	No Limit	No Limit
Silvergiey lockiisii	5C, 5D	5,473	No Limit	100,066	0	40,697	No Limit	No Limit
	5E	3,560	No Limit	65,089	0	34,451	No Limit	No Limit
Spiny Dogfish	3C, 3D, 5A, 5B, 5C, 5D, 5E	No Limit	No Limit	No Limit	0	4,232,832	16,190,582	No Limit
	4B	No Limit	0	0	No Limit	1,269,850	25,000	0
Yelloweye rockfish	3C, 3D, 5A	17,155	No Limit	84,744	0	0	No Limit	No Limit

	Sector (Outgoing)							
Species	Species Area		Sablefish (pounds)	ZN Outside (pounds)	ZN Inside (pounds)	Trawl (pounds)	Dogfish (pounds)	Lingcod (pounds)
	5B	37,232	No Limit	43,507	0	0	No Limit	No Limit
	5C, 5D	27,037	No Limit	47,684	0	0	No Limit	No Limit
5E		42,909	No Limit	54,373	0	0	No Limit	No Limit
	4B	0	0	0	8,000	0	0	0
	3C, 3D	No Limit	No Limit	No Limit	No Limit	No Limit	No Limit	No Limit
Big skate	5A/B	No Limit	No Limit	No Limit	No Limit	No Limit	No Limit	No Limit
	5C/D/E	No Limit	No Limit	No Limit	No Limit	No Limit	No Limit	No Limit
	3C, 3D	No Limit	No Limit	No Limit	No Limit	No Limit	No Limit	No Limit
Longnose skate	5A/B	No Limit	No Limit	No Limit	No Limit	No Limit	No Limit	No Limit
	5C/D/E	No Limit	No Limit	No Limit	No Limit	No Limit	No Limit	No Limit

# 9.1.5.7. Incoming Commercial Sector Caps

The following caps are the amount of quota species, by pounds, permitted to enter a sector. These values represent initial caps established at the outset of the 2017/18 fishing season. The values can change regularly. Please consult the DFO website for the most current figures: <u>http://www.pac.dfo-mpo.gc.ca/fm-gp/commercial/ground-fond/publications-en.html</u>.

				Se	ctor (Incomin	lg)		
Species	Area	Halibut (pounds)	Sablefish (pounds)	ZN Outside (pounds)	ZN Inside (pounds)	Trawl (pounds)	Dogfish (pounds)	Lingcod (pounds)
	3C, 3D	13,000	No limit	2,000	-	86,521	11,682	4,673
Canary rockfish	5A, 5B	13,686	No limit	2,000	_	29,179	2,683	2,236
Canary locklish	5C, 5D	10,922	No limit	2,000	-	11,983	4,202	2,801
	5E	10,625	No limit	2,000	-	13,289	1,446	2,066
	3C	73,353	62,347	60,000	0	144,613	100,000	30,000•
Lingaad	3D	131,211	77,632	200,000	0	31,441	30,243	20,000•
Lingcod	5A, 5B	256,192	84,119	250,000	0	95,244	32,045	75,000•
	5C, 5D, 5E	549,647	133,623	250,000	0	192,863	43,632	200,000•
Pacific Halibut	Coastwide	0	192,726	220,000	25,000	0	373,137	80,000
	3C, 3D, 5A	38,400	1,920	5,760	0	0	19,200	4,660
	5B	16,200	810	9,220	0	0	2,430	1,829
Quillback rockfish	5C, 5D	31,000	1,240	8,680	0	0	1,612	5,036
	5E	13,950	1,860	5,344	0	0	279	542

		Sector (Incoming)								
Species	Area	Halibut (pounds)	Sablefish (pounds)	ZN Outside (pounds)	ZN Inside (pounds)	Trawl (pounds)	Dogfish (pounds)	Lingcod (pounds)		
	4B	No Limit	0	0	0	0	2,677	0		
	3C, 3D, 5A	21,600	No limit	3,240	0	0	10,800	2,622		
	5B	3,800	No limit	1,081	0	0	570	429		
Copper, China and Tiger rockfish	5C, 5D	19,000	No limit	5,320	0	0	988	3,086		
riger focklish	5E	1,050	No limit	402	0	0	21	41		
	4B	No Limit	No limit	0	0	0	323	0		
	3C, 3D	No Limit	No Limit	No Limit	No Limit	No Limit	No Limit	No Limit		
Big skate	5A, 5B	No Limit	No Limit	No Limit	No Limit	No Limit	No Limit	No Limit		
	5C, 5D, 5E	No Limit	No Limit	No Limit	No Limit	No Limit	No Limit	No Limit		
Longnose skate	3C, 3D	No Limit	No Limit	No Limit	No Limit	No Limit	No Limit	No Limit		
	5A, 5B	No Limit	No Limit	No Limit	No Limit	No Limit	No Limit	No Limit		
	5C, 5D, 5E	No Limit	No Limit	No Limit	No Limit	No Limit	No Limit	No Limit		

				Se	ector (Incomin	lg)		
Species	Area	Halibut (pounds)	Sablefish (pounds)	ZN Outside (pounds)	ZN Inside (pounds)	Trawl (pounds)	Dogfish (pounds)	Lingcod (pounds)
Rougheye rockfish	Coastwide	700,000	No limit	308,644	0	500,000	20,000	200
Sablefish	Coastwide	415,000	100,000	100,000	0	100,000	30,000	3,000
Shortraker rockfish	Coastwide	160,000	No limit	70,548	-	45,390	10,000	200
Shortspine thornyhead	Coastwide	379,124	No limit	114,640	0	32,268	10,000	200
Redbanded rockfish	Coastwide	253,948	No limit	761,842	0	914,210	20,000	20,000
	3C, 3D	20,000	No limit	8,818	-	25,000	2,500	5,545
<u>Cilcumpture</u> as shift als	5A, 5B	50,000	No limit	17,637	-	47,151	3,000	5,500
Silvergrey rockfish	5C, 5D	50,000	No limit	10,000	-	38,799	4,000	2,862
	5E	40,000	No limit	11,023	-	20,342	500	4,464
Spiny Dogfish	3C, 3D, 5A, 5B, 5C, 5D, 5E	5,000,000	2,000,000	400,000	0	189,388	4,232,832	0
	4B	272,311	0	0	25,000	0	972,539	0
	3C, 3D, 5A	30,668	6,406	5,047	0	0	10,051	12,000
	5B	19,640	3,155	16,693	0	0	796	1,813
Yelloweye rockfish	5C, 5D	27,482	2,452	12,313	0	0	2,273	10,139
	5E	29,185	14,606	17,390	0	0	126	5,625
	4B	0	0	0	0	0	8,000	0

° Incoming Lingcod quota to the Lingcod sector must have originated from the Trawl sector.

## 10. COMMERCIAL MANAGEMENT MEASURES

It is important that all vessel owners, licence holders and harvesters thoroughly review this management plan and licence conditions prior to fishing.

#### 10.1. Commercial Sector Groups

There are seven distinct commercial groundfish sector groups, Groundfish trawl (T), Halibut (L), Sablefish (K), Inside Rockfish (ZNI), Outside Rockfish (ZNO) and the Lingcod and Dogfish fisheries that are managed as separate fisheries using ITQs.

## 10.2. Individual Vessel Accountability and Responsibility

Accountability (documenting all catch in a fishing logbook) and responsibility (acquiring ITQ to account for mortality of all legal/marketable sized groundfish that are managed under species and area TACs as referenced in Section 9.1.5) are two key elements of the commercial management system. Vessels are individually accountable for their catch, both directed and non-directed. Subject to species, area, time and gear closures, along with vessel caps and trip limits, vessels will be permitted to land non-directed catch.

Other groundfish species not managed under species and area TACs will be managed under trip limits or will have no limits. Harvesters should reference licence conditions for more details. A vessel's catch is calculated by adding both landed weight and the estimated mortality of all catch either utilized at-sea or released at-sea. Vessels landing fish in excess of the ITQ holdings identified in licence conditions and the allowable overage will be restricted from further fishing opportunities until such time as additional ITQ has been acquired.

DFO and the groundfish trawl industry agreed to a two-step approach to instil full responsibility for catch by eliminating the designation of catch as marketable and non-marketable for fish released at-sea. The 2011/2012 fishing season marked the first year of one hundred (100) percent responsibility of all species caught within the groundfish trawl fishing fleet. The objective is to ensure full accountability and responsibility for catch of all quota species while continuing to provide incentive for better utilization of catch, reduce at-sea releases and development of improved fishing practices.

## 10.3. Sector Caps

To ensure that harvesters have access to non-directed catch from other sectors, sector caps have been established that limit the amount of ITQ from one sector that may be accessed by any other sector. In addition, each sector has identified a quantity of ITQ that is permitted to leave the sector. The initial sector access caps and access provided are listed in Section 9.1.5.6 and Section 9.1.5.7. The figures in those sections can change regularly. Please consult the DFO website for the most current figures: http://www.pac.dfo-mpo.gc.ca/fm-gp/commercial/ground-fond/index-eng.htm.

## **10.4.** Reallocations of Individual Quota

Subject to annual species caps and sector holding caps, the temporary reallocations of ITQ between vessels and between commercial sectors will be permitted.

Permanent reallocations of ITQ are restricted to intra–sector reallocations, specifically Groundfish Integrated Fisheries Management Plan Page 67 of 73 Halibut species within the Halibut sector, Sablefish species within the Sablefish sector, and several groundfish species within the Groundfish Trawl sector. All temporary and permanent reallocations are subject to the individual sector rules. The Groundfish Management Unit (GMU) has worked to make the necessary changes to the quota management system to allow for permanent intra-sector reallocations for the remaining species. Permanent intra-sector reallocations will be permitted.

## **10.5.** Multiple Hail-outs

A vessel may hail out for one directed commercial groundfish fishery only, except when hailing out for both Halibut and Sablefish fishing.

## **10.6.** At-Sea Monitoring

Timely and accurate information on harvesting practices and the catch composition and location is essential to assess the status of fish stocks, ensure the conservation and long-term sustainability of fish resources, and assess the impact of the fisheries on other species of interest (e.g., sharks, marine mammals, seabirds). Effective monitoring and accurate catch reporting are integral to resource management, enforcement of fisheries rules and the development of effective management plans. Monitoring of all catch, both landed and at-sea releases is critical to sustainable fisheries management. At-sea monitoring encourages responsible fishing and provides information supportive of Canada's international obligations for fisheries.

Complete 100 percent monitoring on all commercial groundfish fishing trips is required to monitor at-sea releases and record fishing activity, location, date and time.

Trawl monitoring requirements can be found in the Groundfish Trawl Commercial Harvest Plan Appendix 8. Monitoring requirements for all groundfish hook and line/trap fisheries can be found in Appendix 2.

## **10.7.** In-Season Updates

Important changes are made to the IFMP throughout the season. For announcements of in-season updates to the IFMP, please refer to:

• Pacific Region Management Plan website at:

http://www.pac.dfo-mpo.gc.ca/fm-gp/ifmp-eng.html

• Fishery Notice website at:

http://www-ops2.pac.dfo-mpo.gc.ca/xnet/content/fns/index.cfm

In-season sector catch and sector cap summaries are updated daily and may be found at: <u>http://www.pac.dfo-mpo.gc.ca/fm-gp/commercial/ground-fond/publications-en.html</u>

Version	Date of Issue	Summary of Changes
1.0	21-Feb-2017	Initial IFMP issued.
1.1	31-Aug-2017	Reduced Dogfish incoming cap for Yelloweye
		Increased Lingcod incoming cap for Yelloweye
		• Increased Sablefish incoming limits in all rockfish except
		Quillback

The following revisions to the IFMP have occurred to date:

	•	Increased ZNO outgoing cap of 5B quillback
	•	Typographical corrections to Appendices 5, 8

## 11. SHARED STEWARDSHIP ARRANGEMENTS

#### **11.1. Commercial Industry**

Several Joint Project Agreements (JPA) currently exist between Fisheries and Oceans Canada and Wild Canadian Sablefish Ltd., the Canadian Groundfish Research and Conservation Society, and the Pacific Halibut Management Association. JPAs are also being considered for 2017/18 between Fisheries and Oceans Canada and several partners to support groundfish science activities through the allocation of fish to finance the activities, consistent with the authority granted to the Minister in Fisheries Act amendments described earlier in section 1.5.

## **11.2.** Fisheries and Oceans Canada

The groundfish fisheries in British Columbia are managed through the Groundfish Management Unit. This includes six Fisheries Management personnel directly involved in the management of this fishery. In addition, a groundfish stock assessment unit, located at the Pacific Biological Station contributes to annual stock assessments for groundfish species. Contributions to the IFMP are provided by Fisheries Management, the Science Branch, Conservation and Protection, the Pacific Fishery Licence Unit, the Treaty and Aboriginal Policy Directorate, the Oceans program, the Species At Risk program, and numerous others. A list of DFO contacts is provided in Appendix 1.

## 12. COMPLIANCE PLAN

## 12.1. Overview

The Conservation and Protection (C&P) program, part of the Ecosystems and Fisheries Management Sector, has a large role in facilitating compliance with the acts and regulations associated with Canada's aquatic resources. Through modern community policing practices, C&P uses education, partnering, enforcement and problem solving to assist in the conservation and protection of the fishery resources.

There are approximately 155 fishery officers stationed in the Pacific Region, which encompasses the province of British Columbia and Yukon Territory. They are designated as "fishery officers" under Section 5 of the *Fisheries Act* and have full enforcement powers and responsibilities outlined in the *Fisheries Act, Coastal Fisheries Protection Act, Oceans Act, Species at Risk Act,* the *Criminal Code* of Canada and the *Constitution Act.* 

Observers perform duties best described as "Observe, Record and Report." Duties are related to monitoring of fishing activities, examination and measurement of fishing gear, collection of biological samples, recording scientific data, monitoring the landing of fish and verification of the weight and species of fish caught and retained. Observers, while performing a vital role contributing to regulatory compliance, are not enforcement officers. Observers must carry proof of their designation by DFO as an Observer (laminated card).

Dockside Observers monitor and document weigh-out inspections at all approved landing locations. Observers interview the fisher, assigning catch to the appropriate stock area, spot-check harvest logs for consistency with verbal reports and notify the Department of any occurrences observed during the interview, logbook review and offload process.

Fishery officers are tasked with the responsibility of responding coast-wide to calls from the general public, other agencies, observers and other industry users reporting all types of occurrences including commercial groundfish landings. Fishery officers inspect and investigate groundfish vessels for compliance with terms and Conditions of Licences, *Fisheries Act* and related Regulations and Variation Orders.

## **12.2.** Enforcement Issues

Observers perform a key role in observing, documenting and reporting to DFO fishing related occurrences. Occurrence reporting procedures are reviewed with the objective of ensuring that fishery officers coast-wide are able to provide prompt response to significant enforcement issues.

Fishery officers conduct inspections both dockside and at sea to verify compliance with Licence Conditions. Due to the complexity of transferable Individual Transferable Quota (ITQ) and the related licence amendment system, tracking of catch quantities under the ITQ system is primarily performed administratively under the dockside monitoring program.

## **12.3.** Current Priorities

Fishery officers will:

- investigate all incidents of Closed Area fishing such as RCAs, sponge reef protection areas, and other Closed Areas;
- continue to enforce compliance with hail-out, hail-in and other elements of the DMP and at-sea observer program;
- conduct investigations and enforcement actions in response to the retention of groundfish caught, retained or possessed without licence authority. Priority will be placed on occurrences where retention for the purpose of sale is indicated;
- investigate incidents of unauthorized dual fishing; and
- take greater concern for compliance with Electronic Monitoring (EM) Licence Conditions, especially Time Gaps that are reported.

## **12.4.** Fishery Patrol Vessels

All at-sea patrols will be conducted using a combination of small craft (program vessels, mostly 7.33 metre and 9.2 metre rigid hull inflatable boats) and Canadian Coast Guard (CCG) vessels. CCG vessels are staffed and operated by CCG staff, and marine

enforcement officers. Fishery Officers may be deployed onboard CCG vessels throughout the year to patrol specific fisheries.

## **12.5.** Air Surveillance

Patrol coverage using chartered aircraft with a fishery officer onboard, is utilised to identify concentrations and distribution of fishing vessels. Aerial surveillance resources are utilized throughout the year to ensure compliance with the Fisheries Act, Regulations and Licence Conditions. Flight reports, photographs and other data collected from the surveillance flights are readily available to departmental managers and fishery officers through an Internet-based flight information system.

# 13. APPENDICES

Appendix 1: DFO Contact Information

Appendix 2: Groundfish Hook and Line/Trap Monitoring Requirements (At-Sea and Dockside), Montality Pates, and Size Limits

Mortality Rates, and Size Limits

Appendix 3: Schedule II – Other Groundfish Species Commercial Harvest Plan

Appendix 4: Rockfish by Hook and Line (Inside ZN) Commercial Harvest Plan

Appendix 5: Rockfish by Hook and Line (Outside ZN) Commercial Harvest Plan

Appendix 6: Halibut Commercial Harvest Plan

Appendix 7: Sablefish Commercial Harvest Plan

Appendix 8: Groundfish Trawl Commercial Harvest Plan

Appendix 9: Rebuilding plans

Appendix 10: Vessel Safety

Appendix 11: Commercial Groundfish Advisory Committee Contacts

Appendix 12: Fishing Hazards Advisory

# 14. GLOSSARY

Accountability	All harvesters are required to account for or accurately record all catch, both retained and released, for all species when fishing. As such, all catch becomes "accounted" for. Verification of accountability occurs through the monitoring program.
Area/Subarea	As in Section 2 of the <i>Pacific Fishery Management Area Regulations</i> , available through the Internet at: <u>www.dfo-mpo.gc.ca/communic/policy/dnload_e.htm</u> .
CIC	Commercial Industry Caucus: A committee consisting of commercial groundfish vessel representatives and processors.
Communal Commercial Licence	Issued to First Nations organizations pursuant to the <i>Aboriginal Communal Fishing Licences Regulations</i> for participation in the general commercial fishery.
Communal Licence	Issued to First Nations organizations pursuant to the <i>Aboriginal Communal Fishing Licences Regulations</i> , to conduct fishing and related activities.
COSEWIC	Committee on the Status of Endangered Wildlife in Canada.
CSAP	Centre for Scientific Advice Pacific
CSAS	Canadian Science Advisory Secretariat
C&P	Conservation and Protection Branch

DMP	Dockside Monitoring Program: Program conducted by a company that has been designated by the Department, which verifies the species composition and landed weight of all fish landed from a commercial fishing vessel.
FSC	A fishery conducted by First Nations for food, social and ceremonial purposes.
GIAB	Groundfish Integrated Advisory Board: a committee consisting of representatives from First Nations, commercial groundfish fisheries and unions, recreational fisheries, coastal communities, the province of British Columbia, and environmental non-governmental organizations.
ITQ	Individual Transferable Quotas. The subdivision of a TAC into tradable shares to each commercial groundfish licence holder at the beginning of each season that are transferable between commercial groundfish licences (also referred to as Individual Vessel Quotas)
Observer	An individual who has been designated as an observer by the Regional Director General for Pacific Region pursuant to Section 39 of the <i>Fishery</i> ( <i>General</i> ) <i>Regulations</i> .
RCA	Rockfish Conservation Area. An area that is closed for the protection of various inshore rockfish species to fishing activities that negatively impact rockfish.
Responsibility	For those species that have a TAC and ITQ, harvesters must acquire sufficient quota to cover the mortality of retained and released species.
SAR	Science Advisory Report
SARA	Species At Risk Act
SFAB	Sport Fishing Advisory Board
SSRPs	Science Special Response Processes
TAC	Total allowable catch: The amount of catch that may be taken annually from a stock.
Tonne	Metric tonne, 1000 kg, or 2204.6 lbs.
Validation	The verification, by an observer, of the weight of fish landed.

# **Appendix 1: DFO Contact Information**

Observe, Record and Report	1-800-465-4336
Help to protect our Fisheries Resource	

# Groundfish Activity Lines/In-Season Updates

Halibut

# 604-666-2993

# **Regional Headquarters**

Regional Resource Manager, Groundfish Trawl Co-ordinator Halibut/Sablefish Co-ordinator Hook and Line Co-ordinator Trawl Quota Officer Hook and Line Quota Officer	Neil Davis Rob Tadey Adam Keizer TBD Gerry Dunsmore Louise Yada Facsimile	604-666-9033 604-666-3991 604 666-0912 604-666-0010 604-666-5865 604-666-8525
Science Branch Contacts		
Regional Groundfish Science Contact Halibut Contact Sablefish Contact Elasmobranch Contact Regional Pelagics Science Contact Regional Groundfish Science Data Contact <b>Enforcement</b>	Greg Workman Robyn Forrest Rob Kronlund Jackie King Robyn Forrest Bruce Patten	250-756-7113 250-756-7205 250-756-7108 250-756-7176 250-756-7205 250-616-6358
Regional Groundfish Enforcement Co-ordinator		604-666-4162
Detachment Supervisor, Prince Rupert Detachment Supervisor, Queen Charlotte City Detachment Supervisor, Bella Coola/Bella Bella Detachment Supervisor, Campbell River/Port Hardy Detachment Supervisor, Port Alberni/West Coast Detachment Supervisor, Victoria Detachment Supervisor, Nanaimo Detachment Supervisor, Steveston <b>Recreational Fisheries</b>		250-627-3430 250-559-8580 250-799-5698 250-850-5707 250-720-4450 250-363-3009 250-754-0221 604-664-9251
Recreational Fisheries Co-ordinator North Coast Resource Manager	Devona Adams John Webb	604-666-3271 250-627-3409

Central Coast Resource Manager South Coast Resource Manager Lower Fraser River Resource Manager	Kristen Wong Brad Beaith Brian Matts	250-799-5620 250-756-7190 604-666-2096
Treaty and Aboriginal Policy Directorate		
Director, Treaty and Aboriginal Policy Directorate Manager, Aboriginal Fisheries Strategy	Sarah Murdoch Ann Susnik	604-666-7478 604-666-8385
First Nations Fisheries		
North Coast Resource Manager (Areas 1 - 2) North Coast AFS Implementation Officer (Areas 3 -	Victor Fradette	250-559-4467
6)	Karen Kimura-Miller	250 627-3020
Central Coast Resource Manager (Areas 7-10)	Kristen Wong	250-799-5620
South Coast Resource Manager (Areas 11-13 & 27)	Kevin Conley	250-756-7196
South Coast Resource Manager (WCVI)	Paul Preston	250-720-4452
South Coast AFS Implementation Officer (SOG)	Jonathan Joe	250 746-5701
Lower Fraser River Resource Manager	Brian Matts	604-666-2096
Regional Data Unit		604-666-2716
Pacific Fishery Licence Unit		1-877-535-7307 @dfo-mpo.gc.ca

**Appendix 2:** Groundfish Hook and Line/Trap Monitoring Requirements (At-Sea and Dockside), Mortality Rates, and Size Limits

#### TABLE OF CONTENTS

1.	CATCH	MONITORING	2
2.	AT SEA	OBSERVER COVERAGE	2
3.	ELECT	RONIC MONITORING SYSTEM	2
	3.1.	Organizational Requirements	3
	3.2.	Systems Requirements	6
	3.3.	Administrative and reporting requirements	9
	3.4.	Requirements prior to fishing when using EM:	. 10
	3.5.	Requirements while fishing with EM:	. 11
	3.6.	Measurement grid	. 12
	3.7.	Evaluation	. 15
4.	INTEGI	RATED GROUNDFISH FISHING LOG	. 16
5.	HAIL P	ROGRAM	. 17
6.	BAIT		. 17
7.	DOCKS	IDE MONITORING AND VALIDATION	. 18
	7.1.	Hail-in	. 18
	7.2.	Designated Landing Locations	. 18
	7.3.	Landing	. 18
	7.4.	Halibut Tagging	. 21
	7.5.	Transport of validated fish	. 21
8.	MORTA	ALITY RATES	. 21
9. AVERAGE WEIGHTS		GE WEIGHTS	. 22
10.	SIZE LI	MITS	. 22
	10.1.	Halibut	. 22
	10.2.	Lingcod	. 22
	10.3.	Sablefish	. 22
	10.4.	Dogfish-Unmarketable	. 23
11.	RESTR	CTIONS	. 23
12.	FISHIN	G LOG AUDIT	. 23
13.	QUOTA	STATUS REPORT	. 24
14.	FISHER	IDENTIFICATION NUMBERS	. 24
15.	FISH SI	JPS	. 25
16.	INTEGI	RATED GROUNDFISH FISHING LOGBOOK	. 26

#### 1. CATCH MONITORING

Information on all catch is necessary for the proper management of the fishery. Monitoring of all catch, both landed and at-sea releases is critical to sustainable fisheries management. Mandatory 100 percent monitoring on all commercial groundfish hook and line and trap fishing trips will be required to provide a full and reliable accounting of all catches in these fisheries, both retained and released, and record fishing activity, location, date and time. This requirement may be met either through at-sea observer coverage or through the use of an Electronic Monitoring (EM) system on each trip. In addition, all landings must be validated through a dockside monitoring program.

# 2. AT SEA OBSERVER COVERAGE

Under Section 46 of the *Fishery (General) Regulations*, the licence holder or master of a fishing vessel shall, at the request of the Regional Director General, permit an observer to go on board that vessel to perform the designated duties for the period of time specified and arrange for embarkation or disembarkation of the observer at the times and places specified. The vessel master shall provide all reasonable assistance to the observer.

Archipelago Marine Research Ltd. (AMR) is the designated service provider for at-sea observers for the groundfish fisheries. Contact AMR at 1-800-663-7152 to arrange for at-sea observer services or to inquire about costs of this service. Other vessel requirements are outlined in AMR's services agreement that each vessel must complete before an observer is deployed.

#### 3. ELECTRONIC MONITORING SYSTEM

The EM system allows for auditing, on a trip and set basis, the species caught, retained and released at sea. Using an EM system is an alternative to the requirement to carry an at-sea observer. Vessels that do not ensure that the EM system is functional for the entire trip, that the cameras have a clear view of the fishing area at all times, or that release rockfish at-sea, may be required on subsequent trips to carry an at-sea observer.

It is the responsibility of vessel owners / licence holders to arrange for fishery electronic monitoring services from a service provider approved by the Department. Archipelago Marine Research Ltd. (AMR) is the EM service provider currently approved by the Department.

#### 3.1. Organizational Requirements

Vessel masters must arrange for service providers that meet the following organizational requirements.

#### **Business Plan**

Vessel masters must arrange for potential service providers to provide the Department a business plan that includes a description of the organization of the service provider company, its human resources, and its plan of operations, including but not necessarily restricted to:

- 1. Incorporation papers;
- 2. Evidence of the company's financial viability, through:
  - a) provision of the organization's financial statements; or
  - b) provision of a performance bond guaranteeing three months operation;
- 3. A company organization chart listing principals, officers, and employees including job descriptions and responsibilities;
- 4. An operational plan setting out operational procedures and equipment requirements that demonstrate the capacity to operate EM services on a continuous basis;
- 5. A human resources plan that demonstrates the capacity and expertise to provide EM services, that:
  - a) demonstrates capacity and expertise to manage technical projects or programs;
  - b) demonstrates capacity and expertise to manage a project which has a training component;
  - c) identifies individuals responsible for training and demonstrate that they have capacity and expertise to deliver training programs to adults.
- 6. A data quality system that ensures the integrity of the information collected and compiled, which includes:
  - a) a person responsible for the system and his or her duties;

- b) the operating system and the manner in which the records are kept;
- c) the control points, the verification procedures, and the process for correcting deficiencies in the system;
- d) a system for maintaining a record of system failures that details the event and corrective actions taken.
- 7. A detailed training plan that will be delivered by the company or an independent training organization and a process for amending the plan when changes to legislation, regulation, or policy dictate new program requirements.

#### <u>Insurance</u>

The service provider must have Commercial General Liability insurance maintained in force throughout the duration of the period for which they are approved as an EM service provider, in an amount for a limit of liability not less than \$5,000,000 per accident or occurrence.

The service provider must maintain the required insurance coverage for the duration of the period for which they are an approved service provider. Compliance with the insurance requirements does not release the company from or reduce its liability as an approved service provider.

The service provider is responsible for deciding if additional insurance coverage is necessary to ensure compliance with any applicable law. Any additional insurance coverage is at the service provider's expense, and for its own benefit and protection.

The service provider must provide to DFO a Certificate of Insurance evidencing the insurance coverage and confirming that the insurance policy complying with the requirements is in force. Coverage must be placed with an Insurer licensed to carry out business in Canada. The service provider must, if requested by DFO, provide a certified true copy of all applicable insurance policies.

#### Security and technical capacity

Some of the data collected by EM systems and processed by service providers is Protected information. Each of the company's proposed individuals requiring access to Protected information, assets or work site(s) must meet the security requirement at the requisite level of Reliability Status, granted or approved by the Canadian Industrial Security Directorate (CISD), Public Works and Government Services Canada (PWGSC).

The company must provide the name of all individuals who will require access to Protected information, assets, or sensitive work sites.

To submit catch data to DFO via its Fisheries Operations System, the service provider must have internet access and security clearance to acquire user access to the Fisheries Operations System web services. The service provider must also acquire Secure Virtual Personal Network access (provided by DFO) which includes: (1) Public key infrastructure (PKI) credentials and client software, (2) SVPN client software, and (3) Citrix software or software compatible to client Microsoft Terminal Server. This enables submission of information technology bugs and issues via DFO software. DFO will work with approved service providers to support the connection of service providers to the Fisheries Operations System.

Upon receipt by DFO of the harvest data and fishing location information included in EM data, Section 20(1)(b) of the *Access to Information Act* prevents DFO from disclosing to a third party, records containing financial, commercial, scientific or technical information that is confidential information. Further, Section 20(1)(c) of the *Act* prevents DFO from giving out information, the disclosure of which could reasonably be expected to prejudice the competitive position of the licence holder. Given this, service providers must demonstrate they have data management and security systems capable of preserving the integrity, accuracy, and confidentiality of EM data. Protection measures, including but not necessarily limited to SSL encryption, must be in place for EM data transmitted by service providers to DFO.

Service providers must demonstrate how EM systems are both tamper resistant and capable of indicating when attempted tampering has occurred.

#### Arm's Length

Arm's length criteria ensure that there are no actual or perceived conflicts of interest between EM service providers and fishing enterprises. Upon approval, service providers must attest that:

- a) The service provider, its subcontractors or agents and their respective personnel assigned to or engaged for the performance of the work have not accepted and shall not accept any bribe, gift, benefit, or other inducement that would, in any way, cause a real or apparent conflict of interest;
- b) The service provider, its subcontractors or agents and their respective personnel assigned to or engaged for the performance of the work shall have no activities or relationships with any third parties, including fishing vessels owners and operators, that would render it or any of them unable to provide impartial information, assistance or advice to DFO, or affect or otherwise impair its or their objectivity in performing the work.

Should the service provider become aware of any such activity or relationship, bribe, gift, benefit, or other inducement, the service provider must undertake to immediately report the matter, in writing, to DFO.

Upon learning of any potential conflict of interest on the part of the service provider or any of its subcontractors or agents and their respective personnel assigned to or engaged for the performance of the work, DFO may direct the service provider, in writing, to take whatever steps that DFO, in its sole discretion, deems necessary and appropriate to resolve the potential conflict.

Companies must provide a notarized declaration that the company and its directors, principals, officers, shareholders, and employees, and those with any other financial interest in the company have no actual or perceived conflicts of interest with the fishing industry, and meet the arm's length criteria as described here, and explains how any such conflicts will be resolved.

#### 3.2. Systems Requirements

Any electronic monitoring system must be approved by the Department and must include the following minimum specifications and component requirements:

- a video and sensor data-logging engine (control box), equipped with monitor and keyboard to verify correct power supply and EM system software and hardware performance, equipped with an external control to allow the user to manually insert time-stamped event markers into the sensor record;
- b) operating software to record imagery during fishing events;
- c) peripheral sensor devices suitable for fishing-deck work environment, including GPS, an electronic hydraulic pressure transducer, and a winch rotation sensor (where applicable);
- d) a minimum of two closed circuit television cameras, suitable for fishing-deck work environment, configured with an adjustable focal length lens to provide a clear view of the catch retrieval process and the measurement of released fish.
- e) have the sensor box connected to a monitor and keyboard to allow the user to view recorded EM imagery and conduct system checks to test system functionality.

Video images captured by the EM system shall meet the following minimum specifications:

- a) image files shall be viewable on Windows media player; if a non-standard Windows media player Codec is used, it shall be provided to Archipelago Marine Research Ltd. for image analysis;
- b) minimum resolution of 640 X 480 dpi and the ability to vary lens choice to ensure an appropriate field of view;
- c) imagery must have a burned-in caption showing vessel identifier, date, time and location;
- d) image files must capture 100% of each catch retrieval event, including a 10 to 30 minute runon (depending on gear type) after each event;
- e) image frame rates shall be not less than 5 frames per second for catch retrieval imagery; and
- f) image quality must be sufficient to allow clear identification of species.

Sensor data captured by the EM system shall meet the following minimum specifications:

- a) Sensor data should be recorded to an ASCII file at a minimum frequency of once every 10 seconds;
- b) Sensor data format must meet the specifications outlined below:

Date,Time,UTCoffset,Lat,Latmin,Lon,Lonmin,Gpsok,Speed,Heading,Voltage,Saterr, Video,Event,Drum,Pressure 080602,120041,-07.00,48,26.1305,123,23.7711,1,00.0,277,11.97,005,0,01,0,0 080602,120051,-07.00,48,26.1305,123,23.7711,1,00.0,257,11.95,005,0,00,0,0 080602,120101,-07.00,48,26.1305,123,23.7711,1,00.0,249,11.95,005,0,00,0,0 080602,120111,-07.00,48,26.1305,123,23.7711,1,00.0,252,11.95,005,0,00,0,0

Comma Delimited Data Format

The date, time, latitude, longitude, speed, heading and satellite error are all delivered by the GPS in National Marine Electronics Association (NMEA) 0183 Version 2.0 format. All data are numeric except the comma separators. Sensor sample interval is 10 seconds.

- 1) DATE fixed width, 6 characters, YYMMDD
- 2) **TIME** fixed width, 6 characters, HHMMDD, Pacific Standard Time year round.
- 3) LAT Latitude degrees, fixed width, 2 characters
- LATMIN Latitude minutes, fixed width 6 characters including decimal point with 3 decimal characters
- 5) LON Longitude degrees, fixed with 3 characters
- 6) **LONMIN** Longitude minutes, fixed width 6 characters including decimal point with 3 decimal characters

- 7) **SPD** Speed knots, fixed width 4 characters including decimal point with 1 decimal character
- 8) HDG Heading degrees, fixed width 3 characters
- 9) **SATERR** Estimated horizontal position error in metres (radius), fixed width, 3 characters. The horizontal position error (HPE) is delivered in the NMEA 0183 GPS data stream
- 10) VIDEO Video on/off, fixed width, single character (0 or 1)
- 11) **EVENT** Operator initiated event marker, fixed width, 1 character (0 or 1)
- 12) **COUNT** Rotation sensor drum revolutions during sample interval, column width variable
- 13) **PRES** Hydraulic pressure reading, pounds per square inch (PSI), column width variable.

#### 3.3. Administrative and reporting requirements

Vessel masters must arrange for service providers that can meet the following minimum administrative and reporting requirements:

- a) data collected from the fishing logs shall be entered into DFO's Fisheries Operations System (FOS) within seven (7) days of collection;
- b) imagery viewing shall be completed to conduct audits of fishing logs (see section 12 below);
- c) results of the audit shall be used to produce a quota status report using FOS within five (5) days of the availability of a logbook and validation record in the FOS system (unless an audit has failed);
- where an audit has failed, results of the audit shall be used to produce a written report to DFO within five (5) days of the availability of a logbook and validation record in the FOS system;
- e) electronic records of all audits performed shall be maintained;
- f) video and sensor data shall be retained by the service provider responsible for conducting the audit:

- a. for at least 14 days after data has been reviewed to support audits of fishing logs and until a quota status report has been issued, where data review has not generated an occurrence report or audit failure, or
- b. for at least 30 days after data has been reviewed to support audits of fishing logs and until a quota status report has been issued or until DFO provides written indication that these data can be destroyed, where data review has generated an occurrence report or audit failure. The service provider will provide DFO 7 days advance notice before the 30 day period is up to allow DFO the opportunity to request the video and sensor data from the service provider for storage in DFO facilities or to provide permission to destroy the data;
- g) video and sensor data shall be provided to DFO upon DFO's request;
- audit reports shall be produced that are consistent with requirements set out in section 12 of this appendix, and any further guidance developed by the Commercial Industry Caucus (CIC) EM subcommittee;
- occurrence reports shall be produced for breaches of licence conditions within five (5) days of the availability of video and sensor data, a logbook, and validation record in the FOS system, consistent with requirements set out by the DFO Conservation and Protection branch;
- j) monthly reports shall be submitted to DFO using specified templates developed by DFO that include the audit results by fishery, number of vessels, number of trips, landed weight, audit reports, the total hours of EM services, and the total hours of data services provided;
- a year-end report shall be submitted to the CIC EM subcommittee summarizing fleet participation and performance, lessons learned, equipment performance, and any further content identified by the CIC EM subcommittee;
- I) meetings of the CIC EM subcommittee shall be attended regularly throughout each year.

#### **3.4.** Requirements prior to fishing when using EM:

The vessel master must make arrangements with an approved EM system service provider to install an EM system on board their vessel. The EM system must be functioning prior to hailing out. A functionality test confirming that the EM system is working must be completed by either the EM service provider or through the use of the User Enabled Services (UES) program. The FTCN must be recorded in the fishing log and is required to hail out.

- a) When hailing out, the vessel owner or master must provide the hail service provider with, in addition to the usual trip details, either an FTCN or the name and observer ID number of the embarking at sea groundfish observer for the trip.
- b) A hail out number will only be issued if either the FTCN (confirming a fully operational EM System) or the name of an embarking at sea observer is included in the hail information. The vessel must not depart port until a hail out number has been issued.
- c) A Quota Status Verification Number (QSVN) must also be provided at the time of hail, this number is to be recorded on the validation record at offload.
- d) Vessels must hail out to the designated hail service provider and must receive a hail out number prior to departing on the trip. The hail out number must be recorded in the fishing log. Hail out requirements are fully described in licence conditions.
- e) Archipelago Marine Research Ltd. (AMR), the EM service provider currently approved by the Department, also provides the UES program, a voluntary program that enables a skipper to manage aspects of the EM program that would traditionally be performed by an EM technician. For more information on eligibility and program guidelines, contact AMR.

#### 3.5. Requirements while fishing with EM:

- a) Accurate recording of all fish caught and released in the fishing log is key to both accurate determination of catch and cost-effective fishing log audits. All halibut and sablefish caught and either retained or released must be accurately recorded by piece count and estimated weight in the fishing log. All other species must be accurately and fully recorded as piece counts. In addition, the set and haul details including fishing time and location must be accurately recorded.
- b) Where an EM system is in use on a vessel, the vessel master shall ensure all components of the system are fully operational during the entire fishing trip from the time the vessel leaves port until the vessel arrives at port to offload and the technician removes the trip information. The EM system shall be continuously powered and not turned off at any time. Vessels masters may also conduct periodic system functionality checks via monitor and keyboard. These checks record EM system performance and have it recorded with a time and date stamp on the system hard drive.
- c) If any or all of the EM system equipment becomes inoperative or malfunctions in any way, the vessel master shall immediately contact the EM system service provider. If the EM system cannot be repaired at sea, the vessel master shall stop fishing by hauling gear and returning to port as soon as possible. Trip data will be reviewed to ensure no fishing occurred after equipment failure. For Sablefish trap vessels, traps can be left in the water

(for no more than four days) if the vessel is returning to port to repair the equipment and subsequently returning to the fishing grounds to complete the trip. If the EM system cannot be repaired at port, the vessel must hail-in as soon as possible.

- d) All rockfish species must be retained and landed. See appendices 4 and 5 for further details.
- e) EM system camera views must capture all fishing gear as it is retrieved from the water and all retained and released fish.
- f) Vessel operators and crew should avoid positioning themselves between the camera and the catch as this hampers accurate recording of catch during image review. All catch must be visible to the camera.

#### 3.6. Measurement grid

- a) The use of a measurement grid is optional, however if the vessel master opts not to use a grid then all releases of lingcod, sablefish and halibut will be deemed legal size and all releases of dogfish will be deemed marketable and the appropriate mortality rates will be applied (see Section 7). The vessel master will then be responsible to acquire the necessary quota to address these.
- b) If a measurement grid is used then all sub-legal lingcod, sablefish, halibut and unmarketable dogfish must be held against the grid matching the specifications outlined below in (d). Vessel masters are reminded that fish are to be held against the measurement grid for at least three seconds before release without doing other activities (i.e. removing a hook). The calmer the fish, the easier they are to measure. The objective is to allow video viewers to visually gage the length of the fish. If the grid is used improperly, the fish cannot be measured and the released fish will be deemed legal size.
- c) The exceptions to this are released halibut on a directed halibut trip, released dogfish on a directed dogfish trip, and released lingcod on a directed lingcod trip. On these trips all targeted species that are released at-sea will be assumed to be sub-legal or unmarketable and do not have to be measured. All levels of releases will be monitored in season to assess this requirement. See size limits in Section 9.
- d) Recommended measurement grid specifications:
  - 1. For vessels that choose to discard fish at the rail (Figure 1), or after the fish have come over the rail (Figure 2), measurement stations at the hauling area should have the following delineations:
    - i. Control Level

- Green band above the bumper that has a height of 5cm and a width of 100cm
- ii. Bumper
  - Raised material (e.g. existing rail or rubber or angle iron) at bottom of control level, it must be sufficient to act as a control point to hold the tip of the fish against
- iii. Measurement Bands
  - Red band spanning 55-60cm from the bumper
  - White band spanning 60-65cm from the bumper
  - Yellow band spanning 65-75cm from the bumper
  - White band spanning 75-81cm from the bumper
  - Light green band spanning 81-91cm from the bumper
  - White band spanning 91-97cm from the bumper

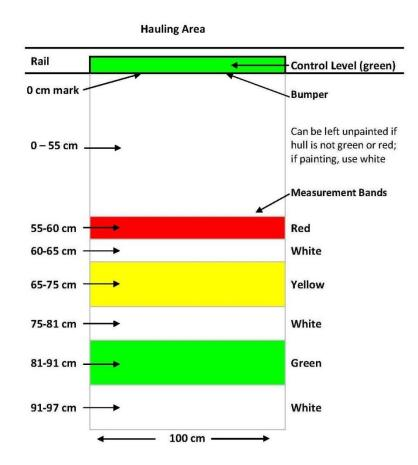


Figure 1. Measurement grid recommendations for vessels releasing at the rail.

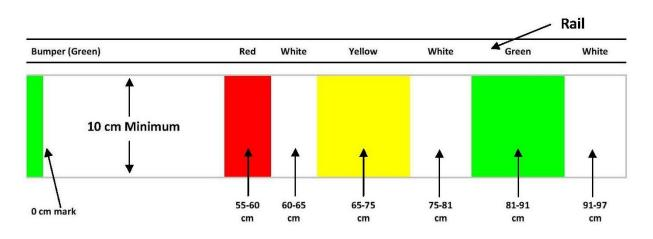


Figure 2. Measurement grid recommendations for vessels releasing after fish have come over the rail.

Appendix 2: Groundfish Hook and Line/Trap Monitoring Requirements, Mortality Rates, and Size Limits Page 14 of 29

2. If a vessel does not have adequate freeboard for the bands on the side, infrastructure can be added above the rail at the hauling area (Figure 3). The control level, bumper and any bands above the hull must be a minimum of 10 cm wide; any bands on the hull must meet the specifications stated above.

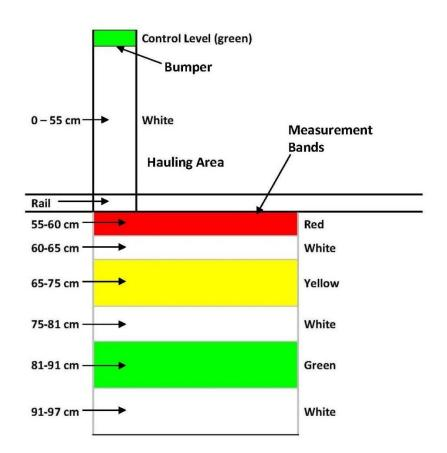


Figure 3. Measurement grid with infrastructure added for vessels without adequate freeboard.

#### 3.7. Evaluation

The performance of the service provider(s) in meeting the requirements of the EM program may be evaluated. Service providers failing to meet the minimum requirements outlined in this appendix may not be approved by DFO to perform those duties in subsequent years. Further, the EM requirements set out in this appendix will be subject to periodic review.

DFO is not responsible for third-party contracts or other arrangements between licence holders and service providers. It is the responsibility of licence holders to ensure that arrangements are in place for service providers to meet EM requirements.

As part of the evaluation process, DFO may assess performance against the requirements described in this document at various points within the fishing season. Feedback will be provided to the service provider(s) and licence holder representative(s). Any opportunities to improve performance will be documented during the first 8 months of the year. In the event that service providers are unable to reach a satisfactory level of performance in the EM program, they will be notified along with licence holder representative(s), prior to November 1 of each year that DFO will not approve their company to provide EM services in the following year.

EM service provision evaluation criteria:

- Success of EM data collection,
- Processing and delivery of logbook information within the specified timeframes;
- Documentation of equipment deficiencies /failures and repair;
- Rate of equipment deficiencies /failures and timeliness of equipment repair;
- Timeliness, completeness, and accuracy of trip audit reports, occurrence reports, quota status reports, monthly reports, and year-end report;
- Preservation of accuracy, integrity, and confidentiality of EM data;
- Adherence to arm's length and insurance criteria;
- Attendance at meetings of the CIC EM subcommittee.

#### 4. INTEGRATED GROUNDFISH FISHING LOG

An Integrated Groundfish Fishing Log ("fishing log") will be available from Archipelago Marine Research Ltd. It is the responsibility of the vessel owner or master to ensure that the Integrated Groundfish Fishing Log be completed fully and accurately. The fishing log shall be updated prior to the landing or sale of groundfish taken during that fishing trip (see section 16 for examples). The white copy of the completed pages of the fishing log will be collected by the groundfish dockside observer. When halibut has been landed, the yellow copy of the completed pages from the fishing log should remain in the logbook until removed by IPHC personnel or mailed within seven days of the vessel's last trip to:

International Pacific Halibut Commission 2320 West Commodore Way, Suite 300 Seattle, WA, United States 98199-1287

### 5. HAIL PROGRAM

Prior to leaving port for a fishing trip, and prior to landing catch, the vessel masters must indentify their intentions by way of hailing. Hail-out and hail-in reports may be made either via telephone, or electronically via the e-hail program, as described in the conditions of licence.

To hail via telephone, a vessel master shall contact the designated groundfish hail service provider, Archipelago Marine Research Ltd. (AMR), at 1-877-819-1888 (24 hours per day; seven days per week).

#### 6. BAIT

Commercial fishers wishing to use licensed catch as bait may do so (with the exception of rockfish). All such catch must be accurately recorded in the Integrated Groundfish Fishing Log. Rockfish may not be used as bait but must be retained and landed. Pacific cod landings are subject to a trip limit, (refer to licence conditions for details), however, any amount of Pacific cod caught can be used for bait provided that the fish is recorded in the logbook.

Octopus caught incidentally may be retained and used for bait but cannot be landed and sold.

If a quota species is used as bait, the vessel will be assessed the average weight for that species (see Section 9).

Appendix 2: Groundfish Hook and Line/Trap Monitoring Requirements, Mortality Rates, and Size Limits Page 17 of 29

### 7. DOCKSIDE MONITORING AND VALIDATION

#### 7.1. Hail-in

Vessels must hail-in to the designated hail service provider prior to the landing of any fish. The landing of any species of fish can not commence unless a groundfish dockside observer is present and has given permission to commence the landing. All requests for dockside observer services will be handled as quickly as possible; however vessel masters are urged to provide as much advance notice as practical (e.g., 24 hours) to avoid delays. Response times will vary depending on many circumstances such as observer availability, time of hail and location of offload. Hail-in requirements are fully described in licence conditions.

### 7.2. Designated Landing Locations

All hook and line and trap groundfish species shall be landed only at the approved landing ports listed in the licence conditions. To get an estimate of costs and rates for different landing locations, contact AMR.

### 7.3. Landing

All fish landed must be separated, piece counted and weighed by individual species and by product type. The only exceptions to the piece count requirement are halibut, lingcod, dogfish and sablefish landed on directed trips.

Sub-sampling methods are set out in licence condition for species, (other than halibut and lingcod), where the landed weight is greater than 2,500 lbs.

All fish caught and retained must be landed at designated offloading locations and validated by a groundfish dockside observer using a dockside weight verification system. AMR is the designated service provider for this program, and will provide DFO designated groundfish dockside observers to verify individual vessel quota status. Specific requirements are included in conditions of licence.

The dockside monitoring program (DMP) is a cooperative process between vessel masters, processors and validators whereby all parties must work together to ensure the timely and accurate collection of catch landing data. Vessel masters are ultimately responsible to ensure the offload process meets the needs of all parties, in particular regarding piece counts. Should offload conditions (e.g. processing plant operations, lighting at the offload) inhibit the ability of the validator to conduct an accurate piece count, the observer is obliged to immediately bring this to the attention of both the plant foreman and the vessel master to have the issue resolved.

At the completion of an offload, vessel masters or a designate must review the validation record and sign off on the piece counts; acknowledging that piece counts are a key component of the audit process (Section 11). In the case where a discrepancy exists between the vessel master's count and the validation record, a recount may be requested.

Where a recount is carried out, it should be done in a way that minimizes impact and expense for the offloader. In those cases where the new counts are more than 5% out, AMR will not bill vessel for the extra time unless concerns regarding the validator's ability to carry out accurate piece counts were not addressed. If the recount of the species in question is completed and the new counts are within 5% of the original count, the costs of doing the extra time will be borne by the vessel and added to the Validation Record.

No fish may be offloaded at sea. No landing of any fish is to commence until a designated groundfish dockside observer is on-site and approves the commencement of the landing.

The observer will inspect fishholds, lazarettes, baitholds, and other areas where fish might be stored. With the exception of the directed Sablefish fishery (category K licence eligibility), after landing is completed the observer will inspect the fishholds, and the above-mentioned areas, to ensure that all fish on board have been landed. It is the responsibility of the vessel owner or master to provide safe access to the vessel's holds for inspection, and to ensure that the vessel does not leave the landing site prior to completion of the fishhold inspection by observer.

# 7.3.1. Partial Offloads

Vessels fishing under the authority of a category K licence eligibility are permitted to land only a portion of their catch during a "partial offload."

A partial offload is a manner of fishing by which a vessel offloads some catch before returning to the fishing grounds for additional fishing. A maximum of two trip "legs" are permitted in a

partial offload fishing trip, meaning fishing would occur in the following manner: hail out, fish, hail in, land some portion of catch, fish, hail in, land all catch, complete data processing (e.g. audit fishing log and issue Quota Status Report).

At the end of each partial offload, all logbook pages, validation records, and electronic monitoring data must be provided to the service provider. For vessels fishing with EM, a partial offload will require a hard drive exchange.

Trip limits are assessed at the end of the final hail-in, at the service provider's head office (as opposed to on the dock as occurs for traditional offloads). Trip limits are based on all catch that occurred between the hail-out and the final hail-in.

Partial offloads are prohibited for Pacific Halibut.

Once landing commences all product on-board are to be landed and weighed on a scale approved by either Industry Canada or the State of Washington Weights and Measures.

The groundfish dockside observer will verify and record in the Groundfish Validation Log the weights and, where required, the pieces of all fish landed. Where commercially caught Pacific Halibut is landed fresh, all Pacific Halibut catch shall be landed head-on. Where commercially caught Pacific Halibut is landed frozen, Pacific Halibut catch shall be landed head-on or head-off. All catch may continue to be landed dressed. The observer will convert landed halibut weights to a net dressed, head-off weight. Rockfish and all other groundfish species will be converted to a round weight, using conversion factors set out in the conditions of licence.

The white copy of the completed pages from the Validation Record must remain with the groundfish dockside observer for subsequent keypunching and data entry. The yellow page must be delivered to the buyer or must accompany the load and be delivered to the buyer if the fish are trucked to the buyer.

The IPHC stock assessment is based on biological data obtained through port sampling, surveys and special projects. Since the 1930s, biologists have collected otoliths for ageing and lengths of fish. Under Section 48 of the *Fishery (General) Regulations*, the vessel master must make available for sampling any fish when requested by an authorized representative of the IPHC.

Appendix 2: Groundfish Hook and Line/Trap Monitoring Requirements, Mortality Rates, and Size Limits Page 20 of 29

#### 7.4. Halibut Tagging

All halibut landed in Canada including Canadian-caught halibut landed in the United States will be tagged. Under this program all halibut are tagged by the Department certified observer at the point of initial offloading with a unique serial number that will tie each fish to a particular offload. These numbers are recorded by the observer in the Validation Record completed for each landing.

The objectives of the program are twofold: to act as an enforcement tool to decrease the amount of illegally caught halibut entering the market, and to assist in marketing Canadian halibut as a distinct and high quality product.

### 7.5. Transport of validated fish

If the fish are to be transported to another location after landing, the vessel master should obtain a transit slip from the groundfish dockside observer, who will issue one transit slip for each vehicle or vessel transporting groundfish.

Vessels with validated fish onboard shall not engage in any commercial fishing until all validated fish have been removed from the vessel.

#### 8. MORTALITY RATES

Vessels will be assessed mortality for legal/marketable sized fish released at-sea, for those species and areas for which a quota has been established. Mortality rates are set out below.

Gear		Lingcod	Sablefish	Dogfish	Rockfish	Halibut	Skates
Hook & Line	Jig	4%	15%	6%	100%	5%	10%
Hook & Line	Longline	4%	15%	6%	100%	16%	10%
Hook & Line	Troll	2%	15%	6%	100%	5%	10%
Trap		4%	9%	6%	100%	10%	10%

Appendix 2: Groundfish Hook and Line/Trap Monitoring Requirements, Mortality Rates, and Size Limits Page 21 of 29

#### 9. AVERAGE WEIGHTS

The mortality can be determined by calculating the mortality rate (as laid out above) by the predetermined average weights in pounds listed below. (For example a longline caught legal sized released halibut would be  $0.16 \times 21$  lb. = 3.4 lb.)

Canary Rockfish	6	Quillback Rockfish	3	Shortspine Thornyhead	3
China Rockfish	3	Redbanded Rockfish	4	Silvergray Rockfish	5
Copper Rockfish	3	Rougheye Rockfish	4	Spiny Dogfish	9
Lingcod	12	Sablefish	8	Tiger Rockfish	3
Pacific Halibut	21	Shortraker Rockfish	9	Yelloweye Rockfish	7
Big Skate	18	Longnose Skate	14		

Dogfish, Sablefish and ZN vessels that encounter halibut or lingcod as non-directed catch after their season closes will be responsible for the mortality of these species.

#### 10. SIZE LIMITS

#### 10.1. Halibut

No person shall catch and retain a halibut that head on is less than 32 inches (81.3 cm), measured in a straight line, passing over the pectoral fin, from the tip of the lower jaw with the mouth closed to the extreme end of the middle of the tail or head off less than 24 inches (61.0 cm), measured in a straight line from the base of the pectoral fin at its most anterior point to the extreme end of the middle of the tail.

#### 10.2. Lingcod

No person shall catch and retain a lingcod that head on is less than 65 cm in length, measured from the tip of the nose to the tip of the tail or head off is less than 50 cm in length, measured along the shortest length of the body to the tip of the tail.

#### 10.3. Sablefish

No person shall catch and retain a sablefish that is less than 55 cm in length, measured from the tip of the nose to the fork of the tail or where the head has been removed, 39 cm in length measured from the origin of the first dorsal fin to the fork of the tail.

#### 10.4. Dogfish-Unmarketable

Dogfish that is less than 66 cm in length, may be released at-sea, and will not be deducted from IVQ holdings.

### 11. **RESTRICTIONS**

It is unlawful to have Pacific halibut on board taken by recreational fishing if there are any other fish on board the vessel destined for commercial use.

# 12. FISHING LOG AUDIT

At the time of landing the video and sensor data from the EM system will be removed from the EM system by the EM system service provider. Following every trip landing there will be an audit of the accuracy of the completed fishing log completed by a service provider approved by the Department. The audit uses the video data to confirm catch by species group, DMP piece counts to confirm retained catch, and the GPS and other sensor data to confirm location of fishing. Approved service providers for the audit will run a series of tests so that the following comparisons will be made:

- a) Fishing log total retained piece counts compared to DMP validation to verify the accuracy of logbook with respect to landed and validated catch.
- b) Fishing log piece counts compared to EM Video to compare the observed catches and releases against the fishing log record. Ten percent (10%) of all sets per trip (minimum 1 set) will be randomly selected for video review.
- c) Fishing log set start location, time, date and total number of fishing events compared to EM sensor data to verify the accuracy of the logbook in relation to time, date and area of catch and number of fishing events.
- d) All test results produced from the audit are combined in a weighted average to produce a trip score to provide a single value ranging from 0 ('poor') through 10 ('good') to describe general audit results.

e) Trip scores will be considered cumulatively in determining a vessel's annual score. Annual scores, ranging in value from 0 ('poor') through 10 ('good'), are determined by averaging a Appendix 2: Groundfish Hook and Line/Trap Monitoring Requirements, Mortality Rates, and Size Limits Page 23 of 29

vessel's trip scores accrued over the past calendar year (i.e. irrespective of season) to provide a sense of a vessel's audit history.

After the audit is complete, the logbook and the DMP together form the official trip record.

Audits that are not within acceptable range may result in the following:

- a) Letters identifying unsuccessful tests, requests for additional information to explain discrepancies, and a delay in receiving catch details;
- b) Additional time required to resolve and correct fishing trip data at additional cost to the vessel;
- c) Complete (100%) review of all EM imagery data at additional cost to the vessel; and
- d) Catch detail being based on EM data rather than logbook data.
- e) Requirement to take an at-sea observer.

#### 13. QUOTA STATUS REPORT

Following the completion of each offload and subsequent audit, the designated EM data analysis service provider will reconcile all catch information; both landed and discarded, versus current quota holdings and produce a quota status report (QSR). The QSR will be forwarded to the identified contact for the vessel. Vessel masters should be advised that it can take up to 5-7 days for completion of a QSR.

There may be a one trip allowance for vessels to clear excess overages for non-directed catch. Vessels that remain in an overage position for any species area group will be restricted from further fishing activity for that fishery for the remainder of the fishing year, or until such time that sufficient quota holdings are reallocated to the licence to cover any overages.

#### 14. FISHER IDENTIFICATION NUMBERS

DFO has introduced unique Fisher Identification Numbers (FIN) that will be assigned to all Pacific commercial harvesters. Once a FIN has been assigned to a fisher, that individual will reference the FIN Appendix 2: Groundfish Hook and Line/Trap Monitoring Requirements, Mortality Rates, and Size Limits Page 24 of 29

when identifying him or herself in subsequent business dealings with both the department and service contractors, completing the FIN field on logbooks, noting the FIN when hailing and landing catch, etc. A FIN will be automatically generated for fishers when their new year's FRC licence is issued. Once the FIN is issued to a fish harvester it will not change from year to year.

#### 15. FISH SLIPS

Vessel Masters must obtain copies of all fish slips from fish buyers and keep available copies when required by the Department. Vessel masters are required to ensure fish slip records are mailed directly to the Department no later than seven days after landing. Fish slips must be mailed to:

Fisheries and Oceans Canada Regional Data Unit Suite 200 - 401 Burrard Street Vancouver, B.C. V6C 3S4

Any fishers selling fish to the public are reminded that they must obtain a Fish Vending Licence, available from any provincial government agent, and as licensed vendors they will be required to record all public fish sales on fish slips.

21-Feb-2017

Version 1.0

# 16. INTEGRATED GROUNDFISH FISHING LOGBOOK

16.1 Example logbook page for trap gear

30

#### YEAR: 2 0 1 2

#### INTEGRATED GROUNDFISH FISHING LOGBOOK

Vessel: GROUND FISHER FTCN: DATE: Т Т 299999 VRN: HOOK/TRAP ESCAPE RING Captain: JOE SMITH ength of Skate # of Crew:4 Trip #: 2 FIN: 123456 8 Type per skate per trap (in feet) GEAR Diameter Tab #1: K99 Tab #2: Spacing (inches) onfig. Gear Cype feet) Hail Out #(s): 32700 332/ Size Hail In #(s): 32700339/ 150 Κ 48 2 378 SSI  $\mathbf{A}$ TRAP в SABLEFISH Target Species: С HAKE Spp. Wt. 10 Bait Spp. Bait Spp. D SQUID Spp. Wt. ス Haul # 2 Set/Haul Haul # Set/Haul Set # Set # 1 ł # Set 55 # Lost Gear/Skate Details ID # Set 0 Gear/Skate Details ID A 60 # Lost 0 A Catch Area (GMU) 5D Catch Area (GMU) 5 D (mm/dd) 11/23 Set Start Date/Time (mm/dd) 11/23 (hh:mm) 1315 Set Start Date/Time (hh:mm) || 00 (hh:mm) 22-00 (mm/dd) 11/24 Haul Start Date/Time (mm/dd) 11/24 (hh:mm) 1845 Haul Start Date/Time Haul End Date/Time (mm/dd) (hh:mm) Haul End Date/Time (mm/dd) (hh:mm) 413.7 Set Start Lat 5 Set Start Lat 415.61 047.8413.6 .12 3 2 Set Start Long 1 3 0 1 1 Set Start Long 5.0 4 5 1 3 25 Set End Lat 5 1 Set End Lat 10357 0480 Set End Long 1 Set End Long 139 248 Min 245 Start Start 142 Min Depth in fathoms Depth in fathoms End Max 260 End Max 170 262 16 Released Retained Released Retained Species Name Species Name Weight Pieces Liced Pieces Bait Weight Pieces Lices Weight Pieces Bait Weight Halibut - Legal 30 Halibut - Legal Halibut - Sub-L Halibut - Sub-L Sablefish - Legal 000 236 Sablefish - Legal 1150 268 Sablefish - Sub-L 65 5 1<u>/ / A</u> Sablefish - Sub-L 300 30 Lingcod - Legal Lingcod - Legal X / / Lingcod - Sub-L Lingcod - Sub-L Dogfish - Mark. Dogfish - Mark. Dogfish - UnMark Dogfish - UnMark. Bait Pieces Liced Species Name Pieces Bait Pieces Liced Species Name Pieces Yelloweye Yelloweye Quillback Quillback 37 Rougheye 5 Rougheye SS Thornyhead SS Thornyhead 0 Redbanded 3 Redbanded **Big Skate Big Skate** Longnose Skate Longnose Skate 29 8 Turbot Turbot Pacific Cod Pacific Cod Tagged Fish/Tag #(s): ADO 450265 Sablefish A0040477 Sablefish Collected by: **IPHC USE:** Comments:

White copy - Observer Yellow copy - IPHC Pink copy - Captain

Page of

Appendix 2: Groundfish Hook and Line/Trap Monitoring Requirements, Mortality Rates, and Size Limits Page 27 of 29

21-Feb-2017

Version 1.0

16.2 Example logbook page for long-line gear

30

#### Vessel: GROUNDFISH 41 FTCN: DATE: VRN: 12356 ESCAPE RING HOOK/TRAP Captain: ROB SMITH. Length of Skate (in feet) FIN: 54321 # of Crew: 4 Trip #: 13 a Type per skate per trap Tab #1: Tab #2: KDS GEAR Diameter L001 Spacing (feet) inches) Config Gear Hail Out #(s): 3290 0970 Type Size 32700229 Hail In #(s): 32901046/ 32700252 BC 14 SNAP A 1850 10 200 В Target Species: HALIBUT / SABLEFISH С Bait Spp. SQ Spp. Wt. 8 Bait Spp. Spp. Wt. В D HD Set/Haul Set/Haul Haul # 4 Set # Set # Haul # 2 2 # Set 4 Gear/Skate Details ID # Set 3 # Lost Gear/Skate Details ID A # Lost A SA Catch Area (GMU) 50 Catch Area (GMU) (hh:mm) 15:21 Set Start Date/Time (mm/dd) 04/22 (hh:mm) 06:13 Set Start Date/Time (mm/dd) 64/24 (mm/dd) 04/25 Haul Start Date/Time (mm/dd) 04 /22 Haul Start Date/Time (hh:mm) 13:56 (hh:mm) 18-22 Haul End Date/Time (mm/dd) Haul End Date/Time (hh:mm) (hh:mm) (mm/dd) Set Start Lat 5 226.28 Set Start Lat 6 110.10 051.35 Set Start Long 1 3 Set Start Long 1 2930.50 5232.19 5 10 8.00 Set End Lat Set End Lat Set End Long 13050.00 Set End Long 12940.10 44 Start Min 33 Start 100 Min 80 Depth in fathoms Depth in fathoms End Max 64 End Max 120 60 120 Retained Released Retained Released Species Name Species Name Weight Pieces Bait Weight Pieces Liced Weight Pieces Bait Weight Pieces Liced Halibut - Legal 28 4 Halibut - Legal 4 600 Halibut - Sub-L Halibut - Sub-L 5 Sablefish - Legal 1000 125 Sablefish - Legal Sablefish - Sub-L Sablefish - Sub-L INIIA 200 30 10 Lingcod - Legal 10D Lingcod - Legal Lingcod - Sub-L Lingcod - Sub-L Dogfish - Mark. Dogfish - Mark. 13 Dogfish - UnMark. Dogfish - UnMark. Liced Pieces Pieces Species Name Pieces Bait Pieces Liced Species Name Bait Yelloweye Yelloweye Quillback Quillback 3 13 Rougheye Rougheye SS Thornyhead SS Thornyhead Redbanded Redbanded 10 3 **Big Skate** 10 **Big Skate** Longnose Skate Longnose Skate Turbot 10 Turbot Pacific Cod **Pacific Cod** 15 2 2 4 Shortraker 26 Canany Sablefish ADD 731637 AOO 744 833 Tagged Fish/Tag #(s): Collected by: IPHC USE:

INTEGRATED GROUNDFISH FISHING LOGBOOK

Comments: STRONG N.W. WIND.

YEAR: 2 0 1 2

# Appendix 3: Schedule II – Other Groundfish Species Commercial Harvest Plan

# **TABLE OF CONTENTS**

1.	MANA	GEMENT UPDATES & CHANGES FOR 2017/2018	3
	1.1.	In-Season Changes/Updates	3
	1.2.	Halibut landing requirements	
	1.3.	Canary Rockfish TAC	
	1.4.	Implementation of Hecate Strait and Queen Charlotte Sound Glass Sponge Reef	
	MPAs		
	1.5.	Outside Yelloweye Rockfish rebuilding	
	1.6.	National Online Licensing System (NOLS) Client Support - Licensing Services	
2.	SPECIE	ES	4
3.	GEAR.		4
4.	OPEN 7	ГІМЕS	4
5.	LICEN	SING	5
	5.1.	Licence Category	5
	5.2.	Licence Renewal Fees	5
	5.3.	Licence Issuance	5
	5.4.	Licence Amendments	5
	5.5.	Licence Documents	6
	5.6.	Vessel Replacement	6
6.	BAIT		6
7.	LINGC	OD INDIVIDUAL TRANSFERABLE QUOTAS (ITQ)	6
	7.1.	Species Area Groups	6
	7.2.	Annual ITQ Caps	7
	7.3.	Trip Limits	
	7.4.	Fishing Restrictions for ITQ Excess Overage	8
	7.5.	Rules for Carryover of ITQ Overage and Underage	9
	7.6.	Research Allocation	
	7.7.	Retention of Lingcod by Salmon Troll	10
8.	DOGFI	SH INDIVIDUAL TRANSFERABLE QUOTAS (ITQ)	10
	8.1.	Species Area Groups	
	8.2.	Dogfish Development Quota (DDQ)	10
	8.3.	Annual ITQ Caps	10
	8.4.	Trip Limits	
	8.5.	Fishing Restrictions for ITQ Excess Overage	13
	8.6.	Rules for Carryover of ITQ Overage and Underage	
9.	REALL	OCATION PROCEDURES	
	9.1.	Reallocation of Directed and Non-Directed Species ITQ	
	9.2.	Temporary Conversion of Quillback ITQ into Copper, China and Tiger ITQ	
10.	DUAL	FISHING	15
11.	CLOSU	JRES	
	11.1.	Strait of Georgia/Howe Sound Sponge Reef Closed Areas	
	11.2.	Rockfish Conservation Areas	
	11.3.	Hecate Strait and Queen Charlotte Sound Glass Sponge Reefs Marine Protected	
	Areas		21

11.4.	Gwaii Haanas National Marine Conservation Area	29
11.5.	Permanent Closures	31
11.6.	Year-Round Closures	31
11.7.	Seasonal Closures	33

# 1. MANAGEMENT UPDATES & CHANGES FOR 2017/2018

# 1.1. In-Season Changes/Updates

In-season updates are available on the Fishery Notice website at: <u>http://www-ops2.pac.dfo-mpo.gc.ca/xnet/content/fns/index.cfm?pg=search\_options&lang=</u> <u>en&id=commercial</u>. In-season Sector Catch and Sector Cap summaries are updated daily and can be found at: <u>http://www.pac.dfo-mpo.gc.ca/fm-gp/commercial/ground-fond/index-eng.htm</u>

# **1.2.** Halibut landing requirements

Based on discussions with the International Pacific Halibut Commission to ensure an accurate accounting of total landed mortality, new landing requirements have been implemented for Pacific Halibut. Where commercially caught Pacific Halibut is landed fresh, all Pacific Halibut catch shall be landed head-on. Where commercially caught Pacific Halibut is landed frozen, Pacific Halibut catch shall be landed head-on or head-off. All catch may continue to be landed dressed.

# **1.3.** Canary Rockfish TAC

Based on updated information, application of DFO's *Fishery Decision-Making Framework Incorporating the Precautionary Approach*, and consultation with interested parties, the total allowable catch (TAC) has increased for Canary rockfish.

# 1.4. Implementation of Hecate Strait and Queen Charlotte Sound Glass Sponge Reef MPAs

The Hecate Strait and Queen Charlotte Sound Glass Sponge Reefs Marine Protected Areas have been established to conserve the biological diversity, structural habitat, and ecosystem function of three glass sponge reefs located between Haida Gwaii and the mainland of British Columbia in Hecate Strait and Queen Charlotte Sound. Fisheries closures in these MPA's will take effect on February 21, 2017. The Core Protection Zones will be closed to all fishing activity. The Adaptive Management Zone and Vertical Adaptive Management Zone will be closed to all bottom contact gear and midwater trawl. The Vertical Adaptive Management Zone allows for specified gear types only (midwater hook and line, seine and gillnet).

# 1.5. Outside Yelloweye Rockfish rebuilding

Based on updated science information, application of DFO's *Fishery Decision-Making Framework Incorporating the Precautionary Approach*, and consultation with interested parties, the Department is pursuing catch reductions for the outside population of Yelloweye Rockfish in Groundfish Management Areas 3 and 5.

The Department will review the efficacy of catch reduction measures at the end of each fishing season and consider any additional measures necessary to support stock rebuilding. Please refer to conditions of licence and this harvest plan for further information.

# 1.6. National Online Licensing System (NOLS) Client Support - Licensing Services

All Fish harvesters/Licence Holders/vessel owners are now required to use the National Online Licensing System (NOLS) to view, pay for and print their commercial fishing licences, licence conditions and/or receipts.

Training materials, including step-by-step guides and a detailed user training manual, are available online (http://www.dfo-mpo.gc.ca/FM-GP/SDC-CPS/licence-permis-eng.htm) to guide users of the system in completing their licensing transactions. The Department also provides client support and assistance on how to use the system via e-mail at fishing-peche@dfo-mpo.gc.ca or by calling toll-free at 1-877-535-7307 (7:00 AM to 8:00 PM Eastern, Monday to Friday).

For more information on how to register and use the system, visit the Department's website at the website address above, or contact our client support.

# 2. SPECIES

Lingcod (Ophiodon elongates) Spiny Dogfish (Squalus suckleyi) Rockfish (Sebastes sp.) and Longspine/Shortspine Thornyheads (Sebastolobus sp.) Halibut (Hippoglossus stenolepis) Sablefish (Anoplopoma fimbria) Skate (Rajidae) Sole and Flounder (Pleuronectiformes other than Hippoglossus stenolepis) Pacific cod (Gadus macrocephalus)

# 3. GEAR

Fishing for Schedule II – Other Species is permitted by hook and line gear, specifically longline, jig, and troll. When conducting a directed Lingcod trip only troll and jig gear is permitted; directed fishing for Lingcod with longline gear is not permitted.

# 4. **OPEN TIMES**

With the exception of those seasonal and permanent closures noted in this plan, or closures announced in-season, the Schedule II species fishery will be open from February 21, 2017 to February 20, 2018. On April 1, 2017, retention of lingcod will be permitted in management areas 3C, 3D, 5A, 5B, 5C, 5D and 5E. Retention of lingcod by hook and line gear in

management area 4B will be permitted on May 1, 2017 and only in sub-Areas 12-1 to 12-13 and 12-15 to 12-48. From November 15, 2017 until March 31, 2018 a spawning closure for the retention of lingcod by hook and line gear will be in effect for all areas.

#### 5. LICENSING

#### 5.1. Licence Category

A Schedule II species (category C), communal commercial (category FC) or any vessel based licence is required to commercially harvest Schedule II - Other Species.

"Schedule II" refers to Schedule II, Part II of the *Pacific Fishery Regulations, 1993*. Category C, Schedule II - Other Species licence eligibilities are limited entry and vessel based. Category FC licence eligibilities are limited entry and party based.

Vessels fishing under the authority of a Schedule II-Other Species licence may also be designated to fish under the authority of a category Z licence.

#### 5.2. Licence Renewal Fees

The commercial Schedule II Species (Category C) licence renewal fee is \$30.00.

There is no annual licence fee for communal commercial licences.

#### 5.3. Licence Issuance

Renewal of a Category C licence and payment of the fees must be done on an annual basis to retain the privilege to be issued the licence in the future, regardless of whether or not fishing is carried out. Those category C licenses not renewed by February 20, 2018 will cease and licence issuance requests will be unable to be considered in future.

Prior to annual licence issuance of a communal commercial licence, licence eligibility holders are required to annually designate the fishing vessel to hold the licence. This must be done by navigating to the 'Submit a Request' menu selection within the National Online Licensing System (NOLS). Full instructions are available at: <u>http://www.dfo-mpo.gc.ca/fm-gp/sdc-cps/products-produits/request-demande-eng.htm</u>).

Prior to annual licence issuance, vessel owners/licence eligibility holders are required to: a) Meet any Ministerial conditions placed on the licence eligibility.

b) Ensure any conditions of the previous year's licence such as completion and submission of fishing logbooks is met and accepted by the Groundfish Management Unit (GMU).

#### **5.4.** Licence Amendments

Prior to commencing to harvest under the authority of a Schedule II – Other Species licence the vesselowner/licence eligibility holder or an authorized representative must request and receive a 2017/2018 licence amendment from the Groundfish Management Unit. Licence Amendment Request Forms are available from the Pacific Fishery

Licencing Units, or online at: http://www.pac.dfo-mpo.gc.ca/fm-gp/commercial/ground-fond/contact-en.html

#### 5.5. Licence Documents

Schedule II Species licence documents are valid from the date of issue to February 20, 2018.

Replacements for lost or destroyed licence documents may be obtained by reprinting your licence documents through the National Online Licensing System.

#### 5.6. Vessel Replacement

The owner(s) of a category C licensed vessel may make an application to replace the commercial fishing vessel. Both the replacement vessel and the vessel being replaced must have a survey on file with the Pacific Fishery Licence Unit (PFLU) or submitted with the vessel replacement application. Vessels must be surveyed according to the Department guidelines.

The replacement vessel may not exceed the overall length of the vessel being replaced.

A vessel may hold only one Schedule II species licence eligibility.

A Schedule II licence may not be combined with other vessel based licence eligibilities except where the Integrated Fishery Management Plan (IFMP) for that species allows. Where a replacing vessel is eligible for a Schedule II species licence, it must be surrendered to the department or placed on another vessel prior to the placement of vessel based licence eligibility on the vessel.

#### 6. BAIT

Commercial fishers wishing to use licensed catch as bait may do so, with the exception of rockfish. All such catch must be accurately recorded in the Integrated Groundfish Fishing Log. Rockfish may not be used as bait, and must be retained and landed.

While hailed out on a directed lingcod or dogfish trip octopus caught incidentally may be retained and used for bait, but cannot be landed and sold.

If a quota species is used as bait, the vessel will be assessed an average weight for that species as defined in Appendix 2 of the IFMP.

#### 7. LINGCOD INDIVIDUAL TRANSFERABLE QUOTAS (ITQ)

#### 7.1. Species Area Groups

Lingcod will be managed by the following management areas: 3C, 3D, 5A/B, 5C/D/E and 4B. ITQ may not be re-allocated from one area to another.

### 7.2. Annual ITQ Caps

7.2.1. TAC Holdings Permanent Quota Cap

All Schedule II licences will have annual ITQ caps for permanent quota. The total amount of permanent quota holdings may not exceed the quota caps listed below.

Species	Areas	TAC Holdings
		Cap (pounds)
Lingcod	3C	16,534
Lingcod	3D	39,682
Lingcod	5A, 5B	22,008
Lingcod	5C, 5D, 5E	45,841
Lingcod	Coastwide	74,440

7.2.2. Licence Species Temporary and Permanent Quota Caps (Directed Species)

All Schedule II licences will have annual ITQ caps for some of their directed and non-directed catch. A licence may only hold up to a maximum of 10% of the area TAC for Lingcod, and up to a maximum of 5% of the overall TAC for Lingcod. Temporary and permanent reallocations will be permitted up to the species caps listed below.

Species	Areas	Licence Species
		Cap (pounds)
Lingcod	3C	33,069
Lingcod	3D	79,366
Lingcod	5A, 5B	44,017
Lingcod	5C, 5D, 5E	91,683
Lingcod	Coastwide	124,560

7.2.3. Quota Holdings Caps (Non-Directed Species)

Species	Areas	Quota Holdings Cap (% of Lingcod ITQ)
Canary rockfish	Coastwide	2.00
Spiny Dogfish	Coastwide	1.00
Halibut	Coastwide	15.00
Silvergray rockfish	Coastwide	2.00
Quillback rockfish	Coastwide	2.00
Copper, China and Tiger rockfish	Coastwide	2.00
Yelloweye rockfish	Coastwide	3.00
Redbanded rockfish	Coastwide	2.00

#### 7.2.4. Sector Holdings Caps

A licence may hold up to 25% Lingcod quota from the Trawl sector, as a percentage of the licence's total coastwide Lingcod holdings.

#### 7.3. Trip Limits

While hailed out on a directed Lingcod (Schedule II) fishing trip the following trip limits apply for species listed in the table below:

Species	Trip Limit (pounds)		
Pacific Cod	500		
Other Rockfish (as set out in	500 (under 10,000	) lbs of Lingcod landed)	
Appendix 1 in the conditions	750 (greater than	10,000 lbs of Lingcod	
of licence)	landed)		
*Big Skate	0		
*Longnose Skate	0		
Sole and Flounder	No limit		
Bocaccio	Landings (round weight) per trip may not exceed:		
	100 pounds where 10,000 pounds or less of lingcod is landed100 pounds plus 1% of the amount of lingcod landed in excess of 10,000 pounds, to a maximum of 600 pounds of Bocaccio		
*Retention of Big and Longno	se Skate is not perr	nitted while hailed out on a	
directed Lingcod trip			

#### 7.4. Fishing Restrictions for ITQ Excess Overage

Licences that exceed their total Lingcod ITQ holdings by area by more than 10% or 100 pounds (whichever is greater) will be restricted from fishing for the remainder of the fishing year, or until such time that sufficient ITQ is reallocated to the licence to cover excess overages.

Licences that exceed their total non-directed ITQ holdings by area by more than 30% or 100 pounds (whichever is greater) will be restricted from fishing for the remainder of the fishing year, or until such time that sufficient ITQ is reallocated to the licence to cover any excess overages.

Licences with catch that exceeds their annual ITQ species caps will be restricted from fishing for the remainder of the fishing season.

Licenses that do not reconcile excess overages by February 20, 2018, will carry excess overages into the new season (see section 7.5). If a licence remains in excess overage following initial allocations of ITQ, the licence will be restricted from fishing until temporary reallocations for the 2018/2019 season are processed in mid-March, 2018.

#### 7.5. Rules for Carryover of ITQ Overage and Underage

#### 7.5.1. Carryover of Directed and Non-Directed ITQ Underage

Licences will be permitted to carryover uncaught ITQ up to 30% of their total directed or non-directed species (except Sablefish and dogfish) ITQ by area at the end of the 2017/2018. This amount includes any reallocations made during the year. The amount of underage will be added to the licence's ITQ holdings in 2018/2019. Any amount above the 30% will be forgone.

For Sablefish, licences will be permitted to carryover uncaught ITQ up to 15% of their Sablefish ITQ by area at the end of the 2017/2018 fishing season. This amount includes any reallocations made during the year. Underage amounts will be added to the licence's ITQ holdings in 2018/2019. Any amount above the 15% will be forgone.

For dogfish, licences will be permitted to carryover uncaught ITQ up to 10% of their dogfish ITQ by area at the end of the 2017/2018 fishing season. This amount includes any reallocations made during the year. The amount of underage will be added to the licence's ITQ holdings in 2018/2019. Any amount above the 10% will be forgone.

7.5.2. Carryover of Lingcod and Non-Directed ITQ Overage

A licence's catch may be up to 10% over the total Lingcod ITQ (this amount includes any reallocations made during the year) or 100 pounds, whichever is greater. For the proper conservation and management of the resource, the amount of the overage will be deducted from the licence's ITQ in the 2018/2019fishing season and will count against the annual vessel cap for the following season.

A licence's catch may be up to 30% over the total non-directed species ITQ (this amount includes any reallocations made during the year) or 100 pounds, whichever is greater. For the proper conservation and management of the resource, the amount of the overage will be deducted from the licence's ITQ in the 2018/2019fishing season and will count against the annual vessel cap for the following season.

#### 7.6. Research Allocation

The Hook and Line Groundfish Association have agreed to set aside a portion of the lingcod commercial allocation in order to support the 2017 synoptic longline survey. The table below indicates the amount of lingcod allocated for the survey.

Lingcod	Groundfish Management Area	Allocation (pounds)	
	3C	0	
	3D	0	
	5AB	750	

5CDE	9,100
------	-------

#### 7.7. Retention of Lingcod by Salmon Troll

All vessels wishing to retain any amount of Lingcod must have their fish validated through the established dockside monitoring program. In addition to this, any vessel wishing to land Lingcod must hold or acquire sufficient quota to do so.

Requirements include the following (less than 500 lbs of Lingcod per landing):

- Vessel must have sufficient ITQ
- Transportation requirement All Lingcod must be transported by the licensed vessel either directly to land or to a fish pen
- Hail in and Hail out requirements through the designated service provider
- Specific locations and times at which landing of fish is permitted
- Landing requirements The landing of any fish of any species is not permitted unless a designated observer is present to authorize the commencement of weight verification.

Vessels wishing to retain and land **more than 500 lbs** of Lingcod per landing must, in addition to all of the above, meet the electronic monitoring requirements (see Appendix 2).

### 8. DOGFISH INDIVIDUAL TRANSFERABLE QUOTAS (ITQ)

#### 8.1. Species Area Groups

Dogfish will be managed by the following management areas: 3C/D, 5A/B/C/D/E and 4B. ITQ may not be re-allocated from one area to the other.

#### 8.2. Dogfish Development Quota (DDQ)

The remaining 10% of the dogfish TAC will be made available to fish harvesters through a Dogfish Development Quota (DDQ). The purpose of the DDQ is to ensure the continued viability and ongoing development of the dogfish industry.

The application process requires interested dogfish processors to submit a joint application between their company and the licensed vessel(s) interested in fishing the dogfish quota. Application packages and further information on the DDQ process are available online at: <u>http://www.pac.dfo-mpo.gc.ca/fm-gp/commercial/ground-fond/dogfish-aiguillat/index-eng.htm</u>.

#### 8.3. Annual ITQ Caps

8.3.1. TAC Holdings Permanent Quota Caps

All Schedule II licences will have annual TAC holding caps for permanent quota. The total amount of permanent quota a licence may hold will not exceed the holding caps listed below.

Species	Areas	TAC Holdings Cap (pounds)
Dogfish	3C,3D,5A,5B,5C,5D,5E	600,670
Dogfish	4B	100,111
Big Skate	Coastwide	7,000
Longnose Skate	Coastwide	6,500

#### 8.3.2. Licence Species Temporary and Permanent Quota Caps (Directed Species)

All Schedule II licences will have annual ITQ caps for some of their directed and non-directed species. Temporary and permanent reallocations combined up to the species caps listed below will be a permitted.

Species	Areas	Licence Species Cap (pounds)
Dogfish	Coastwide	1,500,000*
Big Skate	Coastwide	30,000
Longnose Skate	Coastwide	20,000

\*Vessels whose initial quota allocation exceeds this amount will be allowed to hold ITQ up to the initial allocation.

#### 8.3.3. Quota Holdings Caps (Non-Directed Species)

Species	Areas	Quota Holdings Cap (% of Dogfish
		ITQ)
Canary rockfish	Coastwide	0.50
Halibut <sup>1</sup>	Coastwide	5.80
Lingcod	Coastwide	3.00
Rougheye rockfish	Coastwide	0.50
Sablefish <sup>2</sup>	Coastwide	1.00
Silvergray rockfish	Coastwide	0.50
Shortraker	Coastwide	0.08
rockfish		
Shortspine	Coastwide	1.00
Thornyhead		
Quillback rockfish	3C, 3D,	0.50 (of dogfish coastwide ITQ)
	5A, 5B,	
	5C, 5D, 5E	
Quillback rockfish	4B	0.25 (of dogfish 4B ITQ)
China, Copper and	3C, 3D,	0.50 (of dogfish coastwide ITQ)
Tiger rockfish	5A, 5B,	
	5C, 5D, 5E	
China, Copper and	4B	0.25 (of dogfish 4B ITQ)
Tiger rockfish		
Yelloweye	3C, 3D,	0.33 (of dogfish coastwide ITQ)
rockfish <sup>3</sup>	5A, 5B,	

Species	Areas	Quota Holdings Cap (% of Dogfish
		ITQ)
	5C, 5D, 5E	
Yelloweye	4B	1.00 (of dogfish 4B ITQ)
rockfish		
Redbanded	Coastwide	2.00
rockfish		

<sup>1</sup>Halibut is also capped by a Quota Landings cap. A licence will be limited by the most restrictive cap.

<sup>2</sup>Sablefish is also capped by a Quota Landings cap. A licence will be limited by the most restrictive cap.

<sup>3</sup>Yelloweye is also capped by a Quota Landings cap. A licence will be limited by the most restrictive catch.

8.3.4. Quota Landings Caps (Non-Directed)

Species	Areas	Quota Landings Cap (pounds)			
Halibut°	Coastwide	10,000 if	20,000 if	30,000 if	40,000 if
		< 100,000	< 200,000	< 300,000	< 400,000
		lbs of	lbs of	lbs of	lbs of
		dogfish	dogfish	dogfish	dogfish
		landed	landed	landed	landed <sup><math>\psi</math></sup>
Sablefish	Coastwide	4,000 if <	8,000 if <	12,000 if	16,000 if
		100,000	200,000	< 300,000	< 400,000
		lbs of	lbs of	lbs of	lbs of
		dogfish	dogfish	dogfish	dogfish
		landed	landed	landed	landed
Yelloweye*	3C, 3D,	1,320 if <	2,000 if <	2,640 if <	3,300 if <
	5A, 5B,	250,000	600,000	800,000	1,000,000
	5C, 5D,	lbs of	lbs of	lbs of	lbs of
	5E	dogfish	dogfish	dogfish	dogfish
)// x 1 1 1 1		landed	landed	landed	landed <sup>†</sup>

<sup>v</sup>Halibut allocations can continue to occur in blocks up to 10,000 lbs for every 200,000 lbs of dogfish landed.

<sup>o</sup>Halibut is also capped by a Quota Holdings cap. A licence will be limited by the most restrictive cap

 $^{\infty}$ Sablefish is also capped by a Quota Holdings cap. A licence will be limited by the most restrictive cap

<sup>†</sup>Yelloweye allocations can continue to occur in blocks up to 1,000 lbs for every 200,000 lbs of dogfish landed, up to a total of 1,500,000 lbs of dogfish landed.

\*Yelloweye is also capped by a Quota Holdings cap of 0.5%. A licence will be limited by the most restrictive cap.

#### 8.4. Trip Limits

For non-directed species of groundfish caught while fishing dogfish the following trip limits will apply:

Species	Trip Limit (pounds	)		
Pacific Cod	500			
Lingcod (4B)	400	400		
Other Rockfish (as	Greater of 500 lbs or	2% of dogfish landed per trip		
set out in Appendix				
1 of the conditions				
of licence)				
Sole and Flounder	No limit			
Bocaccio	Landings (round weight) per trip may not exceed:			
	100 pounds where	100 pounds plus 1% of the amount of		
	10,000 pounds or less	dogfish landed in excess of 10,000 pounds,		
	of dogfish is landed	to a maximum of 600 pounds of Bocaccio		
Skate (4B)	6,000			

#### 8.5. Fishing Restrictions for ITQ Excess Overage

Licences that exceed their total dogfish ITQ holdings by area by more than 10% or 5,000 pounds (whichever is greater) will be restricted from further fishing activity for the remainder of the fishing year, or until such time that sufficient ITQ is reallocated to the licence to cover any overages.

Licences that exceed their total non-directed ITQ holdings by area by more than 30% or 100 pounds (whichever is greater) will be restricted from further fishing activity for the remainder of the fishing year, or until such time that sufficient ITQ is reallocated to the licence to cover any overages.

Licences with catch that exceeds their annual ITQ species caps will be restricted from fishing for the remainder of the fishing season.

Licenses that do not reconcile excess overages by February 20, 2018, will carry excess overages into the new season (see section 8.6). If a licence remains in excess overage following initial allocations of ITQ, the licence will be restricted from fishing until temporary reallocations for the 2018/2019 season are processed in mid-March, 2018.

#### 8.6. Rules for Carryover of ITQ Overage and Underage

8.6.1. Carryover of Directed and Non-Directed Species ITQ Underage

Licences will be permitted to carryover uncaught ITQ up to 10% of their total dogfish and Halibut species ITQ by area at the end of the 2017/2018 fishing season. This amount includes any reallocations made during the year. This underage will be added to the licence's ITQ holdings in 2018/2019. Any amount above the 10% will be forgone.

Licences will be permitted to carryover uncaught ITQ up to 30% of their total rockfish and Lingcod species ITQ by area at the end of the 2017/2018 fishing season. This amount includes any reallocations made during the year. This

underage will be added to the licence's ITQ holdings in 2018/2019. Any amount above the 30% will be forgone.

Licences will be permitted to carryover uncaught ITQ up to 15% of their total Sablefish species ITQ by area at the end of the 2017/2018 fishing season. This amount includes any reallocations made during the year. This underage poundage will be added to the licence's ITQ holdings in 2018/2019. Any amount above the 15% will be forgone.

8.6.2. Carryover of Directed and Non-Directed Species ITQ Overage

A licence's catch may be up to 10% over the total dogfish species ITQ (this amount includes any reallocations made during the year) or 5,000 pounds, whichever is greater. For the proper conservation and management of the resource, the amount of the overage will be deducted from the licence's ITQ (by area) in the 2018/2019fishing season and the overage will count against the annual ITQ caps for the following season.

A licence's catch may be up to 30% over the total non-directed species ITQ (this amount includes any reallocations made during the year) or 100 pounds, whichever is greater. For the proper conservation and management of the resource, the amount of the overage will be deducted from the licence's ITQ (by area) in the 2018/2019fishing season and the overage will count against the annual ITQ caps for the following season.

#### 9. **REALLOCATION PROCEDURES**

#### 9.1. Reallocation of Directed and Non-Directed Species ITQ

The following guidelines for the reallocation of directed and non-directed species ITQ will be in effect for the 2017/2018 lingcod and dogfish fisheries.

- 9.1.1. Subject to annual ITQ caps and sector caps, upon application, licence eligibility holders will be permitted to make unlimited temporary reallocations of directed and non-directed species ITQs. A "Temporary Reallocation Request for Integrated Groundfish Fisheries" must be faxed to the GMU and, if approved, a licence amendment will be issued to reflect new ITQ amounts. The most current licence amendment must be onboard when fishing.
- 9.1.2. The 2017/2018 licence must be issued prior to any ITQ being reallocated.
- 9.1.3. Request for temporary reallocation for the 2017/2018 season must be received by 16:00 hours Pacific Time on February 20, 2018 in order to be processed.
- 9.1.4. Requests for permanent reallocation of ITQ must be received by 16:00 hours local time on February 2, 2018 in order to be processed
- 9.1.5. Permanent reallocations of ITQ will be expressed as a percentage of the TAC, and will be added to the receiving licence eligibility's percentage of the TAC.

- 9.1.6. For permanent ITQ reallocations, all vessel owners/licence eligibility holders of record must complete and sign a "Permanent Reallocation Request for Integrated Groundfish Fisheries." For temporary reallocations of ITQ only one owner or the licence eligibility holder is required to sign the "Temporary Reallocation Request for Integrated Groundfish Fisheries" form.
- 9.1.7. ITQ that has already been caught or deemed "fished" cannot be reallocated.
- 9.1.8. The minimum quantity of ITQ that may be reallocated is one pound.
- 9.1.9. Temporary reallocations are only valid for the current fishing season.
- 9.1.10. Reallocations for the 2017/2018 season will not be processed until 08:00 hours local time March 15, 2017.

#### 9.2. Temporary Conversion of Quillback ITQ into Copper, China and Tiger ITQ

#### **10. DUAL FISHING**

Dual fishing means fishing for commercial and First Nation Food, Social, and Ceremonial purposes on the same fishing trip. Dual fishing is authorized through licence conditions for commercial groundfish fisheries. Vessel masters considering dual fishing are responsible for reviewing their licence conditions to ensure they are aware of the dual fishing requirements.

Before hailing-out on a dual fishing trip, the vessel master must obtain a dual fishing designation certificate from a designating First Nation that has a communal licence authorizing the harvest of groundfish. The designation certificate must contain all of the information set out in the conditions of licence. If any of the information is missing the designation certificate will not be considered valid and the vessel master cannot dual fish. A designation certificate template is available on the DFO website: <u>http://www.pac.dfo-mpo.gc.ca/fm-gp/commercial/ground-fond/index-eng.html</u>

Aboriginal organizations may issue their own designation certificate as long as the required information is included.

When hailing-out, the vessel master must notify the hail service provider that they will be dual fishing, provide the name of the First Nation that issued the designation certificate, and provide the unique designation certificate identification number. The vessel master must carry the designation certificate on board the vessel at all times during the fishing trip.

All retained fish, including both commercial and FSC catch, must be recorded in the "retained" column of the Integrated Groundfish Fishing Logbook. Additionally, fish retained as FSC catch must be separated out and recorded by set and by species in the "comments" section of the Integrated Groundfish Fishing Logbook.

When hailing-in, the vessel master must provide an estimate, by species, of the weight of fish caught under the authority of the designation certificate. Unless the designating First Nation requests to have the FSC fish landed and validated at a different location, all fish from the trip must be landed at the same place and validated by a designated groundfish dockside observer. At

the time of offload, the vessel master must provide a valid designation certificate to the dockside observer. If one is not provided, all catch from the trip will be considered commercial catch until the completion of a review by the Groundfish Management Unit and discussion with the vessel master. Furthermore, if FSC fish are landed at a different location than the commercial catch, an FSC validation record containing the verified weight and the number of pieces by species must be completed by a fisheries representative of the designating First Nation organization. The vessel master must obtain a copy of the FSC validation record and provide it to the designated groundfish dockside monitor at the time of the commercial offload.

#### 11. **CLOSURES**

#### 11.1. Strait of Georgia/Howe Sound Sponge Reef Closed Areas

As of spring 2015 DFO implemented a number of closures to all bottom contact gear in the area of the identified glass sponges reefs found with the Strait of Georgia and Howe Sound. These closures were the result of extensive consultation with First Nations, commercial and recreational industries and other stakeholders were initiated in 2012. Coordinates of each closure and an illustration of the locations of the nine Strait of Georgia Glass reef complexes are below:

Includes that portion of Subarea 2	8-4 that lies inside the area	bounded by a line that:
begins at	49 34.102N	123 17.070W
then southerly to	49 33.730N	123 16.562W
then to	49 33.553N	123 16.462W
then to	49 33.438N	123 16.750W
then to	49 33.707N	123 17.201W
then to	49 33.993N	123 17.391W
thence back to the beginn	ning point.	

#### 1. Howe Sound - "Defence Islands Closure"

#### 2. Howe Sound – "Queen Charlotte Channels Closures" (4 closed areas)

Closure #1: Includes those portions of Subareas 28-2 and 28-3 that lies inside the area bounded by a line that:

5		
begins at	49 21.486N	123 17.254W
then southerly to	49 20.528N	123 17.690W
then to	49 20.401N	123 17.956W
then to	49 20.765N	123 18.794W
then to	49 20.982N	123 18.584W
then to	49 21.098N	123 18.037W
then to	49 21.501N	123 17.737W
thence back to the begin	ning point.	

*Closure# 2:* Includes those portions of Subareas 28-2 and 28-3 that lies inside the area bounded by a line that:

begins at	49 20.288N	123 17.693W
then southereasterly to	49 20.224N	123 17.501W
then to	49 19.993N	123 17.377W
then to	49 19.802N	123 17.444W
then to	49 19.720N	123 17.841W
then to	49 19.937N	123 18.107W
then to	49 20.288N	123 17.693W
thence back to the begin	ning point.	

bounded by a fine that.		
begins at	49 19.296N	123 19.905W
then southerly to	49 19.918N	123 19.847W
then to	49 19.307N	123 20.344W
then to	49 19.643N	123 20.421W
then to	49 19.819N	123 20.361W
then to	49 19.947N	123 20.097W
thence back to the beginn	ing point.	

*Closure# 3:* Includes those portions of Subareas 28-2 and 28-3 that lies inside the area bounded by a line that:

*Closure# 4:* Includes those portions of Subareas 28-2 and 28-3 that lies inside the area bounded by a line that:

begins at	49 20.637N	123 19.162W
then easterly to	49 20.577N	123 18.720W
then to	49 20.441N	123 18.637W
then to	49 20.068N	123 18.818W
then to	49 20.076N	123 19.135W
then to	49 19.718N	123 19.188W
then to	49 19.726N	123 19.514W
then to	49 20.259N	123 19.828W
thence back to the begin	ning point.	

#### 3. Strait of Georgia "Foreslope Hills Closure"

Includes that portion of Subarea 29-3 that lies inside the area bounded by a line that:

F		······································
begins at	49 09.634N	123 23.048W
then southerly to	49 09.389N	123 22.622W
then to	49 09.187N	123 22.587W
then to	49 09.211N	123 23.567W
then to	49 09.646N	123 23.543W
thence back to the beginr	ning point.	

#### 4. Strait of Georgia – "Outer Gulf Islands Closure" (4 closed areas)

*Closure# 1:* Includes those portions of Subareas 18-1 and 29-4 that lies inside the area bounded by a line that:

begins at	48 54.936N	123 19.589W
then southerly to	48 54.283N	123 18.529W
then to	48 54.114N	123 18.619W
then to	48 54.065N	123 18.771W
then to	48 54.787N	123 19.929W
then to	48 54.902N	123 19.793W
thence back to the beginn	ing point.	

bounded by a fine that.		
begins at	48 52.588N	123 15.261W
then easterly to	48 52.520N	123 14.537W
then to	48 51.971N	123 13.768W
then to	48 51.795N	123 13.947W
then to	48 52.150N	123 14.444W
then to	48 52.038N	123 14.678W
then to	48 52.479N	123 15.521W
thence back to the begin	ning point.	

*Closure# 2:* Includes those portions of Subareas 18-1 and 29-4 that lies inside the area bounded by a line that:

*Closure# 3*: Includes those portions of Subareas 18-1 and 29-4 that lies inside the area bounded by a line that:

begins at	48 51.602N	123 13.233W
then southerly to	48 51.309N	123 12.751W
then to	48 50.913N	123 12.938W
then to	48 50.8441N	123 13.059W
then to	48 51.1634N	123 13.662W
then to	48 51.579N	123 13.378W
thence back to the begins	ning point.	

*Closure# 4*: Includes those portions of Subareas 18-1 and 29-4 that lies inside the area bounded by a line that:

begins at	48 50.999N	123 12.391W
then southerly to	48 50.607N	123 11.603W
then to	48 50.097N	123 10.956W
then to	48 49.959N	123 11.182W
then to	48 50.857N	123 12.654W
then to	48 50.959N	123 12.566W
thence back to the beginn	ing point.	

#### 5. Strait of Georgia – "Gabriola Island Closure"

Includes that portion of Subarea 17-11 that lies inside the area bounded by a line that:

begins at	49 13.672N	123 47.577W
then southerly to	49 13.235N	123 47.429W
then to	49 13.185N	123 47.882W
then to	49 13.391N	123 48.119W
then to	49 13.623N	123 48.166W
thence back to the begin	ning point.	

#### 6. Strait of Georgia – "Parksville Closure"

Includes those portions of Subareas 14-2 and 14-3 that lies inside the area bounded by a line that:

begins at	49 21.680N	124 19.762W
-----------	------------	-------------

then southeasterly to	49 21.514N	124 18.893W
then to	49 21.191N	124 17.723W
then to	49 21.064N	124 17.724W
then to	49 20.725N	124 18.380W
then to	49 21.432N	124 19.811W
thence back to the beginning point.		

### 7. Strait of Georgia – "East of Hornby Islands Closure"

Includes that portion of Subarea 14-6 that lies inside the area bounded by a line that:

mendees that portion of buoarea	1 · · · · · · · · · · · · · · · · · · ·	a estantata ej a milt man
begins at	49 33.490N	124 29.229W
then southerly to	49 32.701N	124 28.760W
then to	49 31.657N	124 29.434W
then to	49 31.663N	124 29.896W
then to	49 32.651N	124 29.752W
then to	49 33.340N	124 29.935W
then to	49 33.498N	124 29.773W
thence back to the beginning point.		

# 8. Strait of Georgia – "Sechelt Closure"

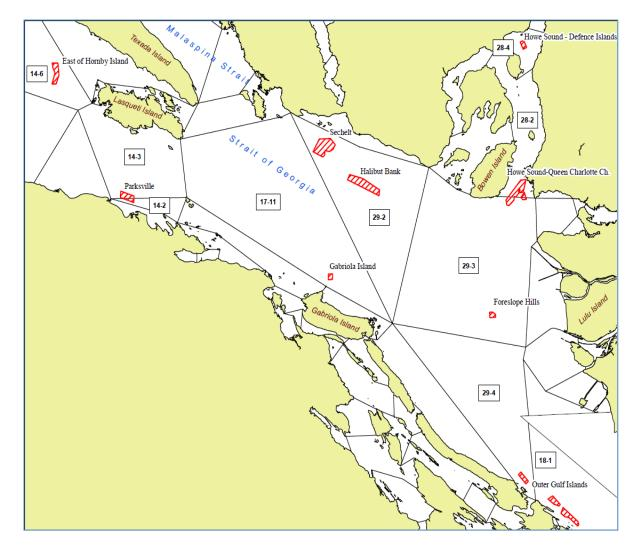
Includes that portion of Subarea 29-2 that lies inside the area bounded by a line that:

· · · · · · · · · · · · · · · · · · ·		· · · · · · · · · · · · · · · · · · ·
begins at	49 25.948N	123 48.889W
then easterly to	49 25.899N	123 47.266W
then to	49 25.373N	123 46.494W
then to	49 24.734N	123 47.083W
then to	49 24.910N	123 47.951W
then to	49 24.253N	123 48.283W
then to	49 24.845N	123 49.914W
thence back to the begin	nning point.	

#### 9. Strait of Georgia – "Halibut Bank Closure"

Includes that portion of Subarea 29-2 that lies inside the area bounded by a line that:

mendees that portion of Subarea		2
begins at	49 21.768N	123 41.501W
then southerly to	49 21.174N	123 40.045W
then to	49 20.961N	123 40.139W
then to	49 20.803N	123 39.860W
then to	49 20.565N	123 40.182W
then to	49 21.610N	123 41.843W
then to	49 22.555N	123 44.456W
then to	49 22.188N	123 42.167W
then to	49 21.945N	123 42.087W
then to	49 21.673N	123 42.643W
then to	49 21.895N	123 43.908W
then to	49 22.174N	123 44.748W
thence back to the beginning point.		



#### **Strait of Georgia Glass Sponge Reef Locations:**

#### 11.2. Rockfish Conservation Areas

Effective February 1, 2007 a suite of Rockfish Conservation Areas (RCAs) came into effect. Designation of the final 164 closed areas is a result of over three years of consultation with many stakeholders. Information on RCAs can be found on the Department's internet site at: <u>http://www.pac.dfo-mpo.gc.ca/fm-gp/maps-cartes/rca-acs/index-eng.html</u>.

# **11.3.** Hecate Strait and Queen Charlotte Sound Glass Sponge Reefs Marine Protected Areas

Commercial harvesters are reminded that fishing with demersal hook and line, and trap gear is prohibited in the Marine Protected Area described below:

11.3.1. Northern Reef Marine Protected Area

Those waters of subareas 105-2 and 106-1and is described as bounded by a series of rhumb lines drawn from a point:

commencing at	53°11'52.9" N	130°19'47.2" W
to a point at	53°09'22.0" N	130°18'53.0" W
to a point at	53°02'54.5" N	130°25'16.2" W
to a point at	53°03'06.9" N	130°30'35.6" W
to a point at	53°07'17.8" N	130°42'03.2" W
to a point at	53°07'44.5" N	130°46'26.5" W
to a point at	53°13'28.7" N	130°47'28.7" W
to a point at	53°19'20.0" N	130°54'24.2" W
to a point at	53°24'05.4" N	130°48'37.8" W
to a point at	53°23'40.7" N	130°42'52.2" W
to a point at	53°18'42.5" N	130°38'09.3" W
to a point at	53°15'20.6" N	130°33'01.3" W
then back to the point of commencement.		

#### 11.3.2. Central Reefs Marine Protected Area

Those waters of subareas 106-2, 107-1, and 107-2 and is described as bounded by a series of rhumb lines drawn from a point:

commencing at	52°00'24.4" N	129°14'12.6" W
to a point at	51°55'50.5" N	129°18'13.8" W
to a point at	51°51'32.5" N	129°36'37.4" W
to a point at	51°53'00.7" N	129°44'03.4" W
to a point at	52°05'14.1" N	129°36'14.1" W
to a point at	52°08'46.0" N	129°33'33.5" W
to a point at	52°15'42.6" N	129°44'12.3" W
to a point at	52°29'35.4" N	129°52'32.7" W
to a point at	52°32'05.4" N	129°53'06.2" W
to a point at	52°34'05.6" N	129°47'51.4" W
to a point at	52°25'42.7" N	129°35'12.2" W
to a point at	52°20'02.8" N	129°29'51.7" W
to a point at	52°09'52.3" N	129°25'29.5" W
then back to the point of commencement.		

#### 11.3.3. Southern Reef Marine Protected Area

Those waters of area 110 and is described as bounded by a series of rhumb lines drawn from a point:

commencing at	51°24'44.2" N	128°47'58.3" W
to a point at	51°18'32.5" N	128°40'35.6" W
to a point at	51°14'57.6" N	128°47'01.2" W
to a point at	51°14'33.9" N	128°55'45.5" W
to a point at	51°17'42.3" N	129°00'29.0" W
to a point at	51°19'24.5" N	129°00'53.6" W
then back to the point of commencement.		

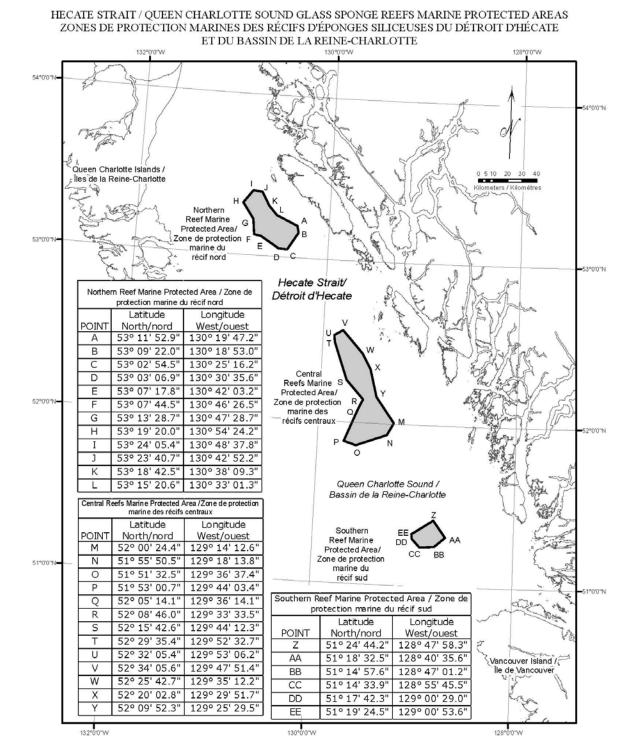


Figure 1. Hecate Strait and Queen Charlotte Sound Glass Sponge Reef Marine Protected Areas. Boundary coordinates are shown here in degrees-minutes-seconds (DMS-format), as per the format in the *Hecate Strait and Queen Charlotte Sound Glass Sponge Reef Marine Protected Areas Regulations*, 2017.

Commercial harvesters are reminded fishing is prohibited in the Core Protective Zones (CPZ) described below. The Core Protective Zones for each reef extend vertically to various depths depending of the height of the reef. Fishing with mid-water hook and line gear is permitted in the Adaptive Management Zone (AMZ) and the Vertical Adaptive Management Zone (VAMZ).

11.3.4. Northern Reef Area – The Northern Reef Core Protected Zone (CPZ) described below extends to 100 meters from the sea surface.

Those waters of subareas 105-2 and 106-1and is described as bounded by a series of rhumb lines drawn from a point:

commencing at	53°18'40.4" N	130°52'46.5" W
to a point at	53°22'12.1" N	130°47'01.7" W
to a point at	53°22'20.2" N	130°43'12.5" W
to a point at	53°17'22.8" N	130°38'18.2" W
to a point at	53°15'01.7" N	130°36'35.5" W
to a point at	53°10'55.2" N	130°20'19.3" W
to a point at	53°04'30.2" N	130°25'53.6" W
to a point at	53°04'58.0" N	130°32'16.9" W
to a point at	53°07'22.2" N	130°37'37.6" W
to a point at	53°08'36.6" N	130°39'29.5" W
to a point at	53°08'41.8" N	130°45'40.0" W
to a point at	53°13'51.2" N	130°46'41.2" W
then back to the point of commencement.		

11.3.5. Central Reefs Area – Both Zone 'A' and Zone 'B' of the Central Reef Core Protected Zone (CPZ) described below extend to 120 meters below the sea surface

#### Zone 'A'

Those waters of subareas 106-2 and 107-1 and is described as bounded by a series of rhumb lines drawn from a point:

commencing at	52°14'03.4" N	129°38'33.2" W
to a point at	52°16'54.8" N	129°43'13.4" W
to a point at	52°21'57.1" N	129°43'56.5" W
to a point at	52°24'24.5" N	129°47'22.8" W
to a point at	52°29'05.9" N	129°50'59.4" W
to a point at	52°31'05.2" N	129°50'13.9" W
to a point at	52°31'06.7" N	129°47'40.9" W
to a point at	52°27'42.0" N	129°40'25.1" W
to a point at	52°25'22.9" N	129°37'24.0" W
to a point at	52°19'47.0" N	129°32'43.2" W
to a point at	52°16'18.2" N	129°33'22.8" W
to a point at	52°20'02.8" N	129°29'51.7" W

to a point at	52°09'52.3" N	129°25'29.5" W
then back to the point of commencement.		

#### Zone 'B'

`Those waters of subarea 107-2 and is described as bounded by a series of rhumb lines drawn from a point:

commencing at	51°54'43.1" N	129°41'22.2" W
to a point at	52°01'22.5" N	129°35'48.4" W
to a point at	52°05'13.5" N	129°34'32.5" W
to a point at	52°08'48.5" N	129°31'44.1" W
to a point at	52°08'51.3" N	129°29'18.0" W
to a point at	52°04'27.1" N	129°21'17.3" W
to a point at	51°59'40.8" N	129°15'23.9" W
to a point at	51°56'04.5" N	129°18'46.2" W
to a point at	51°52'55.7" N	129°36'49.8" W
then back to the point of commencement.		

11.3.6. Southern Reef Area – The Southern Reef Core Protected Zone (CPZ) described below extends to 146 meters below the sea surface.

Those waters of area 110 and is described as bounded by a series of rhumb lines drawn from a point:

commencing at	51°17'59.2" N	128°57'31.9" W
to a point at	51°19'30.8" N	128°58'22.7" W
to a point at	51°23'41.9" N	128°48'50.9" W
to a point at	51°19'17.5" N	128°42'33.6" W
to a point at	51°18'24.5" N	128°42'37.7" W
to a point at	51°15'56.0" N	128°47'04.2" W
	51°15'52.2" N	128°54'20.4" W

then back to the point of commencement.

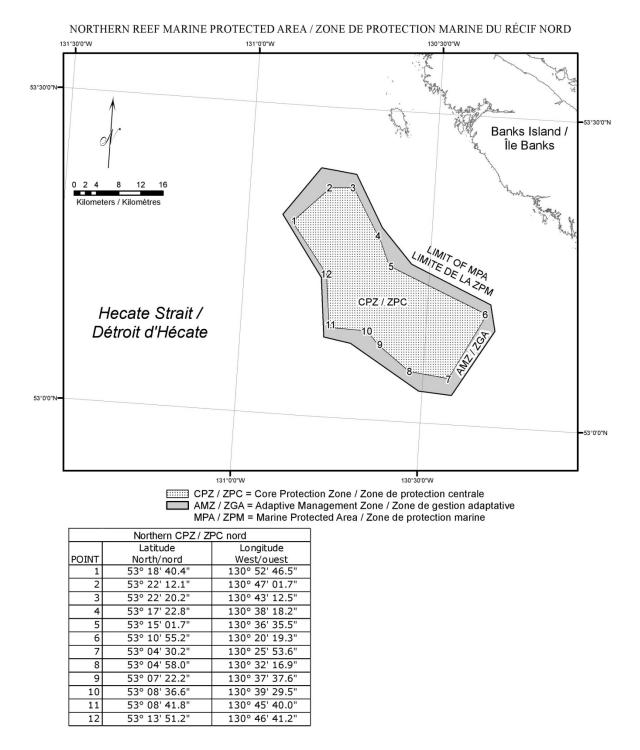
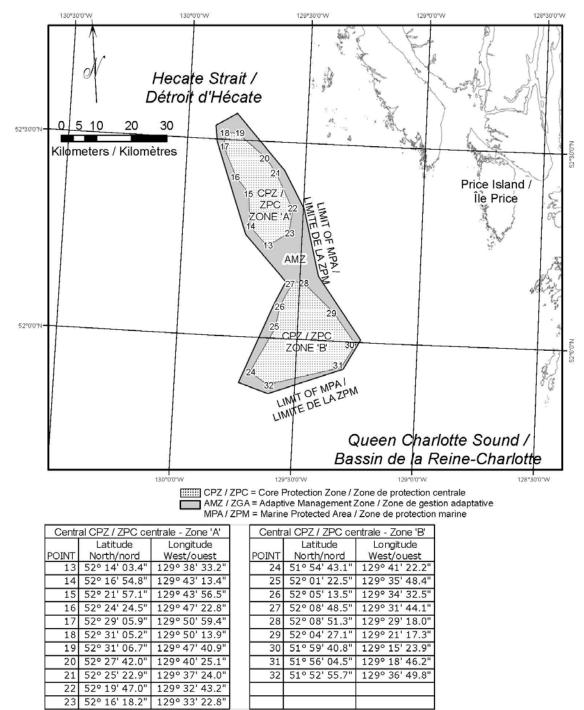


Figure 2. Northern Reef Marine Protected Area. Boundary coordinates are shown here in degrees-minutes-seconds (DMS-format), as per the format in the *Hecate Strait and Queen Charlotte Sound Glass Sponge Reef Marine Protected Areas Regulations*, 2017.



CENTRAL REEFS MARINE PROTECTED AREA / ZONE DE PROTECTION MARINE DES RÉCIFS CENTRAUX

Figure 3. Central Reefs Marine Protected Area. Boundary coordinates are shown here in degreesminutes-seconds (DMS-format), as per the format in the *Hecate Strait and Queen Charlotte Sound Glass Sponge Reef Marine Protected Areas Regulations*, 2017.


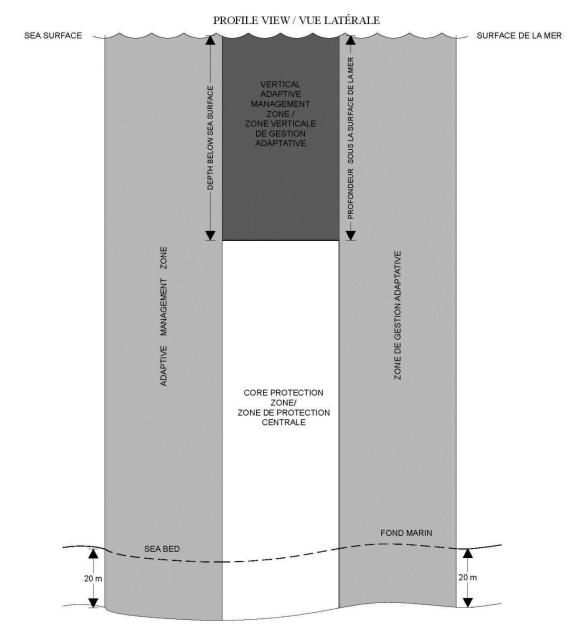


Figure 4. Southern Reef Marine Protected Area. Boundary coordinates are shown here in degrees-minutes-seconds (DMS-format), as per the format in the *Hecate Strait and Queen Charlotte Sound Glass Sponge Reef Marine Protected Areas Regulations*, 2017.



#### HECATE STRAIT / QUEEN CHARLOTTE SOUND GLASS SPONGE REEFS MARINE PROTECTED AREAS ZONES DE PROTECTION MARINES DES RÉCIFS DÉPONGES SILICEUSES DU DÉTROIT D'HÉCATE ET DU BASSIN DE LA REINE-CHARLOTTE

Figure 5. Illustration delineating the Core Protection Zone, the Adaptive Management Zone and the Vertical Adaptive Management Zone.

#### 11.4. Gwaii Haanas National Marine Conservation Area

Harvesters are reminded that the zones within the Gwaii Haanas National Marine Conservation Area Reserve as described below are closed to fishing. For background information see IFMP section 8.2.

Areas closed are described below:

All tidal waters of Gwaii Haanas National Marine Conservation Area Reserve and Haida Heritage Site:

11.4.1. Burnaby Narrows

	Those waters of Subareas 2-13 and 2-16 in	nside a line:	
	commencing at	52°23.049 N	131°23.438 W
	then east to	52°23.077 N	131°22.908 W
	following the southern shoreline of Kat		
	Island east to	52°23.107 N	131°22.274 W
	then east to	52°23.295 N	
	following the western shoreline of Burnaby Island south to	to 52°20.951N	131°20.509 W
	then west to	52°20.733 N	
	then north following the eastern shoreline of commencement.	e of Moresby Island	l back to the point
11.4.2.	Louscoone Estuary		
	Those waters of Subareas 2-33 and 2-34 n	orth of a line:	
	drawn from	52°11.836 N	131°15.658 W
	then true east to	52°12.271 N	131°14.594 W
11.4.3.	Flamingo Estuary		
	Those waters of Subarea 2-37 north of a li	ne:	
	drawn from	52°14.456 N	131°22.234 W
	then southeast to	52°14.246 N	131°21.489 W
11.4.4.	Gowgaia Estuary		
	Those waters of Subarea 2-41 east of a line	e:	
	drawn from	52°24.944 N	131°32.138 W
	then southeast to	52°24.238 N	131°32.024 W
11.4.5.	Cape Saint James		
	Those waters of Subareas 2-19, 102-3, 130	)-3 and 142-1 inside	e a line:
	commencing at	51°56.523 N	131°01.522 W
	then southwest to	51°55.627 N	131°02.574 W
	then southeast to	51°52.5 N	130°57.919 W
	then south to	to 51°51.676 N	130°57.805 W
	then southeast to	51°50.349 N	130°56.442 W
	then northeast to	51°51.062 N	130°54.717 W
	then north to	51°53.888 N	130°55.608 W

then northwest to

51°58.671 N 130°59.464 W

then west to 51°58.743 N 131°00.606 W and then following the southern shore of Kungit Island to the point of commencement.

11.4.6. SGang Gwaay

Those waters of Subareas 2-31 and 142-1		
inside a 3 km radius from the centre		
point on Anthony Island located at:	52°05.655' N	131°13.178' W

#### **11.5.** Permanent Closures

11.5.1. Strait of Georgia Lingcod

Closed year-round to the retention of Lingcod in the commercial fishery in Areas and Subareas 13 to 19, 20-5 to 20-7, 28 and 29.

11.5.2.	Georgia	Strait and	WCVI Clos	ures
---------	---------	------------	-----------	------

Area/Subarea	Rationale for Closure
13-2 to 13-9, 13-11 and 13-27	Closed to all commercial fishing.
14-11 and 14-14	Harbour areas.
16-3 and 16-4	Harbour areas.
17-7 and 17-14	Harbour areas.
17-20 and 17-21	Protect shallow water environment.
18-8	Harbour areas.
19-1	Harbour areas.
19-6	Protect shallow water environment.
19-7 to 19-12	Designated sport-fishing area (open for dogfish only).
20-6 and 20-7	Harbour areas.
28	Designated sport-fishing areas.
29-7 to 29-17	Protect shallow water environment and Fraser River.
22	Protect shallow fresh water environment.

#### 11.6. Year-Round Closures

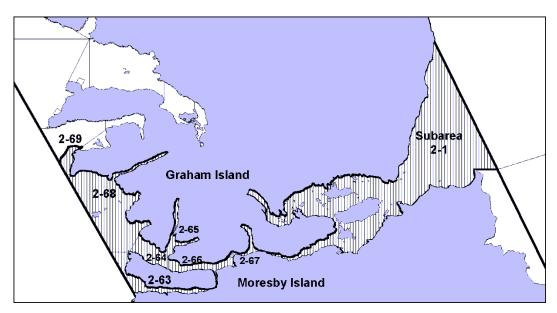
The following areas will be closed February 21, 2016 to February 20, 2017 to reduce harvesting pressure and provide improved access for First Nations food, social and ceremonial purposes.

#### 11.6.1. Queen Charlottes

Subareas 2-1, 2-31 to 2-37, 2-63 to 2-68; and that portion of Subarea 2-69 from Hunter Point to Fame Point shoreward of the coordinates laid out below. These areas are closed year round for all commercial groundfish fisheries. The intent of the closure is to reduce harvesting pressure on localized stocks of fish and to provide improved access for First Nations food, social and ceremonial purposes.

Subarea 2-69:

The portion of Subarea 2-69 inside a line:				
that begins at Fame Point	53°17.060' N	132°42.415' W		
then to	53°17.060' N	132°43.800' W		
then to	53°16.350' N	132°44.700' W		
then abutting the boundary of 2-68	53°15.208' N	132°43.597' W		
Then to Hunter Point	53°15.208' N	132°42.984' W		



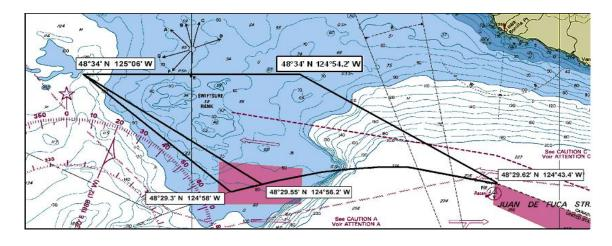


11.6.2. Swiftsure Commercial

Those portions of Subareas 121-1 and 121-2 ins	side a line:	
that begins at	48°34.0' N	125°06.0' W
then true east to	48°34.0' N	124°54.2' W
then to	48°29.62' N	124°43.4' W
then following the International Boundary		
between Canada and the United States of		
America to	48°29.3' N	124°58.0' W
then to the beginning point.		

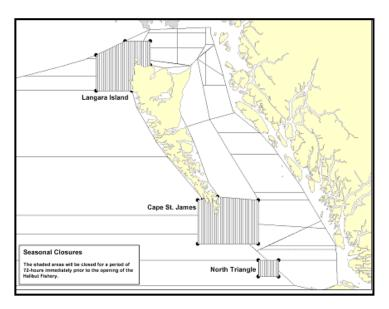
#### 11.6.3. Swiftsure Recreational

Those portions of Subareas 121-1 and 121-2 inside a line:				
that begins at	48°34.0' N	125°06.0' W		
then true east to	48°34.0' N	124°54.2' W		
then to	48°29.62' N	124°43.4' W		
then following the International Boundary				
between Canada and the United States of				
America to	48°29.55' N	124°56.2' W		
then to the beginning point.				



#### 11.7. Seasonal Closures

These closures go into effect 72 hours prior to the halibut opening each year for all commercial hook and line fishing vessels. Their intent is to ensure a fair and orderly opening for the halibut fishery.



#### Coast-wide Map of 72-Hour "Halibut Opening" Closure

Those portions of Area 101 that are:

east of the meridian passing through  $134^{\circ}00.0'$  west longitude; west of the meridian passing through  $132^{\circ}40.0'$  west longitude; and south of the parallel passing through  $54^{\circ}30.0'$  north latitude.

Those portions of Subareas 102-2, 102-3, 108-2, 130-2, 130-3 and 142-1 that are inside a line that:

that begins at	52°11.0' N	131°22.16' W
then westerly to	52°10.0' N	131°30.0' W
then true south to	51°30.0' N	131°30.0' W
then true east to	51°30.0' N	130°00.0' W
then true north to	52°10.0' N	130°00.0' W
then westerly to	52°13.0' N	131°00.3' W
-		

Those portions of Area 111 and Subarea 130-1 that lie inside a line that:

begins at	51°15.0' N	130°00.0' W		
then true east to	51°15.0' N	129°30.0' W		
then true south to	51°00.0' N	129°30.0' W		
then true west to	51°00.0' N	130°00.0' W		
then true north to the beginning point.				

# Appendix 4: Rockfish by Hook and Line (Inside ZN) Commercial Harvest Plan

# TABLE OF CONTENTS

1.	MANA	GEMENT UPDATES & CHANGES FOR 2017/2018	2
	1.1.	In-Season Changes/Updates	2
	1.2.	Halibut landing requirements	2
	1.3.	Outside Yelloweye Rockfish rebuilding	2
	1.4.	National Online Licensing System (NOLS) - Licensing Services	2
2.	SPECIE	ES	3
3.	GEAR.		3
4.	OPEN 7	ГІМЕЅ	3
5.	FISHIN	G AREAS	3
6.	LICENS	SING	3
	6.1.	Licence Category	3
	6.2.	Licence Renewal Fees	3
	6.3.	Licence Issuance	3
	6.4.	Licence Options	4
	6.5.	Licence Amendments	5
	6.6.	Licence Documents	5
	6.7.	Vessel Redesignations	5
	6.8.	Licence Eligibility Nominations	6
7.			
8.	ROCKE	FISH INDIVIDUAL TRANSFERABLE QUOTAS (ITQ)	
	8.1.	Annual ITQ Caps	6
	8.2.	Trip Limits	
	8.3.	Fishing Restrictions for ITQ Excess Overages	
	8.4.	Reallocation of Directed and Non-Directed Species ITQ	8
	8.5.	Rules for Carryover of ITQ Overage and Underage	9
9.	DUAL	FISHING	9
10.	CLOSU	-	0
	10.1.	Strait of Georgia/Howe Sound Sponge Reef Closed Areas1	0
	10.2.	Rockfish Conservation Areas1	5
	10.3.	Permanent Closures:1	5

#### 1. MANAGEMENT UPDATES & CHANGES FOR 2017/2018

#### 1.1. In-Season Changes/Updates

In-season updates are available on the Fishery Notice website at: <u>http://www-ops2.pac.dfo-mpo.gc.ca/xnet/content/fns/index.cfm?pg=search\_options&lang=en&id=commercial</u>. In-season Sector Catch and Sector Cap summaries are updated daily and can be found at: <u>http://www.pac.dfo-mpo.gc.ca/fm-gp/commercial/ground-fond/index-eng.htm</u>

#### **1.2.** Halibut landing requirements

Based on discussions with the International Pacific Halibut Commission to ensure an accurate accounting of total landed mortality, new landing requirements have been implemented for Pacific Halibut. Where commercially caught Pacific Halibut is landed fresh, all Pacific Halibut catch shall be landed head-on. Where commercially caught Pacific Halibut is landed frozen, Pacific Halibut catch shall be landed head-on or head-off. All catch may continue to be landed dressed.

#### **1.3.** Outside Yelloweye Rockfish rebuilding

Based on updated science information, application of DFO's *Fishery Decision-Making Framework Incorporating the Precautionary Approach*, and consultation with interested parties, the Department is pursuing catch reductions for the outside population of Yelloweye Rockfish in Groundfish Management Areas 3 and 5.

The Department will review the efficacy of catch reduction measures at the end of each fishing season and consider any additional measures necessary to support stock rebuilding. Please refer to conditions of licence and this harvest plan for further information.

#### 1.4. National Online Licensing System (NOLS) - Licensing Services

All Fish harvesters/Licence Holders/vessel owners are now required to use the National Online Licensing System (NOLS) to view, pay for and print their commercial fishing licences, licence conditions and/or receipts.

Training materials, including step-by-step guides and a detailed user training manual, are available online (http://www.dfo-mpo.gc.ca/FM-GP/SDC-CPS/licence-permis-eng.htm) to guide users of the system in completing their licensing transactions. The Department also provides client support and assistance on how to use the system via e-mail at fishing-peche@dfo-mpo.gc.ca or by calling toll-free at 1-877-535-7307 (7:00 AM to 8:00 PM Eastern, Monday to Friday).

For more information on how to register and use the system, visit the Department's website at <u>at the website address above</u>, or contact our client support.

#### 2. SPECIES

Rockfish (Sebastes sp.) and Longspine/Shortspine Thornyheads (Sebastolobus sp.) Halibut (Hippoglossus stenolepis) Lingcod (Ophiodon elongates) Spiny Dogfish (Squalus suckleyi) Skate (Rajidae) Sole and Flounder (Pleuronectiformes other than Hippoglossus stenolepis) Pacific cod (Gadus macrocephalus) Greenlings (Hexagrammos sp.)

#### 3. GEAR

Fishing under a category ZN is permitted to occur by hook and line gear, specifically longline, jig, and troll.

#### 4. **OPEN TIMES**

With the exception of those seasonal and permanent closures noted in this plan, or closures announced in-season, the Rockfish by Hook and Line (Inside ZN) fishery will be open from February 21, 2017 to February 20, 2018.

#### 5. FISHING AREAS

Subject to closures listed in Section 10, the Inside Quota Management Area for rockfish is defined as: Areas 13 to 20, 28, 29 and Subareas 12-1 to 12-13, 12-15 to 12-48. Areas and Subareas are described in the *Pacific Fishery Management Area Regulations, 2007*.

#### 6. LICENSING

#### 6.1. Licence Category

A commercial rockfish category ZN or communal commercial category FZN licence eligibility is limited entry and party based.

#### 6.2. Licence Renewal Fees

The commercial rockfish licence renewal application fee is \$100 annually. There is no annual licence renewal fee for communal commercial category FZN licenses.

#### 6.3. Licence Issuance

Renewal of a Category ZN licence and payment of the fees must be done on an annual basis to retain the privilege to be issued the licence in the future, regardless of whether or not fishing is carried out. Those category ZN licenses not renewed by February 20, 2018 will cease and licence issuance requests will be unable to be considered in future.

Prior to annual licence issuance of a communal commercial licence, licence eligibility holders are required to annually designate the fishing vessel to hold the licence. This must be done by navigating to the 'Submit a Request' menu selection within the National Online Licensing System (NOLS). Full instructions are available at: <u>http://www.dfo-mpo.gc.ca/fm-gp/sdc-cps/products-produits/request-demande-eng.htm</u>).

# To avoid delays in licence issuance, please ensure the payment, option selection and designated vessel information is submitted all at the same time through the Submit a Request menu selection within the National Online Licensing System.

Vessels may be designated with up to 8 'Inside rockfish' licences at one time during a season.

Prior to annual licence issuance, licence eligibility holders are required to:

a) Meet any Ministerial conditions placed on licence eligibility.

b) Indicate through the National Online Licensing System if you do not intend to harvest under the authority of the rockfish licence eligibility in 2017.

c) Ensure any conditions of the previous year's licence have been met.

d) Designate a registered commercial fishing vessel that is eligible for any vessel

based licence (i.e.) salmon, schedule II species, geoduck, Sablefish, Halibut, crab, shrimp by trawl and prawn and shrimp by trap, a valid communal commercial licence or a valid salmon category N licence through the National Online Licensing System. Designated vessels may not exceed the maximum vessel length (MVL) of the initial licence designated. The MVL will be waived for any additional designated inside rockfish licences.

#### 6.4. Licence Options

The designated vessel may not exceed to the Maximum Vessel Length (MVL) of the initial inside rockfish licence designated, however, the option to participate in the directed ZN fishery may be made for each additional inside rockfish licence designated to the vessel at the time of licence issuance.

Should the licence holder select the option to not participate in the directed ZN fishery, the designated vessel may exceed the MVL of the rockfish licence eligibility. The designated vessel will then reallocate rockfish quota to other licence eligibilities

If the selection has been made to not participate in the directed rockfish fishery at the beginning of the season, the licence holder may choose to change to the option to participate at a later date, as long as the vessel meets all the length requirements, where applicable.

Option selection for each rockfish licence may be done by navigating to the 'Submit a Request' menu selection within the National Online Licensing System (NOLS). Full instructions are available at: <u>http://www.dfo-mpo.gc.ca/fm-gp/sdc-cps/products-produits/request-demande-eng.htm</u>).

#### 6.5. Licence Amendments

Prior to commencing to harvest under the authority of a rockfish licence, the licence eligibility holder or an authorized representative must request and receive a 2017/2018 licence amendment from the Groundfish Management Unit.

Licence Amendment Request Forms and all other applicable forms are available online at: http://www.pac.dfo-mpo.gc.ca/fm-gp/commercial/ground-fond/contact-en.html

#### 6.6. Licence Documents

Rockfish licence documents are valid from the date of issue to February 20, 2018.

Replacements for lost or destroyed licence documents may be obtained by reprinting the licence documents through the licence holders account via the National Online Licensing System.

#### 6.7. Vessel Redesignations

Redesignation of rockfish licences is permitted at any time during the year, provided that all Conditions of Licence has been met (i.e. completion, submission and acceptance by GMU of logbooks).

The Application for Vessel Redesignation form is available online at <u>http://www.pac.dfo-mpo.gc.ca/fm-gp/licence-permis/licence-commercial-eng.html</u> or by contacting the PFLU by phone at 1-877-535-7307 or via e-mail at <u>fishing-peche@dfo-mpo.gc.ca</u>.

#### Prior to a redesignation being processed, licence eligibility holders must:

- Confirm that the conditions of licence have been met (e.g. log book or fish slips submitted, etc.) E.g. if a licence was issued on January 15th and a request to redesignate is received on March 10th then logs and sales slips are required to be submitted up to March 10.
- Designate a registered Canadian commercial vessel.
- Ensure the designated vessel holds a vessel based licence eligibility (as listed above) and does not exceed the Maximum Vessel Length (MVL) of the licence eligibility to be redesignated..

Once the redesignation form has been completed, the form must be submitted through the 'Submit a Request' menu selection within the National Online Licensing System (NOLS). Full instructions are available at: <u>http://www.dfo-mpo.gc.ca/fm-gp/sdc-cps/products-produits/request-demande-eng.htm</u>).

#### 6.8. Licence Eligibility Nominations

Rockfish category ZN licence eligibilities may be nominated from one party to another. Licence eligibility holders may indicate their intention to no longer apply for a rockfish licence by completing a nomination form provided by Fisheries and Oceans Canada. Where such an intention is stated, the Minister may consider issuance of the licence to a person nominated by the previous licence eligibility holder.

The Nomination for Category Z Licence Eligibility form is available online at <u>http://www.pac.dfo-mpo.gc.ca/fm-gp/licence-permis/licence-commercial-eng.html</u> or by contacting the Pacific Fishery Licence Unit (PFLU) by phone at 1-877-535-7307 or via e-mail at <u>fishing-peche@dfo-mpo.gc.ca</u>.

Communal commercial rockfish category FZN licence eligibilities may not be nominated as these are allocated annually to First Nation groups.

#### 7. BAIT

Commercial fishers wishing to use licensed catch as bait may do so, with the exception of rockfish. All such catch must be accurately recorded in the Integrated Groundfish Fishing Log. Rockfish may not be used as bait, and must be retained and landed.

Octopus caught incidentally may be retained and used for bait under authority of a Rockfish licence eligibility, but cannot be landed and sold.

If a quota species is used as bait, the vessel will be assessed an average weight for that species as defined in Appendix 2 of the IFMP.

#### 8. ROCKFISH INDIVIDUAL TRANSFERABLE QUOTAS (ITQ)

#### 8.1. Annual ITQ Caps

All ZN licences will have annual ITQ caps for some of their directed and non-directed catch. Reallocations up to the species caps listed below will be a permitted.

8.1.1. TAC Holdings Permanent Quota Caps

All ZN Inside licences will have annual ITQ caps for permanent quota. The total amount of permanent reallocations of quota may not exceed the quota caps listed below.

Species	Areas	<b>TAC Holdings Cap</b> (pounds)
Quillback, rockfish	4B	4,180
Copper, China and Tiger rockfish	4B	504

Species	Areas	<b>TAC Holdings Cap</b> (pounds)
Yelloweye rockfish	4B	1,091

8.1.2. Licence Species Temporary and Permanent Quota Caps (Directed Species)

Species	Areas	Licence Species Cap (pounds)
Quillback rockfish	4B	20,000
Copper, China and Tiger rockfish	4B	5,000
Yelloweye rockfish	4B	7,500

#### 8.1.3. Quota Holdings Caps (Non-Directed Species)

Species	Areas	Licence Species Cap (pounds)
Dogfish	4B	1,250
Halibut	Coastwide	3,500

#### 8.1.4. Stacking Licences

ITQ will automatically be reallocated to the initial rockfish licence designated to the vessel. Vessels may be designated with up to 8 inside rockfish licences, however, only one inside rockfish licence per vessel may hold ITQ.

#### 8.2. Trip Limits

For some species of groundfish caught while hailed out on a directed rockfish fishing trip (Inside ZN) the following trip limits will apply:

Species	Trip Limit (pounds)
Halibut	800
Kelp Greenlings	Must be equal to or less than the total of Quillback,
	Copper, China, Tiger that is landed
Lingcod (4B)	400
Other Rockfish	Must be equal to or less than the total of Quillback,
	Copper, China, Tiger that is landed
Pacific Cod	150
Skate	50
Sole and Flounder	No limit
Bocaccio	Landings (round weight) per trip may not exceed:

Species	Trip Limit (pound	Trip Limit (pounds)	
	10,000 pounds or less of quota	100 pounds plus 1% of the amount of quota applicable rockfish landed in excess of 10,000 pounds, to a maximum of 600 pounds of Bocaccio	

#### 8.3. Fishing Restrictions for ITQ Excess Overages

Licences that exceed their total directed or non-directed species ITQ holdings by area by more than 10% or 100 pounds (whichever is greater) will be restricted from further fishing activity for the remainder of the fishing year, or until such time that sufficient ITQ is reallocated to the licence to cover any overages. Licences with catch that exceeds their annual ITQ species caps will be restricted from fishing for the remainder of the fishing season.

Licenses that do not reconcile excess overages by February 20, 2018, will carry excess overages into the new season (see section 6.6.2). If a licence remains in excess overage following initial allocations of ITQ, the licence will be restricted from fishing until temporary reallocations for the 2018/2019 season are processed in mid-March, 2018.

#### 8.4. Reallocation of Directed and Non-Directed Species ITQ

The following guidelines for the reallocation of directed and non-directed species ITQ will be in effect for the 2016/2017 ZN fishery.

- 8.4.1. Subject to annual ITQ caps and sector caps, upon application, licence eligibility holders will be permitted to make unlimited temporary reallocations of directed and non-directed species ITQs. A "Temporary Reallocation Request for Integrated Groundfish Fisheries" must be faxed to the GMU and, if approved, a licence amendment will be issued to reflect new ITQ amounts. The most current licence amendment must be onboard when fishing.
- 8.4.2. The 2017/2018 ZN licence must be issued prior to any ITQ being reallocated.
- 8.4.3. Request for temporary reallocation requests for the 2017/2018 season must be received by 16:00 hours Pacific Time on February 20, 2018 in order to be processed.
- 8.4.4. Requests for permanent reallocation of ITQ must be received by 16:00 hours local time on February 2, 2018 in order to be processed.
- 8.4.5. Permanent reallocations of ITQ will be expressed as a percentage of the TAC, and will be added to the receiving licence eligibility's percentage of the TAC.
- 8.4.6. For permanent ITQ reallocations, the licence eligibility holder(s) of record must complete and sign a "Permanent Reallocation Request for Rockfish Inside IVQ." For temporary reallocations of ITQ only one licence eligibility holder is required to sign the "Temporary Reallocation Request for Integrated Groundfish Fisheries" form.

- 8.4.7. ITQ that has already been caught or deemed "fished" cannot be reallocated.
- 8.4.8. The minimum quantity of ITQ that may be reallocated is one pound.
- 8.4.9. Temporary reallocations are only valid for the current fishing season.
- 8.4.10. Reallocations for the 2017/2018 season will not be processed until 8:00 hours local time March 15, 2017.

#### 8.5. Rules for Carryover of ITQ Overage and Underage

8.5.1. Carryover of Directed and Non-Directed Species ITQ Underage

Licences will be permitted to carryover uncaught ITQ up to 10% of their total directed or non-directed species ITQ by area at the end of the 2017/2018 fishing season. This amount includes any reallocations made during the year. This amount will be added to the licence's ITQ holdings in 2018/2019. Any amount above the 10% will be forgone.

8.5.2. Carryover of Directed and Non-Directed Species ITQ Overage

A licence's catch may be up to 10% over the total directed or non-directed species ITQ (this amount includes any reallocations made during the year) or 100 pounds, whichever is greater. For the proper conservation and management of the resource, the amount of the overage will be deducted from the licence's ITQ (by area) in the 2017/2018 fishing season and the overage will count against the annual ITQ caps for the following season.

#### 9. DUAL FISHING

Dual fishing means fishing for commercial and First Nation Food, Social, and Ceremonial purposes on the same fishing trip. Dual fishing is authorized through licence conditions for commercial groundfish fisheries. Vessel masters considering dual fishing are responsible for reviewing their licence conditions to ensure they are aware of the dual fishing requirements.

Before hailing-out on a dual fishing trip, the vessel master must obtain a dual fishing designation certificate from a designating First Nation that has a communal licence authorizing the harvest of groundfish. The designation certificate must contain all of the information set out in the conditions of licence. If any of the information is missing the designation certificate will not be considered valid and the vessel master cannot dual fish. A designation certificate template is available on the DFO website: <u>http://www.pac.dfo-mpo.gc.ca/fm-gp/commercial/ground-fond/index-eng.html</u>.

Aboriginal organizations may issue their own designation certificate as long as the required information is included.

When hailing-out, the vessel master must notify the hail service provider that they will be dual fishing, provide the name of the First Nation that issued the designation certificate, and provide the unique designation certificate identification number. The vessel master must carry the designation certificate on board the vessel at all times during the fishing trip.

All retained fish, including both commercial and FSC catch, must be recorded in the "retained" column of the Integrated Groundfish Fishing Logbook. Additionally, fish retained as FSC catch must be separated out and recorded by set and by species in the "comments" section of the Integrated Groundfish Fishing Logbook.

When hailing-in, the vessel master must provide an estimate, by species, of the weight of fish caught under the authority of the designation certificate. Unless the designating First Nation requests to have the FSC fish landed and validated at a different location, all fish from the trip must be landed at the same place and validated by a designated groundfish dockside observer. At the time of offload, the vessel master must provide a valid designation certificate to the dockside observer. If one is not provided, all catch from the trip will be considered commercial catch until the completion of a review by the Groundfish Management Unit and discussion with the vessel master. Furthermore, if FSC fish are landed at a different location than the commercial catch, an FSC validation record containing the verified weight and the number of pieces by species must be completed by a fisheries representative of the designating First Nation organization. The vessel master must obtain a copy of the FSC validation record and provide it to the designated groundfish dockside monitor at the time of the commercial offload.

#### 10. CLOSURES

#### 10.1. Strait of Georgia/Howe Sound Sponge Reef Closed Areas

In the spring of 2015 DFO implemented fisheries closures for all bottom contact gear to protect nine glass sponges reefs found with the Strait of Georgia. The closures include the reefs and a 150 meter buffer zone that will provide protection of the glass sponge reefs. The coordinates of the closures and an illustration of the reef locations are below. These closures are the result of extensive consultation with First Nations, commercial and recreational interests and other stakeholders.

menudes that portion of Subarea 2		
begins at	49 34.102N	123 17.070W
then southerly to	49 33.730N	123 16.562W
then to	49 33.553N	123 16.462W
then to	49 33.438N	123 16.750W
then to	49 33.707N	123 17.201W
then to	49 33.993N	123 17.391W
thence back to the beginning point.		

1. Howe bound – Defence Islands Closure	1.	Howe Sound – "Defence Islands Closure"
---	----	--

Includes that portion of Subarea 28-4 that lies inside the area bounded by a line that:

#### 2. Howe Sound – "Queen Charlotte Channels Closures" (4 closed areas)

*Closure # 1:* Includes those portions of Subareas 28-2 and 28-3 that lies inside the area bounded by a line that:

begins at	49 21.486N	123 17.254W
then southerly to	49 20.528N	123 17.690W

then to	49 20.401N	123 17.956W
then to	49 20.765N	123 18.794W
then to	49 20.982N	123 18.584W
then to	49 21.098N	123 18.037W
then to	49 21.501N	123 17.737W
thence back to the beginning point.		

*Closure# 2:* Includes those portions of Subareas 28-2 and 28-3 that lies inside the area bounded by a line that:

49 20.288N	102 17 CO2W	
4) 20.2001	123 17.693W	
49 20.224N	123 17.501W	
49 19.993N	123 17.377W	
49 19.802N	123 17.444W	
49 19.720N	123 17.841W	
49 19.937N	123 18.107W	
49 20.288N	123 17.693W	
thence back to the beginning point.		
	49 20.224N         49 19.993N         49 19.802N         49 19.720N         49 19.937N         49 20.288N	

bounded by a fine that.			
begins at	49 19.296N	123 19.905W	
then southerly to	49 19.918N	123 19.847W	
then to	49 19.307N	123 20.344W	
then to	49 19.643N	123 20.421W	
then to	49 19.819N	123 20.361W	
then to	49 19.947N	123 20.097W	
thence back to the beginning point.			

*Closure# 3:* Includes those portions of Subareas 28-2 and 28-3 that lies inside the area bounded by a line that:

*Closure# 4:* Includes those portions of Subareas 28-2 and 28-3 that lies inside the area bounded by a line that:

begins at	49 20.637N	123 19.162W	
then easterly to	49 20.577N	123 18.720W	
then to	49 20.441N	123 18.637W	
then to	49 20.068N	123 18.818W	
then to	49 20.076N	123 19.135W	
then to	49 19.718N	123 19.188W	
then to	49 19.726N	123 19.514W	
then to	49 20.259N	123 19.828W	
thence back to the begin	thence back to the beginning point.		

#### 3. Strait of Georgia "Foreslope Hills Closure"

Includes that portion of Subarea 29-3 that lies inside the area bounded by a line that:

$\mathbf{r}$		· · · · · · · · · · · · · · · · · · ·
begins at	49 09.634N	123 23.048W
then southerly to	49 09.389N	123 22.622W
then to	49 09.187N	123 22.587W
then to	49 09.211N	123 23.567W
then to	49 09.646N	123 23.543W
thence back to the begin	ning point.	

#### 4. Strait of Georgia – "Outer Gulf Islands Closure" (4 closed areas)

*Closure# 1:* Includes those portions of Subareas 18-1 and 29-4 that lies inside the area bounded by a line that:

· · · · · · · · · · · · · · · · · · ·		
begins at	48 54.936N	123 19.589W
then southerly to	48 54.283N	123 18.529W
then to	48 54.114N	123 18.619W
then to	48 54.065N	123 18.771W
then to	48 54.787N	123 19.929W
then to	48 54.902N	123 19.793W
thence back to the beginr	ning point.	

bounded by a fine that.		
begins at	48 52.588N	123 15.261W
then easterly to	48 52.520N	123 14.537W
then to	48 51.971N	123 13.768W
then to	48 51.795N	123 13.947W
then to	48 52.150N	123 14.444W
then to	48 52.038N	123 14.678W
then to	48 52.479N	123 15.521W
thence back to the begin	ning point.	

*Closure# 2:* Includes those portions of Subareas 18-1 and 29-4 that lies inside the area bounded by a line that:

*Closure# 3*: Includes those portions of Subareas 18-1 and 29-4 that lies inside the area bounded by a line that:

begins at	48 51.602N	123 13.233W
then southerly to	48 51.309N	123 12.751W
then to	48 50.913N	123 12.938W
then to	48 50.8441N	123 13.059W
then to	48 51.1634N	123 13.662W
then to	48 51.579N	123 13.378W
thence back to the beginning point.		

*Closure# 4*: Includes those portions of Subareas 18-1 and 29-4 that lies inside the area bounded by a line that:

begins at	48 50.999N	123 12.391W
then southerly to	48 50.607N	123 11.603W
then to	48 50.097N	123 10.956W
then to	48 49.959N	123 11.182W
then to	48 50.857N	123 12.654W
then to	48 50.959N	123 12.566W
thence back to the beginn	ing point.	

#### 5. Strait of Georgia – "Gabriola Island Closure"

Includes that portion of Subarea 17-11 that lies inside the area bounded by a line that:

begins at	49 13.672N	123 47.577W
then southerly to	49 13.235N	123 47.429W
then to	49 13.185N	123 47.882W
then to	49 13.391N	123 48.119W
then to	49 13.623N	123 48.166W
thence back to the begin	ning point.	

#### 6. Strait of Georgia – "Parksville Closure"

Includes those portions of Subareas 14-2 and 14-3 that lies inside the area bounded by a line that:

begins at 49 21.680N 124 19.762W
----------------------------------

then southeasterly to	49 21.514N	124 18.893W
then to	49 21.191N	124 17.723W
then to	49 21.064N	124 17.724W
then to	49 20.725N	124 18.380W
then to	49 21.432N	124 19.811W
thence back to the beginning	ng point.	

### 7. Strait of Georgia – "East of Hornby Islands Closure"

Includes that portion of Subarea 14-6 that lies inside the area bounded by a line that:

mendees that portion of buoarea	1 · · · · · · · · · · · · · · · · · · ·	a estantata ej a milt man
begins at	49 33.490N	124 29.229W
then southerly to	49 32.701N	124 28.760W
then to	49 31.657N	124 29.434W
then to	49 31.663N	124 29.896W
then to	49 32.651N	124 29.752W
then to	49 33.340N	124 29.935W
then to	49 33.498N	124 29.773W
thence back to the begi	nning point.	

## 8. Strait of Georgia – "Sechelt Closure"

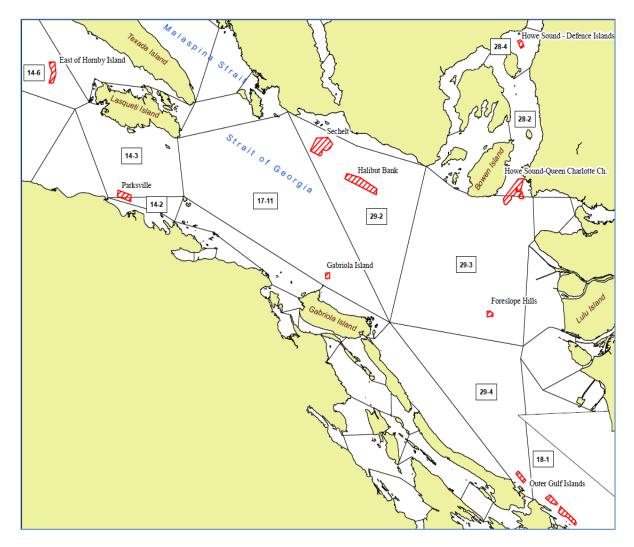
Includes that portion of Subarea 29-2 that lies inside the area bounded by a line that:

begins at	49 25.948N	123 48.889W
then easterly to	49 25.899N	123 47.266W
then to	49 25.373N	123 46.494W
then to	49 24.734N	123 47.083W
then to	49 24.910N	123 47.951W
then to	49 24.253N	123 48.283W
then to	49 24.845N	123 49.914W
thence back to the begin	nning point.	

#### 9. Strait of Georgia – "Halibut Bank Closure"

Includes that portion of Subarea 29-2 that lies inside the area bounded by a line that:

mendees that portion of Subarea		2
begins at	49 21.768N	123 41.501W
then southerly to	49 21.174N	123 40.045W
then to	49 20.961N	123 40.139W
then to	49 20.803N	123 39.860W
then to	49 20.565N	123 40.182W
then to	49 21.610N	123 41.843W
then to	49 22.555N	123 44.456W
then to	49 22.188N	123 42.167W
then to	49 21.945N	123 42.087W
then to	49 21.673N	123 42.643W
then to	49 21.895N	123 43.908W
then to	49 22.174N	123 44.748W
thence back to the begin	ning point.	



## Strait of Georgia Glass Sponge Reef Locations:

#### 10.2. Rockfish Conservation Areas

Effective February 1, 2007 a suite of Rockfish Conservation Areas (RCAs) came into effect. Designation of the final 164 closed areas is a result of over three years of consultation with many stakeholders. Information on RCAs can be found on the Department's internet site at: <u>http://www.pac.dfo-mpo.gc.ca/fm-gp/maps-cartes/rca-acs/index-eng.html</u>.

#### **10.3.** Permanent Closures:

Area/Subarea	Rationale for Closure
13-2 to 13-9, 13-11 and 13-27	Closed to all commercial fishing.
14-11 and 14-14	Harbour areas.

Area/Subarea	Rationale for Closure
16-3 and 16-4	Harbour areas.
17-7 and 17-14	Harbour areas.
17-20 and 17-21	Protect shallow water environment.
18-8	Harbour areas.
19-1	Harbour areas.
19-6	Protect shallow water environment.
19-7 to 19-12	Designated sport-fishing area (open for dogfish only).
20-6 and 20-7	Harbour areas.
Area 28	Designated sport-fishing area.
29-7 to 29-17	Protect shallow water environment and Fraser River.

## Appendix 5: Rockfish by Hook and Line (Outside ZN) Commercial Harvest Plan

## TABLE OF CONTENTS

1.	MANA	GEMENT UPDATES & CHANGES FOR 2017/2018	2
	1.1.	In-Season Changes/Updates	2
	1.2.	Halibut landing requirements	2
	1.3.	Canary Rockfish TAC	
	1.4.	Implementation of Hecate Strait and Queen Charlotte Sound Glass Sponge Rea	
	MPAs		
	1.5.	Outside Yelloweye Rockfish rebuilding	2
	1.6.	National Online Licensing System (NOLS) - Licensing Services	3
2.	SPECIE	ES	3
3.	GEAR.		3
4.	OPEN '	ГІМЕЅ	3
5.	FISHIN	IG AREAS	4
6.	LICEN	SING	4
	6.1.	Licence Category	4
	6.2.	Licence Renewal Fees	4
	6.3.	Licence Issuance	4
	6.4.	Licence Options	5
	6.5.	Licence Amendments	5
	6.6.	Licence Documents	5
	6.7.	Vessel Redesignations	5
	6.8.	Licence Eligibility Nominations	6
7.	BAIT	- ·	6
8.	RESEA	RCH ALLOCATION	7
9.	ROCKI	FISH INDIVIDUAL TRANSFERABLE QUOTAS (ITQ)	7
	9.1.	Annual ITQ Caps	7
	9.2.	Trip Limits	10
	9.3.	Fishing Restrictions for ITQ Excess Overage	11
	9.4.	Reallocation of Directed and Non-Directed Species ITQ	11
	9.5.	Rules for Carryover of ITQ Overage and Underage	12
10.	DUAL	FISHING	12
11.	CLOSU	JRES	13
	11.1.	Rockfish Conservation Areas	13
	11.2.	Hecate Strait and Queen Charlotte Sound Glass Sponge Reefs Marine Protecte	d
	Areas		13
	11.3.	Gwaii Haanas National Marine Conservation Area	18
	11.4.	Year-Round Closures	20
	11.5.	Seasonal Closures	22

#### 1. MANAGEMENT UPDATES & CHANGES FOR 2017/2018

#### 1.1. In-Season Changes/Updates

In-season updates are available on the Fishery Notice website at: <u>http://www-ops2.pac.dfo-mpo.gc.ca/xnet/content/fns/index.cfm?pg=search\_options&lang=</u><u>en&id=commercial</u>. In-season Sector Catch and Sector Cap summaries are updated daily and can be found at: <u>http://www.pac.dfo-mpo.gc.ca/fm-gp/commercial/ground-fond/index-eng.htm</u>

#### **1.2.** Halibut landing requirements

Based on discussions with the International Pacific Halibut Commission to ensure an accurate accounting of total landed mortality, new landing requirements have been implemented for Pacific Halibut. Where commercially caught Pacific Halibut is landed fresh, all Pacific Halibut catch shall be landed head-on. Where commercially caught Pacific Halibut is landed frozen, Pacific Halibut catch shall be landed head-on or head-off. All catch may continue to be landed dressed.

#### **1.3.** Canary Rockfish TAC

Based on updated information, application of DFO's *Fishery Decision-Making Framework Incorporating the Precautionary Approach*, and consultation with interested parties, the total allowable catch (TAC) has increased for Canary rockfish.

# 1.4. Implementation of Hecate Strait and Queen Charlotte Sound Glass Sponge Reef MPAs

The Hecate Strait and Queen Charlotte Sound Glass Sponge Reefs Marine Protected Areas have been established to conserve the biological diversity, structural habitat, and ecosystem function of three glass sponge reefs located between Haida Gwaii and the mainland of British Columbia in Hecate Strait and Queen Charlotte Sound. Fisheries closures in these MPA's will take effect on February 21, 2017. The Core Protection Zones will be closed to all fishing activity. The Adaptive Management Zone and Vertical Adaptive Management Zone will be closed to all bottom contact gear and midwater trawl. The Vertical Adaptive Management Zone allows for specified gear types only (midwater hook and line, seine and gillnet).

#### 1.5. Outside Yelloweye Rockfish rebuilding

Based on updated science information, application of DFO's *Fishery Decision-Making Framework Incorporating the Precautionary Approach*, and consultation with interested parties, the Department is pursuing catch reductions for the outside population of Yelloweye Rockfish in Groundfish Management Areas 3 and 5.

The Department will review the efficacy of catch reduction measures at the end of each fishing season and consider any additional measures necessary to support stock rebuilding. Please refer to conditions of licence and this harvest plan for further information.

#### **1.6.** National Online Licensing System (NOLS) - Licensing Services

Licensing System (NOLS) in the spring of 2013. This web-based system replaces inperson counter service at Pacific Fishery Licensing Units. All Fish harvesters/Licence Holders/vessel owners are now required to use the National Online Licensing System (NOLS) to view, pay for and print their commercial fishing licences, licence conditions and/or receipts.

Training materials, including step-by-step guides and a detailed user training manual, are available online (http://www.dfo-mpo.gc.ca/FM-GP/SDC-CPS/licence-permis-eng.htm) to guide users of the system in completing their licensing transactions. The Department also provides client support and assistance on how to use the system via e-mail at <u>fishing-peche@dfo-mpo.gc.ca</u> or by calling toll-free at 1-877-535-7307 (7:00 AM to 8:00 PM Eastern, Monday to Friday).

For more information on how to register and use the system, visit the Department's website <u>at the website address above</u>, or contact our client support.

#### 2. SPECIES

Rockfish (Sebastes sp.) and Longspine/Shortspine Thornyheads (Sebastolobus sp.) Halibut (Hippoglossus stenolepis) Lingcod (Ophiodon elongates) Spiny Dogfish (Squalus suckleyi) Sablefish (Anoplopoma fimbria) Skate (Rajidae) Sole and Flounder (Pleuronectiformes other than Hippoglossus stenolepis) Pacific cod (Gadus macrocephalus) Greenlings (Hexagrammos sp.)

#### 3. GEAR

Fishing under a category ZN is permitted to occur by hook and line gear, specifically longline, jig, and troll.

#### 4. **OPEN TIMES**

With the exception of those seasonal and permanent closures noted in this plan, or closures announced in-season, the Rockfish by Hook and Line (Outside ZN) fishery will be open from February 21, 2017 to February 20, 2018.

#### 5. FISHING AREAS

Subject to those closures listed in Section 9, the outside management areas include: Areas 1 to 11, 21, 23 to 27, 101 to 111, 121, 123 to 127, 130, 142 and Subarea 12-14. Areas and Subareas are described in the *Pacific Fishery Management Area Regulations, 2007*.

#### 6. LICENSING

#### 6.1. Licence Category

A commercial rockfish category ZN or a communal commercial category FZN licence is limited entry and party based.

#### 6.2. Licence Renewal Fees

The commercial rockfish licence renewal fee is \$100 annually. There is no annual licence renewal fee for communal commercial category FZN licenses.

#### 6.3. Licence Issuance

Renewal of a Category ZN licence and payment of the fees must be done on an annual basis to retain the privilege to be issued the licence in the future, regardless of whether or not fishing is carried out. Those category L licenses not renewed by February 20, 2018 will cease and licence issuance requests will be unable to be considered in future.

Prior to annual licence issuance of a communal commercial licence, licence eligibility holders are required to annually designate the fishing vessel to hold the licence. This must be done by navigating to the 'Submit a Request' menu selection within the National Online Licensing System (NOLS). Full instructions are available at: <u>http://www.dfo-mpo.gc.ca/fm-gp/sdc-cps/products-produits/request-demande-eng.htm</u>).

#### To avoid delays, please ensure the payment, vessel designation and option information is submitted all at the same time through the Submit a Request menu selection within the NOLS.

Vessels may not be designated with more than one 'Outside rockfish' licences during a season.

Prior to annual licence issuance, licence eligibility holders are required to:

a) Meet any Ministerial conditions placed on licence eligibility.

b) Indicate through the National Online Licensing System if you do not intend to harvest under the authority of the rockfish licence eligibility in 2017.

c) Ensure any conditions of the previous year's licence are met.

d) Designate a registered commercial fishing vessel that is eligible for any vessel based licence (i.e.) salmon, schedule II species, geoduck, Sablefish, Halibut, crab, shrimp by trawl and prawn and shrimp by trap, a valid communal commercial licence or a valid salmon category N licence through the National Online Licensing System. Designated vessels may not exceed the maximum vessel length (MVL) of the licence designated.

#### 6.4. Licence Options

The designated vessel may not exceed the Maximum Vessel Length (MVL) of the outside rockfish licence designated, even when an initial inside rockfish licence has already been designated; unless the option to not participate in the directed ZN fishery is made at the time of licence issuance.

Should the licence holder select the option to not participate in the directed ZN fishery, the designated vessel may exceed the MVL of the rockfish licence eligibility. The designated vessel will then reallocate rockfish quota to other licence eligibilities.

If the selection has been made to not participate in the directed rockfish fishery at the beginning of the season, the licence holder may choose to change to the option to participate at a later date, as long as the vessel meets all the length requirements, where applicable.

Option selection for each rockfish licence may be done by navigating to the 'Submit a Request' menu selection within the National Online Licensing System (NOLS). Full instructions are available at: <u>http://www.dfo-mpo.gc.ca/fm-gp/sdc-cps/products-produits/request-demande-eng.htm</u>).

#### 6.5. Licence Amendments

Prior to commencing to harvest under the authority of a rockfish licence the licence eligibility holder or an authorized representative must request and receive a 2017/2018 licence amendment from the Groundfish Management Unit.

Licence Amendment Request Forms and all applicable forms are available online at: http://www.pac.dfo-mpo.gc.ca/fm-gp/commercial/ground-fond/index-eng.html.

#### 6.6. Licence Documents

Rockfish licence documents are valid from the date of issue to February 20, 2018.

Replacements for lost or destroyed licence documents may be obtained by reprinting the licence documents through the licence holders account via the National Online Licensing System.

#### 6.7. Vessel Redesignations

Redesignation of rockfish licences is permitted at any time during the year, provided that all Conditions of Licence has been met (i.e. completion, submission and acceptance by GMU of logbooks).

The Application for Category Z Vessel Redesignation form is available online at <u>http://www.pac.dfo-mpo.gc.ca/fm-gp/licence-permis/licence-commercial-eng.html</u> or by contacting the PFLU by phone at 1-877-535-7307 or via e-mail at <u>fishing-peche@dfo-mpo.gc.ca</u>.

#### Prior to a redesignation being processed, licence eligibility holders must:

- Confirm that the conditions of licence have been met (e.g. log book or fish slips submitted, etc.) E.g. if a licence was issued on January 15th and a request to redesignate is received on March 10th then logs and sales slips are required to be submitted up to March 10th.
- Designate a registered Canadian commercial vessel. Ensure the designated vessel holds a vessel based licence eligibility (as listed above) and does not exceed the Maximum Vessel Length (MVL) of the licence eligibility to be redesignated.

Once the redesignation form has been completed, the form must be submitted through the 'Submit a Request' menu selection within the National Online Licensing System (NOLS). Full instructions are available at: <u>http://www.dfo-mpo.gc.ca/fm-gp/sdc-cps/products-produits/request-demande-eng.htm</u>).

#### 6.8. Licence Eligibility Nominations

Rockfish category ZN licence eligibilities may be nominated from one party to another. Licence eligibility holders may indicate their intention to no longer apply for a rockfish licence by completing a nomination form provided by Fisheries and Oceans Canada. Where such an intention is stated, the Minister may consider issuance of the licence to a person nominated by the previous licence eligibility holder.

The Nomination for Category Z Licence Eligibility form is available online at <u>http://www.pac.dfo-mpo.gc.ca/fm-gp/licence-permis/licence-commercial-eng.html</u> or by contacting the Pacific Fishery Licence Unit by phone at 1-877-535-7307 or via e-mail at <u>fishing-peche@dfo-mpo.gc.ca</u>.

Communal commercial rockfish category FZN licence eligibilities may not be nominated as these are allocated annually to First Nation groups.

#### 7. BAIT

Commercial fishers wishing to use licensed catch as bait may do so, with the exception of rockfish. All such catch must be accurately recorded in the Integrated Groundfish Fishing Log. Rockfish may not be used as bait, and must be retained and landed.

Octopus caught incidentally may be retained and used for bait under authority of a Rockfish licence eligibility, but cannot be landed and sold.

If a quota species is used as bait, the vessel will be assessed an average weight for that species as defined in Appendix 2 of the IFMP.

#### 8. **RESEARCH ALLOCATION**

To support rockfish research the Groundfish Hook and Line Sub Committee (GHLSC) has agreed to set aside five percent of the allocations for research purposes.

The following table indicates the 2017/2018 outside rockfish research allocation:

Species/Aggregate	Quota (tonnes)
Yelloweye rockfish	3.6
Quillback rockfish	5
Copper, China and Tiger rockfish	2
Silvergray rockfish	10
Canary rockfish	6
Redbanded rockfish	11
Rougheye rockfish	20
Shortraker rockfish	4
Yellowmouth rockfish	3
Yellowtail rockfish	2
Shortspine Thornyheads	1

## 9. ROCKFISH INDIVIDUAL TRANSFERABLE QUOTAS (ITQ)

#### 9.1. Annual ITQ Caps

#### 9.1.1. TAC Holdings Permanent Quota Caps

All ZN Outside licences will have annual ITQ caps for permanent quota. The total amount of permanent reallocations of quota may not exceed the quota caps listed below.

Species	Areas	TAC Holdings Cap (pounds)
	3C/D, 5A	1,329
	5B	688
	5C/D	742
Yelloweye rockfish	5E	860
Quillback rockfish	3C/D, 5A	2,488
	5B	1,629
	5C/D	1,824
	5E	371
Copper, China and	3C/D, 5A	1,401

Species	Areas	TAC Holdings Cap (pounds)
Tiger rockfish	5B	382
	5C/D	1,123
	5E	28
Canary rockfish	3C/D	1,071
	5A/B	1,831
	5C/D	848
	5E	885
Silvergray rockfish	3C/D	2,373
	5A/B	4,630
	5C/D	4,202
	5E	2,733
Shortraker rockfish	Coastwide	5,874
Redbanded rockfish	Coastwide	10,529
Rougheye rockfish	Coastwide	26,031
Shortspine Thornyhead	Coastwide	980
Big skate	Coastwide	300
Longnose skate	Coastwide	1,000

9.1.2. Licence Species Temporary and Permanent Quota Caps (Directed Species)

All ZN licences will have annual ITQ caps for some of their directed and nondirected catch. Temporary and permanent reallocations combined up to the species caps listed below will be a permitted.

Species	Areas	Licence Species Cap (pounds)
Canary rockfish	Coastwide	10,000
Redbanded rockfish	Coastwide	80,000
Rougheye rockfish	Coastwide	200,000
Silvergray rockfish	Coastwide	30,000
Shortraker rockfish	Coastwide	100,000
Shortspine	Coastwide	10,000
Thornyhead		
Quillback	Coastwide	35,000
China, Copper and	Coastwide	15,000
Tiger rockfish		
Yelloweye rockfish	Coastwide	10,000

Species	Areas	Licence Species Cap (pounds)
Dogfish	Coastwide	100,000
Sablefish	Coastwide	15,000
Big skate	Coastwide	10,000
Longnose	Coastwide	10,000

9.1.3. Quota Holdings Caps (Non-Directed Species)

Species	Areas	Quota Landings Cap (pounds)				
Halibut	Coastwide	7,500	10,000	15,000	20,000	30,000
		lbs if <	lbs if	lbs if	lbs if >	lbs if >
		20,000	between	between	60,000	100,000
		lbs of	20,000-	40,000-	lbs of	lbs of
		quota	40,000	60,000	quota	quota
		rockfish	lbs of	lbs. of	rockfish	rockfish
		landed	quota	quota	landed	landed
			rockfish	rockfish		
			landed	landed		
Lingcod	Coastwide	7,500	10,000	15,000	20,000	25,000
		lbs if <	lbs if	lbs if	lbs if	lbs if >
		8,000	between	between	between	60,000
		lbs of	8,000-	20,000-	40,000-	lbs of
		quota	20,000	40,000	60,000	quota
		rockfish	lbs of	lbs of	lbs of	rockfish
		landed	quota	quota	quota	landed
			rockfish	rockfish	rockfish	
			landed	landed	landed	
Sablefish	Coastwide	5,000	10,000	15,000		
		lbs if <	lbs if	lbs if >		
		20,000	between	40,000		
		lbs of	20,000-	lbs of		
		quota	40,000	quota		
		rockfish	lbs of	rockfish		
		landed	quota	landed		
			rockfish			
			landed		J	

9.1.4. Quota Landings Caps (Non-Directed Species)

## 9.2. Trip Limits

For some species of groundfish caught while fishing Rockfish by Hook and Line (Outside ZN) fishery there will be trip limits:

Species	Trip Limit (pounds)				
Black Rockfish	1,000	1,000			
Kelp Greenlings	500				
Other Rockfish	5,000				
Pacific Cod	500				
Sole and Flounder	No limit				
Bocaccio	Landings (round weight) per trip may not exceed:				
	100 pounds 100 pounds plus 1% of the				
	where 10,000 amount of quota applicable				
	pounds or less rockfish landed in excess of				

Species	Trip Limit (pounds)		
	of quota applicable rockfish is	10,000 pounds, to a maximum of 600 pounds of Bocaccio	
	landed		

#### 9.3. Fishing Restrictions for ITQ Excess Overage

Licences that exceed their total directed or non-directed species ITQ holdings by area by more than 30% or 100 pounds (whichever is greater) will be restricted from further fishing activity for the remainder of the fishing year, or until such time that sufficient ITQ is reallocated to the licence to cover any overages. Licences with catch that exceeds their annual ITQ species caps will be restricted from fishing for the remainder of the fishing season.

Licenses that do not reconcile excess overages by February 20, 2018, will carry excess overages into the new season (see section 7.6.2). If a licence remains in excess overage following initial allocations of ITQ, the licence will be restricted from fishing until temporary reallocations for the 2017/2018 season are processed in mid-March, 2017.

#### 9.4. Reallocation of Directed and Non-Directed Species ITQ

The following guidelines for the reallocation of directed and non-directed species ITQ will be in effect for the 2017/2018 ZN fishery.

- 9.4.1. Subject to annual ITQ caps and sector caps, upon application, licence eligibility holders will be permitted to make unlimited temporary reallocations of directed and non-directed species ITQs. A "Temporary Reallocation Request for Integrated Groundfish Fisheries" form must be completed and submitted to the GMU and, if approved, a licence amendment will be issued to reflect new ITQ amounts. The most current licence amendment must be onboard when fishing.
- 9.4.2. The 2017/2018 ZN licence must be issued prior to any ITQ being reallocated.
- 9.4.3. Request for temporary reallocation requests for the 2017/2018 season must be received by 16:00 hours Pacific Time on February 20, 2018 in order to be processed.
- 9.4.4. For permanent ITQ reallocations, licence eligibility holder(s) of record must complete and sign a "Permanent Reallocation Request for Integrated Groundfish Fisheries." For temporary reallocations of ITQ only one licence eligibility holder is required to sign the "Temporary Reallocation Request for Integrated Groundfish Fisheries" form.
- 9.4.5. Requests for permanent reallocation of ITQ must be received by 16:00 hours local time on February 2, 2018 in order to be processed.
- 9.4.6. Permanent reallocations of ITQ will be expressed as a percentage of the TAC, and will be added to the receiving licence eligibility's percentage of the TAC.

- 9.4.7. ITQ that has already been caught or deemed "fished" cannot be reallocated.
- 9.4.8. The minimum quantity of ITQ that may be reallocated is one pound.
- 9.4.9. Temporary reallocations are only valid for the current fishing season.
- 9.4.10. Reallocations for the 2017/2018 season will not be processed until 8:00 hours local time March 15, 2018.

#### 9.5. Rules for Carryover of ITQ Overage and Underage

9.5.1. Carryover of Directed and Non-Directed Species ITQ Underage

Licences will be permitted to carryover uncaught ITQ up to 30% of their total directed or non-directed species (except Sablefish and dogfish) ITQ by area at the end of the 2017/2018 fishing season. This amount includes any reallocations made during the year. This underage poundage will be added to the licence's ITQ holdings in 2018/2019. Any amount above the 30% will be forgone.

For Sablefish, licences will be permitted to carryover uncaught ITQ up to 15% of their Sablefish ITQ by area at the end of the 2017/2018 fishing season. This amount includes any reallocations made during the year. This underage poundage will be added to the licence's ITQ holdings in 2018/2019. Any amount above the 15% will be forgone.

For dogfish, licences will be permitted to carryover uncaught ITQ up to 10% of their dogfish ITQ by area at the end of the 2017/2018 fishing season. This amount includes any reallocations made during the year. This underage poundage will be added to the licence's ITQ holdings in 2018/2019. Any amount above the 10% will be forgone.

9.5.2. Carryover of Directed and Non-Directed Species ITQ Overage

A licence's catch may be up to 30% over the total directed or non-directed species ITQ (this amount includes any reallocations made during the year) or 100 pounds, whichever is greater. For the proper conservation and management of the resource, the amount of the overage will be deducted from the licence's ITQ in the 2018/2019fishing season and the overage will count against the annual ITQ caps for the following season.

#### **10. DUAL FISHING**

Dual fishing means fishing for commercial and First Nation Food, Social, and Ceremonial purposes on the same fishing trip. Dual fishing is authorized through licence conditions for commercial groundfish fisheries. Vessel masters considering dual fishing are responsible for reviewing their licence conditions to ensure they are aware of the dual fishing requirements.

Before hailing-out on a dual fishing trip, the vessel master must obtain a dual fishing designation certificate from a designating First Nation that has a communal licence authorizing the harvest of

groundfish. The designation certificate must contain all of the information set out in the conditions of licence. If any of the information is missing the designation certificate will not be considered valid and the vessel master cannot dual fish. A designation certificate template is available on the DFO website: <u>http://www.pac.dfo-mpo.gc.ca/fm-gp/commercial/ground-fond/index-eng.html</u>.

Aboriginal organizations may issue their own designation certificate as long as the required information is included.

When hailing-out, the vessel master must notify the hail service provider that they will be dual fishing, provide the name of the First Nation that issued the designation certificate, and provide the unique designation certificate identification number. The vessel master must carry the designation certificate on board the vessel at all times during the fishing trip.

All retained fish, including both commercial and FSC catch, must be recorded in the "retained" column of the Integrated Groundfish Fishing Logbook. Additionally, fish retained as FSC catch must be separated out and recorded by set and by species in the "comments" section of the Integrated Groundfish Fishing Logbook.

When hailing-in, the vessel master must provide an estimate, by species, of the weight of fish caught under the authority of the designation certificate. Unless the designating First Nation requests to have the FSC fish landed and validated at a different location, all fish from the trip must be landed at the same place and validated by a designated groundfish dockside observer. At the time of offload, the vessel master must provide a valid designation certificate to the dockside observer. If one is not provided, all catch from the trip will be considered commercial catch until the completion of a review by the Groundfish Management Unit and discussion with the vessel master. Furthermore, if FSC fish are landed at a different location than the commercial catch, an FSC validation record containing the verified weight and the number of pieces by species must be completed by a fisheries representative of the designating First Nation organization. The vessel master must obtain a copy of the FSC validation record and provide it to the designated groundfish dockside monitor at the time of the commercial offload.

#### 11. CLOSURES

#### 11.1. Rockfish Conservation Areas

Effective February 1, 2007 a suite of Rockfish Conservation Areas (RCAs) came into effect. Designation of the final 164 closed areas is a result of over three years of consultation with many stakeholders. Information on RCAs can be found on the Department's internet site at: <u>http://www.pac.dfo-mpo.gc.ca/fm-gp/maps-cartes/rca-acs/index-eng.htm</u>.

## 11.2. Hecate Strait and Queen Charlotte Sound Glass Sponge Reefs Marine Protected Areas

Commercial harvesters are reminded that fishing with demersal hook and line and trap gear is prohibited in the Marine Protected Area described below.

#### 11.2.1. Northern Reef Area

Those waters of subareas 105-2 and 106-1and is described as bounded by a series of rhumb lines drawn from a point:

commencing at	53°11'52.9" N	130°19'47.2" W
to a point at	53°09'22.0" N	130°18'53.0" W
to a point at	53°02'54.5" N	130°25'16.2" W
to a point at	53°03'06.9" N	130°30'35.6" W
to a point at	53°07'17.8" N	130°42'03.2" W
to a point at	53°07'44.5" N	130°46'26.5" W
to a point at	53°13'28.7" N	130°47'28.7" W
to a point at	53°19'20.0" N	130°54'24.2" W
to a point at	53°24'05.4" N	130°48'37.8" W
to a point at	53°23'40.7" N	130°42'52.2" W
to a point at	53°18'42.5" N	130°38'09.3" W
to a point at	53°15'20.6" N	130°33'01.3" W
then back to the point of commencement.		

#### 11.2.2. Central Reefs Area

Those waters of subareas 106-2, 107-1, and 107-2 and is described as bounded by a series of rhumb lines drawn from a point:

commencing at	52°00'24.4" N	129°14'12.6" W
to a point at	51°55'50.5" N	129°18'13.8" W
to a point at	51°51'32.5" N	129°36'37.4" W
to a point at	51°53'00.7" N	129°44'03.4" W
to a point at	52°05'14.1" N	129°36'14.1" W
to a point at	52°08'46.0" N	129°33'33.5" W
to a point at	52°15'42.6" N	129°44'12.3" W
to a point at	52°29'35.4" N	129°52'32.7" W
to a point at	52°32'05.4" N	129°53'06.2" W
to a point at	52°34'05.6" N	129°47'51.4" W
to a point at	52°25'42.7" N	129°35'12.2" W
to a point at	52°20'02.8" N	129°29'51.7" W
to a point at	52°09'52.3" N	129°25'29.5" W
then back to the point of commencement.		

#### 11.2.3. Southern Reef Area

Those waters of area 110 and is described as bounded by a series of rhumb lines drawn from a point:

commencing at	51°24'44.2" N	128°47'58.3" W
to a point at	51°18'32.5" N	128°40'35.6" W
to a point at	51°14'57.6" N	128°47'01.2" W
to a point at	51°14'33.9" N	128°55'45.5" W
to a point at	51°17'42.3" N	129°00'29.0" W
to a point at	51°19'24.5" N	129°00'53.6" W
then back to the point of commencement.		

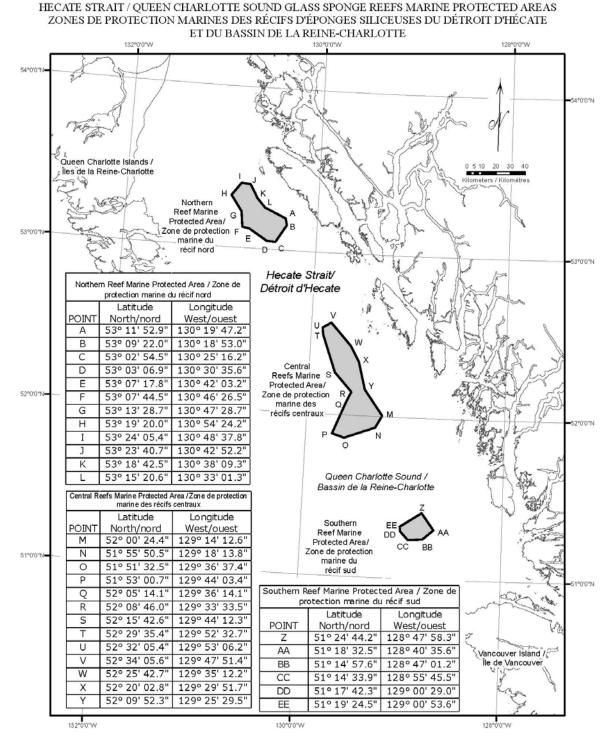


Figure 1. Hecate Strait and Queen Charlotte Sound Glass Sponge Reef Marine Protected Areas. Boundary coordinates are shown here in degrees-minutes-seconds (DMS-format), as per the format in the *Hecate Strait and Queen Charlotte Sound Glass Sponge Reef Marine Protected Areas Regulations*, 2017.

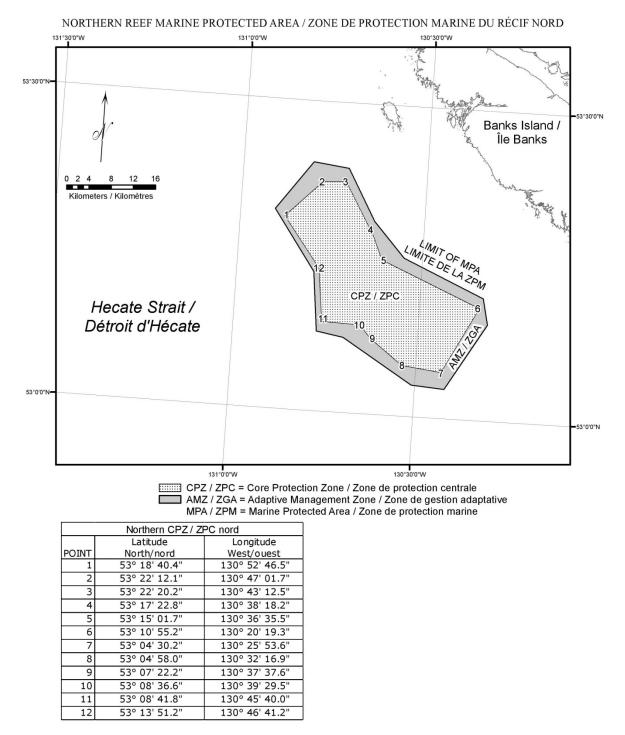
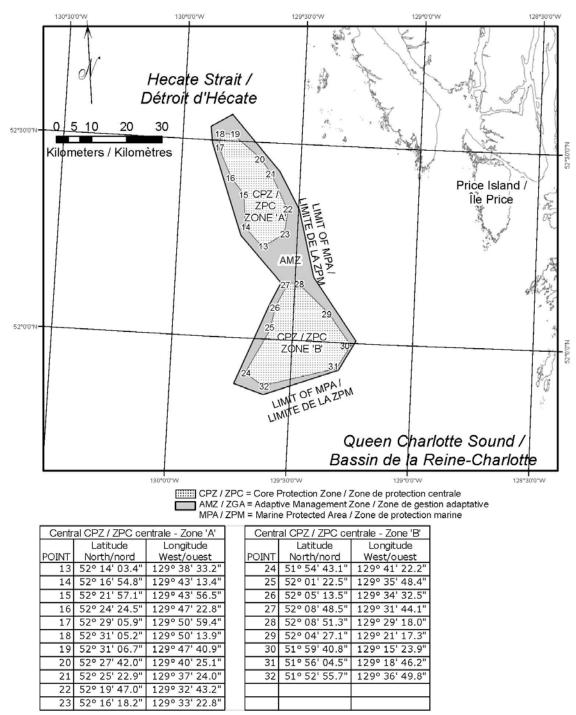


Figure 2. Northern Reef Marine Protected Area. Boundary coordinates are shown here in degrees-minutes-seconds (DMS-format), as per the format in the *Hecate Strait and Queen Charlotte Sound Glass Sponge Reef Marine Protected Areas Regulations*, 2017.



CENTRAL REEFS MARINE PROTECTED AREA / ZONE DE PROTECTION MARINE DES RÉCIFS CENTRAUX

Figure 3. Central Reefs Marine Protected Area. Boundary coordinates are shown here in degrees-minutes-seconds (DMS-format), as per the format in the *Hecate Strait and Queen Charlotte Sound Glass Sponge Reef Marine Protected Areas Regulations*, 2017.

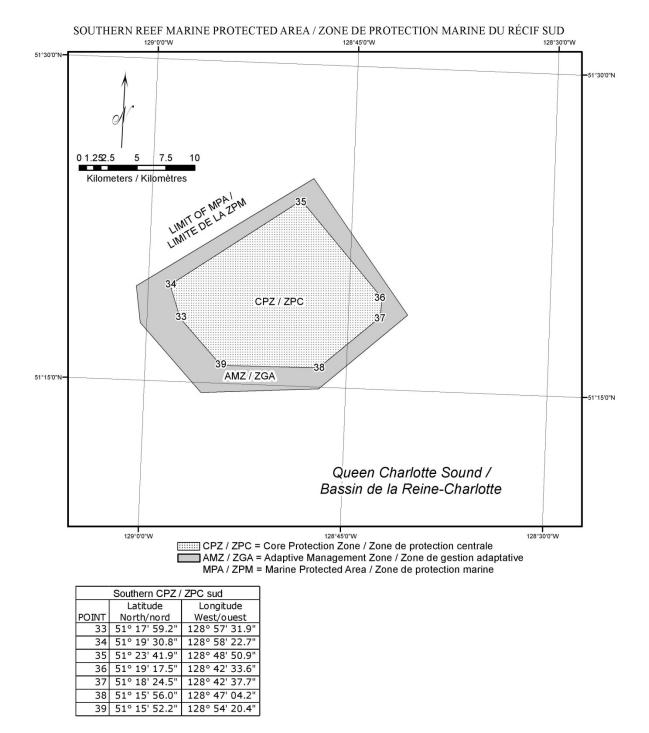


Figure 4. Southern Reef Marine Protected Area. Boundary coordinates are shown here in degrees-minutes-seconds (DMS-format), as per the format in the *Hecate Strait and Queen Charlotte Sound Glass Sponge Reef Marine Protected Areas Regulations*, 2017.

#### 11.3. Gwaii Haanas National Marine Conservation Area

Commercial and recreational fishers and harvesters are reminded that extraction of any kind (e.g., fishing, kelp harvest) is not permitted in the areas of the National Marine Conservation Area described below:

11.3.1. Burnaby Narrows

	Those waters of Subareas 2-13 and 2-16 inside a line:				
	commencing at	52°23.049 N	131°23.438 W		
	then east to	52°23.077 N	131°22.908 W		
	following the southern shoreline of Kat				
	Island east to	52°23.107 N	131°22.274 W		
	then east to	52°23.295 N	131°21.34 W		
	following the western shoreline of	50000 051 N	101000 500 M		
	Burnaby Island south to	52°20.951 N 52°20.733 N	131°20.509 W 131°21.072 W		
	then west to then north following the eastern shoreline				
	of commencement.	of Molesby Island	back to the point		
11.3.2.1	Louscoone Estuary				
	Those waters of Subareas 2-33 and 2-34 nd	orth of a line:			
	drawn from	52°11.836 N	131°15.658 W		
	then true east to	52°12.271 N	131°14.594 W		
11.3.3.1	Flamingo Estuary				
	Those waters of Subarea 2-37 north of a lin	ne:			
	drawn from	52°14.456 N	131°22.234 W		
	then southeast to	52°14.246 N	131°21.489 W		
11.3.4. (	Gowgaia Estuary				
	Those waters of Subarea 2-41 east of a line	2:			
	drawn from	52°24.944 N	131°32.138 W		
	then southeast to	52°24.238 N	131°32.024 W		
11.3.5.	Cape Saint James				
	Those waters of Subareas 2-19, 102-3, 130	-3 and 142-1 inside	a line:		
	commencing at	51°56.523 N	131°01.522 W		
	then southwest to	51°55.627 N	131°02.574 W		
	then southeast to	51°52.5 N	130°57.919 W		
	then south to	51°51.676 N	130°57.805 W		
	then southeast to	51°50.349 N	130°56.442 W		
	then northeast to	51°51.062 N	130°54.717 W		
	then north to	51°53.888 N	130°55.608 W		
	then northwest to	51°58.671 N	130°59.464 W		
	then west to	51°58.743 N	131°00.606 W		
	and then following the southern shore of Kungit Island to the point of				

commencement.

11.3.6. SGang Gwaay

Those waters of Subareas 2-31 and 142-1		
inside a 3 km radius from the centre		
point on Anthony Island located at:	52°05.655 N	131°13.178 W

For more background information on the National Marine Conservation Area please see IFMP section 8.2.

#### 11.4. Year-Round Closures

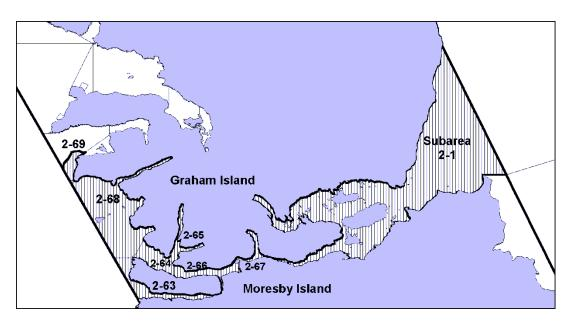
The following areas will be closed February 21, 2017 to February 20, 2018 to reduce harvesting pressure and provide improved access for First Nations food, social and ceremonial purposes.

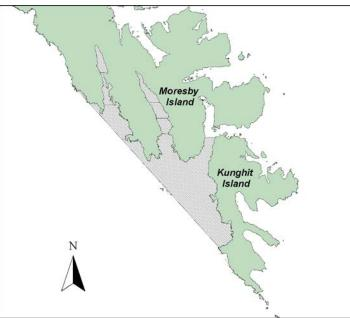
11.4.1. Haida Gwaii

Subareas 2-1, 2-31 to 2-37, 2-63 to 2-68; and that portion of Subarea 2-69 from Hunter Point to Fame Point shoreward of the coordinates laid out below. These areas are closed year round for all commercial groundfish fisheries. The intent of the closure is to reduce harvesting pressure on localized stocks of fish and to provide improved access for First Nations food, social and ceremonial purposes.

Subarea 2-69:

The portion of Subarea 2-69 inside a line:		
that begins at Fame Point	53°17.060' N	132°42.415' W
then to	53°17.060' N	132°43.800' W
then to	53°16.350' N	132°44.700' W
then abutting the boundary of 2-68	53°15.208' N	132°43.597' W
Then to Hunter Point	53°15.208' N	132°42.984' W



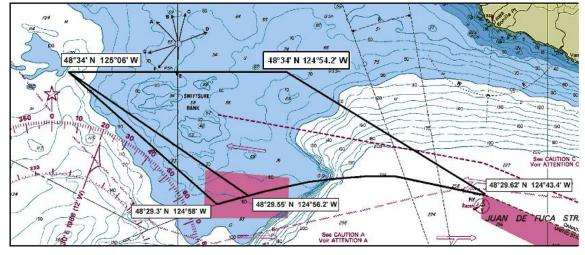


## 11.4.2. Swiftsure Commercial

Those portions of Subareas 121-1 and 121-2 inside a line:			
that begins at	48°34.0' N	125°06.0' W	
then true east to	48°34.0' N	124°54.2' W	
then to	48°29.62' N	124°43.4' W	
then following the International			
Boundary between Canada and the			
United States of America to	48°29.3' N	124°58.0' W	
then to the beginning point.			

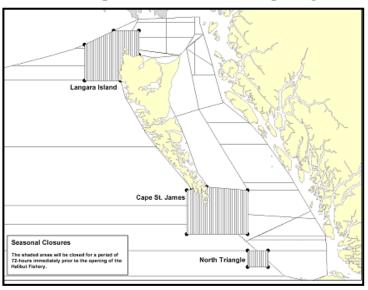
#### 11.4.3. Swiftsure Recreational

Those portions of Subareas 121-1 an	d 121-2 inside a lin	ie:
that begins at	48°34.0' N	125°06.0' W
then true east to	48°34.0' N	124°54.2' W
then to	48°29.62' N	124°43.4' W
then following the International		
Boundary between Canada and the		
United States of America to	48°29.55' N	124°56.2' W
then to the beginning point.		



#### **11.5.** Seasonal Closures

These closures go into effect 72 hours prior to the halibut opening each year for all commercial hook and line fishing vessels. Their intent is to ensure a fair and orderly opening for the Halibut fishery.



#### Coast-wide Map of 72-Hour "Halibut Opening" Closure

Those portions of Area 101 that are: east of the meridian passing through  $134^{\circ}00.0'$  west longitude; west of the meridian passing through  $132^{\circ}40.0'$  west longitude; and south of the parallel passing through  $54^{\circ}30.0'$  north latitude.

Those portions of Subareas	102-2, 102-3, 108-2, 130-2	, 130-3 and 142-1 that are
inside a line that:		
that begins at	52°11.0' N	131°22.16' W
then westerly to	52°10.0' N	131°30.0' W
then true south to	51°30.0' N	131°30.0' W
then true east to	51°30.0' N	130°00.0' W
then true north to	52°10.0' N	130°00.0' W
then westerly to	52°13.0' N	131°00.3' W
-		

Those portions of Area 111 a	and Subarea 130-1 that lie i	nside a line that:
begins at	51°15.0' N	130°00.0' W
then true east to	51°15.0' N	129°30.0' W
then true south to	51°00.0' N	129°30.0' W
then true west to	51°00.0' N	130°00.0' W
then true north to the beginn	ing point.	

#### TABLE OF CONTENTS

1.	MANA	GEMENT UPDATES & CHANGES FOR 2017/2018	4
	1.1.	In-Season Changes/Updates	4
	1.2.	Halibut landing requirements	4
	1.3.	Canary Rockfish TAC	4
	1.4.	Implementation of Hecate Strait and Queen Charlotte Sound Glass Sponge Reef MF	PAs
	1.5.	Outside Yelloweye Rockfish rebuilding	4
	1.6.	National Online Licensing System (NOLS) Client Support - Licensing Services	5
2.	SPECIE	S	5
3.	GEAR.		6
4.	QUOTA	AS AND OPEN TIMES	6
	4.1.	Open Times	6
	4.2.	Fishing Areas	6
	4.3.	Commercial and Recreational Total Allowable Catch	7
5.	LICENS	SING	8
	5.1.	Licence Category	8
	5.2.	Licence Renewal Fees	8
	5.3.	Licence Issuance	8
	5.4.	Licence Amendment	9
	5.5.	Licence Documents	9
	5.6.	Vessel Replacement	9
	5.7.	Temporary Vessel Replacement	10
6.	SECTO	R RULES	11
	6.1.	4B (Strait of Georgia) Halibut Fishery	11
	6.2.	Rockfish ITQ	12
	6.3.	Annual ITQ Caps	12
	6.4.	Trip Limits	14
	6.5.	Fishing Restriction for exceeding an ITQ	15
	6.6.	Reallocation of Directed and Non-Directed Species ITQ	15
	6.7.	Rules for Carryover of Quota Overage and Underage	16
7.	BAIT		17
8.	COMBI	NED HALIBUT AND SABLEFISH FISHING	17
9.	DUAL I	FISHING	18
10.	RECRE	ATIONAL FISHING	19
11.	CLOSU	RES	19
	11.1.	General	19
	11.2.	Rockfish Conservation Areas	21
	11.3.	Hecate Strait and Queen Charlotte Sound Glass Sponge Reefs Marine Protected Are	eas
	11.4.	Gwaii Haanas National Marine Conservation Area	
	11.5.	Seasonal Closures	

21

#### 21-Feb-2017

Version 1.0

21-Feb-2017

Version 1.0

## THIS PAGE INTENTIONALLY BLANK

## 1. MANAGEMENT UPDATES & CHANGES FOR 2017/2018

## 1.1. In-Season Changes/Updates

In-season updates are available on the Fishery Notice website at: <u>http://www-ops2.pac.dfo-mpo.gc.ca/xnet/content/fns/index.cfm?pg=search\_options&lang=en&id=commercial</u>.

In-season Sector Catch and Sector Cap summaries are updated daily and can be found at: <u>http://www.pac.dfo-mpo.gc.ca/fm-gp/commercial/ground-fond/index-eng.htm</u>

## 1.2. Halibut landing requirements

Based on discussions with the International Pacific Halibut Commission to ensure an accurate accounting of total landed mortality, new landing requirements have been implemented for Pacific Halibut. Where commercially caught Pacific Halibut is landed fresh, all Pacific Halibut catch shall be landed head-on. Where commercially caught Pacific Halibut is landed frozen, Pacific Halibut catch shall be landed head-on or head-off. All catch may continue to be landed dressed.

## **1.3.** Canary Rockfish TAC

Based on updated information, application of DFO's *Fishery Decision-Making Framework Incorporating the Precautionary Approach*, and consultation with interested parties, the total allowable catch (TACs) has increased for Canary rockfish.

## 1.4. Implementation of Hecate Strait and Queen Charlotte Sound Glass Sponge Reef MPAs

The Hecate Strait and Queen Charlotte Sound Glass Sponge Reefs Marine Protected Areas have been established to conserve the biological diversity, structural habitat, and ecosystem function of three glass sponge reefs located between Haida Gwaii and the mainland of British Columbia in Hecate Strait and Queen Charlotte Sound. Fisheries closures in these MPA's will take effect on February 21, 2017. The Core Protection Zones will be closed to all fishing activity. The Adaptive Management Zone and Vertical Adaptive Management Zone will be closed to all bottom contact gear and midwater trawl. The Vertical Adaptive Management Zone allows for specified gear types only (midwater hook and line, seine and gillnet).

## 1.5. Outside Yelloweye Rockfish rebuilding

Based on updated science information, application of DFO's *Fishery Decision-Making Framework Incorporating the Precautionary Approach*, and consultation with interested parties, the

Department is pursuing catch reductions for the outside population of Yelloweye Rockfish in Groundfish Management Areas 3 and 5.

The Department will review the efficacy of catch reduction measures at the end of each fishing season and consider any additional measures necessary to support stock rebuilding. Please refer to conditions of licence and this harvest plan for further information.

## **1.6.** National Online Licensing System (NOLS) Client Support - Licensing Services

All fish harvesters/Licence Holders/vessel owners are now required to use the National Online Licensing System (NOLS) to view, pay for and print their commercial fishing licences, licence conditions and/or receipts.

Training materials, including step-by-step guides and a detailed user training manual, are available online (<u>http://www.dfo-mpo.gc.ca/FM-GP/SDC-CPS/licence-permis-eng.htm</u>) to guide users of the system in completing their licensing transactions. The Department also provides client support and assistance on how to use the system via e-mail at <u>fishing-peche@dfo-mpo.gc.ca</u> or by calling toll-free at 1-877-535-7307 (7:00 AM to 8:00 PM Eastern, Monday to Friday).

For more information on how to register and use the system, visit the Department's website at the address above, or contact our client support.

## 2. SPECIES

The following species are permitted to be retained under Part 1 and Schedule II, Part 2 of a valid Halibut licence eligibility with the appropriate amendment.

Halibut (*Hippoglossus stenolepis*)

Rockfish (Sebastes spp. and Sebastolobus spp.)

Lingcod (Ophiodon elongates)

Spiny Dogfish (Squalus suckleyi)

Sablefish (Anoplopoma fimbria) Skate (Rajidae) Sole and Flounder (Pleuronectiformes, other than Hippoglossus stenolepis) Pacific cod (Gadus macrocephalus)

## 3. GEAR

Hook and line gear.

No longline gear shall be left set and/or unattended during a vessel's return to port. Vessel masters shall retrieve, and have on board, all longline gear prior to delivering their catch to port.

## 4. QUOTAS AND OPEN TIMES

#### 4.1. Open Times

The 2017 Halibut fishery will commence at 12:00 hours, March 11, 2017 and will close at 12:00 hours, November 7, 2017. Following the closure of the fishery, all fish caught under the authority of a Halibut licence eligibility, must be landed and validated by a DFO-designated groundfish dockside observer no later than 12:00 hours, November 14, 2017.

To allow an orderly opening for the 2017 Pacific Halibut season, variation orders are issued to close three areas (Langara Island, Cape St. James, and North Triangle) for 72 hours prior to the opening of the Pacific Halibut season. The variation orders close the fisheries for Skate, Sole, Flounder and Spiny Dogfish by Hook and Line, Pacific Cod by Hook and Line, Rockfish by Hook and Line, and Sablefish by Longline. Please review all variation orders prior to fishing.

The retention of Lingcod by hook and line gear will be permitted from 00:01 April 1, 2017 to 23:59 hours November 14, 2017. Accordingly, all Lingcod must be landed and validated by a DFO-designated groundfish dockside observer no later than 23:59 hours, November 21, 2017.

#### 4.2. Fishing Areas

Subject to closures described in section 11 of this harvest plan and variation orders, the waters in which commercial Halibut fishing is permitted to be carried out are:

Areas 1 to 11, 21, 23 to 27, 101 to 111, 121, 123 to 127, 130, 142, Subarea 12-14, (Groundfish Management Areas 3C, 3D, 5A, 5B, 5C, 5D, and 5E).

To harvest Pacific Halibut in subareas 12-1 to 12-13, 12-15 to 12-48, 19-3 to 19-5 and Area 20 (Groundfish Management Area 4B), an amendment to the Halibut conditions of licence is required from the Halibut Coordinator; please see section 6.1 of this harvest plan.

Subject to variations orders, while fishing only under authority of a Halibut licence eligibility legal-sized Sablefish may be retained from any area or subarea open to fishing under the authority of a Halibut commercial licence eligibility, except Groundfish Management Area 4B.

When hailed out on a combination Halibut and Sablefish trip, a vessel can only fish in areas open to directed Sablefish fishing (see section 8 of this harvest plan).

## 4.3. Commercial and Recreational Total Allowable Catch

For 2017, the International Pacific Halibut Commission (IPHC) recommended a Canadian commercial and recreational catch limit of 3,379.27 tonnes (all Halibut weights are fresh, dressed, head-off weight) for IPHC regulatory area 2B, Canada's Pacific waters.

For commercial/recreational allocation purposes, the total allowable catch (TAC) was adjusted to 3,500.12 tonnes to include recreational wastage, and commercial wastage of fish over 66 cm in length from the previous year (totalling 120.85 tonnes). Wastage is defined as the incidental mortality from the directed fisheries due to regulatory discards, mandatory or voluntary release of halibut, and from lost or abandoned fishing gear. The amount of commercial and recreational wastage is estimated annually via the IPHC stock assessment process. The adjusted TAC is allocated between the commercial (85%) and the recreational (15%) fisheries, and the commercial and recreational allocations, respectively.

Section 10 of the Fisheries Act permits the Minister of Fisheries and Oceans to allocate fish for the purpose of financing scientific and fisheries management activities. In 2017, up to 27.22 tonnes of Halibut has been notionally allocated from the commercial TAC to support (1) a synoptic longline survey, and (2) an additional technician on the IPHC setline survey in IPHC regulatory area 2B through a joint project agreement between the Pacific Halibut Management Association of BC and the Department.

Food, Social, and Ceremonial*	183.71 tonnes	405,000 pounds
Use of Fish allocation for longline synoptic survey and IPHC survey technician	27.22 tonnes	60,000 pounds
Commercial TAC **	2,844.92 tonnes	6,271,971 pounds
Recreational TAC	507.13 tonnes	1,118,029 pounds

In 2017 the Halibut TAC (fresh, dressed, head-off weight) has been allocated as:

Total Allowable Catch ***	3,563.97 tonnes	7,855,000 pounds

\* Excludes treaty allocations relinquished from the commercial TAC totalling 13.90 tonnes.

\*\* Includes treaty allocations relinquished from the commercial TAC totalling 13.90 tonnes. These treaty allocations are not available to the commercial fishery.

\*\*\* Excludes carryover of overages and underages from the previous season (see section 6.7 of this harvest plan). Excludes permitted Halibut mortality from the groundfish Trawl fishery (see appendix 8 of the IFMP).

## 5. LICENSING

#### 5.1. Licence Category

A commercial Halibut (category L) or communal commercial Halibut (category FL) licence eligibility is required to participate in the directed commercial Pacific Halibut fishery.

Category L Halibut eligibilities are limited entry and vessel-based. Category FL eligibilities are limited entry and party-based; a First Nations group is the licence eligibility holder and the eligibility must be designated to a commercially registered fishing vessel that meets established length restrictions.

Vessels authorized to fish under the authority of a Halibut licence eligibility are also permitted to catch and retain other groundfish species by hook and line gear as outlined in conditions of licence. These vessels are also permitted to catch and retain species described in Schedule II, Part 2 of the *Pacific Fishery Regulations*, 1993, catch and retain other groundfish species, transport non-groundfish species caught by other vessels and be designated to fish under the authority of a category Z licence.

## 5.2. Licence Renewal Fees

The commercial Halibut licence renewal fee is based on the following formula: \$310 multiplied by the number of tonnes of Halibut initially allocated to the licence eligibility, less 40 percent of that product, up to a maximum reduction of \$1000. There is no annual licence renewal fee for communal commercial category FL licences.

#### 5.3. Licence Issuance

Renewal of a category L licence and payment of the fees must be done on an annual basis to retain the privilege to be issued the licence in the future, regardless of whether or not fishing is carried out. Those category L licenses not renewed by February 20, 2018 will cease and licence issuance requests will be unable to be considered in future.

Prior to annual licence issuance of a communal commercial licence, licence eligibility holders are required to annually designate the fishing vessel to hold the licence. This must be done by navigating to the 'Submit a Request' menu selection within the National Online Licensing System (NOLS). Full instructions are available at: <u>http://www.dfo-mpo.gc.ca/fm-gp/sdc-cps/products-produits/request-demande-eng.htm</u>).

Prior to annual licence issuance, vessel owners/licence eligibility holders are required to:

a) Meet any Ministerial conditions placed on the licence eligibility.

b) Ensure any conditions of the previous year's licence are met.

#### 5.4. Licence Amendment

The Halibut licence eligibility must be issued prior to the processing of a request for licence amendment or reallocation of ITQ. The vessel owner/master must have on board a valid Halibut licence amendment prior to fishing.

This amendment outlines the total amount of fish by species that the vessel can land for the fishing season. Without this amendment the vessel is not permitted to catch, retain or land any fish.

A "Request for Licence Amendment" must be completed by the vessel owner/licence eligibility holder or the designated agent and faxed to the Groundfish Management Unit at (604) 666-8525. Request forms and all other applicable forms are available online at: <u>http://www.pac.dfo-mpo.gc.ca/fm-gp/commercial/ground-fond/form-eng.htm</u>

## 5.5. Licence Documents

Halibut licence eligibilities are valid from the date of issue to February 20, 2018.

Replacements for lost or destroyed licence documents may be obtained by reprinting the licence documents through the NOLS.

#### 5.6. Vessel Replacement

The owner(s) of a category L licensed Halibut vessel may make an application to replace the commercial fishing vessel. Both the replacement vessel and the vessel being replaced must have a survey on file with the Pacific Fishery Licence Unit (PFLU) or submitted with the vessel replacement application. Vessels must be surveyed according to the Department guidelines.

Communal commercial licenses are not eligible for vessel replacement as the licence eligibility is party based.

A single category L Halibut licence eligibility may be placed on a vessel that does not hold another vessel based licence eligibility up to the overall length (OAL) of the original vessel, the vessel licensed as at January 31, 1993.

A single category L Halibut licence eligibility may be placed on a vessel doe holds another vessel based licence eligibility, up to the maximum vessel length (MVL) of the Halibut licence eligibility; the MVL being the length of the original vessel licensed as at January 31, 1993, plus 25 feet.

A category L Halibut licence eligibility may be separated from other licence eligibilities and placed on a vessel that does not exceed the MVL, as long as the replacing vessel holds another vessel-based licence eligibility with Schedule II species privileges.

In circumstances where the intention is to make the category L licence eligibility a standalone licence and the replacing vessel has a category C, Schedule II species licence eligibility, the C licence eligibility is relinquished (permanently retired), except when the placement is temporary, then the C licence eligibility is held until the Halibut licence eligibility is permanently placed on a vessel. The option of relinquishing a schedule II species licence may only be utilized when it is the intention to separate a halibut licence from a married situation in order to become a standalone halibut licence.

When a Schedule II licence eligibility is relinquished from a vessel with an OAL less than the MVL but greater than the OAL of the vessel licensed as at January 31, 1993, in future, the licence eligibility may be placed on an unlicensed vessel up to the OAL of the vessel that relinquished the C licence eligibility. There is no change to the MVL for the Halibut licence eligibility.

A category L Halibut licence eligibility held on a vessel, in combination with another vessel based licence, may be placed on a vessel that does not exceed the MVL, so long as it is within the vessel replacement rules associated with the another vessel based licence also being replaced.

Vessels may hold more than one Halibut licence eligibility in a year, but not at the same time.

Vessels may not fish Halibut under the authority of more than one licence eligibility a year.

When vessel owners wish to swap two married Halibut licence eligibilities, neither licence may exceed the MVL assigned to the licence eligibility.

Vessel owners wishing to request a permanent or temporary vessel replacement for a commercial Halibut licence eligibilities must apply to a PFLU.

## 5.7. Temporary Vessel Replacement

The temporary placement of category L Halibut licence eligibilities is only allowed when the vessel to be replaced becomes a total loss.

Temporary replacement vessels may not have harvested Halibut in the current fishing year and may not exceed the MVL of the category L licence eligibility.

If a category L Halibut licence eligibility is temporarily split from other vessel licence eligibilities, the remaining eligibilities may not be placed on a third vessel.

For further information on vessel replacement policies, please contact a PFLU by telephone at 1-877-535-7307 or email at fishing-peche@dfo-mpo.gc.ca.

## 6. SECTOR RULES

## 6.1. 4B (Strait of Georgia) Halibut Fishery

Vessels participating in a directed Halibut fishery in area 4B are accountable for all species and are responsible for any Pacific Halibut, Spiny Dogfish, Yelloweye rockfish, and Quillback rockfish, and Copper, China and Tiger rockfish caught while fishing area 4B.

A non-transferable allocation of Yelloweye rockfish is provided to vessels who apply to fish Halibut in area 4B waters, thus area 4B fishers are not required to acquire quota to cover the catch of Yelloweye. However, vessels are restricted to annual caps of 200 pounds (round weight) of Yelloweye in area 4B.

Subject to variation orders, while fishing under authority of a Halibut licence legal-sized Sablefish may not be retained from Groundfish Management Area 4B.

No vessel may hold quota holdings in excess of the annual ITQ caps.

Species	Areas	Licence Species Cap (fresh, round pounds)
Quillback rockfish	4B	178
Copper, China, and Tiger rockfish	4B	22
Dogfish	4B	1,000

## 6.1.1. Licence Species Temporary Quota Caps

Vessels fishing Halibut in 4B are subject to trip limits for:

- (1) Canary rockfish, Silvergray rockfish, Redbanded rockfish, Rougheye rockfish, Shortraker rockfish, Shortspine thornyheads, and other rockfish (as set out in Appendix 1 of the commercial Halibut conditions of licence): the quantity of rockfish landed shall not exceed 50 pounds (23 kg) (fresh, round pounds).
- (2) Lingcod caught and retained from areas 12-1 to 12-13, and 12-15 to 12-48, in any one fishing trip shall not exceed 400 pounds (181 kg) (fresh, round pounds). Lingcod may not be retained from any other area.

The Department will closely monitor the fishing activity in the 4B area, and if the Yelloweye TAC for Area 4B is reached, the fishery in this area will be closed. Once individual vessels have reached their annual limits they will be restricted from further directed Halibut fishing in Area 4B for the remainder of the season.

Those vessels wishing to participate in this fishery are required to apply for an amendment to the Halibut conditions of licence by contacting the Halibut Coordinator.

## 6.2. Rockfish ITQ

Each Halibut licence eligibility is allocated ITQ by area for the following rockfish species: Yelloweye, Quillback, Copper, China and Tiger, Canary, Silvergray, Rougheye, Redbanded, Shortraker, and Shortspine Thornyhead. Rockfish ITQ are calculated by multiplying the Halibut sector's species' area TAC by a licence eligibility's Halibut permanent ITQ percentage at the start of the season (before any Halibut overage/underage is added). Rockfish ITQ will be subject to temporary reallocation guidelines and ITQ caps outlined below.

## 6.3. Annual ITQ Caps

All Halibut licence eligibilities are subject to annual ITQ caps for directed and non-directed species. Temporary reallocations of ITQ, up to the ITQ caps listed below, will be permitted. No vessel may hold quota holdings in excess of the annual ITQ caps. Note: please see section 6.1.1 of this appendix for quota caps applicable to area 4B.

Species	Areas	Licence Species Cap (fresh, round pounds)
Rougheye rockfish	Coastwide	60,000

## 6.3.1. Licence Species Temporary Quota Caps

Quillback rockfish	Coastwide	8,000
Copper, China and Tiger rockfish (total)	Coastwide	2,000
Silvergray rockfish	Coastwide	8,000
Canary rockfish	Coastwide	3,500
Shortspine Thornyhead	Coastwide	16,000
Lingcod	Coastwide	30,000
Redbanded rockfish	Coastwide	24,000
Shortraker rockfish	Coastwide	20,000
Yelloweye rockfish	Coastwide	62,720
Longnose Skate	Coastwide	5,561
Big Skate	Coastwide	5,000

## 6.3.2. Licence Species Permanent Quota Caps

Species	Areas	Licence Species Cap (fresh, round pounds)
Longnose Skate	Coastwide	5,561
Big Skate	Coastwide	2,533

## 6.3.3. Quota Landings Temporary Quota Caps

Species Areas Quota Landings Caps (fresh, round po		Quota Landings Caps (fresh, round pounds)
Yelloweye Rockfish	Coastwide	Cap increases in 2,000 blocks up to 6,600, once a 2,000 block is caught
Shortraker rockfish	Coastwide	Up to 20,000 lbs may be caught.
Redbanded rockfish	Coastwide	Up to 24,000 lbs may be caught.
Rougheye rockfish	Coastwide	Up to 60,000 lbs may be caught.

Species	Areas	Quota Landi	Quota Landings Caps (fresh, round pounds)			
Shortspine thornyhead	Coastwide	Up to 16,000	Up to 16,000 lbs may be caught.			
Lingcod	Coastwide	Up to 30,000 lbs may be caught.				
Sablefish	Coastwide	4,180 if 0 < Halibut* landed < 15,680	8,360 if 15,680 < Halibut* landed < 31,360	12,540 if > 31,360 < Halibut* landed < 47,040	14,250 if > 47,040 < Halibut* landed < 62,720	

\*Fresh, dressed, head-off weight

Note: 15,680 = 0.25% of Commercial Halibut TAC; 31,360 = 0.5% of Commercial Halibut TAC; 47,040 = 0.75% of commercial Halibut TAC; 62,720 = 1.0% of commercial Halibut TAC

## 6.3.4. TAC Holdings Quota Caps

The maximum quantity of Halibut ITQ that can be held by a vessel is 1.0 percent of the season's TAC (including both permanent and temporary transfers, but not including any carryover of ITQ underage from the previous year). However, vessels that fished greater than 1.0% of the TAC in any year from 1993 to 1998 are allowed to hold quota up to their individual maximum. With the 2017/2018 commercial TAC of 2,844.92 tonnes (6,271,971 pounds), the maximum poundage that may be held in permanent and temporary quota by a vessel for 2017/2018 is 28.45 tonnes (62,720 pounds). Underages are excluded from the maximum TAC Holdings Quota Cap.

The minimum quantity of Halibut ITQ that must be held permanently by a vessel is 0.011494% of the commercial Halibut TAC. With the 2017/2018 commercial TAC of 2,844.92 tonnes (6,271,971 pounds), the minimum poundage that must be permanently held by a vessel for 2017/2018 is 0.33 tonnes (721 pounds). The minimum can be temporarily reallocated during the year.

## 6.4. Trip Limits

Trip limits for non-directed species of groundfish caught while fishing Halibut:

Species	Trip Limit (fresh, round pounds)
"Other Rockfish," as set out in Appendix 1 in the conditions of licence, including Bocaccio.	5,000 pounds

Species	Trip Limit (fresh, round pounds)	
Bocaccio	Landings (round weight) per trip may not exceed:	
	100 pounds where	100 pounds plus 1%
	10,000 pounds or lessof the amount ofof Halibut* is landedHalibut landed inexcess of 10,000pounds, to amaximum of 600	
		pounds of Bocaccio
Pacific cod	500 pounds	I
Sole and flounder	No limit	

\* Fresh, dressed, head-off weight

## 6.5. Fishing Restriction for exceeding an ITQ

Licence eligibilities that exceed their uncaught ITQ for Halibut as of the vessel's last trip by more than 10%, or 400 pounds, whichever is greater, are defined as being in excess overage. Licence eligibilities in excess overage will be restricted from further fishing activity for the remainder of the fishing year, or until such time that sufficient ITQ is reallocated to the licence eligibility to cover any overages.

Licence eligibilities that exceed their total ITQ by area for non-directed species by more than 30%, or 100 pounds, whichever is greater, are defined as being in a state of excess overage. Licence eligibilities in excess overage will be restricted from further fishing activity for the remainder of the fishing year, or until such time that sufficient ITQ is reallocated to the licence eligibility to cover any overages.

Licenses that do not reconcile overages by February 20, 2018, will carry overages into the new season (see section 6.7.3. of this harvest plan). If a licence eligibility remains in excess overage following initial allocations of ITQ, the licence eligibility will be restricted from fishing until temporary reallocations for the 2018/2019 season are processed in mid-March (see section 6.6.7 of this harvest plan).

## 6.6. Reallocation of Directed and Non-Directed Species ITQ

The following guidelines for the reallocation of directed and non-directed species ITQ are in effect for the 2017/2018 fishery.

- 6.6.1. Subject to annual ITQ caps and sector caps, upon application, licence eligibility holders will be permitted to make unlimited temporary reallocations of directed and non-directed species ITQs. A "Temporary Reallocation Request for Integrated Groundfish Fisheries" must be completed and submitted to the GMU and, if approved, a licence amendment will be issued to reflect new ITQ amounts. The most current licence amendment must be onboard when fishing.
- 6.6.2. For permanent Halibut ITQ reallocations, all vessel owners/licence eligibility holders on record must complete and sign a "Permanent Reallocation Request for Integrated Groundfish Fisheries." For temporary reallocations of ITQ only one owner or the licence eligibility holder is required to sign the "Temporary Reallocation Request for Integrated Groundfish Fisheries" form.
- 6.6.3. If the vessel owner is a company or First Nations group, only an authorized signing authority may sign the application. A copy of either a "Confirmation of Signing Authorities" or an "Amendment to Confirmation of Signing Authorities" listing the signing authorities must be on file with the GMU.
- 6.6.4. The 2017 Halibut licence eligibility must be issued prior to any ITQ being reallocated.
- 6.6.5. Requests for permanent reallocation of Halibut ITQ must be received by GMU by 16:00 hours local time on February 2, 2018 in order to be processed.
- 6.6.6. Requests for temporary reallocation of directed and non-directed species ITQ must be received by GMU by 16:00 hours local time on February 20, 2018 in order to be processed. Temporary reallocations of directed and non-directed species ITQ are only valid for the current fishing season.
- 6.6.7. Reallocations for the 2017/2018 season will not be processed until 8:00 hours local time March 15, 2017.
- 6.6.8. ITQ that has already been caught or deemed "fished" cannot be reallocated.
- 6.6.9. Permanent reallocations of ITQ will be expressed as a percentage of the TAC, and will be added to the receiving licence eligibility's percentage of the TAC.
- 6.6.10. The minimum quantity of ITQ that may be reallocated is one pound.
- 6.6.11. Temporary reallocations are only valid for the current fishing season.

## 6.7. Rules for Carryover of Quota Overage and Underage

6.7.1. Carryover of Directed Species ITQ Underage

Licence eligibilities with Halibut catch less than ITQ, including reallocations made during the year, will be permitted to carryover uncaught ITQ up to 10% of their total Halibut ITQ at the end of the fishing season. This equivalent poundage will be added to the licence ITQ in 2018/2019. Any amount above the 10% will be forgone.

## 6.7.2. Carryover of Non-Directed Species ITQ Underage

Licence eligibilities with non-directed species (except Sablefish and dogfish) catch less than ITQ, including reallocations made during the year, will be permitted to carryover uncaught ITQ up to 30% of their total non-directed species ITQ at the end of the fishing season. This equivalent poundage will be added to the licence ITQ in 2018/2019. Any amount above the 30% will be forgone.

Licence eligibilities with Sablefish catch less than ITQ, including reallocations made during the year, will be permitted to carryover uncaught ITQ up to 15% of their total Sablefish ITQ at the end of the fishing season. This equivalent poundage will be added to the licence ITQ in 2018/2019. Any amount above the 15% will be forgone.

Licence eligibilities with dogfish catch less than ITQ, including reallocations made during the year, will be permitted to carryover uncaught ITQ up to 10% of their total dogfish ITQ at the end of the fishing season. This equivalent poundage will be added to the licence ITQ in 2018/2019. Any amount above the 10% will be forgone.

## 6.7.3. Carryover of ITQ Overages

Licence eligibilities with catch in excess of ITQ, including reallocations made during the year, will have the overage deducted from the licence eligibility's ITQ in 2018/2019. ITQ to cover these overages will count against the ITQ caps during the season in which the ITQ is allocated to the licence eligibility.

## 7. BAIT

Commercial fishers wishing to use licensed catch as bait may do so, with the exception of rockfish. All such catch must be accurately recorded in the Integrated Groundfish Fishing Log. Rockfish may not be used as bait, and must be retained and landed.

Octopus caught incidentally may be retained and used for bait under authority of a Halibut licence eligibility, but cannot be landed and sold.

If a quota species is used as bait, the vessel will be assessed an average weight for that species as defined in Appendix 2 of the IFMP.

## 8. COMBINED HALIBUT AND SABLEFISH FISHING

Vessels conducting combined Halibut and Sablefish trips will be required to identify their intentions at the time of hail-out and will receive two hail-out numbers.

Those vessels conducting combination Halibut and Sablefish trips may assign directed and nondirected quota species catch to either their L licence eligibility or their K licence eligibility as long as they are within the quota caps for that fishery. This includes splitting catch for the same species between the two licence eligibility types if so desired. It is the responsibility of the vessel master at the time of offload to communicate this to the dockside observer. Trip limit allowances for quota species will be determined using the licence eligibility that the landed catch is assigned to. Trip limit allowances for all non-quota species will be determined using the Sablefish licence eligibility only.

If fishing on a combination trip the vessel may only fish in areas open to directed Sablefish fishing (see section 4.2 and section 11 of Appendix 7 for the waters in which commercial Sablefish fishing is permitted to occur).

## 9. DUAL FISHING

Dual fishing means fishing for commercial and First Nation Food, Social, and Ceremonial purposes on the same fishing trip. Dual fishing is authorized through licence conditions for commercial groundfish fisheries. Vessel masters considering dual fishing are responsible for reviewing their licence conditions to ensure they are aware of the dual fishing requirements.

Before hailing-out on a dual fishing trip, the vessel master must obtain a dual fishing designation certificate from a designating First Nation that has a communal licence authorizing the harvest of groundfish. The designation certificate must contain all of the information set out in the conditions of licence. If any of the information is missing the designation certificate will not be considered valid and the vessel master cannot dual fish.

A designation certificate template is available on the DFO website: <u>http://www.pac.dfo-</u> <u>mpo.gc.ca/fm-gp/commercial/ground-fond/index-eng.html</u>. Aboriginal organizations may issue their own designation certificate as long as the required information is included.

When hailing-out, the vessel master must notify the hail service provider that they will be dual fishing, provide the name of the First Nation that issued the designation certificate, and provide the unique designation certificate identification number. The vessel master must carry the designation certificate on board the vessel at all times during the fishing trip. The vessel master must record, by set and by species, the fish retrained under the authority of the designation certificate. This information must be recorded in the comments section and the retained column of the Integrated Groundfish Fishing Log.

All retained fish, including both commercial and FSC catch, must be recorded in the "retained" column of the Integrated Groundfish Fishing Logbook. Additionally, fish retained as FSC catch

must be separated out and recorded by set and by species in the "comments" section of the Integrated Groundfish Fishing Logbook.

When hailing-in, the vessel master must provide an estimate, by species, of the weight of fish caught under the authority of the designation certificate. Unless the designating First Nation requests to have the FSC fish landed and validated at a different location, all fish from the trip must be landed at the same place and validated by a designated groundfish dockside observer. At the time of offload, the vessel master must provide a valid designation certificate to the dockside observer. If one is not provided, all catch from the trip will be considered commercial catch until the completion of a review by the Groundfish Management Unit and discussion with the vessel master. Furthermore, if FSC fish are landed at a different location than the commercial catch, an FSC validation record containing the verified weight and the number of pieces by species must be completed by a fisheries representative of the designating First Nation organization. The vessel master must obtain a copy of the FSC validation record and provide it to the designated groundfish dockside monitor at the time of the commercial offload.

## 10. RECREATIONAL FISHING

Fish harvesters are reminded that under Section 14 of the *British Columbia Sport Fishing Regulations, 1996,* it is unlawful to have Halibut on board taken by sport fishing if there are any other fish on board the vessel destined for commercial sale.

## 11. CLOSURES

#### 11.1. General

11.1.1. Swiftsure

Those portions of Subareas 121-1 and 121-2 inside a line:

that begins at	48°34.00′ N	125°06.00' W
then true east to	48°34.00′ N	124°54.20' W
then to	48°29.62′ N	124°43.40' W
then following the International Boundary between Canada and the United States of America to		
America to	48°29.30' N	124°58.00' W

then to the beginning point.

11.1.2. Haida Gwaii

Subareas 2-1, 2-31 to 2-37, 2-63 to 2-68; and that portion of Subarea 2-69 from Hunter Point to Fame Point shoreward of the coordinates laid out below. These areas are closed

year round for all commercial groundfish fisheries. The intent of the closure is to reduce harvesting pressure on localized stocks of fish and to provide improved access for First Nations Food, Social, and Ceremonial purposes.

Subarea 2-69

The portion of Subarea 2-69 inside a line:

53°17.060' N	132°42.415′ W
53°17.060' N	132°43.800' W
53°16.350' N	132°44.700' W
53°15.208′ N	132°43.597' W
53°15.208′ N	132°42.984' W
	53°17.060' N 53°16.350' N 53°15.208' N

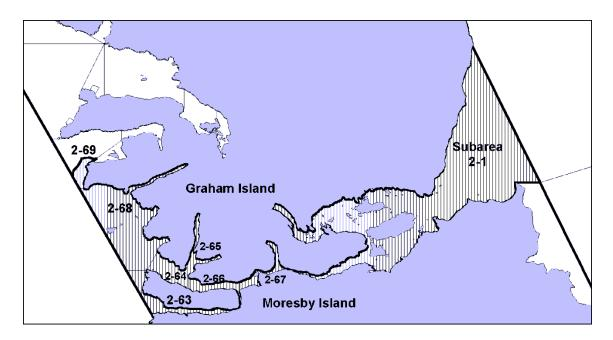


Figure 1. Haida Gwaii closed areas.

#### 21-Feb-2017

Version 1.0

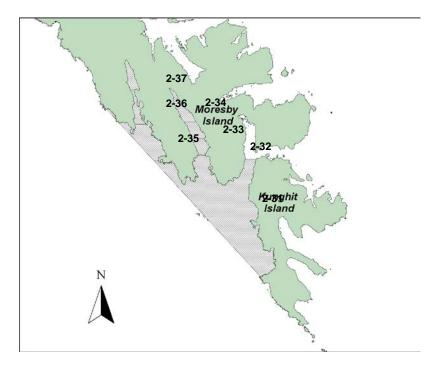


Figure 2. Haida Gwaii closed areas.

## 11.2. Rockfish Conservation Areas

Currently there are 164 Rockfish Conservation Areas (RCAs) in effect; these are outlined in the <u>Protecting British Columbia's Rockfish</u> booklet. These booklets can be downloaded from the DFO's internet site at: <u>http://www.pac.dfo-mpo.gc.ca/fm-gp/maps-cartes/rca-acs/index-eng.html</u>

## 11.3. Hecate Strait and Queen Charlotte Sound Glass Sponge Reefs Marine Protected Areas

Commercial harvesters are reminded that fishing with demersal hook and line, and trap gear is prohibited in the Marine Protected Area described below.

11.3.1. Northern Reef Area

Those waters of subareas 105-2 and 106-1 and is described as bounded by a series of rhumb lines drawn from a point:

commencing at	53º11'52.9" N	130º19'47.2" W
to a point at	53⁰09'22.0" N	130º18'53.0" W
to a point at	53º02'54.5" N	130º25'16.2" W
to a point at	53º03'06.9" N	130º30'35.6" W
to a point at	53⁰07'17.8" N	130º42'03.2" W

to a point at	53⁰07'44.5" N	130º46'26.5" W
to a point at	53º13'28.7" N	130º47'28.7" W
to a point at	53º19'20.0" N	130º54'24.2" W
to a point at	53º24'05.4" N	130º48'37.8" W
to a point at	53º23'40.7" N	130º42'52.2" W
to a point at	53º18'42.5" N	130º38'09.3" W
to a point at	53º15'20.6" N	130º33'01.3" W

then back to the point of commencement.

## 11.3.2. Central Reefs Area

Those waters of subareas 106-2, 107-1, and 107-2 and is described as bounded by a series of rhumb lines drawn from a point:

commencing at	52≌00'24.4" N	129º14'12.6" W
to a point at	51⁰55'50.5" N	129º18'13.8" W
to a point at	51⁰51'32.5" N	129º36'37.4" W
to a point at	51⁰53'00.7" N	129º44'03.4" W
to a point at	52⁰05'14.1" N	129º36'14.1" W
to a point at	52⁰08'46.0" N	129º33'33.5" W
to a point at	52º15'42.6" N	129º44'12.3" W
to a point at	52º29'35.4" N	129º52'32.7" W
to a point at	52º32'05.4" N	129º53'06.2" W
to a point at	52º34'05.6" N	129º47'51.4" W
to a point at	52º25'42.7" N	129º35'12.2" W
to a point at	52º20'02.8" N	129º29'51.7" W
to a point at	52⁰09'52.3" N	129º25'29.5" W

then back to the point of commencement.

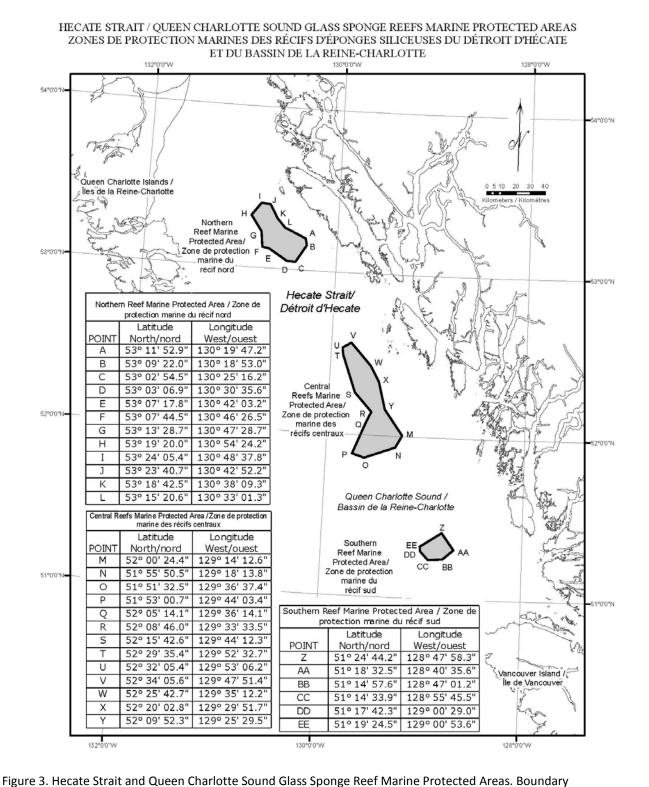
## 11.3.3. Southern Reef Area

## Version 1.0

Those waters of area 110 and is described as bounded by a series of rhumb lines drawn from a point:

commencing at	51º24'44.2" N	128º47'58.3" W
to a point at	51º18'32.5" N	128º40'35.6" W
to a point at	51º14'57.6" N	128º47'01.2" W
to a point at	51º14'33.9" N	128º55'45.5" W
to a point at	51º17'42.3" N	129º00'29.0" W
to a point at	51º19'24.5" N	129º00'53.6" W

then back to the point of commencement.



coordinates are shown here in degrees-minutes-seconds (DMS-format), as per the format in the Hecate Strait and

Queen Charlotte Sound Glass Sponge Reef Marine Protected Areas Regulations, 2017.

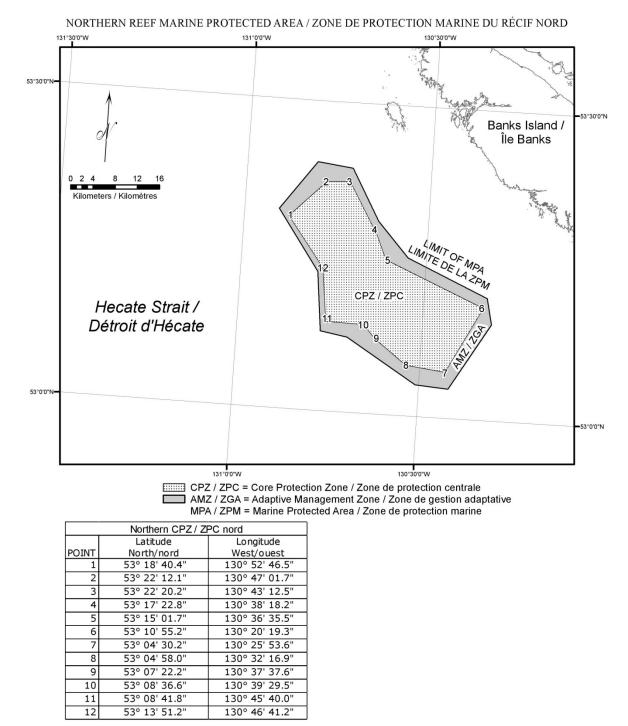
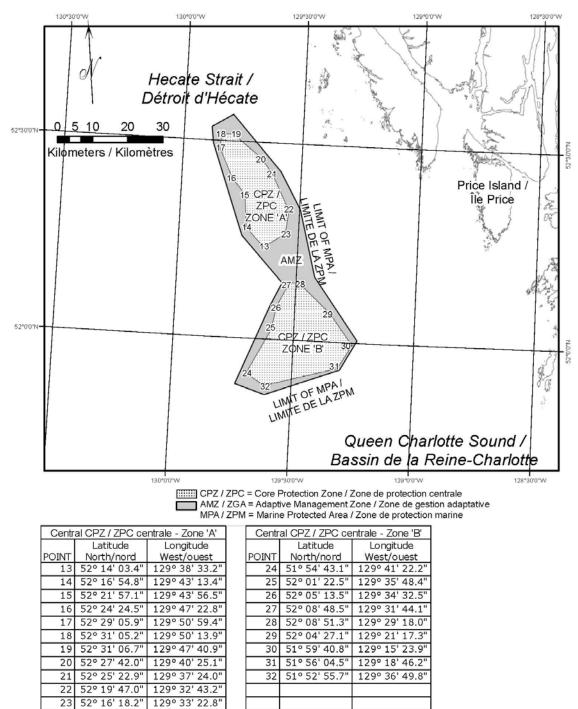


Figure 4. Northern Reef Marine Protected Area. Boundary coordinates are shown here in degrees-minutes-seconds (DMS-format), as per the format in the *Hecate Strait and Queen Charlotte Sound Glass Sponge Reef Marine Protected Areas Regulations*, 2017.



CENTRAL REEFS MARINE PROTECTED AREA / ZONE DE PROTECTION MARINE DES RÉCIFS CENTRAUX

Figure 5. Central Reefs Marine Protected Area. Boundary coordinates are shown here in degrees-minutes-seconds (DMS-format), as per the format in the *Hecate Strait and Queen Charlotte Sound Glass Sponge Reef Marine Protected Areas Regulations*, 2017.

#### 21-Feb-2017




Figure 6. Southern Reef Marine Protected Area. Boundary coordinates are shown here in degrees-minutes-seconds (DMS-format), as per the format in the *Hecate Strait and Queen Charlotte Sound Glass Sponge Reef Marine Protected Areas Regulations*, 2017.

#### 11.4. Gwaii Haanas National Marine Conservation Area

Commercial and recreational fishers and harvesters are reminded that extraction of any kind (e.g., fishing, kelp harvest) is not permitted in the areas of the National Marine Conservation Area described below:

11.4.1. Burnaby Narrows

Those waters of Subareas 2-13 and 2-16 inside a line:

commencing at	52°23.049 N	131°23.438 W
then east to	52°23.077 N	131°22.908 W
following the southern shoreline of Kat		
Island east to	52°23.107 N	131°22.274 W
then east to	52°23.295 N	131°21.34 W
following the western shoreline of		
Burnaby Island south to	52°20.951 N	131°20.509 W
then west to	52º20.733 N	131°21.072 W

then north following the eastern shoreline of Moresby Island back to the point of commencement.

### 11.4.2. Louscoone Estuary

Those waters of Subareas 2-33 and 2-34 north of a line:

drawn from	52°11.836 N	131°15.658 W
then true east to	52°12.271 N	131°14.594 W

## 11.4.3. Flamingo Estuary

Those waters of Subarea 2-37 north of a line:

drawn from	52°14.456 N	131°22.234 W
then southeast to	52°14.246 N	131°21.489 W

#### 11.4.4. Gowgaia Estuary

Those waters of Subarea 2-41 east of a line:

drawn from	52°24.944 N	131°32.138 W

21-Feb-2017

then southeast to	52°24.238 N	131°32.024 W

#### 11.4.5. Cape Saint James

Those waters of Subareas 2-19, 102-3, 130-3 and 142-1 inside a line:

commencing at	51°56.523 N	131°01.522 W
then southwest to	51°55.627 N	131°02.574 W
then southeast to	51°52.5 N	130°57.919 W
then south to	51°51.676 N	130°57.805 W
then southeast to	51°50.349 N	130°56.442 W
then northeast to	51°51.062 N	130°54.717 W
then north to	51°53.888 N	130°55.608 W
then northwest to	51°58.671 N	130°59.464 W
then west to	51°58.743 N	131°00.606 W

and then following the southern shore of Kungit Island to the point of commencement.

## 11.4.6. SGang Gwaay

Those waters of Subareas 2-31 and 142-1 inside a 3 km radius from the centre

point on Anthony Island located at:

52º05.655 N 131º13.178 W

For more background information on the National Marine Conservation Area please see IFMP section 8.2.

## 11.5. Seasonal Closures

A 72 hour closures goes into effect prior to the Pacific Halibut opening each year for all commercial hook and line fishing vessels permitted to retain Pacific Halibut (Figure 3). The intent of the closure is to ensure a fair and orderly opening for the Pacific Halibut fishery.

Those portions of Area 101 that are:

east of the meridian passing through 134°00.0' west longitude;

west of the meridian passing through 132°40.0' west longitude; and

south of the parallel passing through 54°30.0' north latitude.

Those portions of Subareas 102-2, 102-3, 108-2, 130-2, 130-3 and 142-1 that are inside a line that:

that begins at	52°11.0′ N	131°22.16' W
then westerly to	52°10.0′ N	131°30.0' W
then true south to	51°30.0′ N	131°30.0' W
then true east to	51°30.0′ N	130°00.0' W
then true north to	52°10.0′ N	130°00.0' W
then westerly to	52°13.0′ N	131°00.3' W

Those portions of Area 111 and Subarea 130-1 that lie inside a line that:

begins at	51°15.0′ N	130°00.0' W
then true east to	51°15.0′ N	129°30.0' W
then true south to	51°00.0' N	129°30.0' W
then true west to	51°00.0' N	130°00.0' W

then true north to the beginning point.

#### 21-Feb-2017

Version 1.0

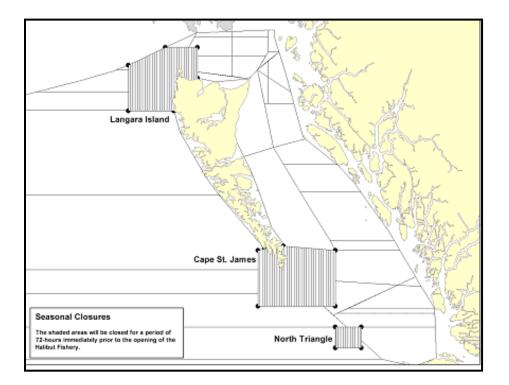


Figure 7. Map of 72-hour "Halibut opening" closure areas

## Appendix 7: Sablefish Commercial Harvest Plan

## TABLE OF CONTENTS

1.	MANAGEMENT UPDATES & CHANGES FOR 2017/2018					
	1.1.	1.1. In-Season Changes/Updates				
	1.2.	Halibut landing requirements				
	1.3.	Canary Rockfish TAC				
	1.4.	-				
	1.5.					
	1.6.					
	1.7.	Fishing Log Audit Changes	4			
	1.8.	Partial Offloads	5			
2.	SPECIE	ES	5			
3.	GEAR .		6			
4.	QUOTA	AS AND OPEN TIMES	6			
	4.1.	Open Times	6			
	4.2.	Fishing Areas	7			
	4.3.	Total Allowable Catch	7			
5.	LICENSING					
	5.1.	Licence Category				
	5.2.	Licence Renewal Fees	9			
	5.3.	Licence Issuance	9			
	5.4.	Licence Amendment	9			
	5.5.	Licence Documents				
	5.6.	Vessel Replacement				
	5.7.	Temporary Vessel Replacement	11			
6.	SECTOR RULES					
	6.1.	Annual ITQ Caps	11			
	6.2.	Trip Limits	13			
	6.3.	Fishing Restrictions for Exceeding ITQ Species Caps	13			
	6.4.	Reallocation of Directed and Non-Directed Species ITQ	14			
	6.5.	Rules for Carryover of Quota Overage and Underage	15			
7.	BAIT		16			
8.	COMBI	NED HALIBUT AND SABLEFISH FISHING	16			
9.	DUAL	DUAL FISHING				
10.	RECRE	RECREATIONAL FISHING				
11.	CLOSURES					
	11.1.	General				
	11.2.	Rockfish Conservation Areas				
	11.3. Hecate Strait and Queen Charlotte Sound Glass Sponge Reefs Marine Protected Areas					
Append	dix 7: Sablefi	sh Commercial Harvest Plan P	Page 1 of 36			

	11.4.	Gwaii Haanas National Marine Conservation Area	29
	11.5.	Seasonal Closures	
12.	OFFSHORE SEAMOUNT FISHERY		
	12.1.	Open Times	
		Gear and Monitoring Requirements	
	12.3.	Monthly Vessel Limits	
	12.4.	SGaan Kinghlas - Bowie Seamount Marine Protected Area	
		-	

# THIS PAGE INTENTIONALLY BLANK

## 1. MANAGEMENT UPDATES & CHANGES FOR 2017/2018

### 1.1. In-Season Changes/Updates

In-season updates are available on the Fishery Notice website at: <u>http://www-ops2.pac.dfo-mpo.gc.ca/xnet/content/fns/index.cfm?pg=search\_options&lang=</u> en&id=commercial.

In-season Sector Catch and Sector Cap summaries are updated daily and can be found at: <a href="http://www.pac.dfo-mpo.gc.ca/fm-gp/commercial/ground-fond/index-eng.htm">http://www.pac.dfo-mpo.gc.ca/fm-gp/commercial/ground-fond/index-eng.htm</a>

## 1.2. Halibut landing requirements

Based on discussions with the International Pacific Halibut Commission to ensure an accurate accounting of total landed mortality, new landing requirements have been implemented for Pacific Halibut. Where commercially caught Pacific Halibut is landed fresh, all Pacific Halibut catch shall be landed head-on. Where commercially caught Pacific Halibut is landed frozen, Pacific Halibut catch shall be landed head-on or head-off. All catch may continue to be landed dressed.

## **1.3.** Canary Rockfish TAC

Based on updated information, application of DFO's *Fishery Decision-Making Framework Incorporating the Precautionary Approach*, and consultation with interested parties, the total allowable catch (TAC) has increased for Canary rockfish.

## 1.4. Implementation of Hecate Strait and Queen Charlotte Sound Glass Sponge Reef MPAs

The Hecate Strait and Queen Charlotte Sound Glass Sponge Reefs Marine Protected Areas have been established to conserve the biological diversity, structural habitat, and ecosystem function of three glass sponge reefs located between Haida Gwaii and the mainland of British Columbia in Hecate Strait and Queen Charlotte Sound. Fisheries closures in these MPA's will take effect on February 21, 2017. The Core Protection Zones will be closed to all fishing activity. The Adaptive Management Zone and Vertical Adaptive Management Zone will be closed to all bottom contact gear and midwater trawl. The Vertical Adaptive Management Zone allows for specified gear types only (midwater hook and line, seine and gillnet).

## 1.5. Outside Yelloweye Rockfish rebuilding

Appendix 7: Sablefish Commercial Harvest Plan

Based on updated science information, application of DFO's *Fishery Decision-Making Framework Incorporating the Precautionary Approach*, and consultation with interested parties, the Department is pursuing catch reductions for the outside population of Yelloweye Rockfish in Groundfish Management Areas 3 and 5.

The Department will review the efficacy of catch reduction measures at the end of each fishing season and consider any additional measures necessary to support stock rebuilding. Please refer to conditions of licence and this harvest plan for further information.

**1.6.** National Online Licensing System (NOLS) Client Support - Licensing Services

All fish harvesters/Licence Holders/vessel owners are now required to use the National Online Licensing System (NOLS) to view, pay for and print their commercial fishing licences, licence conditions and/or receipts.

Training materials, including step-by-step guides and a detailed user training manual, are available online (<u>http://www.dfo-mpo.gc.ca/FM-GP/SDC-CPS/licence-permis-eng.htm</u>) to guide users of the system in completing their licensing transactions. The Department also provides client support and assistance on how to use the system via e-mail at <u>fishing-peche@dfo-mpo.gc.ca</u> or by calling toll-free at 1-877-535-7307 (7:00 AM to 8:00 PM Eastern, Monday to Friday).

For more information on how to register and use the system, visit the Department's website at the address above, or contact our client support.

## 1.7. Fishing Log Audit Changes

As described in appendix 2, section 12, following every trip there will be an audit of the accuracy of the completed fishing log. Until 2015/2016, Sablefish discarded during a directed Sablefish trip were assumed to be sub-legal sized fish and did not have to be measured as part of the audit process. As of 2016/2017, all Sablefish must be measured and will be scored through the audit process.

## 1.8. Partial Offloads

Vessels fishing under the authority of a category K licence eligibility are permitted to land only a portion of their catch during a "partial offload."

A partial offload is a manner of fishing by which a vessel offloads some catch before returning to the fishing grounds for additional fishing. A maximum of two trip "legs" are permitted in a partial offload fishing trip, meaning fishing would occur in the following manner: hail out, fish, hail in, land some portion of catch, fish, hail in, land all catch, complete data processing (e.g. audit fishing log and issue Quota Status Report).

At the end of each partial offload, all logbook pages, validation records, and electronic monitoring data must be provided to the service provider. For vessels fishing with EM, a partial offload will require a hard drive exchange.

Trip limits are assessed at the end of the final hail-in, at the service provider's head office (as opposed to on the dock as occurs for traditional offloads). Trip limits are based on all catch that occurred between the hail-out and the final hail-in.

Partial offloads are prohibited for Pacific Halibut.

## 2. SPECIES

The following species are permitted to be retained under Part 1 and Schedule II, Part 2 of a valid Sablefish licence eligibility with the appropriate amendment.

Sablefish (*Anoplopoma fimbria*) Halibut (*Hippoglossus stenolepis*) Rockfish (*Sebastes spp. and Sebastolobus spp.*) Lingcod (*Ophiodon elongates*) Spiny Dogfish (*Squalus suckleyi*) Skate (*Rajidae*)

Sole and Flounder (Pleuronectiformes, other than Hippoglossus stenolepis)

## Pacific cod (Gadus macrocephalus)

### 3. GEAR

Hook and line, and trap gear.

By regulation, no person shall fish for Sablefish with a trap, unless the trap has a side wall a section that has been laced, sewn or otherwise secured by a single length of untreated natural fibre not larger than two millimetres in diameter and that, on deterioration or parting, produces in the side wall an opening with four sides, each of which is at least 20 centimetres in length.

No person shall fish for Sablefish with a trap unless the trap has in the side walls at least two escape openings each having an inside diameter of not less than 8.89 centimetres which creates an unrestricted exit out of the trap.

No person shall set a trap and leave the trap in the water for more than four consecutive days without lifting the trap from the water and removing all of the catch.

## 4. QUOTAS AND OPEN TIMES

## 4.1. Open Times

The 2017/2018 Sablefish fishery will commence 00:01 hours, February 21, 2017 and close at 23:59 hours, February 20, 2018. Following the closure of the fishery, all fish caught under the authority of a Sablefish licence eligibility must be landed and validated by a DFO-designated groundfish dockside observer no later than 23:59 hours, February 27, 2018.

No Halibut may be retained until the 2017 Halibut fishery commences at 12:00 hours, March 11, 2017. The directed Halibut fishery will close at 12:00 hours, November 7, 2017. Accordingly, all Halibut must be landed and validated by a DFO-designated groundfish dockside observer no later than 12:00 hours, November 14, 2017.

The retention of Lingcod by hook and line gear will be permitted from April 1, 2017 to 23:59 hours November 14, 2017. Accordingly, all Lingcod must be landed and validated by a DFO-designated groundfish dockside observer no later than 23:59 hours local time, November 21, 2017.

To allow an orderly opening for the 2017 Pacific Halibut season, variation orders are issued to close three areas (Langara Island, Cape St. James, and North Triangle) for 72 hours prior to the opening of the Pacific Halibut season. The variation orders close the fisheries Skate, Sole,

Flounder and Spiny Dogfish by Hook and Line, Pacific Cod by Hook and Line, Rockfish by Hook and Line, and Sablefish by Longline. Please review all variation orders prior to fishing.

## 4.2. Fishing Areas

Subject to closures described in section 11 of this harvest plan and variation orders, the waters in which commercial Sablefish fishing is permitted to be carried out are:

Areas: 1, 2, 101, 108 to 111, 121, 123 to 127, 130, 142, Sub-area 102-3 and that portion of Subarea 102-2 that lies southerly of a line from 52°10.00' north latitude and 130°57.395' west longitude to 52°27.020' north latitude and 130°16.621' west longitude (portions of Groundfish Management Areas 3C, 3D, 5A, 5B, 5C, 5D, and 5E).

When hailed out on a combination Halibut and Sablefish trip, a vessel can only fish in areas open to directed Sablefish fishing (see section 8 of this harvest plan).

While fishing under authority of a Halibut, Rockfish or a Schedule II species licence eligibility only, non-directed, legal-sized Sablefish caught may be retained from any area or subarea open to fishing under the authority of a Halibut, Rockfish or a Schedule II species commercial licence eligibility, except Groundfish Management Area 4B. Retention of Sablefish is also subject to closures described in section 11 of this harvest plan and variation orders.

## 4.3. Total Allowable Catch

The 2017/2018 coastwide Sablefish total allowable catch (TAC) is 2,276 tonnes (all Sablefish weights are fresh, round weight). The Sablefish TAC is determined annually using information from an annual fishery-independent Sablefish survey, and the commercial Sablefish fishery. These data are used to estimate Sablefish biomass which is incorporated into a harvest control rule that is compliant with DFO's *Fishery Decision Making Framework incorporating the Precautionary Approach*. From the TAC, access is allocated for First Nation Food, Social, and Ceremonial (FSC) purposes, aquaculture broodstock collection, and research and management. Section 10 of the Fisheries Act permits the Minister of Fisheries and Oceans to allocate fish for the purpose of financing scientific and fisheries management activities.

After accounting for FSC and research, access is allocated to commercial sectors. Access totalling 4 tonnes is provided to the aquaculture industry for the collection of broodstock. In a manner similar to directed commercial groundfish fisheries (appendix 2 of the groundfish IFMP), aquaculture access accounts for the mortality associated with the retention and release of Sablefish caught during the collection of broodstock. The balance of the TAC is allocated between the directed Sablefish fishery (91.25%) and the groundfish Trawl fishery (8.75%).

In 2017 the Sablefish TAC has been allocated as:

Food, Social, and Ceremonial	45.36 tonnes	100,000 pounds
Research; tagging	3.43 tonnes	7,551 pounds
Research; catch sampling program	1.59 tonnes	3,502 pounds
Use of Fish allocation; trap survey	60.00 tonnes	132,277 pounds
Use of Fish allocation; trawl survey	2.40 tonnes	5,291 pounds
Category K licence eligibility TAC	1,970.30tonnes	4,343,718 pounds
Category T licence eligibility TAC	188.93 tonnes	416,521 pounds
Aquaculture broodstock collection	4.00 tonnes	8,818 pounds
Total Allowable Catch*	2,276.00 tonnes	5,017,715 pounds

\* Excludes carryover of overages and underages from the previous season (see section 6.5 of this harvest plan).

## 5. LICENSING

## 5.1. Licence Category

A commercial Sablefish (category K) or a communal commercial Sablefish (category FK) licence eligibility is required to participate in the directed commercial Sablefish fishery.

Category K Sablefish licence eligibilities are limited entry and vessel-based. Category FK eligibilities are limited entry and party-based; an Aboriginal group is the licence eligibility holder and the eligibility must be designated to a commercially registered fishing vessel that meets established length restrictions.

Vessels authorized to fish under the authority of a Sablefish licence eligibility are also permitted to catch and retain other groundfish species by hook and line gear, and trap gear as outlined in conditions of licence. These vessels are also permitted to catch and retain species described in Schedule II, Part 2 of the *Pacific Fishery Regulations, 1993*, catch and retain other groundfish species, transport non-groundfish species caught by other vessels and be designated to fish under the authority of a category Z licence.

#### 5.2. Licence Renewal Fees

The commercial Sablefish licence renewal fee is based on the following formula: \$241 multiplied by the number of tonnes of Sablefish initially allocated to the licence eligibility, less 40 percent of that product, up to a maximum reduction of \$1000. There is no annual licence renewal fee for communal commercial category FK licenses.

#### 5.3. Licence Issuance

Renewal of a Category K licence and payment of the fees must be done on an annual basis to retain the privilege to be issued the licence in the future, regardless of whether or not fishing is carried out. Those category K licenses not renewed by February 20, 2018 will cease and licence issuance requests will be unable to be considered in future.

Prior to annual licence issuance of a communal commercial licence, licence eligibility holders are required to annually designate the fishing vessel to hold the licence. This must be done by navigating to the 'Submit a Request' menu selection within the National Online Licensing System (NOLS). Full instructions are available at: <u>http://www.dfo-mpo.gc.ca/fm-gp/sdc-cps/products-produits/request-demande-eng.htm</u>).

Prior to annual application, vessel owner(s)/licence eligibility holders are required to:

- a) Meet any Ministerial conditions placed on the licence eligibility.
- b) Ensure any conditions of the previous year's licence are met.

### 5.4. Licence Amendment

The Sablefish licence eligibility must be issued prior to the processing of a request for licence amendment or reallocation of ITQ. The vessel owner/master must have on board a valid Sablefish licence amendment prior to fishing.

This amendment outlines the total amount of fish by species that the vessel can land for the fishing season. Without this amendment the vessel is not permitted to catch, retain or land any fish.

A "Request for Licence Amendment" must be completed by the vessel owner/licence eligibility holder or the designated agent and faxed to the Groundfish Management Unit at (604) 666-8525. Request forms and other applicable forms are available online at: <u>http://www.pac.dfo-mpo.gc.ca/fm-gp/commercial/ground-fond/form-eng.htm</u>.

#### 5.5. Licence Documents

Sablefish licence documents are valid from the date of issue to February 20, 2018.

Replacements for lost or destroyed licence documents may be obtained by reprinting the licence documents through the NOLS.

### 5.6. Vessel Replacement

The owner(s) of a category K licensed Sablefish vessel may make an application to replace the commercial fishing vessel. Both the replacement vessel and the vessel being replaced must have a survey on file with the Pacific Fishery Licence Unit (PFLU) or submitted with the vessel replacement application. Vessels must be surveyed according to the Department guidelines.

Communal commercial licenses are not eligible for vessel replacement as the licence eligibility is party-based.

A single category K Sablefish licence eligibility may be placed on a vessel that does not hold another vessel based licence eligibility as long as the replacing vessel does not exceed the overall length of the existing vessel.

A category K Sablefish licence eligibility held on a vessel, in combination with another vessel based licence, may be placed on a vessel of any length, so long as it is within the vessel replacement rules associated with the another vessel based licence also being replaced.

A category K Sablefish licence eligibility may be separated from any combination of married licence eligibilities as long as it is placed on another commercially licensed fishing vessel of any length, that holds a salmon, geoduck, halibut, crab, shrimp trawl, groundfish trawl or prawn and shrimp by trap licence eligibility. Sablefish licence eligibilities may not be stacked.

In circumstances where the intention is to make the category K licence eligibility a standalone licence, and the replacing vessel holds Schedule II species (category C) licence eligibility, then the Schedule II licence privilege must be permanently retired. The option of relinquishing a schedule II species licence may only be utilized when it is the intention to separate a sablefish licence from a married situation in order to become a standalone sablefish licence.

Where the Sablefish licence eligibility is temporarily placed on a vessel which holds Schedule II species licence eligibility, then the Schedule II licence must be returned to a PFLU. The Schedule II licence will be held for the duration of the time the Sablefish licence is temporarily placed.

Vessel owners wishing to make permanent or temporary vessel replacements for commercial Sablefish licence eligibilities must apply to a PFLU.

#### 5.7. Temporary Vessel Replacement

The temporary placement of Sablefish licence eligibilities is only allowed when the vessel to be replaced becomes a total loss.

Temporary replacement vessels may not have harvested Sablefish in the current fishing year and may not exceed the Maximum Vessel Length (MVL) of the Sablefish licence eligibility.

If a Sablefish licence eligibility is temporarily split from other vessel licence eligibilities, the remaining eligibilities may not be placed on a third vessel.

For further information on vessel replacement policies, please contact a PFLU by telephone at 1-877-535-7307 or email at <u>fishing-peche@dfo-mpo.gc.ca</u>.

#### 6. SECTOR RULES

### 6.1. Annual ITQ Caps

All Sablefish licence eligibilities are subject to annual ITQ caps for directed and non-directed species. Temporary reallocations of ITQ, up to the ITQ caps listed below, will be permitted. No vessel may hold quota holdings in excess of the annual ITQ caps.

Species	Areas	Licence Species Cap (fresh, round pounds)
Halibut	Coastwide	62,720
Lingcod	Coastwide	33,772
Canary rockfish	Coastwide	14,542
Silvergray rockfish	Coastwide	9,836
Yelloweye rockfish	Coastwide	6,000
Quillback rockfish	Coastwide	1,459

#### 6.1.1. Licence Species Temporary Quota Caps

Species	Areas	Licence Species Cap (fresh, round pounds)
Copper, China and Tiger	Coastwide	
rockfish (total)		486
Redbanded rockfish	Coastwide	50,000
Rougheye rockfish	Coastwide	180,000
Shortraker rockfish	Coastwide	64,000
Shortspine thornyhead	Coastwide	40,000
Longnose Skate	Coastwide	30,000
Big Skate	Coastwide	20,000

Note: 62,720 = 1.0% of commercial Halibut TAC

#### 6.1.2. Licence Species Permanent Quota Caps

Species	Areas	Licence Species Cap (fresh, round pounds)
Longnose Skate	Coastwide	20,000
Big Skate	Coastwide	10,000

Note: 20,000 = 26.8% of commercial Sablefish sector's Longnose Skate TAC

Note: 10,000 = 43.0% of commercial Sablefish sector's Big Skate TAC

## 6.1.3. Quota Landings Temporary Quota Caps

Species	Areas	Quota Landings Caps (fresh, round pounds)
Halibut	Coastwide	Cap increases in 1,500 blocks up to 62,720, for every 10,000 Sablefish caught
Yelloweye rockfish	Coastwide	Cap increases in 2,000 blocks up to 6,000, for every 10,000 Sablefish caught
Quillback rockfish	Coastwide	Cap increases in 1,000 blocks up to 1,459, for every 5,000 Sablefish caught

Species	Areas	Quota Landings Caps (fresh, round pounds)
Lingcod	Coastwide	Caps increase in 7,500 blocks up to 33,772, for every 10,000 Sablefish caught

Note: 61,391 = 1.0% of commercial Halibut TAC

#### 6.2. Trip Limits

Trip limits for non-directed species of groundfish caught while fishing Sablefish:

Species	Trip Limit (fresh, round pounds)	
"Other Rockfish," as set out in Appendix 1 in the conditions of licence, including Bocaccio.	5,000 pounds	
Bocaccio*	Landings per trip may not exceed:	
	100 pounds where 10,000 pounds or less of Sablefish is landed	100 pounds plus 1% of the amount of Sablefish landed in excess of 10,000 pounds, to a maximum of 600 pounds of Bocaccio
Pacific cod	500 pounds	1
Sole and Flounder	No limit	

\* When combined Halibut and Sablefish fishing, the permitted amount of Bocaccio is based on the combined landed weight of Halibut (fresh, dressed, head-off pounds) and Sablefish (round pounds).

## 6.3. Fishing Restrictions for Exceeding ITQ Species Caps

Licence eligibilities that exceed their total Sablefish ITQ by more than 10%, or 1,000 pounds, whichever is greater, are defined as being in excess overage. Licence eligibilities in excess Appendix 7: Sablefish Commercial Harvest Plan Page 13 of 36 overage will be restricted from further fishing activity for the remainder of the fishing year, or until such time that sufficient ITQ is reallocated to the licence eligibility to cover any overages.

Licence eligibilities that exceed their total ITQ for non-directed species by more than 30%, or 100 pounds, whichever is greater, are defined as being in excess overage. Licence eligibilities in excess overage will be restricted from further fishing activity for the remainder of the fishing year, or until such time that sufficient ITQ is reallocated to the licence eligibility to cover any overages.

Licence eligibilities that do not reconcile excess overages by February 20, 2018, will carry excess overages into the new season (see sections 6.5.3.). If a licence eligibility remains in excess overage following initial allocations of ITQ, the licence eligibility will be restricted from fishing until such time that sufficient ITQ is reallocated to the licence eligibility to cover any overages. Note that temporary reallocations for the 2018/2019 season are first processed in mid-March (see section 6.4.7 of this harvest plan).

### 6.4. Reallocation of Directed and Non-Directed Species ITQ

The following guidelines for the reallocation of directed and non-directed species ITQ are in effect for the 2017/2018 fishery.

- 6.4.1. Subject to annual ITQ caps and sector caps, upon application, licence eligibility holders will be permitted to make unlimited temporary reallocations of directed and nondirected species ITQs. A "Temporary Reallocation Request for Integrated Groundfish Fisheries" must be completed and submitted to the GMU and, if approved, a licence amendment will be issued to reflect new ITQ amounts. The most current licence amendment must be onboard when fishing.
- 6.4.2. For permanent Sablefish ITQ reallocations, all vessel owners/licence eligibility holders on record must complete and sign a "Permanent Reallocation Request for Integrated Groundfish Fisheries." For permanent reallocations, all signatures must be notarized. For temporary reallocations of ITQ only one owner or the licence eligibility holder is required to sign the "Temporary Reallocation Request for Integrated Groundfish Fisheries" form.
- 6.4.3. If the vessel owner is a company or First Nations group, only an authorized signing authority may sign the application. A copy of either a "Confirmation of Signing Authorities" or an "Amendment to Confirmation of Signing Authorities" listing the signing authorities must be on file with the GMU.
- 6.4.4. The 2017/2018 Sablefish licence eligibility must be issued prior to any ITQ being reallocated.

- 6.4.5. Requests for permanent reallocation of Sablefish ITQ must be received by GMU by 16:00 hours local time on February 2, 2018 in order to be processed.
- 6.4.6. Requests for temporary reallocation of directed and non-directed species ITQ must be received by GMU by 16:00 hours local time on February 20, 2018 in order to be processed. Temporary reallocations of directed and non-directed species ITQ are only valid for the current fishing season.
- 6.4.7. Reallocations for the 2017/2018 season will not be processed until 8:00 hours local time March 15, 2017.
- 6.4.8. ITQ that has already been caught or deemed "fished" cannot be reallocated.
- 6.4.9. Permanent reallocations of ITQ will be expressed as a percentage of the TAC, and will be added to the receiving licence eligibility's percentage of the TAC.
- 6.4.10. The minimum quantity of ITQ that may be reallocated is one pound.
- 6.4.11. Temporary reallocations are only valid for the current fishing season.

#### 6.5. **Rules for Carryover of Quota Overage and Underage**

6.5.1. Carryover of Directed Species ITQ Underage

Licence eligibilities with Sablefish catch less than ITQ, including reallocations made during the year, will be permitted to carryover uncaught ITQ up to 30% of their total Sablefish ITQ at the end of the fishing season. This equivalent poundage will be added to the licence ITQ in 2018/2019. Any amount above the 30% will be forgone. The 30% carryover provision will be reviewed annually to ensure sustainability of the stock.

## 6.5.2. Carryover of Non-directed ITQ Underage

Licence eligibilities with non-directed species (except dogfish) catch less than ITQ, including reallocations made during the year, will be permitted to carryover uncaught ITQ up to 30% of their total non-directed species ITQ at the end of the fishing season. This equivalent poundage will be added to the licence ITQ in 2018/2019. Any amount above the 30% will be forgone.

Licence eligibilities with dogfish catch less than ITQ, including reallocations made during the year, will be permitted to carryover uncaught ITQ up to 10% of their total dogfish ITQ at the end of the fishing season. This equivalent poundage will be added to the licence ITQ in 2018/2019. Any amount above the 10% will be forgone.

### 6.5.3. Carryover of ITQ Overages

Licence eligibilities with catch in excess of ITQ, including reallocations made during the year, will have the overage deducted from the licence eligibility's ITQ in 2018/2019. ITQ to cover these overages will count against the ITQ caps during the season in which the ITQ is allocated to the licence eligibility.

#### 7. BAIT

Commercial fishers wishing to use licensed catch as bait may do so, with the exception of rockfish. All such catch must be accurately recorded in the Integrated Groundfish Fishing Log. Rockfish may not be used as bait, and must be retained and landed.

Octopus caught incidentally may be retained and used for bait under authority of a Sablefish licence eligibility, but cannot be landed and sold.

If a quota species is used as bait, the vessel will be assessed an average weight for that species as defined in Appendix 2 of the IFMP.

#### 8. COMBINED HALIBUT AND SABLEFISH FISHING

Vessels conducting combined Halibut and Sablefish trips will be required to identify their intentions at the time of hail-out and will receive two hail-out numbers.

Those vessels conducting combination Halibut and Sablefish trips may assign directed and nondirected quota species catch to either their L licence eligibility or their K licence eligibility as long as they are within the sector caps for that fishery. This includes splitting catch for the same species between the two licence eligibility types if so desired. It is the responsibility of the vessel master at the time of offload to communicate this to the dockside observer. Trip limit allowances for quota species will be determined using the licence eligibility that the landed catch is assigned to. Trip limit allowances for all non-quota species will be determined using the Sablefish licence eligibility only.

If fishing on a combination trip, the vessel may only fish in areas open to directed Sablefish fishing (see section 4.2 and section 11 of this harvest plan for the waters in which commercial Sablefish fishing is permitted to occur).

#### 9. DUAL FISHING

Dual fishing means fishing for commercial and First Nation Food, Social, and Ceremonial purposes on the same fishing trip. Dual fishing is authorized through licence conditions for commercial groundfish fisheries. Vessel masters considering dual fishing are responsible for reviewing their licence conditions to ensure they are aware of the dual fishing requirements.

Before hailing-out on a dual fishing trip, the vessel master must obtain a dual fishing designation certificate from a designating First Nation that has a communal licence authorizing the harvest of groundfish. The designation certificate must contain all of the information set out in the conditions of licence. If any of the information is missing the designation certificate will not be considered valid and the vessel master cannot dual fish.

A designation certificate template is available on the DFO website: <u>http://www.pac.dfo-</u> <u>mpo.gc.ca/fm-gp/commercial/ground-fond/index-eng.html</u>. Aboriginal organizations may issue their own designation certificate as long as the required information is included.

When hailing-out, the vessel master must notify the hail service provider that they will be dual fishing, provide the name of the First Nation that issued the designation certificate, and provide the unique designation certificate identification number. The vessel master must carry the designation certificate on board the vessel at all times during the fishing trip. The vessel master must record, by set and by species, the fish retrained under the authority of the designation certificate. This information must be recorded in the comments section and the retained column of the Integrated Groundfish Fishing Log.

All retained fish, including both commercial and FSC catch, must be recorded in the "retained" column of the Integrated Groundfish Fishing Logbook. Additionally, fish retained as FSC catch must be separated out and recorded by set and by species in the "comments" section of the Integrated Groundfish Fishing Logbook.

When hailing-in, the vessel master must provide an estimate, by species, of the weight of fish caught under the authority of the designation certificate. Unless the designating First Nation requests to have the FSC fish landed and validated at a different location, all fish from the trip must be landed at the same place and validated by a designated groundfish dockside observer. At the time of offload, the vessel master must provide a valid designation certificate to the dockside observer. If one is not provided, all catch from the trip will be considered commercial catch until the completion of a review by the Groundfish Management Unit and discussion with the vessel master. Furthermore, if FSC fish are landed at a different location than the commercial catch, an FSC validation record containing the verified weight and the number of pieces by species must be completed by a fisheries representative of the designating First Nation organization. The vessel master must obtain a copy of the FSC validation record and provide it to the designated groundfish dockside monitor at the time of the commercial offload.

#### 10. RECREATIONAL FISHING

Fishers are reminded that under Section 14 of *the British Columbia Sport Fishing Regulations,* 1996, it is unlawful to have halibut on board taken by sport fishing if there are any other fish on Appendix 7: Sablefish Commercial Harvest Plan Page 17 of 36 board the vessel destined for commercial sale.

#### 11. CLOSURES

Area coordinates throughout the IFMP are provided in several different formats. The format provided in the IFMP is typically consistent with the format provided in the regulation describing the specified area. You are reminded that it is the responsibility of the vessel master to ensure the correct coordinate format is used during navigation and in navigation software.

#### 11.1. General

11.1.1. Swiftsure

Those portions of Subareas 121-1 and 121-2 inside a line:

that begins at	48°34.00' N	125°06.00' W
then true east to	48°34.00' N	124°54.20' W
then to	48°29.62' N	124°43.40' W
then following the International Boundary between Canada and the United States of America to		
	48°29.30' N	124°58.00' W

then to the beginning point.

#### 11.1.2. Haida Gwaii

Subareas 2-1, 2-31 to 2-37, 2-63 to 2-68; and that portion of Subarea 2-69 from Hunter Point to Fame Point shoreward of the coordinates laid out below. These areas are closed year round for all commercial groundfish fisheries. The intent of the closure is to reduce harvesting pressure on localized stocks of fish and to provide improved access for First Nations Food, Social, and Ceremonial purposes (Figure 2, Figure 3).

#### Subarea 2-69

The portion of Subarea 2-69 inside a line:

that begins at Fame Point	53°17.060' N	132°42.415' W
then to	53°17.060' N	132°43.800' W
then to	53°16.350' N	132°44.700' W
then abutting the boundary of 2-68	53°15.208′ N	132°43.597' W

Version 1.0

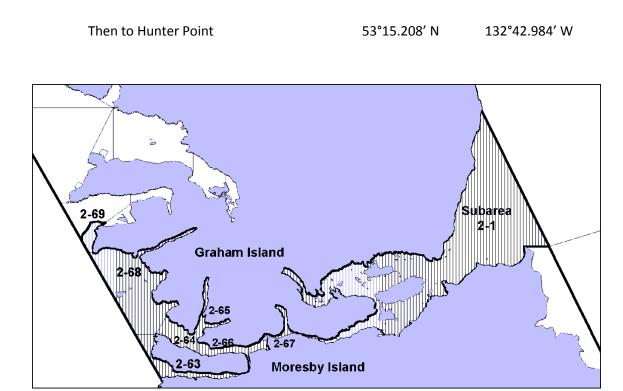


Figure 1. Haida Gwaii closed areas.

Version 1.0

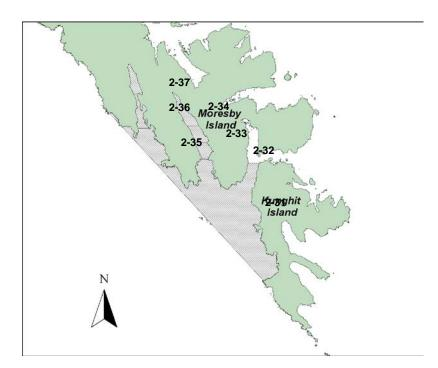


Figure 2. Haida Gwaii closed areas.

#### 11.2. Rockfish Conservation Areas

Currently there are 164 Rockfish Conservation Areas (RCAs) in effect; these are outlined in the <u>Protecting British Columbia's Rockfish</u> booklet. These booklets can be downloaded from the DFO's internet site at: <u>http://www.pac.dfo-mpo.gc.ca/fm-gp/maps-cartes/rca-acs/index-eng.html</u>

#### 11.3. Hecate Strait and Queen Charlotte Sound Glass Sponge Reefs Marine Protected Areas

Commercial harvesters are reminded that fishing with demersal hook and line, and trap gear is prohibited in the Marine Protected Area described below.

#### 11.3.1. Northern Reef Area

Those waters of subareas 105-2 and 106-1 and is described as bounded by a series of rhumb lines drawn from a point:

commencing at	53º11'52.9" N	130º19'47.2" W
to a point at	53º09'22.0" N	130º18'53.0" W
to a point at	53º02'54.5" N	130º25'16.2" W
to a point at	53⁰03'06.9" N	130º30'35.6" W

to a point at	53⁰07'17.8" N	130º42'03.2" W
to a point at	53⁰07'44.5" N	130º46'26.5" W
to a point at	53º13'28.7" N	130º47'28.7" W
to a point at	53º19'20.0" N	130º54'24.2" W
to a point at	53º24'05.4" N	130º48'37.8" W
to a point at	53º23'40.7" N	130º42'52.2" W
to a point at	53º18'42.5" N	130º38'09.3" W
to a point at	53º15'20.6" N	130º33'01.3" W

then back to the point of commencement.

## 11.3.2. Central Reefs Area

Those waters of subareas 106-2, 107-1, and 107-2 and is described as bounded by a series of rhumb lines drawn from a point:

commencing at	52⁰00'24.4" N	129º14'12.6" W
to a point at	51⁰55'50.5" N	129º18'13.8" W
to a point at	51⁰51'32.5" N	129º36'37.4" W
to a point at	51⁰53'00.7" N	129º44'03.4" W
to a point at	52⁰05'14.1" N	129º36'14.1" W
to a point at	52⁰08'46.0" N	129º33'33.5" W
to a point at	52⁰15'42.6" N	129º44'12.3" W
to a point at	52º29'35.4" N	129º52'32.7" W
to a point at	52º32'05.4" N	129º53'06.2" W
to a point at	52º34'05.6" N	129º47'51.4" W
to a point at	52⁰25'42.7" N	129º35'12.2" W
to a point at	52º20'02.8" N	129º29'51.7" W

to a point at	52º09'52.3" N	129º25'29.5" W
---------------	---------------	----------------

then back to the point of commencement.

### 11.3.3. Southern Reef Area

Those waters of area 110 and is described as bounded by a series of rhumb lines drawn from a point:

commencing at	51º24'44.2" N	128º47'58.3" W
to a point at	51⁰18'32.5" N	128º40'35.6" W
to a point at	51⁰14'57.6" N	128º47'01.2" W
to a point at	51⁰14'33.9" N	128º55'45.5" W
to a point at	51⁰17'42.3" N	129º00'29.0" W
to a point at	51⁰19'24.5" N	129º00'53.6" W

then back to the point of commencement.

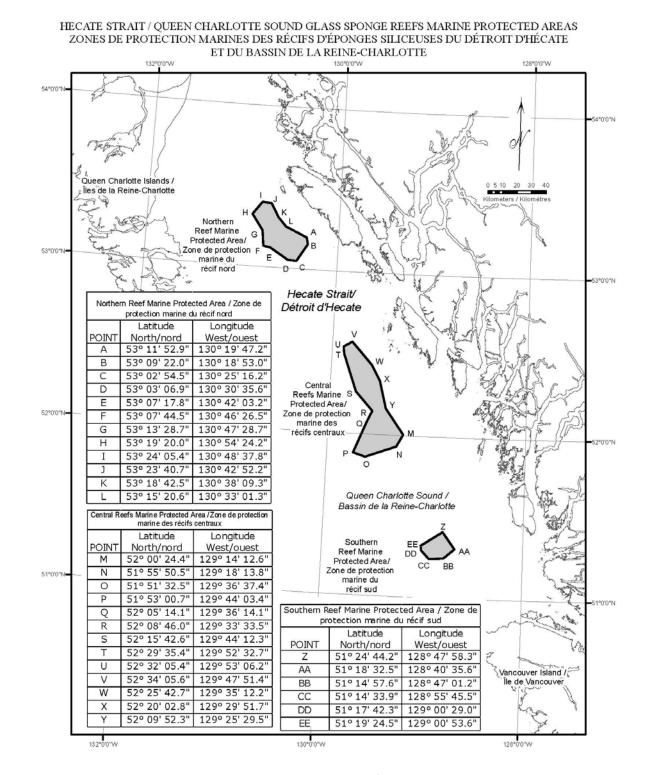


Figure 3. Hecate Strait and Queen Charlotte Sound Glass Sponge Reef Marine Protected Areas. Boundarycoordinates are shown here in degrees-minutes-seconds (DMS-format), as per the format in the Hecate Strait andQueen Charlotte Sound Glass Sponge Reef Marine Protected Areas Regulations, 2017.Appendix 7: Sablefish Commercial Harvest PlanPage 23 of 36


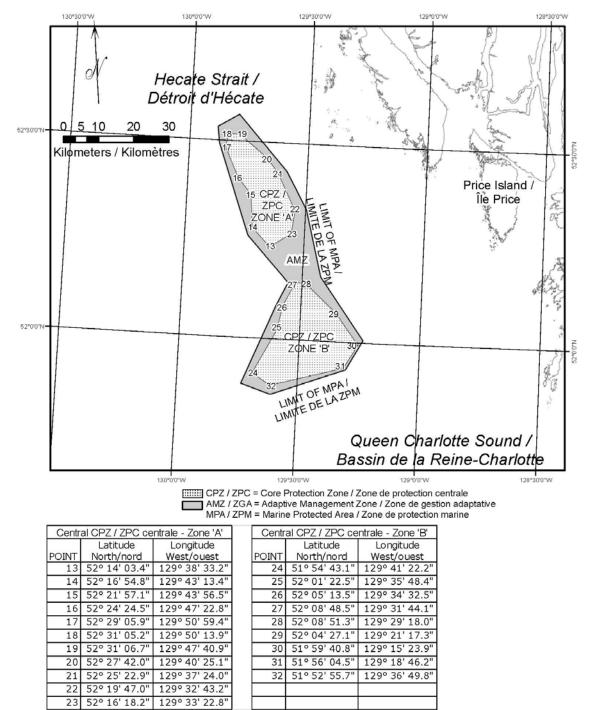


Figure 4. Northern Reef Marine Protected Area. Boundary coordinates are shown here in degrees-minutes-seconds (DMS-format), as per the format in the *Hecate Strait and Queen Charlotte Sound Glass Sponge Reef Marine Protected Areas Regulations*, 2017.

#### 21-Feb-2017

Version 1.0



#### CENTRAL REEFS MARINE PROTECTED AREA / ZONE DE PROTECTION MARINE DES RÉCIFS CENTRAUX

Figure 5. Central Reefs Marine Protected Area. Boundary coordinates are shown here in degrees-minutes-seconds (DMS-format), as per the format in the *Hecate Strait and Queen Charlotte Sound Glass Sponge Reef Marine Protected Areas Regulations*, 2017.

Appendix 7: Sablefish Commercial Harvest Plan

#### 21-Feb-2017

Version 1.0

21-Feb-2017




Figure 6. Southern Reef Marine Protected Area. Boundary coordinates are shown here in degrees-minutes-seconds (DMS-format), as per the format in the *Hecate Strait and Queen Charlotte Sound Glass Sponge Reef Marine Protected Areas Regulations*, 2017.

Appendix 7: Sablefish Commercial Harvest Plan

#### 11.4. Gwaii Haanas National Marine Conservation Area

Commercial and recreational fishers and harvesters are reminded that extraction of any kind (e.g., fishing, kelp harvest) is not permitted in the areas of the National Marine Conservation Area described below:

#### 11.4.1. Burnaby Narrows

Those waters of Subareas 2-13 and 2-16 inside a line:

commencing at	52°23.049 N	131°23.438 W
then east to	52°23.077 N	131°22.908 W
following the southern shoreline of Kat		
Island east to	52°23.107 N	131°22.274 W
then east to	52°23.295 N	131°21.34 W
following the western shoreline of		
Burnaby Island south to	52°20.951 N	131°20.509 W
then west to	52º20.733 N	131°21.072 W

then north following the eastern shoreline of Moresby Island back to the point of commencement.

#### 11.4.2. Louscoone Estuary

Those waters of Subareas 2-33 and 2-34 north of a line:

drawn from	52°11.836 N	131°15.658 W
then true east to	52°12.271 N	131°14.594 W

#### 11.4.3. Flamingo Estuary

Those waters of Subarea 2-37 north of a line:

drawn from	52°14.456 N	131°22.234 W
then southeast to	52°14.246 N	131°21.489 W

#### 11.4.4. Gowgaia Estuary

Those waters of Subarea 2-41 east of a line:

drawn from	52°24.944 N	131°32.138 W
then southeast to	52°24.238 N	131°32.024 W

#### 11.4.5. Cape Saint James

Those waters of Subareas 2-19, 102-3, 130-3 and 142-1 inside a line:

commencing at	51°56.523 N	131°01.522 W
then southwest to	51°55.627 N	131°02.574 W
then southeast to	51°52.5 N	130°57.919 W
then south to	51°51.676 N	130°57.805 W
then southeast to	51°50.349 N	130°56.442 W
then northeast to	51°51.062 N	130°54.717 W
then north to	51°53.888 N	130°55.608 W
then northwest to	51°58.671 N	130°59.464 W
then west to	51°58.743 N	131°00.606 W

and then following the southern shore of Kungit Island to the point of commencement.

#### 11.4.6. SGang Gwaay

Those waters of Subareas 2-31 and 142-1		
inside a 3 km radius from the centre		
point on Anthony Island located at:	52⁰05.655 N	131º13.178 W

For more background information on the National Marine Conservation Area please see IFMP section 8.2.

#### 11.5. Seasonal Closures

A 72 hour closures goes into effect prior to the Pacific Halibut opening each year for all commercial hook and line fishing vessels permitted to retain Pacific Halibut (Figure 3). The intent of the closure is to ensure a fair and orderly opening for the Pacific Halibut fishery.

Those portions of Area 101 that are:

east of the meridian passing through 134°00.0' west longitude;

west of the meridian passing through 132°40.0' west longitude; and

south of the parallel passing through 54°30.0' north latitude.

Those portions of Subareas 102-2, 102-3, 108-2, 130-2, 130-3 and 142-1 that are inside a line that:

that begins at	52°11.0′ N	131°22.16' W
then westerly to	52°10.0′ N	131°30.0' W
then true south to	51°30.0′ N	131°30.0' W
then true east to	51°30.0′ N	130°00.0' W
then true north to	52°10.0′ N	130°00.0' W
then westerly to	52°13.0′ N	131°00.3' W

Those portions of Area 111 and Subarea 130-1 that lie inside a line that:

begins at	51°15.0′ N	130°00.0' W
then true east to	51°15.0′ N	129°30.0' W
then true south to	51°00.0' N	129°30.0' W
then true west to	51°00.0′ N	130°00.0' W

then true north to the beginning point.

#### 21-Feb-2017

Version 1.0

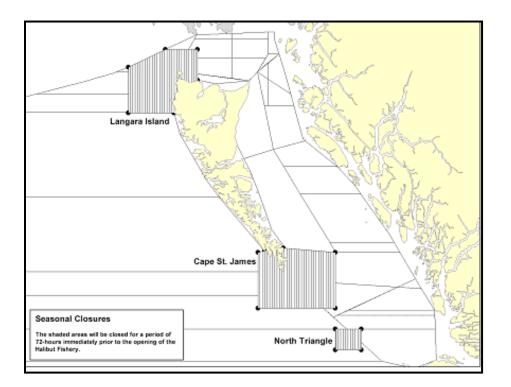


Figure 7. Map of 72-hour "Halibut opening" closure areas

#### 12. OFFSHORE SEAMOUNT FISHERY

#### 12.1. Open Times

The seamount fishery is divided between 'North' and 'South' management areas. One vessel per month from April 1 to September 30 is permitted to participate in the 'South' management area. One vessel per month from May 1 to August 31 is permitted to participate in the 'North' management area.

Seamount application forms will be mailed to licence eligibility holders early in the 2017 calendar year. A lottery draw of applicant licence eligibility holders will determine those vessels permitted to participate in the seamount fishery. If a vessel is selected for the North or South seamount fishery but is unable to participate, the eligibility to participate in the seamount fishery cannot be transferred to another sablefish vessel owner/licence eligibility holder. Rather, the opportunity to participate in the fishery must be declined and will be passed to the next vessel selected from the lottery process.

Successful applicants that wish to fish beyond the 200 nautical mile Exclusive Economic Zone must apply for a Section 68 licence to fish in international waters. Please contact the Pacific Fishery Licence Unit (1-877-535-7307, <u>fishing-peche@dfo-mpo.gc.ca</u>) for details.

#### 12.2. Gear and Monitoring Requirements

Trap gear is permitted in both 'North' and 'South' management areas. Longline gear is prohibited in the 'North' management area. Vessels not equipped with trap gear at the time of lottery entry will not be eligible to participate in the Northern seamount fishery.

Vessels participating in the seamount fisheries must adhere to all monitoring requirements as outlined in the IFMP, Appendix 2 and the conditions of licence. During the months of May and June, vessels in the 'North' fishery must carry an at-sea observer in place of the electronic monitoring. The at-sea observer is required to collect habitat and biological data. If one or both of the May/June trips does not occur, or an at-sea observer is unavailable, then observer coverage will occur in July and/or August. A minimum of two of the four months that could be fished for the 'North' fishery will have at-sea observer coverage.

### **12.3.** Monthly Vessel Limits

For vessels participating in the Sablefish seamount fishery there will be monthly vessel limits. These limits apply to each of the North and South seamount fisheries.

Species	Monthly Vessel Limit
	(fresh, round pounds)
Sablefish	75,000
Rougheye rockfish	5,000
Other rockfish, sole and flounder	1,000

### 12.4. SGaan Kinghlas - Bowie Seamount Marine Protected Area

Commercial fishing activities within the MPA are managed through the Integrated Fisheries Management process. Three zones are identified in the IFMP, some of which are fisheries closures which are used to manage the Sablefish fishery. The Sablefish seamount fishery within the MPA is restricted to Zone 2 of the MPA (Figure 4, Figure 5), with the use of trap gear only. For more information on the S<u>G</u>aan <u>K</u>inghlas-Bowie Seamount Marine Protected Area (SK-B MPA), refer to section 8.2 of the Groundfish IFMP. Annual harvest plans will be developed in consultation with interested parties and specific actions (e.g., openings and closures) for the SK-B Marine Protected Area will be taken under the *Fisheries Act* and its regulations. Efforts will be made to align the IFMP and annual harvest plans with the SK-B MPA Management Plan once it is completed. In 2014, new interim management measures for the Sablefish fishery within the S<u>G</u>aan <u>K</u>inghlas-Bowie Seamount Marine Protected Area (SK-B MPA) have been introduced.

The interim management measures for the "North" management area include:

- Reduced harvest opportunity with the closure of the April and September openings.
- At-sea observer coverage, biosample collection procedures, and deep water cameras and accelerometers deployment, previously required during April and September openings, are now required during the first two trips of the season. The intent is to deploy observers, deep water cameras, and accelerometers on the first two trips. In the situation where the required equipment is unavailable for the second seamount trip of the season, the next seamount trip (i.e. July or August) must carry an observer and follow the biosample collection procedures and the camera deployment protocol. Deep water camera and accelerometer deployment is subject to gear availability and vessel suitability, where suitability is based on the vessel master's experience with the camera deployment protocol and experience fishing at the SK-B MPA.
- To ensure timely retrieval and subsequent redeployment of deep water camera gear, designated landing ports for trips carrying observers and camera equipment will be limited to ports on Vancouver Island and in Metro Vancouver.
- Continue management strategy evaluation work to identify an ecosystem-based fishery management strategy for commercial fishing within Zone 2 of the MPA. This work includes developing an index of abundance for Sablefish at the SK-B MPA.
- Exploratory habitat work will continue with the implementation of a coral and sponge encounter protocol to document corals and sponges in the Zone 2 of the MPA.

In 2014, a process for evaluating management strategies against interim management objectives (e.g., for habitat conservation and Sablefish biomass abundance) to inform future management decisions was started, and will continue into 2017.

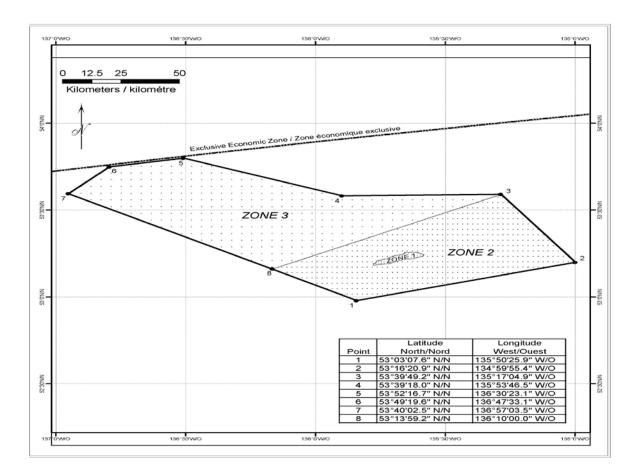


Figure 8. S<u>G</u>aan <u>K</u>inghlas-Bowie Seamount Marine Protected Area. Boundary coordinates are shown here in degrees-minutes-seconds (DMS-format), as per the format in the *Bowie Seamount Marine Protected Area Regulations, 2008*.

Version 1.0

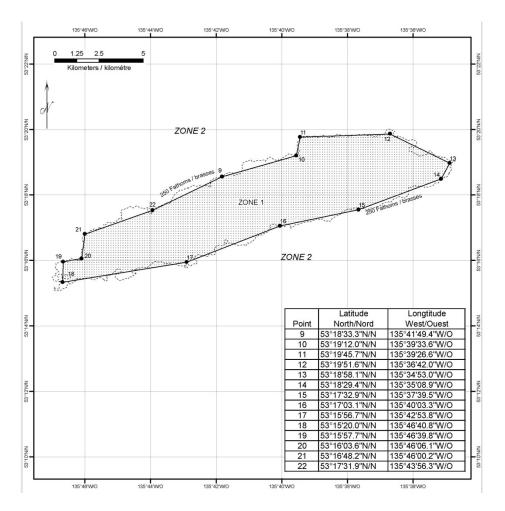


Figure 9. S<u>G</u>aan <u>K</u>inghlas-Bowie Seamount Marine Protected Area Zones. Zone 1 coordinates are shown here in degrees-minutes-seconds (DMS-format), as per the format in the *Bowie Seamount Marine Protected Area Regulations, 2008*.

## TABLE OF CONTENTS

1.	MANA	GEMENT CHANGES AND REMINDERS FOR 2017/2018	3
	1.1.	In-season Changes/Updates	3
	1.2.	Offshore Pacific Hake Management Plan	3
	1.3.	Revised Total Allowable Catches	3
	1.4.	Eulachon Prohibition in the Groundfish Trawl Fishery	
	1.5.	Implementation of Hecate Strait and Queen Charlotte Sound Glass Sponge Reef MPA	A 3
	1.6.	Electronic Collection and Submission of Hail, Logbook, Catch and Landing Data	
	1.7.	Outside Yelloweye Rockfish rebuilding	4
	1.8.	Bocaccio Rebuilding Measures	
	1.9.	National Online Licensing System (NOLS) Client Support - Licensing Services	4
	1.10.	Strait of Georgia Sponge Reef Protection Measures	
2.	APPLIC	CATION	
3.	OPEN '	TIMES	6
4.	FISHIN	IG AREAS	6
5.		ES CLOSURES	
	5.1.	Lingcod	
	5.2.	Rockfish	
6.	- · ·	TE STRAIT AND QUEEN CHARLOTTE SOUND GLASS SPONGE REEFS	
		OTECTED AREAS	6
7.		AT CONSERVATION BOTTOM TRAWL OPEN AND CLOSED AREAS	
7.	7.1.	Areas Open to Bottom Trawling	
	7.1.	Areas Closed to Bottom Trawing	
8.		ASON GROUNDFISH TRAWL CLOSURES - OUTSIDE WATERS	
0.	8.1.	Rockfish Conservation Areas	
	8.1. 8.2.	Gwaii Haanas National Marine Conservation Area.	
	8.2. 8.3.	Haida Gwaii	
	8.3. 8.4.	McIntyre Bay/Masset	
	8.4. 8.5.	Tide Marks	
	8. <i>5</i> . 8.6.	Hecate Strait/Dixon Entrance - Protection of Pacific Cod	
	8.0. 8.7.	Lower West Hecate Strait/Dixon Entrance - Protection of Soft Shell Crabs	
	8.8.	Lower West Coast Vancouver Island - Protection of Pacific Cod	
	8.9.	Area 23 (Barkley Sound)	
	8.10.	Area 24 (Clayoquot Sound)	
9.		ASON GROUNDFISH TRAWL CLOSURES - INSIDE WATERS	
9.	9.1.	Rockfish Conservation Areas	
	9.1. 9.2.	Satellite Channel	
	9.2. 9.3.	Gulf - Bottom Trawl Closures by Subarea	
	9.4.	Gulf - Mid-water Trawl Closures by Subarea	
	9.5.	Strait of Georgia/Howe Sound Sponge Reef Closed Areas	
10.	GEAR.		
10.	10.1.	Mesh Size	
	10.1.	Mesh Measuring Procedure	
	10.2.	Gear Restrictions	
	10.3.	Cod-end Protection Device	
12.		NDFISH SPECIES AND ALLOWABLE CATCHES	
12.	12.1.		
	12.1.	Prohibited Species Species Permitted to be Fished	
	12.2.	Research Allocation	
	12.5.	Annual Trawl Total Allowable Catches	
	12.4. 12.5.	Bocaccio Rockfish Measures	
	14.J.	Docadolo Notkiisii measures	50

			Version 1.0
	12.6.	Prohibition on Shark Finning	
	12.7.	Groundfish Size Limits	
13.		L INDIVIDUAL VESSEL QUOTA ALLOCATIONS	
14.	TRAW	L INDIVIDUAL VESSEL ALLOCATION FORMULA	
	14.1.	Initial 1997 Allocation Formula	
	14.2.	Annual Allocation of Individual Vessel Quota	
15.	INDIV	IDUAL VESSEL QUOTA REALLOCATION RULES	58
	15.1.	Reallocation Rules for Inter-Sector Non-T IVQ	
	15.2.	Groundfish Trawl 2017/2018 Reallocation Sector Rules	
	15.3.	Individual Vessel Quota Species Cap	
	15.4.	Individual Vessel Quota Holdings Cap	61
	15.5.	Quota Overage/Underage Rules	
16.	GROU	NDFISH DEVELOPMENT AUTHORITY	64
	16.1.	Groundfish Development Quota	65
	16.2.	Code of Conduct Quota	
17.	CATC	H MONITORING AND VALIDATION	
	17.1.	Catch Reporting	
	17.2.	Port Monitoring	
	17.3.	At Sea Monitoring	
	17.4.	Conversion Factors	
18.		BUT BY-CATCH MANAGEMENT PLAN	
	18.1.	Halibut Prohibition	
	18.2.	Halibut Mortality Fleet Cap	
	18.3.	Halibut Species Mortality Cap	
	18.4.	Halibut By-catch Reallocation	
	18.5.	Halibut By-catch Quota Overage	
	18.6.	Halibut By-catch Underage	
19.		ΓAT CONSERVATION MEASURES: CORALS AND SPONGES	
17.	19.1.	Coral and Sponge Retention Rules	
	19.1.	Fleet-wide Habitat Bycatch Conservation Limit	
	19.2.	Corals and Sponges Subject to Management Measures	
	19.4.	Habitat Bycatch Conservation Limit Mortality Cap	
	19.5.	Habitat Bycatch Conservation Limit Reallocation	
	19.6.	Habitat Bycatch Conservation Limit Realocation	
	19.0. 19.7.	Habitat Bycatch Conservation Limit Underage	
	19.7.	Habitat Conservation Review Committee	
	19.9.	Encounter Protocol	
	19.10.	Areas Permitted to be Fished	
20.		RELEASED AT SEA	
20.	20.1.	Mortality Rates	
21.		ES AT RISK SHARK ENCOUNTER PROTOCOL	
22.		FISHERY	
23.	EXAN	IPLE OF GROUNDFISH TRAWL FISHING LOGBOOK	79

## 1. MANAGEMENT CHANGES AND REMINDERS FOR 2017/2018

Following is a summary of changes adopted for the Groundfish trawl fishery for the 2017/2018 season following consultation with the Groundfish Trawl Advisory Committee (GTAC). Refer to the specific section within the plan for details of these changes.

## 1.1. In-season Changes/Updates

In-season updates are available on the Fishery Notice website at: <u>http://www-ops2.pac.dfo-mpo.gc.ca/xnet/content/fns/index.cfm?pg=search\_options&lang=</u> <u>en&id=commercial</u>. In-season Sector Catch and Sector Cap summaries are updated daily and can be found at: <u>http://www.pac.dfo-mpo.gc.ca/fm-gp/commercial/ground-fond/index-eng.htm</u>

## **1.2.** Offshore Pacific Hake Management Plan

Offshore Pacific hake management measures, including the Total allowable catch (TAC) for the 2017 season are not included in this document and will be released in-season in an addendum to this harvest plan.

## **1.3.** Revised Total Allowable Catches

Based on updated current information, application of DFO's *Fishery Decision-Making Framework Incorporating the Precautionary Approach*, and consultation with interested parties, revised total allowable catch levels (TACs) have been established for the Trawl sector for Sablefish, Pacific cod, and Canary rockfish.

## 1.4. Eulachon Prohibition in the Groundfish Trawl Fishery

The prohibition on retention of Eulachon (*Thaleichthys pacificus*) by all groundfish trawl licenced vessels will continue for the 2017/2018 season.

## 1.5. Implementation of Hecate Strait and Queen Charlotte Sound Glass Sponge Reef MPA

The Hecate Strait and Queen Charlotte Sound Glass Sponge Reefs Marine Protected Areas have been established to conserve the biological diversity, structural habitat, and ecosystem function of three glass sponge reefs located between Haida Gwaii and the mainland of British Columbia in Hecate Strait and Queen Charlotte Sound. Fisheries closures in these MPA's will take effect on February 21, 2017. The Core Protection Zones will be closed to all fishing activity. The Adaptive Management Zone and Vertical Adaptive Management Zone will be closed to all bottom contact gear and midwater trawl. The Vertical Adaptive Management Zone allows for specified gear types only (midwater hook and line, seine and gillnet).

# 1.6. Electronic Collection and Submission of Hail, Logbook, Catch and Landing Data

On October 8<sup>th</sup>, 2014, the groundfish trawl industry implemented a new data management platform that allows for electronic collection and submission of fishery information to

DFO. This industry platform has been developed for use on tablets and personal computers. It includes elements to meet Hail, Fishing Logbook, At-Sea Observer and Dockside monitoring and data requirements consistent with groundfish trawl licence conditions, the IFMP rules governing the fishery operations, and data confidentiality requirements.

## 1.7. Outside Yelloweye Rockfish rebuilding

Based on updated science information, application of DFO's *Fishery Decision-Making Framework Incorporating the Precautionary Approach*, and consultation with interested parties, the Department is pursuing catch reductions for the outside population of Yelloweye Rockfish in Groundfish Management Areas 3 and 5.

The Department will review the efficacy of catch reduction measures at the end of each fishing season and consider any additional measures necessary to support stock rebuilding. Please refer to conditions of licence and this harvest plan for further information.

## **1.8.** Bocaccio Rebuilding Measures

Based on updated science information, the Department introduced bocaccio catch reduction targets from 2012 catch levels of approximately 137 tonnes (inclusive of trawl, groundfish hook and line, salmon troll, and recreational sectors) to a mortality cap of 75 tonnes over a three year period in order to support stock rebuilding.

As a result of the annual review of groundfish industry's progress in achieving the targeted mortality cap, DFO and the groundfish trawl industry agreed to reductions in the trawl TAC to 110 tonnes for the 2015/2016 season and followed by a further reduction to 80 tonnes for the 2016/2017 season.

The Department and industry continues to review the efficacy of these pilot measures inseason and post season and if and when necessary may consider any additional measures necessary to support stock rebuilding. Please refer to section 9.1.5 of the IFMP, section 12.5 of this harvest plan, and conditions of the groundfish trawl licence for further information and requirements.

## **1.9.** National Online Licensing System (NOLS) Client Support - Licensing Services

All fish harvesters/Licence Holders/vessel owners are now required to use the National Online Licensing System (NOLS) to view, pay for and print their commercial fishing licences, licence conditions and/or receipts.

Training materials, including step-by-step guides and a detailed user training manual, are available online (<u>http://www.dfo-mpo.gc.ca/FM-GP/SDC-CPS/licence-permis-eng.htm</u>) to guide users of the system in completing their licensing transactions. The Department also provides client support and assistance on how to use the system via e-mail at <u>fishing-peche@dfo-mpo.gc.ca</u> or by calling toll-free at 1-877-535-7307 (7:00 AM to 8:00 PM Eastern, Monday to Friday).

For more information on how to register and use the system, visit the Department's website <u>at the website address above</u>, or contact our client support.

## 1.10. Strait of Georgia Sponge Reef Protection Measures

In 2015 DFO implemented fisheries closures for all bottom contact gear to protect nine glass sponges reefs found with the Strait of Georgia. The closures include the reefs and a 150 meter buffer zone that will provide protection of the glass sponge reefs. The coordinates of the closures and an illustration of the reef locations are located in Section 8.5 of this harvest plan.

## 2. APPLICATION

The management strategies and harvest levels contained in this plan apply to vessels operating under the authority of a 2017/2018 groundfish trawl licence off the west coast of Canada.

## 3. OPEN TIMES

With the exception of those seasonal and permanent closures noted in this plan, or closures announced in-season the groundfish trawl fishery will be open from February 21, 2017 to February 20, 2018. Information on in-season changes can be found by accessing the Department's Groundfish Internet site at:

http://www.pac.dfo-mpo.gc.ca/fm-gp/commercial/ground-fond/index-eng.htm

## 4. FISHING AREAS

Fishing is permitted coast wide with the exception of annual and season closures described in sections 5, 6, 7 and 8 below and those areas set out within in season variation orders issued by Fisheries and Oceans Canada. In-season changes are announced through the Fisheries Public Notices system that can be found at the Department's internet site:

http://www-ops2.pac.dfo-mpo.gc.ca/xnet/content/fns/index.cfm

## 5. SPECIES CLOSURES

The following species closures (non-retention) are in effect.

### 5.1. Lingcod

Closed year-round in Areas 12 to 20 and 29, (includes all of Johnstone Strait, Strait of Georgia and Juan de Fuca Strait).

## 5.2. Rockfish

Closed year-round in Areas 12 to 20 and 29, (includes all of Johnstone Strait, Strait of Georgia and Juan de Fuca Strait).

## 6. HECATE STRAIT AND QUEEN CHARLOTTE SOUND GLASS SPONGE REEFS MARINE PROTECTED AREAS

Commercial harvesters are reminded that fishing with bottom trawl and mid water trawl gear is prohibited in the Marine Protected Area described below.

6.1.1. Northern Reef Area

Those waters of subareas 105-2 and 106-1and is described as bounded by a series of rhumb lines drawn from a point:

commencing at	53°11'52.9" N	130°19'47.2" W
to a point at	53°09'22.0" N	130°18'53.0" W
to a point at	53°02'54.5" N	130°25'16.2" W
to a point at	53°03'06.9" N	130°30'35.6" W
to a point at	53°07'17.8" N	130°42'03.2" W
to a point at	53°07'44.5" N	130°46'26.5" W
to a point at	53°13'28.7" N	130°47'28.7" W
dfielt Treesel Commence is 1 Users at Dise		$\mathbf{D}_{1} = \mathbf{C} = \mathbf{C} = \mathbf{C}$

		Version 1.0
to a point at	53°19'20.0" N	130°54'24.2" W
to a point at	53°24'05.4" N	130°48'37.8" W
to a point at	53°23'40.7" N	130°42'52.2" W
to a point at	53°18'42.5" N	130°38'09.3" W
to a point at	53°15'20.6" N	130°33'01.3" W
then back to the point of commencement.		

## 6.1.2. Central Reefs Area

Those waters of subareas 106-2, 107-1, and 107-2 and is described as bounded by a series of rhumb lines drawn from a point:

commencing at	52°00'24.4" N	129°14'12.6" W
to a point at	51°55'50.5" N	129°18'13.8" W
to a point at	51°51'32.5" N	129°36'37.4" W
to a point at	51°53'00.7" N	129°44'03.4" W
to a point at	52°05'14.1" N	129°36'14.1" W
to a point at	52°08'46.0" N	129°33'33.5" W
to a point at	52°15'42.6" N	129°44'12.3" W
to a point at	52°29'35.4" N	129°52'32.7" W
to a point at	52°32'05.4" N	129°53'06.2" W
to a point at	52°34'05.6" N	129°47'51.4" W
to a point at	52°25'42.7" N	129°35'12.2" W
to a point at	52°20'02.8" N	129°29'51.7" W
to a point at	52°09'52.3" N	129°25'29.5" W
then back to the point of commencement		

then back to the point of commencement.

## 6.1.3. Southern Reef Area

Those waters of area 110 and is described as bounded by a series of rhumb lines drawn from a point:

51°24'44.2" N	128°47'58.3" W
51°18'32.5" N	128°40'35.6" W
51°14'57.6" N	128°47'01.2" W
51°14'33.9" N	128°55'45.5" W
51°17'42.3" N	129°00'29.0" W
51°19'24.5" N	129°00'53.6" W
	51°18'32.5" N 51°14'57.6" N 51°14'33.9" N 51°17'42.3" N

21-Feb-2017

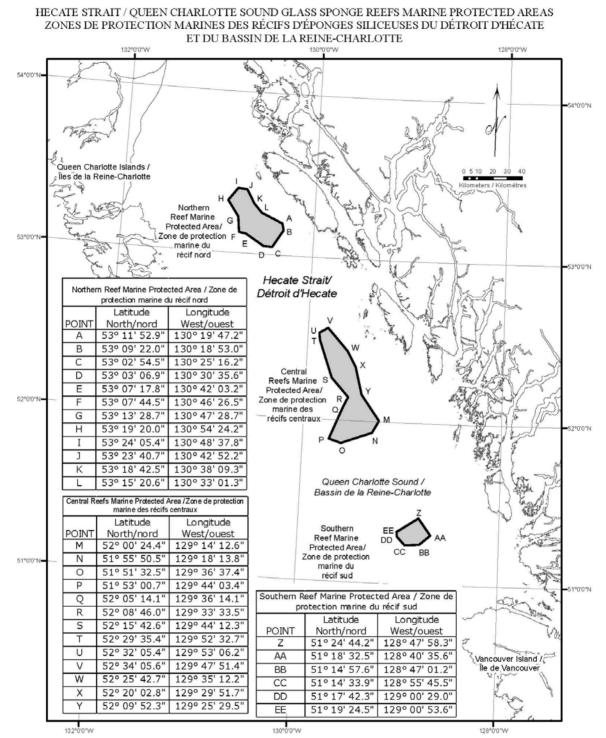


Figure 1. Hecate Strait and Queen Charlotte Sound Glass Sponge Reef Marine Protected Areas. Boundary coordinates are shown here in degrees-minutes-seconds (DMS-format), as per the format in the *Hecate Strait and Queen Charlotte Sound Glass Sponge Reef Marine Protected Areas Regulations*, 2017.

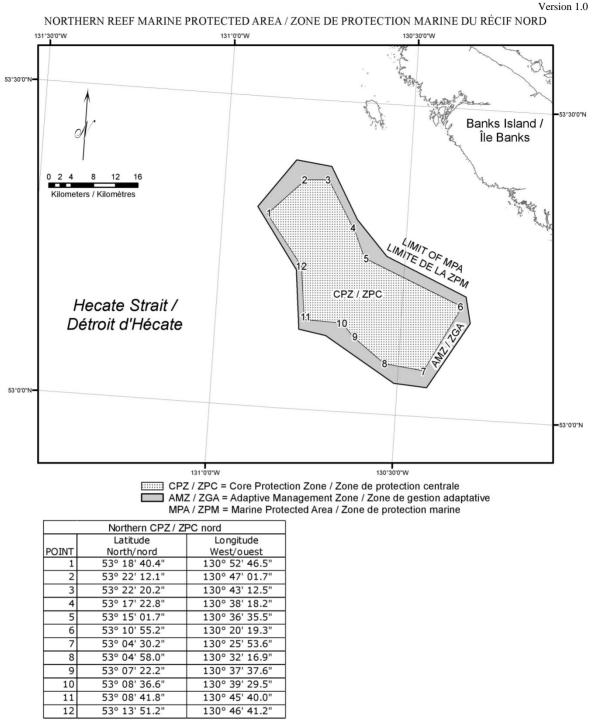


Figure 2. Northern Reef Marine Protected Area. Boundary coordinates are shown here in degrees-minutes-seconds (DMS-format), as per the format in the *Hecate Strait and Queen Charlotte Sound Glass Sponge Reef Marine Protected Areas Regulations*, 2017.

#### 1309301010 1309000134 129930/0/1/ 129901010 128°30'0"W Hecate Strait / Détroit d'Hécate 5 10 20 30 0 52°30'0''N 18-19 Kilometers / Kilomètres Price Island / CPZ 15 Île Price ZPC ZONE 'A' AM 5290'0'' CP 17PC ZONE 'B' LIMIT OF MPAI LINVIE DE LAZOM Queen Charlotte Sound / Bassin de la Reine-Charlotte 130°0'0'W 129°30'0"M 128°30'0"W [IIIIII] CPZ / ZPC = Core Protection Zone / Zone de protection centrale AMZ / ZGA = Adaptive Management Zone / Zone de gestion adaptative MPA / ZPM = Marine Protected Area / Zone de protection marine Central CPZ / ZPC centrale - Zone 'A' Central CPZ / ZPC centrale - Zone 'B' Latitude Longitude Latitude Longitude POINT North/nord West/ouest POINT West/ouest North/nord 24 51° 54' 43.1" 129° 41' 22.2 13 52° 14' 03.4" 129° 38' 33.2 14 52° 16' 54.8" 129° 43' 13.4' 25 52° 01' 22.5" 129° 35' 48.4" 15 52° 21' 57.1" 129° 43' 56.5 26 52° 05' 13.5" 129° 34' 32.5 52° 24' 24.5" 129° 47' 22.8' 27 52° 08' 48.5" 129° 31' 44.1' 16 52° 08' 51.3" 129° 29' 18.0' 52° 29' 05.9" 129° 50' 59.4' 17 28 18 52° 31' 05.2" 129° 50' 13.9 52° 04' 27.1" 129° 21' 17.3' 29 19 52° 31' 06.7" 129° 47' 40.9' 30 51° 59' 40.8" 129° 15' 23.9" 20 52° 27' 42.0" 129° 40' 25.1" 51° 56' 04.5" 129° 18' 46.2" 31 21 52° 25' 22.9" 129° 37' 24.0" 32 51° 52' 55.7" 129° 36' 49.8" 22 52° 19' 47.0" 129° 32' 43.2" 23 52° 16' 18.2" 129° 33' 22.8"

CENTRAL REEFS MARINE PROTECTED AREA / ZONE DE PROTECTION MARINE DES RÉCIFS CENTRAUX

Figure 3. Central Reefs Marine Protected Area. Boundary coordinates are shown here in degreesminutes-seconds (DMS-format), as per the format in the *Hecate Strait and Queen Charlotte Sound Glass Sponge Reef Marine Protected Areas Regulations*, 2017.




Figure 4. Southern Reef Marine Protected Area. Boundary coordinates are shown here in degrees-minutes-seconds (DMS-format), as per the format in the *Hecate Strait and Queen Charlotte Sound Glass Sponge Reef Marine Protected Areas Regulations*, 2017.

## 7. HABITAT CONSERVATION BOTTOM TRAWL OPEN AND CLOSED AREAS

On April 2, 2012 all Canadian Fisheries waters of the Pacific Ocean, except Areas 12 to 20 and 29, and those areas described in 6.1 but not including the closed areas set out in section 6.2, were closed to fishing with bottom trawl gear year round.

Those waters found within the areas described in section 6.1 and Areas 12 to 20 and 29 are open to bottom trawl fishing but are also subject to seasonal area and time closures set out in sections 7 and 8 below, those areas set out within in-season variation orders issued by Fisheries and Oceans Canada and restrictions set out by groundfish trawl licence conditions.

The intent of this closure is to "freeze the bottom trawl footprint" and implement the industry agreed upon habitat conservation measures for protection of corals and sponges in the Pacific Region groundfish trawl fishery. Details of the measures are set out in Section 18 of this plan.

New for 2017/2018 is a reduction of the footprint open area to reflect the Government of Canada decision to prohibit all bottom contact fishing in the Adaptive Management Zone (AMZ) of the Hecate Strait and Queen Charlotte Sound Glass Sponge Reefs Marine Protected Area Changes to the tables below are

## 7.1. Areas Open to Bottom Trawling

e area bounded by a line st	arting at the following coordinates	:
Latitude	Longitude	
49° 59.809 N	127° 43.229 W	То
49° 53.888 N	127° 39.429 W	То
49° 47.009 N	127° 36.857 W	То
49° 46.648 N	127° 32.447 W	То
49° 42.351 N	127° 24.458 W	То
49° 42.125 N	127° 09.255 W	То
49° 33.404 N	126° 52.533 W	То
49° 22.832 N	126° 42.341 W	То
49° 22.063 N	126° 44.803 W	То
49° 16.977 N	126° 31.126 W	То
49° 12.761 N	126° 23.065 W	То
49° 01.174 N	126° 08.749 W	То
48° 59.315 N	126° 01.941 W	То
48° 53.013 N	125° 57.508 W	То
48° 50.187 N	126° 02.869 W	to
48° 40.616 N	125° 56.635 W	to
48° 39.580 N	126° 03.953 W	to
48° 32.282 N	126° 06.531 W	to
48° 27.959 N	126° 03.394 W	to
48° 27.126 N	125° 53.142 W	to
48° 22.176 N	125° 49.761 W	to
48° 21.819 N	125° 37.948 W	to
48° 25.525 N	125° 36.233 W	to
48° 28.736 N	125° 46.117 W	to
48° 38.893 N	125° 47.339 W	to
48° 43.008 N	125° 54.257 W	to
48° 45.763 N	125° 54.296 W	to
48° 47.041 N	125° 45.673 W	to
48° 46.597 N	125° 39.763 W	to
48° 46.817 N	125° 37.872 W	to
48° 50.508 N	125° 39.294 W	to
48° 50.046 N	125° 52.259 W	to
48° 59.401 N	125° 49.371 W	to
48° 59.928 N	125° 41.175 W	to
48° 56.459 N	125° 35.551 W	to
48° 51.113 N	125° 25.062 W	to
48° 43.139 N	125° 14.701 W	to
48° 40.495 N	124° 59.612 W	to
48° 40.055 N	124° 52.992 W	to
48° 36.186 N	124° 45.211 W	to
48° 35.510 N	124° 43.150 W	to
48° 29.631 N	124° 43.150 W	to
48° 30.051 N	124° 45.095 W	to

Those areas open to bottom trawling include;

Appendix 8: Groundfish Trawl Commercial Harvest Plan

		Version 1.0
48° 30.319 N	124° 47.217 W	to
48° 30.402 N	124° 49.164 W	to
48° 30.356 N	124° 51.370 W	to
48° 30.050 N	124° 54.089 W	to
48° 29.579 N	124° 57.163 W	to
48° 28.630 N	125° 01.051 W	to
48° 27.678 N	125° 04.484 W	to
48° 26.944 N	125° 06.784 W	to
48° 25.441 N	125° 11.115 W	to
48° 24.593 N	125° 13.299 W	to
48° 22.587 N	125° 17.934 W	to
48° 21.029 N	125° 21.263 W	to
48° 19.867 N	125° 24.738 W	to
48° 18.945 N	125° 28.268 W	to
48° 17.879 N	125° 32.336 W	to
48° 16.897 N	125° 35.784 W	to
48° 14.405 N	125° 43.311 W	to
48° 13.269 N	125° 46.384 W	to
48° 11.763 N	125° 50.270 W	to
48° 10.544 N	125° 53.663 W	to
48° 10.626 N	125° 55.597 W	to
48° 13.868 N	125° 56.102 W	to
48° 12.664 N	126° 00.427 W	to
48° 13.286 N	126° 02.020 W	to
48° 15.002 N	126° 00.618 W	to
48° 17.494 N	126° 02.081 W	to
48° 20.205 N	126° 00.343 W	to
48° 20.245 N	125° 55.877 W	to
48° 20.581 N	125° 54.903 W	to
48° 20.878 N	125° 55.008 W	to
48° 21.041 N	125° 54.208 W	to
48° 21.353 N	125° 53.594 W	to
48° 21.545 N	125° 53.613 W	to
48° 21.880 N	125° 54.126 W	to
48° 22.288 N	125° 52.993 W	to
48° 22.448 N	125° 53.096 W	to
48° 22.471 N	125° 53.957 W	to
48° 22.566 N	125° 55.954 W	to
48° 23.460 N	125° 55.366 W	to
48° 23.629 N	125° 56.074 W	to
48° 21.951 N	125° 57.530 W	to
48° 21.111 N	125° 58.360 W	to
48° 20.663 N	126° 00.056 W	to
48° 19.270 N	126° 03.511 W	to
48° 18.739 N	126° 06.761 W	to
48° 18.684 N	126° 10.750 W	to
48° 21.061 N	126° 11.770 W	to
48° 21.126 N	126° 14.451 W	to

Version 1.0		
to	126° 20.174 W	48° 26.118 N
to	126° 22.016 W	48° 29.126 N
to	126° 20.178 W	48° 33.379 N
to	126° 23.048 W	48° 34.467 N
to	126° 27.916 W	48° 40.353 N
to	126° 31.921 W	48° 40.543 N
to	126° 35.986 W	48° 42.725 N
to	126° 38.362 W	48° 44.768 N
to	126° 40.717 W	48° 45.685 N
to	126° 43.985 W	48° 48.664 N
to	126° 41.271 W	48° 52.138 N
to	126° 44.543 W	48° 51.742 N
to	126° 48.816 W	48° 53.256 N
to	126° 55.684 W	48° 52.156 N
to	126° 57.647 W	48° 57.252 N
to	127° 00.513 W	49° 01.290 N
to	127° 01.422 W	49° 03.862 N
to	127° 03.120 W	49° 06.191 N
to	127° 06.958 W	49° 07.635 N
to	127° 09.581 W	49° 10.438 N
to	127° 08.704 W	49° 13.031 N
to	127° 13.994 W	49° 17.868 N
to	127° 20.499 W	49° 22.002 N
to	127° 21.276 W	49° 24.518 N
to	127° 23.957 W	49° 26.396 N
to	127° 30.164 W	49° 28.473 N
to	127° 27.433 W	49° 30.533 N
to	127° 30.217 W	49° 31.898 N
to	127° 39.588 W	49° 28.077 N
to	127° 41.843 W	49° 31.783 N
to	127° 43.864 W	49° 32.573 N
to	127° 45.631 W	49° 37.243 N
to	127° 47.190 W	49° 37.822 N
to	127° 48.462 W	49° 40.544 N
to	127° 47.395 W	49° 45.440 N
to	127° 49.937 W	49° 44.699 N
to	128° 00.322 W	49° 49.856 N
to	128° 01.591 W	49° 53.598 N
to	128° 08.093 W	49° 57.176 N
to	128° 11.103 W	49° 59.447 N
to	128° 08.656 W	49° 59.375 N
to	128° 01.460 W	49° 55.224 N
to	127° 59.073 W	49° 55.539 N
to	127° 59.161 W	49° 56.421 N
to	127° 58.095 W	49° 57.492 N
to	127° 55.615 W	49° 57.929 N
to	127° 55.615 W	49° 57.928 N
to	127° 53.415 W	49° 58.634 N

to	127° 48.395 W	49° 57.570 N
to	127° 46.679 W	49° 58.406 N
then back to the starting point at	127° 46.067 W	49° 59.707 N
	127° 43.229 W	49° 59.809 N

The area bounded by a line starting at the following coordinates:

The area bounded by a line sta	<u> </u>	
Latitude	Longitude	
50° 38.618 N	128° 23.065 W	to
50° 35.471 N	128° 18.171 W	to
50° 29.032 N	128° 18.023 W	to
50° 28.974 N	128° 15.804 W	to
50° 27.337 N	128° 15.830 W	to
50° 25.800 N	128° 11.004 W	to
50° 24.400 N	128° 01.542 W	to
50° 22.383 N	128° 01.169 W	to
50° 21.363 N	128° 06.377 W	to
50° 10.412 N	128° 03.688 W	to
50° 06.562 N	127° 58.430 W	to
50° 05.853 N	128° 00.459 W	to
50° 06.917 N	128° 02.523 W	to
50° 08.695 N	128° 05.470 W	to
50° 10.836 N	128° 07.862 W	to
50° 14.931 N	128° 07.572 W	to
50° 18.050 N	128° 17.465 W	to
50° 19.418 N	128° 19.306 W	to
50° 19.612 N	128° 26.330 W	to
50° 21.594 N	128° 28.965 W	to
50° 24.326 N	128° 29.531 W	to
50° 27.319 N	128° 33.495 W	to
50° 26.724 N	128° 35.989 W	to
50° 32.725 N	128° 36.957 W	to
50° 32.263 N	128° 39.454 W	to
50° 34.931 N	128° 41.332 W	to
50° 34.762 N	128° 45.516 W	to
50° 37.004 N	128° 47.791 W	to
50° 39.490 N	128° 53.501 W	to
50° 42.471 N	129° 01.154 W	to
50° 43.871 N	128° 58.204 W	to
50° 43.382 N	128° 54.963 W	to
50° 42.505 N	128° 44.999 W	to
50° 37.421 N	128° 38.210 W	to
50° 38.763 N	128° 30.162 W	to
50° 42.195 N	128° 30.926 W	to
50° 44.375 N	128° 28.568 W	to
50° 45.137 N	128° 25.804 W	then back to the starting point at
50° 38.618 N	128° 23.065 W	
The area bounded by a line sta	rting at the following coor	dinates:

Version 1.0	1	
	Longitude	Latitude
to	129° 20.011 W	50° 44.881 N
to	129° 22.292 W	50° 44.874 N
to	129° 25.674 W	50° 48.362 N
to	129° 37.166 W	50° 51.571 N
to	129° 35.183 W	50° 54.971 N
to	129° 32.185 W	50° 58.318 N
to	129° 30.065 W	50° 57.793 N
to	129° 32.539 W	50° 54.210 N
to	129° 19.559 W	50° 50.452 N
then back to the starting point at	129° 17.162 W	50° 46.537 N
	129° 20.011 W	50° 44.881 N
dinates:	rting at the following coord	The area bounded by a line sta
	Longitude	Latitude
to	127° 50.163 W	51° 02.273 N
to	127° 55.343 W	51° 02.072 N
to	127° 56.344 W	51° 04.116 N
then back to the starting point at	127° 52.645 W	51° 04.497 N
	127° 50.163 W	51° 02.273 N
dinates:	rting at the following coord	The area bounded by a line sta
	Longitude	Latitude
to	129° 56.915 W	51° 07.405 N
to	130° 04.351 W	51° 07.270 N
to	130° 08.498 W	51° 09.836 N
to	130° 10.331 W	51° 15.873 N
to	130° 11.087 W	51° 21.286 N
to	130° 05.740 W	51° 23.380 N
to	130° 03.154 W	51° 25.938 N
to	129° 59.662 W	51° 25.898 N
to	129° 57.199 W	51° 23.877 N
to	129° 55.567 W	51° 18.293 N
to	129° 51.884 W	51° 16.561 N
then back to the starting point at	129° 49.987 W	51° 14.076 N
	129° 56.915 W	51° 07.405 N
dinates:	rting at the following coord	The area bounded by a line sta
	Longitude	Latitude
to	131° 12.671 W	51° 59.143 N
to	131° 15.927 W	51° 58.833 N
to	131° 20.418 W	52° 01.643 N
to	131° 22.520 W	52° 03.820 N
then back to the starting point at	131° 21.160 W	52° 06.049 N
	131° 12.671 W	51° 59.143 N
dinates:	rting at the following coord	The area bounded by a line sta
	Longitude	Latitude
to	131° 30.193 W	52° 07.470 N
to	131° 33.328 W	52° 06.309 N
to	131° 35.370 W	52° 08.119 N
to	131° 35.365 W	52° 10.819 N

LatitudeLongitude $51^\circ 54.657 N$ $129^\circ 41.313 W$ to $51^\circ 52.686 N$ $129^\circ 30.228 W$ to $51^\circ 52.686 N$ $129^\circ 30.228 W$ to $51^\circ 53.3976 N$ $129^\circ 02.28 W$ to $51^\circ 50.454 N$ $129^\circ 09.881 W$ to $51^\circ 58.380 N$ $129^\circ 09.881 W$ to $51^\circ 56.471 N$ $129^\circ 02.365 W$ to $51^\circ 48.494 N$ $129^\circ 17.570 W$ to $51^\circ 47.337 N$ $129^\circ 01.050 W$ to $51^\circ 40.707 N$ $129^\circ 10.50 W$ to $51^\circ 40.707 N$ $129^\circ 10.50 W$ to $51^\circ 34.503 N$ $129^\circ 22.756 W$ to $51^\circ 34.503 N$ $129^\circ 30.287 W$ to $51^\circ 39.067 N$ $129^\circ 30.287 W$ to $51^\circ 37.268 N$ $129^\circ 30.287 W$ to $51^\circ 37.268 N$ $129^\circ 50.466 W$ to $51^\circ 37.268 N$ $129^\circ 50.466 W$ to $51^\circ 37.358 N$ $129^\circ 5.571 W$ to $51^\circ 34.818 N$ $130^\circ 01.657 W$ to $51^\circ 43.221 N$ $130^\circ 08.050 W$ to $51^\circ 43.221 N$ $130^\circ 08.050 W$ to $51^\circ 44.82 N$ $130^\circ 10.818 W$ to $51^\circ 42.925 N$ $130^\circ 10.818 W$ to $51^\circ 39.575 N$ $130^\circ 22.029 W$ to $51^\circ 39.575 N$ $130^\circ 28.022 W$ to $51^\circ 34.548 N$ $130^\circ 28.022 W$ to $51^\circ 34.548 N$ $130^\circ 28.022 W$ to $51^\circ 34.548 N$ $130^\circ 28.022 W$ to $51^\circ 39.633 N$ $130^\circ 28.022 W$ to<	51° 53.282 N	129° 29.591 W	
LatitudeLongitude $51^\circ$ 54.657 N $129^\circ$ 41.313 Wto $51^\circ$ 52.686 N $129^\circ$ 38.069 Wto $51^\circ$ 53.976 N $129^\circ$ 30.228 Wto $51^\circ$ 50.454 N $129^\circ$ 02.28 Wto $51^\circ$ 58.380 N $129^\circ$ 09.881 Wto $51^\circ$ 56.471 N $129^\circ$ 02.365 Wto $51^\circ$ 56.471 N $129^\circ$ 02.365 Wto $51^\circ$ 54.737 N $129^\circ$ 01.050 Wto $51^\circ$ 47.337 N $129^\circ$ 10.50 Wto $51^\circ$ 40.707 N $129^\circ$ 00.811 Wto $51^\circ$ 40.134 N $129^\circ$ 22.756 Wto $51^\circ$ 34.503 N $129^\circ$ 22.756 Wto $51^\circ$ 34.607 N $129^\circ$ 30.287 Wto $51^\circ$ 39.067 N $129^\circ$ 30.287 Wto $51^\circ$ 37.268 N $129^\circ$ 50.466 Wto $51^\circ$ 37.268 N $129^\circ$ 50.451 Wto $51^\circ$ 37.268 N $129^\circ$ 56.351 Wto $51^\circ$ 34.818 N $130^\circ$ 01.657 Wto $51^\circ$ 34.21 N $130^\circ$ 05.574 Wto $51^\circ$ 34.221 N $130^\circ$ 08.850 Wto $51^\circ$ 42.225 N $130^\circ$ 18.850 Wto $51^\circ$ 44.182 N $130^\circ$ 18.827 Wto $51^\circ$ 34.548 N $130^\circ$ 28.777 Wto $51^\circ$ 35.575 N $130^\circ$ 28.777 Wto $51^\circ$ 35.575 N $130^\circ$ 28.777 Wto $51^\circ$ 34.548 N $130^\circ$ 28.777 Wto $51^\circ$ 34.548 N $130^\circ$ 28.777 Wto $51^\circ$ 34.548 N $130^\circ$ 28.777 Wto $51^\circ$ 36.948 N $130^\circ$ 31.708 Wto	51° 51.542 N	129° 36.623 W	then back to the starting poin at
Latitude         Longitude           51° 54.657 N         129° 41.313 W         to           51° 52.686 N         129° 38.069 W         to           51° 52.686 N         129° 38.069 W         to           51° 53.976 N         129° 26.740 W         to           51° 58.380 N         129° 09.881 W         to           51° 56.471 N         129° 02.365 W         to           51° 48.494 N         129° 17.570 W         to           51° 47.337 N         129° 00.811 W         to           51° 40.707 N         129° 00.811 W         to           51° 40.707 N         129° 22.756 W         to           51° 41.34 N         129° 22.756 W         to           51° 34.503 N         129° 20.287 W         to           51° 33.999 N         129° 30.287 W         to           51° 33.999 N         129° 30.287 W         to           51° 33.959 N         130° 01.657 W         to           51° 33.959 N         130° 01.657 W         to           51° 34.818 N         130° 01.657 W         to           51° 42.262 N         130° 08.050 W         to           51° 42.662 N         130° 08.050 W         to           51° 42.662 N         130° 18.257 W			
LatitudeLongitude $51^\circ 54.657$ N $129^\circ 41.313$ Wto $51^\circ 52.686$ N $129^\circ 38.069$ Wto $51^\circ 52.686$ N $129^\circ 30.228$ Wto $51^\circ 53.976$ N $129^\circ 26.740$ Wto $51^\circ 58.380$ N $129^\circ 02.365$ Wto $51^\circ 56.471$ N $129^\circ 02.365$ Wto $51^\circ 56.471$ N $129^\circ 01.050$ Wto $51^\circ 47.337$ N $129^\circ 01.050$ Wto $51^\circ 44.070$ N $129^\circ 10.96$ Wto $51^\circ 44.070$ N $129^\circ 20.811$ Wto $51^\circ 44.0134$ N $129^\circ 21.756$ Wto $51^\circ 34.503$ N $129^\circ 22.756$ Wto $51^\circ 34.503$ N $129^\circ 23.22766$ Wto $51^\circ 33.099$ N $129^\circ 30.287$ Wto $51^\circ 33.099$ N $129^\circ 30.287$ Wto $51^\circ 37.268$ N $129^\circ 50.466$ Wto $51^\circ 34.21$ N $130^\circ 01.657$ Wto $51^\circ 34.221$ N $130^\circ 01.657$ Wto $51^\circ 44.221$ N $130^\circ 01.657$ Wto $51^\circ 44.201$ N $130^\circ 02.574$ Wto $51^\circ 42.262$ N $130^\circ 08.50$ Wto $51^\circ 44.182$ N $130^\circ 10.818$ Wto $51^\circ 44.182$ N $130^\circ 10.818$ Wto $51^\circ 34.548$ N $130^\circ 23.132$ Wto $51^\circ 34.548$ N $130^\circ 31.222$ Wto $51^\circ 34.548$ N $130^\circ 23.132$ Wto $51^\circ 34.548$ N $130^\circ 23.132$ Wto $51^\circ 34.548$ N $130^\circ 23.132$ Wto $51^\circ 34.548$ N $130^\circ 22.202$ Wto </td <td></td> <td></td> <td></td>			
LatitudeLongitude $51^\circ$ 54.657 N129° 41.313 Wto $51^\circ$ 52.686 N129° 38.069 Wto $51^\circ$ 52.686 N129° 30.228 Wto $51^\circ$ 53.976 N129° 30.228 Wto $51^\circ$ 50.454 N129° 02.365 Wto $51^\circ$ 56.471 N129° 02.365 Wto $51^\circ$ 56.471 N129° 10.50 Wto $51^\circ$ 48.494 N129° 17.570 Wto $51^\circ$ 48.494 N129° 10.050 Wto $51^\circ$ 47.337 N129° 01.050 Wto $51^\circ$ 40.134 N129° 13.986 Wto $51^\circ$ 34.503 N129° 22.756 Wto $51^\circ$ 34.503 N129° 36.221 Wto $51^\circ$ 38.199 N129° 30.287 Wto $51^\circ$ 38.199 N129° 50.466 Wto $51^\circ$ 33.959 N130° 01.657 Wto $51^\circ$ 34.818 N130° 08.050 Wto $51^\circ$ 34.818 N130° 10.818 Wto $51^\circ$ 34.818 N130° 10.818 Wto $51^\circ$ 34.818 N130° 10.818 Wto $51^\circ$ 34.818 N130° 20.815 Wto $51^\circ$ 34.818 N130° 23.132 Wto $51^\circ$ 44.82 N130° 28.022 Wto $51^\circ$ 44.82 N130° 28.022 Wto $51^\circ$ 34.538 N130° 28.022 Wto $51^\circ$ 34.548 N130° 31.708 Wto $51^\circ$ 35.575 N130° 28.202 Wto $51^\circ$ 3			
LatitudeLongitude $51^\circ$ 54.657 N129° 41.313 Wto $51^\circ$ 52.686 N129° 30.228 Wto $51^\circ$ 53.976 N129° 30.228 Wto $51^\circ$ 50.454 N129° 26.740 Wto $51^\circ$ 58.380 N129° 09.881 Wto $51^\circ$ 56.471 N129° 17.570 Wto $51^\circ$ 48.494 N129° 17.570 Wto $51^\circ$ 47.337 N129° 01.050 Wto $51^\circ$ 47.337 N129° 01.050 Wto $51^\circ$ 47.337 N129° 13.986 Wto $51^\circ$ 40.707 N129° 00.811 Wto $51^\circ$ 43.503 N129° 30.287 Wto $51^\circ$ 34.503 N129° 30.287 Wto $51^\circ$ 33.199 N129° 30.287 Wto $51^\circ$ 33.959 N130° 00.194 Wto $51^\circ$ 33.959 N130° 01.657 Wto $51^\circ$ 37.358 N129° 50.466 Wto $51^\circ$ 33.959 N130° 05.574 Wto $51^\circ$ 43.21 N130° 18.257 Wto $51^\circ$ 43.21 N130° 18.257 Wto $51^\circ$ 44.182 N130° 18.18 Wto $51^\circ$ 35.575 N130° 23.132 Wto $51^\circ$ 34.548 N130° 28.777 Wto $51^\circ$ 34.548 N130° 31.222 Wto $51^\circ$ 34.548 N130° 31.222 Wto $51^\circ$ 34.548 N130° 28.777 Wto $51^\circ$ 34.548 N130° 28.777 Wto $51^\circ$ 34.548 N130° 28.777 Wto $51^\circ$ 34.548 N130° 21.782 Wto $51^\circ$ 34.548 N130° 21.792 Wto $51^\circ$ 3			
LatitudeLongitude $51^\circ 54.657$ N $129^\circ 41.313$ Wto $51^\circ 52.686$ N $129^\circ 38.069$ Wto $51^\circ 52.686$ N $129^\circ 30.228$ Wto $51^\circ 50.454$ N $129^\circ 26.740$ Wto $51^\circ 58.380$ N $129^\circ 09.881$ Wto $51^\circ 56.471$ N $129^\circ 02.365$ Wto $51^\circ 56.471$ N $129^\circ 17.570$ Wto $51^\circ 47.337$ N $129^\circ 01.050$ Wto $51^\circ 47.337$ N $129^\circ 01.050$ Wto $51^\circ 40.707$ N $129^\circ 00.811$ Wto $51^\circ 40.707$ N $129^\circ 0.287$ Wto $51^\circ 34.503$ N $129^\circ 22.756$ Wto $51^\circ 34.503$ N $129^\circ 30.287$ Wto $51^\circ 33.199$ N $129^\circ 30.287$ Wto $51^\circ 33.959$ N $130^\circ 00.194$ Wto $51^\circ 37.268$ N $129^\circ 50.366$ Wto $51^\circ 37.358$ N $129^\circ 56.351$ Wto $51^\circ 37.358$ N $129^\circ 56.351$ Wto $51^\circ 42.662$ N $130^\circ 08.050$ Wto $51^\circ 42.662$ N $130^\circ 18.257$ Wto $51^\circ 41.201$ N $130^\circ 23.132$ Wto $51^\circ 41.201$ N $130^\circ 23.132$ Wto $51^\circ 34.548$ N $130^\circ 31.222$ Wto $51^\circ 34.548$ N $130^\circ 31.708$ Wto $51^\circ 34.548$ N $130^\circ 31.708$ Wto $51^\circ 34.548$ N $130^\circ 31.708$ Wto $51^\circ 34.548$ N $130^\circ 22.202$ Wto $51^\circ 34.548$ N $130^\circ 28.443$ Wto $51^\circ 34.548$ N $130^\circ 28.443$ Wto <td></td> <td></td> <td></td>			
LatitudeLongitude $51^\circ$ 54.657 N129° 41.313 Wto $51^\circ$ 52.686 N129° 38.069 Wto $51^\circ$ 52.686 N129° 30.228 Wto $51^\circ$ 53.976 N129° 30.228 Wto $51^\circ$ 50.454 N129° 62.740 Wto $51^\circ$ 58.380 N129° 09.881 Wto $51^\circ$ 56.471 N129° 02.365 Wto $51^\circ$ 48.494 N129° 17.570 Wto $51^\circ$ 47.337 N129° 00.811 Wto $51^\circ$ 40.707 N129° 00.811 Wto $51^\circ$ 40.707 N129° 00.811 Wto $51^\circ$ 40.707 N129° 22.756 Wto $51^\circ$ 34.503 N129° 22.756 Wto $51^\circ$ 34.503 N129° 30.287 Wto $51^\circ$ 34.503 N129° 30.287 Wto $51^\circ$ 33.067 N129° 30.287 Wto $51^\circ$ 33.959 N130° 00.194 Wto $51^\circ$ 33.959 N130° 01.657 Wto $51^\circ$ 34.818 N130° 01.657 Wto $51^\circ$ 34.818 N130° 01.657 Wto $51^\circ$ 34.818 N130° 05.574 Wto $51^\circ$ 34.818 N130° 10.818 Wto $51^\circ$ 42.662 N130° 08.050 Wto $51^\circ$ 41.201 N130° 20.815 Wto $51^\circ$ 34.548 N130° 23.132 Wto $51^\circ$ 34.548 N130° 23.132 Wto $51^\circ$ 34.548 N130° 28.02 Wto $51^\circ$ 34.548 N130° 28.02 Wto $51^\circ$ 34.660 N130° 28.02 Wto $51^\circ$ 34.660 N130° 22.20 Wto $51^\circ$ 34			
LatitudeLongitude $51^\circ$ 54.657 N $129^\circ$ 41.313 Wto $51^\circ$ 52.686 N $129^\circ$ 38.069 Wto $51^\circ$ 53.976 N $129^\circ$ 30.228 Wto $51^\circ$ 50.454 N $129^\circ$ 26.740 Wto $51^\circ$ 50.454 N $129^\circ$ 09.881 Wto $51^\circ$ 56.471 N $129^\circ$ 02.365 Wto $51^\circ$ 56.471 N $129^\circ$ 01.050 Wto $51^\circ$ 47.337 N $129^\circ$ 01.050 Wto $51^\circ$ 40.707 N $129^\circ$ 01.050 Wto $51^\circ$ 40.707 N $129^\circ$ 01.81 Wto $51^\circ$ 40.707 N $129^\circ$ 22.756 Wto $51^\circ$ 34.503 N $129^\circ$ 22.756 Wto $51^\circ$ 38.199 N $129^\circ$ 30.287 Wto $51^\circ$ 38.199 N $129^\circ$ 30.287 Wto $51^\circ$ 39.067 N $129^\circ$ 30.287 Wto $51^\circ$ 33.959 N $130^\circ$ 00.194 Wto $51^\circ$ 33.959 N $130^\circ$ 00.194 Wto $51^\circ$ 34.818 N $130^\circ$ 01.657 Wto $51^\circ$ 34.818 N $130^\circ$ 08.050 Wto $51^\circ$ 42.662 N $130^\circ$ 08.050 Wto $51^\circ$ 42.662 N $130^\circ$ 08.050 Wto $51^\circ$ 44.182 N $130^\circ$ 18.257 Wto $51^\circ$ 34.513 N $130^\circ$ 20.291 Wto $51^\circ$ 34.548 N $130^\circ$ 28.022 Wto $51^\circ$ 34.548 N $130^\circ$ 28.777 Wto $51^\circ$ 34.548 N $130^\circ$ 28.777 Wto $51^\circ$ 34.548 N $130^\circ$ 28.002 Wto $51^\circ$ 34.548 N $130^\circ$ 28.002 Wto $51^\circ$ 34.548 N $130^\circ$ 28.002 Wto <td></td> <td></td> <td></td>			
LatitudeLongitude $51^\circ 54.657 N$ $129^\circ 41.313 W$ to $51^\circ 52.686 N$ $129^\circ 38.069 W$ to $51^\circ 52.686 N$ $129^\circ 30.228 W$ to $51^\circ 53.976 N$ $129^\circ 30.228 W$ to $51^\circ 50.454 N$ $129^\circ 26.740 W$ to $51^\circ 58.380 N$ $129^\circ 09.881 W$ to $51^\circ 56.471 N$ $129^\circ 02.365 W$ to $51^\circ 48.494 N$ $129^\circ 10.50 W$ to $51^\circ 47.337 N$ $129^\circ 01.050 W$ to $51^\circ 47.337 N$ $129^\circ 01.050 W$ to $51^\circ 40.134 N$ $129^\circ 13.986 W$ to $51^\circ 40.134 N$ $129^\circ 22.756 W$ to $51^\circ 34.503 N$ $129^\circ 22.756 W$ to $51^\circ 34.503 N$ $129^\circ 22.756 W$ to $51^\circ 33.99 N$ $129^\circ 30.287 W$ to $51^\circ 37.268 N$ $129^\circ 50.466 W$ to $51^\circ 37.268 N$ $129^\circ 50.466 W$ to $51^\circ 33.959 N$ $130^\circ 01.657 W$ to $51^\circ 34.818 N$ $130^\circ 01.657 W$ to $51^\circ 34.818 N$ $130^\circ 05.574 W$ to $51^\circ 42.62 N$ $130^\circ 08.050 W$ to $51^\circ 42.62 N$ $130^\circ 08.050 W$ to $51^\circ 44.182 N$ $130^\circ 10.818 W$ to $51^\circ 44.182 N$ $130^\circ 20.291 W$ to $51^\circ 34.548 N$ $130^\circ 23.132 W$ to $51^\circ 34.548 N$ $130^\circ 28.777 W$ to $51^\circ 34.548 N$ $130^\circ 28.777 W$ to $51^\circ 34.548 N$ $130^\circ 28.002 W$ to $51^\circ 34.548 N$ $130^\circ 28.002 W$ to<			
LatitudeLongitude $51^{\circ}$ 54.657 N129° 41.313 Wto $51^{\circ}$ 52.686 N129° 38.069 Wto $51^{\circ}$ 53.976 N129° 30.228 Wto $51^{\circ}$ 50.454 N129° 20.28 Wto $51^{\circ}$ 56.471 N129° 20.365 Wto $51^{\circ}$ 56.471 N129° 01.050 Wto $51^{\circ}$ 56.471 N129° 01.050 Wto $51^{\circ}$ 48.494 N129° 17.570 Wto $51^{\circ}$ 47.337 N129° 00.811 Wto $51^{\circ}$ 40.134 N129° 13.986 Wto $51^{\circ}$ 34.503 N129° 22.756 Wto $51^{\circ}$ 34.503 N129° 30.287 Wto $51^{\circ}$ 38.199 N129° 30.287 Wto $51^{\circ}$ 38.199 N129° 30.287 Wto $51^{\circ}$ 33.959 N130° 00.194 Wto $51^{\circ}$ 37.268 N129° 50.466 Wto $51^{\circ}$ 37.358 N129° 56.351 Wto $51^{\circ}$ 34.818 N130° 01.657 Wto $51^{\circ}$ 43.221 N130° 10.577 Wto $51^{\circ}$ 44.82 N130° 10.818 Wto $51^{\circ}$ 44.82 N130° 20.815 Wto $51^{\circ}$ 34.548 N130° 28.777 Wto $51^{\circ}$ 34.548 N130° 28.777 Wto $51^{\circ}$ 34.548 N130° 28.777 Wto $51^{\circ}$ 34.548 N130° 31.222 Wto $51^{\circ}$ 34.548 N130° 31.222 Wto $51^{\circ}$ 34.548 N </td <td></td> <td></td> <td></td>			
LatitudeLongitude $51^\circ$ 54.657 N129° 41.313 Wto $51^\circ$ 52.686 N129° 38.069 Wto $51^\circ$ 53.976 N129° 30.228 Wto $51^\circ$ 53.976 N129° 20.740 Wto $51^\circ$ 50.454 N129° 20.740 Wto $51^\circ$ 58.380 N129° 09.881 Wto $51^\circ$ 56.471 N129° 02.365 Wto $51^\circ$ 48.494 N129° 17.570 Wto $51^\circ$ 47.337 N129° 01.050 Wto $51^\circ$ 47.337 N129° 00.811 Wto $51^\circ$ 40.707 N129° 00.811 Wto $51^\circ$ 40.707 N129° 13.986 Wto $51^\circ$ 34.503 N129° 22.756 Wto $51^\circ$ 34.503 N129° 30.287 Wto $51^\circ$ 38.199 N129° 30.287 Wto $51^\circ$ 38.199 N129° 30.287 Wto $51^\circ$ 33.959 N130° 00.194 Wto $51^\circ$ 37.268 N129° 50.466 Wto $51^\circ$ 33.959 N130° 01.657 Wto $51^\circ$ 33.959 N130° 05.574 Wto $51^\circ$ 43.221 N130° 18.257 Wto $51^\circ$ 44.82 N130° 18.257 Wto $51^\circ$ 44.82 N130° 18.257 Wto $51^\circ$ 44.925 N130° 28.77 Wto $51^\circ$ 34.548 N130° 28.777 Wto $51^\circ$ 34.548 N130° 31.728 Wto $51^\circ$ 34.548 N130° 31.708 Wto $51^\circ$ 3			
LatitudeLongitude $51^{\circ}$ 54.657 N $129^{\circ}$ 41.313 Wto $51^{\circ}$ 52.686 N $129^{\circ}$ 38.069 Wto $51^{\circ}$ 53.976 N $129^{\circ}$ 30.228 Wto $51^{\circ}$ 50.454 N $129^{\circ}$ 26.740 Wto $51^{\circ}$ 50.454 N $129^{\circ}$ 26.740 Wto $51^{\circ}$ 56.471 N $129^{\circ}$ 02.365 Wto $51^{\circ}$ 56.471 N $129^{\circ}$ 02.365 Wto $51^{\circ}$ 48.494 N $129^{\circ}$ 17.570 Wto $51^{\circ}$ 47.337 N $129^{\circ}$ 01.050 Wto $51^{\circ}$ 40.707 N $129^{\circ}$ 00.811 Wto $51^{\circ}$ 40.134 N $129^{\circ}$ 13.986 Wto $51^{\circ}$ 34.503 N $129^{\circ}$ 30.287 Wto $51^{\circ}$ 38.199 N $129^{\circ}$ 30.287 Wto $51^{\circ}$ 37.268 N $129^{\circ}$ 30.287 Wto $51^{\circ}$ 37.358 N $129^{\circ}$ 36.221 Wto $51^{\circ}$ 37.358 N $129^{\circ}$ 56.351 Wto $51^{\circ}$ 33.959 N $130^{\circ}$ 01.657 Wto $51^{\circ}$ 43.221 N $130^{\circ}$ 01.657 Wto $51^{\circ}$ 43.221 N $130^{\circ}$ 01.818 Wto $51^{\circ}$ 42.662 N $130^{\circ}$ 08.050 Wto $51^{\circ}$ 42.662 N $130^{\circ}$ 20.815 Wto $51^{\circ}$ 42.925 N $130^{\circ}$ 20.815 Wto $51^{\circ}$ 39.513 N $130^{\circ}$ 23.132 Wto $51^{\circ}$ 39.51			
LatitudeLongitude $51^{\circ}$ 54.657 N $129^{\circ}$ 41.313 Wto $51^{\circ}$ 52.686 N $129^{\circ}$ 38.069 Wto $51^{\circ}$ 52.686 N $129^{\circ}$ 30.228 Wto $51^{\circ}$ 53.976 N $129^{\circ}$ 30.228 Wto $51^{\circ}$ 50.454 N $129^{\circ}$ 26.740 Wto $51^{\circ}$ 58.380 N $129^{\circ}$ 09.881 Wto $51^{\circ}$ 56.471 N $129^{\circ}$ 09.881 Wto $51^{\circ}$ 56.471 N $129^{\circ}$ 01.050 Wto $51^{\circ}$ 48.494 N $129^{\circ}$ 17.570 Wto $51^{\circ}$ 44.337 N $129^{\circ}$ 01.050 Wto $51^{\circ}$ 44.737 N $129^{\circ}$ 01.050 Wto $51^{\circ}$ 47.337 N $129^{\circ}$ 00.811 Wto $51^{\circ}$ 44.707 N $129^{\circ}$ 00.811 Wto $51^{\circ}$ 44.707 N $129^{\circ}$ 30.287 Wto $51^{\circ}$ 34.503 N $129^{\circ}$ 30.287 Wto $51^{\circ}$ 38.199 N $129^{\circ}$ 30.287 Wto $51^{\circ}$ 39.067 N $129^{\circ}$ 30.287 Wto $51^{\circ}$ 39.067 N $129^{\circ}$ 30.287 Wto $51^{\circ}$ 37.268 N $129^{\circ}$ 50.466 Wto $51^{\circ}$ 37.358 N $129^{\circ}$ 50.466 Wto $51^{\circ}$ 37.358 N $129^{\circ}$ 56.351 Wto $51^{\circ}$ 34.818 N $130^{\circ}$ 01.657 Wto $51^{\circ}$ 44.82 N $130^{\circ}$ 08.050 Wto $51^{\circ}$ 44.82 N $130^{\circ}$ 08.050 Wto $51^{\circ}$ 44.82 N $130^{\circ}$ 08.051 Wto $51^{\circ}$ 44.182 N $130^{\circ}$ 20.815 Wto $51^{\circ}$ 34.548 N $130^{\circ}$ 23.132 Wto $51^{\circ}$ 34.548 N			
LatitudeLongitude $51^{\circ}$ 54.657 N $129^{\circ}$ 41.313 Wto $51^{\circ}$ 52.686 N $129^{\circ}$ 38.069 Wto $51^{\circ}$ 52.686 N $129^{\circ}$ 30.228 Wto $51^{\circ}$ 53.976 N $129^{\circ}$ 30.228 Wto $51^{\circ}$ 50.454 N $129^{\circ}$ 26.740 Wto $51^{\circ}$ 50.454 N $129^{\circ}$ 26.740 Wto $51^{\circ}$ 56.471 N $129^{\circ}$ 09.881 Wto $51^{\circ}$ 56.471 N $129^{\circ}$ 02.365 Wto $51^{\circ}$ 48.494 N $129^{\circ}$ 17.570 Wto $51^{\circ}$ 48.494 N $129^{\circ}$ 01.050 Wto $51^{\circ}$ 47.337 N $129^{\circ}$ 00.811 Wto $51^{\circ}$ 40.707 N $129^{\circ}$ 00.811 Wto $51^{\circ}$ 40.707 N $129^{\circ}$ 03.287 Wto $51^{\circ}$ 34.503 N $129^{\circ}$ 22.756 Wto $51^{\circ}$ 34.503 N $129^{\circ}$ 30.287 Wto $51^{\circ}$ 39.067 N $129^{\circ}$ 30.287 Wto $51^{\circ}$ 39.067 N $129^{\circ}$ 30.287 Wto $51^{\circ}$ 39.067 N $129^{\circ}$ 30.287 Wto $51^{\circ}$ 37.268 N $129^{\circ}$ 50.466 Wto $51^{\circ}$ 37.268 N $129^{\circ}$ 50.466 Wto $51^{\circ}$ 37.358 N $129^{\circ}$ 56.351 Wto $51^{\circ}$ 37.358 N $129^{\circ}$ 56.351 Wto $51^{\circ}$ 42.662 N $130^{\circ}$ 08.050 Wto $51^{\circ}$ 42.662 N $130^{\circ}$ 18.257 Wto $51^{\circ}$ 44.182 N $130^{\circ}$ 18.257 Wto $51^{\circ}$ 34.513 N $130^{\circ}$ 20.815 Wto $51^{\circ}$ 34.513 N $130^{\circ}$ 23.132 Wto $51^{\circ}$ 35.57			to
LatitudeLongitude $51^{\circ} 54.657 N$ $129^{\circ} 41.313 W$ to $51^{\circ} 52.686 N$ $129^{\circ} 38.069 W$ to $51^{\circ} 52.686 N$ $129^{\circ} 30.228 W$ to $51^{\circ} 53.976 N$ $129^{\circ} 30.228 W$ to $51^{\circ} 50.454 N$ $129^{\circ} 26.740 W$ to $51^{\circ} 50.454 N$ $129^{\circ} 09.881 W$ to $51^{\circ} 58.380 N$ $129^{\circ} 09.881 W$ to $51^{\circ} 56.471 N$ $129^{\circ} 02.365 W$ to $51^{\circ} 48.494 N$ $129^{\circ} 17.570 W$ to $51^{\circ} 47.337 N$ $129^{\circ} 01.050 W$ to $51^{\circ} 40.707 N$ $129^{\circ} 00.811 W$ to $51^{\circ} 40.707 N$ $129^{\circ} 00.811 W$ to $51^{\circ} 40.707 N$ $129^{\circ} 13.986 W$ to $51^{\circ} 40.707 N$ $129^{\circ} 22.756 W$ to $51^{\circ} 34.503 N$ $129^{\circ} 22.756 W$ to $51^{\circ} 34.503 N$ $129^{\circ} 36.221 W$ to $51^{\circ} 39.067 N$ $129^{\circ} 30.287 W$ to $51^{\circ} 37.268 N$ $129^{\circ} 50.466 W$ to $51^{\circ} 37.268 N$ $129^{\circ} 50.466 W$ to $51^{\circ} 33.959 N$ $130^{\circ} 01.657 W$ to $51^{\circ} 37.358 N$ $129^{\circ} 56.351 W$ to $51^{\circ} 42.662 N$ $130^{\circ} 08.050 W$ to $51^{\circ} 42.662 N$ $130^{\circ} 08.050 W$ to $51^{\circ} 44.182 N$ $130^{\circ} 18.257 W$ to $51^{\circ} 41.201 N$ $130^{\circ} 20.291 W$ to $51^{\circ} 39.513 N$ $130^{\circ} 23.132 W$ to $51^{\circ} 34.548 N$ $130^{\circ} 28.777 W$ to			to
LatitudeLongitude $51^{\circ}$ 54.657 N $129^{\circ}$ 41.313 Wto $51^{\circ}$ 52.686 N $129^{\circ}$ 38.069 Wto $51^{\circ}$ 52.686 N $129^{\circ}$ 30.228 Wto $51^{\circ}$ 53.976 N $129^{\circ}$ 26.740 Wto $51^{\circ}$ 50.454 N $129^{\circ}$ 26.740 Wto $51^{\circ}$ 58.380 N $129^{\circ}$ 09.881 Wto $51^{\circ}$ 56.471 N $129^{\circ}$ 02.365 Wto $51^{\circ}$ 48.494 N $129^{\circ}$ 17.570 Wto $51^{\circ}$ 47.337 N $129^{\circ}$ 01.050 Wto $51^{\circ}$ 40.707 N $129^{\circ}$ 00.811 Wto $51^{\circ}$ 40.707 N $129^{\circ}$ 00.811 Wto $51^{\circ}$ 40.707 N $129^{\circ}$ 22.756 Wto $51^{\circ}$ 34.503 N $129^{\circ}$ 22.756 Wto $51^{\circ}$ 34.503 N $129^{\circ}$ 22.756 Wto $51^{\circ}$ 38.199 N $129^{\circ}$ 30.287 Wto $51^{\circ}$ 39.067 N $129^{\circ}$ 36.221 Wto $51^{\circ}$ 37.268 N $129^{\circ}$ 50.466 Wto $51^{\circ}$ 33.959 N $130^{\circ}$ 00.194 Wto $51^{\circ}$ 34.818 N $130^{\circ}$ 01.657 Wto $51^{\circ}$ 34.818 N $130^{\circ}$ 01.657 Wto $51^{\circ}$ 43.221 N $130^{\circ}$ 08.050 Wto $51^{\circ}$ 44.182 N $130^{\circ}$ 08.050 Wto $51^{\circ}$ 44.182 N $130^{\circ}$ 18.257 Wto $51^{\circ}$ 44.182 N $130^{\circ}$ 20.815 Wto $51^{\circ}$ 44.1201 N $130^{\circ}$ 20.815 Wto $51^{\circ}$ 39.513 N $130^{\circ}$ 20.291 Wto $51^{\circ}$ 39.513 N $130^{\circ}$ 23.132 Wto			to
LatitudeLongitude $51^{\circ}$ 54.657 N $129^{\circ}$ 41.313 Wto $51^{\circ}$ 52.686 N $129^{\circ}$ 38.069 Wto $51^{\circ}$ 52.686 N $129^{\circ}$ 30.228 Wto $51^{\circ}$ 53.976 N $129^{\circ}$ 30.228 Wto $51^{\circ}$ 50.454 N $129^{\circ}$ 26.740 Wto $51^{\circ}$ 58.380 N $129^{\circ}$ 09.881 Wto $51^{\circ}$ 56.471 N $129^{\circ}$ 02.365 Wto $51^{\circ}$ 56.471 N $129^{\circ}$ 01.050 Wto $51^{\circ}$ 44.394 N $129^{\circ}$ 17.570 Wto $51^{\circ}$ 47.337 N $129^{\circ}$ 01.050 Wto $51^{\circ}$ 40.707 N $129^{\circ}$ 00.811 Wto $51^{\circ}$ 40.707 N $129^{\circ}$ 13.986 Wto $51^{\circ}$ 34.503 N $129^{\circ}$ 22.756 Wto $51^{\circ}$ 38.199 N $129^{\circ}$ 30.287 Wto $51^{\circ}$ 39.067 N $129^{\circ}$ 30.287 Wto $51^{\circ}$ 33.959 N $130^{\circ}$ 00.194 Wto $51^{\circ}$ 33.959 N $130^{\circ}$ 00.194 Wto $51^{\circ}$ 33.959 N $130^{\circ}$ 01.657 Wto $51^{\circ}$ 34.818 N $130^{\circ}$ 01.657 Wto $51^{\circ}$ 34.818 N $130^{\circ}$ 03.574 Wto $51^{\circ}$ 43.221 N $130^{\circ}$ 08.050 Wto $51^{\circ}$ 44.182 N $130^{\circ}$ 10.818 Wto $51^{\circ}$ 44.182 N $130^{\circ}$ 18.257 Wto $51^{\circ}$ 41.201 N $130^{\circ}$ 20.815 Wto			to
LatitudeLongitude $51^{\circ}$ 54.657 N $129^{\circ}$ 41.313 Wto $51^{\circ}$ 52.686 N $129^{\circ}$ 38.069 Wto $51^{\circ}$ 52.686 N $129^{\circ}$ 30.228 Wto $51^{\circ}$ 53.976 N $129^{\circ}$ 30.228 Wto $51^{\circ}$ 50.454 N $129^{\circ}$ 26.740 Wto $51^{\circ}$ 58.380 N $129^{\circ}$ 09.881 Wto $51^{\circ}$ 56.471 N $129^{\circ}$ 02.365 Wto $51^{\circ}$ 48.494 N $129^{\circ}$ 17.570 Wto $51^{\circ}$ 47.337 N $129^{\circ}$ 01.050 Wto $51^{\circ}$ 47.337 N $129^{\circ}$ 00.811 Wto $51^{\circ}$ 40.707 N $129^{\circ}$ 00.811 Wto $51^{\circ}$ 40.134 N $129^{\circ}$ 13.986 Wto $51^{\circ}$ 34.503 N $129^{\circ}$ 22.756 Wto $51^{\circ}$ 33.999 N $129^{\circ}$ 30.287 Wto $51^{\circ}$ 37.268 N $129^{\circ}$ 30.287 Wto $51^{\circ}$ 33.959 N $130^{\circ}$ 00.194 Wto $51^{\circ}$ 33.959 N $130^{\circ}$ 00.194 Wto $51^{\circ}$ 34.818 N $130^{\circ}$ 01.657 Wto $51^{\circ}$ 34.818 N $130^{\circ}$ 01.657 Wto $51^{\circ}$ 34.221 N $130^{\circ}$ 08.050 Wto $51^{\circ}$ 44.182 N $130^{\circ}$ 08.050 Wto $51^{\circ}$ 44.182 N $130^{\circ}$ 10.818 Wto $51^{\circ}$ 42.925 N $130^{\circ}$ 18.257 Wto			
LatitudeLongitude $51^{\circ}$ 54.657 N $129^{\circ}$ 41.313 Wto $51^{\circ}$ 52.686 N $129^{\circ}$ 38.069 Wto $51^{\circ}$ 52.686 N $129^{\circ}$ 30.228 Wto $51^{\circ}$ 53.976 N $129^{\circ}$ 30.228 Wto $51^{\circ}$ 50.454 N $129^{\circ}$ 26.740 Wto $51^{\circ}$ 58.380 N $129^{\circ}$ 09.881 Wto $51^{\circ}$ 56.471 N $129^{\circ}$ 02.365 Wto $51^{\circ}$ 48.494 N $129^{\circ}$ 17.570 Wto $51^{\circ}$ 47.337 N $129^{\circ}$ 01.050 Wto $51^{\circ}$ 47.337 N $129^{\circ}$ 00.811 Wto $51^{\circ}$ 40.707 N $129^{\circ}$ 00.811 Wto $51^{\circ}$ 40.134 N $129^{\circ}$ 13.986 Wto $51^{\circ}$ 34.503 N $129^{\circ}$ 22.756 Wto $51^{\circ}$ 38.199 N $129^{\circ}$ 30.287 Wto $51^{\circ}$ 37.268 N $129^{\circ}$ 30.287 Wto $51^{\circ}$ 33.959 N $130^{\circ}$ 00.194 Wto $51^{\circ}$ 33.959 N $130^{\circ}$ 00.194 Wto $51^{\circ}$ 34.818 N $130^{\circ}$ 01.657 Wto $51^{\circ}$ 34.818 N $130^{\circ}$ 01.657 Wto $51^{\circ}$ 34.221 N $130^{\circ}$ 08.050 Wto $51^{\circ}$ 44.182 N $130^{\circ}$ 08.050 Wto			
LatitudeLongitude $51^{\circ}$ 54.657 N $129^{\circ}$ 41.313 Wto $51^{\circ}$ 52.686 N $129^{\circ}$ 38.069 Wto $51^{\circ}$ 52.686 N $129^{\circ}$ 30.228 Wto $51^{\circ}$ 53.976 N $129^{\circ}$ 30.228 Wto $51^{\circ}$ 50.454 N $129^{\circ}$ 26.740 Wto $51^{\circ}$ 58.380 N $129^{\circ}$ 09.881 Wto $51^{\circ}$ 56.471 N $129^{\circ}$ 02.365 Wto $51^{\circ}$ 56.471 N $129^{\circ}$ 17.570 Wto $51^{\circ}$ 44.494 N $129^{\circ}$ 17.570 Wto $51^{\circ}$ 47.337 N $129^{\circ}$ 01.050 Wto $51^{\circ}$ 47.337 N $129^{\circ}$ 00.811 Wto $51^{\circ}$ 40.707 N $129^{\circ}$ 13.986 Wto $51^{\circ}$ 34.503 N $129^{\circ}$ 22.756 Wto $51^{\circ}$ 34.503 N $129^{\circ}$ 30.287 Wto $51^{\circ}$ 37.268 N $129^{\circ}$ 30.287 Wto $51^{\circ}$ 37.268 N $129^{\circ}$ 50.466 Wto $51^{\circ}$ 33.959 N $130^{\circ}$ 00.194 Wto $51^{\circ}$ 33.959 N $130^{\circ}$ 01.657 Wto $51^{\circ}$ 37.358 N $129^{\circ}$ 56.351 Wto $51^{\circ}$ 37.358 N $129^{\circ}$ 56.351 Wto $51^{\circ}$ 43.221 N $130^{\circ}$ 08.050 Wto			
LatitudeLongitude $51^{\circ}$ 54.657 N $129^{\circ}$ 41.313 Wto $51^{\circ}$ 52.686 N $129^{\circ}$ 38.069 Wto $51^{\circ}$ 53.976 N $129^{\circ}$ 30.228 Wto $51^{\circ}$ 50.454 N $129^{\circ}$ 26.740 Wto $51^{\circ}$ 58.380 N $129^{\circ}$ 09.881 Wto $51^{\circ}$ 56.471 N $129^{\circ}$ 02.365 Wto $51^{\circ}$ 56.471 N $129^{\circ}$ 01.050 Wto $51^{\circ}$ 48.494 N $129^{\circ}$ 17.570 Wto $51^{\circ}$ 47.337 N $129^{\circ}$ 01.050 Wto $51^{\circ}$ 40.707 N $129^{\circ}$ 00.811 Wto $51^{\circ}$ 40.707 N $129^{\circ}$ 30.287 Wto $51^{\circ}$ 34.503 N $129^{\circ}$ 30.287 Wto $51^{\circ}$ 39.067 N $129^{\circ}$ 36.221 Wto $51^{\circ}$ 37.268 N $129^{\circ}$ 50.466 Wto $51^{\circ}$ 33.959 N $130^{\circ}$ 00.194 Wto $51^{\circ}$ 37.358 N $129^{\circ}$ 56.351 Wto $51^{\circ}$ 43.221 N $130^{\circ}$ 05.574 Wto			
LatitudeLongitude $51^{\circ}$ 54.657 N $129^{\circ}$ 41.313 Wto $51^{\circ}$ 52.686 N $129^{\circ}$ 38.069 Wto $51^{\circ}$ 53.976 N $129^{\circ}$ 30.228 Wto $51^{\circ}$ 53.976 N $129^{\circ}$ 26.740 Wto $51^{\circ}$ 50.454 N $129^{\circ}$ 26.740 Wto $51^{\circ}$ 58.380 N $129^{\circ}$ 09.881 Wto $51^{\circ}$ 56.471 N $129^{\circ}$ 02.365 Wto $51^{\circ}$ 56.471 N $129^{\circ}$ 17.570 Wto $51^{\circ}$ 48.494 N $129^{\circ}$ 17.570 Wto $51^{\circ}$ 47.337 N $129^{\circ}$ 01.050 Wto $51^{\circ}$ 47.337 N $129^{\circ}$ 00.811 Wto $51^{\circ}$ 40.707 N $129^{\circ}$ 13.986 Wto $51^{\circ}$ 34.503 N $129^{\circ}$ 22.756 Wto $51^{\circ}$ 38.199 N $129^{\circ}$ 30.287 Wto $51^{\circ}$ 39.067 N $129^{\circ}$ 50.466 Wto $51^{\circ}$ 37.268 N $129^{\circ}$ 50.466 Wto $51^{\circ}$ 33.959 N $130^{\circ}$ 00.194 Wto $51^{\circ}$ 34.818 N $130^{\circ}$ 01.657 Wto $51^{\circ}$ 37.358 N $129^{\circ}$ 56.351 Wto			
LatitudeLongitude $51^{\circ} 54.657 N$ $129^{\circ} 41.313 W$ to $51^{\circ} 52.686 N$ $129^{\circ} 38.069 W$ to $51^{\circ} 53.976 N$ $129^{\circ} 30.228 W$ to $51^{\circ} 53.976 N$ $129^{\circ} 30.228 W$ to $51^{\circ} 50.454 N$ $129^{\circ} 26.740 W$ to $51^{\circ} 58.380 N$ $129^{\circ} 09.881 W$ to $51^{\circ} 56.471 N$ $129^{\circ} 02.365 W$ to $51^{\circ} 48.494 N$ $129^{\circ} 17.570 W$ to $51^{\circ} 47.337 N$ $129^{\circ} 01.050 W$ to $51^{\circ} 40.707 N$ $129^{\circ} 00.811 W$ to $51^{\circ} 40.134 N$ $129^{\circ} 13.986 W$ to $51^{\circ} 34.503 N$ $129^{\circ} 30.287 W$ to $51^{\circ} 38.199 N$ $129^{\circ} 36.221 W$ to $51^{\circ} 37.268 N$ $129^{\circ} 50.466 W$ to $51^{\circ} 33.959 N$ $130^{\circ} 00.194 W$ to $51^{\circ} 34.818 N$ $130^{\circ} 01.657 W$ to			
LatitudeLongitude $51^{\circ}$ 54.657 N $129^{\circ}$ 41.313 Wto $51^{\circ}$ 52.686 N $129^{\circ}$ 38.069 Wto $51^{\circ}$ 53.976 N $129^{\circ}$ 30.228 Wto $51^{\circ}$ 53.976 N $129^{\circ}$ 26.740 Wto $51^{\circ}$ 50.454 N $129^{\circ}$ 26.740 Wto $51^{\circ}$ 58.380 N $129^{\circ}$ 09.881 Wto $51^{\circ}$ 56.471 N $129^{\circ}$ 02.365 Wto $51^{\circ}$ 48.494 N $129^{\circ}$ 17.570 Wto $51^{\circ}$ 48.494 N $129^{\circ}$ 17.570 Wto $51^{\circ}$ 47.337 N $129^{\circ}$ 01.050 Wto $51^{\circ}$ 40.707 N $129^{\circ}$ 00.811 Wto $51^{\circ}$ 40.134 N $129^{\circ}$ 13.986 Wto $51^{\circ}$ 34.503 N $129^{\circ}$ 22.756 Wto $51^{\circ}$ 38.199 N $129^{\circ}$ 30.287 Wto $51^{\circ}$ 39.067 N $129^{\circ}$ 36.221 Wto $51^{\circ}$ 37.268 N $129^{\circ}$ 50.466 Wto $51^{\circ}$ 33.959 N $130^{\circ}$ 00.194 Wto			
LatitudeLongitude $51^{\circ}$ 54.657 N $129^{\circ}$ 41.313 Wto $51^{\circ}$ 52.686 N $129^{\circ}$ 38.069 Wto $51^{\circ}$ 53.976 N $129^{\circ}$ 30.228 Wto $51^{\circ}$ 50.454 N $129^{\circ}$ 26.740 Wto $51^{\circ}$ 58.380 N $129^{\circ}$ 09.881 Wto $51^{\circ}$ 56.471 N $129^{\circ}$ 02.365 Wto $51^{\circ}$ 48.494 N $129^{\circ}$ 17.570 Wto $51^{\circ}$ 47.337 N $129^{\circ}$ 01.050 Wto $51^{\circ}$ 40.707 N $129^{\circ}$ 00.811 Wto $51^{\circ}$ 40.134 N $129^{\circ}$ 13.986 Wto $51^{\circ}$ 34.503 N $129^{\circ}$ 30.287 Wto $51^{\circ}$ 39.067 N $129^{\circ}$ 30.287 Wto $51^{\circ}$ 37.268 N $129^{\circ}$ 50.466 Wto			
LatitudeLongitude51° 54.657 N129° 41.313 Wto51° 52.686 N129° 38.069 Wto51° 53.976 N129° 30.228 Wto51° 50.454 N129° 26.740 Wto51° 58.380 N129° 09.881 Wto51° 56.471 N129° 02.365 Wto51° 48.494 N129° 17.570 Wto51° 47.337 N129° 01.050 Wto51° 40.707 N129° 01.050 Wto51° 34.503 N129° 22.756 Wto51° 38.199 N129° 30.287 Wto51° 39.067 N129° 36.221 Wto			
LatitudeLongitude $51^{\circ}$ 54.657 N $129^{\circ}$ 41.313 Wto $51^{\circ}$ 52.686 N $129^{\circ}$ 38.069 Wto $51^{\circ}$ 53.976 N $129^{\circ}$ 30.228 Wto $51^{\circ}$ 53.976 N $129^{\circ}$ 26.740 Wto $51^{\circ}$ 50.454 N $129^{\circ}$ 26.740 Wto $51^{\circ}$ 58.380 N $129^{\circ}$ 09.881 Wto $51^{\circ}$ 56.471 N $129^{\circ}$ 02.365 Wto $51^{\circ}$ 56.471 N $129^{\circ}$ 17.570 Wto $51^{\circ}$ 47.337 N $129^{\circ}$ 01.050 Wto $51^{\circ}$ 40.707 N $129^{\circ}$ 00.811 Wto $51^{\circ}$ 40.134 N $129^{\circ}$ 13.986 Wto $51^{\circ}$ 34.503 N $129^{\circ}$ 22.756 Wto $51^{\circ}$ 38.199 N $129^{\circ}$ 30.287 Wto			
LatitudeLongitude $51^{\circ}$ 54.657 N $129^{\circ}$ 41.313 Wto $51^{\circ}$ 52.686 N $129^{\circ}$ 38.069 Wto $51^{\circ}$ 53.976 N $129^{\circ}$ 30.228 Wto $51^{\circ}$ 53.976 N $129^{\circ}$ 26.740 Wto $51^{\circ}$ 50.454 N $129^{\circ}$ 26.740 Wto $51^{\circ}$ 58.380 N $129^{\circ}$ 09.881 Wto $51^{\circ}$ 56.471 N $129^{\circ}$ 02.365 Wto $51^{\circ}$ 48.494 N $129^{\circ}$ 17.570 Wto $51^{\circ}$ 47.337 N $129^{\circ}$ 01.050 Wto $51^{\circ}$ 40.707 N $129^{\circ}$ 00.811 Wto $51^{\circ}$ 40.134 N $129^{\circ}$ 13.986 Wto $51^{\circ}$ 34.503 N $129^{\circ}$ 22.756 Wto			
LatitudeLongitude $51^{\circ}$ 54.657 N $129^{\circ}$ 41.313 Wto $51^{\circ}$ 52.686 N $129^{\circ}$ 38.069 Wto $51^{\circ}$ 52.686 N $129^{\circ}$ 30.228 Wto $51^{\circ}$ 53.976 N $129^{\circ}$ 30.228 Wto $51^{\circ}$ 50.454 N $129^{\circ}$ 26.740 Wto $51^{\circ}$ 58.380 N $129^{\circ}$ 09.881 Wto $51^{\circ}$ 56.471 N $129^{\circ}$ 02.365 Wto $51^{\circ}$ 48.494 N $129^{\circ}$ 17.570 Wto $51^{\circ}$ 47.337 N $129^{\circ}$ 01.050 Wto $51^{\circ}$ 40.707 N $129^{\circ}$ 00.811 Wto $51^{\circ}$ 40.134 N $129^{\circ}$ 13.986 Wto			
LatitudeLongitude $51^{\circ} 54.657 \text{ N}$ $129^{\circ} 41.313 \text{ W}$ to $51^{\circ} 52.686 \text{ N}$ $129^{\circ} 38.069 \text{ W}$ to $51^{\circ} 53.976 \text{ N}$ $129^{\circ} 30.228 \text{ W}$ to $51^{\circ} 50.454 \text{ N}$ $129^{\circ} 26.740 \text{ W}$ to $51^{\circ} 58.380 \text{ N}$ $129^{\circ} 09.881 \text{ W}$ to $51^{\circ} 56.471 \text{ N}$ $129^{\circ} 02.365 \text{ W}$ to $51^{\circ} 48.494 \text{ N}$ $129^{\circ} 17.570 \text{ W}$ to $51^{\circ} 47.337 \text{ N}$ $129^{\circ} 01.050 \text{ W}$ to $51^{\circ} 40.707 \text{ N}$ $129^{\circ} 00.811 \text{ W}$ to			
LatitudeLongitude $51^{\circ}$ 54.657 N $129^{\circ}$ 41.313 Wto $51^{\circ}$ 52.686 N $129^{\circ}$ 38.069 Wto $51^{\circ}$ 53.976 N $129^{\circ}$ 30.228 Wto $51^{\circ}$ 50.454 N $129^{\circ}$ 26.740 Wto $51^{\circ}$ 58.380 N $129^{\circ}$ 09.881 Wto $51^{\circ}$ 56.471 N $129^{\circ}$ 02.365 Wto $51^{\circ}$ 48.494 N $129^{\circ}$ 17.570 Wto $51^{\circ}$ 47.337 N $129^{\circ}$ 01.050 Wto			
LatitudeLongitude51° 54.657 N129° 41.313 Wto51° 52.686 N129° 38.069 Wto51° 53.976 N129° 30.228 Wto51° 50.454 N129° 26.740 Wto51° 58.380 N129° 09.881 Wto51° 56.471 N129° 02.365 Wto51° 48.494 N129° 17.570 Wto			to
LatitudeLongitude51° 54.657 N129° 41.313 Wto51° 52.686 N129° 38.069 Wto51° 53.976 N129° 30.228 Wto51° 50.454 N129° 26.740 Wto51° 58.380 N129° 09.881 Wto51° 56.471 N129° 02.365 Wto			to
LatitudeLongitude51° 54.657 N129° 41.313 Wto51° 52.686 N129° 38.069 Wto51° 53.976 N129° 30.228 Wto51° 50.454 N129° 26.740 Wto	51° 56.471 N	129° 02.365 W	to
LatitudeLongitude51° 54.657 N129° 41.313 Wto51° 52.686 N129° 38.069 Wto51° 53.976 N129° 30.228 Wto	51° 58.380 N	129° 09.881 W	to
Latitude         Longitude           51° 54.657 N         129° 41.313 W         to           51° 52.686 N         129° 38.069 W         to	51° 50.454 N	129° 26.740 W	to
Latitude         Longitude           51° 54.657 N         129° 41.313 W         to			
Latitude Longitude			
			to
The area bounded by a line starting at the following coordinates:			rdinates:
52° 09.689 N         131° 30.156 W         then back to the starting point           52° 07.470 N         131° 30.193 W			then back to the starting point a

		Version 1
	tarting at the following coordinates	:
Latitude	Longitude	
52° 03.954 N	128° 55.336 W	to
51° 59.325 N	128° 48.224 W	to
51° 59.325 N	128° 48.217 W	to
51° 55.078 N	128° 43.224 W	to
51° 54.560 N	128° 42.789 W	to
51° 54.831 N	128° 34.145 W	to
51° 47.559 N	128° 28.370 W	to
51° 42.017 N	128° 32.314 W	to
51° 35.503 N	128° 32.278 W	to
51° 33.385 N	128° 25.300 W	to
51° 30.791 N	128° 25.029 W	to
51° 30.936 N	128° 16.918 W	to
51° 22.691 N	128° 24.020 W	to
51° 18.696 N	128° 36.181 W	to
51° 18.696 N	128° 36.185 W	to
51° 15.841 N	128° 33.789 W	to
51° 15.841 N	128° 33.786 W	to
51° 08.117 N	128° 18.781 W	to
51° 06.956 N	128° 06.138 W	to
51° 02.091 N	127° 59.009 W	to
50° 56.652 N	127° 45.913 W	to
50° 55.973 N	127° 47.533 W	to
50° 58.632 N	127° 54.176 W	to
50° 59.414 N	128° 12.697 W	to
50° 52.745 N	128° 18.208 W	to
50° 49.565 N	128° 26.843 W	to
50° 49.452 N	128° 29.840 W	to
50° 55.430 N	128° 38.581 W	to
51° 00.068 N	128° 47.466 W	to
51° 04.941 N	128° 49.553 W	to
51° 07.224 N	128° 54.267 W	to
51° 10.198 N	128° 57.983 W	to
51° 10.071 N	129° 03.818 W	to
51° 06.393 N	129° 12.352 W	to
51° 03.100 N	129° 12.332 W	to
51° 01.443 N	129° 19.750 W	to
51° 01.644 N	129° 20.516 W	to
51° 04.094 N	129° 27.966 W	to
51° 20.925 N	129° 35.038 W	to
51° 23.104 N	129° 28.698 W	to
51° 25.763 N	129° 28.018 W	
51° 30.246 N	129° 29.786 W	to
51° 30.246 N 51° 29.482 N	129° 29.786 W 129° 07.998 W	to
		to
51° 31.113 N	128° 44.081 W	to
51° 36.092 N	128° 37.655 W	to
51° 41.088 N	128° 37.919 W	to

	Version 1.0
128° 41.349 W	to
128° 52.021 W	to
128° 55.702 W	to
129° 01.939 W	to
128° 56.308 W	to
128° 56.294 W	to
129° 03.223 W	to
129° 00.681 W	to
128° 48.680 W	to
128° 47.385 W	then back to the starting point at
128° 55.336 W	
	128° 52.021 W           128° 55.702 W           129° 01.939 W           128° 56.308 W           128° 56.294 W           129° 03.223 W           129° 00.681 W           128° 48.680 W           128° 47.385 W

The area bounded by a line st	arting at the following coor	rdinates:
Latitude	Longitude	
52° 35.054 N	130° 55.583 W	to
52° 31.670 N	130° 59.281 W	to
52° 32.736 N	131° 07.172 W	to
52° 36.195 N	131° 19.911 W	to
52° 40.922 N	131° 22.686 W	to
52° 38.800 N	131° 12.817 W	to
52° 37.056 N	130° 53.908 W	then back to the starting point at
52° 35.054 N	130° 55.583 W	

The area bounded by a line starting at the following coordinates:		
Latitude	Longitude	
52° 33.217 N	129° 50.113 W	to
52° 33.182 N	129° 51.995 W	to
52° 41.577 N	129° 51.656 W	to
52° 42.199 N	129° 47.267 W	
52° 34025 N	129° 48.043 W	then back to the starting point at
52° 33.217 N	129° 50.113 W	

The area bounded by a line starting at the following coordinates:		
Latitude	Longitude	
52° 50.520 N	131° 15.200 W	to
52° 48.390 N	131° 16.876 W	to
52° 49.533 N	131° 21.444 W	to
52° 51.596 N	131° 24.032 W	to
52° 58.323 N	131° 15.551 W	to
52° 57.147 N	131° 12.567 W	to
52° 54.053 N	131° 15.026 W	then back to the starting point at
52° 50.520 N	131° 15.200 W	

The area bounded by a line starting at the following coordinates:		
Latitude	Longitude	
54° 18.674 N	130° 59.623 W	to
54° 03.706 N	130° 59.758 W	to
54° 01.410 N	131° 01.233 W	to

		Version 1.0
53° 50.284 N	130° 46.679 W	to
53° 46.895 N	130° 38.094 W	to
53° 41.169 N	130° 34.886 W	to
53° 36.807 N	130° 42.034 W	to
53° 33.471 N	130° 41.479 W	to
53° 29.299 N	130° 46.640 W	to
53° 24.501 N	130° 48.819 W	to
53° 20.066 N	130° 53.513 W	to
53° 18.627 N	130° 53.569 W	to
53° 16.566 N	130° 53.644 W	to
53° 14.010 N	130° 56.597 W	to
53° 07.703 N	130° 52.037 W	to
53° 07.761 N	130° 52.452 W	to
53° 07.742 N	130° 46.442 W	to
53° 07.297 N	130° 42053 W	to
53° 03.115 N	130° 30.593 W	to
53° 02.908 N	130° 25.270 W	to
53° 06.602 N	130° 21.600 W	to
53° 04.267 N	130° 16.592 W	to
52° 57.877 N	130° 11.972 W	to
52° 52.193 N	130° 11.815 W	to
52° 43.435 N	130° 17.773 W	to
52° 30.892 N	130° 17.814 W	to
52° 31.777 N	130° 13.179 W	to
52° 20.299 N	130° 06.992 W	to
52° 26.107 N	129° 57.704 W	to
52° 27.833 N	129° 55.136 W	to
52° 26.267 N	129° 50.839 W	to
52° 28.822 N	129° 52.868 W	to
52° 25.312 N	129° 52.347 W	to
52° 15.127 N	129° 47.347 W	to
52° 18.012 N	130° 00.909 W	to
52° 05.301 N	130° 01.052 W	to
51° 56.240 N	130° 13.023 W	to
51° 48.290 N	130° 28.186 W	to
51° 43.047 N	130° 32.729 W	to
51° 43.462 N	130° 39.072 W	to
51° 39.030 N	130° 39.045 W	to
51° 36.642 N	130° 39.769 W	to
51° 36.397 N	130° 40.729 W	to
51° 37.470 N	130° 42.885 W	to
51° 40.987 N	130° 48.131 W	to
51° 45.587 N	130° 53.435 W	to
51° 47.857 N	130° 52.721 W	to
51° 52.003 N	130° 49.651 W	to
51° 56.272 N	130° 49.419 W	to
52° 04.297 N	130° 54.902 W	to
52° 07.655 N	130° 54.095 W	to
52° 11.891 N	130° 55.909 W	to
	100 00.707 11	~~~~~~~~~~~~~~~~~~~~~~~~~~~~~~~~~~~~~~~

		Version 1.0
52° 14.847 N	130° 59.171 W	to
52° 23.835 N	131° 01.762 W	to
52° 27.415 N	130° 52.618 W	to
52° 17.901 N	130° 45.940 W	to
52° 12.105 N	130° 47.616 W	to
52° 06.160 N	130° 42.488 W	to
52° 05.566 N	130° 37.171 W	to
52° 11.708 N	130° 34.400 W	to
52° 21.956 N	130° 30.939 W	to
52° 27.801 N	130° 31.550 W	to
52° 49.195 N	130° 25.811 W	to
52° 56.149 N	130° 24.656 W	to
52° 56.915 N	130° 30.357 W	to
52° 53.680 N	130° 34.807 W	to
52° 54.575 N	130° 48.256 W	to
52° 58.778 N	130° 57.436 W	to
52° 59.189 N	131° 02.858 W	to
52° 57.056 N	131° 05.250 W	to
52° 57.813 N	131° 09.718 W	to
53° 06.218 N	131° 11.945 W	to
53° 17.027 N	131° 16.633 W	to
53° 16.048 N	131° 34.140 W	to
53° 21.923 N	131° 34.480 W	to
53° 27.367 N	131° 13.805 W	to
53° 35.051 N	131° 12.736 W	to
53° 49.320 N	131° 18.715 W	to
53° 51.369 N	131° 14.600 W	to
54° 09.886 N	131° 16.360 W	to
54° 13.834 N	131° 26.361 W	to
54° 06.417 N	132° 05.342 W	to
54° 09.146 N	132° 36.464 W	to
54° 09.038 N	132° 48.139 W	to
54° 11.352 N	132° 59.334 W	to
54° 16.410 N	133° 00.681 W	to
54° 16.767 N	133° 07.434 W	to
54° 11.731 N	133° 17.490 W	to
54° 06.217 N	133° 21.902 W	to
54° 02.313 N	133° 32.437 W	to
53° 54.732 N	133° 27.077 W	to
53° 43.318 N	133° 16.558 W	to
53° 38.039 N	133° 09.688 W	to
53° 31.137 N	133° 06.062 W	to
53° 07.009 N	132° 38.867 W	to
52° 59.038 N	132° 28.492 W	to
52° 58.062 N	132° 33.354 W	to
53° 04.998 N	132° 42.761 W	to
53° 09.515 N	132° 48.423 W	to
53° 09.829 N	132° 50.391 W	to

		Version 1.0
53° 11.663 N	132° 54.574 W	to
53° 13.697 N	133° 03.954 W	to
53° 16.739 N	133° 10.024 W	to
53° 25.181 N	133° 10.905 W	to
53° 25.602 N	133° 11.551 W	to
53° 26.500 N	133° 11.695 W	to
53° 27.245 N	133° 11.521 W	to
53° 27.898 N	133° 11.640 W	to
53° 28.745 N	133° 12.302 W	to
53° 29.794 N	133° 12.819 W	to
53° 31.938 N	133° 15.788 W	to
53° 35.386 N	133° 19.006 W	to
53° 39.269 N	133° 17.000 W 133° 21.505 W	to
53° 40.714 N	133° 21.516 W	to
53° 41.780 N	133° 20.658 W	to
53° 43.756 N	133° 20.038 W 133° 22.302 W	
		to
53° 44.552 N	133° 23.805 W	to
53° 50.006 N	133° 31.239 W	to
53° 51.217 N	133° 34.287 W	to
53° 57.264 N	133° 39.178 W	to
54° 08.455 N	133° 46.760 W	to
54° 09.051 N	133° 49.089 W	to
54° 18.663 N	133° 57.429 W	to
54° 20.646 N	133° 49.765 W	to
54° 16.330 N	133° 46.417 W	to
54° 16.714 N	133° 38.740 W	to
54° 23.088 N	133° 27.276 W	to
54° 26.473 N	133° 11.763 W	to
54° 21.057 N	133° 03.399 W	to
54° 20.545 N	132° 58.854 W	to
54° 24.518 N	132° 51.692 W	to
54° 22.254 N	132° 46.119 W	to
54° 18.379 N	132° 49.812 W	to
54° 18.038 N	132° 38.386 W	to
54° 15.682 N	132° 21.606 W	to
54° 18.606 N	131° 59.533 W	to
54° 23.291 N	131° 45.403 W	to
54° 24.546 N	131° 30.007 W	to
54° 27.791 N	131° 24.281 W	to
54° 30.901 N	131° 24.237 W	to
54° 35.278 N	131° 30.067 W	to
54° 40.095 N	131° 30.095 W	to
54° 40.145 N	131° 23.463 W	to
54° 34.702 N	131° 15.228 W	
54° 31.897 N	131 13.228 W 130° 58.421 W	to
		to then healt to the starting point at
54° 21.867 N	131° 02.980 W	then back to the starting point at
54° 18.674 N	130° 59.623 W	

## 7.2. Areas Closed to Bottom Trawling

The following areas found within the area open for bottom trawling set out in 6.1 above are closed year round to bottom trawling. Please note that all graphic contained in the harvest plan are for illustration purposes only.

The area bounded by a line starting at the following coordinates:			
Latitude	Longitude		
49° 55.826 N	127° 56.782 W	to	
49° 54.659 N	127° 52.063 W	to	
49° 51.630 N	127° 48.329 W	to	
49° 46.748 N	127° 49.226 W	to	
49° 46.785 N	127° 45.893 W	to	
49° 44.315 N	127° 39.851 W	to	
49° 50.260 N	127° 45.337 W	to	
49° 53.085 N	127° 45.844 W	to	
49° 53.246 N	127° 48.890 W	to	
49° 55.564 N	127° 49.078 W	to	
49° 56.900 N	127° 56.246 W	then back to the starting point at	
49° 55.826 N	127° 56.782 W		

The area bounded by a line st	tarting at the following coor	rdinates:
Latitude	Longitude	
49° 45.317 N	127° 37.786 W	to
49° 44.162 N	127° 39.424 W	to
49° 41.972 N	127° 34.672 W	to
49° 39.943 N	127° 30.293 W	to
49° 35.788 N	127° 24.757 W	to
49° 33.471 N	127° 19.337 W	to
49° 31.809 N	127° 18.780 W	to
49° 29.887 N	127° 16.880 W	to
49° 27.190 N	127° 16.729 W	to
49° 27.378 N	127° 15.044 W	to
49° 30.106 N	127° 15.126 W	to
49° 32.366 N	127° 17.045 W	to
49° 34.753 N	127° 17.787 W	to
49° 36.086 N	127° 22.858 W	to
49° 36.737 N	127° 23.987 W	to
49° 37.638 N	127° 25.436 W	to
49° 40.461 N	127° 25.514 W	to
49° 41.460 N	127° 29.144 W	to
49° 42.804 N	127° 30.855 W	to
49° 42.287 N	127° 34.119 W	to
49° 43.551 N	127° 35.120 W	to
49° 45.631 N	127° 35.552 W	then back to the starting point at
49° 45.317 N	127° 37.786 W	

Latitude	Longitude	
49° 35.186 N	127° 31.480 W	to
49° 37.537 N	127° 35.559 W	to
49° 37.539 N	127° 37.938 W	to
49° 36.244 N	127° 37.918 W	to
49° 34.738 N	127° 35.929 W	to
49° 33.678 N	127° 32.327 W	to
49° 33.698 N	127° 31.097 W	then back to the starting point at
49° 35.186 N	127° 31.480 W	

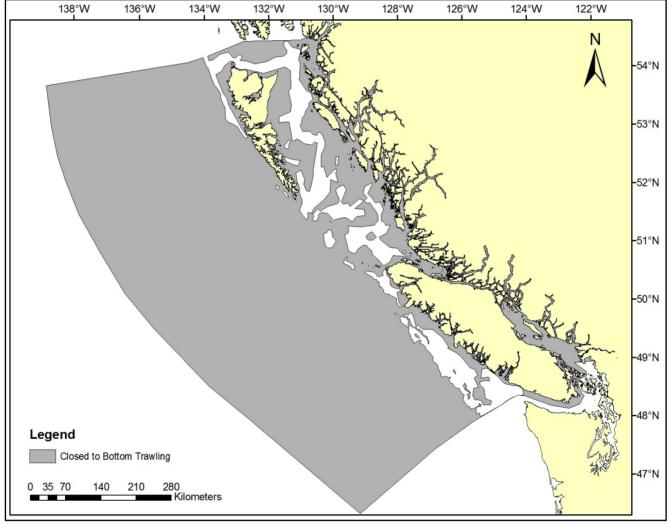
The area bounded by a line starting at the following coordinat	The	area bounded	by a line	starting at the	e following	coordinates
--	-----	--------------	-----------	-----------------	-------------	-------------

	<u> </u>	
Latitude	Longitude	
48° 56.083 N	126° 33.513 W	to
48° 55.163 N	126° 32.844 W	to
48° 57.506 N	126° 33.085 W	to
49° 00.099 N	126° 35.561 W	to
48° 58.766 N	126° 36.837 W	to
48° 57.172 N	126° 36.151 W	to
48° 56.415 N	126° 34.551 W	then back to the starting point at
48° 56.083 N	126° 33.513 W	

The area bounded by a line st	arting at the following coordinates	
Latitude	Longitude	
48° 31.255 N	126° 12.828 W	to
48° 28.864 N	126° 15.021 W	to
48° 28.820 N	126° 11.931 W	to
48° 29.806 N	126° 12.056 W	to
48° 30.079 N	126° 11.010 W	to
48° 32.374 N	126° 11.017 W	to
48° 34.773 N	126° 10.434 W	to
48° 35.707 N	126° 09.618 W	to
48° 36.260 N	126° 11.520 W	to
48° 37.354 N	126° 12.403 W	to
48° 38.846 N	126° 13.715 W	to
48° 38.439 N	126° 15.356 W	to
48° 39.679 N	126° 16.143 W	to
48° 39.787 N	126° 18.207 W	to
48° 40.872 N	126° 16.169 W	to
48° 41.871 N	126° 15.574 W	to
48° 43.188 N	126° 15.818 W	to
48° 44.175 N	126° 18.513 W	to
48° 45.203 N	126° 17.872 W	to
48° 45.366 N	126° 18.449 W	to
48° 42.664 N	126° 21.652 W	to
48° 38.227 N	126° 18.146 W	to
48° 35.258 N	126° 10.986 W	to

48° 32.969 N	126° 15.921 W	then back to the starting point at
48° 31.255 N	126° 12.828 W	

The area bounded by a line starting at the following coordinates:				
Latitude	Longitude			
51° 17.705 N	129° 00.483 W	to		
51° 14.565 N	128° 55.758 W	to		
51° 14.960 N	128° 47.020 W	to		
51° 18.542 N	128° 40.593 W	to		
51° 24.737 N	128° 47.972W	to		
51° 19.408 N	129° 00.893 W	t then back to the starting point at		
51° 17.705 N	129° 00.483 W			



The above graphic is for illustration purposes only.

#### 8. IN-SEASON GROUNDFISH TRAWL CLOSURES - OUTSIDE WATERS

In addition to the closures set within section 6 the following area closures are also in effect for all trawl vessels during the 2017/2018 season. The closures described may change in-season and fishers are reminded to refer to current Fisheries Public Notices prior to conducting any fishing activity. A full description of Areas and Subareas referenced on these figures can be found in *the* 

*Pacific Fishery Management Area Regulations.* The illustrations set out below are for information purposes only.

#### 8.1. Rockfish Conservation Areas

Currently there are 164 Rockfish Conservation Areas (RCAs) in effect and are outlined in the Rockfish Conservation Areas booklet. These booklets can be downloaded from the Department's internet site at: <u>http://www.pac.dfo-mpo.gc.ca/fm-gp/maps-cartes/rca-acs/index-eng.html</u>

#### 8.2. Gwaii Haanas National Marine Conservation Area

Commercial and recreational fishers and harvesters are reminded that extraction of any kind (e.g., fishing, kelp harvest) is not permitted in the areas of the National Marine Conservation Area described below:

8.2.1. Burnaby Narrows

Those waters of Subareas 2-13 and 2-16 inside a line:		
commencing at	52°23.049 N	131°23.438 W
then east to	52°23.077 N	131°22.908 W
following the southern shoreline of Kat		
Island east to	52°23.107 N	131°22.274 W
then east to	52°23.295 N	131°21.34 W
following the western shoreline of		
Burnaby Island south to	52°20.951 N	131°20.509 W
then west to	52°20.733 N	131°21.072 W
then north following the eastern shoreline of Moresby Island back to the point		
of commencement.		

#### 8.2.2. Louscoone Estuary

Those waters of Subareas 2-33 and 2-34 north of a line:			
drawn from 52°11.836 N 131°15.658 W			
then true east to 52°12.271 N 131°14.594 W			

8.2.3. Flamingo Estuary

Those waters of Subarea 2-37 north of a line:		
drawn from	52°14.456 N	131°22.234 W
then southeast to	52°14.246 N	131°21.489 W

8.2.4. Gowgaia Estuary

Those waters of Subarea 2-41 east of a line:			
drawn from 52°24.944 N 131°32.138 W			
then southeast to	52°24.238 N	131°32.024 W	

8.2.5. Cape Saint James

Those waters of Subareas 2-19, 102-3, 130-3 and 142-1 inside a line:		
commencing at	51°56.523 N	131°01.522 W
then southwest to	51°55.627 N	131°02.574 W
then southeast to	51°52.5 N	130°57.919 W
then south to	51°51.676 N	130°57.805 W
then southeast to	51°50.349 N	130°56.442 W
then northeast to	51°51.062 N	130°54.717 W
then north to	51°53.888 N	130°55.608 W
then northwest to	51°58.671 N	130°59.464 W
then west to	51°58.743 N	131°00.606 W
and then following the southern shore of Kungit Island to the point of		
commencement.		

#### 8.2.6. SGang Gwaay

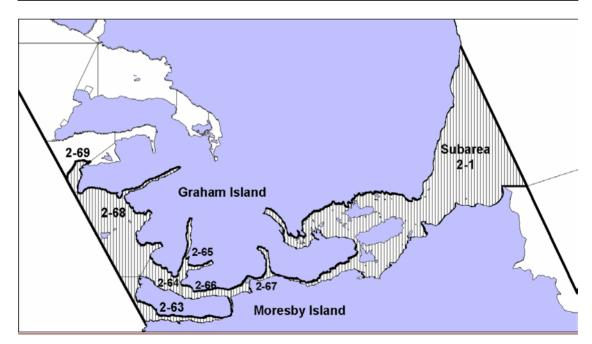
Those waters of Subareas 2-31 and 142-1		
inside a 3 km radius from the centre		
point on Anthony Island located at:	52°05.655 N	131°13.178 W

For more background information on the National Marine Conservation Area please see IFMP section 8.4.

#### 8.3. Haida Gwaii

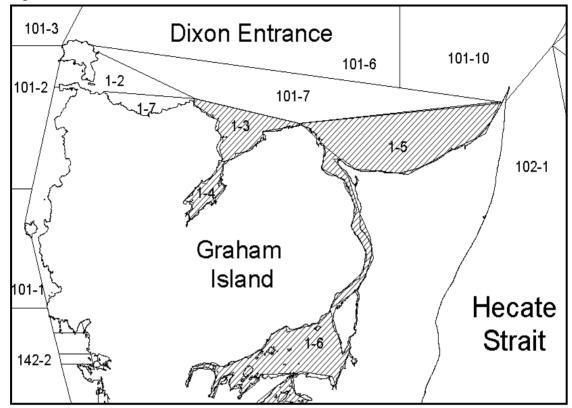
Closed to all trawling (includes both bottom and midwater gear) year-round in Subareas 2-1, 2-63 to 2-68 and those portions of Subarea 2-69 described below. The intent of the closure is to reduce harvesting pressure on localized stocks of fish and to provide improved access to food, social and ceremonial fish for the Haida First Nations

That portion of Subarea 2-69 inside a line:		
that begins at Fame Point	53°17.060' N	132°42.415' W
then to	53°17.060' N	132°43.800' W
then to	53°16.350' N	132°44.700' W
then abutting the boundary of 2-68	53°15.208' N	132°43.597' W
Then to Hunter Point	53°15.208' N	132°42.984' W



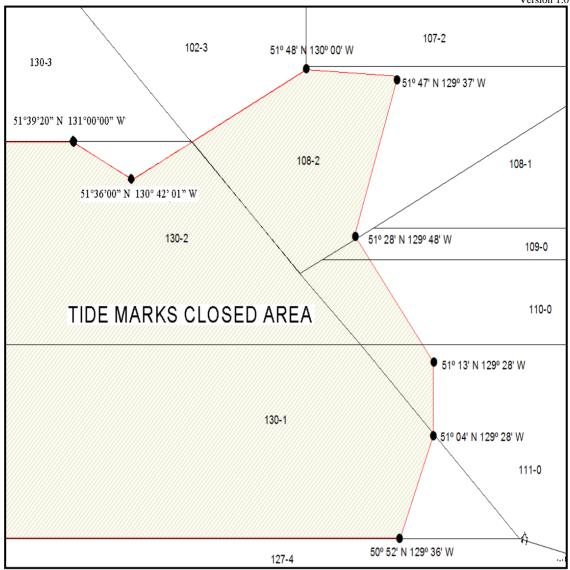
#### 8.4. McIntyre Bay/Masset

Closed to all trawling (includes both bottom and midwater) year-round in Subareas 1-3, 1-4, 1-5 and 1-6. The intent of this closure is to reduce harvesting pressure on localized stocks of fish, minimize the catch of juvenile halibut, and to provide improved access to food, social, and ceremonial fisheries for First Nations.



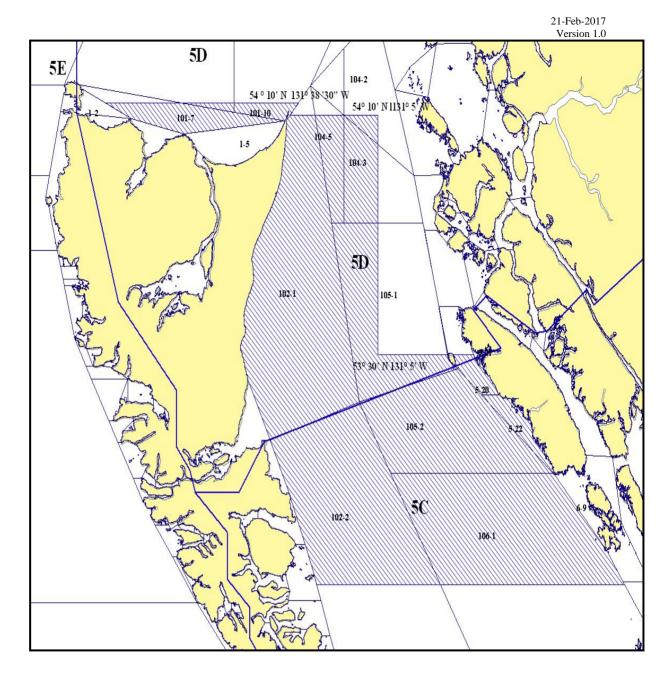
#### 8.5. Tide Marks

Closed to all trawling (includes both bottom and midwater) from February 21, 2017 to May 31, 2017 and from October 1, 2017 to March 31, 2018 in those portions of Areas 109 to 111 and Subareas 130-2, 108-2 and 130-1 found within a line that begins at the intersection of the outer perimeter of Fishing Zone 5 and 51 deg 39.33 min N. lat. then following the northern boundary of Subarea 130-2 to 51 deg 39.33 min N. lat. 131 deg 00 min W. long. then to 51 deg 36.00 min N. lat. 130 deg 42.02 min W. long. then to 51 deg 36.00 min N. lat. 130 deg 42.02 min N. lat. 129 deg 37 min W. long. then to 51 deg 28 min N. lat. 129 deg 48 min N. lat. 129 deg 37 min N. lat. 129 deg 28 min N. lat. 129 deg 28 min W. long. then to 51 deg 36 min W. long. then to 51 deg 52 min N. lat. 129 deg 36 min W. then southern boundary of 130-1 to the outer perimeter of Fishing Zone 5 and back to the point of commencement. The intent of this closure is to reduce harvesting pressure on Pacific Ocean Perch stocks during the spawning period.



## 8.6. Hecate Strait/Dixon Entrance - Protection of Pacific Cod

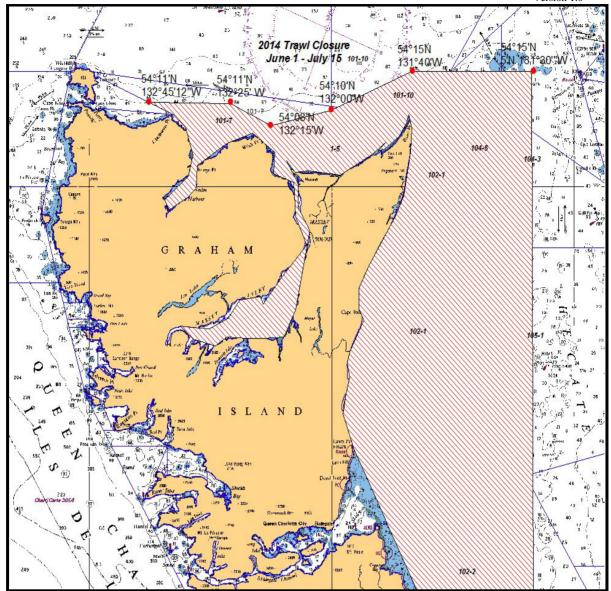
Closed to all trawling (includes both bottom and midwater) from January 1, 2017 to April 30, 2017 and from January 1, 2018 through April 30, 2018 in those portions of area 101, south of 54° 12' N latitude and in those waters of areas 102, 104, 105 and subarea 5-20 found south and westerly of a line commencing at 54 ° 10' N latitude 131° 38 '30" W longitude thence to 54° 10' N latitude 131° 5' W longitude south thence to 53° 30' N latitude 131° 5' W longitude thence to 53° 30' N latitude 131° 5' W longitude thence to 53° 30' N latitude 131° 5' W longitude thence to 53° 30' N latitude 131° 5' W longitude thence westerly to 52° 51'N latitude 131° 41' W longitude thence northerly along the western boundary of subareas 102-2, 102-1 to the point of commencement (revised Jan 27, 2012). This closure is to protect the spawning biomass of Pacific Cod found in Hecate Strait and Dixon Entrance.



## 8.7. Lower West Hecate Strait/Dixon Entrance - Protection of Soft Shell Crabs

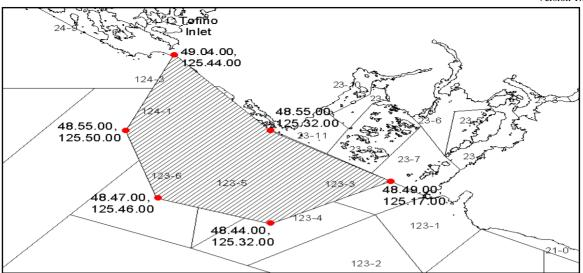
Closed to bottom trawling from June 1, 2017 through July 15, 2017 in Subareas 2-1, 2-2, 2-3, 102-1 and 104-5; that portion of Subarea 101-7, 101-10 and 104-2 south of line commencing at 54°11'N 132°45'12"W thence to 54°11'N 132°25'W thence to 54°08'N 132°15'W thence to 54°10'N 132°00'W thence to 54°15'N 131°40'W thence to 54°15'N 131°10'W; that portion of Subarea 104-2, that is both south of 54°15'N, and west of 131°10'W; that portion of Subarea 104-3, that is west of 131°10'W; that portion of Subarea 102-2, that portion of Subarea 105-1, west of 131°10'W; that portion of Subarea 102-2, that is both north of 53°00'N, and west of 131°10'W. The intent of this closure is to protect crabs during the soft-shell period.





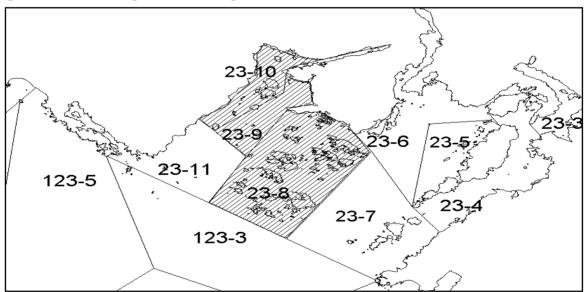
#### 8.8. Lower West Coast Vancouver Island - Protection of Pacific Cod

Closed to all trawling (includes both bottom and midwater) from January 1, 2017 through to March 31, 2017 and from January 1, 2018 to March 31, 2018 in those portions of Subareas 123-3, 123-4, 123-5, 123-6, 124-1 and 124-3 that are found within the area bounded by a line that begins on the Vancouver Island shore near Amphitrite Point lighthouse at 48°55'N latitude 125°32'W longitude; then westerly to 49°04'N latitude 125°44'W longitude; then southerly to 48°55'N latitude 125°46'W longitude; then easterly to 48°44'N latitude 125°32'W longitude; then easterly to 48°49'N latitude 125°17'W longitude; then northerly along the surf line to the point of commencement. The intent of this closure is to reduce the harvesting of Pacific Cod during the spawning period.



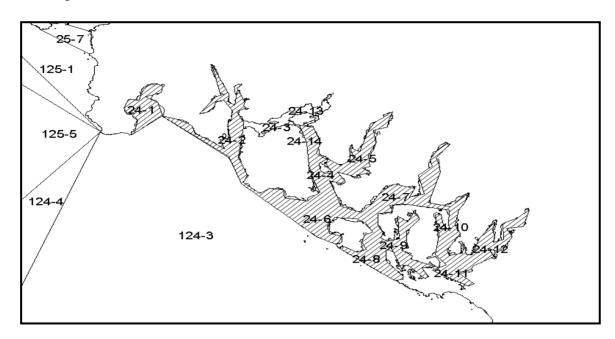
## 8.9. Area 23 (Barkley Sound)

Closed to all trawling (includes both bottom and midwater) from February 25, 2017 through March 25, 2017 in Subareas 23-8 to 23-10. The intent of this closure is to reduce gear conflicts during the roe herring season.



## 8.10. Area 24 (Clayoquot Sound)

Closed year-round to all trawling (includes both bottom and midwater) in Subareas 24-1, 24-2, 24-4 to 24-12 and 24-14. The intent of this closure is to address shellfish interception and shallow water habitat concerns.



## 9. IN-SEASON GROUNDFISH TRAWL CLOSURES - INSIDE WATERS

There are a number of Subareas within the Johnstone, Georgia and Juan de Fuca Straits that are closed to both bottom and mid-water trawling. The closures have been implemented for reasons that include: herring spawn areas, salmon/herring holding areas, conflicts with crab gear, harbour congestion and reduction of harvesting pressure on localized groundfish stocks. A full description of Areas and Subareas referenced on these figures can be found in *the Pacific Fishery Management Area Regulations*.

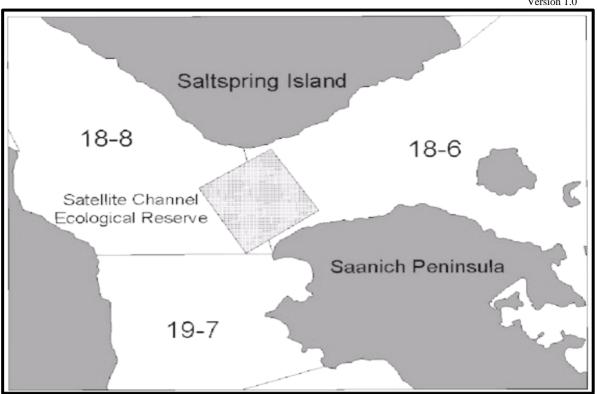
The closures described on the following pages may change in-season. Current Fisheries Public Notices should be referred to prior to fishing.

#### 9.1. Rockfish Conservation Areas

Currently there are 164 Rockfish Conservation Areas (RCAs) in effect and are outlined in the Protecting British Columbia's Rockfish booklet. These booklets can be downloaded from the Department's internet site at: <u>http://www.pac.dfo-mpo.gc.ca/fm-gp/maps-cartes/rca-acs/index-eng.html</u>.

#### 9.2. Satellite Channel

Closed year round to all trawling (includes both bottom and midwater) in that portion of Subarea 18-6 inside a line: that begins at 48 deg 41.46 min N. lat. 123 deg 29.48 min W. long. then to 48 deg 41.96 min N. lat. 123 deg 28.18 min W. long. then to 48 deg 42.82 min N. lat. 123 deg 28.92 min W. long. then to 48 deg 42.32 min N. lat. 123 deg 30.23 min W. long. then to the beginning point. (B.C. Provincial Ecological Reserve Number 67.)



## 9.3. Gulf - Bottom Trawl Closures by Subarea

Subarea(s)	Closure Description	Period Closed
12-6	Those portions of Subarea 12-6 inside a line commencing at Red Point on the north-western shore of Harbledown Island, thence north-westerly to 50°38'N and 126°45'W, thence true east to 50°38' N and 126°35'W, thence true south to Dead Point on the northern shore of Harbledown Island, thence westerly along the north shore of Harbledown Island to the point of commencement at Red Point on Harbledown Island.	All year
12-20	Entire Subarea	All year
12-29, 12-34	Entire Subareas	February 16 to April 30
12-39	Those portions of Subarea 12-39 inside a line commencing at Slope Point on the southern shore of Gilford Island, thence north-westerly in a straight line to the navigational light on Duff Islet in lower Fife Sound, thence north-easterly in a straight line to Powell Point on Gilford Island, thence southerly along the western shore of Gilford Island to the point of	All year

		Version 1.0
Subarea(s)	Closure Description	Period Closed
	commencement at Slope Point.	
12-42	Entire Subarea	All year
12-46	Entire Subarea	February 16 to April
		30
13-1 to 13-17	Entire Subareas	All year
13-33,13-34	Entire Subareas	All year
14-1,14-8	Entire Subareas	All year
14-11,14-14,14-	Entire Subareas	All year
15		-
14-2 to 14-7	Entire Subareas	April 1 to
		September30
14-9,14-10,14-12	Entire Subareas	April 1 to
		September30
16-3,16-4	Entire Subareas	All year
17-1,17-3,17-7	Entire Subareas	All year
17-9,17-14,17-17	Entire Subareas	All year
17-20,17-21	Entire Subareas	All year
18-2	Entire Subareas	All year
18-7, 18-8, 18-9	Entire Subareas	All year
19-1,19-2	Entire Subareas	All year
19-6 to 19-12	Entire Subareas	All year
20-6,20-7	Entire Subareas	All year
28-1 to 28-14	Entire Subareas	All year
29-3,29-4,29-6	Shoreward of 100 m contour line as shown	-
	on CHS charts # 3463 and # 3512.	All year
29-7 to 29-17	Entire Subareas	All year

## 9.4. Gulf - Mid-water Trawl Closures by Subarea

Subarea(s)	Closure Description	Period Closed
10.00		A 11
12-20	Entire Subarea	All year
12-29,12-34,12-46	Entire Subareas	February 16 to April 30
13-1 to 13-17	Entire Subareas	All year
13-33,13-34	Entire Subareas	All year
14-1,14-8	Entire Subareas	All year
14-11,14-14,14-15	Entire Subareas	All year
16-3,16-4	Entire Subareas	All year
17-1,17-7,17-9	Entire Subareas	All year
17-14,17-20,17-21	Entire Subareas	All year
18-7, 18-8	Entire Subareas	All year
18-10	Entire Subareas	All year
19-1,19-2	Entire Subareas	All year
19-6 to 19-12	Entire Subareas	All year
20-6,20-7	Entire Subareas	All year
28-1 to 28-14	Entire Subareas	All year
29-7 to 29-17	Entire Subareas	All year

#### Strait of Georgia/Howe Sound Sponge Reef Closed Areas

In the spring of 2015 DFO implemented a number of closures to all bottom contact gear in the area of the identified glass sponges reefs found with the Strait of Georgia. These closures were the result of extensive consultation, initiated in 2012, with First Nations, commercial and recreational interests, and other stakeholders.

Coordinates of each closure and an illustration of the locations of the nine Strait of Georgia Glass reef complexes are below:

#### 1. Howe Sound – "Defence Islands Closure"

Includes that portion of Subarea 28-4 that lies inside the area bounded by a line that:

1		5
begins at	49 34.102N	123 17.070W
then southerly to	49 33.730N	123 16.562W
then to	49 33.553N	123 16.462W
then to	49 33.438N	123 16.750W
then to	49 33.707N	123 17.201W
then to	49 33.993N	123 17.391W
thence back to the begin	ning point.	

## 2. Howe Sound – "Queen Charlotte Channels Closures" (4 closed areas)

*Closure #1:* Includes those portions of Subareas 28-2 and 28-3 that lies inside the area bounded by a line that:

begins at	49 21.486N	123 17.254W	
then southerly to	49 20.528N	123 17.690W	
then to	49 20.401N	123 17.956W	
then to	49 20.765N	123 18.794W	
then to	49 20.982N	123 18.584W	
then to	49 21.098N	123 18.037W	
then to	49 21.501N	123 17.737W	
thence back to the begin	thence back to the beginning point.		

*Closure# 2:* Includes those portions of Subareas 28-2 and 28-3 that lies inside the area bounded by a line that:

begins at	49 20.288N	123 17.693W
then southereasterly	49 20.224N	123 17.501W
to		
then to	49 19.993N	123 17.377W
then to	49 19.802N	123 17.444W
then to	49 19.720N	123 17.841W
then to	49 19.937N	123 18.107W
then to	49 20.288N	123 17.693W
thence back to the beginn	ing point.	

begins at	49 19.296N	123 19.905W
then southerly to	49 19.918N	123 19.847W
then to	49 19.307N	123 20.344W
then to	49 19.643N	123 20.421W
then to	49 19.819N	123 20.361W
then to	49 19.947N	123 20.097W
thence back to the begins	ning point.	

*Closure# 3:* Includes those portions of Subareas 28-2 and 28-3 that lies inside the area bounded by a line that:

*Closure# 4:* Includes those portions of Subareas 28-2 and 28-3 that lies inside the area bounded by a line that:

begins at	49 20.637N	123 19.162W
then easterly to	49 20.577N	123 18.720W
then to	49 20.441N	123 18.637W
then to	49 20.068N	123 18.818W
then to	49 20.076N	123 19.135W
then to	49 19.718N	123 19.188W
then to	49 19.726N	123 19.514W
then to	49 20.259N	123 19.828W
thence back to the begin	ning point.	

## 3. Strait of Georgia "Foreslope Hills Closure"

Includes that portion of Subarea 29-3 that lies inside the area bounded by a line that:

merudes mai portion of Subare	chades that portion of Subarda 29 5 that hes histor area bounded by a line that		
begins at	49 09.634N	123 23.048W	
then southerly to	49 09.389N	123 22.622W	
then to	49 09.187N	123 22.587W	
then to	49 09.211N	123 23.567W	
then to	49 09.646N	123 23.543W	
thence back to the beginning point.			

## 4. Strait of Georgia – "Outer Gulf Islands Closure" (4 closed areas)

*Closure# 1:* Includes those portions of Subareas 18-1 and 29-4 that lies inside the area bounded by a line that:

begins at	48 54.936N	123 19.589W
then southerly to	48 54.283N	123 18.529W
then to	48 54.114N	123 18.619W
then to	48 54.065N	123 18.771W
then to	48 54.787N	123 19.929W
then to	48 54.902N	123 19.793W
thence back to the beginning point.		

# *Closure# 2:* Includes those portions of Subareas 18-1 and 29-4 that lies inside the area bounded by a line that:

begins at	48 52.588N	123 15.261W
then easterly to	48 52.520N	123 14.537W

		Ver
then to	48 51.971N	123 13.768W
then to	48 51.795N	123 13.947W
then to	48 52.150N	123 14.444W
then to	48 52.038N	123 14.678W
then to	48 52.479N	123 15.521W
thence back to the be	ginning point.	

*Closure# 3*: Includes those portions of Subareas 18-1 and 29-4 that lies inside the area bounded by a line that:

begins at	48 51.602N	123 13.233W
then southerly to	48 51.309N	123 12.751W
then to	48 50.913N	123 12.938W
then to	48 50.8441N	123 13.059W
then to	48 51.1634N	123 13.662W
then to	48 51.579N	123 13.378W
thence back to the beginning point.		

*Closure# 4*: Includes those portions of Subareas 18-1 and 29-4 that lies inside the area bounded by a line that:

begins at	48 50.999N	123 12.391W
then southerly to	48 50.607N	123 11.603W
then to	48 50.097N	123 10.956W
then to	48 49.959N	123 11.182W
then to	48 50.857N	123 12.654W
then to	48 50.959N	123 12.566W
thence back to the begin	ning point.	

## 5. Strait of Georgia – "Gabriola Island Closure"

Includes that portion of Subarea 17-11 that lies inside the area bounded by a line that:

begins at	49 13.672N	123 47.577W
then southerly to	49 13.235N	123 47.429W
then to	49 13.185N	123 47.882W
then to	49 13.391N	123 48.119W
then to	49 13.623N	123 48.166W
thence back to the beginning point.		

## 6. Strait of Georgia – "Parksville Closure"

Includes those portions of Subareas 14-2 and 14-3 that lies inside the area bounded by a line that:

begins at	49 21.680N	124 19.762W
then southeasterly to	49 21.514N	124 18.893W
then to	49 21.191N	124 17.723W
then to	49 21.064N	124 17.724W
then to	49 20.725N	124 18.380W
then to	49 21.432N	124 19.811W
thence back to the beginning point.		

## 7. Strait of Georgia – "East of Hornby Islands Closure"

menudes that portion of Subarea	includes that portion of Subarea 14-0 that lies inside the area bounded by a line that.		
begins at	49 33.490N	124 29.229W	
then southerly to	49 32.701N	124 28.760W	
then to	49 31.657N	124 29.434W	
then to	49 31.663N	124 29.896W	
then to	49 32.651N	124 29.752W	
then to	49 33.340N	124 29.935W	
then to	49 33.498N	124 29.773W	
thence back to the beginning point.			

## Includes that portion of Subarea 14-6 that lies inside the area bounded by a line that:

## 8. Strait of Georgia – "Sechelt Closure"

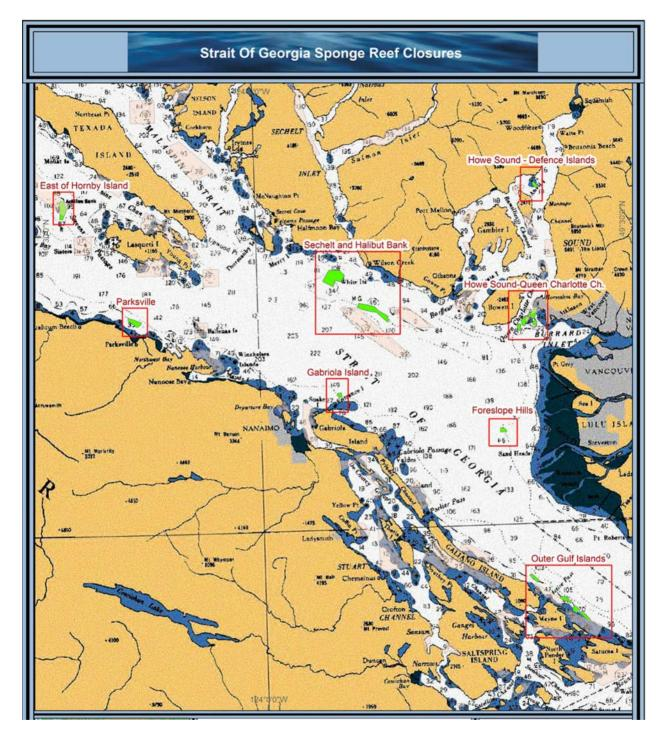
Includes that portion of Subarea 29-2 that lies inside the area bounded by a line that:

begins at	49 25.948N	123 48.889W
then easterly to	49 25.899N	123 47.266W
then to	49 25.373N	123 46.494W
then to	49 24.734N	123 47.083W
then to	49 24.910N	123 47.951W
then to	49 24.253N	123 48.283W
then to	49 24.845N	123 49.914W
thence back to the beginning point.		

## 9. Strait of Georgia – "Halibut Bank Closure"

Includes that portion of Subarea 29-2 that lies inside the area bounded by a line that:

menudes that portion of Subar	ca 27-2 that hes histoc the a	ii ca bounded by a mie mat.	
begins at	49 21.768N	123 41.501W	
then southerly to	49 21.174N	123 40.045W	
then to	49 20.961N	123 40.139W	
then to	49 20.803N	123 39.860W	
then to	49 20.565N	123 40.182W	
then to	49 21.610N	123 41.843W	
then to	49 22.555N	123 44.456W	
then to	49 22.188N	123 42.167W	
then to	49 21.945N	123 42.087W	
then to	49 21.673N	123 42.643W	
then to	49 21.895N	123 43.908W	
then to	49 22.174N	123 44.748W	
thence back to the beginning point.			



Strait of Georgia Glass Sponge Reef Locations:

## 10. GEAR

Subject to the licence option selected, species closures, area closures and IVQ holdings, a vessel holding a valid groundfish trawl licence may fish with either bottom and/or mid-water trawl gear.

## 10.1. Mesh Size

"Mesh size" means the total length of twine measured along two contiguous sides of a single mesh, including the distance across the knot joining those sides but not including any other knots. Where a minimum mesh size is prescribed, no person shall use any device by means of which openings that are smaller in size than the original mesh are created. Mesh size shall be measured when the net is wet.

### 10.2. Mesh Measuring Procedure

The average measurement, in millimetres, of any 20 consecutive meshes running parallel to the long axis of the codend, beginning at the after end of the codend, and at least 10 meshes from the lacings; made by inserting into the meshes a flat wedge shaped gauge having a taper of 2 cm in 8 cm and a thickness of 2.3 mm with a weight of 5 kg attached. The gauge shall be inserted into the mesh opening using a weight until the mesh gauge is stopped by the resistance of the mesh at the tapering edges. In any other part of the trawl 20 consecutive meshes at least 10 meshes from the lacings.

The meshes to be measured need not be consecutive if this is prevented by the application ropes and codlines. Any mesh that has been mended or torn or to which attachments to the net are fixed shall not be measured.

#### **10.3.** Gear Restrictions

10.3.1. Trawl Net Size

Subject to Sections 9.3.1.1 and 9.3.1.2 and 9.3.1.3, the coast-wide mesh size in any part of a bottom trawl or mid-water trawl net, including the cod-end, shall not be less than 76 mm (approximately three inches).

10.3.1.1. In Areas 13 to 19 and 29: the mesh size in a bottom trawl net shall not be less than 108 mm (approximately 4.25 inches) in the final 50 meshes, including the cod-end. In all other parts of a bottom trawl net, the mesh size shall not be less than 76 mm (approximately three inches).

10.3.1.2. In Hecate Strait and Eastern Dixon Entrance: the mesh size in a bottom trawl net shall not be less than 152.6 mm (approximately 6 inches) in the last 50 meshes of the net, including the cod-end. In all other parts of a bottom trawl net, the mesh size shall not be less than 76 mm (approximately three inches). This restriction applies to that area bounded on the south by  $52^{\circ}51$ 'N in Hecate Strait, bounded on the north by the Canada/United States International boundary, bounded on the west by  $132^{\circ}00$ 'W in Dixon Entrance, and bounded on the east by the mainland of British Columbia.

The intent of the new mesh size for all trawl vessels operating within the Hecate Strait/Dixon Entrance areas is to reduce the catch, handling and subsequent mortality of smaller fish in the area. This action has been discussed and endorsed by the groundfish trawl industry and becomes a mandatory condition of the gorundfish trawl licence for the 2016/2017 season.

10.3.1.3. In Queen Charlotte Sound: the mesh size in a bottom trawl shall not be less than 140 mm (approximately 5.5 inches) mesh size restriction in the last 50 meshes of the net, including the cod-end. For all other parts of a bottom trawl net, the mesh size shall not be less than 76 mm (approximately three inches). This mesh size restriction applies to vessels fishing in waters shallower than 60 fathoms in the area bounded by

the southern boundary of 130-1 and the  $52^{\circ}51$ 'N (Hecate Strait) in the north. The intent of this action is to reduce by catch of small fish.

## 10.3.2. Trawl Net Escape Panel

10.3.2.1. All bottom trawl nets and mid-water trawl nets, when used in fishing for pacific hake destined for delivery to a foreign fishing vessel licensed under the *Coastal Fisheries Protection Regulations*, shall have an escape panel fitted to permit the release of unwanted fish. This panel shall be located in the intermediate portion (lengthening piece) of the trawl net commencing at a point six feet from where the intermediate (lengthening piece) is attached to the cod-end. The panel shall be composed of not less than one row of meshes running parallel to the long axis of the intermediate for a distance of not less than six feet. The row(s) of mesh shall be cut and sewn with a length of twine or similar material having a breaking strength not exceeding 70 pounds.

### **10.4.** Cod-end Protection Device

For the purpose of preventing wear and tear to a trawl net, there may be attached to the underside of the cod-end any hides, canvas, netting or similar material. For the purpose of preventing wear and tear to a trawl net, there may be attached to the topside of the cod-end, one of the following topside chafers.

#### 10.4.1. Regular Topside Chafer

A rectangular piece of netting that: is at least one and half times the width of the area of the cod-end that is covered, where the width is measured at right angles to the long axis of the cod-end; has a mesh size that is not less than the mesh size of the cod-end and; is fastened to the cod-end only along the forward and lateral edges of the netting in a manner that will permit it to extend where a splitting strap is used, over not more of the cod-end that part between the fourth mesh forward of the cod line mesh and the fourth more than one third of the cod-end, measured from not less than the fourth mesh forward of the cod line mesh.

#### 10.4.2. Modified Polish Topside Chafer

A rectangular piece of netting that: is made of twine of the same material and size as that of the cod-end, or of any single, thick, knotless twine material; has a mesh size that is twice as large as the mesh size of the cod-end; is attached to the rear portion of the topside of the cod-end; and is fastened to the cod-end along the forward, lateral and rear edges of the netting in a manner that will cause each mesh to exactly overlie four meshes of the cod-end over which it extends.

## 10.4.3. Multiple Flap-Type Topside Chafer

A series of pieces of netting where the aggregate length extends less than two-thirds of the length of the cod-end; and each piece of netting is attached to the topside of the codend so that it overlaps the piece of netting immediately to its rear, if any, has a mesh size that is not less than the mesh size of the cod-end, is at least as wide as the cod-end, where the width is measured at right angles to the cod-end, is not more than 10 meshes long, and is fastened by its forward edge only across the cod-end at right angles to its long axis. The above description of mesh size and gear restrictions are provided for reference purposes only. Groundfish trawl vessel owners, captains and crews must carefully read their 2016/2017 groundfish trawl licence and the attached conditions of licence and, regulations (*Fishery [General] Regulations* and *Pacific Fishery Regulations*, 1993) to ensure a full understanding of all gear restrictions in effect.

#### 11. LICENSING

#### **11.1. Licence Category**

A commercial groundfish trawl Category T or a communal commercial groundfish trawl category FT licence eligibility is required to commercially harvest groundfish trawl species using trawl gear. Category T licence eligibilities are limited entry and vessel based. Category FT licence eligibilities are limited entry and party based; an Aboriginal group is the licence eligibility holder and the eligibility must be designated to a commercially registered fishing vessel that meets established length restrictions.

Vessels authorised to fish under the authority of a groundfish trawl licence are also permitted to fish and retain catch using hook and line gear for those species described in Schedule II Part 2 of the Pacific Fishery Regulations 1993, for species and the quantities set out in Part 2 of the groundfish trawl licence conditions, to transport fish caught by other vessels and to be designated to fish under the authority of a category Z licence.

Groundfish trawl vessel owners and fishers are reminded to carefully review and familiarize themselves with the groundfish trawl licence and attached conditions.

#### **11.2.** Licence Renewal Fees

The commercial groundfish trawl licence renewal fee is based on the combination of a base licence fee of \$500.00 and the Permanent IVQ holdings of the licence on February 20th, measured in pounds

IVQ Species	Fee Per Tonne of IVQ	Fee Per Pound of IVQ
All Rockfish Species	\$15.00	\$.0068
All Sole Species	\$16.00	\$.0073
Lingcod	\$16.00	\$.0073
Pollock	\$7.50	\$.0034
Hake	\$4.00	\$.0018

There is no annual licence renewal fee for communal commercial category FT license.

#### **11.3.** Licence Application and Issuance

Renewal of a Category T licence and payment of the fees must be done on an annual basis to retain the privilege to be issued the licence in the future, regardless of whether or not fishing is carried out. Any category T licenses not renewed by February 20<sup>th</sup> of the current fishing year will cease and licence issuance requests will be unable to be considered in future.

Prior to annual licence issuance of a communal commercial licence, licence eligibility holders are required to annually designate the fishing vessel to hold the licence. This must be done by navigating to the 'Submit a Request' menu selection within the National Online Licensing System (NOLS). Full instructions are available at: http://www.dfo-mpo.gc.ca/fm-gp/sdc-cps/products-produits/request-demande-eng.htm).

Prior to annual licence issuance, vessel owners/licence eligibility holders are required to:

- a) Meet any Ministerial conditions placed on the licence eligibility.
- b) Ensure all conditions of the previous year's licence have been met.

# To avoid delays in licence issuance, please ensure the payment, option selection and designated vessel information is submitted through the National Online Licensing System at the same time.

11.3.1. Groundfish Trawl Licence Option Selection

Prior to Licence issue, each groundfish trawl vessel owner/licence eligibility holder may choose to fish under the conditions of one of two options (A or B) for the current fishing year. By default DFO sets the trawl licence option to that issued as of the end of the previous season.

Option selection for each groundfish trawl licence may be done by navigating to the 'Submit a Request' menu selection within the National Online Licensing System (NOLS). Full instructions are available at: <u>http://www.dfo-mpo.gc.ca/fm-gp/sdc-cps/products-produits/request-demande-eng.htm</u>).

A general description of the permitted activities under each option are:

11.3.1.1. Option A

- Permitted to fish with bottom trawl gear in all areas, except management Area
   4B (Fisheries Management Areas 12 to 20 and 29) open to bottom trawling.
- ii) Permitted to fish by mid-water trawl coast-wide.
- iii) Subject to one hundred (100) percent dockside monitoring for all landings.
- iv) Subject to one hundred (100) percent at sea observer coverage when fishing with bottom or mid-water gear except when mid-water trawling for hake and delivering all fish caught as fresh round product to land.
- v) Subject to one hundred (100) percent at sea monitoring coverage when fishing when mid-water trawling for hake.
- vi) Permitted to fish throughout the year for groundfish species subject to TAC up to the amount of the IVQ specified on the licence.
- vii) Permitted to reallocate IVQ holdings subject to the rules governing such reallocations.
- viii) Limited to 15,000 pound per trip for all combined rockfish species not subject to TAC.
- ix) Permitted to retain incidentally caught mackerel equal to six (6) percent of the offshore pacific hake IVQ portion of quota holdings.
- x) No trip limit for groundfish species (excluding rockfish) not subject to a TAC.

- xi) Not permitted to fish for and retain Eulachon, wolf-eels, any salmon species, Pacific Herring, Green Sturgeon, White Sturgeon, Pacific Basking Shark, Tope (Soupfin) Shark or Bluntnose Sixgill Shark.
- xii) Halibut is not permitted to be retained. By-catch mortality caps for halibut will be issued an individual vessel basis. Licence holders will be responsible and accountable for all halbiut mortality incurred.
- xiii) Corals and Sponges are not permitted to be retained unless specifically authorized by Fisheries and Oceans Canada.
- xiv) A fleet wide habitat bycatch conservation limit (HBCL) for Corals and Sponges has been set and allocated as IVQ to individual groundfish trawl vessels. The HBCL IVQ is transferable among groundfish trawl licence holders within annual caps. Groundfish trawl licence holders will be responsible and accountable for all coral and sponge mortality incurred.

#### 11.3.1.2. Option B

- i) Required to request monthly amendments to groundfish trawl licence prior to fishing.
- ii) Permitted to fish by bottom trawl in Area 4B (Areas 12 to 20 and 29) only.
- iii) Not permitted to fish by mid-water trawl in any Area.
- iv) Limited to a maximum of 15 landings per calendar month.
- v) Subject to one hundred (100) percent dockside monitoring for all landings.
- vi) Subject to mandatory at-sea monitoring of all fishing activities.
- vii) A 15,000 pound calendar month limit for all groundfish species combined other than dogfish, lingcod and rockfish; of which no more than 200 pounds shall be Sablefish, and of which no more than 200 pounds shall be Petrale sole, and of which no more than 500 pounds shall be Pacific Cod.
- viii) Not permitted to fish for and retain Eulachon, halibut, lingcod, any rockfish, squid, octopus, wolf-eels any salmon species, Pacific Herring, Green Sturgeon, White Sturgeon, Pacific Basking Shark, Tope (Soupfin) Shark or Bluntnose Sixgill Shark,
- ix) No limit on the quantity of dogfish.

# 11.3.2. In Season Change of Groundfish Trawl Licence Option

Groundfish trawl vessel owners/licence eligibility holders may choose to fish choosing Option B are permitted to make a once a year change from Option B to Option A. Once issued, groundfish trawl vessel owners/licence eligibility holders issued an Option A licence may not change their selection for the remainder of the fishing year.

# 11.3.3. Requirement and Issuance of Valid Licence Amendments

The vessel owner/master must have on board a valid groundfish trawl licence amendment prior to fishing. This amendment outlines the total amount of fish by species that the vessel can land for the fishing season. Without this amendment the vessel is not permitted to catch, retain or land any fish.

A "Request for Licence Amendment" must be completed by the vessel owner/licence eligibility holder or the designated agent and faxed to the Groundfish Management Unit at (604) 666-8525. Request forms and other applicable forms are available online at: http://www.pac.dfo-mpo.gc.ca/fm-gp/commercial/ground-fond/form-eng.htm.

Option B vessels will be issued monthly amendments. The owner of an Option B vessel must submit a 2017/2018 Groundfish Trawl Licence Amendment request form for each month and be in possession of a valid amendment prior to fishing.

Option A vessels must be in possession of a valid amendment to the vessels 2017/2018 groundfish trawl licence prior to fishing.

Contact either of the Groundfish Management Unit Quota officers at (604) 666-0010 or (604) 666-5865 for further information.

#### **11.4. Licence Documents**

Groundfish Trawl licence documents are valid from the date of issue to February 20, 2018.

Replacements for lost or destroyed licence documents may be obtained by reprinting the licence documents through the National Online Licensing System.

#### **11.5.** Vessel Replacement Rules for Groundfish Trawl

The owner(s) of a category T licensed Groundfish Trawl vessel may make an application to replace the commercial fishing vessel. Both the replacement vessel and the vessel being replaced must have a survey on file with the Pacific Fishery Licence Unit (PFLU) or submitted with the vessel replacement application. Vessels must be surveyed according to the Department guidelines.

A groundfish trawl licence eligibility may be placed either permanently or temporarily on any Canadian commercially registered fishing vessel which does not exceed the maximum vessel length (MVL) i.e. the overall length of the vessel that held the licence eligibility as of December 1, 1998 plus 50%. This is subject to departmental policies governing the placement of other vessel based licence eligibilities also held on the vessel being replaced.

An application for a temporary replacement may be made where a vessel has been declared a loss, or the vessel is out of service due to an accident or unforeseen damage. Written confirmation from an insurance company, shipyard or marine engineer explaining why the vessel is inoperative is required. Vessels that are in disrepair at the time of purchase, vessels with engine problems, delays in annual maintenance or rebuilds do not qualify for a temporary transfer.

Where single groundfish trawl licence eligibility is being placed on a shorter vessel, there remains a future opportunity to place the licence eligibility on a commercially registered vessel which does not exceed the MVL i.e. the overall length of the vessel that held the licence eligibility as of December 1, 1998 plus 50%.

A groundfish trawl licence eligibility may be separated from other licence eligibilities and placed on a Canadian commercially registered fishing vessel that does not exceed the MVL. Where the receiving vessel does not already hold a vessel based licence eligibility, the Schedule II privileges associated with the groundfish trawl eligibility must be relinquished.

A groundfish trawl licence eligibility (category T) held on a vessel, in combination with another vessel based licence, may be placed on a vessel that does not exceed the MVL, so long as it is within the vessel replacement rules associated with the another vessel based licence also being replaced.

Groundfish trawl licensed vessel owners are allowed to swap groundfish trawl eligibilities within the groundfish trawl fleet subject to the length guidelines described within this section. Where swapping occurs, the IVQ and holdings caps follow each licence eligibility.

Once a vessel has commenced fishing under the authority of a groundfish trawl licence, that vessel may not fish under the authority of another groundfish trawl licence in the same fishing year.

Temporary vessel replacements are allowed if the vessel has been declared a loss or the vessel is out of service due to an accident or unforeseen damage. Vessels that are in disrepair at the time of purchase, have engine problems, or have encountered delays in annual maintenance or rebuilding do not qualify for a temporary replacement.

Written confirmation from an insurance company, shipyard, or marine engineer explaining why the vessel is inoperative must be submitted to a Pacific Fishery Licence Unit when declaring the vessel a total loss.

Temporary replacement vessel may not exceed the overall vessel length plus 10 per cent of the groundfish trawl vessel.

Should the groundfish trawl licence eligibility be temporarily split from other licence eligibilities, the remaining eligibilities may not be placed on a third vessel.

For further information on vessel replacement policies, please contact the Department by telephone at 1-877-535-7307 or email at <u>fishing-peche@dfo-mpo.gc.ca</u>.

#### 12. GROUNDFISH SPECIES AND ALLOWABLE CATCHES

#### **12.1.** Prohibited Species

The following species of vertebrate fish are not allowed to be fished for or retained when fishing under the authority of a groundfish trawl licence.

Common Name	Scientific Name
Pacific Halibut	Hippoglossus stenolepis
Salmon Species	Onchorhynchus spp.
Pacific Herring	Clupea harengus pallasi
Green Sturgeon	Acipenser medirostris
White Sturgeon	Acipenser transmontus
Wolf-Eel	Anarrhichthys ocellatus
Pacific Basking Shark	Cetorhinus maximus
Tope (Soupfin) Shark	Galeorhinus zyopterus

Bluntnose Sixgill Shark	Hexanchus griseus
Eulachon	Thaleichthys pacificus

# 12.2. Species Permitted to be Fished

Common Name	Scientific Name
Aurora rockfish	Sebastes aurora
Black rockfish	Sebastes melanops
Blue rockfish	Sebastes mystinus
Bocaccio rockfish	Sebastes paucispinis
Brown rockfish	Sebastes auriculatus
Canary rockfish	Sebastes pinniger
Chilipepper rockfish	Sebastes goodie
China rockfish	Sebastes nebulosus
Copper rockfish	Sebastes caurinus
Darkblotched rockfish	Sebastes crameri
Dusky rockfish	Sebastes ciliates
Greenstriped rockfish	Sebastes elongates
Harlequin rockfish	Sebastes variegates
Longspine thornyhead	Sebastolobus altivelis
Northern rockfish	Sebastes polyspinis
Pacific Ocean Perch	Sebastes alutus
Puget Sound rockfish	Sebastes emphaeus
Pygmy rockfish	Sebastes wilsoni
Quillback rockfish	Sebastes maliger
Redbanded rockfish	Sebastes babcocki
Redstripe rockfish	Sebastes proriger
Rosethorn rockfish	Sebastes helvomaculatus
Rougheye rockfish	Sebastes aleutianus
Sharpchin rockfish	Sebastes zacentrus
Shortbelly rockfish	Sebastes jordani
Shortraker rockfish	Sebastes borealis
Shortspine thornyhead	Sebastolobus alascanus
Silvergray rockfish	Sebastes brevispinis
Splitnose rockfish	Sebastes diploproa
Stripetail rockfish	Sebastes saxicola
Tiger rockfish	Sebastes nigrocinctus
Vermilion rockfish	Sebastes miniatus
Widow rockfish	Sebastes entomelas
Yelloweye rockfish	Sebastes ruberrimus
Yellowmouth rockfish	Sebastes reedi
Yellowtail rockfish	Sebastes flavidus
Skate & Sharks	
Big skate	Raja binoculata
Longnose skate	Raja rhina
Black skate	Raja kincaidi
Starry skate	Raja stellulata
Deepsea skate	Raja abyssicola

Seine Do ofish	Version 1.	
Spiny Dogfish	Squalus suckleyi	
Flatfish		
Arrowtooth flounder	Atheresthes stomias	
Butter sole	Isopsetta isolepis	
C-O sole	Pleuronichthys coenosus	
Curlfin sole	Pleuronichthys decurrens	
Dover sole	Microstomus pacificus	
Lemon/English sole	Parophryrs vetulus	
Flathead sole	Hippoglossoides elassodon	
Pacific sanddab	Citarichthys sordidus	
Petrale sole	Eopsetta jordani	
Rex sole	Glyptocephalus zachirus	
Rock sole	Lepidopsetta bilineata	
Sand sole	Psettichthys melanostictus	
Slender sole	Lyopsetta exilis	
Speckled sanddab	Citharichtys stigmaeus	
Starry flounder	Platichthys stellatus	
Yellowfin sole	Limanda aspera	
Tuna		
Albacore	Thunnus alalunga	
Bluefin	Thunnus thynnus	
Pacific bonito	Sarda chiliensis lineolata	
Skipjack	Euthynnus pelamis	
Yellowfin	Thunnys albacares	
Smelt	¥	
Surf smelt	Hypomesus pretiosus pretiosus	
Rainbow smelt	Osmerus mordax dentex	
Night smelt	Spirinchus starski	
Mackerel		
Chub Mackerel	Scomber japonicas	
Pacific Mackerel	Trachurus symmetricus	
Roundfish		
Greenlings	Hexagrammos sp.	
Lingcod	Ophiodon elongates	
Pacific cod	Gadus macrocephalus	
Sablefish	Anoplopoma fimbria	
Sculpins	Family Cottidea	
Walleye Pollock	Thragra chalcogramma	
Pacific hake	Merluccius productus	
Any Other Vertebrate Fish Exce		
The other of the full half LAC		

#### **12.3.** Research Allocation

To support groundfish research and account for unavoidable mortality incurred in during the 2017 Groundfish Trawl Multi-species surveys planned for the Queen Charlotte Sound (QSC) (Groundfish Management Area 5A/B) and Hecate Strait (Groundfish Management Area 5C/D), the following quantities have been subtracted prior to defining the Groundfish Trawl TAC's set out in section 11.4 below;

Species	Management Area	QCS Research Allocation	Management Area	Hecate Strait Survey (mt)	Total Research Trawl
		(mt)			Mortality (mt)
Yellowtail Rockfish	3D,5A/B, 5C/D/E	2.9	3D, 5A/B, 5C/D/E	1.1	4.0
Widow Rockfish	Coast-wide total	0.1	Coast-wide total	0.1	0.2
Canary Rockfish	5A/B	2.0	5C/D	0.3	2.3
Silvergrey Rockfish	5A/B	12.8	5C/D	0.8	13.6
Pacific Ocean Perch	5A/B	17.1	5C	0.8	17.9
Yellowmouth Rockfish	3D, 5A/B	2.6	5C/D	0.2	2.8
Rougheye Rockfish	Coast-wide	1.8	Coast-wide	0.0	1.8
Shortraker Rockfish	Coast-wide	0.2	Coast-wide	0.0	0.2
Redstripe Rockfish	3D/5A/B	4.3	5C/D	0.6	4.9
Copper, China, Tiger Rockfish	Coastwide	0.0	Coastwide	0.1	0.1
Quillback Rockfish	Coastwide	0.1	Coastwide	0.5	0.6
Yelloweye Rockfish	Coastwide	0.3	Coastwide	0.0	0.3
Shortspine Thornyheads	Coast-wide	1.5	Coast-wide	0.4	1.9
Longspine Thornyheads	Coast-wide	0.0	Coast-wide	0.0	0.0
Redbanded Rockfish	Coast-wide	1.3	Coast-wide	0.6	1.9
Bocaccio Rockfish	Coast-wide	0.1	Coast-wide	0.0	0.1
Pacific Cod	5A/B	1.4	5C/D/E	2.2	3.6
Dover Sole	5A/B	2.5	5C/D/E	6.2	8.7
English/Lemon Sole	3 C/D, 5 A/B	0.9	5C/D/E	5.4	6.3
Petrale Sole	Coast-wide	0.5	Coast-wide	0.5	1.0

Species	Management Area	WCVI Research Allocation (mt)	Management Area	Hecate Strait Survey (mt)	Total Research Trawl Mortality (mt)
Rock Sole	5A/B	0.6	5C/D	2.9	3.5
Lingcod	5A/B	0.5	5C/D/E	0.3	0.8
Sablefish	Coast-wide	1.4	Coast-wide	1.0	2.4
Spiny Dogfish	Rest of Coast	1.9	Rest of Coast	3.3	5.2
Walleye Pollock	5A/B (includes Area 11, 12)	2.8	5 C/D/E	2.4	5.2
Pacific Hake	Offshore	1.4	Offshore	0.0	1.4
Arrowtooth Flounder	Coast-wide	17.3	Coast-wide	19.1	36.4
Big Skate	5A/B	0.1	5 C/D/E	1.0	1.1
Longnose Skate	5A/B	0.5	5 C/D/E	0.4	0.9
Pacific Halibut Mortality	Coast-wide	1.0	Coast-wide	3.6	4.6
Total - All Species	QCS survey	80.0	HS Survey	53.8	133.8

#### **12.4.** Annual Trawl Total Allowable Catches

TACs listed below have been set for the commercial groundfish trawl fishery for the 2017/2018 fishing season. In some cases, the coast-wide total differs slightly from the amount obtained by summing the Species Management Areas values. This difference is due to the TAC being expressed in whole numbers within the table. For the exact TAC values, please contact the Groundfish Management Unit (see Appendix 1).

Species	Management Area	TAC <sup>1</sup> (tonnes)
Yellowtail Rockfish	3C <sup>5</sup>	1,224
	3D, 5A/B, 5C/D/E <sup>5</sup>	4,212
	Coast-wide total	5,436
Widow Rockfish	Coast-wide total	2,316
Canary Rockfish	3C/D	615
	5A/B	239
	5C/D	97
	5E	12
	Coast-wide total	963
Silvergray Rockfish	3C/D	331
	5A/B	633
	5C/D	586
	5E	381
	Coast-wide total	1,932
Pacific Ocean Perch	3C/D	750
	$\frac{5A/B^6}{5C^2}$	1,670
	$5C^2$	1,555
	$5D/E^2$	1,200
	Coast-wide total	5,175
Yellowmouth Rockfish	3C	219
	3D, 5A/B	1,132
	$5C/D^2$	685
	5E <sup>2</sup>	325
	Coast-wide total	2,361
Rougheye Rockfish	Coast-wide	634
Shortraker Rockfish	Coast-wide	126
Redstripe Rockfish	3C	173
	3D, 5A/B	768
	5C/D	329
	5E	246
	Coast-wide total	1,516
Shortspine Thornyheads	Coast-wide	734
Longspine Thornyheads	Coast-wide	405
Redbanded Rockfish	Coast-wide	293
Bocaccio Rockfish	Coast-wide	80
Yelloweye Rockfish	Coast-wide <sup>4</sup>	3
Quillback	Coast-wide <sup>4</sup>	3
Copper, China And Tiger Rockfish	Coast-wide <sup>4</sup>	1

Species	Management Area	TAC <sup>1</sup> (tonnes)
Pacific Cod	3C/D	500
	5A/B	249
	5C/D/E	698
	Coast-wide total	1,447
Dover Sole	3C/D	1,375
	5A/B	596
	5C/D/E	1,094
	Coast-wide total	3,064
Rock Sole	3C/D	102
	5A/B	649
	5C/D	797
	Coast-wide total	1,549
Lemon Sole	3C/D, 5A/B	185
	5C/D/E	631
	Coast-wide total	816
Petrale Sole	Coast-wide	899
Lingcod	3C	800
	3D	440
	5A/B	861
	5C/D/E	580
	Coast-wide total	2,681
Spiny Dogfish	4B	640
	Rest of Coast	3,835
	Coast-wide total	4,475
Sablefish	Coast-wide	TBD
Pollock	Gulf <sup>3</sup>	1,115
	5A/B (includes Area 11, 12)	1,787
	5C/D/E	1,318
	Coast-wide total	4,220
Hake	Gulf <sup>3</sup>	7,000
	Offshore	29,999 <sup>8</sup>
Big Skate	3C/D	12
	5A/B	341
	5C/D/E	560
Longnose Skate	3C/D	88
-	5A/B	30
	5C/D/E	18
Arrowtooth Flounder	Coast-wide	17,464

Species	Management Area	TAC <sup>1</sup> (tonnes)		
<sup>1</sup> All quotas are in round weight	<sup>1</sup> All quotas are in round weight and metric tonnes (mt).			
<sup>2</sup> Pacific Ocean Perch and Yel	lowmouth rockfish caught w	ithin Subarea 102-3 and those		
portions of Subareas 142-1, 130	)-3 and 130-2 found southerly	and easterly of a straight line		
commencing at 52°20'00"N 13	31°36'00"W thence to 52°20'	00"N 132°00'00"W thence to		
51°30'00"N 131°00'00"W and	easterly and northerly of a	straight line commencing at		
51°30'00"N 131°00'00"W then	ce to 51°39'20"N 130°30'30'	"W will be deducted from the		
vessel's 5C IVQ for Pacific Ocea	an Perch and 5C/D IVQ for Ye	llowmouth Rockfish.		
<sup>3</sup> TAC for the Gulf applies to H	ake and Pollock catches occur	rring in Areas 13 to 19 and 29.		
All other hake catches are applied	ed against a vessel's Offshore	Hake quota holdings. All other		
Pollock catch are applied to the a	area of catch holdings.			
<sup>4</sup> Yelloweye, Quillback, Copper	, China and Tiger rockfish wi	ll not be allocated as IVQ. All		
proceeds for landing of these 1	rockfish species will be reline	quished and the vessel fishing		
restrictions for IVQ overage shall	l not apply.			
<sup>5</sup> Yellowtail rockfish caught in t	the Offshore Pacific Hake fish	ery can be deducted from IVQ		
coast-wide. The vessel maste	r is responsible for designati	ng the area at the time of the		
offload.				
<sup>6</sup> Pacific Ocean Perch within Subarea 127-1 and that portion of Subareas 127-2 found				
northerly and westerly of 50°06'00"N will be deducted from the vessel's Pacific Ocean				
Perch 5A/B IVQ.				

<sup>8</sup> This is a notional TAC for initial licence issuance – The actual TAC will be announced in early April 2017.

#### 12.5. Bocaccio Rockfish Measures

To address the conservation concern for Bocaccio rockfish identified through a Canadian Science Advisory Process review, new management measures were adopted for the groundfish trawl fishery for the 2013/2014 season. These include establishment of an annual trawl TAC, establishing individual vessel licence allocations, establishing holdings caps, and applying all rules governing the Trawl IVQ program for Bocaccio rockfish. As a result of the annual review of groundfish industry's progress in achieving the targeted mortality cap of 61.9 tonnes, DFO and the groundfish trawl industry agreed to reductions in the trawl TAC to 110 tonnes for the 2015/2016 season and followed by a further reduction to 80 tonnes for the 2016/2017 season.

Additionally, the trawl industry has reconfirmed its continuation of the 2004 voluntary program whereby groundfish trawl vessel masters donate all proceeds of all landed Bocaccio rockfish for use in groundfish research programs. These management actions have been taken to reduce the trawl fleet's mortality of Bocaccio rockfish and allow for stock rebuilding over the long term. The Department reviews the efficacy of these measures at the end of each fishing season and if necessary, may consider additional measures to support stock rebuilding.

#### 12.6. Prohibition on Shark Finning

DFO and the groundfish industry agreed to prohibit the practice of finning of dogfish and sharks off the west coast of Canada beginning in the 2012 fishing season. Though not a common practice in Canada, this action is in response to International concerns with fish handling practices in other jurisdictions, where the fins of sharks are removal at-sea and the remainder of the shark, sometimes still alive, is discarded overboard. The prohibition is set out as a condition in all commercial groundfish licenses which states that no person shall remove and retain the fins of any Spiny Dogfish or shark without retaining the remainder of the carcass for validation upon landing. The number of fins landed shall correspond to the number of carcasses landed.

#### 12.7. Groundfish Size Limits

Fishers are reminded of the following regulatory groundfish size limits:

12.7.1.	Lingcod
Head-on:	not less than 65 cm in length, measured from the tip of the nose to the tip of the tail.
Head-off:	not less than 50 cm in length, measured along the shortest length of the body to the tip of the tail.
12.7.2.	Sablefish
Head-on:	not less than 55 cm in length, measured from the tip of the nose to the fork of the tail.
Head-off:	not less than 39 cm in length, measured from the origin of the first dorsal

#### 13. TRAWL INDIVIDUAL VESSEL QUOTA ALLOCATIONS

For the 2017/2018 fishing year, the commercial groundfish trawl TACs, less the research allocation for the Groundfish Trawl Multi-species survey(s), are allocated as IVQ accordingly:

- i) 80 percent of each TAC will be allocated directly to groundfish trawl licensed vessels as IVQ based on the percentage of IVQ holdings for each species by species/area group held by each licence holder as of midnight February 2<sup>nd</sup>, 2017.
- ii) 20 percent of each TAC will be allocated to groundfish trawl licensed vessels inseason by the Minister of Fisheries and Oceans Canada, taking into consideration advice from the Groundfish Development Authority (GDA).

#### 14. TRAWL INDIVIDUAL VESSEL ALLOCATION FORMULA

#### 14.1. Initial 1997 Allocation Formula

In 1997, the initial formula used to allocate all groundfish species subject to TAC, with the exception of hake, was based 30 percent on vessel length and 70 percent on average catch of groundfish (excluding hake) during the five year term 1988 to 1992. For this purpose, the length of vessel used in the calculation is the length that was recorded on the Pacific Licensing System on March 31, 1997. The groundfish species included in the catch history calculations are all rockfish, all soles, pacific cod, lingcod, dogfish, sablefish and walleye pollock. For initial allocation purposes, quota catch history attributed to the licence is defined as the quantity of fish landed by the vessel holding that groundfish trawl licence at the time of landing.

The hake IVQ allocation formula was based 30 percent on vessel length, based on the total length of hake vessels only, and 70 percent on average hake catch history for the five year term 1987 to 1991. If a vessel had no history of hake previous 1992, but did participate in the fishery after this date, then they received an allocation based solely on the 30 percent vessel length. However, no vessel qualified for participation in the 30 percent vessel length allocation unless its average landings for the 1987 to 1991 period exceeded 2,000 pounds of hake, or its average landings for the 1992 to 1996 period exceeded that sum.

Based on the above two formulae, each fish harvester with a groundfish trawl licence received two initial IVQ allocations expressed as percentages; one for groundfish other than hake, and one for hake (which may be zero if they do not meet the qualifying criteria). These percentages were then applied to each area and species specific TAC to generate the area and species specific IVQ allocations.

#### 14.2. Annual Allocation of Individual Vessel Quota

At the commencement of each fishing year, the percentage of each vessel's IVQ permanent holdings for each species and species/area group as of midnight February  $2^{nd}$  of the previous fishing year, are applied against the new year's groundfish trawl TAC's, less the quota allocated for research purposes, to determine the initial actual poundage of fish that a vessel may fish during that fishing season.

### 15. INDIVIDUAL VESSEL QUOTA REALLOCATION RULES

#### 15.1. Reallocation Rules for Inter-Sector Non-T IVQ

The 2017/2018 IFMP provides for the temporary reallocation of IVQ between different groundfish licence sectors. Each sector has established reallocation rules that govern the temporary movement of IVQ between vessels into and within each sector. For the purposes of the groundfish trawl fishery, all IVQ originating from outside the trawl sector reallocated to the trawl sector will be referred to as Non-T IVQ. Specific rules governing the reallocation of Non-T IVQ are included below.

#### 15.2. Groundfish Trawl 2017/2018 Reallocation Sector Rules

15.2.1. Reallocation Rules Effective February 21st, 2017

15.2.1.1. Upon application, groundfish trawl vessel owners will be permitted, subject to other requirements outlined below, to make unlimited permanent and temporary reallocations of groundfish IVQ or Non-T IVQ, subject to each individual groundfish trawl licence holdings cap and the fleet wide species caps set out in this plan.

15.2.1.2. Groundfish trawl IVQ and Non-T groundfish IVQ can be reallocated between groundfish trawl vessels holding a valid 2017/2018 groundfish trawl licence and vessels holding valid appropriate groundfish licences.

15.2.1.3. The IVQ percentage held on a groundfish trawl licence as of midnight February 2nd, 2017 will establish the initial permanent IVQ holdings for that groundfish trawl licence for the 2017/2018 season.

15.2.1.4. Requests for reallocation of groundfish IVQ must be received by DFO by 16:00 hours on February  $2^{nd}$ , 2018 in order to be processed and determine the permanent IVQ holdings for that groundfish trawl licence used for initial licence issuance for the 2018/2019 season.

15.2.1.5. Only uncaught IVQ is eligible for reallocation.

15.2.1.6. Permanent reallocation requests can submitted either as a percentage of IVQ of the TAC for that species/species area group (SAG) or in pounds. Any permanent reallocation request submitted in pounds will be interpreted as to include both the IVQ and Code of Conduct Quota (CCQ).

15.2.1.7. Permanent reallocations will be expressed as a percentage of the TAC and will be added to the receiving vessel's percentage of the TAC. (For example, the poundage on a groundfish trawl licence is dependent on the total TAC for the year multiplied by the percent of the allocation that vessel holds).

15.2.1.8. Requests for temporary reallocation unfished IVQ must be received by GMU by 16:00 hours local time on February 20, 2018 in order to be processed and have affect in the current fishing season. Temporary reallocations of IVQ are only valid for the current fishing year.

15.2.1.9. The minimum quantity of IVQ that may be temporarily reallocated is one pound.

15.2.1.10. The maximum quantity of IVQ on a groundfish trawl licence is subject to the individual vessel holdings cap and coast-wide species caps.

#### 15.3. Individual Vessel Quota Species Cap

15.3.1. Trawl sector Species Caps

The following species caps are set on a coast-wide basis for all IVQ species, except hake. The hake species caps are individually applied to Gulf hake and offshore hake allocated for onshore delivery and offshore hake for joint venture delivery. Only temporary quota reallocations are permitted to exceed the individual species holding cap to the temporary species cap level. Temporary vessel caps may be subject to adjustment in season.

Species	Permanent Species	<b>Temporary Species</b>	
	Cap	Сар	
	(% of Trawl sector	(% of Trawl sector	
	coast-wide TAC)	coast-wide TAC)	
Yellowtail Rockfish	5%	7%	
Widow Rockfish	5%	10%	
Canary Rockfish	4%	7%	
Silvergrey Rockfish	4%	8%	
Pacific Ocean Perch	5%	9%	
Yellowmouth Rockfish	5%	7%	
Rougheye Rockfish	7%	12%	
Shortraker Rockfish	7%	10%	

Species	Permanent Species	<b>Temporary Species</b>
	Сар	Сар
	(% of Trawl sector	(% of Trawl sector
	coast-wide TAC)	coast-wide TAC)
Redstripe Rockfish	5%	10%
Bocaccio Rockfish	4%	8%
Shortspine Thornyheads	10%	25%
Longspine Thornyheads	10%	25%
Redbanded Rockfish	7%	10%
Pacific Cod	4%	8%
Dover Sole	5%	15%
Rock Sole	5%	10%
Lemon (English) Sole	6%	20%
Petrale Sole	4%	8%
Lingcod	5%	10%
Spiny Dogfish	10%	10%
Sablefish	5%	7%
Pollock	10%	20%
Hake (Gulf of Georgia)	15%	30%
Hake (Offshore)	10%	11%
Big Skate	5%	7.5%
Longnose Skate	5%	8%
Arrowtooth Flounder	8%	17%

15.3.2. Incoming/Outgoing Non-Trawl Vessel Species Caps.

The following schedule sets out the effective dates and percentages of the individual vessel licence non-Trawl species holding caps in relation to the trawl incoming and outgoing sector caps set out in Section 9.2 of the Groundfish IFMP. These non-Trawl temporary vessel caps and dates may be subject to further adjustment in season.

Species	Non-T	Non-T	Non-T
	Temporary	Temporary	Temporary
	Species Cap	Species Cap	Species Cap
	Feb 21–Aug 31	Sept 1–Oct 31	Nov 1–Feb 20
	(% of	(% of	(% of
	incoming/outgoin	incoming/outgoi	incoming/outgoi
	g trawl sector cap	ng trawl sector	ng trawl sector
		cap)	cap)
Canary Rockfish	10%	10%	10%
Silvergrey Rockfish	10%	10%	10%
Rougheye Rockfish	5%	10%	20%
Shortraker Rockfish	5%	10%	20%
Shortspine Thornyheads	5%	10%	20%
Longspine Thornyheads	10%	10%	10%
Redbanded Rockfish	5%	10%	20%
Lingcod	10%	10%	10%
Spiny Dogfish	10%	10%	10%
Sablefish	10%	10%	10%

Species	Non-T	Non-T	Non-T
	Temporary	Temporary	Temporary
	Species Cap	Species Cap	Species Cap
	Feb 21–Aug 31	Sept 1–Oct 31	Nov 1–Feb 20
	(% of	(% of	(% of
	incoming/outgoin	incoming/outgoi	incoming/outgoi
	g trawl sector cap	ng trawl sector	ng trawl sector
		cap)	cap)
Big Skate	10%	10%	10%
Longnose Skate	10%	10%	10%
All other species	0%	0%	0%

#### 15.4. Individual Vessel Quota Holdings Cap

Each groundfish trawl licence is subject to a total holdings cap. This cap has been set at a level that allows vessel owner(s) to adjust their IVQ holdings to a viable level while ensuring that operators cannot accumulate an unreasonably large amount of IVQ. Non-T IVQ and carryover/underage quota held on the licence will not be included in the calculation of holdings against the vessels individual holdings cap.

A reallocation request which results in one of the groundfish trawl licences involved holding more than its total IVQ holdings cap, measured in groundfish equivalents, will not be approved by Fisheries and Oceans Canada.

IVQ holdings caps were calculated for each groundfish trawl licence, during the first year of the IVQ program. The total IVQ holdings cap for each groundfish trawl licence was measured in groundfish equivalents (described below) as a percentage of total groundfish equivalents. These holdings caps, first determined in 1997, have been subject to increases to reflect the addition of new species to the IVQ program and to allow for modernization of the fleet.

In 2011 DFO and industry agreed to a two-step approach to allow a 25% increase in individual vessel's holdings cap. The first 15% increase was implemented during the 2011 season. The final 10% increase was implemented in the 2012 season.

#### 15.4.1. Groundfish Equivalents

For the purposes of calculating the total IVQ holdings cap for each groundfish trawl licence, for measuring IVQ holdings of a groundfish trawl licence against its cap, and for quota swapping purposes, Fisheries and Oceans Canada has set the following groundfish equivalents (GFE). GFE will be based on price relative to pacific ocean perch (pacific ocean perch = 1.00). These GFE values may be updated at the start of each fishing year.

Species	GFE
Yellowtail Rockfish	1.26
Widow Rockfish	0.96
Canary Rockfish	1.19

	version 1.
Species	GFE
Silvergrey Rockfish	1.20
Pacific Ocean Perch	1.00
Yellowmouth Rockfish	1.19
Rougheye Rockfish	1.15
Shortraker Rockfish	1.24
Redstripe Rockfish	0.73
Shortspine Thornyheads	3.38
Longspine Thornyheads	3.38
Redbanded Rockfish	2.00
Bocaccio Rockfish	1.00
Yelloweye Rockfish	1.23
Quillback Rockfish	1.21
Copper, China and Tiger Rockfish	1.21
Pacific Cod	1.69
Dover Sole	1.33
Rock Sole	1.65
Lemon Sole	1.37
Petrale Sole	3.22
Lingcod	1.75
Spiny Dogfish	0.49
Sablefish	6.30
Pollock	0.66
Hake (Gulf of Georgia)	0.14
Hake (Offshore)	0.22
Big Skate	0.37
Longnose Skate	0.26
Arrowtooth Flounder	0.37

For example:	10,000 lb. of Pacific Ocean Perch + 10,000 lb. of lingcod
	= 10,000 lb. GFE + 17,500 lb. GFE
	= 27,500 lb. GFE

#### 15.5. Quota Overage/Underage Rules

In addition to any of the rules set out in this plan, vessels that exceed by thirty (30) percent (%) the area specific IVQ holdings for a species (excluding Pacific Hake, Sablefish and Bocaccio rockfish which are fifteen (15) percent (%) and halibut at zero (0) percent (%)), shall be restricted to mid-water trawl fishing for the area in which the species IVQ has been exceeded for the remainder of the fishing year, or until such time as sufficient IVQ is transferred onto the groundfish trawl licence to cover overages in excess of the permitted amounts.

Fisheries and Oceans Canada will amend the licence conditions to restrict the vessel to mid-water trawling operations and deliver this amendment to the vessel owner by hand or by registered mail. The amendment will take effect from the date the licence amendment is provided to the vessel owner.

The groundfish trawl industry has reconfirmed it commitment to eliminate all directed fishing by the trawl fleet for Bocaccio, Yelloweye, Quillback, Copper, China and/or Tiger Rockfish. The trawl industry, as a disincentive to vessel owners, masters and crews, has also agreed to voluntarily relinquish all proceeds from the sale of these species landed to support groundfish research programs.

#### 15.5.1. Quota Overage/Underage and Quota Carryover

To accommodate fishers in circumstances where catches do not meet the exact IVQ holdings in a given area for a given species, a carryover/underage policy has been implemented which allows fish harvesters to carry uncaught quota forward, or apply catch against its next year's IVQ allocation.

For all species of groundfish subject to IVQ, other than offshore Pacific hake, halibut by-catch and Non-T sablefish IVQ and Bocaccio rockfish the carryover/underage limit is thirty (30) percent of the vessels IVQ holdings for that particular species and species area group.

IVQ holdings used to calculate of overage/underage from one year to another only includes the sum of the Permanent IVQ, Temporary reallocated IVQ and CCQ held on the groundfish trawl licence. Neither GDQ, nor previous carryover quota, nor Non-T groundfish IVQ holdings held on the licence are used in the calculation of carryover quantities for the next season.

For onshore hake and joint venture hake (if applicable), the carryover/underage limit is fifteen (15) percent of the vessel's onshore hake IVQ holdings.

For halibut by-catch mortality, the underage limit is fifteen (15) percent of the vessel halibut by-catch IVQ holdings. *There is no allowable overage for halibut bycatch mortality*.

For Non-T Sablefish IVQ the carryover/underage limit is fifteen (15) percent of the vessels Non-T sablefish coast wide holdings.

For Bocaccio IVQ the carryover/underage limit is fifteen (15) percent of the vessels Bocaccio holdings.

#### 15.5.2. Rules for All Other Carryovers

Groundfish trawl licensed vessels landing up to thirty (30) percent over the species and area specific IVQ holdings, except for Non-T temporary Sablefish set at the fifteen (15) percent, may keep the proceeds from the overage but will have the equivalent poundage of the overage subtracted from the IVQ holdings of the licence in the following year. The trawl industry has agreed to an automatic voluntary relinquishment of all proceeds for the following species Bocaccio, Yelloweye, Quillback, Copper, China and Tiger rockfish for use in support of groundfish research in British Columbia.

All groundfish trawl licensed vessel landings more than thirty (30) percent over the species and area specific IVQ holdings, except for Non-T temporary Sablefish which is at the fifteen (15) percent, must be relinquished for that groundfish trawl licence.

Vessels transferring additional IVQ onto the groundfish trawl licence following a quota overage and/or relinquishment will have the total overage (entire percent plus the relinquished amount) subtracted from the IVQ that is added to the groundfish trawl licence. The adjustment will be reflected in the groundfish trawl licence amendment. Relinquishments for prior overages will not be reimbursed.

If no further reallocations are processed, the total poundage of the all overages will be subtracted from the IVQ holdings of the licence in the following year.

IVQ overage/underage adjustments in the following year will be attributed to the groundfish trawl licensed vessel which did or did not fish the IVQ in the previous season.

IVQ overage/underage adjustments can be reallocated to any other licensed groundfish trawl vessel.

All weights are fresh round weights as determined by information collected from the dockside observers and at-sea observers.

Vessels in an overage situation can avoid a relinquishment by reallocating applicable IVQ prior to hailing out for the vessel's next trip or within 30 days, whichever comes first.

# 16. GROUNDFISH DEVELOPMENT AUTHORITY

The Groundfish Development Authority (GDA) was established in 1997 as a result of an agreement reached between Fisheries and Oceans Canada and the British Columbia Ministry of Agriculture, Fisheries and Food (MAFF), to include the Coastal Communities Network (CCN) and fishing industry participants in a process that would continue to provide advice on the evolving west coast groundfish fishery.

The GDA provides advice on groundfish allocations to the Ministers of Fisheries for that portion of the TAC not allocated directly to fishers under the allocation formula. The intent of the recommendations was to allocate TAC in a manner that considers fair crew treatment, assists in regional development, promotes and attains a stable market, employment conditions and encourages sustainable fishing practices.

The GDA consists of seven members (Board of Directors) and a Standing Committee of two advisors (formerly called non-voting members of GDA), whose role it is to provide background information and expertise to the Board of Directors.

Details of the operation of the GDA, its members and terms of reference, objectives and criteria are set out in a separate GDA Operational Plan. The 2017/2018 GDA Operational Plan is available by contacting Charlie Minns, GDA Executive Director at (604) 943-3320 Fax (604) 943-1166, Cell phone (604) 880-1425 or email: cminns@dccnet.com.

#### 16.1. Groundfish Development Quota

For 2017/2018, ten (10) percent of each groundfish trawl TAC will be allocated as Groundfish Development Quota (GDQ). The GDA, on the basis of joint proposals submitted by a processor and one or more groundfish trawl licensed vessel owners, provides advice to the Minister of Fisheries and Oceans Canada on how best to allocate to vessels involved in the joint proposals for GDQ. The GDA rates each proposal on the merits of the commitments made in the submitted operation plan in addressing the objectives of the GDA for the upcoming fishing year.

#### 16.2. Code of Conduct Quota

Fisheries and Oceans Canada allocates ten (10) percent of each groundfish trawl TAC as Code of Conduct Quota (CCQ). It is intended to promote fair treatment of crew and safe vessel operation under the IVQ program.

CCQ is initially allocated according to each licence's CCQ rating and in proportion to the IVQ holdings for each species by species/area group on the groundfish trawl licence as of midnight, February 2nd of the previous fishing year.

Although each groundfish trawl licence has an initial one hundred (100) percent CCQ rating, the Minister may alter this rating as a result of advice from the GDA regarding the vessel compliance with the general principles set for the CCQ. The general principles, guidelines, and complaints procedure for CCQ are set out in the GDA 2017/2018 Operations Plan.

#### 17. CATCH MONITORING AND VALIDATION

#### **17.1.** Catch Reporting

All groundfish trawl licensed vessels are required to accurately record and keep a record of all fishing activities in either a groundfish trawl fishing logbook, (see the example found on last page of this harvest plan) or new groundfish trawl industry new data management platform.

The fishing master must ensure that the fishing logbook or platform is available for use, and that prior to fishing that sufficient logbook pages, or hard drive space are available to cover all activities of the fishing trip. The fishing master is responsible for all required fishing event information is recorded for each fishing event, immediately after completion of the fishing event.

Completed original logbook pages or electronic logbook data must be submitted to the Department at the time of landing fish at the end of each trip.

The groundfish trawl sector has tasked the Canadian Groundfish Research and Conservation Society (CGRCS), on its behalf, to negotiate and secure a contract(s) for the provision of the groundfish trawl data management platform. The CGRCS has selected and contracted Integrated Quota Management Inc (IQMI) as the sole service provider for new data management platform for to the groundfish trawl fleet for the 2017/2018 fishing season.

Industry details of the groundfish trawl data management platform are available by contacting Bruce Turris, the Executive Director of the CGRCS or at (604) 524-0005 Fax (604) 524-0150 or email: <u>bruceturris@shaw.ca</u> or IQMI at 604-250-2462 or email at: <u>jesse@iqmi.ca</u>.

#### **17.2. Port Monitoring**

A comprehensive industry funded one hundred (100) percent port monitoring program shall continue in the 2017/2018 fishing year.

All groundfish trawl licensed vessels, regardless of the area or species fished, must have all of their groundfish catches validated, whether landed in Canada or in the United States, to ensure that proper sorting, weight and enumeration by species occurs.

The groundfish trawl sector has tasked the Canadian Groundfish Research and Conservation Society (CGRCS), on its behalf, to negotiate and secure a contract(s) for the provision of the port monitoring services. The CGRCS has selected and contracted Archipelago Marine Research Ltd (AMR) as the sole service provider for port monitoring services to the groundfish trawl fleet for the 2017/2018 fishing season.

Details of the groundfish port monitoring program are available by contacting Bruce Turris, the Executive Director of the CGRCS or at (604) 524-0005 Fax (604) 524-0150 or email: <u>bruceturris@shaw.ca</u> or AMR at 1-800-663-7152.

Monitoring requirements in effect for the groundfish trawl IVQ fishery include the mandatory requirement to hail-out and hail-in for each trip and landing. Detailed catch verification, hail-out and hail-in requirements are found in the 2016/2017 Groundfish Trawl Conditions of Licence issued with each groundfish trawl licence. IQMI is the service provider for hail services.

Following completion of the trip, the service provider will finalize the catch record by assigning catch to management areas fished. This information will be forwarded to the vessel owner within 48 hours of the completion of the offload in the form of the Groundfish Quota Status Report. The CGRCS has contracted IQMI to provide these services via the data management platform described above. It is the responsibility of the vessel owner to ensure that the Groundfish Quota Status Report is on board the vessel prior to the commencement of the next fishing trip, and is made available, upon request, to a Fisheries and Oceans Canada certified observer.

For the 2017/2018 season there continues the opportunity for Option A vessels to land a portion the fish on board the vessel (either fresh, frozen or live) provided that the vessel master ensures that same groundfish at sea observer that was present on board the vessel during the fishing trip remains onboard for the next fishing trip. All fish caught during one fishing trip and not landed at the conclusion of that trip, must be landed at the conclusion of the next fishing trip.

This measure is to assist fishers and provide greater flexibility in managing their catch and reduce at-sea releases. Specific rules governing split and partial landings are set out in the terms and conditions of the Option A groundfish trawl licence. This privilege will be monitored by the Department in-season to ensure compliance, proper accounting, and control and management of the fishery, and may be subject to change.

Individual vessels may request modified offloading procedures, which are more applicable to their operation. If this is requested, departmental, CGRCS and/or contract personnel shall determine the feasibility of the modifications. Particulars of allowed offloading procedures are set out in the vessel's licence conditions.

#### 17.3. At Sea Monitoring

Fisheries and Oceans Canada announced in May 2012 that DFO will no longer provide funding support for the provision of at-sea or electronic monitoring services in all regions of Canada as of April 1<sup>st</sup>, 2013. Responsibility for provision of monitoring services lies with the vessel master.

#### 17.3.1. Option A Monitoring Requirements

The 100% at-sea observer coverage requirement for the Option A fleet continues to be in effect. This level of coverage enables DFO and the industry to maintain and strengthen stock assessment capabilities, to provide for effective area and speciesspecific management, and to effectively monitor by-catch under the highly complex IVQ management program.

The groundfish trawl sector has tasked the Canadian Groundfish Research and Conservation Society (CGRCS), on its behalf, to negotiate and secure a contract(s) for the provision of the required at-sea observer services. The CGRCS has selected and contracted Archipelago Marine Research Ltd as the sole service provider.

Details of the groundfish trawl at-sea observer program are available by contacting Bruce Turris, the Executive Director of the CGRCS or at (604) 524-0005 Fax (604) 524-0150 or email: <u>bruceturris@shaw.ca.</u>

Vessels choosing Fishing Option A are required to carry a DFO certified groundfish atsea observer on all fishing trips during the 2017/2018 season except when the vessel is hailed out on either an Option-A shoreside hake trip or Option-A joint venture hake trip or Option-A Gulf Hake trip using mid-water for Pacific hake that delivers all fish caught as fresh round product to land or to a Canadian licence foreign fishing vessel (herein referred to as the DFO Exemption Guidelines for carrying an At-Sea Observer).

An Option A vessel when directed mid-water trawling for Pacific Hake in the Gulf of Georgia (4B) or in offshore waters is subject to one hundred (100) percent at-sea monitoring program for all fishing activities. Vessels masters mid water trawling for Pacific hake and delivering all fish caught as fresh round product to land in the shore based fishery or in the approved Joint Venture hake fishery may opt to utilize either an onboard at-sea observer or use an electronic monitoring system (EM). All vessel masters opting for use of an EM system while mid-water fishing for hake are subject to full retention (100%) of all fish caught with the exception of prohibited species.

In those situations where the vessel master may use either an at-sea observer or an Electronic Monitoring (EM) system, and the vessel master opts to use an EM system,

the vessel shall have an EM system that meets the requirements as stated in the licence conditions for that vessel.

Where an EM system is in use on a vessel, the vessel master shall ensure all components of the EM system are fully operational and in use during the entire fishing trip from the time the vessel leaves port until the vessel arrives at port to commence the validation of their catch. The EM system shall be continuously powered and not turned off at any time.

If at any time during a fishing trip the EM system fails to function as required by licence conditions the vessel is deemed to have failed to comply with these exemption guidelines and may be directed to carry an at-sea observer at the discretion 6of a fishery officer.

At-sea monitoring requirements for vessels directed midwater fishing for Hake will be discussed prior to the start of the 2017 hake fishery and thus may be subject to inseason modification.

A vessel which is on a dedicated Offshore Hake trip without an at-sea observer on board is permitted a ten (10) percent by-catch allowance of other groundfish, excluding sablefish, halibut and Walleye Pollock, subject to available IVQ holdings. The by-catch allowance for Walleye Pollock is restricted to thirty (30) percent of the offshore hake landing. Any catch of groundfish (other than hake) in excess of the set allowance must be relinquished. All by-catch will be deducted from the vessel's IVQ holdings. Fishers who may wish to retain more than the by-catch allowance while on a dedicated hake trip must carry an at-sea observer for that trip.

17.3.2. Criteria to Disembark At-Sea Observers

If a vessel has discontinued fishing and is transiting directly to an offloading port, the vessel master may request that the observer may disembark in Port Hardy, Victoria, Ucluelet or Prince Rupert. The following requirements shall apply:

i) A hail-in as described in the Conditions of the 2017/2018 Groundfish Trawl Licence shall be made to the designated service provider.

ii) The use of Port Hardy shall only be considered when the vessel is transiting southbound between Vancouver Island and the mainland of British Columbia.

iii) The use of Victoria shall only be considered when the vessel is transiting eastbound to a Canadian landing port or transiting southbound to Blaine, Bellingham or Anacortes in Washington State.

iv) The use of Ucluelet shall only be considered when the vessel is transiting directly to Port Alberni, southbound to a Canadian landing port or to Blaine, Bellingham or Anacortes in Washington State.

v) The use of Prince Rupert shall only be considered when a vessel is transiting southbound between Vancouver Island and the Mainland of British Columbia to a Canadian landing port or to the ports of Blaine, Bellingham or Anacortes in Washington State.

17.3.3. Option B At-Sea Monitoring requirements

All Option B groundfish trawl vessel are subject to a mandatory one hundred (100) percent at-sea monitoring program for all fishing activities. Vessels masters may opt to utilize either an onboard at-sea observer or use an electronic monitoring system (EM). It is the responsibility of the vessel master to ensure arrangements for at-sea monitoring services are in place prior to commencement of any fishing operations.

In those situations the vessel master when utilizing an EM system instead of a designated groundfish at-sea observer the vessel master shall ensure the vessel is equipped with an EM system that meets the requirements set out in the conditions of groundfish trawl licence for that vessel.

Where an EM system is in use on a vessel, the vessel master shall ensure all components of the EM system are fully operational and in use during the entire fishing trip from the time the vessel leaves port until the vessel arrives at port to commence the validation of their catch. The EM system shall be continuously powered and not turned off at any time.

If at any time during a fishing trip the EM system fails to function as required by licence conditions the vessel is deemed to have failed to comply with these exemption guidelines and may be directed to carry an at-sea observer at the discretion of a fishery officer.

#### **17.4.** Conversion Factors

To facilitate the conversion of product weight to round weight for the purposes of monitoring catches against TAC and IVQ holdings, the Department shall use set conversion factors and ice/slime and glaze allowances.

The factors and allowances that shall be used at the commencement of the 2017/2018 fishery are set out in the conditions of each groundfish trawl licence. As changes may be made in-season, the conditions of the groundfish trawl licence should be referenced to determine what factors and allowances are in effect at any time.

Individual vessels may request in writing to use different conversion factors and/or ice/glaze allowances, which are more applicable to their operation. Testing will be conducted to verify the applicability of different conversion factors/ice/glaze allowance. To facilitate this request verification of these different factors will be conducted at the owner's expense that includes product samples and approved contract personal. Where at-sea testing is required, such testing by DFO approved protocols by approved contract personnel. Test results may result in DFO amending licence conditions/dockside monitoring protocols to reflect agreed upon new factors. Further testing may be required in-season to verify the continued appropriateness of the amended factors.

#### 18. HALIBUT BY-CATCH MANAGEMENT PLAN

#### **18.1. Halibut Prohibition**

Halibut caught while fishing under the authority of a groundfish trawl licence cannot be retained and must be returned to the water as quickly as possible.

#### **18.2.** Halibut Mortality Fleet Cap

For the 2017/2018 fishing year, the halibut by-catch mortality cap for the trawl fleet is set at 1,000,000 pounds (~454 tonnes). All estimated halibut by-catch mortality will be deducted from a vessel's individual cap.

#### 18.3. Halibut Species Mortality Cap

No groundfish trawl licence can hold permanently more than four (4) percent of the total halibut by-catch mortality cap for the trawl fleet. No groundfish trawl licence can hold temporarily more than eight (8) percent of the total halibut by-catch mortality cap for the trawl fleet.

#### **18.4.** Halibut By-catch Reallocation

Uncaught halibut by-catch mortality IVQ can be reallocated, subject to the halibut species mortality cap rules set out above. Halibut by-catch IVQ is not to be considered as part of the groundfish trawl vessel's groundfish IVQ holdings for holdings cap calculations/limits.

#### **18.5.** Halibut By-catch Quota Overage

Halibut catch in excess of a vessel's individual halibut by-catch cap will result in the vessel being restricted to mid-water species coast-wide for the remainder of the fishing year, or until sufficient additional halibut by-catch cap is reallocated onto the groundfish trawl licence to cover the overage. For the proper conservation and management of the resource, halibut overages in the current year will be deducted from the groundfish trawl licence's halibut by-catch mortality cap allocation in the following year.

#### **18.6.** Halibut By-catch Underage

A groundfish trawl licensed vessel may carry forward up to fifteen (15) percent of their halibut by-catch mortality holdings that are uncaught into the following fishing season.

#### 19. HABITAT CONSERVATION MEASURES: CORALS AND SPONGES

The Canadian Groundfish Research and Conservation Society, on behalf of the British Columbia groundfish trawl industry, and the Pacific Marine Conservation Caucus agreed in 2012 to innovative restrictive management measures to provide additional protection of Coral and Sponge Habitat off the west coast of Canada. The objectives of this agreement are:

- To reduce and manage the catch of corals and sponges by the British Columbia groundfish bottom trawl fishery with a management objective of an annual coral and sponge fleet-wide catch at the 2009 level or lower (coral 562 kg, sponge 322 kg);
- To reduce the impact of the British Columbia groundfish bottom trawl fishery on low energy and low productivity environments in deep waters off of the west coast of British Columbia;

- To ensure that the British Columbia groundfish bottom trawl fishery does not disproportionately affect any one particular benthic habitat type;
- To ensure that the British Columbia groundfish bottom trawl fishery is restricted to areas previously trawled between 1996-2011;
- To improve the performance of the British Columbia groundfish bottom trawl fishery against habitat criteria used to evaluate the sustainability of fisheries.

To achieve these objectives the following management measures were agreed to:

- Freeze the footprint of where groundfish bottom trawl activities can occur (see section 18.10).
- Establishing a combined habitat bycatch conservation limit (HBCL) for coral and sponges.
- Allocating the HBCL among groundfish trawl licence holders and allow for transferability within specified vessel caps amongst the groundfish trawl fleet,
- The establishment of an encounter protocol for trawl tows where combined coral and sponge catch exceeds 20 kg in a single tow.

The Groundfish Trawl Advisory Committee (GTAC) at its January 11, 2012 meeting approved of these measures and recommended that the Department implement them into the groundfish Integrated Fisheries Management Plan. The specific management measures adopted are below:

#### **19.1.** Coral and Sponge Retention Rules

Corals and Sponges are not permitted to be retained unless authorized by Fisheries and Oceans Canada.

#### 19.2. Fleet-wide Habitat Bycatch Conservation Limit

For the 2017/2018 fishing year, the coastwide HBCL for the trawl fleet is set at 9,921 pounds (4500 kilograms). All estimated sponge and coral bycatch mortality will be assessed against a vessel's individual HBCL. The mortality rate applied to all coral and sponge catch is 100 %.

#### 19.3. Corals and Sponges Subject to Management Measures

Species Taxonomic groupings of corals and sponges used by the observer program, and included in the Habitat Bycatch Conservation Limit:

Coral	Coral	Sponge
Hexacorallia	Primnoa	Calcareous
Stony	Stylatula elongate	Glass
Alcyonaria	Sea pens	Bath
Gorgonian	Sea whips	
Paragorgia arborea	Virgularia	
Paragorgia pacifica		

#### **19.4.** Habitat Bycatch Conservation Limit Mortality Cap

No Category "T" license will be authorized a permanent allocation that exceeds 4% and a combined permanent and temporary allocation that exceeds 30% of the coastwide HBCL for either coral or sponge. The initial annual temporary cap will be set at 6% of

the coastwide HBCL. Changes to the initial temporary cap will be made by DFO after receiving advice through the Groundfish Trawl Advisory Committee.

#### 19.5. Habitat Bycatch Conservation Limit Reallocation

Uncaught HBCL IVQ can be reallocated, subject to the cap rules set out above. HBCL IVQ is not to be considered as part of the groundfish trawl vessel's groundfish IVQ holdings for holdings cap calculations/limits.

#### 19.6. Habitat Bycatch Conservation Limit Quota Overage

The individual HBCL will hold each vessel accountable and responsible for all capture of coral and sponge. HBCL catch in excess of a vessel's individual HBCL will result in the vessel being restricted from groundfish bottom trawling coast-wide for the remainder of the fishing year, or until sufficient additional HBCL is reallocated onto the groundfish trawl licence to cover the overage.

#### 19.7. Habitat Bycatch Conservation Limit Underage

Category "T" licenses vessels are permitted to carry forward annually a maximum amount of uncaught individual HBCL equal to 10% of the total HBCL issued to the license. The equivalent weight will be added to the vessel's HBCL allocation in the following year.

#### 19.8. Habitat Conservation Review Committee

The BC groundfish trawl industry, MCC and Fisheries and Oceans Canada staff agree to work collaboratively in the monitoring and evaluation of the habitat conservation measures. A joint Habitat Conservation Review Committee (HCRC) will be established to review and assess annually and over time:

- 1. Compliance with the established groundfish bottom trawl boundaries and agreement to avoid non-trawled areas within the footprint;
- 2. The area covered and the level of effort by the Option A groundfish bottom trawl fishery, by depth strata, eco-region, and substrate type;
- 3. Total catch of coral and sponge, number of transfers of individual HBCL, amount of coral and sponge individual HBCL carryover of underage or overage;
- 4. Coral and sponge hotspots, including but not limited to those identified through the encounter protocol;
- 5. At-sea and dockside coral and sponge reporting procedures and requirements;
- 6. The effectiveness of the individual HBCLs at providing incentives for minimizing capture of coral and sponge and consideration in the development of further habitat management measures.

Advice on changes from the HCRC will be brought to the Groundfish Trawl Advisory Committee for discussion.

#### **19.9.** Encounter Protocol

Observer data collected from the British Columbia groundfish trawl fishery between the years of 2005-2009 indicate that the vast majority of coral/sponge bycatch events result in less than 20 kilograms caught in one tow. A catch of more than 20 kilograms in one tow, therefore, is a rare event and indicates a potential interaction with a substantial coral and/or sponge aggregation. Such situations require an "encounter protocol". Essentially, an encounter protocol is a rapid-response procedure to re-direct bottom

trawl fishing activity away from the area, in order to limit further damage to the recently-encountered coral/sponge aggregation. The initial protocol catch level is set at 20 kilograms of coral and sponge combined, but will be reviewed annually.

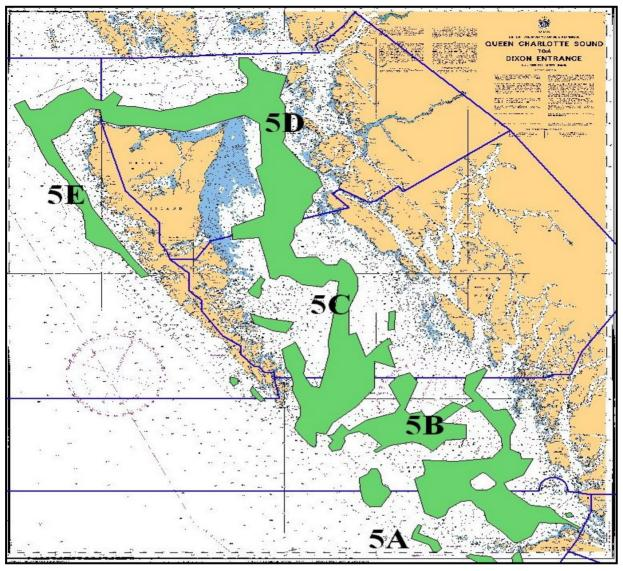
In the event that a vessel catches more than 20 kilograms of combined coral and sponge in a single tow, the following procedure will occur:

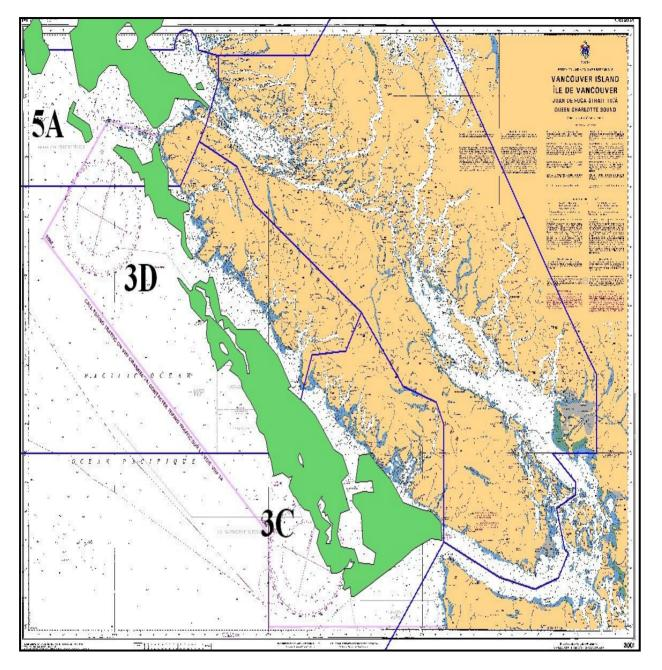
- 1. The at-sea observer will collect information;
- 2. Information about the location of the coral or sponge capture, and the amounts caught, will be communicated to the trawl industry through the Quota Status Reports that are updated on a daily basis;
- 3. Vessels will be encouraged to avoid the area where the bycatch of coral and sponge occurred;
- 4. The incident, and the response of the fleet to the encounter, will be reviewed by the Habitat Conservation Review Committee. This procedure will be followed any time a vessel catches more than 20 kilograms of combined corals or sponges in one tow, regardless of that vessel's HBCL holdings at the time. The vessel is still responsible for covering the coral/sponge catch with individual HBCL.

#### **19.10.** Areas Permitted to be Fished

All vessels fishing bottom trawl under the authority of a valid Category "T" commercial Groundfish trawl license selecting Option A as identified in the Groundfish Trawl Commercial Harvest Plan within the Pacific Region Integrated Fisheries Management Plan for Groundfish are permitted to fish with bottom trawl gear within the boundaries outlined in the two graphics below, notwithstanding other seasonal closures, Rockfish Conservation Closed Areas and Glass Sponge Reef Closed Areas set out within this plan. All areas found outside the outlined areas, except with Area 4B (Area 12 to 20 and 29) are closed to fishing with bottom trawl gear year round. The graphics below are for illustration purposes only. A full description of the Open and Closed areas boundaries are set out in Section 6 of this plan.

# Queen Charlotte Sound, Hecate Strait and West coast of Gwaii Haanas Islands footprint.





# West Coast of Vancouver Island footprint

#### 20. FISH RELEASED AT SEA

The mortality of all species of groundfish (including Non-T IVQ) that are released at-sea shall be levied as catch against a vessel's IVQ holdings or annual TAC subject to mortality rates below.

The weight of fish released at sea will be multiplied by the mortality rate set out below to calculate released mortality.

#### 20.1. Mortality Rates

Species	Mortality Rates
Soles	10% mortality for the first two hours fished or portion thereof and, 10%
	for each additional hour <sup>1</sup> .
Lingcod	10% mortality for the first two hours fished or portion thereof and, 10%
	for each additional hour <sup>1</sup> .
Sablefish	10% mortality for the first two hours fished or portion thereof and, 10%
	for each additional hour <sup>1</sup> .
Pacific Cod	25% mortality for the first two hours fished or portion thereof and, 25%
And Pollock	for each additional hour <sup>1</sup> .
Spiny	5% mortality for the first two hours fished or portion thereof and, 5% for
Dogfish	each additional hour.
Big and	5% mortality for the first two hours fished or portion thereof and, 5% for
Longnose	each additional hour.
Skate	
All Rockfish	100% mortality regardless of time fished.
Longspine/	100% mortality regardless of time fished.
Shortspine	
Thornyhead	
Arrowtooth	100% mortality regardless of time fished
Flounder	
Pacific Hake	100% mortality regardless of time fished
<sup>1</sup> Fishing time	is defined as the period following shooting of the gear during which the
	s are locked. For that portion of a tow time less than 60 minutes, mortality
rate shall be c	letermined by multiplying the number of full hours of the tow by the
•	and adding to that the ratio of the portion of an hour by the applicable
•	to determine the overall mortality of the species for that tow. For a 2 hour
	e tow the formula used to determine sablefish mortality is: $((2hrs x 10\%)^*)$
est. release w	eight) + (((20min/60min) x 10%)* released weight)

Mortality rates for fish released at sea are as follows:

The above mortality rates do not necessarily reflect true mortality rates of fish released atsea, but are intended to provide incentives for vessel operators to reduce towing time and avoid by-catch wherever possible.

All fish landed shall be levied as catch against the appropriate area and species-specific IVQ or by-catch cap.

For halibut, a DFO certified at-sea observer shall assess the condition of each fish before it is returned to the water in order to apply the appropriate mortality factor. Halibut mortality condition factors used by the at-sea observer for the Canadian trawl fishery were developed by the International Pacific Halibut Commission.

#### 21. SPECIES AT RISK SHARK ENCOUNTER PROTOCOL

Since the 2012/2013 season, the Groundfish trawl industry in support of Fisheries and Oceans Canada's increased conservation efforts for some Elasmobranches, and in particular those listed as SARA species, supports a prohibition on the selling and retention of Pacific Basking Shark, Tope (Soupfin) Shark or Bluntnose Sixgill Shark in the British Columbia groundfish trawl fishery.

Additionally, cognizant of the international efforts taken to protect shark species, the groundfish trawl industry agreed to eliminate all directed fishing for shark species, other than Pacific Spiny Dogfish, as of the 2012/2013 season.

It is important to recognize that most current encounters of these and other shark species are not targeted, the industry in conjunction with the Department has initiated discussions to develop practical measures and protocols that may minimize encounters and mortality.

These measures include:

- modification of fishing plans to remove all directed fishing for sharks, other than Spiny Dogfish.
- modifications of fishing practices by taking into account advice and experience of other harvesters regarding areas of higher shark abundance and densities
- investigation of trawl gear modifications, such as mesh sizes, excluder grids or acoustic deterrent devices, which may lead to reduce interactions of sharks and trawl fishing gear.
- developing fishing plans that take in to account avoidance of known important habitats for sharks (such as pupping and nursery habitats) and migratory routes.

Specifically for Pacific Basking shark, pursuant to subsection 73(2) (c) and section 74 of the Species at Risk Act (SARA), the vessel master, prior to and while conducting fishing activities, shall ensure that:

- every measure will be taken to avoid the incidental capture of the Pacific Basking Shark.
- fishing gear is not set or hauled when Pacific Basking Sharks are within 10 metres of the fishing vessel, and/or are visible at the water's surface.
- any Pacific Basking Shark, Tope (Soupfin) Shark or Bluntnose Sixgill Shark incidentally caught and alive, is released in a manner that causes them the least harm, subject to completion of DFO Bio-sampling protocols.

#### **Bio-sampling protocol**

When capture of any of Pacific Basking Shark, Tope (Soupfin) Shark or Bluntnose Sixgill Shark occurs the vessel master, prior to the fish's release (alive if possible), shall ensure that the bio-sampling requirements as set out by DFO are conducted as quickly as possible by the onboard at-sea observer or a member of the vessel's crew.

The fishing master shall ensure that any bio-samples gathered are retained and stored to DFO requirements and such samples are provided in a secure manner to DFO upon termination of the trip.

### 22. HAKE FISHERY

The offshore pacific hake fishery will be managed under the general IVQ program in place for the groundfish trawl fishery. On Nov. 21, 2003, an Agreement between the Government of the Canada and the Government of United States on Pacific Hake/Whiting was signed.

The agreement establishes agreed percentage shares of the transboundary stock of Pacific hake, also known as Pacific whiting. It also creates a process through which scientists and fisheries managers from both countries will recommend the total catch of Pacific hake each year. The agreement anticipates that stakeholders from both countries will have significant input into this process.

The agreement, implemented for the first time in 2012, created four bodies to assist the governments of Canada and the United States to assess and sustainably manage the shared resource:

- The Joint Management Committee (JMC) is charged with determining the Total Allowable Catch of hake/whiting every year.
- The industry Advisory Panel (AP) is charged with reviewing the management of the fishery and making recommendations to the JMC regarding the overall Total Allowable Catch.
- The Joint Technical Committee (JTC) is charged with annually providing the JMC with a stock assessment that includes scientific advice on the annual potential yield of the offshore hake/whiting resource that may be caught for that fishing year.
- The Scientific Review Group (SRG) is charged with providing an independent peer review of the work of the JTC.

Additional details on the Canada/US Treaty process can be found at: <u>http://www.nwr.noaa.gov/Groundfish-Halibut/Groundfish-Fishery-Management/Whiting-Management/Treaty.cfm</u>

The 2017/2018 offshore hake TAC and further details of the in-season management measures will be set out in an addendum to this harvest plan once the above process has been completed and approved by DFO. Industry consultations on the addendum will be initiated in February 2017.

Т

# 23. EXAMPLE OF GROUNDFISH TRAWL FISHING LOGBOOK

essel NameSEA V	VA'	٢EI	R					_	,	/RN#	Г	2	9	99	99	2	Цс	ance	#]]	го	1	5	5	т	1p #		55	5.		~	* 2	1.		1		417	r
aptain JOHN DO					_ F	APT. IN #	1	23	3 4	5	67	7	Po	rt of	r Lai	ndir	ng	ι	νcι	_	<u> </u>					_				di in	Ē	_	8	2	4	59	8
													or	floa	dLo	ocat	ion				ເຣາ			1			De	par			• 2		-	0	5	0	
At Sea Observer DON	I T	RI	P			_	Cod	• 1	18	6	37	7	Bu	iyeri	Pro	ces	sor	5	ε.	AI	DR	IF	т			_	ι	and	ilng	Dat	• 3	0	1		5	/ C	4
Tow # BT or MT		0		-	-	_	-		Т	00	J a	_	-	-	-	-		Т	т	0	W	-	-	-	-		-	T T	0	w	-	-	=	-	=	T	Īτ
Date	۳			2	6	0	5		4	<u>u</u>	74		2	6		15	νł	04				D	D	1	M N	И	Y 1	r -	-		D	D	17	M	M Z	/ 1	Y
Name of Grounds	c	.s	co			PI		10		C.	sc	_	_	<u> </u>	PI	· ·		9	t			-	-					t				-				-	-
Fishing Area						major		3	Þ	12					majo			зc	s	u	b -	- 81	r ea	гте	ijor a	82		s	u	b	- 81	rea	m	ajor	area	Т	Т
fime (24hr clock)	=	_	_	_	_	- 1	ok	25		set	_	0	-	_	haul	1	-	00	-	at	+	t	$\top$	hai	ı. Г	Ц		T	set	H	Ŧ	t	ha	<b>[</b>	Т	Ŧ	╈
Set: Latitude	1			set	<u> </u>	50	-	3 5			-		set	_	50			5 1	-			50	t.	П	+	Н		1		_	50	at .	$\square$	гt	+	Ŧ	╈
Longitude	1			[	_	28		85					ſ		_	3 3		5 (					1	H	+	Ħ	+	1				1	Η	H	+	t	$^{+}$
Mid: Latitude	1			mid	_	50		21	-			r	mid		_	) 4		10				mic	-	H	+	Ħ	+	1			m	d	Η	H	+	t	t
Longitude	1			[	_	28	_	82					Г	_	_	3 2	_	23					1	H	+	Н	+	1				1	Η	H	+	t	╈
Haul: Latitude	1			l naul	_	50	-	29	1			h	eul	_	50	+		91				hau		H	+	Ħ	H	1			hau		Ħ	H	+	Ť	$\uparrow$
Longitude	1			[	_	28	_	72	-				Г	_	_	3 2		2 :	3				1	H	+	Ħ	Η	1				1	Η	H	+	T	$^{+}$
Fishing Depth	stz	ırt 🛛	Т	4	-	mid		<u> </u>	6	star	Ē	Π	4		mid	$\top$		3 6	==	art	Τ	Т	t	mi	1	Ħ	$\square$	٦.	tart	Π	Τ	t	m	id.	+	Ť	$\top$
Meters Fathoms	オ᠃	a۲	$\uparrow$	3	6	fish sptura		3	_	end	F	Ħ	3	6	fish apture			3 6		nd	+	T	T	fisi capt		П	$\top$	٦,	ind	H	+	t	fis capt	sh 6.re	+	T	$\uparrow$
Tow Speed - Codend	3	<b>4</b> k	N	-	ndme	_	1	00	_	3 4	<b>1</b> KN	t l	_	nd ma	÷	_	_	0	Ð	Π	KN	- 201	cked r	<u> </u>	$\dagger$	Ħ	п	-	П	ĸN	00	cked	- · ·	ГŤ	+	+	nn
Gear Depth	G	-	10	7	TA	ŧo	7	_		GE	4	0	7	TAR	40	) /	2	5 0	G	Е	A. F	17	ТA	RG	et 7	w	A.R	РG	Е	A	в 7	ТА	RG	ET	7.9	IV AJ	R P
Spread		_	15	1	w 2		7	V ER	8	D	3		4	w (	_	-	v	= R <b>(</b>		0	O F	17	w	IN	G /	v	ER	то	0	0	в 7	W	IN	G	7	V EF	RТ
TS = Target Species	7.5		etain	ed (	h١.	11	dea.	sed (I	ID?	75	L.C.	taine	ad A	lb)	Ť.	rele	35.00	(Ib)	15		retai	ned	дье	T	nete	200	1 (Ib)	15		nahai	ned	ЛЬА	T	[ak	nor-	ed (1	b)
418 Yellowtail RF	Ĥ	Ť				f			,	Ĥ					ť	. cres		. (10)	Ĥ	H		T		$\square$	1010		. (8)	Ĩ	h		T	,	⊢╂		- 496	(I	
417 Widow RF	Н	╉	╋	Η	+				H	H	+	Η	$\vdash$	+	╉				Н	$\vdash$	+	╋	Η	Η				H	Η	+	╈	+	H				
137 Canary RF	н	╉	╈	Н	+					H	+	Н	H	╈	÷				н	H	+	╋	Н	Н				H	H	+	╈		Н				
106 Silvergrey RF	н	╉	╈	Н	+					H	╈	Н	H	╋	÷				н	H	+	╋	Н	Н				H	H	+	╈	+	Н				
396 Pacific Ocean Perch	н	╉	╋	Н	+					H	+	Н	H	+	÷				н	H	+	╀	+	H				H	H	+	╋	+	H				
440 Yellowmouth RF	н	╉	╋	Н	+					H	┿	Н	H	╋	÷				н	$\vdash$	+	╋	+	н				Н	H	+	╋	┢	Н				
394 Rougheye RF	н	╉	╋	Н	+					H	+	Н	H	╉	÷				н	H	+	╋	+	Н				H	H	+	╋	+	Н				
103 Shoriraker RF	н	╉	╈	Н	+					H	+	Н	H	╈	÷				н	$\vdash$	+	╋	Н	H				H	H	+	╈	+	Н				
439 Redshipe RF	н	+	╈	Η	+					H	+	Н	H	+	÷				н	H	+	╀	+	Н				H	H	+	+		H				
401 Redbanded RF	н	╉	╋	Η	+					H	+	Н	H	+	÷				н	$\vdash$	+	╀	+	Н				H	H	+	╈		H				
435 Bocaccio	н	╉	╈	Н	+				H	H	╈	Н	H	╈	÷				н	H	╈	┢	Η	H				H	H	+	╈	┢	Н				
451 Shorlspine TH	3	╉	╈	Η		0				3	+	Н	1	10	0				н	H	+	╋	Η	Н				H	H	+	╈	+	Н				
453 Longspine TH	Ĥ	+	╋	Η	ť	1				Ĕ	+	Н	-	Ŧ	1				н	H	+	╀	+	H				H	H	+	╈	+	H				
626 Dover Sole	1		14	0	0	2		1 0	0	1	2	0	0	0	0		1	00	Н	$\vdash$	+	┢	+	H				H	H	+	╈		H				
621 Rock Sole	Ĥ	╉	Ŧ	Ĥ	+	1	ľ		1	Ē.	╧	f	Ħ	Ť	1		Ē	-	Н	$\vdash$	+	╋	Η	Η				H	Η	+	+	+	H				
528 Lemon Sole	Н	╉	+	Η	+				H	H	+	Η	H	+	╉				Η	$\vdash$	+	+	Η	Η				H	Η	+	+	+	H				
607 Petrale Sole	Н	╉	+	Η	+				H	H	+	Η	$\mathbb{H}$	╉	╋				Η	$\vdash$	+	┢	Η	H				F	Η	+	+	+	H				
610 Rex Sole	Н	╉	+	Η	+					H	+	H	$\vdash$	+	╋				Η	$\vdash$	+	+	Η	Η				F	Η	+	+	$\square$	H				
631 Starry Flounder	Н	╉	+	Η	+				H	H	+	Η	H	╉	t				Н	H	+	╋	Η	Η				F	Η	+	+		H				
602 Turbot	2	╈	$^{+}$	1	0	5			Ħ	2	+	Ħ	5	0	D				Н	H	+	$^{+}$	Η	Η					Η	+	$^{+}$	$\square$	Η				
222 Pacific Cod	Ħ	╈	t	Ħ					П	<b>H</b>	+	Ħ	Ħ	Ť	1				П	H	+	t	Η	Η					Η	+	t	$\square$	H				
467 Lingcod	Н	╈	t	Η	+						+	Ħ	H	+	1				П	$\vdash$	+	t	Η	Η					Η	+	t	$\square$	H				
044 Dogfish	П	╈	t	Η	+				Π		+	Ħ	H	╈	1				П	H	+	t	Η	Η				Π	Η	+	t	$\square$	H				
455 Sablefish	П	╈	T	Π					П		$\top$	Н	Π	╈	1				П	Π	$\top$	T	Н	Π					Η		T	Π	П				
228 Pollock	П	╈	T	П					П			П	Π	╈	1				Π	$\square$	$\uparrow$	T	П	Π					Π		T		П				
25 Hake	П	╈	T	Π							$\top$	П	$\square$	╈	1				Π	$\square$	$\top$	T	П	Π					Π		T	Π	Π				
)56 Big Skate	П		Τ	2	0	D			П		Τ	П	1	0	D				П	Π	$\top$	Τ	П						Π		Τ	Π	$\square$				
059 Longnose Skate			Τ									П		T	1				Π			Г	Π						Π		Τ						
540 Cabezon	П	T	Т	П								П	Π	T	1				Π	Π		Т	П	Π					Π		Т	Π	П				
72 Sculpin	П	T	Τ	Π								П	Π	T	T				Π	$\square$	$\top$	Τ	П	Π					Π		Τ	Π	Π				
514 Hallbut	П	×	( x	x	x	۲.		1 3	0	,	εx	x	x	×	×		1	3 (		х	хx	×	х	х					x	x	( x	х	×				
	П	╈	T	П					П			Н	Π	╈	1				П	Π	$\top$	T	Н	Π					Π		T	Π	П				
		T	Т	П								П	Π	T	1				Π	Π		Т	Π	Π					Π		Т		Π				
	П	╈	T	Π					Π		$\top$	Ħ	$ \uparrow $	╈	T				П	$ \uparrow$	$\top$	T	Π	Π					Η	$\top$	t	$\square$	Π				
fow Comments:	v	'EA'	THP	R A	ET	TIN	9 B	AD	-	a	τī	IRT	P 5	но	RT	BA	D	1	Г			-		_				Г					-		-	_	
						E C					EAT								Γ									Г									
			E TO			-	-		-			-	_	_					1	_		_				_		-		_	_	_	_	_			_

# Appendix 9: Rebuilding Plans for Groundfish Species

# **TABLE OF CONTENTS**

FOREWORD	.2
INTRODUCTION	.3
OVERVIEW OF THE FISHERY	.3
BIOLOGICAL SYNOPSIS AND STOCK STATUS	.3
SOCIO-ECONOMIC AND CULTURAL IMPORTANCE	.4
MANAGEMENT ISSUES	
OBJECTIVES	. 5
MANAGEMENT MEASURES	.7
COST BENEFIT ANALYSIS	. 8
ROLES AND RESPONSIBILITIES	.9
EVALUATION AND PERFORMANCE REVIEW	.9
	OVERVIEW OF THE FISHERY BIOLOGICAL SYNOPSIS AND STOCK STATUS SOCIO-ECONOMIC AND CULTURAL IMPORTANCE MANAGEMENT ISSUES OBJECTIVES MANAGEMENT MEASURES COST BENEFIT ANALYSIS ROLES AND RESPONSIBILITIES

#### **1.0 FOREWORD**

Fisheries and Oceans Canada (DFO) has developed "A Fisheries Decision-Making Framework Incorporating the Precautionary Approach" (PA Framework) under the auspices of the Sustainable Fisheries Framework. It outlines the departmental methodology for applying the precautionary approach (PA) to Canadian fisheries. A key component of the PA Framework requires that when a stock has reached or fallen below a limit reference point (LRP), a rebuilding plan must be in place with the aim of having a high probability of the stock growing above the LRP within a reasonable timeframe.

The purpose of rebuilding plans is to identify the main objectives and requirements for any species below an LRP (i.e., in the "critical zone" of the PA Framework), as well as the management measures that will be used to achieve these objectives.

This appendix outlines rebuilding plans for groundfish species that (a) have been identified by peer reviewed stock assessments as currently in the critical zone under the PA framework and (b) are not covered by other management planning tools for depleted species, such as Species At Risk Act-listed species that require a recovery plan or management plan.

This document also serves to communicate the basic information on the stock(s) and its management to DFO staff, legislated co-management boards and other fishery interests. This plan provides a common understanding of the basic "rules" for rebuilding the stock(s). The objectives and measures outlined in this plan are applicable as long as the stock(s) is below the LRP. Once the stock grows and remains consistently above the LRP, the stock(s) will be managed through the provisions of the Groundfish IFMP.

Management measures outlined in this rebuilding plan are mandatory, and may be modified to include additional catch restrictions if they fail to result in stock rebuilding.

This rebuilding plan is not a legally binding instrument which can form the basis of a legal challenge. The plan can be modified at any time and does not fetter the Minister's discretionary powers set out in the *Fisheries Act*. The Minister can, for reasons of conservation or for any other valid reasons, modify any provision of the rebuilding plan in accordance with the powers granted pursuant to the *Fisheries Act*.

Where DFO is responsible for implementing a rebuilding plan in an area under a land claim agreement, the rebuilding plan will be implemented in a manner consistent with that agreement.

#### 2.0 INTRODUCTION

The groundfish species currently subject to rebuilding plan provisions are: Bocaccio rockfish and the outside population of Yelloweye rockfish.

#### **3.0 OVERVIEW OF THE FISHERY**

These species are known to be caught in the fisheries listed below, which occur coastwide, though they may also be caught in other fisheries.

- Commercial fisheries: Bocaccio are primarily caught incidentally in several fisheries: groundfish trawl, groundfish hook and line and trap, and salmon troll. Yelloweye are primarily caught in the groundfish hook and line fisheries as incidental and targeted catch, and are also caught incidentally in the groundfish trawl and salmon troll fisheries.
- Recreational fisheries: Bocaccio are primarily caught incidentally by recreational anglers when fishing for rockfish, Lingcod, and salmon. Some anglers will target Yelloweye and others will catch them incidentally when fishing for Lingcod or salmon.
- Food, Social, and Ceremonial and domestic (treaty) fisheries: catch reports include records of Bocaccio, Yelloweye. Yelloweye is much more commonly reported as catch than Bocaccio.

Catch information for these species in the commercial salmon troll fishery, recreational fisheries, and Food, Social, and Ceremonial fisheries is limited.

#### 4.0 BIOLOGICAL SYNOPSIS AND STOCK STATUS

#### **Bocaccio rockfish**

Bocaccio rockfish are long lived and slow growing; generation time is treated as 20 years in the most recent stock assessment. Currently, Bocaccio are treated as a single coastwide stock. They are found over various bottom types, most commonly off bottom in depths of 60-340 m.

DFO Science published a stock assessment for Bocaccio in 2009 which was updated in 2012. The 2012 assessment reported a median estimate of B2012/K (the ratio of 2012 stock size to the unfished stock size) of 3.5%. The median estimate of B2012/Bmsy (the ratio of 2012 stock size to that at maximum sustainable yield) was reported as 7.0%.

The assessment estimated that the stock had a 99% probability of being in the PA critical zone, whereby B2012 < 0.4 \* Bmsy, and indicated that there was at least a 90% likelihood that the population has continued to decline since 2002, despite total catches during that period being among the lowest in the history of the fishery.

The species was recommended as "threatened" by the Committee On The Status Of Endangered Wildlife In Canada (COSEWIC) in 2006. Following consultation and review, the Government of Canada decided not to add Bocaccio to the list of wildlife species at risk. COSEWIC

reassessed Bocaccio in November 2013 and recommended it as "endangered": <u>http://www.cosewic.gc.ca/rpts/detailed\_species\_assessments\_e.html</u>.

Detailed descriptions of available information on Bocaccio biology and distribution, habitat requirements, and stock scenarios, are included in the "Updated stock assessment for Bocaccio (*Sebastes paucispinis*) in British Columbia waters for 2012" report and the 2009 "Recovery Potential Assessment of Bocaccio in British Columbia Waters", which can both be found online on the DFO WAVES catalogue at: <u>http://waves-vagues.dfo-mpo.gc.ca/waves-vagues/</u>.

#### Yelloweye rockfish - outside population

Yelloweye rockfish are long lived, slow growing; average female age at maturity is estimated as 15 years in the 2015 stock assessment of the outside population<sup>1</sup>. Adults of the species are generally sedentary and show some site fidelity. Management of the outside population in commercial groundfish fisheries is broken down into several management areas; management measures in the recreational fishery also vary between the south coast and central and north coast. Yelloweye are generally found over rocky bottom types, with juveniles tending to occupy shallower habitats than adults.

DFO Science published a stock assessment for the outside population of Yelloweye in 2015. The assessment reported a median estimate of *B2014/Bo* (the ratio of 2014 stock size to the unfished stock size) of 18%. The median estimate of *B2014/Bmsy* (the ratio of 2014 stock size to that at maximum sustainable yield) was reported as 36%.

The assessment estimated that the stock had a 63% probability of being in the PA critical zone, whereby B2014 < 0.4 \* Bmsy. It also estimated that the 2014 biomass is 60% of the biomass in 2002, when the first of numerous catch reduction measures were introduced under the Rockfish Conservation Strategy.

The outside and inside populations of this species were recommended as "Special Concern" by the Committee On The Status Of Endangered Wildlife In Canada (COSEWIC) in 2008 and listed under the Species at Risk Act as "Special Concern" in 2011.

Detailed descriptions of available information on Yelloweye biology and distribution, habitat requirements, and stock scenarios, are included in the "Stock Assessment for the Outside Population of Yelloweye Rockfish (*Sebastes Ruberrimus*) for British Columbia, Canada in 2014."

#### 5.0 SOCIO-ECONOMIC AND CULTURAL IMPORTANCE

As described above, Bocaccio and Yelloweye are components of the catch in multiple fisheries. The "social, cultural, and economic importance" sections of the corresponding IFMPs such as groundfish and salmon describe the importance of these fisheries.

#### 6.0 MANAGEMENT ISSUES

<sup>&</sup>lt;sup>1</sup> The outside population of Yelloweye rockfish corresponds with Groundfish Management Areas 3 and 5.

Harvests in the commercial groundfish fisheries are assumed to be the major current source of human-induced mortality for both species. The largest proportion of the estimated catch of Bocaccio occurs in the groundfish trawl fishery. Smaller amounts of estimated Bocaccio catch (groundfish hook and line, salmon troll, recreational, FSC) contribute some additional mortality.

Commercial catch of Yelloweye is largest in the Pacific Halibut and Rockfish Outside fisheries. Catches of Bocaccio in US waters from California to Washington may also have some impact on the BC population, but there is currently no means of assessing this impact. The recreational catch of Yelloweye also comprises a significant proportion of the total fishing mortality.

Limited information on Bocaccio biology has meant that little is known regarding the role of any habitat limitations or predator-prey interactions in Bocaccio rebuilding. Increased seal predation, biogenic habitat loss (e.g., corals and sponges), and decreased dissolved oxygen levels have all been identified as potential threats.

Yelloweye are preyed upon by whales, Harbour Seals, and sea lions; juveniles are also subject to predation by Chinook Salmon, rockfishes, Lingcod and marine birds. The extent to which predation or other factors pose threats to Yelloweye rebuilding is not well understood.

#### 7.0 OBJECTIVES

To support the development and achievement of objectives, DFO set out four key considerations in discussions with fishing interests that guided the rebuilding approach for Bocaccio and Yelloweye:

- 1. *Conservation* Identified in the PA Framework as the primary consideration for stocks in the critical zone.
- 2. *Shared responsibility* Address all relevant sectors in the development of rebuilding efforts.
- 3. *Long term planning* Given current stock status, Bocaccio life history, and catch reductions already implemented, sustainable long measures are key.
- 4. *Adaptive management* regular reviews of performance against objectives and targets with implementation of additional management measures to meet them if required. Objectives and targets (e.g., the mortality caps described below) may also be adjusted if required.

The primary objective of any rebuilding plan, outlined in the PA Framework, is to:

Promote stock growth out of the critical zone (B > 0.4 Bmsy) by ensuring removals from all fishing sources are kept to the lowest possible level until the stock has cleared this zone. There will be no tolerance for preventable decline. This objective remains the same whether the stock is declining, stable, or increasing. DFO's "Guidance for the Development of Rebuilding Plans under the Precautionary Approach Framework" specifies that a timeline and an acceptable probability for achieving the objective should be defined, and that a broader ecosystem context for rebuilding should be considered.

#### Bocaccio

For Bocaccio, its severely depleted current status, slow growth, and long generation times all contribute to high levels of uncertainty associated with long term predictions of stock trajectory, and consequently, moderate probabilities of rebuilding the stock out of the critical zone in the near future. Taking this into account, the DFO Groundfish Management Unit has refined the primary objective described above to specify that the aim is to also:

Achieve rebuilding throughout the species' range and grow out of the critical zone within three generations, with a 65% probability of success.

To support and monitor progress towards the objective, milestones have also been established:

Achieve a positive stock trajectory trend in each 5 year interval, such that the biomass at the end of each 5 year period is greater than the biomass at the beginning of the same 5 year period. Between major assessments, progress towards this goal will be monitored by annually reviewing fishery dependent and fishery independent indices of stock trajectory.

#### **Yelloweye - outside population**

The status of the outside population of Yelloweye is slightly better relative to unfished biomass than it is for Bocaccio. However Yelloweye are also slow growing, low productivity, and have long generation times. Taking this into account, the DFO Groundfish Management Unit has refined the primary objective described above to specify that the aim for Yelloweye is to also:

Achieve rebuilding throughout the outside stock's range and grow out of the critical zone within 15 years, with a 57% probability of success.

To support and monitor progress towards the objective, milestones have also been established:

Achieve a positive outside stock trajectory trend in each 10 year interval, such that the biomass at the end of each 10 year period is greater than the biomass at the beginning of the same 10 year period;

Achieve catch reduction targets within three years.

It is important to acknowledge that in some sectors, the effects of management measures and the ability to estimate catch will be imprecise for Bocaccio and Yelloweye.

Once either stock has grown out of the critical zone, the standard IFMP process will be used to support the longer term objective, which is to:

Continue stock growth into the healthy zone.

#### **8.0 MANAGEMENT MEASURES**

#### Bocaccio

Based on updated science information, the Department has set out a near term plan for stepped reductions of total Bocaccio harvest from the estimated total catch mortality of 137 metric tonnes (MT) in 2012 to a mortality cap of 75 MT over 3 years (2013-14 to 2015-16). The mortality cap has been broken out to identify sector-specific mortality caps (see below). This plan accounts for aboriginal fishing opportunities.

	Sector-specific mortality caps					
Mortality cap (MT)	Mortality cap after FSC	Commercial groundfish trawl	Commercial groundfish hook and line	Commercial salmon troll	Recreation	
75	74	61.9	4.7	3.6	3.5	

Taking into consideration advice provided by fishing interests, the Department introduced new management measures and other strategies to help achieve the catch reductions described above.

The Department is working collaboratively with all fishing interests to achieve for Bocaccio conservation and rebuilding. For the salmon troll, recreational, and FSC fisheries, the current emphasis is on increasing awareness, given the limited data available on catch. Current work with these fisheries is focused on:

- Improving Bocaccio identification among fishers, technicians, guides, lodges, creel surveyors, and other catch monitors;
- Improving fishery monitoring and catch reporting for Bocaccio;
- Promoting the avoidance of Bocaccio;
- Identifying and implementing the tools required to conserve Bocaccio.

Commercial groundfish fisheries are already subject to 100% at sea and dockside monitoring, which helps ensure accurate recording of all catch. Additional management measures were introduced in 2013/14 for several commercial fisheries to further support Bocaccio rebuilding. A summary of these additional measures are listed below. Please refer to licence conditions and harvest plans in the appendices of this IFMP for more details:

- Groundfish trawl: the establishment of a TAC mortality cap, individual transferable quotas for each licence holder, and licence holdings caps; continuation of the voluntary program initiated by industry whereby groundfish trawl vessel masters donate all proceeds of all landed Bocaccio for use in groundfish research programs.
- Groundfish hook and line: the establishment of reduced Bocaccio trip limits.
- Salmon troll: the establishment of Bocaccio daily limits.

Following a 2014 review of the commercial groundfish fisheries' progress in reducing catch to meet the mortality caps, the measures for commercial groundfish fisheries were modified for the 2015/16 fishing season:

- the trip limit for Bocaccio in groundfish hook and line and trap fisheries was lowered from 200 lbs for the first 15,000 lbs of landed catch of the directed species to 100 lbs for the first 10,000 lbs of landed catch of the directed species<sup>2</sup>;
- the TAC mortality cap in the trawl fishery was reduced from 150 MT to 110 MT.

For the 2016/17 fishing season, the TAC mortality cap in the trawl fishery was further reduced from 110 MT to 80 MT.

Consistent with the stock assessment prioritization schedule in place for groundfish species, DFO will produce updated, peer reviewed Bocaccio stock assessments.

# Yelloweye

Based on updated science information, the Department has set out a near term plan for stepped reductions of total Yelloweye outside population harvest from the estimated total catch mortality of 287 MT in 2014 to a mortality cap of 100 MT over 3 years (2016-17 to 2018-19). This plan accounts for survey catches and aboriginal fishing opportunities.

Taking into consideration advice provided by fishing interests, the Department introduced initial management measures for 2016-17 to make steps towards the mortality cap described above. These measures included a 39% reduction in the commercial groundfish TAC and slight adjustments to the spatial apportionment of the TAC among Groundfish Management Areas, based on advice from the Commercial Industry Caucus which considered survey trends and abundance and commercial fishery catch information. Recreational daily limits for Yelloweye were reduced in 2016-17 from 3 to 2 in the north and from 2 to 1 in the south and improvements to reporting and avoidance of Yelloweye were promoted for the salmon troll fishery (retention of Yelloweye is already prohibited).

For 2017-18, commercial TACs have been reduced by an additional 41% over 2016-17 TACs. Additional recreational management measures are also being developed and informational materials are being developed to promote awareness of the importance of Yelloweye rebuilding.

The rebuilding plan will continue to be expanded over the coming years to set out a longer term approach.

# 9.0 COST BENEFIT ANALYSIS

Stock rebuilding efforts may be associated with socioeconomic costs. Due to the biological characteristics of Bocaccio and Yelloweye, rebuilding will be a long term initiative, and may

 $<sup>^{2}</sup>$  The balance of the trip limit is adjusted accordingly: 100 lbs plus 1% of the amount of directed species landed in excess of 10,000 pounds, to a maximum of 600 pounds of Bocaccio.

constrain opportunities to harvest healthy species, given that Bocaccio and Yelloweye are caught as part of multi-species fisheries and when targeting other species.

The objectives and management measures developed for rebuilding Bocaccio and Yelloweye stocks have taken into consideration the socio-economic implications of planned management measures. The timeframe for recovery and the level of catch reductions have been established to balance the priority of rebuilding Bocaccio and Yelloweye while also allowing for fishing opportunities on healthy stocks that co-occur with these two stocks. The rebuilding approach has been developed with input from harvest sectors to help establish this balance with the intent that the management measures can be maintained over the long time frame likely required for a meaningful recovery.

In the long term, there will be benefits for harvesters to the rebuilding of Bocaccio and Yelloweye stocks, as healthy stocks will allow for the prosecution of relevant fisheries with fewer conservation constraints.

## **10.0 ROLES AND RESPONSIBILITIES**

The Groundfish Management Unit is responsible for monitoring progress, leading performance reviews, and implementing management measures for commercial groundfish fisheries. The Groundfish Management Unit will also support recreational fishery managers in monitoring, reviewing, and implementing management for the recreational fishery. The Department's salmon troll fishery managers will be responsible for implementing and monitoring management measures for commercial salmon troll fisheries.

#### **11.0 EVALUATION AND PERFORMANCE REVIEW**

As outlined above in section 6, one of the key considerations DFO has identified for rebuilding these stocks is an adaptive management approach. This approach acknowledges the need to monitor progress against the milestones and objectives (described above) on an ongoing basis, and to adapt management where required to support rebuilding.

The current focus for commercial groundfish fisheries will continue to be on annual reviews of performance against the catch reduction targets. The annual review process consists of the following elements:

- Regular in-season reviews of catch to date through advisory processes, beginning in late summer each year. Survey trends will also be periodically summarized to inform decisions about whether the mortality caps themselves remain appropriate to achieve stock rebuilding.
- In the event that mortality caps are exceeded, DFO will consider additional measures or changes necessary to achieve the mortality caps for the next fishing season.
   Available measures that may be considered include area closures, temporal closures, individual quotas, reduced TACs, and trip or monthly limits, among others.
   Consultation on any additional measures will occur through the Commercial Industry Caucus and other groundfish fishery advisory boards in fall each year.

- Implementation of adjusted or new management measures. Primary tools for implementing changes will be licence conditions and / or the Groundfish IFMP, both of which are renewed for issuance on February 21<sup>st</sup> of each year.

Limited fishery monitoring and catch reporting programs in the recreational and salmon troll fisheries constrain the Department's ability to generate catch estimates for these fisheries. Work is ongoing in the recreational fishery to develop options for more comprehensive estimates of rockfish catch.

# Appendix 10: Fishing Vessel Safety

# **TABLE OF CONTENTS**

1.	<b>OVER</b>	/IEW – FISHING VESSEL SAFETY	.2
2.	IMPOR	TANT PRIORITIES FOR VESSEL SAFETY	.3
	1.2.	Fishing Vessel Stability	.3
		Emergency Drill Requirements	
		Cold Water Immersion	
	1.5.	Other Issues	.5
2.	WORK	SAFEBC	.7
3.	FISH S.	AFE	.8
4.	TRANS	PORTATION SAFETY BOARD	.8

#### 1. OVERVIEW – FISHING VESSEL SAFETY

Vessel owners and masters have a duty to ensure the safety of their crew and vessel. Adherence to safety regulations and good practices by owners, masters and crew of fishing vessels will help save lives, prevent vessel damage and protect the environment. All fishing vessels must be in a seaworthy condition and maintained as required by Transport Canada (TC), WorkSafeBC, and other applicable agencies. Vessels subject to inspection should ensure that the certificate of inspection is valid for the area of intended operation.

In the federal government, responsibility for shipping, navigation, and vessel safety regulations and inspections lies with Transport Canada (TC); emergency response with the Canadian Coast Guard (CCG) and DFO has responsibility for management of the fisheries resources. In B.C., WorkSafeBC also regulates health and safety issues in commercial fishing. This includes requirements to ensure the health and safety of the crew and safe operation of the vessel. DFO (Fisheries and Aquaculture Management (FAM) and CCG) and TC through an MOU have formalized cooperation to establish, maintain and promote a safety culture within the fishing industry.

Before departing on a voyage the owner, master or operator must ensure that the fishing vessel is capable of and safe for the intended voyage and fishing operations. Critical factors for a safe voyage include the seaworthiness of the vessel, vessel stability, having the required personal protective and life saving equipment in good working order, crew training, and knowledge of current and forecasted weather conditions. As safety requirements and guidelines may change, the vessel owner, crew, and other workers must be aware of the latest legislation, policies and guidelines prior to each trip.

There are many useful tools available for ensuring a safe voyage. These include:

- Education and Training Programs
- Marine Emergency Duties
- Fish Safe Stability Education Course
- Fish Safe Safe on the Wheel Course
- Fish Safe Safest Catch Program
- First Aid
- Radio Operators Course
- Fishing Masters Certificates
- Small Vessel Operators Certificate
- Publications:
- Transport Canada Publication TP 10038 *Small Fishing Vessel Safety Manual* (can be obtained at Transport Canada Offices from their website at:

- o http://www.tc.gc.ca/eng/marinesafety/tp-tp10038-menu-548.htm
- WorkSafeBC Gearing Up for Safety, Safe Work Practices for Commercial Fishing in British Columbia
- WorkSafeBC Occupational Health and Safety Regulation and associated Guidelines
- Safe at Sea DVD Series Fish Safe
- Stability Handbook Safe at Sea and Safest Catch DVD Series
- Safest Catch Log Book
- Safety Quik

For further information see:

www.tc.gc.ca/eng/marinesafety/menu.htm www.fishsafebc.com www.worksafebc.com

#### 2. IMPORTANT PRIORITIES FOR VESSEL SAFETY

There are three areas of fishing vessel safety that should be considered a priority. These are: vessel stability, emergency drills, and cold water immersion.

#### **1.2.** Fishing Vessel Stability

Vessel stability is paramount for safety. Care must be given to the stowage and securing of all cargo, skiffs, equipment, fuel containers and supplies, and also to correct ballasting. Fish harvesters must be familiar with their vessel's centre of gravity, the effect of liquid free surfaces on stability, loose water or fish on deck, loading and unloading operations and the vessel's freeboard. Know the limitations of your vessel; if you are unsure contact a reputable naval architect, marine surveyor or the local Transport Canada Marine Safety Office.

Fishing vessel owners are required to develop detailed instructions addressing the limits of stability for each of their vessels. The instructions need to be based on a formal assessment of the vessel by a qualified naval architect and include detailed safe operation documentation kept on board the vessel. Examples of detailed documentation include engine room procedures, maintenance schedules to ensure watertight integrity, and instructions for regular practice of emergency drills.

The *Small Fishing Vessel Inspection Regulations* currently require, with certain exceptions, a full stability assessment for vessels between 15 and 150 gross tons that do not exceed 24.4 metres in length and are used in the herring or capelin fisheries. Once the proposed new *Fishing Vessel Safety Regulations* take effect, more vessels will be required to have a stability booklet.

In 2006, Transport Canada Marine Safety (TC) issued <u>Ship Safety Bulletin (SSB)</u> 04/2006 ("Safety of Small Fishing Vessels: Information to Owners/Masters About Stability Booklets"), which provides a standard interpretation of the discretionary power available under Section 48 and the interim requirements prior to the implementation of the proposed *Fishing Vessel Safety Regulations*. The bulletin calls for vessels more than 15 gross tons to have a stability booklet where risk factors that negatively affect stability are present. The bulletin also suggests vessels less than 15 gross tons assess their risk factors. Every fishing vessel above 15 GRT built or converted to herring or capelin after 06 July 1977 and engaged in fishing herring or capelin must have an approved stability book. Additionally Transport Canada has published a Stability Questionnaire (SSB 04/2006), and Fishing Vessel Modifications Form which enable operators to identify the criteria which will trigger a stability assessment. A stability assessment is achieved by means of an inclining experiment, which has to be conducted by a naval architect. Please contact the nearest Transport Canada office if you need to determine whether your vessel requires one.

In 2008, TC issued <u>SSB 01/2008</u>, which sets out a voluntary record of modifications for the benefit of owners/masters of any fishing vessels. For vessels of more than 15 gross tons, the record of modifications was to be reviewed by TC inspectors during regular inspections and entered on the vessel's inspection record. However, information gathered during the Transportation Safety Board's (TSB) Safety Issues Investigation into the fishing industry showed minimal recording of vessel modifications prior to this date.

The TSB has investigated several fishing vessel accidents since 2002 and found that vessel modifications and loading of traps have been identified as contributing factors in vessel capsizings. Such as: M02W0102 - Fritzi-Ann, M05W0110 - Morning Sunrise, M07M0088 - Big Sisters, M08W0189 - Love and Anarchy, M09L0074 - Le Marsouin I, M10M0014 - Craig and Justin, M12W0054 - Jessie G and M12W0062 - Pacific Siren.

Vessel masters are advised to carefully consider stability when transporting gear. Care must be given to the stowage and securing of all traps, cargo, skiffs, equipment, fuel containers, and supplies, and also to correct ballasting. Know the limitations of your vessel; if you are unsure contact a reputable marine surveyor or the local Transport Canada Marine Safety office.

#### **1.3.** Emergency Drill Requirements

The Canada Shipping Act 2001 requires that the Authorized Representative of a Canadian Vessel shall develop procedures for the safe operation of the vessel and for dealing with emergencies. The Act also requires that crew and passengers receive safety training. The Marine Personnel Regulations require that all personnel on board required to meet the minimum safe manning levels have received MED (Marine Emergency Duties) training to an A1 or A3 level, depending on the vessel's voyage limits, within 6 months of serving aboard. MED A3 training is 8 hours in duration and is applicable to seafarers on fishing vessels less than 150 GRT that are within 25 miles from shore (NC2). MED A1 training is 19.5 hours duration and is applicable to all other fishing vessels.

MED provides a basic understanding of the hazards associated with the marine environment; the prevention of shipboard incidents; raising and reacting to alarms; fire and abandonment situations; and the skills necessary for survival and rescue.

#### 1.4. Cold Water Immersion

Drowning is the number one cause of death in B.C.'s fishing industry. Cold water is defined as water below 25 degrees Celsius, but the greatest effects occur below 15 degrees. BC waters are usually below 15 degrees. The effects of cold water on the body occur in four stages: cold shock, swimming failure, hypothermia and post-rescue collapse. Know what to do to prevent you or your crew from falling into the water and what to do if that occurs. More information is available in the WorkSafe Bulletin *Cold Water Immersion* (available from the WorkSafeBC website at <u>www.worksafebc.com</u>), where the need to don PFD's while working in or near the water during fishing operations is clearly emphasized.

#### 1.5. Other Issues

#### 1.5.1. Weather

Vessel owners and masters are reminded of the importance of paying close attention to current weather treads and forecasts during the voyage. Marine weather information and forecasts can be obtained on VHF channels 21B, Wx1, Wx2, Wx3, or Wx4. Weather information is also available from Environment Canada website at: http://www.weatheroffice.gc.ca/marine/index\_e.html.

#### 1.5.2. Emergency Radio Procedures

Vessel owners and masters should ensure that all crew are able to activate the Search and Rescue (SAR) system early rather than later by contacting the Canadian Coast Guard (CCG). It is strongly recommended that all fish harvesters carry a registered 406 MHz Emergency Position Indicating Radio Beacon (EPIRB). These beacons should be registered with the National Search and Rescue secretariat. When activated, an EPIRB transmits a distress call that is picked up or relayed by satellites and transmitted via land earth stations to the Joint Rescue Co-ordination Centre (JRCC), which will task and co-ordinate rescue resources.

Fish harvesters should monitor VHF channel 16 or MF 2182 Khz and make themselves and their crews familiar with other radio frequencies. All crew should know how to make a distress call and should obtain their restricted operator certificate from Industry Canada. However, whenever possible, masters should contact the nearest Canadian Coast Guard (CCG) Marine Communications and Traffic Services (MCTS) station (on VHF channel 16 or MF 2182 kHz) prior to a distress situation developing. Correct radio procedures are important for communications in an emergency. Incorrect or misunderstood communications may hinder a rescue response.

Since August 1, 2003 all commercial vessels greater than 20 metres in length are required to carry a Class D VHF Digital Selective Calling (DSC) radio. A registered DSC VHF radio has the capability to alert other DSC equipped vessels in your immediate area and MCTS that your vessel is in distress. Masters should be aware that they should register their DSC radios with Industry Canada to obtain a Marine Mobile Services Identity (MMSI) number or the automatic distress calling feature of the radio may not work. For further information see the Coast Guard website at: <a href="http://www.ccg-gcc.gc.ca/e0003845">http://www.ccg-gcc.gc.ca/e0003845</a>.

A DSC radio that is connected to a GPS unit will also automatically include your vessel's current position in the distress message. More detailed information on MCTS and DSC can be obtained by contacting a local Coast Guard MCTS centre (located in Vancouver, Victoria, Prince Rupert, Comox and Tofino) or from the Coast Guard website: www.pacific.ccg-gcc.gc.ca.

1.5.3. Collision Regulations

Fish harvesters must be knowledgeable of the *Collision Regulations* and the responsibilities between vessels where risk of collision exists. Navigation lights must be kept in good working order and must be displayed from sunset to sunrise and during all times of restricted visibility. To help reduce the potential for collision or close quarters situations which may also result in the loss of fishing gear, fish harvesters are encouraged to monitor the appropriate local Vessel Traffic Services (VTS) VHF channel, when travelling or fishing near shipping lanes or other areas frequented by large commercial vessels. Vessels required to participate in VTS include:

- every ship twenty metres or more in length,
- every ship engaged in towing or pushing any vessel or object, other than fishing gear,
- where the combined length of the ship and any vessel or object towed or pushed by the ship is forty-five metres or more in length; or
- where the length of the vessel or object being towed or pushed by the ship is twenty metres or more in length.

Exceptions include:

- a ship towing or pushing inside a log booming ground,
- a pleasure yacht less than 30 metres in length, and
- a fishing vessel that is **less than** 24 metres in length and not **more than** 150 tons gross.

More detailed information on VTS can be obtained by calling (604) 775-8862 or from the Coast Guard website: <u>http://www.ccg-gcc.gc.ca/e0003901</u>.

1.5.4. Buddy System

Fish harvesters are encouraged to use the buddy system when transiting, and fishing as this allows for the ability to provide mutual aid. An important trip consideration is the use of a sail plan which includes the particulars of the vessel, crew and voyage. The sail plan should be left with a responsible person on shore or filed with the local MCTS. After leaving port the fish harvester should contact the holder of the sail plan daily or as per another schedule. The sail plan should ensure notification to JRCC when communication is not maintained which might indicate your vessel is in distress. Be sure to cancel the sail plan upon completion of the voyage.

#### 2. WORKSAFEBC

Commercial fishing is legislated by the requirements for diving, fishing and other marine operations found in Part 24 of the Occupational Health and Safety Regulation (OHSR). Many general hazard sections of the OHSR also apply. For example, Part 8: Personal Protective Clothing and Equipment addresses issues related to safety headgear, safety foot wear and PFDs. Part 15 addresses issues on rigging, Part 5 addresses issues of exposure to chemical and biological substances, and Part 3 addresses training of young and new workers, first aid, and accident investigation requirements. Part 3 of the Workers Compensation Act (WCA) defines the roles and responsibilities of owners, employers, supervisors and workers. The OHSR and the WCA are available from the Provincial Crown Printers or by visiting the WorkSafeBC website: www.worksafebc.com

For further information, contact an Occupational Safety Officer:

Bruce Logan	Lower Mainland	(604) 244-6477
Wayne Tracey	Lower Mainland	(604) 232-1960
Pat Olsen	Courtenay	(250) 334-8777
Mark Lunny	Courtenay	(250) 334-8732
Jessie Kunce	Victoria	(250) 881-3461

or Mike Ross, the Regional Manager of Interest for Marine and Fishing, Victoria, (250) 881-3419.

For information on projects related to commercial fishing contact Ellen Hanson, Industry and Labour Services, Richmond: (604) 233-4008 or Toll Free 1-888 621-7233 ext. 4008 or by email: <u>Ellen.Hanson@worksafebc.com</u>.

Report all near misses or incidents: 1-888-621-7233 Report injury claims: 1-888-967-5377 or #5377 on your cell phone

#### 3. FISH SAFE

Fish SAFE encourages vessel masters and crew to take ownership of fishing vessel safety. Through this industry driven and funded program, Fish SAFE provides fishing relevant tools and programs to assist fishermen in this goal. The *Fish SAFE Stability Education Course* is available to all fishermen who want to improve their understanding of stability and find practical application to their vessel's operation. The *Safe on the Wheel Course* is designed to equip crewmen with the skills they need to safely navigate during their wheel watch. The Safest Catch Program along with fishermen-trained Safety Advisors is designed to give fishermen the tools they need to create a vessel specific safety management system.

Fish SAFE is managed by Gina McKay along with Program Coordinator, John Krgovich, Program Assistant, Dionne Riley, and fishermen Safety Advisors. All activities and program development is directed by the Fish SAFE Advisory Committee (membership is open to all interested in improving safety on board). The advisory committee meets quarterly to discuss safety issues and give direction to Fish SAFE in the development of education and tools for fishermen.

Fish SAFE also works closely with WorkSafeBC to improve the fishing injury claims process.

For further information, contact: Gina McKay Program Manager Fish SAFE #2, 11771 Horseshoe Way Richmond, BC V7A 4V4

Phone: 604-261-9700 Cell: 604-339-3969 Fax: 604-275-7140 Email: fishsafe@fishsafebc.com <u>www.fishsafebc.com</u>

#### 4. TRANSPORTATION SAFETY BOARD

The Transportation Safety Board (TSB) is not a regulatory board. The TSB is an independent agency that investigates marine, pipeline, railway and aviation transportation occurrences to determine the underlying risks and contributing factors. Its sole aim is the advancement of transportation safety by reporting publicly through Accident Investigation Reports or Marine Safety Information Letters or Advisors. It is not the function of the Board to assign fault or determine civil or criminal liability. Under the TSB Act all information collected during an investigation is completely confidential.

In 2012, the TSB released the results of a three-year investigation into fishing safety in Canada. This report identifies 10 key factors and makes several suggestions to address the problems that persist throughout the industry. In 2013

the TSB released investigation reports on two prawn fishing vessels the Jessie G and the Pacific Siren. In 2014 the TSB released the investigation report on the collision between fishing vessel Viking Storm and US fishing vessel Maverick.

For more information about the TSB, visit its website at <u>www.tsb.gc.ca</u>. For information about the TSB's investigation into fishing safety, or to view a brief video, visit

http://www.tsb.gc.ca/eng/medias-media/videos/marine/m09z0001/index.asp.

To view a brief video about some of the issues on the TSB's recent safety Watchlist, visit: <u>http://www.tsb.gc.ca/eng/medias-media/photos/index.asp.</u>

Reporting an Occurrence - <u>TSB 1808 Form</u> After a reportable occurrence happens you can fill out the TSB 1808 Form or call the TSB at the contact information below.

Glenn Budden, Investigator, Marine - Fishing Vessels Transportation Safety Board of Canada 4 - 3071 No. 5 Road Richmond, BC, V6X 2T4 Telephone: 604-666-2712 Cell: 604-619-6090 Email: glenn.budden@tsb.gc.ca Appendix 11: Commercial Groundfish Advisory Committee Contacts

# TABLE OF CONTENTS

1.	COMM	IERCIAL GROUNDFISH ADVISORY COMMITTEE CONTACTS	2
		Halibut Advisory Board (HAB)	
		Groundfish Trawl Advisory Committee (GTAC)	
		Sablefish Advisory Committee (SAC).	
2.		IERCIAL INDUSTRY CAUCUS (CIC)	
		Groundfish Hook and Line Sub Committee (GHLSC)	
3.		NDFISH INTEGRATED ADVISORY BOARD (GIAB)	

#### 1. COMMERCIAL GROUNDFISH ADVISORY COMMITTEE CONTACTS

Department consults on a regular basis with advisory committees that represent the different sectors (Halibut, Groundfish Trawl, Sablefish and the Hook and Line fisheries). Membership includes selected licence holders representative, plus appointed members of the groundfish industry representing the full cross section of stakeholders involved in the industry (i.e. fish harvesters, processors, crewmembers, shoreworkers, coastal communities, and others). These committees meet regularly during the year to provide wide ranging advice to the Department to assist in the overall planning, management and enforcement of the each of their respective fisheries. Vessel owners and stakeholders are urged to communicate any comments or concerns to their appropriate advisory committee representatives for discussion at these meetings. The current members of each of these committees are as follows.

Name	Address	Phone	Email Address			
Elected Commercial M	Elected Commercial Members					
Terry Henshaw Annieville Halibut Association	9155 Hardy Road Delta, BC V4C 7V8	Phone (604) 581-9230 Cell (604) 341-3809 Fax (604) 581-1248	tonic1949@gmail.com			
John Danroth Alternate, Annieville Halibut Association		Phone (604) 533-7028				
Bob Carpenter Annieville Halibut Association		Phone (250) 616-8172				
Alternate TBA Annieville Halibut Association						
Lorne Iverson B.C. Halibut Caucus	7950 Hunter Street Burnaby, BC V4C 7V8	Phone (604) 444-4461 Fax (604) 415-3999	lorneiverson@telus.net			
Alternate TBA B.C. Halibut Caucus						
Alan Carl Northern Halibut Producers Association	212 5th Ave East Prince Rupert, BC V8J 1R7	Phone (250) 627-7942 Fax (250) 627-7592	porchers@citytel.net			

#### 1.1. Halibut Advisory Board (HAB)

Name	Address	Phone	Email Address
Josh Young Alternate, Northern Halibut Producers Association	6010 Garden Bay Road Madeira Park, BC V0N 2H1	Phone (604) 883-9468 Cell (604) 885-8113	joshyoung@dccnet.co m
David Boyes Pacific Coast Fishing Vessel Owners' Guild	499 Powerhouse Road Courtenay, BC V9N 9L1	Phone (250) 338-2188 Fax (250) 338-2183	mcboyes@telus.net
Ken Erikson Alternate, Pacific Coast Fishing Vessel Owners' Guild	2378 Huband Road Courtenay, BC V9J 1S4	Phone (250) 338-6360	
Jim Nightingale Pacific Coast Fishing Vessel Owners' Guild	4420 Maple Lane Ladner, BC V4K 2Z5	Phone (604) 946-0947 Fax (604) 946-0947	jnightingale@dccnet.co m
Don Roberts Alternate, Pacific Coast Fishing Vessel Owners' Guild			
Lyle Pierce Pacific Coast Fishing Vessel Owners' Guild	472 Condor Street Comox, BC V9M 1J7	Phone (250) 339 9508 Cell (250) 897-5409 Fax (250) 339 9568	<u>lyle_p@shaw.ca</u>
Alternate TBA, Pacific Coast Fishing Vessel Owners' Guild			
Quinton Sample Pacific Coast Fishing Vessel Owners' Guild			<u>quintonsample@gmail.c</u> om
Alternate TBA, Pacific Coast Fishing Vessel Owners' Guild			
Jake Vanderheide Pacific Coast Fishing Vessel Owners' Guild		Phone (250) 246-9491 Fax (250) 246-2124	jcheide@telus.net
Alternate TBA, Pacific			

Name	Address	Phone	Email Address
Coast Fishing Vessel Owners' Guild			
Mike Wells	1909 Beaufort Ave	Phone (250) 339-3717	mcwells@shaw.ca
Pacific Coast Fishing Vessel Owners' Guild	Comox, BC V9M 1S3		
Alternate TBA, Pacific Coast Fishing Vessel Owners' Guild			
Herb Van Grootel	41 - 50th Street	Phone 604-948-2831	herb.vg@telus.net
Stevenson Halibut Association	Delta, BC V4M 2S5	Fax 604-948-2741 Cell 604-328-5555	
Henry Heggelund	P.O. Box 476	Phone: 250-642-3316	hheggelund@shaw.ca
Alternate, Stevenson Halibut Association	Sooke, BC V9Z 1H4	Cell: 250-216-0395	
Gary Williamson	4629 River Road	Phone (604) 946-6507	rivercat@telus.net
Wild Canadian Sablefish	West Delta, BC V4K 1R9	Fax (604) 946-6564	
Alternate TBA, Wild Canadian Sablefish			
Appointed Members			
Environmental organizations TBA			
Environmental organizations Alternate TBA			
Trevor Russ			trevor.russ@haidanation.
Council of the Haida Nation, First Nations Fishery Council			com
Cliff Atleo			cliff300@telus.net
Nuu-chah-nulth Tribal Council			
Philip Edgar			nro@ditidaht.ca

Name	Address	Phone	Email Address
Alternate, Nuu-chah- culth Tribal Council			
Jim Lane Nuu-chah-nulth Tribal Council			Jim.Lane@nuuchahnulth .org
Heather Gilroy International Pacific Halibut Commission	2320 West Commodore Way, Suite 300 Seattle, WA USA 98199-1287	Phone (206) 634-1838 Fax (206) 632-2983	heather@iphc.int
David Wilson International Pacific Halibut Commission	2320 West Commodore Way, Suite 300 Seattle, WA USA 98199-1287	Phone (206) 634-1838 Fax (206) 632-2983	dave@iphc.int
Paul Ryall International Pacific Halibut Commission Commissioner	#200-401 Burrard Street Vancouver, B.C. V6C 3S4		paul.ryall@dfo- mpo.gc.ca
Ted Assu International Pacific Halibut Commission Commissioner	690 Headstart Crescent Campbell River, BB V9H 1P9		tedassu@gmail.com
Christopher Sporer Pacific Halibut Management Association	#16046 617 Belmont Street New Westminster, BC V3M 6W6	Phone (604) 523-1528 Fax (604) 648-8737	phma@telus.net
Blake Tipton Processor, SM Products (B.C.) Ltd.	3827 River Road West Delta, BC V4K 3N2	Phone (604) 946-7665 Fax (604) 946-0176 Cell (604) 290-2454	Blake@Halibut.ca
Kevin Parlee Processor Alternate, Harbour Marine Products Inc.			
Chuck Ashcroft			chuckashcroft@telus.net

Name	Address	Phone	Email Address
Sport Fishing Advisory Board			
Doug Daugert Sport Fishing Advisory Board			<u>kumdisisland2@yahoo.c</u> <u>a</u>
Gerry Kristanson Sport Fishing Advisory Board			gerrykr@telus.net
John McCulloch Alternate, Sport Fishing Advisory Board			john.mcculloch@langara .com
Martin Paish Alternate, Sport Fishing Advisory Board			<u>martin_paish@obmg.co</u> <u>m</u>
Russell Cameron Union, UFAWU/CAW	RR1 S-6 C-9 Madeira Park, B.C. V0N 2H0	Phone (604) 740-6434	russelljcameron@yahoo. ca
Garth Roberts Union Alternate	534 Evergreen Way Parksville, B.C. V9P 2B1	Phone (250) 248-2802	
Participant Observers			
Adam Keizer DFO Halibut Coordinator, HAB Chair	#200-401 Burrard Street Vancouver, B.C. V6C 3S4	Phone (604) 666-0912 Fax (604) 666-8525	adam.keizer@dfo- mpo.gc.ca
Devona Adams DFO Regional Rec Fish Coordinator	#200-401 Burrard Street Vancouver, B.C. V6C 3S4		devona.adams@dfo- mpo.gc.ca
Neil Davis DFO Regional Manager, Groundfish	#200-401 Burrard Street Vancouver, B.C. V6C 3S4	Phone (604) 666-9033 Fax (604) 666-8525	<u>neil.davis@dfo-</u> <u>mpo.gc.ca</u>

Name	Address	Phone	Email Address
Robyn Forrest DFO Research Scientist	3190 Hammond Bay Road Nanaimo, B.C. V9T 6N7		robyn.forrest@dfo- mpo.gc.ca
DFO Regional Groundfish Enforcement Coordinator			
TBA Province of B.C., Ministry of Agriculture, Sector Development Branch, Business Development Division	PO Box 9309 Stn. Prov. Govt. Victoria, BC V8W 9N1		
Barron Carswell Province of B.C., Ministry of Agriculture, Agrifood Policy and Legislation Branch, Intergovernmental Relations	808 Douglas St. Victoria, BC V8W 9B4	Phone (250) 356-5042 Cell (250) 889-5166	barron.carswell@gov.bc. ca

# 1.2. Groundfish Trawl Advisory Committee (GTAC)

Elected Licence Holder Representatives				
Name	Address	Phone	Email Address	
Mike Buston	8038 Lantzville Road Lantzville, B.C. V0R 2H0	Phone (604) 940-9111 Cell (604) 817-4131 Fax (604) 940-9295	mike@aqualinesfds.com	
Brian Dickens	1130 Roberton Blvd, Parksville, B.C. V9P 1Y2	Phone (250) 248-1018 Cell: (250)726-8028 Fax (250) 248-1018	bldickens@shaw.ca	
Jim Harris	#22 447 Pym Street Parksville, B.C. V9P 2H9	Cell (250) 741-6744 Phone: Fax:	seajharris@shaw.ca	
Ramon Donabetia	Box 2145 Port Hardy, BC V0N 2P0	Phone (250) 213-3680	rdun@live.ca	

Name	Address	Phone	Email Address
Gary Krause	1631 11 Avenue E,	Phone (250) 627-1957	phantom@citytel.net
	Prince Rupert, B.C,	Cell:	
	V8J 2X5	Fax (250) 624-3886	
Shannon Mann	2295 Commissioner	Phone (604) 468-7800	shannonmann@marineseafo
	Street	Cell: (778) 772-8238	<u>ods.com</u>
	Vancouver, B.C.	Fax:	
	V5L 1A4		
Bob Morreau	1036 208 Street	Phone (604) 534-1760	highline@telus.net
	Langley, B.C.	Cell: (604) 725-9309	
	V2Z 1T4	Fax (604) 534-2460	
John Roach	1276 Best Street	Phone (604) 536-1397	jrfishing@shaw.ca
	White Rock, B.C	Cell (604) 880-2234	
	V4B 4E2	Fax (604) 535-7546	

# Appointed members

Name	Address	Phone	Email Address
Glen Kierce	153 Alpine Drive	Phone (250) 624-4117	deepsea@citytel.net
(Lax Kw'alaams First	Prince Rupert, B.C.	Cell (250) 660-0477	
Nation)	V8J 4C5	Fax ( )	
Jamie Robertson	4593 River Road W	Phone (604) 946-6710	madone@telus.net
(Opt B Rep)	Delta, B.C,	Cell (778) 862-8488	
	V4K 1R9	Fax (604) 946-6702	
Tony McDermid	101-9650 First Street	Phone (250) 654-0392	roselyn@sidneywaterfront.c
(Opt B Rep)	Sidney, B.C.	Cell (250) 213-3403	<u>om</u>
	V8L 3C9	Fax (250) 656-9396	
Joesph Greene	3530 Falcon Drive,	Phone (250) 751-1093	Jmgreene@shaw.ca
(licence holder alt)	Nanaimo, BC	Cell (250) 616-8070	
	V9T 4G8		
Kelly Andersen	15910 Pacific Ave.	Phone (604) 619-7949	Kelly.andersen@telus.net
(licence holder alt)	WhiteRock, BC		
	V4B 1T1		
Dr. Scott Wallace	219–2211 W4th Ave	Phone (604)732-4228	swallace@davidsuzuki.org
David Suzuki	Vancouver, BC	ext. 1242	
Foundation	V6K 4S2	Mobile (778)-558-3984	
(NGO rep)			
Theresa Williams –	3326 Anchorage	Phone (250) 478-9312	theresa.williams@shaw.ca
(Fisher Bay Seafoods)	Ave. Victoria, B.C.	Cell	
-	V9C 1X2	Fax (250) 478-9382	
Dave Dawson –	12 Orwell Street,	Phone (604) 726-0449	ddawson@pacseafood.com
(S & S Seafoods	North Vancouver,	Fax ()	
Canada)	B.C.		
	V7J 2G1		
George Mukai –	Foot of Gore Street	Phone (604) 681-0211	George.Mukai@Canfishco.
(Canadian Fishing	Vancouver, B.C.	Fax (604) 681-3277	com
Company)	V5L 1A4		

Name	Address	Phone	Email Address
Charlie Minns – (Groundfish Development Authority (GDA)	356 Centennial Parkway Delta, B.C. V4L 1K7	Phone (604) 943-3320 Cell (604) 880-1425 Fax (604) 943-1166	cmimms@dccnet.com
Brian Mose – Deep Sea Trawlers Association (DSTA)	2342 Andover Road Nanoose Bay, B.C. V9P 9G8	Phone (250) 248-0969 Fax (250) 752-1032	bmose@uniserve.com
Heather Mearns - (UFAWU/ Unifor)	1 <sup>st</sup> Floor, 326 12 <sup>th</sup> Street. New Westminster, BC. V3M 4H6	Phone(604) 519-3630 Fax (604) 524-6944	hmearns@ufawu.org
Jim MacIssac (UFAWU/ Unifor) Alternate	200-4248 Glanford Ave Victoria, BC V8Z 4B8	Phone (250)384-4423 Cell (250) 818-1114	jamcisaac@shaw.ca
Bruce Turris – (Canadian Groundfish and Research Conservation Society)	333 Third St, New Westminster, B.C., V3L 2R8	Phone (604) 524-0005 Fax (604) 524-0150	bruceturris@shaw.ca
TBA Province of BC, Ministry of Environment (MoE)	PO. Box 9120 Stn. Prov. Gov't, Victoria B.C. V8W 9B4		
Rob Tadey DFO – Chair Pacific Region Trawl Co-ordinator	DFO – RHQ #200-401 Burrard St. Vancouver, B.C. V6C 3S4	Phone (604) 666-3991 Cell (604) 250-1156 Fax (604) 666-8525	Rober.tadey@dfo- mpo.gc.ca

# 1.3. Sablefish Advisory Committee (SAC)

Name	Address	Phone	Email Address
Elected Commercial M	embers		
Gary Williamson Canadian Sablefish Association, Longline representative		(604) 317-2977	rivercat@telus.net
Blair Pearl Alternate, Canadian Sablefish Association, Longline representative		(604) 740-7451	bpearl@dccnet.com

Name	Address	Phone	Email Address
Brewster Woodburn Canadian Sablefish Association, Longline representative		(250) 248-3023	<u>clydewoodburn@gmai.c</u> om
Tom Russell Alternate, Canadian Sablefish Association, Longline representative		(250) 949-1871	<u>quatsinostar@gmail.com</u>
Tim Joys Canadian Sablefish Association, Trap representative		(604) 240-5097	timjoys43@gmail.com
Deacon Melnychuk Alternate, Canadian Sablefish Association, Trap representative		(604) 813-1279	viking4@shaw.ca
Rick Jones Canadian Sablefish Association, Trap representative		(250) 642-4842	bonniejjones@gmail.co m
Kyle Brynjolfson Alternate, Canadian Sablefish Association, Trap representative		(778) 240-1463	shareekyle@gmail.com
Appointed Members			
Chris Acheson Canadian Sablefish Association, Executive Director, SAC Co- Chair		(250) 537-0910	<u>cacheson@canadiansabl</u> <u>efish.com</u>
Erling Olsen Canadian Sablefish Association, President		(604) 329-4818	erling@leaderfishing.co m

Name	Address	Phone	Email Address
Bob Fraumeni Canadian Sablefish Association, Vice President		(250) 661-9602	rghf@fasseafood.com
Environmental organizations TBA			
Environmental organizations Alternate TBA			
First Nations TBA			
First Nations Alternate TBA			
First Nations TBA			
First Nations Alternate TBA			
Brian Mose Groundfish Trawl Advisory Committee	2342 Andover Road Nanoose Bay, B.C. V9P 9G8	Phone (250) 248-0969 Fax (250) 752-1032	bmose@uniserve.com
Groundfish Trawl Advisory Committee Alternate TBA			
Chris Heras Processor, Worldwide Seafoods (1997) Ltd.		(604) 771-8071	<u>chris_wws@telus.net</u>
Processor Alternate TBA			
Participant Observers			
Adam Keizer DFO Sablefish Coordinator, SAC Co- Chair	#200-401 Burrard Street Vancouver, B.C. V6C 3S4	(604) 666-0912 Fax (604) 666-8525	adam.keizer@dfo- mpo.gc.ca
Neil Davis DFO Regional Manager, Groundfish	#200-401 Burrard Street Vancouver, B.C.	(604) 666-9033 Fax (604) 666-8525	<u>neil.davis@dfo-</u> <u>mpo.gc.ca</u>

Name	Address	Phone	Email Address
	V6C 3S4		
Rob Kronlund DFO Research Biologist, Groundfish Section	3190 Hammond Bay Road Nanaimo, B.C. V9T 6N7	(250) 756-7108	<u>allen.kronlund@dfo-</u> <u>mpo.gc.ca</u>
(TBA) DFO Regional Groundfish Enforcement Coordinator			
Province of B.C. TBA			
Joe Klimek Aquaculture fisheries representative			klimekj@hotmail.com
Sean Cox Canadian Sablefish Association, Science Advisor	8888 University Drive Burnaby, B.C. V5A 1S6	(778) 782-5778	<u>spcox@sfu.ca</u>

#### 2. COMMERCIAL INDUSTRY CAUCUS (CIC)

The groundfish commercial industry in conjunction with Fisheries and Oceans Canada and the Province of British Columbia established an advisory committee called the "Commercial Industry Caucus (CIC)" to discuss and formulate advice on issues that cross all commercial sectors in the development and implementation of the integrated commercial groundfish fishery. Members of CIC are selected by each of the DFO Groundfish Advisory Committees and fishing sectors to represent that sectors interests. The general mandate of CIC is provide a forum for open discussion in the development of consensus advice on reforms to the Groundfish IFMP including in season management actions. Members of CIC are as follows:

Name	Address	Phone	Email Address
Dave Dawson	2305 Commissioner	Bus. Phone 604-254	- ddawson@pacseafood.com
Trawl	Street, Vancouver,	5751	
(Processor)	BC V5L 1A4	Cell 604-776-0449?	
Dan Edwards	P.O. Box 469	Phone (250) 726-	danedwards@telus.net
Appointed	Ucluelet, B.C.	4316	
(Dogfish)	V0R 3A0	Fax (250) 726-2374	

Name	Address	Phone	Email Address
Herb Van Grootel (Outside ZN)	41 – 50 <sup>th</sup> Street Delta, B.C. V4M 2S5	Phone (604) 948- 2831 Fax (604) 948-2741 Cell 604-328-5555	herb.vg@telus.net
Jake Vanderheide (Halibut)		Phone (250) 246- 9491 Fax (250) 246-2124	jcheide@telus.net
David Boyes (Halibut)	499 Powerhouse Road Courtenay, B.C. V9N 9L1	Phone (250) 338- 2188 Fax (250) 338-2183 Cell 250-703-1498	mcboyes@telus.net
Lyle Pierce (Halibut)	472 Condor Comox B.C. V9M 1J7	Phone (250) 339 9508 Fax (250) 339 9568 Cell 250-897-5409	<u>lyle_p@shaw.ca</u>
Walter Lancashire (Lingcod)	1450 Nursery Road Campbell River, B.C. V9W 4V5	Phone (250) 287- 9229 Fax (250) 287-9202 Cell 250- 230-4122	walterlancashire@hotmail.com
Chris Acheson (Sablefish)	209 Arbutus Rd., Saltspring Island V8K 2W3	Cell 250-537-9649	cacheson@canadiansablefish.co m
Leslie Budden (Sablefish)		Cell 604-328-7835	lbudden@canadiansablefish.com
Bob Fraumeni (Sablefish)		250 361-6944	rghf@fasseafood.com
Tim Joys (Sablefish Alternate)		604 240-5097	timjoys43@gmail.com
Bob Burkosky (Lingcod Alternate)	1466 Memory Lane Qualicum Beach, BC V9K 2A9	Phone 250 752-5247 Cell 250 954-9293	rpburkos@shaw.ca
Alvin Hui (Inside ZN)	(secretary Sandra)	Phone 604-689-1608 Cell 604-732-3898	tiarafisheries@hotmail.com
Kevin Woodburn (Sablefish Alternate)		250 228-1420	karenwoodburn@shaw.ca
Brian Mose (Trawl GTAC)	Deep Sea Trawlers Association (DSTA)	Phone 250- 248-0969	bmose@uniserve.com
	2342 Andover Road Nanoose Bay, B.C. V9P 9G8	Fax 250 752-1032	

Name	Address	Phone	Email Address
Bruce Turris (Trawl GTAC)	Canadian Groundfish and Research Conservation Society 333 Third Street New Westminster, B.C. V3L 2R8	Phone (604) 524-0005 Fax (604) 524-0150 Cell 604-524-0005	5 <u>bruceturris@shaw.ca</u>
Blake Tipton (H&L Processors)	SM Products Ltd., 3827 River Rd. West, Delta BC V4K 3N2	604-946-7665	blake@halibut.ca
Participant Obser		1	
TBA (Province of BC)	Province of B.C., Ministry of Environment P.O. Box 9120 Stn, Provincial Government Victoria, B.C. V8W 9B4 100 Galiano Place, Nanaimo BC		
Neil Davis (Groundfish Management Unit)	Regional Manager, Groundfish, Fisheries and Oceans Canada 200 – 401 Burrard Street Vancouver, BC V6C 3S4	604 666-9033	<u>Neil.Davis@dfo-mpo.gc.ca</u>

#### 3. GROUNDFISH HOOK AND LINE ADVISORY COMMITTEE (GHLAC)

The Groundfish Hook & Line Sub-committe (GHLSC) is a forum for providing advice, and for communicating information and concerns, to Fisheries and Oceans Canada (DFO, the Department) on management and policy issues relating to the Lingcod, Dogfish and Rockfish (inside and outside) commercial fisheries in the Pacific Region. Advice will be forwarded directly to the Department on matters specific to the Lingcod, Dogfish and Rockfish fisheries and via the Commercial Industry Caucus (CIC) for matters that are intersectoral. This advice will be taken into consideration by the Minister to assist in the overall planning, management and enforcement of these fisheries. The Groundfish Hook and Line Sub-committee will serve as the forum for disseminating information from the Department back to the industry.

Name	Address	Phone	Email Address
Alvin Hui	1606 Hornby Street	Phone (604) 689-	tiarafisheries@hotmail.com
(Inside ZN)	Vancouver, BC	1608	
	V6Z 2T4	Fax (604) 739-2821	

Name	Address	Phone	Email Address
Gary Williamson (Outside ZN)	4629 River Road West Delta, B.C. V4K 1R9	Phone (604) 946- 6507 Fax (604) 946-6564	rivercat@telus.net
Jim Nightingale (Outside ZN)	4420 Maple Lane Ladner, B.C. V4K 2Z5	Phone (604) 946- 0947 Fax (604) 946-0947	jnightingale@dccnet.com
Clyde Brewster Woodburn (Outside ZN)		(250) 248-3023	<u>clydewoodburn@gmai.com</u>
Henry Heggelund (Outside ZN)	P.O. Box 476 Sooke, B.C. V9Z 1H4	Phone (250) 642- 3316 Fax (250) 642-3076	hheggelund@shaw.ca
Dale Wick (Outside ZN)			
Herb Van Grootel (Outside ZN)	41 - 50 <sup>th</sup> Street Delta, B.C. V4M 2S5	Phone (604) 948- 2831 Fax (604) 948-2741	herb.vg@telus.net
Jake Vanderheide (Outside ZN)		Phone (250) 246- 9491 Fax (250) 246-2124	jcheide@telus.net
David Boyes (Outside ZN)	499 Powerhouse Road Courtenay, B.C. V9N 9L1	Phone (250) 338- 2188 Fax (250) 338-2183 Cell 250-703-1498	mcboyes@telus.net
Walter Lancashire - Appointed (Lingcod)	1450 Nursery Road Campbell River, B.C. V9W 4V5	Phone (250) 287- 9229 Fax (250) 287-9202	walterlancashire@hotmail.com
Bob Burkosky - Appointed (Lingcod)	1466 Memory Lane Qualicum Beach, BC V9K 2A9	Phone (250) 752- 5247	rpburkos@shaw.ca
Dan Edwards- Appointed (Dogfish)	P.O. Box 469 Ucluelet, B.C. V0R 3A0	Phone (250) 726- 4316 Fax (250) 726-2374	danedwards@telus.net
Rob Tadey DFO Chair	Hook and Line Co-ordinator DFO - RHQ #200-401 Burrard St Vancouver, B.C. V6C 3S4	Phone (604) 666- 3279 FAX (604) 666- 8525	robert.tadey@dfo-mpo.gc.ca

#### 4. GROUNDFISH INTEGRATED ADVISORY BOARD (GIAB)

Following initial discussions with interested sectors and resource users, the Groundfish Management Unit, Fisheries and Oceans Canada convened a Working Group in early 2009 to develop a draft terms of reference for an integrated advisory board for all groundfish interests. The Terms of Reference have now been finalized and are available at: <a href="http://www.pac.dfo-mpo.gc.ca/consultation/fisheries-peche/ground-fond/giab-ccipf/index-eng.htm">http://www.pac.dfo-mpo.gc.ca/consultation/fisheries-peche/ground-fond/giab-ccipf/index-eng.htm</a>. This structure is intended to support Fisheries and Oceans Canada's commitment to taking a more integrated and cooperative approach to addressing a wide range of issues in the management of the groundfish fisheries in BC, and contribute to sustainable commercial, recreational and Food, Social, and Ceremonial fisheries. The members of this advisory board are as follows:

Name	Interests	E-mail Address
Des Nobels	Coastal Communities	dnobels@citytel.net
Skeena Queen		
Charlotte Regional District		
Dianne St. Jacques	Coastal Communities	dstjacques@ucluelet.ca
Mayor of Ucluelet		
Patrick Marshall	Coastal Communities	patrick.marshall@coastbc.org
(Alternate)		
Dan Edwards	Commercial (Dogfish)	danedwards@telus.net
Chris Sporer	Commercial (Halibut)	phma@citytel.net
David Boyes	Commercial (Halibut)	mcboyes@telus.net
(Alternate)		
Lyle Pierce	Commercial (Halibut)	lyle_p@shaw.ca
(Alternate)		
Quinton Sample	Commercial (Halibut)	quintonsample@gmail.com
(Alternate)		
Walter Lancashire	Commercial (Lingcod)	walterlancashire@hotmail.com
Bob Burkosky	Commercial (Lingcod)	rpburkos@shaw.ca
(Alternate)		
David Dawson	Commercial (Processor)	ddawson@pacseafood.com
Blake Tipton	Commercial (Processor)	blake@halibut.ca
(Alternate)		
Herb van Grootel	Commercial (Rockfish)	herb.vg@telus.net
Chris Acheson	Commercial (Sablefish)	cacheson@canadiansablefish.com
Bruce Turris	Commercial (Trawl)	bruceturris@shaw.ca
Brian Mose	Commercial (Trawl)	bmose@uniserve.com
(Alternate)		
Scott Wallace, David Suzuki	Environmental	swallace@davidsuzuki.org
Foundation		
Terry Glavin (Alternate)	Environmental	terry.glavin@gmail.com
Watershed Watch Salmon		-

Name	Interests	E-mail Address
Society		
Cliff Atleo	First Nations	cliff300@telus.net
Nuu-Chah-Nulth Tribal		
Council		
Philip Edgar	First Nations	nro@ditidaht.ca
(Alternate)		
Nuu-Chah-Nulth Tribal		
Council		
Jim Lane	First Nations	Jim.Lane@nuuchahnulth.org
(Alternate)		
Nuu-Chah-Nulth Tribal		
Council		
Russ Jones	First Nations	russ.jones@haidanation.com
Haida First Nation		
Shawn Cowpar	First Nations	Shawn.cowpar@haidanation.com
(Alternate)		-
Haida First Nation		
Jim McIsaac (UFAWU)	Labour	jamcisaac@shaw.ca
Kim Olsen	Labour	president@ufawu.org
(Alternate)		
UFAWU		
ТВА	Province	
Gerry Kristianson	Recreational	gerrykr@telus.net
SFAB		
Chuck Ashcroft	Recreational	chuckashcroft@telus.net
SFAB		
Martin Paish	Recreational	martin_paish@obmg.com
SFAB		
Participant observers		
Neil Davis	Fisheries and Oceans	Neil.Davis@dfo-mpo.gc.ca
Groundfish Management	Canada	
Greg Workman	Fisheries and Oceans	Greg.workman@dfo-mpo.gc.ca
Groundfish Science	Canada	

Appendix 12: Fishing Hazards Advisory

#### TABLE OF CONTENTS

## 1. NEPTUNE CANADA NETWORK, WEST COAST VANCOUVER ISLAND......2

#### 1. NEPTUNE CANADA NETWORK, WEST COAST VANCOUVER ISLAND

Ocean Networks Canada's NEPTUNE Observatory is deployed on the seafloor in the waters off the West Coast of Vancouver Island. The area involved is in the rectangular area bounded by 48 deg 40' N, 129 deg 10' W; 47 deg 40' N, 125 deg 16' W. The system layout is outlined in the included figure.

PLEASE BE AWARE that although we have made substantial efforts to bury the majority of the backbone cable and two 10 km heavy extension cables from the node at Barkley Canyon, there remains some exposure in Folger Passage and Barkley Canyon areas. At both sites the instruments are primarily located on the surface of the seafloor and are at high risk from trawling. Of particular note is a vertical profiler system with a suite of instruments that rises from the seafloor and breaches the sea surface and thus is at substantially higher risk. The vertical profiler is centred at 48° 25.6429' N and 126° 10.4493' W in 394 m of water. Ocean Networks Canada has experienced two incidents of equipment damage in Barkley Canyon since the equipment was installed. Please avoid fishing in these areas and refer to our information for Mariners pages and Electronic Navigational System files for upload for more details: http://www.oceannetworks.ca/installations/notice-mariners.

Ocean Networks Canada provides real-time data to people all over the world who influence public policy decisions, science, and public outreach. Benefits such as an advanced tsunami warning system, better understanding and recording of earthquakes, understanding ocean changes including spring phytoplankton blooms, oxygen levels, and trends in hypoxia highlight just a few of the potentials of this array. Real time data and more information, including notices to mariners, can be obtained on our website at www.oceannetworks.ca. We appreciate your support and cooperation in making this platform a success through its 25-year design life.



Figure 1. Ocean Networks Canada NEPTUNE Observatory areas of high risk to trawling. Additional caution should be exercised in areas indicated with a red box. (Bathymetry Data Sources: Saanich Inlet and Strait of Georgia bathymetry from Canadian Hydrographic Service; USGS Cascadia DEM report 99-369; University of Washington (UW), School of Oceanography, *R/V Thomas G. Thompson*, Multibeam cruise data - funding provided by KECK Foundation and UW; Plate Boundaries: Adapted from Dragert et al. Science, May 2001. Map adapted from original by: Center for Environmental Visualization, UW School of Oceanography.)