## Westmeath Graveyard Project: Audit & Gap Survey of Headstone Recording



GIACOMETTI

03/08/2018







# Westmeath Graveyard Project: Audit and Gap Survey of Headstone Recording


#### The project

Archaeology Plan conducted an audit and gap survey of historic graveyards in Westmeath in 2018. This is the first part of a larger project by Westmeath County Council on the care, conservation and recording of historic graveyards in the county, with funding from the Heritage Council. The aim of the audit and gap survey was to identify the historic graveyards in Westmeath, then to determine which graveyards have been recorded, the level of recording completed, where the information gathered is currently held, and if it is publicly available. It was a desktop study only, and did involve visits to individual graveyards. The data was mapped, and provided to the Heritage Office at Westmeath County Council for public dissemination.


#### What is a historic graveyard?

The historic graveyards of Westmeath play a critical role in the heritage of the county. They are locations for the remembrance of the dead, and the ancestors of the community, and pregenealogical and historical serve local knowledge. They also frequently contain features of archaeological, architectural, artistic and natural heritage importance. This is reflected in the way historic graveyards are frequently listed in the Record of Monuments and Places, the list of Protected Structures, and the National Inventory of Architectural Heritage. It is also reflected in the way that historic graveyards are frequently a focus of community-led heritage schemes, as is evident in the data produced by this project.

The term *historic graveyard* is used to describe all graveyards and burial grounds predating the early 20<sup>th</sup> century O'Brien 2011, 6). Generally, graveyards are distinguished from burial grounds, in that the former are associated with churches while the latter are not.



The historic graveyards documented in this study include a great variety of features and settings. They include St Munna's medieval graveyard in Glebe, part of which may date back to the origins of Irish Christianity, human bone identified during the ploughing of a raised part of the 'chapel field' near a whitethorn bush in Kilbrennan, the 17th century Nugent armorial plaque at Finnea Bridge, the 17th century historic graveyard in Newtownlow, the 18th century Quaker cemetery in Moate, a children's burial ground at Carrick, the union workhouse graveyard used during the famine in Robinstown, the obelisk commemorating the former gravevard at St Peter's Church in Athlone, the 19th century Cook Mausoleum at Reynella, and the late 19th modern lawn cemetery at Ballyglass outside Mullingar. All of these different types of sites are included in this study under the general category of historic graveyard.



The two existing surveys of Westmeath historic graveyards: Connell 2012, left, and Ó Conlain 2009, right

#### Identification of sites

The first stage of the project involved identifying which historic graveyards would be included in the audit. This was done by four criteria: archaeological, architectural, local knowledge, and current use.

1) A search through the Record of Monuments and Places of the National Monument Service (available online at *www.archaeology.ie*) of every burial ground, graveyard, churchyard, mausoleum, armorial plaque and children's burial ground in Westmeath. Erroneous entries, prehistoric burial sites, and architectural armorials were omitted, leaving 138 monuments belonging to 136 historic graveyards.

2) A search through the Record of Protected Structures of Westmeath County Council (available online at *www.westmeathcoco.ie*) and the National Inventory of Architectural Heritage (available online at *www.buildingsofireland.ie*) for sites that refer to graveyards or cemeteries. This identified 84 sites on the RPS, and 86 sites on the NIAH, and both lists were almost identical. 3) A search though two existing surveys of Westmeath historic graveyards. The first and largest is by Michael Ó Conlain (2009 Alphabetical List of Westmeath Burial Sites, Westmeath Archaeological and Historical Society). This fantastic resource lists every burial site in the county and provides information on whether the site has been surveyed. The second survey is by Greta Connell (2012, A Guide to Tracing your Westmeath Ancestors, Flyleaf Press, Dublin), and is an alphabetical list of surveyed graveyards. Both are fantastic resources. The graveyards recorded by Ó Conlain and Connell are organised by local name, rather than location, and include graveyards from adjacent counties such as a Cavan and Longford, as well as graveyards which have not been located on the ground.

**4)** A search through the 147 sites listed in the 'List of Burial grounds in County Westmeath by Municipal District'. These corresponded to 139 historic graveyards and modern extensions to historic graveyards.

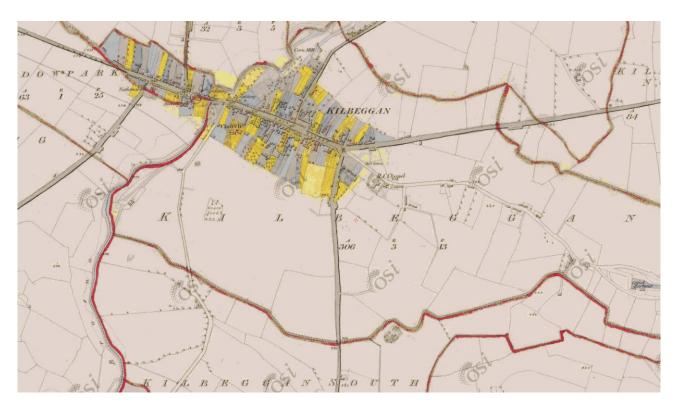
At the end of this process, 201 historic graveyards were identified, which generally appeared on multiple datasets set out above. Two additional entries were then added: Moyvoughly Old School, and the Church of the Immaculate Conception in Tang. Neither site appeared on the RMP, RPS, NIAH or WM List of Burial Grounds, however the former is listed in both Connell's 2012 list and Ó Conlain's 2009 list of Westmeath burial grounds, as the latter has been recorded by the local community (refer *Historic Graves* website *WM-MARY*).

Source	Total
WM Graveyards	139
RMPs	138
NIAH	86
RPS	84
Connell 2012	116
Ó Conlain 2009	172
Additional site	1
All	203

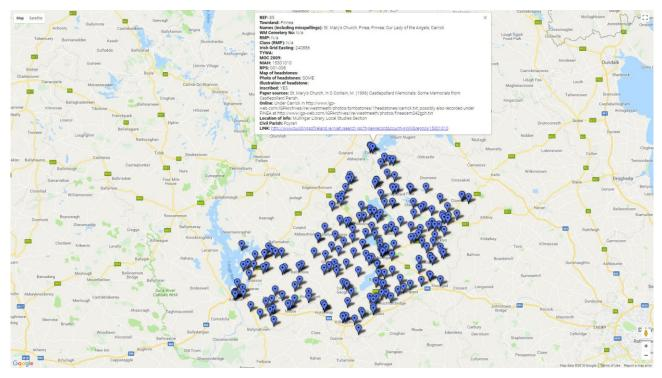
#### Organisation of data

The key organisational reference for the graveyard data in this survey is the townland name. The townland is the smallest officially-recognised administrative division in Ireland (Connell 2012, 17) and forms the most basic rural address system in the country. Where there are more than one townland, the Civil Parish is also provided in brackets (or Barony if more appropriate). Where a townland has multiple names, the name and spelling on the First Ordnance Survey 1835-1846 (available online at *OSI.ie*) were selected as the most practical primary key to use in recording and tabulating the data.

The data has also been sorted by Civil Parish, which is the most used land division in documentary records of Westmeath (Connell 2012, 18). Civil Parishes are identical to Church of Ireland Parishes in Westmeath (ibid, 23). Barony is also listed, as this can correlate to information on 17<sup>th</sup> century land surveys (ibid, 18).



First-edition c. 1840 Ordnance Survey map of Westmeath, available online at www.osi.ie



The completed map accompanying this study, available online at archaeologyplan.com/projects/westmeath-graveyardsurvey, and soon to be made available on westmeath county council website

The names of graveyards could not be used as organisational sorters, because many of the graveyards have multiple names, or names of graveyards change over time. Many of the graveyards have the same name, for example eighteen graveyards in the study are named St Mary's. Sometimes the saint after which the graveyard is named changes over time, for example in Ballymore, the medieval St Mary's graveyard has become St Owen's today. Similarly, the denomination of church sites also change, or in the case of the early church are not applicable, so this could not be used to distinguish sites. Most of the graveyard surveys and records identified in this study identified graveyards primarily by name and denomination, for example St Mary's (Church of Ireland), creating a challenge with the identification of sites and the matching of datasets.

#### Digitisation and presentation

The data was recorded on a spreadsheet (MS excel) then uploaded to a Google app called 'Fusion Tables'. This app allowed the longitude and latitude columns to geocoded, and translate directly to a set of markers on an online Google Map. The information available in the info window (when a point on the map is clicked) was reduced for clarity by means of a simple filter, but the full information is also available in the accompanying spreadsheet. The map can also be filtered, for example under the Yes/No category of 'Gravestones Inscribed', for example, and search boxes can be added for graveyard name(s), and townland.

One very important point is that all accents on Irish names (such as Ó Conlain) were intentionally removed in the database. This is because as database files are converted and saved, they cannot handle accents, and transform them into illegible script.

#### Analysis of previous recording

All of the previously recorded paper surveys of Westmeath graveyards are centralised in the Local Studies section of the Mullingar County Library. All of the relevant sources in the graveyard section of the library were assessed, and these are:

• Anon (nd) Ballyloughloe/Kilcleage: Inscriptions from 'Memorials of the Dead' (extract in Mullingar Library)

• Anon (n.d.) Small entry in Mullingar Library 'Hopestown Cemetery'

• Bagnall, R. (1995) Headstone Inscriptions of St. Hugh's Cemetery, Rahugh.

• Conlain, M. & Cotter, J. (2008) Index to Burials at St. Etchen's Graveyard, Killucan

 Cormack, A.S. (nd) Graveyard Inscriptions, Templepatrick, Moyvore

• Cox, L. (1972) 'Monumental Inscriptions from Mount Temple Churchyard', in The Irish Ancestor No. 2. Extract in Mullingar Library.

• Fitzpatrick, L. (nd) An Account of the Graveyard and Gravestone Inscriptions: St. Mary's Church of Ireland, Athlone

• Flynn, K. (nd) St. James' Parish, Kilbeggan: The Old Graveyard, Relic Cemetery

• Flynn, K, Casey, J. & Kelly, M. (nd) Graveyard at Newtownlow, Graveyard Inscriptions

• Flynn, K. & Kelly, M. (c. 2000) Newtown (Low) Graveyard, Tyrrellspass • French, N. (nd) Killua Churchyard, Clonmellon. County Westmeath Monumental Inscriptions

• Moore, B. & Kenny, M (1980) Headstones in St. Mary's Churchyard, Delvin

• O'Brien, G. (1989) St. Mary's Parish, Athlone: A History. St. Mel's Diocesan Trust, Longford

• Ó Conlain, M. (1996) Castlepollard Memorials: Some Memorials from Castlepollard Parish

• Ó Conlain, M. (1998) Memorials in Mayne and Faughalstown, Mayne Heritage Association

• Ó Conlain, M. (2002) A Partial List of some Memorials in Westmeath Churchyards

• Ó Conlain, M. (2006) Memorial Inscriptions: Walshestown Churchyard

• Ó Conlain, M. (2009) Alphabetical List of Westmeath Burial Sites (Draft). Westmeath Archaeological and Historical Society.

• Ó Conlain, M. (2010) Inscriptions in Westmeath Churchyards, Part Two, Westmeath Archaeological and Historical Society

• Poynton. M. and O'Neill, T. (nd) Headstone Inscriptions. Catalogue. St. Sinian's Churchyard, Tyrrellspass.

• Register of Interments: Ballyglass Cemetery 1891-1911, Microfilm (Mf)

 Register of Interments: Coosan Cemetery 1968-2005, Microfilm (Mf)

 Register of Interments: Cornamagh Cemetery 1871-2005, Microfilm (Mf)


• Reilly, F. W. (2014) Graveyard Inscriptions: Killulagh Cemetery, adjoining St. Livinus Church, Killulagh, Delvin

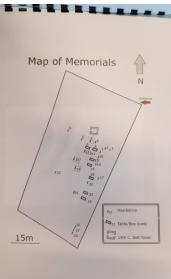
• Ryan, H. (1994) An Old Abbey Remembered: The Abbey Graveyard, Athlone

• Westmeath Genealogy Project (1992) Graveyard Survey Lynn Church (RC), Mullingar

• Westmeath Genealogy Project (1991) Graveyard Sur-

The highest quality overall paper records are for Kilbeggan/St. Becan's Col, recorded by Stephen Callaghan in 2016 as part of the St. Becan's Memorial Recording Project (in Mullingar Library)





vey: All Saints (Col), Mullingar

• Various (1892-1934) Journal of the Association for the Preservation of the Memorials of the Dead in Ireland (& Journal of the Irish Memorials Association), Vols 1+.

In addition, the following sources in the Mullingar library also contained relevant information on memorial and graveyard inscriptions.

• Cahill, M. and Sikora, M. (eds) 2011 Breaking ground, finding graves - reports on the excavations of burials by the National Museum of Ireland, 1927-2006, 2 vols. Dublin. Wordwell Ltd. in association with the National Museum of Ireland.

• Connell, G. (2012) A Guide to Tracing your Westmeath Ancestors, Flyleaf Press, Dublin.

 Cox. L. (1981) Moate, Co. Westmeath, Alfa Print, Athlone

• Cox, L. Sheehan, J. & Tinsley, B. (1985) Moate Quaker Cemetery, Meath Historical Society, Occ. Paper No. 2, Oct 1985, Reprinted July 2000

• Murry, J. & Sheehan, J. (1995) Rosemount Churches Past and Present, Moate

• Murtagh, H. (ed.) Irish Midland studies: essays in commemoration of N.W. English. Athlone. Old Athlone Society

• Ó Gibeallain, P. (1984) Multyfarnham Abbey: Monuments and Memories, Multyfarnham.

• Sheehan, J. (1996) Benath the Shadow of Uisneach: Ballymore and Boher.

• Wallace, P (1984) Multyfarnham Parish History, Multy-farnham.

The Journal of the Association for the Preservation of the Memorials of the Dead in Ireland had previously been assessed for Westmeath by Ó Conlain (2009) and Connell (2012) and their collated information was incorporated into the database.

In addition, an internet search was carried out to find any internet records of Westmeath graveyards. The following internet websites were assessed:

• Drumraney Heritage: Preserving the history of the Drumraney Parish http://drumraneyheritage.com/home/ Published c. 2016.

• From Ireland: Free Irish Genealogy. http://www.fromireland.net/ Published c. 2001.

• Historic Graves: Explore, protect, promote. http://historicgraves.com. Published c. 2012.

• Internment.net: Cemetery Records Online http://www.interment.net. Published c. 2018.

• Ireland Genealogy Projects and Ireland Genealogy Projects Archives. http://www.igp-web.com. Published c. 2008.

• Irish Geneology.ie: Explore Your Family History https://www.irishgenealogy.ie/en/ Published c. 2013.

• National Monuments Service: Archaeological Survey of Ireland. The online RMP Files also contain information on some gravestones, in particular armorial plaques or medieval crosses. https://www.archaeology.ie/archaeological-survey-ireland Published c. 2015.

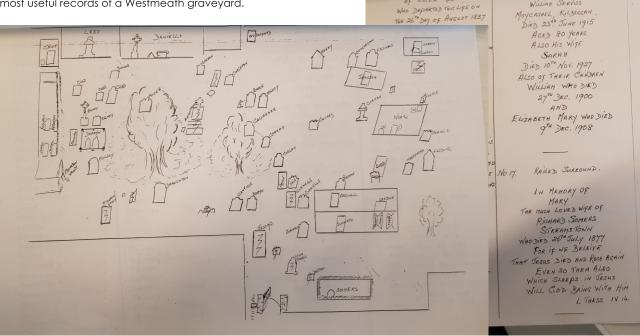
LOVING MEMO

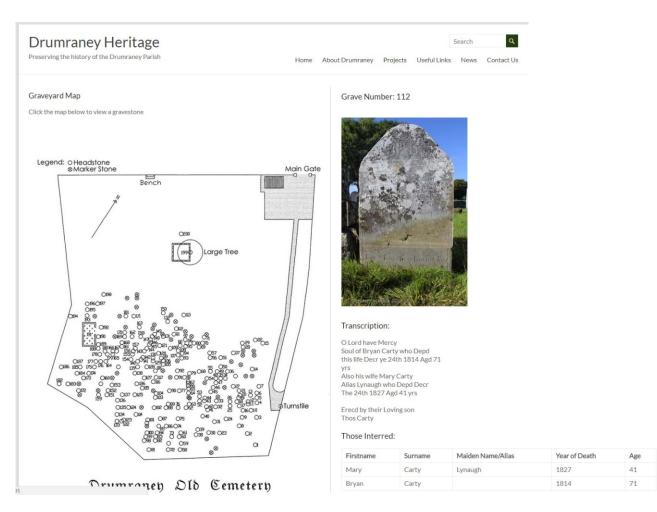
OF WILLIAM SERVISS

BENERTH THIS TONA

LIETH THE REMA

Newtownlow cemetery has excellent sketch map and illustrations and inscriptions by Kathy (Kitty) Flynn, James Casey, and Maree Kelly (nd; available at Mullingar Library). Despite being handwritten and containing no photographs, this represents one of the most useful records of a Westmeath graveyard.





Among the highest quality online resource is of Cartroncoragh/ Drumraney graveyard, recorded by the Drumraney Heritage group in 2013 as part of the restoration of the old graveyard.

#### Qualitative assessment

In practice, the quality of the various records is hugely variable and only a small minority (less than 5%) of sites have good quality complete records including inscriptions, photographs and a sketch plan of the graves and memorials.

**Inscription Record:** 139 historic graveyards (68%) had a written record of inscriptions, which was higher than anticipated. Many of the records also indicated gravestone material, whether it was broken, inlay/inscription type, and other features, however this varied depending on the author of the record. It was not possible to assess the completeness or accuracy of the inscription record without visiting each graveyard, however in most cases the records appear to be of excellent quality and completeness. 136 of these 139 recorded sites have paper

records that are available at the Local Studies section of Mullingar Library. 39 of the recorded sites have records available online. In general the paper records of inscriptions are more complete and more reliable than the online records, through notable exceptions are the excellent online resources at the Historic Graves website, and the Drumraney Heritage website.

**Illustration:** One site was well illustrated (Newtownlow), but in general there is little or no systematic illustration of Westmeath grave-yard stones or memorials.


**Photograph:** Twelve sites were photographed systematically. A further fifteen had some level of photographic record, but these were incomplete. In general, online resources are far better for photographic records of Westmeath graveyards to date, notably the excellent resources at Ireland Genealogy Projects, Historic Graves, and Drumraney Heritage.

**Map:** Fifteen of the recorded graveyards had a good sketch map of the graveyard noting the position of the recorded gravestones, and a sixteenth recorded graveyard had a vague map.

Only nine sites had records, a sketch map and photos, of which only seven of these were of good quality (four online and three on paper). This represents only 3% of Westmeath's historic graveyards. These were: Ardnacarny North; Cartroncoragh/Drumraney; Clonkeen/Temple Valley; Kilbeggan/St. Becan's CoI; Lebaun/ Mount Temple/Ballyloughloe; Loughnaskin/St Mary's Athlone; and Noughaval. A close runner up is Williamstown/Killulagh RC. It is no coincidence perhaps that the best of these is also the most recent, as modern technology (computers and digital photography) make creating and printing complete records much easier than in the past. The highest quality overall paper records are for Kilbeggan/St. Becan's CoI, recorded by Stephen Callaghan in 2016 as part of the St. Becan's Memorial Recording Project (in Mullingar Library). The four online graveyards at Ardnacarny North, Clonkeen/Temple Valley and Noughnaval recorded by Historic Graves, and Cartroncoragh/ Drumraney, recorded by the Drumraney Heritage group in 2013 as part of the restoration of the old graveyard, are equally good.

Other notably good quality records are of Castletowndelvin/Church of the Assumption which has an excellent digital photographic and inscription record online at Ireland Genealogy Projects, contributed by Ken(v?) Murray. Another is Newtownlow cemetery which has excellent sketch map and illustrations and inscriptions by Kathy (Kitty) Flynn, James Casey, and Maree Kelly (nd; available at Mullingar Library). Despite being handwritten and containing no photographs, this represents one of the most useful records of a Westmeath graveyard.

Castletowndelvin/Church of the Assumption which has an excellent digital photographic and inscription record online at Ireland Genealogy Projects, contributed by Ken(v?) Murray.



### List of historic graveyards in study

Ref.	Townland	Names
1	Abbeyland	Multyfarnham Friary, Abbey, Convent; St Francis Church
2	Adamstown (Moycashel By	
3	Aghanargit	Station Rd, Moate; St. Joseph's Convent of Mercy, Sisters of Mercy; Aghanarget
4	Anneville Or Rathduff	Anvil; Moylisker Graveyard (old); Monument
5	Archerstown	Archerstown
6	Ardnacrany North	Ardnacraney/Tang; WM-ACNY
7	Ardnaglew	Ardnaglew
8	Ardnagross	Burial Ground
9	Ardnurcher	older graveyard to north of horseleap no. 16; Horseleap
10	Ardnurcher	Horseleap (Col) St David's
11	Athlone	Franciscan Abbey, Coosan Road, Abbey Road, Athlone
12 13	Athlone	St Mary's Athlone (Col) 37-41 Church Street
13	Athlone and Bigmeadow Athlone and Bigmeadow	Obelisk; Burial Site Athlone (cemetery lane; rear of st peter's church) Armorial plaques and cross slabs currently in Athlone Castle Museum & National
14	Amoneanabgmeadow	Museum of Ireland, some of which have grave inscriptions
15	Athlone and Bigmeadow	Convent cemetery athlone, Deer Park Road, Lyster Street, Athlone
16	Ballindurrow	Multyfarnham St Andrew's Church in ruins, old cemetery, note modern extension to E.
17	Ballinkeeny or Mosstown	Burial Ground
18	Ballybrennan	Burial Ground
19	Ballybrickoge	Rosemount; Ballybricoge; Kilcrumreragh; St Thomas RC Church
20	Ballycahillroe	Ballybrickoge graveyard
21	Ballykilmore	Tyrrellspass Modern Cemetery
22	Ballymore	Ballymore RC Church of the Holy Redeemer; Church of the Most Holy Redeemer
23	Ballymore	St Owen's Col Church; Ballymore; Site of medieval St Mary; Magan Family Mausoleum
24	Ballymorin	Almoritia Col St Nicholas
25	Ballynacliffy	Coolaleena
26	Ballynacor	Bedlow/Bellew Armorial Plaque, Ballynacore bridge; Ballinacore Bridge
27	Balrath (Moycashel By.)	Balrath, Ballinagore; Toorlisnamore
28	Balreagh	Balreagh; Balreadh
29	Balreth South	Southill (Private)
30	Baronstown Demesne	Kilbixy Church; Leper Hospital; Malone Mausoleum; St. Bigseach's Col Church
31	Barradrum	Streete; Street; St. Mary's Col; St. James Col
32	Boherquill	Boherquill (old); St. Mary's RC Chapel; note Boherquill (new) graveyard to northeast
33	Bracklin	Mausaleum 19th century; Bracklyn; Kilkenna; Fetherston-Haugh Family
34	Bunown	Bunowen
35	Carlanstown	Burial Ground at Carlanstown
36	Carrick (Fartullagh By.)	Carrick
37	. , , , , ,	Relicnapastia
38	, , , , , , , , , , , , , , , , , , , ,	Burial Ground at Carrick
39 40	Cartenstown	Burial Ground at Cartonstown
40	Cartroncoragh Cartronkeel (Clonlonan)	Drumraney (old); St. Enan's Monastery; Col Moate Quaker Cemetery; Friends Burial Ground
42	Castlelost	Castlelost
43	Castlelost	Rochfortbridge; Convent of Mercy
44	Castletown	Castletown-geoghegan; St. Michael's Graveyard; Ballina Road
45	Castletown (Moycashel)	Castletown-geoghegan Abbey; Main Street
46	Castletown Upper	Castletown; Castletown Lower; St Michael's RC Church
47	Castletowndelvin	Clondone; Union Workhouse graveyard, delvin
48	Castletowndelvin	Delvin; Church of the Assumption
49	Castletowndelvin	Delvin; St Mary's Col
50	Catherinestown	Kilronan Grave Yard (old) with new extension to south
51	Church Island	Church Island (Lough Owel)
52	Churchtown (Moygoish)	Churchtown/Ballynacargy; Emper Graveyard, Ballynacarrigy, Victorian tabernacle
53		Churchtown Col Church; Ballinea
54	Clogher	St. Mary's, Church of the Immaculate Conception, Tang. St. Catherine's RC Church
55	Clonaltra West	Clonaltra West (Baulin Stone)
56	Clonarney	Clonarney
57	Clonfad (Fartullagh By.)	Clonfad (Dalystown)

50		
58	Clonkeen (Kilkenny West)	Temple Valley (old); Templevalley; WM-TVLY; Clonkeen; note new extension to north
59	Clonlost	Clonlost
60	Clonmellon	Clonmellon , St. John's (Col) Church
61	Cloonbonny	Cloonbonny; Clonbonny
62	Collegeland	
63	Collinstown	Collinstown, St. Feighin's Col
64	Collinstown	Collinstown St Mary's RC
65	Coolamber	O'Reilly Private Burial Ground; Black
66	Coosan	Coosan; St. Kieran's Cemetery (modern)
67	Corbetstown	Corbetstown; Corbettstown; Scarden
68	Cornaher	Christ Church C of I, Rahinashurock
69	Cornamagh	Cornamagh Modern Graveyard
70	Crosserdree	Crosserdree
71	Croughal	Croughal
72	Crowinstown Great	Crowenstown
73	Culleen More	Levington; Kilbride; Kilbreeda; St. Bridget's Well
74	Drumraney	Cartoncoragh; Drumraney (new graveyard); St Mary's RC Church
75	Dunegan	Dunegan Modern Graveyard; Clonrelick
76	Dysart (Delvin By.)	Dysert Tola
77	Dysart (Moyashel By.)	Dysart; Glebe Church
78	Edmondstown (Farbill By.)	Corbally
79	Enniscoffey or Caran	Enniscoffey
80	, Fassagh	Fassagh
81	Faughalstown	Faughalstown (Whitehall?)
82	Fearmore (Moygoish By.)	St. Mary's RC Church, Coole
83	Finnea	Nugent Armorial Plaque, Finnea Bridge
84	Finnea	Myles the Slasher Monument, Finnea/Finea
85	Finnea	St. Mary's Church, Finea; Finnea; Our Lady of the Angels; Carrick
86	Fore	St Feighin's; St. Fechin's; ruined church (old early med graveyard in north of town)
87	Fore	St. Mary's; St Feighin's RC (Church) graveyard of WM008; new graveyard extension
88	Foyran	Foyran
89	Gallstown	Gaulstown
90		
	Glebe (Corkaree By.)	St. Munna's; Taughmon Castle; Taghmon
91	Glebe (Farbill By.)	Killucan; St Etchan's Col; Rathwire; 'Ecthens' (sic, WM)
92	Glenidan	Excavation at site of Priory at Glenidan
93	Gneevestown	Loughanavally; Loughnavalley; Loughnavally; Togherstown; RC Chapel; Church of the
		Assumption; note church is across the road from graveyard in Togherstown townland
94	Grange Beg	Kilcolumb; Raharney; Grange Beg; Kilcolm Church
95	Griffinstown	Griffinstown graveyard
96	Griffinstown	Excavation at site of ringfort at Griffinstown
97	Heathland	Wilson's Hospital, Multyfarnham
98	Heathstown	St. Agnes; RC Church, Coralstown; Correlstown
99	Hopestown	Hopestown
100	Inchbofin	Lough Ree; Augustinian Church
101	Joanstown	St. Mary's RC Church; Rathowen
102	Johnstown	Sonna RC Church, Ballynacargy
103	Joristown Lower	Excavation at possible cemetery site at Joristown Lower
104	Kilbeg	Horseleap SS Peter and Paul's RC church
105	Kilbeggan	Kilbeggan (Cof I) north; St. Becan's; St. Beacan; Church Lane
106	Kilbeggan	Kilbeggan (old) southermost, with modern extension; Cistercian Abbey in ruins; Burying
		Ground; Relic; St. Beacan; St. James' Parish Church Kilbeggan
107	Kilbeggan	Convent of Mercy, Dublin Road, Kilbeggan, County Westmeath, kilbeggan td
108	Kilbrennan	Burial Ground at Kilbrennan, the 'chapel field', the 'mass bush'
109	Kilbride	Cooper Mausoleum; Dunboden Demesne
110	Kilcumny	Drumcree; Kilcumney
111	Kilcumreragh	Kilcumeragh
112	Kilkenny Abbey	Kilkenny West Col Church
113	Kilkenny West	Burial Ground at Kilkenny West
114	Killadoughran	Killadoran
115	Killagh	Killaugh
116	Killahugh	Rathconrath; Glascarn
117	Killarechurch	Kilare; Killare Church
118	Killinroan	No graves on this possible ecc. Site
119	Killomenaghan	Kilomenaghan; St. Monaghan's; Mianachan
120	Killulagh	Killulagh old graveyard; Mulchanstown; St. Mulchan's
121	Killynan (Pratt)	Random discovery of human bones
122	Kilmacnevan	Kilmacnevan
123	Kilmaglish	Kilmaglish
124	Kilmore	Kilmore Graveyard
125	Kilnahinch	Monaster
126	Kilpatrick (Fore By.)	Kilpatrick

107	Kilo attriate (Manual al Dec)	Ob and a large dy Kills activity Communication and Kills activity by the second
127		Charlesland; Kilpatrick Graveyard, near Kilpatrick House
128	Kilpatrick (Moyashel By.)	19th century burial ground
129	Kiltoom	Kiltoom graveyard
130	Kinnegad	Main Street, Kinnegad; kinnegad td St. John the Baptist's Col,now demolished
131	Knock Killua	Knock Killua; Knockkillua; Killua Churchyard
132	Knockmant	Knockmant
133	Labaun	Mount Temple; Ballyloughloe; Holy Trinity Cemetery; Fooran Well
134	Lackan	Lacken
135	Leny	Leney Col Church; Rathbennett
136	Lickbla	Lickblae; Lickblea; Lickleblea; Lickblay; Rathcreevagh
137	Loughstown	St. John's Church, Drumcree; Drumree (sic in O' Conlain)
138	Lynn	Lynn
139	Lynn	Excavation at site of monastery/castle at Lynn
140	Marlinstown	Marlinstown (old), and new extension to west of old burying ground
141	Mayne	Mayne (St. Nicholas?)
142	Meedian	Meedin Parish Church
143	Milltown	Milltown; St Mary's Church
144	Milltown	Whitehall; St. Mary's RC Chapel
145	Milltown (Fartullagh By.)	Milltownpass; Cemetery SW of town
146	Milltown (Fore By.)	Burial Ground at Milltown
147	Moategranoge	St Mary's Col Church, Main Street Moate
148	Moyvoughly	Old School; Moyvoylough
149	Mullingar	Presbyterian Church, Castle Street, Friars Mill Road, Mullingar; 'Scot's Church'
150	Mullingar	Presentation Convent, next to Cathedral
151	Mullingar	Mullingar All Saints; All Saint's; Col former St Mary's Priory; Church Avenue
	0	0
152	Mullingar	Loreto Convent, Longford Road, Mullingar, 20th century
153	Multyfarnham or Fearbr.	Multyfarnham The Rock; Fearbranagh; Rock Cemetery; Donore Road, 1km east of
154	Newtownlow	Newtownlow; Newtown; Newtown Fertullag; Newtown Fertullagh; Rahinashurock
155	Noughaval	Noughaval; WM-NHVL; Tang
156	Parsonstown	Taughmon; Taghmon RC Church
157	Pass Of Kilbride	Pass of Kilbride
158	Piercefield or Templeoran	Templeoran
159	Portlick	Bunown Col Church
160	Portlick	Portlick; Liss
161	Portloman	Portloman Abbey
162	Portnashangan	Portnashangan Abbey; Knockdrin
163	Raharney	St. Brigid's R.C. chapel
164		0
	Raheen	Alone Alanna; Children's Burial ground in Stuart Griffith's field at Raheen.
165	Rahugh	Rahugh Monastery; St. Hugh's; Rahue
166	Ranalagh	Ss Peter and Paul; St Peters; Barrack Street
167	Rathaspick	Rathaspic; Rathaspick N
168	Rathconnell	Rathconnell
169	Rathgarve	Rathgarve
170	Rathowen (Rathaspick pa)	St. Thomas' Church (Col); Rathaspic Parish Church
171	Rathwire Lower	Rathwire St Josephs
172	Rathwire Upper	Killucan Presbyterian Church
173	Rattin	Clonfad 2 (Kinnegad)
174	Relick (Longworth)	Relic/Ballynacargy; Piercetown
175	. = .	Cooke Mausaleum, St. John the Baptist's Church of Ireland church; 'Killyanan'
	Reynella	
176	Robinstown (Levinge)	Ballyglass; New Cemetery, Longford Road; Mullingar Town Cemetery; Robinstown
177	Robinstown (Levinge)	Union Workhouse graveyard; Outside Mullingar; Famine; Robinstown (Delvin by)
178	Rochford Demesne	Moylisker Col; Moyliskar
179	Russagh	Russagh
180	Simonstown (Rathconrath)	Burial Ground at Simonstown
181	Sonna Demesne	Sonna RC Church, Ballynacargy, Johnstown
182	South Hill (southhill)	South Hill Convent Burial Ground; St Mary's Hospital
183	Springfield Or Spittlefield	Hospitalers?
184	Stonehall	Multyfarnham Stonehall; St John The Baptist Church
185	Taghboyne	Taughboyne; Teaghboyne; Teaghboyan; Teaghbogan; Teaghboyan
186	Temple Patrick	Templepatrick
187	Templeoran North	Templeoran
	-	
188	Tevrin	Turin RC Church
189	Toberaquill	Tobernaquill churchyard
190	Toberclare	Tubberclair; Toberclair; Toberclare; Tubberclare Church; St. Mary's RC Chapel
191	Townparks (Castepollard)	Castlepollard; St. Michael's RC Church, Church Street, C19 <sup>th</sup> . Note St Michael's
		Cemetery is further along road out of town on the left
192		
172	Townparks (Castepollard)	Castlepollard ; St Michael's Col Church, The Square
193	Townparks (Castepollard) Townparks (Castepollard)	Castlepollard ; St Michael's Col Church, The Square Castlepollard; Kilfree; Killafree ruined church, Church Lane
193	Townparks (Castepollard)	Castlepollard; Kilfree; Killafree ruined church, Church Lane
193 194	Townparks (Castepollard) Tristernagh	Castlepollard; Kilfree; Killafree ruined church, Church Lane Templecross Church,Tristernagh; Armorial Plaque

eyard extends
e graveslab moved to
inius; St. Livinus

1-200 of 202 🕟

#### Reference

O'Brien, C. (2011) *Guidance for the Care, Conservation and Recording of Historic Graveyards.* The Heritage Council. 2<sup>nd</sup> Ed. (reproduced from The Care and Conservation of Graveyards, 1995, Office of Public Works).

Right, Google Fusion Tables card view of data Below, extract of MS Excel spreadsheet of data

HOME INSERT P	AGE LAYOUT FORMULAS	DATA REVIEW VIEW					Westmeat	h Grave	eyard Survey	- Final 7 -	Excel							? 📧 — d Antoine Giacometti
	fr REF																	
	JX KEP																	
Townland I Names fine	C	D E F	G	H	inh Gr Y 1	J K		N				S		V W X	Y Z AA	AB	AC AD	AE AF
	am Friary, Abbey, Convent: St F	ery V RMP V Class (I V I 114 WM006-058 Religious			240295	264419 53.62821	ETRS8 - T		15304014 (		* <b>P</b> [ *				Civil Pt      COMPL      APPRA      I	1870		http://we RegionalRoman
2 Adamstown (Mov Kilbride ch		87 WM032-004001 Gravevarc	633023	744435	233079	244472 53,4495	-7.50286 yes		13304014	000-013		YE		IDE, in O Conlai Mullingai Moyca		10/0		http://webgis.archaeolog
	loseph's Convent of Mercy Sist	N/a N/a N/a	618376	738592	218429	238566 53.39716	-7 7237	ves	15317028	030-020		N			nai Kilcleach Gravevarr A simple	1890		http://ww.Regionalschool
4 Anneville Or Rath Anvil; Moy	isker Gravevard (old); Monume	36 N/a N/a	644393	747174	244452	247150 53.47273	-7.33132 yes	ves				YE	S Under RATH	DUFF in O Conla Mullingar Fartul	agi Moylisker			
5 Archerstown Archerstow	in	37 WM008-045001 Graveyard	659209	767769	259271	267750 53.65633	-7.10428 yes	yes				YE	S O Conlain, N	4 2002 A Partial Mullingar Delvin	Delvin (Castledown Delvin)			http://webgis.archaeolog
6 Ardnacrany North Ardnacran	ey/Tang; WM-ACNY	2 WM016-019001 Graveyard		752693	216391	252670 53.52395	-7.75361 yes	yes		18	S YES			he As: http://his MullingarKilken				http://webgis.archaeolog
7 Ardnaglew Ardnaglew		38 WM038-029001 Graveyarc	636314	734562	236371	234535 53.36002	-7.45446	yes				24			shekilbeggan			http://webgis.archaeolog
8 Ardnagross Burial Gro		N/a WM001-056 Burial grd		777931	245523	277914 53.74902	-7.3107	yes				N		Fore	Lickbla			http://webgis.archaeolog
	tyard to north of horseleap no. (Coll St David's	N/a WM031-098001 Graveyarc		738657	227860	238631 53.39733 238629 53.39731	-7.58192 yes	yes	15403129			YE		d 2000 http://ww Mullingar Moyca				http://webgis.archaeolog
	(COI) St David's Abbey Coosan Road Abbey Rr	16 N/a N/a N/a WM029-042092 Graveyarc	627806	758655	22/861	238629 53.39731 241752 53.42609	-7.58191 -7.9429 vet		15403129 0						she Ardnurche Freestanc An attract y St Mary's Detached An attract	1800		http://www.RegionalARDNU
	Abbey, Coosan Koad, Abbey Ki thione (Col) 37-41 Church Stree	30 WM029-042092 Graveyarc	604136	741777	203845	241/52 53.42609	-7.9429 yes		15009330						y St Mary's Detached An attract y St Mary's Freestanc An attract	1680		http://webgis.archaeolog
	arial Site Athlone (cemetery lai	7 N/a N/a	603478	741500	203528	2414/5 53.423/7	-7.94767	yes	15009330			N			e S St Peter's Freestanc An attract	1820		http://www.buildingsofir
	lagues and cross slabs current		603478	741433	203528	241408 53.423	-7.94265				YES			Halpir https://w Mullingar Athlor				http://webgis.archaeolog
	metery athlone, Deer Park Roz		603816	741127	203866	241102 53,42025	-7.94259		15000398	RPS 073 At		N			e S St Peter's Convent c An intere	1855		http://www.buildingsofir
		5, 116 WM005-061001 Graveyard	640295	763929	240353	263909 53.62362	-7.39089 yes	yes			SON			fami' http://ww.MullingaiCorkar				http://webgis.archaeolog
Ballinkeeny Or McBurial Gro		N/a WM024-108 Burial gro	628040	738064	228095	238038 53.39199	-7.57844	yes			-	N			inri Killare			http://webgis.archaeolo
Ballybrennan Burial Gro	bund	N/a WM032-113 Burial gro	635324	741981	235381	241956 53.42675	-7.4685	yes				14	None	Moyca	sheCastletownkindalen			http://webgis.archaeolo
Ballybrickoge Rosemour	t; Ballybricoge; Kilcrumreragh;	29 N/a N/a	623798	741824	223852	241799 53.42599	-7.64193	yes	15403103	031-002		14	None	Moyca	she Kilcumrer Freestanc An ambit	1840	1860 http://ww	http://ww.RegionalRose
Ballycahillroe Ballybricke	ge graveyard	N/a WM036-013003 Graveyard	614085	737419	214137	237393 53.38675	-7.78827	yes				N	None	Cionic	naiKilcleagh			http://webgis.archaeolo
Ballykilmore Tyrrellspa:	is Modern Cemetery	143 N/a N/a	641419		241477	237392 53.38531	-7.3774	yes				N	None None	Fartul	agi Newtown			
	RC Church of the Holy Redeeme	3 N/a N/a	621085	748943	221139	248919 53.49008	-7.68228		15315003			N			inri Ballymore Ballymore Detached			http://ww.http://www.bu
	Col Church; old Church of Irelai	4 WM024-005001 Graveyard		749308	221879	249284 53.49333	-7.6711 yes	yes				YE			inre Ballymore Detached The appe	1820		http://we RegionalMost
Ballymorin Almoritia	Col St Nicholas	1 WM017-100001 Graveyard	628257	752066	228312	252043 53.51781	-7.57392 yes	yes	15401725	017-022		YE		A. (2010) Inscrip Mullinga Rathco	inri Ballymori Freestanc This appe	1810	1890 http://ww	http://we Regionalgates
Ballynacliffy Coolaleen		10 WM015-013 Burial gro		751861	209152	251838 53.51665	-7.86277					N			ny Kilkenny West			http://webgis.archaeolo
	Ilew Armorial Plaque, Ballyna	N/a WM013-063001 Armorial	657862	760267	257924	260246 53.58907	-7.12605 yes				YES	YE		s inscription an Mullingar Delvin				http://webgis.archaeolo
Bairath (Moycash Bairath, B		40 WM032-102 Graveyard			234417	239306 53.40301			15403204	032-041					she Castletou Entrance . An appea	1800		http://we RegionalBALRA
Baireagh Baireagh;		41 WM013-038001 Graveyarc			251460	259993 53.58747 261956 53.60404	-7.22368 yes	yes				YE		M 2002 A Partial Mullinga Moyas				http://webgis.archaeolo
Balreth South Southill (P			661352 632094	761977	261414	261956 53.60404 261563 53.60312	-7.073								Delvin (Castledown Delvin)	1790		
	rch; Leper Hospital; Malone Mi reet: St. Mary's Col: St. James Co	85 WM011-040005 Graveyard	633644	761584	232150	261563 53.60312 270222 53.68081	-7.51509 yes		15401103		SON				ish Kilbixy Freestanc An impre- ish Street Freestanc A modest	1/90		http://we NationalChurd http://we RegionalCotta
	(old); St. Mary's Col; St. James Co (old); St. Mary's RC Chapel; not		635112		235169	270222 53.68081	-7.46823 yes				SON			ETE, ir http://ww.MullingarMoygo M 2001 http://ww.MullingarMoygo		1810		http://www.localBOHERQU
	n 19th century: Bracklyn: Kilken		660425	758847	260487	258826 53.57603	-7.08762 yes				3018				Killulagh Freestanc An eccent	1835		http://ww.RegionalHous
Bunown Bunowen	in zour certainy, or occupit, where	5 WM022-031003 Gravevarc		746739	207553	246715 53,47064	-7.88701 yes		23402400	014 010				A 2002 A Partial Mullinga Kilken		2000		http://webgis.archaeolo
	and at Carlanstown	N/a WM001-053 Burial gro			243108	276924 53 74033	-7.34744	yes					None	Fore	Lickbla			http://webgis.archaeolo
Carrick (Fartullagt Carrick		44 WM026-083001 Graveyarc		744867	242188	244843 53,45219	-7.36572 yes					YE	S O Contain, N	A 2002 A Partial Mullingar Fartul	ag Carrick			http://webgis.archaeolo
Carrick (Kilkenny \ Relicnapa	stia	N/a WM016-025 Children's		752248	211736	252225 53.52007	-7.82381	ves				N			ny Noughaval			http://webgis.archaeolo
Carrick (Kilkenny \ Burial Gro	und at Carrick	N/a WM016-024001 Burial gro	611861	752295	211913	252272 53.52049	-7.82114					14	None		ny Noughaval			http://webgis.archaeolo
Cartenstown Burial Gro	und at Cartonstown	N/a WM013-064 Burial gro	659061	760341	259123	260320 53.58961	-7.10793	yes				N	None	Delvin	Killulagh			http://webgis.archaeolo
Cartroncoragh Drumrane	(old); St. Enan's Monastery; Cc	14 WM023-040001 Graveyard	617142	748438	217195	248414 53.48568	-7.74172 yes	yes		Y	S YES	YE	S O Conlain, N	4 200: http://dr. MullingarKilken	ny Drumraney			http://webgis.archaeolo
Cartronkeel (Clon Moate Qua	ker Cemetery; Friends Burial G	N/a WM030-113 Burial grd		738514	218774	238488 53.39645	-7.71852 yes	yes	15317050	030-040		YE	S Cox. L (1981)	) Moate, Co. We Mullinga Clonic	nai Kilcleagh Quaker bi This Quai	1692	1770 http://ww	http://we NationalCARTS
Castlelost Castlelost		45 WM033-031001 Graveyard		741799	244946	241774 53.42439	-7.32465 yes	yes						d 2001 http://ww.MullingarFartul				http://webgis.archaeolo
	idge; Convent of Mercy	132 N/a N/a	646150		246209	240660 53.41427		yes					0 None		agl Castlelos Graveyarc A simple	1870		http://ww.Regionalorato
	-geoghegan; St. Michael's Gra	49 N/a N/a	633775		233832		-7.49155	yes							she Castletow Graveyarc St. Mary's	1880		http://ww.RegionalMain
	n-geoghegan Abbey; Main Stree	50 WM032-014002 Graveyard	634132		234189	243935 53.44462	-7.48622 yes		15318011			YE			she Castletow Early chur An histor	1700		http://we LocalMain Stre
	; Castletown Lower; St Michae	48 N/a N/a	644068	778499	244127	278482 53.75424		yes	15400107					der Castletown, Mullingai Fore	Lickbla Detached A typical i	1830		http://ww.LocalCASTLETO
	Union Workhouse graveyard, d	53 N/a N/a	660384	762208	260446	262187 53.60623	-7.08758	yes	15308016				0 None		Delvin (Ci Former Ui A picture:	1845		http://ww.RegionalDelvi
Castletowndelvin Delvin; Chi Castletowndelvin Delvin; St I		68 N/a N/a 69 WM014-003001 Graveyarc	660051 659958		260113	263106 53.61452 262668 53.61059	-7.09244	yes	15308006 (		YES		S ONLINE		Delvin (C: Freestan: A highly a Delvin (C: Freestan: An impos	1870 1550		http://ww.Local(Athboy R http://we.RegionalHous
		69 WM014-003001 Graveyarc 98, 99 WM026-037003 Graveyarc			260020		-7.09393 yes		12208008	014-000				IN in (Incomple Mullinga) Delvin nan, in O Conlai Mullinga; Fartul		1220		http://we RegionalHous http://webgis.archaeolo
Church Island (Loc Church Isla		N/a WM012-167001 Graveyarc			240535	257746 53.56816		ves ves				N			he Mullingar			http://webgis.archaeolo
	n/Ballynacargy: Emper Graveya	54 WM012-187001 Graveyard			228115		-7.57623 yes		15401003	010-019					ish Kilmacnel Freestanc A interest	1820		http://webgis.archaeolo
Churchtown (Rath Churchtow		52 WM025-011001 Graveyard			233982	249748 53,49685	-7.4RR71 ves		15402511						inri Churchtox Freestanc The appe	1805		http://we RegionalHous
Cionaltra West Cionaltra V		8 WM035-04200E Graveyarc			214387	234054 53.35674		ves	- riveral 1				None		nai Kilcleach			http://webgis.archaeolo
Clonarney Clonarney	and a second second	55 WM009-034003 Graveyard		765350	261334	265330 53.63436	-7.07355 yes							A 2002 A Partial Mullingar Delvin				http://webgis.archaeolo
Clonfad (Fartullag Clonfad (D	alystown)	56 WM032-089001 Graveyard			240520		-7.39138	yes						A 2002 A Partial Mullingar Fartul				http://webgis.archaeolo
		32, 33 WM016-004001 Graveyarc		754010	212869	253987 53.53588	-7.80666 yes	yes		YE	S YES			d. (20: http://his MullingarKilken				http://webgis.archaeolo
Merge of Westm	eath Graveyard Su 🕘												-					
																	FFF (FF) 📭	·

with Irish

REF: 12

with out pages/5-96-101 Millingar Library, Local Studies Section settledee Location of Intic Millingar Library, Local Studies Section CWI Paristes: SN Mary's (Athions) CWI Paristes: SN Mary's (Athions) comprising three-bay nave with three stage tower on square added to the east, 1665 Pitched natural slate ord with content minds on draised imsection everys to east act Nave const middle with roughtening three stage towers on square added to the east, 1665 Pitched natural slate ord with content middle with roughtening three stage towers on square middle with roughtening three stage towers on square middle with roughtening three stage towers on stage three stages to the stage stage to the stage tower. Pointed-arched window openings to are with stale tower. Pointed-arched window openings to nave with stage tower. Pointed-arched window openings to mare with stage tower. Pointed-arched window openings to mare with stage tower. Pointed-arched window openings to are with stage archade to point and the pointed stage with archaded doors with the pointed base on the pointed stage with archaded base the pointed base to base to base to base to base to base to base the pointed base base to base the pointed base to base to

ower Pointed-arched window openings to nave with stained glass windows and drip mouldings over. Pointed segmental-headed doorcase to tower with imber door and drip moulding over. Interesting interior with collection of nemorials dating from seventeenth to nineteenth centuries. Set back from oad in graveyard with collection of ejahteenth and nineteenth century

): St Mary's Athlone (Col) 37-41 Churc

12

REF	Townland	Names	RMP	NIAH	RPS	Мар	Photo	III.	Inscribed	Paper sources	1
1	Abbeyland	Multyfarnham Friary, Abbey, Convent; St Francis Church	WM006- 058	15304014	006-013				YES	under MULTYFARNHAM, in O Conlain, M 2002 A Partial List of some Memorials in Westmeath Churchyards, 13 vol set (possibly); O Gibeallain, P. (1984) Multyfarnham Abbey: Monuments and Memories, Multyfarnham.	
2	Adamstown (Moycashel By.)	Kilbride church	WM032- 004001-						YES	Under KILBRIDE, in O Conlain, M 2002 A Partial List of some Memorials in Westmeath Churchyards, 13 vol set; possibly also in Journal of the Association for the Preservation of the Memorials of the Dead in Ireland Vol 9, 556- 7 however Connell (2012, 121) records the graveyard of 'Kilbride, in Moyliker civil parish', which does not exist but may refer to this one.	
3	Aghanargit	Moate; St. Joseph's Convent of Mercy, Sisters of Mercy; Station Road, Moate; Aghanarget	N/a	15317028	030-020				NO	None	
4	Anneville or Rathduff	Anvil; Moylisker Graveyard (old); Monument	N/a						YES	Under RATHDUFF in O Conlain, M 2002 A Partial List of some Memorials in Westmeath Churchyards, 13 vol set, page 187-202, no ill or map; under RATHDUFF In O Conlain, M. (2010) Inscriptions in Westmeath Churchyards, Part Two, Westmeath Archaeological and Historical Society. Confirmed by O Connell 2012, 124, who notes these references are from Moylisker parish.	
5	Archerstown	Archerstown	WM008- 045001-						YES	O Conlain, M 2002 A Partial List of some Memorials in Westmeath Churchyards, 13 vol set	
6	Ardnacrany North	Ardnacraney/Tang; WM-	WM016- 019001-			YES	YES		YES	Journal of the Association for the Preservation of the Memorials of the Dead in Ireland Vol 4, 489	ŀ
7	Ardnaglew	Ardnaglew	WM038- 029001-						NO	None	
8	Ardnagross	Burial Ground	WM001- 056						NO	None	
9	Ardnurcher	older graveyard to north of horseleap no. 16; Horseleap							YES	O Conlain, M 2002 A Partial List of some Memorials in Westmeath Churchyards, 13 vol set; Journal of the Association for the Preservation of the Memorials of the Dead in Ireland Vol 6 (1904) 608-9; Vol 7 (1907) 121, 191; Vol 8 (1910) 642-4; Vol 9, 170-3; Vol 11 (1921-26) 236-7, 332-3	h v
10	Ardnurcher	Horseleap (Col) St David's	N/a	15403129	031-023				NO	None	
11	Athlone		WM029- 042092-	15004034	RPS 088 Athlone		SOME		YES	Ryan, H. (1994) An Old Abbey Remembered: The Abbey Graveyard, Athlone; Ryan, H. (1987) Athlone Abbey Graveyard, Mullingar; Minor record in O'Brien, G. (1989) St. Mary's Parish, Athlone: A History. St. Mel's Diocesan Trust, Longford. Chapter 23 pp 202-206 notes on graveyards; Journal of the Association for the Preservation of the Memorials of the Dead in Ireland Vol 4 (1900), 493-4; Vol 5, 481-4; Vol 6 160-2; Vol 11 333-5.	
12		St Mary's Athlone (Col) 37- 41 Church Street	WM029- 042022-	15009330	RPS 211 Athlone	YES	YES		YES	Fitzpatrick, L. (nd) An Account of the Graveyard and Gravestone Inscriptions: St. Mary's Church of Ireland, Athlone; Journal of the Association for the Preservation of the Memorials of the Dead in Ireland Vol 2, 227-32, 374-88, 557-61; Vol 3, 170-3, 346-9, 521-3; Vol 4, 135-7; Vol. 5 272, 485; Vol 6, 162-3; Burgess Papers NLI p. 5309, see p.x: J.S. Jolly 1896, Marsh's Library, Ms. Z3.3.1; refer also minor record in O'Brien, G. (1989) St. Mary's Parish, Athlone: A History. St. Mel's Diocesan Trust, Longford. Chapter 23 pp 202-206 notes on graveyards	イ ( r v F v F v 1 v ミ v !
13	Athlone and Bigmeadow	Obelisk; Burial Site Athlone (cemetery lane; rear of st peter's church)	N/a	15000396	RPS 072 Athlone				NO	None	
14	Athlone and Bigmeadow	Armorial plaques and cross slabs currently in Athlone Castle Museum & National Museum of Ireland, some of which have grave inscriptions	042043- & many				YES		YES	Bradley, J., Halpin, A., and King, H. 1985 Urban archaeological survey - county Westmeath. Unpublished report commissioned by the Office of Public Works, Dublin; English, N. W. 1974-5 The Burgess papers of Athlone. Journal of the Old Athlone Society 1 (4), 254-62; Fanning, T. and O hEailidhe, P. 1980 Some cross-inscribed slabs from the Irish Midlands. In H. Murtagh (ed.), Irish Midland studies: essays in commemoration of N.W. English, 5- 23. Athlone. Old Athlone Society; RMP Files.	ŀ
		1		1	I			1	1	1	L

Online
http://historicgraves.com/graveyard/ardnacrany-north/wm-acny
http://www.igp- web.com/IGPArchives/ire/westmeath/cemeteries/ardnurcher.txt
Athlone Memorials from various sources, transcribed by Jacque Liddiard
(note: beginning definately st. mary's athlone but unclear if other memorials are also recorded) http://www.igp- web.com/IGPArchives/ire/westmeath/cemeteries/athlone.txt; http://www.igp-
web.com/IGPArchives/ire/westmeath/cemeteries/athlone-cont.txt; http://www.igp- web.com/IGPArchives/ire/westmeath/cemeteries/athlone-page170- 173.txt; http://www.igp-
web.com/IGPArchives/ire/westmeath/cemeteries/athlone-page384- 388.txt; http://www.igp- web.com/IGPArchives/ire/westmeath/cemeteries/athlone-page557- 561.txt
https://www.archaeology.ie/archaeological-survey-ireland

REF	Townland	Names	RMP	NIAH	RPS	Мар	Photo	111.	Inscribed	Paper sources	C
15	Athlone and Bigmeadow	Convent cemetery athlone, Deer Park Road, Lyster Street, Athlone, County Westmeath	N/a	15000398	RPS 073 Athlone				NO	None	
16	Ballindurrow	Multyfarnham St Andrew's Church in ruins, old cemetery and note modern extension to east of old cemetery	WM006- 061001-				SOME		YES	Under Multyfarnham, St. Andrew's, in O Conlain, M. (2010) Inscriptions in Westmeath Churchyards, Part Two, Westmeath Archaeological and Historical Society; Journal of the Association for the Preservation of the Memorials of the Dead in Ireland Vol 1, 245, 512-3; Wallace, P (1984) Multyfarnham Parish History, Multyfarnham, 201-202. (notethe JAPMD and Wallace referces are combined for St. Andrews and the Rock Graveyard, as per Connell 2012). Possibly also under 'Multifernan' in JAPMDI Vol 2, 232-3; Vol 4, 488-9.	h w /i
17	Ballinkeeny or Mosstown	Burial Ground	WM024- 108						NO	None	
18	Ballybrennan	Burial Ground	WM032- 113						NO	None	T
19	Ballybrickoge	Rosemount; Ballybricoge; Kilcrumreragh; St Thomas RC Church	N/a	15403103	031-002				NO	None	
20	Ballycahillroe	Ballybrickoge graveyard	WM036- 013003-						NO	None	
21	Ballykilmore	Tyrrellspass Modern Cemetery	N/a						NO	None	T
22	Ballymore	Ballymore RC Church of the Holy Redeemer; Church of the Most Holy Redeemer	N/a	15315003	024-002				NO	None	
23	Ballymore	St. Owen's Col Church; old Church of Ireland; Ballymore; Site of medieval Church of St. Mary; Magan Family Mausoleum	WM024- 005001-	15315010	024-008				YES	O Conlain, M 2002 A Partial List of some Memorials in Westmeath Churchyards, 13 vol set; Journal of the Association for the Preservation of the Memorials of the Dead in Ireland, Vol 8, 443-8; Vol 13 (1910). See also RMP Files in Custom House for additional information on Mausoleum in graveyard WM024-005002-; Sheehan, J. (1996) Benath the Shadow of Uisneach: Ballymore and Boher, 421-64.	
24	Ballymorin	Almoritia Col St Nicholas	WM017- 100001-	15401725	017-022				YES	O Conlain, M. (2010) Inscriptions in Westmeath Churchyards, Part Two, Westmeath Archaeological and Historical Society.; Journal of the Association for the Preservation of the Memorials of the Dead in Ireland Vol 2, 680-2;	I
25	Ballynacliffy	Coolaleena	WM015- 013						NO	None	
26	Ballynacor	Bedlow/Bellew Armorial Plaque, Ballynacore bridge; Ballinacore Bridge	WM013- 063001-				YES		YES	In RMP Files inscription and photo; Journal of the Association for the Preservation of the Memorials of the Dead in Ireland Vol 1, 245; Vol 2 174; Vol 3 253.	
27	Balrath (Moycashel By.)	Balrath, Ballinagore; Toorlisnamore	WM032- 102	15403204	032-041				YES	O Conlain, M. (2010) Inscriptions in Westmeath Churchyards, Part Two, Westmeath Archaeological and Historical Society.	i h
28	Balreagh	Balreagh; Balreadh	WM013- 038001-						YES	O Conlain, M 2002 A Partial List of some Memorials in Westmeath Churchyards, 13 vol set	
29	Balreth South	Southill (Private)	N/a						NO	None	+
30	Baronstown Demesne	Kilbixy Church; Leper Hospital; Malone Mausoleum; St. Bigseach's Col Church	WM011- 040005-	15401103	011-023	YES			YES	Under Kilbixy, in O Conlain, M 2002 A Partial List of some Memorials in Westmeath Churchyards, 13 vol set; Westmeath Genealogy Project (1994) Kilbixy Graveyard Survey, Kilbixy, Ballinacargy ; Journal of the Association for the Preservation of the Memorials of the Dead in Ireland Vol 5, 114-9; 12, 124; Wallace, P. (2014) Ballynacarrigy, Sonna and Emper History, Heritage and Community. Uí Mac Uais Publications. Athlone.	
31	Barradrum	Streete; Street; St. Mary's Col; St. James Col	WM002- 028001-	15400201	002-001		SOME		YES	Under STREETE, in O Conlain, M 2002 A Partial List of some Memorials in Westmeath Churchyards, 13 vol set; Ffolliott, R. (1969) Some Monumental Inscriptions from Street, in Rioct na Mide Vol IV, No. 3, 28-9.	h v
32	Boherquill	Boherquill (old); St. Mary's RC Chapel; note Boherquill (new) graveyard to northeast		15400214	002-014		SOME		YES	O Conlain, M 2002 A Partial List of some Memorials in Westmeath Churchyards, 13 vol set	h v b h
33	Bracklin	Mausaleum 19th century; Bracklyn; Kilkenna; Fetherston-Haugh Family	N/a	15401406	014-020				YES	Under KILKENNA, in O Conlain, M 2002 A Partial List of some Memorials in Westmeath Churchyards, 13 vol set	

	Online
	http://www.igp-
	web.com/IGPArchives/ire/westmeath/photos/tombstones/1headstones
	/multyfarnham.txt
_	
I	
I	https://www.archaeology.ie/archaeological-survey-ireland
	http://www.igp-
	web.com/IGPArchives/ire/westmeath/photos/tombstones/1headstones
	/st-james-coi.htm http://www.igp-
	web.com/IGPArchives/ire/westmeath/photos/tombstones/westmeath-
	boherquill/index.html; and also under STREETE (a typo!) at
	http://www.igp-
	web.com/IGPArchives/ire/westmeath/photos/tombstones/1headstones
_	/streete.txt
-	

REF	Townland	Names	RMP	NIAH	RPS	Мар	Photo	III.	Inscribed	Paper sources	1
34	Bunown	Bunowen	WM022- 031003-						YES	O Conlain, M 2002 A Partial List of some Memorials in Westmeath Churchyards, 13 vol set; Journal of the Association for the Preservation of the Memorials of the Dead in Ireland Vol 4 (1900), 498-90	
35		Burial Ground at Carlanstown	WM001- 053						NO	None	
36	Carrick (Fartullagh By.)	Carrick	WM026- 083001-						YES	O Conlain, M 2002 A Partial List of some Memorials in Westmeath Churchyards, 13 vol set; Journal of the Association for the Preservation of the Memorials of the Dead in Ireland Vol 9 (1913-6) 555-6	
37	Carrick (Kilkenny West By.)	Relicnapastia	WM016- 025						NO	None	
38	Carrick (Kilkenny West By.)	Burial Ground at Carrick	WM016- 024001-						NO	None	
39		Burial Ground at Cartonstown	WM013- 064						NO	None	
40	Cartroncoragh	Drumraney (old); St. Enan's Monastery; Col	WM023- 040001-			YES	YES		YES	O Conlain, M 2002 A Partial List of some Memorials in Westmeath Churchyards, 13 vol set ; O Conlain, M. (2010) Inscriptions in Westmeath Churchyards, Part Two, Westmeath Archaeological and Historical Society.O Conlain, M 2002 A Partial List of some Memorials in Westmeath Churchyards, 13 vol set; Journal of the Association for the Preservation of the Memorials of the Dead in Ireland, Vol 4 (1900) 489; Vol 12 (1926-33) 122-3, 561-2.	1
41	Cartronkeel (Clonlonan By.)	Moate Quaker Cemetery; Friends Burial Ground	WM030- 113	15317050	030-040				YES	Cox. L. (1981) Moate, Co. Westmeath, Alfa Print, Athlone. appendix ix, p 230; Under MOATE (FRIENDS) in O Conlain, M 2002 A Partial List of some Memorials in Westmeath Churchyards, 13 vol set; Cox, L. Sheehan, J. & Tinsley, B. (1985) Moate Quaker Cemetery, Meath Historical Society, Occ. Paper No. 2, Oct 1985, Reprinted July 2000; Journal of the Association for the Preservation of the Memorials of the Dead in Ireland Vol 11,337-8	
42	Castlelost	Castlelost	WM033- 031001-						YES	O Conlain, M 2002 A Partial List of some Memorials in Westmeath Churchyards, 13 vol set; Journal of the Association for the Preservation of the Memorials of the Dead in Ireland Vol 9, 382-4	۲ ۱
43	Castlelost	Rochfortbridge; Convent of Mercy	N/a	15320009	033-007				NO	None	
44	Castletown	Castletown-geoghegan; St. Michael's Graveyard; Ballina Road	N/a	15318001	032-001				YES	Possibly recorded (could also be Abbey) in O Conlain, M 2002 A Partial List of some Memorials in Westmeath Churchyards, 13 vol set; O Conlain, M. (1996) Castlepollard Memorials: Some Memorials from Castlepollard Parish.	
45	Castletown (Moycashel By.)	Castletown-geoghegan Abbey; Main Street	WM032- 014002-	15318011	032-010				YES	Journal of the Association for the Preservation of the Memorials of the Dead in Ireland, Vol 1 (1888) 513-4; Vol 2 (1893) 371-3; Vol 4 (1900) 490; Vol 6 (1904-6) 163-614; O'Conlain (2009) says it is iscribed by Garvin, J (1994) however this was not checked or found; O Conlain, M 2002 A Partial List of some Memorials in Westmeath Churchyards, 13 vol set; O Conlain, M. (1996) Castlepollard Memorials: Some Memorials from Castlepollard Parish.	
46	Castletown Upp	Castletown; Castletown Lower; St Michael's RC Church	N/a	15400107	001-014				YES	Possibly Under Castletown, in in O Conlain, M. (1996) Castlepollard Memorials: Some Memorials from Castlepollard Parish.	
47		Clondone; Union Workhouse graveyard, delvin	N/a	15308016	014-014				NO	None	
48	Castletowndelvin	Delvin; Church of the Assumption	N/a	15308006	014-004		YES		YES	ONLINE	h v v v /
49	Castletowndelvin	Delvin; St Mary's Col	WM014- 003001-	15308008	014-006				YES	Under DELVIN in O Conlain, M 2002 A Partial List of some Memorials in Westmeath Churchyards, 13 vol set; Moore, B. & Kenny, M (1980) Headstones in St. Mary's Churchyard, Delvin; Irish Ancestor 14(1) (1982), 39-57; Journal of the Association for the Preservation of the Memorials of the Dead in Ireland Vol 7, 682.	1
50	Catherinestown	Kilronan Grave Yard (old) with new extension to south	WM026- 037003-						YES	Under Kilronan, in O Conlain, M 2002 A Partial List of some Memorials in Westmeath Churchyards, 13 vol set; Under Kilronan in O Conlain, M. (2010) Inscriptions in Westmeath Churchyards, Part Two, Westmeath Archaeological and Historical Society; Under Kilronan (New), in O Conlain, M. (2010) Inscriptions in Westmeath Churchyards, Part Two, Westmeath Archaeological and Historical Society.	
51		Church Island (Lough Owel)	WM012- 167001-						NO	None	

Online
http://drumraneyheritage.com/home/history-of-the-old-graveyard/ Excellent resource including map and searchable inscriptions, with photographs.
http://www.igp- web.com/IGPArchives/ire/westmeath/cemeteries/mullingar.htm
http://www.igp- web.com/IGPArchives/ire/westmeath/photos/tombstones/westmeath- delvin-church/index.html; and http://www.igp- web.com/IGPArchives/ire/westmeath/photos/tombstones/1headstones /carrick.txt; and then cemetery seperately recorded in 3 parts below that. Excellent record. Incomplete at http://www.from-ireland.net/free-gravestone-records- westmeath/

REF	Townland	Names	RMP	NIAH	RPS	Мар	Photo	) III.	Inscribed	Paper sources	(
52	Churchtown (Moygoish By.)	Churchtown/Ballynacargy; Emper Graveyard, Ballynacarrigy, County Westmeath' CHURCHTOWN td. Victorian tabernacle	WM010- 012001-	15401003	010-019				YES	O Conlain, M. (2010) Inscriptions in Westmeath Churchyards, Part Two, Westmeath Archaeological and Historical Society; Wallace, P. (2014) Ballynacarrigy, Sonna and Emper History, Heritage and Community. Uí Mac Uais Publications. Athlone.	
53	Churchtown (Rathconrath By.)	Churchtown Col Church; Ballinea	WM025- 011001-	15402511	025-010				YES	O Conlain, M. (2010) Inscriptions in Westmeath Churchyards, Part Two, Westmeath Archaeological and Historical Society.	
54	Clogher	St. Mary's, Church of the Immaculate Conception, Tang. St. Catherine's RC Church; WM-MARY		15401604	016-002				NO	Anon (nd) Travels Through Tang, Westmeath, Ireland. Muintir Tang, Tidy Towns Committee. Vers. 2.	
55	Clonaltra West	Clonaltra West (Baulin Stone)	WM036- 042006-						NO	None	t
56	Clonarney	Clonarney	WM009- 034003-						YES	O Conlain, M 2002 A Partial List of some Memorials in Westmeath Churchyards, 13 vol set	t
57	Clonfad (Fartullagh By.)	Clonfad (Dalystown)	WM032- 089001-						YES	O Conlain, M 2002 A Partial List of some Memorials in Westmeath Churchyards, 13 vol set; Journal of the Association for the Preservation of the Memorials of the Dead in Ireland Vol 10 (1918)	T
58	Clonkeen (Kilkenny West By.)	Temple Valley (old); Templevalley; WM-TVLY; Clonkeen; note new extension to the north	WM016- 004001-			YES	YES		YES	O Conlain, M. (2010) Inscriptions in Westmeath Churchyards, Part Two, Westmeath Archaeological and Historical Society.	ł
59	Clonlost	Clonlost	WM020- 038001-						YES	O Conlain, M 2002 A Partial List of some Memorials in Westmeath Churchyards, 13 vol set; Journal of the Association for the Preservation of the Memorials of the Dead in Ireland, Vol 1 (1888), 245; Vol 11 (1921-5) 476-8; Vol 12, 558-61	
60	Clonmellon	Clonmellon , St. John's (Col) Church	N/a	15306011	009-011		YES		YES	O Conlain, M 2002 A Partial List of some Memorials in Westmeath Churchyards, 13 vol set	ł v /
61	Cloonbonny	Cloonbonny; Clonbonny	WM029- 035001-						NO	None	
62	Collegeland	Lisahearin	WM029- 023						NO	None	T
63	Collinstown	Collinstown, St. Feighin's Col	N/a	15400801	008-016				YES	O Conlain, M 2002 A Partial List of some Memorials in Westmeath Churchyards, 13 vol set; O Conlain, M. (2010) Inscriptions in Westmeath Churchyards, Part Two, Westmeath Archaeological and Historical Society; Journal of the Association for the Preservation of the Memorials of the Dead in Ireland Vol 5 (1901) 273	
64	Collinstown	Collinstown St Mary's RC	N/a	15400802	008-017				NO	None	T
65	Coolamber	O'Reilly Private Burial Ground; Black	WM002- 037	15400217	002-017				YES	Anon. 1895 County Longford, Coolamber. Journal of the Association for the Preservation of the Memorials of the Dead in Ireland. Vol. 3, 106; Vol 10, 247; O Conlain, M 2002 A Partial List of some Memorials in Westmeath Churchyards, 13 vol set	
66	Coosan	Coosan; St. Kieran's Cemetery (modern)	N/a				SOME		YES	Minor recording in O'Brien, G. (1989) St. Mary's Parish, Athlone: A History. St. Mel's Diocesan Trust, Longford. Chapter 23 pp 202-206 notes on graveyards; Register of Interments 1968-2005, Mf., (WL).	
67	Corbetstown	Corbetstown; Corbettstown; Scarden	WM020- 049001-						YES	Under SCARDEN, in O Conlain, M 2002 A Partial List of some Memorials in Westmeath Churchyards, 13 vol set	1
68	Cornaher	Christ Church C of I, Rahinashurock	N/a	15403812	038-067				NO	None	t
69	Cornamagh	Cornamagh Modern Graveyard	N/a						YES	Minor recording in O'Brien, G. (1989) St. Mary's Parish, Athlone: A History. St. Mel's Diocesan Trust, Longford. Chapter 23 pp 202-206 notes on graveyards; Register of Interments 1871-2005, Mf., (WL); 1871-1901, NLI, p. 5309, BP.	l ł
70	Crosserdree	Crosserdree	WM013- 053001-						NO	None	T
71	Croughal	Croughal	WM025- 005006-						NO	None	

	Online
I	
	http://historicgraves.com/graveyard/st-mary-s-church-immaculate-
	conception/wm-mary. Inscriptions not up on website as of 06/07/2016 but pending.
	<u></u>
I	http://historicgraves.com/graveyard/templeavally/wm-tvly
	http://www.igp-
	web.com/IGPArchives/ire/westmeath/photos/tombstones/1headstones /clonmellon.htm; and http://www.igp-
	web.com/IGPArchives/ire/westmeath/photos/tombstones/1headstones
	/clonmellon-int.htm; plus photos of both
	Incomplete at http://www.igp-
	web.com/IGPArchives/ire/westmeath/photos/tombstones/1headstones
	/coosan.htm
	Incomplete at
	http://www.interment.net/data/ireland/westmeath/cornamagh/index.h
	tm
_	

REF	Townland	Names	RMP	NIAH	RPS	Мар	Photo	III.	Inscribed	Paper sources	1
72	Crowinstown Great		WM014-				YES		YES	O Conlain, M 2002 A Partial List of some Memorials in Westmeath Churchyards, 13 vol set	
			009								
											,
											1
73		0, ,	WM019-						YES	Under Kilbreeda, in O Conlain, M 2002 A Partial List of some Memorials in Westmeath Churchyards, 13 vol set	t
		, 0	036								
74		Well Cartoncoragh; Drumraney	N/a	15402304	023-002				NO	None	+
		(new graveyard); St Mary's									
		RC Church									
75	-	-	N/a						NO	None	t
76		Graveyard; Clonrelick Dysert Tola	WM013-						NO	None	+
/0	Dysart (Delvin Dy.)	-	030001-						NO		
			WM025-						YES	O Conlain, M 2002 A Partial List of some Memorials in Westmeath Churchyards, 13 vol set	
	By.) Edmondstown		110004- WM020-						NO	None	+
	(Farbill By.)		054001-								1
79	Enniscoffey rr Caran	Enniscoffey	WM026- 100003-						YES	O Conlain, M. (2010) Inscriptions in Westmeath Churchyards, Part Two, Westmeath Archaeological and Historical Society.	
80	Fassagh	Fassagh	WM030-						NO	None	t
04	E		087						VEC		+
81	Faughalstown	Faughalstown (Whitehall?)	045001-						YES	O Conlain, M. (1998) Memorials in Mayne and Faughalstown, Mayne Heritage Association	
		St. Mary's RC Church,	N/a	15400333	003-039				YES	O Conlain, M. (1998) Memorials in Mayne and Faughalstown, Mayne Heritage Association;	T
	11	Coole Nugent Armorial Plaque,	WM001-				YES		YES	Manning, C. 1997 The Bridge of Finnea and the Man Who Built It. Archaeology Ireland, 11, 1, 29-31. Wordwell.	ŀ
		<b>u</b>	052001-				-				
84	Finnea	Myles the Slasher	N/a	15301006	001-004				YES	Myles the Slasher monument, in O Conlain, M. (1996) Castlepollard Memorials: Some Memorials from	-
04		Monument, Finnea/Finea	IN/ d	15501000	001-004					Castlepollard Parish.	
05	<b>-</b>	Ch. Margula Churrada Eiraga	N1 /-	45204040	001.000		00145		VEC	Contracting the Characteristic Adv (4000C) Construction of the Contracting Contracting Construction Devices	-
85		St. Mary's Church, Finea; Finnea; Our Lady of the	N/a	15301010	001-008		SOME		YES	St. Mary's Church, in O Conlain, M. (1996) Castlepollard Memorials: Some Memorials from Castlepollard Parish.	
		Angels; Carrick									/
											1
86		<b>U</b> , , , ,	WM004- 035032-						YES	O Conlain, M 2002 A Partial List of some Memorials in Westmeath Churchyards, 13 vol set; Journal of the Association for the Preservation of the Memorials of the Dead in Ireland Vol 1, 508-11; Vol 2 373-4; Vol 4, 133-4,	ł
		med graveyard in north of	055052-							486-7; Vol 6 410.	V
		town)									
87	Fore	St. Mary's; St Feighin's RC	WM008-	15400803	008-018				YES	O Conlain, M 2002 A Partial List of some Memorials in Westmeath Churchyards, 13 vol set	+
-		(Church) graveyard of	097014-								ł
		WM008; new graveyard extension									ł
		extension									V
88	Foyran	,	WM001-						YES	O Conlain, M. (1996) Castlepollard Memorials: Some Memorials from Castlepollard Parish.	
89	Gallstown		042001- WM033-						YES	O Conlain, M 2002 A Partial List of some Memorials in Westmeath Churchyards, 13 vol set	╞
			072001-								-
90			WM012- 076001-	15401238	012-031				NO	None	
			570001-								
91			WM020-	15312011	020-011				YES	Under Killucan, St. Etchen's in O Conlain, M. (2010) Inscriptions in Westmeath Churchyards, Part Two,	[
		Rathwire; 'Ecthens' (sic, WM)	128001-							Westmeath Archaeological and Historical Society; O Conlain, M. & Cotter, J. (2008) Index to Burials at St. Etchen's Graveyard, Killucan.	
92	Glenidan	Excavation at site of Priory							NO	Cahill, M. and Sikora, M. (eds) 2011 Breaking ground, finding graves - reports on the excavations of burials by the	t
		at Glenidan	037							National Museum of Ireland, 1927-2006, 2 vols. Dublin. Wordwell Ltd. in association with the National Museum of Ireland; Refer NMS RMP file also for more information; refer NMI Topo file	
										יווע איז	

Online
http://www.igp-
web.com/IGPArchives/ire/westmeath/photos/tombstones/1headstones
/crowinstown.txt and photos at http://www.igp-
web.com/IGPArchives/ire/westmeath/photos/tombstones/crowinstown
/index.html
https://www.archaeology.ie/archaeological-survey-ireland
Under Carrick in http://www.igp-
web.com/IGPArchives/ire/westmeath/photos/tombstones/1headstones
/carrick.txt; possibly also recorded under FINEA at http://www.igp-
web.com/IGPArchives/ire/westmeath/photos/fineacem242gph.txt
http://www.interment.net/data/ireland/westmeath/oldfechin/fechins.h
tm; http://www.igp-
web.com/IGPArchives/ire/westmeath/cemeteries/st-feichin-old.txt
Incomplete at
http://www.interment.net/data/ireland/westmeath/newfechin/newfec
hin.htm; http://www.igp-
web.com/IGPArchives/ire/westmeath/cemeteries/st-feichin-new.txt

REF	Townland	Names	RMP	NIAH	RPS	Мар	Photo	III.	Inscribed	Paper sources
93	Gneevestown	Loughanavally; Loughnavalley; Loughnavally; Togherstown; RC Chapel; Church of the Assumption; note church is across the road from graveyard in Togherstown townland	WM025- 034	15402520	025-018				YES	Under LOUGHNAVALLY, St. Etchen's in O Conlain, M. (2010) Inscriptions in Westmeath Churchyards, Part Two, Westmeath Archaeological and Historical Society.
94	Grange Beg	0 0,	WM021- 008001-	15313007	021-005				YES	Under Kilcolumb, in O Conlain, M 2002 A Partial List of some Memorials in Westmeath Churchyards, 13 vol set; Swords, S. (2010) Headstones Kilcolumb Graveyard
95	Griffinstown	Church Griffinstown graveyard	WM027- 061001-			YES			YES	O Conlain, M 2002 A Partial List of some Memorials in Westmeath Churchyards, 13 vol set
96	Griffinstown	Excavation at site of ringfort at Griffinstown	WM025- 155						NO	Cahill, M. and Sikora, M. (eds) 2011 Breaking ground, finding graves - reports on the excavations of burials by the National Museum of Ireland, 1927-2006, 2 vols. Dublin. Wordwell Ltd. in association with the National Museum of Ireland; Refer NMS RMP file also for more information; refer NMI Topo file
97	Heathland	Wilson's Hospital, Multyfarnham	N/a	15401120	011-039				YES	Under Wilson's Hospital, in O Conlain, M. (2010) Inscriptions in Westmeath Churchyards, Part Two, Westmeath Archaeological and Historical Society.
98	Heathstown	St. Agnes; RC Church, Coralstown; Correlstown	N/a	15402705	027-020				YES	Under CORALSTOWN, in O Conlain, M. (2010) Inscriptions in Westmeath Churchyards, Part Two, Westmeath Archaeological and Historical Society.
99	Hopestown	Hopestown	WM018- 139001-						YES	O Conlain, M. (2010) Inscriptions in Westmeath Churchyards, Part Two, Westmeath Archaeological and Historical Society.; Small entry in Mullingar Library 'Hopestown Cemetery' - no inscriptions
100	Inchbofin	Lough Ree; Augustinian Church	WM015- 001001- & - -005						NO	None
101	Joanstown	St. Mary's RC Church; Rathowen	N/a	15303008	006-007				YES	Under RATHOWEN (ST MARY), in O Conlain, M 2002 A Partial List of some Memorials in Westmeath Churchyards, 13 vol set
102	Joristown Lower	Excavation at possible cemetery site at Joristown Lower	WM020- 139						NO	Cahill, M. and Sikora, M. (eds) 2011 Breaking ground, finding graves - reports on the excavations of burials by the National Museum of Ireland, 1927-2006, 2 vols. Dublin. Wordwell Ltd. in association with the National Museum of Ireland; Refer NMS RMP file also for more information; refer NMI Topo file
103	Kilbeg	Horseleap SS Peter and Paul's RC church	N/a	15403710	037-004				NO	None
104	Kilbeggan	Kilbeggan (Cof I) north; St.	WM038- 017013-			YES	YES		YES	O Conlain, M 2002 A Partial List of some Memorials in Westmeath Churchyards, 13 vol set; Callaghan (2016) St. Becan's Memorial Recording Project; O Conlain, M. (2010) Inscriptions in Westmeath Churchyards, Part Two, Westmeath Archaeological and Historical Society; Journal of the Association for the Preservation of the Memorials of the Dead in Ireland Vol 7, 191-2; 11, 336
105	Kilbeggan	Kilbeggan (old) southermost, with modern extension; Cistercian Abbey in ruins; Burying Ground; Relic; St. Beacan; St. James' Parish Church Kilbeggan	WM038- 017002-	15321030	038-028	YES			YES	Flynn, K. (nd) St. James' Parish, Kilbeggan: The Old Graveyard, Relic Cemetery.
106	Kilbeggan	Convent of Mercy, Dublin Road, Kilbeggan, County Westmeath, kilbeggan td	N/a	15321034	038-032				NO	None
107	Kilbrennan	Burial Ground at Kilbrennan, the 'chapel field', the 'mass bush'	WM033- 073						NO	RMP Files: 'In 2002 human bone was found during ploughing in a raised area of a field known locally as the 'chapel field'. This was found near the site of a whitethorn 'mass bush' (pers com. J. Carey, Rochfortbridge)'
108	Kilbride	Cooper Mausoleum;	WM033-	15403304					YES	Under Dunboden, in O Conlain, M 2002 A Partial List of some Memorials in Westmeath Churchyards, 13 vol set
109	Kilcleagh	Kilcleagh (old), and	011 WM036- 009001-						YES	Cox. L. (1981) Moate, Co. Westmeath, Alfa Print, Athlone, appendix ix, p 232,; Anon (nd) Ballyloughloe/Kilcleage: Inscriptions from 'Memorials of the Dead' (extract in Mullingar Library)

http://www.igp:         web.com//GPArchives/ire/westmeath/cemeteries/kilcolumb.txt		
http://www.igp: web.com//GPArchives/ire/westmeath/cemeteries/kilcolumb.txt		Online
http://www.igp: web.com/IGPArchives/ire/westmeath/cemeteries/kilcolumb.txt		
http://www.igp: web.com/IGPArchives/ire/westmeath/cemeteries/kilcolumb.txt		
http://www.igp: web.com//GPArchives/ire/westmeath/cemeteries/kilcolumb.txt		
http://www.igp: web.com/IGPArchives/ire/westmeath/cemeteries/kilcolumb.txt		
web.com/IGPArchives/ire/westmeath/cemeteries/kilcolumb.txt		http://www.igp-
		web.com/IGPArchives/ire/westmeath/cemeteries/kilcolumb.txt
	_	
	,	
	_	
	_	

REF	Townland	Names	RMP	NIAH	RPS	Мар	Photo	III.	Inscribed	Paper sources	
110	Kilcumny	Drumcree; Kilcumney	WM008- 096001-	15305011	008-010				YES	Under Drumcree Church, in O Conlain, M 2002 A Partial List of some Memorials in Westmeath Churchyards, 13 vol set; Journal of the Association for the Preservation of the Memorials of the Dead in Ireland Vol 5, 112-4;	
111	Kilcumreragh	Kilcumeragh	WM031-						YES	Family Vault inscribed in RMP file, Custom House, Dublin 1 O Conlain, M 2002 A Partial List of some Memorials in Westmeath Churchyards, 13 vol set; Murry, J. & Sheehan,	
			079001-							J. (1995) Rosemount Churches Past and Present, Moate, 86-205; ; Journal of the Association for the Preservation of the Memorials of the Dead in Ireland Vol 8, 637-641	ł
112	Kilkenny Abbey	Kilkenny West Col Church	WM023- 025001-	15402319	023-010				NO	None	
113	Kilkenny West	Burial Ground at Kilkenny West	WM023- 082						YES	O Conlain, M 2002 A Partial List of some Memorials in Westmeath Churchyards, 13 vol set; ; Journal of the Association for the Preservation of the Memorials of the Dead in Ireland Vol 4, 490; Vol 12, 314, 434-5	
114	Killadoughran	Killadoran	WM008- 090001-						YES	Under KILLADORAN, in O Conlain, M 2002 A Partial List of some Memorials in Westmeath Churchyards, 13 vol set	
115	Killagh	Killaugh	WM020- 025001-						YES	Under KILLAUGH, in O Conlain, M 2002 A Partial List of some Memorials in Westmeath Churchyards, 13 vol set; ; Journal of the Association for the Preservation of the Memorials of the Dead in Ireland Vol 1, 244	
116	Killahugh	Rathconrath; Glascarn	WM018- 102001-						YES	Under Rathconrath in O Conlain, M 2002 A Partial List of some Memorials in Westmeath Churchyards, 13 vol set; under RATHCONRATH in O Conlain, M. (2010) Inscriptions in Westmeath Churchyards, Part Two, Westmeath Archaeological and Historical Society; Journal of the Association for the Preservation of the Memorials of the Dead in Ireland Vol 2, 561; Vol 3, 526; Vol 4, 490-3	
117	Killarechurch	Kilare; Killare Church	WM024- 057001-						YES	Under KILLARE, in O Conlain, M 2002 A Partial List of some Memorials in Westmeath Churchyards, 13 vol set; ; Journal of the Association for the Preservation of the Memorials of the Dead in Ireland Vol 8, 180-1; Vol 12, 562	
118	Killinroan	No graves on this possible ecc. Site	WM030- 070001-						NO	None	T
119	Killomenaghan	Kilomenaghan; St. Monaghan's; Mianachan	WM035- 003001-						YES	Cox. L. (1981) Moate, Co. Westmeath, Alfa Print, Athlone, appendix ix, p 233	
120	Killulagh	Killulagh old graveyard; Mulchanstown; St. Mulchan's	WM013- 057001-						YES	Journal of the Association for the Preservation of the Memorials of the Dead in Ireland Vol 2, 374	
121	Killynan (Pratt)	Random discovery of human bones	WM020- 140						YES	No graves; Cahill, M. and Sikora, M. (eds) 2011 Breaking ground, finding graves - reports on the excavations of burials by the National Museum of Ireland, 1927-2006, 2 vols. Dublin. Wordwell Ltd. in association with the National Museum of Ireland.	
122	Kilmacnevan	Kilmacnevan	WM011- 115001-						YES	O Conlain, M 2002 A Partial List of some Memorials in Westmeath Churchyards, 13 vol set; O Conlain, M. (2010) Inscriptions in Westmeath Churchyards, Part Two, Westmeath Archaeological and Historical Society; Wallace, P. (2014) Ballynacarrigy, Sonna and Emper History, Heritage and Community. Uí Mac Uais Publications. Athlone.	
123	Kilmaglish	Kilmaglish	WM012- 122001-						YES	O Conlain, M 2002 A Partial List of some Memorials in Westmeath Churchyards, 13 vol set; O Conlain, M. (2010) Inscriptions in Westmeath Churchyards, Part Two, Westmeath Archaeological and Historical Society.	
124	Kilmore	Kilmore Graveyard	WM002- 015002-						NO	None	+
125	Kilnahinch	Monaster	WM030- 083						NO	None	T
126	Kilpatrick (Fore By.)	Kilpatrick	WM013- 002001-						YES	O Conlain, M 2002 A Partial List of some Memorials in Westmeath Churchyards, 13 vol set; Journal of the Association for the Preservation of the Memorials of the Dead in Ireland Vol 11, 337	T
127	Kilpatrick (Moyashel By.)	Charlesland; Kilpatrick Graveyard, near Kilpatrick House	WM025- 028001-						NO	None	

Online
Under Drumcree, in http://www.igp- web.com/IGPArchives/ire/westmeath/cemeteries/drumcree-page112- 114.txt
RMP file inscribed in online RMP file at https://www.archaeology.ie/archaeological-survey-ireland
https://www.archaeology.ie/archaeological-survey-ireland

REF T	ownland	Names	RMP	NIAH	RPS	Мар	Photo	III.	Inscribed	Paper sources	Online
	(ilpatrick (Moyashel By.)	19th century burial ground	WM019- 072						NO	None	
129 K	(iltoom	Kiltoom graveyard	WM007- 008001-						NO	None	
130 K	(innegad	Main Street, Kinnegad, County Westmeath; kinnegad td St. John the Baptist's Church of Ireland church, now demolished	N/a	15316002	027-007				YES	O Conlain, M. (2010) Inscriptions in Westmeath Churchyards, Part Two, Westmeath Archaeological and Historica Society.	I
131 K	Knock Killua	Knock Killua; Knockkillua; Killua Churchyard	WM009- 043001-	15400922	009-049				YES	Under KILLUA, in O Conlain, M 2002 A Partial List of some Memorials in Westmeath Churchyards, 13 vol set; French, N. (nd) Killua Churchyard, Clonmellon. County Westmeath Monumnetal Inscriptions	
132 K	Knockmant	Knockmant	WM027-						YES	O Conlain, M 2002 A Partial List of some Memorials in Westmeath Churchyards, 13 vol set	
133 L	abaun	Mount Temple; Ballyloughloe; Holy Trinity Cemetery; Fooran Well	009002- WM030- 045			YES	SOME		YES	Under BALLYLOUGHLOE, in O Conlain, M 2002 A Partial List of some Memorials in Westmeath Churchyards, 13 vol set; Under BALLYLOUGHLOE, in Anon (nd) Ballyloughloe/Kilcleage: Inscriptions from 'Memorials of the Dead' (extract in Mullingar Library); Under BALLYLOUGHLOE, in Journal of the Association for the Preservation of the Memorials of the Dead in Ireland, Vol III (1897) 523; Vol 11 (1921-5), 237-40, 335-6; Vol 12, 124-5. O Conlain (2009) states it is inscribed by Cox, L. (1972) in Irish Ancestor, Vol 2 - however this was not checked. Cox, L. (1972) Monumental Inscriptions from Mount Temple Churchyard, in The Irish Ancestor No. 2., 105-112.	Under Ballyloughloe in http:/ web.com/IGPArchives/ire/we /ballyloughloe.htm
134 L	ackan	Lacken	WM006- 037001-						YES	O Conlain, M 2002 A Partial List of some Memorials in Westmeath Churchyards, 13 vol set; Journal of the Association for the Preservation of the Memorials of the Dead in Ireland Vol 12, 314-7; Wallace, P (1984) Multyfarnham Parish History, Multyfarnham, 197.	
135 L	eny	Leney Col Church; Rathbennett	WM011- 028001-	15401116	011-036				YES	Under two entries (LENEY & LENEY CHURCH) O Conlain, M 2002 A Partial List of some Memorials in Westmeath Churchyards, 13 vol set; O Conlain, M. (2010) Inscriptions in Westmeath Churchyards, Part Two, Westmeath Archaeological and Historical Society; Journal of the Association for the Preservation of the Memorials of the Dead in Ireland Vol 11, 337; Wallace, P (1984) Multyfarnham Parish History, Multyfarnham, 197-201.	
136 L	ickbla	Lickblae; Lickblea; Lickleblea; Lickblay; Rathcreevagh	WM003- 038001-				SOME		YES	O Conlain, M. (1996) Castlepollard Memorials: Some Memorials from Castlepollard Parish; Journal of the Association for the Preservation of the Memorials of the Dead in Ireland Vol 12, 563	http://www.interment.net/d http://www.igp- web.com/IGPArchives/ire/we
137 L	oughstown	St. John's Church, Drumcree; Drumree (sic in O' Conlain)	N/a	15305012	008-011				YES	Under Drumree, in O Conlain, M. (2009) referring to an inscription of the graveystones by the author in 2010; and also under Drumree or Drumcree in Journal of the Association for the Preservation of the Memorials of the Dead in Ireland Vol 5 (1903)	
138 L	ynn	Lynn	WM026- 003001-			YES			YES	O Conlain, M 2002 A Partial List of some Memorials in Westmeath Churchyards, 13 vol set; Westmeath Genealogy Project (1992) Graveyard Survey Lynn Church (RC), Mullingar; Journal of the Association for the Preservation of the Memorials of the Dead in Ireland Vol 5, 486-9	
139 L	ynn	Excavation at site of monastery/castle at Lynn	WM026- 002002-						NO	Cahill, M. and Sikora, M. (eds) 2011 Breaking ground, finding graves - reports on the excavations of burials by the National Museum of Ireland, 1927-2006, 2 vols. Dublin. Wordwell Ltd. in association with the National Museum of Ireland; Refer NMS RMP file also for more information; refer NMI Topo file	
140 N	Marlinstown	Marlinstown (old), and new extension to west of old burying ground	WM019- 080						YES	O Conlain, M. (2010) Inscriptions in Westmeath Churchyards, Part Two, Westmeath Archaeological and Historica Society, 24-29	
141 N	Лаупе	Mayne (St. Nicholas?)	WM003- 083002-						YES	O Conlain, M. (1998) Memorials in Mayne and Faughalstown, Mayne Heritage Association; Journal of the Association for the Preservation of the Memorials of the Dead in Ireland Vol 5, 119-120	

	Online
listorical	
set;	
ds, 13 e Dead' of the ilain L.	Under Ballyloughloe in http://www.igp- web.com/IGPArchives/ire/westmeath/photos/tombstones/1headstones /ballyloughloe.htm
5	
tmeath eath f the	
2	http://www.interment.net/data/ireland/westmeath/lickbla/index.htm; http://www.igp- web.com/IGPArchives/ire/westmeath/photos/lickblay243gph.txt
010;	
of the	
ne	
ls by the useum	
listorical	
e	

REF	Townland	Names	RMP	NIAH	RPS	Мар	Photo	III.	Inscribed	Paper sources	C
142	Meedian	Meedin Parish Church	WM033- 040	15320012	033-010				NO	None	
143	Milltown	Milltown; St Mary's Church	N/a	15401736	017-033				YES	O Conlain, M. (2010) Inscriptions in Westmeath Churchyards, Part Two, Westmeath Archaeological and Historical Society.	
144	Milltown	Whitehall; St. Mary's RC Chapel	N/a	15400711	007-052				NO	None	
145	Milltown (Fartullagh By.)	Milltownpass; Cemetery SW of town	N/a				SOME		YES	ONLINE	h w /i
146	Milltown (Fore By.)	Burial Ground at Milltown	WM007- 051						NO	None	-
147	Moategranoge	St Mary's Col Church, Main Street Moate	N/a	15317018	030-011		SOME		YES	Under MOATE (CoI), in O Conlain, M 2002 A Partial List of some Memorials in Westmeath Churchyards, 13 vol set; Journal of the Association for the Preservation of the Memorials of the Dead in Ireland, Vol 11, 478-483; Cox. L. (1981) Moate, Co. Westmeath, Alfa Print, Athlone, appendix ix, p 231-2.	ht w /i
148	Moyvoughly	Old School; Moyvoylough	N/a						YES	O Conlain, M. (2010) Inscriptions in Westmeath Churchyards, Part Two, Westmeath Archaeological and Historical Society.	
149	Mullingar	Presbyterian Church, Castle Street, Friars Mill Road, Mullingar; 'Scot's Church'	N/a	15310137	019-130				YES	O Conlain, M. (2010) Inscriptions in Westmeath Churchyards, Part Two, Westmeath Archaeological and Historical Society; O Conlain, M. (2010) Inscriptions in Westmeath Churchyards, Part Two, Westmeath Archaeological and Historical Society	
150	Mullingar	Presentation Convent, next to Cathedral	N/a	15310157	019-148				YES	Under Presentation Convent, O Conlain, M. (2010) Inscriptions in Westmeath Churchyards, Part Two, Westmeath Archaeological and Historical Society; in O Conlain, M. (2010) Inscriptions in Westmeath Churchyards, Part Two, Westmeath Archaeological and Historical Society, under Cathedral Grounds Mullingar according to Connell (2012, 120) but not checked.	_
151	Mullingar	Mullingar All Saints; All Saint's; Col former St Mary's Priory; Church Avenue	WM019- 089017-	15310114	019-115	YES			YES	O Conlain, M 2002 A Partial List of some Memorials in Westmeath Churchyards, 13 vol set; Westmeath Genealogy Project (1991) Graveyard Survey: All Saints (Col), Mullingar; O Conlain, M. (2010) Inscriptions in Westmeath Churchyards, Part Two, Westmeath Archaeological and Historical Society. Journal of the Association for the Preservation of the Memorials of the Dead in Ireland Vol 9, 385-389; Vol 10, 248	h w
152	Mullingar	Loreto Convent, Longford Road, Mullingar, 20th century	N/a	15310153	019-145				NO	None	
153	Multyfarnham or Fearbranagh	Multyfarnham The Rock; Fearbranagh; Rock Cemetery; Donore Road, 1km east of Multyfarnham	N/a				SOME		YES	O Conlain, M. (2010) Inscriptions in Westmeath Churchyards, Part Two, Westmeath Archaeological and Historical Society; Journal of the Association for the Preservation of the Memorials of the Dead in Ireland Vol 1, 245, 512-3; Wallace, P (1984) Multyfarnham Parish History, Multyfarnham, 201-202. (notethe JAPMDI and Wallace referces are combined for St. Andrews and the Rock Graveyard, as per Connell 2012). Possibly also under 'Multifernan' in JAPMDI Vol 2, 232-3; Vol 4, 488-9.	w
154	Newtownlow	Newtownlow; Newtown; Newtown Fertullag; Newtown Fertullagh; Rahinashurock	WM038- 012001-	15403801	038-058	YES		YES	YES	O Conlain, M 2002 A Partial List of some Memorials in Westmeath Churchyards, 13 vol set; Flynn, K, Casey, J. & Kelly, M. (nd) Graveyard at Newtownlow, Graveyard Inscriptions; Flynn, K. & Kelly, M. (c. 2000) Newtown (Low) Graveyard, Tyrrellspass; O Conlain, M. (2010) Inscriptions in Westmeath Churchyards, Part Two, Westmeath Archaeological and Historical Society; Journal of the Association for the Preservation of the Memorials of the Dead in Ireland Vol 3, 524-6	_
155	Noughaval	Noughaval; WM-NHVL; Tang	WM016- 012001-			YES	YES		YES	O Conlain, M 2002 A Partial List of some Memorials in Westmeath Churchyards, 13 vol set; Journal of the Association for the Preservation of the Memorials of the Dead in Ireland Vol 12, 317-9; Vol 4, 489	h
156	Parsonstown	Taughmon; Taghmon RC Church	N/a	15401234	012-029				YES	Under TAGHMON, in O Conlain, M 2002 A Partial List of some Memorials in Westmeath Churchyards, 13 vol set; Journal of the Association for the Preservation of the Memorials of the Dead in Ireland Vol 12, 126-7	
157	Pass Of Kilbride	Pass of Kilbride	WM034- 002003-						YES	O Conlain, M. (2010) Inscriptions in Westmeath Churchyards, Part Two, Westmeath Archaeological and Historical Society.	
158	Piercefield or Templeoran	Templeoran	WM011- 099001-						YES	Wallace, P. (2014) <i>Ballynacarrigy, Sonna and Emper History, Heritage and Community</i> . Uí Mac Uais Publications. Athlone.	_
	Portlick	Bunown Col Church	N/a	15402214	022-028	1			NO	None	
160	Portlick	Portlick; Liss	WM022- 014						NO	None	
161	Portloman	Portloman Abbey	WM011- 145004-						YES	O Conlain, M 2002 A Partial List of some Memorials in Westmeath Churchyards, 13 vol set	-

	Online
_	
I	
	http://www.igp- web.com/IGPArchives/ire/westmeath/photos/tombstones/1headstones /milltownpass.htm
	http://www.igp- web.com/IGPArchives/ire/westmeath/photos/tombstones/1headstones /moate.htm
I	
I	
ı	
	http://www.igp- web.com/IGPArchives/ire/westmeath/cemeteries/mullingar.htm
;	http://www.igp- web.com/IGPArchives/ire/westmeath/photos/tombstones/1headstones /rock01.txt
	http://historicgraves.com/graveyard/noughaval/wm-nhvl

REF	Townland	Names	RMP	NIAH	RPS	Мар	Photo	III.	Inscribed	Paper sources	Online
162	Portnashangan	Portnashangan Abbey; Knockdrin	WM012- 086001-						YES	O Conlain, M 2002 A Partial List of some Memorials in Westmeath Churchyards, 13 vol set; O Conlain, M. (2010) Inscriptions in Westmeath Churchyards, Part Two, Westmeath Archaeological and Historical Society; Wallace, P (1984) Multyfarnham Parish History, Multyfarnham, 202.	
163	Raharney	St. Brigid's R.C. chapel	N/a	15313003	020-028				YES	O Conlain, M. (2010) Inscriptions in Westmeath Churchyards, Part Two, Westmeath Archaeological and Historical Society.	1
164	Raheen	Alone Alanna; Children's Burial ground in Stuart Griffith's field at Raheen.	WM024- 136						NO	None	
165	Rahugh	Rahugh Monastery; St. Hugh's; Rahue	WM038- 041001-						YES	O Conlain, M 2002 A Partial List of some Memorials in Westmeath Churchyards, 13 vol set; Bagnall, R. (1995) Headstone Inscriptions of St. Hugh's Cemetery, Rahugh; Journal of the Association for the Preservation of the Memorials of the Dead in Ireland Vol 3, 526-7	
166	Ranalagh	Ss Peter and Paul; St	N/a	15000012	RPS 006				YES	Journal of the Association for the Preservation of the Memorials of the Dead in Ireland Vol 4, 486; Burgess	
167	Rathaspick	Peters; Barrack Street Rathaspic; Rathaspick N	WM005-		Athlone				YES	Papers NLI p. 5309, see p.x: J.S. Jolly 1896, Marsh's Library, Ms. Z3.3.1 O Conlain, M 2002 A Partial List of some Memorials in Westmeath Churchyards, 13 vol set	
			008001-								
168	Rathconnell	Rathconnell	WM019- 041001-						YES	O Conlain, M. (2010) Inscriptions in Westmeath Churchyards, Part Two, Westmeath Archaeological and Historical Society.	
169	Rathgarve	Rathgarve	WM003- 068001-						YES	O Conlain, M. (1996) Castlepollard Memorials: Some Memorials from Castlepollard Parish; Journal of the Association for the Preservation of the Memorials of the Dead in Ireland Vol 5, 274	
170	Rathowen (Rathaspick pa)	St. Thomas' Church (Col); Rathaspic Parish Church	N/a	15303006	006-005		SOME		YES	O Conlain, M 2002 A Partial List of some Memorials in Westmeath Churchyards, 13 vol set; Journal of the Association for the Preservation of the Memorials of the Dead in Ireland Vol 12, 563-4	http://www.igp- web.com/IGPArchives/ire/ coi/index.html and http:// web.com/IGPArchives/ire/ /rathowen.txt
171	Rathwire Lower	Rathwire St Josephs	N/a	15312031	020-024				YES	O Conlain, M. (2010) Inscriptions in Westmeath Churchyards, Part Two, Westmeath Archaeological and Historical Society.	
172	Rathwire Upper	Killucan Presbyterian	N/a	15312019	020-018				YES	Under Killucan Presbyterian Church, in O Conlain, M. (2010) Inscriptions in Westmeath Churchyards, Part Two,	
173	Rattin	Church Clonfad 2 (Kinnegad)	WM027- 066001-						YES	Westmeath Archaeological and Historical Society.         Under Clonfad (Killucan) in Journal of the Association for the Preservation of the Memorials of the Dead in         Ireland Vol 10, 247; also under Clonfad in O Conlain, M 2002 A Partial List of some Memorials in Westmeath         Churchyards, 13 vol set (Connell 2012, 121).	
174	Relick (Longworth)	Relic/Ballynacargy; Piercetown	WM017- 005003-						YES	O Conlain, M 2002 A Partial List of some Memorials in Westmeath Churchyards, 13 vol set; O Conlain, M. (2010) Inscriptions in Westmeath Churchyards, Part Two, Westmeath Archaeological and Historical Society.	
175	Reynella	Cooke Mausaleum, St. John the Baptist's Church of Ireland church; 'Killyanan'	N/a	15401309	013-007				YES	O Conlain, M. (2010) Inscriptions in Westmeath Churchyards, Part Two, Westmeath Archaeological and Historical Society.	1
176	Robinstown (Levinge)	Ballyglass; New Cemetery, Longford Road; Mullingar Town Cemetery; Robinstown (Delvin by)	N/a	15309010	019-010				YES	Register of Interments in Ballyglass Cemetery 24.03.1891-03.03.1911, Microfilm (Mf)	Westmeath CC initiative, n http://www.advertiser.ie/r compiled-for-ballyglass-cer
177	Robinstown (Levinge)	Union Workhouse graveyard; Outside Mullingar; Famine; Robinstown (Delvin by)	N/a	15309019	019-019				YES	Under Mullingar Famine Graveyard, in O Conlain, M. (2010) Inscriptions in Westmeath Churchyards, Part Two, Westmeath Archaeological and Historical Society.	
178	Rochford Demesne	Moylisker Col; Moyliskar	N/a	15402618	026-016				YES	Under MOYLISCAR, in O Conlain, M 2002 A Partial List of some Memorials in Westmeath Churchyards, 13 vol set; Journal of the Association for the Preservation of the Memorials of the Dead in Ireland Vol 9, 557; mixed up with Anneville possibly in O Conlain M. 2009	
179	Russagh	Russagh	WM006- 062001-				SOME		YES	O Conlain, M 2002 A Partial List of some Memorials in Westmeath Churchyards, 13 vol set	Incomplete at http://www web.com/IGPArchives/ire/ /russagh.htm
180	Simonstown	Burial Ground at	WM018-						NO	None	
181	(Rathconrath By.) Sonna Demesne	Simonstown Sonna RC Church, Ballynacargy, Johnstown	061 N/a	15401827	018-025				YES	Wallace, P. (2014) Ballynacarrigy, Sonna and Emper History, Heritage and Community . Uí Mac Uais Publications. Athlone.	

	Online
	Online
Conlain, M. (2010)	
Society; Wallace, P	
lagical and Historical	
logical and Historical	
agnall, R. (1995)	
eservation of the	
, 486; Burgess	
logical and Historical	
ournal of the	
ournal of the	http://www.igp-
	web.com/IGPArchives/ire/westmeath/photos/tombstones/rathowen-
	coi/index.html and http://www.igp-
	web.com/IGPArchives/ire/westmeath/photos/tombstones/1headstones
	/rathowen.txt
logical and Historical	
chyards, Part Two,	
()) <b>D</b>	
of the Dead in	
s in Westmeath	
Conlain, M. (2010)	
Society.	
society.	
logical and Historical	
	Westmeath CC initiative, not yet published, however see
	http://www.advertiser.ie/mullingar/article/58340/over-14000-records-
	compiled-for-ballyglass-cemetery
hyards, Part Two,	
,,	
rchyards, 13 vol set;	
, 557; mixed up with	
	Incomplete at http://www.igp-
	web.com/IGPArchives/ire/westmeath/photos/tombstones/1headstones
	/russagh.htm
ac Uais Publications.	

REF	Townland	Names	RMP	NIAH	RPS	Мар	Photo	III.	Inscribed	Paper sources	C
182	South Hill (Southhill)	South Hill Convent Burial Ground; St Mary's Hospital; Southill	N/a	15401401	014-016				YES	O Conlain, M. (2010) Inscriptions in Westmeath Churchyards, Part Two, Westmeath Archaeological and Historical Society.	
183	Springfield Or Spittlefield	Hospitalers?	WM019- 092						NO	None	
	Stonehall	St John The Baptist Church	N/a	15401231	012-027				YES	O Conlain, M 2002 A Partial List of some Memorials in Westmeath Churchyards, 13 vol set; Journal of the Association for the Preservation of the Memorials of the Dead in Ireland Vol 11, 241-5; Wallace, P (1984) Multyfarnham Parish History, Multyfarnham, 202-3.	
185	Taghboyne	Taughboyne; Teaghboyne; Teaghboyan; Teaghbogan; Teaghboyan							YES	Under TEAGHBOYAN, in O Conlain, M 2002 A Partial List of some Memorials in Westmeath Churchyards, 13 vol set	
186	Temple Patrick	Templepatrick	WM017- 061001-						YES	O Conlain, M 2002 A Partial List of some Memorials in Westmeath Churchyards, 13 vol set; Cormack, A.S. (nd) Graveyard Inscriptions, Templepatrick, Moyvore	
187	Templeoran North	Templeoran	WM033- 052001-	_	_				YES	O Conlain, M 2002 A Partial List of some Memorials in Westmeath Churchyards, 13 vol set; O Conlain, M. (2010) Inscriptions in Westmeath Churchyards, Part Two, Westmeath Archaeological and Historical Society.	
188	Tevrin	Turin RC Church	N/a	15401307					YES	ONLINE	In ht ht
189	Toberaquill	Tobernaquill churchyard	WM012- 180002-						NO	None	
190	Toberclare	Tubberclair; Toberclair; Toberclare; Tubberclare Church; St. Mary's RC Chapel	N/a	15402221	022-035				YES	Under TUBBERCLARE in O Conlain, M. (2010) Inscriptions in Westmeath Churchyards, Part Two, Westmeath Archaeological and Historical Society.	
191	Townparks (Castepollard)	Castlepollard; St. Michael's RC Church, Church Street, C19th. Note St Michael's Cemetery is further along road out of town on the left	N/a	15302022	007-019				YES	Under St. Michael's (RC) in O Conlain, M. (1996) Castlepollard Memorials: Some Memorials from Castlepollard Parish; Journal of the Association for the Preservation of the Memorials of the Dead in Ireland Vol 4, 486, 494-7; Vol 5, 274 (combined ref for all Castlepollard graveyards in O Connel 2012, 120)	St h
192	Townparks (Castepollard)	Castlepollard ; St Michael's Col Church, The Square	N/a	15302036	007-027				YES	Under St. Michael's (CoI) in O Conlain, M. (1996) Castlepollard Memorials: Some Memorials from Castlepollard Parish; Journal of the Association for the Preservation of the Memorials of the Dead in Ireland Vol 4, 486, 494-7; Vol 5, 274 (combined ref for all Castlepollard graveyards in O Connel 2012, 120)	
193	Townparks (Castepollard)	Castlepollard; Kilfree; Killafree ruined church, Church Lane	WM003- 096001-	15302027	003-006		SOME		YES	Under KILAFREE in O Conlain, M. (1996) Castlepollard Memorials: Some Memorials from Castlepollard Parish; Journal of the Association for the Preservation of the Memorials of the Dead in Ireland Vol 4, 486, 494-7; Vol 5, 274 (combined ref for all Castlepollard graveyards in O Connel 2012, 120)	U ht w ki w /i
194	Tristernagh	Templecross Church,Tristernagh; Armorial Plaque	WM011- 051001-	15401112	011-032	YES		SOM E	YES	Under TEMPLECROSS, in O Conlain, M 2002 A Partial List of some Memorials in Westmeath Churchyards, 13 vol set; Westmeath Genealogy Project (1990s) Templecross Graveyard Survery, Tristernagh, Ballinacargy; Brewer, J.N. 1825-6 The beauties of Ireland: being the original delineations, topographical, historical and biographical of each county, 2 vols. London. Sherwood, Jones and Co.; Woods, J. (ed.) 1907 Annals of Westmeath ancient and modern. Dublin. Sealy, Bryers & Walker; Journal of the Association for the Preservation of the Memorials of the Dead in Ireland Vol 5, 115-9; Vol 6, 609-10; Wallace, P. (2014) Ballynacarrigy, Sonnaa nd Emper History, Heritage and Community. Uí Mac Uais Publications. Athlone.	ht
195	Tristernagh Demesne	Augustinian Abbey	WM011- 053001-						NO	None	
196	Tuitestown (Moyashel By.)	Kenny Church (ruined)	WM018- 115001-						YES	Under KENNY, O Conlain, M 2002 A Partial List of some Memorials in Westmeath Churchyards, 13 vol set; Under KENNY in O Conlain, M. (2010) Inscriptions in Westmeath Churchyards, Part Two, Westmeath Archaeological and Historical Society.	

Incomplete at
http://www.interment.net/data/ireland/westmeath/turin/turin.htm and
http://www.igp-web.com/IGPArchives/ire/westmeath/cemeteries/turin- cem.txt
cem.txt
St Michael's cemetery (down the road from church) at
http://www.interment.net/data/ireland/westmeath/stmike/index.htm
Under Killafree at
http://www.interment.net/data/ireland/westmeath/killafree/killafree.ht
http://www.interment.net/data/ireland/westmeath/killafree/killafree.ht m; under PLUNKETT in http://www.igp-
http://www.interment.net/data/ireland/westmeath/killafree/killafree.ht m; under PLUNKETT in http://www.igp- web.com/IGPArchives/ire/westmeath/photos/tombstones/castlepollard
http://www.interment.net/data/ireland/westmeath/killafree/killafree.ht m; under PLUNKETT in http://www.igp- web.com/IGPArchives/ire/westmeath/photos/tombstones/castlepollard kil/plunkett1509gph.txt; images at http://www.igp-
http://www.interment.net/data/ireland/westmeath/killafree/killafree.ht m; under PLUNKETT in http://www.igp- web.com/IGPArchives/ire/westmeath/photos/tombstones/castlepollard kil/plunkett1509gph.txt; images at http://www.igp- web.com/IGPArchives/ire/westmeath/photos/tombstones/crowinstown
http://www.interment.net/data/ireland/westmeath/killafree/killafree.ht m; under PLUNKETT in http://www.igp- web.com/IGPArchives/ire/westmeath/photos/tombstones/castlepollard kil/plunkett1509gph.txt; images at http://www.igp-
http://www.interment.net/data/ireland/westmeath/killafree/killafree.ht m; under PLUNKETT in http://www.igp- web.com/IGPArchives/ire/westmeath/photos/tombstones/castlepollard kil/plunkett1509gph.txt; images at http://www.igp- web.com/IGPArchives/ire/westmeath/photos/tombstones/crowinstown /index.html
http://www.interment.net/data/ireland/westmeath/killafree/killafree.ht m; under PLUNKETT in http://www.igp- web.com/IGPArchives/ire/westmeath/photos/tombstones/castlepollard kil/plunkett1509gph.txt; images at http://www.igp- web.com/IGPArchives/ire/westmeath/photos/tombstones/crowinstown
http://www.interment.net/data/ireland/westmeath/killafree/killafree.ht m; under PLUNKETT in http://www.igp- web.com/IGPArchives/ire/westmeath/photos/tombstones/castlepollard kil/plunkett1509gph.txt; images at http://www.igp- web.com/IGPArchives/ire/westmeath/photos/tombstones/crowinstown /index.html
http://www.interment.net/data/ireland/westmeath/killafree/killafree.ht m; under PLUNKETT in http://www.igp- web.com/IGPArchives/ire/westmeath/photos/tombstones/castlepollard kil/plunkett1509gph.txt; images at http://www.igp- web.com/IGPArchives/ire/westmeath/photos/tombstones/crowinstown /index.html
http://www.interment.net/data/ireland/westmeath/killafree/killafree.ht m; under PLUNKETT in http://www.igp- web.com/IGPArchives/ire/westmeath/photos/tombstones/castlepollard kil/plunkett1509gph.txt; images at http://www.igp- web.com/IGPArchives/ire/westmeath/photos/tombstones/crowinstown /index.html
http://www.interment.net/data/ireland/westmeath/killafree/killafree.ht m; under PLUNKETT in http://www.igp- web.com/IGPArchives/ire/westmeath/photos/tombstones/castlepollard kil/plunkett1509gph.txt; images at http://www.igp- web.com/IGPArchives/ire/westmeath/photos/tombstones/crowinstown /index.html
http://www.interment.net/data/ireland/westmeath/killafree/killafree.ht m; under PLUNKETT in http://www.igp- web.com/IGPArchives/ire/westmeath/photos/tombstones/castlepollard kil/plunkett1509gph.txt; images at http://www.igp- web.com/IGPArchives/ire/westmeath/photos/tombstones/crowinstown /index.html
http://www.interment.net/data/ireland/westmeath/killafree/killafree.ht m; under PLUNKETT in http://www.igp- web.com/IGPArchives/ire/westmeath/photos/tombstones/castlepollard kil/plunkett1509gph.txt; images at http://www.igp- web.com/IGPArchives/ire/westmeath/photos/tombstones/crowinstown /index.html
http://www.interment.net/data/ireland/westmeath/killafree/killafree.ht m; under PLUNKETT in http://www.igp- web.com/IGPArchives/ire/westmeath/photos/tombstones/castlepollard kil/plunkett1509gph.txt; images at http://www.igp- web.com/IGPArchives/ire/westmeath/photos/tombstones/crowinstown /index.html
http://www.interment.net/data/ireland/westmeath/killafree/killafree.ht m; under PLUNKETT in http://www.igp- web.com/IGPArchives/ire/westmeath/photos/tombstones/castlepollard kil/plunkett1509gph.txt; images at http://www.igp- web.com/IGPArchives/ire/westmeath/photos/tombstones/crowinstown /index.html
http://www.interment.net/data/ireland/westmeath/killafree/killafree.ht m; under PLUNKETT in http://www.igp- web.com/IGPArchives/ire/westmeath/photos/tombstones/castlepollard kil/plunkett1509gph.txt; images at http://www.igp- web.com/IGPArchives/ire/westmeath/photos/tombstones/crowinstown /index.html

REF	Townland	Names	RMP	NIAH	RPS	Мар	Photo	111.	Inscribed	Paper sources	Online
197	Turbotstown	Coole, St Marys RC Church	N/a	15400333	003-039				YES	O Conlain, M. (1998) Memorials in Mayne and Faughalstown, Mayne Heritage Association; Memorials at Turbotstown House private chapel to DEASE family also recorded in O Conlain, M. (1998) Memorials in Mayne and Faughalstown, Mayne Heritage Association	
198	Tyfarnham	Tyfarnham Churchyard	WM012- 003001-						NO	None	
199	Tyrrellspass	St. Sinian's Tyrrellspass C of I, Tyrell's Pass	N/a	15322026	039-020	YES			YES	O Conlain, M 2002 A Partial List of some Memorials in Westmeath Churchyards, 13 vol set; Poynton. M. and O'Neill, T. (nd) Headstone Inscriptions. Catalogue. St. Sinian's Churchyard, Tyrrellspass.; Journal of the Association for the Preservation of the Memorials of the Dead in Ireland Vol 11, 344-5; under Ballykilmore in O Conlain 2009	
200	Ushnagh Hill	Ushnagh Hill archaeological site	WM024- 064001-						NO	None	
201	Walshestown North & Slanemore	Walshestown (new); 'Mountain Chapel' OS map (sic?); Note graveyard extends into Slane More td.	N/a	15401817	018-016				YES	O Conlain, M. (2006) Memorial Inscriptions: Walshestown Churchyard; Walshestown Churchyard Book Intro (Melanie McQuade)	
202	Whitewell (Kilbride)	Kilbride (Dunbode Est); Kilbride-Pace? Kilbride- Pilate? One graveslab moved To Kilbride, just outside graveyard.	WM033- 008001-						NO	None	
203	Williamstown (Rochford)	Killulagh new graveyard; St. John the Baptist RC Church; St. Livinius; St. Livinus	WM013- 057003-	15401313	013-012	SOM E	SOME		YES	Under KILLULAGH, in O Conlain, M 2002 A Partial List of some Memorials in Westmeath Churchyards, 13 vol set; in Reilly, F. W. (2014) Graveyard Inscriptions: Killulagh Cemetery, adjoining St. Livinus Church, Killulagh, Delvin; Journal of the Association for the Preservation of the Memorials of the Dead in Ireland Vol 1, 245; Vol 2, 374; Vo 7, 192, 682-3; O'Connell (2012) says to 'see also St. Mulchan's' in her entry for Killulagh of Castletowndelvin Parish, perhaps referring to the older graveyard in Killulagh townland (refer that entry).	web.com/IGPArchives/ire/westme

	Online
ssociation; Memorials at A. (1998) Memorials in Mayne	
13 vol set; Poynton. M. and Ispass.; Journal of the 344-5; under Ballykilmore in O	
own Churchyard Book Intro	
vinus Church, Killulagh, Delvin;	http://www.igp- web.com/IGPArchives/ire/westmeath/photos/tombstones/1headstones /killulagh.txt; and photos