




# **SAUVIE ISLAND**& MULTNOMAH CHANNEL BOTTOMLANDS CONSERVATION OPPORTUNITIES:

A Resource for Landowners & Land Managers



# **SAUVIE ISLAND**& MULTNOMAH CHANNEL BOTTOMLANDS CONSERVATION OPPORTUNITIES:

A Resource for Landowners & Land Managers

# Acknowledgements

#### **FUNDING**

West Multnomah Soil & Water Conservation District
The Wetlands Conservancy

#### **AUTHORS**

Jane Hartline, Sauvie Island Habitat Partnership Pat Welle, Scappoose Bay Watershed Council

#### **EDITORS**

Kammy Kern-Korot, West Multnomah Soil & Water Conservation District Carolyn Lindberg, West Multnomah Soil & Water Conservation District

#### MAPS/GIS WORK

Jane Rombouts, The Wetlands Conservancy
Pat Welle, Scappoose Bay Watershed Council

#### **CONTRIBUTORS**

Susan Barnes, Oregon Department of Fish and Wildlife
John Christy, Wetlands Ecologist
Michelle Delepine, West Multnomah Soil & Water Conservation District
Scott Gall, West Multnomah Soil & Water Conservation District

Mark Greenfield, Audubon Society of Portland

Chris Hein, Bat Conservation International

Tom Josephson, Columbia River Estuary Study Taskforce

Esther Lev, The Wetlands Conservancy

Mark Nebeker, Oregon Department of Fish and Wildlife

Jennifer Ringo, Oregon Department of Fish and Wildlife

Liz Ruther, formerly of Oregon Department of Fish and Wildlife

#### **PHOTO**

Jane Hartline, Sauvie Island Habitat Partnership
Pat Welle, Scappoose Bay Watershed Council
US Fish and Wildlife National Digital Library
West Multnomah Soil & Water Conservation District

#### **GRAPHIC DESIGN**

Elena Cronin, Elena Cronin Design

#### **RECOMMENDED CITATION**

WMSWCD, 2018. Sauvie Island & Multnomah Channel Bottomlands Conservation Opportunities: A Resource for Landowners and Land Managers

Sauvie Island Habitat Partnership

Scappoose Bay Watershed Council

West Multnomah Soil & Water Conservation District

The Wetlands Conservancy

## COPYRIGHT

This open source publication may be reproduced and used with attribution and permission by contacting Jane Hartline, sauviehabitats (at) gmail.com.

#### **COVER PHOTO**

Camas, the Western meadowlark – our state bird, and Oregon white oaks are all iconic species for Sauvie Island and the Multnomah Channel Bottomlands.













| INTRODUCTION AND PURPOSE 4   |   |
|--|---|
| SAUVIE ISLAND AND MULTNOMAH CHANNEL BOTTOMLANDS                                |   |
| SAUVIE ISLAND'S PAST – HOW IT SHAPES THE PRESENT                               |   |
| Island Formation and Historic Flooding 5                                       |   |
|  | ) |
| Native-American and Early Euro-American Settlers                               | 3 |
|  |   |
| HISTORIC AND CURRENT CONDITIONS; SIGNIFICANT CHANGES                           |   |
| Ownership and Land Use Patterns 10   |   |
| Private Land Ownership 11  |   |
| Sauvie Island Wildlife Area  |   |
| Other Public Lands   |   |
| Soils and Geology 13   |   |
| Soil Types Within the Plan Area  |   |
| Hydrology and Water Quality  |   |
| Hydrology on Sauvie Island   |   |
| Sauvie Island Drainage and Irrigation District (SIDIC)                         |   |
| Hydrology on the Western Lowlands  | 7 |
| Water Quality on Sauvie Island   | 3 |
| Water Quality in Scappoose Bay, the Bottomlands and along Multnomah Channel 18 | 3 |
| Plant Communities (Land Cover) 20  |   |
| Plant Community Descriptions 2   |   |
| Wildlife 24  |   |
| Conservation Projects 25   |   |
| Sauvie Island Rural Area Plan  |   |
| and Zoning   |   |

| CONSERVATION OPPORTUNITIES        | 3        |
|-----------------------------------|----------|
| Native Vegetation                 | 3        |
| Invasive Species                  | 3        |
| Oak Savannah and Woodland         | 3        |
| Riparian Buffers and Canals       | 3        |
| Hedgerows                         | 3        |
| Grasslands                        | 3        |
| Pollinator Habitat                | <b>4</b> |
| Wetland and Aquatic Habitat       | 4        |
| Water Quality                     | 4        |
| Soil Health and Diversity         | 4        |
| Community Science                 | 4        |
| Land Use Planning                 | 4        |
| Sturgeon Lake Restoration         | 5        |
| APPENDIX I: WILDLIFE              | 5        |
| APPENDIX 2: PLANT SPECIES         | 5        |
| APPENDIX 3: SPECIES OF CONCERN    | <b>7</b> |
| APPENDIX 4: INVASIVE SPECIES      | 9        |
| APPENDIX 5: PLANT COMMUNITIES     | 9        |
| APPENDIX 6: CONSERVATION PROJECTS | 10       |
| REFERENCES                        | 10       |
| RESOURCES                         | 10       |
| ACRONYMS USED IN THIS DOCUMENT    | 10       |
|                                   | 🛮 🛡      |

# **INTRODUCTION AND PURPOSE**

auvie Island and the surrounding bottomlands are home to a vibrant farming and residential community, plus large public wildlife and recreation areas, that all benefit from rich natural resources. The area was once a vast complex of wetlands and prairies with pockets of mostly deciduous forests and savannahs. Although the hydrology and geographical features have been greatly altered by dams, dikes, agriculture and invasive species, the area still provides habitat to an amazing diversity of waterfowl, songbirds and other wildlife. These wild lands provide beauty and a place of respite for residents as well as urban visitors.

Recognizing this area as the treasure it is, and realizing the importance of maintaining and improving its natural assets, multiple agencies as well as many private landowners have engaged in conservation and restoration practices.

This Conservation Opportunities document shares information pulled together from the combined knowledge of many scientists and ecology professionals as well as the knowledge of residents working the land. It catalogs the natural assets of the area and most importantly, intends to inform and inspire future conservation and restoration efforts.

The document was authored by Sauvie Island Habitat Partnership, Scappoose Bay Watershed Council, West Multnomah Soil & Water Conservation District and The Wetlands Conservancy. Other partners include Oregon Department of Fish and Wildlife, Sauvie Island Drainage Improvement Company, Natural Resources Conservation Service and Metro.

# Goals of this document are to:

## Inform

Provide detailed information on the unique ecological features of the area, its landscape history, current land uses, ongoing conservation efforts and those involved in them; catalog its natural assets and assemble information useful to agencies, organizations and landowners involved in conservation efforts; identify potential threats and promote understanding of the ecological importance of conservation efforts.

# Identify Opportunity

Describe and prioritize conservation opportunities in terms of ecological importance, landscape location (including proximity to related habitats), likelihood for success and other relevant conservation actions.

## Inspire

Outline conservation opportunities to enlist landowners, agency land managers, conservation organizations and others to continue to provide stewardship and enhance the conservation values of the area; promote cooperation on these efforts and sharing of information.

#### **Implement**

Lay out a blueprint for conservation projects to be accomplished by multiple agencies, organizations and landowners, along with monitoring actions to objectively measure environmental changes.





# **SAUVIE ISLAND AND MULTNOMAH CHANNEL BOTTOMLANDS**

The conservation opportunities laid out in this document encompass all of Sauvie Island, plus the low-lying mainland areas that run the length of Sauvie Island, between Highway 30 and Multnomah Channel. For the purposes of this document, this area will be called the Plan Area. The Plan Area includes portions of land west of Scappoose Bay, north to St. Helens and south to Miller Creek near Harborton Road (Figure 1 -Plan Area Map), the base of the Tualatin Mountains on the east side, and the Scappoose Bay Bottomlands.

The Plan Area was selected due to the unique qualities of Sauvie Island and the physical, biological and hydrologic similarity of the included lowlands on the mainland. The Plan Area boundary nearly follows the Oregon side of the floodplain area of Hydrogeomorphic Reach F, as defined in Columbia River Ecosystem Classification – Concept and Application (Simenstad, 2011). This "Middle Tidal Floodplain Basin" of the Columbia River Estuary (CRE) is the widest floodplain reach of the upper CRE and is characterized by wetlands, circuitous sloughs and seasonal ponds within barand-swale deposits, terraces and rocky outcroppings.

Sauvie Island takes up the largest portion of the Plan Area. It holds significance in terms of history, culture, and natural

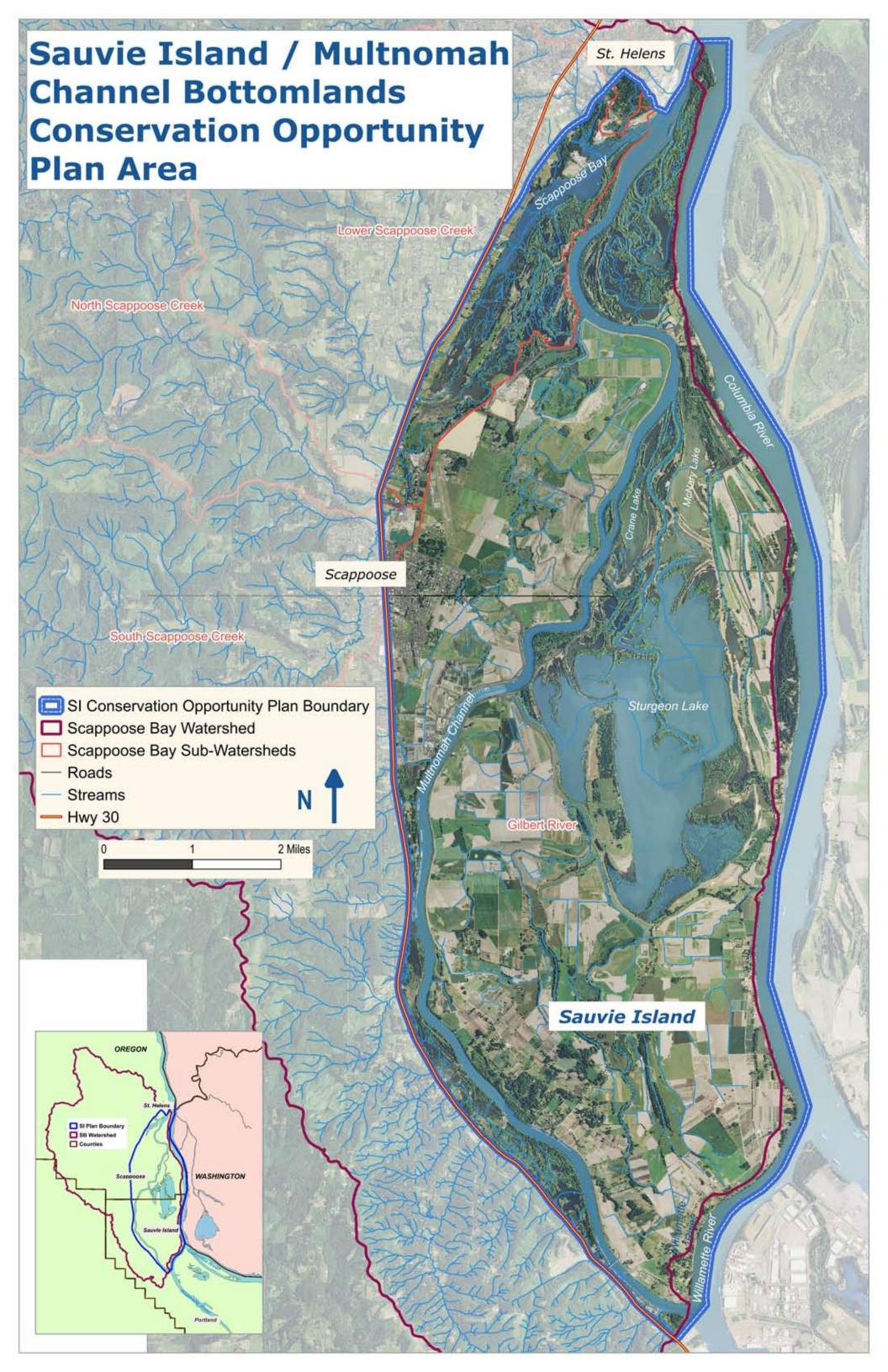
resource conditions but has not been well represented in other watershed plans. The adjoining sub-watersheds of Scappoose Creek and Milton Creek are addressed in the Scappoose Bay Watershed Strategic Action Plan, which was completed in June, 2018.

# **SAUVIE ISLAND'S PAST - HOW IT** SHAPES THE PRESENT

# Island Formation and Historic **Flooding**

Sauvie Island is located northwest of Portland and is approximately 21,000 acres - running 17 miles long and almost 5 miles wide. Multnomah Channel borders the island on the west, the Columbia River on the north and east, and the Willamette River on the south (Figure 1).

The island was formed in the Pleistocene era through sediment accumulation behind a ledge of large rocks, now known as Warrior Rock, on the island's north end (Sauvie Island Community Association). Historically, the island was influenced by seasonal flooding events from Columbia and Willamette River freshets as well as daily tidal patterns. Construction of dams along the rivers and flow regulation



have significantly reduced spring flooding and altered hydrologic patterns (greater detail on geology and hydrology is provided in the following sections).

# **Native-American and Early Euro-American Settlers**

The following information is compiled from several sources, primarily the Sauvie Island Community Association.

Members of the Multnomah tribe of the Chinook Indians were the original inhabitants of the island. Estimates of their population size on the island range from 2000-6000. They lived in cedar log houses 30 yards long and a dozen yards wide, in 15 villages. Salmon, wapato (a wild tuber with a distinct arrowhead leaf that grows in wetlands) and Oregon white oak acorns were major food sources, and the human population of the island increased during salmon and wapato harvesting seasons. The acorns were harvested and placed in deep pits lined with hemlock boughs in areas of underground springs. Water moving through the pits leached away the toxic tannins over winter, making the acorns edible by spring. Around 1830 disease swept through the local population of Chinook Indians and, by most accounts, nearly wiped out the community in a few years.

In 1792 Captain George Vancouver sent Lieutenant William Broughton to survey the Columbia River for the British Admiralty. He landed on the island's north end, near what is now known as Warrior Rock. The Lewis and Clark expedition landed on the island on November 4, 1805 and subsequently named it 'Wapato Island'. In the 1830s the




Hudson Bay Company established dairies on the island to support its Fort Vancouver property just across the river. These were managed by Laurent Sauvé, for whom the island was renamed. Additional settlers of European descent arrived in the late-1840s via the Oregon Trail.

European-American settlers had staked out most of Sauvie Island by the mid-1850s and farmed the island's fertile soil. Beginning in the 1920s, dikes were built to protect houses and farms from annual flooding by Columbia River freshets, and to increase the amount of tillable land. The Gilbert River and other streams and sloughs on the island were straightened with dynamite. To further increase tillable lands, pumps were installed on the north end of the island to pull and transport water out of the island's wetlands and into the canals leading to the Multnomah Channel. Most of the island's native grasses and other prairie plants were plowed under and displaced by non-native pasture grasses and crops, as island farmers tilled the soil and worked to produce milk, meat, vegetables and fruits to feed the increasing population of urban residents from Portland and surrounding areas.

Grass carp and non-native Eastern US species such as bass and pan fish were introduced to the island's lakes and waterways. The effect, especially of the carp, was devastating to wetland plant communities and wildlife, since they churned up the bottoms of the lakes, rooted out wapato and other emergent species, and displaced native fish. Other invasive plant and animal species moved into the area, aided by human activities.

The island first received electricity in 1936 and telephone service in 1948. A small bridge connecting the island to the mainland was built in 1950, and on December 30, 1950, the Sauvie Island Ferry closed. The Oregon Game Commission (now Oregon Fish and Wildlife Commission), established the Sauvie Island Wildlife Area (SIWA) on the northern portion of the island in 1947 to protect and restore critical wetland habitats. The SIWA is discussed in greater detail elsewhere in this document.

The island has seen continual pressure on natural resources from the 1950s to present, while Islanders work to maintain its rural character. The growth of the greater Portland metro area brings a growing number of daily visitors to enjoy the island's farm products and participate in recreation activities. While this activity supports the farm economy on the island, it also challenges the serenity of the rural surroundings for both humans and wildlife.



In more recent decades, some of the island's larger landholdings have been divided into smaller plots, which, in many cases, have been purchased by former urban residents aspiring to enjoy a more rural existence. This has provided both challenges and opportunities from a conservation standpoint. New residents often lack the knowledge and focused attention to combat encroaching invasive species and to recognize and focus on native species. As many of these residents don't need to make a living from farming, an opportunity exists to encourage them to enhance habitat for birds and other wildlife species on their property.

Many of the newer, smaller farms on the island engage in organic low-impact farming practices, which typically make them more wildlife- and pollinator-friendly.

Early settlements in the Bottomlands followed similar patterns as that of Sauvie Island. Beginning as early as 1810 with fur traders, the number of settlers gradually increased as timber (in the upper watershed) and farming activities accelerated. The cities of Scappoose and St. Helens have experienced significant growth in population and development in recent decades. Gravel and other mining operations are an important industry in this lower portion of the Scappoose Watershed.

# **HISTORIC AND CURRENT CONDITIONS**; **SIGNIFICANT CHANGES**

# Ownership and Land Use **Patterns**

Figure 5 shows the land management patterns within the Plan Area. About one-third of the property is privatelyowned, with the remainder owned by a mix of federal, state, county and local jurisdictions, such as Metro and Port Districts. Most of the state lands in the Plan Area are owned by Oregon Department of Fish and Wildlife (ODFW), with some smaller parcels owned by Oregon Parks and Recreation Department (OPRD). The Oregon Department of State Lands (DSL) owns the rivers, lakes, and other navigable waterways on the island up to the ordinary high





Wapato Greenway Access Area on Sauvie Island, owned by Oregon State Parks and Recreation Department is regularly visited by hikers, boaters, birders, equestrians

water mark (as is the case around the state). ODFW/SIWA manages DSL lands and water adjacent to the wildlife area and to mean low-water mark (See Source page for more information on state-owned waterways).

#### PRIVATE LAND OWNERSHIP

Rural residential and agriculture are the primary uses of private property in the Plan Area, with some small sections of industrial use near the City of Scappoose. There are three irrigation districts in the Plan Area – the Scappoose Drainage Improvement Company (SDIC) and Columbia County Drainage District #1 in the Bottomlands, and the Sauvie Island Drainage Improvement Company (SIDIC) on the island. The SDIC manages irrigation on approximately 5,000 acres in the Bottomlands, and SIDIC manages irrigation on approximately 11,000 acres on Sauvie Island. Each district manages water levels to support agriculture through a series of canals and pumps. More details on these operations are discussed in the Hydrology section.

#### SAUVIE ISLAND WILDLIFE AREA

The largest publicly-owned parcel within the Plan Area is the Sauvie Island Wildlife Area (SIWA), encompassing 11,643 acres on the northern portion of Sauvie Island. It is managed by ODFW, and was established in 1947 with the primary purpose of "protecting and improving waterfowl habitat and providing a public hunting area."

An updated Wildlife Area Management Plan was completed in 2010. It discusses current challenges facing the SIWA, including a "dramatic increase in public use, an ever-increasing wintering

population of geese, developing new wetlands, and restoring other habitat types" (ODFW, 2010). SIWA plan goals include "protect, enhance and manage" both wetland and upland habitats for a variety of species, as well as maintain waterfowl hunting programs and control other public use to minimize impacts on fish and wildlife. The plan can be downloaded from ODFW's web site.

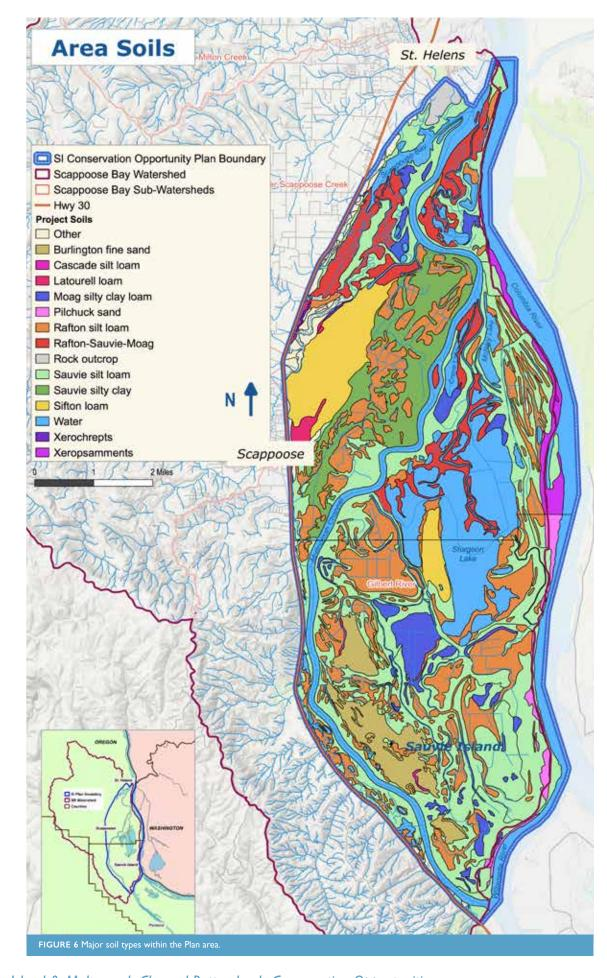
The SIWA contains significant acres of wet prairie and other valuable habitats including over 4,400 acres of seasonal and permanent wetlands (ODFW, 2010).

#### OTHER PUBLIC LANDS

ODFW owns and manages several other parcels on Sauvie Island and in the western lowlands of the project site (see Figure 5). Oregon Parks and Recreation Department manages Wapato Greenway Access Area (Wapato Greenway) on Sauvie Island and a few smaller parcels on the island, as well as the east side of Scappoose Bay. Wapato Greenway is approximately 150 acres, and is the only OPRD property in the area that allows public access for hiking, fishing, boating and wildlife viewing. Historical vegetation types here include marshland, open water, riparian hardwood forest, Oregon white oak-Douglas fir forest, upland prairie, riparian, scrub-shrub wet shrubland, and wet prairie. Today the area's vegetation also includes emergent wetlands, weedy shrublands, reed canarygrass meadows, non-native grasslands and submerged and aquatic plant communites.

The Wapato Greenway 2013 Draft Park Plan identified five Primary Strategies that emphasize preserving natural undeveloped experiences, restoring and protecting the wetlands and native plant communities, and updating and enhancing visitor experiences.

Metro owns several properties within the Plan Area, including Howell Territorial Park on the island and Multnomah Channel Marsh on the mainland. Most of Metro's properties have limited public access, with the exception of Howell Territorial Park, which abuts the Gilbert River and includes wetlands, restored prairies, a wooded pond and Oregon white oaks in open areas that are undergoing habitat restoration.



# Soils and Geology

Tranquil pastures and quiet farms belie the cataclysmic birth and often changing character of Sauvie Island and the surrounding area. Formed mostly from a series of flood events on the Columbia and Willamette rivers, parts of the island can trace its history back one million years to glacial deposits that also formed the Alameda Ridge in northeast Portland.

The more recent Missoula Floods (15,000-20,000 years ago) originated in glacial lakes which covered much of Idaho and Montana. These floods carried the soils and rocks of eastern Washington into the Portland Basin. Volcanic basalt formations around St. Helens caused water to back up across the entire Willamette Valley, depositing sand and gravel in the area we know today as Sauvie Island. At times, portions of Portland were under as much as 400 feet of water with approximately 100 to 200 feet of sediment left in the area of the island.

As the Columbia and Willamette rivers cut their way through these new deposits, and the Ice Age receded, something akin to the Sauvie Island we know today was formed. However, regular and often major flooding events on both the Columbia and Willamette Rivers moved their channels significantly as they swept away the old Missoula Flood deposits and left new sediment from further up in the basin.

Through time, secondary channels, lakes and sloughs formed on the island and were then covered up. Plants, animals and people of the area evolved and thrived with the roughlyannual flooding and resulting changes in soil composition.

#### SOIL TYPES WITHIN THE PLAN AREA

Over 85% of all soils on Sauvie Island can be grouped into three soil series - Rafton, Burlington, and Sauvie, while soils in Scappoose Bay Bottomlands are primarily made up of Rafton, Sauvie, and Sifton. Most of these soils are derived from alluvium, or river-deposited materials. Below are descriptions of some of the more dominant and unique soils and how they may affect land use and habitat types.

## Rafton

The Rafton soils are one of the youngest soils in the area. Formed as lake beds, these soils were created from the periodic flooding of Sauvie Island and surrounding bottomlands.

Rafton soils are part of the soil order known as "Entisols." Some refer to them as young soils since they are typically "only" a few hundred to a few thousand years old. Entisols are defined by their lack of any subsurface horizons. Typical soils have multiple horizons (layers) above whatever material the soils were formed upon, while Entisols only have a single horizon on top of parent material. In this case the soil sits on top of silts that have settled out of lake water or Columbia and Willamette River flood waters.

Rafton soils can be found in their natural state while walking around Sturgeon Lake and other natural lakes on Sauvie Island, and along the lower areas of the Bottomlands. These very poorly-drained soils typically make up the "wetland fringe" around more permanent Columbia River and Multnomah Channel floodplain lakes. They are flooded yearly and often for long periods of time between December and June. Due to this yearly flooding and high water table, Rafton soils mostly support wetland plants with very few woody trees and shrubs.

Despite their hydric nature, Rafton soils support a large variety of crops in the agricultural areas on the southern half of Sauvie Island. There, levees prevent the yearly floods and the SIDIC's irrigation management efforts allow farmers to access fields with Rafton soils much earlier in the year than they could otherwise.

Rafton soils are present in many of the areas used by island duck clubs. Since Rafton soils tend to be on the lowest point of the landscape and easily form ponds, these farm fields attract waterfowl, allowing them to double as hunting sites.

# Burlington

There were once sand dunes on Sauvie Island. Over the last few millennia they have evolved into a class of soils known as the Burlington series, named after the small township on Highway 30 just south of Cornelius Pass Road. Mostly located in the southwestern portion of Sauvie Island, these soils formed thousands or even tens of thousands of years ago. As noted earlier, ancient floods deposited material that was then formed into dunes as the wind whipped up and down the Columbia River. Today they are visible as the highest parts of Sauvie Island including the area around Wapato Greenway.

While Burlington is not the most abundant soil series on the island, it may be one of our most important agricultural resources. Due to their sandy heritage, Burlington soils are very well drained so farmers are able to work on them much earlier in the year than most other soils, with little worry of compaction. With irrigation, these soils can produce almost any crop that the western Oregon climate will allow.

It is not just their sandy nature that makes them so productive. For most of their history, Burlington soils were host to abundant grasslands. The life and death of these grasses, with their deep roots and thick aboveground vegetation, pumped organic matter and nutrients into the depths of the soil creating what is known as a mollisol. Mollisols, also known as prairie soils, formed under grasslands all over the planet. The most well-known mollisols are found in the Great Plains and have created the "bread basket" that is the central United States. On Sauvie Island. Oregon white oak (Quercus garryana) trees are often found on Burlington soils. Historically, these oak woodlands and savannas provided diverse habitat for wildlife and the acorns were an important resource to the Native American tribes in the region.

Today, many different crops are grown on Burlington soils including nursery stock, tree fruits, berries, corn and other row crops. Areas not in agricultural production are dominated by Douglas fir, Oregon white oak forests, and white oak prairie.

#### Sauvie

The Sauvie series is considered a floodplain soil and can be found surrounding areas containing Rafton soils. These poorly drained soils formed as floodwaters receded, leaving sediment high in silt. Sauvie soils are aptly named as they make up nearly 50% of all soil types found on the Island and a large proportion of soils in the Bottomlands.

Historic habitats would have been almost exclusively wet prairie and meadow – dominated by forbs and grasses accustomed to the yearly floods. The Sauvie soils would also have been present where grasses and herbaceous wetland plants gave way to hydrophilic woody vegetation like willows, spirea, and Oregon ash.

When drained for agriculture, farmers use Sauvie soils to grow a variety of grasses, grains, vegetables, and orchards and nursery crops. While likely never used as a site of permanent residence, evidence has shown that many Native-American encampments were set up on Sauvie soils during the drier months while people gathered wapato, acorns, and fish.

# Sifton

Sifton soils make up a large portion of the central area of the Scappoose Bay Bottomlands. They are on low terraces, as well as in deep, well-drained areas. They have a blackloam surface layer and a dark brown, gravelly sand subsoil. The only place on the island where the Sifton series can be found is Oak Island, which sits in the middle of Sturgeon Lake. It is unique among Sauvie Island soils for its high gravel and cobble content - most Sauvie Island soils have virtually no rocks or pebbles. Historically, these soils proved poor for most agricultural activities due to the large cobbles, and Oak Island was mostly used for cattle prior to its purchase by the State of Oregon. The relatively high elevation and well-drained soils have provided the perfect habitat for its namesake, Oregon white oak, despite occasional flooding.

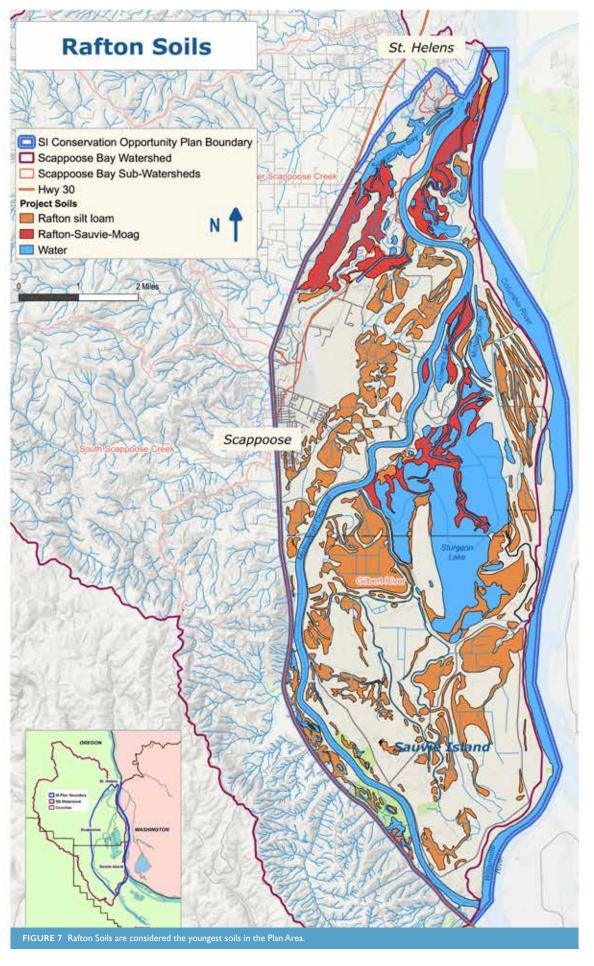
# Hydrology and Water Quality

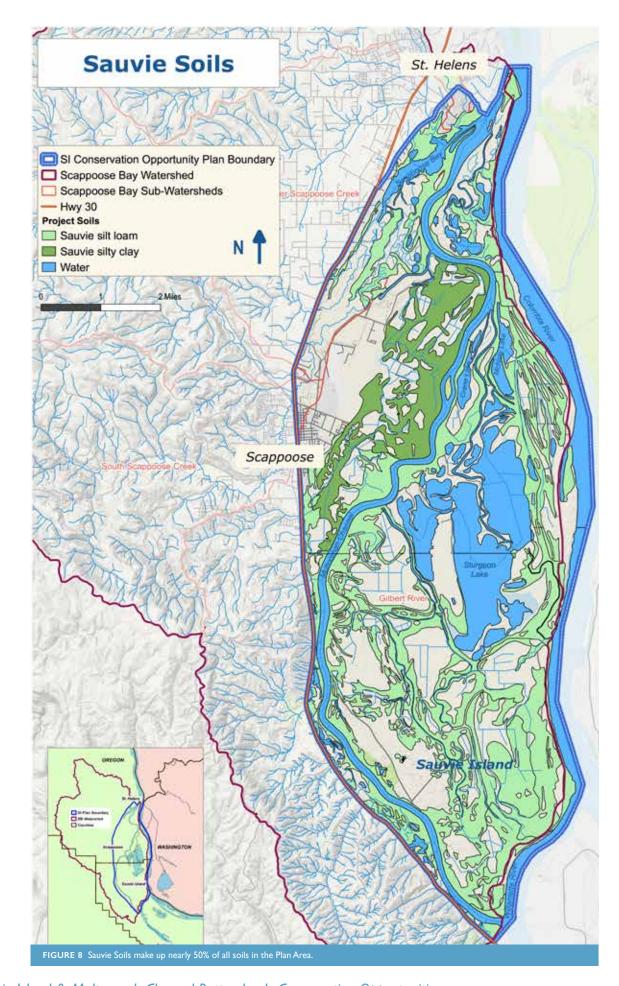
#### HYDROLOGY ON SAUVIE ISLAND

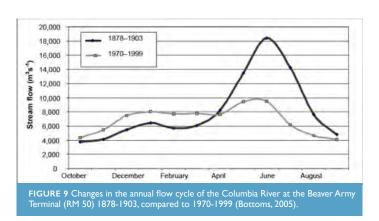
Historically the soil nutrients of Sauvie Island and the Multnomah Channel Bottomlands were seasonally "refreshed" by heavy upstream rain and snowmelt referred to as "freshets."

Hydrologic patterns on and around the island have been altered at the landscape scale with significant flood control measures within the Columbia and Willamette River systems, and at the local scale on the island through dikes, levees, road grades and drainage ditches. The frequency, timing, and magnitude of spring freshets have been altered by dam construction and flow controls within the Columbia Basin.

Historically, large portions of Sauvie Island flooded throughout the year, with frequent inundation in the low-lying areas. Figure 7 shows the changes in the annual flow patterns in the Columbia River, illustrating the significant decrease in the spring floods from the late 1800s to present day, after construction of the mainstem dams. The current hydrosystem is managed so there are fewer spring







freshet "peaks" holding back water for higher river levels throughout the summer.

The map shown in Figure 8 represents the extent of seasonally-inundated areas on the island before larger watershed changes (dams, dikes, drainage), showing the extent of surface flow even during the low-water portion of the year. This is in contrast to the map in Figure 9 which shows the current extent of seasonally-inundated areas in the plan area.

Much of the area's current hydrology is greatly controlled via drainage systems, including the southern half of Sauvie Island and much of the area known as the Scappoose Bay Bottomlands in the north-central portion of the Plan Area.

# SAUVIE ISLAND DRAINAGE AND **IRRIGATION DISTRICT (SIDIC)**

On Sauvie Island, the SIDIC manages water flow in close coordination with the Portland District of the US Army Corps of Engineers (USACE). Water level is controlled through a series of levees, straightened slough channels and an array of pumping stations, including a number of small "lift stations" to facilitate sub-area drainage, and an inlet station bringing water from Multnomah Channel for seasonal irrigation. Farmers have installed an extensive tile network on the south end, connected to the drainage channels, to control water tables for their crops and facilitate spring planting when farm fields would otherwise still be flooded. This network of drainage channels is tied to flow controls and pumps, which carry the water over the dike system and discharge it into Multnomah Channel on the north end during the wet season. All of the drainage channels flow generally north and connect to two primary channels, Gilbert and A-1 Channel. The Gilbert River maintains some

of its historic sinuosity, with a highly-developed vegetation corridor along its banks (SIDIC and WMSWCD, 2013, SI Hydrologic Study).

# HYDROLOGY ON THE WESTERN **LOWLANDS**

Although outside the Plan Area, the Tualatin Mountains strongly influence lowland hydrology since they are home to the headwaters of the Multnomah Channel. Numerous small streams drain multiple sub-basins, where slopes decrease from greater than 15% in the upper drainages, to less than 1% at their base on the Bottomlands. Multnomah Channel's tributary streams have been re-routed and, in some cases, hydrologically disconnected by culverts resulting from the construction of Highway 30, the parallel railroad, agriculture and development. All have altered historic flow patterns.

Several restoration projects are in various stages of development or implementation in the area between Highway 30 and Multnomah Channel, primarily to reconnect the channel to lowland wetlands and waterways as off-channel habitat for salmonids, and for turtles and other wildlife.

this island to Japan. Said logs are made into matches by the enterprising Japs and reshipped to this country. On many occasions we start our fires with matches grown within a "stone's throw" of where they grew up.

You can tell a newcomer by his apprehensive inquiry about high waters. He usually calls it flooding, and regards the annual freshet as a disastrous recurrence instead of a beneficial visitation, as regarded by the residents of the island.

When the United States battle fleet passed upstream along the shore of this peaceful island, it presented an interesting and inspiring sight and instilled a fine enirit of acide and lovalty in those East of Highway 30 and north of Scappoose, much of the hydrology has also been controlled through construction of dikes and levees. An east-to-west oriented dike was constructed by the USACE in the 1930s at the south end of Columbia County between Highway 30 and Multnomah Channel. Originally Jackson Creek and Joy Creek both flowed into a floodplain lake north of this dike. Jackson Creek now flows south through the east side of the City of Scappoose and drains through a culvert under the USACE dike. It then turns east and flows into Multnomah Channel.


Other significant waterways along the western lowlands include McCarthy Creek, Crabapple Creek, Jones Creek, and several sloughs in the Scappoose Bay Bottomlands. The waterways around Scappoose Bay, including Scappoose Creek, remain relatively uncontrolled, but grazing and agriculture pressures have altered historical flow patterns.

## WATER QUALITY ON SAUVIE ISLAND

Stream bank erosion along the canals and siltation and high turbidity in Sturgeon Lake are notable water quality concerns on Sauvie Island.

Stream bank stability is influenced to some extent by canal flow regime and maintenance. Lowering canal water levels via pumping and maintenance dredging may destabilize adjacent soils, which are generally made up of fine particles. The effect of operating dredging equipment and the placement of dredged soil materials (spoils) can destroy established trees and other vegetation, increasing the potential of future bank erosion. Spoils are often placed alongside the canal (usually without seeding), which causes additional bank sloughing. WMSWCD is working with SIDIC to establish practices that benefit canal function by improving vegetation management, optimizing pumping regimes and evaluating dredging operations. Non-vegetated farm fields can also be a source of "sheet erosion" after prolonged heavy rains.

Sturgeon Lake's upriver flow was cut off from the Columbia River when island levees were constructed in 1941, limiting the flushing action historically present in the lake. Suspended sediments are deposited onto the shallow lake bottom through the Gilbert River. These sediments are re-suspended by the movement of wind and carp, increasing already high concentrations in the water column. Additional concerns in

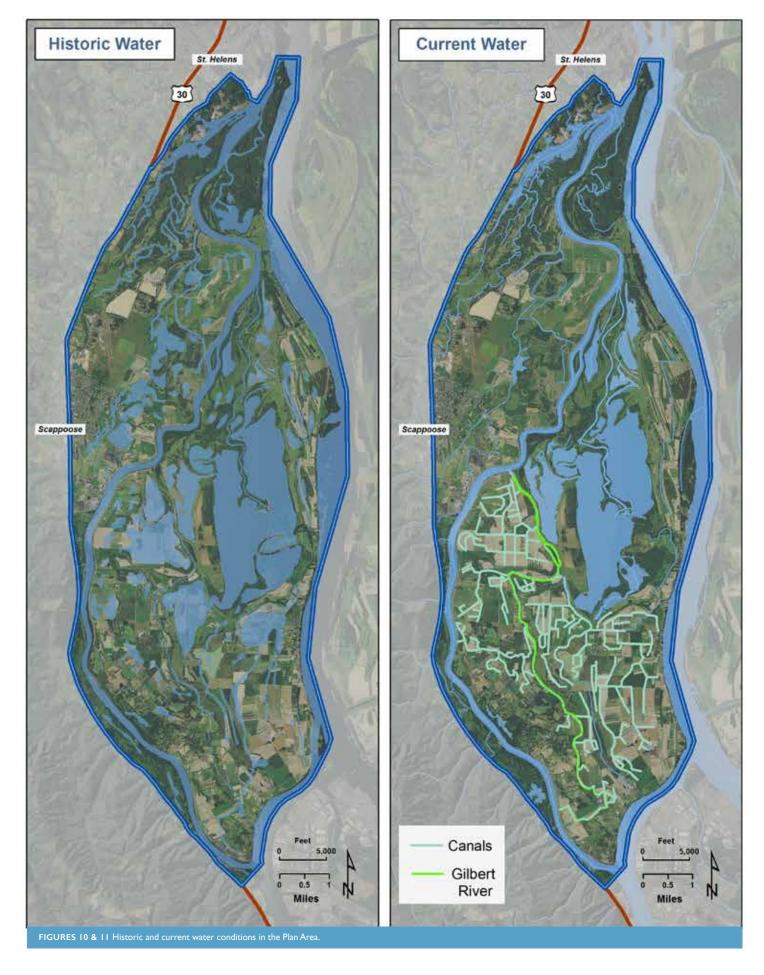


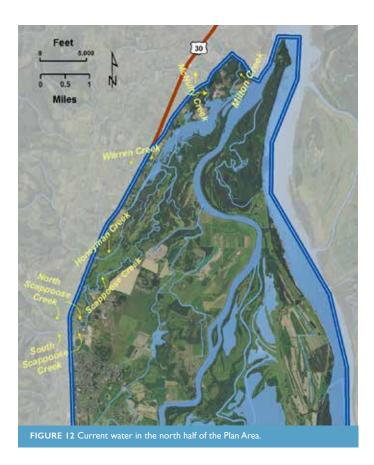
the lake are algae blooms, high levels of bacteria (Johnson 1985) and elevated temperatures.

# WATER QUALITY IN SCAPPOOSE BAY, THE BOTTOMLANDS AND ALONG **MULTNOMAH CHANNEL**

Water quality data in Scappoose Bay was collected by the Scappoose Bay Watershed Council during June-September in both 2015 and 2016. The data includes temperature, pH, conductivity, dissolved oxygen, turbidity and bacteria. Continuous temperature loggers provided 30-minuteinterval data from early June to late September in both years. Additional water quality data was collected in the mainstems and major tributaries of the Scappoose Bay Watershed from 2008-2010; two of the lowest of these sites (Scappoose Creek and Milton Creek) are within or at the edge of the Plan Area.

Elevated temperatures are a consistent problem throughout the bay and lowlands. Warm temperatures limit the growth and development of salmon populations. DEQ regulatory standards for general salmon rearing habitat state that temperatures exceeding 18°C, measured as an average maximum daily temperature over a 7-day period, are considered poor salmon habitat. In 2015 and 2016, temperatures at the mouth of Scappoose Creek were generally above 18°C during the summer months. Temperatures at the mouth of Milton Creek were





somewhat lower but also had a significant number of days with maximum temperatures above 18°C. Data at four other sites throughout the bay, but particularly the upper end, show elevated temperatures of significant concern. Temperatures were somewhat lower in 2016 than in 2015.

Turbidity and bacteria levels are also an issue in Scappoose Bay, and are spatially greater at the upper end of the bay than the lower end where Multnomah Channel and the Columbia River have a larger influence. These are likely due to upstream inputs, cattle grazing up to and in the tidal areas, and poor vegetation cover around the bay itself.

Water quality in Multnomah Channel has not been well documented. The channel is a distributary (outflowing branch) of the Willamette River and directly downstream from the Portland Harbor Superfund Site, a 10-mile stretch of the Lower Willamette River heavily polluted by industrial use. In January 2017, the EPA announced a Record of Decision presenting a final cleanup plan for this stretch of the river. The selected remedy for treating contaminated soils at the river bottom uses a combination of technologies, including capping, dredging or excavation, in-situ and ex-situ treatment, as well as natural recovery (EPA, 2017).

To begin the progress of collecting water quality data for Multnomah Channel, WMSWCD and SBWC are working with several residents of floating homes along the channel to measure the surface and bottom water temperatures, take clarity readings on a weekly basis and collect monthly samples, which are analyzed for turbidity and bacteria. Six sites along the channel, from just downstream of the Sauvie Island Bridge to Scappoose Bay, are included in the study.

WMSWCD has monitored temperature and bacteria levels in Miller, McCarthy, and Crabapple Creeks in the Tualatin Mountains since 2009. Data show that Miller Creek has the least degraded water quality of those tested along the Tualatin Mountains, while elevated temperatures are a concern in the lower reaches of McCarthy Creek and at the single monitoring site at the base of Crabapple Creek.

# **Plant Communities** (Land Cover)

Extensive information exists from herbarium records regarding what plants were found in the Plan Area from the late 1800s to present day (These records are included in the **Appendix**). However, how and in what percentages those plants were distributed among various habitats is not well documented.

Historical vegetation in the Willamette Valley is documented by Christy, et al (2011) from several sources, including General Land Office (GLO) surveys from 1851-1955. The Plan Area land is included in the Christy study, but not in a well-defined way. Major classes of vegetation identified on Sauvie Island include prairie, riparian forest, marsh/shrub swamp and upland forest.


Major plant communities and land cover classes identified for the Plan Area are shown on Figure 13. Oregon white oak concentrations and plant communities are distinguished as a separate class due to the significant loss, current importance and regional interest in protecting and preserving these habitats. Additional land cover classes are derived from multiple sources, including the Institute for Natural Resources, Christy (2017), and the working knowledge of local residents.

## PLANT COMMUNITY DESCRIPTIONS

#### Oak

The Oak class designates areas where Oregon white oaks are a key component of the landscape. This class includes oak woodlands, oak prairies and oak savannahs. The understory and open areas typically consist of herbs and forbs, or an understory of shrubs - mostly snowberry and more recently, non-native blackberry. While white oaks are often associated with higher elevations, they can tolerate occasional flooding and are also found in the lower areas that were seasonally flooded in pre-settlement conditions.

Historically, these areas supported a diverse understory of native forbs. Additional information on oaks can be found on page 35 and on the Resource page.



The many large oaks in the area, some over 300 years old, still remain becaus generations of landowners appreciated and protected them.

#### Wet Prairie

Wet Prairie is a designated wetland class that occurs at lower elevations where clay soils create a seasonally perched water table. Clay soils are predominant in this land cover class on the island. This produces minimally flooded plains



were converted to pasture or croplands after the dikes and dams were built. A few remnants of this habitat remain in Columbia county.

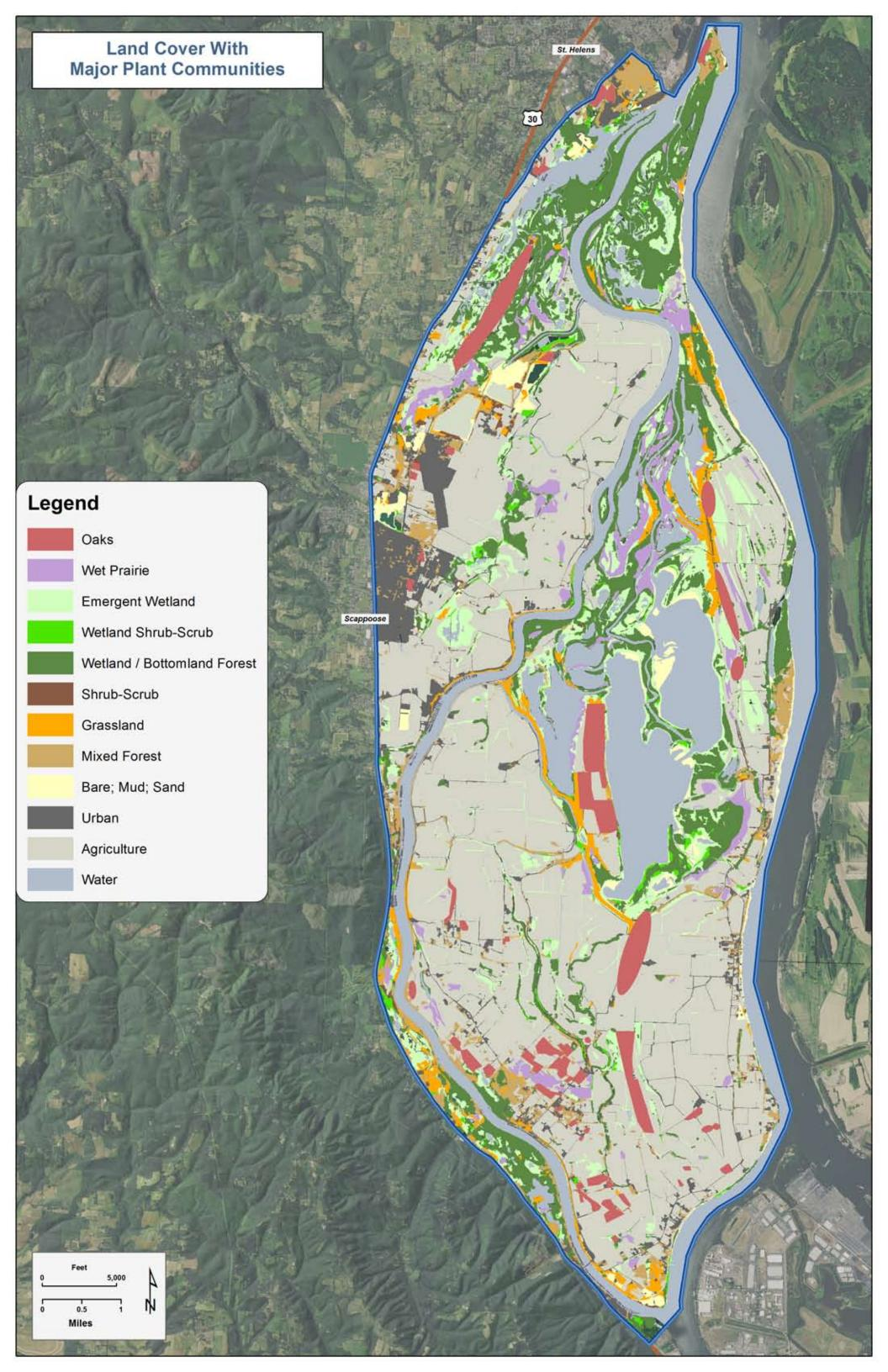
that are inundated in early spring and usually dry out by late-spring or early-summer. Before intensive water control efforts, wet prairies covered large portions of Sauvie Island, but almost none exist at present. These areas were flooded for one or two months every year during the annual "spring freshets" that were fueled by a seasonal surge of water from snowmelt throughout the Columbia Basin. Wet prairies are dominated by herbaceous wild flowers and grasses such as tufted hair grass and Columbia sedge. Invasion by nonnative reed canary grass (Phalaris arundinacea) is an extensive problem in these habitats. These areas are important for migrating and over-wintering waterfowl.

# **Emergent Wetland**

Emergent Wetlands are continually or frequently inundated by water. They are dominated by herbaceous plants, typically rooted underwater with vegetation that emerges above the water. These are typically around the edges of the island's numerous large and small lakes where the water draws down by mid- to late-summer. Emergent wetland can also be found along the shallow margins of ponds. Perennial plants such as rushes, sedges, beggars tick and sneezeweed are typically found in these areas.

#### Wetland Shrub-Scrub

These are low-lying, poorly drained areas and lake shores, dominated by woody vegetation less than 20 feet tall. These areas may flood occasionally, but standing water is generally infrequent. Vegetation consists of true shrub species such as Douglas spirea, red elderberry, red-osier dogwood, snowberry and various willow species.



## Wetland/Bottomland Forest

These forests are in low-lying areas exposed to frequent flooding and with a high water table, dominated by mature trees 20 feet or taller. There is generally an overstory of trees with an understory of shrubs and herbs. These areas are sometimes referred to as lowland forests. The dominate tree species are deciduous, including Oregon ash, black cottonwood, Pacific willow and Sitka willow. Understory trees and shrubs can include Suksdorf hawthorn, Douglas spiraea, red-osier dogwood and snowberry.

## Shrub-Scrub

Shrub-Scrub communities are dominated by shrubs, grasses and herbaceous plants found at elevations not prone to flooding. It may be a mature vegetation type that remains stable over time or a transitional community that occurs temporarily as the result of a disturbance, such as fire. This plant community is not considered historically native to Sauvie Island. However, in present day hydrological conditions, some areas that were historically Wet Prairie now function as Shrub-Scrub. Managing these areas to encourage appropriate native flora can provide food, shelter and resting areas for many birds and animals, and make these a valuable part of the current ecosystem. Appropriate species for planting could include Nootka rose, red-osier dogwood, Douglas spirea, Pacific ninebark and Oregon grape.

#### Mixed Forest

Mixed Forest denotes wooded areas found in the higher elevations of Sauvie Island that have a mix of both deciduous and coniferous tree species. Large tree species include Douglas fir, western red cedar, grand fir, Oregon white oak, Pacific yew and big leaf maple. Understory trees include cascara, Indian plum and Pacific dogwood. A rich mix of forbs blankets the understory in a healthy mixed forest. A small portion of these areas are primarily coniferous forests extending from adjoining Forest Park.

#### Grassland

These are large expanses of land dominated by native grasses, mixed with some low-lying herbs and forbs, with

only occasional shrubs or trees. As these lands were managed for pasture in the last decades, they are currently dominated by a mix of non-native pasture grasses and invasive weeds. Conservation management practices in these areas encourage native species. Although these mostly non-native areas offer some habitat benefits, they support a wider range of species after native grasses and forbs are reintroduced. Areas of native tufted hair grass can still be found on the north part of the island.

**Appendix 5** has much more detailed information about plant communities, including plant and wildlife species found in each community and non-native plants that invade them.

# Oak Habitat in the Plan Area: Historical and **Present Day**

Oregon white oak habitats have experienced a dramatic decline since settlement began in the 1800s. The moist, fertile soils of the flat land where oaks grow has led to significant clearing of oaks over the years. Fast-growing conifers have also increased due to a reduction in regular burning by Native-Americans (Thompson, 2007). Figures 15 and 16 show the original extent of oaks, based on historical maps and references, and the current extent of oaks, as mapped through regional efforts.

# Wildlife

Sauvie Island has been designated as an Important Bird Area (IBA) by the National Audubon Society, as well as a Priority Turtle Conservation area by the Oregon Native Turtle Working Group. It is home to the 11,643 acre Sauvie Island Wildlife Area (SIWA), which occupies most of the northern part of the island. The island's wetlands and oak-lands all provide important wildlife habitat. Many of the wetlands in the document area are important to threatened and endangered salmonids. Columbia white-tailed deer, also a species of concern, use the area.

The Scappoose Bay Bottomlands Conservation and Restoration Plan (2004,TWC) details important wildlife and fish species in the northern part of the Plan Area. The report includes lists of fish, amphibians, reptiles, birds, and mammals that are tracked, known to exist, or expected to be present on Sauvie Island and in the Scappoose Bay Bottomland

habitats. The lists include 10 amphibians, 15 reptiles, and over 200 bird species.

The SIWA, including the 3,000-acre Sturgeon Lake, is an important stop-over for migrating waterfowl and is habitat for wintering waterfowl, swans, herons, sandhill cranes, bald eagles and several warbler species and other songbirds. Waterfowl numbers reach 200,000 and shorebird numbers reach 30,000. Other lakes, wetlands and tidal properties within the document area also provide a large number of acres of habitat for listed fish species, and waterfowl and other birds (See Appendix I for a complete list of mammals, birds, reptiles and amphibians in the Plan Area).

There are multiple wildlife viewing opportunities in the document area - Wapato Greenway, Oak Island and SIWA on Sauvie Island; in the channels of Scappoose Bay, and at Chapman's Landing or along the Crown Zellerbach Trail east of Scappoose.

Numerous species of concern use habitats in the document area. A detailed list of these as well as action steps to

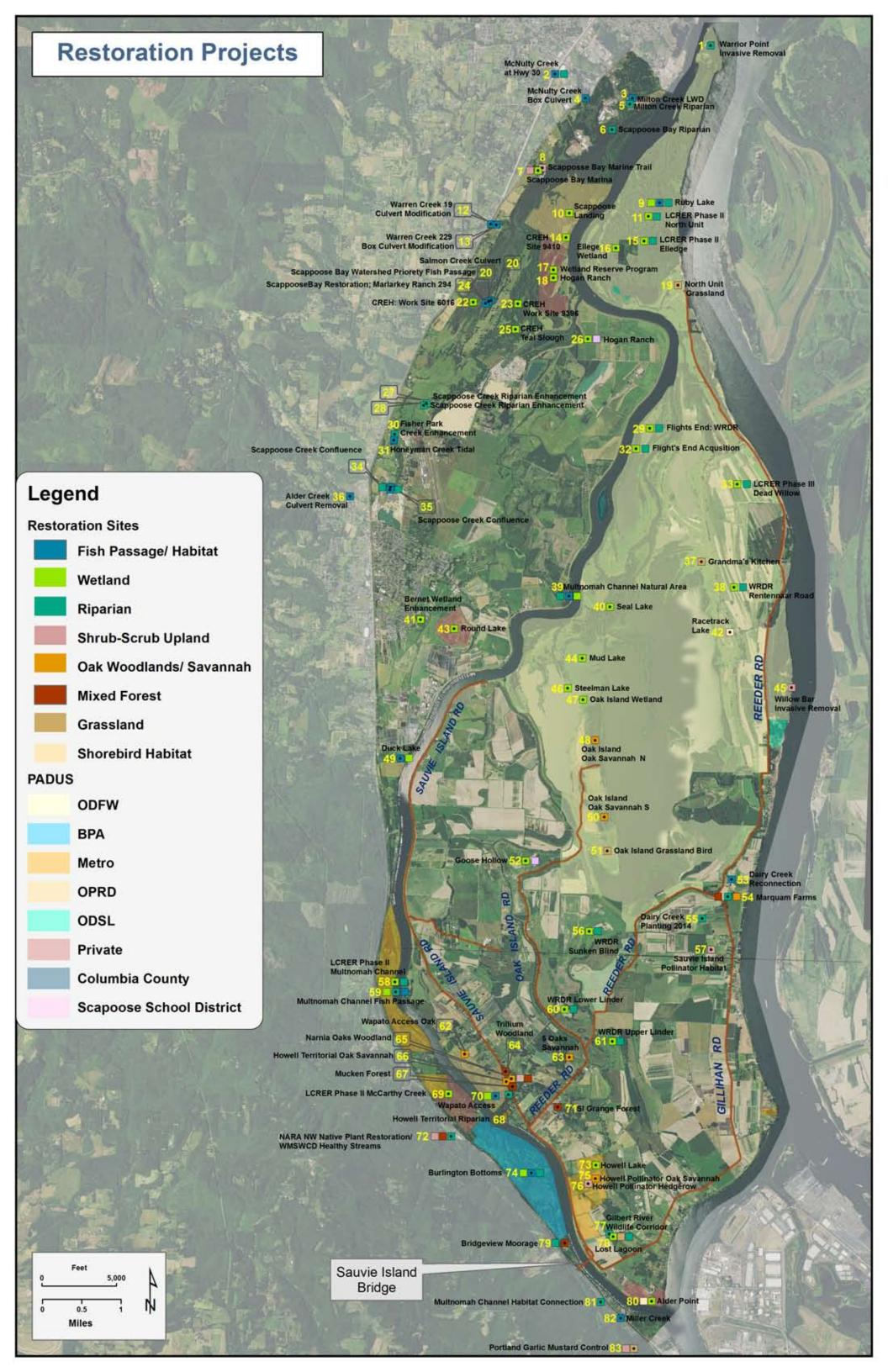
increase or stabilize their populations is found in Appendix 3.

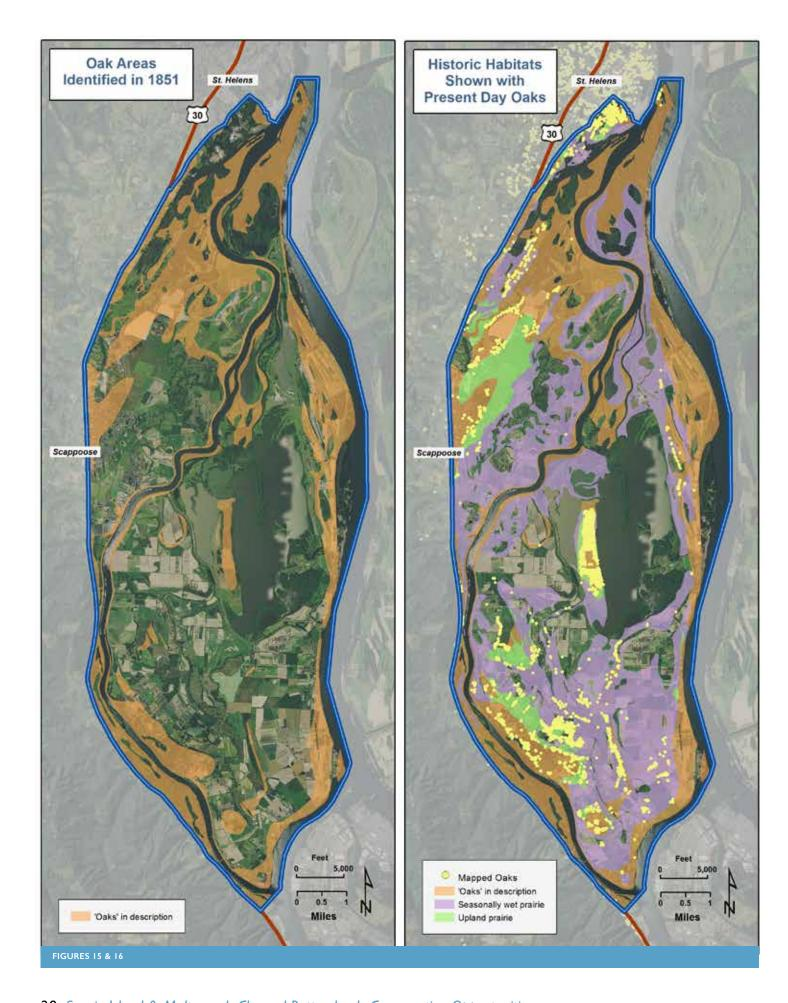
# **Conservation Projects**

Many entities are involved in conservation projects through the Sauvie Island and western lowlands area, including major public land managers, WMSWCD and private landowners. It is helpful for individuals working on these projects to be aware of other projects occurring in the area, and to share information, expertise, strategies, and resources that can support multiple concerns.

A comprehensive list of conservation projects that have been completed or are in progress, is shown in **Appendix** 6 and mapped in Figure 14. The list includes project lead, major and minor goals, and project location. Major project types include fish passage correction, wetlands and riparian restoration, wildlife monitoring, invasive species control and oak woodland enhancements.







Here is a summary of the number of projects by type:

| Project Type           | Number of Projects |
|------------------------|--------------------|
| Fish Passage/Habitat   | 19                 |
| Grassland              | 4                  |
| Mixed Forest           | 4                  |
| Oak Woodlands/Savannah | 7                  |
| Riparian               | 13                 |
| Shorebird Habitat      | 1                  |
| Shrub-Scrub Upland     | 4                  |
| Wetland                | 31                 |
| Total                  | 83                 |

It is the goal of this document to maintain and update the project list as much as possible and to increase communication among those working on the varied conservation projects. Figure 14 is a map of many of the known restoration projects.

# Sauvie Island Rural Area Plan and Zoning

#### Sauvie Island Rural Area Plan

The Sauvie Island/Multnomah Channel Rural Area Plan (SIMC Plan) includes those portions of Sauvie Island and along Multnomah Channel east of Highway 30 that are within Multnomah County (2015, Multnomah County). Agriculture is the dominant land use, but the ODFW Wildlife Management Area is included, as are multiple water uses from secluded wetlands to marinas along the channel. The rural area includes approximately 15,400 acres of land and several thousand acres of water.

The SIMC Plan was updated from 2013-2015 by Multnomah County planning staff, with support and input from multiple landowners, land managers, and county administrators. The updated plan informs policies, zoning codes, and transportation improvements for the area over the next 20 years. The updated plan consists of six chapters: Agriculture and Agro-Tourism, Multnomah Channel-Marinas and Floating Homes, Natural and Cultural Resources, Public and Semi-Public Facilities, Transportation, and Policy Tasks. There are six supporting background appendices.

Chapter 3 of the SIMC Plan describes natural resource and cultural resource concerns and sites. The Natural & Cultural Resources Policy Framework details policies to address identified concerns (See sidebar listing of natural resource policies in the SIMC Plan).


The complete plan can be accessed on Multnomah County's website.

More recently, policies from the SIMC Plan were incorporated into the Multnomah County Comprehensive Plan, which covers all unincorporated areas of the county. Almost all of the private land on the island is zoned either Exclusive Farm Use (EFU), with a minimum lot size of 80 acres, or Mixed Use Agriculture (MUA), with a minimum lot size of 20 acres. EFU lands are devoted exclusively to farming and contribute in a substantial way to the commercial agricultural enterprises of the area (nursery crops, food crops and livestock). MUA designates rural residential lands capable of supporting agriculture at a much smaller (hobby farm) scale. To encourage small scale farming on MUA lands, Multnomah County and Columbia County offer a farm tax deferral for the acreage that is in farm use.

# Wildlife Habitat Conservation and Habitat Management Deferrals

Wildlife Habitat Conservation and Management deferrals, with the same tax benefits as farm deferrals, are offered on EFU land. To qualify, a plan detailing what will be done and how wildlife will benefit must be approved by ODFW and filed with the county (See Resource page for a link to further information on ODFW and Multnomah County deferral programs).

There are ample opportunities for habitat conservation and enhancement, even on land that is in farm deferral.WMSWCD has worked with landowners on the island to plant pollinatorfriendly hedgerows, control weeds in remnant woodlands and wetlands, plant native plants along canals as part of the Healthy Streams Program, and develop conservation plans that detail ways to provide habitat for birds and other wildlife. Other opportunities for assistance are available and described in multiple places in the **Conservation Opportunities** section below.



auvie Island and the Multnomah Channel ■ Bottomlands are home to a diverse set of habitat types supporting multiple plant, wildlife and fish species. All of these habitats provide opportunities to restore and enhance native environments on both public and private lands.

The following sections describe key concerns, their importance, past and current accomplishments, and actions steps for future improvements.

# **NATIVE VEGETATION**

## Background

Species of native plants on Sauvie Island and the Multnomah Channel are relatively well-documented, starting with the early days of settlement. The author of the first Flora of the Pacific Northwest, Thomas Howell, was a Sauvie Island resident, and with his brother Joseph, thoroughly botanized this area in the late 1800s.

The undeveloped wetlands, swales and wet prairies of the area were, and in some cases, continue to be, places where rare species can be found. Ecologically and culturally significant species such as Oregon white oak continue to have a meaningful presence on Sauvie Island and throughout the Plan Area, despite challenges. Some landowners and managers are actively planting and protecting these increasingly rare trees and their associated ecosystems. Historically, both Oregon white oak acorns, camas and wapato (which grows in the area's wetlands) were harvested locally by Native-Americans as an important food source. There is renewed interest on the part of native communities to continue some of these practices.

Before the construction of dikes and drainage tiling to allow for farming and habitation on the island, much of Sauvie Island was seasonally-flooded wet meadow or emergent wetland, with associated native vegetation.

Protection, restoration and enhancement of native plant communities is extremely important because of their value to wildlife and to our shared cultural heritage, and is a priority of all conservation agencies that own property



or work with landowners on the island. To date, many restoration efforts have focused on planting shrubs and trees and managing invasive weeds, allowing for the survival of new native woody plants and the passive restoration of herbaceous vegetation. Manipulation of ground surface elevations and disturbance regimes such as flooding have also been used in a few cases to shift conditions so they are more favorable to native species.

Once competing invasive species are significantly controlled at a given site (often a multi-year effort), attention can turn to active restoration of native herbaceous plants. Ideally, efforts to restore native herbaceous plants are an integral component of most restoration projects and include attention to grassland, understory, and wetland plants such as wildflowers, grasses, sedges and rushes.

#### **GOAL:**

Restore and enhance native plant and wildlife communities.

#### **Current Status and Recent Work**

Sauvie Island Habitat Partnership's education and plant identification projects collaborate with the Oregon Flora project and the Native Plant Society of Oregon to consolidate native plant records and conduct additional plant surveys. Educational efforts also occur through the SBWC's Native Plant Nursery in Scappoose, which conducts outreach and sells low-cost native plants.

WMSWCD provides funding for restoration efforts focused on riparian areas through its Healthy Streams Program, as well as numerous plantings of trees, shrubs and native grasses along hedgerows, in upland forests and wetlands, and along Dairy and McCarthy Creeks.

Additional active projects include:

- Metro has restored native plants to many of its properties on Sauvie Island and the Multnomah Channel Bottomlands.
- OPRD has conducted plant surveys at Wapato Greenway, and removes invasive plants to allow native species to thrive (with assistance from SIHAB volunteers).
- SIHAB plants native species at Wapato Greenway, on the SIWA and at Sauvie Island School.
- Educational efforts by WMSWCD include Oak Quest mapping, school field trips to Sauvie Island Center, and planting a native habitat garden at Sauvie Island School.



**Priority Actions** 

Education, combined with on-the-ground action, is necessary to increase the pace of native species restoration. Specifically:

- Increase education and outreach efforts to landowners and visitors to encourage appreciation of existing native plants and understanding of their benefits.
- Widely distribute the comprehensive plant list produced as part of this plan.
- Develop information on the percentages of various types of plants that should be present in diverse habitats.
- Seek additional funding sources for native plant projects on both public and private lands, and recruit additional landowners willing to participate in projects to increase and enhance native species on their property.
- Encourage landowners to use existing resources to integrate native plants into landscapes whenever possible.

# **INVASIVE SPECIES**

# Background

As settlers moved to the area, starting in the late 1800s, they brought with them many non-native plants. Some, brought unintentionally, were the same agricultural weeds battled east of the Rockies. Some arrived on ships' ballast. Others, like Armenian (previously known as Himalayan) blackberry and English and Irish ivy, were brought intentionally. In addition, humans introduced bullfrogs, nutria, starlings, carp, red-eared slider turtles and other animal species that can out-compete native wildlife species for habitat and food. New invasive species continue to appear. Some new plant invaders, like Italian arum and lesser celandine, come in through the nursery industry's quest for attractive new garden plants. Others move in from other geographic areas, such as insects that hitchhike on firewood or snails on recreational boats.

Invasive weeds create headaches for home gardeners and lost productivity for farmers, displace native plants and degrade natural habitats. They spread aggressively and often create monocultures that greatly diminish the ecosystem's ability to support diverse plant and wildlife species and to support and maintain healthy soils. They pose economic costs to landowners and managers and agencies. Early detection and control of aggressive weeds is critical.

Waterways are especially susceptible to plant invasion because many weed species spread via floating plant material, such as seeds and root fragments. Invasive false indigo bush, for example, has spread along the shoreline of Sturgeon Lake and Dairy Creek. Purple loosestrife has invaded a section of the Willamette River shoreline on southern Sauvie Island, as well as other locations. Invasive animals such as the New Zealand mud snail, Zebra and Quagga mussels and the red swamp crayfish, native to the Gulf Coast, also spread via water.

See **Appendix 4** for a detailed list of invasive species known to occur on Sauvie Island. These species are likely representative of species that also occur throughout the Scappoose Bay Bottomlands.

#### GOAL:

Significantly reduce the number of sites with predominant invasive vegetation and decrease invasive species (vegetation and wildlife) over the entire Plan Area through targeted treatment and landowner encouragement and education. Focus on areas with the greatest ecological significance while also capturing enthusiasm and honoring the priorities of interested landowners. Where possible, replace non-native species with native ones.

#### **Current Status and Recent Work**

Significant progress has been made to reduce invasive vegetation in the Plan Area over the past decade. Major efforts by WMSWCD, SIHAB, SBWC, ODFW, OPRD, CREST and Metro have established programs and projects that work to:

- Eradicate EDRR species (Early Detection-Rapid-Response program of the ODA Noxious Weed Control Program) and other priority weeds.
- Reduce ivy infestations, particularly along forested areas.
- Use biocontrol methods to control invasive populations along waterways; an example is the control of purple loosestrife in Scappoose Bay.



ner invasive plants on Sauvie Island and along Highway 30. Here, they gloat over a e of newly-pulled ivy at Wapato Greenway Access Area.

- Test effectiveness of controlling water elevations to lessen reed canary grass.
- Educate and inform landowners and land managers of specific techniques to reduce invasive species.
- Implement wetland restoration projects that reduce ground surface elevation.
- Control efforts for Japanese knotweed, blackberry, thistle and other invasive weeds in the Sauvie Island Wildlife Management Area.

WMSWCD's Healthy Streams program specifically supports efforts along Sauvie Island canals, a remnant slough and a large pond for intensive control of invasive weeds and native vegetation restoration along waterbodies.

# **Priority Actions**

- Control of invasive species will continue to be an ongoing effort on many fronts. A combination of identification, increased knowledge of specific invasive species and control methods, and targeted treatment are all important elements to address invasive species. Specific suggested actions include:
- Control infestations of all EDRR target species in the Plan Area by educating landowners and land managers on how to identify them (through the web, EDRR targeted events, mailings, etc.).
- Expand identification and reporting efforts to locate key invasive species infestations, particularly in priority

## **TARGETED INVASIVE SPECIES**

Some of the aggressive weeds found on Sauvie Island and the Scappoose Bay Bottomlands are considered "Early Detection, Rapid Response" (EDRR) species targeted for immediate eradication by WMSWCD. All EDRR weeds are priorities for control because they pose ecological and/or economic risk to our region and are still limited enough in extent that they are more cost-effective to control. These include common reed, water primrose, pokeweed and milk thistle. For a full list of EDRR species, see the Resource page.

Other more common invasive weeds are managed by landowners as part of a larger restoration or farm conservation planning project with assistance from partner agencies such as WMSWCD.







- Common weeds like English/Irish ivy and Old Man's Beard can climb important native tree species, robbing them of water and sunlight and causing them to fall and die. Armenian blackberry, Japanese knotweed, reed canary grass, purple loosestrife, false indigo bush, and yellow flag iris are other invasive weeds found along shorelines, creek banks and ditches. These weeds are typically found as monotypic patches and are less able to nourish and hold soils in place as compared to a matrix of diverse native plants and roots. The result is a greater risk of erosion, particularly along canals, where vertical banks are prone to sloughing.
- Certain aquatic weeds, such as **South American** waterweed and Eurasian watermilfoil can choke waterways, which has been documented in a slough on the island and in small amounts throughout Multnomah Channel.
- Other invasive weeds include herb Robert, shiny geranium, garlic mustard, and spurge laurel which are invaders of woodlands, including those containing critically important Oregon white oak. Invasive trees, such as English holly, hawthorn laurel and Tree of Heaven spread quickly and compete with native species for space and resources.

See Appendix 4 for a matrix of invasive species found in our area.





habitats such as oak woodlands, riparian and wetland areas, and especially where infestations threaten the health of priority trees or sensitive species.

Provide cost-share and technical assistance programs for private landowners, targeting invasive species removal, followed by native or appropriate non-native planting and management.

Work with land management agencies to develop and implement increased invasive species control plans. Focus efforts on imperiled ecosystems and the restoration of ecosystem services, such as plants for pollinators.

# **OAK SAVANNAH AND WOODI AND**

## Background

Sauvie Island and the Multnomah Channel Bottomlands are some of the remaining bastions of mature native oak trees in the north Willamette Valley. The Oregon white oak trees, many of which are more than 300 years old, were highly valued by Native-American tribes who lived in the area,

and are still standing, in many cases, because they have been respected by generations of farmers and landowners. Native-Americans harvested the acorns, and the camas bulbs, seeds and berries found in adjacent open areas.

In the Plan Area, as well as in all parts of our region, these old oaks are being removed at an alarming rate for agricultural expansion, development and firewood. Our native oaks are one of the most important trees for birds and other wildlife, and several oak-dependent species, including slender-billed nuthatches and acorn woodpeckers are now on the state's sensitive species list. They remain culturally significant, as well

#### GOAL:

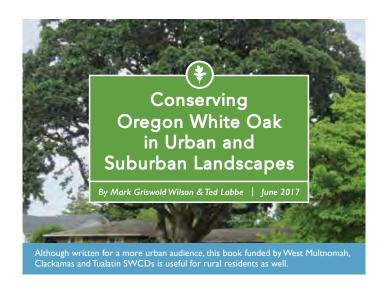
Maintain and increase the number of oak trees and the acreage of native oak stands and associated plants through preservation of existing stands, additional planting and increased landowner education.

#### **Current Status and Recent Work**

Individual oaks on the island and the Bottomlands were mapped as part of the regional Oak Quest project spearheaded by the Intertwine Alliance. Multiple agencies have collaborated on an Oak and Prairie working group, and have recently completed a Strategic Plan. The plan outlines action steps that can be taken in our Plan Area as well as elsewhere in the region.

SIHAB, WMSWCD and Metro are involved in several projects around oak and oak habitat:

- ly and blackberry removal from hundreds of oak trees and oak stand understories.
- Providing oak seedlings to landowners.
- Outreach to landowners, including a community presentation, articles, and information on farming and landscaping around native oaks.
- Planting new oaks on multiple projects in the vicinity of canals and remnant channels on the island, and planting new oaks in the upland areas, including on the mainland near Multnomah Channel.
- Development and printing of booklet, Conserving Oregon White Oak in Urban and Suburban Landscapes (See Resource page for a link to download).



- OPRD and ODFW are working to remove blackberry from around young oak trees and oak understories at several island locations. ODFW has especially targeted Oak Island for restoration efforts.
- WMSWCD also provides technical and financial assistance to maintain and enhance oak habitat, such as controlling invasive weeds, thinning competing trees, adding new oaks, and seeding native grasses. The District secured Conservation Implementation Strategy funds (from NRCS) for oak restoration projects in 2018-2020.
- WMSWCD and SIHP produced 2 oak related factsheets, Farming around Native Oaks and Native Oaks in your Landscape (see Resources page).

# **Priority Actions**

- Continue progress made working with landowners that have native oak stands, and expand outreach efforts to additional landowners to encourage preservation, protection and enhancement of oak habitat.
- Seek additional funding sources and develop additional preservation and oak-focused restoration projects.
- Work with regional partners to expand education efforts, and increase management knowledge of best available methods for both preservation and enhancement of oak habitat.
- Encourage removal of competing trees, such as Douglas fir, via "oak release," or thinning, and remove invasive



nes can be planted, or just encouraged when they sprout

weeds in the understory to protect the long-term survival and productivity of threatened oak trees. Enhance the habitat value of existing and new or expanded tree stands, or the area around individual trees, by adding associated native plants, such as shrubs, small trees, native grasses and wildflowers.

Distribute and encourage the use of the Conserving Oregon White Oak guide, WMSWCD/SIHP native oak habitat fact sheets, and other oak-related resources..

# RIPARIAN BUFFERS AND CANALS

## Background

In addition to providing drainage and irrigation, the canals on Sauvie Island and in the Scappoose Bay Bottomlands serve as habitat and wildlife corridors for multiple species. Perhaps of most concern are turtles, since both of our native species of turtles are designated as sensitive/critical. Turtles have fairly simple needs that are easy to provide:

- Logs or human-created rafts on which to bask in the sun. Heat is essential for turtle health and egg development.
- Sunny, sparsely vegetated upland areas adjacent to or near their aquatic habitat in which to lay their eggs.
- Still or slow-moving water (which canals, sloughs, and farm ponds provide).

The canals also provide a corridor for movement of otters, beavers and other species, and are used by several species of ducks, great blue herons and egrets.

Native trees, shrubs, and other plants along the edges of the canals and streams provide shelter, food, nesting places, and a movement corridor for many other species of wildlife and birds. They also serve a critical role in minimizing bank erosion.

#### GOAL:

Improve habitat and movement corridors for birds, amphibians, turtles and other wildlife species and reduce soil erosion along the Gilbert River and other sloughs and drainage canals within the entire Plan Area.

#### **Current Status and Recent Work**

There have been some significant efforts along the canals on Sauvie Island to improve turtle and riparian habitat:

- WMSWCD has made the Gilbert River a priority for its Healthy Streams Program and has added riparian plantings at 8 projects along the river, at remnant Dairy Creek and around a large pond.
- WMSWCD has been removing invasive plant species along Dairy Creek as part of Sturgeon Lake Restoration and is restoring native plants.
- In 2014, 15 turtle basking rafts were placed around the island and an additional 12 rafts were placed the following year. Funding for repair and replacement of several of these rafts was provided by WMSWCD in summer 2015. WMSWCD also funded construction and installation of



Native vegetation has been planted along several sections of Sauvie Island's Gilber Liver, under the Healthy Streams Program of West Multnomah Soil & Water Lonservation District.

16 improved rafts in 2018. In 2014, 15 turtle basking rafts were placed around the island and an additional 12 rafts were placed the following year. Funding for repair and replacement of several of these rafts was provided by WMSWCD in summer 2015.

- Sauvie Island has been designated as an Important Turtle Area by the Oregon Native Turtle Working Group.
- WMSWCD and SBWC are updating the Operations and Maintenance Plan for the SIDIC, which will identify canal management options that can potentially improve riparian conditions along the canals.

# **Priority Actions**

- Continue riparian plantings for habitat, erosion control and water quality benefits, while leaving ample sunny areas for basking and nesting turtles.
- Build additional basking rafts for turtles that can be placed at intervals in the canals, but can be temporarily removed for dredging or other required canal work.

Create nesting habitat for turtles using methods prescribed by the Oregon Native Turtle Working Group in Guidance of Conserving Oregon's Native Turtles Including Best Management Practices (See Resource page for link to download).

- Modify steep banks of canals in areas where there is good upland habitat for wildlife.
- Inspect and maintain habitat and wildlife structures every 2-3 years and repair and replace as needed.
- Explore "beaver deceivers" and other strategies to allow beavers to remain in a few places where they are causing blockages.
- Improve riparian conditions throughout the area via control of invasive weeds, planting of diverse native species, and restoration of hydrologic connection of sloughs and floodplains.



# **HEDGEROWS**

# Background

Hedgerows provide valuable habitat for a variety of bird and wildlife species. They can be attractive, provide privacy and be a wind barrier to shelter an area for the establishment of bees, which are important for crop pollination.

Sauvie Island already has some excellent mature native shrub/small tree thickets along island roads. Red-osier dogwood, Nootka rose, common snowberry, cascara, Suksdorff's hawthorn and Douglas spirea are the dominant native shrub species in these areas.

A major issue limiting hedgerow benefits is the continual encroachment of non-native blackberry that crowds out native thicket plants.

#### **GOAL:**

Increase the amount of high quality habitat for songbirds, pollinating insects and other wildlife by planting and enhancing existing hedgerows.

#### **Current Status and Recent Work**

Projects dedicated to hedgerow enhancements within the Plan Area include:

- A 2012-13 SIHAB/WMSWCD project with 13 landowners to plant hedgerows on their Sauvie Island properties.
- WMSWCD is creating extensive native hedgerows in the uplands at a large wetland / riparian restoration project along lower McCarthy Creek on the mainland.
- Metro planted hedgerows on its Howell Territorial Park property a decade ago. These mature hedgerows have been used for educational purposes by Sauvie Island Organics and the Xerces Society.
- In 2015, Multnomah County recognized the importance of native hedgerows by noting them in their SIMC Plan. County road maintenance crews have pledged, among other things, to not mow these areas during baby bird season except when there is a safety hazard.

# **Priority Actions**

- Identify additional areas on both Sauvie Island and the mainland side of Multnomah Channel where hedgerows and native shrub thickets can be planted, or where existing hedgerows in poor condition can be enhanced.
- Additional surveys, research and education are needed to increase knowledge about native pollinator species and the native plants that sustain them.
- Education efforts with landowners and land managers to identify pollinators and native plants that support them.



 Secure additional project support, including funding, for establishing these habitats, delivering technical assistance to public and private landowners and land managers, and increasing and expanding monitoring efforts to include the Multnomah Channel Bottomlands.

# **GRASSLANDS**

## Background

Prior to settlement, approximately two-thirds of Sauvie Island was wet prairie/grassland habitat. Once diked and drained, these areas were converted to crop and pastureland to the extent that there are no intact remnants of these habitats. There are, however, some larger expanses of grassland on the Sauvie Island Wildlife Management Area that have a few remaining native plants among the non-natives.

Breeding grassland birds require large expanses (200 acres or more) of open habitat. Meadowlarks, our state bird, were once very common in the Portland area and nested on Sauvie Island. They are now seldom seen and no longer breed on the island, hence the state designation as sensitivecritical (see link to ODFW Sensitive Species designations in **Appendix 3**). Very little is left in the Willamette Valley of the large expanses of grassy habitat meadowlarks require. Small flocks are occasionally seen on Sauvie Island in the non-breeding season, but no nesting has been observed. Other grassland birds, including short-eared owls and nighthawks, were formerly common on the island as well and are almost never seen presently.



settlers moved in, almost all of these areas were converted to cropland or pastu Since grasslands evolved with grazing herbivores, cattle can be useful in restoring healthy grassland habitats.

The streaked horned lark, another grassland dependent bird, has been federally listed as a threatened species. A tiny population remains in the industrial area across the Willamette River from the island, and wildlife managers as well as developers would like to see these birds move across the river to better habitat on the island.

Other species that will benefit from grassland restoration are northern harriers, killdeer and savannah sparrows.

#### **GOAL:**

Increase the population of grassland-dependent species within the Plan Area by increasing the amount of quality habitat, primarily in larger parcels.

#### **Current Status and Recent Work**

ODFW has designated four areas on Sauvie Island as habitat to be developed for grassland birds - two on Oak Island, one at Grandma's Kitchen at the end of Rentenaar Road, and one at the end of Reeder Road, just south of the trailhead to Warrior Point. Volunteers from the Portland Audubon Society have been conducting grassland bird counts in these areas since 2014 to get baseline information on grassland bird use. However, much habitat work is required to increase the attractiveness of these areas to birds.

Native bees and some bird species can benefit from even small patches of native prairie wildflowers, and efforts are underway to increase these (see Pollinator section).

## **Priority Actions**

- Increase research, education and monitoring efforts that focus on grasslands, through groups such as the Streaked Horned Lark Working Group, The Intertwine Alliance Oak and Prairie Working Group and the Cascade Prairie Oak Partnership.
- Identify grassland areas and manage for native species by:
  - Clearing or thinning some trees and shrubs on grassland areas to create more contiguous open habitat.
  - Removing invasive grasses and forbs and planting native prairie grasses and wildflowers.
  - Limiting human and canine disruptions during grassland bird breeding season.
  - Using controlled grazing and/or mowing to manage grass height, especially prior to the time when grassland birds are scouting for nest sites.

- Keep abreast of a growing body of information being generated by multiple agencies and NGOs on methods for prairie restoration.
- Continue to refine the "prescription" for how these areas can best be restored specifically in our area by generating species lists and other information.
- Continue to support small patches of prairie on private landowner sites.

# **POLLINATOR HABITAT**

# Background

Pollinators are essential to agriculture as well as to the maintenance of diverse wildlife habitats. In pre-settlement times, the wildflower-covered prairies of Sauvie Island and the Bottomlands were perfect habitat to support many species of mason bees, carpenter bees and dozens of other

# **PLANTING FOR POLLINATORS**

To provide nectar for butterflies, bees and other pollinators throughout the season, consider planting the following natives, listed below with their bloom times.

## Early Spring

- Tall Oregon grape
- Osoberry (Indian plum)
- Red-flowering currant
- Native willows (Sitka, Scouler, Pacific)

#### Late Spring

- Large-leaf lupine
- Common camas
- Fringe cup
- Woodland strawberry

#### **Early Summer**

- Cascara
- Mock orange
- Pacific ninebark
- Western columbine

# Late Summer

- Lance selfheal
- Oregon bee's friend

## Early Fall


- Douglas aster
- Giant goldenrod

## Important host plants for our local butterflies:

- Native willows for Western tiger swallowtails
- Stinging nettles (yes, they are native!) for red admirals
- Red-osier dogwoods for Spring azures

# Native nectar plants for hummingbird in our area:

- Red-flowering currant
- Orange honeysuckle
- Western red columbine



For more detailed information, see wmswcd.org/library/pollinator-plants-and-bloom-periods-for-portland-metro-area

bee species. This habitat also hosted butterflies, hummingbirds, bats and other pollinators. Many of those are still present, and are essential for the pollinating food crops of the plan area, but numbers of many species are in steep decline.

Planting pollinator habitat is useful on a small scale as well as large, so even residential property owners can help with this opportunity.

## **GOAL:**

Increase the numbers of various species of native bees and other pollinators by planting native wildflowers, and encouraging farmers to use pesticides in a pollinatorsafe manner.

#### **Current Status and Recent Work**

Pollinator plantings are a high priority when WMSWCD assists landowners with conservation on their property. The district began planting pollinator hedgerows on the island in 2012 when it funded a grant for SIHAB to plant native hedgerows on the properties of 12 private landowners. The district also funded a pollinator planting at the Sauvie Island Grange Hall.WMSWCD's updated Pollinator Bloom Chart, available at www.wmswcd.org, is a great guide for selecting native plants for pollinators.



The Xerces Society has trained staff at Sauvie Island Organics to incorporate pollinator plantings into commercial vegetable production. In summer, 2016, the Xerces Society and WMSWCD trained volunteers to monitor bee species on Sauvie Island and other areas of the district.

# **Priority Actions**

- Plant more native plants for pollinators.
- Additional surveys, research and education is needed to increase knowledge about native pollinator species and the native plants that sustain them.
- Education efforts with landowners and land managers should focus on identifying pollinators and native plants that support them.
- Secure additional project support, including funding, for establishing these habitats, delivering technical assistance to public and private landowners and land managers, and increasing and expanding monitoring efforts to include the Multnomah Channel Bottomlands.

# WETLAND AND AOUATIC **HABITAT**

# Background

Aquatic habitat in the Plan Area includes Multnomah Channel, streams in the Tualatin Mountains draining into the Channel, ponds and wetlands on Sauvie Island and Multnomah Channel lowlands, and Sauvie Island lakes, including Sturgeon, Steelman, McNary, and Crane. This habitat is critical for out-migrating juvenile salmonids, waterfowl, and other species including frogs, other amphibians and turtles.

As noted in the hydrology section above, the presence of dams and flood control on the Columbia River has attenuated the impact of spring freshets and flooding, resulting in a smaller mass of wetlands in the Plan Area. The lack of flushing flows has increased sedimentation in aquatic habitats such as Sturgeon Lake, and the reduced water levels have helped increased water temperature and facilitated the spread of invasive weeds like reed canary grass. In addition,

many of the historic side channels are now disconnected, limiting off-channel, slower-flowing water once available as refugia for juvenile fish needing space to feed and grow.

In addition, Sauvie Island lakes are critical for overwintering waterfowl, including many species of ducks and geese, plus tundra and trumpeter swans and sandhill cranes. In summer, osprey and a growing population of white pelicans feed in the larger lakes.

#### **GOAL:**

Measurable habitat improvement is the long-term goal, including an increase in the amount of off-channel habitat and a reduction of water temperatures and sediment levels. Shorter-term goals include expanding water quality monitoring efforts to determine current conditions, and projects to expand offchannel areas and enhance wetland habitats.

#### **Current Status and Recent Work**

WMSWCD currently monitors temperature (and occasionally aquatic insects as indicators of sediment levels) to help understand aquatic habitat conditions in streams and other flowing waters. This information helps guide where the organization conducts riparian habitat enhancement. For example, WMSWCD monitors streams in the Tualatin Mountains and supports volunteer monitoring in Multnomah Channel. Monitoring in three West Hills streams – Miller, McCarthy and Crabapple – began in 2009; efforts include continuous temperature sensors (spring through fall), and benthic sampling on a 5-year rotation.

Efforts to restore Sturgeon Lake have occurred for over a decade, with recent funding obtained from multiple public and private entities. Construction began in 2018.

A Sauvie Island Pond project began in 2012, working with nine landowners to review and identify wildlife improvement efforts on individual ponds. A link to more information is available on our Resource page.

Pond Projects to improve off-channel areas are in various stages of development or implementation. The J.R. Palensky Wildlife Mitigation Area (sometimes known as Burlington Bottoms) is a 417-acre site on the west side of Multnomah Channel that was purchased by BPA in 1991, and is managed by ODFW. It contains high-quality fish and wildlife species and is preserved primarily for protection of habitat for

multiple species. A reconnection plan was developed for Virginia Lake in Wapato Greenway on the east side of Multnomah Channel, but has not been implemented.

WMSWCD, with support from SIDIC and SIHP, has provided funding multiple times to build, install and maintain as many as 16 small floating structures in Sauvie Island canals for turtle basking habitat.

Additional work has been done on the north end of the island at the SIWA North Unit Management Area, sites near Crane Lake, and the main stem Columbia River at Willow Bar, as well as along Scappoose Creek where it enters Scappoose Bay in the Bottomlands.

WMSWCD manages a wetland reserve enhancement project at the mouth of McCarthy Creek at the base of the Tualatin Mountains. The project has restored fish passage to 4.5 miles upstream through removal of a failing culvert. The Conservation District is controlling invasive weeds and planting native trees and shrubs on 5 riparian acres, along with other enhancement elements.

# **Priority Actions**

- Reduce sediment transport into the streams of the Tualatin Mountains through landowner education and riparian planting efforts along the creeks.
- Engage landowners through workshops on wildlife benefits of pond and wetland habitats.
- Seek additional landowner interest and identify funding for wetland enhancements on remaining parcels along the channel, and in parcels throughout the Scappoose Bay Bottomlands.



- Encourage and assist landowners to control invasive weeds around their ponds and plant native sedges, rushes, willows and other herbaceous and woody wetland vegetation. Also encourage them to leave or place woody debris as places for wildlife to perch, bask or burrow under and as places to search for insects.
- Continue supporting efforts to place turtle basking rafts in Sauvie canals and elsewhere.
- Remove invasive plants and plant native species on the edges of and in waterbodies to improve habitat.

# **WATER QUALITY**

# Background

Water quality on Sauvie Island and the western portion of the Plan Area has not been well studied or documented, although surface water sampling has been done in Scappoose Bay, Multnomah Channel, and a few locations at the base of the Tualatin Mountains. Known issues are temperature, sediment, and bacteria levels (in parts of Scappoose Bay). Temperature data is available for non-summer months at a couple of locations along the canals on Sauvie Island.

Groundwater sampling information is limited. A review of the available DEQ data indicates a few locations where groundwater data has been collected, but there are no sampling requirements or regular collection programs. A large portion of the Plan Area is within the 100-year floodplain with significant groundwater resources identified in multiple areas (SIMC Plan).

Both surface and groundwater in the Plan Area is used to irrigate crops, which are grown in multiple soil types (see Section 3). Of the four major soil types found in the area, two are generally well-draining (Burlington and Sifton), while two are very poorly, or poorly-draining (Rafton and Sauvie). Agriculture activities occur over all of these soils, so the potential for groundwater infiltration from surface inputs varies depending on application methods, soil type, irrigation and other factors.

Most types of irrigation on Sauvie Island involve hand lines containing impact sprinkler heads. Other types are drip systems or those using sprinkler "guns" to irrigate large fields. Although

the soils on Sauvie Island are susceptible to erosion, they do not qualify for highly erodible land designation because there is no slope. Thus, infiltration can occur, but field erosion is limited.

Erosion can be a concern on canal slopes or steep stream banks, where a lack of vegetation creates potential for sloughing and erosion. The pumping system managed by SIDIC can affect the stability of saturated soils along canal banks. Maintenance dredging can also cause bank damage and sedimentation, as well as vegetation removal activities.

A growing concern is E. coli levels in irrigation water, particularly for smaller farms and u-pick stands.

The above factors contribute to water quality concerns, but much is unknown due to a lack of monitoring.

#### GOAL:

Develop an understanding of water quality conditions within the Plan Area, and identify management practices that address water quality concerns.

#### **Current Status and Recent Work**

Basic water quality monitoring is underway at six locations along Multnomah Channel. This includes weekly temperature and clarity samples, and monthly monitoring of turbidity and E. coli bacteria. Additional monitoring at one or two canal locations on Sauvie Island will be conducted in 2018.

As noted in the previous section, WMSWCD is monitoring water quality in three streams of the west Tualatin Mountains. Monitoring in Miller, McCarthy and Crabapple Creeks began



in 2009 and has increased understanding of soil erosion impacts along the steeper tributaries to Multnomah Channel. Sampling of temperature, clarity, bacteria and turbidity in Multnomah Channel began in fall 2016.

WMSWCD worked with the SBWC to research and publish and distribute a comprehensive guide for owners of floating homes and marina managers surrounding Sauvie Island and along Multnomah Channel. The guide, called Living on the Water, covers a wide variety of topics affecting water quality, including moorage facility management, floating home operations and upkeep, vegetation and animals, and recreational water use.

The SIDIC currently operates without a management practices plan that could address erosion prevention and control measures along the drainage canals. A funded project to complete an Operations and Maintenance Plan is underway, with expected completion by summer 2018.

# **Priority Actions**

- Continue and/or expand current water quality monitoring on the island, in the Tualatin Mountains, and the Scappoose Bay Bottomlands. Do additional testing for nitrate levels and other potentially harmful pollutants.
- Use monitoring data and additional research to identify sources impacting sediment runoff, elevated temperatures and other concerns; develop and implement action projects to address these.
- Implement appropriate actions to improve water quality on a long-term basis.
- Complete SIDIC Operations and Maintenance Plan for canal operations, including methods to increase vegetation along steeper canal banks.
- Identify reaches along canals with highest potential of erosion and implement a pilot project to demonstrate alternative canal maintenance and native vegetation planting; expand as funds and interest allow.
- Increase funding for technical resources and education, and encourage implementation of improved management practices.



Healthy soils tend to have lots of organic matter and diverse ecosystems of soil biota.

- Continue outreach to moorage owners and residents on best management practices for living on the water"
- Continue work with farmers to increase use of cover crops and refine fertilizer application and timing to avoid run-off of excess nutrients.

# **SOIL HEALTH & BIODIVERSITY**

# Background

Soil is a living organism that needs food and energy; healthy soil tends to have lots of organic matter and diverse ecosystems of soil biota. Loss of organic matter is just as much of a threat to the long-term productivity of the soil as wind and erosion. Healthy soil has many benefits to farm operations and to their bottom line. Healthy soil is more



#### **GIVE COVER CROPS A TRY**

For those eager to start cover cropping on their own, most online retailers and local farm and garden stores carry cover crop seeds. Seed mixes are best chosen based planting a cash / food crop. Incorporation into the soil on soil type and individual objectives, such as increasing organic matter, weed suppression, nitrogen accumulation or scavenging, soil protection, etc. In general, cereals and grasses build organic matter or scavenge nutrients while legumes (vetches, clovers, etc.) accumulate nitrogen. Using saturated -- to reduce damage to soil from equipment. a combination of these increases the chance of successful cover crop establishment and vigorous stands that outcompete weeds; a typical commercial mix has a 3:1 ratio of non-legumes to legumes. Mixes should be varied and adjusted year-to-year based on personal observations and results.

In western Oregon, cover crops are commonly planted in the fall, from September 15 to October 15.A fall cover crop provides winter cover for the soil and protection

from compaction and is ready to grow vigorously come spring. Mow or crimp the cover crop 4-6 weeks before can reduce the lag time between cutting cover crops and planting cash crops, but especially tall cover crops can bind tillage equipment. All field work should wait for dry spells of at least three days and never when the field is

If you want to supplement your nutrient management with cover crops, try the OSU Cover Crop Calculator. It calculates the nutrients made available by specific cover crops. Combined with regular soil tests and plant tissue analysis of the cover crops, it provides farmers with specific nutrient rates (in pounds per acre) and is used to set up a fertilizer plan for a given crop and year.

For more information on soil health and to learn more about cover crops, see our Resource page.

resilient to drought and has fewer crop diseases and pests. Soil with good structure absorbs and holds water better, and soil rich in organic matter need fewer nutrient inputs. The healthier and more diverse a soil, the better able it is to produce food and fiber.

The four basic principles of soil health are:

- 1. Keep it covered
- 2. Limit disturbance
- 3. Keep a living root in the soil AND
- 4. Diversify to benefit microorganisms

In practice, this means farmers should reduce tillage, either through no-till systems or crop residue management. It means planting cover crops to feed the soil and the ecosystems within it. Sowing diverse cover crops can improve drainage, increase organic matter, increase nitrogen levels, improve soil structure, suppress weeds and increase overall yield of cash crops. Overwintering cover crops

provide all these benefits at a time when most fields would otherwise be fallow. And, broadleaf cover crops such as clover and vetch are food sources for pollinators and other beneficial insects.

#### GOAL:

Increase the health of soils — in farm fields and beyond — by limiting disturbance, cover cropping/keeping soils covered, and otherwise creating conditions that maintain soil structure and diversify beneficial microorganisms. Increase the awareness of the importance and principles of soil health.

#### **Current Status and Recent Work**

WMSWCD engaged and funded OSU Extension work with Sauvie Island farmers to introduce cover crops to improve soil health and reduce fertilizer inputs and costs.

WMSWCD's Soil Health program encourages farmers to adopt cover cropping as a farm practice by paying for cover crop seed for up to three years, while the landowner provides the labor and equipment to plant it. Seed mixes

are fully tailored to the situation of the particular farmer. As of 2018, 15 farms on Sauvie Island have participated in the program, covering more than 133 acres.

## **Priority Actions**

- WMSWCD will continue cost-share cover cropping programs for farmers.
- WMSWCD will continue efforts to encourage farmers and other landowners to follow the principles of soil health.

# **COMMUNITY SCIENCE**

# Background

Trained volunteers have been invaluable in assessing and monitoring species populations on Sauvie Island and the Multnomah Channel Bottomlands, as well as water quality in Multnomah Channel. The wealth of resulting data is very useful to ecologists, biologists and others working on projects in the area. It has been a meaningful and satisfying way for community members to learn about and engage in conservation.

#### **GOAL:**

Continue to add to the body of information on species presence and abundance and natural resource conditions in the Plan Area with the assistance of trained volunteers using specified protocols.

# **Current Status and Recent Work**

Elite birder volunteers organized by the Audubon Society of Portland have monitored bird populations at several locations on Sauvie Island for more than a decade, using transects and point counts.

Sauvie Island Habitat Partnership has monitored amphibian egg masses in several ponds and wetlands on both Sauvie Island and the Multnomah Channel Bottomlands. Metro has also used volunteers for this pursuit.



Purple martins on the island have been monitored for more than three decades using the protocols of the Purple Martin Conservation Association.

Osprey nests have been mapped using handheld GPS units and tracked on the island to determine nesting success and the interval between nests.

Turtle surveys were conducted on Sauvie Island in 2013.

Aquatic plant surveys were conducted on numerous water bodies on Sauvie Island by volunteer botanists from the Native Plant Society of Oregon.

Annual Christmas Bird Counts on Sauvie Island (the area of which includes the Multnomah County Bottomlands) have been conducted for more than half a century.

eBird records posted by various birders have provided invaluable information on species presence and abundance.

Oregon white oak trees were mapped in the Plan Area, using mobile technology, both for WMSWCD and for the regional OakQuest project of the Intertwine Alliance Oak-Prairie Workgroup.

Water quality monitoring has been conducted by moorage residents along Multnomah Channel with support from SBWC and WMSWCD.

WMSWCD has trained and engaged volunteers to identify and monitor pollinating insects using woody and herbaceous plants in WMSWCD-supported restoration projects.

# **Priority Actions**

- Continue and expand current efforts to collect data on birds and other species, measure water quality and map native trees and plant species in the Plan Area.
- Look into the feasibility of conducting bat surveys.
- Consider conducting a bioblitz (an intense period of biological surveying) in the area.
- Using the list in this document, collect species and submit herbarium vouchers on plants that have not been documented in many years.

# I AND USF PLANNING

# Background

Land use issues on Sauvie Island and the Multnomah Channel bottomlands have focused on maintaining the rural character of the island and minimizing impacts from the area's role as a regional recreational and tourist destination.

To this end, the SIMC Rural Area Plan was originally adopted in 1997. The 2015 plan update includes a vision statement, background information, inventory and zoning maps, and land use and transportation policies, plus seven background reports. The reports cover significant agriculture and agritourism, natural and cultural resources, marinas and floating homes, public and semi-public facilities, and transportation concerns. The updated plan was produced through a process that included multiple outreach committees, planning briefings, open houses and other activities.

The plan contains policies to govern future land uses within the Plan Area. Each of the six chapters identifies and addresses land use impacts. See the Resource Page for a link to the SIMC Rural Area Plan.

The policies in the SIMC Rural Area Plan addressing natural resources are shown on pages 48 and 49.

In 2016 the county updated the Multnomah County Comprehensive Plan (MCCP) for all of the county's unincorporated areas, including Sauvie Island and



Sauvie Island's designation as a "rural reserve" by Multnomah County protects farmlands and natural resources by prohibiting development at intensities greawhat is currently permitted by zoning.

Multnomah Channel. MCCP policies impacting natural resources are essentially identical to those developed for the SIMC Rural Area Plan. MCCP contains strategies to carry out the plan policies.

Provide full implementation of the natural resource policies in the SIMC Rural Area Plan and Multnomah County Comprehensive plans.

#### **Current Status and Recent Work**

Multnomah County planning staff are amending county codes to reflect policies in the 2015 SIMC Rural Area Plan.

The SIMC Rural Area Plan was adopted by Multnomah County in 2015, strengthening policies that protect natural resources. It contains specific strategies to implement natural resource policies for Sauvie Island and Multnomah Channel.

The Scappoose Bay Watershed Council has worked with the City of Scappoose on restoration planning for Scappoose Creek, above the Bottomlands, and is establishing working relationships to address additional projects.

Several restoration projects are in the early stages of work on the larger tidal properties in the northern portion of the Bottomlands. The City of Scappoose is working on updates to its comprehensive plan and addressing issues pertaining to parks, transportation, and industrial airparks.

# Sauvie Island and Multnomah Channel Rural Area Plan – Natural resource policies relevant to this plan.

**Policy 3.1** – Collaborate and partner with private, public and non-profit organizations and tribes to adopt and maintain an inventory of natural systems in the planning area, document restoration projects, and develop strategies to address natural resource issues including but not limited to hydrology, climate change, changes in regional geography, wildlife and habitat conservation, restoration and enhancement, and educational programs.

**Policy 3.2** – Encourage voluntary conservation efforts such as conservation easements and community-based restoration projects that complement Multnomah County's Goal 5 (Natural and Cultural Resources) and Goal 15 (Willamette River Greenway) regulatory programs and if possible, extend the Wildlife Habitat tax deferral to MUA lands.

**Policy 3.3** – Coordinate with federal and state agencies, including National Oceanic and Atmospheric Administration Fisheries Division (NOAA Fisheries) to develop design standards that protect salmon habitat and fish passage within and along the Multnomah Channel and its tributaries and ensure compliance with the Endangered Species Act (ESA).

**Policy 3.4** – Update the inventory of surface water resources and associated riparian areas in compliance with Goal 5 requirements. Apply the Significant Environmental Concern overlay to significant wetlands (SEC-w) and streams (SEC-s) in the planning area.

**Policy 3.5** – Where possible, streamline and simplify the Multnomah County Code to provide and encourage fish and wildlife habitat restoration and enhancement projects on public and private lands conducted by natural resource public agencies such as Metro, Multnomah Soil and Water Conservation Districts and Oregon Department of Fish and Wildlife. **Policy 3.6** – Multnomah County should work collaboratively with the Sauvie Island Drainage Improvement Company, state and federal agencies, and non-profit organizations to maintain the drainage and flood-control functions provided by the Company while restoring natural systems where appropriate.

**Policy 3.7** – Adopt a "dark sky" ordinance for the planning area and work with the City of Portland, Port of Portland and other adjacent jurisdictions and agencies towards reducing light pollution from sources beyond the plan area.

**Policy 3.8** – Encourage educational programs regarding the maintenance and restoration of wildlife habitat in the planning area, including programs addressing:

- a) Maintenance and restoration of wildlife corridors.
- b) Restoration and enhancement of wetlands, riparian areas and grasslands.
- c) Planting of native vegetation hedgerows.
- d) Conserving Oregon white oak habitat and bottomland cottonwood/ash forests.
- e) Use of wildlife-friendly fencing.

**Policy 3.12** – Recognize and celebrate the heritage value of the natural resources of Sauvie Island to Native American tribes, including historic wetlands, riparian areas, water bodies and oak uplands. Encourage and support the protection and restoration of these resources.

**Policy 3.13** – Continue to explore and encourage opportunities to conduct selected dredging to increase depth, flows, flushing, and circulation action in Sturgeon Lake in coordination with partner agencies and organizations. Support the dredging and reconstruction of the Dairy Creek Channel between the Columbia River and Sturgeon Lake to allow it

to remain open for 8-10 months of each year, and contribute to the cost of replacing two failed culverts where Reeder Road crosses Dairy Creek.

**Policy 3.14** – Direct the Multnomah County Vector Control staff to coordinate with Oregon Department of Fish and Wildlife, using that agency's map of sensitive areas and their Vector Control Guidance for Sensitive Areas to identify important habitat for sensitive species like red-legged frogs and native turtles where an altered protocol should be used. The county's vector control staff is encouraged to act as a resource in efforts to educate and collaborate with landowners about natural means of mosquito control.

Policy 3.15 – Recommend that any fill generated as a result of dredging activities be located on Sauvie Island only under the following conditions:

- a) To assist in flood control.
- b) Not on designated wetlands.
- c) Not on high value farmland unless placement of such fill improves a farm's soils or productivity.
- d) In areas where it will not negatively impact wildlife habitat.

**Policy 3.16** – Review internal protocols related to road and right-of-way maintenance, including roadside hedgerow trimming and weed eradication. Work with the West Multnomah Soil & Water Conservation District, ODFW and the Sauvie Island Habitat Partnership to protect wildlife and manage invasive plant species to ensure that habitat and water resource restoration projects are coordinated with county road maintenance and drainage control programs.

Ensure that non-profit organizations and property owners are aware of county programs that may limit wildlife habitat restoration projects, and that road county staff are aware of existing and completed habitat restoration projects when they conduct their operations. To implement this policy, the County Road Maintenance program will review the following recommendations:

- a) Except in emergency situations, County road mowing should be done between August 15 and March 15 to minimize impact to nesting birds, and workers should avoid mowing at identified turtle, frog and salamander crossings during nesting season (May and September).
- b) Culverts under county roads should be surveyed, then repaired and replaced as needed to limit barriers to fish and wildlife passage.
- c) County staff should work with ODFW and the Sauvie Island Habitat Partnership to identify and mitigate in areas where concentrations of small wildlife cross county roads.
- d) Mowing equipment should be regularly cleaned so that seeds of invasive plants are not spread into areas where they have not yet been introduced.
- e) County staff should confer with the West Multnomah Soil & Water Conservation District on best management practices before removing invasive weeds along road right-of-way.
- f) County staff should be trained to recognize invasive and desirable native plant species; Multnomah County should prioritize plant species for control.
- g) County staff should inform property owners of the existing Owner Vegetation Maintenance Agreement, which allows abutting property owners to maintain right-of-way vegetation.

**Policy 3.17** – Update the Willamette River Greenway standards in the Multnomah County Code for clarity consistent with implementing rules and statutes.

## **Priority Actions**

- Establish a process of communication and interaction among state and local government agencies, special districts and community members, and incorporate restoration actions and concerns into development planning.
- Identify land-use changes that have, or will likely have, an impact on watershed natural resources, and incorporate city and county planning and zoning changes into ongoing restoration prioritization.
- Identify potential land management areas of concern with respect to natural resources that are not being addressed in the existing planning documents.
- Continue work with local governments through channels established with the SIMC Plan, and ongoing projects with the City of Scappoose and Columbia County. Provide input and information about additional land management policies to protect and enhance resources.
- Educate landowners on the updated natural resources policies, and assist them in complying with those that impact their properties.
- WMSWCD and other SWCDs are working with ODFW

- to develop resources for establishing and monitoring habitat deferral plans on EFU and MUA-zoned lands.
- Encourage Multnomah County to designate significant oak stands as significant natural resources under Goal 5.

# STURGEON LAKE **RESTORATION**

## Background

Sturgeon Lake, managed as a wildlife refuge by ODFW, is one of the premier natural and biologically significant aquatic and wildlife habitats in the state. It was identified in the Oregon Conservation Strategy as a "conservation opportunity area" for its importance to salmon and other fish and wildlife species.

Levees built on Sauvie Island in 1941, and construction of Bonneville and Grand Coulee Dams, significantly altered natural flows from the Columbia River through Sturgeon Lake and the Gilbert River into Multnomah Channel. This resulted in increased lake sedimentation, and significantly reduced aquatic habitat function.





Sturgeon Lake is an important link in the Pacific Flyway for waterfowl and a wide variety of bird species, offering winter habitat to 200,000 geese alone. In addition, juvenile salmon will leave the main river and seek refuge from high flows within the lake and sloughs. They use this time to increase in size and heartiness which in turn increases their likelihood of survival when they reach the ocean. Restoring flushing flows to Sturgeon Lake for salmon habitat restoration is specifically named as a state strategy.

#### **GOAL:**

Restore the functionality of Sturgeon Lake by reconnecting it to the Columbia River through Dairy Creek.

#### **Current Status and Recent Work**

WMSWCD, in partnership with BPA, Columbia River Estuary Study Taskforce (CREST), and multiple other supporters, began construction on restoring flow to Sturgeon Lake in the summer of 2018 by reestablishing the connection between the lake and the Columbia River through the Dairy

Creek channel. Construction for the project is estimated at \$3 million. The project is replacing two failing culverts with a bridge over Dairy Creek at Reeder Road, removing the sediment plug at the creek's confluence with the Columbia River and reconstruct Dairy Creek to allow fish passage in and out of Sturgeon Lake through the summer.

#### **Priority Actions**

- Remove the sediment plug at the mouth of Dairy Creek and reconstruct the channel.
- Remove invasive species along the lake shores and Dairy Creek and re-seed/re-plant with invasive species.
- Replace the failed culvert over Dairy Creek with a bridge that allows better hydrologic flushing from Columbia River spring flows.
- Continue to monitor the water quality, invasive species introductions, wetland fringe habitat, and the hydrology of the lake with the Columbia River.

# **APPENDICES**

| APPENDIX I: WILDLIFE              | 53  |
|-----------------------------------|-----|
| APPENDIX 2: PLANT SPECIES         | 59  |
| APPENDIX 3: SPECIES OF CONCERN    | 76  |
| APPENDIX 4: INVASIVE SPECIES      | 90  |
| APPENDIX 5: PLANT COMMUNITIES     | 97  |
| APPENDIX 6: CONSERVATION PROJECTS | 103 |

# **APPENDIX I**

# SAUVIE ISLAND/MULTNOMAH CHANNEL BOTTOMLANDS WILDLIFE

# **BIRDS**

Hooded Merganser\*

S March –May U Uncommon S June – August O Occasional F September – November R Rare \* Breeds locally # Species of concern W December – February C Common

| S S F W  Snow Goose U C C  Ross's Goose R  Greater White-fronted Goose U R  Cackling Goose C C C  Canada Goose * (#-Dusky) C U C  Trumpeter Swan R  Tundra Swan U C C  Wood Duck* C U U U  Blue-wing Teal U O R  Cinnamon Teal C U U U  Northern Shoveler C O C  Gadwall* C O U C  Eurasian Wigeon U U C  Mallard* C C C  Northern Pintail* C U C  Green-winged Teal C U C  Green-winged Teal C U C  Canvasback U C C  Redhead O R R  Ring-necked Duck C O U C  Greater Scaup U U C  Surf Scoter C R  White-winged Scoter  Bufflehead C R C  Common Goldeneye O O U  Barrow's Goldeneye  |                             |   |   |   |   |
|--|-----------------------------|---|---|---|---|
| Ross's Goose Greater White-fronted Goose Greater White-fronted Goose Greater White-fronted Goose C Canada Goose C Canada Goose C Canada Goose C CTrumpeter Swan C C C C C C C C C C C C C C C C C C C  | WATERFOWL                   | S | S | F | W |
| Greater White-fronted Goose  Brant  Cackling Goose  C  Canada Goose * (#-Dusky)  C  Trumpeter Swan  R  Tundra Swan  U  C  Wood Duck*  C  Cinnamon Teal  C  Gadwall*  C  Eurasian Wigeon  American Wigeon  Mallard*  C  C  C  C  C  C  C  C  C  C  C  C  C  | Snow Goose                  | U |   | С | С |
| Brant Cackling Goose C Canada Goose * (#-Dusky) C Trumpeter Swan R Tundra Swan U Tundra Swan U Blue-wing Teal C Cinnamon Teal C C C Gadwall* C C C C C C C C C C C C C C C C C C   | Ross's Goose                |   |   |   | R |
| Cackling Goose C C C C Canada Goose * (#-Dusky) C U C C Trumpeter Swan R U U Tundra Swan U C C Wood Duck* C U U R Blue-wing Teal U O R R Cinnamon Teal C U U U Northern Shoveler C O C C Gadwall* C O U C Eurasian Wigeon U U U American Wigeon C C C C Mallard* C C C C Northern Pintail* C U C C Green-winged Teal C U C C Green-winged Teal C U C C Canvasback U C C Redhead O R R O Ring-necked Duck C O U C Greater Scaup U U U Lesser Scaup C C C Surf Scoter R White-winged Scoter Bufflehead C R C C Common Goldeneye  | Greater White-fronted Goose | U | R | U | U |
| Canada Goose * (#-Dusky)  Range Ganada Goose * (#-Dusky)  Range Ganada Goose * (#-Dusky)  Canada | Brant                       |   |   |   | R |
| Trumpeter Swan R U U Tundra Swan U C C Wood Duck* C C U U Blue-wing Teal U O R R Cinnamon Teal C U U U Northern Shoveler C O C C Gadwall* C O U C Eurasian Wigeon U U U American Wigeon C C C Mallard* C C C C Northern Pintail* C U C C Green-winged Teal C U C C Ganvasback U U C C Redhead O R R C Redhead O R R C Greater Scaup U U U Lesser Scaup C C C Surf Scoter C R White-winged Scoter Bufflehead C R C C C C C C C C C C C C C C C C C C  | Cackling Goose              | С |   | С | С |
| Tundra Swan  U C C Wood Duck* C C U Blue-wing Teal U O R R Cinnamon Teal C U U U Northern Shoveler C Gadwall* C Eurasian Wigeon U American Wigeon C Mallard* C C C C C C C C C C C C C C C C C C C   | Canada Goose * (#-Dusky)    | С | U | С | С |
| Wood Duck*  C C U U  Blue-wing Teal  U O R R  Cinnamon Teal  C U U U  Northern Shoveler  C O C  Gadwall*  C O U C  Eurasian Wigeon  American Wigeon  C C C  Mallard*  C C C  C  Northern Pintail*  C U C  Green-winged Teal  C U C  Canvasback  U U C  Redhead  O R R  C C  Greater Scaup  U U U  U  C  C  Surf Scoter  White-winged Scoter  Bufflehead  C C C  C U C  C C  C C  C C  C C  C C   | Trumpeter Swan              | R |   | U | U |
| Blue-wing Teal U O R R Cinnamon Teal C U U U Northern Shoveler C O C C Gadwall* C O U C Eurasian Wigeon U U U American Wigeon C U C Mallard* C C C C Northern Pintail* C U C Green-winged Teal C U C Canvasback U U C Redhead O R R O Ring-necked Duck C O U C Greater Scaup U U U Lesser Scaup C C C Surf Scoter C R White-winged Scoter Bufflehead C R C C Common Goldeneye O O O  | Tundra Swan                 | U |   | С | С |
| Cinnamon Teal C U U U Northern Shoveler C O C Gadwall* C O U C Eurasian Wigeon U U U American Wigeon C U C Mallard* C C C Northern Pintail* C U C Green-winged Teal C U C C Canvasback U U C Redhead O R R O Ring-necked Duck C O U C Greater Scaup U U U Lesser Scaup C C C Surf Scoter C R White-winged Scoter Bufflehead C R C Common Goldeneye O O O   | Wood Duck*                  | С | С | U | U |
| Northern Shoveler  Gadwall*  C Gadwall*  C Gu Gadwall*  C Gu   | Blue-wing Teal              | U | 0 | R | R |
| Gadwall*  C O U C Eurasian Wigeon  U U U  American Wigeon  C U C  Mallard*  C C C  Northern Pintail*  C U C  Green-winged Teal  C U C  Canvasback  U U C  Redhead  O R R O  Ring-necked Duck  C O U C  Greater Scaup  U U U  Lesser Scaup  C C C  Surf Scoter  White-winged Scoter  Bufflehead  C C C  C C  O O O  | Cinnamon Teal               | С | U | U | U |
| Eurasian Wigeon U U U  American Wigeon C U C C  Mallard* C C C C  Northern Pintail* C U C C  Green-winged Teal C U C C  Canvasback U U C C  Redhead O R R O  Ring-necked Duck C O U C  Greater Scaup U U U  Lesser Scaup C C C  Surf Scoter O R  White-winged Scoter  Bufflehead C R C C  Common Goldeneye O O O   | Northern Shoveler           | С | 0 | С | С |
| American Wigeon C U C C  Mallard* C C C C  Northern Pintail* C U C  Green-winged Teal C U C  Canvasback U U C  Redhead O R R O  Ring-necked Duck C O U C  Greater Scaup U U U  Lesser Scaup C C  Surf Scoter C C  Bufflehead C R C  Common Goldeneye O O O   | Gadwall*                    | С | 0 | U | С |
| Mallard* C C C C Northern Pintail* C U C Green-winged Teal C U C C Canvasback U U C Redhead O R R O Ring-necked Duck C O U C Greater Scaup U U U U Lesser Scaup C C C Surf Scoter White-winged Scoter Bufflehead C R C C C Common Goldeneye O O O  | Eurasian Wigeon             | U |   | U | U |
| Northern Pintail*  C U C C Green-winged Teal  C U C C Canvasback  U U C Redhead  O R R R O Ring-necked Duck  C O U C Greater Scaup  U U U U C C C C C C C C C C C C C C C  | American Wigeon             | С | U | С | С |
| Green-winged Teal C Canvasback U C Redhead O Ring-necked Duck C Greater Scaup U U U U U U U U U U U U U U U U U U U  | Mallard*                    | С | С | С | С |
| Canvasback  Redhead  ORR R  Ring-necked Duck  Greater Scaup  UUUU  Lesser Scaup  CCC  Surf Scoter  White-winged Scoter  Bufflehead  CRR CC  Common Goldeneye  ORR  OOO  OOO  | Northern Pintail*           | С | U | С | С |
| Redhead O R R O Ring-necked Duck C O U C Greater Scaup U U U Lesser Scaup C C C Surf Scoter O R White-winged Scoter R Bufflehead C R C C Common Goldeneye O O O  | Green-winged Teal           | С | U | С | С |
| Ring-necked Duck C Greater Scaup U Lesser Scaup C C Surf Scoter White-winged Scoter Bufflehead C C C C C C C C C C C C C C C C C C C   | Canvasback                  | U |   | U | С |
| Greater Scaup U U U Lesser Scaup C C C Surf Scoter O R White-winged Scoter Bufflehead C C C C C C C C C C C C C C C C C C C  | Redhead                     | 0 | R | R | 0 |
| Lesser Scaup C C C Surf Scoter O R White-winged Scoter R Bufflehead C R C C Common Goldeneye O O O   | Ring-necked Duck            | С | 0 | U | С |
| Lesser Scaup C C C Surf Scoter O R White-winged Scoter R Bufflehead C R C C Common Goldeneye O O O   | Greater Scaup               | U |   | U | U |
| White-winged Scoter R Bufflehead C R C C Common Goldeneye O O O  | ·                           | С |   | С | С |
| Bufflehead C R C C Common Goldeneye O O O  | ·                           |   |   | 0 | R |
| Bufflehead C R C C Common Goldeneye O O O  | White-winged Scoter         |   |   | R |   |
| •  | · ·                         | С | R | С | С |
| •  | Common Goldeneve            | 0 |   | 0 | 0 |
|  | •                           | 0 |   | 0 | U |

U U O C

| Common Merganser             | U |   | U      | С      |
|------------------------------|---|---|--------|--------|
| Red-breasted Merganser       | R |   |        | R      |
| Ruddy Duck                   | С | R | С      | С      |
| UPLAND GAME BIRDS            | S | S | F      | W      |
| California Quail+            | U | U | U      | U      |
| Ruffed Grouse                | R | R | R      | R      |
| LOONS AND GREBES             | S | S | F      | W      |
| Red-throated Loon            | U |   |        | U      |
| Pacific Loon                 |   |   | R      | R      |
| Common Loon                  | 0 |   | 0      | 0      |
| Pied-billed Grebe*           | С | С | С      | С      |
| Horned Grebe                 | 0 |   | 0      | 0      |
| Eared Grebe                  |   |   | R      | R      |
| Red-necked Grebe             |   |   | 0      | 0      |
| Western Grebe                | U | 0 | U      | U      |
| Clark's Grebe                |   | 0 | 0      | 0      |
| CORMORANTS                   | S | S | F      | W      |
| Double-crested Cormorant     | С | U | С      | С      |
| PELICANS                     | S | S | F      | W      |
| American White Pelican       | U | С | С      | U      |
| HERONS/EGRETS/ ALLIES        | S | S | F      | W      |
| American Bittern             | 0 | 0 | 0      | 0      |
| Great Blue Heron*            | С | С | С      | С      |
| Great Egret                  | С | С | С      | С      |
| Snowy Egret                  |   |   | R      | R      |
| Green Heron*                 | U | U | U      | 0      |
| VULTURES/EAGLES/HAWKS        | S | S | F      | W      |
| Turkey Vulture*              | С | С | U      | U      |
|                              | _ | _ |        |        |
| Osprey*                      | С | С | С      | U      |
| Osprey*<br>White-tailed Kite | _ |   | C<br>R | U<br>R |

+ Non-native

Updated 6/8/18

| Golden Eagle           | R |   |   | R |
|------------------------|---|---|---|---|
| Northern Harrier*      | С | U | С | С |
| Sharp-shinned Hawk     | U | U | U | U |
| Cooper's Hawk*         | U | U | U | U |
| Bald Eagle*            | С | U | С | С |
| Northern Goshawk       |   |   | R | R |
| Red-shouldered Hawk    | 0 | 0 | U | U |
| Swainson's Hawk        | R |   | R |   |
| Red-tailed Hawk*       | С | С | С | С |
| Rough-legged Hawk      | 0 |   | 0 | 0 |
| RAILS AND GALLINULES   | S | S | F | W |
| Virginia Rail*         | U | U | U | U |
| Sora*                  | U | U | U | 0 |
| American Coot*         | С | С | С | С |
| CRANES                 | S | S | F | W |
| Sandhill Crane         | С | 0 | С | С |
| SHOREBIRDS             | S | S | F | W |
| American Avocet        |   | R | 0 |   |
| Black-bellied Plover   | U | U | U |   |
| American Golden Plover |   |   | R |   |
| Semipalmated Plover    | R | 0 | 0 |   |
| Killdeer*              | С | С | С | С |
| Marbled Godwit         |   |   | R |   |
| Stilt Sandpiper        |   | R | R |   |
| Sanderling             |   | 0 | 0 |   |
| Dunlin                 | U | 0 | U | U |
| Baird's Sandpiper      |   | 0 | 0 |   |
| Least Sandpiper        | U | С | С | 0 |
| Pectoral Sandpiper     | R | 0 | 0 |   |
| Semipalmated Sandpiper |   | 0 | 0 |   |
| Western Sandpiper      | С | С | С |   |
| Short-billed Dowitcher | U | U | U |   |
| Long-billed Dowitcher  | 0 | С | С | 0 |
| Wilson's Snipe*        | U | 0 | U | U |
| Wilson's Phalarope     | R | R | R |   |
| Red-necked Phalarope   | 0 | 0 | 0 |   |
| Whimbrel               | R |   |   |   |
| Spotted Sandpiper*     | U | U | U | U |
| Solitary Sandpiper*    | R | R | R |   |
| Greater Yellowlegs     | U | С | С | 0 |
| Lesser Yellowlegs      | 0 | С | С |   |
|                        |   |   |   |   |

| CHILC AND TERMS               | S | c | -        | 14/    |
|-------------------------------|---|---|----------|--------|
| GULLS AND TERNS Sabine's Gull | 3 | S | <b>F</b> | W      |
| Bonaparte's Gull              | U | 0 | U        | R      |
| Franklin's Gull               | U | 0 | 0        | K      |
| Mew Gull                      | С | 0 | _        | _      |
|                               | C | U | U        | C<br>C |
| Ring-billed Gull Western Gull | U | U | U        | U      |
| California Gull               | U | С | С        | C      |
|                               | _ | C | _        | _      |
| Herring Gull<br>Iceland Gull  | U |   | U<br>U   | C<br>U |
|                               | _ | _ | _        |        |
| Glaucous-winged Gull          | U | 0 | С        | С      |
| Glaucous Gull                 | • | _ |          | R      |
| Caspian Tern#                 | 0 | 0 | U        |        |
| Common Tern                   |   | 0 | 0        |        |
| Forster's Tern                | _ | R | R<br>-   | 227    |
| PIGEONS AND DOVES             | S | S | F        | W      |
| Rock Pigeon+                  | C | C | C        | С      |
| Band-tailed Pigeon            | U | U | U        | R      |
| Eurasian-collared Dove*+      | С | С | С        | С      |
| Mourning Dove*                | С | С | C<br>-   | C      |
| OWLS                          | S | S | F        | W      |
| Barn Owl*                     | U | U | U        | U      |
| Western Screech-Owl*          | U | U | U        | U<br>  |
| Great Horned Owl*             | U | U | U        | U      |
| Northern Pygmy-Owl            |   | _ | R        | R      |
| Barred Owl                    | 0 | 0 | 0        | 0      |
| Short-eared Owl#              | R | _ | R        | R      |
| Long-eared Owl                | R | R | R        | R      |
| Northern Saw-whet Owl         | 0 | 0 | 0        | 0      |
| NIGHTJARS                     | S | S | F        | W      |
| Common Nighthawk#             | _ | R | R<br>–   |        |
| SWIFTS                        | S | S | F        | W      |
| Vaux's Swift*                 | U | С | U<br>-   |        |
| HUMMINGBIRDS                  | S | S | F        | W      |
| Anna's Hummingbird*           | С | С | С        | С      |
| Rufous Hummingbird*           | С | С | 0        |        |
| KINGFISHERS                   | S | S | F        | W      |
| Belted Kingfisher*            | С | С | C<br>-   | С      |
| WOODPECKERS                   | S | S | F        | W      |
| Northern Flicker*             | C | C | C        | C      |
| Pileated Woodpecker*          | U | U | U        | U      |
| Lewis's Woodpecker            | R | R | R        |        |

| Red-breasted Sapsucker*   | U | U | U | U |
|---------------------------|---|---|---|---|
| Downy Woodpecker*         | С | С | С | С |
| Hairy Woodpecker*         | U | U | U | U |
| FALCONS                   | S | S | F | W |
| American Kestrel*         | С | С | С | С |
| Merlin                    | 0 |   | 0 | 0 |
| Peregrine Falcon          | U | U | U | U |
| TYRANT FLYCATCHERS        | S | S | F | W |
| Olive-sided Flycatcher#   | 0 |   | 0 | 0 |
| Western Wood-Pewee*       | С | С | С |   |
| Willow Flycatcher*#       | U | С | U |   |
| Hammond's Flycatcher      | 0 | 0 | 0 |   |
| Dusky Flycatcher          | R |   |   |   |
| Pacific-slope Flycatcher* | U | U | R |   |
| Black Phoebe              | R | 0 | 0 | R |
| Say's Phoebe              | 0 |   | R | 0 |
| Western Kingbird          | R | R |   |   |
| SHRIKES                   | S | S | F | W |
| Northern Shrike           | 0 |   | 0 | 0 |
| VIREOS                    | S | S | F | W |
| Hutton's Vireo            | U | U | U | U |
| Cassin's Vireo            | 0 | U |   |   |
| Warbling Vireo*           | С | С | U |   |
| Red-eyed Vireo            |   | U |   |   |
| JAYS, CROWS AND RAVENS    | S | S | F | W |
| Steller's Jay             | U | U | U | С |
| California Scrub Jay*     | С | С | С | С |
| American Crow*            | С | С | С | С |
| Common Raven              | U | U | U | U |
| LARKS                     | S | S | F | W |
| Horned Lark               | R |   | U | С |
| MARTINS AND SWALLOWS      | S | S | F | W |
| No. Rough-winged Swallow  | U | U | 0 |   |
| Purple Martin*#           | С | С | 0 |   |
| Tree Swallow*             | С | С | U | U |
| Violet-green Swallow*     | С | С | U |   |
| Barn Swallow*             | С | С | С | 0 |
| Bank Swallow*             |   | 0 | 0 |   |
| Cliff Swallow*            | U | U | U |   |
|                           |   |   |   |   |

| CHICKADEES AND BUSHTITS      | S | S | F | W |
|------------------------------|---|---|---|---|
| Black-capped Chickadee*      | С | С | С | С |
| Chestnut-backed Chickadee*   | U | U | U | U |
| Bushtit*                     | С | С | С | С |
| NUTHATCHES                   | S | S | F | W |
| Red-breasted Nuthatch*       | 0 | 0 | С | 0 |
| White-breasted Nuthatch*#    | С | С | С | С |
| TREE CREEPERS                | S | S | F | W |
| Brown Creeper*               | С | С | С | С |
| WRENS                        | S | S | F | W |
| House Wren*                  | С | С | U |   |
| Pacific Wren                 | U | U | U | U |
| Marsh Wren*                  | С | U | U | U |
| Bewick's Wren*               | С | С | С | С |
| KINGLETS                     | S | S | F | W |
| Golden-crowned Kinglet       | U | 0 | U | С |
| Ruby-crowned Kinglet         | U |   | С | С |
| THRUSHES                     | S | S | F | W |
| Western Bluebird#            | R |   | R |   |
| Swainson's Thrush*           | U | С | U |   |
| Hermit Thrush                | U |   | U | 0 |
| American Robin*              | С | С | С | С |
| Varied Thrush                | U |   | U | U |
| STARLINGS                    | S | S | F | W |
| European Starling* +         | С | С | С | С |
| PIPITS                       | S | S | F | W |
| American Pipit               | 0 |   | С | С |
| WAXWINGS                     | S | S | F | W |
| Cedar Waxwing*               | С | С | U | U |
| WOOD WARBLERS                | S | S | F | W |
| Orange-crowned Warbler*      | С | U | U | 0 |
| Nashville Warbler            | 0 |   |   |   |
| MacGillivray's Warbler       | 0 | 0 | R |   |
| Common Yellowthroat*         | С | С | С | R |
| Yellow Warbler*              | С | С | U |   |
| Yellow-rumped Warbler*       | С | U | С | U |
| Black-throated Gray Warbler* | U | 0 | U |   |
| Townsend's Warbler           | U |   | U | U |
| Hermit Warbler               | R |   |   |   |
| Wilson's Warbler             | С | С | 0 |   |

| <b>NEW WORLD SPARROWS</b> | S | S | F | W |
|---------------------------|---|---|---|---|
| Chipping Sparrow          | 0 | 0 | 0 |   |
| Clay-colored Sparrow      | R |   | R | R |
| Fox Sparrow               | С |   | С | С |
| Dark-eyed Junco           | U | U | С | С |
| White-crowned Sparrow     | С | U | С | С |
| Golden-crowned Sparrow    | С |   | С | С |
| Harris's Sparrow          | R |   |   | R |
| White-throated Sparrow    | U |   | U | U |
| Savannah Sparrow*         | С | С | U | U |
| Song Sparrow*             | С | С | С | С |
| Lincoln's sparrow         | U |   | U | U |
| Swamp Sparrow             | 0 |   | 0 | 0 |
| Spotted Towhee*           | С | С | С | С |
| YELLOW-BREASTED CHAT      | S | S | F | W |
| Yellow-breasted Chat#     | 0 | 0 |   |   |
| CARDINALS/GROSBEAKS       | S | S | F | W |
| Western Tanager           | U | U | 0 |   |
| Black-headed Grosbeak*    | С | С | 0 |   |
| Lazuli Bunting            | 0 | U | 0 |   |
|                           |   |   |   |   |

| BLACKBIRDS               | S | S | F | W |
|--------------------------|---|---|---|---|
| Yellow-headed Blackbird* | 0 | 0 | 0 |   |
| Western Meadowlark*#     | U | 0 | U | С |
| Bullock's Oriole*        | U | С | U |   |
| Red-winged Blackbird*    | С | С | С | С |
| Brown-headed Cowbird*    | С | С | U | U |
| Rusty Blackbird          |   |   | R | R |
| Brewer's Blackbird*      | С | С | С | С |
| FINCHES                  | S | S | F | W |
| Evening Grosbeak         | 0 | 0 | 0 |   |
| House Finch*             | С | С | С | С |
| Purple Finch*            | U | U | U | U |
| Red Crossbill            | 0 |   |   | 0 |
| Pine Siskin              | 0 | 0 | U | 0 |
| Lesser Goldfinch         | С | U | С | С |
| American Goldfinch*      | С | С | U | U |
|                          |   |   |   |   |
| OLD WORLD SPARROWS       | S | S | F | W |

#### **DEFINITIONS**

Common: Resident or seasonally abundant species that will be seen during most visits

Uncommon: Species regularly present in either low density or particular habitats, not likely to be seen during every visit

Occasional: Species likely present in most years but might not be detected annually

Rare: Species found less than annually, fewer than 20 all-time records

Species of Concern: Species identified by the State of Oregon as "endangered," "threatened," "sensitive" or "sensitive critical" for

the Willamette Valley, including Sauvie Island

#### **ACCIDENTAL OR VERY RARE SPECIES**

Accidental species are outside their normal range and exceedingly rare, with fewer than five all-time records.

**Emperor Goose** Baikal Teal Long-tailed Duck Cattle Egret Black-crowned Night Heron White-faced Ibis Ferruginous Hawk Red Knot Ruff Sharp-tailed Sandpiper **Buff-breasted Sandpiper** Red Phalarope Long-billed Curlew Black-legged Kittiwake Slaty-backed Gull American Tree Sparrow Brewer's Sparrow

Black Tern Arctic Tern Parasitic laeger Common Ground-Dove Yellow-billed Cuckoo Snowy Owl Burrowing Owl Northern Hawk-Owl Acorn Woodpecker Red-naped Sapsucker Prairie Falcon Gyrfalcon Least Flycatcher Ash-throated Flycatcher Eastern Kingbird Vesper Sparrow Lark Sparrow

Loggerhead Shrike Blue Jay Gray Jay Black-billed Magnie Mountain Chickadee Townsend's Solitaire Veery Northern Mockingbird Lapland Longspur **Snow Bunting** Northern Parula Blackpoll Warbler Palm Warbler Tri-colored Blackbird

**Bobolink** 

Tropical Kingbird

#### **ACKNOWLEDGEMENTS**

This list was prepared by Mark Greenfield, based on an earlier list prepared by Mark Nebeker of the Oregon Department of Fish and Wildlife. Special thanks go to Andy Frank, Jeff Gilligan, Wink Gross, Jane Hartline, Adrian Hinkle, David Irons, Mark Nebeker and Harry Nehls for their significant contributions to the development of this list. For information on birding locations on Sauvie Island, check out Willamette Valley Birding Trail at http://oregonbirdingtrails.org/willamettevalley.htm. For the latest information on rare bird sightings around the State of Oregon, or to report a rare bird sighting, go to <a href="http://audubonportland.org/local-birding/rare-bird-alert">http://audubonportland.org/local-birding/rare-bird-alert</a>.

## **MAMMALS**

**Silver Haired Bat** 

Townsend's Big-eared Bat

Big Brown Bat

**Hoary Bat** 

**Pallid Bat** 

Brush Rabbit

Douglas' Squirrel

Black-tailed Jack Rabbit

Species in Italics are introduced non-native. Species in bold face are designated as federally or state sensitive, threatened or endangered (see Appendix 3 for details on these.)

Virginia Opossum **Bobcat** Townsend's Chipmunk Vagrant Shrew California Ground Squirrel Cougar **Pacific Shrew** Eastern Fox Squirrel Coyote Pacific Water Shrew Eastern Gray Squirrel Trowbridge's Shrew **Western Gray Squirrel** Shrew Mole Pacific Jumping Mouse Townsend's Mole Camas Pocket Gopher Little Brown Myotis Douglas' Squirrel Yuma Myotis Muskrat Long-eared Myotis American Beaver

**Fringed Myotis** Deer Mouse **Long Legged Myotis Dusky-footed Woodrat** California Myotis **Bushy-tailed Woodrat** 

> Gray-tailed Vole Townsend's Vole Creeping Vole

Porcupine Nutria

Red Fox **Gray Fox** Raccoon Long-tailed Weasel Mink Short-tailed Weasel Western Spotted Skunk Striped Skunk River Otter Elk Black-tailed Deer **Columbia White-tailed Deer** California Sea Lion

**Steller Sea Lion** 

# **REPTILES AND AMPHIBIANS**

Species in Italics are non-native. Species in bold face designated federally or state sensitive, threatened or endangered (see Appendix 3 for details.)

| Northwestern Salamander          | Ambystoma macrodactylum | Northwestern Pond<br>Turtle | Clemmys marmorata       |
|----------------------------------|-------------------------|-----------------------------|-------------------------|
| Long-toed Salamander             | Ambystoma macrodactylum | Northern Alligator Lizard   | Elgaria coerulea        |
| Ensatina                         | Ensatina eschscholtzi   | Southern Alligator Lizard   | Elgaria multicarinata   |
| Dunn's Salamander                | Plethodon dunni         | Western Fence Lizard        | Sceloporus occidentalis |
| Western Red-backed<br>Salamander | Plethodon vehiculum     | Western Skink               | Eumeces skiltonianus    |
| Roughskinned Newt                | Taricha granulosa       | Rubber Boa                  | Charina bottae          |
| Western Toad                     | Bufo boreas             | Racer                       | Coluber constrictor     |
| Pacific Treefrog                 | Hyla regilla            | Sharp-tailed Snake          | Contia tenuis           |
| Red-legged Frog                  | Rana aurora             | Ring-necked Snake           | Diadophis punctatus     |
| Foothill Yellow-legged Frog      | Rana boylei             | Gopher Snake                | Pituophis melanoleucus  |
| Bullfrog                         | Rana catesbeiana        | W.Terrestrial Garter Snake  | Thamnophis elegans      |
| Spotted Frog                     | Rana pretiosa           | Northwestern Garter Snake   | Thamnophis ordinoides   |
| Western Painted Turtle           | Chrysemys picta         | Common Garter Snake         | Thamnophis sirtalis     |

# **FISH**

| Pacific Lamprey | Lampetra tridentata      | Dace                 | Rhinichthys spp.           |
|-----------------|--------------------------|----------------------|----------------------------|
| Coho Salmon     | Oncorhynchus kisutch     | Bridgelip Sucker     | Catostomus columbianus     |
| Chinook Salmon  | Oncorhynchus tshawytscha | Longnose Sucker      | Catostomus catostomus      |
| Sockeye Salmon  | Onchorhynchus nerka      | Largescale Sucker    | Catostomus macrosheilus    |
| Chum Salmon     | Onchorhynchus keta       | Oriental Weatherfish | Misgurnus anguillicandatus |
| Steelhead       | Onchorhynchus gairdneri  | American Shad        | Alosa sapidissima          |
| Cutthroat trout | Onchorhynchus clarkii    | Mosquitofish         | Gambusia affinis           |
| Black Crappie   | Pomoxis nigro-annularis  | Redside Shiner       | Richardsonius balteatus    |
| White Crappie   | Pomoxis annularis        | Sculpin              | Cottus spp.                |
| Bluegill        | Lepomis macrochirus      | Northern Pikeminnow  | Ptychocheilus oregonensis  |
| Largemouth Bass | Micropterus salmoides    | Common Carp          | Cyprinus carpio            |
| Warmmouth Bass  | Lepomis gulosus          | Yellow Bullhead      | lctalurus natalis          |
| Pumpkinseed     | Lepomis gibbosus         | Brown Bullhead       | Ictalurus nebulosus        |

# **APPENDIX 2**

# **SAUVIE ISLAND/MULTNOMAH CHANNEL BOTTOMLANDS PLANTS**

This list is based on botanical records dating back to 1874, and was compiled from the Oregon Flora Project's (OFP) database with additions from more recent plant lists by various botanists. It was edited by wetlands ecologist John A. Christy and Jane Hartline of the Sauvie Island Habitat Partnership. Species names have been updated to conform with the 2017 OFP checklist (Version 1-7). Plants noted in bold face are locally rare or even extinct, but are included because of the possibility of re-introduction as habitats are restored. Plants in italics are exotic to this area. The much more detailed spreadsheet on which this version was based is available by contacting Jane Hartline, sauviehabits (at) gmail.com.

| N=Native NR= Native Rare E=Exotic (Non-native) |               |   |  |
|--|---------------|---|--|
|  | FAMILY        | SPECIES                                     | COMMON NAME                            |
| N  | Sapindaceae   | Acer circinatum                             | Vine Maple                             |
| N  | Sapindaceae   | Acer macrophyllum                           | Bigleaf maple                          |
| E  | Sapindaceae   | Acer platanoides                            | Norway maple                           |
| N  | Asteraceae    | Achillea millefolium                        | Yarrow                                 |
| NR   | Berberidaceae | Achlys californica                          | Deer's foot                            |
| N  | Berberidaceae | Achlys triphylla                            | Vanillaleaf                            |
| N  | Fabaceae      | Acmispon americanus var. americanus         | Pursh's lotus                          |
| N  | Fabaceae      | Acmispon parviflorus                        | Field lotus, small-flowered lotus      |
| N  | Ranunculaceae | Actaea rubra                                | Western red baneberry                  |
| N  | Asteraceae    | Adenocaulon bicolor                         | Pathfinder                             |
| N  | Pteridaceae   | Adiantum aleuticum                          | Maidenhair fern                        |
| NR   | Asteraceae    | Agoseris apargioides var. maritima          | Seaside agoseris                       |
| N  | Poaceae       | Agrostis exarata                            | Spike bentgrass                        |
| NR   | Poaceae       | Agrostis pallens                            | Thin bentgrass, Seashore bentgrass     |
| E  | Poaceae       | Agrostis stolonifera                        | Creeping bent grass                    |
| E  | Poaceae       | Aira caryophyllea var. caryophyllea         | Silver hairgrass                       |
| NR   | Alismataceae  | Alisma gramineum                            | Emergent water plantain                |
| E  | Alismataceae  | Alisma lanceolatum                          | Lanceleaf water plantain               |
| N  | Alismataceae  | Alisma triviale                             | Northern water plantain                |
| E  | Betulaceae    | Alnus glutinosa                             | European alder                         |
| N  | Betulaceae    | Alnus rubra                                 | Red alder, Oregon alder                |
| N  | Poaceae       | Alopecurus aequalis var. aequalis           | Short-awn foxtail                      |
| N  | Poaceae       | Alopecurus geniculatus                      | Water foxtail                          |
| E  | Poaceae       | Alopecurus pratensis                        | Meadow foxtail                         |
| N  | Amaranthaceae | Amaranthus powellii                         | Powell's amaranth                      |
| E  | Asteraceae    | Ambrosia artemisiifolia                     | Common ragweed, annual ragweed         |
| N  | Rosaceae      | Amelanchier alnifolia var. semiintegrifolia | Serviceberry                           |
| NR   | Boraginaceae  | Amsinckia lycopsoides                       | Tarweed fiddleneck, bugloss fiddleneck |

| NR       | Boraginaceae     | Amsinckia menziesii                   | Small-flowered fiddleneck, Menzies' fiddleneck |
|----------|------------------|---------------------------------------|--|
| NR       | Boraginaceae     | Amsinckia menziesii var. menziesii    | Small-flowered fiddleneck, Menzies' fiddleneck |
| NR       | Boraginaceae     | Amsinckia tessellata                  | Tesselate fiddleneck, devil's lettuce          |
| <u> </u> | Primulaceae      | Anagalis minima (Centunculus minimus) | Chaffweed                                      |
| N        | Asteraceae       | Anaphalis margaritacea                | Pearly everlasting                             |
| N        | Ranunculaceae    | Anemone deltoidea                     | Western white anemone, threeleaf anemone       |
| NR       | Apiaceae         | Angelica arguta                       | Shining angelica                               |
| NR       | Apiaceae         | Angelica genuflexa                    | Kneeling angelica                              |
| N        | Asteraceae       | Anisocarpus madioides                 | Woodland tarweed                               |
| Ε        | Asteraceae       | Anthemis cotula                       | Mayweed chamomile, dogfennel                   |
| E        | Poaceae          | Anthoxanthum odoratum                 | Sweet vernalgrass                              |
| E        | Plantaginaceae   | Antirrhinum orontium                  | Weasel's snout, lesser snapdragon              |
| E        | Rosaceae         | Aphanes australis                     | Slender parsley-piert                          |
| N        | Rosaceae         | Aphanes occidentalis                  | Western lady's mantle                          |
| NR       | Apocynaceae      | Apocynum cannabinum                   | Indian hemp, hemp dogbane                      |
| N        | Ranunculaceae    | Aquilegia formosa                     | Western red columbine                          |
| NR       | Brassicaceae     | Arabis eschscholtziana or A. pycnoca  | rpa Hairy rockcress                            |
| N        | Ericaceae        | Arbutus menziesii                     | Pacific madrone                                |
| E        | Asteraceae       | Arctium minus                         | Common burdock                                 |
| E        | Poaceae          | Arrhenatherum elatius ssp. bulbosum   | Tall oatgrass                                  |
| E        | Asteraceae       | Artemisia biennis                     | Biennial wormwood                              |
| N        | Asteraceae       | Artemisia douglasiana                 | Douglas sagewort, dragon sagewort              |
| N        | Rosaceae         | Aruncus dioicus var. acuminatus       | Sylvan goatsbeard                              |
| N        | Aristolochiaceae | Asarum caudatum                       | Western wild ginger                            |
| N        | Athyriaceae      | Athyrium filix-femina                 | Lady fern                                      |
| N        | Athyriaceae      | Athyrium filix-femina var. cyclosorum | Lady fern                                      |
| E        | Poaceae          | Avena barbata                         | Slender wild oats                              |
| E        | Роасеае          | Avena fatua                           | Wild oats                                      |
| E        | Poaceae          | Avena sativa                          | Cultivated oats                                |
| N        | Salviniaceae     | Azolla filiculoides                   | Duckweed fern, Pacific mosquito fern           |
| N        | Salviniaceae     | Azolla microphylla                    | Mexican water fern, western mosquito fern      |
| N        | Brassicaceae     | Barbarea orthoceras                   | American watercress                            |
| E        | Brassicaceae     | Barbarea vulgaris                     | Bitter wintercress, yellow rocket              |
| E        | Orobanchaceae    | Bellardia viscosa                     | Yellow parentucellia                           |
| E        | Asteraceae       | Bellis perennis                       | English daisy                                  |
| N        | Berberidaceae    | Berberis aquifolium                   | Tall Oregon grape                              |
| N        | Berberidaceae    | Berberis nervosa                      | Cascade Oregon grape, long-leaved Oregon grape |

| NR       | Elatinaceae    | Bergia texana                                   | Texas waterfire, Texas bergia                |
|----------|----------------|---|--|
| NR       | Apiaceae       | Berula erecta                                   | Cutleaf water parsnip                        |
| N        | Asteraceae     | Bidens cernua                                   | Nodding beggarstick                          |
| N        | Asteraceae     | Bidens frondosa                                 | Leafy beggarstick                            |
| N        | Asteraceae     | Bidens tripartita                               | Three-lobed beggarstick                      |
| E        | Asteraceae     | Bidens vulgata                                  | Tall beggarstick                             |
| N        | Blechnaceae    | Blechnum spicant                                | Deer fern                                    |
| N        | Amaranthaceae  | Blitum nuttallianum (syn. Monlepsis nuttaliana) | Nutall's povertyweed                         |
| NR       | Cyperaceae     | Bolboschoenus fluviatilis                       | River bulrush                                |
| E        | Boraginaceae   | Borago officinalis                              | Borage                                       |
| ٧        | Cabombaceae    | Brasenia schreberi                              | Water-shield, water target                   |
| Ξ        | Brassicaceae   | Brassica rapa                                   | Field mustard, turnip                        |
| NR       | Asparagaceae   | Brodiaea coronaria                              | California cluster-lily                      |
| ٧        | Poaceae        | Bromus carinatus                                | California brome                             |
| Ξ        | Poaceae        | Bromus hordeaceus                               | Soft chess                                   |
| N        | Poaceae        | Bromus sitchensis                               | Sitka brome                                  |
| NR       | Poaceae        | Calamagrostis canadensis var.<br>canadensis     | Bluejoint reedgrass                          |
| NR       | Poaceae        | Calamagrostis canadensis var.<br>langsdorffii   | Bluejoint reedgrass                          |
| NR       | Montiaceae     | Calandrinia ciliata                             | Red maids, rock purslane                     |
| ٧        | Plantaginaceae | Callitriche fassettii                           | Autumnal water-starwort                      |
| ٧        | Plantaginaceae | Callitriche heterophylla var. heterophylla      | Different leaved water-starwort              |
| Ξ        | Plantaginaceae | Callitriche stagnalis                           | Pond water-starwort                          |
| ٧        | Plantaginaceae | Callitriche verna                               | Spring water-starwort, vernal water-starwort |
| NR       | Orchidaceae    | Calypso bulbosa var. occidentalis               | Calypso orchid, fairy slipper                |
| ٧        | Convolvulaceae | Calystegia sepium ssp. angulata                 | Large bindweed, false hedge bindweed         |
| ١        | Asparagaceae   | Camassia quamash                                | Small camas                                  |
| ٧        | Asparagaceae   | Camassia quamash ssp. maxima                    | Common camas                                 |
| <u> </u> | Brassicaceae   | Capsella bursa-pastoris                         | Shepherd's purse                             |
| ٧        | Brassicaceae   | Cardamine angulata                              | Angled bittercress, seaside bittercress      |
| Ξ        | Brassicaceae   | Cardamine hirsuta                               | Hairy bittercress, European bittercress      |
| ٧        | Brassicaceae   | Cardamine nuttallii var. nuttallii              | Spring beauty, Nuttall's toothwort           |
| ٧        | Brassicaceae   | Cardamine occidentalis                          | Western bittercress                          |
| V        | Brassicaceae   | Cardamine oligosperma                           | Little Western bittercress                   |
| N        | Brassicaceae   | Cardamine parviflora                            | Sand bittercress, small-flowered bittercress |
| NR       | Brassicaceae   | Cardamine pensylvanica                          | Pensylvanica bittercress                     |
| N        | Cyperaceae     | Carex angustata                                 | Narrow-leaved sedge                          |
| N        | Cyperaceae     | Carex aperta                                    | Columbia sedge                               |
|          |                |   |  |

| N  | Cyperaceae       | Carex feta                             | Green-sheath sedge                         |
|----|------------------|--|--|
| N  | Cyperaceae       | Carex hendersonii                      | Timber sedge                               |
| NR | Cyperaceae       | Carex interrupta                       | Greenfruit sedge                           |
| N  | Cyperaceae       | Carex kelloggii var. kelloggii         | Kellogg's sedge, lakeshore sedge           |
| NR | Cyperaceae       | Carex laeviculmis                      | Smoothstem sedge                           |
| N  | Cyperaceae       | Carex leptopoda                        | Slender-foot sedge                         |
| N  | Cyperaceae       | Carex obnupta                          | Slough sedge                               |
| N  | Cyperaceae       | Carex pachystachya                     | Many-rib sedge                             |
| NR | Cyperaceae       | Carex pellita                          | Woolly sedge                               |
| NR | Cyperaceae       | Carex retrorsa                         | Retrorse sedge                             |
| NR | Cyperaceae       | Carex rossii                           | Ross' sedge                                |
| NR | Cyperaceae       | Carex scoparia                         | Pointed broom sedge                        |
| E  | Сурегасеае       | Carex tribuloides var. tribuloides     | Tribulation sedge, blunt broom sedge       |
| N  | Cyperaceae       | Carex unilateralis                     | One-sided sedge, lateral sedge             |
| NR | Cyperaceae       | Carex utriculata                       | Southern beaked sedge, inflated sedge      |
| E  | Asteraceae       | Centaurea melitensis                   | Tocalote, Maltese starthistle              |
| N  | Caryophyllaceae  | Cerastium arvense ssp. strictum        | Field chickweed, field mouse-ear chickweed |
| E  | Caryophyllaceae  | Cerastium fontanum ssp. vulgare        | Common mouse-ear chickweed                 |
| E  | Caryophyllaceae  | Cerastium glomeratum                   | Sticky mouse-ear chickweed                 |
| Ν  | Ceratophyllaceae | Ceratophyllum demersum                 | Coontail                                   |
| Ν  | Cupressaceae     | Chamaecyparis lawsoniana               | Port Orford cedar                          |
| NR | Euphorbiaceae    | Chamaesyce serpyllifolia               | Thyme-leaved spurge, thymeleaf sandmat     |
| N  | Onagraceae       | Chamerion angustifolium var. canescens | Fireweed                                   |
| E  | Amaranthaceae    | Chenopodium album                      | Lamb's quarter                             |
| NR | Saxifragaceae    | Chrysosplenium glechomifolium          | Western golden carpet, golden saxifrage    |
| E  | Asteraceae       | Cichorium intybus                      | Common chicory                             |
| N  | Apiaceae         | Cicuta douglasii                       | Douglas (Western) water hemlock            |
| NR | Ranunculaceae    | Cimicifuga elata                       | Tall bugbane                               |
| N  | Onagraceae       | Circaea alpina ssp. pacifica           | Enchanter's nightshade                     |
| E  | Asteraceae       | Cirsium arvense                        | Canada thistle                             |
| E  | Asteraceae       | Cirsium vulgare                        | Bull thistle                               |
| NR | Onagraceae       | Clarkia amoena ssp. lindleyi           | Lindley's clarkia                          |
| NR | Onagraceae       | Clarkia pulchella                      | Ragged robin                               |
| NR | Onagraceae       | Clarkia purpurea ssp. quadrivulnera    | Small-flowered godetia                     |
| N  | Montiaceae       | Claytonia parviflora ssp. parviflora   | Linear-leaved springbeauty                 |
| N  | Montiaceae       | Claytonia perfoliata ssp. perfoliata   | Miner's lettuce                            |
| N  | Montiaceae       | Claytonia rubra ssp. depressa          | Redstem springbeauty                       |
| N  | Montiaceae       | Claytonia sibirica                     | Candyflower                                |

| NR   | Ranunculaceae  | Clematis ligusticifolia                    | Western clematis, Wester virgin's bowe |
|------|----------------|--|--|
| NR   | Poaceae        | Coleanthus subtilis                        | Mudgrass                               |
| N    | Plantaginaceae | Collinsia parviflora                       | Small-flowered blue-eyed Mary          |
| NR   | Polemoniaceae  | Collomia grandiflora                       | Large-flowered collomia                |
| N    | Polemoniaceae  | Collomia linearis                          | Narrow-leaved collomia                 |
| NR   | Rosaceae       | Comarum palustre                           | Marsh cinquefoil, purple cinquefoil    |
| E    | Аріасеае       | Conium maculatum                           | Poison hemlock                         |
| Ε    | Convolvulaceae | Convolvulus arvensis                       | Field bindweed, field morning-glory    |
| N    | Asteraceae     | Conyza canadensis                          | Horseweed                              |
| N    | Orchidaceae    | Corallorhiza striata                       | Striped coralroot                      |
| N    | Orchidaceae    | Corallorhiza striata var. striata          | Striped coralroot                      |
| E    | Asteraceae     | Coreopsis rosea                            | Ink tickseed                           |
| N    | Asteraceae     | Coreopsis tinctoria                        | Columbia coreopsis                     |
| N    | Asteraceae     | Coreopsis tinctoria var. atkinsoniana      | Columbia coreopsis                     |
| NR   | Amaranthaceae  | Corispermum americanum                     | American bugseed                       |
| N    | Amaranthaceae  | Corispermum pacificum                      | Pacific bugseed                        |
| N    | Cornaceae      | Cornus nuttallii                           | Pacific dogwood                        |
| N    | Cornaceae      | Cornus sericea                             | Red-osier dogwood, red-twig dogwood    |
| NR   | Papaveraceae   | Corydalis scouleri                         | Scouler's corydalis, Western corydalis |
| E    | Betulaceae     | Corylus avellana                           | Filbert, hazelnut                      |
| N    | Betulaceae     | Corylus cornuta ssp. Californica           | Beaked hazelnut, California hazelnut   |
| N    | Crassulaceae   | Crassula aquatica                          | Water pygmyweed                        |
| N    | Rosaceae       | Crataegus douglasii                        | Douglas hawthorn, black hawthorn       |
| N    | Rosaceae       | Crataegus gaylussacia                      | Suksdorf's hawthorn                    |
| N, E | Rosaceae       | Crataegus gaylussacia × Crataegus monogyna | English-Suksdorf's hawthorn hybid      |
| E    | Rosaceae       | Crataegus monogyna                         | English hawthorn                       |
| E    | Asteraceae     | Crepis capillaris                          | Smooth hawksbeard                      |
| E    | Poaceae        | Crypsis alopecuroides                      | Foxtail pricklegrass                   |
| N    | Convolvulaceae | Cuscuta pentagona var. pentagona           | Field dodder                           |
| E    | Poaceae        | Cynodon dactylon                           | Bermuda grass                          |
| E    | Poaceae        | Cynosurus echinatus                        | Bristly dogtail                        |
| N    | Cyperaceae     | Cyperus erythrorhizos                      | Red-rooted flat sedge                  |
| E    | Сурегасеае     | Cyperus esculentus var. leptostachyus      | Yellow nutsedge                        |
| N    | Cyperaceae     | Cyperus squarrosus                         | Awned flatsedge                        |
| NR   |                | Cystopteris fragilis                       | Fragile fern, bitter fern              |
| E    | Fabaceae       | Cytisus scoparius                          | Scots broom                            |
| E    | Poaceae        | Dactylis glomerata                         | Orchard grass                          |
|      |                |  | limson weed                            |

| E  | Аріасеае         | Daucus carota                                 | Queen Anne's lace, wild carrot          |
|----|------------------|---|---|
| NR | Apiaceae         | Daucus pusillus                               | American carrot, rattlesnake weed       |
| N  | Poaceae          | Deschampsia cespitosa                         | Tufted hairgrass                        |
| N  | Poaceae          | Deschampsia elongata                          | Slender hairgrass                       |
| NR | Brassicaceae     | Descurainia incisa                            | Cutleaf tansymustard                    |
| E  | Caryophyllaceae  | Dianthus armeria ssp. armeria                 | Deptford pink, grass pink               |
| N  | Poaceae          | Dichanthelium oligosanthes ssp. scribnerianum | Few-flowered panic grass                |
| N  | Asparagaceae     | Dichelostemma capitatum ssp. capitatum        | Ookow                                   |
| N  | Asparagaceae     | Dichelostemma congestum                       | Ookow                                   |
| E  | Caryophyllaceae  | Dichodon viscidum                             | Anomalous mouse-ear chickweed           |
| E  | Plantaginaceae   | Digitalis purpurea                            | Foxglove                                |
| E  | Poaceae          | Digitaria sanguinalis                         | Hairy crabgrass                         |
| E  | Dipsacaceae      | Dipsacus fullonum                             | Wild teasel, Fuller's teasel            |
| N  | Asparagaceae     | Dipterostemon capitatus ssp. capitatus        | Bluedicks                               |
| E  | Brassicaceae     | Draba verna                                   | Spring whitlow grass                    |
| E  | Araceae          | Dracunculus vulgaris                          | Voodoo lily, draon arum                 |
| N  | Dryopteridaceae  | Dryopteris arguta                             | Coastal wood fern                       |
| N  | Dryopteridaceae  | Dryopteris expansa                            | Spreading wood fern, Northern wood fern |
| NR | Cyperaceae       | Dulichium arundinaceum                        | Three-way sedge                         |
| E  | Amaranthaceae    | Dysphania ambrosioides                        | Mexican tea                             |
| E  | Amaranthaceae    | Dysphania botrys                              | Jerusalem oak, feather geranium         |
| E  | Poaceae          | Echinochloa crus-galli                        | Barnyard grass                          |
| NR | Poaceae          | Echinochloa muricata var. microstachya        | American barnyard grass                 |
| Ε  | Elaeagnaceae     | Elaeagnus umbellata                           | Autumn olive                            |
| N  | Elatinaceae      | Elatine chilensis                             | Chilean waterwort                       |
| N  | Cyperaceae       | Eleocharis acicularis                         | Needle spikerush                        |
| N  | Cyperaceae       | Eleocharis obtusa                             | Blunt spikerush                         |
| N  | Cyperaceae       | Eleocharis palustris                          | Common spikerush, marsh spikerush       |
| N  | Hydrocharitaceae | Elodea canadensis                             | Canadian waterweed                      |
| NR | Hydrocharitaceae | Elodea nuttallii                              | Nutali's waterweed, Western waterwee    |
| N  | Poaceae          | Elymus glaucus ssp. glaucus                   | Blue wildrye                            |
| E  | Poaceae          | Elymus repens                                 | Quackgrass                              |
| N  | Onagraceae       | Epilobium ciliatum ssp. ciliatum              | Purple-leaved willowherb                |
| E  | Orchidaceae      | Epipactus helleborine                         | Broad-leaved helleborine                |
| N  | Bryaceae         | Epipterygium tozeri                           | Tozer's epiterygium moss                |
| N  | Equisetaceae     | Equisetum ×ferrissii                          | Ferriss' horsetail                      |
| N  | Equisetaceae     | Equisetum arvense                             | Common horsetail                        |
| N  | Equisetaceae     | Equisetum fluviatile                          | River horsetail                         |

| N  | Equisetaceae  | Equisetum hyemale var. affine        | Scouring rush                              |
|----|---------------|--------------------------------------|--|
| N  | Poaceae       | Eragrostis hypnoides                 | Teal lovegrass                             |
| NR | Asteraceae    | Erigeron divergens                   | Spreading dogbane, diffuse daisy           |
| NR | Asteraceae    | Erigeron philadelphicus              | Philadelphia fleabane, Philadelphia dais   |
| NR | Asteraceae    | Erigeron speciosus                   | Showy fleabane, showy daisy                |
| E  | Asteraceae    | Erigeron strigosus var. strigosus    | Daisy fleabane                             |
| E  | Geraniaceae   | Erodium cicutarium                   | African filaree, red-stemmed filaree       |
| E  | Brassicaceae  | Erysimum cheiranthoides              | Wormseed mustard, treacle mustard          |
| N  | Phrymaceae    | Erythranthe alsinoides               | Chickweed monkeyflower                     |
| NR | Phrymaceae    | Erythranthe breviflora               | Short-flowered monkeyflower                |
| NR | Phrymaceae    | Erythranthe floribunda               | Purple-stemmed monkeyflower                |
| N  | Phrymaceae    | Erythranthe guttata                  | Conmon monkeyflower, seep monkeyflower     |
| N  | Phrymaceae    | Erythranthe microphylla              | Small-leaf monkeyflower                    |
| NR | Phrymaceae    | Erythranthe washingtoniensis         | Washington monkeyflower                    |
| N  | Liliaceae     | Erythronium oregonum                 | Oregon fawn lily                           |
| N  | Papaveraceae  | Eschscholzia californica             | California poppy                           |
| N  | Asteraceae    | Euthamia occidentalis                | Western goldentop                          |
| E  | Polygonaceae  | Fallopia × bohemica                  | Bohemian knotweed                          |
| E  | Polygonaceae  | Fallopia convolvulus                 | Ivy bindweed, climbing knotweed            |
| N  | Poaceae       | Festuca occidentalis                 | Western fescue                             |
| N  | Poaceae       | Festuca subulata                     | Bearded fescue                             |
| N  | Limnanthaceae | Floerkea proserpinacoides            | False mermaid                              |
| N  | Rosaceae      | Fragaria vesca ssp. bracteata        | Woodland strawberry                        |
| N  | Rosaceae      | Fragaria vesca ssp. californica      | California strawberry                      |
| N  | Rosaceae      | Fragaria virginiana                  | Broad-petal strawberry, wild strawberry    |
| N  | Oleaceae      | Fraxinus latifolia                   | Oregon ash                                 |
| NR | Liliaceae     | Fritillaria affinis                  | Checker-lily, chocolate lily, mission bell |
| N  | Rubiaceae     | Galium aparine                       | Cleavers, bedstraw                         |
| N  | Rubiaceae     | Galium trifidum                      | Small bedstraw                             |
| N  | Asteraceae    | Gamochaeta ustulata                  | Purple cudweed                             |
| N  | Onagraceae    | Gayophytum diffusum ssp. diffusum    | Spreadng groundsmoke                       |
| N  | Onagraceae    | Gayophytum diffusum ssp. parviflorum | Nutalls' groundsmoke                       |
| N  | Geraniaceae   | Geranium bicknellii                  | Bicknell's geranium                        |
| N  | Geraniaceae   | Geranium carolinianum                | Carolina geranium                          |
| Ε  | Geraniaceae   | Geranium dissectum                   | Cutleaf geranium                           |
| Ε  | Geraniaceae   | Geranium lucidum                     | Shiny geranium                             |
| E  | Geraniaceae   | Geranium molle                       | Dovefoot geranium                          |
| E  | Geraniaceae   | Geranium pusillum                    | Small-flowered cranesbill                  |
| E  | Geraniaceae   | Geranium robertianum                 | Stinky Bob, herb Robert                    |

| NR   | Juncaceae       | Juncus nevadensis var. nevadensis    | Sierra rush                                  |
|------|-----------------|--------------------------------------|--|
| N    | Juncaceae       | Juncus effusus ssp. pacificus        | Pacific rush                                 |
| E    | Juncaceae       | Juncus effusus ssp. effusus          | Common rush, soft rush                       |
| N    | Juncaceae       | Juncus bufonius var. bufonius        | Toad rush                                    |
| NR   | Juncaceae       | Juncus acuminatus                    | Tapered rush, sharp-footed rush              |
| N    | Iridaceae       | Iris tenax var. tenax                | Oregon iris                                  |
| E    | Iridaceae       | Iris pseudacorus                     | Yellow flag iris                             |
| E    | Asteraceae      | Inula helenium                       | Inula, elecampane                            |
| E    | Aquifoliaceae   | llex aquifolium                      | English holly                                |
| E    | Asteraceae      | Hypochaeris radicata                 | Rough cat's ear, hairy cat's ear             |
| E    | Нурегісасеае    | Hypericum perforatum                 | Common St. John's wort                       |
| N    | Hydrophyllaceae | Hydrophyllum tenuipes                | Pacific waterleaf                            |
| N    | Araliaceae      | Hydrocotyle ranunculoides            | Floating marsh pennywort                     |
| NR   | Campanulaceae   | Howellia aquatilis                   | Water howellia                               |
| N    | Poaceae         | Hordeum brachyantherum               | Meadow barley                                |
| N    | Rosaceae        | Holodiscus discolor var. discolor    | Oceanspray                                   |
| E    | Poaceae         | Holcus lanatus                       | Velvetgrass                                  |
| N    | Plantaginaceae  | Hippuris vulgaris                    | Mare's tail                                  |
| NR   | Poaceae         | Hierochloë occidentalis              | California sweetgrass                        |
| NR   | Asteraceae      | Hieracium umbellatum                 | Narrowleaf hawkweed                          |
| NR   | Asteraceae      | Hieracium scouleri                   | Scoulers' hawkweed                           |
| NR   | Asteraceae      | Hieracium albiflorum                 | White-flowered hawkweed                      |
| N    | Saxifragaceae   | Heuchera micrantha var. micrantha    | Small-flowered alumroot, Pacific alumroot    |
| NR   | Pontederiaceae  | Heteranthera dubia                   | Water stargrass                              |
| N    | Apiaceae        | Heracleum maximum                    | Cow parsnip                                  |
| N    | Asteraceae      | Helenium autumnale var. grandiflorum | Common sneezeweed, large-flowered sneezeweed |
| N    | Asteraceae      | Helenium autumnale                   | Common sneezeweed                            |
| Ε    | Araliaceae      | Hedera hibernica                     | Atlantic ivy                                 |
| Ε    | Araliaceae      | Hedera helix                         | English ivy                                  |
| N    | Plantaginaceae  | Gratiola neglecta                    | Common American hedge hyssop                 |
| N    | Orchidaceae     | Goodyera oblongifolia                | Western rattlesnake plantain                 |
| N    | Asteraceae      | Gnaphalium palustre                  | Lowland cudweed                              |
| N    | Poaceae         | Glyceria leptostachya                | Narrow mannagrass                            |
| N    | Poaceae         | Glyceria borealis                    | Boreal mannagrass                            |
| N, E | Poaceae         | Glyceria ×occidentalis               | Western manna grass                          |
| E    | Lamiaceae       | Glechoma hederacea                   | Ground ivy, creeping charlie                 |
| N    | Rosaceae        | Geum macrophyllum var. macrophyllum  | Largeleaf avens                              |

| N   | Juncaceae                  | Juncus occidentalis                   | Prairie rush, Western rush              |
|-----|----------------------------|---------------------------------------|---|
| N   | Juncaceae                  | Juncus oxymeris                       | Pointed rush                            |
| N   | Juncaceae                  | Juncus patens                         | Spreading rush                          |
| N   | Juncaceae                  | Juncus tenuis                         | Path rush, slender rush, poverty rush   |
| NR  | Juncaceae                  | Juncus torreyi                        | Torrey's rush                           |
| NR  | Poaceae                    | Koeleria macrantha                    | Junegrass                               |
| E   | Lamiaceae                  | Lamium purpureum var. purpureum       | Red deadnettle                          |
| E   | Asteraceae                 | Lapsana communis                      | Nipplewort                              |
| E   | Asteraceae                 | Lapsanastrum apogonoides              | Japanese lapsana                        |
| Ε   | Fabaceae                   | Lathyrus latifolius                   | Perenniual peavine, everlasting pea     |
| N   | Fabaceae                   | Lathyrus nevadensis var. nevadensis   | Sierra peavine                          |
| N   | Fabaceae                   | Lathyrus polyphyllus                  | Leafy peavine                           |
| N   | Poaceae                    | Leersia oryzoides                     | Rice cutgrass                           |
| N   | Araceae                    | Lemna minor                           | Common duckweed                         |
| N   | Araceae                    | Lemna trisulca                        | Star duckweed                           |
| E   | Lamiaceae                  | Leonurus cardiaca                     | Motherwort                              |
| NR  | Brassicaceae               | Lepidium densiflorum var. pubicarpum  | Babyseed pepperweed, prairie pepperweed |
| NR  | Brassicaceae               | Lepidium virginicum ssp. menziesii    | Hairy pepperweed                        |
| E   | Asteraceae                 | Leucanthemum vulgare                  | Oxeye daisy                             |
| NR  | Poaceae                    | Leymus triticoides                    | Beardless wildrye                       |
| NR  | Apiaceae                   | Ligusticum apiifolium                 | Celery-leaved licorice root             |
| NR  | Apiaceae                   | Lilaeopsis occidentalis               | Western lilaeopsis, Western grasswort   |
| N   | Liliaceae                  | Lilium columbianum                    | Columbia lily                           |
| N   | Scrophulariaceae           | Limosella aquatica                    | Mudwort, northern mudwort               |
| E   | Plantaginaceae             | Linaria vulgaris                      | Butter and eggs                         |
| N   | Linderniaceae              | Lindernia dubia                       | Yellowseed false pimpernel              |
| N   | Linnaeaceae                | Linnaea borealis var. longiflora      | Western twinflower                      |
| NR  | Saxifragaceae              | Lithophragma parviflorum              | Small-flowered fringe cup               |
| E   | Poaceae                    | Lolium multiflorum                    | Annual ryegrass                         |
| E   | Poaceae                    | Lolium perenne                        | Perennial ryegrass                      |
| Ε   | Poaceae                    | Lolium temulentum ssp. temulentum     | Darnel                                  |
| N   | Caprifoliaceae             | Lonicera ciliosa                      | Orange honeysuckle                      |
| N   | Caprifoliaceae             | Lonicera involucrata                  | Black twinberry                         |
| N   | Caprifoliaceae             | Lonicera involucrata var. involucrata | Black twinberry                         |
| N   | Caprifoliaceae             | Lonicera involucrata var. ledebourii  | Coastal twinberry                       |
| ! N | · ·                        |                                       |   |
| E   | Caprifoliaceae             | Lonicera maackii                      | Amur honeysuckle                        |
|     | Caprifoliaceae<br>Fabaceae | Lonicera maackii Lotus corniculatus   | Amur honeysuckle  Birdsfoot trefoil     |

| N        | Onagraceae      | Ludwigia palustris                          | Eastern false loosestrife                         |
|----------|-----------------|---|---|
| Ε        | Brassicaceae    | Lunaria annua                               | Money plant, honesty                              |
| NR       | Fabaceae        | Lupinus albicaulis var. albicaulis          | Pine lupine, sickle keeled lupine                 |
| NR       | Fabaceae        | Lupinus bicolor                             | Two color lupine, miniature lupine                |
| NR       | Fabaceae        | Lupinus polycarpus                          | Field Lupine, small-flowered lupine               |
| N        | Fabaceae        | Lupinus polyphyllus var. polyphyllus        | Bigleaf lupine                                    |
| NR       | Juncaceae       | Luzula comosa var. laxa                     | Pacific woodrush                                  |
| N        | Juncaceae       | Luzula hitchcockii                          | Hitchcock's woodrush, smooth woodrush             |
| N        | Juncaceae       | Luzula parviflora                           | Small-flowered woodrush                           |
| N        | Lamiaceae       | Lycopus americanus                          | Cutleaf water horehound                           |
| NR       | Lamiaceae       | Lycopus uniflorus                           | Northern bugleweed                                |
| NR       | Primulaceae     | Lysimachia ciliata                          | Fringed loosestrife                               |
| N        | Primulaceae     | Lysimachia latifolia (Trientalis latifolia) | Western starflower                                |
| Ε        | Primulaceae     | Lysimachia nummularia                       | Creeping Jenny                                    |
| <b>E</b> | Lythraceae      | Lythrum salicaria                           | Purple loosestrife                                |
| NR       | Asteraceae      | Madia exigua                                | Little tarweed, threadstem madia                  |
| N        | Asteraceae      | Madia glomerata                             | Cluster tarweed, mountain tarweed                 |
| N        | Asteraceae      | Madia sativa                                | Coast tarweed                                     |
| N        | Asparagaceae    | Maianthemum racemosum ssp. amplexicaule     | False Solomon's seal                              |
| N        | Asparagaceae    | Maianthemum stellatum                       | Starry false Solomon's seal                       |
| E        | Rosaceae        | Malus × domestica                           | Domestic apple                                    |
| N        | Rosaceae        | Malus fusca                                 | Western crabapple                                 |
| E        | Malvaceae       | Malva parviflora                            | Wrinkled cheeseweed, little mallow                |
| N        | Marsileaceae    | Marsilea vestita                            | Western waterclover                               |
| N        | Asteraceae      | Matricaria discoidea                        | Pineapple weed                                    |
| E        | Phrymaceae      | Mazus pumilus                               | Japanese mazus                                    |
| E        | Fabaceae        | Medicago lupulina                           | Black medic, hop clover                           |
| N        | Lamiaceae       | Mentha canadensis                           | Field mint  |
| E        | Lamiaceae       | Mentha pulegium                             | Pennyroyal  |
| NR       | Menyanthaceae   | Menyanthes trifoliata                       | Buckbean, bogbean                                 |
| N        | Saxifragaceae   | Micranthes fragosa                          | Brittle-leaved saxifrage, fleshy-leaved saxifrage |
| NR       | Saxifragaceae   | Mitella caulescens                          | Creeping mitrewort, star-shaped mitrewort         |
| NR       | Caryophyllaceae | Moehringia lateriflora                      | Blunt-leaved sandwort                             |
| N        | Caryophyllaceae | Moehringia macrophylla                      | Big-leaved sandwort                               |
| E        | Molluginaceae   | Mollugo verticillata                        | Carpetweed, Indian chickweed                      |
| NR       | Montiaceae      | Montia diffusa                              | Branching montia                                  |
| Ν        | Montiaceae      | Montia fontana                              | Spring water chickweed                            |

| NR | Montiaceae       | Montia howellii                              | Howell's montia                            |
|----|------------------|--|--|
| N  | Montiaceae       | Montia linearis                              | Narrowleaf montia, lineleaf Indian lettuce |
| N  | Asteraceae       | Mulgedium oblongifolium                      | Blue lettuce                               |
| E  | Asteraceae       | Mycelis muralis                              | Wall lettuce                               |
| N  | Boraginaceae     | Myosotis laxa                                | Small-flowered forget-me-not               |
| NR | Boraginaceae     | Myosotis verna                               | Spring forget-me-not                       |
| NR | Ranunculaceae    | Myosurus minimus                             | Least mousetail, tiny mousetail            |
| NR | Haloragaceae     | Myriophyllum hippuroides                     | Western water milfoil                      |
| E  | Haloragaceae     | Myriophyllum spicatum                        | Eurasian water milfoil                     |
| NR | Hydrocharitaceae | Najas flexilis                               | Wavy water nymph, slender water nymph      |
| NR | Hydrocharitaceae | Najas guadalupensis var. guadalupensis       | Common water nymph                         |
| NR | Polemoniaceae    | Navarretia intertexta                        | Near navarretia                            |
| N  | Polemoniaceae    | Navarretia squarrosa                         | Skunkweed                                  |
| N  | Hydrophyllaceae  | Nemophila parviflora var. parviflora         | Small-flowered nemophilia                  |
| N  | Hydrophyllaceae  | Nemophila pedunculata                        | Meadow nemophilia, spreading nemophilia    |
| E  | Lamiaceae        | Nepeta cataria                               | Catnip                                     |
| E  | Solanaceae       | Nicotiana acuminata var. multiflora          | Flowered tobacco                           |
| N  | Nymphaeaceae     | Nuphar polysepala                            | Yellow pond lily                           |
| N  | Rosaceae         | Oemleria cerasiformis                        | Indian plum, osoberry                      |
| N  | Apiaceae         | Oenanthe sarmentosa                          | Pacific water parsley                      |
| N  | Onagraceae       | Oenothera biennis                            | Common evening primrose                    |
| N  | Onagraceae       | Oenothera villosa ssp. strigosa              | Villous evening primrose                   |
| NR | Araliaceae       | Oplopanax horridus                           | Devil's club                               |
| E  | Orobanchaceae    | Orobanche minor                              | Clover broomrape                           |
| NR | Orobanchaceae    | Orobanche uniflora                           | Broomrape                                  |
| N  | Apiaceae         | Osmorhiza berteroi                           | Mountain sweet cicely                      |
| E  | Oxalidaceae      | Oxalis corniculata                           | Creeping yellow wood sorrel                |
| N  | Poaceae          | Panicum capillare ssp. capillare             | Witchgrass                                 |
| E  | Poaceae          | Panicum dichotomiflorum ssp. dichotomiflorum | Fall panicum                               |
| E  | Poaceae          | Panicum miliaceum                            | Proso millet, common millet                |
| E  | Poaceae          | Paspalum dilatatum                           | Dallisgrass                                |
| N  | Poaceae          | Paspalum distichum                           | Knotgrass                                  |
| NR | Plantaginaceae   | Penstemon ovatus                             | Broad-leaved penstemon                     |
| NR | Apiaceae         | Perideridia gairdneri (syn. P. montana)      | Gairdner's yampah, Western false caraway   |
| NR | Apiaceae         | Perideridia oregana                          | Oregon yampah                              |
| N  | Polygonaceae     | Persicaria amphibia                          | Water smartweed                            |
| E  | Polygonaceae     | Persicaria hydropiper                        | Smartweed, marshpepper smartweed           |
| N  | Polygonaceae     | Persicaria hydropiperoides                   | Waterpepper                                |

| Potamogetonaceae Potamogetonaceae Potamogetonaceae | Potamogeton epihydrus Potamogeton foliosus   | Ribbon-leaf pondweed  Leafy pondweed  |
|--|--|---|
|  |  |   |
| Potamogetonaceae                                   | rotamogetom crispas  | Curios porter cos   |
|  | Potamogeton crispus  | Curled pondweed   |
| Portulacaceae                                      | Portulaca oleracea   | Common purslane   |
| Salicaceae   | Populus trichocarpa  | Black cottonwood  |
| Dryopteridaceae                                    | Polystichum munitum  | Common sword fern, Western sword fern   |
| Poaceae  | Polypogon monspeliensis  | Rabbitsfoot grass, annual beardgrass  |
| Polypodiaceae                                      | Polypodium glycyrrhiza   | Licorice fern   |
| Polygonaceae                                       | Polygonum douglasii  | Douglas knotweed  |
| Polygonaceae                                       | Polygonum aviculare  | Prostrate knotweed, doorweed  |
| Polemoniaceae                                      | Polemonium micranthum  | Annual polemonium   |
| Poaceae  | Poa pratensis  | Kentucky bluegrass  |
| Poaceae  | Poa palustris  | Foul bluegrass  |
| Poaceae  | Poa laxiflora  | Looseflower bluegrass   |
| Poaceae  | Poa annua  | Annual bluegrass  |
| Valerianaceae                                      | Plectritis macrocera   | Longspur white plectritis   |
| Valerianaceae                                      | Plectritis congesta  | Rosy plectritis   |
| Valerianaceae                                      | Plectritis brachystemon  | Shortspur white plectritis  |
| Orchidaceae  | Platanthera unalascensis   | Alaska rein orchid, short-spurred piperia   |
| Plantaginaceae                                     | Plantago pusilla   | Dwarf plantain  |
| Plantaginaceae                                     | Plantago major   | Common plantain   |
| Plantaginaceae                                     | Plantago lanceolata  | English plantain  |
| Plantaginaceae                                     | Plantago arenaria  | Sand plantain   |
|  | Plagiobothrys scouleri   | Scouler's popcornflower   |
|  |  | Eastside popcornflower  |
|  |  | Bracted plagiobothrys   |
| Lamiaceae  |  | Purple dragonhead   |
| Poaceae  |  | Old world common reed   |
| Poaceae  |  | Timothy   |
|  |  | Reed canarygrass  |
|  | ***************************************  | Bulbous canarygrass   |
|  |  | Oregon phacelia   |
| Asteraceae   |  | Western coltsfoot   |
|  |  | Dotted smartweed, water smartweed   |
|  |  | Pinkweed  |
|  |  | Curltop lady's thumb, willowweed  Spotted lady's thumb, heartweed   |
|  | Hydrophyllaceae Poaceae Poaceae Poaceae Boraginaceae Boraginaceae Boraginaceae Plantaginaceae Poaceae Poaceae Poaceae Poaceae Poaceae Poaceae Poigonaceae Polygonaceae Poigonaceae Poigonaceae Poigonaceae Poigonaceae Poigonaceae Poigonaceae Poigonaceae | Polygonaceae         Persicaria maculosa           Polygonaceae         Persicaria pensylvanica           Polygonaceae         Persicaria punctata           Asteraceae         Petasites frigidus var. palmatus           Hydrophyllaceae         Phacelia nemoralis ssp. oregonensis           Poaceae         Phalaris aquatica           Poaceae         Phalaris arundinacea           Poaceae         Phelum pratense           Poaceae         Phragmites australis ssp. australis           Lamiaceae         Physostegia parviflora           Boraginaceae         Plagiobothrys bracteatus           Boraginaceae         Plagiobothrys bracteatus           Boraginaceae         Plagiobothrys hispidulus           Boraginaceae         Plagiobothrys scouleri           Plantaginaceae         Plantago arenaria           Plantaginaceae         Plantago arenaria           Plantaginaceae         Plantago pusilla           Orchidaceae         Plantago pusilla           Orchidaceae         Platanthera unalascensis           Valerianaceae         Plectritis brachystemon           Valerianaceae         Plectritis macrocera           Poaceae         Poa laxiflora           Poaceae         Poa laxiflora           Poaceae |

| N        | Potamogetonaceae | Potamogeton natans                          | Floating-leaf pondweed                        |
|----------|------------------|---|---|
| NR       | Potamogetonacea  | Potamogeton pusillus                        | Small pondweed                                |
| NR       | Rosaceae         | Potentilla anserina ssp. anserina           | Common silverweed                             |
| NR       | Rosaceae         | Potentilla anserina ssp. pacifica           | Pacific silverweed                            |
| NR       | Rosaceae         | Potentilla biennis                          | Biennial cinquefoil                           |
| N        | Rosaceae         | Potentilla gracilis var. gracilis           | Graceful cinquefoil                           |
| NR       | Rosaceae         | Potentilla rivalis                          | Brook cinquefoil, streambank cinquefo         |
| N        | Liliaceae        | Prosartes hookeri                           | Hooker's fairybells                           |
| N        | Lamiaceae        | Prunella vulgaris var. lanceolata           | Native heal all                               |
| Ε        | Rosaceae         | Prunus avium                                | Bird cherry, sweet cherry                     |
| <u> </u> | Rosaceae         | Prunus domestica                            | European plum, garden plum                    |
| <u> </u> | Rosaceae         | Prunus mahaleb                              | Mahaleb cherry                                |
| NR       | Rosaceae         | Prunus virginiana var. demissa              | Western chokecherry                           |
| NR       | Asteraceae       | Pseudognaphalium stramineum                 | Cotton batting cudweed                        |
| N        | Pinaceae         | Pseudotsuga menziesii var. menziesii        | Douglas fir                                   |
| NR       | Asteraceae       | Psilocarphus elatior                        | Tall wollyheads                               |
| NR       | Asteraceae       | Psilocarphus oregonus                       | Oregon woolyheads                             |
| N        | Dennstaedtiaceae | Pteridium aquilinum var. pubescens          | Bracken fern                                  |
| N        | Fagaceae         | Quercus garryana                            | Oregon white oak                              |
| N        | Fagaceae         | Quercus garryana var. garryana              | Oregon white oak                              |
| NR       | Ranunculaceae    | Ranunculus aquatilis                        | Leafy water buttercup                         |
| NR       | Ranunculaceae    | Ranunculus californicus                     | California buttercup                          |
| NR       | Ranunculaceae    | Ranunculus flabellaris                      | Yellow water buttercup                        |
| N        | Ranunculaceae    | Ranunculus flammula                         | Creeping buttercup, lesser spearwort          |
| NR       | Ranunculaceae    | Ranunculus macounii                         | Macoun's buttercup                            |
| N        | Ranunculaceae    | Ranunculus occidentalis                     | Western buttercup                             |
| N        | Ranunculaceae    | Ranunculus orthorhynchus var. orthorhynchus | Straightbeak buttercup, bird's foot buttercup |
| E        | Ranunculaceae    | Ranunculus repens                           | Double-flowered creeping buttercup            |
| E        | Ranunculaceae    | Ranunculus sardous                          | Hairy buttercup                               |
| N        | Ranunculaceae    | Ranunculus sceleratus var. sceleratus       | Blister buttercup                             |
| N        | Ranunculaceae    | Ranunculus uncinatus                        | Little buttercup                              |
| E        | Brassicaceae     | Raphanus raphanistrum                       | Jointed charlock                              |
| Ε        | Brassicaceae     | Raphanus sativus                            | Wild radish                                   |
| N        | Rhamnaceae       | Rhamnus purshiana                           | Cascara                                       |
| N        | Grossulariaceae  | Ribes divaricatum var. divaricatum          | Wild gooseberry, straggly gooseberry          |
| N        | Grossulariaceae  | Ribes sanguineum var. sanguineum            | Red-flowering currant                         |
| NR       | Brassicaceae     | Rorippa columbiae                           | Columbia cress, Columbia yellowcress          |
| NR       | Brassicaceae     | Rorippa curvipes var. truncata              | Bluntleaf yellowcress                         |

| N              | Lamiaceae                    | Satureja douglasii                   | Yerba buena   |
|----------------|------------------------------|--------------------------------------|---|
| N              | Apiaceae                     | Sanicula crassicaulis                | Pacific snakeroot, Western snakeroot                                |
| N              | Adoxaceae                    | Sambucus racemosa var. arborescens   | Pacific red elderberry  |
| N              | Adoxaceae                    | Sambucus racemosa                    | Red elderberry  |
| N              | Adoxaceae                    | Sambucus mexicana ssp. caerulea      | Blue elderberry   |
| N              | Salicaceae                   | Salix sitchensis var. sitchensis     | Sitka willow  |
| N              | Salicaceae                   | Salix scouleriana                    | Scouler's willow  |
| N              | Salicaceae                   | Salix lasiandra var. lasiandra       | Pacific willow  |
| N              | Salicaceae                   | Salix exigua var. sessilifolia       | Northwest sandbar willow, soft-leaved willow                        |
| N              | Salicaceae                   | Salix exigua var. exigua             | Coyote willow, narrowleaf willow                                    |
| N              | Salicaceae                   | Salix exigua var. columbiana         | Columbia River willow   |
| N              | Alismataceae                 | Sagittaria latifolia                 | Wapato, broadleaf arrowhead   |
| NR             | Alismataceae                 | Sagittaria cuneata                   | Wapato, arumleaf arrowhead  |
| N              | Caryophyllaceae              | Sagina decumbens ssp. occidentalis   | Western pearlwort   |
| N              | Caryophyllaceae              | Sabulina macra                       | Slender sandwort, slender stitchwort                                |
| N              | Polygonaceae                 | Rumex venosus                        | Veiny dock, winged dock   |
| N              | Polygonaceae                 | Rumex salicifolius var. salicifolius | Willow dock   |
| NR             | Polygonaceae                 | Rumex salicifolius                   | Willow dock   |
| N              | Polygonaceae                 | Rumex occidentalis                   | Rocky mountain western dock   |
| E              | Polygonaceae                 | Rumex obtusifolius                   | Bitter dock   |
| E              | Polygonaceae                 | Rumex crispus                        | Curly dock  |
| E              | Polygonaceae                 | Rumex acetosella                     | Sheep sorrel  |
| N              | Rosaceae                     | Rubus ursinus                        | Pacific blackberry, Pacific dewberry                                |
| N              | Rosaceae                     | Rubus spectabilis                    | Salmon berry  |
| N              | Rosaceae                     | Rubus parviflorus                    | Thimbleberry  |
| N              | Rosaceae                     | Rubus nivalis                        | Snow dewberry, dwarf snow bramble                                   |
| NR             | Rosaceae                     | Rubus leucodermis                    | Western blackcap, western black raspberry                           |
| <del>-</del> Е | Rosaceae                     | Rubus lanciniatis                    | Evergreen blackberry, cut-leaved blackberry                         |
| E              | Rosaceae                     | Rubus bifrons                        | Armenian blackberry, Himalayan blackberry                           |
| NR             | Lythraceae                   | Rotala ramosior                      | Toothcup  |
| N              | Rosaceae                     | Rosa pisocarpa ssp. pisocarpa        | Clustered rose, swamp rose  |
| N              | Rosaceae                     | Rosa nutkana                         | Nootka rose   |
| E              | Rosaceae                     | Rosa multiflora                      | Multiflora rose   |
| N              | Rosaceae                     | Rosa gymnocarpa var. gymnocarpa      | Bald-hip rose   |
| <br>N          | Rosaceae                     | Rosa gymnocarpa                      | Bald-hip rose   |
| N<br>N         | Brassicaceae<br>Brassicaceae | Rorippa palustris  Rorippa sinuata   | Hairy marsh yellowcress  Spreading yellowcress, Western yellowcress |

| N  | Cyperaceae      | Schoenoplectus tabernaemontani          | Tule, softstem bulrush                |
|----|-----------------|---|---------------------------------------|
| E  | Сурегасеае      | Scirpus cyperinus                       | Woolgrass                             |
| N  | Cyperaceae      | Scirpus microcarpus                     | Small-fruited bulrush                 |
| NR | Lamiaceae       | Scutellaria lateriflora                 | Mad dog skullcap                      |
| E  | Poaceae         | Secale cereale                          | Rye                                   |
| NR | Crassulaceae    | Sedum spathulifolium                    | Broadlead stonecrop                   |
| NR | Crassulaceae    | Sedum stenopetalum ssp.<br>stenopetalum | Wormleaf stonecrop                    |
| NR | Selaginellaceae | Selaginella oregana                     | Oregon spikemoss, Oregon selaginella  |
| NR | Asteraceae      | Senecio integerrimus var. ochroleucus   | Western white groundsel               |
| E  | Asteraceae      | Senecio jacobaea                        | Tansy ragwort                         |
| E  | Asteraceae      | Senecio sylvaticus                      | Woodland groundsel, wood groundsel    |
| E  | Asteraceae      | Senecio vulgaris                        | Common groundsel                      |
| E  | Poaceae         | Setaria pumila ssp. pumila              | Yellow foxtail, yellow bristlegrass   |
| E  | Caryophyllaceae | Silene coronaria                        | Rose campion                          |
| N  | Caryophyllaceae | Silene scouleri ssp. scouleri           | Scouler's catchfly                    |
| E  | Asteraceae      | Silybum marianum                        | Milk thistle                          |
| E  | Brassicaceae    | Sisymbrium officinale                   | Hedge mustard                         |
| N  | Iridaceae       | Sisyrinchium idahoense var. idahoense   | Idaho blue-eyed grass                 |
| NR | Apiaceae        | Sium suave                              | Hemlock water parsnip                 |
| E  | Solanaceae      | Solanum americanum                      | Small-flowered nightshade             |
| Ε  | Solanaceae      | Solanum dulcamara                       | Climbing nightshade, bittersweet      |
| E  | Solanaceae      | Solanum rostratum                       | Buffalo bur                           |
| NR | Asteraceae      | Solidago gigantea                       | Giant goldenrod                       |
| N  | Asteraceae      | Solidago lepida var. lepida             | Canada goldenrod                      |
| Ε  | Asteraceae      | Sonchus asper                           | Prickly sow thistle                   |
| NR | Rosaceae        | Sorbus sitchensis                       | Sitka mountain ash                    |
| N  | Typhaceae       | Sparganium angustifolium                | Floating bur-reed                     |
| N  | Typhaceae       | Sparganium emersum                      | Simple-stem bur-reed                  |
| Ε  | Caryophyllaceae | Spergula arvensis                       | Cornspurrey, stickwort                |
| E  | Caryophyllaceae | Spergularia rubra                       | Red sand-spurrey                      |
| N  | Rosaceae        | Spiraea douglasii var. douglasii        | Douglas spirea                        |
| N  | Araceae         | Spirodela polyrrhiza                    | Greater duckweed                      |
| N  | Lamiaceae       | Stachys cooleyae                        | Great betony, Cooley's hedgenettle    |
| N  | Lamiaceae       | Stachys mexicana                        | Mexican betony, great betony          |
| N  | Lamiaceae       | Stachys rigida                          | Rigid betony, rigid hedgenettle       |
| N  | Caryophyllaceae | Stellaria borealis                      | Boreal starwort                       |
| NR | Caryophyllaceae | Stellaria borealis ssp. sitchana        | Sitka starwort, few-flowered starwort |

| N  | Caryophyllaceae  | Stellaria calycantha                 | Northern starwort                          |
|----|------------------|--------------------------------------|--|
| NR | Caryophyllaceae  | Stellaria longipes                   | Goldie's starwort                          |
| E  | Caryophyllaceae  | Stellaria media                      | Common chickweed                           |
| NR | Caryophyllaceae  | Stellaria nitens                     | Shining starwort                           |
| NR | Potamogetonace   | Stuckenia pectinata                  | Sago pondweed, fennel-leaved pondweed      |
| NR | Saxifragaceae    | Sullivantia oregana                  | Sullivantia                                |
| N  | Caprifoliaceae   | Symphoricarpos albus var. laevigatus | Common snowberry                           |
| N  | Asteraceae       | Symphyotrichum subspicatum           | Douglas' aster                             |
| E  | Asteraceae       | Tanacetum vulgare                    | Common tansy                               |
| E  | Asteraceae       | Taraxacum officinale                 | Common dandelion                           |
| N  | Тахасеае         | Taxus brevifolia                     | Pacific yew                                |
| N  | Saxifragaceae    | Tellima grandiflora                  | Fringe cup, large fringe cup               |
| NR | Ranunculaceae    | Thalictrum polycarpum                | Tall Western meadowrue                     |
| N  | Cupressaceae     | Thuja plicata                        | Western red cedar                          |
| N  | Saxifragaceae    | Tiarella trifoliata var. trifoliata  | Trefoil foamflower                         |
| N  | Saxifragaceae    | Tolmiea menziesii                    | Piggyback plant                            |
| NR | Poaceae          | Torreyochloa pallida var. pauciflora | Weak mannagrass, pale false mannagras      |
| N  | Anacardiaceae    | Toxicodendron diversilobum           | Poison oak                                 |
| E  | Asteraceae       | Tragopogon dubius                    | Yellow salsify                             |
| E  | Fabaceae         | Trifolium arvense                    | Hare's foot, rabbitfoot clover             |
| E  | Fabaceae         | Trifolium campestre                  | Hop clover                                 |
| E  | Fabaceae         | Trifolium dubium                     | Least hop clover                           |
| N  | Fabaceae         | Trifolium microcephalum              | Small-headed clover, woolly clover         |
| NR | Fabaceae         | Trifolium oliganthum                 | Few-flowered clover                        |
| E  | Fabaceae         | Trifolium pratense                   | Red clover                                 |
| E  | Fabaceae         | Trifolium repens                     | White clover, Dutch clover                 |
| N  | Melanthiaceae    | Trillium ovatum ssp. ovatum          | Western trillium                           |
| NR | Campanulaceae    | Triodanis perfoliata                 | Clasping Venus' looking glass              |
| NR | Orobanchaceae    | Triphysaria pusilla                  | Dwarf triphysaria, dwarf owl clover        |
| E  | Poaceae          | Triplasis purpurea                   | Purple sandgrass                           |
| N  | Poaceae          | Trisetum canescens                   | Tall trisetum                              |
| N  | Asparagaceae     | Triteleia hyacinthina                | Hyacinth triteleia, white triteleia        |
| N  | Brassicaceae     | Turritis glabra                      | Tower mustardweed                          |
| N  | Typhaceae        | Typha angustifolia                   | Narrow-leaved cattail, lesser cattail      |
| N  | Typhaceae        | Typha latifolia                      | Broad-leaved cattail, common cattail       |
| N  | Urticaceae       | Urtica dioica ssp. gracilis          | Northwest nettle, American stinging nettle |
| NR | Lentibulariaceae | Utricularia vulgaris ssp. macrorhiza | Common bladderwort                         |

| E    | Caryophyllaceae  | Vaccaria hispanica                 | Cow soapwort, cowcockle              |  |
|------|------------------|------------------------------------|--------------------------------------|--|
| N    | Ericaceae        | Vaccinium parvifolium              | Red huckleberry                      |  |
| E    | Valerianaceae    | Valerianella locusta               | European corn salad                  |  |
| N    | Hydrocharitaceae | Vallisneria americana              | Tape-grass, American water celery    |  |
| N    | Berberidaceae    | Vancouveria hexandra               | White inside out flower              |  |
| E    | Scrophulariaceae | Verbascum blattaria                | Moth mullein                         |  |
| E    | Scrophulariaceae | Verbascum thapsus                  | Flannel mullein, cowboy toilet paper |  |
| NR   | Verbenaceae      | Verbena bracteata                  | Bracted verbena                      |  |
| N    | Verbenaceae      | Verbena hastata                    | Blue verbena                         |  |
| N    | Plantaginaceae   | Veronica americana                 | Amerian brooklime                    |  |
| E    | Plantaginaceae   | Veronica arvensis                  | Corn speedwell                       |  |
| N    | Plantaginaceae   | Veronica peregrina var. peregrina  | Purslane speedwell                   |  |
| N    | Plantaginaceae   | Veronica peregrina var. xalapensis | Hairy purslane speedwell             |  |
| E    | Plantaginaceae   | Veronica persica                   | Persian speedwell                    |  |
| N    | Plantaginaceae   | Veronica scutellata                | Marsh speedwell, skullcap speedwell  |  |
| N, E | Plantaginaceae   | Veronica serpyllifolia             | Thyme-leaved speedwell               |  |
| N    | Adoxaceae        | Viburnum ellipticum                | Oregon viburnum                      |  |
| N    | Fabaceae         | Vicia americana var. americana     | American vetch                       |  |
| E    | Fabaceae         | Vicia cracca                       | Bird vetch, cat peas                 |  |
| E    | Fabaceae         | Vicia hirsuta                      | Hairy vetch                          |  |
| NR   | Fabaceae         | Vicia nigricans var. gigantea      | Giant vetch                          |  |
| E    | Fabaceae         | Vicia villosa                      | Winter Vetch                         |  |
| NR   | Violaceae        | Viola adunca                       | Early blue violet, hookedspur violet |  |
| N    | Violaceae        | Viola glabella                     | Stream violet                        |  |
| N    | Violaceae        | Viola praemorsa ssp. praemorsa     | Upland yellow violet, canary violet  |  |
| NR   | Violaceae        | Viola sempervirens                 | Redwoods violet, evergreen violet    |  |
| E    | Poaceae          | Vulpia myuros                      | Rattail fescue                       |  |
| NR   | Poaceae          | Vulpia octoflora                   | Sixweeks fescue, six-weeks grass     |  |
| NR   | Hydrangeaceae    | Whipplea modesta                   | whipplevine, yerba de selva          |  |
| E    | Araceae          | Wolffia brasiliensis               | Brazilian water meal                 |  |
| NR   | Araceae          | Wolffia columbiana                 | Columbia water meal                  |  |
| N    | Asteraceae       | Xanthium strumarium var. canadense | Rough cocklebur                      |  |

# **APPENDIX 3**

### SAUVIE ISLAND/MULTNOMAH CHANNEL SPECIES OF CONCERN

The area covered in this document provides habitat for more than 40 fish and wildlife species, including 7 mammals, 24 birds, 2 reptiles, 3 amphibians and 5 fish species, that are considered to be of concern by one or more agencies.

### **MAMMALS**

## California Myotis

### Habitat:

Generally forages around trees or over open water. Roosts in cliff faces, caves, crevices in trees or structures such as bridges. Hibernates in winter.

### Status:

- Oregon sensitive species list
- Oregon Conservation Strategy species
- ORBIC rank 4

### **Current and Historical Presence:**

Documented on the island and/or Multnomah Channel riparian habitat in a 2005 bat survey.

### Actions to stabilize/increase populations:

- Educate landowners on the importance of bats and the facts and myths about bats and diseases.
- · Encourage landowners and land managers to tolerate bats roosting in buildings or under eaves.
- · Leave and create large snags.
- Minimize use of pesticides and use bat-sensitive vector
- Complete bridge replacements and maintenance when
- Save and report dead bats to ODFW so they can check them for white-nose syndrome.

# Fringed Myotis

### Habitat:

Require forest habitat. Use large snags and rocks for day and

night roosts and maternity roosts. Use caves and mines for hibernacula. Occasionally use bridges for night roosts.

### Status:

- · Oregon sensitive species list
- Oregon Conservation Strategy species
- ORBIC rank 2

### **Current and Historical Presence:**

Have not been documented on the island or nearby bottomlands, but could or should be here based on range and modeled habitat.

### Actions to stabilize/increase populations:

- Educate residents on importance of bats and the facts and myths about bats and diseases.
- · Leave brushy understory in stands of trees.
- Minimize use of pesticides and use bat-sensitive vector controls.
- Save and report dead bats to ODFW so they can check them for white-nose syndrome.

# Hoary Bat

### Habitat:

This migratory, forest-dwelling species roosts in the foliage of trees during the day and forages along riparian corridors and brushy areas in forests at night.

### Status:

- · Oregon sensitive species list
- · Oregon Conservation Strategy species
- Federal Species of Concern
- ORBIC rank 4

### **Current and Historical Presence:**

Documented on the island and Multnomah Channel riparian habitat in a 2005 bat survey.

### Actions to stabilize/increase populations:

• Educate landowners on the importance of bats and the facts and myths about bats and diseases.

- Plant riparian corridors.
- · Retain large trees for roosting.
- · Leave brushy understory in stands of trees.
- · Minimize use of pesticides and use bat-sensitive vector
- Save and report dead bats to ODFW so they can check them for white-nose syndrome.

### Silver-haired Bat

### Habitat:

Older coniferous forests. Forages over ponds and streams at night and roosts by day under loose bark or in cavities.

### Status:

- Oregon sensitive species list
- Oregon Conservation Strategy species
- Federal Species of Concern
- ORBIC rank 4

### **Current and Historical Presence:**

Documented on the island and/or Multnomah Channel riparian habitat in a 2005 bat survey.

### Actions to stabilize/increase populations:

- Educate landowners on the importance of bats and the facts and myths about bats and diseases.
- Leave and create large snags
- Minimize use of pesticides and use bat-sensitive vector
- Save and report dead bats to ODFW so they can check them for white-nose syndrome.

# Western Gray Squirrel

### Habitat:

Oak woodlands, oak savannahs and mixed oak-pine-fir woodlands. Prefers older oak trees with large limbs and continuous canopy cover that facilitates movement.

### Status:

- Oregon sensitive species list
- Oregon Conservation Strategy species
- State listed as threatened in Washington State.
- ORBIC rank 4

### **Current and Historical Presence:**

There are a few left on the island but most have been displaced by eastern squirrel species and their numbers declined as stands of oak have been eliminated for agriculture.

### Actions to stabilize/increase populations:

- Retain existing Oregon white oaks, especially larger stands.
- Encourage the planting of more oaks.
- · Retain and plant native hazelnuts.
- Educate landowners and land managers about the importance of old trees and snags, especially those with woodpecker holes, which gray squirrels use as granaries.
- Encourage connectivity between patches of forests.
- Control non-native squirrels.
- Consider a relocation project, but first modify regulations to prohibit hunting of this species on the island.

# Columbia White-tailed Deer

### Habitat:

Bottomland forests and riparian scrub-shrub habitat with cottonwood and willows.

### Status:

- Oregon sensitive species list
- Federally listed as endangered, but USFWS has proposed the species be down-listed to threatened
- Oregon Conservation Strategy species
- State-listed as endangered in Washington State
- ORBIC rank I



# **Current and Historical Presence:**

Probably common in pre-settlement times. Some individual deer trans-located to Ridgefield National Wildlife Refuge, swam the Columbia River and now live on the island. The increase dominance of Reed canarygrass has caused problems for this species.

# Actions to stabilize/increase populations:

- · Plant more riparian scrub-shrub habitat.
- Remove Reed canarygrass and replace with shorter, preferably native grasses.

### Stellar Sea Lion

### Habitat:

Open water connected to the ocean

### Status:

- · Federally listed as threatened
- Oregon Conservation Strategy species

### **Current and Historical Presence:**

Have been moving into the Columbia River adjacent to Sauvie Island and Multnomah Channel to feed on salmon.

### Actions to stabilize/increase populations:

· There are no recommendations related to our area. The Marine Mammal Protection Act was amended in 1994 to allow removal of individual California sea lions, but this provision does not apply to Steller sea lions.

### **BIRDS**

This list includes does not include species that may have occasionally been spotted on the island but are out of range for the area.

# Acorn Woodpecker

### Habitat:

Oak woodlands with high canopies and relatively open understories. Dependent on dead limbs or snags for storing acorns.

### Status:

- · Oregon sensitive list
- Federal Species of Concern
- Oregon Conservation Strategy species
- · ORBIC rank 4

### **Current and Historical Presence:**

There has been one sighting on the island in the past decade, but they may have never been common here.

### Actions to stabilize/increase populations:

- · Retain existing native Oregon white oaks and encourage the planting of more. Consider easements on remaining
- · Retain standing dead oaks, which are critical since these woodpeckers use them for their granaries.
- Educate landowners about the importance of old trees and snags, especially those with woodpecker holes.
- Create more oak savannahs by removing blackberry understory in oak stands.

### American White Pelican

### Habitat:

Cooperatively feed in shallow water. Typically nest on islands in lakes, rivers, freshwater marshes.

### Status:

- Oregon Conservation Strategy species
- State listed as threatened in Washington State
- ORBIC rank 2

### **Current and Historical Presence:**

Five hundred or so pelicans feed on Sauvie Island's larger lakes in spring and fall, but go elsewhere to breed.

### Actions to stabilize/increase populations:

· The most important action will be the restoration of Sturgeon Lake, which is currently underway.

# **Bald Eagle**

### Habitat:

Lakes, wetlands and rivers, where they prey on geese and ducks and wetlands. Large trees where they roost and nest.

# Status:

- Was de-listed as a federally listed species in 2007
- · National Audubon Priority Bird
- USFWS Bird of Conservation Concern
- ORBIC rank 4
- · Has special protection under the Bald and Golden Eagle Protection Act.

### **Current and Historical Presence:**

Winter populations have dramatically increased on the island. In 2016, 205 bald eagles were counted. Several pairs have been staying through the summer months to nest on the island and along the Multnomah Channel.

### Actions to stabilize/increase populations:

- · Retain large old trees for nesting.
- Be proactive in retrofitting power lines and poles to prevent electrocutions.

# **Band-tailed Pigeon**

### Habitat:

Nest in coniferous forests, but visit more open areas to forage for berries, grains and flowers.

### Status:

- · Federal species of concern
- · State of the Birds Watch List
- WDFW Priority species in Washington State
- ORBIC rank 4

### **Current and Historical Presence:**

Nest in forested hills above the island/channel, but visit more open areas on the island and channel bottomlands to forage for berries, grains and flowers. Flocks occasionally visit island backyard bird feeders.

### Actions to stabilize/increase populations:

• Encourage landowners and land managers to plant island-appropriate native trees and shrubs that provide favored foods for this species: oaks, elderberries, cascaras, chokecherries and bitter cherries

# Chipping Sparrow

### Habitat:

Open stands of trees interspersed with grasslands.

### Status:

- · Oregon sensitive list
- Oregon Conservation Strategy species
- ORBIC rank 4

### **Current and Historical Presence:**

Occasionally seen on the island. May have never been numerous here.

### Actions to stabilize/increase populations:

- Remove invasives and maintain native low-growing herbaceous understory in oak woodlands.
- Trap, neuter and rehome feral cats.

# Common Nighthawk

### Habitat:

Grasslands and pastures, especially near lakes and rivers. Nest on the ground in open areas with sparse ground cover, including gravelly islands in rivers. Habitat has to support aerial insects.

### Status:

- Oregon sensitive-critical list
- ORBIC rank 4
- Oregon Conservation Strategy species



# **Current and Historical Presence:**

Used to be fairly common on the island, but are now rarely seen.

### Actions to stabilize/increase populations:

- Minimize pesticide use.
- Create/restore more grasslands with sparse vegetation and open bare patches.
- · Restore riparian and wetland habitats to increase insect prey base.

# **Dusky Canada Goose**

### Habitat:

Graze in grasslands, pastures and agricultural fields

### Status:

Oregon sensitive list

- Oregon Conservation Strategy species
- ORBIC rank 2

### **Current and Historical Presence:**

Are present in small numbers on Sauvie Island during the winter months.

### Actions to stabilize/increase populations:

 Educate hunters to know the difference between this and other goose subspecies.

# **Evening Grosbeak**

### Habitat:

More likely to be in lowlands in non-breeding season, especially in spring. Attracted to bigleaf maples. Breed in coniferous forests at higher elevations.

### Status:

- State of the Birds Watch List
- Partners in Flight Watch List



Current and Historical Presence: Foraging flocks occasionally visit Sauvie and its residential bird feeders.

### Actions to stabilize/increase populations:

• Plant bigleaf maples and Willamette Valley Ponderosa pines

### Peregrine Falcon

### Habitat:

Peregrines in the Portland area have learned to substitute structures under bridges for the cliffs they once needed for nesting. Pigeons provide ample food.

### Status:

- USFWS Bird of Conservation Concern
- De-listed from federal threatened list
- ORBIC rank 4



### **Current and Historical Presence:**

Populations of this species have increased throughout their range since the banning of DDT, and they forage on the island and channel bottomlands year-round. They prey on birds, especially pigeons, starlings and gulls, which are plentiful in our area. A pair has been spotted repeatedly near the Sauvie Island Bridge, but don't seem to prefer the location for nesting. A nesting platform could be installed.

### Actions to stabilize/increase populations:

· Consider retrofitting the Sauvie Island Bridge to create a nesting opportunity for a pair of falcons.

# Pileated Woodpecker

### Habitat:

Late succession mixed coniferous forests. Use large diameter trees and snags for foraging, nesting and roosting.



### Status:

- Candidate for state listing in Washington State
- ORBIC rank 4

### **Current and Historical Presence:**

A few individuals live and forage on the island year-round.

# Actions to stabilize/increase populations:

· Leave large trees and snags.

# Sandhill Crane

### Habitat:

Natural habitat is large wetland-wet/dry meadow complexes with a mosaic of aquatic and herbaceous conditions. They are opportunistic omnivores that feed on a wide variety of foods, including grains, frogs, snails, voles and yellow nut sedge. On Sauvie Island, often forage in winter-fallow agricultural fields where crops such as corn and pumpkin were grown in summer.

### Status:

- National Audubon Priority Bird
- State-listed as endangered in Washington State
- ORBIC rank 3 (for Canadian subspecies that winters on Sauvie)

### **Current and Historical Presence:**

Thousands of cranes winter on Sauvie Island, foraging in large flocks. Genetic tests conducted by the International Crane Association showed that they are neither greater nor lesser Sandhill cranes, but rather a separate Canadian subspecies.

### Actions to stabilize/increase populations:

- · Create more and larger wetlands.
- · Control ground-foraging predators.

- Encourage the use of cover crops to improve soil health and increase the presence of soil fauna.
- Promote no-till practices to improve soil health and to leave agricultural stubble in the fields for cranes to feed on.
- Consider crane commuting distances when prioritizing conservation actions.
- · Encourage farmers to tolerate foraging cranes and discourage the use of hazing.
- When possible, minimize disturbance where cranes are
- Encourage the use of cover crops to improve soil health and increase the presence of soil fauna.
- Consider the crane's need for long sight lines for safety when considering hedge row and riparian planting.

### Short-eared Owl

### Habitat:

Requires large expanses of marshes and wet prairies.

### Status:

- Oregon sensitive list
- Oregon Conservation Strategy species
- ORBIC rank



### **Current and Historical Presence:**

Seldom seen in the area, but were formerly here. A colony of almost 30 of these owls used to winter near the Sauvie Island Bridge.

# Actions to stabilize/increase populations:

- · Create more and larger wetlands.
- Control ground-foraging predators.

### Streaked Horned Lark

### Habitat:

Large (200+ acre) grasslands with few or no trees and shrubs and with low-growing sparse grasses and bare patches.

### Status:

- · Federally listed as threatened
- · Oregon sensitive-critical list
- Oregon Conservation Strategy species
- ORBIC rank I

### **Current and Historical Presence:**

There are historic breeding records for the island but they have recently been seen on Sauvie Island only in winter. There are small breeding populations in the Rivergate Industrial Area, across the Willamette River from the island, and on some gravel bar islands north Sauvie Island. Because this species is federally listed, ODFW has set aside three areas on the island to manage for grassland birds, including larks, so Sauvie Island could become an important area for this species. Audubon Society of Portland, in conjunction with ODFW, is conducting grassland bird surveys, and decoys and sound systems have been installed to attract larks. To date, efforts to attract larks have not been successful.

### Actions to stabilize/increase populations:

- Create/restore more grasslands with sparse vegetation and open bare patches.
- Keep dogs out of potential grassland bitd nesting areas.
- Trap and re-home feral cats.

# Trumpeter Swan

### Habitat:

Wetlands with submerged aquatic plants.

### Status:

- WDFW Priority Species
- ORBIC rank 2



### **Current and Historical Presence:**

Are around in small numbers on Sauvie Island during the winter months.

### Actions to stabilize/increase populations:

- · Minimize further loss of wetlands.
- · Restore wetlands.

# Vaux's Swift

### Habitat:

Nest in hollow trees, but in our area, mostly nest in chimneys.

### Status:

Candidate for listing in Washington State

### **Current and Historical Presence:**

Fairly common in the area in summer. Several residents have nesting swifts in their chimneys.

### Actions to stabilize/increase populations:

- · Encourage landowners to tolerate swifts nesting in chimneys.
- Minimize use of pesticides that impact flying insects.

# Vesper Sparrow

### Habitat:

Grasslands and lightly grazed pastures with scattered shrubs and some bare patches.

### Status:

- · Oregon sensitive-critical list
- Oregon Conservation Strategy species

- Federal species of concern
- ORBIC rank 2

# **Current and Historical Presence:**

Mostly seen east of the Cascade Mountains, but populations exist in the Willamette Valley. There are historic records for the island, but they have not been seen here in recent decades.

### Actions to stabilize/increase populations:

· Replace reed canarygrass with shorter grasses, preferably native species.

### Western Bluebird

### Habitat:

Grasslands, pastures near open woodlands where snags with cavities or bird boxes offer nesting opportunities.

### Status:

- Oregon sensitive list
- Oregon Conservation Strategy species
- ORBIC rank 4

### **Current and Historical Presence:**

Populations have declined greatly in the Willamette Valley, where they were formerly common. They have always been more likely to nest in the hills above the island, but they definitely nested and foraged on the island before the 1940s. Non-native starlings and house sparrows as well as native tree and violet green swallows often out-compete bluebirds for suitable nest cavities and boxes.

### Actions to stabilize/increase populations:

- Protect existing snags and create snags. Inform property owners that while eliminating hazard trees, they can leave a good portion of the tree for bluebird and other wildlife habitat.
- Make sure to erect enough nest boxes for swallows. Put up birdhouses and evict starlings and house sparrows that attempt to nest in them. Put up multiple nest boxes for swallows so that there will be enough to go around.
- Minimize use of pesticides.
- Create more oak savannahs by removing blackberry understory.

### Western Grebe

# Habitat:

Open water, wetlands and marshes

### Status:

- · Candidate for state listing in Washington State
- ORBIC rank 4

### **Current and Historical Presence:**

Sometimes seen in the Multnomah Channel and on larger Sauvie lakes

### Actions to stabilize/increase populations:

• Encourage emergent vegetation at edges of lakes.

### Western Meadowlark

### Habitat:

Expanses (200+ acres) of grasslands or lightly-grazed pastures with medium-height grasses and few trees and shrubs. Meadowlarks nest on the ground, but hedgerows make habitat undesirable since they can harbor predators.

### Status:

- Oregon sensitive-critical list
- Oregon Conservation Strategy species
- ORBIC rank 4

### **Current and Historical Presence:**

Formerly common on the island during nesting season as well as at other times of the year, but now seen in small flocks only in non-breeding season. Hay and grass seed fields can be "biological traps" for ground-nesting birds. The increase in coyote populations on the island may also be a factor. ODFW has set aside three areas on the Sauvie Island Wildlife Management Area for grassland birds, including meadowlarks. Audubon Society of Portland is conducting summer grassland bird surveys in these areas, but in the last three summers, no nesting meadowlarks have been noted.

### Actions to stabilize/increase populations:

- Create and manage large (200+ acre) areas of uncultivated grasslands.
- Manage cattle grazing so that grass heights are conducive to meadowlark nesting.
- · Keep dogs out of areas where meadowlarks and other ground-nesting birds are present.
- Wait until late summer to mow/hay pastures if nesting meadowlarks are present.
- Plant native wildflowers in grasslands to increase insect population.

- Minimize use of pesticides.
- Trap and re-home feral cats.

# Western Purple Martin

### Habitat:

Open grasslands/pastures near rivers, lakes and wetlands

### Status:

- · Oregon sensitive-critical list
- Candidate for state listing in Washington State
- ORBIC rank 2

### **Current and Historical Presence:**

Martins once nested in more areas of Oregon, but Sauvie Island and the Multnomah Channel are among only a few areas west of the Rockies where martin populations are currently stable. They are more common here than previously because of work by the Northwest Purple Martin Conservation Group which for decades has been erecting and monitoring nesting gourds. Many island /channel residents are enthusiastic "martin landlords."

### Actions to stabilize/increase populations:

- · Retain existing snags and create snags.
- · Erect and monitor enough nest gourds to keep up with the expanding populations of martins.
- · To minimize competition from starlings and other cavity nesting species, take gourds down during winter and wait to put them up until the martins return from migration.
- Minimize use of pesticides.
- Keep ponds and wetlands healthy to encourage dragonflies-the martin's favorite food.
- · Identify gathered pilings in Multnomah Channel currently used by nesting martins and work to retain them during piling removal projects.

# White-breasted (Slender-billed) Nuthatch

### Habitat:

Large diameter native oaks and semi-open oak savannahs and woodlands. Forage for weevils and other insects on large tree limbs and trunks. Visit backyard birdfeeders. Whitebreasted nuthatch are considered an oak-dependent species.

### Status:

Oregon sensitive list



- · Oregon Conservation Strategy species
- ORBIC rank 3
- Candidate for state listing in Washington State

### **Current and Historical Presence:**

Populations have declined on the island as old native oaks and oak stands have been taken down for agriculture and firewood.

### Actions to stabilize/increase populations:

- Encourage farmers and landowners to conserve native oak trees.
- Disseminate information on how to care for oaks on farmland and in backyards (A fact sheet was recently published by the Sauvie Island Habitat Partnership and the West Multnomah Soil & Water Conservation District.)
- · Encourage/plant young native oak trees to replace old oaks that die of old age or are logged out.
- · Restore oak understory.
- Minimize use of pesticides.
- · Consider conservation easements on island oak stands.

## Willow Flycatcher

### Habitat:

Riparian shrub thickets. Partial to native willows, but will nest in thickets of non-native blackberries. Sometimes use oak woodlands. Nest a few feet above the ground.

### Status:

- · Oregon sensitive-critical list
- Federal species of concern
- ORBIC rank 4

### **Current and Historical Presence:**

Formerly more common on the island/channel, but still nest in smaller numbers in island willow and blackberry thickets.

### Actions to stabilize/increase populations:

- Encourage landowners and land managers to plant willows and other native shrubs that provide cover and nesting
- Plant native species to encourage native insects.
- Minimize pesticide use.
- Wait until after nesting season to cut back or spray blackberries and other thicket-forming shrubs.
- · Control reed canarygrass so willow seeds will germinate.
- Trap and re-home feral cats.

### Yellow-billed Cuckoo

### Habitat:

Large areas of bottomland willow/ash/cottonwood forests and willows along rivers.

### Status:

- · Proposed candidate for federal listing as a threatened species
- ORBIC rank 2

### **Current and Historical Presence:**

J. K. Townsend mentioned in the 1830s that this species was "abundant in summer" in areas along the Columbia River on Sauvie Island and near Fort Vancouver, but by the 1890's ornithologists were describing these birds as rare in the Willamette Valley. The north end of the Sauvie Island Wildlife Management Area has one of the largest remaining expanses of bottomland forest in our region, but cuckoos have not been documented here in decades. Their decline may be partly because of the decline of Lepidoptera species, since caterpillars are their preferred food. A cuckoo spotted at the Sandy River Delta in the mid 1990s held out hope that this species is not completely extirpated from our area.

### Actions to stabilize/increase populations:

- Educate landowners about the wildlife values of cottonwood/ash/willow forests and consider easements on remaining large stands.
- Encourage landowners to leave tent caterpillars as food for birds.
- Minimize use of pesticides.
- Minimize cattle grazing in the understory of bottomland forests.

### Yellow-breasted Chat

### Habitat:

Large, dense riparian shrub thickets.

### Status:

- · Oregon sensitive-critical list
- · Federal species of concern
- Oregon Conservation Strategy species
- ORBIC rank 4

### **Current and Historical Presence:**

Uncommon, but are occasionally seen on Sauvie Island.

### Actions to stabilize/increase populations:

- Plant dense areas of native shrubs, especially spireas, redosier dogwoods and willows.
- Minimize pesticide use.

# **REPTILES/AMPHIBIANS**

### Western Painted Turtle

### Habitat:

Slow moving water: ponds, lakes, wetlands, canals and rivers with logs for basking. Need sparsely vegetated uplands for nesting. Drainage canals are an important "wildlife corridor" for this species on our island.



### Federal/State Status:

- Oregon sensitive-critical list
- Oregon Conservation Strategy species

### **Current and Historical Presence:**

Populations exist in the island/Multnomah Channel drainage

canals and a few farm ponds and lakes but few juveniles are seen. Turtle surveys were conducted on the island in 2007, 2008 and 2013.

### Actions to stabilize/increase populations:

- Encourage landowners and land managers to add basking logs or structures in canals and ponds (15 basking structure have been placed in the last few years.)
- Remove reed canary grass at edges of ponds and wetlands and replace with sedges and other emergent vegetation.
- · Create/enhance nesting areas by removing reed canarygrass and adding sand and gravel to the substrate on sunny sites near known turtle areas.
- Outreach to and educate Sauvie landowners and recreational visitors. Remind them it is illegal and inadvisable to move turtles.
- Use ODFW's Best Management Practices for turtlefriendly management of drainage canals and dikes (including timing of dredging and vegetation management.)
- Trap and remove invasive turtles (to date, none have been seen in turtle surveys, but vigilance is called for).
- · Encourage reporting of turtle sightings on www. oregonturtles.com.
- · Install wildlife crossing signs on roads where turtles and other wildlife are most often hit by vehicles.

### Western Pond Turtle

### Habitat:

Slow moving water: ponds, lakes, wetlands, canals and rivers with logs for basking. Need sparsely vegetated uplands for nesting. Drainage canals are an important "wildlife corridor" for this species on our island.



### Status:

- · Proposed as a candidate for federal listing as threatened
- · Oregon sensitive-critical list

- Oregon Conservation Strategy species
- · State-listed as endangered in Washington State

### **Current and Historical Presence:**

In past decades, were spotted occasionally on Sauvie Island, but the one last seen was hit by a car in 2008. None were seen during turtle surveys conducted on the island in 2007, 2018 and 2013.

### Actions to stabilize/increase populations:

- Encourage landowners and land managers to add basking logs or structures in canals and ponds. (15 basking structures have been placed in the last few years.)
- Remove reed canary grass at edges of ponds and wetlands and replace with sedges and other emergent and aquatic vegetation.
- · Create/enhance nesting areas by removing reed canarygrass and adding sand and gravel to the substrate to sunny sites near known turtle areas.
- Outreach to and educate Sauvie landowners and recreational visitors. Remind people it is illegal and inadvisable to move turtles.
- Use ODFW's Best Management Practices for turtlefriendly management of drainage canals and dikes (including timing of dredging and vegetation management)
- Trap and remove invasive turtles (to date, none have been seen in turtle surveys, but vigilance is called for.)
- Encourage reporting of turtle sightings on www. oregonturtles.com.
- · Install wildlife crossing signs at places where turtles and other wildlife are most often hit by vehicles.

### Clouded Salamander

### Habitat:

Large, decaying logs in forests.

### Status:

- Oregon sensitive species
- Oregon Conservation Strategy Species

# **Current and Historical Presence:**

Have not been documented on the island or nearby bottomlands, but could or should be here based on range and modeled habitat.

### Actions to stabilize/increase populations:

- · Leave large fallen logs undisturbed
- · Provide adequate riparian buffers

# Northern Red-Legged Frog

### Habitat:

Forests in proximity to wetlands or ponds are ideal, but they will travel long distances from the forests where they live most of the year to the ponds and wetlands where they breed. Ponds and wetlands that mostly dry up in summer at ideal for their egg-laying and tadpole development since it is not a successful habitat for bullfrog/tadpole development. Northern red-legged frogs will even use large backyard ponds if they have at least 24" of water during the early summer, when tadpoles are developing. Ponds need to have some emergent vegetation for egg attachment, but even reed canarygrass will do.

### Status:

- · Oregon sensitive list
- Federal species of concern
- Oregon Conservation Strategy species



### **Current and Historical Presence:**

Populations in the area are likely fairly stable. Egg mass surveys were conducted in 2014 as part of the Sauvie Pond Project. Surveys have also been conducted in several areas in the Multnomah Channel bottomlands. A large population that lives most of the year in Forest Park migrates annually to the Harborton Wetlands, just south of Sauvie, to lay eggs and breed.

### Actions to stabilize/increase populations:

- Manage hydrology with this species in mind
- Preserve forest areas with native understory near wetlands when this species is present.
- Be mindful that fish projects may need alterations to

retain amphibian breeding habitat.

- Trap and remove bullfrogs, invasive carp and other warmwater non-native fish.
- Discourage the addition of bass and other warm-water predator fish to ponds.
- Minimize use of pesticides.
- Use environmentally sensitive mosquito control methods on ponds and wetlands.
- · Keep dogs out of water bodies where egg masses are present.
- Work to minimize road mortality between habitat patches (i.e. Sauvie Island Road near Wapato Greenway). Seek out areas where they may be migrating across Highway 30 during breeding season and take steps to assist these populations.

### Western Toad

### Habitat:

Use wetlands, ponds and lakes for breeding.

### Status:

- ODFW sensitive list
- Oregon Conservation Strategy Species
- Candidate for listing in Washington State

### **Current and Historical Presence:**

Have not been documented on the island, but could or should be here based on range and modeled habitat.

### Actions to stabilize/increase populations:

- Install culverts or drift fences at problem road crossings near breeding sites.
- Inform recreationists about importance of minimizing shoreline activity.
- · Manage vegetation at known breeding sites.

### **FISH**

# Lower Columbia River Chinook Salmon

### Habitat:

Columbia River and off-channel habitat; Pacific Ocean. For spawning, require cool streams with clean gravel. Require cool, deep resting holes in summer.



### Status:

- · Federally listed as threatened
- Oregon sensitive list
- Oregon Conservation Strategy species

### Current and historical presence:

Chinook salmon were historically present and are currently present in the areas throughout the Multnomah Channel and in and around Sauvie Island wherever access is not limited by dikes, levees and other fish passage barriers.

### Actions to stabilize/increase populations:

- Create off-channel habitat
- · Re-establish flood plain connections
- · Reduce and improve dredging activities and food web function

### Lower Columbia River Chum Salmon

### Habitat:

Columbia River and off-channel habitat; Pacific Ocean. Spawn in stream gravel bars with pulling flow and side channels near tidewaters.

### Status:

- Currently considered functionally extirpated
- · Federally listed as threatened
- · Oregon sensitive-critical list
- Oregon Conservation Strategy species

### Current and historical presence:

Historically, chum adults and juveniles used main stem habitats in and around Sauvie Island. Adult chum spawned in main stem areas containing gravel and juveniles used any available habitat.

Currently chum are functionally extirpated from the these

areas due to human impacts and a lack of habitat throughout these heavily impacted areas and in other sub-basins throughout the Columbia basin.

### Actions to stabilize/increase populations:

- Create off-channel habitat
- Re-establish flood plain habitat for juvenile rearing
- Control invasive species
- Improve land use activities and water quality for juvenile fish

### Lower Columbia River Coho Salmon

### Habitat:

Columbia River and off-channel habitat: Pacific Ocean

### Status:

- · Federally listed as threatened
- State listed as endangered
- Oregon Conservation Strategy species

# Current and historical presence:

Coho salmon were historically and are currently present in the areas throughout the Multnomah Channel and in and around Sauvie Island wherever access is not limited by dikes and fish passage barriers.

### Actions to stabilize/increase populations:

- Create off-channel habitat
- · Re-establish flood plain connections
- Manage sustainable harvest
- Manage water quality impacts from land use activies.

### Lower Columbia River Steelhead

### Habitat:

Columbia River and off-channel habitat; Pacific Ocean

### Status:

- · Federally listed as threatened
- · Oregon Conservation Strategy species

# Current and historical presence:

Steelhead were historically and are currently present in the areas throughout the Multnomah Channel and in and around Sauvie Island wherever access is not limited by dikes and fish passage barriers.

### Actions to stabilize/increase populations:

- Create off-channel habitat
- Re-establish flood plain connections

# **Oregon Chub**

### Habitat:

Shallow, still-water habitats such as river side channels, beaver ponds, sloughs and flooded marshes.

### Status:

- Federally de-listed in 2015. Was the first fish to be taken off the Endangered Species List
- Oregon Conservation Strategy species

### Current and historical presence:

No Oregon chub have been found in the Plan Area in recent years, but it is highly probably that they were present in the past. The preponderance of slough backwater habitat and isolated ponds and lakes would have and still would offer ideal habitat for this species.

### Actions to stabilize/increase populations:

- Create off-channel habitat
- · Re-establish flood plain connections

• Implement invasive species removal programs

# **SOURCES**

Information in this section is from the following sources:

**Oregon Conservation Strategy** 

Staff of Oregon Department of Fish and Wildlife

Birds of Oregon, a general reference, edited by Marshal Hunter and Contreas. OSU Press

The websites of the Oregon Department of Fish and Wildlife, Washington Department of Fish and Wildlife, US Fish and Wildlife Services and National Audubon.

Accounts by island birders and residents

# **APPENDIX 4**

# SAUVIE ISLAND/MULTNOMAH BOTTOMLANDS INVASIVE PLANTS

One of the biggest threat to natural habitats in our area and throughout the world is the encroachment of invasive plants since they crowd out native plants that are important sources of food, habitat and shelter for native wildlife species. The following is a prioritized list of species that grow in this area. An excellent source of more information on control of invasive species is www.4countyCWMA.org.

### **EDRR SPECIES**

EDRR stands for Early Detection, Rapid Response. These are more recently introduced species that spread quickly and alter natural habitats. They are top priority for immediate eradication. In most cases, only a few patches have been found in our area and treatment is underway. Presence of these species should always be reported at <a href="https://www.oregoninvasivshotline.org">www.oregoninvasivshotline.org</a> or by calling I-866-invader.

| Latin name   | Common name   | Distribution on the Island/Channel   | Status  | Control options   |
|--|---|--|---|---|
| Alliaria petiolata   | Garlic mustard  | Only one small known patch in the area, along the trail on the east side of Wapato Access, likely carried in by hikers.  | Controlled repeatedly over seven years by WMSWCD/Sauvie Island Habitat Partnership (SIHAB) weed pulls. Patch has diminished but seed stock remains and new plants sprout yearly.                                  | Report sightings to WMSWCD and www.oregoninvasiveshotline.org. Persistent hand pulling is effective, but needs to be done over the course of several years, since seeds are viable for up to 10 years, or more. Foliar treatment (2% triclopyr amine, or 2% glyphosate) works as well with the same caveat.   |
| Daphne laureola  | Spurge laurel   | A few isolated specimens were found and removed near Charlton Road in forested areas. Surveys did not find extensive populations, but many woodland areas are at risk. Especially problematic in oak habitat, where carpets of seedlings hinder germination and development of sensitive native species. | Early detection surveys found and removed isolated populations; appears to not have spread greatly, but may be present elsewhere on the Island.   | Report sightings to WMSWCD and www.oregoninvasiveshotline.org. Contact WMSWCD for verification and assistance. All parts of the plant are toxic and can cause contact dermatitis and respiratory issues. Small to medium specimens can be uprooted by hand or with a shovel or weed wrench. Large specimens may require a cutstump application (cut at base, and apply a thin layer of 50% triclopyr amine to fresh wound). Monitor for seedlings, or regrowth. |
| Ludwigia hexapetala; L<br>peploides  | Water primroses                                       | A single population was found in the Multnomah Channel just south of the Sauvie Island bridge. Extensive populations exist in the Columbia Slough and mid-Willamette systems. NOTE: Ludwigia palustris, which is common in lakes and ponds in our area is native and should NOT be controlled.           | The only known population was controlled effectively and has not returned, though it is monitored annually. Invasive <i>Ludwigia</i> species are found nearby in the Columbia Slough and in the Willamette River. | Report sightings to WMSWCD and www.oregoninvasiveshotline.org. This species can be confused with a native look-a-like and requires an aquatic herbicide application.  |
| Lythrum salicaria  | Purple loosestrife                                    | Edges of Sturgeon Lake and other water bodies, along Willamette/Columbia River beaches, and in and along the Multnomah Channel.  | Biological control beetles have been used on the island, but have been limited in their effectiveness in many areas because of fluctuating water levels. Some locations have been treated with chemicals.         | Best time to control is in summer, when flowers make it more visible, but before it goes to seed. Hand-pulling is recommended for small patches, but plants should be disposed of in plastic bags so that they don't re-root. Report sightings to WMSWCD and www.oregoninvasiveshotline.org.  |
| Phragmites australis ssp.<br>australis   | Common reed   | Scattered along both sides of Multnomah<br>Channel and around the southern tip of<br>Sauvie Island. The native species looks<br>very similar and is difficult to distinguish.  | Monitored and treated by WMSWCD and the Oregon Department of Agriculture, with assistance from PSU Center for Lakes and Reservoirs.   | Report sightings to WMSWCD and www.oregoninvasiveshotline.org. This species can easily be confused with a native look-a-like and requires an aquatic herbicide application.   |
| Phytolacca americana   | American pokeweed                                     | Occasional occurrences on southeastern side of Sauvie Island. This area is at great risk in the long-term since there are extensive, unmanaged populations in North Portland. Birds are likely vectors.  | All known populations are currently being managed on Sauvie Island. Status will need to be re-evaluated regularly, in the event that this species becomes established on the Island.                              | Report sightings to WMSWCD and www.oregoninvasiveshotline.org. Remove as soon as identification is confirmed as mature specimens are difficult to control. If fruits are present, clip and dispose of these in the trash. Small plants can be hand-dug. Large specimens can be treated foliarly before seed maturation with 2% triclopyr amine.   |
| Polygonum asp. (p.cuspidatum,<br>p.polystachyum, p.sachalinense<br>and hybrids | Japanese, Himalayan,<br>giant and hybrid<br>knotweeds | A few small scattered patches across<br>Sauvie Island.   | ODFW has aggressively treated on their land; WMSWCD and landowners routinely treat in a few other locations. Landowners are strongly urged to control this species before it spreads to other properties.         | Report sightings to WMSWCD and www.oregoninvasiveshotline.org. Do not cut or mow plants as cut material reroots and causes new infestations. Foliar aquatically-approved glyphosate spray needs to be done late in the season when it will be carried down into the rhizomes.   |

### **HIGH PRIORITY SPECIES**

Habitat altering species that land owners/managers are strongly urged to control to prevent further spread into natural areas

| Latin name                    | Common name       | Distribution on the Island/Channel  | Status  | Control options  |
|-------------------------------|-------------------|---|---|--|
| Ailanthus altissima           | Tree of Heaven    | Lower east side of Sauvie.  | Landowners are strongly urged to control this species before it spreads to other properties. Note; this is an abundant plant along shores of mid-Columbia River system, so there will be lots of propagule pressure along Columbia River side of Sauvie Island.                           | Hand pull or dig seedlings prior to fruit formation in the late summer/fall. A weed wrench may be helpful. For larger specimens, saw or lop off a few inches above the base (or girdle) and apply 50% triclopyr amine. Monitor for re-sprouts; follow-up treatments will likely be necessary.  |
| Amorpha fructicosa            | False indigo bush | Locally abundant along Columbia River<br>beaches, Dairy Creek and the SE corner<br>of Sturgeon Lake. Also scattered in the<br>Multnomah Channel in low densities. | SIHAB work parties have treated at Warrior Rock and Willow Bar. Landowners are strongly urged to control this species before it spreads to other properties.  | Hand pull or dig seedlings prior to fruit formation in the late summer/fall. A weed wrench may be helpful. For larger specimens, saw or lop off a few inches above the base and spray stump with 50% glyphosate. Monitor for re-sprouts; follow-up treatments will likely be necessary.  |
| Arum italicum                 | Italian arum      | Escapee from cultivation. Seen in residential areas and starting to creep into more natural areas.  | Landowners are strongly urged to control this species before it spreads to other properties.  | Hand digging is difficult, since even a small piece of a broken off bulb will generate into a new plant. Underground stems are thin and break easily when dug. A glyphosate spray wil be somewhat effective, but needs to be repeated over several seasons.  |
| Carex diffusa                 | Drooping sedge    | A few plants have been seen on the island.  | Landowners are strongly urged to control this species before it spreads to other properties.  | Hand digging is effective and relatively easy on small plants. Large mature plants may need to be "sawed" in quarters and then dug out.  |
| Centaurea diffusa             | Diffuse knapweed  | Infestations noted at Marshall beach and<br>Willow Bar, likely elsewhere on<br>Columbia River side of Sauvie Island.  | Pulled once by WMSWCD, but more extensive surveying is needed to continue effort given likelihood of presence. Extensive population in midupper Columbia River system.  | Report sightings to WMSWCD and www.oregoninvasiveshotline.org. If soils permit, plants can be pulled after they bolt bu before they flower, typically May to June.   |
| Conium maculatum              | Poison hemlock    | Along Sauvie roads; Oak Island.   | Poisonous to humans and livestock and remains toxic when baled into hay, so landowners are strongly urged to control it.  | Tends to colonize disturbed areas so improving pastures can be a defense. Plants can be hand pulled or treated with glyphosate   |
| Crataegus monogyna            | English hawthorn  | Common in woodlands throughout and particularly pervasive at Wapato Greenway. Birds spread the berries around the island.   | OSP has felled and treated many trees at Wapato Greenway. Landowners are strongly urged to control this species before birds spread the berries to other properties.  | Hand pull or dig seedlings prior to fruit formation in the late summer/fall. A weed wrench may be helpful. For larger specimens, saw or lop off a few inches above the base an spray stump with 50% glyphosate. Monitor for re-sprouts; follow-up treatments will likely be necessary.   |
| Cytisus scoparius             | Scotch broom      | Willow Bar, scattered elsewhere.  | Has been treated by SIHAB and others in a few locations. Landowners are strongly urged to control this species before it spreads to other properties.   | Small plants can be dug out. Cut out the root crown of larger plants. A weed wrench make easier work on this and can be checked out from WMSWCD. Alternatively, r mow in spring before seeds ripen and follow up with an herbicide application in the fall. Avoid mowing when seed pods are ripe.  |
| Elaeagnus umbellata           | Autumn olive      | Along the edge of the forest at Willow bar and other scattered locations on Sauvie Island.  | No control activities are known at this time.   | Hand pull or dig seedlings prior to fruit formation in the late summer/fall. A weed wrench may be helpful. For larger specimens, saw or lop off a few inches above the base an spray stump with 50% glyphosate. Monitor fo re-sprouts; follow-up treatments will likely be necessary.  |
| Hedera helix/Hedera hibernica | English/Irish ivy | Scattered in forests and residential areas.   | All large infestations on Sauvie have been treated by WMSWCD and Sauvie Island Habitat Partnership. Several smaller areas still need treatment, but have been noted in a matrix being used by SIHAB and WMSWCD. Treated areas be monitored by SIHAB and re-controlled every 3 to 5 years. | lvy vines in trees, especially those vines that are fruiting, should be the highest priority. Large vines can be sawed or lopped off a few inches above the base, then paint or spray stump with 50% glyphosate to prevent resprouting. Landowners can contact the SIHA for help with treatment of large, fruiting vines lvy on the ground can be pulled by hand or treated with a glyphosate spray. |

| Ranunculus ficaria | Lesser celandine     | Occasional in residential areas on south end of Sauvie Island.   | WMSWCD and landowners have treated all known locations on the Island (as of 3/2017).  | Report sightings to WMSWCD and www.oregoninvasiveshotline.org. Do not pull or compost. Small clumps can be carefully removed with a shovel but be sure to remove entire underground bulb mass. Dispose of in trash or sift soil to remove bulbs. Above ground bulblets born on stems can be easily tracked to new areas. Glyphosate or triclopyramine spray is most effective when the plants are in bloom and no rain is forecasted for at least 24 hours. |
|--------------------|----------------------|--|---|---|
| Rubus armeniacus   | Armenian blackberry  | Widespread along pasture edges, roadsides and woodland edges throughout the area.  | Treated by landowners and ODFW and in areas being restored by WMSWCD, but still rampant throughout the area.  | For smaller patches, cut back to within a few inches of the ground and then pop out the root crown with a shovel. For larger infestations, a tractor with a blade can be used to get rid of most of the growth, then treat resprouts when they are ~18-24" tall with a foliar spray, preferably in late fall when spray will be carried down into the roots.  |
| Populus alba       | Silver poplar        | An aggressively-spreading patch of this on the east side of Wapato Greenway needs treatment.   | No control activities are known at this time.   | Saw or lop off a few inches above the base and paint or spray stump with 50% glyphosate to prevent re-sprouting.  |
| Silybum marianum   | Blessed milk thistle | Escapee from cultivation that has been found in various locations on the island, but has posed a serious threat elsewhere in Oregon and across the Columbia River near Vancouver Lake. | Because there are just a few patches on Sauvie Island, it is a priority for treatment by WMSWACD. Scattered locally abundant patches on ODFW refuge land, and eastern and southern sides of the Island. All known populations are controlled. | Specimens can be mowed repeatedly before seed set to limit seed production. If seed heads are present, clip, bag and dispose of them in the trash. Plants can also be treated with 2% triclopyr amine before flowering. Report sightings to WMSWCD and www.oregoninvasiveshotline.org   |

# **MEDIUM PRIORITY**

Pervasive species that have been in the area for decades. Should be controlled, but are lower priority than species aforementioned.

| Latin name            | Common name                 | Distribution on the Island/Channel  | Status   | Control options  |
|-----------------------|-----------------------------|---|--|--|
| Aegopodium podagraria | Goutweed / Bishop's<br>Weed | Has spread very aggressively in just a couple of locations on the island.                     | Landowners are strongly urged to control this species before it spreads to other properties.   | Persistent pulling and digging can be effective. Be sure to get all the roots. Foliar 2% glyphosate or triclopyr amine spray can be used on larger infestations. Spray the infestation once in the spring, and once again in late summer. Do not plant.                |
| Buddleia davidii      | Butterfly bush              | Rampant on east side of Highway 30 just south of the Island, but not as common on the Island. | Landowners are strongly urged to control this species before it spreads to other properties.   | Saw or lop off a few inches above the base and paint or spray stump with 50% glyphosate to prevent re-sprouting.   |
| Cirsium arvense       | Canada thistle              | Common in pastures and grasslands throughout the area.  | Treated regularly by ODFW and many landowners. Provides pollinator resources. Can be confused with native thistles.  | Hand pulling is not very effective, since root remnants can develop into new plants. BE AWARE, many native thistles are often confused with invasive thistles. If must control, use 2% triclopyr amine after bolting, but before flowering.                            |
| Geranium lucidum      | Shiny geranium              | Rampant along trails at Wapato<br>Greenway, and at some private<br>properties.                | OSP has treated, but infestation remains.<br>Landowners are strongly urged to control<br>this species before it spreads to other<br>properties.  | Hand pulling is not very effective, since root remnants can develop into new plants. Recommend spraying with glyphosate after germination but before flowering (March – April). May choose to use 2% triclopyr amine to select against beneficially competing grasses. |
| Geranium robertianum  | Herb Robert                 | Rampant along trails at Wapato<br>Greenway, and elsewhere on the Island.                      | OSP has treated, but much remains.<br>Landowners are strongly urged to control<br>this species before it spreads to other<br>properties.   | Hand pulling is not very effective, since root remnants can develop into new plants. Recommend spraying with 2% triclopyr amine in early spring before flowering.  |
| Geum urbanum          | Wood avens                  | Scattered populations in natural and cultivated areas.  | Landowners are strongly urged to control this species before it spreads to other properties. Easily confused with the invasive Geum microphyllum. Geum urbanum has darker leaves and blooms later. | Easy to hand pull in landscape settings or spray with Roundup.   |

| llex aquifolium       | Holly                  | Scattered in forests throughout the area.   | SIHAB has treated in ODFW North Unit, Grange Forest, Wapato Greenway and other locations as discovered when treating other invasive species. No systematic treatment otherwise. Landowners are strongly urged to control this species before it spreads to other properties.                                | Small plants can be hand pulled or dug. Saw or lop off larger plants a few inches above the base and paint or spray stump with 50% glyphosate to prevent re-sprouting.   |
|-----------------------|------------------------|---|---|--|
| Lonicera maackii      | Amur honeysuckle       | Several plants were found where Oak<br>Island Road enters the Sauvie Island<br>Wildlife area. | Plants at Oak Island Wildlife Area<br>entrance were controlled in summer 2016<br>by ODFW staff. No further plants have<br>been noted, landowners and agencies<br>should be on the lookout.  | Saw or lop off a few inches above the base and paint or spray stump with 50% glyphosate to prevent re-sprouting.   |
| Lysimachia nummularia | Creeping Jenny         | Invading edges of wetlands on several areas of Sauvie Island.                                 | Some areas have been treated where restoration has occurred. Landowners are strongly urged to control this species before it spreads to other properties.   | Persistent hand pulling can keep it at bay, but is largely ineffective, since root fragments re-sprout. Foliar spray of glyphosate is recommended. Do not plant.   |
| Phalaris arundinacea  | Reed canarygrass       | Very widespread in pastures, grasslands and wetland edges.                                    | Treated in areas where restoration has occurred, but otherwise mostly unchecked. Formerly planted as forage and for hay in wet pastures.  | This is one of the most destructive, habitataltering species on our island, but control is daunting since it is so ubiquitous. Hand pulling is ineffective. Mow established stands and treat with a site-appropriate herbicide when the regrowth is at the height recommended on the label. Grass-selective herbicides will require a shorter height than broad-spectrum herbicides. Aquatically-approved herbicide is required if site is near waterways or other types of waterbodies. |
| Prunus Iusitanica     | Portuguese laurel      | Occasional in forest understory throughout the area.  | SIHAB has treated as plants are discovered, but untreated elsewhere. Landowners are strongly urged to control this species before it spreads to other properties.   | Seedlings can be hand pulled. With larger plants, saw or lop off a few inches above the base and paint or spray stump with 50% glyphosate to prevent re-sprouting. Do not plant.   |
| Rosa multiflora       | Multiflora rose        | Occasional along roadways and fence   | Formerly planted as a wildlife plant, but   | Seedlings can be hand pulled. With larger  |
| Senecio jacobaea      | Tansy ragwort          | Scattered in pastures and grasslands around the area.   | Biological control cinnabar moths, and to<br>a greater extent, flea beetles, have been<br>fairly effective in controlling this species<br>on the island, but scattered plants remain.<br>This species is of higher priority to<br>livestock owners since it is toxic to<br>horses and some other livestock. | There have to be a few plants scattered around to retain populations of cinnabar moths and flea beetles, so it is recommended not to treat unless you have horses or other site objectives that require control.   |
| Solanum dulcamara     | Bittersweet nightshade | A common vine in our forested wetlands.   | Poisonous. Landowners are strongly urged to control this species before it spreads to other properties.   | Hand pulling is effective. Foliar spraying is difficult since this vine is often intertwined with native species.  |

LOW PRIORITY

Many weeds in this category are present in our area. These are just a few examples. In most cases, they are annoying non-natives that invade residential and agricultural lands, but are not aggressive in natural areas.

| Latin name       | Common name       | Distribution on the Island/Channel                | Status   | Control options  |
|------------------|-------------------|---|--|--|
| Acer platanoides | Norway maple      | An escapee from cultivation that seeds profusely. | Seeds from one tree can make hundreds of seedlings that grow quickly, so it's best to keep up with it. | Seedlings can be hand pulled. With larger plants, saw or lop off a few inches above the base and paint or spray stump with 50% glyphosate to prevent re-sprouting. |
| Anthemis cotula  | Mayweed chamomile | Common on gravel roads and other disturbed areas. | Not a priority for treatment.  |  |
| Arctium minus    | Common burdock    | Occasional residential and agricultural weed.     | Not a priority for treatment.  |  |
| Brassica raba    | Birdsrape mustard | Occasional in disturbed areas.                    | Not a priority for treatment.  | Eradication through mastication recommended: Makes an excellent cooked green.  |
| Brassica nigra   | Black mustard     | Occasional in wetter areas.                       | Not a priority for treatment.  |  |

| Plantago lanceolata      | Narrow-leaved plantain | Common in pastures and grasslands.  | Not a priority for treatment. Has value as a host plant for certain butterfly species.   | In pastures, avoid overgrazing and take steps to Improve pasture health.  |
|--------------------------|------------------------|---|--|---|
| Oxalis corniculata       | Common wood sorrel     | Common garden weed.   | Not a priority for treatment.  |   |
| Rumex crispus            | Curly dock             | Common in neglected pastures and disturbed areas.                           | Not a priority for treatment.  |   |
| Ranunculus repens        | Creeping buttercup     | Common garden weed.   | Is being seen spreading into some natural areas, but is not a priority for treatment.  | Difficult to control by hand pulling, since roots and stolons (i.e. horizontal stems) left behind in the soil can re-sprout. Manual work is most effective fall through spring when ground is moist enough to permit thorough root removal. A small trowel can help. Persistence over several years and/or a glyphosate spray is recommended. |
| Portulaca oleracaea      | Common purslane        | Common garden weed.   | Not a priority for treatment.  | Eradication through mastication recommended: Good in salad.   |
| Oxalis corniculata       | Common wood sorrel     | Common garden weed.   | Not a priority for treatment.  |   |
| Matricaria matricariodes | Pineapple weed         | Common in median of gravel roads and other disturbed areas.                 | Not a priority for treatment.  |   |
| Malva neglecta           | Common mallow          | Occasional weed in disturbed areas.   | Not a priority for treatment.  |   |
| Linaria vulgaris         | Yellow toadflax        | Occasional in pasture and grasslands.                                       | Not a priority for treatment except to improve pastures.   | In pastures, avoid overgrazing and take steps to improve pasture health.  |
| Linaria dalmatica        | Dalmatian toadflax     | Fairly common in pastures and grasslands throughout the area.               | Not a priority for treatment except to improve pastures.   | In pastures, avoid overgrazing and take steps to improve pasture health.  |
| Lamium purpureum         | Purple deadnettle      | Common garden/agricultural weed.  | Not a priority for treatment.  |   |
| Impatiens capensis       | Jewelweed Jewelweed    | Fairly common along houseboat docks.  | Not a priority for treatment.  | Hand pull before seed formation. Easy to uproot by hand.  |
| Hypericum perforatum     | Common St. John's      | mid-Columbia River system.  Occasional in pastures and grasslands.          | not a priority for treatment by agencies.  Not a priority for treatment.   |   |
| Eleagnus angustifolia    | Russian olive          | Occasional along roads; above beach at Willow Bar. Extensive populations in | Previously planted in the area as a wildlife plant, but now escaping into natural areas;   |   |
| Echinochloa crus-galli   | Barnyard grass         | Common residential and agricultural weed.                                   | Not a priority for treatment.  |   |
| Digitaria sanguinalis    | Crabgrass              | Common residential and agricultural weed.                                   | Not a priority for treatment.  |   |
| Dipsacus fullonum        | Teasel                 | Widespread in -pastures and grasslands.                                     | Not a priority for treatment; flowers have nectar for bumblebees.  |   |
| Daucus carota            | Queen Anne's lace      | Common in pastures.   | Not a priority for treatment. Provides overwintering pollinator habitat.   |   |
| Convolvulus arvensis     | Field bindweed         | Common garden/agricultural weed.  | Not a priority for treatment.  | Can overtake newly established plantings. Thin roots break easily. Untwine from desired vegetation and carefully apply 4% glyphosate or 2% triclopyr amine. Will require repeat treatments through growing season for adequate control.   |
| Cirsium vulgare          | Bull thistle           | Common in pastures and grasslands throughout the area.                      | Treated regularly by ODFW and many landowners, but is often solitary and not a priority for treatment. Easily confused with several native thistles. | Unlike Canada thistle, can be controlled by mowing. However, several native thistles are easily confused with bull thistle. If action must be taken, confirm identification prior to control.   |
| Leucanthemum vulgare     | Oxeye daisy            | Occasional in pastures and grasslands.                                      | Not a priority for treatment.  |   |
| Cardamine hirsuta        | Hairy bittercress      | Pervasive in residential and agricultural areas.                            | Not a priority for treatment.  | Eradication through mastication recommended: Good in salad.   |

| Plantago major       | Broadleaf plantain   | Common in pastures and grasslands.                | Not a priority for treatment.  | In pastures, avoid overgrazing and take steps to Improve pasture health. |
|----------------------|----------------------|---|--|--|
| Senecio vulgaris     | Common groundsel     | Common in disturbed areas.                        | Not a priority for treatment.  |  |
| Soncus arvensis      | Perennial sowthislte | Common in neglected pastures and disturbed areas. | Not a priority for treatment.  |  |
| Sonchus asper        | Spiny sowthistle     | Common in neglected pastures and disturbed areas. | Not a priority for treatment.  |  |
| Stellaria media      | Common chickweed     | Occasional in disturbed areas.                    | Not a priority for treatment.  |  |
| Tanacetum vulgare    | Common tansy         | Occasional in disturbed areas.                    | Not a priority for treatment.  |  |
| Taraxacum officinale | Dandelion            | Common in lawns and disturbed areas.              | Not a priority for treatment   |  |
| Verbascum thapsus    | Common mullein       | Common in disturbed areas.                        | Not a priority for treatment.  |  |
| Vicia villosa        | Hairy vetch          | Common in pastures and grasslands.                | Not a priority for treatment; has value as a nectar source for bumblebees. |  |

| WATCH LIST  Have not been seen on the island, but we should be vigilant, since they have been spotted in other nearby areas. Immediately report presence of these species at <a href="https://www.oregoninvasivshotline.org">www.oregoninvasivshotline.org</a> or by calling 1-866-invader. |   |                                    |  |   |  |  |  |  |
|---|---|------------------------------------|--|---|--|--|--|--|
| Latin name  | Common name                             | Distribution on the Island/Channel | Status   | Control options   |  |  |  |  |
| Brachypodium sylvaticum   | False-brome                             | n/a                                | Many sightings in the Portland area, including one on Germantown road.   | Contact WMSWCD for verification and assistance.   |  |  |  |  |
| Butomus umbellatus  | Flowering rush                          | n/a                                | Is well-established in the upper Columbia<br>River, and is moving into the mid-<br>Columbia River system.  | Contact WMSWCD for verification and assistance.   |  |  |  |  |
| Galega officinalis  | Goatsrue                                | n/a                                | Not found on Sauvie Island, but there is a large infestation upriver near the Columbia Slough.   | Contact WMSWCD for verification and assistance.   |  |  |  |  |
| Heracleum mantegazzianum  | Giant hogweed                           | n/a                                | Has been mapped in St. Johns and elsewhere in Portland. Contact with this plant can cause a severe skin reaction, similar to 2 <sup>nd</sup> degree burns. | Contact WMSWCD for verification and assistance. NOTE: Hand pulling or digging can result in a severe skin reaction. |  |  |  |  |
| Hieracium auranticum  | Orange hawkweed                         | n/a                                | Several sightings in the Portland area, including one in Forest Park and one in St. Johns.   | Contact WMSWCD for verification and assistance.   |  |  |  |  |
| Impatiens gladulifera, Impatiens<br>bafourii  | Policeman's helmet,<br>Balfour's balsam | n/a                                | Several sightings of both species in the Portland area. I. gladulifera has been near Balch Creek and I. balfourii has been spotted on NW Skyline Drive.    | Contact WMSWCD for verification and assistance.   |  |  |  |  |
| Schoenoplectus mucronatus   | Ricefield bulrush                       | n/a                                | Present at Ridgefield National Wildlife<br>Refuge just across the Columbia River<br>from Sauvie Island.  | Contact WMSWCD for verification and assistance.   |  |  |  |  |

### WAIT!! Is it really a weed?

There are several native plants that can act 'weedy' and be annoying, but that are important to wildlife. Consider allowing them to remain when they are not invading cultivated areas.

| Latin Name           | Common Name               | Ecological Benefits  |  |
|----------------------|---------------------------|--|--|
| Conyza canadensis    | Horseweed                 | Attractive to native insects.  |  |
| Epilobium ciliatum   | Willowherb                | Produces nectar for hummingbirds.  |  |
| Equisetum arvense    | Field horsetail           | Provides food, cover and perches for native invertebrates.   |  |
| Equisetum telmateia  | Giant horsetail           | Provides cover for invertebrates but has no direct food value for other wildlife.  |  |
| Galium apocrine      | Bedstraw/Cleavers         | Eaten by geese and other waterfowl.  |  |
| Geum macrophyllum    | Large-leaved avens        | Used by pollinators. Easily confused with the non-native invasive, Geum urbanum, which has darker leaves and blooms later.   |  |
| Juncus effusus       | Common rush               | At edges of ponds, provides cover for young turtles and amphibians and is used by amphibians for egg attachment. The native can be confused with a larger non-native subspecies. |  |
| Lemna minor          | Common duckweed           | Important food plant for waterfowl and othe aquatic species. Can help control algae by shading it out.   |  |
| Mentha canandenis    | Field mint                | Important pollinator plant.  |  |
| Nuphar lutea         | Spatterdock               | Provides food and cover for wildlife.  |  |
| Pteridium aquilinum  | Western brackenfern       | Can be poisonous to livestock.   |  |
| Phacelia nemoralis   | Tall phacelia             | A nectar source for bumblebees.  |  |
| Rosa nutkana         | Nootka rose               | Important pollinator plant. Hips provide winter food for birds   |  |
| Solidago canandensis | Canada goldenrod          | Excellent nectar plant for bees and other pollinators.   |  |
| Salix sp.            | Willows (various species) | Native willows are among the most important pollinator nectar and host plants. Weeping willows are non-native.   |  |
| Typha latifolia      | Common cattail            | Provide cover and nesting areas for numerous species and filter run-off into ponds and wetlands.   |  |
| Urtica dioica        | Stinging nettle           | Important host plant for red admiral butterflies.  |  |

# **APPENDIX 5**

### SAUVIE ISLAND/MULTNOMAH CHANNEL PLANT COMMUNITIES

# **Bottomland Forests**

Native black cottonwoods are one of the most important wildlife trees on the island and along the channel. The island's cottonwoods are where bald eagles and great blue herons most often choose to build their nests, and many songbirds use them as well.

Cottonwoods are valuable to wildlife, dead or alive. As they age, they shed branches that provide habitat for salamanders and invertebrates. Cottonwood snags are used by woodpeckers and cavity nesting birds such as purple martins, screech owls and kestrels.

Since the 1850s, bottomland forests have declined by more than 80% in the Willamette Valley, so Sauvie Island's stands of cottonwood are precious indeed. The ash trees that grow on slightly lower, wetter ground are also important wildlife trees. These areas are magnets for a variety of birds.



# To keep bottomland forests healthy for wildlife:

- Remove blackberries and other invasive species and replace them with native plants.
- Leave aging trees, snags and downed wood.
- Be vigilant for emerald ash borers, which have destroyed acres of ash forest in the Eastern US. Take the Forest Pest Detector training (online).

# Some species that use these habitats:

Red-legged frog Northwestern salamander Long-toed salamander Bullock's oriole

Bald eagle Great blue heron Purple martin Swainson's thrush

Warbling vireo Western wood pewee Wilson's warbler Yellow warbler

### Some native plant species of these habitats:

Large Trees: Shrubs, Cont. Cottonwood Douglas spiraea Wild gooseberries Oregon ash Pacific willow Nootka rose Snowberries Trailing blackberries (native)

**Understory trees:** Suksdorf's hawthorn

Indian plum

Herbaceous plants:

Lady fern Sword fern **Shrubs:** Red-osier dogwood Fringe cup red elderberry Piggy-back plant Herbaceous plants (continued):

Large-leafed avens Greater hedgenettle Giant goldenrod Small-footed sedge Slough sedge Cow parsnip Willow herb Stinging nettle

**Invasives to watch for:** Reed canarygrass, blackberry, climbing nightshade, Japanese knotweed, buttercup, English hawthorn, multiflora rose, feral cherry, Norway maple

Reference habitat: Wapato Greenway trail (along river) and Sauvie Island Wildlife Management Area North Unit

# Oaks/Oak Savanna

## **Description:**

The big oaks on Sauvie have been here for decades. Many are more than 300 years old. Some grow in open grasslands with camas, lupines and other wildflowers and some grow in mixed forests with big-leaf maple or ash trees (See mixed forest description). Others stand alone in the middle of farm fields, a legacy left by generations of farmers who showed them respect. Oak savannas were a dominant plant community in much of the Willamette Valley, but there are precious little left, and oak savannas are high priority for restoration efforts throughout the valley.



### Some species that use these habitats:

Slender-billed (white-breasted) nuthatch Acorn woodpecker House wren Bullock's oriole Black-headed grosbeak Western gray squirrel Several species of bats Countless invertebrates that are the bottom

### To keep oaks and oak habitats healthy for wildlife:

- Remove blackberry and other non-native understory plants, and competing trees.
- Leave a tillage buffer extending out to the tree's drip line.
- Don't irrigate; oaks need our dry summers.
- Plant a suite of native oak understory plants.
- · Leave old oak snags for cavity nesting birds.
- Consult with West Multnomah Soil & Water Conservation District (WMSWCD) for technical advice and possible financial assistance to renovating oak stands.
- Consider a conservation easement to protect your oaks/oak stands in perpetuity.

## Plants: Large Trees:

Oregon White Oak

**Understory trees:** sparse

Shrubs: Oregon grape, snowberry

of the food chain for other species

# Herbaceous plants:

Tufted hair grass Slender hair grass Common camas Big-leaf lupine Western red columbine Tall phacelia

**Invasives to watch for:** Blackberry, ivy, poison hemlock

Reference habitat: Oak Island nature trail

# **Mixed Coniferous/Deciduous Forest**

# **Description:**

Douglas firs are found naturally on the highest areas of Sauvie Island, near Wapato Greenway and the Grange forest. Cedars, grand firs and yews are more abundant elsewhere on the island as they tolerate wetter soils. These areas are the preferred habitat of the Western gray squirrel, which is now seldom seen on the island or elsewhere in Oregon.



# Some species that use these habitats:

Slender-billed (white-breasted) nuthatch Stellar's jay Pileated woodpecker Downy woodpecker

Western gray squirrel Screech owl

Several bat species Ensatinas (terrestrial salamanders)

Countless invertebrates that provide food for other species

# To keep coniferous/deciduous forest healthy for

- Remove ivy, blackberry and other non-native understory plants and replace them with native plants.
- Leave old tree snags for cavity nesting birds.
- Leave downed wood for salamanders and the invertebrates that support higher levels of the food chain.

### Plants:

Large Trees:

Western red cedar Grand fir Pacific yew Douglas fir Oregon white oak Big-leaf maple

**Understory trees:** 

Cascara Indian plum Pacific dogwood Pacific yew Beaked hazelnut

### **Shrubs:**

Red-flowering currant Tall Oregon grape Short Oregon grape Snowberry

## Herbaceous plants:

Sword fern Spring beauty Wild ginger Fringe cups Inside-out flower Calypso orchid Rattlesnake plantain

Invasives to watch for: Ivy, herb Robert, shiny geranium, Norway maple, feral cherries

**Reference habitat:** Grange forest, southeast corner of Wapato Greenway

# Wet Prairie/Grasslands

In pre-settlement times (before dikes and dams), most of Sauvie Island's lower half was wet prairie. Unfortunately, 98% of this habitat has been lost because of displacement by non-native plants and conversion to agriculture, housing and development. As a result, several bird species, including our formerly common state bird, the western meadowlark, no longer nests on the island.

Grassland birds need large expanses of open grasslands, but even small patches of native prairie species can contribute to the come-back of pollinators and butterflies.



### To create prairies healthy for wildlife

- Consider replacing some European pasture or lawn grasses with a mix of native grasses and wildflowers
- Make sure native wildflower mixes contain flowers that are native to our area.
- If you have an acre or more on which you are willing to encourage native prairie, ask Sauvie Island Habitat Partnership or WMSWCD for technical assistance.
- Read the labels on herbicides and pesticides to make sure they are used in a bee-safe manner.

## Some species that use these habitats:

Deer

Coyote

Western swallowtail, red admiral, painted lady and other butterflies

Various bumblebees and other native bee species

American kestrel

Short-eared owl

Meadowlark

Streaked horned lark (A federally listed species)

Savannah sparrow

Common yellowthroat

Northern harrier

Red-tailed hawk

Garter snake

### Plants:

**Large trees:** Sparse or a few scattered Oregon white oaks

**Understory trees:** none

Shrubs: none

### Herbaceous plants:

Giant goldenrod Tufted hair grass Columbia sedge Common camas Western buttercup Large-leaf lupine Yarrow Douglas aster

Dagger-leaved rush

### Invasives to watch for:

Blackberry, teasel, Canada thistle, bull thistle, sow thistle, oxeye daisy, toadflax, tansy ragwort

**Reference habitat:** There are no intact prairies left on Sauvie Island or in the Multnomah Channel Bottomlands. There is a remnant behind the OSU extension office in St. Helens, near the corner of Pittsburgh Road and Hwy. 30.

# Wetlands/Seasonal Wetlands/Ponds

Sauvie Island and the surrounding bottomlands are a major stopover on the Pacific Flyway for migratory waterfowl. Of 414 wildlife species in Oregon, 359 use wetlands and riparian areas. With a decline in wetlands throughout the Willamette Valley, our soggy bottomland areas and associated lakes, ponds and sloughs are absolutely vital. Unfortunately, reed canarygrass and other invasive species have mostly overtaken the native plants that make these areas most useful to wildlife.



## To keep wetlands and ponds healthy for wildlife

- Remove reed canarygrass and other invasive plants and replace with native riparian plants.
- If not already there, consider introducing native emergent and floating plants that provide food and shelter for aquatic animals and help shade out algae.
- If turtles are present, refer to www.oregonturtles.com to learn how to create basking habitat and enhance nesting habitat for turtles.
- Ask WMSWCD for technical assistance and possibly financial assistance on improving pond and wetland
- Put up bird boxes for wood ducks and hooded mergansers.

### Some species that use these habitats:

Beaver Otter

Western painted turtle

Red-legged frog (If there is a forest nearby)

Northwestern salamander Long-toed salamander

Pacific chorus frog

Various waterfowl species

Yellow warbler Willow flycatcher Red-winged blackbird Black-headed grosbeak

Meadowhawks and other dragonfly species

### Plants:

Large trees: Oregon ash, Pacific willow

**Understory trees:** Sitka willow, Scouler willow, Slough sedge

Suksdorf hawthorn

Shrubs: Douglas spiraea, red-osier dogwood, snowberries. Columbia river willow

# Herbaceous plants

Wapato Water plantain Bur-reed Spatterdock

### Herbaceous plants, cont:

Potamageton sp. Columbia sedge Common rush Coontail

Common spike rush Water buttercup Common duckweed Smartweed

Marsh pennywort Cattail

Sneezeweed

Howellia (Rare and federally listed)

**Invasives to watch for:** Reed canarygrass, purple loosestrife, yellow flag iris, pennyroyal, Eurasian water milfoil, indigo bush, nutria

Reference habitat: Seal Lake, Ruby Lake, Lost Lagoon pond

# **Forested wetlands**

These forested wetland depressions can have five feet of water in winter, but dry out in summer. Most trees can't live with wet feet, but our native ashes and willows thrive in these conditions.

Red-legged frogs and salamanders thrive in the damp understory and songbirds abound in the tree canopy.



## How to keep a forested wetland healthy for wildlife

- Retain snags and downed limbs
- Remove reed canarygrass and other invasives
- Use environmentally-sensitive mosquito control by enhancing habitat for mosquito predators.

## Some species that use these habitats:

Beaver Red-legged frog Northwester salamander

Long-toed salamander Red-breasted sapsucker

Song sparrow

Wood duck Hooded merganser Mallard Swainson's thrush Ruby-crowned kinglet

Plants:

Large trees: Oregon ash, Pacific willow

**Understory trees:** Sitka willow, Suksdorf's

hawthorn

Shrubs: Douglas spirea, red-osier dogwood, snowberries, Columbia river willow, red elderberry Herbaceous plants:

Leafy beggarstick Lady fern Small-footed sedge Veronica americana

Invasives to watch for: Reed canarygrass, climbing nightshade, creeping Jenny

Reference habitat: Lost Lagoon swale

# **APPENDIX 6**

# **SAUVIE ISLAND/MULTNOMAH CHANNEL BOTTOMLANDS CONSERVATION PROJECTS**

Many projects have taken place over several decades to improve wildlife habitat and water quality on Sauvie Island - from multi-million dollar salmon habitat restoration projects and other wetland restoration actions, to modest native plantings by rural landowners. The information below is not a complete list, but is a representation of various project types and recognition for the people and agencies that have engaged in these efforts. The order of projects is roughly from north to south. See the end of this section for spelled out names of agencies that are represented as acronyms in this appendix.

| NAME/LOCATION                                | OWNERSHIP /<br>MANAGEMENT | PROJECT<br>MANAGEMENT              | PARTNERS                                | , ,           | STATUS<br>C=complete<br>IP=In<br>Progress<br>O=ongoing |  | ISLAND /<br>MAINLAND |
|--|---------------------------|------------------------------------|---|---------------|--|--|----------------------|
| Nob Hill Nature Park                         | City of St.<br>Helens     | Friends of Nob<br>Hill Nature Park | SBWC                                    | 2011-         | 0  | Hold two work parties per year in which volunteers remove invasive species and plant natives on an oak savanna and wetland. Built a trail (including stairs), and erected educational signs. The rich native plant community was documented by volunteer botanists. Volunteer efforts inspired the City of St. Helens to desinate this as a natural area to be enjoyed by all.   | М                    |
| Warrior Point Ivy removal                    | ODFW                      | SIHAB                              | ODFW, PLO                               | 2012-14       | С  | SIHAB volunteers, with some assistance from an ODFW staff member, removed giant, old-growth tree ivy vines from 60+ trees on the far north end of the island. Indigo bush was removed at another SIHAB work party.   |                      |
| Milton Creek Riparian<br>Restoration         | 9 PLO's                   | SBWC                               | CCSWCD, 9<br>PLOs                       | 2004          | С  | Stabilized banks, removed invasives and planted natives.   | М                    |
| Milton Creek Large Woody<br>Debris placement | City of St.<br>Helens     | SBWC                               | USFWS, City of<br>St. Helens            | 2007          | С  | Placed large woody debris in mainstem, planted native riparian vegetation; improved conditions for salmon as well as other wildlife.   | М                    |
| Scapoose Bay Marine Trail                    | Port of St.<br>Helens     | SBWC                               |   | 1995/<br>2013 | С  | Channel restoration, creation of/designation as a nature park, trail development. Creation in mid-nineties was followed by a grant to improve it in 2013.  | М                    |
| Ellege Wetland                               | PLO                       | DU                                 | LCEP                                    | 2003          | С  | Water Control structure placed; 50 acres of wetland restored   | SI                   |
| North End Fish and Wetland restoration       | ODFW                      | CREST                              | ODFW ,PC<br>Trask, BPA                  | 2011-15       | С  | Enhanced 200+ acres of esturine wetland through alteration or removal of water control structures and other fill material. Reconnected Ruby Lake and five other lakes in the SIWA North Unit to Cunningham Slough to improve fish pasage. Also removed invasives and planted natives.  | SI                   |
| Grassland bird restoration                   | ODFW                      | ODFW                               | ASOP, SIHAB,<br>ABC, Oregon<br>Wildlife | 2013-         | 0  | Efforts on Oak Island, Grandma's Kitchen and an ODFW-owned field near the end of Reeder Road to restore habitat for streaked horned larks, meadowlarks and other grassland birds by vegetation management per recommendations from the American Bird Conservancy. Posted signs to limit recreational activites during the nesting season. With funding from Oregon Wildlife, installed streaked horned lark audio and decoys aimed at luring this species to one of the areas. Volunteers from Audubon Society of Portland have conducted multiple years of weekly bird counts during the breeding season to monitor use of these areas by target species. | SI                   |
| Hogan Ranch Wetland restoration              | PLO                       | SBWC/NRCS                          |   | 2004          | С  | Wetlands restoration, invasive species control and native plantings on 20 acres. Also worked with NRCS on fencing 170 acres of wetland easement.   | М                    |
| Honeyman Creek Tidal restoration             | PLO                       | SBWC                               | PLO, LCEP                               | 2012          | С  | Replaced 3 failing culverts to improve salmon passage.   | М                    |
| Stan's Lake                                  | ODFW                      | DU                                 | ODFW, USFWS,<br>NRCS, ODHA              | 1999          | С  | Added water control structure to mimic historic hydrologic regimes, disked wetlands to set back reed canary grass and erected cattle exclusion fencing.  | SI                   |

| ODFW                                      | ODFW                                    | ODFW, USFWS,<br>NRCS, ODHA  | 2007   | С          | Added water control structure to mimic historic hydrologic regimes, disked wetlands to set back reed canary grass and erected cattle exclusion fencing.  | SI         |
|---|---|---|--|------------|--|------------|
| ODFW                                      | DU                                      | ODFW, USFWS,<br>NRCS, ODHA  | 2005   | С          | Added water control structure to mimic historic hydrologic regimes, disked wetlands to set back reed canary grass and erected cattle exclusion fencing.  | SI         |
| Multiple PLOs                             | SBWC                                    | SBWC  | 2011   | С          | Fluvial rechannelization, off-channel habitat restoration, and large woody debris placement.   | М          |
| ODFW                                      | ODFW                                    | CREST, BPA, PC<br>Trask   | 2014-  | 0          | Purchased land with BPA mitigation funds. Enhancing 44 acres of floodplain habitat by removal of culverts, installation of channel spanning bridge, and marshplain lowering for the benefit of fish passage, waterfowl and native emergent vegetation.   | SI         |
| ODFW                                      | DU                                      | ODFW, USFWS,<br>NRCS, ODHA  | 1999   | С          | Added water control structure to mimic historic hydrologic regimes, disked wetlands to set back reed canary grass and erected cattle exclusion fencing.  | SI         |
| ODFW                                      | ODFW                                    | ODHA  | 2012   | С          | Added water control structure to mimic historic hydrologic regimes,disked wetlands to set back reed canary grass.  | SI         |
| ODFW                                      | DU                                      | ODFW, USFWS,<br>NRCS, ODHA  | 2010   | С          | Added water control structure to mimic historic hydrologic regimes, disked wetlands to set back reed canary grass and erected cattle exclusion fencing.  | SI         |
| ODFW                                      | DU                                      | ODFW, USFWS,<br>NRCS, ODHA  | 2008   | С          | Added water control structure to mimic historic hydrologic regimes, disked wetlands to set back reed canary grass and erected cattle exclusion fencing.  | SI         |
| ODFW                                      | ODFW                                    | USFWS, ASofP,<br>Nat'l Audubon  | 2008-  | 0          | An area of the shoreline is disked annually to create shorebird habitat and is monitored for shorebirds.   | SI         |
| ODFW                                      | DU                                      | ODFW, USFWS,<br>NRCS, ODHA  | 2014   | С          | Added water control structure to mimic historic hydrologic regimes, disked wetlands to set back reed canary grass and erected cattle exclusion fencing.  | SI         |
| ODFW                                      | SIHAB                                   | ODFW,<br>Trackers<br>Portland<br>Summer Camp  | 2012-20<br>18  | С          | SIHAB volunteers removed Indigo Bush along 3 miles of Columbia River shoreline plus an infestation of large ivy vines. SIHAB volunteers and volunteers from a childrens' summer camp have continued to work the ivy infestation, which is now limited to a much smaller area.  | SI         |
| ODFW                                      | ODFW                                    | DU, USFWS,<br>NRCS, ODHA,<br>SIA, PSU, OSU,<br>ASOP   | 2012   | IP         | Restoration of wetlands, grasslands and oak savanna. Removed understory of invasives in oak woodland, removed hedgerows to maximize habitat for meadowlarks and other grassland birds, added water control structure to wetlands to mimic historic hydrologic regimes, disked wetlands to set back reed canary grass and erected cattle exclusion fencing. Volunteer birders from ASOP conducted bird counts for multiple years.   | SI         |
| ODFW,<br>WMSWCD,<br>private<br>landowners | WMSWCD,CRES<br>T                        | USACE, ODFW,<br>BPA, Metro,<br>Oregon Wildlife<br>Foundation,<br>Multnomah<br>County  | 2010-  | IP         | Restore tidal channel and fish access to 4,100 acres of lake and wetland habitat. Replace culverts with channel spanning bridge. Lower marshplain to provide native emergent vegetation. Replant over 1 mile of riparian habitat with native vegetation.   | SI         |
| PLO                                       | Turnstone<br>Environmental              | PLO   | 2007   | С          | Created a new wetland with large woody debris. Mitigation for ESCO.  | SI         |
| PLO                                       | DU                                      | NRCS, USFWS   | 2008-9   | С          | Three projects on private property enhanced wetlands for ducks and other species.  | SI         |
| Metro                                     | Metro                                   | DU  | 2001 -   | IP         | Restoration of Metro's 300-acre natural area, which is connected to another 600 acres of restored floodplain. Water control devices were added, a stream was realigned, invasives were removed and native species were planted. Amphibian egg mass surveys and other monitoring has occurred.  | М          |
| PLO                                       | PLO                                     | WMSWCD,<br>SIHAB  | 2006-  | 0          | Restoration of multiple habitat types, including native oak savanna.   | SI         |
| PLO                                       | PLO                                     | WMSWCD  | 2008-  | 0          | Invasive removal, native plantings, including Oregon white   | SI         |
|   | ODFW ODFW ODFW ODFW ODFW ODFW ODFW ODFW | ODFW DU  Multiple PLOs SBWC ODFW ODFW  ODFW DU  ODFW DU  ODFW DU  ODFW DU  ODFW ODFW  ODFW ODFW  ODFW SIHAB  ODFW ODFW  WMSWCD,CRES  T  PLO Turnstone Environmental  PLO DU  Metro Metro | ODFW DU ODFW, USFWS, NRCS, ODHA  Multiple PLOs SBWC SBWC  ODFW ODFW CREST, BPA, PC Trask  ODFW ODFW ODHA  ODFW ODFW ODHA  ODFW DU ODFW, USFWS, NRCS, ODHA  ODFW ODFW USFWS, NRCS, ODHA  ODFW DU ODFW, USFWS, NRCS, ODHA  ODFW ODFW DU ODFW, USFWS, NRCS, ODHA  ODFW ODFW DU ODFW, USFWS, NRCS, ODHA  ODFW Trackers Portland Summer Camp  ODFW DU, USFWS, NRCS, ODHA, SIA, PSU, OSU, ASOP  ODFW DU, USFWS, NRCS, ODFW, WMSWCD, Private landowners  ODFW DU, USFWS, NRCS, ODFW, Oregon Wildlife Foundation, Multnomah County  PLO Turnstone Environmental  PLO DU NRCS, USFWS  Metro Metro DU  PLO WMSWCD, SIHAB | NRCS, ODHA | NRCS, ODHA   NRC | NRCS, ODHA |

| Mucken Forest restoration   | PLO                             | PLO                     | WMSWCD   | 2010-20 | С  | Invasive removal and native plantings.  | SI |
|---|---------------------------------|-------------------------|--|---------|----|---|----|
| Wapato Greenway Master<br>Plan  | OPRD                            | OPRD                    | SIHAB,<br>WMSWCD                                   | 2012-13 | IP | OPRD held meetings with representatives from various agencies and sought input from Island neighbors to develop a comprehensive plan for this area. Vegetation surveys and amphibian egg mass surveys were conducted as part of the planning process.   | SI |
| Wapato Greenway Oak restoration   | OPRD                            | OPRD                    | SIHAB  | 2012-   | 0  | Oak seedlings were planted along the Greenway's northern edge and have been tended by park staff and by the SIHAB volunteers.   | SI |
| Wapato Greenway invasives removal   | OPRD                            | SIHAB                   | OPRD,<br>WMSWCD,<br>SOLVE                          | 2013-   | 0  | Multiple work parties and ongoing monitoring and attention by SIHAB's volunteer Weed Warriors have tackled ivy, garlic mustard, blackberry, holly and English hawthorn. WMSWCD organized two community weed pulls on SOLVE clean-up dates.  | SI |
| Belle Vue Point   | Metro                           | Metro                   |  | 2014    | С  | Removed invasives, planted native species.  | SI |
| Howell Lake restoration   | Metro                           | Metro                   |  | 2015    | С  | Restoring large lake/wetland. Replaced water control structure. Continue to remove invasives and plant natives.   | SI |
| Howell Territorial Park Oak<br>Savanna restoration                            | Metro                           | Metro                   |  | 2015-   | 0  | Removed invasives and planted native prairie wildflowers in open areas and in the understory of ancient oaks.   | SI |
| Howell Pollinator Hedgerow  | Metro                           | Metro                   | Sauvie Island<br>Organics                          | 2003    | С  | Planted a hedgrow of native shrubs that provide pollinator food and habitat and a buffer between Howell Territorial Park and Sauvie Island Organics.  | SI |
| JR Palensky Wetland   | ODFW                            | ODFW                    | BPA  | 2004 -  | 0  | Restoration of a large complex of wetlands. Added water control structures to mimic historic hydrologic regimes. Ongoing efforts remove invasives and plant native species.   | М  |
| Grange Forest restoration/<br>Charlton Road ivy removal                       | SI Grange, SI<br>School, 3 PLOs | SIHAB                   | WMSWCD, SI<br>School, PLOs,<br>SOLVE, SI<br>Grange | 2010 -  | С  | With the help of 64 volunteers who put in almost 500 hours, huge investations of ivy were removed from the forest next to the grange hall, Sauvie Island School and on three private properties on Reeder Road.  WMSWCD provided funding and followed up with paid work crews. SOLVE's Project Oregon was helpful with volunteer recruitment and sign-ups and gave SIHAB a small grant for gloves and tools. A crew of volunteers who normally work on trails in Forest Park built a trail through the Grange Forest. Some native plants were planted, but mostly, the native understory came back on its own. SIHAB Weed Warriors continue to monitor for and remove invasive species. | SI |
| Sauvie Island School Habitat<br>Garden  | Sauvie Island<br>School         | Sauvie Island<br>School | WMSWCD,<br>SIHAB,                                  | 2008-   | 0  | Students have planted and tend native plants to create a habitat garden for wildlife in front of the school. Teachers use this to educate students about native plants and habitats.  | SI |
| Gilbert River, remant Dairy<br>Creek and McCarthy Creek<br>Wildlife Corridors | 8 PLO's                         | WMSWCD                  | SIHAB, SIDIC                                       | 2013-   | 0  | Through WMSWCD's Healthy Streams Program, 50 ft. wide native riparian corridors were planted with native seeds and plants along the waterways on 8 private properties. Projects included invasive weed removal and maintenance. The largest of the projects is nearly 5 acres and a mile long. Well over 10,000 plants were installed in 2017-28. WMSWCD is seeking more willing landowners with sites for additional plantings.  | SI |
| Lost Lagoon restoration   | PLO                             | SIHAB                   | WMSWCD,<br>OWEB                                    | 2010 -  | 0  | Restoration of pond, forested wetland and uplands. Invasive removal. Thousands of native plants have been installed, making this property a virtual arboretum of native trees, shrubs, wildflowers and other understory plants. Interpretive signage has been created and multiple tours and "open houses" have been enjoyed by Master Gardeners, the Hardy Plant Society of Oregon, the Native Plant Society of Oregon, students from the Sauvie Island Schoo, Audubon Society of Portland, The Wetlands Conservancy, The Nature Conservancy and other organizations.  | SI |

| Alder Point Salmon Project                      | Wildlands     | Wildlands                 | City of Portland   | 2012-   | IP | Creation of salmon refugia on 51 acres. Mitigation credits were purchased by the City of Portland for Portland Harbor Natural Resource Restoration.   | SI   |
|---|---------------|---------------------------|--|---------|----|---|------|
| North Unit: Ruby Lake                           | ODFW          | CREST                     | BPA, PC Trask  | 2013    | С  | Enhanced 122 acres of floodplain habitat through the removal of a water control structure and marshplain lowering for the benefit of fish passage and native emergent vegetation.   | SI   |
| North Unit: Millionaire, Deep and Widgeon Lakes | ODFW          | CREST                     | BPA, PC Trask  | 2014    | С  | Enhanced 139 acres of floodplain habitat through the removal of 2 water control structures and marshplain lowering for the benefit of fish passage and native emergent vegetation.  | SI   |
| North Unit: 3-Finger Jack & South Slough        | ODFW          | CREST                     | BPA, PC Trask  | 2015    | С  | Enhance 68 acres of floodplain habitat through the removal of culverts, installation of channel spanning bridge, and marshplain lowering for the benefit of fish passage and emergent vegetation.   | SI   |
| Crane/Domeyer                                   |               | CREST                     | BPA, PC Trask  | 2016    | С  | Enhance 43 acres of floodplain habitat through the removal of culverts and marshplain lowering for the benefit of fish passage and native emergent vegetation.  | SI   |
| Willow Bar                                      |               | CREST                     | BPA, PC Trask  | 2016    | С  | Enhance 17 acres of floodplain habitat by marshplain lowering for the benefit of fish passage and native emergent vegetation.   | SI   |
| McCarthy Creek Wetland<br>Reserve Easement      | PLO           | WMSWCD                    | NRCS, CREST  | 2014-   | 0  | Creation of conservation easement on 120 ac. of habitat. Removal of culvert, restoration of channel banks; invasive weed removal and phase 1 of restoration of 8 acres of riparian & upland oak, etc. areas; additional wetland restoration in planning stages.   |      |
| MULTIPLE LOCATIONS                              |               |                           |  |         |    |   |      |
| Pollinator monitoring project                   | Multiple PLOs | WMSWCD                    | Xerces Society   | 2015-   | 0  | Trained volunteers conduct monthly native bee surveys on transects along various WMSWCD plantings.  | SI   |
| Sauvie Osprey Project                           | Multiple      | SIHAB                     | SIHAB, PGE,<br>ODFW, ASoP  | 2012 -  | 0  | GPS'ed and mapped locations of osprey nests on the island. Monitored for nesting success. PGE erected 6 new nest platforms. Volunteers continue to monitor and notify PGE when ospreys start building on power poles so that structures can be added for safer nesting.   | SI   |
| Sauvie Native Turtle Project                    | Multiple PLOs | SIHAB                     | WMSWCD,<br>Oregon Native<br>Turtle Working<br>Group                              | 2012-   | 0  | Surveyed turtles on the southern half of the island; built and placed 18 basking platforms. Several additional platforms were built and installed by an Eagle Scout candidate and his troop members. Platforms have been repaired and some replaced on two other occasions with funds from WMSWCD. SIHAB worked with the Oregon Native Turtle Group to have the island designated as a Priority Turtle Conservation Area. | SI   |
| Sauvie Hedgerow Project                         | Multiple PLOs | SIHAB/<br>WMSWCD          | SIHAB,<br>WMSWCD   | 2012-13 | С  | SIHAB secured a grant and assistance from WMSWCD to plant all-native pollinator shrub hedgerows on 13 private properties. Landowners used their time to keep the areas watered and weeded as match for the grant funds.   | SI   |
| Sauvie Pond Project                             | Multiple PLOs | SIHAB/<br>WMSWCD          | SIHAB,<br>WMSWCD,<br>ODFW, Xerces<br>Society, OSU<br>Extension,<br>NRCS, 12 PLOs | 2012 -  | 0  | Biotic surveys, two days of visits by experts from various agencies on various aspects of pond health, amphibian egg mass surveys were followed by recommendations for each of 12 ponds on private land. A workshop for pond owners is planned for 2019.  | SI   |
| Purple Martin Project                           | Multiple      | NW Purple<br>Martin Group |  | 1985 -  | 0  | One of the longest running volunteer run programs on the island has involved erecting, maintaining and monitoring nest boxes and gourds for purple martins. Data on nesting success is collected and data sheets are sent annually to the Purple Martin Conservation Association to be included in their nationwide research program.   | SI   |
| Tuesday Weed Warriors                           | Multiple      | SIHAB                     | WMSWCD   | 2011-   | 0  | A hardy volunteer crew has been working nearly every Tuesday morning for years, removing ivy, blackberry and other invasive species from public and private property on Sauvie Island and along Highway 30 from the Sauvie Island Bridge to the St. John's Bridge.  | SI/M |
|   |               | •                         |  |         |    |   |      |

| Amphibian Egg Mass<br>monitoring | SIHAB    | SIHAB  |   | 2011-20     |   | С | Trained volunteers conducted egg mass surveys on private ponds on Sauvie Island as well as on two wetlands in the Multnomah Channel Bottomlands.   | SI/M |
|----------------------------------|----------|--------|---|-------------|---|---|--|------|
| Sauvie Plant List                | Multiple | SIHAB  | OR Flora<br>Project, NPSO                                   | 2012-20     |   | С | Compiled all botantical records for Sauvie Island and the Multnomah Channel Bottomlands. Conducted aquatic plant surveys, since evidence of these plants was underrepresented in herbarium records.  | SI/M |
| Heron Rookery monitoring         | Multiple | ASoP   |   | 2012-I<br>4 |   | С | Volunteers monitored numbers of nests and nestlings at four rookeries in the area.   | SI/M |
| WMSWCD Soil Health<br>Program    | PLO      | WMSWCD | OSU Small<br>Farms Program                                  | 2014-       | 0 |   | WMSWCD has provided financial incentives to 13 landowners to install cover crops on farm fields to improve soil health, reduce need for fertilizer and improve water quality   |      |
| Kestrel monitoring               | Multiple | ASoP   | American<br>Kestrel<br>Partnership,<br>East Cascade<br>Bird | 2008-       |   | 0 | From 2008-10, volunteer birders monitored monthly during summer for presence of kestrels along Sauvie Island's roads. Ten kestrel nest boxes were constructed and erected and are being monitored. Sauvie kestrels are now included in a winter raptor survey. Data is shared with ODFW, USGS's Bird Banding Laboratory and landowners with kestrel boxes on their property. | SI   |

| Key to Acronyms above | ABC       | American Bird Conservancy                         |
|-----------------------|-----------|---|
|                       | ASoP      | Audubon Society of Portland                       |
|                       | BPA       | Bonneville Power Adninistration                   |
|                       | CCSWCD    | Columbia County Soil and Water Conservation       |
|                       | CREST     | Columbia River Estuary Study Taskforce            |
|                       | DU        | Ducks Unlimited                                   |
|                       | LCEP      | Lower Columbia Estuary Partnership                |
|                       | NAWCA     | National American Wetlands Conservation Act       |
|                       | NPSO      | Native Plant Society of Oregon                    |
|                       | NRCS      | Natural Resouce Conservation Service              |
|                       | ODFW      | Oregon Department of Fish and Wildlife            |
|                       | ODHA      | Oregon Duck Hunting Association                   |
|                       | PGE       | Portland General Electric                         |
|                       | PLO       | Private landowner                                 |
|                       | PSU       | Portland State University                         |
|                       | SBWC      | Scappoose Bay Watershed Council                   |
|                       | SI Grange | Sauvie Island Grange #840                         |
|                       | SI School | Sauvie Island School                              |
|                       | SIHAB     | Sauvie Island Habitat Partnership                 |
|                       | SIDIC     | Sauvie Island Drainage Improvement Company        |
|                       | USACE     | US Army Corp of Engineers                         |
|                       | USFWS     | US Fish and Wildlife Service                      |
|                       | WMSWCD    | West Multnomah Soil & Water Conservation District |
|                       | Xerces    | Xerces Society                                    |

# **REFERENCES**

Bottom, D.L., C.A. Simenstad, J. Burke, A.M. Baptista, D.A. Jay, K. K. Jones, E. Casillas and M.H. Schiewe. 2005. Salmon at River's End: the Role of the Estuary in the Decline and Recovery of Columbia River Salmon, U.S. Dept. Commerce, NOAA Tech. Memo. NMFS-NWFSC-68, 246p.

Csuti, B., A. J. Kimerling, T.A. O'Neil, M. M. Shaughnessy, E.P. Gaines and M. M. P. Huso, 1997, Atlas of Oregon Wildlife, Oregon State University Press, 492p.

Lev, E., D.V. Schaaf, J. Christy and P.Adamus., 2004, Scappoose Bay Bottomlands Conservation and Restoration Plan, The Wetlands Conservancy, submitted to the Lower Columbia River Estuary Partnership, 86p.

Marshall, D.B., M.G Hunter and A.I. Contreras, Eds. 2003, Birds of Oregon, A General Reference, Oregon State University Press, Corvallis, Oregon. 768p.

ODFW, 2010, Sauvie Island Wildlife Area Management Plan, Oregon Department of Fish and Wildlife, Salem, OR, 100p. https://www.dfw.state.or.us/wildlife/management\_plans/ wildlife\_areas/docs/SIWA%20Management%20Plan%20 April%202012.pdf

OPRD Integrated Park Services Division, 2013, Wapato State Greenway Comprehensive Plan, Oregon Parks and Recreation Department, 84p.

Scappoose Bay Watershed Council, 2018, Scappoose Bay Watershed Strategic Action Plan, SBWC, Warren Oregon, http://www.scappoosebay-wc.org/watershed/2018-strategicaction-plan/

Simenstad, C.A., Burke, J.L., O'Connor, J.E., Cannon, C., Heatwole, D.W., Ramirez, M.F., Waite, I.R., Counihan, T.D. and Jones, K. L., 2011, Columbia River Estuary Ecosystem Classification - Concept and Application, U.S. Geological Survey Open-File Report 2011-1128, 54p. https://pubs. er.usgs.gov/publication/ofr20111228

Thompson, J., 2007. Move over, Douglas-fir: Oregon White Oaks need room to grow. PNW Research Station Science Findings, Issue 98, December 2007, Published by Pacific Northwest Research Station, USDA Forest Service, Portland OR.

USEPA, 2017, Portland Harbor Superfund Site Record of Decision, U.S. Environmental Protection Agency Region 10. Seattle, WA, 3012p.

# RESOURCES

Conserving Oregon White Oak in Urban and Suburban Landscapes: https://wmswcd.org/programs/oak-habitat/

Early Detection, Rapid Response species list: https:// wmswcd.org/programs/early-detection-rapid-response-edrrweeds

Farming around native oaks: https://wmswcd.org/wpcontent/uploads/2016/05/Farming-around-oaks-FINAL.pdf

Multnomah County Comprehensive Plan (MCCP): https:// multco.us/landuse/comprehensive-plan

Multnomah County tax deferral programs: https://multco.us/ assessment-taxation/deferral-programs-agricultural-land-andnatural-spaces

Native Oregon oaks in your landscape: https://wmswcd.org/ wp-content/uploads/2018/06/Native-oaks-in-your-landscape-

Oregon Conservation Strategy, 2016, Oregon Department of Fish and Wildlife, Salem, Oregon. http:// oregonconservationstrategy.org

Oregon Department of Fish and Wildlife: www.dfw.state. or.us

Oregon Flora Project: www.oregonflora.org

OSU Cover Crop Calculator: http://smallfarms.oregonstate. edu/calculator

Pollinator Plants & Bloom Periods for West Multnomah & Portland Metro Area: https://wmswcd.org/wp-content/ uploads/2018/05/WMSWCD PollBloomChart interactive 4.2018.pdf

Sauvie Island Community Association: www.sauvieisland.org

Sauvie Island Pond Project: https://wmswcd.org/projects/ sauvie-island-pond-project/

Sauvie Island Rural Area Plan (SIMC Plan): https://multco.us/ file/67286/download

Sauvie Island Wildlife Area Management Plan: https://www. dfw.state.or.us/wildlife/management\_plans/wildlife\_areas/ docs/SIWA%20Management%20Plan%20April%202012.pdf

Soil health and cover crops: https://wmswcd.org/types/ soil and https://wmswcd.org//wp-content/uploads/2018/05/ Cover-Crops-and-WQSARE-1.5.pdf

State-owned waterways: http://www.oregon.gov/dsl/WW/ Pages/Waterways.aspx

Sturgeon Lake Restoration Project: https://wmswcd.org/ projects/sturgeon-lake-dairy-creek-restoration-project/

Wildlife Habitat Conservation and Management deferral information: http://www.dfw.state.or.us/lands/whcmp/index.asp

# **ACRONYMS USED IN** THIS DOCUMENT

**BPA** Bonneville Power Administration

CRE Columbia River Estuary

**CREST** Columbia River Estuary Study Taskforce

**DEQ** Department of Environmental Quality

**EDRR** Early Detection, Rapid Response

**EFU Exclusive Farm Use** 

**Environmental Protection Agency EPA** 

**MCCP** Multnomah County Comprehensive Plan

MUA Mixed Use Agriculture

**NRCS** National Resources Conservation Service

**ODA** Oregon Department of Agriculture

DSL Oregon Division of State Lands

**ODFW** Oregon Department of Fish and Wildlife

**OPRD** Oregon Parks and Recreation Department

**OLCD** Oregon Department of Land Conservation

and Development

**SDIC** Scappoose Drainage Improvement Company

**SBWC** Scappoose Bay Watershed Council

SIDIC Sauvie Island Drainage Improvement Company

SEC Significant Environmental Concern

SIMC Plan Sauvie Island Multnomah County Rural Area

Plan

SIHAB Sauvie Island Habitat Partnership

**SIWA** Sauvie Island Wildlife Area

**TWC** The Wetlands Conservancy

**USACE** United States Army Corps of Engineers

**WMSWCD** West Multnomah Soil & Water Conservation

District

# Notes







This Sauvie Island & Multnomah Channel Bottomlands Conservation Opportunities resource booklet is a collaborative effort of many organizations to inspire and inform the future conservation of natural resources, habitats and wildlife in this unique area of the northwest.

Please share the online version of the document, which can be found at www.wmswcd.org.

# SAUVIE ISLAND & MULTNOMAH CHANNEL BOTTOMLANDS CONSERVATION OPPORTUNITIES: