Colorado River Basin Climate and Hydrology State of the Science

April 2020 Western Water Assessment

Chapter 10 Paleohydrology







University of Colorado Boulder

Colorado River Basin Climate and Hydrology State of the Science

April 2020

Editors and Lead Authors

Jeff Lukas, University of Colorado Boulder (CU Boulder), Cooperative Institute for Research in Environmental Sciences (CIRES), Western Water Assessment (WWA) Elizabeth Payton, CU Boulder, CIRES, WWA

Authors

Stephanie McAfee, University of Nevada, Reno Andy Wood, National Center for Atmospheric Research (NCAR) Research Applications Lab (RAL) Connie Woodhouse, University of Arizona, Climate Assessment for the Southwest (CLIMAS) Ben Harding, Lynker Lineke Woelders, CU Boulder, CIRES, WWA Rebecca Smith, Bureau of Reclamation, Lower Colorado Basin Region Ethan Gutmann, NCAR RAL Flavio Lehner, NCAR Climate & Global Dynamics Lab, and ETH Zürich Joseph Barsugli, CU Boulder, CIRES, WWA Klaus Wolter, CU Boulder, CIRES Imtiaz Rangwala, CU Boulder, CIRES, WWA, and North Central Climate Adaptation Science Center Benét Duncan, CU Boulder, CIRES, WWA Jeff Deems, CU Boulder, CIRES, WWA, and National Snow and Ice Data Center (NSIDC) Carly Jerla, Bureau of Reclamation, Lower Colorado Basin Region James Prairie, Bureau of Reclamation, Upper Colorado Basin Region

Available online at <u>https://wwa.colorado.edu/CRBReport</u>

© 2020 University of Colorado. All rights reserved.

Citation: Lukas, Jeff, and Elizabeth Payton, eds. 2020. *Colorado River Basin Climate and Hydrology: State of the Science*. Western Water Assessment, University of Colorado Boulder. DOI: <u>https://doi.org/10.25810/3hcv-w477</u>.







Acknowledgements

Sponsors

The authors are grateful for the generous funding, collaboration, and guidance from the water resource managers of the following organizations: the Arizona Department of Water Resources, Bureau of Reclamation, California's Six Agency Committee, Central Arizona Water Conservation District, Colorado River Water Conservation District, Colorado Water Conservation Board, Denver Water, Metropolitan Water District of Southern California, New Mexico Interstate Stream Commission, Southern Nevada Water Authority, Utah Division of Water Resources, and the Wyoming State Engineer's Office. This group of water resource managers is working to advance scientific understanding to improve the accuracy of hydrologic forecasts and projections, to enhance the performance of predictive tools, and to better understand the uncertainty related to future supply and demand conditions in the Colorado River Basin.



Reviewers

We would also like to thank the people who shared their time and expertise reviewing the first draft of this report:

Sponsor reviewers

Representatives of the sponsoring agencies named above

Technical reviewers

Chapter 2

Michael Crimmins, University of Arizona, CLIMAS Russ Schumacher, Colorado State University, Colorado Climate Center Brad Udall, Colorado State University, Colorado Water Center

Chapter 3

Cameron Bracken, Bonneville Power Authority Kevin Wheeler, Water Balance Consulting

Chapter 4

Andrew Newman, NCAR Research Applications Lab Nancy Selover, Arizona State University, Arizona State Climate Office

Chapter 5

Kat Bormann, Jet Propulsion Laboratory, Caltech and NASA David Clow, USGS Colorado Water Science Center Mark Landers, USGS National Streamgage Network Coordinator

Chapter 6

Ben Livneh, CU Boulder, CIRES, WWA and Civil Engineering Mark Raleigh, CU Boulder, CIRES, NSIDC Peter Troch, University of Arizona

Chapter 7

Emily Becker, University of Miami, Cooperative Institute for Marine and Atmospheric Studies (CIMAS)Kathy Pegion, George Mason UniversityTom Hamill, NOAA ESRL Physical Sciences Division

Chapter 8

Guotao Cui, University of California, Merced Kevin Werner, NOAA Northwest Fisheries Science Center

Chapter 9

Upmanu Lall, Columbia University, Columbia Water Center David Tarboton, Utah State University, Utah Water Research Laboratory

Chapter 10

Toby Ault, Cornell University Greg Pederson, USGS Northern Rocky Mountain Science Center

Chapter 11

David Pierce, Scripps Institution of Oceanography and California-Nevada Climate Applications Program (CNAP) Julie Vano, Aspen Global Change Institute

Other contributors

The authors appreciate the following individuals for contributions to one or more sections of the report:

Genevieve Allan, Bureau of Reclamation, Lower Colorado Region Sarah Baker, CU Boulder, CADSWES and Bureau of Reclamation Dan Bunk, Bureau of Reclamation, Lower Colorado Region Alan Butler, Bureau of Reclamation, Lower Colorado Region Marty Hoerling, NOAA ESRL Physical Sciences Division John Lhotak, NOAA NWS Colorado Basin River Forecast Center (CBRFC) Scott McGettigan, Utah Division of Water Resources Matt Miller, USGS Earth Systems Modeling Branch Paul Miller, NOAA NWS CBRFC Naoki Mizukami, NCAR RAL Balaji Rajagopalan, CU Boulder, CIRES and Civil Engineering Michelle Stokes, NOAA NWS CBRFC Sonya Vasquez, USGS Karl Wetlaufer, NRCS Colorado Snow Survey

Special thanks

We are especially grateful to Ethan Knight, WWA's talented student intern, whose contributions to the report have been enormous and essential. And we deeply appreciate the project coordinating efforts of Seth Shanahan of the Southern Nevada Water Authority and Rebecca Smith of the Bureau of Reclamation, whose responsiveness and good judgment kept us on target. Lisa Dilling, WWA director and CU associate professor of Environmental Studies, also deserves special mention for her support and encouragement throughout the project duration.

Credits

- Design and graphics: Ami Nacu-Schmidt, CU Boulder, CIRES, Center for Science and Technology Policy Research
- WWA maps of the Colorado River Basin: Lineke Woelders, CU Boulder, CIRES, WWA
- Report cover photo: NASA Sally Ride EarthKAM Image Gallery, April 2017 Mission, IMAGE_136343, <u>http://images.earthkam.org/main.php?g2_itemId=762965</u>
- Cover page photos for Chapters 1, 2, 5, 8 and 11: Adobe stock
- Chapter 3 cover page photo: <u>Clay Banks</u> on <u>Unsplash</u>
- Chapter 4 cover page photo: Robert Murray on Unsplash
- Chapter 6 cover page photo: Sheelah Brennan on Unsplash
- Chapter 7 cover page photo: John Price on Unsplash
- Chapter 9 cover page photo: Rainer Krienke on Unsplash
- Chapter 10 cover page photo: Grand Canyon National Park, Wikimedia Commons, https://www.flickr.com/photos/grand_canyon_nps/12199509204/

Volume IV

Long-term-Informing the 5-Year to 50-Year Time Horizon

Chapter 9. Historical Hydrology Chapter 10. Paleohydrology Chapter 11. Climate Change-Informed Hydrology



Volume IV of the Colorado River Basin State of the Science report focuses on models and methods for developing hydrologic traces that represent plausible hydrologic futures and can be run through system or planning models to evaluate the potential for outcomes and impacts of interest over the next 5 to 50 years. The three main approaches for developing such traces are Historical Hydrology (Chapter 9), Paleohydrology (Chapter 10), and Climate Change-informed Hydrology (Chapter 11). Long-term hydrologies generated using one or more of these approaches are used as driving inputs for Reclamation's CRSS planning model, as well as similar planning and system models used by other organizations. The three chapters in Volume IV provide comprehensive descriptions and assessments of the respective approaches and their variants, the data they require, their applications, and their tradeoffs. It is important to examine and understand these choices in order to select appropriate hydrologic traces for system modeling and risk, and also to interpret the output of system modeling that has already been performed.

Traditional long-term planning methods are based on the assumption that future hydrology will have characteristics (average, variance, extremes) similar to the historical observed hydrology. The extreme hydrologic drought of 2000–2004, unprecedented in the observed record, highlighted the downside of basing expectations for future hydrology only on the observed record (i.e. historical hydrology). Clearly, hydrologic behavior outside the range of the past 100 years was, and is, possible. Accordingly, the system analyses performed by Reclamation to support the 2007 Interim Guidelines included, for the first time, ensembles of hydrologic traces based on tree-ring reconstructions of basin paleohydrology. These traces show a broader range of natural variability, including more severe and sustained droughts, than those based only on the past century's observed hydrology (Chapter 2).

As the dry period that began in 2000 persisted, studies modeling the future impacts of humancaused climate change on basin hydrology consistently indicated that the 21st century was likely to see systematic shifts in hydrologic conditions: earlier snowmelt and runoff, lower runoff efficiency, and (with less certainty) a decline in annual streamflow. Because Reclamation and other basin stakeholders saw the need to explicitly represent this additional climate change risk in planning studies, Appendix U in the 2007 Interim Guidelines laid out a pathway for developing and using climate change-informed hydrologic traces. In 2012, the Basin Study formally incorporated a climate change-informed ensemble along with traces based on historical hydrology and paleohydrology, using Robust Decision Making techniques to assess risks from all scenarios on an equal footing.

As with the historical hydrology and paleohydrology, a typical analysis of climate change-informed hydrology will outline an ensemble of potential future trajectories for basin hydrology. Over longer planning horizons (30 years or more), the range depicted by this ensemble is even broader than those depicted by historical hydrology and paleohydrology, most notably on the dry side of the distribution.

Several planning studies for the basin have used hydrologic traces that effectively blend information from two or more types of hydrology; these are described in greater detail within the listed chapters:

- "Paleo-conditioned" hydrology takes state-transition (wet-dry) information and resamples the historical hydrology to create new sequences that reflect paleo-variability (Chapter 10)
- Delta-method statistical downscaling takes future change factors in temperature and precipitation from climate-model ensembles and perturbs the historical climate sequence to simulate the historical hydrologic variability recurring under future climate (Chapter 11)
- Temperature-perturbed hydrology is similar to the above, but uses several prescribed temperature change factors to simulate the historical hydrologic variability recurring under a warmer climate, assuming no precipitation changes (Chapter 11)

While the sequence of the three chapters may suggest an evolution or transition, it would be incorrect to conclude that climate change-informed hydrology is now the preferred or optimal source of long-term traces to drive system models for planning studies. All three main sources of hydrologic ensembles (historical, paleohydrology, climate change-informed) have inherent advantages and limitations, summarized in the table below. These attributes may be more or less relevant depending on the time horizon of a risk assessment. For example, assessing risk five years into the future would not need to account for the sources of future uncertainty that longer-term studies must grapple with. For long-term risk assessments, it is more helpful to base analyses on at least two, and ideally all three types of hydrology will repeat itself. To further reduce the impacts of the assumptions inherent to any ensemble, it may be beneficial to use advanced analytical and decision-support frameworks that deemphasize probabilistic risk.

	Historical hydrology (Chapter 9)	Paleohydrology (Chapter 10)	Climate change-informed hydrology (Chapter 11)
Most useful information to extract from this type of hydrology	Variability (interannual to decadal); recent trends	Variability (interannual to multi-decadal); shifts in mean and variability	Potential long-term future changes
Embedded assumption in using this to inform planning	Historical mean and variability is stable over time and is representative of future risk	Pre-1900 hydrology, including severe droughts and shifts in mean and variability, can recur in the future	Climate models can provide reliable information about future changes in the basin
Key data and models	Gaged observations of streamflow and major diversions; water-balance model to naturalize streamflow (except at headwaters gages)	Tree-ring chronologies (site time-series); statistical models relating ring-width to climate and hydrology	Global climate models, statistical downscaling and bias-correction methods; gridded climate data; regional climate models; hydrology models
Advantages	Provides baseline information about risk; relates other sources of information to our experience of system impacts; readily available, trusted, and well-vetted	Shows broader range of natural variability than seen in the observed records; places observed variability in longer context; provides many sequences of wet and dry years	Best source of information about potential effects of future climate change on hydrology
Limitations	Does not capture the full range of natural variability; does not reflect risk from future climate change; likely to underestimate future system stresses	Uncertainty in the proxy information; does not reflect risk from future climate change, though the broader range of variability may approximate that risk	Larger uncertainties in future changes, requiring consideration of many traces; complex datasets that are difficult to obtain, analyze and interpret
Primary sources of uncertainty affecting the output	Imperfect record of streamflows; inadequate characterization of depletions when naturalizing gage records	Tree rings imperfectly reflect hydroclimatic conditions; choices in handling of the tree-ring data and the model that relates tree-ring data to observed streamflows	Future emissions of greenhouse gases; differing climate models; choice of downscaling and bias-correction methods; differing hydrologic models

Key characteristics of the main types of hydrology, observed, paleohydrology, and climate changeinformed. (Source: adapted from Lukas et al. 2014)



Chapter 10 Paleohydrology

Authors

Lead:

Connie Woodhouse (University of Arizona, Climate Assessment for the Southwest)

Contributing:

Jeff Lukas (CU Boulder, CIRES, WWA)

Chapter citation:

Woodhouse, Connie, and Jeff Lukas. 2020. "Paleohydrology." Chap. 10 in *Colorado River Basin Climate and Hydrology: State of the Science*, edited by J. Lukas and E. Payton, 361-383. Western Water Assessment, University of Colorado Boulder.

Key points

- Tree-ring reconstructions of Colorado River streamflow extend the observed natural flow record up to 1200 years into the past and document a broader range of hydrologic variability and extremes than are contained in the observed records.
- Most critically, several paleodroughts prior to 1900 were more severe and sustained than the worst-case droughts since 1900.
- These "megadroughts" could recur in the future due to natural climate variability alone, but their recurrence risk is much increased by anthropogenic warming.
- The century-scale mean and variability of Colorado River Basin hydroclimate has not been stationary over time.
- The early 20th century high-flow years (1905–1930) may have been the wettest multi-decadal period in 500–1000 years.
- Methodological choices in the handling of the tree-ring data can influence the reconstructed flow values and metrics, such as the duration of droughts.
- Planning hydrologies derived from tree-ring paleohydrology can provide plausible stress tests that are more extreme than the observed hydrology, and have been used for that purpose in several recent planning studies in the basin.

10.1 Introduction to tree-ring reconstructions of streamflow

As outlined in the Volume IV introduction, water resources planning has traditionally been based on observed records of climate and hydrology, which extend up to 120 years into the past, at best. Through the 20th century, the assumption that future Colorado River Basin supply could be represented in planning by the observed hydrology alone went largely untested. However, by the mid-2000s, with the demands for basin water approaching or exceeding supply, rapid declines in reservoir levels due to severe drought, and the growing realization that climate change could result in reduced flows, water agencies increasingly looked to tree-ring reconstructions of paleohydrology for additional perspective on water supply risk.

Tree-ring reconstructions of streamflow are based on moisture-limited trees that provide a proxy record of hydroclimatic variability. The annual ring widths in these trees correspond primarily to variations in moisture, particularly if they are growing on open, south-facing slopes with thin soils, where competition from other trees is limited and site conditions are particularly stressful. In these sites, tree-ring widths reflect a high degree of year-to-year moisture variability (Fritts 1976). While reconstructions of precipitation rely on a direct relationship between moisture and tree growth, the relationship between tree growth and streamflow is less direct (Meko, Stockton, and Boggess 1995). In the case of the upper Colorado River Basin, water year streamflow and annual ring widths are both the result of the cumulative influence of hydroclimate conditions over the course of the water year. In both cases, cool season precipitation is the most important factor, leading to the snowpack that runs off into the river while conditioning spring soil moisture that is critical for tree growth (Woodhouse and Pederson 2018). Because of this relationship, trees most useful for streamflow reconstruction are not found in the floodplain, but instead are growing on uplands in the same "climate-shed" that produces the runoff for annual flow.

In the Colorado River Basin region, the low- to mid-elevation conifers (pinyon pine, ponderosa pine, and Douglas fir) are the species most sensitive to hydroclimate (Schulman 1956) and are targeted for collection. Once a site with the appropriate characteristics, tree species, and evidence of long-lived trees is located, approximately 20 living trees are sampled with an increment borer. Cross sections from dead trees, which can be preserved on the landscape for hundreds of years, may be cut with a chainsaw.

Back at the laboratory, each sample is dated to the exact calendar year using a pattern-matching technique called crossdating (Fritts 1976), which also enables wood from dead trees to be dated if it overlaps in time with the living trees. Once all samples are dated, they are measured using a slidingstage micrometer to the precision of 0.001 mm. The time series of measurements typically show a declining trend over time in ring-width due to age and tree geometry, so the series are detrended to remove this effect, which is unrelated, for the most part, to climate (Cook and Kairiūkštis 1990). Two different "flavors" of detrended series are generated: one in which the low-order persistence in growth that is largely attributable to tree biology (year-to-year carbohydrate storage) is removed, resulting in so-called "residual" chronologies; and one in which that persistence is retained, resulting in "standard" chronologies. Measurements from all samples at a site are robustly averaged into a site tree-ring chronology, or time series, which is the basic unit used in the reconstruction process (Woodhouse et al. 2016).

Reconstructions of climate are developed by calibrating the annual treering chronologies with a record of observed climate or hydrology over a common period of years. The calibration process usually employs some type of multiple linear regression, with tree-ring chronologies as the predictors and the observed climate or streamflow record as the predictand. There are many statistical approaches that may be taken for model calibration, but the two most common approaches are stepwise regression using individual chronologies as predictors, and principal components regression, which reduces a set of chronologies to a smaller set of time series uncorrelated with each other that expresses the underlying principal modes of tree-growth variability, which are then used as the predictors.

Model validation is a key step in the reconstruction process. Validation involves withholding some subset of data, refitting the model on the remaining data, and assessing the model fit to the withheld data. This can be accomplished through cross-validation in which values from one or more years are iteratively removed and replaced until a complete validation time series has been generated (Michaelsen 1987; Woodhouse and Pederson 2018). Alternatively, a split-sample validation approach is used in which a portion of the calibration time series (typically at least 20 years) not included in the model calibration is used solely for model validation (Fritts, Guiot, and Gordon 1990).

The skill of the calibration model in estimating the observed values is assessed with statistics that include the explained variance (R²) and standard error (SE). These statistics are compared to those generated from the validation data and include the reduction-of-error (RE) statistic (Fritts, Guiot, and Gordon 1990), which measures the ability of the reconstruction model to outperform a null model (e.g., the mean of the observed streamflows during the calibration period) and yields the root mean squared error (RMSE) of the validation data. Other visual and statistical comparisons are often performed as well.

10.2 Upper Colorado River Basin flow reconstructions

History of Upper Basin streamflow reconstructions

Edmund Schulman, one of the pioneers of tree-ring science, was the first to investigate the use of moisture-sensitive conifer tree rings to document past precipitation and streamflow in the Colorado River Basin (Figure 10.1). While Schulman's work in the 1940s was based on relatively few tree-ring samples and predated the availability of computer-aided statistical modeling, his proxy record of streamflow captured the main features of later reconstructions that used far more tree-ring data and modern statistical calibration approaches (Schulman 1945). Schulman's work included a report to the Los Angeles Department of Power and Light ("A Tree-Ring History of the Runoff of the Colorado River 1366–1941"), which indicates the interest of water-management agencies in tree-ring paleohydrology from its earliest days.




Figure 10.1

Edmund Schulman developed the first treering proxy record for Colorado River streamflow in the early 1940s. That record, which extended back to the 1300s, captured many of the major droughts and wet periods seen in more recent Colorado River streamflow reconstructtions. (Source: Laboratory of Tree-Ring Research, University of Arizona)

The first modern calibrated streamflow reconstructions for the Colorado River were developed by Stockton and Jacoby (1976), building on the preliminary work of Stockton (1975). Stockton and Jacoby developed multiple reconstruction models using two subsets of tree-ring chronologies and several different naturalized flow records for model calibration. Their final, published, Lees Ferry reconstruction was an average of the two models they deemed most reliable and extended from 1520–1961, with a long-term mean flow of 13.4 maf, explaining 87% of the variance in the 1914–1961 observed flow record (Stockton and Jacoby 1976).

Two additional Lees Ferry reconstructions were generated in the 1980s and 1990s based on the same or similar sets of tree-ring chronologies as Stockton and Jacoby, with models that used different types of multiple linear regression (Table 10.1): Michaelsen et al. (1990), in research undertaken for the California Department of Water Resources, and Hidalgo et al. (2000). The Hidalgo et al. long-term reconstructed mean flow of 13.0 maf is lower than any other reconstruction, likely as a result of their particular methodology, as discussed below.

Table 10.1

Summary of statistical characteristics of published Colorado River at Lees Ferry reconstructions, updating Table U-6 in Reclamation (2007)

Reconstruction	Calibration years	Source of Observed Natural Flow Data	Chronology Type	Regression approach	Variance explained (R²)	Reconstruction years	1568– 1961 mean (maf)
Stockton and Jacoby (1976)	a. 1899-1961	Hely, 1969	standard	PCA with lagged predictors	0.75	1512-1961	14.2
	b. 1914–1961	Hely, 1969	standard	н	0.78	1512–1961	13.9
	c. 1914–1961	UCRSFIG, 1971	standard	"	0.87	1511–1961	13.0
	Average of b and c					1520–1961	13.4
Michaelsen et al. (1990)	1906–1962	Simulated flows	residual	Best subsets	0.83	1568–1962	13.8
Hidalgo et al. (2000)	1914–1962	USBR (see ref)	standard	Alternative PCA with lagged predictors	0.82	1493–1962	13.0
Woodhouse et al. (2006)							
(Lees–A)	1906–1995	USBR	residual	Stepwise	0.81	1490–1997	14.7
(Lees–B)	1906–1995	11	standard	Stepwise	0.84	1490–1997	14.5
(Lees-C)	1906–1995	"	residual	PCA	0.72	1490–1997	14.6
(Lees-D)	1906–1995	"	standard	PCA	0.77	1490–1997	14.1
Meko et al. (2007) (nested model)	1906–2004	USBR	residual	2-step regression with PCA, nested models	0.76	762–2005	14.7
Meko et al. (2017)			I	Interpolation from regression scatterplot, nested			
(most skillful)	1906–2015	USBR	standard	models	0.81	1416–2015	14.2
(longest)	1906–2014	USBR	standard	Same as above but no nesting	0.58	1116–2014	14.2
Gangopadhyay et al. (2009)	1922–1997	USBR	standard	K-Nearest Neighbor (K-NN)	0.76	1400–1905	‡
Gangopadhyay et al. (2015)*	1910–1997	Simulated flows	standard	K-Nearest Neighbor (K-NN)	r = 0.63 (med)	1404–1905	‡

Reconstruction	Calibration years	Source of Observed Natural Flow Data	Chronology Type	Regression approach	Variance explained (R²)	Reconstruction years	1568– 1961 mean (maf)
Bracken et al. (2016)†	1952–1997	USBR	residual	Nonhomogeneous Hidden Markov Chains (NHMC)	r = 0.91	1473–1906	ŧ

*Includes additional reconstructions for 5 tributary gages

[†]Includes additional reconstructions for 19 main stem and tributary gages

[‡]The non-parametric models do not produce reconstructed flows for the post-1905 period, so comparisons over this full period are not possible

In the late 1990s and early 2000s, major efforts were undertaken to update and expand the tree-ring chronologies collected in the upper Colorado River Basin and adjacent areas. These new chronologies enabled the next generation of Colorado River reconstructions, which took advantage of the longer calibration period. Because the calibration period was extended to include an additional 33 to 53 years (the latter nearly doubling the calibration period of pre-2006 reconstructions), these reconstructions are considered more robust. This additional credibility is due to both the extended length of the calibration period and the broader range of variability for model calibration. The first of these new chronologies expanded the Lees Ferry streamflow reconstruction start and end dates to 1490–1997/1998 (Woodhouse, Gray, and Meko 2006). Under that effort, four different reconstruction models were developed to test the sensitivity of reconstruction results to 1) autocorrelation in the tree-ring data and 2) the multiple linear regression approach used.

On the heels of that work, Meko et al. (2007) developed a subset of treering chronologies that incorporated remnant material from dead trees to extend the tree-ring records back even further in time, along with updated chronologies, to generate a reconstruction of streamflow from 762–2005. This extended reconstruction revealed a much larger range of variability, including a much longer period of sustained drought in the 12th century, than had been documented in the shorter reconstructions. This reconstruction was largely based on the same set of chronologies as used in Woodhouse et al. (2006) back to the 1400s: To deploy the largest set of available chronologies back in time, Meko et al. (2007) used four nested sub-period reconstruction models. While the explained variance for the model that covers the longest sub-period (1365–2002) is very similar to explained variance in the models for Woodhouse et al. (2006), the model covering the earliest period, extending back to 762, is less skillful (Table 10.1).

Figure 10.2 shows the locations of streamflow reconstructions in the Colorado River Basin.

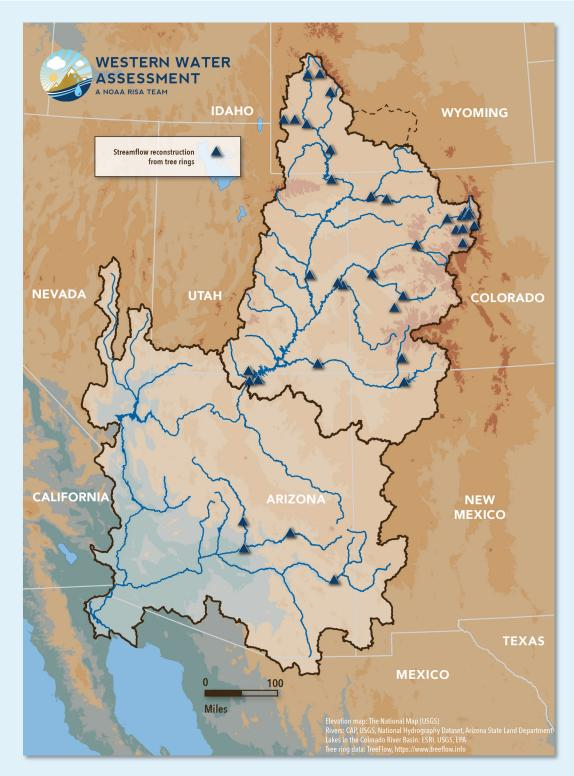


Figure 10.2

Locations for which naturalized annual streamflows have been reconstructed using tree-ring records, with the reconstruction data available from the TreeFlow website. The lengths of the reconstructions range from 385 years to 1244 years. Three different reconstructions of the Colorado River at Lees Ferry are available from TreeFlow; see the text for more information about these and other Lees Ferry reconstructions. (Source: TreeFlow; https://www.treeflow.info)

Most recently, the California Department of Water Resources funded Meko and Woodhouse to update a subset of the Upper Basin tree-ring chronologies in order to include the most recent drought years in the streamflow calibration series (Meko, Woodhouse, and Bigio 2017). Under that effort, two Lees Ferry reconstructions were generated: a shorter, more skillful reconstruction (1416–2015; R^2 =0.81) and a longer but less skillful reconstruction (1116–2015; R^2 = 0.58).

A comparison of all of the Lees Ferry reconstructions described above is shown in Figure 10.3 for the years they have in common, 1568–1961. Reconstructions have been smoothed with a 20-year moving average (plotted on the last year) to facilitate visual comparison. In general, the reconstructions are very similar in their depictions of the timing of shifts between high and low flow periods. The period in which reconstructions are perhaps most different is the wet period in the early 1600s, with the Michaelsen et al. (1990) reconstruction showing flows barely above their long-term average, while the more recent reconstructions show the highest values (Meko et al. 2007; Meko, Woodhouse, and Bigio 2017; Woodhouse, Gray, and Meko 2006). This suggests the influence of the larger set of tree-ring chronologies in the Upper Basin starting with the 2006–07 reconstructions.

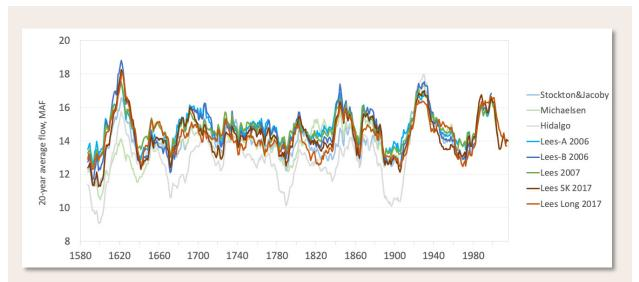


Figure 10.3

Comparison of eight tree-ring reconstructions of the Colorado River at Lees Ferry, showing the similarities in the timing of decadal-scale dry and wet periods. The most recent reconstructions (published after 2005) are emphasized with darker colors due to their more robust tree-ring datasets and longer calibration periods than earlier reconstructions. All series are smoothed with a 20-year moving average and plotted on the last year of the 20-year period. (Data: Treeflow (https://treeflow.info and C. Woodhouse)

The Hidalgo et al. (2000) reconstruction clearly differs the most from the others, showing much lower flows during drought periods than the other reconstructions. That reconstruction used a set of tree-ring chronologies similar to Stockton and Jacoby, but with a different PCA regression approach that apparently enhances the year-to-year persistence of flow anomalies, and thus the magnitudes of extended low-flow periods. An independent estimate of gaged flows during the late 1800s drought suggests that the Hidalgo et al. reconstructed flows during that period—and by extension, previous drought periods—are implausibly low. In the 1920s, a USGS hydrologist used observed stage height of the Colorado at Yuma to estimate annual flows at Yuma back to 1878; converting these to natural flows at Lees Ferry gives an average of 13.5 maf for the period 1886-1905 (Kuhn and Fleck 2019). The Hidalgo et al. reconstruction indicates only 10.4 maf for this same period, while the other seven reconstructions are in the range of 12.1–13.4 maf.

In addition to these regression-based (i.e., parametric) reconstructions of the Colorado River at Lees Ferry, reconstructions have been generated using non-parametric statistical approaches. The non-parametric approaches do not assume that the data are normally distributed, and can produce ensembles of reconstructed flow values for each year, expressing the uncertainty in the reconstruction. These non-parametric reconstructions have generally used the same set of tree-ring chronologies developed for Woodhouse et al. (2006) and Meko et al. (2007), along with a few updated chronologies. Gangopadhyay et al. (2009) employed K-nearest neighbor (K-NN) techniques to develop an ensemble of Lees Ferry annual streamflow traces. Bracken et al. (2016) used a hierarchical Bayesian nonhomogeneous hidden Markov model (NHMM) to develop reconstructions for a network of 20 Upper Basin gages, including Lees Ferry. Both sets of reconstructions extend back to the 15th century, with mean explained variance of $R^2 = 0.76$ (Gangopadhyay et al. 2009) and $R^2 =$ 0.83 (Bracken, Rajagopalan, and Woodhouse 2016), respectively, indicating overall skill similar to regression-based reconstructions.

The main strength of these approaches over linear regression is their explicit representation of uncertainty with more realistic confidence intervals, and in the case of Bayesian NHMM, the replication of observed spatial relationships among tributary gages. The resulting reconstructions themselves are similar in skill to those produced by regression approaches, and also show similar magnitudes for the extended dry and wet periods, clearly demonstrating the robustness of the overall hydroclimatic signal that emerges from the current set of tree-ring chronologies in this region (Table 10.1).

Most recently, Gangopadhyay et al. (2015) used a water balance model and the set of chronologies that had been used in Gangopadhyay et al. (2009) in

a K-NN approach to generate a suite of hydroclimatic reconstructions, including the Colorado River at Lees Ferry, back to 1404. In that case, the median correlation between the water year streamflow reconstructions (1906–1997) and the observed flow record was r = 0.63.

In addition to these reconstructions of the Colorado River at Lees Ferry, water year streamflow has been reconstructed for 30 other main stem and tributary gages throughout the Upper Basin, as well as 4 tributary gages in the Lower Basin, all in the Gila River basin. These reconstructions are listed in the <u>TreeFlow web resource</u> (CLIMAS and WWA n.d.), with links to the data and metadata.

Comparison of recent Lees Ferry reconstructions

The Lees Ferry streamflow reconstructions generated since 2006 (Woodhouse, Gray, and Meko 2006; Meko et al. 2007; Meko, Woodhouse, and Bigio 2017) have used the same or very similar sets of tree-ring chronologies as potential predictors of streamflow. Consequently, these regression-based reconstructions are quite similar (average correlation between reconstructions over common years: r = 0.88, ranging from r =0.76 to r = 0.96) but with some key differences that highlight the impact of choices made when reconstruction models were developed. These differences are mostly due to treatment of the autocorrelation that is found in the 'raw' tree-ring data and type of multiple linear regression modeling used.

Most obvious are the differences in explained variance (Table 10.1). The reconstructions, or portions of reconstructions, that extend farthest back in time have the lowest skill, as they are based on a much-reduced subset of the tree-ring chronologies—for example, the Meko et al. (2007) model that starts in 762, and the Meko et al. (2017) longest reconstruction. Putting these two aside, the explained variance of the other reconstructions ranges from $R^2 = 0.77$ to $R^2 = 0.84$.

Since the reconstructions listed in Table 10.1 used different calibration periods and different natural flow records for calibration, a more uniform comparison of the reconstructions can be made based on their correlations with the latest version of the Lees Ferry estimated natural flows (as of September 2018) over a common interval of time (1906–1997). In this comparison, the reconstructions with the highest correlations with flow are non-PCA regression reconstructions from Woodhouse et al. (2006) (Lees B, standard chronologies, r = 0.916) and Meko et al. (2017) (shorter more skillful version, r = 0.914), followed by the Lees A (residual chronologies, r = 0.895). The two that are most skillful are generated from standard chronologies, i.e., those with biological persistence retained, so that the series contain statistically significant lag-1 autocorrelations.

Treeflow



Link: https://www.treeflow .info/ Going beyond the strength of the relationships between reconstructed and estimated natural flows, an examination of basic statistical characteristics such as the minimum, maximum, and range coincides with what might be expected, given differences in explained variance. In other cases, the results provide some insights into modeling choices. Perhaps the most revealing comparison is with the lag-1 autocorrelation values, i.e., year-toyear persistence. In the observed flow record, this value is r = 0.235(significant at p = 0.02). The reconstructions based on residual chronologies, in which biological persistence was removed (Lees A and Lees C), as expected show autocorrelation values over the calibration period of r \approx 0. The two Meko et al. (2017) reconstructions have somewhat higher persistence (r = 0.338 and r = 0.379) than the observed natural flows, while Lees B (r = 0.221) and Lees 2007 (r = 0.243) appear to be the closest match to the persistence in the observed natural flows. Higher autocorrelation values will result in longer periods of drought being seen in the reconstructed flows. For example, the Meko et al. (2017) most-skillful reconstruction contains two 10-year, one 11-year, and one-15 year drought over the years 1416-2005, while the longest drought shown in Lees 2007 during this same period lasted only 8 years. (Drought is defined here as consecutive years below the observed average.)

There is no perfect reconstruction and trade-offs are unavoidable, the most obvious being between skill and length. But this comparison does suggest that the use of standard chronologies preserves important autocorrelation in the system, though more work is needed to determine what modeling choices beyond the type of chronology may better replicate the autocorrelation in the observed hydrology. Given this, any of the following recent reconstructions of Lees Ferry flow would be appropriate for water supply analysis and as inputs to system modeling; the fact that they show differences between them is reflective of the uncertainties inherent in any one reconstruction, as outlined in the next section.

- Lees B (Connie A. Woodhouse, Gray, and Meko 2006)
- Lees 2007 (Meko et al. 2007)
- Lees 2017, either model (Meko, Woodhouse, and Bigio 2017)
- Gangopadhyay et al. K-NN (Gangopadhyay et al. 2009)
- Bracken et al. NHMM (Bracken, Rajagopalan, and Woodhouse 2016)

Of these reconstructions, Lees 2007 has seen the most use in recent watersupply analyses for the basin, including those supporting the 2007 Interim Guidelines (Appendix N; Reclamation 2007b) and in the Basin Study (Reclamation 2012b). Lees-B was used in the initial analyses performed for the Draft EIS for the 2007 Interim Guidelines.

SPOTLIGHT



Megadroughts: Past occurrences and future risk

The term *megadrought* was first used by Woodhouse and Overpeck (1998) to refer to droughts, as documented by paleoclimatic data, that lasted longer than any that occurred in the period of instrumental data across the central and western U.S. The term was then highlighted in Stahle et al.'s paper, "Tree-Ring Data Document 16th Century Megadrought of North America" (Stahle et al. 2000), and has been widely used since.

A megadrought is most often defined as a drought over a given area or for a spatial extent that is as severe as, but longer than, any in the 20th century (e.g., Cook 2004; Ault and St. George 2018). The definition may include a more specific interval, such as 20–40 years (Herweijer et al. 2007), longer than 35 years (Ault and St. George 2018), or include any droughts that exceed both the duration and severity of 20th century droughts (Stahle et al. 2007). While many droughts during the pre-instrumental (pre-1900) period have been identified as megadroughts, the most well-known are those of the medieval period (~850–1300), which extended across western North America, including the Colorado River Basin (Cook 2004; Meko et al. 2007). In the Upper Basin, the most notable megadrought occurred during the mid-1100s, with 13 consecutive years of below-average reconstructed flow at Lees Ferry, and the driest 25-year period (1130–1154), averaging less than 84% of the observed period average flow for 1906–2004 (Meko et al. 2007). Figure 10.4 shows the mid-1100s megadrought and three others that occurred between 800 and 1600.

Tropical Pacific sea surface temperature (SST) variability, and specifically, persistent cool anomalies, similar to La Niña events, has been suggested as the primary causal mechanism for the medieval-era megadroughts, with a possible role for SSTs in the Atlantic (Seager et al. 2008). Studies using GCMs that show megadrought behavior in pre-20th century simulations strongly suggest that internal climate variability alone has been responsible for these droughts (Coats et al. 2015). The medieval period of more frequent and persistent droughts does not appear to have been accompanied by similarly persistently cool tropical Pacific SSTs, suggesting a mean shift did not occur over this period, and that other modes of climate variability also played a role (Coats et al. 2016).

What we know about the causes of megadroughts suggests that events like the persistent droughts of the medieval period could occur in the future due to natural climate variability alone. Recurrences of such droughts would produce even lower flows than shown in the reconstructions due to the additional impact of warmer conditions (Woodhouse et al. 2010). For example, Udall and Overpeck (2017) concluded that a recurrence of the lowest 25-year period in the Lees 2007 Colorado River flow reconstruction, which had flows of 84% of average, would, in a warmer future, have flows of 78% of average under a 1°C (1.8°F) warming and 65% of average under a 3°C (5.4°F) warming, assuming a mid-range temperature sensitivity of basin runoff.

A number of studies have employed both paleoclimatic reconstructions of drought and output from multiple global climate models to estimate the risk of drought across the southwestern U.S., including the basin, over the next century. Cook et al. (2015) found that drought risk across the U.S. Southwest and Central Plains is likely to surpass even the driest centuries of the medieval period, under both moderate-emissions (RCP4.5) and high-emissions scenarios (RCP8.5). In the Southwest, the risk of decadal-scale megadrought is estimated to be at least 80%, the risk of a 35-year megadrought from 20-50%, and the risk of a 50-year megadrought under the highest emissions scenario is 5-10% (Ault et al. 2014). The importance of warming temperatures in this region is highlighted by Ault et al. (2016), who found that megadrought risk increased to above 90% by the end of the 21st century, even without changes in precipitation. This importance of warming temperatures with regard to reduction in flow was underscored by the findings of Udall and Overpeck (2017) for the Colorado River.

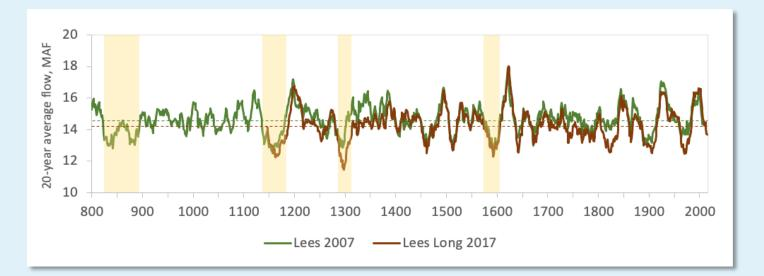


Figure 10.4

Comparison of the reconstructed annual flows, with a 20-year running average, for the Colorado River at Lees Ferry from Meko et al. (2007) ('Lees 2007') and Meko et al. (2017) ('Lees Long 2017'; long version). Four megadroughts are highlighted in yellow, the first three of which occurred during the medieval period: 1) one in the 9th century, 2) one in the 12th century, 3) one in the late 13th and early 14th century, and 4) one in the late 16th century. Other paleoclimate reconstructions indicate that the impacts of these four megadroughts extended throughout much of western North America.

10.3 Sources of uncertainty in tree-ring reconstructions

Because tree rings are imperfect proxies for streamflow, there are inevitable uncertainties in the reconstructions. Additional uncertainties arise from the choices made during the handling of the tree-ring data and the reconstruction model. A more detailed overview of the sources of reconstruction uncertainty can be found in Meko and Woodhouse (2011). The factors that lead to differences and uncertainty include:

- Noise in the trees' recording of hydroclimatic conditions (signal)
- The selection of the tree-ring chronologies to use in the pool of candidate predictors
- The processing of those chronologies (detrending method; residual vs. standard chronology)
- The selection of the naturalized streamflow record used in the calibration
- The length of the calibration period
- The choice of statistical model used for calibration
- The choice of calibration/validation scheme

Metrics of error such as RMSE quantify the uncertainty for an individual reconstruction related to the imperfect calibration fit between the modeled flow and the observed flow, and allow one to construct confidence intervals around the reconstruction. But RMSE and resulting confidence intervals do not capture the uncertainties related to the data handling and modeling choices above. The overall effect of these uncertainties is better illustrated by the differences between the various Lees Ferry reconstructions (Table 10.1, Figure 10.3).

While the Colorado River streamflow reconstructions have some of the most robust calibration/verification statistics of any tree-ring reconstructions of hydroclimate, 20% or more of the variance in the gage record remains unexplained. Linear regression modeling, used for most of the reconstructions in Table 10.1, tends to compress the range of the input data, so that extreme low-flow values are typically overestimated by the model, and extreme high-flow values are typically underestimated. Consequently, the reconstructed values for drought years can be interpreted as conservative estimates of actual streamflows in most cases.

10.4 Value and application of paleohydrology in water supply analyses

Reconstructions of Colorado River streamflow extend the gaged record up to 1200 years into the past and document a broader range of hydrologic variability and extremes than are contained in the relatively short observed records. They indicate, for example, that drought events far more persistent than any observed over the instrumental period have occurred under natural climate variability alone; that is, without significant human influence on the climate (Meko et al. 2007). The reconstructions also clearly document that the hydroclimate of the basin has been non-stationary; the mean and variability are not constant from one century to the next. While climate change will be a major driver of non-stationarity in hydrology in the future (Milly et al. 2008), the reconstructions provide abundant evidence of time periods with statistical characteristics quite different from those of the 20th century.

One example is the 12th century, which was characterized by multiple runs of below-average flow for the Colorado River at Lees Ferry, including a nearly 60-year period (1110–1170) with only 12 years of above-average flow (Meko et al. 2007). The reconstructed flows for the 12th century had lower mean flow, a smaller range of flow values, and a much higher persistence (r = 0.55 vs. r = 0.26; see Chapter 2) compared to the reconstructed flows for the 20th century. This type of non-stationarity is also seen in wavelet spectra that show changes in the multidecadal variability in reconstructed streamflow over the past six centuries (Woodhouse, Gray, and Meko 2006).

Because of their multi-century to millennial length, reconstructions of streamflow also document variability at time scales longer than what can be discerned from the instrumental record. Time-series analysis reveals a multidecadal peak signal in Colorado River flow at about 50–60 years, suggesting a phasing of wet and dry periods at this interval, although the strength of this phasing varies over time, and it is not clearly associated with a defined climate oscillation such as the AMO or PDO (Woodhouse, Gray, and Meko 2006; Meko, Woodhouse, and Bigio 2017). Such expressions of multi-decadal variability cannot be detected using observed records, given their limited length.

Also due to their extended length, reconstructions contain extremes that may not be represented in the shorter instrumental period, and allow an assessment of events experienced in the observed record in a centurieslong context. Upper Basin reconstructions have documented the unusualness of the high-flow period of the early 20th century as well as droughts more severe than any that occurred in the 20th century. While the ongoing 21st century drought may eventually match the persistence of the longest droughts of the past eight centuries, the medieval period (~850– 1300) stands out as an interval of frequent persistent droughts, with multiple runs of eight to ten years of consecutively below average flows. Persistent drought in the 12th century is especially notable, as mentioned above. Statistical analysis suggests that the worst 25-year period of drought in the 12th century—with a mean flow of 84% of the 1906–2004 observed average or less (Meko et al. 2007)—has a probability of occurring once every six centuries (p \approx 0.17, based on 1906–2009 flows) (Meko, Woodhouse, and Morino 2012). On the other extreme, the early 20th century pluvial (1905– 1930) has been found to be one of the wettest, if not the wettest multidecadal period in the last 500 years (Woodhouse et al. 2005; Cook, Seager, and Miller 2011) to 1000 years (Cook 2004) across the western U.S., including the upper Colorado River Basin.

The information from the reconstructions of past flow has been useful for providing context for the assessment of observed and GCM-based hydrology (Reclamation 2007c; 2012e). While the record of the past is unlikely to be replicated in the future, the paleohydrology records contain important information about the range of natural variability that has occurred in the past, and thus could occur again. This perspective is especially critical since GCMs do not appear to simulate the full magnitude of decadal to century-scale variability as reflected in long proxy records, including the Colorado River reconstructions (Ault et al. 2013; Woodhouse, Gray, and Meko 2006). The GCMs also appear to underestimate the risk of persistent severe droughts, such as those of the 12th century (Ault et al. 2014). The reconstructions of past streamflow can be particularly valuable in cases where climate models are not very informative or well accepted by practitioners.

Applications in Reclamation-led planning studies

Reclamation first used tree-ring based reconstructions of Colorado River flow in analyses to support the 2007 Interim Guidelines; the analyses based on reconstructed flows were included in Appendix N of the Final EIS (Reclamation 2007b). The reconstructed flow values were used to test the sensitivity of the modeled system in Reclamation's Colorado River Simulation System (CRSS) to a broader range of hydrologic conditions than allowed by the observed hydrology alone. CRSS runs on monthly time steps and requires input for 29 inflow points in the basin (see Chapter 3), while the tree-ring reconstruction that was chosen (Lees 2007), like all such reconstructions, has annual values for a single river location (Lees Ferry). This is a common challenge in using tree-ring reconstructions in water resources planning: system models usually require spatial and temporal inputs at finer resolutions than provided by the annual flow reconstruction. Thus, spatial and temporal disaggregation was a key part of the two methods used by Reclamation to develop CRSS-ingestible hydrologic traces from the (Meko et al. 2007) reconstruction.

The first method, called Direct Paleo or Paleo Resampled, uses the sequences of flow magnitudes directly from Lees 2007. A K-NN approach is used to first disaggregate the annual reconstruction series for Lees Ferry into monthly data by effectively replacing each reconstructed flow value at Lees Ferry (e.g., 1258) with a year and associated monthly values from the observed natural flow record (e.g., 1954) that is sampled from a small set of

"nearest neighbors" to that reconstructed flow value. Then the resulting simulated Lees Ferry monthly flows are disaggregated spatially to all 20 inflow points in the Upper Basin, with the monthly flows at the 9 inflow points in the Lower Basin being taken from the analog year's observed values (Prairie et al. 2006; 2007). These disaggregated flows (1244 years of monthly flows at 29 sites) are then resampled using the Index Sequential Method (ISM; Chapter 9), generating 1244 unique traces of 53 years in length. Since ISM sequentially block-bootstraps the streamflow data, the generated traces at Lees Ferry consist of the same annual flow magnitudes and sequences as seen in the Lees 2007 reconstruction, with the exception of the 4% of the traces that "wrap" the beginning around to the end of the reconstruction.

The second method, Non-Parametric Paleo Conditioning, reflects the rich variety of flow sequences in the reconstructed flow record (Lees 2007) but constrains the annual values to the range of annual flow magnitudes seen in the observed flow record. The state-transition probabilities—the likelihood that a high-flow year will be followed by a low-flow year, and vice-versa—are extracted from the streamflow reconstruction and then are used to conditionally resample the Lees Ferry observed flows, repeatedly, generating 125 unique traces of 53 years (Reclamation 2007b; 2012e; Prairie et al. 2008; Rajagopalan et al. 2009). The resulting paleo-conditioned Lees Ferry flows are then spatially and temporally disaggregated to monthly inflows at all 29 CRSS inflow points as described above.

Both sets of paleohydrology-informed flow traces, when run through CRSS, showed a higher risk of undesirable system outcomes by the end of the planning period than the flow traces using the observed hydrology (Reclamation 2007b). For example, under the Direct Paleo traces that included the severe and sustained drought in the 1100s, the levels of Lake Powell and Lake Mead declined to levels below their hydropower pools, and in the case of Lake Mead, to dead pool (Figure 10.5). This finding illustrates the value of tree-ring paleohydrology in developing water-supply scenarios that are more stressful than the observed hydrology, and are physically plausible because they are anchored in past hydroclimatic behavior.

In the Basin Study, the same two sets of paleohydrology-informed flow traces were again used as water supply scenarios in CRSS, along with multiple demand and management scenarios, to evaluate system vulnerability and resilience (Reclamation 2012e). A key difference between the Interim Guidelines EIS analyses in 2007 and the Basin Study analyses in 2012 was that the paleohydrologic traces were integral to the main analyses and findings of the Basin Study, rather than being offered as supplementary material in an appendix. Another difference was that, in the Basin Study, the system outcomes under the paleohydrologic traces were compared to outcomes under traces informed by global climate models (Chapter 11), as well as by the observed hydrology.

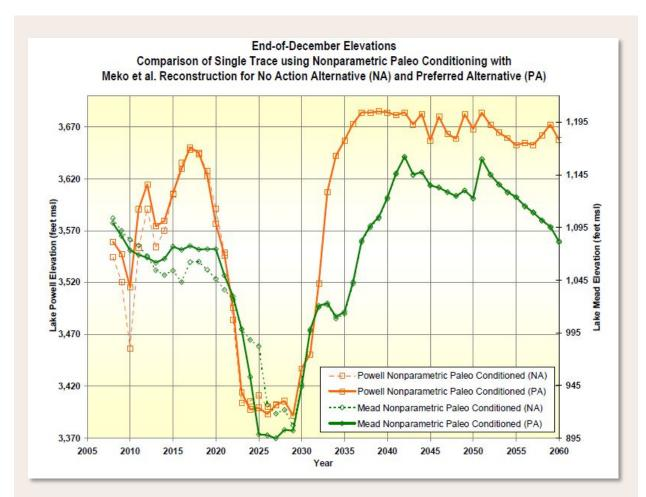


Figure 10.5

Example of the use of paleohydrology-informed flow traces to evaluate Colorado River system vulnerability under plausible hydroclimate futures. Here, Lake Powell elevations for a 53-year period are modeled using synthetic "Paleo Conditioned" flow traces run through the CRSS model under two management scenarios: the No-action Alternative (NA), and the Preferred Alternative (PA), from the 2007 Interim Guidelines Final EIS. The flow traces are based on wet-dry transition information from the Meko et al. (2007) tree-ring reconstruction of Lees Ferry. The drought that occurs in these two scenarios from roughly 2020–2030 does not correspond to a particular reconstructed paleodrought, but is consistent with the statistical characteristics of paleodroughts. (Source: Reclamation 2007b).

Other applications by basin water agencies

Tree-ring reconstructions of streamflow for Lees Ferry and other gages in the basin have been used by several water agencies in diverse applications over the last few decades. These include, most notably, the California Department of Water Resources, Denver Water, and the Salt River Project, who have all funded the development of new tree-ring chronologies, including new field collections, in addition to new streamflow reconstructions for gages critical to water supplies. Some of these applications, as in the Reclamation analyses, have used reconstructed flows as inputs to water system models to assess system response and sensitivity to extreme events and sequences of flow years that are not represented in the instrumental data records (Rice, Woodhouse, and Lukas 2009). Other agencies have conducted analyses outside of system models to place recent drought events in a long-term context, assess risk of recurrence, and evaluate worst-case scenarios for planning (Woodhouse and Lukas 2006; Meko and Woodhouse 2011; Meko, Woodhouse, and Morino 2012). The reconstructions have also been used to provide a general awareness of the range of hydroclimatic conditions possible, including the frequency and duration of droughts, in communications with boards, elected officials, customers, and the general public (Rice, Woodhouse, and Lukas 2009).

10.5 Tree-ring reconstructions of other hydroclimate variables

Besides annual streamflow, several other hydroclimate variables have been reconstructed for the upper Colorado River Basin. The moisture-limited tree-ring chronologies in and near the basin are largely sensitive to precipitation that falls between the autumn prior to the growing season and the early part of the growing season. The specific window of months to which tree growth is most sensitive varies with species and to some extent, site characteristics (Woodhouse and Pederson 2018). Consequently, it is feasible to reconstruct seasonal moisture variables such as cool-season precipitation and April 1 SWE, for specific regions or sub-basins, as well as for the entire basin (Woodhouse 2003; Gray et al. 2004; MacDonald and Tingstad 2007; Pederson et al. 2011; Woodhouse and Pederson 2018).

The network of existing tree-ring chronologies has also been used for:

- Reconstructing climate and climate-related indices that, like streamflow, reflect an integrative response to hydroclimate, such as annual soil moisture (Anderson, Tootle, and Grissino-Mayer 2012) and the summer Palmer Drought Severity Index (Cook et al. 2004, 2007, 2010)
- Reconstructing a full suite of water-balance variables (e.g., potential evapotranspiration, actual evapotranspiration, SWE, soil moisture storage, and runoff), though with varying degrees of robustness (Gangopadhyay, McCabe, and Woodhouse 2015)
- Developing independent (with respect to chronologies) reconstructions of water-year streamflow and cool-season precipitation to estimate runoff efficiency in the Upper Basin (Woodhouse and Pederson 2018)

Tree-ring reconstructions have also been used to explore the variation in large-scale influences on basin climate and hydrology over past centuries, including El Niño-Southern Oscillation (ENSO; Chapter 2). With several reconstructions of ENSO variability available from tree rings and other proxy data (e.g., Braganza et al. 2009; Gergis et al. 2006), it is tempting to investigate long-term relationships between basin hydroclimate and ENSO. However, as described in Chapter 2, the ENSO influence on Upper Basin streamflow is generally weak. More problematically, there are large differences between the reconstructions of ENSO themselves, adding an additional layer of uncertainty to this type of analysis (Wilson et al. 2010). Similarly, a number of paleo-reconstructions of Pacific Decadal Oscillation (PDO) have been generated (Biondi, Gershunov, and Cayan 2001; D'Arrigo, Villalba, and Wiles 2001; Gedalof, Mantua, and Peterson 2002; MacDonald and Case 2005). While these reconstructions show a great deal of consistency during the post-1900 calibration period, they greatly diverge prior to the 20th century, suggesting that the PDO itself may be unstable over space and time (Wise 2015), or that the teleconnected influences on western North America climate are unstable.

10.6 Blending paleohydrology and climate change information

The record of past hydroclimatic variability will not be exactly replicated in the future because of the large random component of natural variability, as well as the unprecedented impacts of human activities on climate. While the modes and expressions of natural variability as documented in the reconstructions may be significantly altered by future human-caused climate forcing, there has been very little research to examine such potential changes. Thus, in the absence of evidence to the contrary, it is safer to assume that these modes and expressions of variability will continue. As far as we know, there is no reason that an event such as the severe and sustained drought of the mid-1100s could not occur in the future.

As noted above, the main value of the tree-ring reconstructions is in their broader and richer sequences of wet and dry years, compared to the instrumental record. This information can be combined with the most robust aspects of climate projections from GCMs (i.e., future warming) to develop plausible scenarios for future hydrology. There have been several past and ongoing efforts to blend paleohydrology and climate-change information.

Brekke et al. (2009) explored ways to represent information in both climate projections and paleoclimate data (in this case, runoff statistics) to inform water supply planning assumptions, using the Gunnison River as one of two test cases. Gray and McCabe (2010) demonstrated an approach that used a water-balance model to blend long-term precipitation variability with warming temperatures to produce projections of streamflow and drought for the upper Yellowstone River in Montana. In the Colorado River Water Availability Study (CWCB 2012), projected temperature changes and precipitation changes from GCMs were used in a hydrologic model (VIC; Chapter 6) to alter historical flow values, which were then re-sequenced into synthetic flow traces using information from the Meko et al. (2007) Lees Ferry reconstruction and Reclamation's "paleo-conditioning" method as described earlier. An ongoing project funded by the DOI Southwest Climate Adaptation Science Center includes the development of an approach that blends tree-ring reconstructed basin cool-season precipitation with warmer temperatures consistent with GCM projections. The approach uses synthetic temperature series elevated by 2° to 4°C, or incorporating a warming trend, to generate streamflow using the McCabe and Wolock (2011) water-balance model.

10.7 Challenges and opportunities

Tree-ring paleohydrology is a relatively mature science, with a 75-year history, and the recent reconstructions of Colorado River (Lees Ferry) streamflow collectively provide a very robust view of pre-1900 hydrologic variability from interannual to century time scales. There are unlikely to be significant future improvements in the already high skill of these reconstructions. But there is more work to be done to refine the application of the reconstructions in water-supply planning, including establishing a stronger conceptual and practical basis for merging the reconstructions with future projections of streamflow.

Challenge: Updating chronologies and reconstructions

At present, only seven tree-ring site chronologies in the Upper Basin extend beyond 2005, so current streamflow reconstructions do not have the benefit of full calibration against the early 21st century dry period. Additionally, Reclamation's ongoing revisions of natural flow estimates (Chapter 5) may, cumulatively, substantially revise the target hydrology for tree-ring flow reconstructions.

Opportunities

- Develop new or updated tree-ring site chronologies that the can be included in the calibration of any forthcoming streamflow reconstructions.
- Consider recalibration of, as well as assessment of the sensitivity of, the tree-ring flow reconstructions to the revised natural flows.

• Generate new, targeted reconstructions for the key water supply regions of the Upper Basin like the ongoing project funded by the USGS Southwest Climate Adaptation Science Center, in collaboration with basin water managers.

Challenge: Blending paleo with climate projections

Key to applications of paleohydrology to future climate scenarios is understanding how modes of natural variability itself will change over the coming decades. It is unclear which methods of blending paleohydrology data and climate projections have the most robust physical foundation, and more work is needed to examine the issue of persistence in streamflow reconstructions and to determine its source.

Opportunity

• Develop plausible scenarios and characteristics of future basin drought over the next several decades through integration of paleohydrology data and climate projections. Some of this work is underway, as described above.

Challenge: Reconstructions of temperature

Existing tree-ring reconstructions of annual and growing-season temperature for the basin are not nearly as skillful as reconstructions of precipitation and streamflow, limiting our ability to tease apart the drivers of past low-flow periods and place the recent warming trend in context.

Opportunity

• Renew efforts to develop a robust reconstruction of past basin temperatures, building on current investigations using bristlecone pine, plus updating and re-measuring other collections of trees that are limited in growth by temperature.

References

Abatzoglou, John T. 2013. "Development of Gridded Surface Meteorological Data for Ecological Applications and Modelling." *International Journal of Climatology* 33 (1): 121–31. https://doi.org/10.1002/joc.3413.

- Abatzoglou, John T., and Timothy J. Brown. 2012. "A Comparison of Statistical Downscaling Methods Suited for Wildfire Applications." International Journal of Climatology 32 (5): 772–80. https://doi.org/10.1002/joc.2312.
- Adam, Jennifer C., and Dennis P. Lettenmaier. 2003. "Adjustment of Global Gridded Precipitation for Systematic Bias." Journal of Geophysical Research: Atmospheres 108 (D9): n/a-n/a. https://doi.org/10.1029/2002JD002499.
- Adams, David K., and Andrew C. Comrie. 1997. "The North American Monsoon." Bulletin of the American Meteorological Society, 2197–2213. https://doi.org/10.1175/1520-0477(1997)078<2197:TNAM>2.0.CO;2.
- Adams, Thomas E., III, and Randel Dymond. 2018. "Evaluation and Benchmarking of Operational Short-Range Ensemble Mean and Median Streamflow Forecasts for the Ohio River Basin." Journal of Hydrometeorology 19 (10): 1689–1706. https://doi.org/10.1175/JHM-D-18-0102.1.
- Albano, Christine M., Michael D. Dettinger, Maureen I. McCarthy, Kevin D. Schaller, Toby L. Welborn, and Dale A. Cox. 2016. "Application of an Extreme Winter Storm Scenario to Identify Vulnerabilities, Mitigation Options, and Science Needs in the Sierra Nevada Mountains, USA." Natural Hazards 80 (2): 879–900. https://doi.org/10.1007/s11069-015-2003-4.
- Albers, John R., and Matthew Newman. 2019. "A Priori Identification of Skillful Extratropical Subseasonal Forecasts." Geophysical Research Letters 46 (21): 12527–36. https://doi.org/10.1029/2019GL085270.
- Alder, Jay R., and Steven W. Hostetler. 2019. "The Dependence of Hydroclimate Projections in Snow-Dominated Regions of the Western United States on the Choice of Statistically Downscaled Climate Data." Water Resources Research 55 (3): 2279–2300. https://doi.org/10.1029/2018WR023458.
- Alder, Jay R., and Steven W. Hostetler. 2015. "Web Based Visualization of Large Climate Data Sets." Environmental Modelling & Software 68 (June): 175–80. https://doi.org/10.1016/j.envsoft.2015.02.016.
- Allaby, Michael. 2008. A Dictionary of Earth Sciences. Oxford University Press. https://www.oxfordreference.com/view/10.1093/acref/9780199211944.001.0001/acref-9780199211944.
- Allen, Richard G., L. S. Pereira, Dirk Raes, and Martin Smith. 1998. Crop Evapotranspiration: Guidelines for Computing Crop Water Requirements. FAO Irrigation and Drainage Paper 56. Rome: Food and Agriculture Organization of the United Nations.
- Allen, Richard G., Masahiro Tasumi, and Ricardo Trezza. 2007. "Satellite-Based Energy Balance for Mapping Evapotranspiration with Internalized Calibration (METRIC)—Model." Journal of Irrigation and Drainage Engineering 133 (4): 380–94. https://doi.org/10.1061/(ASCE)0733-9437(2007)133:4(380).
- Alley, William M., and Leonard F. Konikow. 2015. "Bringing GRACE Down to Earth." Groundwater 53 (6): castle. https://doi.org/10.1111/gwat.12379.
- Amatya, Devendra M., Suat Irmak, Prasanna Gowda, Ge Sun, Jami E. Nettles, and Kyle R. Douglas-Mankin. 2016. "Ecosystem Evapotranspiration: Challenges in Measurements, Estimates, and Modeling." Transactions of the ASABE 59 (2): 555–60. https://doi.org/10.13031/trans.59.11808.

- Anderson, Brian Trail. 2011. "Spatial Distribution and Evolution of a Seasonal Snowpack in Complex Terrain: An Evaluation of the SNODAS Modeling Product." PhD Dissertation, Boise State University.
- Anderson, Eric A. 1973. "National Weather Service River Forecast System-Snow Accumulation and Ablation Model." NWS HYDRO-17. NOAA Technical Memorandum.

Anderson, M. G., and T. P. Burt. 1985. Hydrological Forecasting. https://www.osti.gov/biblio/6271151.

- Anderson, Martha C., Christopher Hain, Brian Wardlow, Agustin Pimstein, John R. Mecikalski, and William P. Kustas. 2011. "Evaluation of Drought Indices Based on Thermal Remote Sensing of Evapotranspiration over the Continental United States." Journal of Climate 24 (8): 2025–44. https://doi.org/10.1175/2010JCLI3812.1.
- Anderson, Martha C., J. M. Norman, G. R. Diak, William P. Kustas, and John R. Mecikalski. 1997. "A Two-Source Time-Integrated Model for Estimating Surface Fluxes Using Thermal Infrared Remote Sensing." Remote Sensing of Environment 60 (2): 195–216. https://doi.org/10.1016/S0034-4257(96)00215-5.
- Anderson, Richard M., Victor I. Koren, and Seann M. Reed. 2006. "Using SSURGO Data to Improve Sacramento Model a Priori Parameter Estimates." Journal of Hydrology 320 (1–2): 103–16. https://doi.org/10.1016/j.jhydrol.2005.07.020.
- Anderson, SallyRose, Glenn Tootle, and Henri Grissino-Mayer. 2012. "Reconstructions of Soil Moisture for the Upper Colorado River Basin Using Tree-Ring Chronologies." JAWRA Journal of the American Water Resources Association 48 (4): 849–58. https://doi.org/10.1111/j.1752-1688.2012.00651.x.
- Andreadis, Konstantinos M., Elizabeth A. Clark, Andrew W. Wood, Alan F. Hamlet, and Dennis P. Lettenmaier. 2005. "Twentieth-Century Drought in the Conterminous United States." Journal of Hydrometeorology 6 (6): 985–1001. https://doi.org/10.1175/JHM450.1.
- Ault, Toby R., Julia E. Cole, Jonathan T. Overpeck, Gregory T. Pederson, and David M. Meko. 2014. "Assessing the Risk of Persistent Drought Using Climate Model Simulations and Paleoclimate Data." Journal of Climate 27 (20): 7529–49. https://doi.org/10.1175/JCLI-D-12-00282.1.
- Ault, Toby R., Julia E. Cole, Jonathan T. Overpeck, Gregory T. Pederson, Scott St. George, Bette Otto-Bliesner, Connie A. Woodhouse, and Clara Deser. 2013. "The Continuum of Hydroclimate Variability in Western North America during the Last Millennium." Journal of Climate 26 (16): 5863–78. https://doi.org/10.1175/JCLI-D-11-00732.1.
- Ault, Toby R., Justin S. Mankin, Benjamin I. Cook, and Jason E. Smerdon. 2016. "Relative Impacts of Mitigation, Temperature, and Precipitation on 21st-Century Megadrought Risk in the American Southwest." Science Advances 2 (10): e1600873. https://doi.org/10.1126/sciadv.1600873.
- Ault, Toby R., and Scott St. George. 2018. "Unraveling the Mysteries of Megadrought." Physics Today 71 (8): 44–50. https://doi.org/10.1063/PT.3.3997.
- Baker, Sarah A. 2019. "Development of Sub-Seasonal to Seasonal Watershed-Scale Hydroclimate Forecast Techniques to Support Water Management." Dissertation, Boulder, CO: University of Colorado. https://search.proquest.com/openview/86480abe8a4f1b7c3f0bccc9bf5142ac/1?pqorigsite=gscholar&cbl=18750&diss=y.
- Baker, Sarah A., Andrew W. Wood, and Balaji Rajagopalan. 2019. "Developing Subseasonal to Seasonal Climate Forecast Products for Hydrology and Water Management." JAWRA Journal of the American Water Resources Association 55 (4): 1024–37. https://doi.org/10.1111/1752-1688.12746.
- Bardsley, Tim, Andrew W. Wood, Michael T. Hobbins, T. Kirkham, L. Briefer, J. Niermeyer, and S. Burian.
 2013. "Planning for an Uncertain Future: Climate Change Sensitivity Assessment toward
 Adaptation Planning for Public Water Supply." Earth Interactions 17: 1–26.

- Barnett, Tim P., and David W. Pierce. 2009. "Sustainable Water Deliveries from the Colorado River in a Changing Climate." Proceedings of the National Academy of Sciences 106 (18): 7334–38. https://doi.org/10.1073/pnas.0812762106.
- Barnett, Tim P., David W. Pierce, Hugo G. Hidalgo, Celine Bonfils, Benjamin D. Santer, Tapash Das, Govindasamy Bala, et al. 2008. "Human-Induced Changes in the Hydrology of the Western United States." Science 319 (5866): 1080–83. https://doi.org/10.1126/science.1152538.
- Barnhart, Theodore B., Noah P. Molotch, Ben Livneh, Adrian A. Harpold, John F. Knowles, and Dominik Schneider. 2016. "Snowmelt Rate Dictates Streamflow." Geophysical Research Letters 43 (15): 8006–16. https://doi.org/10.1002/2016GL069690.
- Barnston, Anthony G. 1994. "Linear Statistical Short-Term Climate Predictive Skill in the Northern Hemisphere." Journal of Climate 7: 1513–64. https://doi.org/10.1175/1520-0442(1994)007<1513:LSSTCP>2.0.CO;2.
- Barnston, Anthony G., Michael K. Tippett, Michelle L. L'Heureux, Shuhua Li, and David G. DeWitt. 2012. "Skill of Real-Time Seasonal ENSO Model Predictions during 2002–11: Is Our Capability Increasing?" Bulletin of the American Meteorological Society 93 (5): 631–51. https://doi.org/10.1175/BAMS-D-11-00111.1.
- Barnston, Anthony G., Michael K. Tippett, Meghana Ranganathan, and Michelle L. L'Heureux. 2017. "Deterministic Skill of ENSO Predictions from the North American Multimodel Ensemble." Climate Dynamics, March. https://doi.org/10.1007/s00382-017-3603-3.
- Barrett, Andrew P. 2003. "National Operational Hydrologic Remote Sensing Center SNOw Data Assimilation System (SNODAS) Products at NSIDC." 11. Special Report. National Snow and Ice Data Center (NSIDC).
- Barros, Ana Paula, and Dennis P. Lettenmaier. 1994. "Incorporation of an Evaporative Cooling Scheme into a Dynamic Model of Orographic Precipitation." Monthly Weather Review 122: 2777–83.
- Barry, R.G., and R.J. Chorley. 2010. Atmosphere, Weather and Climate. Routledge. https://books.google.com/books?id=heM0uAAACAAJ.
- Barsugli, Joseph J., Christopher J. Anderson, Joel B. Smith, and Jason M. Vogel. 2009. "Options for Improving Climate Modeling to Assist Water Utility Planning for Climate Change." Water Utility Climate Alliance.
- Barsugli, Joseph J., and Ben Livneh. 2018. "A Workshop on Understanding the Causes of the Historical Changes in Flow of the Colorado River." Workshop Report. Boulder, CO: NOAA Earth Systems Research Laboratory.
- Battaglin, William, Lauren Hay, and Steven L. Markstrom. 2011. "Simulating the Potential Effects of Climate Change in Two Colorado Basins and at Two Colorado Ski Areas." Earth Interactions 15 (22): 1–23. https://doi.org/10.1175/2011EI373.1.
- Bauer, Peter, Alan Thorpe, and Gilbert Brunet. 2015. "The Quiet Revolution of Numerical Weather Prediction." Nature 525 (7567): 47–55. https://doi.org/10.1038/nature14956.
- Becker, Emily, Huug M. Van den Dool, and Qin Zhang. 2014. "Predictability and Forecast Skill in NMME." Journal of Climate 27 (15): 5891–5906. https://doi.org/10.1175/JCLI-D-13-00597.1.
- Beckers, J. V. L., A. H. Weerts, E. Tijdeman, and E. Welles. 2016. "ENSO-Conditioned Weather Resampling Method for Seasonal Ensemble Streamflow Prediction." Hydrol. Earth Syst. Sci. 20 (8): 3277–87. https://doi.org/10.5194/hess-20-3277-2016.
- Behnke, Ruben, S. Vavrus, A. Allstadt, T. Albright, W. E. Thogmartin, and V. C. Radeloff. 2016.
 "Evaluation of Downscaled, Gridded Climate Data for the Conterminous United States."
 Ecological Applications 26 (5): 1338–51. https://doi.org/10.1002/15-1061.
- Behnke, Ruben, Steve Vavrus, Andrew Allstadt, Thomas Albright, W. E. Thogmartin, and V. C. Radeloff. 2016. "Evaluation of Downscaled, Gridded Climate Data for the Conterminous United States." Ecological Applications 26 (5): 1338–51. https://doi.org/10.1002/15-1061.

- Bellenger, H., E. Guilyardi, J. Leloup, M. Lengaigne, and J. Vialard. 2014. "ENSO Representation in Climate Models: From CMIP3 to CMIP5." Climate Dynamics 42 (7–8): 1999–2018. https://doi.org/10.1007/s00382-013-1783-z.
- Bender, Jens, Thomas Wahl, and Jürgen Jensen. 2014. "Multivariate Design in the Presence of Non-Stationarity." Journal of Hydrology 514 (June): 123–30. https://doi.org/10.1016/j.jhydrol.2014.04.017.
- Bender, Stacie, Paul Miller, Brent Bernard, and John Lhotak. 2014. "Use of Snow Data from Remote Sensing in Operational Streamflow Prediction." In , 11.
- Bergeron, Jean M., Mélanie Trudel, and Robert Leconte. 2016. "Combined Assimilation of Streamflow and Snow Water Equivalent for Mid-Term Ensemble Streamflow Forecasts in Snow-Dominated Regions." Hydrology and Earth System Sciences 20 (10): 4375–89. https://doi.org/10.5194/hess-20-4375-2016.
- Berghuijs, W. R., R. A. Woods, and M. Hrachowitz. 2014. "A Precipitation Shift from Snow towards Rain Leads to a Decrease in Streamflow." Nature Climate Change 4 (7): 583–86. https://doi.org/10.1038/nclimate2246.
- Best, M. J., G. Abramowitz, H. R. Johnson, A. J. Pitman, G. Balsamo, A. Boone, M. Cuntz, et al. 2015. "The Plumbing of Land Surface Models: Benchmarking Model Performance." Journal of Hydrometeorology 16 (3): 1425–42. https://doi.org/10.1175/JHM-D-14-0158.1.
- Beven, Keith J. 2002. "Towards an Alternative Blueprint for a Physically Based Digitally Simulated Hydrologic Response Modelling System." Hydrological Processes 16 (2): 189–206. https://doi.org/10.1002/hyp.343.
- . 2012. Rainfall-Runoff Modelling: The Primer. 2nd ed. Wiley-Blackwell.
- Beven, Keith J., and Hannah L. Cloke. 2012. "Comment on 'Hyperresolution Global Land Surface Modeling: Meeting a Grand Challenge for Monitoring Earth's Terrestrial Water' by Eric F. Wood et Al." Water Resources Research 48 (1). https://doi.org/10.1029/2011WR010982.
- Biddle, Suzanne Hardy. 2001. "Optimizing the TVA Reservoir System Using Riverware." In Bridging the Gap, 1–6. Proceedings. https://doi.org/10.1061/40569(2001)149.
- Biondi, Franco, Alexander Gershunov, and Daniel R. Cayan. 2001. "North Pacific Decadal Climate Variability since 1661." Journal of Climate 14 (1): 5–10. https://doi.org/10.1175/1520-0442(2001)014<0005:NPDCVS>2.0.CO;2.
- Bjerknes, J. 1966. "A Possible Response of the Atmospheric Hadley Circulation to Equatorial Anomalies of Ocean Temperature." Tellus 18 (4): 820–29. https://doi.org/10.1111/j.2153-3490.1966.tb00303.x.
- ———. 1969. "Atmospheric Teleconnections from the Equatorial Pacific." Monthly Weather Review 97: 163–72. https://doi.org/10.1175/1520-0493(1969)097<0163:ATFTEP>2.3.CO;2.
- Blanford, H. F. 1884. "On the Connexion of the Himalaya Snowfall with Dry Winds and Seasons of Drought in India." Proceedings of the Royal Society of London 37: 21.
- Blankenship, Clay B., Jonathan L. Case, William L. Crosson, and Bradley T. Zavodsky. 2018. "Correction of Forcing-Related Spatial Artifacts in a Land Surface Model by Satellite Soil Moisture Data Assimilation." IEEE Geoscience and Remote Sensing Letters 15 (4): 498–502. https://doi.org/10.1109/LGRS.2018.2805259.
- Bolinger, Rebecca A., Christian D. Kummerow, and Nolan J. Doesken. 2014. "Attribution and Characteristics of Wet and Dry Seasons in the Upper Colorado River Basin." Journal of Climate 27 (23): 8661–73. https://doi.org/10.1175/JCLI-D-13-00618.1.
- Bracken, Cameron W. 2011. "Seasonal to Inter-Annual Streamflow Simulation and Forecasting on the Upper Colorado River Basin and Implications for Water Resources Management." Boulder, CO: University of Colorado. https://www.colorado.edu/cadswes/sites/default/files/attachedfiles/bracken-ms_thesis-2011.pdf.

- Bracken, Cameron W., Balaji Rajagopalan, and Connie A. Woodhouse. 2016. "A Bayesian Hierarchical Nonhomogeneous Hidden Markov Model for Multisite Streamflow Reconstructions." Water Resources Research 52 (10): 7837–50. https://doi.org/10.1002/2016WR018887.
- Bradley, A. Allen, Mohamed Habib, and Stuart S. Schwartz. 2015. "Climate Index Weighting of Ensemble Streamflow Forecasts Using a Simple Bayesian Approach." Water Resources Research 51 (9): 7382–7400. https://doi.org/10.1002/2014WR016811.
- Bradley, R. S., H. F. Diaz, G. N. Kiladis, and J. K. Eischeid. 1987. "ENSO Signal in Continental Temperature and Precipitation Records." Nature 327 (6122): 497–501. https://doi.org/10.1038/327497a0.
- Braganza, Karl, Joëlle L. Gergis, Scott B. Power, James S. Risbey, and Anthony M. Fowler. 2009. "A Multiproxy Index of the El Niño–Southern Oscillation, A.D. 1525–1982." Journal of Geophysical Research 114 (D5). https://doi.org/10.1029/2008JD010896.
- Brahney, J., A. P. Ballantyne, C. Sievers, and J. C. Neff. 2013. "Increasing Ca2+ Deposition in the Western US: The Role of Mineral Aerosols." Aeolian Research 10 (September): 77–87. https://doi.org/10.1016/j.aeolia.2013.04.003.
- Bras, Rafael L., and Ignacio Rodríguez-Iturbe. 1985. Random Functions and Hydrology. Reading, Mass: Addison-Wesley.
- Breheny, Patrick. 2012. "Kernel Density Estimation." Slides, University of Kentucky, Lexington, October. https://web.as.uky.edu/statistics/users/pbreheny/621/F12/notes/10-18.pdf.
- Brekke, Levi D. 2009. "Long-Term Planning Hydrology Based on Various Blends of Instrumental Records, Paleoclimate, and Projected Climate Information." US Bureau of Reclamation. https://www.usbr.gov/research/projects/detail.cfm?id=6395.
- ———. 2011. "Addressing Climate Change in Long-Term Water Resources Planning and Management." CWTS-10-02. US Army Corps of Engineers Civil Works Technical Series. US Army Corps of Engineers. https://www.usbr.gov/climate/userneeds/docs/LTdoc.pdf.
- Brekke, Levi D., Michael D. Dettinger, Edwin P. Maurer, and Michael Anderson. 2008. "Significance of Model Credibility in Estimating Climate Projection Distributions for Regional Hydroclimatological Risk Assessments." Climatic Change 89 (3–4): 371–94. https://doi.org/10.1007/s10584-007-9388-3.
- Brekke, Levi D., Julie E. Kiang, J. Rolf Olsen, Roger S. Pulwarty, David A. Raff, D. Phil Turnipseed, RobertS. Webb, and Kathleen D. White. 2009. "Climate Change and Water Resources Management: AFederal Perspective." Circular 1331. Reston, Va: U.S. Geological Survey.
- Brown, Casey, and Robert L. Wilby. 2012. "An Alternate Approach to Assessing Climate Risks." Eos, Transactions American Geophysical Union 93 (41): 401–2. https://doi.org/10.1029/2012EO410001.
- Brown, David P., and Andrew C. Comrie. 2004. "A Winter Precipitation 'Dipole' in the Western United States Associated with Multidecadal ENSO Variability." Geophysical Research Letters 31 (9): n/an/a. https://doi.org/10.1029/2003GL018726.
- Brown, Tim, John D. Horel, Gregory D. McCurdy, and Matthew G. Fearson. 2011. "Report to the NWCG: What Is the Appropriate RAWS Network?" Program for Climate, Ecosystem and Fire Applications (CEFA) Report 1101. National Wildfire Coordinating Group. https://www.nwcg.gov/publications/1003.
- Bryant, Ann C., Thomas H. Painter, Jeffrey S. Deems, and Stacie M. Bender. 2013. "Impact of Dust Radiative Forcing in Snow on Accuracy of Operational Runoff Prediction in the Upper Colorado River Basin." Geophysical Research Letters 40 (15): 3945–49. https://doi.org/10.1002/grl.50773.
- CADSWES. 2018. "RiverWare Technical Documentation Version 7.4, Objects." http://riverware.org/PDF/RiverWare/documentation/Objects.pdf.

- California Dept. of Water Resources. 2016. "Description of Analytical Tools, Water Evaluation and Planning (WEAP)." https://water.ca.gov/LegacyFiles/waterplan/docs/tools/descriptions/WEAPdescription.pdf.
- ———. 2019. "WRIMS: Water Resource Integrated Modeling System." 2019. http://water.ca.gov/Library/Modeling-and-Analysis/Modeling-Platforms/Water-Resource-Integrated-Modeling-System.
- Carroll, Rosemary W. H., Lindsay A. Bearup, Wendy Brown, Wenming Dong, Markus Bill, and Kenneth H. Willlams. 2018. "Factors Controlling Seasonal Groundwater and Solute Flux from Snow-Dominated Basins." Hydrological Processes 32 (14): 2187–2202. https://doi.org/10.1002/hyp.13151.
- Castle, Stephanie L., Brian F. Thomas, John T. Reager, Matthew Rodell, Sean C. Swenson, and James S. Famiglietti. 2014. "Groundwater Depletion during Drought Threatens Future Water Security of the Colorado River Basin." Geophysical Research Letters 41 (16): 5904–11. https://doi.org/10.1002/2014GL061055.
- Cawthorne, Dylan. 2017. "2017 Colorado River Hydrology Research Symposium," 43.
- Cayan, Daniel R., Michael D. Dettinger, David W. Pierce, Tapash Das, Noah Knowles, F. Martin Ralph, and Edwin Sumargo. 2016. "Natural Variability Anthropogenic Climate Change and Impacts on Water Availability and Flood Extremes in the Western United States." In Water Policy and Planning in a Variable and Changing Climate. Drought and Water Crises. CRC Press. https://doi.org/10.1201/b19534.
- Cayan, Daniel R., Susan A. Kammerdiener, Michael D. Dettinger, Joseph M. Caprio, and David H. Peterson. 2001. "Changes in the Onset of Spring in the Western United States." Bulletin of the American Meteorological Society 82 (3): 399–416. https://doi.org/10.1175/1520-0477(2001)082<0399:CITOOS>2.3.CO;2.
- Cayan, Daniel R., Kelly T. Redmond, and Laurence G. Riddle. 1999. "ENSO and Hydrologic Extremes in the Western United States." Journal of Climate 12 (9): 2881–93. https://doi.org/10.1175/1520-0442(1999)012<2881:EAHEIT>2.0.CO;2.
- Chen, Xianyao, and John M. Wallace. 2016. "Orthogonal PDO and ENSO Indices." Journal of Climate 29 (10): 3883–92. https://doi.org/10.1175/JCLI-D-15-0684.1.
- Christensen, Niklas S., and Dennis P. Lettenmaier. 2007. "A Multimodel Ensemble Approach to Assessment of Climate Change Impacts on the Hydrology and Water Resources of the Colorado River Basin." Hydrol. Earth Syst. Sci., 18.
- Christensen, Niklas S., Andrew W. Wood, Nathalie Voisin, Dennis P. Lettenmaier, and Richard N. Palmer. 2004. "The Effects of Climate Change on the Hydrology and Water Resources of the Colorado River Basin." Climatic Change 62 (1–3): 337–63. https://doi.org/10.1023/B:CLIM.0000013684.13621.1f.
- Clark, Martyn P., Marc F. P. Bierkens, Luis Samaniego, Ross A. Woods, Remko Uijlenhoet, Katrina E. Bennett, Valentijn R. N. Pauwels, Xitian Cai, Andrew W. Wood, and Christa D. Peters-Lidard. 2017. "The Evolution of Process-Based Hydrologic Models: Historical Challenges and the Collective Quest for Physical Realism." Hydrology and Earth System Sciences 21 (7): 3427–40. https://doi.org/10.5194/hess-21-3427-2017.
- Clark, Martyn P., Subhrendu Gangopadhyay, Lauren E. Hay, Balaji Rajagopalan, and Robert Wilby. 2004. "The Schaake Shuffle: A Method for Reconstructing Space–Time Variability in Forecasted Precipitation and Temperature Fields." Journal of Hydrometeorology 5 (1): 243–62. https://doi.org/10.1175/1525-7541(2004)005<0243:TSSAMF>2.0.CO;2.
- Clark, Martyn P., and Lauren E. Hay. 2004. "Use of Medium-Range Numerical Weather Prediction Model Output to Produce Forecasts of Streamflow." Journal of Hydrometeorology 5 (15): 32. https://doi.org/doi:10.1175/1525-7541(2004)005<0015:UOMNWP>2.0.CO;2.

- Clark, Martyn P., Bart Nijssen, Jessica D. Lundquist, Dmitri Kavetski, David E. Rupp, Ross A. Woods, Jim E. Freer, et al. 2015. "A Unified Approach for Process-Based Hydrologic Modeling: 1. Modeling Concept." Water Resources Research 51 (4): 2498–2514. https://doi.org/10.1002/2015WR017198.
- Clark, Martyn P., and Andrew G. Slater. 2006. "Probabilistic Quantitative Precipitation Estimation in Complex Terrain." Journal of Hydrometeorology 7 (1): 3–22. https://doi.org/10.1175/JHM474.1.
- Clark, Martyn P., Robert L. Wilby, Ethan D. Gutmann, Julie A. Vano, Subhrendu Gangopadhyay, Andrew W. Wood, Hayley J. Fowler, Christel Prudhomme, Jeffrey R. Arnold, and Levi D. Brekke. 2016.
 "Characterizing Uncertainty of the Hydrologic Impacts of Climate Change." Current Climate Change Reports 2 (2): 55–64. https://doi.org/10.1007/s40641-016-0034-x.
- Clayton, Jordan, Steven Quiring, Tyson Ochsner, Michael Cosh, C. Baker, Trent Ford, John Bolten, and Molly Woloszyn. 2019. "Building a One-Stop Shop for Soil Moisture Information." Eos 100 (June). https://doi.org/10.1029/2019EO123631.
- CLIMAS and WWA. n.d. "TreeFlow Streamflow Reconstructions from Tree Rings." TreeFlow. Accessed June 27, 2019. https://www.treeflow.info/.
- Cloke, Hannah L., and Florian Pappenberger. 2009. "Ensemble Flood Forecasting: A Review." Journal of Hydrology 375 (3–4): 613–26. https://doi.org/10.1016/j.jhydrol.2009.06.005.
- Clow, David W. 2010. "Changes in the Timing of Snowmelt and Streamflow in Colorado: A Response to Recent Warming." Journal of Climate 23 (9): 2293–2306. https://doi.org/10.1175/2009JCLI2951.1.
- Clow, David W., Leora Nanus, Kristine L. Verdin, and Jeffrey Schmidt. 2012. "Evaluation of SNODAS Snow Depth and Snow Water Equivalent Estimates for the Colorado Rocky Mountains, USA: EVALUATION OF SNODAS." Hydrological Processes 26 (17): 2583–91. https://doi.org/10.1002/hyp.9385.
- Clow, David W., Mark W. Williams, and Paul F. Schuster. 2016. "Increasing Aeolian Dust Deposition to Snowpacks in the Rocky Mountains Inferred from Snowpack, Wet Deposition, and Aerosol Chemistry." Atmospheric Environment 146 (December): 183–94. https://doi.org/10.1016/j.atmosenv.2016.06.076.
- Coats, Sloan, Jason E. Smerdon, Benjamin I. Cook, and Richard Seager. 2015. "Are Simulated Megadroughts in the North American Southwest Forced?" Journal of Climate 28 (1): 124–42. https://doi.org/10.1175/JCLI-D-14-00071.1.
- Coats, Sloan, Jason E. Smerdon, Benjamin I. Cook, Richard Seager, Edward R. Cook, and K. J. Anchukaitis. 2016. "Internal Ocean-Atmosphere Variability Drives Megadroughts in Western North America." Geophysical Research Letters 43 (18): 9886–94. https://doi.org/10.1002/2016GL070105.
- "CoCoRaHS: Community Collaborative Rain, Hail & Snow Network." n.d. Accessed November 13, 2019. https://www.cocorahs.org/.
- Cohn, Timothy, Julie Kiang, and Robert Mason. 2013. "Estimating Discharge Measurement Uncertainty Using the Interpolated Variance Estimator." Journal of Hydraulic Engineering 139 (5): 502–10. https://doi.org/10.1061/(ASCE)HY.1943-7900.0000695.
- Colorado State University. 2017. "MODSIM-DSS." 2017. http://modsim.engr.colostate.edu/.
- Colorado State University. 2019. "CoAgMET." CoAgMET Colorado's Mesonet. 2019. https://coagmet.colostate.edu/.
- Colorado Water Conservation Board. 2012. "Colorado River Water Availability Study." Colorado Water Conservation Board.
 - http://cwcbweblink.state.co.us/WebLink/ElectronicFile.aspx?docid=158319&searchid=78f0eafa-0b8f-4d8a-9ff3-faf67cc82f52&dbid=0.

- Cook, Benjamin I., Toby R. Ault, and Jason E. Smerdon. 2015. "Unprecedented 21st Century Drought Risk in the American Southwest and Central Plains." Science Advances 1 (1): e1400082. https://doi.org/10.1126/sciadv.1400082.
- Cook, Benjamin I., Richard Seager, and Ron L. Miller. 2011. "On the Causes and Dynamics of the Early Twentieth-Century North American Pluvial." Journal of Climate 24 (19): 5043–60. https://doi.org/10.1175/2011JCLI4201.1.
- Cook, Edward R. 2004. "Long-Term Aridity Changes in the Western United States." Science 306 (5698): 1015–18. https://doi.org/10.1126/science.1102586.
- Cook, Edward R., and Leonardas Kairiūkštis, eds. 1990. Methods of Dendrochronology: Applications in the Environmental Science. Dordrecht, Netherlands; Boston: [S.I.]: Kluwer Academic Publishers; International Institute for Applied Systems Analysis.
- Cook, Edward R., Richard Seager, Mark A. Cane, and David W. Stahle. 2007. "North American Drought: Reconstructions, Causes, and Consequences." Earth-Science Reviews 81 (1–2): 93–134. https://doi.org/10.1016/j.earscirev.2006.12.002.
- Cook, Edward R., Richard Seager, Richard R. Heim, Russell S. Vose, Celine Herweijer, and Connie Woodhouse. 2010. "Megadroughts in North America: Placing IPCC Projections of Hydroclimatic Change in a Long-Term Palaeoclimate Context." Journal of Quaternary Science 25 (1): 48–61. https://doi.org/10.1002/jqs.1303.
- Cosgrove, Brian A. 2003. "Real-Time and Retrospective Forcing in the North American Land Data Assimilation System (NLDAS) Project." Journal of Geophysical Research 108 (D22). https://doi.org/10.1029/2002JD003118.
- Cowan, Michael S., R. Wayne Cheney, and Jeffrey C. Addiego. 1981. "An Executive Summary of the Colorado River Simulation System." Denver, Colorado: Reclamation.
- CWCB. 2012. "Colorado River Water Availability Study." Colorado Water Conservation Board. https://dnrweblink.state.co.us/cwcb/0/doc/158319/Electronic.aspx?searchid=78f0eafa-0b8f-4d8a-9ff3-faf67cc82f52.
- Daly, Christopher. 2006. "Guidelines for Assessing the Suitability of Spatial Climate Data Sets." International Journal of Climatology 26 (6): 707–21. https://doi.org/10.1002/joc.1322.
- Daly, Christopher, Wayne P. Gibson, George H. Taylor, Gregory L. Johnson, and Phillip Pasteris. 2002. "A Knowledge-Based Approach to the Statistical Mapping of Climate." Climate Research 22: 99–113. https://doi.org/10.3354/cr022099.
- Daly, Christopher, Michael Halbleib, Joseph I. Smith, Wayne P. Gibson, Matthew K. Doggett, George H. Taylor, Jan Curtis, and Phillip P. Pasteris. 2008. "Physiographically Sensitive Mapping of Climatological Temperature and Precipitation across the Conterminous United States." International Journal of Climatology 28 (15): 2031–64. https://doi.org/10.1002/joc.1688.
- Daly, Christopher, Ronald P. Neilson, and Donald L. Phillips. 1994. "A Statistical-Topographic Model for Mapping Climatological Precipitation over Mountainout Terrain." Journal of Applied Meteorology 33: 140–58.
- Daly, Christopher, Joseph I. Smith, and Keith V. Olson. 2015. "Mapping Atmospheric Moisture Climatologies across the Conterminous United States." Edited by Robert Guralnick. PLOS ONE 10 (10): e0141140. https://doi.org/10.1371/journal.pone.0141140.
- Daly, Christopher, George Taylor, and Wayne Gibson. 1997. "The PRISM Approach to Mapping Precipitation and Temperature." In Proceedings,10th AMS Conference on Applied Climatology, 20–23.
- D'Arrigo, Rosanne, R. Villalba, and G. Wiles. 2001. "Tree-Ring Estimates of Pacific Decadal Climate Variability." Climate Dynamics 18 (3–4): 219–24. https://doi.org/10.1007/s003820100177.
- Das, Tapash, David W. Pierce, Daniel R. Cayan, Julie A. Vano, and Dennis P. Lettenmaier. 2011. "The Importance of Warm Season Warming to Western U.S. Streamflow Changes." Geophysical Research Letters 38 (23): n/a-n/a. https://doi.org/10.1029/2011GL049660.

- Davis, Gary. 2007. "History of the NOAA Satellite Program." Journal of Applied Remote Sensing 1 (1): 012504. https://doi.org/10.1117/1.2642347.
- Dawson, Nicholas, Patrick Broxton, and Xubin Zeng. 2018. "Evaluation of Remotely Sensed Snow Water Equivalent and Snow Cover Extent over the Contiguous United States." Journal of Hydrometeorology 19 (11): 1777–91. https://doi.org/10.1175/JHM-D-18-0007.1.
- Day, Gerald N. 1985. "Extended Streamflow Forecasting Using NWSRFS." Journal of Water Resources Planning and Management 111 (2): 157–70. https://doi.org/10.1061/(ASCE)0733-9496(1985)111:2(157).
- DeChant, Caleb M., and Hamid Moradkhani. 2011a. "Radiance Data Assimilation for Operational Snow and Streamflow Forecasting." Advances in Water Resources 34 (3): 351–64. https://doi.org/10.1016/j.advwatres.2010.12.009.
- ———. 2011b. "Improving the Characterization of Initial Condition for Ensemble Streamflow Prediction Using Data Assimilation." Hydrology and Earth System Sciences 15 (11): 3399–3410. https://doi.org/10.5194/hess-15-3399-2011.
- Deems, Jeffrey S., and Alan F. Hamlet. 2010. "Historical Meteorological Driving Data Set," 13.
- Deems, Jeffrey S., Thomas H. Painter, Joseph J. Barsugli, Jayne Belnap, and Bradley Udall. 2013. "Combined Impacts of Current and Future Dust Deposition and Regional Warming on Colorado River Basin Snow Dynamics and Hydrology." Hydrology and Earth System Sciences 17 (11): 4401–13. https://doi.org/10.5194/hess-17-4401-2013.
- DelSole, Timothy, and Jagadish Shukla. 2009. "Artificial Skill Due to Predictor Screening." Journal of Climate 22 (2): 331–45. https://doi.org/10.1175/2008JCLI2414.1.
- Demargne, Julie, Mary Mullusky, Larry Lowe, James Coe, Kevin Werner, Brenda Alcorn, Lisa Holts, et al. 2009. "Towards Standard Verification Strategies For Operational Hydrologic Forecasting: Report of the NWS Hydrologic Forecast Verification Team." Silver Spring, Maryland. https://www.nws.noaa.gov/oh/rfcdev/docs/NWS-Hydrologic-Forecast-Verification-Team_Finalreport_Sep09.pdf.
- Demargne, Julie, Limin Wu, Satish K. Regonda, James D. Brown, Haksu Lee, Minxue He, Dong-Jun Seo, et al. 2014. "The Science of NOAA's Operational Hydrologic Ensemble Forecast Service."
 Bulletin of the American Meteorological Society 95 (1): 79–98. https://doi.org/10.1175/BAMS-D-12-00081.1.
- Deser, Clara, Reto Knutti, Susan Solomon, and Adam S. Phillips. 2012. "Communication of the Role of Natural Variability in Future North American Climate." Nature Climate Change 2 (11): 775–79. https://doi.org/10.1038/nclimate1562.
- Deser, Clara, Adam Phillips, Vincent Bourdette, and Haiyan Teng. 2012. "Uncertainty in Climate Change Projections: The Role of Internal Variability." Climate Dynamics 38 (3–4): 527–46. https://doi.org/10.1007/s00382-010-0977-x.
- DHI. 2019. "MIKE HYDRO Basin." February 2019. https://www.mikepoweredbydhi.com/products/mikehydro-basin.
- Diamond, Howard J., Thomas R. Karl, Michael A. Palecki, C. Bruce Baker, Jesse E. Bell, Ronald D. Leeper, David R. Easterling, et al. 2013. "U.S. Climate Reference Network After One Decade of Operations," 14.
- Dirmeyer, Paul A., and Subhadeep Halder. 2016. "Sensitivity of Numerical Weather Forecasts to Initial Soil Moisture Variations in CFSv2." Weather and Forecasting 31 (6): 1973–83. https://doi.org/10.1175/WAF-D-16-0049.1.
- Doesken, Nolan J., and Henry W. Reges. 2010. "The Value of the Citizen Weather Observer." Weatherwise 63 (6): 30–37.

- Dorigo, Wouter, Peter Oevelen, Wolfgang Wagner, Matthias Drusch, Susanne Mecklenburg, Alan Robock, and Thomas Jackson. 2011. "A New International Network for in Situ Soil Moisture Data." Eos, Transactions American Geophysical Union 92 (17): 141–42. https://doi.org/10.1029/2011EO170001.
- Duan, Qingyun, Soroosh Sorooshian, and Vijai K. Gupta. 1994. "Optimal Use of the SCE-UA Global Optimization Method for Calibrating Watershed Models." Journal of Hydrology 158 (3): 265–84. https://doi.org/10.1016/0022-1694(94)90057-4.
- Duniway, Michael C., Alix A. Pfennigwerth, Stephen E. Fick, Travis W. Nauman, Jayne Belnap, and Nichole N. Barger. 2019. "Wind Erosion and Dust from US Drylands: A Review of Causes, Consequences, and Solutions in a Changing World." Ecosphere 10 (3): e02650. https://doi.org/10.1002/ecs2.2650.
- Durre, Imke, Matthew J. Menne, Byron E. Gleason, Tamara G. Houston, and Russell S. Vose. 2010. "Comprehensive Automated Quality Assurance of Daily Surface Observations." Journal of Applied Meteorology and Climatology 49 (8): 1615–33. https://doi.org/10.1175/2010JAMC2375.1.
- Emerton, Rebecca E., Ervin Zsoter, Louise Arnal, Hannah L. Cloke, Davide Muraro, Christel Prudhomme, Elisabeth M. Stephens, Peter Salamon, and Florian Pappenberger. 2018. "Developing a Global Operational Seasonal Hydro-Meteorological Forecasting System: GloFAS-Seasonal v1.0." Geoscientific Model Development 11 (8): 3327–46. https://doi.org/10.5194/gmd-11-3327-2018.
- Erkyihun, Solomon Tassew, Balaji Rajagopalan, Edith Zagona, Upmanu Lall, and Kenneth Nowak. 2016. "Wavelet-Based Time Series Bootstrap Model for Multidecadal Streamflow Simulation Using Climate Indicators." Water Resources Research 52 (5): 4061–77. https://doi.org/10.1002/2016WR018696.
- Evan, Amato T. 2018. "A New Method to Characterize Changes in the Seasonal Cycle of Snowpack." Journal of Applied Meteorology and Climatology, December. https://doi.org/10.1175/JAMC-D-18-0150.1.
- Eyring, Veronika, Peter M. Cox, Gregory M. Flato, Peter J. Gleckler, Gab Abramowitz, Peter Caldwell, William D. Collins, et al. 2019. "Taking Climate Model Evaluation to the next Level." Nature Climate Change 9 (2): 102–10. https://doi.org/10.1038/s41558-018-0355-y.
- Fan, Y., Martyn P. Clark, D. M. Lawrence, S. Swenson, L. E. Band, S. L. Brantley, P. D. Brooks, et al. 2019.
 "Hillslope Hydrology in Global Change Research and Earth System Modeling." Water Resources Research 55 (2): 1737–72. https://doi.org/10.1029/2018WR023903.
- Federal Aviation Administration (FAA). 2019. "Surface Weather Observation Stations (ASOS/AWOS)." Surface Weather Observation Stations (ASOS/AWOS). 2019. https://www.faa.gov/air_traffic/weather/asos/.
- Ficklin, Darren L., Iris T. Stewart, and Edwin P. Maurer. 2013. "Climate Change Impacts on Streamflow and Subbasin-Scale Hydrology in the Upper Colorado River Basin." Edited by Vishal Shah. PLoS ONE 8 (8): e71297. https://doi.org/10.1371/journal.pone.0071297.
- Finch, J. W. 2001. "A Comparison between Measured and Modelled Open Water Evaporation from a Reservoir in South-East England." Hydrological Processes 15 (14): 2771–78. https://doi.org/10.1002/hyp.267.
- Flato, Gregory M., J. Marotzke, B. Abiodun, P. Braconnot, S. C. Chou, W. Collins, P. Cox, et al. 2013.
 "Evaluation of Climate Models." In Climate Change 2013: The Physical Science Basis.
 Contribution of Working Group I to the Fifth Assessment Report of the Intergovernmental Panel on Climate Change, edited by T. F. Stocker, D. Qin, G.-K. Plattner, M. Tignor, S. K. Allen, J. Doschung, A. Nauels, Y. Xia, V. Bex, and P. M. Midgley, 741–882. Cambridge, UK: Cambridge University Press. https://doi.org/10.1017/CBO9781107415324.020.

- Fleming, Sean W., and Angus G. Goodbody. 2019. "A Machine Learning Metasystem for Robust Probabilistic Nonlinear Regression-Based Forecasting of Seasonal Water Availability in the US West." IEEE Access 7: 119943–64. https://doi.org/10.1109/ACCESS.2019.2936989.
- Flossmann, Andrea I., Michael Manton, Ali Abshaev, Roelof Bruintjes, Masataka Murakami, Thara Prabhakaran, and Zhanyu Yao. 2019. "Review of Advances in Precipitation Enhancement Research." Bulletin of the American Meteorological Society 100 (8): 1465–80. https://doi.org/10.1175/BAMS-D-18-0160.1.
- Foster, Lauren M., Lindsay A. Bearup, Noah P. Molotch, Paul Brooks, and Reed M. Maxwell. 2016. "Energy Budget Increases Reduce Mean Streamflow More than Snow–Rain Transitions: Using Integrated Modeling to Isolate Climate Change Impacts on Rocky Mountain Hydrology." Environmental Research Letters 11 (4): 044015. https://doi.org/10.1088/1748-9326/11/4/044015.
- Franz, Kristie J., Terrie S. Hogue, and Soroosh Sorooshian. 2008. "Operational Snow Modeling: Addressing the Challenges of an Energy Balance Model for National Weather Service Forecasts." Journal of Hydrology 360: 48–66.
- French, Jeffrey R., Katja Friedrich, Sarah A. Tessendorf, Robert M. Rauber, Bart Geerts, Roy M. Rasmussen, Lulin Xue, Melvin L. Kunkel, and Derek R. Blestrud. 2018. "Precipitation Formation from Orographic Cloud Seeding." Proceedings of the National Academy of Sciences 115 (6): 1168–73. https://doi.org/10.1073/pnas.1716995115.
- Freund, Mandy B., Benjamin J. Henley, David J. Karoly, Helen V. McGregor, Nerilie J. Abram, and Dietmar Dommenget. 2019. "Higher Frequency of Central Pacific El Niño Events in Recent Decades Relative to Past Centuries." Nature Geoscience 12 (6): 450–55. https://doi.org/10.1038/s41561-019-0353-3.
- Frevert, Donald K., and R. Wayne Cheney. 1988. "Alternative Methods of Generating Hydrologic Data for Reservoir Optimization." In Computerized Decision Support Systems for Water Managers. New York, NY: American Society of Civil Engineers.
- Friedrich, Katja, Robert L. Grossman, Justin Huntington, Peter D. Blanken, John Lenters, Kathleen D. Holman, David Gochis, et al. 2018. "Reservoir Evaporation in the Western United States: Current Science, Challenges, and Future Needs." Bulletin of the American Meteorological Society 99 (1): 167–87. https://doi.org/10.1175/BAMS-D-15-00224.1.
- Fritts, Harold C. 1976. Tree Rings and Climate. London ; New York: Academic Press.
- Fritts, Harold C., J. Guiot, and G. A. Gordon. 1990. "Verification. in Methods of Dendrochronology: Applications in the Environmental Sciences." In Methods of Dendrochronology: Applications in the Environmental Sciences. Edited by E. R. Cook and L. A. Kairiukstis, 178–185. Dordrecht: Kluwer Academic Publishers.
- Fritze, Holger, Iris T. Stewart, and Edzer Pebesma. 2011. "Shifts in Western North American Snowmelt Runoff Regimes for the Recent Warm Decades." Journal of Hydrometeorology 12 (5): 989–1006. https://doi.org/10.1175/2011JHM1360.1.
- Fyfe, John C., Chris Derksen, Lawrence Mudryk, Gregory M. Flato, Benjamin D. Santer, Neil C. Swart, Noah P. Molotch, et al. 2017. "Large Near-Term Projected Snowpack Loss over the Western United States." Nature Communications 8 (April): 14996. https://doi.org/10.1038/ncomms14996.
- Gangopadhyay, Subhrendu, Benjamin L. Harding, Balaji Rajagopalan, Jeffrey J. Lukas, and Terrance J. Fulp. 2009. "A Nonparametric Approach for Paleohydrologic Reconstruction of Annual Streamflow Ensembles." Water Resources Research 45 (6). https://doi.org/10.1029/2008WR007201.

- Gangopadhyay, Subhrendu, Gregory J. McCabe, and Connie A. Woodhouse. 2015. "Beyond Annual Streamflow Reconstructions for the Upper Colorado River Basin: A Paleo-Water-Balance Approach." Water Resources Research 51 (12): 9763–74. https://doi.org/10.1002/2015WR017283.
- Gao, Bo-cai. 1996. "NDWI—A Normalized Difference Water Index for Remote Sensing of Vegetation Liquid Water from Space." Remote Sensing of Environment 58 (3): 257–66. https://doi.org/10.1016/S0034-4257(96)00067-3.
- Gao, Yanhong, Julie A. Vano, Chunmei Zhu, and Dennis P. Lettenmaier. 2011. "Evaluating Climate Change over the Colorado River Basin Using Regional Climate Models." Journal of Geophysical Research 116 (D13). https://doi.org/10.1029/2010JD015278.
- Garbrecht, Jurgen D., and Thomas C. Piechota. 2005. Climate Variations, Climate Change, and Water Resources Engineering. American Society of Civil Engineers. https://doi.org/10.1061/9780784408247.
- Garen, David C. 1992. "Improved Techniques in Regression-Based Streamflow Volume Forecasting." Journal of Water Resources Planning and Management 118 (6): 654–70. https://doi.org/10.1061/(ASCE)0733-9496(1992)118:6(654).
- Garen, David C., and Thomas C. Pagano. 2007. "Statistical Techniques Used in the VIPER Water Supply Forecasting Software." Technical Note TN-210-SSWSF-2. Technical Note. Natural Resource Conservation Service.

https://directives.sc.egov.usda.gov/OpenNonWebContent.aspx?content=34239.wba.

- Garfin, Gregg, Angela Jardine, Robert Merideth, Mary Black, and Sarah LeRoy, eds. 2013. Assessment of Climate Change in the Southwest United States: A Report Prepared for the National Climate Assessment. Washington, DC: Island Press/Center for Resource Economics. https://doi.org/10.5822/978-1-61091-484-0.
- Gates, W. Lawrence, James S. Boyle, Curt Covey, Clyde G. Dease, Charles M. Doutriaux, Robert S. Drach, Michael Fiorino, et al. 1992. "An Overview of the Results of the Atmospheric Model Intercomparison Project (AMIP I)." Bulletin of the American Meteorological Society 73: 1962–70. https://doi.org/10.1175/1520-0477(1999)080<0029:AOOTRO>2.0.CO;2.
- Gedalof, Ze'ev, Nathan J. Mantua, and David L. Peterson. 2002. "A Multi-Century Perspective of Variability in the Pacific Decadal Oscillation: New Insights from Tree Rings and Coral." Geophysical Research Letters 29 (24): 57-1-57–4. https://doi.org/10.1029/2002GL015824.
- Geerts, Bart, Qun Miao, Yang Yang, Roy Rasmussen, and Daniel Breed. 2010. "An Airborne Profiling Radar Study of the Impact of Glaciogenic Cloud Seeding on Snowfall from Winter Orographic Clouds." Journal of the Atmospheric Sciences 67 (10): 3286–3302. https://doi.org/10.1175/2010JAS3496.1.
- Geerts, Bart, Binod Pokharel, Katja Friedrich, Dan Breed, Roy Rasmussen, Yang Yang, Qun Miao, Samuel Haimov, Bruce Boe, and Evan Kalina. 2013. "The Agl Seeding Cloud Impact Investigation (ASCII) Campaign 2012: Overview and Preliminary Results." Journal of Weather Modification 45: 20.
- Georgakakos, Konstantine P., N. E. Graham, F.-Y. Cheng, C. Spencer, E. Shamir, A. P. Georgakakos, H. Yao, and M. Kistenmacher. 2012. "Value of Adaptive Water Resources Management in Northern California under Climatic Variability and Change: Dynamic Hydroclimatology." Journal of Hydrology 412–413 (January): 47–65. https://doi.org/10.1016/j.jhydrol.2011.04.032.
- Gergis, Joëlle, Karl Braganza, Anthony Fowler, Scott Mooney, and James Risbey. 2006. "Reconstructing El Niño–Southern Oscillation (ENSO) from High-Resolution Palaeoarchives." Journal of Quaternary Science 21 (7): 707–22. https://doi.org/10.1002/jqs.1070.
- Gershunov, Alexander, and Tim P. Barnett. 1998. "Interdecadal Modulation of ENSO Teleconnections I." Bulletin of the American Meteorological Society 79 (12): 12.

- Gillies, Robert R., Oi-Yu Chung, Shih-Yu Wang, R. Justin DeRose, and Yan Sun. 2015. "Added Value from 576 Years of Tree-Ring Records in the Prediction of the Great Salt Lake Level." Journal of Hydrology 529 (October): 962–68. https://doi.org/10.1016/j.jhydrol.2015.08.058.
- Gillies, Robert R., Oi-Yu Chung, Shih-Yu Wang, and Piotr Kokoszka. 2011. "Incorporation of Pacific SSTs in a Time Series Model toward a Longer-Term Forecast for the Great Salt Lake Elevation." Journal of Hydrometeorology 12 (3): 474–80. https://doi.org/10.1175/2010JHM1352.1.
- Giorgi, Filippo, and Linda O. Mearns. 1991. "Approaches to the Simulation of Regional Climate Change: A Review." Reviews of Geophysics 29 (2): 191. https://doi.org/10.1029/90RG02636.
- Gleckler, P. J., K. E. Taylor, and C. Doutriaux. 2008. "Performance Metrics for Climate Models." Journal of Geophysical Research 113 (D6). https://doi.org/10.1029/2007JD008972.
- Gobena, A. K., and T. Y. Gan. 2010. "Incorporation of Seasonal Climate Forecasts in the Ensemble Streamflow Prediction System." Journal of Hydrology 385 (1): 336–52. https://doi.org/10.1016/j.jhydrol.2010.03.002.
- Gochis, David J., W. Yu, and D. N. Yates. 2015. "The WRF-Hydro Model Technical Description and User's Guide, Version 3.0." http://www.ral.ucar.edu/projects/wrf_hydro/.
- Gold, David. 2017. "An Introduction to Copulas." Water Programming: A Collaborative Research Blog (blog). November 11, 2017. https://waterprogramming.wordpress.com/2017/11/11/anintroduction-to-copulas/.
- Gonzalez, Patrick, G. M. Garfin, D. D. Breshears, K. M. Brooks, H. E. Brown, E. H. Elias, A. Gunasekara, et al. 2018. "Fourth National Climate Assessment-Chapter 25: Southwest."

https://nca2018.globalchange.govhttps://nca2018.globalchange.gov/chapter/25. Goodison, B. E., P. Y. T. Louie, and D. Yang. 1998. "WMO Solid Precipitation Measurement Intercomparison--Final Report," 318.

- Grantz, Katrina, Balaji Rajagopalan, Martyn P. Clark, and Edith Zagona. 2005. "A Technique for Incorporating Large-Scale Climate Information in Basin-Scale Ensemble Streamflow Forecasts." Water Resources Research 41 (10). https://doi.org/10.1029/2004WR003467.
- ———. 2007. "Seasonal Shifts in the North American Monsoon." Journal of Climate 20 (9): 1923–35. https://doi.org/10.1175/JCLI4091.1.
- Gray, Stephen T., Lisa J. Graumlich, Julio L. Betancourt, and Gregory T. Pederson. 2004. "A Tree-Ring Based Reconstruction of the Atlantic Multidecadal Oscillation since 1567 A.D." Geophysical Research Letters 31 (12): n/a-n/a. https://doi.org/10.1029/2004GL019932.
- Gray, Stephen T., and Gregory J. McCabe. 2010. "A Combined Water Balance and Tree Ring Approach to Understanding the Potential Hydrologic Effects of Climate Change in the Central Rocky Mountain Region." Water Resources Research 46 (5). https://doi.org/10.1029/2008WR007650.
- Grayson, Rodger B., Ian D. Moore, and Thomas A. McMahon. 1992a. "Physically Based Hydrologic Modeling: 1. A Terrain-Based Model for Investigative Purposes." Water Resources Research 28 (10): 2639–58. https://doi.org/10.1029/92WR01258.
- ———. 1992b. "Physically Based Hydrologic Modeling: 2. Is the Concept Realistic?" Water Resources Research 28 (10): 2659–66. https://doi.org/10.1029/92WR01259.
- Groisman, Pavel Ya, and David R. Easterling. 1994. "Variability and Trends of Total Precipitation and Snowfall over the United States and Canada." Journal of Climate 7: 184–204.
- Grygier, J. C., and Jery R. Stedinger. 1990. "SPIGOT, A Synthetic Streamflow Generation Software Package." Ithaca, NY: School of Civil and Environmental Engineering, Cornell University.
- Guan, Bin, Noah P. Molotch, Duane E. Waliser, Steven M. Jepsen, Thomas H. Painter, and Jeff Dozier. 2013. "Snow Water Equivalent in the Sierra Nevada: Blending Snow Sensor Observations with Snowmelt Model Simulations." Water Resources Research 49 (8): 5029–46. https://doi.org/10.1002/wrcr.20387.

- Guan, Bin, Duane E. Waliser, Noah P. Molotch, Eric J. Fetzer, and Paul J. Neiman. 2012. "Does the Madden–Julian Oscillation Influence Wintertime Atmospheric Rivers and Snowpack in the Sierra Nevada?" Monthly Weather Review 140 (2): 325–42. https://doi.org/10.1175/MWR-D-11-00087.1.
- Guentchev, Galina, Joseph J. Barsugli, and Jon Eischeid. 2010. "Homogeneity of Gridded Precipitation Datasets for the Colorado River Basin." Journal of Applied Meteorology and Climatology 49 (12): 2404–15. https://doi.org/10.1175/2010JAMC2484.1.
- Guo, Ruixia, Clara Deser, Laurent Terray, and Flavio Lehner. 2019. "Human Influence on Winter Precipitation Trends (1921–2015) over North America and Eurasia Revealed by Dynamical Adjustment." Geophysical Research Letters 46 (6): 3426–34. https://doi.org/10.1029/2018GL081316.
- Gutmann, Ethan D., Idar Barstad, Martyn P. Clark, Jeffrey Arnold, and Roy Rasmussen. 2016. "The Intermediate Complexity Atmospheric Research Model (ICAR)." Journal of Hydrometeorology 17 (3): 957–73. https://doi.org/10.1175/JHM-D-15-0155.1.
- Gutmann, Ethan D., Tom Pruitt, Martyn P. Clark, Levi Brekke, Jeffrey R. Arnold, David A. Raff, and Roy M. Rasmussen. 2014. "An Intercomparison of Statistical Downscaling Methods Used for Water Resource Assessments in the United States." Water Resources Research 50 (9): 7167–86. https://doi.org/10.1002/2014WR015559.
- Gutmann, Ethan D., Roy M. Rasmussen, Changhai Liu, Kyoko Ikeda, David J. Gochis, Martyn P. Clark, Jimy Dudhia, and Gregory Thompson. 2012. "A Comparison of Statistical and Dynamical Downscaling of Winter Precipitation over Complex Terrain." Journal of Climate 25 (1): 262–81. https://doi.org/10.1175/2011JCLI4109.1.
- Haarsma, Reindert J., Malcolm J. Roberts, Pier Luigi Vidale, Catherine A. Senior, Alessio Bellucci, Qing Bao, Ping Chang, et al. 2016. "High Resolution Model Intercomparison Project (HighResMIP v1.0) for CMIP6." Geoscientific Model Development 9 (11): 4185–4208. https://doi.org/10.5194/gmd-9-4185-2016.
- Haas, Amy. 2018. "Seventieth Annual Report of the Upper Colorado River Commission." Annual report 70. Salt Lake City, UT: Upper Colorado River Commission.

 $http://www.ucrcommission.com/RepDoc/UCRCAnnualReports/70_UCRC_Annual_Report.pdf.$

- Hagedorn, Renate, Francisco J. Doblas-Reyes, and T. N. Palmer. 2005. "The Rationale behind the Success of Multi-Model Ensembles in Seasonal Forecasting – I. Basic Concept." Tellus A 57 (3): 219–33. https://doi.org/10.1111/j.1600-0870.2005.00103.x.
- Hamel, Jama L. n.d. "AgriMet Quality Procedures.Doc."
- Hamilton, A. S., and R. D. Moore. 2012. "Quantifying Uncertainty in Streamflow Records." Canadian Water Resources Journal / Revue Canadienne Des Ressources Hydriques 37 (1): 3–21. https://doi.org/10.4296/cwrj3701865.
- Hamlet, Alan F., and Dennis P. Lettenmaier. 1999. "Columbia River Streamflow Forecasting Based on ENSO and PDO Climate Signals." Journal of Water Resources Planning and Management 125 (6): 333–41. https://doi.org/10.1061/(ASCE)0733-9496(1999)125:6(333).
- ———. 2005. "Production of Temporally Consistent Gridded Precipitation and Temperature Fields for the Continental United States." Journal of Hydrometeorology 6 (3): 330–36. https://doi.org/10.1175/JHM420.1.
- Hamlet, Alan F., Philip W. Mote, Martyn P. Clark, and Dennis P. Lettenmaier. 2005. "Effects of Temperature and Precipitation Variability on Snowpack Trends in the Western United States." Journal of Climate 18 (21): 4545–61. https://doi.org/10.1175/JCLI3538.1.
- Hanson, Clayton L., Gregory L. Johnson, and Albert Rango. 1999. "Comparison of Precipitation Catch between Nine Measuring Systems." Journal of Hydrologic Engineering 4 (1): 70–76. https://doi.org/10.1061/(ASCE)1084-0699(1999)4:1(70).

- Hao, Z., and V. P. Singh. 2012. "Entropy-Copula Method for Single-Site Monthly Streamflow Simulation." Water Resources Research 48 (6). https://doi.org/10.1029/2011WR011419.
- Harding, Benjamin L., Andrew W. Wood, and James R. Prairie. 2012. "The Implications of Climate Change Scenario Selection for Future Streamflow Projection in the Upper Colorado River Basin." Hydrology and Earth System Sciences 16 (11): 3989–4007. https://doi.org/10.5194/hess-16-3989-2012.
- Harding, Benjamin L. 2015. "Colorado River Water Availability Study, Phase II, Updating Climate Impacted Hydrology."
- Harpold, Adrian A., Kent Sutcliffe, Jordan Clayton, Angus Goodbody, and Shareily Vazquez. 2017.
 "Does Including Soil Moisture Observations Improve Operational Streamflow Forecasts in Snow-Dominated Watersheds?" JAWRA Journal of the American Water Resources Association 53 (1): 179–96. https://doi.org/10.1111/1752-1688.12490.
- Harrison, Brent, and Roger Bales. 2015. "Skill Assessment of Water Supply Outlooks in the Colorado River Basin." Hydrology 2 (3): 112–31. https://doi.org/10.3390/hydrology2030112.
- Harwell, Glenn R. 2012. "Estimation of Evaporation from Open Water—A Review of Selected Studies, Summary of U.S. Army Corps of Engineers Data Collection and Methods, and Evaluation of Two Methods for Estimation of Evaporation from Five Reservoirs in Texas." Scientific Investigations Report 2012–5202. U.S. Geological Survey.
- Hausfather, Zeke. 2019. "CMIP6-the next Generation of Climate Models Explained." Carbon Brief. 2019. https://www.carbonbrief.org/cmip6-the-next-generation-of-climate-models-explained.
- Hausfather, Zeke, Matthew J. Menne, Claude N. Williams, Troy Masters, Ronald Broberg, and David Jones. 2013. "Quantifying the Effect of Urbanization on U.S. Historical Climatology Network Temperature Record." Journal of Geophysical Research: Atmospheres 118 (2): 481–94. https://doi.org/10.1029/2012JD018509.
- Hausfather, Zeke, and Glen P. Peters. 2020. "Emissions the 'Business as Usual' Story Is Misleading." Nature 577 (7792): 618–20. https://doi.org/10.1038/d41586-020-00177-3.
- Hawkins, Ed, and Rowan Sutton. 2009. "The Potential to Narrow Uncertainty in Regional Climate Predictions." Bulletin of the American Meteorological Society 90 (8): 1095–1108. https://doi.org/10.1175/2009BAMS2607.1.
- Hedrick, A., H.-P. Marshall, A. Winstral, K. Elder, S. Yueh, and D. Cline. 2015. "Independent Evaluation of the Snodas Snow Depth Product Using Regional-Scale Lidar-Derived Measurements." The Cryosphere 9 (1): 13–23. https://doi.org/10.5194/tc-9-13-2015.
- Helms, Douglas, Steven E. Phillips, and Paul F. Reich. 2008. The History of Snow Survey and Water Supply Forecasting-Interviews with U.S. Department of Agriculture Pioneers. USDA NRCS Historical Notes 8. US Department of Agriculture.
 - https://www.nrcs.usda.gov/Internet/FSE_DOCUMENTS/stelprdb1043910.pdf.
- Henn, Brian, Andrew J. Newman, Ben Livneh, Christopher Daly, and Jessica D. Lundquist. 2018. "An Assessment of Differences in Gridded Precipitation Datasets in Complex Terrain." Journal of Hydrology 556 (January): 1205–19. https://doi.org/10.1016/j.jhydrol.2017.03.008.
- Hereford, Richard, and Robert H. Webb. 1992. "Historic Variation of Warm-Season Rainfall, Southern Colorado Plateau, Southwestern U.S.A." Climatic Change 22 (3): 239–56. https://doi.org/10.1007/BF00143030.
- Herman Jonathan D., Zeff Harrison B., Lamontagne Jonathan R., Reed Patrick M., and Characklis Gregory W. 2016. "Synthetic Drought Scenario Generation to Support Bottom-Up Water Supply Vulnerability Assessments." Journal of Water Resources Planning and Management 142 (11): 04016050. https://doi.org/10.1061/(ASCE)WR.1943-5452.0000701.
- Herweijer, Celine, Richard Seager, Edward R. Cook, and Julien Emile-Geay. 2007. "North American Droughts of the Last Millennium from a Gridded Network of Tree-Ring Data." Journal of Climate 20 (7): 1353–76. https://doi.org/10.1175/JCLI4042.1.

- Hidalgo, Hugo G., Thomas C. Piechota, and John A. Dracup. 2000. "Alternative Principal Components Regression Procedures for Dendrohydrologic Reconstructions." Water Resources Research 36 (11): 3241–49.
- Hidalgo, Hugo G. 2004. "Climate Precursors of Multidecadal Drought Variability in the Western United States." Water Resources Research 40 (12). https://doi.org/10.1029/2004WR003350.
- Hidalgo, Hugo G., Michael D. Dettinger, and Daniel R. Cayan. 2008. "Downscaling with Constructed Analogues: Daily Precipitation and Temperature Fields Over the United States." California Energy Commission.
- Hidalgo, Hugo G., and John A. Dracup. 2003. "ENSO and PDO Effects on Hydroclimatic Variability in the Upper Colorado River Basin." Journal of Hydrometeorology 4: 5–23.
- Higgins, R. Wayne, H-K. Kim, and D. Unger. 2004. "Long-Lead Seasonal Temperature and Precipitation Prediction Using Tropical Pacific SST Consolidation Forecasts." Journal of Climate 17: 3398– 3414. https://doi.org/10.1175/1520-0442(2004)017<3398:LSTAPP>2.0.CO;2.
- Higgins, R. Wayne, Wei Shi, E. Yarosh, and R. Joyce. 2000. "Improved United States Precipitation Quality Control System and Analysis. NCEP/Climate Prediction Center ATLAS No. 7." U. S. DEPARTMENT OF COMMERCE National Oceanic and Atmospheric Administration National Weather Service.

https://www.cpc.ncep.noaa.gov/products/outreach/research_papers/ncep_cpc_atlas/7/.

- Hobbins, Michael T., and Justin L. Huntington. 2017. Evapotranspiration and Evaporative Demand, Chapter 42: Handbook of Applied Hydrology. Edited by V. P. Singh and Ven Te Chow. Second edition. New York: Mcgraw-Hill Education.
- Hobbins, Michael T., Daniel McEvoy, and Christopher Hain. 2017. "Evapotranspiration, Evaporative Demand, and Drought." In Drought and Water Crises, by Donald Wilhite and Roger Pulwarty, 259–88. CRC Press. https://doi.org/10.1201/9781315265551-15.
- Hobbins, Michael T., Andrew W. Wood, Daniel J. McEvoy, Justin L. Huntington, Charles Morton, Martha C. Anderson, and Christopher Hain. 2016. "The Evaporative Demand Drought Index. Part I: Linking Drought Evolution to Variations in Evaporative Demand." Journal of Hydrometeorology 17 (6): 1745–61. https://doi.org/10.1175/JHM-D-15-0121.1.
- Hobbins, Michael T., Andrew W. Wood, David Streubel, and Kevin Werner. 2012. "What Drives the Variability of Evaporative Demand across the Conterminous United States?" Journal of Hydrometeorology 13 (4): 1195–1214. https://doi.org/10.1175/JHM-D-11-0101.1.
- Hoerling, Martin P., Joseph J. Barsugli, B. Livneh, J. Eischeid, X. Quan, and A. Badger. 2019. "Causes for the Century-Long Decline in Colorado River Flow." Journal of Climate, August, JCLI-D-19-0207.1. https://doi.org/10.1175/JCLI-D-19-0207.1.
- Hoerling, Martin P., Michael Dettinger, Klaus Wolter, Jeffrey J. Lukas, Jon Eischeid, Rama Nemani, Brant Liebmann, Kenneth E. Kunkel, and Arun Kumar. 2013. "Present Weather and Climate: Evolving Conditions." In Assessment of Climate Change in the Southwest United States: A Report Prepared for the National Climate Assessment, edited by Gregg Garfin, Angela Jardine, Robert Merideth, Mary Black, and Sarah LeRoy, 74–100. Washington, DC: Island Press/Center for Resource Economics. https://doi.org/10.5822/978-1-61091-484-0_5.
- Hoerling, Martin P., Jon Eischeid, and Judith Perlwitz. 2010. "Regional Precipitation Trends: Distinguishing Natural Variability from Anthropogenic Forcing." Journal of Climate 23 (8): 2131– 45. https://doi.org/10.1175/2009JCLI3420.1.
- Hood, Eran, Mark Williams, and Don Cline. 1999. "Sublimation from a Seasonal Snowpack at a Continental, Mid-Latitude Alpine Site." Hydrological Processes 13 (12–13): 1781–97. https://doi.org/10.1002/(SICI)1099-1085(199909)13:12/13<1781::AID-HYP860>3.0.CO;2-C.

- Huang, Chengcheng, Andrew J. Newman, Martyn P. Clark, Andrew W. Wood, and Xiaogu Zheng. 2017. "Evaluation of Snow Data Assimilation Using the Ensemble Kalman Filter for Seasonal Streamflow Prediction in the Western United States." Hydrol. Earth Syst. Sci. 21 (1): 635–50. https://doi.org/10.5194/hess-21-635-2017.
- Huang, Jin, Huug M. Van den Dool, and Anthony G. Barnston. 1996. "Long-Lead Seasonal Temperature Prediction Using Optimal Climate Normals." Journal of Climate 9: 809–17. https://doi.org/10.1175/1520-0442(1996)009<0809:LLSTPU>2.0.CO;2.
- Huang, Jin, Huug M. Van den Dool, and Konstantine P. Georgarakos. 1995. "Analysis of Model-Calculated Soil Moisture over the United States (1931–1993) and Applications to Long-Range Temperature Forecasts." Journal of Climate. https://doi.org/10.1175/1520-0442(1996)009<1350:AOMCSM>2.0.CO;2.
- Hubbard, K. G., X. Lin, and E. A. Walter-Shea. 2001. "The Effectiveness of the ASOS, MMTS, Gill, and CRS Air Temperature Radiation Shields*." Journal of Atmospheric and Oceanic Technology 18 (6): 851–64. https://doi.org/10.1175/1520-0426(2001)018<0851:TEOTAM>2.0.CO;2.
- Hudson, Debbie. 2017. "Ensemble Verification Metrics." presented at the ECMWF Annual Seminar 2017, Reading, UK.
- Hultstrand, Douglas M., and Steven R. Fassnacht. 2018. "The Sensitivity of Snowpack Sublimation Estimates to Instrument and Measurement Uncertainty Perturbed in a Monte Carlo Framework." Frontiers of Earth Science 12 (4): 728–38. https://doi.org/10.1007/s11707-018-0721-0.
- Hurrell, James W., M. M. Holland, P. R. Gent, S. Ghan, Jennifer E. Kay, and P. J. Kushner. 2013. "The Community Earth System Model," 22.
- Ikeda, Kyoko, Roy Rasmussen, Changhai Liu, David Gochis, David Yates, Fei Chen, Mukul Tewari, et al. 2010. "Simulation of Seasonal Snowfall over Colorado." Atmospheric Research 97 (4): 462–77. https://doi.org/10.1016/j.atmosres.2010.04.010.
- International Boundary and Water Commission. 2012. "Minute No. 319. Interim International Cooperative Measures in the Colorado River Basin Through 2017 and Extension of Minute 318 Cooperative Measures to Address the Continued Effects of the April 2010 Earthquake in the Mexicali Valley, Baja California." https://www.ibwc.gov/Files/Minute_319.pdf.
- ———. 2017. "Minute No. 323. Extension of Cooperative Measures and Adoption of a Binational Water Scarcity Contingency Plan in the Colorado River Basin." https://www.ibwc.gov/Files/Minutes/Min323.pdf.
- Interstate Council on Water Policy. 2012. "Colorado River Water Science Stakeholders' Roundtable--A Meeing for USGS Cooperative Water Program Partners." Pdf presented at the Colorado River Water Science Stakeholders' Roundtable--A meeing for USGS Cooperative Water Program Partners, Salt Lake City, UT, February 8.

https://water.usgs.gov/coop/meeting.book.01262012.pdf.

- Iowa State University. n.d. "ASOS Network Quick Links." Iowa Environmental Mesonet Networks. https://mesonet.agron.iastate.edu/ASOS/.
- ———. n.d. "AWOS Quick Links." Iowa Environmental Mesonet Networks. https://mesonet.agron.iastate.edu/AWOS/.
- ------. n.d. "NWS COOP Quick Links." Iowa Environmental Mesonet Networks. https://mesonet.agron.iastate.edu/COOP/.
- . n.d. "SCAN Network." Iowa Environmental Mesonet Networks.
 - https://mesonet.agron.iastate.edu/scan/.
- Jana, Srijita, Balaji Rajagopalan, Michael A. Alexander, and Andrea J. Ray. 2018. "Understanding the Dominant Sources and Tracks of Moisture for Summer Rainfall in the Southwest United States." Journal of Geophysical Research: Atmospheres 123 (10): 4850–70. https://doi.org/10.1029/2017JD027652.

- Jensen, Marvin E., Avry Dotan, and Roland Sanford. 2005. "Penman-Monteith Estimates of Reservoir Evaporation." In Impacts of Global Climate Change, 1–24. Anchorage, Alaska, United States: American Society of Civil Engineers. https://doi.org/10.1061/40792(173)548.
- Johnson, Jennifer. 2014. "MODSIM versus RiverWare: A Comparative Analysis of Two River Reservoir Modeling Tools." 2014.3669. US Bureau of Reclamation.

https://www.usbr.gov/research/projects/download_product.cfm?id=1360.

- Julander, Randall P., and Michael Bricco. 2006. "An Examination of External Influences Imbedded in the Historical Snow Data of Utah." In Proceedings of the Western Snow Conference, 17. Utah State University.
- Julander, Randall P., and Jordan A. Clayton. 2018. "Determining the Proportion of Streamflow That Is Generated by Cold Season Processes versus Summer Rainfall in Utah, USA." Journal of Hydrology: Regional Studies 17 (June): 36–46. https://doi.org/10.1016/j.ejrh.2018.04.005.
- Kain, John S., Stephen M. Goss, and Michael E. Baldwin. 2000. "The Melting Effect as a Factor in Precipitation-Type Forecasting." Weather and Forecasting 15 (6): 700–714. https://doi.org/10.1175/1520-0434(2000)015<0700:TMEAAF>2.0.CO;2.
- Kalnay, Eugenia, Masao Kanamitsu, R. Kistler, W. Collins, D. Deaven, L. Gandin, M. Iredell, et al. 1996. "The NCEP/NCAR 40-Year Reanalysis Project." Bulletin of the American Meteorological Society 77 (3): 437–71. https://doi.org/10.1175/1520-0477(1996)077<0437:TNYRP>2.0.CO;2.
- Kapnick, Sarah B., Xiaosong Yang, Gabriel A. Vecchi, Thomas L. Delworth, Rich Gudgel, Sergey Malyshev, P. C. D. Milly, Elena Shevliakova, Seth Underwood, and Steven A. Margulis. 2018.
 "Potential for Western US Seasonal Snowpack Prediction." Proceedings of the National Academy of Sciences 115 (6): 1180–85. https://doi.org/10.1073/pnas.1716760115.
- Karl, Thomas R., H. F. Diaz, and George Kukla. 1988. "Urbanization: Its Detection and Effect in the United States Climate Record." Journal of Climate 1: 1099–1123.
- Karl, Thomas R., Claude N. Williams, Pamela J. Young, and Wayne M. Wendland. 1986. "A Model to Estimate the Time of Observation Bias Associated with Monthly Mean, Maximum, Minimum, and Mean Temperatures for the United States." Journal of Climate and Applied Meteorology 25: 145–60.
- Kay, Jennifer E., C. Deser, A. Phillips, A. Mai, C. Hannay, G. Strand, J. M. Arblaster, et al. 2015. "The Community Earth System Model (CESM) Large Ensemble Project: A Community Resource for Studying Climate Change in the Presence of Internal Climate Variability." Bulletin of the American Meteorological Society 96 (8): 1333–49. https://doi.org/10.1175/BAMS-D-13-00255.1.
- Kendall, Donald R., and John A. Dracup. 1991. "A Comparison of Index-Sequential and AR(1) Generated Hydrologic Sequences." Journal of Hydrology 122 (1): 335–52. https://doi.org/10.1016/0022-1694(91)90187-M.
- Kenney, Douglas S., Christopher Goemans, Roberta Klein, Jessica Lowrey, and Kevin Reidy. 2008. "Residential Water Demand Management: Lessons from Aurora, Colorado." JAWRA Journal of the American Water Resources Association 44 (1): 192–207. https://doi.org/10.1111/j.1752-1688.2007.00147.x.
- Khaliq, M. N., T. B. M. J. Ouarda, J. -C. Ondo, P. Gachon, and B. Bobée. 2006. "Frequency Analysis of a Sequence of Dependent and/or Non-Stationary Hydro-Meteorological Observations: A Review." Journal of Hydrology 329 (3): 534–52. https://doi.org/10.1016/j.jhydrol.2006.03.004.
- Kiang, Julie E., Chris Gazoorian, Hilary McMillan, Gemma Coxon, Jérôme Le Coz, Ida K. Westerberg, Arnaud Belleville, et al. 2018. "A Comparison of Methods for Streamflow Uncertainty Estimation." Water Resources Research 54 (10): 7149–76. https://doi.org/10.1029/2018WR022708.

- Kiang, Julie E., David W. Stewart, Stacey A. Archfield, Emily B. Osborne, and Ken Eng. 2013. "A National Streamflow Network Gap Analysis." Scientific Investigations Report 2013–5013. Scientific Investigations Report. U.S. Geological Survey. https://pubs.usgs.gov/sir/2013/5013/pdf/sir2013-5013.pdf.
- Kidston, Joseph, Adam A. Scaife, Steven C. Hardiman, Daniel M. Mitchell, Neal Butchart, Mark P. Baldwin, and Lesley J. Gray. 2015. "Stratospheric Influence on Tropospheric Jet Streams, Storm Tracks and Surface Weather." Nature Geoscience 8 (6): 433–40. https://doi.org/10.1038/ngeo2424.
- Kirtman, Ben P., Dughong Min, Johnna M. Infanti, James L. Kinter, Daniel A. Paolino, Qin Zhang, Huug
 M. Van den Dool, et al. 2014. "The North American Multimodel Ensemble: Phase-1 Seasonal-to-Interannual Prediction; Phase-2 toward Developing Intraseasonal Prediction." Bulletin of the American Meteorological Society 95 (4): 585–601. https://doi.org/10.1175/BAMS-D-12-00050.1.
- Klotzbach, Philip J. 2014. "The Madden–Julian Oscillation's Impacts on Worldwide Tropical Cyclone Activity." Journal of Climate 27 (6): 2317–30. https://doi.org/10.1175/JCLI-D-13-00483.1.
- Knaff, John A., and Christopher W. Landsea. 1997. "An El Niño Southern Oscillation CLImatology and PERsistence (CLIPER) Forecasting Scheme." Weather and Forecasting 12 (3): 633–52. https://doi.org/10.1175/1520-0434(1997)012<0633:AENOSO>2.0.CO;2 Cite this publication.
- Knowles, Noah, Michael D. Dettinger, and Daniel R. Cayan. 2006. "Trends in Snowfall versus Rainfall in the Western United States." Journal of Climate 19 (18): 4545–59. https://doi.org/10.1175/JCLI3850.1.
- Knutti, Reto. 2010. "The End of Model Democracy?: An Editorial Comment." Climatic Change 102 (3–4): 395–404. https://doi.org/10.1007/s10584-010-9800-2.
- Knutti, Reto, Reinhard Furrer, Claudia Tebaldi, Jan Cermak, and Gerald A. Meehl. 2010. "Challenges in Combining Projections from Multiple Climate Models." Journal of Climate 23 (10): 2739–58. https://doi.org/10.1175/2009JCLI3361.1.
- Knutti, Reto, David Masson, and Andrew Gettelman. 2013. "Climate Model Genealogy: Generation CMIP5 and How We Got There." Geophysical Research Letters 40 (6): 1194–99. https://doi.org/10.1002/grl.50256.
- Koren, Victor, Michael Smith, and Qingyun Duan. 2003. "Use of a Priori Parameter Estimates in the Derivation of Spatially Consistent Parameter Sets of Rainfall-Runoff Models." In Calibration of Watershed Models, 239–54. American Geophysical Union (AGU). https://doi.org/10.1002/9781118665671.ch18.
- Koster, Randal D., S. P. P. Mahanama, T. J. Yamada, Gianpaolo Balsamo, A. A. Berg, M. Boisserie, P. A. Dirmeyer, et al. 2011. "The Second Phase of the Global Land–Atmosphere Coupling Experiment: Soil Moisture Contributions to Subseasonal Forecast Skill." Journal of Hydrometeorology 12 (5): 805–22. https://doi.org/10.1175/2011JHM1365.1.
- Kuhn, Eric, and John Fleck. 2019. Science Be Dammed. Tucson: University of Arizona Press.
- Kuiper, Dana, Rose Loehr, Maggie Dunklee, Laurel Grimsted, and Tony Tolsdorf. 2014. "Chapter 6. Data Management." In Part 622 Snow Survey and Water Supply Forecasting National Engineering Handbook. USDA Natural Resources Conservation Service.
- Kumar, Sanjiv, Matthew Newman, Yan Wang, and Ben Livneh. 2019. "Potential Reemergence of Seasonal Soil Moisture Anomalies in North America." Journal of Climate 32 (10): 2707–34. https://doi.org/10.1175/JCLI-D-18-0540.1.
- Kumar, Sujay V., Benjamin F. Zaitchik, Christa D. Peters-Lidard, Matthew Rodell, Rolf Reichle, Bailing Li, Michael Jasinski, et al. 2016. "Assimilation of Gridded GRACE Terrestrial Water Storage Estimates in the North American Land Data Assimilation System." Journal of Hydrometeorology 17 (7): 1951–72. https://doi.org/10.1175/JHM-D-15-0157.1.

- Labadie, John W., Fontane Darrell G., Tabios Guillermo Q., and Chou Nine Fang. 1987. "Stochastic Analysis of Dependable Hydropower Capacity." Journal of Water Resources Planning and Management 113 (3): 422–37. https://doi.org/10.1061/(ASCE)0733-9496(1987)113:3(422).
- Lall, Upmanu. 1995. "Recent Advances in Nonparametric Function Estimation: Hydrologic Applications." Reviews of Geophysics 33 (S2): 1093–1102. https://doi.org/10.1029/95RG00343.
- Lall, Upmanu, and Ashish Sharma. 1996. "A Nearest Neighbor Bootstrap For Resampling Hydrologic Time Series." Water Resources Research 32 (3): 679–93. https://doi.org/10.1029/95WR02966.
- Lamb, Kenneth W. 2010. "Improving Ensemble Streamflow Prediction Using Interdecadal/Interannual Climate Variability." UNLV Theses, Dissertations, Professional Papers, and Capstones, December, 718.
- Lane, William L., and Donald K. Frevert. 1988. "Applied Stochastic Techniques: LAST Computer Package : User Manual." Manual. Denver, Colorado: Division of Planning Technical Services, Engineering and Research Center, Bureau of Reclamation, U.S. Dept. of the Interior.
- Langousis, Andreas, and Vassilios Kaleris. 2014. "Statistical Framework to Simulate Daily Rainfall Series Conditional on Upper-Air Predictor Variables." Water Resources Research 50 (5): 3907–32. https://doi.org/10.1002/2013WR014936.
- Lanzante, John R., Keith W. Dixon, Mary Jo Nath, Carolyn E. Whitlock, and Dennis Adams-Smith. 2018. "Some Pitfalls in Statistical Downscaling of Future Climate." Bulletin of the American Meteorological Society 99 (4): 791–803. https://doi.org/10.1175/BAMS-D-17-0046.1.
- Lareau, Neil P., and John D. Horel. 2012. "The Climatology of Synoptic-Scale Ascent over Western North America: A Perspective on Storm Tracks." Monthly Weather Review 140 (6): 1761–78. https://doi.org/10.1175/MWR-D-11-00203.1.
- Lee, Taesam S., Jose D. Salas, J. Keedy, D. Frevert, and T. Fulp. 2007. "Stochastic Modeling and Simulation of the Colorado River Flows." In World Environmental and Water Resources Congress 2007, 1–10. Tampa, Florida, United States: American Society of Civil Engineers. https://doi.org/10.1061/40927(243)423.
- Lee, Taesam S., and Jose D. Salas. 2006. "Record Extension of Monthly Flows for the Colorado River System." US Bureau of Reclamation.
 - https://www.usbr.gov/lc/region/g4000/NaturalFlow/Final.RecordExtensionReport.2006.pdf.
- ———. 2011. "Copula-Based Stochastic Simulation of Hydrological Data Applied to Nile River Flows." Hydrology Research 42 (4): 318–30. https://doi.org/10.2166/nh.2011.085.
- Leeper, Ronald D., Jared Rennie, and Michael A. Palecki. 2015. "Observational Perspectives from U.S. Climate Reference Network (USCRN) and Cooperative Observer Program (COOP) Network: Temperature and Precipitation Comparison." Journal of Atmospheric and Oceanic Technology 32 (4): 703–21. https://doi.org/10.1175/JTECH-D-14-00172.1.
- Lehner, Flavio, Clara Deser, Isla R. Simpson, and Laurent Terray. 2018. "Attributing the U.S. Southwest's Recent Shift Into Drier Conditions." Geophysical Research Letters 45 (12): 6251–61. https://doi.org/10.1029/2018GL078312.
- Lehner, Flavio, Andrew W. Wood, J. A. Vano, D. M. Lawrence, Martyn P. Clark, and Justin S. Mankin. 2019. "The Potential to Reduce Uncertainty in Regional Runoff Projections from Climate Models." Nature Climate Change 9: 926–33. https://doi.org/10.1038/s41558-019-0639-x.
- Lehner, Flavio, Andrew W. Wood, Dagmar Llewellyn, Douglas B. Blatchford, Angus G. Goodbody, and Florian Pappenberger. 2017. "Mitigating the Impacts of Climate Nonstationarity on Seasonal Streamflow Predictability in the U.S. Southwest." Geophysical Research Letters 44 (24): 12,208-12,217. https://doi.org/10.1002/2017GL076043.
- Lenaerts, Jan T. M., Brooke Medley, Michiel R. van den Broeke, and Bert Wouters. 2019. "Observing and Modeling Ice Sheet Surface Mass Balance." Reviews of Geophysics 57 (2): 376–420. https://doi.org/10.1029/2018RG000622.

- Letcher, Theodore W., and Justin R. Minder. 2015. "Characterization of the Simulated Regional Snow Albedo Feedback Using a Regional Climate Model over Complex Terrain." Journal of Climate 28 (19): 7576–95. https://doi.org/10.1175/JCLI-D-15-0166.1.
- Leung, L. Ruby, Ying-Hwa Kuo, and Joe Tribbia. 2006. "Research Needs and Directions of Regional Climate Modeling Using WRF and CCSM." Bulletin of the American Meteorological Society 87 (12): 1747–52. https://doi.org/10.1175/BAMS-87-12-1747.
- Li, Dongyue, Melissa L. Wrzesien, Michael Durand, Jennifer Adam, and Dennis P. Lettenmaier. 2017. "How Much Runoff Originates as Snow in the Western United States, and How Will That Change in the Future?" Geophysical Research Letters 44 (12): 6163–72. https://doi.org/10.1002/2017GL073551.
- Li, Haibin, Justin Sheffield, and Eric F. Wood. 2010. "Bias Correction of Monthly Precipitation and Temperature Fields from Intergovernmental Panel on Climate Change AR4 Models Using Equidistant Quantile Matching." Journal of Geophysical Research 115 (D10): D10101. https://doi.org/10.1029/2009JD012882.
- Liang, Xu, Dennis P. Lettenmaier, Eric F. Wood, and Stephen J. Burges. 1994. "A Simple Hydrologically Based Model of Land Surface Water and Energy Fluxes for General Circulation Models." Journal of Geophysical Research: Atmospheres 99 (D7): 14415–28. https://doi.org/10.1029/94JD00483.
- Lin, X., and K. G. Hubbard. 2004. "Sensor and Electronic Biases/Errors in Air Temperature Measurements in Common Weather Station Networks*." Journal of Atmospheric and Oceanic Technology 21 (7): 1025–32. https://doi.org/10.1175/1520-0426(2004)021<1025:SAEEIA>2.0.CO;2.
- Linacre, Edward. 1992. Climate Data and Resources: A Reference and Guide.
- Liston, Glen E., and Kelly Elder. 2006. "A Distributed Snow-Evolution Modeling System (SnowModel)." Journal of Hydrometeorology 7 (6): 1259–76. https://doi.org/10.1175/JHM548.1.
- Liu, Changhai, Kyoko Ikeda, Roy Rasmussen, Mike Barlage, Andrew J. Newman, Andreas F. Prein, Fei Chen, et al. 2017. "Continental-Scale Convection-Permitting Modeling of the Current and Future Climate of North America." Climate Dynamics 49 (1–2): 71–95. https://doi.org/10.1007/s00382-016-3327-9.
- Liu, Yuqiong, A. H. Weerts, Martyn P. Clark, H.-J. Hendricks Franssen, S. Kumar, H. Moradkhani, D.-J.
 Seo, et al. 2012. "Advancing Data Assimilation in Operational Hydrologic Forecasting: Progresses, Challenges, and Emerging Opportunities." Hydrology and Earth System Sciences 16 (10): 3863–87. https://doi.org/10.5194/hess-16-3863-2012.
- Livezey, Robert E., and Marina M. Timofeyeva. 2008. "The First Decade of Long-Lead U.S. Seasonal Forecasts: Insights from a Skill Analysis." Bulletin of the American Meteorological Society 89 (6): 843–54. https://doi.org/10.1175/2008BAMS2488.1.
- Livneh, Ben. n.d. "Data Sets: Daily Observational Hydrometeorology Data Set: CONUS Extent with Canadian Extent of the Columbia River Basin." Water and Climate Research Group. https://ciresgroups.colorado.edu/livneh/data/.
- Livneh, Ben, Andrew M. Badger, and Jeffrey J. Lukas. 2017. "Assessing the Robustness of Snow-Based Drought Indicators in the Upper Colorado River Basin under Future Climate Change." In World Environmental and Water Resources Congress 2017, 511–25. Sacramento, California: American Society of Civil Engineers. https://doi.org/10.1061/9780784480618.051.
- Livneh, Ben, Theodore J. Bohn, David W. Pierce, Francisco Munoz-Arriola, Bart Nijssen, Russell Vose, Daniel R. Cayan, and Levi Brekke. 2015. "A Spatially Comprehensive, Hydrometeorological Data Set for Mexico, the U.S., and Southern Canada 1950–2013." Scientific Data 2 (August): 150042. https://doi.org/10.1038/sdata.2015.42.

- Livneh, Ben, Eric A. Rosenberg, Chiyu Lin, Bart Nijssen, Vimal Mishra, Kostas M. Andreadis, Edwin P. Maurer, and Dennis P. Lettenmaier. 2013. "A Long-Term Hydrologically Based Dataset of Land Surface Fluxes and States for the Conterminous United States: Update and Extensions." Journal of Climate 26 (23): 9384–92. https://doi.org/10.1175/JCLI-D-12-00508.1.
- Loucks, Daniel P., and Eelco van Beek. 2017. Water Resource Systems Planning and Management. Cham: Springer International Publishing. https://doi.org/10.1007/978-3-319-44234-1.

Lukas, Jeffrey J., Joseph J. Barsugli, Nolan J. Doesken, Imtiaz Rangwala, and Klaus Wolter. 2014. "Climate Change in Colorado: A Synthesis to Support Water Resources Management and Adaptation." Western Water Assessment, University of Colorado Boulder. https://wwa.colorado.edu/climate/co2014report/Climate Change CO Report 2014 FINAL.pdf.

- Lukas, Jeffrey J., Elizabeth McNie, Tim Bardsley, Jeffrey S. Deems, and Noah Molotch. 2016. "Snowpack Monitoring for Streamflow Forecasting and Drought Planning." Western Water Assessement.
- Lukas, Jeffrey J., Lisa Wade, and Balaji Rajagopalan. 2013. "Paleohydrology of the Lower Colorado River Basin."
- Lundquist, Jessica D., Mimi Hughes, Brian Henn, Ethan D. Gutmann, Ben Livneh, Jeff Dozier, and Paul Neiman. 2015. "High-Elevation Precipitation Patterns: Using Snow Measurements to Assess Daily Gridded Datasets across the Sierra Nevada, California." Journal of Hydrometeorology 16 (4): 1773–92. https://doi.org/10.1175/JHM-D-15-0019.1.
- Luo, Lifeng, and Eric F. Wood. 2008. "Use of Bayesian Merging Techniques in a Multimodel Seasonal Hydrologic Ensemble Prediction System for the Eastern United States." Journal of Hydrometeorology 9 (5): 866–84. https://doi.org/10.1175/2008JHM980.1.
- Lute, A. C., John T. Abatzoglou, and Katherine C. Hegewisch. 2015. "Projected Changes in Snowfall Extremes and Interannual Variability of Snowfall in the Western United States." Water Resources Research 51 (2): 960–72. https://doi.org/10.1002/2014WR016267.
- Lynker. 2019. "CRAM Water Resources Modeling Tool." https://www.lynker.com/wpcontent/uploads/CRAM-Model-Lynker.pdf.
- Ma, Chenchen. 2017. "Evaluating and Correcting Sensor Change Artifacts in the SNOTEL Temperature Records, Southern Rocky Mountains, Colorado." Ft. Collins, CO: Colorado State University.
- MacDonald, Glen M., and Roslyn A. Case. 2005. "Variations in the Pacific Decadal Oscillation over the Past Millennium." Geophysical Research Letters 32 (8). https://doi.org/10.1029/2005GL022478.
- MacDonald, Glen M., and Abbie H. Tingstad. 2007. "Recent and Multicentennial Precipitation Variability and Drought Occurrence in the Uinta Mountains Region, Utah." Arctic, Antarctic, and Alpine Research 39 (4): 549–55. https://doi.org/10.1657/1523-0430(06-070)[MACDONALD]2.0.CO;2.
- Mahoney, Kelly, Michael Alexander, James D. Scott, and Joseph J. Barsugli. 2013. "High-Resolution Downscaled Simulations of Warm-Season Extreme Precipitation Events in the Colorado Front Range under Past and Future Climates." Journal of Climate 26 (21): 8671–89. https://doi.org/10.1175/JCLI-D-12-00744.1.
- Maloney, Eric D., and Dennis L. Hartmann. 2000. "Modulation of Eastern North Pacific Hurricanes by the Madden–Julian Oscillation." Journal of Climate 13: 10.
- Mamalakis, Antonios, Jin-Yi Yu, James T. Randerson, Amir AghaKouchak, and Efi Foufoula-Georgiou. 2018. "A New Interhemispheric Teleconnection Increases Predictability of Winter Precipitation in Southwestern US." Nature Communications 9 (1). https://doi.org/10.1038/s41467-018-04722-7.
- Mantua, Nathan J., Michael Dettinger, Thomas C. Pagano, and Pedro Restrepo. 2008. "A Description and Evaluation of Hydrologic and Climate Forecast and Data Products That Support Decision-Making for Water Resource Managers." Asheville, NC.

https://pdfs.semanticscholar.org/ad74/f7701476a309e366190b246936fe0e150a7d.pdf?_ga=2.1 74838242.1797202885.1563210564-120100695.1562772778.

- Mantua, Nathan J., Steven R. Hare, Yuan Zhang, John M. Wallace, and Robert C. Francis. 1997. "A Pacific Interdecadal Climate Oscillation with Impacts on Salmon Production." Bulletin of the American Meteorological Society 78 (6): 1069–79. https://doi.org/10.1175/1520-0477(1997)078<1069:APICOW>2.0.CO;2.
- Maraun, Douglas. 2016. "Bias Correcting Climate Change Simulations a Critical Review." Current Climate Change Reports 2 (4): 211–20. https://doi.org/10.1007/s40641-016-0050-x.
- Maraun, Douglas, Theodore G. Shepherd, Martin Widmann, Giuseppe Zappa, Daniel Walton, José M. Gutiérrez, Stefan Hagemann, et al. 2017. "Towards Process-Informed Bias Correction of Climate Change Simulations." Nature Climate Change 7 (11): 764–73. https://doi.org/10.1038/nclimate3418.
- Marco, J. B., R. Harboe, and J. D. Salas. 1993. Stochastic Hydrology and Its Use in Water Resources Systems Simulation and Optimization. Vol. 237. NATO ASI Series, E. Kluwer Academic Publishers.
- Mariotti, Annarita, Cory Baggett, Elizabeth A. Barnes, Emily Becker, Amy Butler, Dan C. Collins, Paul A. Dirmeyer, et al. 2020. "Windows of Opportunity for Skillful Forecasts Subseasonal to Seasonal and Beyond." Bulletin of the American Meteorological Society, January, BAMS-D-18-0326.1. https://doi.org/10.1175/BAMS-D-18-0326.1.
- Mariotti, Annarita, Paolo M. Ruti, and Michel Rixen. 2018. "Progress in Subseasonal to Seasonal Prediction through a Joint Weather and Climate Community Effort." Npj Climate and Atmospheric Science 1 (1). https://doi.org/10.1038/s41612-018-0014-z.
- Matott, L. Shawn, Beth Hymiak, Camden Reslink, Christine Baxter, and Shirmin Aziz. 2013. "Telescoping Strategies for Improved Parameter Estimation of Environmental Simulation Models." Computers & Geosciences 60 (October): 156–67. https://doi.org/10.1016/j.cageo.2013.07.023.
- Maurer, Edwin P., and David W. Pierce. 2014. "Bias Correction Can Modify Climate Model Simulated Precipitation Changes without Adverse Effect on the Ensemble Mean." Hydrology and Earth System Sciences 18 (3): 915–25. https://doi.org/10.5194/hess-18-915-2014.
- Maurer, Edwin P., Andrew W. Wood, Jennifer C. Adam, Dennis P. Lettenmaier, and Bart Nijssen. 2002. "A Long-Term Hydrologically Based Dataset of Land Surface Fluxes and States for the Conterminous United States." Journal of Climate 15 (22): 3237–51. https://doi.org/10.1175/1520-0442(2002)015<3237:ALTHBD>2.0.CO;2.
- Maxwell, Reed M., Laura E. Condon, Stefan J. Kollet, Kate Maher, Roy Haggerty, and Mary Michael Forrester. 2016. "The Imprint of Climate and Geology on the Residence Times of Groundwater." Geophysical Research Letters 43 (2): 701–8. https://doi.org/10.1002/2015GL066916.
- Maxwell, Reed M., and Norman L. Miller. 2005. "Development of a Coupled Land Surface and Groundwater Model." Journal of Hydrometeorology 6 (3): 233–47. https://doi.org/10.1175/JHM422.1.
- McAfee, Stephanie A. 2014. "Consistency and the Lack Thereof in Pacific Decadal Oscillation Impacts on North American Winter Climate." Journal of Climate 27 (19): 7410–31. https://doi.org/10.1175/JCLI-D-14-00143.1.
- McAfee, Stephanie A., Galina Guentchev, and Jon Eischeid. 2014. "Reconciling Precipitation Trends in Alaska: 2. Gridded Data Analyses." Journal of Geophysical Research: Atmospheres 119 (24): 13,820-13,837. https://doi.org/10.1002/2014JD022461.
- McAfee, Stephanie A., Gregory J. McCabe, Stephen T. Gray, and Gregory T. Pederson. 2019. "Changing Station Coverage Impacts Temperature Trends in the Upper Colorado River Basin." International Journal of Climatology 39 (3): 1517–38. https://doi.org/10.1002/joc.5898.
- McAfee, Stephanie A., Joellen L. Russell, and Paul J. Goodman. 2011. "Evaluating IPCC AR4 Cool-Season Precipitation Simulations and Projections for Impacts Assessment over North America." Climate Dynamics 37 (11–12): 2271–87. https://doi.org/10.1007/s00382-011-1136-8.

- McCabe, Gregory J., and Steven L. Markstrom. 2007. "A Monthly Water-Balance Model Driven By a Graphical User Interface." Open-File Report 2007–1088. U.S. Geological Survey.
- McCabe, Gregory J., Michael A. Palecki, and Julio L. Betancourt. 2004. "Pacific and Atlantic Ocean Influences on Multidecadal Drought Frequency in the United States." Proceedings of the National Academy of Sciences 101 (12): 4136–41. https://doi.org/10.1073/pnas.0306738101.
- McCabe, Gregory J., and David M. Wolock. 2007. "Warming May Create Substantial Water Supply Shortages in the Colorado River Basin." Geophysical Research Letters 34 (22). https://doi.org/10.1029/2007GL031764.
- ------. 2019. "Hydroclimatology of the Mississippi River Basin." JAWRA Journal of the American Water Resources Association 55 (4): 1053–64. https://doi.org/10.1111/1752-1688.12749.
- McCabe, Gregory J., David M. Wolock, Gregory T. Pederson, Connie A. Woodhouse, and Stephanie A. McAfee. 2017. "Evidence That Recent Warming Is Reducing Upper Colorado River Flows." Earth Interactions 21 (10): 1–14. https://doi.org/10.1175/EI-D-17-0007.1.
- McGuire, Marketa, Andrew W. Wood, Alan F. Hamlet, and Dennis P. Lettenmaier. 2006. "Use of Satellite Data for Streamflow and Reservoir Storage Forecasts in the Snake River Basin." Journal of Water Resources Planning and Management 132 (2): 97–110. https://doi.org/10.1061/(ASCE)0733-9496(2006)132:2(97).
- McKinnon, Karen A., Andrew Poppick, Etienne Dunn-Sigouin, and Clara Deser. 2017. "An 'Observational Large Ensemble' to Compare Observed and Modeled Temperature Trend Uncertainty Due to Internal Variability." Journal of Climate 30 (19): 7585–98. https://doi.org/10.1175/JCLI-D-16-0905.1.
- McMahon, Thomas A., Richard M. Vogel, Murray C. Peel, and Geoffrey G.S. Pegram. 2007. "Global Streamflows – Part 1: Characteristics of Annual Streamflows." Journal of Hydrology 347 (3–4): 243–59. https://doi.org/10.1016/j.jhydrol.2007.09.002.
- McMillan, Hilary, Tobias Krueger, and Jim Freer. 2012. "Benchmarking Observational Uncertainties for Hydrology: Rainfall, River Discharge and Water Quality." Hydrological Processes 26 (26): 4078– 4111. https://doi.org/10.1002/hyp.9384.
- McMillan, Hilary, Jan Seibert, Asgeir Petersen-Overleir, Michel Lang, Paul White, Ton Snelder, Kit Rutherford, Tobias Krueger, Robert Mason, and Julie Kiang. 2017. "How Uncertainty Analysis of Streamflow Data Can Reduce Costs and Promote Robust Decisions in Water Management Applications." Water Resources Research 53 (7): 5220–28. https://doi.org/10.1002/2016WR020328.
- Mearns, Linda, S. Sain, L. R. Leung, M. S. Bukovsky, S. McGinnis, S. Biner, D. Caya, et al. 2013. "Climate Change Projections of the North American Regional Climate Change Assessment Program (NARCCAP)." Climatic Change 120 (4): 965–75. https://doi.org/10.1007/s10584-013-0831-3.
- Mearns, Linda, Seth McGinnis, Daniel Korytina, Raymond Arritt, Sébastien Biner, Melissa Bukovsky, Hsin-I Chang, et al. 2017. "The NA-CORDEX Dataset." UCAR/NCAR. https://doi.org/10.5065/d6sj1jch.
- Meko, David M., Charles W. Stockton, and W. R. Boggess. 1995. "The Tree-Ring Record of Severe Sustained Drought." Journal of the American Water Resources Association 31 (5): 789–801. https://doi.org/10.1111/j.1752-1688.1995.tb03401.x.
- Meko, David M., and Connie A. Woodhouse. 2011. "Dendroclimatology, Dendrohydrology, and Water Resources Management." In Tree Rings and Climate: Progress and Prospects. Springer.
- Meko, David M., Connie A. Woodhouse, Christopher A. Baisan, Troy Knight, Jeffrey J. Lukas, Malcolm K. Hughes, and Matthew W. Salzer. 2007. "Medieval Drought in the Upper Colorado River Basin." Geophysical Research Letters 34 (10). https://doi.org/10.1029/2007GL029988.

- Meko, David M., Connie A. Woodhouse, and E.R. Bigio. 2017. "Final Report: Southern California Tree-Ring Study." California Department of Water Resources. https://data.ca.gov/dataset/paleodendrochronological-tree-ring-hyrdoclimatic-reconstructions-northern-and-southern-14.
- Meko, David M., Connie A. Woodhouse, and K. Morino. 2012. "Dendrochronology and Links to Streamflow." Journal of Hydrology 412–413 (January): 200–209. https://doi.org/10.1016/j.jhydrol.2010.11.041.
- Mendoza, Pablo A., Martyn P. Clark, Michael Barlage, Balaji Rajagopalan, Luis Samaniego, Gab Abramowitz, and Hoshin Vijai Gupta. 2015. "Are We Unnecessarily Constraining the Agility of Complex Process-based Models?" Water Resources Research 51 (1): 716–28.
- Mendoza, Pablo A., Andrew W. Wood, Elizabeth Clark, Eric Rothwell, Martyn P. Clark, Bart Nijssen, Levi D. Brekke, and Jeffrey R. Arnold. 2017. "An Intercomparison of Approaches for Improving Operational Seasonal Streamflow Forecasts." Hydrology and Earth System Sciences 21 (7): 3915–35. https://doi.org/10.5194/hess-21-3915-2017.
- Menne, Matthew J., Imke Durre, Russell S. Vose, Byron E. Gleason, and Tamara G. Houston. 2012. "An Overview of the Global Historical Climatology Network-Daily Database." Journal of Atmospheric and Oceanic Technology 29 (7): 897–910. https://doi.org/10.1175/JTECH-D-11-00103.1.
- Menne, Matthew J., and Claude N. Williams. 2009. "Homogenization of Temperature Series via Pairwise Comparisons." Journal of Climate 22 (7): 1700–1717. https://doi.org/10.1175/2008JCLI2263.1.
- Menne, Matthew J., Claude N. Williams, and Russell S. Vose. 2009. "The U.S. Historical Climatology Network Monthly Temperature Data, Version 2." Bulletin of the American Meteorological Society 90 (7): 993–1008. https://doi.org/10.1175/2008BAMS2613.1.
- Mesinger, Fedor, Geoff DiMego, Eugenia Kalnay, Kenneth Mitchell, Perry C. Shafran, Wesley Ebisuzaki, Dušan Jović, et al. 2006. "North American Regional Reanalysis." Bulletin of the American Meteorological Society 87 (3): 343–60. https://doi.org/10.1175/BAMS-87-3-343.
- Michaelsen, Joel. 1987. "Cross-Validation in Statistical Climate Forecast Models." Journal of Climate and Applied Meteorology 26: 1589–1600.
- Michaelsen, Joel, H. A. Loaiciga, L. Haston, and S. Garver. 1990. "Estimating Drought Probabilities in California Using Tree Rings. California Department of Water Resources Report B- 57105." University of California, Santa Barbara CA.
- Miller, Matthew P., Susan G. Buto, David D. Susong, and Christine A. Rumsey. 2016. "The Importance of Base Flow in Sustaining Surface Water Flow in the Upper Colorado River Basin." Water Resources Research 52 (5): 3547–62. https://doi.org/10.1002/2015WR017963.
- Miller, W. Paul, R. Alan Butler, Thomas Piechota, James Prairie, Katrina Grantz, and Gina DeRosa. 2012.
 "Water Management Decisions Using Multiple Hydrologic Models within the San Juan River Basin under Changing Climate Conditions." Journal of Water Resources Planning and Management 138 (5): 412–20. https://doi.org/10.1061/(ASCE)WR.1943-5452.0000237.
- Miller, W. Paul, Gina M. DeRosa, Subhrendu Gangopadhyay, and Juan B. Valdés. 2013. "Predicting Regime Shifts in Flow of the Gunnison River under Changing Climate Conditions: Regime Shifts Over the Gunnison River Basin." Water Resources Research 49 (5): 2966–74. https://doi.org/10.1002/wrcr.20215.
- Miller, W. Paul, Thomas Piechota, Subhrendu Gangopadhyay, and Tom Pruitt. 2011. "Development of Streamflow Projections Under Changing Climate Conditions Over Colorado River Basin Headwaters." Hydrol. Earth Syst. Sci., 21.
- Milly, P. C. D., Julio Betancourt, Malin Falkenmark, Robert M. Hirsch, Zbigniew W. Kundzewicz, Dennis P. Lettenmaier, and Ronald J. Stouffer. 2008. "Stationarity Is Dead: Whither Water Management?" Science 319 (5863): 573–74. https://doi.org/10.1126/science.1151915.

- Milly, P. C. D., Julio Betancourt, Malin Falkenmark, Robert M. Hirsch, Zbigniew W. Kundzewicz, Dennis P. Lettenmaier, Ronald J. Stouffer, Michael D. Dettinger, and Valentina Krysanova. 2015. "On Critiques of 'Stationarity Is Dead: Whither Water Management?'" Water Resources Research 51 (9): 7785–89. https://doi.org/10.1002/2015WR017408.
- Milly, P. C. D., and K. A. Dunne. 2020. "Colorado River Flow Dwindles as Warming-Driven Loss of Reflective Snow Energizes Evaporation." Science, February. https://doi.org/10.1126/science.aay9187.
- Milly, P. C. D., K. A. Dunne, and A. V. Vecchia. 2005. "Global Pattern of Trends in Streamflow and Water Availability in a Changing Climate." Nature 438 (7066): 347–50. https://doi.org/10.1038/nature04312.
- Mitchell, Kenneth E. 2004. "The Multi-Institution North American Land Data Assimilation System (NLDAS): Utilizing Multiple GCIP Products and Partners in a Continental Distributed Hydrological Modeling System." Journal of Geophysical Research 109 (D7). https://doi.org/10.1029/2003JD003823.
- Mizukami, Naoki, Martyn P. Clark, Ethan D. Gutmann, Pablo A. Mendoza, Andrew J. Newman, Bart Nijssen, Ben Livneh, Lauren E. Hay, Jeffrey R. Arnold, and Levi D. Brekke. 2016. "Implications of the Methodological Choices for Hydrologic Portrayals of Climate Change over the Contiguous United States: Statistically Downscaled Forcing Data and Hydrologic Models." Journal of Hydrometeorology 17 (1): 73–98. https://doi.org/10.1175/JHM-D-14-0187.1.
- Mizukami, Naoki, Martyn P. Clark, Andrew J. Newman, Andrew W. Wood, Ethan D. Gutmann, Bart Nijssen, Oldrich Rakovec, and Luis Samaniego. 2017. "Towards Seamless Large-Domain Parameter Estimation for Hydrologic Models." Water Resources Research 53 (9): 8020–40. https://doi.org/10.1002/2017WR020401.
- Mizukami, Naoki, Martyn P. Clark, K. Sampson, B. Nijssen, Yixin Mao, Hilary McMillan, R. J. Viger, et al. 2016. "MizuRoute Version 1: A River Network Routing Tool for a Continental Domain Water Resources Applications." Geoscientific Model Development 9 (6): 2223–38.
- Mo, Kingtse C. 2003. "Ensemble Canonical Correlation Prediction of Surface Temperature over the United States." Journal of Climate 16 (11): 1665–83. https://doi.org/10.1175/1520-0442(2003)016<1665:ECCPOS>2.0.CO;2.
- Mo, Kingtse C., and Dennis P. Lettenmaier. 2014. "Hydrologic Prediction over the Conterminous United States Using the National Multi-Model Ensemble." Journal of Hydrometeorology 15 (4): 1457– 72. https://doi.org/10.1175/JHM-D-13-0197.1.
- Mo, Kingtse C., Jae-Kyung E. Schemm, and Soo-Hyun Yoo. 2009. "Influence of ENSO and the Atlantic Multidecadal Oscillation on Drought over the United States." Journal of Climate 22 (22): 5962– 82. https://doi.org/10.1175/2009JCLI2966.1.
- Monteith, J. L. 1965. "Evaporation and Environment." Symposia of the Society for Experimental Biology 19: 205–34.
- Moradkhani, Hamid, and Matthew Meier. 2010. "Long-Lead Water Supply Forecast Using Large-Scale Climate Predictors and Independent Component Analysis." Journal of Hydrologic Engineering 15 (10): 744–62. https://doi.org/10.1061/(ASCE)HE.1943-5584.0000246.
- Moreo, Michael T., and Amy Swancar. 2013. "Evaporation from Lake Mead, Nevada and Arizona, March 2010 through February 2012." Scientific Investigations Report 2013–5229. Scientific Investigations Report. U.S. Geological Survey. https://pubs.usgs.gov/sir/2013/5229/.
- Mote, Philip W., Levi Brekke, Philip B. Duffy, and Ed Maurer. 2011. "Guidelines for Constructing Climate Scenarios." Eos, Transactions American Geophysical Union 92 (31): 257–58. https://doi.org/10.1029/2011EO310001.
- Mote, Philip W., Alan F. Hamlet, Martyn P. Clark, and Dennis P. Lettenmaier. 2005. "Declining Mountain Snowpack in Western North America." Bulletin of the American Meteorological Society 86 (1): 39–50. https://doi.org/10.1175/BAMS-86-1-39.

- Mote, Philip W., Sihan Li, Dennis P. Lettenmaier, Mu Xiao, and Ruth Engel. 2018. "Dramatic Declines in Snowpack in the Western US." Npj Climate and Atmospheric Science 1 (1). https://doi.org/10.1038/s41612-018-0012-1.
- Mundhenk, Bryan D., Elizabeth A. Barnes, Eric D. Maloney, and Cory F. Baggett. 2018. "Skillful Empirical Subseasonal Prediction of Landfalling Atmospheric River Activity Using the Madden–Julian Oscillation and Quasi-Biennial Oscillation." Npj Climate and Atmospheric Science 1 (1): 20177. https://doi.org/10.1038/s41612-017-0008-2.
- Munson, Seth M., Jayne Belnap, and Gregory S. Okin. 2011. "Responses of Wind Erosion to Climate-Induced Vegetation Changes on the Colorado Plateau." Proceedings of the National Academy of Sciences 108 (10): 3854–59. https://doi.org/10.1073/pnas.1014947108.
- Naghettini, Mauro. 2016. Fundamentals of Statistical Hydrology. New York, NY: Springer Science+Business Media. https://doi-org.colorado.idm.oclc.org/10.1007/978-3-319-43561-9.
- Najafi, Mohammad Reza, and Hamid Moradkhani. 2015. "Ensemble Combination of Seasonal Streamflow Forecasts." Journal of Hydrologic Engineering 21 (1): 04015043. https://doi.org/10.1061/(ASCE)HE.1943-5584.0001250.
- NASA. 2019. "Rising to New Challenges for California's Snow Forecasting Program."
- Nash, Linda L., and Peter H. Gleick. 1991. "Sensitivity of Streamflow in the Colorado Basin to Climatic Changes." Journal of Hydrology 125 (3–4): 221–41. https://doi.org/10.1016/0022-1694(91)90030-L.
- Nathanson, Milton. 1978. "Updating the Hoover Dam Documents, 1978." Reclamation. http://www.riversimulator.org/Resources/LawOfTheRiver/HooverDamDocs/UpdatingHoover1978 .pdf.
- National Academies, Board on Atmospheric Sciences and Climate, Ocean Studies Board, Division on Earth and Life Studies, and National Academies of Sciences, Engineering, and Medicine. 2016. Next Generation Earth System Prediction: Strategies for Subseasonal to Seasonal Forecasts. Washington, D.C.: National Academies Press. https://doi.org/10.17226/21873.
- National Interagency Fire Center. n.d. "Remote Automatic Weather Stations (RAWS)." Remote Automatic Weather Stations. https://raws.nifc.gov/.
- National Oceanic and Atmospheric Administration. 2019. "Cooperative Observer Network." Cooperative Observer Network. 2019. https://www.ncdc.noaa.gov/data-access/land-basedstation-data/land-based-datasets/cooperative-observer-network-coop.
- n.d. "Automated Surface Observing System (ASOS)." Automated Surface Observing System. https://www.ncdc.noaa.gov/data-access/land-based-station-data/land-baseddatasets/automated-surface-observing-system-asos.
- . n.d. "Automated Weather Observing System (AWOS)." Automated Weather Observing System. https://www.ncdc.noaa.gov/data-access/land-based-station-data/land-baseddatasets/automated-weather-observing-system-awos.
- . n.d. "CLIMGRID." Readme File for CLIMGRID. https://data.noaa.gov/dataset/dataset/gridded-5km-ghcn-daily-temperature-and-precipitation-dataset-version-1/resource/72ce7666-9b67-4f58b433-d9db15320702.
- National Research Council. 2003. Critical Issues in Weather Modification Research. Washington, D.C.: National Academies Press. https://doi.org/10.17226/10829.
- . 2004. Assessing the National Streamflow Information Program. https://doi.org/10.17226/10967.
- ------. 2007. Colorado River Basin Water Management: Evaluating and Adjusting to Hydroclimatic Variability. Washington, D.C.: National Academies Press. https://doi.org/10.17226/11857.
- National Weather Service. n.d. "Automated Surface Observing Systems." ASOS National Program Automated Surface Observing Systems. https://www.weather.gov/asos/asostech.
- ——. n.d. "Cooperative Observer Program (COOP)." Cooperative Observer Program. https://www.weather.gov/coop/overview.

- National Wildfire Coordinating Group. 2014. "Interagency Wildland Fire Weather Station Standards & Guidelines," 50.
- Natural Resource Conservation Service. n.d. "Automated Soil Climate Monitoring." Automated Soil Climate Monitoring. https://www.wcc.nrcs.usda.gov/about/mon_scan.html.
- ------. n.d. "Snow Telemetry (SNOTEL) and Snow Course Data and Products." Snow Telemetry and Snow Course Data and Products. https://www.wcc.nrcs.usda.gov/snow/.
- NCAR, Weather Modification Incorporated, University of Wyoming, Heritage Environmental Consultants, Desert Research Institute (DRI), and University of Alabama. 2014. "The Wyoming Weather Modification Project Pilot Program: Level II Study. Draft Executive Summary." Wyoming Water Development Commission.
 - http://wwdc.state.wy.us/weathermod/WYWeatherModPilotProgramExecSummary.html.
- Nearing, Grey S., Benjamin L. Ruddell, Martyn P. Clark, Bart Nijssen, and Christa Peters-Lidard. 2018. "Benchmarking and Process Diagnostics of Land Models." Journal of Hydrometeorology 19 (11): 1835–52. https://doi.org/10.1175/JHM-D-17-0209.1.
- Neff, J. C., A. P. Ballantyne, G. L. Farmer, N. M. Mahowald, J. L. Conroy, C. C. Landry, J. T. Overpeck, T. H. Painter, C. R. Lawrence, and R. L. Reynolds. 2008. "Increasing Eolian Dust Deposition in the Western United States Linked to Human Activity." Nature Geoscience 1 (3): 189–95. https://doi.org/10.1038/ngeo133.
- Newman, Andrew J., Martyn P. Clark, Jason Craig, Bart Nijssen, Andrew W. Wood, Ethan D. Gutmann, Naoki Mizukami, Levi Brekke, and Jeff R. Arnold. 2015. "Gridded Ensemble Precipitation and Temperature Estimates for the Contiguous United States." Journal of Hydrometeorology 16 (6): 2481–2500. https://doi.org/10.1175/JHM-D-15-0026.1.
- Newman, Andrew J., Martyn P. Clark, Ryan J. Longman, and Thomas W. Giambelluca. 2019. "Methodological Intercomparisons of Station-Based Gridded Meteorological Products: Utility, Limitations, and Paths Forward." Journal of Hydrometeorology 20 (3): 531–47. https://doi.org/10.1175/JHM-D-18-0114.1.
- Newman, Matthew, Michael A. Alexander, Toby R. Ault, Kim M. Cobb, Clara Deser, Emanuele Di Lorenzo, Nathan J. Mantua, et al. 2016. "The Pacific Decadal Oscillation, Revisited." Journal of Climate 29 (12): 4399–4427. https://doi.org/10.1175/JCLI-D-15-0508.1.
- Newman, Matthew, Gilbert P. Compo, and Michael A. Alexander. 2003. "ENSO-Forced Variability of the Pacific Decadal Oscillation." Journal of Climate 16 (23): 3853–57. https://doi.org/10.1175/1520-0442(2003)016<3853:EVOTPD>2.0.CO;2.
- Niu, Guo-Yue, Zong-Liang Yang, Kenneth E. Mitchell, Fei Chen, Michael B. Ek, Michael Barlage, Anil Kumar, et al. 2011. "The Community Noah Land Surface Model with Multiparameterization Options (Noah-MP): 1. Model Description and Evaluation with Local-Scale Measurements." Journal of Geophysical Research: Atmospheres 116 (D12). https://doi.org/10.1029/2010JD015139.
- NOAA Earth System Research Laboratory. n.d. "Livneh Daily CONUS Near-Surface Gridded Meteorological and Derived Hydrometeorological Data." Livneh Daily CONUS Near-Surface Gridded Meteorological and Derived Hydrometeorological Data. https://www.esrl.noaa.gov/psd/data/gridded/data.livneh.html.
- NOAA National Centers for Environmental Information. n.d. "U.S. Climate Reference Network." Accessed November 17, 2019. https://www.ncdc.noaa.gov/crn/.
- NOAA National Environmental, Satellite, Data, and Information Service. 2007. "United States Climate Reference Network Functional Requirements Document." US Department of Commerce. NOAA-CRN/OSD-2003-0009R1UD0.
- Nowak, Kenneth, Martin P. Hoerling, Balaji Rajagopalan, and Edith Zagona. 2012. "Colorado River Basin Hydroclimatic Variability." Journal of Climate 25 (12): 4389–4403. https://doi.org/10.1175/JCLI-D-11-00406.1.

- Nowak, Kenneth, James Prairie, Balaji Rajagopalan, and Upmanu Lall. 2010. "A Nonparametric Stochastic Approach for Multisite Disaggregation of Annual to Daily Streamflow." Water Resources Research 46 (8). https://doi.org/10.1029/2009WR008530.
- NRCS. n.d. "NRCS (Natural Resources Conservation Service) Interactive Map 4.0." Accessed June 21, 2019. https://www.wcc.nrcs.usda.gov/webmap_beta/index.html.
- Oaida, Catalina M., John T. Reager, Konstantinos M. Andreadis, Cédric H. David, Steve R. Levoe, Thomas H. Painter, Kat J. Bormann, Amy R. Trangsrud, Manuela Girotto, and James S. Famiglietti. 2019. "A High-Resolution Data Assimilation Framework for Snow Water Equivalent Estimation across the Western United States and Validation with the Airborne Snow Observatory." Journal of Hydrometeorology 20 (3): 357–78. https://doi.org/10.1175/JHM-D-18-0009.1.
- Okumura, Yuko M., Pedro DiNezio, and Clara Deser. 2017. "Evolving Impacts of Multiyear La Niña Events on Atmospheric Circulation and U.S. Drought." Geophysical Research Letters 44 (22): 11,614-11,623. https://doi.org/10.1002/2017GL075034.
- O'Lenic, Edward A., David A. Unger, Michael S. Halpert, and Kenneth S. Pelman. 2008. "Developments in Operational Long-Range Climate Prediction at CPC." Weather and Forecasting 23 (3): 496– 515. https://doi.org/10.1175/2007WAF2007042.1.
- O'Neill, Brian C., Claudia Tebaldi, Detlef P. van Vuuren, Veronika Eyring, Pierre Friedlingstein, George Hurtt, Reto Knutti, et al. 2016. "The Scenario Model Intercomparison Project (ScenarioMIP) for CMIP6." Geoscientific Model Development 9 (9): 3461–82. https://doi.org/10.5194/gmd-9-3461-2016.
- Ostler, Don A. 2017. "Sixty-Ninth Annual Report of the Upper Colorado River Commission." Annual report 69. Salt Lake City, UT: Upper Colorado River Commission. http://www.ucrcommission.com/RepDoc/UCRCAnnualReports/69_UCRC_Annual_Report.pdf.
- Ouarda, Taha B. M. J., John W. Labadie, and Darrell G. Fontane. 1997. "Indexed Sequential Hydrologic Modeling for Hyropower Capacity Estimation." Journal of the American Water Resources Association 33 (6): 1337–49. https://doi.org/10.1111/j.1752-1688.1997.tb03557.x.
- Oyler, Jared W. n.d. "TopoWx." ScriMHub. http://www.scrimhub.org/resources/topowx/.
- Oyler, Jared W., Ashley Ballantyne, Kelsey Jencso, Michael Sweet, and Steven W. Running. 2015. "Creating a Topoclimatic Daily Air Temperature Dataset for the Conterminous United States Using Homogenized Station Data and Remotely Sensed Land Skin Temperature." International Journal of Climatology 35 (9): 2258–79. https://doi.org/10.1002/joc.4127.
- Oyler, Jared W., Solomon Z. Dobrowski, Ashley P. Ballantyne, Anna E. Klene, and Steven W. Running. 2015. "Artificial Amplification of Warming Trends across the Mountains of the Western United States." Geophysical Research Letters 42 (1): 153–61. https://doi.org/10.1002/2014GL062803.
- Oyler, Jared W., Solomon Z. Dobrowski, Zachary A. Holden, and Steven W. Running. 2016. "Remotely Sensed Land Skin Temperature as a Spatial Predictor of Air Temperature across the Conterminous United States." Journal of Applied Meteorology and Climatology 55 (7): 1441–57. https://doi.org/10.1175/JAMC-D-15-0276.1.
- Ozdogan, Mutlu, Yang Yang, George Allez, and Chelsea Cervantes. 2010. "Remote Sensing of Irrigated Agriculture: Opportunities and Challenges." Remote Sensing 2 (9): 2274–2304. https://doi.org/10.3390/rs2092274.
- Pagano, Thomas C., and David C. Garen. 2005. "A Recent Increase in Western U.S. Streamflow Variability and Persistence." Journal of Hydrometeorology 6 (2): 173–79. https://doi.org/10.1175/JHM410.1.
- Pagano, Thomas C., David C. Garen, Tom R. Perkins, and Phillip A. Pasteris. 2009. "Daily Updating of Operational Statistical Seasonal Water Supply Forecasts for the Western U.S.1." JAWRA Journal of the American Water Resources Association 45 (3): 767–78. https://doi.org/10.1111/j.1752-1688.2009.00321.x.

- Pagano, Thomas C., David Garen, and Soroosh Sorooshian. 2004. "Evaluation of Official Western U.S. Seasonal Water Supply Outlooks, 1922–2002." Journal of Hydrometeorology 5: 14.
- Pagano, Thomas C., Andrew W. Wood, Kevin Werner, and Rashawn Tama-Sweet. 2014. "Western U.S.
 Water Supply Forecasting: A Tradition Evolves." Eos, Transactions American Geophysical Union 95 (3): 28–29. https://doi.org/10.1002/2014EO030007.
- Painter, Thomas H., Andrew P. Barrett, Christopher C. Landry, Jason C. Neff, Maureen P. Cassidy, Corey R. Lawrence, Kathleen E. McBride, and G. Lang Farmer. 2007. "Impact of Disturbed Desert Soils on Duration of Mountain Snow Cover." Geophysical Research Letters 34 (12). https://doi.org/10.1029/2007GL030284.
- Painter, Thomas H., Daniel F. Berisford, Joseph W. Boardman, Kathryn J. Bormann, Jeffrey S. Deems, Frank Gehrke, Andrew Hedrick, et al. 2016. "The Airborne Snow Observatory: Fusion of Scanning Lidar, Imaging Spectrometer, and Physically-Based Modeling for Mapping Snow Water Equivalent and Snow Albedo." Remote Sensing of Environment 184 (October): 139–52. https://doi.org/10.1016/j.rse.2016.06.018.
- Painter, Thomas H., Ann C. Bryant, and S. McKenzie Skiles. 2012. "Radiative Forcing of Dust in Mountain Snow from MODIS Surface Reflectance Data." Geophysical Research Letters 39 (L17502).
- Painter, Thomas H., Jeffrey S. Deems, Jayne Belnap, Alan F. Hamlet, Christopher C. Landry, and Bradley Udall. 2010. "Response of Colorado River Runoff to Dust Radiative Forcing in Snow."
 Proceedings of the National Academy of Sciences 107 (40): 17125–30. https://doi.org/10.1073/pnas.0913139107.
- Painter, Thomas H., Karl Rittger, Ceretha McKenzie, Peter Slaughter, Robert E. Davis, and Jeff Dozier. 2009. "Retrieval of Subpixel Snow Covered Area, Grain Size, and Albedo from MODIS." Remote Sensing of Environment 113 (4): 868–79. https://doi.org/10.1016/j.rse.2009.01.001.
- Painter, Thomas H., S. McKenzie Skiles, Jeffrey S. Deems, W. Tyler Brandt, and Jeff Dozier. 2018. "Variation in Rising Limb of Colorado River Snowmelt Runoff Hydrograph Controlled by Dust Radiative Forcing in Snow." Geophysical Research Letters 45 (2): 797–808. https://doi.org/10.1002/2017GL075826.
- Painter, Thomas H., S. McKenzie Skiles, Jeffrey S. Deems, Ann C. Bryant, and Christopher C. Landry. 2012. "Dust Radiative Forcing in Snow of the Upper Colorado River Basin: 1. A 6 Year Record of Energy Balance, Radiation, and Dust Concentrations." Water Resources Research 48 (7). https://doi.org/10.1029/2012WR011985.
- Panofsky, Hans A., and G. Brier. 1968. Some Applications of Statistics to Meteorology. Earth and Mineral Sciences Continuing Education, College of Earth and Mineral Sciences.
- Pederson, Gregory T., Julio L. Betancourt, and Gregory J. McCabe. 2013. "Regional Patterns and Proximal Causes of the Recent Snowpack Decline in the Rocky Mountains, U.S." Geophysical Research Letters 40 (9): 1811–16. https://doi.org/10.1002/grl.50424.
- Pederson, Gregory T., Stephen T. Gray, Connie A. Woodhouse, Julio L. Betancourt, Daniel B. Fagre, Jeremy S. Littell, Emma Watson, Brian H. Luckman, and Lisa J. Graumlich. 2011. "The Unusual Nature of Recent Snowpack Declines in the North American Cordillera." Science 333 (6040): 332–35. https://doi.org/10.1126/science.1201570.
- Pegion, Kathy, Ben P. Kirtman, Emily Becker, Dan C. Collins, Emerson LaJoie, Robert Burgman, Ray Bell, et al. 2019. "The Subseasonal Experiment (SubX): A Multi-Model Subseasonal Prediction Experiment." Bulletin of the American Meteorological Society, July, BAMS-D-18-0270.1. https://doi.org/10.1175/BAMS-D-18-0270.1.
- Pendergrass, Angeline G., Reto Knutti, Flavio Lehner, Clara Deser, and Benjamin M. Sanderson. 2017. "Precipitation Variability Increases in a Warmer Climate." Scientific Reports 7 (1). https://doi.org/10.1038/s41598-017-17966-y.
- Penman, H. L. 1948. "Natural Evaporation from Open Water, Bare Soil and Grass." Proceedings of the Royal Society A 193 (1032). https://doi.org/10.1098/rspa.1948.0037.

- Peterson, Thomas C., David R. Easterling, Thomas R. Karl, Pavel Groisman, Neville Nicholls, Neil Plummer, Simon Torok, et al. 1998. "Homogeneity Adjustments of in Situ Atmospheric Climate Data: A Review." International Journal of Climatology 18 (13): 1493–1517. https://doi.org/10.1002/(SICI)1097-0088(19981115)18:13<1493::AID-JOC329>3.0.CO;2-T.
- Peterson, Thomas C., Russell Vose, Richard Schmoyer, and Vyachevslav Razuvaëv. 1998. "Global Historical Climatology Network (GHCN) Quality Control of Monthly Temperature Data." International Journal of Climatology 18 (11): 1169–79. https://doi.org/10.1002/(SICI)1097-0088(199809)18:11<1169::AID-JOC309>3.0.CO;2-U.
- Phillips, Morgan. 2013. "Estimates of Sublimation in the Upper Colorado River Basin." Master's, Colorado State University.
- Piechota, Thomas C., Francis H. S. Chiew, John A. Dracup, and Thomas A. McMahon. 1998. "Seasonal Streamflow Forecasting in Eastern Australia and the El Niño–Southern Oscillation." Water Resources Research 34 (11): 3035–44. https://doi.org/10.1029/98WR02406.
- Pierce, David W., Tim P. Barnett, Hugo G. Hidalgo, Tapash Das, Céline Bonfils, Benjamin D. Santer, Govindasamy Bala, et al. 2008. "Attribution of Declining Western U.S. Snowpack to Human Effects." Journal of Climate 21 (23): 6425–44. https://doi.org/10.1175/2008JCLI2405.1.
- Pierce, David W., Tim P. Barnett, B. D. Santer, and P. J. Gleckler. 2009. "Selecting Global Climate Models for Regional Climate Change Studies." Proceedings of the National Academy of Sciences 106 (21): 8441–46. https://doi.org/10.1073/pnas.0900094106.
- Pierce, David W., Daniel R. Cayan, Edwin P. Maurer, John T. Abatzoglou, and Katherine C. Hegewisch. 2015. "Improved Bias Correction Techniques for Hydrological Simulations of Climate Change." Journal of Hydrometeorology 16 (6): 2421–42. https://doi.org/10.1175/JHM-D-14-0236.1.
- Pierce, David W., Daniel R. Cayan, and Bridget L. Thrasher. 2014. "Statistical Downscaling Using Localized Constructed Analogs (LOCA)." Journal of Hydrometeorology 15 (6): 2558–85. https://doi.org/10.1175/JHM-D-14-0082.1.
- Pierce, David W., Julie F. Kalansky, and Daniel R. Cayan. 2018. "Climate, Drought, and Sea Level Scenarios for California's Fourth Climate Change Assessment."
- "Plans & Reports | Upper Colorado Region | Bureau of Reclamation." n.d. Accessed December 12, 2019. https://www.usbr.gov/uc/envdocs/plans.html#CCULR.
- Powell, Anthony. 2015. "Utilizing Probabilistic Forecasts for Colorado River Reservoir Operations Using a Mid-Term Probabilistic Operations Model for Decision Making and Risk Management." In Reno, NV, 11. Reno, NV: Advisory Committee on Water Information.
- Powell Consortium. 1995. "Severe Sustained Drought, Managing the Colorado River System in Time of Water Shortage."
- Prairie, James, and Russell Callejo. 2005. "Natural Flow and Salt Computation Methods, Calendar Years 1971-1995." US Bureau of Reclamation.
- Prairie, James, Kenneth Nowak, Balaji Rajagopalan, Upmanu Lall, and Terrance Fulp. 2008. "A Stochastic Nonparametric Approach for Streamflow Generation Combining Observational and Paleoreconstructed Data: An Approach for Streamflow Generation." Water Resources Research 44 (6). https://doi.org/10.1029/2007WR006684.
- Prairie, James, Balaji Rajagopalan, Terry J. Fulp, and Edith A. Zagona. 2006. "Modified K-NN Model for Stochastic Streamflow Simulation." Journal of Hydrologic Engineering 11 (4): 371–78. https://doi.org/10.1061/(ASCE)1084-0699(2006)11:4(371).
- Prairie, James, Balaji Rajagopalan, Upmanu Lall, and Terrance Fulp. 2007. "A Stochastic Nonparametric Technique for Space-Time Disaggregation of Streamflows." Water Resources Research 43 (3). https://doi.org/10.1029/2005WR004721.

- Prein, Andreas F., Wolfgang Langhans, Giorgia Fosser, Andrew Ferrone, Nikolina Ban, Klaus Goergen, Michael Keller, et al. 2015. "A Review on Regional Convection-permitting Climate Modeling: Demonstrations, Prospects, and Challenges." Reviews of Geophysics 53 (2): 323–61. https://doi.org/10.1002/2014RG000475.
- PRISM. 2016. "Descriptions of PRISM Spatial Climate Datasets for the Conterminous United States." http://www.prism.oregonstate.edu/documents/PRISM_datasets.pdf.
- Quayle, Robert Q., David R. Easterling, Thomas R. Karl, and Pamela J. Hughes. 1991. "Effects of Recent Thermomenter Changes in the Cooperative Station Network." Bulletin of the American Meteorological Society 72 (11): 1718–23.
- Raff, David, Levi Brekke, Kevin Werner, Andy Wood, and Kathleen White. 2013. "Short-Term Water Management Decisions: User Needs for Improved Climate, Weather, and Hydrologic Information." Technical report CWTS 2013-1. U.S. Army Corps of Engineers. https://www.usbr.gov/research/st/roadmaps/WaterSupply.pdf.
- Rajagopalan, Balaji, Kenneth Nowak, James Prairie, Martin Hoerling, Benjamin Harding, Joseph Barsugli, Andrea Ray, and Bradley Udall. 2009. "Water Supply Risk on the Colorado River: Can Management Mitigate?" Water Resources Research 45 (8). https://doi.org/10.1029/2008WR007652.
- Ralph, F. Martin, Jonathan J. Rutz, Jason M. Cordeira, Michael Dettinger, Michael Anderson, David Reynolds, Lawrence J. Schick, and Chris Smallcomb. 2019. "A Scale to Characterize the Strength and Impacts of Atmospheric Rivers." Bulletin of the American Meteorological Society 100 (2): 269–89. https://doi.org/10.1175/BAMS-D-18-0023.1.
- Rangwala, Imtiaz, Tim Bardsley, Marcus Pescinski, and Jim Miller. 2015. "SNOTEL Sensor Upgrade Has Caused Temperature Record Inhomogeneities for the Intermountain West: Implications for Climate Change Impact Assessments." Research Briefing. University of Colorado Boulder: Western Water Assessement.
- Rangwala, Imtiaz, and James R. Miller. 2010. "Twentieth Century Temperature Trends in Colorado's San Juan Mountains." Arctic, Antarctic, and Alpine Research 42 (1): 89–97. https://doi.org/10.1657/1938-4246-42.1.89.
- Rangwala, Imtiaz, Lesley L. Smith, Gabriel Senay, Joseph J. Barsugli, Stefanie Kagone, and Michael T. Hobbins. 2019. "Landscape Evaporative Response Index (LERI): A High Resolution Monitoring and Assessment of Evapotranspiration across the Contiguous United States." National and Regional Climate Adaptation Science Centers. https://doi.org/10.21429/43r4-3q68.
- "Rapid Refresh (RAP)." n.d. Accessed December 11, 2019. https://rapidrefresh.noaa.gov/.
- Rasmussen, Roy, Bruce Baker, John Kochendorfer, Tilden Meyers, Scott Landolt, Alexandre P. Fischer, Jenny Black, et al. 2012. "How Well Are We Measuring Snow: The NOAA/FAA/NCAR Winter Precipitation Test Bed." Bulletin of the American Meteorological Society 93 (6): 811–29. https://doi.org/10.1175/BAMS-D-11-00052.1.
- Rasmussen, Roy, Kyoko Ikeda, Changhai Liu, David Gochis, Martyn P. Clark, Aiguo Dai, Ethan D. Gutmann, et al. 2014. "Climate Change Impacts on the Water Balance of the Colorado Headwaters: High-Resolution Regional Climate Model Simulations." Journal of Hydrometeorology 15 (3): 1091–1116. https://doi.org/10.1175/JHM-D-13-0118.1.
- Rasmussen, Roy, Changhai Liu, Kyoko Ikeda, David Gochis, David Yates, Fei Chen, Mukul Tewari, et al. 2011. "High-Resolution Coupled Climate Runoff Simulations of Seasonal Snowfall over Colorado: A Process Study of Current and Warmer Climate." Journal of Climate 24 (12): 3015– 48. https://doi.org/10.1175/2010JCLI3985.1.

- Rasmussen, Roy, Sarah Tessendorf, Lulin Xue, Courtney Weeks, Kyoko Ikeda, Scott Landolt, Dan Breed, Terry Deshler, and Barry Lawrence. 2018. "Evaluation of the Wyoming Weather Modification Pilot Project (WWMPP) Using Two Approaches: Traditional Statistics and Ensemble Modeling." Journal of Applied Meteorology and Climatology 57 (11): 2639–60. https://doi.org/10.1175/JAMC-D-17-0335.1.
- Rasmusson, Eugene M., and Thomas H. Carpenter. 1982. "Variations in Tropical Sea Surface Temperature and Surface Wind Fields Associated with the Southern Oscillation/El Niño." Monthly Weather Review 110: 354–84. https://doi.org/10.1175/1520-0493(1982)110<0354:VITSST>2.0.CO;2.
- Rauber, Robert M., Bart Geerts, Lulin Xue, Jeffrey French, Katja Friedrich, Roy M. Rasmussen, Sarah A. Tessendorf, Derek R. Blestrud, Melvin L. Kunkel, and Shaun Parkinson. 2019. "Wintertime Orographic Cloud Seeding—A Review." Journal of Applied Meteorology and Climatology 58 (10): 2117–40. https://doi.org/10.1175/JAMC-D-18-0341.1.
- Ray, Andrea J., Joseph J. Barsugli, K. B. Averyt, Klaus Wolter, Martin P. Hoerling, Nolan J. Doesken, Bradley Udall, and R. S. Webb. 2008. "Climate Change in Colorado: A Synthesis to Support Water Resources Management and Adaptation."

https://wwa.colorado.edu/publications/reports/WWA_ClimateChangeColoradoReport_2008.pdf.

- Reclamation. 1969. "Report of the Committee on Probabilities and Test Studies to the Task Force on Operating Criteria for the Colorado River." US Bureau of Reclamation. http://www.riversimulator.org/Resources/USBR/ProbabilitiesOnOperatingCriteriaColoradoRiverB oR1969opt.pdf.
- ———. 1983. "Colorado River Simulation System Hydrology Data Base." US Bureau of Reclamation. https://www.usbr.gov/lc/region/g4000/NaturalFlow/Upper%20Basin_CRSS%20Hydrology%20Da ta_Base_1983.pdf.
- ———. 1985. Colorado River Simulation System CRSS System Overview. Denver, Colorado.
- ———. 1986. "Lake Powell Evaporation." Salt Lake City, UT: Upper Colorado Regional Office.
- ———. 2007a. "Draft EIS Colorado River Interim Guidelines for Lower Basin Shortages and Coordinated Operations for Lakes Powell and Mead, Appendix A – CRSS Model Documentation." https://www.usbr.gov/lc/region/programs/strategies/draftEIS/AppA.pdf.
- ———. 2007b. "Final EIS Colorado River Interim Guidelines for Lower Basin Shortages and Coordinated Operations for Lake Powell and Lake Mead, Appendix N – Analysis of Hydrologic Variability Sensitivity." https://www.usbr.gov/lc/region/programs/strategies/FEIS/index.html.
- ———. 2007d. "Final EIS, Colorado River Interim Guidelines for Lower Basin Shortages and Coordinated Operations for Lakes Powell and Mead, Appendix C-Upper Basin States Depletion Schedules." US Bureau of Reclamation. https://www.usbr.gov/lc/region/programs/strategies/FEIS/AppC.pdf.
- ———. 2007e. "Final EIS Colorado River Interim Guidelines for Lower Basin Shortages and Coordinated Operations for Lake Powell and Lake Mead, Chapter 1-Purpose and Need." https://www.usbr.gov/lc/region/programs/strategies/FEIS/Chp1.pdf.
- ———. 2007f. "Final EIS Colorado River Interim Guidelines for Lower Basin Shortages and Coordinated Operations for Lake Powell and Lake Mead, Volume 1." https://www.usbr.gov/lc/region/programs/strategies/FEIS/Vol1Front.pdf.
- _____. 2010. "Colorado River Modeling Work Group Charter."
 - https://www.usbr.gov/lc/region/programs/climateresearch/Charter_ModelingWorkGroup.pdf.
- ———. 2011. "West-Wide Climate Risk Assessments: Bias-Corrected and Spatially Downscaled Surface Water Projections." Technical Memorandum No. 86-68210-2011-01.

-. 2012a. "Colorado River Basin Water Supply and Demand Study, Appendix C11." https://www.usbr.gov/lc/region/programs/crbstudy/finalreport/Technical%20Report%20C%20-%20Water%20Demand%20Assessment/TR-C_Appendix11_FINAL.pdf. . 2012b. "Colorado River Basin Water Supply and Demand Study, Technical Report B-Water Supply Assessment." US Bureau of Reclamation. https://www.usbr.gov/lc/region/programs/crbstudy/finalreport/Technical%20Report%20B%20-%20Water%20Supply%20Assessment/TR-B_Water_Supply_Assessment_FINAL.pdf. . 2012c. "Colorado River Basin Water Supply and Demand Study-Appendix B4, Variable Infiltration Capacity (VIC) Hydrologic Modeling Methods and Simulations." US Bureau of Reclamation. https://www.usbr.gov/lc/region/programs/crbstudy/finalreport/Technical%20Report%20B%20-%20Water%20Supply%20Assessment/TR-B_Appendix4_FINAL.pdf. -. 2012d. "Colorado River Basin Water Supply and Demand Study-Technical Report C." Technical report. US Bureau of Reclamation. https://www.usbr.gov/lc/region/programs/crbstudy/finalreport/Technical%20Report%20C%20-%20Water%20Demand%20Assessment/TR-C-Water Demand Assessmemt FINAL.pdf. -. 2012e. "Colorado River Basin Water Supply and Demand Study." US Bureau of Reclamation. https://www.usbr.gov/lc/region/programs/crbstudy/finalreport/Study%20Report/CRBS_Study_Re port_FINAL.pdf. —. 2012f. "Colorado River Basin Water Supply and Demand Study-Technical Report G, CRSS Modeling Assumptions." https://www.usbr.gov/lc/region/programs/crbstudy/finalreport/Technical%20Report%20G%20-%20System%20Reliability%20Analysis%20and%20Evaluation%20of%20Options%20and%20Stat egies/TR-G Appendix2 FINAL Dec2012.pdf. -. 2014. "Downscaled CMIP3 and CMIP5 Hydrology Projections – Release of Hydrology Projections, Comparison with Preceding Information and Summary of User Needs." Department of Interior, US Bureau of Reclamation. —. 2015a. "Colorado River Basin Mid-Term Probabilistic Operations Model (MTOM) Overview and Description." US Bureau of Reclamation. —. 2015b. "Law of the Riverl Lower Colorado Region | Bureau of Reclamation." USBR.Gov. June 30, 2015. https://www.usbr.gov/lc/region/pao/lawofrvr.html. Downscaled CMIP5 Climate Projections (LOCA) and Comparison with Preceding Information." Reclamation. http://gdo-dcp.ucllnl.org/downscaled_cmip_projections/. -. 2016b. "SECURE Water Act Section 9503(c)— Reclamation Climate Change and Water 2016." US Bureau of Reclamation. —. 2016c. "Colorado River Accounting and Water Use Report: Arizona, California, and Nevada Calendar Year 2015." US Bureau of Reclamation. https://www.usbr.gov/lc/region/g4000/4200Rpts/DecreeRpt/2015/2015.pdf. —. 2018. "Colorado River Basin Ten Tribes Partnership Tribal Water Study." https://www.usbr.gov/lc/region/programs/crbstudy/tws/finalreport.html. —. 2019a. "AgriMet." Agrimet. 2019. https://www.usbr.gov/pn/agrimet/proginfo.html. —. 2019b. "Draft -Binational Task 4, Evaluation of Reclamation's 24-Month Study." ——. 2019c. "Colorado River Basin Drought Contingency Plans-Final Documents." November 2019. https://www.usbr.gov/dcp/finaldocs.html. —. 2019d. "Colorado River Basin Natural Flow and Salt Data." April 1, 2019. https://www.usbr.gov/lc/region/g4000/NaturalFlow/current.html. Reclamation.

- Reclamation, and Colorado Basin River Forecast Center. in preparation. "Draft Forecast and Reservoir Operation Modeling Uncertainty Scoping (FROMUS) Report."
- Redmond, Kelly T. 2003. "Climate Variability in the West: Complex Spatial Structure Associated with Topography, and Observational Issues." In Water and Climate in the Western United States, 29– 48. University of Colorado Press.
- Redmond, Kelly T., and Roy W. Koch. 1991. "Surface Climate and Streamflow Variability in the Western United States and Their Relationship to Large-Scale Circulation Indices." Water Resources Research 27 (9): 2381–99. https://doi.org/10.1029/91WR00690.
- Reges, Henry W., Nolan Doesken, Julian Turner, Noah Newman, Antony Bergantino, and Zach Schwalbe. 2016. "CoCoRaHS: The Evolution and Accomplishments of a Volunteer Rain Gauge Network." Bulletin of the American Meteorological Society 97 (10): 1831–46. https://doi.org/10.1175/BAMS-D-14-00213.1.
- Reggiani, Paolo, Murugesu Sivapalan, and S. Majid Hassanizadeh. 1998. "A Unifying Framework for Watershed Thermodynamics: Balance Equations for Mass, Momentum, Energy and Entropy, and the Second Law of Thermodynamics." Advances in Water Resources 22 (4): 367–98. https://doi.org/10.1016/S0309-1708(98)00012-8.
- Regonda, Satish Kumar, Balaji Rajagopalan, Martyn P. Clark, and John Pitlick. 2005. "Seasonal Cycle Shifts in Hydroclimatology over the Western United States." Journal of Climate 18 (2): 372–84. https://doi.org/10.1175/JCLI-3272.1.
- Revelle, R. R., and P. E. Waggoner. 1983. "Effects of a Carbon Dioxide-Induced Climatic Change on Water Supplies in the Western United States." Report of the Carbon Dioxide Assessment Committee. Washington, D.C.: National Academy of Sciences, National Academy Press.
- Reynolds, David. 2015. "Literature Review and Scientific Synthesis on the Efficacy of Winter Orographic Cloud Seeding - A Report to the Bureau of Reclamation." CIRES. https://wcr.colorado.edu/sites/default/files/project/files/Literature%20Review%20and%20Scienti fic%20Synthesis%20on%20the%20Efficacy%20of%20Winter%20Orographic%20Cloud%20Seedi ng_BOR_June%2010%202015_with%20Exec%20Summary_0.pdf.
- Rice, Jennifer L., Connie A. Woodhouse, and Jeffrey J. Lukas. 2009. "Science and Decision Making: Water Management and Tree-Ring Data in the Western United States." JAWRA Journal of the American Water Resources Association 45 (5): 1248–59. https://doi.org/10.1111/j.1752-1688.2009.00358.x.
- Ritchie, Justin, and Hadi Dowlatabadi. 2017. "Why Do Climate Change Scenarios Return to Coal?" Energy 140 (December): 1276–91. https://doi.org/10.1016/j.energy.2017.08.083.
- Robertson, Andrew W., and Frédéric Vitart. 2019. Sub-Seasonal to Seasonal Prediction. Elsevier.
- Robertson, D. E., P. Pokhrel, and Q. J. Wang. 2013. "Improving Statistical Forecasts of Seasonal Streamflows Using Hydrological Model Output." Hydrology and Earth System Sciences 17 (2): 579–93. https://doi.org/10.5194/hess-17-579-2013.
- Ropelewski, Chester F., and Michael S. Halpert. 1987. "Global and Regional Scale Precipitation Patterns Associated with the El Niño/Southern Oscillation (ENSO)." Monthly Weather Review 115: 1606– 26. https://doi.org/10.1175/1520-0493(1987)115<1606:GARSPP>2.0.CO;2.
- ———. 1989. "Precipitation Patterns Associated with the High Index Phase of the Southern Oscillation." Journal of Climate 2: 268–84. https://doi.org/10.1175/1520-0442(1989)002<0268:PPAWTH>2.0.CO;2.
- Rosenberg, Eric A., E. A. Clark, A. C. Steinemann, and Dennis P. Lettenmaier. 2013. "On the Contribution of Groundwater Storage to Interannual Streamflow Anomalies in the Colorado River Basin." Hydrology and Earth System Sciences 17 (4): 1475–91. https://doi.org/10.5194/hess-17-1475-2013.

- Rosenberg, Eric A., Andrew W. Wood, and Anne C. Steinemann. 2011. "Statistical Applications of Physically Based Hydrologic Models to Seasonal Streamflow Forecasts." Water Resources Research 47 (3). https://doi.org/10.1029/2010WR010101.
 - ——. 2013. "Informing Hydrometric Network Design for Statistical Seasonal Streamflow Forecasts." Journal of Hydrometeorology 14 (5): 1587–1604. https://doi.org/10.1175/JHM-D-12-0136.1.
- Rumsey, Christine A., Matthew P. Miller, David D. Susong, Fred D. Tillman, and David W. Anning. 2015. "Regional Scale Estimates of Baseflow and Factors Influencing Baseflow in the Upper Colorado River Basin." Journal of Hydrology: Regional Studies 4 (September): 91–107. https://doi.org/10.1016/j.ejrh.2015.04.008.
- Running, Steven, and Peter Thornton. 1996. "Generating Daily Surfaces of Temperature and Precipitation over Complex Topography." In GIS and Environmental Modeling: Progress and Research Issues., 93–98. https://scholarworks.umt.edu/ntsg_pubs/60.
- Rupp, David E., John T. Abatzoglou, Katherine C. Hegewisch, and Philip W. Mote. 2013. "Evaluation of CMIP5 20th Century Climate Simulations for the Pacific Northwest USA." Journal of Geophysical Research: Atmospheres 118 (19): 10,884-10,906. https://doi.org/10.1002/jgrd.50843.
- Rupp, David E., John T. Abatzoglou, and Philip W. Mote. 2017. "Projections of 21st Century Climate of the Columbia River Basin." Climate Dynamics 49 (5–6): 1783–99. https://doi.org/10.1007/s00382-016-3418-7.
- Saha, Suranjana, Shrinivas Moorthi, Xingren Wu, Jiande Wang, Sudhir Nadiga, Patrick Tripp, David Behringer, et al. 2014. "The NCEP Climate Forecast System Version 2." Journal of Climate 27 (6): 2185–2208. https://doi.org/10.1175/JCLI-D-12-00823.1.
- Salas, Jose D., J. W. Delleur, V. Yevjevich, and W. L. Lane. 1980. Applied Modeling of Hydrologic Time Series. Littleton, Colorado: Water Resources Publications.
- Salas, Jose D. 1992. "Analysis and Modeling of Hydrologic Time Series." In Handbook of Hydrology, David R. Maidment, Editor in Chief. McGraw-Hill, Inc.
- Salas, Jose D., Donald Frevert, Jeffrey Rieker, David King, Steffen Meyer, William Lane, and Edith Zagona. 2001. "New Developments on the SAMS Stochastic Hydrology Package." In Bridging the Gap, 1–6. The Rosen Plaza Hotel, Orlando, Florida, United States: American Society of Civil Engineers. https://doi.org/10.1061/40569(2001)143.
- Samaniego, Luis, Rohini Kumar, and Sabine Attinger. 2010. "Multiscale Parameter Regionalization of a Grid-Based Hydrologic Model at the Mesoscale." Water Resources Research 46 (5). https://doi.org/10.1029/2008WR007327.
- Sammis, Theodore W., Junming Wang, and David R. Miller. 2011. "The Transition of the Blaney-Criddle Formula to the Penman-Monteith Equation in the Western United States," 12.
- Sanderson, Benjamin M., Michael Wehner, and Reto Knutti. 2017. "Skill and Independence Weighting for Multi-Model Assessments." Geoscientific Model Development 10 (6): 2379–95. https://doi.org/10.5194/gmd-10-2379-2017.
- Scanlon, Bridget R., Zizhan Zhang, Robert C. Reedy, Donald R. Pool, Himanshu Save, Di Long, Jianli Chen, David M. Wolock, Brian D. Conway, and Daniel Winester. 2015. "Hydrologic Implications of GRACE Satellite Data in the Colorado River Basin." Water Resources Research 51 (12): 9891– 9903. https://doi.org/10.1002/2015WR018090.
- Scanlon, Bridget R., Zizhan Zhang, Himanshu Save, Alexander Y. Sun, Hannes Müller Schmied, Ludovicus P. H. van Beek, David N. Wiese, et al. 2018. "Global Models Underestimate Large Decadal Declining and Rising Water Storage Trends Relative to GRACE Satellite Data." Proceedings of the National Academy of Sciences 115 (6): E1080–89. https://doi.org/10.1073/pnas.1704665115.

- Schaake, John C., Qingyun Duan, Vazken Andréassian, Stewart Franks, Alan Hall, and George Leavesley. 2006. "The Model Parameter Estimation Experiment (MOPEX)." Journal of Hydrology, The model parameter estimation experiment, 320 (1): 1–2. https://doi.org/10.1016/j.jhydrol.2005.07.054.
- Schaake, John C., Qingyun Duan, Victor Koren, Kenneth E. Mitchell, Paul R. Houser, Eric F. Wood, Alan Robock, et al. 2004. "An Intercomparison of Soil Moisture Fields in the North American Land Data Assimilation System (NLDAS)." Journal of Geophysical Research 109 (D1): D01S90. https://doi.org/10.1029/2002JD003309.
- Schaefer, Garry L., and Ron F. Paetzold. 2001. "SNOTEL (SNOwpack TELemetry) and SCAN (Soil Climate Analysis Network)." In Proc. Intl. Workshop on Automated Weather Stations for Applications in Agriculture and Water Resources Management:, 7. Lincoln, NE.
- Schlesinger, Michael E., and Navin Ramankutty. 1994. "Low-Frequency Oscillation." Nature 372 (6506): 508–9. https://doi.org/10.1038/372508a0.
- Schneider, Dominik, and Noah P. Molotch. 2016. "Real-Time Estimation of Snow Water Equivalent in the Upper Colorado River Basin Using MODIS-Based SWE Reconstructions and SNOTEL Data." Water Resources Research 52 (10): 7892–7910. https://doi.org/10.1002/2016WR019067.
- Schneider, Stephen H. 2002. "Can We Estimate the Likelihood of Climatic Changes at 2100?" Climatic Change 52 (4): 441–51. https://doi.org/10.1023/A:1014276210717.
- Schubert, Siegfried, David Gutzler, Hailan Wang, Aiguo Dai, Tom Delworth, Clara Deser, Kirsten Findell, et al. 2009. "A U.S. CLIVAR Project to Assess and Compare the Responses of Global Climate Models to Drought-Related SST Forcing Patterns: Overview and Results." Journal of Climate 22 (19): 5251–72. https://doi.org/10.1175/2009JCLI3060.1.
- Schulman, Edmund. 1945. "Tree-Ring Hydrology of the Colorado Basin." University of Arizona Bulletin 15 (4): 51.
- ———. 1956. Dendroclimatic Changes in Semiarid America. University of Arizona Press, Tucson.

Scott, David W. 2015. Multivariate Density Estimation: Theory, Practice, and Visualization. Somerset, UNITED STATES: John Wiley & Sons, Incorporated.

http://ebookcentral.proquest.com/lib/ucb/detail.action?docID=1895499.

- Seager, Richard, Robert Burgman, Yochanan Kushnir, Amy Clement, Ed Cook, Naomi Naik, and Jennifer Miller. 2008. "Tropical Pacific Forcing of North American Medieval Megadroughts: Testing the Concept with an Atmosphere Model Forced by Coral-Reconstructed SSTs." Journal of Climate 21 (23): 6175–90. https://doi.org/10.1175/2008JCLI2170.1.
- Seager, Richard, Naomi Naik, and Gabriel A. Vecchi. 2010. "Thermodynamic and Dynamic Mechanisms for Large-Scale Changes in the Hydrological Cycle in Response to Global Warming." Journal of Climate 23 (17): 4651–68. https://doi.org/10.1175/2010JCLI3655.1.
- Seager, Richard, M. Ting, I. Held, Y. Kushnir, J. Lu, G. Vecchi, H.-P. Huang, et al. 2007. "Model Projections of an Imminent Transition to a More Arid Climate in Southwestern North America." Science 316 (5828): 1181–84. https://doi.org/10.1126/science.1139601.
- Seager, Richard, Mingfang Ting, Cuihua Li, Naomi Naik, Ben Cook, Jennifer Nakamura, and Haibo Liu. 2013. "Projections of Declining Surface-Water Availability for the Southwestern United States." Nature Climate Change 3 (5): 482–86. https://doi.org/10.1038/nclimate1787.
- SEI. 2019. "WEAP (Water Evaluation and Planning)." 2019. https://www.weap21.org.
- Senay, Gabriel B., Michael Budde, James Verdin, and Assefa Melesse. 2007. "A Coupled Remote Sensing and Simplified Surface Energy Balance Approach to Estimate Actual Evapotranspiration from Irrigated Fields." Sensors 7 (6): 979–1000. https://doi.org/10.3390/s7060979.
- Seo, Dong-Jun, Lee Cajina, Robert Corby, and Tracy Howieson. 2009. "Automatic State Updating for Operational Streamflow Forecasting via Variational Data Assimilation." Journal of Hydrology 367 (3–4): 255–75. https://doi.org/10.1016/j.jhydrol.2009.01.019.

- Seo, Dong-Jun, Victor Koren, and Neftali Cajina. 2003. "Real-Time Variational Assimilation of Hydrologic and Hydrometeorological Data into Operational Hydrologic Forecasting." Journal of Hydrometeorology 4: 627–41.
- Serinaldi, Francesco, and Chris G. Kilsby. 2015. "Stationarity Is Undead: Uncertainty Dominates the Distribution of Extremes." Advances in Water Resources 77 (March): 17–36. https://doi.org/10.1016/j.advwatres.2014.12.013.
- Serreze, Mark C., Martyn P. Clark, Richard L. Armstrong, David A. McGinnis, and Roger S. Pulwarty. 1999. "Characteristics of the Western United States Snowpack from Snowpack Telemetry (SNOTEL) Data." Water Resources Research 35 (7): 2145–60. https://doi.org/10.1029/1999WR900090.
- Seyfried, M. S., and B. P. Wilcox. 1995. "Scale and the Nature of Spatial Variability: Field Examples Having Implications for Hydrologic Modeling." Water Resources Research 31 (1): 173–84. https://doi.org/10.1029/94WR02025.
- Sharifazari, Salman, and Shahab Araghinejad. 2015. "Development of a Nonparametric Model for Multivariate Hydrological Monthly Series Simulation Considering Climate Change Impacts." Water Resources Management 29 (14): 5309–22. https://doi.org/10.1007/s11269-015-1119-3.
- Sharma, Ashish, David G. Tarboton, and Upmanu Lall. 1997. "Streamflow Simulation: A Nonparametric Approach." Water Resources Research 33 (2): 291–308. https://doi.org/10.1029/96WR02839.
- Shelton, M. L. 2009. Hydroclimatology: Perspectives and Applications. Cambridge University Press. https://books.google.com/books?id=7a2TspPRWmsC.
- Shen, Chaopeng. 2018. "A Transdisciplinary Review of Deep Learning Research and Its Relevance for Water Resources Scientists." Water Resources Research 54 (11): 8558–93. https://doi.org/10.1029/2018WR022643.
- Shepherd, Theodore G., Emily Boyd, Raphael A. Calel, Sandra C. Chapman, Suraje Dessai, Ioana M. Dima-West, Hayley J. Fowler, et al. 2018. "Storylines: An Alternative Approach to Representing Uncertainty in Physical Aspects of Climate Change." Climatic Change 151 (3–4): 555–71. https://doi.org/10.1007/s10584-018-2317-9.
- Sheppard, Paul R., Andrew C. Comrie, Gregory D. Packin, Kurt Angersbach, and Malcolm K. Hughes. 2002. "The Climate of the US Southwest." Climate Research 21: 219–38. https://doi.org/10.3354/cr021219.
- Siler, Nicholas, Cristian Proistosescu, and Stephen Po-Chedley. 2019. "Natural Variability Has Slowed the Decline in Western U.S. Snowpack since the 1980s." Geophysical Research Letters 46 (1): 346–55. https://doi.org/10.1029/2018GL081080.
- Singh, V. P. 1995. Computer Models of Watershed Hydrology. Highlands Ranch, CO: Water Resources Publications.
- Sitterson, Jan, Chris Knightes, Rajbir Parmar, Kurt Wolfe, Muluken Muche, and Brian Avant. 2017. "An Overview of Rainfall-Runoff Model Types." Washington, D.C.: U.S. Environmental Protection Agency. https://cfpub.epa.gov/si/si_public_record_report.cfm?dirEntryId=339328&Lab=NERL.
- Sivapalan, Murugesu, Günter Blöschl, Lu Zhang, and Rob Vertessy. 2003. "Downward Approach to Hydrological Prediction." Hydrological Processes 17 (11): 2101–11. https://doi.org/10.1002/hyp.1425.
- Skamarock, William C., and Joseph B. Klemp. 2008. "A Time-Split Nonhydrostatic Atmospheric Model for Weather Research and Forecasting Applications." Journal of Computational Physics 227 (7): 3465–85. https://doi.org/10.1016/j.jcp.2007.01.037.
- Skiles, S. McKenzie, Mark Flanner, Joseph M. Cook, Marie Dumont, and Thomas H. Painter. 2018. "Radiative Forcing by Light-Absorbing Particles in Snow." Nature Climate Change 8 (11): 964– 71. https://doi.org/10.1038/s41558-018-0296-5.

- Skiles, S. McKenzie, Thomas H. Painter, Jayne Belnap, Lacey Holland, Richard L. Reynolds, Harland L. Goldstein, and John Lin. 2015. "Regional Variability in Dust-on-Snow Processes and Impacts in the Upper Colorado River Basin." Hydrological Processes 29 (26): 5397–5413. https://doi.org/10.1002/hyp.10569.
- Skiles, S. McKenzie, Thomas H. Painter, Jeffrey S. Deems, Ann C. Bryant, and Christopher C. Landry. 2012. "Dust Radiative Forcing in Snow of the Upper Colorado River Basin: 2. Interannual Variability in Radiative Forcing and Snowmelt Rates." Water Resources Research 48 (7). https://doi.org/10.1029/2012WR011986.
- Slater, Andrew G. 2016. "Surface Solar Radiation in North America: A Comparison of Observations, Reanalyses, Satellite, and Derived Products." Journal of Hydrometeorology 17 (1): 401–20. https://doi.org/10.1175/JHM-D-15-0087.1.
- "SMAP/Sentinel-1 L2 Radiometer/Radar 30-Second Scene 3 Km EASE-Grid Soil Moisture, Version 2." 2018. NASA National Snow and Ice Data Center DAAC. https://doi.org/10.5067/ke1csvxmi95y.
- Sospedra-Alfonso, Reinel, Joe R. Melton, and William J. Merryfield. 2015. "Effects of Temperature and Precipitation on Snowpack Variability in the Central Rocky Mountains as a Function of Elevation." Geophysical Research Letters 42 (11): 4429–38. https://doi.org/10.1002/2015GL063898.
- Srinivas, V. V., and K. Srinivasan. 2005. "Hybrid Moving Block Bootstrap for Stochastic Simulation of Multi-Site Multi-Season Streamflows." Journal of Hydrology 302 (1): 307–30. https://doi.org/10.1016/j.jhydrol.2004.07.011.
- Srivastav, Roshan K., and Slobodan P. Simonovic. 2014. "An Analytical Procedure for Multi-Site, Multi-Season Streamflow Generation Using Maximum Entropy Bootstrapping." Environmental Modelling & Software 59 (September): 59–75. https://doi.org/10.1016/j.envsoft.2014.05.005.
- Stahle, David W., Edward R. Cook, Malcolm K. Cleaveland, Matthew D. Therrell, David M. Meko, Henri D. Grissino-Mayer, Emma Watson, and Brian H. Luckman. 2000. "Tree-Ring Data Document 16th Century Megadrought over North America." Eos, Transactions American Geophysical Union 81 (12): 121. https://doi.org/10.1029/00EO00076.
- Stahle, David W., Falko K. Fye, Edward R. Cook, and R. Daniel Griffin. 2007. "Tree-Ring Reconstructed Megadroughts over North America since a.d. 1300." Climatic Change 83 (1–2): 133–49. https://doi.org/10.1007/s10584-006-9171-x.
- Stainforth, David A., Thomas E. Downing, Richard Washington, Ana Lopez, and Mark New. 2007. "Issues in the Interpretation of Climate Model Ensembles to Inform Decisions." Philosophical Transactions of the Royal Society A: Mathematical, Physical and Engineering Sciences 365 (1857): 2163–77. https://doi.org/10.1098/rsta.2007.2073.
- Stan, Cristiana, David M. Straus, Jorgen S. Frederiksen, Hai Lin, Eric D. Maloney, and Courtney Schumacher. 2017. "Review of Tropical-Extratropical Teleconnections on Intraseasonal Time Scales: The Subseasonal to Seasonal (S2S) Teleconnection Sub-Project." Reviews of Geophysics 55 (4): 902–37. https://doi.org/10.1002/2016RG000538.
- Staschus, Konstantin, and Jerson Kelman. 1988. "Probabilistic Dependable Hydro Capacity: The Benefits of Synthetic Hydrology." In Computerized Decision Support Systems for Water Managers. New York, NY: American Society of Civil Engineers.
 - http://www.kelman.com.br/pdf/probabilistic_dependable/probabilistic%20dependable%20hydr o.pdf.
- Steinschneider, Scott, Rachel McCrary, Linda O. Mearns, and Casey Brown. 2015. "The Effects of Climate Model Similarity on Probabilistic Climate Projections and the Implications for Local, Risk-Based Adaptation Planning: INTERMODEL CORRELATION AND RISK." Geophysical Research Letters 42 (12): 5014–44. https://doi.org/10.1002/2015GL064529.
- Stewart, Iris T., Daniel R. Cayan, and Michael D. Dettinger. 2005. "Changes toward Earlier Streamflow Timing across Western North America." Journal of Climate 18 (8): 1136–55. https://doi.org/10.1175/JCLI3321.1.

- Stockton, Charles W. 1975. "Long Term Streamflow Records Reconstructed from Tree-Rings." University of Arizona Press, Tucson.
- Stockton, Charles W., and W. R. Boggess. 1979. "Geohydrological Implications of Climate Change on Water Resource Development." Fort Belvoir, VA: U.S. Army Coastal Engineering Research Center.
- Stockton, Charles W., and G. C. Jacoby. 1976. "Long-Term Surface-Water Supply and Streamflow Trends in the Upper Colorado River Basin. Lake Powell Research Project Bulletin No. 18, Institute of Geophysics and Planetary Physics." University of California at Los Angeles.
- Strachan, Scotty. 2016. "Observing Semi-Arid Ecoclimates across Mountain Gradients in the Great Basin, USA." Dissertation, University of Nevada, Reno.
- Strachan, Scotty, and Christopher Daly. 2017. "Testing the Daily PRISM Air Temperature Model on Semiarid Mountain Slopes: Testing PRISM Temperature in Mountains." Journal of Geophysical Research: Atmospheres 122 (11): 5697–5715. https://doi.org/10.1002/2016JD025920.
- Stratus Consulting. 2005. "Compendium on Methods and Tools to Evaluate Impacts of, and Vulnerability and Adaptation to, Climate Change-Final Draft Report." UNFCCC Secretariat. https://unfccc.int/files/adaptation/methodologies_for/vulnerability_and_adaptation/application/ pdf/consolidated_version_updated_021204.pdf.
- Sveinsson, O. G. B., Jose D. Salas, W. L. Lane, and D. K. Frevert. 2007. "Stochastic Analysis, Modeling, and Simulation (SAMS) Version 2007." Manual.
- Switanek, Matthew B., and Peter A. Troch. 2011. "Decadal Prediction of Colorado River Streamflow Anomalies Using Ocean-Atmosphere Teleconnections." Geophysical Research Letters 38 (23): n/a-n/a. https://doi.org/10.1029/2011GL049644.
- Tapley, Byron D., Bettadpur Srinivas, John C. Ries, Paul F. Thompson, and Michael M. Watkins. 2004. "GRACE Measurements of Mass Variability in the Earth System." Science 305 (5683): 503–5. https://doi.org/10.1126/science.1099192.
- Tarboton, David G. 1994. "The Source Hydrology of Severe Sustained Drought in the Southwestern United States." Journal of Hydrology 161 (1–4): 31–69. https://doi.org/10.1016/0022-1694(94)90120-1.
- . 1995. "Hydrologic Scenarios for Severe Sustained Drought in the Southwestern United States."
 Water Resources Bulletin 35 (5).
- Tarboton, David G., Ashish Sharma, and Upmanu Lall. 1998. "Disaggregation Procedures for Stochastic Hydrology Based on Nonparametric Density Estimation." Water Resources Research 34 (1): 107– 19. https://doi.org/10.1029/97WR02429.
- Tebaldi, Claudia, and Reto Knutti. 2007. "The Use of the Multi-Model Ensemble in Probabilistic Climate Projections." Philosophical Transactions of the Royal Society A: Mathematical, Physical and Engineering Sciences 365 (1857): 2053–75. https://doi.org/10.1098/rsta.2007.2076.
- Technical Committee on Standardization of Reference Evapotranspiration. 2005. The ASCE Standardized Reference Evapotranspiration Equation. Edited by Richard G. Allen, Ivan A. Walter, Ronald L. Elliott, Terry A. Howell, Daniel Itenfisu, Marvin E. Jensen, and Richard L. Snyder. Reston, VA: American Society of Civil Engineers. https://doi.org/10.1061/9780784408056.
- Tessendorf, Sarah A., Jeffrey R. French, Katja Friedrich, Bart Geerts, Robert M. Rauber, Roy M. Rasmussen, Lulin Xue, et al. 2019. "A Transformational Approach to Winter Orographic Weather Modification Research: The SNOWIE Project." Bulletin of the American Meteorological Society 100 (1): 71–92. https://doi.org/10.1175/BAMS-D-17-0152.1.
- Texas A&M University. 2019a. "Hydrologic Modeling Inventory Website." TAMU Hydrologic Modeling Inventory. 2019. https://hydrologicmodels.tamu.edu/.
 - ——. 2019b. "Water Rights Analysis Package." 2019. https://ceprofs.civil.tamu.edu/rwurbs/wrap.htm.

- Thirel, Guillaume, E. Martin, J.-F. Mahfouf, S. Massart, S. Ricci, and F. Habets. 2010. "A Past Discharges Assimilation System for Ensemble Streamflow Forecasts over France – Part 1: Description and Validation of the Assimilation System." Hydrology and Earth System Sciences 14 (8): 1623–37. https://doi.org/10.5194/hess-14-1623-2010.
- Thirel, Guillaume, E. Martin, J.-F. Mahfouf, S. Massart, S. Ricci, F. Regimbeau, and F. Habets. 2010. "A Past Discharge Assimilation System for Ensemble Streamflow Forecasts over France Part 2: Impact on the Ensemble Streamflow Forecasts." Hydrology and Earth System Sciences 14 (8): 1639–53. https://doi.org/10.5194/hess-14-1639-2010.
- Thober, Stephan, Rohini Kumar, Justin Sheffield, Juliane Mai, David Schäfer, and Luis Samaniego. 2015. "Seasonal Soil Moisture Drought Prediction over Europe Using the North American Multi-Model Ensemble (NMME)." Journal of Hydrometeorology 16 (6): 2329–44. https://doi.org/10.1175/JHM-D-15-0053.1.
- Thornton, Peter E., Hubert Hasenauer, and Michael A. White. 2000. "Simultaneous Estimation of Daily Solar Radiation and Humidity from Observed Temperature and Precipitation: An Application over Complex Terrain in Austria." Agricultural and Forest Meteorology 104 (4): 255–71. https://doi.org/10.1016/S0168-1923(00)00170-2.
- Thornton, Peter E., and Steven W. Running. 1999. "An Improved Algorithm for Estimating Incident Daily Solar Radiation from Measurements of Temperature, Humidity, and Precipitation." Agricultural and Forest Meteorology 93 (4): 211–28. https://doi.org/10.1016/S0168-1923(98)00126-9.
- Thornton, Peter E., Steven W. Running, and Michael A. White. 1997. "Generating Surfaces of Daily Meteorological Variables over Large Regions of Complex Terrain." Journal of Hydrology 190 (3– 4): 214–51. https://doi.org/10.1016/S0022-1694(96)03128-9.
- Thornton, Peter E., M. M. Thornton, B. W. Mayer, Y. Wei, R. Devarakonda, Russell S. Vose, and R. B.
 Cook. 2016. "Daymet: Daily Surface Weather Data on a 1-Km Grid for North America, Version 3." ORNL DAAC Distributed Active Archive Center for Biogeochemical Dynamics. 2016.
- Thrasher, Bridget, Jun Xiong, Weile Wang, Forrest Melton, Andrew Michaelis, and Ramakrishna Nemani. 2013. "Downscaled Climate Projections Suitable for Resource Management." Eos, Transactions American Geophysical Union 94 (37): 321–23. https://doi.org/10.1002/2013EO370002.
- Tighi, Shana Goffman. 2006. "Uncertainty Analysis: Mid-Term Operational Model for the Lower Colorado River." Master's, University of Nevada, Las Vegas.
- Timm, Oliver Elison, Thomas W. Giambelluca, and Henry F. Diaz. 2015. "Statistical Downscaling of Rainfall Changes in Hawai'i Based on the CMIP5 Global Model Projections: Downscaled Rainfall Changes in Hawai'i." Journal of Geophysical Research: Atmospheres 120 (1): 92–112. https://doi.org/10.1002/2014JD022059.
- Tippett, Michael K., Meghana Ranganathan, Michelle L'Heureux, Anthony G. Barnston, and Timothy DelSole. 2017. "Assessing Probabilistic Predictions of ENSO Phase and Intensity from the North American Multimodel Ensemble." Climate Dynamics, May. https://doi.org/10.1007/s00382-017-3721-y.
- Tipton, Royce, and Olin Kalmbach. 1965. "Water Supplies of the Colorado River--Available for Use by the States of the Upper Division and for Use from the Main Stem by the States of Arizona, California and Nevada in the Lower Basin." Engineering. Denver, Colorado: Upper Colorado River Commission. https://wwa.colorado.edu/resources/coloradoriver/docs/management/Tipton1965.pdf.
- Tokarska, Katarzyna B., Martin B. Stolpe, Sebastian Sippel, Erich M. Fischer, Christopher J. Smith, Flavio Lehner, and Reto Knutti. 2020. "Past Warming Trend Constrains Future Warming in CMIP6 Models." Science Advances 6 (12). https://doi.org/10.1126/sciadv.aaz9549.
- Tolson, B. A., and C. A. Shoemaker. 2006. "The Dynamically Dimensioned Search (DDS) Algorithm as a Robust Optimization Tool in Hydrologic Modeling." In AGU Fall Meeting Abstracts, 41:H41I-07. http://adsabs.harvard.edu/abs/2006AGUFM.H41I..07T.

- Tootle, Glenn A., Singh Ashok K., Thomas C. Piechota, and Farnham Irene. 2007. "Long Lead-Time Forecasting of U.S. Streamflow Using Partial Least Squares Regression." Journal of Hydrologic Engineering 12 (5): 442–51. https://doi.org/10.1061/(ASCE)1084-0699(2007)12:5(442).
- Topping, David J., John C. Schmidt, and L.E. Vierra Jr. 2003. "Computation and Analysis of the Instantaneous-Discharge Record for the Colorado River at Lees Ferry, Arizona : May 8, 1921, through September 30, 2000." USGS Numbered Series 1677. Professional Paper. Reston, VA: U.S. Geological Survey. http://pubs.er.usgs.gov/publication/pp1677.
- Tourre, Yves M., Balaji Rajagopalan, Yochanan Kushnir, Mathew Barlow, and Warren B. White. 2001. "Patterns of Coherent Decadal and Interdecadal Climate Signals in the Pacific Basin during the 20th Century." Geophysical Research Letters 28 (10): 2069–72. https://doi.org/10.1029/2000GL012780.
- Towler, Erin, Debasish PaiMazumder, and James Done. 2018. "Toward the Application of Decadal Climate Predictions." Journal of Applied Meteorology and Climatology 57 (3): 555–68. https://doi.org/10.1175/JAMC-D-17-0113.1.
- Udall, Bradley, and Jonathan Overpeck. 2017. "The Twenty-First Century Colorado River Hot Drought and Implications for the Future." Water Resources Research 53 (3): 2404–18. https://doi.org/10.1002/2016WR019638.
- URS. 2013. "Assessing Agricultural Consumptive Use in the Upper Colorado River Basin Phase I." http://www.ucrcommission.com/RepDoc/Studies/Assessing%20_Ag_CU_PhaseI.pdf.
- ------. 2016. "Assessing Agricultural Consumptive Use in the Upper Colorado River Basin Phase II." http://www.ucrcommission.com/RepDoc/Studies/Assessing%20_Ag_CU_PhaseII.pdf.
- US Army Corps of Engineers. 1971. "HEC-4 Monthly Streamflow Simulation User's Manual." United States Army Corps of Engineers, Department of Hydrologic Engineering Center. https://www.hec.usace.army.mil/publications/ComputerProgramDocumentation/HEC-4_UsersManual_(CPD-4).pdf.
- _____. 2012. "HEC-ResPRM." 2012. https://www.hec.usace.army.mil/software/hec-resprm/.
- US Geological Survey. 1977. "Water Resources Data for Colorado, Water Year 1975. Volume 2, Colorado River Basin." U.S. GEOLOGICAL SURVEY WATER-DATA REPORT CO-75-2. U.S. Geological Survey.
- ------. 2018a. "Federal Priorities Streamgages (FPS) Mapper." 2018. https://water.usgs.gov/networks/fps/.
- _____. 2018b. "USGS Water-Year Summary for Site 09315000." 2018.
 - https://waterdata.usgs.gov/nwis/wys_rpt/?site_no=09315000.
- ——. 2018c. "USGS Water-Year Summary for Site 09380000." 2018.

```
https://waterdata.usgs.gov/nwis/wys_rpt/?site_no=09380000&agency_cd=USGS.
```

———. n.d. "Water Resources of the United States—Annual Water Data Report—Documentation." Annual Water Data Report. Accessed March 21, 2019. https://wdr.water.usgs.gov/current/documentation.html.

- U.S. Secretary of the Interior. 2007. "Record of Decision Colorado River Interim Guidelines for Lower Basin Shortages and the Coordinated Operations for Lake Powell and Lake Mead." U.S. Department of the Interior.
 - https://www.usbr.gov/lc/region/programs/strategies/RecordofDecision.pdf.
- USGCRP. 2017. "Climate Science Special Report: Fourth National Climate Assessment, Volume I." Washington, D.C.: U.S Global Change Research Program. doi: 10.7930/J0J964J6.
- Van den Dool, Huug M. 1994. "Searching for Analogues, How Long Must We Wait?" Tellus A 46 (3): 314–24. https://doi.org/10.1034/j.1600-0870.1994.t01-2-00006.x.
- ———. 2003. "Performance and Analysis of the Constructed Analogue Method Applied to U.S. Soil Moisture over 1981–2001." Journal of Geophysical Research 108 (D16): 8617. https://doi.org/10.1029/2002JD003114.

——. 2007. Empirical Methods in Short-Term Climate Prediction. Oxford ; New York: Oxford University Press.

- Vano, Julie A., Jeffrey R. Arnold, Bart Nijssen, Martyn P. Clark, Andrew W. Wood, Ethan D. Gutmann, Nans Addor, Joseph Hamman, and Flavio Lehner. 2018. "DOs and DON'Ts for Using Climate Change Information for Water Resource Planning and Management: Guidelines for Study Design." Climate Services 12 (December): 1–13. https://doi.org/10.1016/j.cliser.2018.07.002.
- Vano, Julie A., Tapash Das, and Dennis P. Lettenmaier. 2012. "Hydrologic Sensitivities of Colorado River Runoff to Changes in Precipitation and Temperature*." Journal of Hydrometeorology 13 (3): 932–49. https://doi.org/10.1175/JHM-D-11-069.1.
- Vano, Julie A., and Dennis P. Lettenmaier. 2014. "A Sensitivity-Based Approach to Evaluating Future Changes in Colorado River Discharge." Climatic Change 122 (4): 621–34. https://doi.org/10.1007/s10584-013-1023-x.
- Vano, Julie A., Bradley Udall, Daniel R. Cayan, Jonathan T. Overpeck, Levi D. Brekke, Tapash Das, Holly C. Hartmann, et al. 2014. "Understanding Uncertainties in Future Colorado River Streamflow." Bulletin of the American Meteorological Society 95 (1): 59–78. https://doi.org/10.1175/BAMS-D-12-00228.1.
- Verdin, Andrew, Balaji Rajagopalan, William Kleiber, Guillermo Podestá, and Federico Bert. 2018. "A Conditional Stochastic Weather Generator for Seasonal to Multi-Decadal Simulations." Journal of Hydrology 556 (January): 835–46. https://doi.org/10.1016/j.jhydrol.2015.12.036.
- Vigaud, N., Andrew W. Robertson, and M. K. Tippett. 2017. "Multimodel Ensembling of Subseasonal Precipitation Forecasts over North America." Monthly Weather Review 145 (10): 3913–28. https://doi.org/10.1175/MWR-D-17-0092.1.
- Vliet, Michelle T. H. van, David Wiberg, Sylvain Leduc, and Keywan Riahi. 2016. "Power-Generation System Vulnerability and Adaptation to Changes in Climate and Water Resources." Nature Climate Change 6 (4): 375–80. https://doi.org/10.1038/nclimate2903.
- Vogel, Jason M. 2015. "Actionable Science in Practice: Co-Producing Climate Change Information for Water Utility Vulnerability Assessments." Water Utility Climate Alliance.
- Vogel, Richard M. 2017. "Stochastic Watershed Models for Hydrologic Risk Management." Water Security 1 (July): 28–35. https://doi.org/10.1016/j.wasec.2017.06.001.
- Vose, Russell S., Scott Applequist, Mike Squires, Imke Durre, Matthew J. Menne, Claude N. Williams, Chris Fenimore, Karin Gleason, and Derek Arndt. 2014. "Improved Historical Temperature and Precipitation Time Series for U.S. Climate Divisions." Journal of Applied Meteorology and Climatology 53 (5): 1232–51. https://doi.org/10.1175/JAMC-D-13-0248.1.
- Vuuren, Detlef P. van, Jae Edmonds, Mikiko Kainuma, Keywan Riahi, Allison Thomson, Kathy Hibbard, George C. Hurtt, et al. 2011. "The Representative Concentration Pathways: An Overview." Climatic Change 109 (1–2): 5–31. https://doi.org/10.1007/s10584-011-0148-z.
- Walton, Daniel, and Alex Hall. 2018. "An Assessment of High-Resolution Gridded Temperature Datasets over California." Journal of Climate 31 (10): 3789–3810. https://doi.org/10.1175/JCLI-D-17-0410.1.
- Wang, Q. J., D. E. Robertson, and F. H. S. Chiew. 2009. "A Bayesian Joint Probability Modeling Approach for Seasonal Forecasting of Streamflows at Multiple Sites." Water Resources Research 45 (5). https://doi.org/10.1029/2008WR007355.
- Wang, Shih-Yu, Robert R. Gillies, Oi-Yu Chung, and Chaopeng Shen. 2018. "Cross-Basin Decadal Climate Regime Connecting the Colorado River with the Great Salt Lake." Journal of Hydrometeorology 19 (4): 659–65. https://doi.org/10.1175/JHM-D-17-0081.1.
- Wang, Shih-Yu, Robert R. Gillies, Lawrence E. Hipps, and Jiming Jin. 2011. "A Transition-Phase Teleconnection of the Pacific Quasi-Decadal Oscillation." Climate Dynamics 36 (3–4): 681–93. https://doi.org/10.1007/s00382-009-0722-5.

- Waring, R. H., N. C. Coops, W. Fan, and J. M. Nightingale. 2006. "MODIS Enhanced Vegetation Index Predicts Tree Species Richness across Forested Ecoregions in the Contiguous U.S.A." Remote Sensing of Environment 103 (2): 218–26. https://doi.org/10.1016/j.rse.2006.05.007.
- Water Resources and Climate Change Workgroup. 2016. "Looking Forward: Priorities for Managing Freshwater Resources in a Changing Climate." Interagency Climate Change Adaptation Task Force.
- Waugh, Darryn W., Adam H. Sobel, and Lorenzo M. Polvani. 2017. "What Is the Polar Vortex and How Does It Influence Weather?" Bulletin of the American Meteorological Society 98 (1): 37–44. https://doi.org/10.1175/BAMS-D-15-00212.1.
- Weerts, Albrecht H., Ghada Y. El Serafy, Stef Hummel, Juzer Dhondia, and Herman Gerritsen. 2010. "Application of Generic Data Assimilation Tools (DATools) for Flood Forecasting Purposes." Computers & Geosciences 36 (4): 453–63. https://doi.org/10.1016/j.cageo.2009.07.009.
- Weisbecker, Leo. 1974. Snowpack, Cloud-Seeding, and the Colorado River: A Technology Assessment of Weather Modification. University of Oklahoma Press.
- Weisheimer, A., and T. N. Palmer. 2014. "On the Reliability of Seasonal Climate Forecasts." Journal of The Royal Society Interface 11 (96): 20131162. https://doi.org/10.1098/rsif.2013.1162.
- Welles, Edwin, and Soroosh Sorooshian. 2009. "Scientific Verification of Deterministic River Stage Forecasts." Journal of Hydrometeorology 10 (2): 507–20. https://doi.org/10.1175/2008JHM1022.1.
- Welles, Edwin, Soroosh Sorooshian, Gary Carter, and Billy Olsen. 2007. "Hydrologic Verification: A Call for Action and Collaboration." Bulletin of the American Meteorological Society 88 (4): 503–12. https://doi.org/10.1175/BAMS-88-4-503.
- Werner, Kevin, David Brandon, Martyn P. Clark, and Subhrendu Gangopadhyay. 2004. "Climate Index Weighting Schemes for NWS ESP-Based Seasonal Volume Forecasts." Journal of Hydrometeorology 5 (6): 1076–90. https://doi.org/10.1175/JHM-381.1.
- 2005. "Incorporating Medium-Range Numerical Weather Model Output into the Ensemble Streamflow Prediction System of the National Weather Service." Journal of Hydrometeorology 6 (2): 101–14. https://doi.org/10.1175/JHM411.1.
- Western Regional Climate Center. n.d. "RAWS USA Climate Archive." RAWS USA Climate Archive.
- Westrick, Kenneth J., Pascal Storck, and Clifford F. Mass. 2002. "Description and Evaluation of a Hydrometeorological Forecast System for Mountainous Watersheds." Weather and Forecasting 17 (2): 250–62. https://doi.org/10.1175/1520-0434(2002)017<0250:DAEOAH>2.0.CO;2.
- Wetterhall, F., and F. Di Giuseppe. 2018. "The Benefit of Seamless Forecasts for Hydrological Predictions over Europe." Hydrol. Earth Syst. Sci. 22 (6): 3409–20. https://doi.org/10.5194/hess-22-3409-2018.
- Wheeler, Kevin G., David E. Rosenberg, and John C. Schmidt. 2019. "Water Resource Modeling of the Colorado River: Present and Future Strategies," 47.
- Wilby, Robert L., C. W. Dawson, and E. M. Barrow. 2002. "SDSM a Decision Support Tool for the Assessment of Regional Climate Change Impacts." Environmental Modelling & Software 17 (2): 145–57. https://doi.org/10.1016/S1364-8152(01)00060-3.
- Wilby, Robert L., and T. M. L. Wigley. 1997. "Downscaling General Circulation Model Output: A Review of Methods and Limitations." Progress in Physical Geography: Earth and Environment 21 (4): 530–48. https://doi.org/10.1177/030913339702100403.
- Wilby, Robert L., Hany Hassan, and Keisuke Hanaki. 1998. "Statistical Downscaling of Hydrometeorological Variables Using General Circulation Model Output." Journal of Hydrology 205 (1–2): 1–19. https://doi.org/10.1016/S0022-1694(97)00130-3.
- Williams, Mark W., Eran Hood, Noah P. Molotch, Nel Caine, Rory Cowie, and Fengjing Liu. 2015. "The 'Teflon Basin' Myth: Hydrology and Hydrochemistry of a Seasonally Snow-Covered Catchment." Plant Ecology & Diversity 8 (5–6): 639–61. https://doi.org/10.1080/17550874.2015.1123318.

- Wilson, Rob, Edward Cook, Rosanne D'Arrigo, Nadja Riedwyl, Michael N. Evans, Alexander Tudhope, and Rob Allan. 2010. "Reconstructing ENSO: The Influence of Method, Proxy Data, Climate Forcing and Teleconnections." Journal of Quaternary Science 25 (1): 62–78. https://doi.org/10.1002/jqs.1297.
- Wise, Erika K. 2010. "Spatiotemporal Variability of the Precipitation Dipole Transition Zone in the Western United States." Geophysical Research Letters 37 (7): n/a-n/a. https://doi.org/10.1029/2009GL042193.
- ———. 2015. "Tropical Pacific and Northern Hemisphere Influences on the Coherence of Pacific Decadal Oscillation Reconstructions." International Journal of Climatology 35 (1): 154–60. https://doi.org/10.1002/joc.3966.
- Wisser, Dominik, Steve Frolking, Ellen M. Douglas, Balazs M. Fekete, Charles J. Vörösmarty, and Andreas H. Schumann. 2008. "Global Irrigation Water Demand: Variability and Uncertainties Arising from Agricultural and Climate Data Sets." Geophysical Research Letters 35 (24). https://doi.org/10.1029/2008GL035296.
- Wolter, Klaus. 2002. "Climate Projections: Assessing Water Year (WY) 2002 Forecasts and Developing WY 2003 Forecasts." CWRRI Information Series Report. Fort Collins, Colorado: Colorado Water Resources Research Institute.
- Wolter, Klaus, Randall Dole, and Catherine A. Smith. 1999. "Short-Term Climate Extremes over the Continental U.S. and ENSO. Part I: Seasonal Temperatures." Journal of Climate 12: 3255–72. https://doi.org/10.1175/1520-0442(1999)012<3255:STCEOT>2.0.CO;2.
- Wolter, Klaus, and Michael S. Timlin. 2011. "El Niño/Southern Oscillation Behaviour since 1871 as Diagnosed in an Extended Multivariate ENSO Index (MEI.Ext)." International Journal of Climatology 31 (7): 1074–87. https://doi.org/10.1002/joc.2336.
- Wood, Andrew W., L. Ruby Leung, V. Sridhar, and Dennis P. Lettenmaier. 2004. "Hydrologic Implications of Dynamical and Statistical Approaches to Downscaling Climate Model Outputs." Climatic Change 62 (1–3): 189–216. https://doi.org/10.1023/B:CLIM.0000013685.99609.9e.
- Wood, Andrew W. 2008. "The University of Washington Surface Water Monitor: An Experimental Platform for National Hydrologic Assessment and Prediction." Proceedings of the AMS 22nd Conference on Hydrology, New Orleans.

http://www.hydro.washington.edu/forecast/monitor/info/Wood_SWMonitor_AMS08.pdf.

- Wood, Andrew W., S. Arumugam, and Pablo A. Mendoza. 2018. "The Post-Processing of Seasonal Streamflow Forecasts, Chapter 7.3 in the Handbook of Hydrometeorological Ensemble Forecasting." In Handbook of Hydrometeorological Ensemble Forecasting. Springer-Verlag GmbH, Berlin Heidelberg. https://link.springer.com/referenceworkentry/10.1007/978-3-642-40457-3_37-2.
- Wood, Andrew W., Arun Kumar, and Dennis P. Lettenmaier. 2005. "A Retrospective Assessment of National Centers for Environmental Prediction Climate Model–Based Ensemble Hydrologic Forecasting in the Western United States." Journal of Geophysical Research: Atmospheres 110 (D4). https://doi.org/10.1029/2004JD004508.
- Wood, Andrew W., and Dennis P. Lettenmaier. 2006. "A Test Bed for New Seasonal Hydrologic Forecasting Approaches in the Western United States." Bulletin of the American Meteorological Society 87 (12): 1699–1712. https://doi.org/10.1175/BAMS-87-12-1699.
- Wood, Andrew W., Edwin P. Maurer, Arun Kumar, and Dennis P. Lettenmaier. 2002. "Long-Range Experimental Hydrologic Forecasting for the Eastern United States." Journal of Geophysical Research: Atmospheres 107 (D20): ACL 6-1-ACL 6-15. https://doi.org/10.1029/2001JD000659.
- Wood, Andrew W., Thomas C. Pagano, Maury Roos, and Michael Anderson. 2016. "Tracing the Origins of ESP: HEPEX Historical Hydrology Series, Edition 1." HEPEX (blog). April 26, 2016. https://hepex.irstea.fr/tracing-the-origins-of-esp/.

- Wood, Andrew W., and John C. Schaake. 2008. "Correcting Errors in Streamflow Forecast Ensemble Mean and Spread." Journal of Hydrometeorology 9 (1): 132–48. https://doi.org/10.1175/2007JHM862.1.
- Wood, Eric F., Joshua K. Roundy, Tara J. Troy, Rens van Beek, Marc Bierkens, Eleanor Blyth, Ad de Roo, et al. 2012. "Reply to Comment by Keith J. Beven and Hannah L. Cloke on 'Hyperresolution Global Land Surface Modeling: Meeting a Grand Challenge for Monitoring Earth's Terrestrial Water.'" Water Resources Research 48 (1). https://doi.org/10.1029/2011WR011202.
- Woodbury, M., M. Baldo, D. Yates, and L. Kaatz. 2012. "Joint Front Range Climate Change Vulnerability Study." Denver: Water Research Foundation.
- Woodhouse, Connie A. 2003. "A 431-Yr Reconstruction of Western Colorado Snowpack from Tree Rings." Journal of Climate 16: 11.
 - —. 2012. "A Catalogue of 20th and 21st Century Droughts for the Upper Colorado River Basin." Bureau of Reclamation, Lower Colorado Region.

https://cwoodhouse.faculty.arizona.edu/content/catalogue-20th-and-21st-century-droughts-upper-colorado-river-basin.

- Woodhouse, Connie A., Stephen T. Gray, and David M. Meko. 2006. "Updated Streamflow Reconstructions for the Upper Colorado River Basin." Water Resources Research 42 (5). https://doi.org/10.1029/2005WR004455.
- Woodhouse, Connie A., Kenneth E. Kunkel, David R. Easterling, and Edward R. Cook. 2005. "The Twentieth-Century Pluvial in the Western United States." Geophysical Research Letters 32 (7): n/a-n/a. https://doi.org/10.1029/2005GL022413.
- Woodhouse, Connie A., and Jeffrey J. Lukas. 2006. "Drought, Tree Rings and Water Resource Management in Colorado." Canadian Water Resources Journal 31 (4): 297–310. https://doi.org/10.4296/cwrj3104297.
- Woodhouse, Connie A., Jeffrey J. Lukas, Kiyomi Morino, David M. Meko, and Katherine K. Hirschboeck.
 2016. "Using the Past to Plan for the Future— the Value of Paleoclimate Reconstructions for
 Water Resource Planning." In Water Policy and Planning in a Variable and Changing Climate.
 Drought and Water Crises. CRC Press. https://doi.org/10.1201/b19534.
- Woodhouse, Connie A., David M. Meko, Glen M. MacDonald, Dave W. Stahle, and Edward R. Cook.
 2010. "A 1,200-Year Perspective of 21st Century Drought in Southwestern North America."
 Proceedings of the National Academy of Sciences 107 (50): 21283–88.
 https://doi.org/10.1073/pnas.0911197107.
- Woodhouse, Connie A., and Jonathan T. Overpeck. 1998. "2000 Years of Drought Variability in the Central United States." Bulletin of the American Meteorological Society 79 (12): 2693–2714. https://doi.org/10.1175/1520-0477(1998)079<2693:YODVIT>2.0.CO;2.
- Woodhouse, Connie A., and Gregory T. Pederson. 2018. "Investigating Runoff Efficiency in Upper Colorado River Streamflow over Past Centuries." Water Resources Research 54 (1): 286–300. https://doi.org/10.1002/2017WR021663.
- Woodhouse, Connie A., Gregory T. Pederson, Kiyomi Morino, Stephanie A. McAfee, and Gregory J.
 McCabe. 2016. "Increasing Influence of Air Temperature on Upper Colorado River Streamflow." Geophysical Research Letters 43 (5): 2174–81. https://doi.org/10.1002/2015GL067613.
- World Meteorological Organization. 2008. Guide to Meteorological Instruments and Methods of Observation. Geneva, Switzerland: World Meteorological Organization.
- ------. 2013. "Sub-Seasonal to Seasonal Prediction Research Implementation Plan." Geneva. http://s2sprediction.net/static/documents.
- ——. 2017. "Coupled Data Assimilation for Integrated Earth System Analysis and Prediction: Goals, Challengesand Recommendations." WWRP 2017-3.

- Wu, Limin, Dong-Jun Seo, Julie Demargne, James D. Brown, Shuzheng Cong, and John C. Schaake.
 2011. "Generation of Ensemble Precipitation Forecast from Single-Valued Quantitative Precipitation Forecast for Hydrologic Ensemble Prediction." Journal of Hydrology 399 (3–4): 281–98. https://doi.org/10.1016/j.jhydrol.2011.01.013.
- Wurbs, Ralph. 1994. "Computer Models for Water Resources Planning and Management." IWR Report 94-NDS-7. Institute for Water Resources, US Army Corps of Engineers. https://apps.dtic.mil/dtic/tr/fulltext/u2/a295807.pdf.
- . 2012. "Reservoir/River System Management Models." Texas Water Journal 3 (1): 16.
- Xia, Youlong, Kenneth Mitchell, Michael Ek, Justin Sheffield, Brian Cosgrove, Eric Wood, Lifeng Luo, et al. 2012. "Continental-Scale Water and Energy Flux Analysis and Validation for the North American Land Data Assimilation System Project Phase 2 (NLDAS-2): 1. Intercomparison and Application of Model Products." Journal of Geophysical Research: Atmospheres 117 (D3): n/an/a. https://doi.org/10.1029/2011JD016048.
- Xiao, Mu, Bradley Udall, and Dennis P. Lettenmaier. 2018. "On the Causes of Declining Colorado River Streamflows." Water Resources Research 54 (9): 6739–56. https://doi.org/10.1029/2018WR023153.
- Yang, Daqing, Barry E. Goodison, Shig Ishida, and Carl S. Benson. 1998. "Adjustment of Daily Precipitation Data at 10 Climate Stations in Alaska: Application of World Meteorological Organization Intercomparison Results." Water Resources Research 34 (2): 241–56. https://doi.org/10.1029/97WR02681.
- Yapo, Patrice Ogou, Hoshin Vijai Gupta, and Soroosh Sorooshian. 1998. "Multi-Objective Global Optimization for Hydrologic Models." Journal of Hydrology 204 (1): 83–97. https://doi.org/10.1016/S0022-1694(97)00107-8.
- Yaseen, Zaher Mundher, Ahmed El-shafie, Othman Jaafar, Haitham Abdulmohsin Afan, and Khamis Naba Sayl. 2015. "Artificial Intelligence Based Models for Stream-Flow Forecasting: 2000–2015." Journal of Hydrology 530 (November): 829–44. https://doi.org/10.1016/j.jhydrol.2015.10.038.
- Yeager, Stephen G., G. Danabasoglu, N. A. Rosenbloom, W. Strand, S. C. Bates, G. A. Meehl, A. R. Karspeck, et al. 2018. "Predicting Near-Term Changes in the Earth System: A Large Ensemble of Initialized Decadal Prediction Simulations Using the Community Earth System Model." Bulletin of the American Meteorological Society 99 (9): 1867–86. https://doi.org/10.1175/BAMS-D-17-0098.1.
- Yu, Jin-Yi, and Yuhao Zou. 2013. "The Enhanced Drying Effect of Central-Pacific El Niño on US Winter." Environmental Research Letters 8 (1): 014019. https://doi.org/10.1088/1748-9326/8/1/014019.
- Yuan, Xing, Eric F. Wood, Joshua K. Roundy, and Ming Pan. 2013. "CFSv2-Based Seasonal Hydroclimatic Forecasts over the Conterminous United States." Journal of Climate 26 (13): 4828–47. https://doi.org/10.1175/JCLI-D-12-00683.1.
- Zachariassen, John, Karl F. Zeller, Ned Nikolov, and Tom McClelland. 2003. "A Review of the Forest Service Remote Automated Weather Station (RAWS) Network." RMRS-GTR-119. Ft. Collins, CO: U.S. Department of Agriculture, Forest Service, Rocky Mountain Research Station. https://doi.org/10.2737/RMRS-GTR-119.
- Zagona, Edith, Terrance J. Fulp, Richard Shane, Timothy Magee, and H. Morgan Goranflo. 2001. "Riverware: A Generalized Tool for Complex Reservoir System Modeling." JAWRA Journal of the American Water Resources Association 37 (4): 913–29. https://doi.org/10.1111/j.1752-1688.2001.tb05522.x.
- Zagona, Edith. 2010. "Riverware's Integrated Modeling and Analysis Tools for Long-Term Planning under Uncertainty," 12.
- Zeng, Xubin, Patrick Broxton, and Nicholas Dawson. 2018. "Snowpack Change from 1982 to 2016 over Conterminous United States." Geophysical Research Letters, December. https://doi.org/10.1029/2018GL079621.

- Zhang, Chidong. 2013. "Madden–Julian Oscillation: Bridging Weather and Climate." Bulletin of the American Meteorological Society 94 (12): 1849–70. https://doi.org/10.1175/BAMS-D-12-00026.1.
- Zhang, Lanhui, Chansheng He, Mingmin Zhang, and Yi Zhu. 2019. "Evaluation of the SMOS and SMAP Soil Moisture Products under Different Vegetation Types against Two Sparse in Situ Networks over Arid Mountainous Watersheds, Northwest China." Science China Earth Sciences 62 (4): 703–18. https://doi.org/10.1007/s11430-018-9308-9.
- Zhao, R. J., Y. L. Zhang, L. R. Fang, X. R. Liu, and Q. S. Zhang. 1980. "The Xinanjiang Model." In Hydrological Forecasting Proceedings Oxford Symposium, 129:351–56.
- Zhou, Shuntai, Michelle L'Heureux, Scott Weaver, and Arun Kumar. 2012. "A Composite Study of the MJO Influence on the Surface Air Temperature and Precipitation over the Continental United States." Climate Dynamics 38 (7–8): 1459–71. https://doi.org/10.1007/s00382-011-1001-9.

Glossary

ablation

The loss of snow from the snowpack due to melting, evaporation, or wind.

absolute error

The difference between the measured and actual values of *x*.

albedo

The percentage of incoming light that is reflected off of a surface.

aleatory uncertainty

Uncertainty due to randomness in the behavior of a system (i.e., natural variability)

anomaly

A deviation from the expected or normal value.

atmospheric river (AR)

A long and concentrated plume of low-level (<5,000') moisture originating in the tropical Pacific.

autocorrelation

Correlation between consecutive values of the same time series, typically due to time-dependencies in the dataset.

bank storage

Water that seeps into and out of the bed and banks of a stream, lake, or reservoir depending on relative water levels.

bias correction

Adjustments to raw model output (e.g., from a climate model, or streamflow forecast model) using observations in a reference period.

boundary conditions

Conditions that govern the evolution of climate for a given area (e.g., ocean heat flux, soil moisture, seaice and snowpack conditions) and can help forecast the future climate state when included in a model.

calibration

The process of comparing a model with the real system, followed by multiple revisions and comparisons so that the model outputs more closely resemble outcomes in the real system.

climate forcing

A factor causing a difference between the incoming and outgoing energy of the Earth's climate system, e.g., increases in greenhouse-gas concentrations.

climatology

In forecasting and modeling, refers to the historical average climate used as a baseline (e.g., "compared to climatology"). Synonymous with climate normal.

coefficient of variation (CV)

A common measure of variability in a dataset; the standard deviation divided by the mean.

consumptive use

The amount of diverted water that is lost during usage via evapotranspiration, evaporation, or seepage and is thus unavailable for subsequent use.

convection

The vertical transport of heat and moisture in the atmosphere, typically due to an air parcel rising if it is warmer than the surrounding atmosphere.

covariate

A variable (e.g., temperature) whose value changes when the variable under study changes (e.g., precipitation).

cross-correlation

A method for estimating to what degree two variables or datasets are correlated.

cumulative distribution function (CDF)

A function describing the probability that a random variable, such as streamflow, is less than or equal to a specified value. CDF-based probabilities are often expressed in terms of percent exceedance or non-exceedance.

Darcy's Law

The mathematical expression that describes fluid flow through a porous medium (e.g., soil).

datum

The base, or 0.0-foot gage-height (stage), for a stream gage.

dead pool

The point at which the water level of a lake or reservoir is so low, water can no longer be discharged or released downstream.

deterministic

Referring to a system or model in which a given input always produces the same output; the input strictly determines the output.

dewpoint

The local temperature that the air would need to be cooled to (assuming atmospheric pressure and moisture content are constant) in order to achieve a relative humidity (RH) of 100%.

dipole

A pair of two equal and opposing centers of action, usually separated by a distance.

discharge

Volume of water flowing past a given point in the stream in a given period of time; synonymous with streamflow.

distributed

In hydrologic modeling, a distributed model explicitly accounts for spatial variability by dividing basins into grid cells. Contrast with **lumped** model.

downscaling

Method to take data at coarse scales, e.g., from a GCM, and translate those data to more local scales.

dynamical

In modeling, refers to the use of a physical model, i.e., basic physical equations represent some or most of the relevant processes.

environmental flow

Water that is left in or released into a river to manage the quantity, quality, and timing of flow in order to sustain the river's ecosystem.

epistemic uncertainty

Uncertainty due to incomplete knowledge of the behavior of a system.

evapotranspiration

A combination of evaporation from the land surface and water bodies, and transpiration of water from plant surfaces to the atmosphere. Generally includes sublimation from the snow surface as well.

fixed lapse rate

A constant rate of change of an atmospheric variable, usually temperature, with elevation.

flow routing

The process of determining the flow hydrograph at sequential points along a stream based on a known hydrograph upstream.

forcing - see climate forcing or weather forcing

forecast

A prediction of future hydrologic or climate conditions based on the initial (current) conditions and factors known to influence the evolution of the physical system.

Gaussian filter

A mathematical filter used to remove noise and emphasize a specific frequency of a signal; uses a bellshaped statistical distribution.

gridded data

Data that is represented in a two-dimensional gridded matrix of graphical contours, interpolated or otherwise derived from a set of point observations.

heat flux

The rate of heat energy transfer from one surface or layer of the atmosphere to the next.

hindcast

A forecast run for a past date or period, using the same model version as for real-time forecasts; used for model calibration and to "spin up" forecast models. Same as **reforecast**.

hydraulic conductivity

A measure of the ease with which water flows through a medium, such as soil or sediment.

hydroclimate

The aggregate of climatic and hydrologic processes and characteristics, and linkages between them, for a watershed or region.

hydrograph

A graph of the volume of water flowing past a location per unit time.

hydrometeorology

A branch of meteorology and hydrology that studies the transfer of water and energy between the land surface and the lower atmosphere.

imaging spectrometer

An instrument used for measuring wavelengths of light spectra in order to create a spectrally-resolved image of an object or area.

in situ

Referring to a ground-based measurement site that is fixed in place.

inhomogeneity

A change in the mean or variance of a time-series of data (such as weather observations) that is caused by changes in the observing station or network, not in the climate itself.

Interim Guidelines

The Colorado River Interim Guidelines for Lower Basin Shortages and Coordinated Operations for Lake Powell and Lake Mead, signed by the Secretary of the Interior in December 2007. The guidelines expire in 2026. <u>https://www.usbr.gov/lc/region/programs/strategies.html</u>

internal variability

Variability in climate that comes from chaotic and unpredictable fluctuations of the Earth's oceans and atmosphere.

interpolation

The process of calculating the value of a function or set of data between two known values.

isothermal

A dynamic in which temperature remains constant while other aspects of the system change.

jet stream

A narrow band of very strong winds in the upper atmosphere that follows the boundary between warmer and colder air masses.

kriging

A smoothing technique that calculates minimum error-variance estimates for unsampled values.

kurtosis

A measure of the sharpness of the peak of a probability distribution.

lag-1 autocorrelation

Serial correlation between data values at adjacent time steps.

lapse rate

The rate of change of an atmospheric variable, such as temperature, with elevation. A lapse rate is adiabatic when no heat exchange occurs between the given air parcel and its surroundings.

latency

The lag, relative to real-time, for producing and releasing a dataset that represents real-time conditions.

latent heat flux

The flow of heat from the Earth's surface to the atmosphere that involves evaporation and condensation of water; the energy absorbed/released during a phase change of a substance.

Law of the River

A collection of compacts, federal laws, court decisions and decrees, contracts, and regulatory guidelines that apportions the water and regulates the use and management of the Colorado River among the seven basin states and Mexico.

LiDAR (or lidar)

Light detection and ranging; a remote sensing method which uses pulsed lasers of light to measure the variable distances from the sensor to the land surface.

longwave radiation

Infrared energy emitted by the Earth and its atmosphere at wavelengths between about 5 and 25 micrometers.

Lower Basin

The portions of the Colorado River Basin in Arizona, California, Nevada, New Mexico and Utah that are downstream of the Colorado River Compact point at Lee Ferry, Arizona.

lumped model

In hydrologic modeling, a lumped model represents individual sub-basins or elevation zones as a single unit, averaging spatial characteristics across that unit. Contrast with **distributed** model.

Markov chain

A mathematical system in which transitions from one state to another are dependent on the current state and time elapsed.

megadrought

A sustained and widespread drought that lasts at least 10-15 years, though definitions in the literature have varied.

metadata

Data that gives information about other data or describes its own dataset.

mid-latitude cyclone

A large (~500-2000 km) storm system that has a low-pressure center, cyclonic (counter-clockwise) flow, and a cold front. Over the western U.S., mid-latitude cyclones almost always move from west to east and are effective at producing precipitation over broad areas.

Minute 319

The binding agreement signed in 2012 by the International Boundary and Water Commission, United States and Mexico, to advance the 1944 Water Treaty between both countries and establish better basin operations and water allocation, and humanitarian measures.

Modoki

An El Niño event that has its warmest SST anomalies located in the central equatorial Pacific; same as "CP" El Niño.

multicollinearity

A condition in which multiple explanatory variables that predict variation in a response variable are themselves correlated with each other.

multiple linear regression

A form of regression in which a model is created by fitting a linear equation over the observed data, typically for two or more explanatory (independent) variables and a response (dependent) variable.

multivariate

Referring to statistical methods in which there are multiple response (dependent) variables being examined.

natural flow

Gaged flow that has been adjusted to remove the effects of upstream human activity such as storage or diversion. Equivalent to **naturalized flow**, **virgin flow**, and **undepleted flow**.

naturalized flow - see natural flow

nearest neighbor method

A nonparametric method that examines the distances between a data point (e.g., a sampled value) and the closest data points to it in *x-y* space ("nearest neighbors," e.g., historical values) and thereby obtains either a classification for the data point (such as wet, dry, or normal) or a set of nearest neighbors (i.e., K-NN).

nonparametric

A statistical method that assumes no underlying mathematical function for a sample of observations.

orographic lift

A process in which air is forced to rise and subsequently cool due to physical barriers such as hills or mountains. This mechanism leads to increased condensation and precipitation over higher terrain.

р

A statistical hypothesis test; the probability of obtaining a particular result purely by chance; a test of statistical significance.

paleohydrology

The study of hydrologic events and processes prior to the instrumental (gaged) record, typically using environmental proxies such as tree rings.

parameterized

Referring to a key variable or factor that is represented in a model by an estimated value (**parameter**) based on observations, rather than being explicitly modeled through physical equations.

parametric

A statistical method that assumes an underlying mathematical function, specified by a set of characteristics, or parameters (e.g., mean and standard deviation) for a sample of observations.

persistence

In hydrology, the tendency of high flows to follow high flows, and low flows to follow low flows. Hydrologic time series with persistence are **autocorrelated**.

phreatophytes

Plants with deep root systems that are dependent on water from the water table or adjacent soil moisture reserves.

pluvial

An extended period, typically 5 years or longer, of abnormally wet conditions; the opposite of drought.

principal components regression (PCR)

A statistical technique for analyzing and developing multiple regressions from data with multiple potential explanatory variables.

prior appropriation

"First in time, first in right." The prevailing doctrine of water rights for the western United States; a legal system that determines water rights by the earliest date of diversion or storage for beneficial use.

probability density function (PDF)

A function, or curve, that defines the shape of a probability distribution for a continuous random variable.

projection

A long-term (typically 10-100 years) forecast of future hydroclimatic conditions that is contingent on specified other conditions occurring during the forecast period, typically a particular scenario of greenhouse gas emissions.

quantiles

Divisions of the range of observations of a variable into equal-sized groups.

r

Correlation coefficient. The strength and direction of a linear relationship between two variables.

R²

Coefficient of determination. The proportion of variance in a dependent variable that's explained by the independent variables in a regression model.

radiometer

An instrument used to detect and measure the intensity of radiant energy, i.e., shortwave energy emitted from the sun and reflected by clouds, and longwave energy emitted from the earth's surface.

raster

A digital image or computer mapping format consisting of rows of colored pixels.

reanalysis

An analysis of historical climate or hydrologic conditions that assimilates observed data into a modeling environment to produce consistent fields of variables over the entire period of analysis.

reference evapotranspiration

An estimate of the upper bound of evapotranspiration losses from irrigated croplands, and thereby the water need for irrigation.

regression

A statistical technique used for modeling the linear relationship between two or more variables, e.g., snowpack and seasonal streamflow.

relative humidity (RH)

The amount of moisture in the atmosphere relative to the amount that would be present if the air were saturated. RH is expressed in percent, and is a function of both moisture content and air temperature.

remote sensing

The science and techniques for obtaining information from sensors placed on satellites, aircraft, or other platforms distant from the object(s) being sensed.

residual

The difference between the observed value and the estimated value of the quantity of interest.

resolution

The level of detail in model output; the ability to distinguish two points in space (or time) as separate.

spatial resolution - Resolution across space, i.e., the ability to separate small details in a spatial representation such as in an image or model.

temporal resolution - Resolution in time, i.e., hourly, daily, monthly, or annual. Equivalent to time step.

return flow

The water diverted from a river or stream that returns to a water source and is available for consumptive use by others downstream.

runoff

Precipitation that flows toward streams on the surface of the ground or within the ground. Runoff as it is routed and measured within channels is *streamflow*.

runoff efficiency

The fraction of annual precipitation in a basin or other area that becomes runoff, i.e., not lost through evapotranspiration.

sensible heat flux

The flow of heat from the Earth's surface to the atmosphere without phase changes in the water, or the energy directly absorbed/released by an object without a phase change occurring.

shortwave radiation

Incoming solar radiation consisting of visible, near-ultraviolet, and near-infrared spectra. The wavelength spectrum is between 0.2 and 3.0 micrometers.

skew

The degree of asymmetry in a given probability distribution from a Gaussian or normal (i.e., bell-shaped) distribution.

skill

The accuracy of the forecast relative to a baseline "naïve" forecast, such as the climatological average for that day. A forecast that performs better than the baseline forecast is said to have positive skill.

smoothing filter

A mathematical filter designed to enhance the signal-to-noise ratio in a dataset over certain frequencies. Common signal smoothing techniques include moving average and Gaussian algorithms.

snow water equivalent (SWE)

The depth, often expressed in inches, of liquid water contained within the snowpack that would theoretically result if you melted the snowpack instantaneously.

snow course

A linear site used from which manual measurements are taken periodically, to represent snowpack conditions for larger area. Courses are typically about 1,000' long and are situated in areas protected from wind in order to get the most accurate snowpack measurements.

snow pillow

A device (e.g., at SNOTEL sites) that provides a value of the average water equivalent of snow that has accumulated on it; typically the pillow contains antifreeze and has a pressure sensor that measures the weight pressing down on the pillow.

stationarity

The condition in which the statistical properties of the sample data, including their probability distribution and related parameters, are stable over time.

statistically significant

Unlikely to occur by chance alone, as indicated by one of several statistical tests.

Glossary

stepwise regression

The process of building a regression model from a set of values by entering and removing predictor variables in a step-by-step manner.

stochastic method

A statistical method in which randomness is considered and included in the model used to generate output; the same input may produce different outputs in successive model runs.

stratosphere

The region of the upper atmosphere extending from the top of the troposphere to the base of the mesosphere; it begins about 11–15 km above the surface in the mid-latitudes.

streamflow

Water flow within a river channel, typically expressed in cubic feet per second for flow rate, or in acrefeet for flow volume. Synonymous with **discharge**.

sublimation

When water (i.e., snow and ice) or another substance transitions from the solid phase to the vapor phase without going through the intermediate liquid phase; a major source of snowpack loss over the course of the season.

surface energy balance

The net balance of the exchange of energy between the Earth's surface and the atmosphere.

teleconnection

A physical linkage between a change in atmospheric/oceanic circulation in one region (e.g., ENSO; the tropical Pacific) and a shift in weather or climate in a distant region (e.g., the Colorado River Basin).

temperature inversion

When temperature increases with height in a layer of the atmosphere, as opposed to the typical gradient of temperature decreasing with height.

tercile

Any of the two points that divide an ordered distribution into three parts, each containing a third of the population.

tilt

A shift in probabilities toward a certain outcome.

transpiration

Water discharged into the atmosphere from plant surfaces.

troposphere

The layer of the atmosphere from the Earth's surface up to the tropopause (~11–15 km) below the stratosphere; characterized by decreasing temperature with height, vertical wind motion, water vapor content, and sensible weather (clouds, rain, etc.).

undercatch

When less precipitation is captured by a precipitation gage than actually falls; more likely to occur with snow, especially under windy conditions.

unregulated flow

Observed streamflow adjusted for some, but not all upstream activities, depending on the location and application.

Upper Basin

The parts of the Colorado River Basin in Colorado, Utah, Wyoming, Arizona, and New Mexico that are upstream of the Colorado River Compact point at Lee Ferry, Arizona.

validation

The process of comparing a model and its behavior and outputs to the real system, after calibration.

variance

An instance of difference in the data set. In regard to statistics, variance is the square of the standard deviation of a variable from its mean in the data set.

wavelet analysis

A method for determining the dominant frequencies constituting the overall time-varying signal in a dataset.

Acronyms & Abbreviations

24MS 24-Month Study Model

AET actual evapotranspiration

AgriMET Cooperative Agricultural Weather Network

AgWxNet Agricultural Weather Network

AHPS Advanced Hydrologic Prediction Service

ALEXI Atmosphere-Land Exchange Inversion

AMJ April-May-June

AMO Atlantic Multidecadal Oscillation

ANN artificial neural network

AOP Annual Operating Plan

AR atmospheric river

AR-1 first-order autoregression

ARkStorm Atmospheric River 1,000-year Storm

ASCE American Society of Civil Engineers

ASO Airborne Snow Observatory ASOS Automated Surface Observing System

AVHRR Advanced Very High-Resolution Radiometer

AWOS Automated Weather Observing System

BCCA Bias-Corrected Constructed Analog

BCSD Bias-Corrected Spatial Disaggregation (downscaling method)

BCSD5 BCSD applied to CMIP5

BOR United States Bureau of Reclamation

BREB Bowen Ratio Energy Balance method

C3S Copernicus Climate Change Service

CA Constructed Analogues

CADSWES Center for Advanced Decision Support for Water and Environmental Systems

CADWR California Department of Water Resources

CanCM4i Canadian Coupled Model, 4th generation (global climate model)

CBRFC Colorado Basin River Forecast Center **CCA** Canonical Correlation Analysis

CCSM4 Community Climate System Model, version 4 (global climate model)

CDEC California Data Exchange Center

CDF cumulative distribution function

CESM Community Earth System Model (global climate model)

CFS Climate/Coupled Forecast System

CFSv2 Coupled Forecast System version 2 (NOAA climate forecast model)

CHPS Community Hydrologic Prediction System

CIMIS California Irrigation Management Information System

CIR crop irrigation requirement

CIRES Cooperative Institute for Research in Environmental Sciences

CLIMAS Climate Assessment for the Southwest

CLM Community Land Model

CM2.1 Coupled Physical Model, version 2.1 (global climate model) **CMIP** Coupled Model Intercomparison Project (coordinated archive of global climate model output)

CNRFC California-Nevada River Forecast Center

CoAgMET Colorado Agricultural Meteorological Network

CoCoRaHS Community Collaborative Rain, Hail and Snow Network

CODOS Colorado Dust-on-Snow

CONUS contiguous United States (the lower 48 states)

COOP Cooperative Observer Program

CP Central Pacific

CPC Climate Prediction Center

CRB Colorado River Basin

CRBPP Colorado River Basin Pilot Project

CRPSS Continuous Ranked Probability Skill Score

CRSM Colorado River Simulation Model

CRSP Colorado River Storage Project **CRSS** Colorado River Simulation System

CRWAS Colorado River Water Availability Study CSAS

CRWAS Center for Snow and Avalanche Studies

CTSM Community Terrestrial Systems Model

CU consumptive use

CUL consumptive uses and losses

CV coefficient of variation

CVP/SWP Central Valley Project/State Water Project

CWCB Colorado Water Conservation Board

CWEST Center for Water, Earth Science and Technology

DA data assimilation

Daymet v.3 daily gridded surface meteorological data

DCP Drought Contingency Plan

DEM digital elevation model

DEOS Delaware Environmental Observing System DHSVM Distributed Hydrology Soil Vegetation Model

DJF December-January-February

DMDU Decision Making Under Deep Uncertainty

DMI Data Management Interface

DOD Department of Defense

DOE Department of Energy

DOW Doppler [radar] on Wheels

DRI Desert Research Institute

DTR diurnal temperature range

EC eddy-covariance method

EC Environment Canada

ECCA ensemble canonical correlation analysis

ECMWF European Centre for Medium-Range Weather Forecasts

EDDI Evaporative Demand Drought Index

EFAS European Flood Awareness System EIS Environmental Impact Statement

En-GARD Ensemble Generalized Analog Regression Downscaling

ENSO El Niño-Southern Oscillation

EOF empirical orthogonal function

EP Eastern Pacific

ERC energy release component

ESI Evaporative Stress Index

ESM coupled Earth system model

ESP ensemble streamflow prediction

ESRL Earth System Research Laboratory

ET evapotranspiration

ET₀ Reference (crop) evapotranspiration

EVI Enhanced Vegetation Index

FAA Federal Aviation Administration

FAWN Florida Automated Weather Network

FEWS Famine Early Warning System FEWS Flood Early Warning System

FIRO forecast-informed reservoir operations

FLOR Forecast-oriented Low Ocean Resolution (global climate model)

FORTRAN Formula Translation programming language

FPS Federal Priority Streamgages

FROMUS Forecast and Reservoir Operation Modeling Uncertainty Scoping

fSCA fractional snow covered area

FWS U.S. Fish and Wildlife Service

GCM global climate model, or general circulation model

GEFS Global Ensemble Forecast System

GEM Global Environmental Multiscale model

GEOS Goddard Earth Observing System (global climate model)

GeoTiff Georeferenced Tagged Image File Format

GFDL Geophysical Fluid Dynamics Laboratory GFS Global Forecast System model

GHCN Global Historical Climatology Network

GHCN-D Global Historical Climate Network-Daily

GHG greenhouse gas

GIS geographic information system

GLOFAS Global Flood Awareness System

GLOFFIS Global Flood Forecast Information System

GOES Geostationary Operational Environmental Satellite

GRACE Gravity Recovery and Climate Experiment

GRIB gridded binary or general regularlydistributed information in binary form

gridMET Gridded Surface Meteorological dataset

GSSHA Gridded Surface/Subsurface Hydrologic Analysis

GW groundwater

HCCD Historical Canadian Climate Data

HCN Historical Climatology Network HDA hydrologic data assimilation

HDSC Hydrometeorological Design Studies Center

HEFS Hydrologic Ensemble Forecast Service

HESP Hierarchical Ensemble Streamflow Prediction

HL-RDHM Hydrologic Laboratory-Research Distributed Hydrologic Model

HMT Hydromet Testbed

HP hydrological processor

HRRR High Resolution Rapid Refresh (weather model)

HSS Heidke Skill Score

HTESSEL Land-surface Hydrology Tiled ECMWF Scheme for Surface Exchanges over Land

HUC Hydrologic Unit Code

HUC4 A 4-digit Hydrologic Unit Code, referring to large sub-basins (e.g., Gunnison River)

HUC12 A 12-digit Hydrologic Unit Code, referring to small watersheds ICAR Intermediate Complexity Atmospheric Research model

ICS intentionally created surplus

IDW inverse distance weighting

IFS integrated forecast system

IHC initial hydrologic conditions

INSTAAR Institute of Arctic and Alpine Research

IPCC Intergovernmental Panel on Climate Change

IPO Interdecadal Pacific Oscillation

IRI International Research Institute

iRON Interactive Roaring Fork Observing Network

ISM Index Sequential Method

JFM January-February-March

JJA June-July-August

K-NN K-Nearest Neighbor

Landsat Land Remote-Sensing Satellite (System) LAST Lane's Applied Stochastic Techniques

LERI Landscape Evaporative Response Index

lidar light detection and ranging

LOCA Localized Constructed Analog

LSM land surface model

M&I municipal and industrial (water use category)

MACA Multivariate Adaptive Constructed Analog

maf million acre-feet

MAM March-April-May

MEFP Meteorological Ensemble Forecast Processor

METRIC Mapping Evapotranspiration at high Resolution with Internalized Calibration

MJO Madden-Julian Oscillation

MMEFS Met-Model Ensemble Forecast System

MOCOM Multi-Objective Complex evolution

MODDRFS MODIS Dust Radiative Forcing in Snow MODIS Moderate Resolution Imaging Spectroradiometer

MODIS LST (MYD11A2) Moderate Resolution Imaging Spectroradiometer Land Surface Temperature (MYD11A2)

MODSCAG MODIS Snow Covered Area and Grain-size

MPR Multiscale Parameter Regionalization

MRM Multiple Run Management

MT-CLIM (or MTCLIM) Mountain Climate simulator

MTOM Mid-Term Probabilistic Operations Model

NA-CORDEX North American Coordinated Regional Downscaling Experiment

NAM North American Monsoon

NAO North Atlantic Oscillation

NARCCAP North American Regional Climate Change Assessment Program

NARR North American Regional Reanalysis

NASA National Aeronautics and Space Administration

NASA JPL NASA Jet Propulsion Laboratory NCAR National Center for Atmospheric Research

NCCASC North Central Climate Adaptation Science Center

NCECONET North Carolina Environment and Climate Observing Network

NCEI National Centers for Environmental Information

NCEP National Centers for Environmental Prediction

nClimDiv new Climate Divisional (NOAA climate dataset)

NDBC National Data Buoy Center

NDVI Normalized Difference Vegetation Index

NDWI Normalized Difference Water Index

NEMO Nucleus for European Modelling of the Ocean (global ocean model)

NevCan Nevada Climate-ecohydrological Assessment Network

NGWOS Next-Generation Water Observing System

NHMM Bayesian Nonhomogenous Hidden Markov Model

Acronyms and Abbreviations

NICENET Nevada Integrated Climate and Evapotranspiration Network

NIDIS National Integrated Drought Information System

NLDAS North American Land Data Assimilation System

NMME North American Multi-Model Ensemble

NN R1 NCEP/NCAR Reanalysis

NOAA National Oceanic and Atmospheric Administration

NOAH Neural Optimization Applied Hydrology

Noah-MP Noah-Multi-parameterization Model

NOHRSC National Operational Hydrologic Remote Sensing Center

NPP Nonparametric paleohydrologic method

NRCS Natural Resource Conservation Service

NSF National Science Foundation

NSIDC National Snow and Ice Data Center

NSMN National Soil Moisture Network **NVDWR** Nevada Department of Water Resources

NWCC National Water and Climate Center

NWIS National Water Information System

NWM National Water Model

NWP numerical weather prediction

NWS National Weather Service

NWSRFS National Weather Service River Forecast System

NZI New Zealand Index

OCN Optimal Climate Normals

OHD Office of Hydrologic Development

OK Mesonet Oklahoma Mesoscale Network

ONI Oceanic Niño Index

OWAQ Office of Weather and Air Quality

OWP Office of Water Prediction

PC principal components

PCA principal components analysis

PCR principal components regression

PDO Pacific Decadal Oscillation

PDSI Palmer Drought Severity Index

PET potential evapotranspiration

PGW pseudo-global warming

PRISM Parameter-elevation Relationships on Independent Slopes Model

PSD Physical Sciences Division

QBO Quasi-Biennial Oscillation

QDO Quasi-Decadal Oscillation

QM quantile mapping

QPE Quantitative Precipitation Estimate

QPF Quantitative Precipitation Forecast

QTE Quantitative Temperature Estimate

QTF Quantitative Temperature Forecast

radar radio detection and ranging

RAP Rapid Refresh (weather model) **RAWS** Remote Automated Weather Station Network

RCM Regional Climate Model

RCP Representative Concentration Pathway

RE reduction-of-error

RFC River Forecast Center

RFS River Forecasting System

RH relative humidity

RiverSMART RiverWare Study Manager and Research Tool

RMSE root mean squared error

S/I seasonal to interannual

S2S subseasonal to seasonal

Sac-SMA Sacramento Soil Moisture Accounting Model

SAMS Stochastic Analysis Modeling and Simulation

SCA snow-covered area **SCAN** Soil Climate Analysis Network

SCE Shuffled Complex Evolution

SCF seasonal climate forecast

SE standard error

SECURE Science and Engineering to Comprehensively Understand and Responsibly Enhance Water

SFWMD South Florida Water Management District

SM soil moisture

SMA Soil Moisture Accounting

SMAP Soil Moisture Active Passive

SMHI Swedish Meteorological and Hydrological Institute

SMLR Screening Multiple Linear Regression

SMOS Soil Moisture and Ocean Salinity

SNODAS Snow Data Assimilation System

SNOTEL Snow Telemetry

SOI Southern Oscillation Index SON September-October-November

SPoRT Short-term Prediction Research Transition

SRES Special Report on Emissions Scenarios

SRP Salt River Project

SSEBOP Simplified Surface Energy Balance

SSEBOP ET Simplified Surface Energy Balance Evapotranspiration

SSP Societally Significant Pathway

SST sea surface temperatures

SSW stratospheric sudden warming

SubX Subseasonal Experiment

SUMMA Structure for Unifying Multiple Modeling Alternatives

SVD singular value decomposition

SW surface water

SWANN Snow-Water Artificial Neural Network Modeling System

SWcasts Southwest Forecasts SWE snow water equivalent

SWOT Surface Water and Ocean Topography

SWS Statistical Water Supply

Tair air temperature

Tdew dew point temperature

TopoWx Topography Weather (climate dataset)

TVA Tennessee Valley Authority

UC Upper Colorado Region (Reclamation)

UCAR University Corporation for Atmospheric Research

UCBOR Upper Colorado Bureau of Reclamation

UCRB Upper Colorado River Basin

UCRC Upper Colorado River Commission

UCRSFIG Upper Colorado Region State-Federal Interagency Group

USACE U.S. Army Corps of Engineers

USBR U.S. Bureau of Reclamation **USCRN** U.S. Climate Reference Network

USDA U.S. Department of Agriculture

USGCRP U.S. Global Change Research Program

USGS U.S. Geological Survey

USHCN United States Historical Climatology Network

VIC Variable Infiltration Capacity (model)

VIIRS Visible Infrared Imaging Radiometer Suite

VPD vapor pressure deficit

WBAN Weather Bureau Army Navy

WCRP World Climate Research Program

WFO Weather Forecast Office

WPC Weather Prediction Center

WRCC Western Regional Climate Center

WRF Weather Research and Forecasting

WRF-Hydro WRF coupled with additional models to represent hydrologic processes WSF water supply forecast

WSWC Western States Water Council

WUCA Water Utility Climate Alliance

WWA Western Water Assessment

WWCRA West-Wide Climate Risk Assessments

WWMPP Wyoming Weather Modification Pilot Project

