Draft

Environmental Assessment for Modification and Addition of Evers Military Operations Area

District of Columbia Air National Guard

113th Wing, Joint Base Andrews, MD April 2020





Guarding America - Defending Freedom



Page intentionally left blank

ENVIRONMENTAL ASSESSMENT FOR MODIFICATION AND ADDITION OF EVERS MILITARY OPERATIONS AREA

Table of Contents

ACR	ONYI	MS AND ABBREVIATIONS	vii
1.0	INTE	RODUCTION	1-1
	1.1	BACKGROUND AND LOCATION	1-1
	1.2	SPECIAL USE AIRSPACE OVERVIEW	1-3
	1.3	PURPOSE AND NEED	1-4
	1.4	SUMMARY OF ENVIRONMENTAL STUDY REQUIREMENTS	1-6
		1.4.1 National Environmental Policy Act	1-6
		1.4.2 Lead and Cooperating Agencies	1-6
		1.4.3 Federal Aviation Administration Guidelines	
		1.4.4 Interagency and Intergovernmental Coordination for Environmental Pla Public Involvement	
		1.4.5 Cultural Resources	1-8
		1.4.6 Endangered Species Act	1-9
		1.4.7 Other Executive Orders	1-9
	1.5	RESOURCES NOT CARRIED FORWARD FOR DETAILED ANALYSIS	1-10
	1.6	RESOURCES CARRIED FORWARD FOR DETAILED ANALYSIS	1-14
2.0	DES	SCRIPTION OF PROPOSED ACTION AND ALTERNATIVES	2-1
	2.1	SELECTION CRITERIA	2-1
	2.2	PROPOSED ACTION	2-1
		2.2.1 Evers North MOA and Evers South MOA	2-7
		2.2.2 Evers Center MOA	2-7
		2.2.3 Evers Low MOA	2-8
		2.2.4 Evers East MOA	2-9
		2.2.5 Diesel ATCAAs (North, Center and South)	
		2.2.6 Aircraft Operations	2-11
		2.2.6.1 Other Expected Users	2-12
		2.2.6.2 Air Operations	2-12
	2.3	ALTERNATIVES DISMISSED FROM FURTHER ANALYSIS	
	2.4	NO ACTION ALTERNATIVE	2-14
	2.5	SUMMARY	2-15
3.0	AFF	FECTED ENVIRONMENT AND ENVIRONMENTAL CONSEQUENCE	S 3-1
	3.1	AIRSPACE MANAGEMENT	3-1
		3.1.1 Definition of Resource	3-1
		3.1.2 Affected Environment	3-4
		3.1.2.1 Military Operations Area	3-4
		3.1.2.2 Federal Air Corridors	3-5

		3.1.2.3	Military Training Routes	3-7
		3.1.2.4	Existing Aircraft	3-9
		3.1.2.5	Airfields	3-10
		3.1.2.6	Amateur Rocket Launch Facility	3-12
		3.1.2.7	Greenbank Observatory and National Radio Quiet Zone	3-13
		3.1.2.8	U.S. National Forests	3-14
		3.1.2.9	Aircraft Mishaps	3-15
		3.1.2.10	Safety Planning and Awareness Training	3-15
	3.1.3	Significar	nce Criteria	3-16
	3.1.4	Environm	nental Consequences of the Proposed Action	3-16
		3.1.4.1	Air Traffic	3-17
		3.1.4.2	Airports	3-19
		3.1.4.3	Amateur Rocket Launch Facility	3-20
		3.1.4.4	Greenbank Observatory and NRQZ	3-20
		3.1.4.5	U.S. National Forests	3-21
		3.1.4.6	Aircraft Mishaps	3-21
		3.1.4.7	Safety Planning and Awareness Training	3-22
	3.1.5	No Actior	n Alternative	3-22
3.2	NOISE.			3-22
	3.2.1	Definition	of Resource	3-22
		3.2.1.1	Regulatory Review and Approach	3-24
	3.2.2	Affected	Environment	3-26
		3.2.2.1	Population, Areas, and Sensitive Receptors Beneath the	Evers MOA
			Complex	3-26
	3.2.3	-	nce Criteria	
	3.2.4		nental Consequences of the Proposed Action	~ ~ ~ ~
	5.2.4	Environm		
	5.2.4	Environm 3.2.4.1	Overall Aircraft Noise	3-33
	5.2.4	3.2.4.1 3.2.4.2	Overall Aircraft Noise Individual Overflight Noise	3-33 3-37
	3.2.5	3.2.4.1 3.2.4.2 No Actior	Overall Aircraft Noise Individual Overflight Noise Alternative	3-33 3-37 3-37
3.3	3.2.5 Biolog	3.2.4.1 3.2.4.2 No Actior GICAL RESO	Overall Aircraft Noise Individual Overflight Noise Alternative URCES	3-33 3-37 3-37 3-38
3.3	3.2.5 Biolog 3.3.1	3.2.4.1 3.2.4.2 No Actior GICAL RESO Definition	Overall Aircraft Noise Individual Overflight Noise Alternative URCES of Resource	3-33 3-37 3-37 3-37 3-38 3-38
3.3	3.2.5 Biolog	3.2.4.1 3.2.4.2 No Actior GICAL RESO Definition Affected	Overall Aircraft Noise Individual Overflight Noise Alternative URCES of Resource Environment	3-33 3-37 3-37 3-38 3-38 3-38 3-38
3.3	3.2.5 Biolog 3.3.1	3.2.4.1 3.2.4.2 No Actior GICAL RESO Definition Affected 3.3.2.1	Overall Aircraft Noise Individual Overflight Noise Alternative URCES of Resource Environment Land Cover Types	3-33 3-37 3-37 3-38 3-38 3-38 3-38 3-40
3.3	3.2.5 Biolog 3.3.1	3.2.4.1 3.2.4.2 No Actior GICAL RESO Definition Affected 3.3.2.1 3.3.2.2	Overall Aircraft Noise Individual Overflight Noise Alternative URCES of Resource Environment Land Cover Types. Wildlife	3-33 3-37 3-37 3-38 3-38 3-38 3-38 3-40 3-40
3.3	3.2.5 Biolog 3.3.1	3.2.4.1 3.2.4.2 No Action GICAL RESO Definition Affected 3.3.2.1 3.3.2.2 3.3.2.3	Overall Aircraft Noise Individual Overflight Noise Alternative URCES of Resource Environment Land Cover Types Wildlife Bird-Aircraft Strike Hazard	3-33 3-37 3-37 3-38 3-38 3-38 3-40 3-40 3-40
3.3	3.2.5 Biolog 3.3.1	3.2.4.1 3.2.4.2 No Action GICAL RESO Definition Affected 3.3.2.1 3.3.2.2 3.3.2.3 3.3.2.4	Overall Aircraft Noise Individual Overflight Noise Alternative URCES of Resource Environment Land Cover Types Wildlife Bird-Aircraft Strike Hazard Threatened and Endangered Species	3-33 3-37 3-38 3-38 3-38 3-38 3-40 3-40 3-40 3-40 3-43
3.3	3.2.5 BIOLOG 3.3.1 3.3.2	3.2.4.1 3.2.4.2 No Actior CAL RESO Definition Affected 3.3.2.1 3.3.2.2 3.3.2.3 3.3.2.4 3.3.2.5	Overall Aircraft Noise Individual Overflight Noise Alternative URCES of Resource Environment Land Cover Types Wildlife Bird-Aircraft Strike Hazard Threatened and Endangered Species Eastern Region Forester Sensitive Species	3-33 3-37 3-37 3-38 3-38 3-38 3-40 3-40 3-40 3-43 3-43 3-45
3.3	3.2.5 BIOLOG 3.3.1 3.3.2 3.3.3	3.2.4.1 3.2.4.2 No Actior GICAL RESO Definition Affected 3.3.2.1 3.3.2.2 3.3.2.3 3.3.2.4 3.3.2.5 Significar	Overall Aircraft Noise Individual Overflight Noise Alternative URCES of Resource Environment Land Cover Types Wildlife Bird-Aircraft Strike Hazard Threatened and Endangered Species Eastern Region Forester Sensitive Species	3-33 3-37 3-38 3-38 3-38 3-40 3-40 3-40 3-45 3-45 3-46
3.3	3.2.5 BIOLOG 3.3.1 3.3.2	3.2.4.1 3.2.4.2 No Action Definition Affected 3.3.2.1 3.3.2.2 3.3.2.3 3.3.2.4 3.3.2.5 Significar Environm	Overall Aircraft Noise Individual Overflight Noise Alternative URCES of Resource Environment Land Cover Types Wildlife Bird-Aircraft Strike Hazard Threatened and Endangered Species Eastern Region Forester Sensitive Species nee Criteria Mental Consequences of the Proposed Action	
3.3	3.2.5 BIOLOG 3.3.1 3.3.2 3.3.3	3.2.4.1 3.2.4.2 No Action Definition Affected 3.3.2.1 3.3.2.2 3.3.2.3 3.3.2.4 3.3.2.5 Significar Environm 3.3.4.1	Overall Aircraft Noise Individual Overflight Noise Alternative URCES of Resource Environment Land Cover Types Wildlife Bird-Aircraft Strike Hazard Threatened and Endangered Species Eastern Region Forester Sensitive Species nee Criteria Dental Consequences of the Proposed Action Noise Effects on Wildlife	
3.3	3.2.5 BIOLOG 3.3.1 3.3.2 3.3.3	3.2.4.1 3.2.4.2 No Actior Definition Affected 3.3.2.1 3.3.2.2 3.3.2.3 3.3.2.4 3.3.2.5 Significar Environm 3.3.4.1 3.3.4.2	Overall Aircraft Noise Individual Overflight Noise Alternative URCES of Resource Environment Land Cover Types Wildlife Bird-Aircraft Strike Hazard Threatened and Endangered Species Eastern Region Forester Sensitive Species nee Criteria hental Consequences of the Proposed Action Noise Effects on Wildlife Threatened and Endangered Species	
3.3	3.2.5 BIOLOG 3.3.1 3.3.2 3.3.3	3.2.4.1 3.2.4.2 No Action Definition Affected 3.3.2.1 3.3.2.2 3.3.2.3 3.3.2.4 3.3.2.5 Significar Environm 3.3.4.1 3.3.4.2 3.3.4.3	Overall Aircraft Noise Individual Overflight Noise Alternative URCES of Resource Environment Land Cover Types Wildlife Bird-Aircraft Strike Hazard Threatened and Endangered Species Eastern Region Forester Sensitive Species noce Criteria hental Consequences of the Proposed Action Noise Effects on Wildlife Threatened and Endangered Species Bird-Aircraft Strike Hazard	3-33 3-37 3-37 3-38 3-38 3-38 3-38 3-38
3.3	3.2.5 Biolog 3.3.1 3.3.2 3.3.3 3.3.3 3.3.4	3.2.4.1 3.2.4.2 No Action Definition Affected 3.3.2.1 3.3.2.2 3.3.2.3 3.3.2.4 3.3.2.5 Significar Environm 3.3.4.1 3.3.4.2 3.3.4.3 3.3.4.4	Overall Aircraft Noise Individual Overflight Noise Alternative URCES of Resource Environment Land Cover Types Wildlife Bird-Aircraft Strike Hazard Threatened and Endangered Species Eastern Region Forester Sensitive Species nee Criteria Noise Effects on Wildlife Threatened and Endangered Species Bird-Aircraft Strike Hazard Noise Effects on Wildlife Threatened and Endangered Species Bird-Aircraft Strike Hazard Eastern Region Forester Sensitive Species	3-33 3-37 3-37 3-38 3-38 3-38 3-38 3-40 3-40 3-40 3-40 3-40 3-40 3-40 3-40 3-40 3-40 3-40 3-40 3-40 3-40 3-40 3-50 3-51
	3.2.5 BIOLOG 3.3.1 3.3.2 3.3.3 3.3.3 3.3.4	3.2.4.1 3.2.4.2 No Action Definition Affected 3.3.2.1 3.3.2.2 3.3.2.3 3.3.2.4 3.3.2.5 Significar Environm 3.3.4.1 3.3.4.2 3.3.4.3 3.3.4.4 No Action	Overall Aircraft Noise Individual Overflight Noise Alternative URCES of Resource Environment Land Cover Types Wildlife Bird-Aircraft Strike Hazard Threatened and Endangered Species Eastern Region Forester Sensitive Species nee Criteria nental Consequences of the Proposed Action Noise Effects on Wildlife Threatened and Endangered Species Bird-Aircraft Strike Hazard Eastern Region Forester Sensitive Species	3-33 3-37 3-37 3-38 3-38 3-38 3-38 3-40 3-40 3-40 3-40 3-40 3-40 3-40 3-40 3-40 3-40 3-40 3-40 3-40 3-50 3-51 3-52
3.3	3.2.5 BIOLOG 3.3.1 3.3.2 3.3.3 3.3.3 3.3.4 3.3.5 CULTUE	3.2.4.1 3.2.4.2 No Action Definition Affected 1 3.3.2.1 3.3.2.2 3.3.2.3 3.3.2.4 3.3.2.5 Significar Environm 3.3.4.1 3.3.4.2 3.3.4.2 3.3.4.3 3.3.4.4 No Action RAL RESOU	Overall Aircraft Noise Individual Overflight Noise Alternative URCES of Resource Environment Land Cover Types Wildlife Bird-Aircraft Strike Hazard Threatened and Endangered Species Eastern Region Forester Sensitive Species nee Criteria hental Consequences of the Proposed Action Noise Effects on Wildlife Threatened and Endangered Species Bird-Aircraft Strike Hazard Noise Effects on Wildlife Threatened and Endangered Species Bird-Aircraft Strike Hazard Eastern Region Forester Sensitive Species Bird-Aircraft Strike Hazard Eastern Region Forester Sensitive Species Alternative RCES	3-33 3-37 3-37 3-38 3-38 3-38 3-38 3-38 3-40 3-45 3-46 3-46 3-50 3-50 3-50 3-50 3-50 3-50 3-50 3-52 3-52
	3.2.5 BIOLOG 3.3.1 3.3.2 3.3.3 3.3.3 3.3.4	3.2.4.1 3.2.4.2 No Action Definition Affected 1 3.3.2.1 3.3.2.2 3.3.2.3 3.3.2.4 3.3.2.5 Significar Environm 3.3.4.1 3.3.4.2 3.3.4.3 3.3.4.3 3.3.4.4 No Action RAL RESOU Definition	Overall Aircraft Noise Individual Overflight Noise Alternative URCES of Resource Environment Land Cover Types Wildlife Bird-Aircraft Strike Hazard Threatened and Endangered Species Eastern Region Forester Sensitive Species nee Criteria nental Consequences of the Proposed Action Noise Effects on Wildlife Threatened and Endangered Species Bird-Aircraft Strike Hazard Eastern Region Forester Sensitive Species	3-33 3-37 3-37 3-38 3-38 3-38 3-38 3-40 3-40 3-40 3-40 3-40 3-40 3-40 3-40 3-40 3-40 3-40 3-40 3-40 3-40 3-40 3-50 3-50 3-51 3-52 3-52 3-52 3-52

			3.4.2.1	Cultural and Historical Setting	3-53
			3.4.2.1	National and State Listed Historic Sites	
			3.4.2.3	Tribally-Significant Cultural Resources	
		3.4.3		nce Criteria	
		3.4.4	•	nental Consequences of the Proposed Action	
			3.4.4.1	Tribal Concerns	
		3.4.5	-	n Alternative	
	3.5				
		3.5.1	Definitio	n of Resource	3-59
		3.5.2	Affected	Environment	3-59
			3.5.2.1	Evers East and Evers Low MOAs	3-60
			3.5.2.2	Evers North, Center, and South MOAs	3-61
		3.5.3	Significa	nce Criteria	3-65
		3.5.4	Environr	nental Consequences of the Proposed Action	3-65
			3.5.4.1	Evers East and Evers Low MOAs	3-66
			3.5.4.2	Evers North, Center, and South MOAs	
		3.5.5	No Actio	n Alternative	3-67
4.0	CUN	IULAT	IVE EFF	ECTS	4-1
	4.1	APPR	ОАСН ТО	CUMULATIVE EFFECTS ANALYSIS	4-1
		4.1.1		f Cumulative Effects Analysis	
		4.1.2	-	esent, and Reasonably Foreseeable Actions	
		4.1.3		ive Effects Analysis and Potential Effects	
			4.1.3.1	Airspace Management	
			4.1.3.2	Noise	4-2
			4.1.3.3	Biological Resources	4-3
			4.1.3.4	Cultural Resources	4-3
			4.1.3.5	Land Use	4-3
5.0	MAN	NAGEN		TIONS AND SPECIAL PROCEDURES	5-1
6.0	REF	EREN	CES		6-1
7.0	LIST	Γ OF P	REPARE	RS	7-1
ΔΡΡ	ENDI				
				AND AGENCY COORDINATION	
	NDIX				
APPE	NDIX	В	RECORD		
APPE	NDIX	С	AERONA		
APPE	INDIX	D	EASTERI	N REGION FORESTER SENSITIVE SPECIES	
				LIST OF TABLES	
Num	ber				Page

Table 1-1. Annual Air Emissions Compared to De Minimis Thresholds	.1-10
Table 1-2. Socioeconomic and Environmental Justice Data	.1-12
Table 2-1. Vertical Limits and Charted Times of Use of Proposed Airspace	2-7

<u>Page</u>

Table 2-2. Aircraft Operations Defined	2-11
Table 2-3. Air Operations - Existing and Proposed Action	2-13
Table 2-4. Summary of Alternatives	2-15
Table 3-1. Military Training Route Characteristics	
Table 3-2. Annual Aircraft in the Airspace	
Table 3-3. Civilian Airfields in the ROI	3-11
Table 3-4. Mishaps Rates for Primary Aircraft	3-15
Table 3-5. Flights Potentially Affected by Proposed Action	3-18
Table 3-6. Potential Effects to Aircraft and Airports	
Table 3-7. Mishaps Rates for Primary Aircraft	3-22
Table 3-8. Common Sounds and Their Levels	
Table 3-9. Relationship Between Annoyance and DNL	3-24
Table 3-10. Estimated Population Beneath the Proposed Evers MOA Complex	3-26
Table 3-11. Estimated Background Sound Levels	
Table 3-12. Overall Sound Levels and Percent Highly Annoyed - Existing Conditions	3-28
Table 3-13. Estimated Sound Levels for Individual Overflights	
Table 3-14. Lateral Distance from Flight Track for Speech Interference	
Table 3-15. Overall Sound Levels and Percent Highly Annoyed - Proposed Action	3-33
Table 3-16. Bird Strike Rates - Existing Conditions	
Table 3-17. Federally and State Listed Threatened and Endangered Species Beneath the	
Proposed Evers MOA Complex	3-43
Table 3-18. Bird Strike Rates - Proposed Action	
Table 3-19. NRHP-Listed Properties in West Virginia Beneath the Evers MOA Complex	3-54
Table 3-20. NRHP-Listed Properties in Virginia Beneath the Evers MOA Complex	3-56

LIST OF FIGURES

<u>Number</u>

Figure 1-1. Existing Evers MOA	1-2
Figure 2-1. Proposed Evers MOA Complex	2-2
Figure 2-2. Proposed Air Traffic Controlled Assigned Airspaces	
Figure 2-3. Cross-Section of Proposed Modification and Addition of Evers MOA	2-5
Figure 3-1. Airspace Classification Diagram	
Figure 3-2. ROI with Existing and Proposed MOAs	
Figure 3-3. Low-Altitude Victor Routes in ROI	
Figure 3-4. High-Level J & Q Air Routes in the ROI	
Figure 3-5. Low-Level Military Traffic Routes with Corridor Width	
Figure 3-6. Existing Flight Tracks - Proposed Evers North, Center and South MOAs	
Figure 3-7. Existing Flight Tracks - Proposed Evers Low MOA	
Figure 3-8. Sectional Showing Airports Within the ROI	
Figure 3-9. National Radio Quiet Zone	
Figure 3-10. Population Density	
Figure 3-11. Overall Sound Levels and Percent Highly Annoyed - Existing	
Figure 3-12. Estimated Lmax for Individual Overflights	3-31
Figure 3-13. Overall Sound Levels and Percent Highly Annoyed - Proposed Action	

Figure 3-14. Change in Overall Sound Levels - Proposed Action vs. Existing	
Figure 3-15. National Forest Beneath the Proposed Evers MOA Complex	3-39
Figure 3-16. Land Cover Beneath the Proposed Evers MOA Complex	
Figure 3-17. Migratory Flyways Over the United States	
Figure 3-18. Bald Eagle Nest Locations – Evers Low and Evers East MOAs	
Figure 3-19. Land Use Features – Evers Low and Evers East MOAs	
Figure 3-20. Forest Land Use Features – Evers North, Center, and South MOAs	
Figure 3-21. Pasture Land Use Features - Evers North, Center, and South MOAs	

Page intentionally left blank

ACRONYMS AND ABBREVIATIONS

%HA	Dercent Highly Annoved
ACC	Percent Highly Annoyed Air Combat Command
ACHP	
	Advisory Council on Historic Preservation
AFI AGL	Air Force Instruction
	above ground level
AHAS	Avian Hazard Advisory System
AI	Air Interdiction
ANG	Air National Guard
APE	area of potential effect
ARTCC	Air Route Traffic Control Center
AS	airlift squadron
ATC	Air Traffic Control
ATCAA	Air Traffic Control Assigned Airspaces
BAM	Bird Avoidance Model
BASH	Bird Aircraft Strike Hazard
BGEPA	Bald and Golden Eagle Protection Act
CAS	Close Air Support
CEQ	Council on Environmental Quality
CFR	Code of Federal Regulations
CKB	Clarksburg Approach Control
CMR	combat mission ready
COA	Certificate of Waivers or Authorization
CSAR	Combat Search and Rescue
dB	decibels
dBA	A-weighted decibels
DCA	Defensive Counter Air
DCANG	District of Columbia Air National Guard
DNL	day-night Sound Level
DOD	Department of Defense
EA	Environmental Assessment
EIAP	Environmental Impact Analysis Process
EIS	Environmental Impact Statement
EO	Executive Order
ESA	Endangered Species Act
FAA	Federal Aviation Administration
FAC-A	Forward Air Control-Airborne
FL	flight level
FONSI	finding of no significant impact
FR	Federal Register
FS	Fighter Squadron
ft	feet
GBO	Green Bank Observatory
IFR	Instrument Flight Rules
IICEP	Interagency and Intergovernmental Coordination for Environmental Planning
ILS	Instrument Landing System
IR	Instrument Route
Leq	Equivalent Sound Level
1	

Imax	Maximum Sound Level
Lmax LOWAT	low altitude
LWB	Lewisburg Approach Control
MACA	Mid-Air Collision and Avoidance
MACA MNF	Monongahela National Forest
MOA	Military Operations Area
MSL	mean sea level
MTR	military training route
NAS	National Airspace System
NEPA	National Environmental Policy Act
NGB	National Guard Bureau
NHPA	National Historic Preservation Act
NM	nautical mile
NOTAM	Notice to Airmen
NRHP	National Register of Historic Places
NRQZ	National Radio Quiet Zone
OSHA	Occupational Safety & Health Administration
OCA-AO	Offensive Counter Air – Attack Operations
PDARS	Performance Data and Reporting System
RA	Restricted Area
RAP	Ready Aircrew Program
RNAV	Area Navigation
ROI	Region of Influence
SEL	Sound Exposure Level
SHPO	State Historic Preservation Officer
SM	square mile
SR	Slow Route
SUA	Special Use Airspace
	tons per year
tpy U.S.	United States
USAF	United States Air Force
U.S.C.	United States Code
USDA	United States Department of Agriculture
USEPA	U.S. Environmental Protection Agency
USFWS	U.S. Fish and Wildlife Service
VFR	Visual Flight Rules
VICC	Virginia Interagency Coordination Center
VICC	visual meteorological conditions
VR	Visual Route
WG	Wing
ZDC	Washington DC Center
ZID	Indianapolis Center
ZOB	Cleveland Center

1.0 INTRODUCTION

The Air National Guard (ANG) has prepared this Environmental Assessment (EA) to consider the potential consequences to the human and natural environment associated with the modification, expansion, and utilization of the Evers Military Operations Area (MOA) to accommodate the training requirements of the 113th Wing (WG). The ANG is a Directorate within the National Guard Bureau (NGB). The ANG Director assists the Chief NGB to carry out the functions of the NGB as they relate to the national defense directives of the United States (U.S.) (Department of Defense [DOD] 2015).

The ANG has prepared this EA pursuant to the National Environmental Policy Act (NEPA) of 1969 (42 United States Code [U.S.C.] 4321–4347), Council on Environmental Quality (CEQ) regulations for implementing the procedural provisions of NEPA (40 Code of Federal Regulations [CFR] §§ 1500–1508), and the Environmental Impact Analysis Process (EIAP) (32 CFR §989, formerly promulgated as Air Force Instruction [AFI] 32-7061). This EA also identifies applicable management actions and best management practices that would avoid or minimize effects relevant to the Proposed Action.

As required by NEPA and its implementing regulations, preparation of an environmental document must precede final decisions regarding the proposed project and be available to inform decision-makers of the potential environmental effects of selecting the Proposed Action, reasonable alternatives, or No Action Alternative.

1.1 BACKGROUND AND LOCATION

The 113 WG, District of Columbia Air National Guard (DCANG) is located at Joint Base Andrews, Maryland. The 113 WG is the air component of the DCANG and is the only federal National Guard unit. The federal mission of the 113 WG is to maintain combat forces ready for mobilization, deployment and employment as needed to support national security objectives. The mission during peacetime has the combat-ready unit assigned to the Air Combat Command (ACC) to carry out missions compatible with training, mobilization readiness, humanitarian and contingency operations such as Operation Enduring Freedom and Inherent Resolve. The District's mission includes defending the National Capital Region, providing support to the District of Columbia and local communities, providing emergency relief support, and providing support for other contingency operations.

The existing Evers MOA is above West Virginia and Virginia (Figure 1-1). Part of the MOA is above Highland County, Virginia and the remainder of the MOA is in Pocahontas, Pendleton, and Randolph counties, West Virginia. The airspace begins at 1,000 feet (ft) above ground level (AGL) and continues to 17,999 ft above mean sea level (MSL).

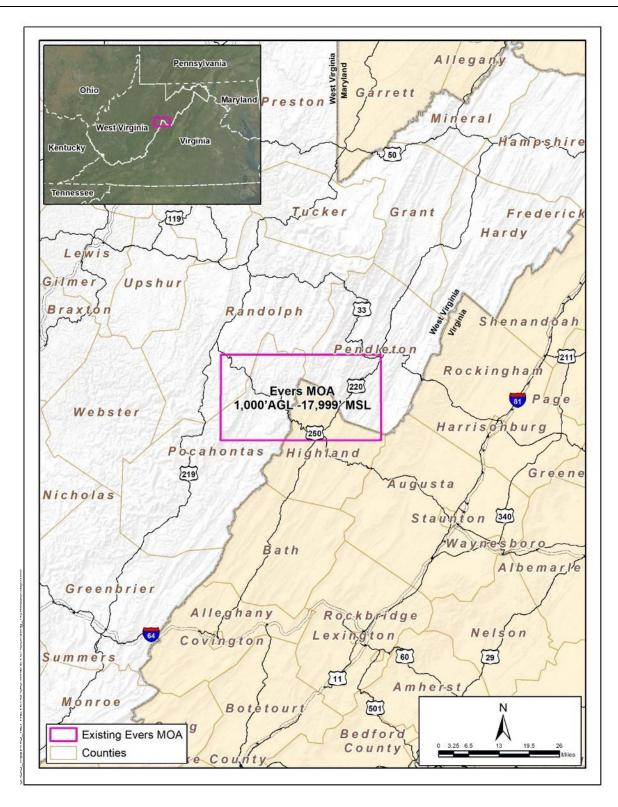


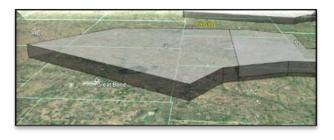
Figure 1-1. Existing Evers MOA

The proposed Evers MOA Complex would be an expansion and modification of the existing airspace and is described in detail in Section 2.

1.2 SPECIAL USE AIRSPACE OVERVIEW

The Federal Aviation Administration (FAA) Pilot's Handbook of Aeronautical Knowledge, Chapter 15 *Airspace*¹ identifies four types of airspace in the National Airspace System (NAS): controlled, uncontrolled, special use, and other. These types of airspace are defined by the complexity or density of aircraft movements, nature of the operations conducted within the airspace, the level of safety required, and national and public interest. The primary focus of this EA is on Special Use Airspace (SUA), specifically MOAs. SUA is the designation for airspace in which certain activities must be confined, or where limitations may be imposed on aircraft operations that are not part of those activities. Certain SUA areas can create limitations on the mixed use of airspace. Section 3.1 *Airspace Management* describes airspace in detail.

MOAs consist of three-dimensional airspace with defined vertical and lateral limits. MOAs are established for separating certain military activities from civilian aircraft being operated under Instrument Flight Rules (IFR). Aircraft operated under IFR are operating with a clearance and under positive control of the



FAA Air Traffic Control (ATC). MOAs are depicted graphically on FAA sectional charts. Additional MOA information provided on the chart consists of upper limit elevation, lower limit elevation, activation method, hours of activation, controlling agency, and the using agency.

Civilian aircraft operating under IFR are allowed to fly through active MOAs. ATC may clear IFR traffic through an active MOA, if minimum IFR separation distances can be provided by ATC. If separation distances cannot be maintained, ATC will reroute or restrict IFR traffic from entering the active MOA.

Civilian aircraft may also operate under Visual Flight Rules (VFR). These aircraft are being operated using outside visual references for navigation, weather avoidance, traffic separation, and obstruction clearances. VFR aircraft are not under positive control by ATC, nor are they required to establish two-way communication with ATC. However, VFR aircraft may also fly through active MOAs. Because aircraft under VFR are not required to be in constant communication with ATC, pilots should exercise increased vigilance, or request ATC flight-following service, due to

¹ Source: FAA Pilot's Handbook of Aeronautical Knowledge, Chapter 15 *Airspace* <u>https://www.faa.gov/regulations_policies/handbooks_manuals/aviation/phak/media/17_phak_ch15.pdf</u>

unusual or dangerous activity that might be occurring. ATC flight-following services are provided to requesting pilots on an ATC workload permitting basis. Flight-following services will assist VFR aircraft flying through the MOA by identifying potential conflicting traffic to the pilot.

1.3 PURPOSE AND NEED

The purpose of the action is to expand the Evers MOA laterally and vertically to train and prepare military pilots and aircrews for current and future conflicts. The action provides reasonable flexibility for aircrew usage and ATC de-confliction. Larger training airspace than the current confines of the Evers MOA is required for the diverse training mission sets. Current world conflicts have kept the F-16C in constant demand, but the amount of usable airspace to meet current training requirements has decreased (see Section 2.0).

The need for the action is to accommodate 113 WG training requirements for a reliable and realistic training environment in which to conduct upgrades and continuation training for aircrews. The restricted areas (RAs), warning areas, and military training routes (MTRs) that have been used in the past to accomplish training requirements have become increasingly unavailable to the 113 WG in recent years, resulting in training shortfalls due to ever tightening airspace limitations. Training shortfalls result from not having the availability of a spatially viable combat training environment to qualify and maintain aircrew capabilities, preserve readiness, and ultimately achieve our national objectives. Specifically, to meet the purpose and need the Proposed Action must (1) be within a reasonable distance (200 miles) of the primary end-user; (2) provide adequate size and shape for both air-to-air and air-to-ground training (i.e., 40 x 80 nautical miles [NM]); (3) adequate timing and capacity availability to the primary end-user; and (4) be controlled by a single FAA Air Route Traffic Control Center (ARTCC). The 40 x 80 NM size is necessary for air-to-air training; it allows for a 55 NM minimum intercept range (driven by expected enemy radar contact ranges and current missile kinematic capabilities), as well as an extra 25 NM total for a marshalling/holding area. Additionally, the 40 x 80 NM size allows for wider range of attack into the target area for simulated ground training. Any less than 40 NM in width does not allow for realistic ingress/egress maneuvering for simulated air-to-ground missions. The requested size also allows for multiple areas of operation for close air support missions.

The 113 WG maintains 30 combat mission ready (CMR) pilots in a combination of 24 experienced and six inexperienced aviators. This mix is important to the calculation of CMR Ready Aircrew Program (RAP) sortie and event requirements, which are higher for inexperienced pilots and impact shortfall numbers. F-16C pilots must be able to train effectively and accurately by simulating all types of weapons across many mission sets. Considering a notional air-to-air intercept timeline of the F-16C and realistic surface attack/close air support scenario, 80 x 40 NM represents the minimum lateral airspace required to effectively train to the 113 WG's widely varying missions. Moreover, due to the F-16C's air-to-ground utility, low altitude (LOWAT)

airspace is essential for maintaining currency and proficiency to execute safe and effective combat operations.

To meet the RAP tasking requirements, the 113 WG must fly 2,144 annual training sorties, which includes air-to-air sorties that can be conducted over water. The surface attack mission requirement for 30 CMR pilots is 968, which is the number of air-to-ground training sorties required to be over land. In addition, the RAP requires 30 CMR pilots to accomplish 960 individual training events that need to be accomplished over land (most of these events can only be accomplished once per sortie). The RAP requires 1,440 simulated weapons employment events, which also need to be conducted over land. The 968 training sorties are used to conduct both the 960 over land training events, and the 1,440 weapons employment events. Thus, the proposed Evers MOAs are essential to accomplishing the 968 overland training sorties and provide a preferred option for all 2,144 total training sorties (which includes air-to-air requirements that do not necessarily have to be accomplished over land).

The primary drivers of airspace shape, size, and feature requirements are the F-16C RAP Tasking Memorandum, in

This EA uses sortie, operation, and event to describe different components of aircraft flying activities as follows:

Sortie: a single military aircraft flight from take-off through final landing. A sortie can include more than one operation.

Operation: regarding airspace, an operation is the use of one airspace unit (e.g., MOA) by one aircraft. Each time a single aircraft flies in a different airspace unit, one operation is counted toward the utilization of that airspace unit.

Event: specific training element (e.g., supersonic flight). More than one event may be performed during the use of an airspace unit. During a single sortie, aircraft could fly in several airspace units, conduct several operations, and events.

conjunction with AFI 11-2F-16V1 that outlines the continuing training program for ACC units. These requirements define the minimum number and type of annual sorties, simulator missions and specific training events specialized aircrews must accomplish to sustain CMR. Per AFI 11-2F-16V1, an effective RAP mission requires accomplishment of a complete tactical scenario or a basic skills mission.

Due to the F-16C's air-to-ground utility, LOWAT airspace is essential for maintaining currency and proficiency to execute safe and effective combat operations. Additionally, the existing Evers MOA is too small for air refueling operations, which have become a critical training multiplier. The proposed expansion and modification of the Evers MOA could accommodate air-to-air refueling. The creation of three Air Traffic Control Assigned Airspaces (ATCAAs) over the proposed MOA expansion and modification would provide a vertical airspace that effectively doubles the opportunities for full spectrum tactical training. The 113 WG requires access to airspace that provides a spatially viable combat training environment to qualify and maintain aircrew capabilities, preserve readiness, and ultimately achieve our national policy objectives. Failure to create the minimum lateral airspace for 113 WG missions will result in training shortfalls and negatively impact combat readiness and pilot safety. Training shortfalls result from not having the availability of a spatially viable combat training environment to qualify and maintain aircrew capabilities, preserve readiness, and ultimately achieve our national objectives. The 113 WG cannot effectively train to realistic threat or target scenarios in the currently available Evers MOA airspace (16 x 30 NM).

1.4 SUMMARY OF ENVIRONMENTAL STUDY REQUIREMENTS

1.4.1 National Environmental Policy Act

NEPA and CEQ regulations (40 CFR §§ 1500 through 1508) require federal agencies to analyze the potential environmental impacts of Proposed Actions and alternatives and use those analyses in making decisions on whether and how to proceed with those actions. These regulations specify that an EA be prepared to (1) provide sufficient analysis and evidence for determining whether to prepare an Environmental Impact Statement (EIS) or a finding of no significant impact (FONSI); (2) aid in an agency's compliance with NEPA when an EIS is not necessary; and (3) facilitate preparation of an EIS when necessary.

The EIAP is the United States Air Force's (USAF's) process for conducting environmental impact analyses, as promulgated at 32 CFR §989. To comply with NEPA and complete the EIAP, CEQ regulations and the EIAP are used together. To comply with NEPA and other relevant environmental requirements (e.g., the National Historic Preservation Act [NHPA], Endangered Species Act [ESA], etc.) and to assess potential environmental impacts, the EIAP and decisionmaking process for the Proposed Action involves a study and examination of all environmental issues pertinent to the proposed modifications and additions to the Evers MOA, in the form of this EA.

Although the Secretary of the Air Force or their designated representative will decide whether to implement the Proposed Action, the FAA has final authority for approving or denying any proposal to modify, expand, or establish SUA (e.g., MOAs, ATCAAs, and RAs).

1.4.2 Lead and Cooperating Agencies

The NGB is the lead agency for this EA pursuant to 40 CFR §1501.5 and §1508.5. Since the Proposed Action includes activities associated with SUA, NGB requested and received the FAA cooperation in accordance with the guidelines described in the Memorandum of Understanding between FAA and DOD concerning SUA actions, dated 4 October 2005 (Appendix 7 updated in October 2019). The ANG requested that the FAA participate as a cooperating agency in various portions of the EA development, including (1) early review of the Proposed Action and Draft EA; (2) assuming responsibility, upon request, for developing information and preparing analyses on issues for which FAA personnel have special expertise; and (3) making FAA staff support available to enhance interdisciplinary review capabilities. Details regarding the process of

interaction between the ANG and FAA are described further in Appendix A, *Agency and Public Coordination* within the cooperating agency letter.

1.4.3 Federal Aviation Administration Guidelines

The FAA is responsible for managing navigable airspace for public safety and ensuring efficient use for commercial air traffic, general aviation, and national defense, including SUA utilized by the DOD. Consequently, the FAA is the final decision-making authority regarding modification or establishment of airspace. FAA Order JO 7400.2M (FAA 2019a), Procedures for Handling Airspace Matters provides guidance to air traffic personnel to assist in applying the requirements in FAA Order 1050.1F, Environmental Impacts: Policies and Procedures, to air traffic actions. FAA Order 1050.1F provides the FAA with policies and procedures to ensure agency compliance with NEPA and implementing regulations issued by the CEQ (40 CFR §1500-1508). Order 1050.1F identifies impact categories to be considered during the NEPA process. Sections 1.5 and 1.6 contain a list of each of the resources as prescribed by FAA Order 1050.1F, the associated sections within this EA where each is discussed, or the reason for excluding it from detailed analysis.

FAA Order 1050.1F defines the thresholds for "significant" noise impacts (Exhibit 4-1) and the thresholds for "reportable" noise impacts (Appendix B-1.4). To make certain the ANG is meeting FAA requirements, during the release and transmittal of the Draft EA, the ANG will "report" the greater than 5 dBA day-night Sound Level (DNL) increase pertaining to 45-60 DNL to interested parties. In addition, the ANG will include a brief discussion to outline that, as described above, changes in overall noise levels would only introduce a minute incremental changes in the percent highly annoyed for areas under the proposed Evers Low MOA, as the noise in such areas would not normally solicit complaints and noise would be "essentially the least important of various factors" in these areas. In addition, the ANG will outline that the change in noise under the Proposed Action would decrease noise levels by 2.6 to 7.8 dBA DNL throughout 634 square miles (SM) and for individuals beneath the existing Evers MOA.

1.4.4 Interagency and Intergovernmental Coordination for Environmental Planning and Public Involvement

Through the Interagency and Intergovernmental Coordination for Environmental Planning (IICEP), the ANG provides opportunities for the public to participate in the NEPA process to promote open communication and improve their decision-making process. All persons and organizations identified as having potential interest in the Proposed Action are encouraged to participate in the process.

Executive Order (EO) 12372, *Intergovernmental Review of Federal Programs*, requires intergovernmental notifications prior to making any detailed statement of environmental effects. NEPA, 40 CFR §§1500-1508, and 32 CFR §989 requires public review of the EA before approval

of the FONSI and implementation of the Proposed Action. Through the IICEP process, the ANG notified relevant federal, state, and local agencies and allowed them 30 days to make known their environmental concerns specific to the Proposed Action. Similarly, consultation letters were sent to the federally recognized tribes to provide notification of the action and to initiate government-to-government consultation in accordance with Section 106 of the NHPA, *Agency and Public Coordination*. Tribal coordination was done through certified mail; follow-up phone calls to tribal recipients were conducted at 2 weeks and at 2 months after receipt verification to ask if there are any questions or concerns regarding the Proposed Action. Comments and concerns submitted by these agencies are subsequently incorporated into the analysis of potential environmental impacts conducted as part of the EA. A Notice of Availability for public review of the Draft EA and Draft FONSI is scheduled to be published in the following newspapers and in each newspaper's online edition on the listed dates:

- Inter-Mountain, Elkins, WV, 4 and 18 May 2020, https://www.theintermountain.com/;
- The Recorder, Monterey, VA, 7 and 21 May 2020, https://www.therecorderonline.com/;
- Pocahontas Times, Marlinton, WV, 7 and 21 May 2020, https://pocahontastimes.com/; and
- Mountain Messenger, Lewisburg, WV, 9 and 23 May 2020, https://mountainmessenger.com/.

The Draft EA and Draft FONSI are available for 30-day review and download at Cautionwww.113wg.ang.af.mil/EversMOA or Caution-www.wv.ng.mil/evers-moa; and at the following libraries if they become open to the public when closures related to COVID-19 are lifted:

- Elkins-Randolph County Library, Elkins, WV;
- Highland County Public Library, Monterey, VA;
- Pocahontas County Library, Marlinton, WV; and
- Greenbrier County Public Library, Lewisburg, WV.

The Draft EA and Draft FONSI will be made available upon request. Copies of all correspondence are provided in Appendix A of the EA. The following is a sample of the agencies that were provided an opportunity to comment on both the scope and analysis of the Draft EA:

- Aircraft Owners and Pilots Association
- Chamber of Commerce/Economic Development
- FAA
- U.S. Fish and Wildlife Service (USFWS)
- U.S. Army Corps of Engineers
- United States Department of Agriculture (USDA), Natural Resources Conservation Service
- State Historic Preservation Office
- State Department of Natural Resources
- U.S. Forest Service–Monongahela, Washington, and Jefferson National Forests
- Green Bank Observatory

1.4.5 Cultural Resources

The NHPA of 1966 (54 U.S.C. § 300101 et seq.) established the National Register of Historic Places (NRHP) and the Advisory Council on Historic Preservation (ACHP). The ACHP was tasked with, and provided, procedures for the management of Historic Properties on federal land

(36 CFR §800). Historic Properties are generally defined as cultural resources, including archaeological remains, architecture, and traditional cultural places that are listed in or eligible for listing in the NRHP. Section 106 of the NHPA requires federal agencies to consider potential effects of their undertakings to Historic Properties, and requires the federal agency to consult with the appropriate State or Tribal Historic Preservation Office.

The Archaeological Resources Protection Act of 1979 (16 U.S.C. §§470aa-mm) was created to protect archaeological resources on public and Native American lands, and encourage cooperation and exchange of information between governmental authorities, professionals, and private individuals. The act establishes civil and criminal penalties for destruction and alteration of cultural resources.

The American Indian Religious Freedom Act (42 U.S.C. §1996) established federal policy to protect and preserve the rights of Native Americans to believe, express, and exercise their traditional religions, including providing access to sacred sites. In addition, EO 13175, *Consultation and Coordination with Indian Tribal Governments*, charges federal departments and agencies with regular and meaningful consultation with Native American tribal officials in the development of policies that have tribal implications.

1.4.6 Endangered Species Act

The ESA of 1973 (16 U.S.C. §§ 1531-1544, as amended) established measures for the protection of plant and animal species that are federally listed as threatened and endangered, and for the conservation of habitats that are critical to the continued existence of those species. Federal agencies must evaluate the effects of their Proposed Actions through a set of defined procedures, which may include the preparation of a Biological Assessment and can require formal consultation with the USFWS under Section 7 of the Act.

1.4.7 Other Executive Orders

EO 13807, Establishing Discipline and Accountability in the Environmental Review and Permitting Process for Infrastructure Projects, establishes the framework for the "One Federal Decision" framework for improving the environmental review process for major infrastructure projects and sets goals for federal agencies to reduce the average time for completing environmental impact statements and authorized decisions. EO 12898, Federal Actions to Address Environmental Justice in Minority Populations and Low-Income Populations, provides that citizens in either of these categories are not disproportionately affected by a federal action. Additionally, potential health and safety effects that could disproportionately affect children are considered under the guidelines established by EO 13045, Protection of Children from Environmental Health Risks and Safety Risks. EO 13186, Responsibilities of Federal Agencies to Protect Migratory Birds, acts as additional protection for migratory birds.

1.5 RESOURCES NOT CARRIED FORWARD FOR DETAILED ANALYSIS

The determination of issues to be analyzed versus those not carried forward for detailed analysis is part of the NEPA process as described in 40 CFR §1501.7(a) (3), which states that issues addressed in prior environmental reviews, or that are not potentially significant, may be eliminated from discussion in the EA. Several components of the Proposed Action naturally limit environmental effects. The Proposed Action would not include any infrastructure changes, construction, demolition, renovations, or ground-disturbing activities. The Proposed Action would not include supersonic flight activities, release of chaff and flares, or ordnance deployment. The following is a list of each of the resources as prescribed by FAA Order 1050.1F, which have not been carried forward in this EA and the reason for excluding it from detailed analysis.

Air Quality. U.S. Environmental Protection Agency (USEPA) has designated all counties beneath the proposed Evers MOA (i.e., Barbour, Braxton, Greenbrier, Harrison, Lewis, Nicholas, Pocahontas, Pendleton, Randolph, Tucker, Upshur, Webster, Alleghany, Bath, Botetourt, Highland) as full attainment for all criteria pollutants (USEPA 2018). Because all areas associated with the Proposed Action are in attainment, the General Conformity Rules do not apply and a Record of Non-applicability to the General Conformity Rule is in Appendix B. Although the general conformity rule would not apply, the Air Conformity Applicability Model was used to estimate the total direct and indirect emission from air operations within the proposed SUA, which have been compared to the *de minimis* (of minimal importance) thresholds to determine the level of effects under NEPA (Table 1-1) (USAF 2019a). Total emissions would be less than 10 percent of the *de minimis* threshold of 100 tons per year (tpy) of each pollutant and within an attainment area.

	Lan	C 1-1	. AIII	iual A	птл	11221011	s Comj	pareu to De Millin	
		СО	NO ₂	VOC	SO ₂	PM 10	PM _{2.5}	<i>De minimis</i> Threshold (tpy)	Exceeds <i>De Minimis</i> Threshold? (Yes/No)
Aircraft Operations	5	3.7	5.8	2.5	0.6	1.4	1.2	100	No

 Table 1-1. Annual Air Emissions Compared to De Minimis Thresholds

Source: USAF 2019a. PM_{10} particulate matter 10 microns, $PM_{2.5}$ particulate matter 2.5 microns, SO_2 sulfur dioxide, NO₂ nitrogen dioxide, VOC volatile organic compound, CO carbon monoxide

The general conformity rule was established with NEPA in mind, and it is understood that actions of this size within a USEPA-designated attainment area would have negligible effects to air quality. Emission estimates in Table 1-1 include all air operations in the proposed Evers Low MOA (i.e., 1,000 ft AGL to 10,999 ft MSL). Emissions from aircraft operations above the mixing height of 3,000 ft AGL are known not to have effects to individuals on the ground and are not normally included in an applicability analysis under the general conformity rule (40 CFR §93.153 (c) (xxii)). However, this assessment conservatively includes these emissions, as well as all emissions within the proposed Evers Low MOA as a reasonable upper bound of effects. Actual emissions would be lower than those shown herein.

There would be no changes in personnel, no construction, and no changes in ground-based operations or training due to the Proposed Action. The Proposed Action would not include any new stationary sources of air emissions, and no air permits would be required. These effects would be negligible; therefore, air quality was not carried forward for detailed analysis in this EA.

Climate. The Proposed Action would have negligible effects on climate. There would be no changes in personnel, no construction, and no changes in ground-based operations or training due to the Proposed Action. The Proposed Action would not include any new stationary sources of air emissions. The ANG-wide training requirements would not change, and any increase in greenhouse gas emission from aircraft operations in the proposed airspace would be directly offset by reductions in emissions from the required training where it would otherwise be conducted. Climate would remain consistent with existing conditions. These effects would be negligible; therefore, climate was not carried forward for detailed analysis in this EA.

Coastal Resources. The proposed modifications and additions to the Evers MOA would not affect coastal resources located inland; therefore, Coastal Resources was not carried forward for detailed analysis in this EA.

Department of Transportation Act: Section 4(f). Section 4(f) of the U.S. DOT Act of 1966 (now codified at 49 U.S.C. § 303) protects significant publicly owned parks, recreational areas, wildlife and waterfowl refuges, and public and private historic sites (FAA 2015). FAA Order 1050.1F prescribes that designation of airspace for military flight operations is exempt from Section 4(f) of the Department of Transportation Act. In addition, the DOD reauthorization in 1997 provided that "No military flight operations (including a military training flight), or designation of airspace for such an operation, may be treated as a transportation program or project for purposes of Section 303(c) of Title 49, U.S.C. (Public Law 105-85)." Therefore, this resource was not carried forward for detailed analysis in this EA.

Farmlands. Farmlands are defined as those agricultural areas considered important and protected by Federal, state, and local regulations. Important farmlands include all pasturelands, croplands, and forests (even if zoned for development) considered to be prime, unique, or of statewide or local importance (FAA 2015). The Proposed Action would have negligible effects to farmlands. There would be no short- or long-term changes in land use due to the Proposed Action. There would be no changes in personnel, no construction, and no changes in ground-based operations or training due to the Proposed Action. Proposed activities would not alter the current land use classifications, nor would they occur on farmlands. All land use would remain unchanged when compared to existing conditions. The effects would be negligible; therefore, Farmlands was not carried forward for detailed analysis in this EA. Noise from aircraft operations under the Proposed Action would not exceed 65 dBA DNL and would be compatible with all land uses, including farmlands. Effects on land use from noise is described in Section 3.2 of the EA.

Hazardous Materials, Solid Waste, and Pollution Prevention. No ground-disturbing activities (e.g., construction or demolition) would occur as a part of the Proposed Action. Consequently, there would be no increase in the temporary storage of construction-related materials and wastes. Therefore, no impacts associated with hazardous materials and wastes are anticipated. Military aircraft operating within the proposed airspace would continue to adhere to USAF fuel dumping procedures, when necessary (i.e., in life-threatening emergency situations). Fuel dumping is not a component of any routine flight training and only occurs during in-flight emergency circumstances with a loss of life potential for the pilot (FAA Order JO 7110.65U Section 4.10 Fuel Dumping). Fuel dump procedures would remain unchanged under the Proposed Action and fuel venting is highly unlikely to occur within the airspace. These effects would be negligible; therefore, Hazardous Materials, Solid Waste, and Pollution Prevention were not carried forward for detailed analysis in this EA.

Socioeconomics, Environmental Justice, and Children's Environmental Health and Safety Risks. The Proposed Action would have negligible effects on the local or regional socioeconomic environment. Establishment of the proposed Evers MOA expansion and modification would have no changes to socioeconomics or have any effects on environmental justice when compared to existing conditions. Table 1-2 outlines the total personal income, population, poverty level, and minority population for counties underlying the proposed Evers MOA (U.S. Bureau of Economic Analysis 2019).

	Table 1-2. Socio	economic and I	Livironnental Jt	istice Data
County	Total Personal Income*	Population	Poverty Level	Minority Population
Harrison, WV	\$3,007,582.00	68,775	36%	5%
Lewis, WV	\$584,861.00	16,442	43%	3%
Braxton, WV	\$432,895.00	14,463	44%	3%
Nicholas, WV	\$792,086.00	25,743	40%	3%
Barbour, WV	\$502,693.00	16,892	45%	4%
Upshur, WV	\$760,965.00	24,632	39%	4%
Webster, WV	\$223,861.00	8,820	58%	0%
Greenbrier, WV	\$1,278,836.00	35,580	41%	7%
Tucker, WV	\$277,058.00	6,922	40%	2%
Randolph, WV	\$1,009,637.00	29,287	40%	4%
Pocahontas, WV	\$313,423.00	8,620	41%	4%
Bath, VA	\$252,991.00	4,558	33%	8%
Pendleton, WV	\$234,884.00	7,291	44%	5%
Highland, VA	\$94,835.00	2,230	29%	0%
Alleghany, VA	\$786,749.00	15,919	37%	8%
Botetourt, VA	\$1,598,263.00	33,192	24%	7%
Virginia	\$466,742.00	8,310,301	27%	37%
West Virginia	\$69,872.70	1,846,092	39%	8%

 Table 1-2. Socioeconomic and Environmental Justice Data

*All county dollar estimates are in thousands of dollars and all state dollar estimates are in millions of dollars. Source: EJSCREEN 2019 and U.S. Census Bureau 2019

Consideration of environmental justice and protection of children is to ensure that no group of people should bear a disproportionate share of the negative environmental consequences resulting

from federal actions. The threshold used for identifying minority and low-income were developed consistent with CEQ guidance (CEQ 1997a) for identifying minority populations. For this analysis, the significance thresholds for environmental justice concerns were established at the state level. For the analysis, counties are assumed to contain disproportionately high percentages of minority and/or low-income populations if the percentage of minority and/or low-income persons in the area significantly exceeds the state average (20 percentage points) or if the percentage of minority and/or low-income population exceeds 50 percent of the population. All counties in West Virginia except for Harrison and Upshur exceed the state poverty average for the state (39 percent), however, the other poverty levels are not "meaningfully greater" than the low-income population for the state. All counties in Virginia except for Botetourt exceed the state poverty average for the state (27 percent); however, the other county poverty levels are not "meaningfully greater" than the low-income population for the state. The Proposed Action is not expected to result in disproportionate negative environmental effects for low-income populations because no effects on sales volume, income, employment, or population would be expected. In addition, military airspace has not been shown to affect the economic values beneath it. There are no counties in West Virginia or Virginia that exceed the state minority average (8 percent and 37 percent, respectively). Data reviewed indicates that counties underlying the proposed Evers MOA expansion and modification do not present an above average presence of environmental justice populations.

There would be no effects on sales volume, income, employment, or population due to the Proposed Action. No effects to Socioeconomics, Environmental Justice, Environmental Health and Safety Risks would occur under the Proposed Action; therefore, these resource areas were not carried forward for detailed analysis in this EA.

Natural Resources and Energy Supply. The Proposed Action would not involve extractive activities or changes in the energy supply; therefore, Natural Resources and Energy Supply was not carried forward for detailed analysis in this EA.

Visual Effects. The Proposed Action would have negligible effects on visual features. There would be no construction or infrastructure development associated with the Proposed Action, and no changes to the visual or aesthetic characteristics of any area. Aircraft would not create condensation trails within the proposed Evers MOA, as the aircraft would not operate above 25,000 ft AGL the minimum altitude normally required to produce them. All existing visual features would remain consistent with existing conditions. These effects would be negligible; therefore, Visual Effects was not carried forward for detailed analysis in this EA.

Water Resources. No construction activities or other ground-based activities would occur under the Proposed Action, and its implementation would not cause any disturbance of surface water or groundwater resources; including wetlands, floodplains, surface waters, groundwater, or wild and scenic rivers. Therefore, Water Resources was not carried forward for detailed analysis in this EA.

1.6 RESOURCES CARRIED FORWARD FOR DETAILED ANALYSIS

As directed by guidelines in NEPA, CEQ regulations, and 32 CFR 989, the description of the affected environment focuses on those resource areas potentially subject to impacts and should be commensurate with the anticipated level of environmental impact. After preliminary analyses of resources as prescribed by FAA Order 1050.1F and other NGB requirements, the following resource areas will be carried forward for further analysis in the EA due to the potential for direct, indirect, or cumulative effects:

Airspace Management. Detailed descriptions of the affected environment and analysis of the environmental consequences associated with Airspace Management including airspace safety are in Section 3.1 of the EA.

Noise. Detailed descriptions of the affected environment and analysis of the environmental consequences associated with Noise are in Section 3.2 of the EA.

Biological Resources. Detailed descriptions of the affected environment and analysis of the environmental consequences associated with Biological Resources including Bird Aircraft Strike Hazard safety considerations are in Section 3.3 of the EA.

Cultural Resources. Detailed descriptions of the affected environment and analysis of the environmental consequences associated with Cultural Resources are in Section 3.4 of the EA.

Land Use. Detailed descriptions of the affected environment and analysis of the environmental consequences associated with Land Uses are in Section 3.5 of the EA.

2.0 DESCRIPTION OF PROPOSED ACTION AND ALTERNATIVES

This section presents a detailed description of the Proposed Action, including the requirement to provide an integrated, year-round, realistic training environment in accordance with F-16C RAP and AFI 11-2F-16V1 training requirements. The details of the Proposed Action form the basis for the analyses of potential environmental effects presented in Section 3 of the EA. This section includes a discussion of alternatives considered but dismissed from further analysis, as well as the No Action Alternative. No viable alternatives to the Proposed Action were identified.

2.1 SELECTION CRITERIA

The current airspace limitations of the Evers MOA impede efficient military aircraft exercises. To allow for the required exercises, the proposed airspace must be of sufficient, contiguous size and altitude to train and prepare military aircrews for current and future conflicts in a realistic training environment. In addition, the airspace must be within F-16C average sortie duration range to accomplish 113 WG training requirements. The selection criteria are summarized below.

- Must be within a reasonable distance (200 miles) of the primary end-user
- Must provide an adequate size and shape for both air-to-air and air-to-ground training (i.e., 40 x 80 NM)
- Must have adequate availability to the primary end-user
- Must be controlled by a single ARTCC

Without airspace that meets these selection criteria, exercising units would be severely constrained while trying to achieve their required training goals. Failure to create airspace of suitable dimensions will result in training shortfalls and negatively impact combat readiness and pilot safety. Training shortfalls result from not having the availability of a spatially viable combat training environment to qualify and maintain aircrew capabilities, preserve readiness, and ultimately achieve our national objectives.

2.2 PROPOSED ACTION

The proposed Evers MOA expansion and modification is in West Virginia and Virginia (Figures 2-1 and 2-2). The Proposed Action would expand beyond the lateral footprint of the current Evers MOA, subdivide this new airspace volume into five portions that increase Washington ARTCC's ability to accommodate civil operations, and establish three ATCAAs above the MOAs (Figure 2-2). The Evers East and Evers Low MOAs would be delineated within the existing Evers MOA. Notably, the northeast portion of the existing Evers MOA would no longer be under any MOA with the Proposed Action (Figure 2-1). The components of the Proposed Action include:

- Delineate new airspace
 - Evers North, Center and South MOAs (11,000 ft 17,999 ft above MSL)

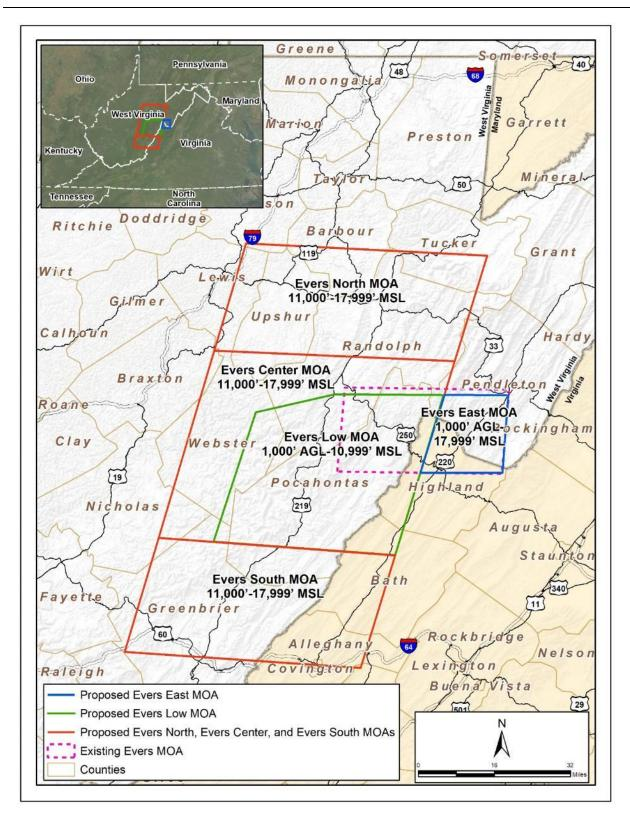


Figure 2-1. Proposed Evers MOA Complex

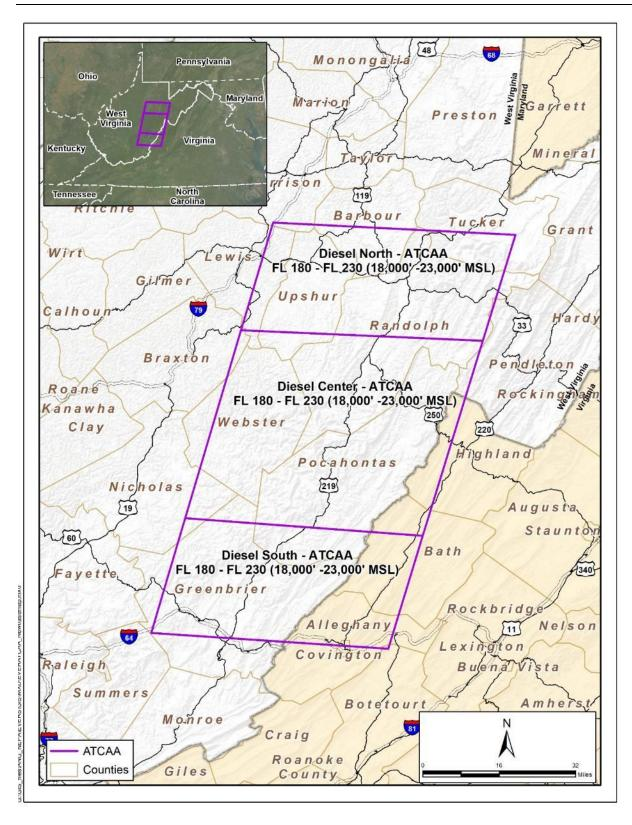


Figure 2-2. Proposed Air Traffic Controlled Assigned Airspaces

- Evers Low MOA (1,000 ft AGL 10,999 ft above MSL)
- Evers East MOA (1,000 ft AGL 17,999 ft above MSL)
- Create three ATCAAs
 - Diesel North, Center and South ATCAA (Flight Level [FL]180 FL230 MSL)

The proposed Evers MOA Complex would occur over all or parts of the following West Virginia counties: Harrison, Barbour, Tucker, Pendleton, Lewis, Upshur, Randolph, Braxton, Webster, Pocahontas, Nicholas, and Greenbrier. In addition, parts of the following Virginia counties would underlie the proposed expansion and modification: Highland, Alleghany, Bath, and Botetourt. The landscape of West Virginia is rugged, as the Appalachian Mountain system passes from north to south through the state. The elevation within the proposed Evers MOA complex is approximately 2,100 ft above MSL in the lowest valleys to the highest point (Spruce Knob in Pendleton County) in West Virginia at 4,863 ft above MSL. Therefore, the proposed low airspace would rise and fall according to surface elevation to remain at least 1,000 ft AGL (i.e., approximately 3,100 ft above MSL at the lowest point).



This view shows the variable terrain beneath the southeast corner of the proposed Evers Low MOA beginning at 1.000 ft AGL.

The proposed SUA Complex is 80 NM north-south and 40 NM east west. The lowest portions would begin at 1,000 ft AGL and continue to 17,999 ft above MSL. The proposed SUA Complex would include three ATCAAs above the proposed MOAs extending up to FL 230 (23,000 ft AGL) (Figure 2-3).

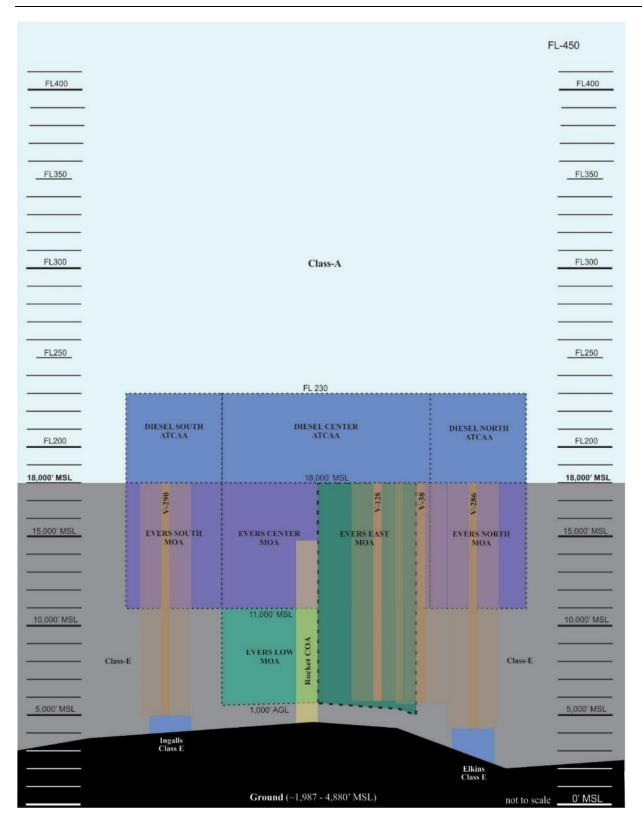
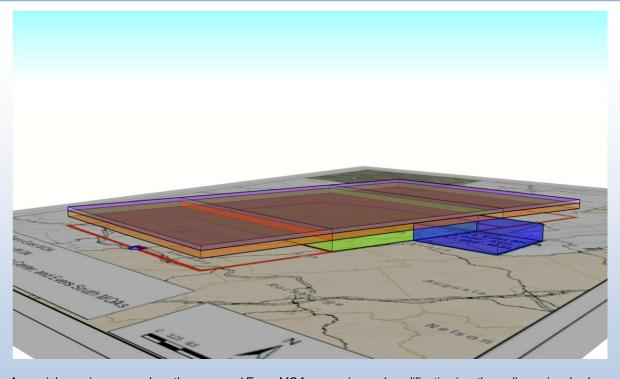


Figure 2-3. Cross-Section of Proposed Modification and Addition of Evers MOA

Under the Proposed Action, there would be no infrastructure changes, no ground-disturbing activities, no supersonic flight activities, no release of chaff and flares, no weapons firing, and no ordnance deployment within the proposed airspace.

The proposed expansion and modification of the Evers MOA would create for USAF aircraft an additional tactically diverse and valuable over land training environment on the eastern seaboard. The proposed shape and depth would allow fighter and cargo units to simulate weapons and stores delivery at both low and medium altitudes while targeting and being targeted, at a realistic range, from surface and air threats. The proposed expansion was conceived and built in coordination with FAA representatives to minimize civilian air traffic encroachment and conflict while maintaining the boundaries within a single air traffic controlling center. Through coordination with the Washington ARTCC, the subsections of the proposed MOAs and ATCAAs could be activated or deactivated as needed and distinguishable for aircrew adherence.



A special use airspace such as the proposed Evers MOA expansion and modification is a three-dimensional volume in the air designated for aircraft operations (military) where limitations may be imposed on aircraft not participating in those operations.

Table 2-1 provides the vertical limits and the charted times of use of the proposed SUA components. The lateral coordinates of the proposed airspace are presented in Appendix C.

	Low-Level (1,000' AGL – 10,999' MSL)	Mid-Level (11,000' – 17,999' MSL)	ATCAA Level (FL180-FL230)			
Airspace	10,333 WSL)			Charted Use		
Evers North MOA		•				
Evers Center MOA		•				
Evers South MOA		•				
Evers Low MOA	•			Sunrise to Sunset Daily		
Evers East MOA	•	•		Other times by Notice to Airmen (NOTAM)		
Diesel North ATCAA			•	,)		
Diesel Center ATCAA			•			
Diesel South ATCAA			•			

 Table 2-1. Vertical Limits and Charted Times of Use of Proposed Airspace

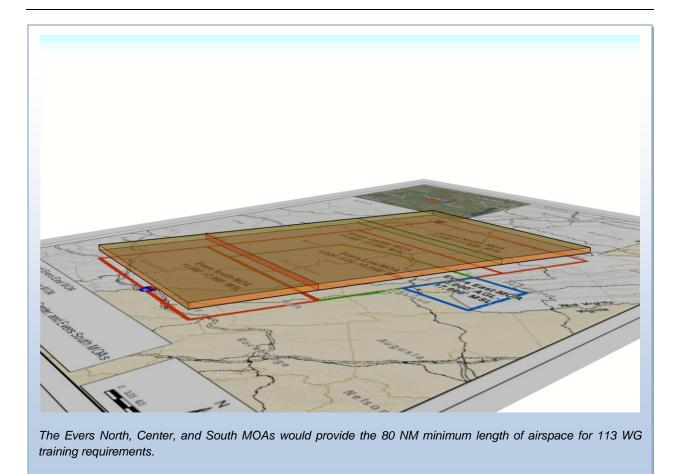
Note: There would be no operations conducted in the proposed SUA between 10:00 p.m. and 7:00 a.m.

2.2.1 Evers North MOA and Evers South MOA

Evers North and South MOAs are 25 x 40 NM areas on either side of Evers Center MOA. Each area can be combined with Evers Center to enable a 55 to 80 NM intercept range for air-to-air training or used individually as a 25 NM holding/marshalling area (Figure 2-1). The Evers North and South MOAs would begin at 11,000 ft above MSL and extend to 17,999 ft above MSL. The proposed North and South MOAs are deconflicted with the FAA air traffic control routes in a northeasterly-southeasterly direction with 20 NM length x 40 NM width dimensions.

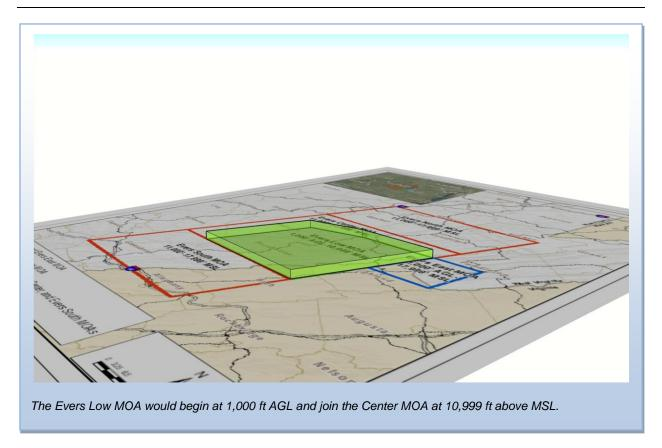
2.2.2 Evers Center MOA

The Evers Center MOA would have the same northeasterly-southeasterly orientation as the Evers North and South MOAs for contiguous airspace and have the same vertical limits of 11,000 ft above MSL to 17,999 ft above MSL (Figure 2-1). The dimensions would be 40 x 40 NM.



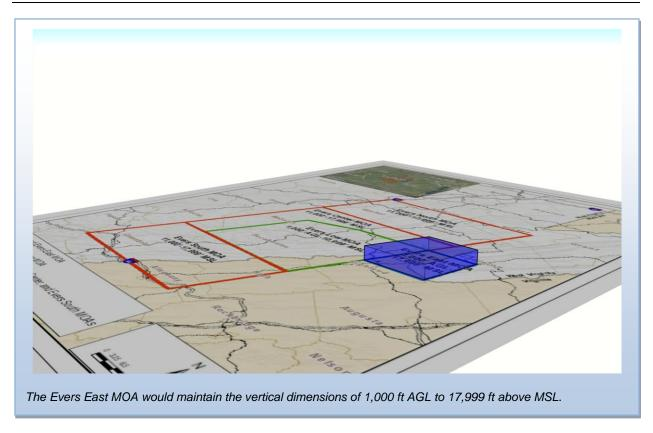
2.2.3 Evers Low MOA

The proposed Evers Low MOA would be under the proposed Evers Center MOA, but with reduced north and west boundaries such that north-south and east-west transit corridors remain and allow traffic flow departing or recovering from civilian airfields (Figure 2-1). The Evers Low MOA would be geographically located to isolate low altitude training over sparsely populated areas and offset from civilian air traffic. The northern boundary and northeast corner of the proposed Evers Low MOA would be relocated to provide a 3-mile buffer from the southern boundary of the Clarksburg Airport Radar Approach Control area. The buffer would eliminate the need for redundant control coordination between Washington ARTCC and Clarksburg Airport.



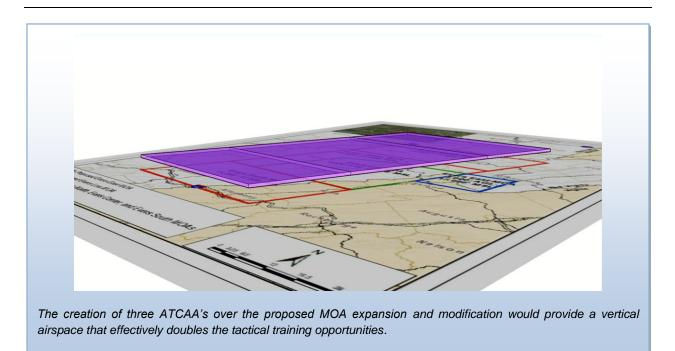
2.2.4 Evers East MOA

The proposed Evers East MOA would be approximately half the size in lateral dimensions of the existing Evers MOA (Figure 2-1). Establishment of the Evers East MOA would not in-and-of-itself constitute a change to the vertical or lateral boundaries when compared to the existing Evers MOA.



2.2.5 Diesel ATCAAs (North, Center and South)

The proposed Diesel North, Center, and South ATCAAs would overlay the lateral boundaries of the Evers North, Center, and South MOAs (Figure 2-2), beginning at 18,000 ft above MSL and extending to 23,000 ft above MSL. According to FAA coordination, the proposed ATCAAs would be altitude de-conflicted with terminal arrivals while providing maximum weapon simulations at the designated altitudes.



2.2.6 Aircraft Operations

The 113th WG operates the F-16C, which is a multi-role fighter platform currently in service. Operational activities would consist of MOA flight operations to include tactical combat maneuvering with abrupt, unpredictable changes in altitude and direction of flight. As authorized by FAA (Exemption No. 7960I), night vision goggle lights-out training may be conducted in the Evers MOA. The F-16C aircraft operations are defined in Table 2-2.

Table 2-2. Aircraft Operations Defined	
Aircraft Operation	Definition
Defensive Counter Air (DCA)	The objective of DCA is to protect friendly forces and vital interests from enemy air and missile attacks and is synonymous with air defense.
Offensive Counter Air – Attack Operations (OCA-AO)	Air-to-ground weapons employment against adversary aircraft and integrated air defense systems.
Combat Search and Rescue (CSAR)	Operations that are carried out within or near combat zones by a task force of helicopters, ground-attack aircraft, aerial refueling tankers and an airborne command post.
Close Air Support (CAS)	Aircraft operations with strike capabilities in support of ground maneuver operations.

Aircraft Operation	Definition
Forward Air Control-Airborne (FAC-A)	Aircraft engaged in close air support of ground troops. The FAC-A is normally an airborne extension of the tactical air control party.
Air Interdiction (AI)	Aircraft operations to effect visual or electronic contact by a friendly aircraft with another aircraft.

2.2.6.1 Other Expected Users

Other expected users of the Evers MOA Complex that are included in the Proposed Action include the 175th Wing (175 WG), Maryland Air National Guard (MD ANG) flying A-10Cs, the 1st Fighter Wing (1 FW), Langley AFB, VA, flying F-22s and T-38s, the 4th Fighter Wing (4 FW), Seymour Johnson AFB, NC, flying F-15Es, and the 167th Airlift Wing (167 AW) flying C-17s and the 130th Airlift Wing (130 AW) flying C-130s both from the West Virginia Air National Guard. Other military users (for example U.S. Navy) could participate in exercises hosted by any of the expected users.

The federal mission of the 175 WG is to maintain combat forces ready for mobilization, deployment, and employment as needed to support national security objectives; its mission during peacetime has the combat-ready unit assigned to ACC. The 1 FW's mission is to rapidly deploy combat ready F-22 aircraft and airmen to perform air dominance and air defense missions in support of all U.S. operations. The 1 FW's T-38s provide professional adversary air support to enhance the F-22 combat capability. The 4 FW's F-15E mission is to be prepared to deploy anywhere in the world on short notice and deliver an array of air-to-ground weapons. The 167 AW operate C-17s to deliver people and equipment to locations around the globe. The 130 AW's mission is to deploy a force capable of conducting effective and sustained C-130 combat airlift operations in support in support of the USAF and the State of West Virginia.

2.2.6.2 Air Operations

The overall aircraft utilization phased in over time within the proposed airspace is presented in Table 2-3. The data are grouped into low level (below 11,000 ft above MSL), and mid-level (11,000 to 17,999 ft above MSL) to represent the limits of the MOA. Flight operations could include aircraft diving to 1,000 ft AGL for a small amount of time and then returning to higher altitudes. High-level (above 17,999 ft MSL) represents ATCAA use.

	1 4010		, ci acion	s - Existing a	ia i i oposet			
		Annua	l Usage		Individ	ual Missio	n Paramete	ers
	Time in	Number of	Single	Percentage of	Average Number of		ne at Altitud inutes/sortie	
Aircraft	SUA (hours)	Training Missions	Aircraft Sorties	Operations in Busiest Month	Aircraft Per Mission	Low- Altitude	Mid- Altitude	High- Altitude
			Exist	ing Operations				
F-16	109	194	485	20%	2.5	16.9	16.9	-
F-15E	40	52	192	15%	4.0	15.0	5.0	-
F-22	40	119	357	20%	3.0	3.0	17.0	-
T-38A	36	63	189	20%	3.0	5.1	28.9	-
A-10C	21	41	82	37%	2.0	15.0	15.0	-
Total/Average	245	469	1,305		2.5	11.0	16.6	-
			Propo	sed Operations				
F-16	136	243	606	20%	2.5	10.1	10.1	13.5
F-15E	88	120	480	15%	4.0	13.2	13.2	17.6
F-22	40	119	357	20%	3.0	3.0	12.0	5.0
T-38A	36	63	189	20%	3.0	5.1	20.4	8.5
A-10C	21	41	82	37%	2.0	11.3	9.4	9.4
C-17	25	25	25	8%	1.0	15.0	15.0	30.0
C-130	20	40	80	15%	2.0	22.5	6.0	1.5
Total/Average	365	651	1,819		2.5	11.4	12.3	12.2

Low Altitude = 1,000 ft AGL – 10,999 ft MSL. Mid-Altitude = 11,000 ft – 17,999 ft MSL. High Altitude = FL180 – FL230.

2.3 ALTERNATIVES DISMISSED FROM FURTHER ANALYSIS

Modification of the Duke MOA located in Pennsylvania and New York was considered as an alternative but dismissed from further analysis. The distance, shape and size are incompatible with 113WG's/F-16C training requirements; the Duke MOA is more than 200 miles from the farthest end user, trapezoidal shape, and approximately 38 x 43 NM in size. The Duke MOA is appreciably farther and smaller than the proposed Evers MOAs. The lateral confines of the Duke MOA do not allow for effective tactical intercept training critical to the 113 WG F-16 Airspace Control Alert mission. In addition, the Duke MOA is incompatible with training that is essential for CMR. This alternative would not (1) be within 200 miles of the primary end-user or (2) establish a 40 x 80 NM airspace. This alternative does not meet the purpose and need of the Proposed Action; therefore, it will not be carried forward for detailed analysis in the EA.

Creation of a new stand-alone MOA within 200 miles of Joint Base Andrews was considered as an alternative that would allow full spectrum air-to-air and air-to-ground training but dismissed from further analysis because of the following factors. Factors considered were distance from Joint Base Andrews, established military airspace, airfields, park and recreation areas, agriculture areas, population centers, and expected population growth in areas. In coordination with FAA, the 113 WG determined that there was no uncongested airspace within the search area to create a new stand-alone MOA over land. Continued use of Patuxent River R4006 was considered as an alternative but was dismissed from further analysis. R4006 has historically been used for 113 WG training requirements that did not require over-land training. However, the 113 WG does not have priority for airspace use and due to airspace requirements of the host-user (Navy P-8s, F-35s, etc.), it does not have predictable availability for the 113 WG. In addition, R4006 is predominantly over water, making it unrealistic as a training area for the 113 WG.

In addition to the above-mentioned alternatives, the 113 WG has investigated the use of other airspaces to complete their training. Such as the use of existing RAs, warning areas, MTRs, and other larger airspaces further away. These are described briefly below, but as none of these options meet the purpose and need of the Proposed Action, they will not be carried forward for detailed analysis in the EA.

- Air combat maneuvering is prohibited in Fort Pickett, Virginia MOAs according to Chapter 6 of the Fort Pickett Range Regulation.
- Warning Areas (W-107/386) over the Atlantic Ocean are primarily used for unrestricted air-to-air training only. Neither W-107 or W-386 present valuable target replication for air-to-ground mission training because the absence of terrain features, moving vehicles, personnel, and surface roadways do not provide a realistic training scenario.
- MTRs limit dynamic tactical training because of the one-way construct and the limited widths of the route structures.
- Larger airspaces that meet 113 WG training requirements exist but are beyond the normal average sortie duration of the F-16C. Either dedicated fuel tanker support or off-station refueling operations would be needed to make use of the MOAs.

2.4 NO ACTION ALTERNATIVE

The CEQ regulation 40 CFR §1502.14(d) specifically requires analysis of the No Action Alternative in all NEPA documents. Current operations in the existing Evers MOA would continue under the No Action Alternative. Under the No Action Alternative, the 113 WG would continue to experience training shortfalls that negatively impact combat readiness and pilot safety. Training shortfalls result from not having the availability of a spatially viable combat training environment to qualify and maintain aircrew capabilities, preserve readiness, and ultimately achieve our national objectives.

The No Action Alternative would not provide for compliance with F-16C RAP Tasking Memorandum and AFI 11-2F-16V1 continuing training program.

2.5 SUMMARY

Table 2-4 presents a summary of the alternatives compared to the selection criteria. Only the Proposed Action meets all the selection criteria and it, along with the No Action Alternative, have been carried forward for detailed analysis in this EA.

Table 2-4. Summary of Alternatives							
Selection Criteria	Proposed Expansion of Evers MOA	Modification of the Duke MOA	New Stand- Alone MOA	Patuxent River/ R4006	No Action Alternative		
Reasonable distance (200 miles) of primary end-user	Yes	No	No	Yes	No		
Adequate size and shape (40 x 80 NM)	Yes	No	No	Yes	No		
Adequate availability to the primary end-user	Yes	No	Yes	No	No		
Controlled by a single ARTCC	Yes	No	Yes	Yes	No		
Meets All Selection Criteria	Yes	No	No	No	No		

Page intentionally left blank

3.0 AFFECTED ENVIRONMENT AND ENVIRONMENTAL CONSEQUENCES

This section describes relevant and existing environmental conditions for resources potentially affected by the Proposed Action. In compliance with NEPA, CEQ regulations, and AFI 32-7061, the assessment focuses only on resource areas subject to environmental effects. The affected environment and assessment of environmental consequences focuses on the modification and expansion of the Evers MOA Complex. The Region of Influence (ROI) includes all or parts of the following West Virginia counties: Harrison, Barbour, Tucker, Pendleton, Lewis, Upshur, Randolph, Braxton, Webster, Pocahontas, Nicholas, and Greenbrier. In addition, parts of the following Virginia counties underlie the proposed expansion and modification: Highland, Alleghany, Bath, and Botetourt. A brief discussion of resource areas with negligible environmental effects anticipated from implementation of the Proposed Action is presented in Section 1.5 *Resources Not Carried Forward for Detailed Analysis*.

3.1 AIRSPACE MANAGEMENT

3.1.1 Definition of Resource

Airspace is the four-dimensional area (space and time) that overlies a nation and falls under its jurisdiction. Airspace consists of both controlled and uncontrolled areas. Controlled airspace and the constructs that manage it are known as NAS. This system is "...a common network of U.S. airspace; air navigation facilities, equipment and services, airports or landing areas; aeronautical charts, information and services; rules, regulations and procedures; technical information; and manpower and material" (FAA 2015). Navigable airspace is airspace above the minimum altitudes of flight prescribed by Title 49, Subtitle VII, Part A, Air Commerce and Safety, and includes airspace needed to ensure the safety of aircraft launch, recovery, and transit of the NAS (49 U.S.C. 40102).


Congress has charged the FAA with the responsibility of developing plans and policies for the use of navigable airspace and assigning, by regulation or order, the use of the airspace necessary to ensure efficient use and the safety of aircraft (49 U.S.C. 40103(b)). The FAA also regulates military operations in the NAS through the implementation of FAA Order JO 7400.2M, Procedures for Handling Airspace Matters and FAA Order JO 7610.4T, Special Operations. FAA Order JO 7610.4T was jointly developed by the DOD and FAA to establish policy, criteria, and specific procedures for ATC planning, coordination, and services during defense activities and special military operations. The use and management of airspace by USAF organizations is defined in AFI 13-201 Air Force Airspace Management and AFI 11-214 Air Operations and Procedures.

Different classifications of airspace are defined by different types of altitude measurements. The classifications commonly referred to throughout this section are:

- Above Ground Level The distance above ground level.
- Mean Sea Level The altitude above mean sea level as defined by altimeter instrumentation.
- Flight Level (FL) Altitudes expressed in hundreds of feet.

IFR and VFR are the two basic modes of flying. IFR is a method of air navigation that relies on instrumentation, and which is always under the direction of ATC. As aircraft launch at one airport, traverse the sky, and then land at a different airport, every movement is directed by the ATC. Control is transferred from one ATC to another as aircraft cross jurisdictional lines as designated by the FAA. VFR is a method of air navigation that relies primarily on visual reference for location and see-and-avoid techniques for safe separation of aircraft. VFR flying is subject to weather conditions.

Controlled airspace is a limited section of airspace where ATC is provided to IFR and VFR traffic. Controlled airspace classifications² include Classes A through E and Class-G (there is no Class-F) (Figure 3-1).



Source: Pilot's Handbook of Aeronautical Knowledge, Chapter 15 (FAA 2019b)

Figure 3-1. Airspace Classification Diagram

- Class-A airspace is from 18,000 ft above MSL up to and including FL 600. The airspace is dominated by commercial traffic using designated flight routes. Unless otherwise authorized, all pilots must operate their aircraft under IFR.
- Class-B airspace is from the surface to 10,000 ft above MSL surrounding the nation's busiest airports. Class B airspace is designed to contain all published instrument procedures

² https://aspmhelp.faa.gov/index.php/Airspace_Classification

once an aircraft enters the airspace. An ATC clearance is required for all aircraft to operate in the area, and all aircraft that are so cleared receive separation services within the airspace. There is no Class B airspace in the state of West Virginia; the nearest Class B airspace is around Washington Dulles airport.

- Class-C airspace is from the surface to 4,000 ft above the MSL elevation surrounding those airports that have an operational control tower, are serviced by a radar approach control, and have a certain number of IFR operations or passenger enplanements. The airspace usually consists of a surface area with a 5 NM radius, an outer circle with a 10 NM radius that extends from 1,200 ft to 4,000 ft above the airport MSL elevation and an outer area. Each aircraft must establish two-way radio communications with the ATC facility providing air traffic services prior to entering the airspace and thereafter maintain those communications while within the airspace. There is a Class-C airspace around the Charleston Yeager Airport in Charleston, WV approximately 55 NM west of the proposed SUA. Another exists at Roanoke Regional Airport in Roanoke, VA approximately 30 NM south of the proposed SUA. Further out is a Class-C airspace around Richard Byrd International Airport at Richmond, VA approximately 100 NM east of proposed SUA
- Class-D airspace is from the surface to 2,500 ft above the MSL elevation surrounding those airports that have an operational control tower. The configuration of each Class D airspace area is individually tailored and when instrument procedures are published, the airspace will normally be designed to contain the procedures. Unless otherwise authorized, each aircraft must establish two-way radio communications with the ATC facility providing air traffic services prior to entering the airspace and thereafter maintain those communications while in the airspace.
- Class-E airspace is any controlled airspace that is not Class A, B, C, or D. It extends upward from either the surface or a designated altitude to the overlying or adjacent controlled airspace. When designated as a surface area, the airspace will be configured to contain all instrument procedures. Also, in this class are federal airways, airspace beginning at either 700 or 1,200 ft AGL used to transition to and from the terminal or en route environment, and en route domestic and offshore airspace areas designated below 18,000 ft above MSL. Unless designated at a lower altitude, Class E airspace begins at 14,500 ft above MSL over the United States up to but not including 18,000 ft above MSL, and the airspace above FL 600.
- Class-G airspace that is not designated as Class A, B, C, D, or E. Class G airspace is essentially uncontrolled by ATC except when associated with a temporary control tower.

MOAs are airspaces established for separating certain military training activities from IFR traffic. IFR traffic may be cleared to pass through an active MOA if adequate IFR separation criteria can be met and procedures are described in a Letter of Agreement between the military unit and the ATC controlling agency (FAA Order JO 7400.2). Non-participating VFR aircraft can operate in an active MOA while using see-and-avoid flight procedures to avoid military training activities. All MOAs and RAs are depicted on sectional charts identifying the exact area, the name of the airspace, altitudes of use, published hours of use, and the controlling agency. ATCAAs are uncharted airspace above 17,999 ft MSL that accommodate high-altitude military flight training. ATC routes IFR traffic around ATCAAs when activated.

3.1.2 Affected Environment

The existing Evers MOA (Figure 3-2) consists of a single MOA over mountainous terrain along the border between Virginia and West Virginia. The rectangular Evers MOAs is oriented approximately 18.4 NM north-south and 34.5 NM east-west. The ROI is an area extending 10 NM outside the MOAs and ATCAAs that make up the Proposed Action (Figure 3-2). The ROI encompasses activities in and around the Evers MOA Complex that would be affected by the Proposed Action.

3.1.2.1 Military Operations Area

The ROI includes the existing Evers MOA which extends from 1,000 ft AGL up to 17,999 ft above MSL. The airspace charted activation times are sunrise to sunset by NOTAM. It is 634 SM over parts of Virginia and West Virginia. It lies entirely within and is controlled by the Washington ARTCC (Washington Center). The primary user organization is the 113 WG of the DCANG.

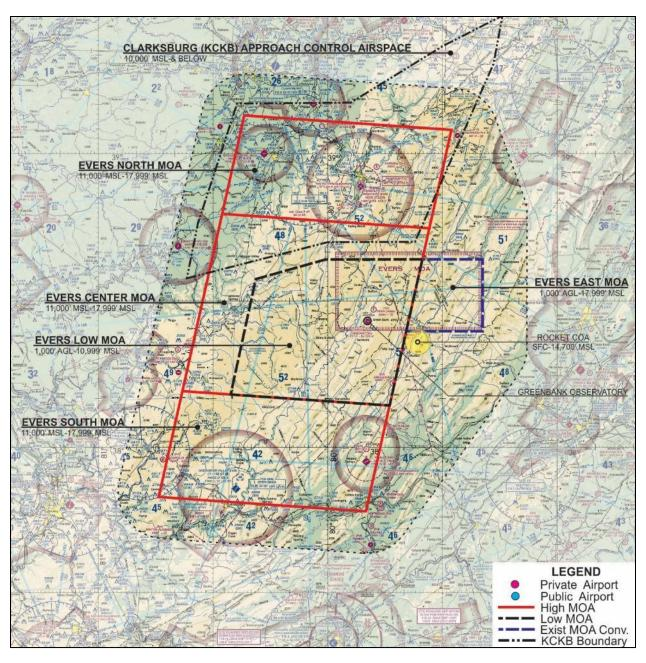


Figure 3-2. ROI with Existing and Proposed MOAs

3.1.2.2 Federal Air Corridors

Federal airways are linear routes that extend between navigational beacons which broadcast directional information allowing aircraft to maintain course along a route. Federal airways include low-altitude victor airways and high-altitude jet routes. Victor airways extend from 1,200 ft AGL to 18,000 ft above MSL in Class-E airspace. There are ten Victor airways that traverse the ROI. Three routes (V-38, V-128, and V-469) are charted through the existing Evers MOA (Figure 3-3). High-altitude commercial "J" routes and "Q" routes extend from FL180 to FL450 and provide a

more systematic flow of high-altitude air traffic. There are several commercial J-Routes and Q–Routes in the high IFR airspace that traverse the ROI (Figure 3-4). All the high-altitude routes are above the existing Evers MOA.

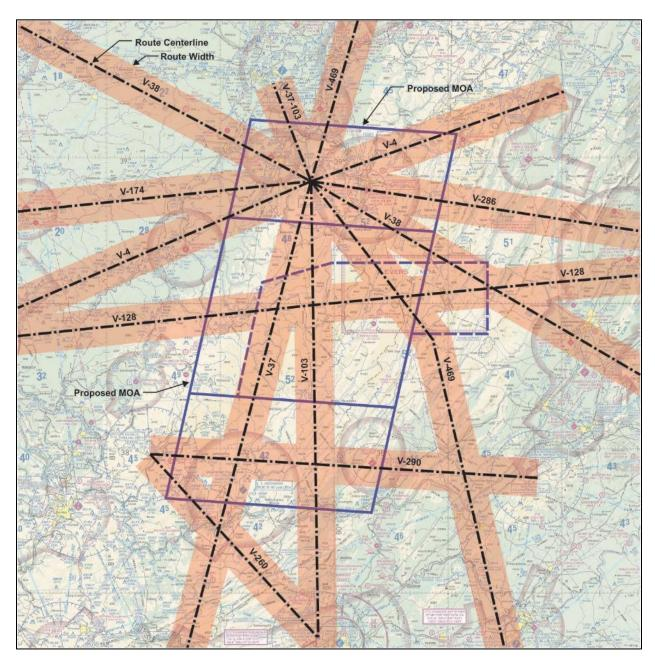


Figure 3-3. Low-Altitude Victor Routes in ROI

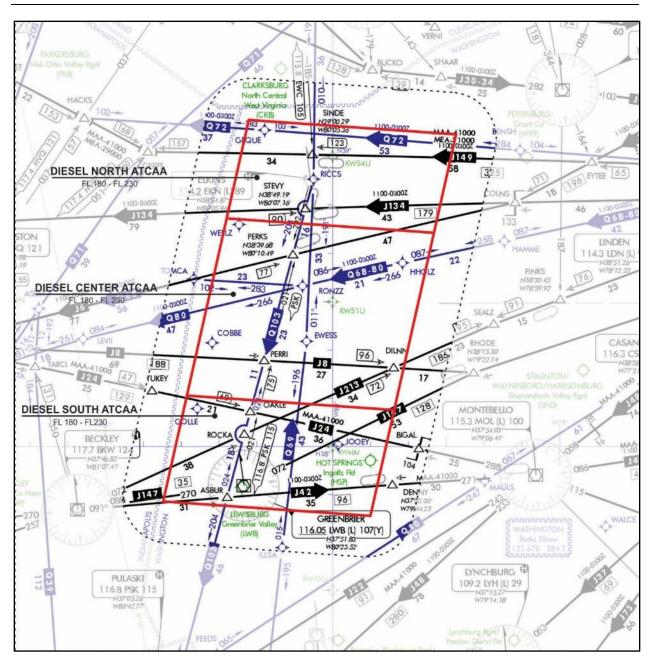


Figure 3-4. High-Level J & Q Air Routes in the ROI

3.1.2.3 Military Training Routes

There are several established MTRs used by the military for low-level training (Figure 3-5). MTRs are aerial corridors in which military aircraft can operate below 10,000 ft faster than the maximum safe speed of 250 knots that all other aircraft are restricted to while operating below 10,000 ft. MTRs are divided into Instrument Routes (IR), and Visual Route (VR). Each route is identified by either of these two letters, followed by either four digits for routes below 1,500 ft above ground

level, or three digits for routes extending for at least one leg above 1,500 ft AGL. (i.e., VR-1056). The difference between the IR and VR routes is that IR routes are flown under the control of ATC, while VR routes are not (FAA JO 7610.4V, Air Traffic Organization Policy).

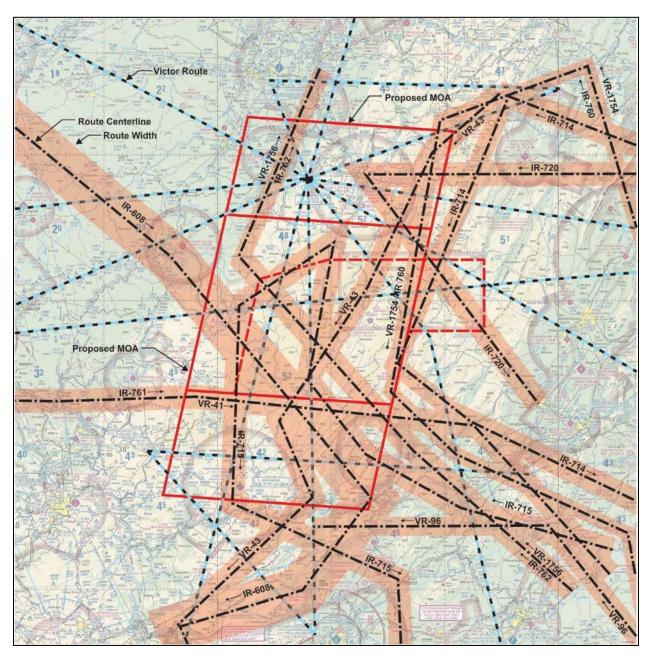


Figure 3-5. Low-Level Military Traffic Routes with Corridor Width

Several organizations in the area also use the airspace including those listed in Table 3-1, which includes all fiscal year 2018 usage numbers for all units. Table 3-1 identifies the characteristics

and annual usage of the MTRs in the ROI. There are seven IRs and four VRs in the ROI. VR-43 has 1,259 sorties per year, whereas all other MTRs have limited usage.

Route	Width (NM)	Altitude	Usage (# Sorties 3Yr Average)	Scheduling Agency
VR 41	I-J:10/J-K: 5L&4R	500 AGL 10,500 MSL	127	Seymour
IR 761	10	6,000 MSL-7,000 MSL	13	Oceana
VR 43	10	100 AGL-10,500 MSL	1,259	Seymour
IR 608	20	9,000 MSL-10,000 MSL	0	NAS
IR 714	G-H: 3L&5R/H-I: 10	G-H: SFC-6,000 MSL/I: 6,000	NA	Oceana
IR 715	10	8,000 MSL	1	Oceana
IR 720	10	7,000 MSL-8,000 MSL	0	Oceana
IR 760	6	SFC-6,000 MSL	0	Oceana
VR-1754	6	G:500-1500 AGL/H-I:SFC-	101	Oceana
IR 762	B-C: 10/C-D: 5R&2L	B-C:7,000 MSL/D:6,000 MSL	17	Oceana
VR 1756	2L&1R	SFC-1,500 AGL	39	Oceana

Table 3-1.	Military	Training	Route	Characteristics
I UDIC C I	, it is the set of the	114111115	Houte	Character istics

NA=Not Available

3.1.2.4 Existing Aircraft

Aircraft in the region are tracked in the Performance Data and Reporting System (PDARS). This data includes Victor route flights, military air operations, and all aircraft with active transponders. The tracks depicted are all the transits, both military and commercial/civilian as provided by FAA. Table 3-2 outlines the total annual number of aircraft that fly through the proposed airspace. In 2018, 13,881 aircraft flew through the airspace which encompasses the proposed Evers North, Center and South MOAs combined. During the same period, 4,492 aircraft flew through the airspace of the proposed Evers Low MOA. It is estimated that 5 percent of the individual flights entered both the proposed high and low airspaces. Approximately 5,911 of the total non-military flights would be VFR and 8,866 would be IFR (FAA 2018). Figures 3-6 and 3-7 show the existing flight tracks for 2018 overlaid on the proposed MOAs and the existing Evers MOA.

Table 3-2. Annual Aircraft in the Airspace													
Altitude Block	Jan	Feb	Mar	Apr	Мау	Jun	Jul	Aug	Sep	Oct	Nov	Dec	Total
High	803	732	858	1,077	1,259	1,348	1,373	1,454	1,326	1,436	1,179	966	13,811
Low	258	191	260	426	426	530	522	463	353	437	344	282	4,492

High Altitude Block is 11,000 ft above MSL – 17,999 ft above MSL.

Low Altitude Block is Surface to 10,999 ft above MSL.




Figure 3-6. Existing Flight Tracks - Proposed Evers North, Center and South MOAs




Figure 3-7. Existing Flight Tracks - Proposed Evers Low MOA

3.1.2.5 Airfields

Table 3-3 and Figure 3-8 provide information on civilian airfields located within the ROI. The Washington DC Center (ZDC) is not the controlling agency for several airports in the area,

including Elkins-Randolph Airport, Greenbrier Valley Airport, Upshur County Regional Airport, Braxton County Airport, Louis Bennett Airport, and Philippi/Barbour County Airport. ZDC will identify and initiate letters of agreement or procedures with other applicable military units and ATC facilities as needed. This will allow the safe and expeditious flow of air traffic in, around, and through the proposed MOA.

Airport Name	ID	Status (Public/ Private)	ARTCC	A/D	Airport Airspace Class	ILS	RNAV	AVG OPS/YR
		Beneath	Proposed	MOA				
Bath Community Hospital	47V	Private	ZDC	ZDC	E	-	-	-
Deer Creek Farm Airport	WV0	Private	ZDC	ZDC		-	-	-
Elkins-Randolph County Airport	KEK	Public	ZOB	CKB-	E	-	Х	10,585
Fairview Airport	WV7	Private	ZDC	ZDC	Trans-E	-	-	-
Green Bank Observatory Airport	WV5	Private	ZDC	ZDC		-	-	-
Greenbrier Valley Airport	KLW	Public	ZDC	LWB-	D	Х	Х	17,885
Hannah Field Airport	7VA	Private	ZDC	ZDC		-	-	-
Ingalls Field Airport	KHS	Public	ZDC	ZDC	E	Х	Х	9,855
Lazy J Aerodrome	00W	Private	ZDC	ZDC	E	-	-	-
Simpson Airport	9W3	Public	ZDC	ZDC	Trans-E	-	-	60
Singleton Airport	97V	Private	ZDC	ZDC		-	-	-
Upshur County Regional Airport	W22	Public	ZOB	CKB-	Trans-E	-	Х	9,855
		Wi	thin ROI					
Bath Alum Airport	9VA	Private	ZDC	ZDC	Trans-E	-	-	-
Braxton County Airport	481	Public	ZOB	ZID	Trans-E	-	Х	3,068
Louis Bennett Field Airport	WV2	Private	ZOB	ZOB		-	-	50
Big Hill Airport	44V	Private	ZDC	ZDC		-	-	-
Herold Airport	WV6	Private	ZDC	ZDC		-	-	2,496
Hop-Along Airport	12V	Private	ZDC	ZDC		-	-	-
Perkey Airport	79V	Private	ZDC	ZDC		-	-	-
Philippi/Barbour County Regional	79D	Public	ZDC	CKB-	Trans-E	-	Х	4,004
Rainelle Airport	WV3	Private	ZDC	ZDC		-	-	74
Richwood Municipal Airport	314	Public	ZDC	ZDC		-	-	200
Riverwood Airport	0VA	Private	ZDC	ZDC		-	-	-
Windwood Fly-In Resort Airport	WV6	Private	ZDC	ZDC		-	-	-

Table 3-3. Civilian Airfields in the ROI

ZDC=Washington ARTCC, ZOB=Cleveland ARTCC, ZID=Indianapolis ARTCC, CKB=Clarksburg Approach Control, LWB= Lewisburg Approach Control, A/D=Airport Designation, ILS=Instrument Landing System, RNAV-Area Navigation, AVG OPS/YR=Average Operations per Year

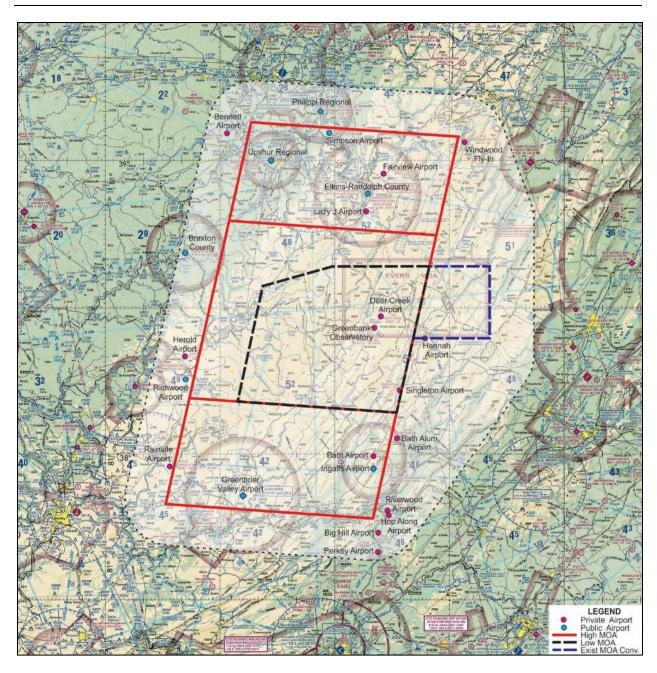


Figure 3-8. Sectional Showing Airports Within the ROI

3.1.2.6 Amateur Rocket Launch Facility

The Valley Aerospace Team of Staunton, Virginia received a Certificate of Authorization (COA) to conduct amateur rocket operations near Monterey, Virginia (see Figure 3-2). The Valley Aerospace Team was formed in early 2005 and started launching at the current launch site in 2010. The COA includes limitations for Class II unmanned rockets launched within 2 NM of the launch facility, not to exceed 12,000 ft AGL or 14,700 ft above MSL, between sunrise and sunset.

Nighttime launches are between sunset and midnight, within a 1 NM safety buffer, not to exceed 3,000 ft AGL or 5,700 ft above MSL. Additionally, the organization contacts the LEIDOS Flight Service Station at least 24 hours before a launch to request a NOTAM. The Valley Aerospace Team must contact ZDC, the 113 WG Scheduling Office, and Fleet Area Control and Surveillance Facility 1 hour before, 15 minutes before, and after launch operations. The launch site is south of the existing Evers MOA, but the safety buffer is in the proposed airspace. The safety buffer intersects the eastern boundary of the proposed Evers Low and Evers Center MOAs.

Most of the flights are under 6,000 ft AGL (daytime) and 2,000 ft AGL (nighttime). The lateral distance is typically under 1,500 ft. The Valley Aerospace Team has never had a rocket travel more than 1 NM from the range area, which is well within their approved 2 NM radius area.

The Valley Aerospace Team has the ability to run flight simulations using several different computer software programs. They do not typically fly close to COA issued by the FAA due to the weather conditions and proximity of trees around the site. Also, the maximum launch altitude for flights containing research motors is 90 percent of the authorized altitude established by the FAA.

3.1.2.7 Greenbank Observatory and National Radio Quiet Zone

The Green Bank Observatory (GBO) in Green Bank, West Virginia is the original site of the National Radio Astronomy Observatory and was formed in 1957 for the purpose of astronomical observations into the radio universe. The GBO operates and maintains several large, extremely sensitive radio telescopes for the purpose of collecting astronomical radio wavelength emissions for the study of the universe. The GBO is off Highway 92 between Boyer and Dunmore, West Virginia. The GBO's National Radio Quiet Zone (NRQZ) covers 13,000 SM where radio transmissions are restricted for scientific research and gathering of military intelligence (Figure 3-9). The area is split between west-central Virginia, east-central West Virginia, and the southernmost tip of the Maryland panhandle. The Federal Communications Commission created the NRQZ to minimize interference with the GBO, and to provide protection for the U.S. Navy Information Operations Command activities conducted at Naval Air Station Sugar Grove. Coordination with the NRQZ Administration Office is required for all licensed transmitters inside the NRQZ.

The nature and sensitivity of the GBO telescopes enable the collection of weak astronomical signals. The Robert C. Byrd Green Bank Telescope operates at frequencies between 200 megahertz and 116 gigahertz, with a collecting sensitivity of 10⁻³² watts per square meter per hertz. The maximum height of the telescope is 485 ft AGL. The location of the proposed Evers Low MOA would be approximately 500 ft above this telescope.

The GBO is beneath the existing Evers MOA. The military training events and the GBO have coexisted for many years without impact. The Proposed Action will not change the military airspace over the GBO.

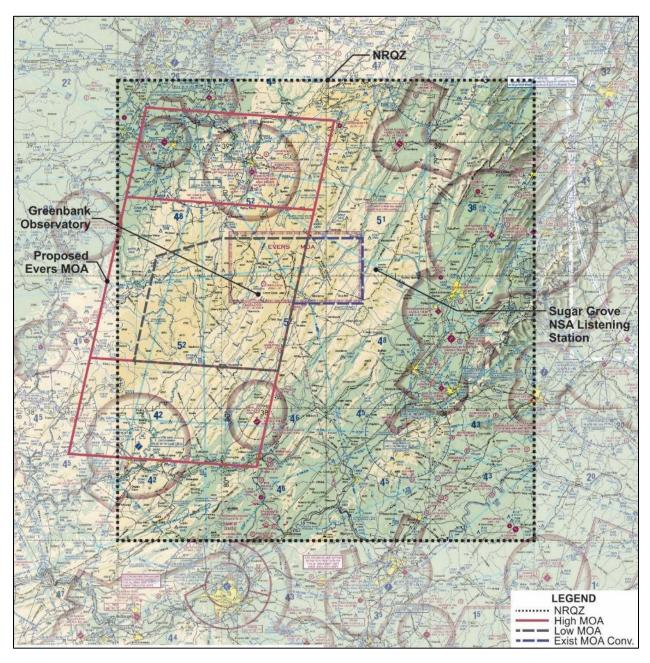


Figure 3-9. National Radio Quiet Zone

3.1.2.8 U.S. National Forests

George Washington and Thomas Jefferson National Forests (Regions 8) and Monongahela National Forest (Region 9) conduct aerial surveys for wildland fire and prescribed fire operations,

fire suppression, and prescribed fire treatments within the proposed Evers MOA Complex. Aerial controlled burn operations are conducted at various locations across the forests. The U.S. Forest Service issues NOTAMs when conducting aircraft operations.

3.1.2.9 Aircraft Mishaps

Safety of military aircraft operations are described through an aircraft's "mishap rate," which is the number of mishaps per 100,000 flying hours for each aircraft type. The time between mishaps is calculated by comparing the mishap rate with the number of hours flown annually. Safety Investigation and Hazard Reporting mishaps are categorized by the USAF based on the severity of injury and the amount of damage measured in monetary value. These are classified as Class A – E, with Class A being the most critical and Class E being the least (Air Force Guidance Memorandum to AFI 91-204, *Safety Investigation and Hazard Reporting*). Table 3-4 outlines the Air Force-wide mishaps rates and the time within the airspace for the primary aircraft utilizing the Evers SUA Complex. Most aircraft mishaps occur during the landing and take-off phase and not during flight training in airspace; therefore, the expected mishap rates for the SUA Complex would be lower than those outlined herein.

Aircraft	Mishaps per 100,000 flying hours					
	Class A	Class B	Aircraft	Pilot Fatalities	Overall	
	Mishap	Mishap	Destroyed		Fatalities	
F-16	1.83	1.27	1.41	0.33	0.52	
F-15	0.70	3.32	0.85	0.28	0.38	
F-22	5.38	11.12	1.08	0.36	0.72	
T-38	0.69	1.09	0.59	0.20	0.20	
A-10	0.55	6.54	0.55	0.00	0.00	

Source: USAF 2019b.

3.1.2.10 Safety Planning and Awareness Training

Low-altitude operations are dynamic and highly demanding. Preflight planning, low-altitude awareness training, and in-flight warning systems make up a three-prong approach to ensure low-altitude training is conducted safely. These components emphasize ground and object avoidance, minimizing head-down-time, and implementing on-board warning systems as fail-safes during low-altitude flight.

Preflight Planning. Before each low-level training mission, pilots conduct preflight checks, mission planning and briefing. Two key components of flight preparation for low-altitude operations are route planning and map study. During route planning the pilot determines turnpoints, key references, lines of communication, restricted fire areas, minimum risk routes, and airspace coordination areas. As low-altitude flight does not allow for a considerable amount of head-down time, the memorization of flight routing along with known tactical reference points aids in in-flight navigation and mission safety. During map study - terrain, obstacle elevations,

geographic funneling features, and areas for terrain masking are reviewed. Pilots identify terrain features that are evident and can serve as a stake in the ground for orientation (e.g., a mountain, a large lake, dry lake bed, large intersection). Then a pilot identifies funneling features from these elements to help locate a target, turnpoint, or point of interest. This is known as working big to small, where the mountain or lake serves as the big and the funnel features lead to the small.

Low-Altitude Awareness Training. The pilots go through rigorous training emphasizing lowaltitude awareness. The pilot develops task management skills that allow for accomplishing the mission while reducing the probability of ground impact. Pilot tasks during low-altitude missions fall into three main groups (1) terrain clearance tasks, (2) other critical tasks, and (3) noncritical tasks. The lower the pilot operates the aircraft, the more time the pilot focuses on terrain clearance. Terrain clearance becomes a noncritical task only when leaving the low-altitude environment. The following are subtasks associated with terrain clearance.

- Aircraft Control. Control of the aircraft is paramount. Without aircraft control, every other task is meaningless.
- Altitude Control. Altitude control establishes the time available for a task. Consideration should be given to climbing to a higher altitude if a task is going to require significant head-down time.
- Vector Control. Head-down time can also be increased if there is a positive vector away from the ground and terrain clearance can be assured.

Because of the demanding nature of the low-altitude arena, becoming overtasked (i.e., task saturation) will occur at some point in time. Pilots are trained to recognize task saturation and act to reduce it. Pilots are also conditioned to develop a mental and physical cross-check that establishes acceptable terrain clearance and determines time available for other tasks.

3.1.3 Significance Criteria

Effects to civilian airspace use and management would be less than significant unless the Proposed Action would (1) result in violation of FAA (FAA Order 7400.2, FAA 2019a) or DOD criteria (AFI 13-201); (2) undermine the safety of military, commercial or civil aviation; or (3) cause conflicts, congestion, or delays for a substantial number of non-participating aircraft. CEQ regulation (40 CFR 1508.27) direct that significance criteria are to be used as a guide, as significance must take into consideration the context and intensity of the Proposed Action. The airspace significance criteria present the context and intensity relative to regulations and guidance, safety, and general aviation use of airspace.

3.1.4 Environmental Consequences of the Proposed Action

The Proposed Action would have less than significant effects to airspace use and management. There would be less than significant adverse effects in the form of conflicts, congestion, or delays to non-participating aircraft. The Proposed Action would not (1) result in violation of FAA or DOD criteria or any state or federal law; (2) undermine the safety of military, commercial or civil aviation; or (3) cause conflicts, congestion, or delays for an appreciable number of non-participating aircraft.

3.1.4.1 Air Traffic

Table 3-5 outlines the number of flights that could be affected by the Proposed Action. An estimated number of approximately 2,300 flights could be affected annually by the Proposed Action. This represents approximately 16 percent of the non-military flights that currently traverse the proposed airspace. VFR traffic that chooses to fly through an active MOA and IFR traffic that are allowed to fly through an active MOA would be unaffected by the Proposed Action.

The Proposed Action could affect approximately 1,300 VFR flights; half of which currently traverse the area where the Evers North, Center and South MOAs would be established. A small percentage of VFR traffic would be expected to fly in the proposed airspace above 10,000 ft above MSL because of oxygen requirements and aircraft performance limitations. Based on membership surveys conducted by the Aircraft Owners and Pilots Association³ that 39 percent of pilots fly above 10,000 ft and 40 percent of aircraft operate under VFR (FAA 2018), it can be extrapolated that approximately 15.6 percent of VFR flights above 10,000 ft above MSL could be affected by the Proposed Action. Non-participating VFR aircraft can operate in an active MOA while using see-and-avoid flight procedures to avoid military training activities.

The Proposed Action could affect approximately1,000 IFR flights; most of which currently traverse the area where the Evers North, Center and South MOAs would be established. Based on 90 percent of non-participating IFR aircraft conducting operations between 9:00 a.m. and 10:00 p.m. (FAA 2018, standard peak usage hours for IFR traffic of 4,417 hours per year), 60 percent of non-participating aircraft operating IFR (FAA 2018), and the proposed SUA activation times, it can be extrapolated that approximately 12 percent of IFR flights could be affected by the Proposed Action. Civilian aircraft operating under IFR are allowed to fly through active MOAs if minimum IFR separation distances can be provided by ATC and procedures are established in a letter of agreement.

³ https://www.ainonline.com/aviation-news/business-aviation/2019-08-21/aopa-asks-faa-weigh-supersonic-limits-below-fl180

0	v	1	
Function	Low MOA Airspace	High MOA Airspace	Total
Existing Aircraft (aircraft per year)	4,200	13,100	17,000
Existing Military Aircraft (aircraft per year)	1,300	1,300	2,600
Non-Military Traffic (aircraft per year)	2,900	11,800	14,700
Non-Military VFR Traffic (aircraft per year)	1,200	4,700	5,900
Non-Military IFR Traffic (aircraft per year)	1,800	7,000	8,800
VFR Flights Affected (aircraft per year)	600	700	1,300
IFR Flights Affected (aircraft per year)	200	800	1,000
Total Flights Affected (aircraft per year)	800	1,500	2,300
Total Tights Ancoled (anotalt por year)	000	1,000	2,000

Sources: FAA 2018, https://eaa1361.org/wp-content/uploads/2019/03/AOPA-SUA-Survey-2019.pdf.

This assessment assumes (1) 5 percent of the aircraft would traverse both the high and low airspaces, all military aircraft will utilize both altitude blocks, (2) 40 percent of non-participating aircraft would be operating VFR (FAA 2018), (3) 50 percent of pilots flying VFR would choose to avoid the Low MOA airspace based on charted activation times (AOPA 2019), (4) 15.6 percent of VFR pilots flying in the High MOA airspace (see Footnote 3), and (5) 90 percent of non-participating aircraft would conduct operations between 9:00 a.m. and 10:00 p.m. (FAA 2018).

Because VFR aircraft are not required to maintain radio and radar contact with air traffic control at lower altitudes, the actual number of VFR aircraft potentially flying through the proposed SUA is unattainable. This EA approximates the percentage of VFR aircraft affected to be 50% based on a 2019 AOPA national survey which had limited responses. Although this survey provides good insight to how the respondents operate in the National Airspace System, this survey is not directly related to the proposed airspace. This assessment was not designed to provided exact numbers, but to provide a rough-order-of-magnitude estimate of the number of aircraft potentially effected to determine the effects under NEPA.

Table 3-6 outlines potential effects from establishing the Evers MOA Complex on existing air traffic. Effects to individual flights would vary, ranging from inconveniences like additional flight planning, to effects such as operating with an elevated risk of conflict with military training operations. The proposed airspace has approximately 14,700 non-military aircraft transiting it each year and approximately 17.7 percent of the flights could be affected by the Proposed Action.

The following management actions and special operating procedures would be implemented:

- Military aircraft training in the proposed Evers MOA Complex would maintain contact with the controlling agency to ensure proper separation with all non-participating aircraft.
- The proposed MOAs would only be activated and used during visual meteorological conditions (VMC), whereas VFR flight rules would always be permitted. Pilots would always have sufficient visibility to maintain visual separation from terrain and other aircraft during approach and departure from the airports.

- Military safety officers would continue to utilize the Mid-Air Collision and Avoidance (MACA) educational and outreach program to conduct public awareness and outreach.
- Upon request from the FAA or airports affected, written procedures could be established (per FAA JO 7400.2) to ensure proper IFR separation.

Evers North, Center and South MOAs and ROI							
IFR Aircraft	VFR Aircraft	Airports					
(851 annual operations potentially affected)	(737 annual operations potentially affected)	(20 Public and Private Airports)					
 Pilots may need additional flight planning to determine activation status of MOA. 	 Pilots may have potential conflict to flight plans while in transit due to unanticipated activations of MOA. 	 The airports under this MOA are uncontrolled airfields (no control tower operations). 					
• Aircraft may need to reroute around or below MOAs when active.	 Pilots may have to operate with an elevated risk of conflict with military 						
• Pilots may have potential conflict to flight plans while in transit due to	training operations – particularly at very low altitudes.						
unanticipated activations of MOA.	 Pilots may have to operate see- and-avoid at elevated awareness levels. 						
	Evers Low MOA and Evers East MOA						
IFR Aircraft	VFR Aircraft	Airports					
(213 annual operations potentially affected)	(830 annual operations potentially affected)	(4 Private Airports)					
If departing under instrument	All effects listed above	The private airfields under this					
meteorological conditions, IFR clearance must be obtained on the ground prior to take off via	• There could be a potential decrease in communication and safety than at higher altitudes	MOA are uncontrolled airfields (no control tower operations).					
telephone (or radio) with ATC. Once the clearance is obtained, the pilot can depart on an IFR clearance.	 Pilots may display unwillingness to take-off or land from airports or airfield surrounded by low-level MOAs. 						
	• Pilots may operate at times with the potential for limited line-of-site from mountainous terrain.						

Table 3-6. Potential Effects to Aircraft and Airports

3.1.4.2 Airports

There are four private airports beneath the proposed Evers Low and Evers East MOAs including: Deer Creek Farm Airport, GBO Airport, Hannah Field Airport and Singleton Airport (Figure 3-8). All are private airfields and VFR-only. Three of the airports are beneath the existing Evers MOA and no change in flight operations would be expected from existing conditions. Hannah Field and Singleton are on the eastern edge of the proposed airspace, and flights to the south or east of these airports could be affected. Pilots would fly VFR through or below the MOA for a western or northern destination or would be revectored around the proposed MOAs. This would add an additional 5 to 13 NM of transit depending on the airport and direction of travel. Flights to and from GBO and Deer Creek would require flying below 1,000 ft AGL or VFR through MOA when active. The travel distance through or under the proposed MOA would be between 9 and 25

NM depending on the airport and direction of travel. Table 3-6 outlines some of the potential effects from establishing the Evers MOA Complex above airports. Other effects to aircraft using these airports may include the need to operate with limited line-of-site when below the low MOA in mountainous terrain, and interference with radar and radio communication with ATC and other aircraft. These effects would be to individual aircraft that currently fly unimpeded; however, due to the limited number of air operations at these airports, the overall effects would be less than significant.

There are 20 public and private airports beneath or within 10 NM of the proposed Evers MOA Complex that are not beneath the proposed Evers Low and Evers East MOAs (Figure 3-8). Additional coordination with pilots using these airports may be necessary. Aircraft utilizing these airports would arrive and depart essentially unimpeded; however, some revectoring may be required during periods when the MOAs are active. These effects would be less than significant.

3.1.4.3 Amateur Rocket Launch Facility

The Proposed Action would not adversely affect the amateur rocket launch facility. The COA (2 NM of the launch facility) is nearby but outside the existing Evers MOA and the proposed Evers Low MOA. There have been no difficulties or conflicts with military training operations in the Evers MOA based on our previous experiences. There would be an overall reduction in aircraft transiting the airspace due to the proposed expansion of the Evers MOA. The prior coordination between the amateur rocket launch facility and the 113 WG scheduling office would further improve coordination to avoid potential impacts.

3.1.4.4 Greenbank Observatory and NRQZ

Based on their response to the IICEP coordination, the GBO identified three concerns related to the expansion of the Evers MOA: (1) the height of the Evers Low MOA, (2) focused noise and safety, and (3) unknown frequency and power level radio transmissions. The height of the Robert C. Byrd Green Bank Telescope (485 ft AGL) and the lower limit of the Evers Low MOA is 1000 ft AGL. This could result in flights 500 ft above the telescope which increases the potential for impacts related to noise and radio transmissions. Noise levels are multiplied due to the accumulated reflection of sound waves by the 2.3-acre collecting area of the Robert C. Byrd Green Bank Telescope. Employees working on the structure may potentially experience physical damage to their hearing or fall due to unanticipated atmospheric and structural disturbance. The sensitive electronic components of the telescope receivers may potentially be overloaded or destroyed by transmissions above certain power levels.

In addressing GBOs concerns, the 113 WG of DCANG would minimize impacts to the GBO through the following accommodations:

- 1. To minimize noise and radio interference to the GBO, the 113 WG will propose a chart modification to establish a no-fly zone around the GBO facility that has a radius of 2.5 statute miles and a ceiling of 2,500 ft AGL.
- 2. To address notification requirements requests from GBO, the 113 WG will provide notification to the GBO via email and via telephone of proposed activity every Friday with the proposed flight schedule for the following week. When circumstances warrant, weather changes and/or last-minute changes will be forwarded to the GBO via telephone as soon as practicable but no later than one hour prior to the change actually occurring. The proposed Evers MOA flight information is not inclusive of all possible military overflights.
- 3. To prohibit 113 WG aircraft using the Evers MOA from targeting the GBO facility intentionally with any electromagnetic pulses.

3.1.4.5 U.S. National Forests

The Virginia Interagency Coordination Center (VICC) is the dispatch center for mobilization of resources from the Bureau of Land Management, USFWS, National Park Service, USDA Forest Service, and Virginia Department of Forestry. Based on comments received during the IICEP process the 113 WG would coordinate with the VICC to ensure deconfliction of any airspace issues associated with wildland fire protection and prescribed burning activities throughout the George Washington, Thomas Jefferson and Monongahela National Forest (Region 8 and 9).

3.1.4.6 Aircraft Mishaps

Table 3-7 outlines the rate of potential mishaps with the Proposed Action based on Air Force-wide mishaps rates for individual aircraft types. Mishap rates shown reflect the air operations in the proposed Evers MOA Complex. Safety of military aircraft operations are described through an aircraft's "mishap rate," which is the number of mishaps per 100,000 flying hours for each aircraft type. Overall, mishaps with and without the Proposed Action would remain small and comparable to Air Force-wide rates. In general, the Proposed Action would provide the ANG additional training options over a broader area reducing the need to compress the required training into the existing Evers MOA. In addition, any air operations conducted in the proposed MOAs would be offset on a one-to-one basis with training in other low airspace - airspace that may include additional travel time and the potential for transit-related mishaps. These effects would be less than significant, as they would not undermine the safety of military, commercial or civil aviation.

Aircraft	Mishaps per 100,000 flying hours						
	Class A	Class B	Aircraft	Pilot	Overall		
	Mishap	Mishap	Destroyed	Fatalities	Fatalities		
F-16	1.83	1.27	1.41	0.33	0.52		
F-15	0.70	3.32	0.85	0.28	0.38		
F-22	5.38	11.12	1.08	0.36	0.72		
T-38	0.69	1.09	0.59	0.20	0.20		
A-10	0.55	6.54	0.55	0.00	0.00		
C-17	0.70	1.13	0.05	0.16	0.21		
C-130	0.43	1.98	0.19	0.29	1.40		

Source: USAF 2019b.

3.1.4.7 Safety Planning and Awareness Training

Under the Proposed Action, pilots would continue to conduct preflight planning, participate in low-altitude awareness training to ensure low-altitude training is conducted safely. In addition, pilots would continue to follow low-level guidance and remain 1,000 ft above the highest obstacle and 2,000 ft laterally when over congested or populated areas, as well as 500 ft above all known or observed antennas and obstacles (14 CFR § 91.119).

3.1.5 No Action Alternative

The No Action Alternative would have no impacts to airspace use and management. Establishment of the proposed additions to the Evers MOAs and the creation of ATCAAs would not occur. Training would continue at existing levels in the existing Evers MOA and units would continue to have difficulty and delays in gaining access to the airspace at other locations for certain types of training. Airspace management would remain unchanged when compared to existing conditions.

3.2 NOISE

3.2.1 Definition of Resource

Sound is a physical phenomenon consisting of vibrations that travel through a medium, such as air, and are sensed by the human ear. Noise is defined as any sound that is undesirable because it interferes with communication, is intense enough to damage hearing, or is otherwise intrusive. Human response to noise varies depending on the type and characteristics of the noise, distance between the noise source and the receptor, receptor sensitivity, and time of day. Noise is often generated by activities essential to a community's quality of life, such as aircraft operations, construction, or vehicular traffic.

Sound varies by both intensity and frequency. Sound pressure level, described in decibels (dB), is used to quantify sound intensity. The dB is a logarithmic unit that expresses the ratio of a sound pressure level to a standard reference level. Hertz are used to quantify sound frequency. The human ear responds differently to different frequencies. "A-weighing," measured in A-weighted decibels

(dBA), approximates a frequency response expressing the perception of sound by humans. Sounds encountered in daily life and their sound levels are provided in Table 3-8.

Outdoor	Sound Level (dBA)	Indoor				
Jet flyover at 1,000 feet	100	Rock band				
Gas lawnmower at 3 feet	90	Food blender at 3 feet				
Downtown (large city)	80	Garbage disposal				
Heavy traffic at 150 feet	70	Vacuum cleaner at 10 feet				
Normal conversation	60	Normal speech at 3 feet				
Quiet urban daytime	50	Dishwasher in next room				
Quiet urban nighttime	40	Theater, large conference room				
Sourco: Harris 1008						

Table 3-8. Common Sounds and Their Levels

Source: Harris 1998.

The sound pressure level noise metric describes steady noise levels, although few noises are constant; therefore, additional noise metrics have been developed to describe noise including:

- Maximum Sound Level (L_{max}) L_{max} is the maximum sound level of an acoustic event in decibels (e.g., when aircraft is directly overhead).
- Equivalent Sound Level (L_{eq}) L_{eq} is the average sound level in decibels.
- Sound Exposure Level (SEL) SEL is a measure of the total energy of an acoustic event. It represents the level of a one-second long constant sound that would generate the same energy as the actual time-varying noise event such as an aircraft overflight. SEL provides a measure of the net effect of a single acoustic event, but it does not directly represent the sound level at any given time.
- Day-night Sound Level (DNL) DNL is the average sound energy in a 24-hour period with penalty added to the nighttime levels. Because of the potential to be particularly intrusive, noise events occurring between 10:00 p.m. and 7:00 a.m. are assessed a 10 dB penalty when calculating DNL. DNL is a useful descriptor for aircraft noise because: (1) it averages ongoing yet intermittent noise, and (2) it measures total sound energy over a 24-hour period. DNL provides a measure of the overall acoustical environment, but as with SEL, it does not directly represent the sound level at any given time.
- Onset-Adjusted Monthly DNL (L_{dnmr}) is the average sound energy in a 24-hour period with a 10 dB penalty added to the nighttime levels, and up-to an additional 11 dB penalty for acoustical events with onset rates greater than 15 dB per second, such as high-speed jets operating near the ground. L_{dnmr} is assessed for the month with the highest number of events, and as with DNL and SEL, it does not directly represent the sound level at any given time. Because of the penalties for rapid onset, L_{dnmr} is always equal to or greater than DNL.

• Percent Highly Annoyed (%HA). The concept of long-term annoyance is used to account for all negative aspects of noise, including activity interference, including speech interference and sleep disturbance for nighttime activities, and is the basis for determining impacts due to aircraft noise associated with military and civilian aircraft operations. DNL and L_{dnmr} are highly correlated with and used to determine the %HA (Table 3-9). It is not possible to accurately predict the exact annoyance responses to aircraft noise exposure in any specific community and %HA is not designed to determine exactly how many or which individuals may be annoyed by aircraft noise. Annoyance is reported as the change in the percent of population expected to be highly annoyed, and individuals or populations outlined as highly annoyed within this EA are for reference purposes and to determine the potential for effects.

DNL/Ldnmr (dBA)	% Highly Annoyed	
35	0.2%	60%
40	0.4%	5 0%
45	0.8%	9 50% 0 40% 1 30%
50	1.7%	¥ 30%
55	3.3%	
60	6.5%	^A 20% ^H 10%
65	12.3%	× 0%
70	22.1%	35 45 55 65 75
75	36.5%	DNL (dBA)
80	53.7%	

Source: USAF 2016.

3.2.1.1 Regulatory Review and Approach

MR_NMAP is the FAA- and DOD-Approved noise model for aircraft operations beneath special use airspace (USAF 2016b and FAA 2015). This noise analysis uses the MR_NMAP (v3.0) as part of the NoiseMAP computer suite to predict noise levels (DNL) associated with aircraft operations beneath the proposed Evers MOA Complex (USAF 2016a). The parameters considered in the modeling included aircraft type, airspeed, power settings, aircraft operations, vertical training profiles, and the time spent within each airspace block.

 L_{dnmr} is the accepted noise metric for the ANG when determining noise levels from aircraft operations within SUA; however, DNL is the accepted noise metric for the FAA when determining noise levels from aircraft operations within SUA. MR_NMAP was used to model the overall sound levels with both L_{dnmr} and DNL and both have been carried forwarded for use in this analysis to meet the requirements for both agencies. L_{dnmr} based on the busiest month aircraft operations with rapid onset penalty, whereas DNL is based on annual air operations without rapid onset penalty. Due to the onset penalty and the use of busiest month operations, L_{dnmr} always equals or exceeds DNL.

As the action encompassed an area that is larger than the immediate vicinity of an airport and includes actions above 3,000 ft AGL, the noise analysis includes a discussion on a change-in exposure and examines the change in noise levels as compared to population and demographic information from the U.S. Census blocks. The assessment includes depictions of (1) the population within areas exposed at or above DNL 65 dB, at or above DNL 60 but less than DNL 65 dB, and at or above DNL 45 dB but less than DNL 60 dB has been included in the discussion (FAA 2015).

Since the study encompasses a large geographical area, the effects are of medium intensity over a large area, as opposed to high intensity over a smaller area (e.g., noise near an air installation), change-of-exposure tables were developed to identify where noise will change by 1.5, 3, and 5 dBA (FAA 2015 FAA Order 1050.1F) defines the thresholds for "significant" noise impacts (Exhibit 4-1) and the thresholds for "reportable" noise impacts (Appendix B-1.4). To make certain the ANG is meeting FAA requirements, during the release and transmittal of the Draft EA, the ANG will "report" the greater than 5 dBA day-night Sound Level (DNL) increase to interested parties. In addition, the ANG will include a brief discussion to outline that, as described above, changes in overall noise levels would only introduce a minute incremental changes in the percent highly annoyed for areas under the proposed Evers Low MOA, as the noise in such areas would not normally solicit complaints and noise would be "essentially the least important of various factors" in these areas. In addition, the ANG will outline that the change in noise under the Proposed Action would decrease noise levels by 2.6 to 7.8 dBA DNL throughout 634 square miles (SM) and for individuals beneath the existing Evers MOA.

Supplemental Metrics. Both the USAF and the FAA encourage the inclusion of supplemental noise metrics in the assessment of noise from airspace actions (USAF 2016b and FAA 2015). It is understood that the sole use of DNL and land-use compatibility cannot accurately describe the natural and effects from aircraft noise. This is particularly true for airspace actions which have effects of medium intensity over large geographical areas, as opposed to high-intensity effects over a smaller area (e.g., noise near an airport or air installation). MR_NMAP was used to determine the %HA for each SUA to account for all negative aspects of noise, including activity interference, and speech interference, and was used as an additional basis for determining impacts due to aircraft noise associated with the action. MR_NMAP was also used to calculate L_{max} and SEL for individual overflights, and L_{dnmr} levels and the average daily number of events that would exceed 75 dBA (L_{max}) beneath the proposed Evers MOA Complex. These metrics were used to assess the potential for disturbance to speech, and to provide the public with a better understanding of the specific effects (USAF 2016b and FAA 2015).

3.2.2 Affected Environment

3.2.2.1 Population, Areas, and Sensitive Receptors Beneath the Evers MOA Complex

U.S. Census block data was used to determine the population exposed to aircraft noise. Other than visual counts, this is the narrowest available geo-referenced data set available. The SUA Complex is vast, covering 4,827 SM, and the census block data was appropriate for this scale activity. Table 3-10 and Figure 3-10 outline the population under the proposed Evers MOA Complex. There are approximately 130,000 individuals and 72,000 households beneath the proposed Evers MOA Complex. Notably, the northeast portion of the existing Evers MOA would no longer be under any MOA with the Proposed Action (Figure 2-1).

Airspace	Population	Households	Area (SM)					
Existing								
Evers Existing	6,990	5,214	634					
	F	Proposed						
Evers Low MOA	9,186	9,742	1,270					
Evers Center MOA ^a	18,802	10,168	858					
Evers South MOA	33,941	18,604	1,260					
Evers North MOA	64,180	30,550	1,178					
Evers East MOA	3,775	2,549	261					
Total ^b	129,884	71,613	4,827					

Table 3-10. Estimated Population Beneath the Proposed Evers MOA Complex

a Does not include population or area included under the Evers Low MOA.

b Does not include the population or area beneath the northeast portion of the existing Evers MOA, which would no longer be under any MOA with the Proposed Action (Refer to Figure 2-1).

Source: U.S. Census Bureau 2018.

3.2.2.2 Existing Background Noise Levels

Background noise levels (L_{eq} and DNL) were estimated for the areas below the proposed SUA Complex using the techniques specified in the American National Standard Institute - Quantities and Procedures for Description and Measurement of Environmental Sound Part 3: Short-term measurements with an observer present (ANSI 2013). Table 3-11 outlines the overall sound levels (i.e., DNL) beneath the proposed Evers MOA Complex without any aircraft activities. Most of the land beneath the proposed SUA Complex is rural; however, there are several small towns and villages. These towns would be relatively quiet, and background sound levels without aircraft would not normally exceed 52 dBA L_{eq} in the daytime, or 44 dBA L_{eq} at night. Background levels would be less than this in rural areas, and appreciably less in remote areas.

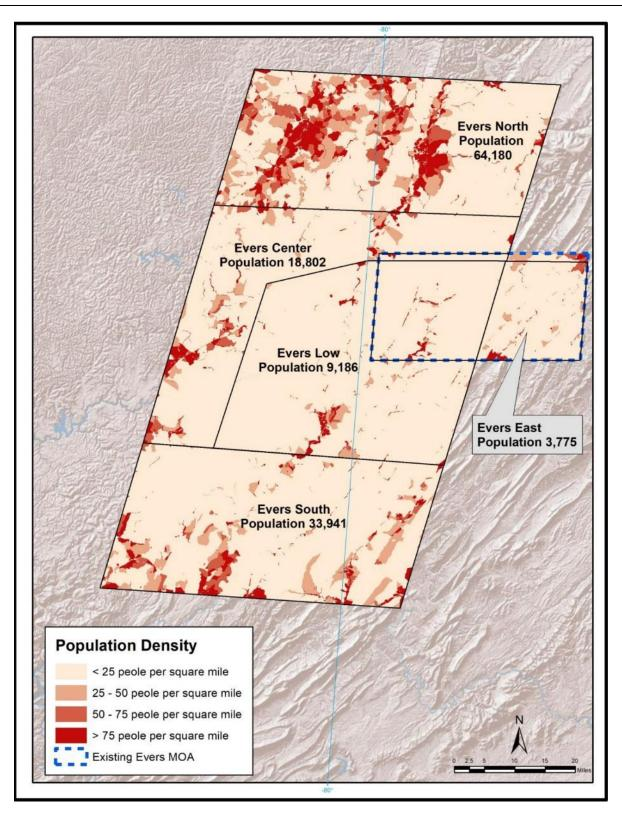


Figure 3-10. Population Density

		L _{eq} [dBA]			
Land Use Category	DNL [dBA]	Daytime	Nighttime		
Normal suburban residential	52	50	44		
Quiet suburban residential	47	45	39		
Rural residential	42	40	34		
Rural/Remote	<42	<40	<34		
G ANGI 2012					

Source: ANSI 2013.

3.2.2.3 Existing Overall Aircraft Noise

Table 3-12 outlines the existing overall sound levels (i.e. DNL/L_{dnmr}) beneath the Evers MOA Complex without the Proposed Action. Figure 3-11 outlines the overall sound levels (i.e. L_{dnmr}) beneath the existing Evers MOA with aircraft activities and the remainder of the proposed SUA Complex without any aircraft activities. The estimated DNL ranges from less than 42.0 dBA DNL in rural areas beyond the boundaries of the existing MOA to 49.8 dBA DNL in areas beneath the existing Evers MOA. The estimated L_{dnmr} ranges from less than 42.0 dBA DNL in rural areas beyond the boundaries of the existing MOA to 54.2 dBA DNL in areas beneath the existing Evers MOA. The overall noise from aircraft operations is higher than background levels beneath the existing Evers MOA. These sources are primarily vehicle traffic, but also include industrial sources, construction activities, and lawn equipment.

Table 3-12. Overall Sound Levels and Percent Highly Annoyed - Existing Conditions

Airspace	Population	DNL (dBA)	Ldnmr (dBA)	%Highly Annoyed
Evers MOA	6,990	49.8	54.2	2.9%

Source: USAF 2016a and U.S. Census 2018.

^a DNL based on actual air operations without rapid onset penalty.

^b L_{dnmr} based on average busiest month aircraft operations with rapid onset penalty.

Noise from existing aircraft operations does not exceed 65 dBA DNL and is compatible with all land uses. In general, the aircraft operations are spread throughout the 634 SM beneath the existing Evers MOA. Although, the overall noise from aircraft is compatible with all land uses, an estimated 2.9 percent of the population are highly annoyed by the existing aircraft noise under the Evers MOA. Generally speaking, 0.6 percent of individuals are highly annoyed by other sources of noise in rural and remote areas that are void of aircraft operations.

3.2.2.4 Existing Individual Overflight Noise

Although operational noise levels are too low to result in incompatibility with existing land uses, noise from individual overflights generate distinct acoustical events. Table 3-13 outlines the L_{max} and SEL for individual aircraft overflights for the primary users of the existing Evers MOA. Midto low-altitude overflights are similar to, but substantially louder than high altitude commercial aircraft overflights. Overflights conducted in the mid-level airspaces are clearly audible, sometimes loud, to individuals who are outdoors, and clearly perceptible inside nearby buildings. Effects from mid-level overflights are distributed throughout areas below and adjacent to the

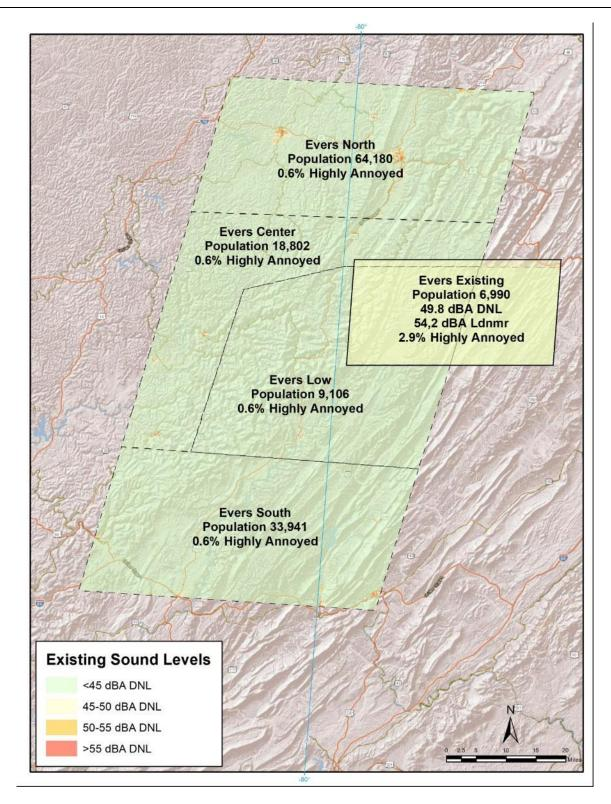


Figure 3-11. Overall Sound Levels and Percent Highly Annoyed - Existing

existing MOA. Overflights conducted in the low-level airspaces are loud, sometimes very loud, to individuals who are outdoors, and clearly audible, sometimes loud inside nearby buildings. These overflights are brief, intermittent, distributed though the MOA, and normally do not occur repeatedly at any one location. Individual overflights would be neither loud enough or frequent enough to highly annoy appreciable percentage of the population or to generate areas of incompatible land-use beneath the existing Evers MOA.

Altitude	L _{max} (dBA) ^a				SEL (dBA) ^b			
(ft AGL)	A-10 ^c	F-15 ^d	F-16 ^e	F-22 ^f	A-10 ^c	F-15 ^d	F-16 ^e	F-22 ^f
1,000	94.8	96.7	100.4	112.4	98.4	103.5	104.9	118.7
5,000	75.6	77.7	80.3	93.0	83.4	88.7	89.0	103.5
10,000	63.9	67.6	69.8	82.9	73.5	80.4	80.3	95.2
20,000	49.2	55.5	57.6	70.9	60.6	70.1	69.8	85.0
-,	49.2							

Table 3-13	8. Estimated	Sound I	Levels for	Individual	Overflights
-------------------	--------------	---------	------------	------------	-------------

Source: USAF 2016a.

Notes:

 $^{a}\,L_{max}$ is the maximum sound level during an individual overflight.

^b SEL is the sound level if the entire overflight was compressed into one second and does not represent the actual noise at any given time.

° A-10A operating at 97% Engine Core RPM (NC) at 350 knots.

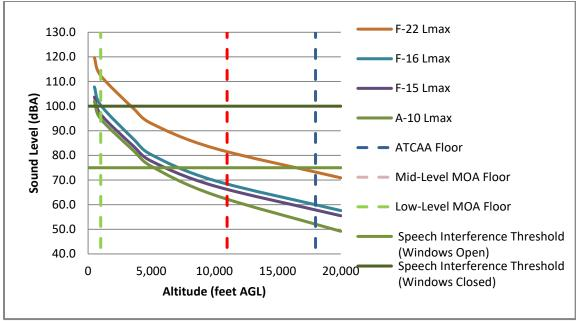
^d F-15E operating at 85%NC at 300 knots.

^e F-16C operating at 90% NC at 450 knots.

^f F-22 operating at 100% Engine Thrust Ratio (ETR) at 300 knots.

Speech Interference. In general, low- to mid-altitude aircraft overflights can interfere with communication on the ground, and in homes, schools or other buildings directly under their flight path. The disruption of routine activities in the home, such as radio or television listening, telephone use, or family conversation, can give rise to frustration and irritation. The quality of speech communication is also important in classrooms, offices, and industrial settings and can cause fatigue and vocal strain in those who attempt to communicate over the noise. The threshold at which aircraft noise may begin to interfere with speech and communication is 75 dBA (DNWG 2009). This level is consistent with, and more conservative than, the thresholds outlined in the American National Standards Institute's *Acoustical Performance Criteria, Design Requirements, and Guidelines for Schools* (ANSI 2010).

Figure 3-12 depicts the L_{max} for individual aircraft overflights for the primary users of the existing Evers MOA. L_{max} at 1,000 ft AGL are 94.8 dBA for an A-10, 96.7 dBA for an F-15, 100.4 dBA for an F-16, and 118.7 for an F-22 (Table 3-13). These sound levels are appreciably louder than the threshold for speech interference, and single A-10, F-15, F-16 or F-22 aircraft operating in the low-level MOAs would interfere with communication for individuals on the ground under their flight path. L_{max} at 10,000 ft AGL are 63.9 dBA for an A-10, 67.6 dBA for an F-15, 69.8 dBA for an F-16, and 82.9 for an F-22, and only F-22 overflights would exceed the threshold for speech interference when operating in the mid-level MOAs. These effects are distributed throughout areas below and adjacent to the areas under the existing Evers MOA.



Source: USAF 2016a and DNWG 2009. Notes: L_{max} is the maximum sound level during the overflight.

Figure 3-12. Estimated L_{max} for Individual Overflights

Table 3-14 outlines the estimated critical distance required for an individual aircraft to interfere with speech, and the lateral distance on the ground from flight track where aircraft interfere with speech. An F-22 operating in the mid- or low-altitude portions of the existing Evers MOA interferes with speech for all individuals within approximately 3.0 miles of the flight track directly below the aircraft. An F-16 operating in the low-altitude portion of the existing Evers MOA interferes with speech for all individuals within approximately 0.9 to 1.3 miles of the flight track directly below the aircraft. An F-15 operating in the low-altitude portion of the existing Evers MOA interferes with speech for all individuals within approximately 0.9 to 1.2 miles of the flight track directly below the aircraft. An A-10 operating in the low-altitude portion of the existing Evers MOA interferes with speech for all individuals within approximately 0.7 to 0.9 miles of the flight track directly below the aircraft. It is possible that some locations experience these events more often others; however, louder events at these locations are offset with a one-to-one reduction in overflights at other locations.

•	Slant Distance (ft) to	Overflight Altitude (ft AGL)			
	Speech Interference	500	1,000	3,600	5,000
	Threshold	Lateral Distance from Flight Track for Speech Interference (ft [miles])			
F-22	16,000	15,992 (3.0)	15,969 (3.0)	15,590 (3.0)	15,199 (2.9)
F-16	7,000	6,982 (1.3)	6,928 (1.3)	6,003 (1.1)	4,899 (0.9)
F-15	6,300	6,280 (1.2)	6,220 (1.2)	5,170 (1.0)	3,833 (0.7)
A-10	5,000	4,975 (0.9)	4,899 (0.9)	3,470 (0.7)	
Source: USAE 20162					

Source: USAF 2016a.

Damage to Hearing. Noise-related hearing loss due to long-term exposure (many years) to continuous noise in the work place has been studied extensively, but there has been little research on the potential for noise induced hearing loss on members of the community from exposure to aircraft noise. Unlike workplace noise, community exposure to aircraft overflights is not continuous, but consists of individual events where the sound level exceeds the background level for a limited time. Over 40 years, an individual would need to be exposed to average sound level of 75 dBA, 8 hours per day for 40 years to experience hearing loss (USEPA 1974 and CHABA 1977). Accordingly, the Occupational Safety & Health Administration (OSHA) and the USAF adopted a threshold of 80 dBA for 8 hours per day as the threshold for hearing protection (USAF 2013). As aircraft overflights are intermittent and not continuous, no individuals are exposed to sound levels exceeding 75 dBA for 8 hours per day beneath the Evers MOA. In addition, OSHA and the NGB adopted a threshold of 140 dB instantaneous noise level as a threshold for short-term exposure that may induce hearing loss. As individual aircraft overflights within the Evers MOA are not supersonic, and do not generate sonic booms above 140 dB, no individuals beneath the SUA Complex are exposed to instantaneous sound levels exceeding 140 dB.

Damage to Structures. Noise from low-level aircraft overflights can cause buildings under their flight path to vibrate, which the occupants experience as shaking of the structure and rattling of the windows. However, based on experimental data and models, noise and vibrations from subsonic aircraft overflights do not cause structural damage to buildings. An impact noise (i.e., blast noise or sonic boom) above 140 dB is required to generate sufficient energy to damage structures (USAF 2016b, Siskind 1989, and Bureau of Mines 1980). Individual overflights within the Evers MOA are not supersonic, and do not generate sonic booms above 140 dB; therefore, there is no potential of damage to structures.

3.2.3 Significance Criteria

Effects to noise would be less than significant unless the Proposed Action would (1) increase noise levels by more than 1.5 dBA DNL in a noise sensitive area exposed to noise above 65 dBA DNL; (2) increase noise levels by greater than 5 dBA DNL over large geographic areas or populations and is determined to be environmentally controversial; or (3) generate individual acoustic events loud enough to damage hearing or structures.

3.2.4 Environmental Consequences of the Proposed Action

The Proposed Action would have the potential for long-term minor adverse effects on the noise environment. Effects would be due to noise from the introduction of low- to mid-altitude military overflights in areas beneath the proposed Evers Low MOA. The Proposed Action would not increase noise levels by more than 1.5 dBA DNL in a noise sensitive area that is exposed to noise above 65 dBA DNL or generate individual acoustic events loud enough to damage hearing or structures. The Proposed Action would increase noise levels by 5.2 dBA DNL and percent highly

annoyed by 0.8 percent beneath the proposed Evers Low MOA in areas not currently within the existing Evers MOA. There would be appreciable decreases (4.3 to 10.8 dBA DNL) in noise and corresponding decrease in the percent highly annoyed under the existing Evers MOA. Overall, there would be no change in the total number of individuals highly annoyed by aircraft. Regardless of any decreases in noise in the existing MOA, individuals experiencing a higher noise levels within the proposed low would still be affected by the Proposed Action.

3.2.4.1 Overall Aircraft Noise

Table 3-15, Figure 3-13, and Figure 3-14 summarize the overall noise levels (i.e. DNL) beneath the Evers MOA Complex with the implementation of the Proposed Action and their change when compared to existing conditions. To meet both ANG and FAA criteria, noise modeling was performed to determine both L_{dnmr} and DNL. The estimated DNL (i.e., average annual noise) would range from 42.9 dBA in areas beneath mid-altitude MOAs to 47.2 dBA in the low-altitude training areas. The estimated Ldnmr (i.e., busiest month noise) would range from 43.8 dBA in areas beneath mid-altitude training areas. The overall noise environment would be similar to but slightly greater than background levels in most areas beneath the existing and proposed SUAs.

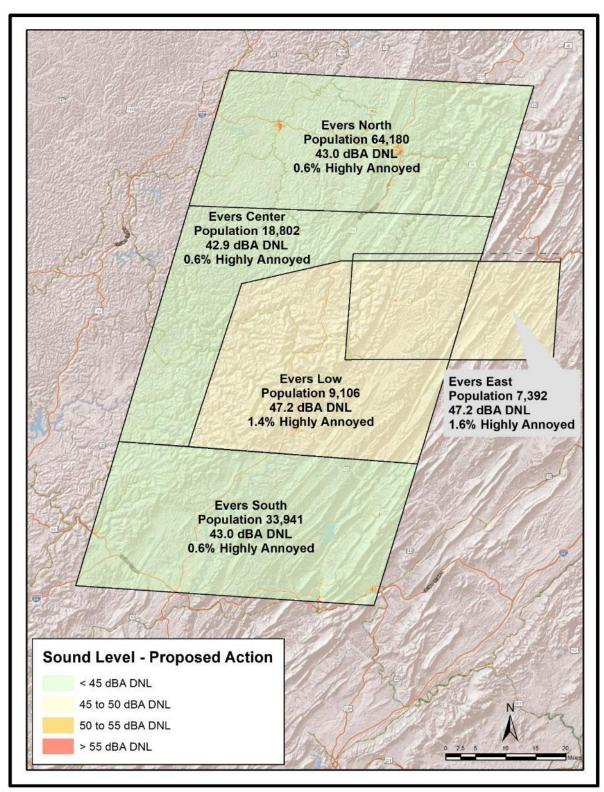
		Existing	J		Propose	d	Chan	ge from	Existing
Airspace	DNL (dBA)	L _{dnmr} (dBA)	%Highly Annoyed	DNL (dBA)	L _{dnmr} (dBA)	%Highly Annoyed	DNL (dBA)	L _{dnmr} (dBA)	%Highly Annoyed
Evers Low MOA									
(under existing MOA)	49.8	54.2	2.9%	47.2	49.5	1.4%	-2.6	-4.6	-1.5%
Evers Low MOA									
(not under existing MOA)	42.0	42.0	0.6%	47.2	49.5	1.4%	5.2	7.5	0.8%
Evers Center MOA									
(under existing MOA)	49.8	54.2	2.9%	42.9	43.8	0.6%	-6.9	-10.4	-2.3%
Evers Center MOA									
(not under existing MOA)	42.0	42.0	0.6%	42.9	43.8	0.6%	0.9	1.8	0.0%
Evers South MOA	42.0	42.0	0.6%	43.0	43.9	0.6%	1.0	1.9	0.0%
Evers North MOA	42.0	42.0	0.6%	43.0	43.9	0.6%	1.0	1.9	0.0%
Evers East MOA	49.8	54.2	2.9%	47.2	49.6	1.6%	-2.6	-4.6	-1.3%
Areas no longer under									
MOA	49.8	54.2	2.9%	42.0	42.0	0.6%	-7.8	-12.2	-2.3%
		Total	1.1%		Total	0.7%		Total	-0.4%

Table 3-15. Overall Sound Levels and Percent Highly Annoyed - Proposed Action

Source: US Census 2018 and USAF 2016a.

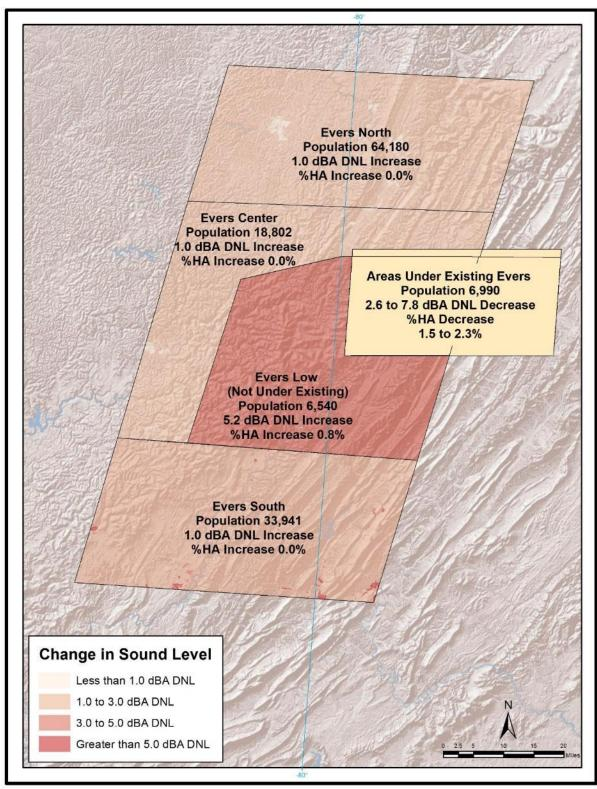
^a DNL based on actual aircraft operations without rapid onset penalty.

 $^{\rm b}$ L_{dnmr} based on average busiest month aircraft operations with rapid onset penalty.



Source: USAF 2016 and US Census Bureau 2018.

Figure 3-13. Overall Sound Levels and Percent Highly Annoyed - Proposed Action



Source: USAF 2016 and US Census 2018.

Figure 3-14. Change in Overall Sound Levels - Proposed Action vs. Existing

Land Use Compatibility. Noise from aircraft operations under the Proposed Action would not exceed 65 dBA DNL and would be compatible with all land uses. These effects would be less than significant (USAF 2016b and FAA 2015). This includes being compatible with wilderness area, residential area, church, school, and recreational area guidelines beneath the proposed airspace. These effects would be less than significant.

Change in Overall Noise. The overall noise from aircraft operations would (1) blend with background levels beneath the proposed Evers South, Evers Center, and Evers North MOAs; (2) would be lower than existing levels in areas beneath the existing Evers MOA; and (3) be higher than existing levels in areas beneath the proposed Evers Low MOA in areas not currently within the existing Evers MOA. The Proposed Action would increase noise levels by 5.2 dBA DNL throughout 943 square miles and for 6,540 individuals beneath the proposed Evers Low MOA in areas not currently within the existing Evers MOA. The Proposed Action would increase noise levels by 5.2 dBA DNL throughout 943 square miles and for 6,540 individuals beneath the proposed Evers Low MOA in areas not currently within the existing Evers MOA. The Proposed Action would decrease noise levels by 4.6 to 12.2 dBA DNL throughout 634 square miles and for 6,990 individuals beneath the existing Evers MOA.

Effects of Noise on Individuals. Although, the overall noise from aircraft is compatible with all land uses, the %HA under the Proposed Action would range from 0.6 percent to 1.4 percent for areas beneath the proposed MOAs. Due to the redistribution of aircraft operations, there would be a slight reduction (0.4 percent reduction) in the overall %HA of for all areas under the Evers MOA Complex when compared to existing conditions. Generally speaking, 0.6 percent of individuals are highly annoyed by other sources of noise in rural and remote areas that are void of aircraft operations.

The %HA, when compared to existing conditions would range from a decrease of 1.5 to 2.5 percent beneath the existing Evers MOA to an increase of 0.8 percent in areas beneath the proposed Evers Low MOA in areas that are not currently within the existing Evers MOA. This minute level of increase is expected, as at levels below 55 dBA, it takes very large changes in overall noise levels to annoy additional individuals. This is consistent with the 1974 USEPA's *Information on Levels of Environmental Noise Requisite to Protect Public Health and Welfare with and Adequate Margin of Safety* (i.e., The Levels Document) which outlines that community response to changes in noise below 55 dBA would be marginal at best, as the noise in such areas would not normally solicit complaints and noise would be "essentially the least important of various factors" (USEPA 1974). These effects would be less than significant.

Environmental Controversy. FAA Order 1050.1F defines the thresholds for "significant" noise impacts (Exhibit 4-1) and the thresholds for "reportable" noise impacts (Appendix B-1.4). To make certain the ANG is meeting FAA requirements, during the release and transmittal of the Draft EA, the ANG will "report" the greater than 5 dBA day-night Sound Level (DNL) increase to interested parties. In addition, the ANG will include a brief discussion to outline that, as described above, changes in overall noise levels would only introduce a minute incremental

changes in the percent highly annoyed for areas under the proposed Evers Low MOA, as the noise in such areas would not normally solicit complaints and noise would be "essentially the least important of various factors" in these areas. In addition, the ANG will outline that the change in noise under the Proposed Action would decrease noise levels by 2.6 to 7.8 dBA DNL throughout 634 square miles (SM) and for individuals beneath the existing Evers MOA.

During the EA process, through the IICEP effort, the ANG provides opportunities for the public to participate in the NEPA process to promote open communication and improve their decisionmaking process. Through the IICEP process, the ANG has notified relevant federal, state, and local agencies and allowed them 30 days to make known their environmental concerns specific to the Proposed Action. No correspondences have been received that express appreciable concern to the Proposed Action. However, during this process several responses were received which included request for the draft environmental assessment and requests to ensure noise was assessed within the document. See Appendix A for further information on the IICEP letters.

3.2.4.2 Individual Overflight Noise

The nature and overall levels of noise from individual overflights would be similar to existing conditions. However, under the Proposed Action these effects would extend to all newly proposed SUAs, including Evers Low and Evers East. Areas beneath these proposed MOAs would intermittently experience aircraft overflights that would range from loud to very loud exceeding 75 dBA L_{max} at any given point on the ground. These overflights would continue to be brief, intermittent, distributed though the newly proposed MOA, and normally do not occur repeatedly at any one location. Overflights aircraft within the proposed low-level MOAs would interfere with communication for individuals within approximately one to three miles of the aircraft's flight path. In general, individual overflights would be either loud enough or frequent enough to highly annoy some individuals as outlined above. Some locations would experience these events more often; however, events would be offset with a one-to-one reduction in overflights at other locations.

Damage to Hearing or Structures. As with existing conditions, and for similar reasons, aircraft overflights would not generate individual acoustic events loud enough to damage hearing or structures. These effects would be less than significant.

3.2.5 No Action Alternative

Selecting the No Action Alternative would result in no new or changed effects on the noise environment. The modification and addition to the Evers MOA would not occur. The noise environment would remain unchanged when compared to existing conditions.

3.3 BIOLOGICAL RESOURCES

3.3.1 Definition of Resource

Biological resources include native or naturalized plants and animals and the habitats in which they live, including vegetation; wildlife; and threatened, endangered, or sensitive species in a given area. Biological resources are necessary for ecosystem integrity. The existence and preservation of biological resources are important to society for aesthetic, recreational, and socioeconomic purposes.

Since there will be no ground-disturbing activities, no infrastructure changes, no supersonic flight activities, no release of chaff and flares, no weapons firing, and no ordnance deployment, effects to ground-dwelling wildlife (i.e., reptiles, amphibians, fish, and invertebrates) or their associated habitats from the implementation of the Proposed Action would be nonexistent. In addition, water resources (i.e., wetlands, floodplains, surface waters, groundwater, or wild and scenic rivers) were dismissed from detailed analysis for the same reason.

Threatened, endangered, or sensitive species include plant and animal species listed and proposed for listing by the USFWS under the ESA and by state natural resources agencies. The federal ESA protects endangered and threatened plant and animal species and designated critical habitats, while the Virginia Department of Agriculture and Consumer Services 1979 Endangered Plant and Insect Species Act protects threatened and endangered plant and insect species listed in the Commonwealth of Virginia. West Virginia does not have legislation protecting state listed species. Special status species also include bird species protected under the federal Migratory Bird Treaty Act, and Bald and Golden Eagle Protection Act (BGEPA).

3.3.2 Affected Environment

The proposed Evers MOA Complex covers approximately 4,827 SM in West Virginia and Virginia. Public land in the Monongahela and George Washington/Jefferson National Forests provide opportunities for recreational activities. The two National Forests occupy 2,622 SM beneath the Proposed Evers MOA Complex in West Virginia and Virginia (Figure 3-15).

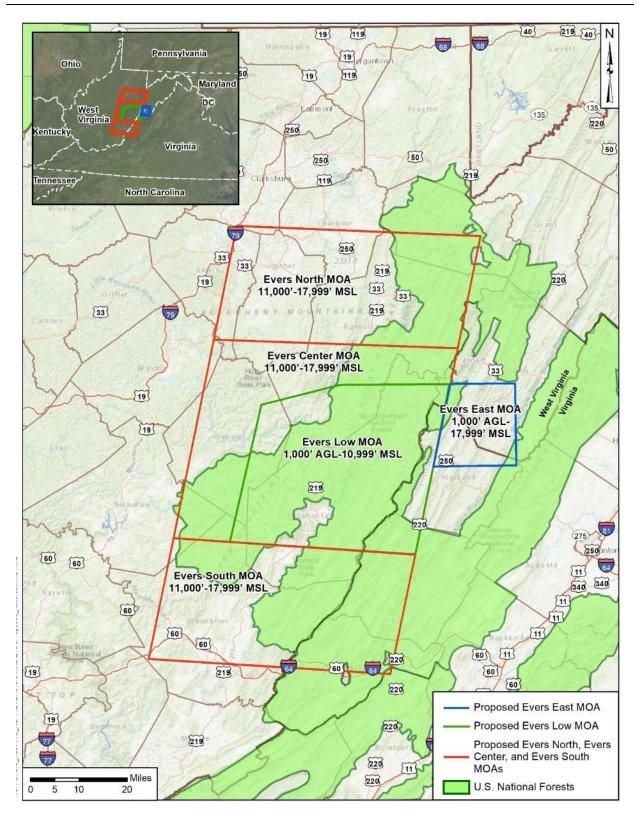


Figure 3-15. National Forest Beneath the Proposed Evers MOA Complex

The rural landscape, woodlands, and wildlife of the Appalachian Mountains are key biological resources. The IICEP response from the Monongahela National Forest (MNF) indicated that all or portions of eight congressionally designated wilderness areas may be within the proposed MOAs. The MNF encompasses more than 921,000 acres in federal ownership in 10 counties of West Virginia. It is the largest expanse of public land in West Virginia and represents 52 percent of the publicly available recreation land in West Virginia. The majority of the MNF is within the counties identified in the proposed MOAs (Appendix A).

3.3.2.1 Land Cover Types

The proposed Evers MOA lies over the Appalachian Mountains and parts of West Virginia and Virginia. Land cover beneath the proposed Evers MOA covers a total of approximately 4,827 SM and may be grouped into seven generalized categories according to the National Land Cover Database (MRLC 2018) (Figure 3-16). The area is primarily forest (87 percent), pastures (7 percent), and developed land (4 percent). The remaining 2 percent of land cover is comprised of water, barren land, grasslands, and wetlands. Forests contain a diverse selection of deciduous and mixed evergreen-deciduous woodlands dominated by species including red oak (*Quercus rubra*), black oak (*Quercus velutina*), white oak (*Quercus alba*), bitternut hickory (*Carya cordiformis*), red maple (*Acer rubrum*), yellow-poplar (*Liriodendron tulipifera*), and Virginia pine (*Pinus virginiana*) (Morin 2017 and WV DNR 2003c).

3.3.2.2 Wildlife

The forested land in the region beneath the proposed Evers MOA Complex provides habitats for a variety of wildlife. Common mammals found in this region include the eastern cottontail rabbit (*Sylvilagus floridanus*), red fox (*Vulpes vulpes*), gray fox (*Urocyon cinereoargenteus*), striped skunk (*Mephitis mephitis*), white-tailed deer (*Odocoileus virginianus*), Virginia opossum (*Didelphis virginiana*), several species of bat (i.e., *Eptesicus*, *Myotis*, *Nycticeius* spp.), American beaver (*Castor canadensis*), and several species of squirrel including the southern flying squirrel (*Glaucomys volans*). Less common species of mammal in the area include the coyote (*Canis latrans*), black bear (*Ursus americanus*), and bobcat (*Lynx rufus*). Other terrestrial and aquatic species such as the timber rattlesnake (*Crotalus horridus*) and the spotted salamander (*Ambystoma maculatum*) live in the region as well (WV DNR 2003b).

3.3.2.3 Bird-Aircraft Strike Hazard

The DCANG follows the policies and procedures in the Bird/Wildlife Aircraft Strike Hazard (BASH) Plan as put out by order of the Secretary of the Air Force. It implements AFI 91-202, *USAF Mishap Prevention Program*, AFI 91-204, *Safety Investigations and Reports*, and the Air Force Manual 91-223, *Aviation Safety Investigations and Reports*. The BASH Plan applies to all Evers MOA Complex members, Geographically Separated Units, transient/deployed units to the Evers MOA Complex, and its associated training areas and airspace (USAF 2018).

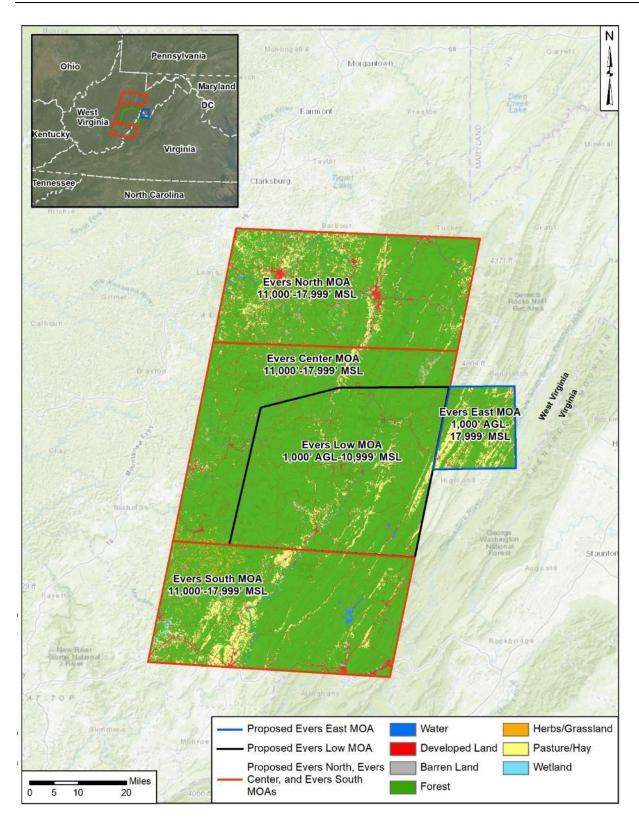


Figure 3-16. Land Cover Beneath the Proposed Evers MOA Complex

The USAF Bird Avoidance Model (BAM) and Avian Hazard Advisory System (AHAS) show the risk of bird hazards for the continental U.S. and Alaska. They use online, near real-time, geographic information system data and data on bird habitat, migration, and breeding characteristics to predict bird movement and the potential risk for bird strikes (USAF 2015). With this information, pilots can informatively schedule flight routes as to minimize the hazard of bird strikes.

Table 3-16 outlines the existing rate of potential bird strikes based on Air Force-wide BASH rates for individual aircraft types as provided from the Air Force Safety Center. Existing mishap rates reflect the air operations in the existing Evers MOA and are differentiated based on altitude blocks. The incidence rate of bird strikes under the existing conditions is low. Overall, existing bird strike rates are small and comparable to USAF-wide rates.

Table 3-16. Bird Strike Rates - Existing Conditions						
Altitude Block	Low Level (1,000-11,000)	Mid-Level (11,000-18,000)	High-Level (>FL180)	Total		
Training Hours	99.0	147	0.0	246		
Strikes Per 100,000 Flying Hours	589.6	5.7	3.0	598		
Source: USAF 2019b.						

There are four migratory bird flyways recognized in the U.S. that are used during the spring and fall seasons (Figure 3-17). Most of bird migrations occur below 3,000 ft AGL (Lincoln et al. 1998). The Proposed Action lies on the western edge of the Atlantic flyway. Although there is considerable variation, most birds fly below 500 ft AGL except during migration. The AHAS classifies the risk of bird-aircraft strikes in the current Evers MOA Complex as low to moderate during peak spring and fall migration months (USAF 2015).

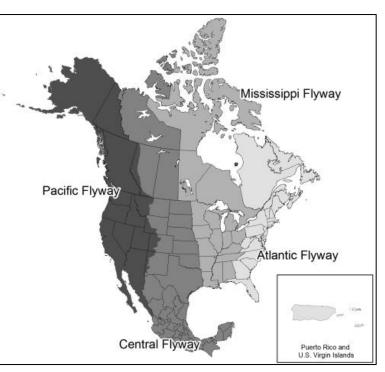


Figure 3-17. Migratory Flyways Over the United States

3.3.2.4 Threatened and Endangered Species

The known or expected range of federally-listed species in the area beneath the proposed Evers MOA Complex includes six plant species and 18 animal species (USFWS 2019a). Animals include four species of bat, one species of salamander, and numerous species of aquatic animals, insects, and isopods. There are no large federally-listed mammals that potentially occur under the proposed Evers MOA Complex (USFWS 2019c). Bat species are described in further detail at the end of this section. Amphibians, insects, and aquatic species are not discussed in detail as the Proposed Action will have negligible effect on them. Two critical habitats, those of the Indiana bat and the Virginia big-eared bat, are located within the region underlying the proposed Evers MOA Complex (USFWS 2019c). Critical habitats are specific geographic areas that contain features essential to the conservation of an endangered or threatened species (USFWS 2018). This federally-listed species and critical habitat data was obtained from USFWS' Information for Planning and Consultation tool (USFWS 2019c).

There are 18 migratory bird species that are known or expected to occur in the area underlying the Proposed Evers MOA Complex. The majority are passerines or near passerines (perching birds). The remaining species include raptors, such as eagles and owls, and a couple of non-passerines (USFWS 2019c). Bald eagles are no longer protected under the ESA and Section 7 consultation with the USFWS is no longer necessary. However, the bald eagle remains protected under the BGEPA.

The known or expected range of state-listed species in the area underlying the proposed Evers MOA Complex includes six plant species and 18 animal species. The majority of all state-listed species overlap with the federally-listed species with a couple discrepancies. There are no state-listed large mammals that potentially occur under the Proposed Evers MOA Complex. Table 3-17 lists the federal and state listed species in the region underlying the Proposed Evers MOA Complex.

Common Name	Scientific Name	Federal Status	State Status	
Gray bat	Myotis grisescens	E	E	
Indiana bat	Myotis sodalist	E	E	
Northern long-eared bat	Myotis septentrionalis	Т	Т	
Virginia big-eared bat	Corynorhinus townsendii virginanus	E	E	
Red knot	Calidris canatus rufa	Т	Т	
Cheat mountain salamander	Plethodon nettingi	Т	Т	
Candy darter	Etheostoma osburni	E	E	
Diamond darter	Crystallaria cincotta	E	E	
Atlantic pigtoe	Fusconaia	PT	PT	
Clubshell	Pleurobema clava	E	E	
Fanshell	Cyprogenia stegaria	E	E	

 Table 3-17. Federally and State Listed Threatened and Endangered Species Beneath the

 Proposed Evers MOA Complex

Common Name	Scientific Name	Federal Status	State Status
James spinymussel	Pleurobema collina	E	E
Northern riffleshell	Epioblasma torulosa rangiana	E	E
Pink mucket	Lampsilis abrupta	E	E
Rayed bean	Villosa fabalis	E	Е
Sheepnose mussel	Plethobasus cyphus	E	
Snuffbox mussel	Epioblasma triquetra	E	E
Spectaclecase mussel	Cumberlandia monodonta	E	
Tubercled blossom	Epioblasma torulosa	E	
Roanoke logperch	Percina rex		E
Rusty patched bumblebee	Bombus affinis	E	E
Madison cave isopod	Antrolana lira		Т
Northeastern bulrush	Scirpus ancistrochaetus	E	E
Running buffalo clover	Trifolium stoloniferum	E	Е
Shale barren rock cress	Arabis serotina	E	Е
Small whorled pogonia	Isotria medeoloides	Т	Т
Smooth coneflower	Echinacea laevigata	E	E
Virginia spiraea	Spiraea virginiana	Т	Т

Notes: E= endangered, T-Threatened

A brief description of federally- and state-listed bat and bird species follows:

Gray Bat (*Myotis grisescens*) – The gray bat was listed as federally endangered in 1976 because of human disturbance and habitat loss and degradation. These bats live in caves year-round, hibernating in deep, vertical caves in the winter, and roosting in limestone caves along rivers during the summer. Females give birth to a single pup in late spring. Gray bats are mainly found in limestone karst areas of the southeastern U.S. with some populations also found in parts of the Midwest. They are extremely vulnerable to disturbance due to living in very large numbers in relatively few caves. Human disturbance of hibernating bats, cave flooding, and cave commercialization have all contributed to declining bat numbers. The USFWS has developed a recovery plan to aid the bats' survival (USFWS 2019b).

Indiana Bat (*Myotis sodalist*) – The Indiana bat was listed as federally endangered in 1973 due to disturbance of their hibernation habitats and loss of their summer habitats. These bats hibernate in large numbers in few caves (20,000-50,000 bats per cave), leaving their population vulnerable to disturbance from even a single event. Almost half of all Indiana bats hibernate in southern Indiana with the rest of the population spread out over the eastern half of the United States. Females give birth to a single pup in the spring. In the summer, Indiana bats migrate to wooded areas to roost under the peeling bark of dead and dying trees in groups of 100 or more. Their habitat in the Evers East MOA as well as small adjacent portions in the Evers Low and Center MOAs has been designated as critical (USFWS 2018).

Northern Long-eared Bat (*Myotis septentrionalis*) – The Northern Long-eared bat was federally listed as threatened in 2015 primarily as a result of the disease known as white-nose syndrome. However, other factors such as hibernation disturbance and summer habitat loss are also possible

causes. During the winter, these bats hibernate in caves and mines with constant temperatures, high humidity, and no air currents. In the summer they roost in cavities or crevices of both live and dead trees. The Northern Long-eared bat has a wide range including much of the eastern and north central United States, and all Canadian provinces from the Atlantic Ocean west to the southern Yukon Territory and eastern British Columbia (USFWS 2019d).

Virginia Big-eared Bat (*Corynorhinus townsendii virginanus*) – The Virginia Big-eared bat was federally listed as endangered in 1979 because of habitat loss and increased human disturbance of maternity roosts and hibernacula. These non-migratory bats inhabit limestone caves year-round in karst regions dominated by oak-hickory or beech-maple-hemlock forests. In the winter they hibernate in cool, well-ventilated areas of caves. In early spring, females congregate in maternity colonies in the warmer parts of the caves and give birth to a single pup. Even slight disturbances of these bat populations can cause adults to abandon caves, abandon young, and force bats to use valuable energy reserves needed to survive hibernation. Two small pockets in the Evers East MOA as well as one small pocket in the Evers North MOA have been designated as critical habitat (USFWS 2011).

Red Knot (*Calidris canutus rufa*) – The rufa subspecies of the red knot was federally-listed as threatened in 2015 and state-listed as endangered due to habitat loss, disruption of predator/prey cycles on nesting grounds, and asynchronies in the timing of the birds' annual migratory cycle relative to favorable food and weather conditions. Red Knots nest in Canada's Arctic region in dry, slightly elevated tundra locations and migrate to the Southeast U.S., and parts of South America in the winter. Red knots use key staging and stopover areas to rest and feed. Major stopover areas for foraging along the U.S. Atlantic coast include the Virginia barrier islands and Delaware Bay. Their migration pathway crosses over the Proposed Evers MOA Complex from May through the end of September (USFWS 2015).

3.3.2.5 Eastern Region Forester Sensitive Species

The lists of eastern region forester sensitive species for the Monongahela National Forest, and the George Washington and Jefferson National Forests are presented in Appendix D. The lists of rare species potentially impacted by the aircraft operation in the proposed Evers MOA Complex are also included in Appendix D.

The eastern region forester sensitive species for the Monongahela National Forest include multiple species of mammals (10), birds (14), reptiles (3), amphibians (3), fishes (8), insects (28), crustaceans (6), bivalves (2), gastropods, (1), other invertebrates (13), vascular plants (69), and non-vascular plants (1). Federally-listed wildlife species potentially occurring under the proposed Evers MOA Complex include three bats and one invertebrate.

The eastern region forester sensitive species for the George Washington and Jefferson National Forests include multiple species of fishes (20), amphibians (8), reptiles (3), birds (1), mammals

(9), gastropods (11), mussels (37), spiders (1), amphipods (7), isopods (3), crayfish (1), other invertebrates (26), vascular plants (53), and non-vascular plants (19). State-listed wildlife species potentially occurring under the proposed Evers MOA Complex include three fishes, two amphibians, three birds, three mammals, four invertebrates, and one vascular plant.

3.3.3 Significance Criteria

The Proposed Action would have significant effects on biological resources if it would reduce the distribution or viability of species or habitats of concern. Determination of the significance of potential impacts to biological resources is based on legal protections provided in the Virginia Department of Agriculture and Consumer Services (the Endangered Plant and Insect Species Act of the Code of Virginia); ESA of 1973 (16 U.S.C. §§ 1531-1544, as amended); Migratory Bird Treaty Act of 1918 (16 U.S.C. 703-712 as amended); and BGEPA (16 U.S.C 668-668c, as amended.) The state of West Virginia does not currently have legislation protecting threatened and endangered species. Species listed in the state are those listed federally and are protected by the ESA (WV DNR 2003a).

The Virginia Department of Agriculture and Consumer Services Endangered Plant and Insect Species Act protects and manages endangered and threatened plant and insect species in the Commonwealth of Virginia (VDACS 2019). The federal ESA specifies that effects to biological resources would be considered significant if the Proposed Action or its alternatives would: (1) jeopardize the continued existence of a federally listed threatened or endangered species; or (2) result in the destruction of adverse modification of federally designated critical habitat. The Migratory Bird Treaty Act provides that it is unlawful to take any migratory bird (50 CFR §10.13), or any part, nest, egg of any such bird, unless authorized under a permit issued by the Secretary of the Interior. Take is defined in regulations as: pursue, hunt, shoot, wound, trap, kill, trap, capture, or collect, or attempt to pursue, hunt, shoot, wound, kill, trap, capture, or collect. The BGEPA prohibits anyone, without a permit issued by the Secretary of the Interior, from "taking" bald eagles (pursue, shoot, shoot at, poison, wound, kill, capture, trap, collect, molest, or disturb), including their parts, nests, or eggs. Disturb means to agitate or bother a bald or golden eagle to a degree that causes, or is likely to cause, based on the best scientific information available: (1) injury to an eagle, (2) a decrease in its productivity, or (3) nest abandonment.

3.3.4 Environmental Consequences of the Proposed Action

The Proposed Action would have less than significant adverse effects to biological resources. These effects could result from direct impacts associated with BASH and indirect impacts associated with noise from aircraft overflights. The land cover beneath the proposed airspace is primarily forest and two national forests cover more than half of the land cover. There would be no ground-disturbing activities, no supersonic flight activities, no weapons firing, and no ordnance deployment within the Proposed Evers MOA Complex. No habitat disturbances would result from

the Proposed Action. Short-term effects would be due to increases in aircraft overflight noise during training exercises. These effects would cease and return to existing conditions during periods when aircraft are not periodically flying overhead. Long-term effects would be similar in nature and overall level as the short-term effects. The Proposed Action would not reduce the distribution or viability of species or habitats of concern; jeopardize the continued existence of a federally listed threatened or endangered species; or result in the destruction or adverse modification of federally designated critical habitat. In addition, the Proposed Action would not disturb a bald or golden eagle to a degree that causes, or is likely to cause, injury to an eagle, a decrease in its productivity, or nest abandonment.

A scoping letter and description of the Proposed Action was sent to USFWS, Virginia Field Office and West Virginia field Office, in which ANG requested assistance in identifying any potential issues related to the proposal, and concurrence for "no effect" upon federally-listed species. The USFWS coordination letters are provided in Appendix A. Based on the analysis and regulatory coordination contained in this EA, the Proposed Action would not reduce the distribution or viability of species or habitats of concern or violate biological resources laws or regulations.

3.3.4.1 Noise Effects on Wildlife

The noise analysis conducted for the Proposed Action (Section 3.2) indicated that the overall noise levels from aircraft would exceed existing levels in some areas but would not exceed 65 dBA DNL and would be compatible with all land uses. Noises from individual overflights would generate distinct acoustical events; maximum sound level associated with individual overflights could exceed 75 dBA L_{max} . As the air operations would be distributed throughout the proposed Evers MOA Complex, noise from individual overflights would occur a small percentage of the time. It is possible that some locations could experience these events more often; however, events would be offset with a one-to-one reduction in overflights at other locations. It should be noted that the floor of 1,000 ft AGL is proposed only for the Evers East MOA and the Evers Low MOA; the range of noise would be 42.9 to 47.2 dBA DNL. The remaining MOAs have a proposed floor of 11,000 ft MSL. Noise generated from overflights at this altitude would be approximately 43.0 dBA DNL and 44 L_{dnmr} , considerably lower than the range of noise from aircraft flying in the Evers East and Low MOAs.

Due to the nature of the proposed expansion, overall noise levels from overhead flights are estimated to decrease in some areas. The expansion of the airspace combined with the currently enacted number of flight hours would result in current noise levels spread over a larger area, effectively increasing noise levels in the new proposed Evers MOAs, but decreasing noise levels in the existing Evers MOA. The most significant decrease in noise levels would be in the proposed Evers Center MOA (under existing MOA) which would see a reduction in noise levels by 7.8 dBA DNL (i.e., average annual) and 12.2 dBA L_{dnmr} (average busiest month) (Section 3.2).

Noise effects on wildlife can be classified as hearing, masking, physiological, or behavioral (Dufour 1980). Wildlife could habituate to repeated exposure to aircraft noise; however, habituation (i.e., the diminishing of a physiological or emotional response to a frequently repeated stimulus) seems unlikely given the widely dispersed nature of aircraft operations and the infrequency of the activities. The potential noise impacts on wildlife from such events would be limited to startle (behavioral) responses to the sporadic noise events with a subsequent return to normal behavior (Dufour 1980).

There are two bald eagle nest locations under each of the proposed Evers Low MOA and Evers East MOA (Figure 3-18). The noise level increase from the Proposed Action above the nest locations would be 5.2 dBA DNL above the estimated background noise level of 42 dBA DNL (see Table 3-11). Avoidance of low-level flights to the maximum extent practicable over noise-sensitive areas such as the eagle nest locations would be emphasized by 113 WG to all flying units during the flight planning stage so as not to appreciably increase the noise environment and avoid the potential for nest disturbance.

There are three bald eagle nest locations under each of the proposed Evers North, Evers Center, and Evers South MOAs. The aircraft operations in these MOAs would be more than 5,000 ft AGL above the nest locations (i.e., the existing number of ft above MSL elevation under the proposed North, Center, and South MOAs would result in flight operations being at least 5,000 ft AGL for a floor altitude of 11,000 ft above MSL) and the noise level increase from the Proposed Action would be 0.9 to 1.0 dBA DNL above the estimated background noise level of 42 dBA DNL (see Table 3-11). Therefore, the Proposed Action would not affect bald eagle nests in these MOAs.

Numerous studies have been conducted to evaluate the impact of aircraft noise and sudden visual appearance of aircraft on wildlife (Dufour 1980). Studies of the noise effects on wildlife have resulted in a wide range of behavioral response ranging from immediate fright response to no visible reaction. Some species appear to be influenced more by sight than by sound of low-flying jet aircraft. Most effects reported in noise-wildlife studies were temporary with no acute (i.e., sudden) effects on reproduction, mortality, or survivorship.

Based on the sporadic and infrequent change in sound level from baseline and the predicted wildlife startle response (Dufour 1980), the potential for noise disturbance from aircraft operations would have less than significant effects on biological resources.

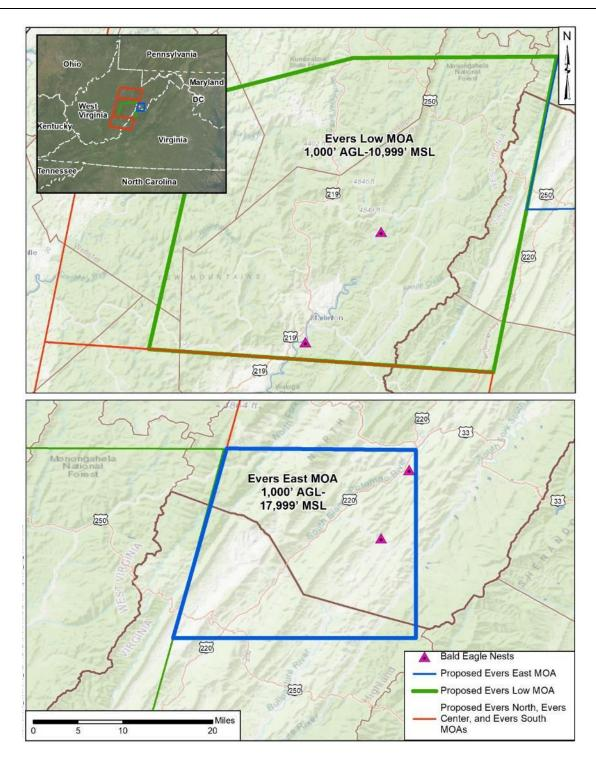


Figure 3-18. Bald Eagle Nest Locations – Evers Low and Evers East MOAs

3.3.4.2 Threatened and Endangered Species

The Proposed Action would have less than significant effects on the federal and state listed species known or expected to occur in the area underlying the Proposed Evers MOA Complex. Due to the fact that no infrastructure changes, no ground-disturbing activities, no supersonic flight activities, no release of chaff and flare, no weapons firing, and no ordnance deployment would occur, no effects to ground-dwelling wildlife (i.e., reptiles, amphibians, fish, and invertebrates) or their associated habitats would result from implementation of the Proposed Action. In addition, water resources (i.e., wetlands, floodplains, surface waters, groundwater, or wild and scenic rivers) were dismissed from detailed analysis for the same reason. All four species of threatened or endangered bats that are found in the region of the Proposed Evers MOA Complex spend the majority of their lives in caves or forests. Some species of bat migrate or hunt at altitudes of 1,100 ft AGL (Peurach 2009), however the known species that do this do not include the threatened and endangered bat species discussed in this EA. Bats are nocturnal animals; therefore, since operations will be nearly always during daylight, contact between bats and aircraft will be unlikely. Therefore, the Proposed Action would have less than significant effect on the bats or their habitats. The migratory path of the red knot, which is federally-listed as threatened and state-listed as endangered, passes over the proposed Evers MOA Complex. However, no preferred nesting or foraging habitat exists beneath the airspace, so it is unlikely that red knots would stop while passing through the region. Potential effects on threatened or endangered species would be limited to noise disturbance and startle response of transient species.

Low-level overflight avoidance of sensitive areas such as wildlife management areas would be emphasized in flight planning to all flying units in the Proposed Evers MOA Complex. Based on the sporadic and infrequent change in sound level form baseline and the predicted wildlife startle response (Dufour 1980), the potential for noise disturbance from aircraft operations would have less than significant effects on threatened or endangered species.

3.3.4.3 Bird-Aircraft Strike Hazard

The Proposed Action would have less than significant effects on bird strike risk. Radar studies have demonstrated that most bird migrations occur under 3,000 ft AGL and for most small birds the preferred altitude is between 500 and 1,000 feet AGL during migration (Lincoln et al. 1998), which is below the floor of 1,000 feet AGL set forth in the Proposed Action. The calculated number of bird strikes for the existing MOA, based on the number of training hours in the low-level airspace and using the USAF-wide BASH rates for individual aircraft types, indicated that the bird strike potential is comparable to USAF-wide rates. Table 3-18 outlines the rate of potential bird strikes based on USAF-wide BASH rates for operations under the Proposed Action. Rates reflect the air operations in the existing Evers MOA and are differentiated based on altitude blocks. In the low-level airspace, there would be an incremental decrease in the rate of bird strikes from 58 to 44

BASH events every 100 years, or a decrease to one event every two years. Overall, bird strike rates would remain small and comparable to USAF-wide rates. These effects would be negligible.

Table 3	-18. Bird Strik	ke Rates - Pro	posed Action	n
Altitude Block	Low Level (1,000- 11,000)	Mid-Level (11,000- 18,000)	High- Level (>FL180)	Total
			Tra	ining Hours
Existing	99	147	0	246
Proposed	75	179	112	366
Change	-24	33	112	121
		Strike	s Per 100,000 F	Iying Hours
	589.6	5.7	3.0	598
	Total	Number of Bird	Strikes per Hu	ndred Years
Existing	58	1	0	59
Proposed	44	1	0	46
Change	-14	0	0	-13
Source: USAE 2019	b			

Source: USAF 2019b.

In addition to bird strikes, there is potential for bat-aircraft strikes given the nature of some bat species to fly at high altitudes. The number of bat strikes peaks during the spring and fall migration months when the mammals are most active with the majority of collisions in the U.S. occurring at night between the hours of 1900 and 0200. A study that looked at 147 recorded bat strikes concluded that 36 percent occurred above 984 ft AGL and the average altitude of bat-aircraft strike occurrence was approximately 1,132 feet AGL (Peurach 2009). Given that the proposed airspace extends from 1,000 ft AGL to 17,999 ft MSL, most flight operations would take place above the average range of 1,132 ft AGL, thereby reducing the potential for bat/aircraft strikes. There are four threatened or endangered species of bats located in the region of the Evers MOA Complex, but none are recognized as species commonly found involved in bat-aircraft strikes. However, it should be noted that only 49 percent of bats in USAF reported bat-strikes have been identified to the species level (Peurach 2009).

The analysis indicates that the environmental impact as well as safety impact are minimal. By implementing a BASH plan with an AHAS and BAM, pilots in the Evers MOA Complex could effectively plan flights that reduce the potential for bird and wildlife strikes to less than significant levels.

3.3.4.4 Eastern Region Forester Sensitive Species

The Proposed Action would have less than significant effects on the eastern region forester sensitive species known or expected to occur in the area underlying the Proposed Evers MOA Complex. Negligible effects to ground-dwelling wildlife (i.e., small mammals, reptiles, amphibians, fish, and invertebrates), plants, or their associated habitats would result from implementation of the Proposed Action because the calculated mishap potential (Table 3-7) is low

(approximately 1 mishap every 100 years), and no infrastructure changes, no ground-disturbing activities, no release of chaff and flare, no weapons firing, and no ordnance deployment would occur under the Proposed Action. The potential for adverse effects on birds and bats would be negligible because the calculated bird/wildlife strike hazard under the Proposed Action would be low (approximately 1 event every 2 years). These effects would be less than significant, as they would not reduce the distribution or viability of species or habitats of concern.

3.3.5 No Action Alternative

Selecting the No Action Alternative would result in no new or changed effects on biological resources. The modification and expansion of the Evers MOA Complex would not occur. Habitat conditions would remain unchanged when compared to existing conditions.

3.4 CULTURAL RESOURCES

3.4.1 Definition of Resource

Cultural resources are physical evidence of past human activities and may take the form of a site, object, structure, or natural feature such as a landscape that defines communities and links them to their surroundings. The area of potential effects (APE) for cultural resource considerations encompasses the area beneath the existing and proposed MOAs within the Evers MOA Complex.

The NRHP is a listing maintained by the federal government of prehistoric, historic, and cultural buildings, structures, sites, districts, and objects that are considered significant at a national, state, or local level. Listed resources can have significance in the areas of history, archaeology, architecture, engineering, or culture. Cultural resources listed in the NRHP, or determined eligible for listing, have been documented and evaluated according to uniform standards, found in 36 CFR §60.4, and have been found to meet criteria of significance and integrity. Cultural resources that meet the criteria for listing on the NRHP, regardless of age, are called *historic properties*. Resources that have undetermined NRHP eligibility are treated as historic properties until a determination otherwise is made.

Several federal laws, regulations, and EOs address cultural resources and federal responsibilities regarding them. Foremost among these statutory provisions, and most relevant to the current analysis, is the NHPA (54 U.S.C. 300101 et seq.). Section 106 of the NHPA requires federal agencies to consider the effect of their undertakings on historic properties. The Advisory Council on Historic Preservation regulations that implement Section 106 (36 CFR Part 800) describe the process for identifying and evaluating historic properties; assessing effects of federal actions on historic properties; and consulting to avoid, minimize, or mitigate any adverse effects.

As a federal agency, DOD has a trust responsibility to American Indian Tribes (Tribes) to protect tribal cultural resources and to consult with Tribes on a government-to-government basis regarding

those resources. Section 101(d)(6) of the NHPA mandates that federal agencies consult with Tribes and other Native American groups who either historically occupied the project area or may attach religious or cultural significance to historic properties in the region. The NEPA implementing regulations link to the NHPA, as well as to the American Indian Religious Freedom Act (42 U.S.C. 1996), EO 13007 Indian Sacred Sites (61 Federal Register [FR] 26771), EO 13175 Consultation and Coordination with Indian Tribal Governments (65 FR 67249), and the Executive Memorandum on Government-to-Government Relations with Native American Tribal Governments (59 FR 22951). These requirements call on agencies to consult with American Indian tribal leaders and others knowledgeable about cultural resources important to them.

3.4.2 Affected Environment

The cultural and historical setting, national- and state-listed historic sites, and tribally-significant cultural resources within the region of influence are discussed below.

3.4.2.1 Cultural and Historical Setting

The following provides a broad overview of the culture history of the region beneath the existing and proposed Evers MOA Complex (EReferenceDesk 2019a-d). The first known inhabitants in the region were the Paleo-Indians, early hunters and gatherers who arrived sometime before 11,000 B.C. In the Appalachian region, the mountain slopes were bare and tundra-like. The first people lived in small family units or bands. These extended families moved seasonally throughout a broad territory to hunt and forage.

When Europeans arrived in the early 17th century, they found a flourishing population of Native peoples. The Piedmont of Virginia was inhabited by two Siouan confederacies, the Monacan and Mannahoac. Organized tribes such as a Delaware and Shawnee had moved into West Virginia, and the powerful Iroquois Confederacy – an alliance of five Iroquois-speaking nations (Mohawk, Oneida, Onondaga, Cayuga, and Seneca) – began exerting its influence on the region. Once the Europeans arrived, the Native peoples found themselves in competition for land and resources (EReferenceDesk 2019a-d).

West Virginia became the 35th state in the Union on June 20, 1863. After the Civil War ended, the railroads expanded throughout West Virginia, lumber and coal production increased dramatically, and new industries such as chemical, glass, and steel manufacturing moved into the state to use the huge amounts of natural gas produced there. Despite reforms to develop safer working conditions and address other problems experienced by industry laborers, many workers left West Virginia from the 1940s to the 1970s in search of better economic conditions. The 1980s and beyond have seen renewed population growth due to increased retirement to West Virginia, spurred by a wealth of natural resources (EReferenceDesk 2019a-d).

3.4.2.2 National and State Listed Historic Sites

The NRHP was searched to identify historic properties located under the Evers MOA Complex (NPS 2019a and 2019b). There are 126 properties beneath the Evers MOA Complex – 97 in West Virginia and 29 in Virginia (Tables 3-19 and 3-20). Seven of the historic properties within the APE are National Historic Landmarks; two in Virginia and five in West Virginia (NPS 2019c; Tables 3-19 and 3-20). *Preparers Note:* The NGB is currently working with the WV State Historic Preservation Office and the VA Department of Historic Resources to develop a list of cultural resources located beneath the Evers MOA Complex that have been recorded but have not been listed on the NRHP. The list will be provided in the Final EA and can be provided upon request. Because the WV and VA SHPOs have already concurred that there would be no adverse effect to historic properties from the proposed action, the addition of these resources is informational only and not expected to change the results of the analysis in this EA.

Historic Property Name by MOA	Location
Evers North MOA	
Bernard E. Wilmouth House	Bellington, Barbour County
Carrolton Covered Bridge	Carrolton, Barbour County
Upper Glady School	Crawford, Lewis County
Walkersville Covered Bridge	Walkersville, Lewis County
Annamede	Walkersville, Lewis County
Beverly Historic District (boundary increase)	Beverly, Randolph County
Blackman-Bosworth Store	Beverly, Randolph County
Beverly Historic District	Beverly, Randolph County
Butcher Hill Historic District	Beverly, Randolph County
Rich Mountain Battlefield	Beverly, Randolph County
Tygart Valley Homesteads Historic District (also in Evers Center MOA)	Dailey, Randolph County
Gov. H. Guy Kump House	Elkins, Randolph County
Elkins Milling Company	Elkins, Randolph County
Wees Historic District	Elkins, Randolph County
Scott Hill	Elkins, Randolph County
First Ward School	Elkins, Randolph County
Riverside School	Elkins, Randolph County
Graceland **	Elkins, Randolph County
Albert and Liberal Arts Halls	Elkins, Randolph County
Pinecrest	Elkins, Randolph County
Randolph County Courthouse and Jail	Elkins, Randolph County
Senator Stephen Benton Elkins House **	Elkins, Randolph County
Taylor-Condry House	Elkins, Randolph County
Davis Memorial Presbyterian Church	Elkins, Randolph County
West Virginia Children's Home	Elkins, Randolph County
Downtown Elkins Historic District	Elkins, Randolph County
Davis and Elkins Historic District **	Elkins, Randolph County
Warfield-Dye Residence	Elkins, Randolph County
Baldwin – Chandlee Supply Company – Valley Supply Company	Elkins, Randolph County
Dr. John C. Irons House	Elkins, Randolph County
Glady Presbyterian Church and Manse	Glady, Randolph County
Day-Vandevander Mill	Harmon, Randolph County
Fred A. Perly House	Jenningston, Randolph County
Middle Mountain Cabins	Wymer, Randolph County

Table 3-19. NRHP-Listed Properties in West Virginia Beneath the Evers MOA C

Historic Property Name by MOA	Location
Tucker County Bank Building	Parsons, Tucker County
Tucker County Courthouse and Jail	Parsons, Tucker County
Western Maryland Depot	Parsons, Tucker County
Fidler's Mill	Arlington, Upshur County
Downtown Buckhannon Historic District	Buckhannon, Upshur County
Buckhannon Central Residential Historic District	Buckhannon, Upshur County
Agnes Howard Hall	Buckhannon, Upshur County
Southern Methodist Church Building	Buckhannon, Upshur County
William Post Mansion	Buckhannon, Upshur County
French Creek Presbyterian Church	French Creek, Upshur County
Evers Center MOA	Tenen creek, opsnur county
Downtown Richwood Historic District	Richwood, Nicholas County
Helvetia	Helvetia, Randolph County
Fort Marrow	Huttonsville, Randolph County
E. E. Hutton House	Huttonsville, Randolph County
Tygarts Valley Church	Huttonsville, Randolph County
Cheat Summit Fort	Huttonsville, Randolph County
See-Ward House	Mill Creek, Randolph County
Laurel Run Rockshelter	Coe, Webster County
Camp Caesar	Cowen, Webster County
New Deal Resources in Holly River State Park Historic District	Hacker Valley, Webster County
Craig Run East Fork Rockshelter	Mills Mountain, Webster County
Mollohan Mill	Replete, Webster County
Morton House	Webster Springs, Webster County
Lowther Store Evers Center and Low M	Wheeler, Webster County
Camp Alleghany	Bartow, Pocahontas County
Camp Bartow Historic District	Bartow, Pocahontas County
Cass Scenic Railroad	Cass, Pocahontas County
Cass Historic District	Cass, Pocahontas County
Reber Radio Telescope **	Green Bank, Pocahontas County
GW Jeep Site	Green Bank, Pocahontas County
Huntersville Presbyterian Church	Huntersville, Pocahontas County
IOOF Lodge Building	Marlinton, Pocahontas County
Marlinton Opera House	Marlinton, Pocahontas County
Frank and Anna Hunter House	Marlinton, Pocahontas County
Pocahontas Times Print Shop	Marlinton, Pocahontas County
Marlinton Chesapeake and Ohio Railroad Station	Marlinton, Pocahontas County
Pocahontas County Courthouse and Jail	Marlinton, Pocahontas County
Evers East MOA	Franklin, Pendleton County
McCoy House Franklin Historic District	Franklin, Pendleton County
McCoy Mill	Franklin, Pendleton County
Evers South MOA	
Blue Bend Forest Camp	Alvon, Greenbrier County
Hopkins Mountain Historic District	Alvon, Greenbrier County
Blue Sulphur Springs Pavilion	Blue Sulphur Springs, Greenbrier County
Homeplace	Frankford, Greenbrier County
Tuolovillor Toyoro	Lewisburg, Greenbrier County
Tuckwiller Tavern	
Alexander W. Arbuckle, I House	Lewisburg, Greenbrier County
Alexander W. Arbuckle, I House Morlunda	Lewisburg, Greenbrier County Lewisburg, Greenbrier County
Alexander W. Arbuckle, I House Morlunda Lewisburg Historic District	Lewisburg, Greenbrier County Lewisburg, Greenbrier County Lewisburg, Greenbrier County
Alexander W. Arbuckle, I House Morlunda Lewisburg Historic District Herns Mill Covered Bridge	Lewisburg, Greenbrier County Lewisburg, Greenbrier County Lewisburg, Greenbrier County Lewisburg, Greenbrier County
Alexander W. Arbuckle, I House Morlunda Lewisburg Historic District Herns Mill Covered Bridge Deitz Farm	Lewisburg, Greenbrier County Lewisburg, Greenbrier County Lewisburg, Greenbrier County Lewisburg, Greenbrier County Meadow Bluff, Greenbrier County
Alexander W. Arbuckle, I House Morlunda Lewisburg Historic District Herns Mill Covered Bridge Deitz Farm Edgefield	Lewisburg, Greenbrier County Lewisburg, Greenbrier County Lewisburg, Greenbrier County Lewisburg, Greenbrier County Meadow Bluff, Greenbrier County Renick, Greenbrier County
Alexander W. Arbuckle, I House Morlunda Lewisburg Historic District Herns Mill Covered Bridge Deitz Farm Edgefield Renick Farm	Lewisburg, Greenbrier County Lewisburg, Greenbrier County Lewisburg, Greenbrier County Lewisburg, Greenbrier County Meadow Bluff, Greenbrier County Renick, Greenbrier County Renick, Greenbrier County
Alexander W. Arbuckle, I House Morlunda Lewisburg Historic District Herns Mill Covered Bridge Deitz Farm Edgefield Renick Farm Sam Black Church	Lewisburg, Greenbrier County Lewisburg, Greenbrier County Lewisburg, Greenbrier County Lewisburg, Greenbrier County Meadow Bluff, Greenbrier County Renick, Greenbrier County Renick, Greenbrier County Smoot, Greenbrier County
Alexander W. Arbuckle, I House Morlunda Lewisburg Historic District Herns Mill Covered Bridge Deitz Farm Edgefield Renick Farm	Lewisburg, Greenbrier County Lewisburg, Greenbrier County Lewisburg, Greenbrier County Lewisburg, Greenbrier County Meadow Bluff, Greenbrier County Renick, Greenbrier County Renick, Greenbrier County Smoot, Greenbrier County White Sulphur Springs, Greenbrier
Alexander W. Arbuckle, I House Morlunda Lewisburg Historic District Herns Mill Covered Bridge Deitz Farm Edgefield Renick Farm Sam Black Church	Lewisburg, Greenbrier County Lewisburg, Greenbrier County Lewisburg, Greenbrier County Lewisburg, Greenbrier County Meadow Bluff, Greenbrier County Renick, Greenbrier County Renick, Greenbrier County Smoot, Greenbrier County

Historic Property Name by MOA	Location
Richard Beard House	Hillsboro, Pocahontas County
Pearl Buck House	Hillsboro, Pocahontas County
Locust Creek Covered Bridge	Hillsboro, Pocahontas County
New Deal Resources in Watoga State Park Historic District	Marlinton, Pocahontas County
Droop Mountain Battlefield	Marlinton, Pocahontas County
McNeel Mill	Mill Point, Pocahontas County
Pleasant Green Methodist Episcopal Church	Seebert, Pocahontas County
Seebert Lane Colored School	Seebert, Pocahontas County

Note: ** denotes a property also listed as a National Historic Landmark Source: NPS 2019a; NPS 2019c

Table 3-20. NRHP-Listed Properties in Virginia Beneath the Evers MOA Complex

Historic Property Name by MOA	Location	
Evers North MOA		
None		
Evers Center MOA		
None		
Evers Center and Low M	OAs	
None		
Evers East MOA		
Monterey High School	Monterey, Highland County	
C. P. Jones House and Law Office	Monterey, Highland County	
Monterey Hotel	Monterey, Highland County	
Evers South MOA		
Humpback Bridge **	Callaghan, Alleghany County	
Wood Hall	Callaghan, Alleghany County	
Jefferson School	Clifton Forge, Alleghany County	
Clifton Forge Historic District	Clifton Forge, Alleghany County	
Clifton Forge Commercial Historic District Clifton Forge Commercial Historic District (boundary increase)	Clifton Forge, Alleghany County Clifton Forge, Alleghany County	
Persinger House	Covington, Alleghany County	
Luke Mountain Historic District	Covington, Alleghany County	
Rosedale Historic District	Covington, Alleghany County	
Covington Historic District	Covington, Alleghany County	
Oakland Grove Presbyterian Church	Selma, Alleghany County	
Hidden Valley	Bacova, Bath County	
Mustoe House	Hot Springs, Bath County	
The Yard	Hot Springs, Bath County	
Garth Newel	Hot Springs, Bath County	
Barton Lodge	Hot Springs, Bath County	
Switchback School	Hot Springs, Bath County	
Ashwood School	Hot Springs, Bath County	
The Homestead **	Hot Springs, Bath County	
Homestead Dairy Barns	Warm Springs, Bath County	
Oakley Farm	Warm Springs, Bath County	
Three Hills	Warm Springs, Bath County	
John Wesley Methodist Episcopal Church and Cemetery	Warm Springs, Bath County	
Warm Springs Bathhouses	Warm Springs, Bath County	
Hidden Valley Rockshelter	Warm Springs, Bath County	
Warm Springs Mill	Warm Springs, Bath County	

Note: ** denotes a property also listed as a National Historic Landmark Source: NPS 2019b; NPS 2019c

3.4.2.3 Tribally-Significant Cultural Resources

No Indian reservations are beneath the proposed Evers MOA Complex, and no tribes are known to have tribal lands beneath the MOAs (USGS 2019a and 2019b). The area beneath the proposed Evers MOA Complex was historically occupied at various times by the Shawnee, Iroquois, Delaware, Monacan, Meherrin, Susquehanna, Mannahoac, Moneton, Conoy, Honniasont, Tutelo, and Saponi tribes. Tribal consultation has been initiated by the ANG with the following tribes to determine the presence of tribally-significant cultural resources or concerns the tribes may have regarding the Proposed Action (see Appendix A, *Agency Coordination*).

- Chickahominy Indian Tribe
- Chickahominy Indians Eastern Division
- Delaware Tribe
- Delaware Nation
- Cherokee Nation
- Monacan Indian Nation
- Nansemond Indian Tribe

- Rappahannock Tribe
- Seneca Nation of Indians
- Seneca-Cayuga Nation
- Tuscarora Nation United Keetoowah Band of Cherokee Indians
- Upper Mattaponi Indian Tribe

3.4.3 Significance Criteria

The Proposed Action would have significant effects to cultural resources if: (1) it resulted in impacts to an historic property that meets one or more of the Section 106 Criteria of Adverse Effects (36 CFR §800.5), or (2) a tribe determines that a culturally significant place or property would be adversely affected. The Proposed Action would not include construction, demolition, ground disturbance, renovation, infrastructure upgrades, chaff or flares, weapons firing, ordnance deployment, or supersonic aircraft operations. As such, the Proposed Action would not have the potential to impact archaeological resources.

Section 106 regulations provide specific criteria for identifying effects on historic properties, including:

- Physical destruction of or damage to all or part of a property;
- Physical alteration of a property;
- Removal of a property from its historic location;
- Change in the character of a property's use or of physical features within a property's setting that contribute to its historic significance;
- Introduction of visual, atmospheric, or auditory elements that diminish the integrity of a property's significant historic features;

- Neglect of a property which causes its deterioration, except where such neglect and deterioration are recognized qualities of a property of religious and cultural significance; or
- Transfer, lease, or sale of property out of federal ownership or control without adequate and legally enforceable restrictions or conditions to ensure long-term preservation of a property's historic significance (36 CFR §800.5[a][2]).

As stated above, noise may adversely affect cultural resources. Implementation of aircraft operations under the Proposed Action would expose cultural resources and their settings to short-term increases in sound levels from low- and mid-altitude aircraft overflights. Low-altitude overflights would be added to the areas underlying the Evers Low and East MOAs. Mid-altitude overflights would be added to the Evers North, Central, South, and East MOAs.

Noise from low-altitude aircraft overflights can cause buildings under their flight path to vibrate, which the occupants experience as shaking of the structure and rattling of the windows. Based on experimental data and models, noise and vibrations from subsonic aircraft overflights do not cause structural damage to buildings. Under the Proposed Action, individual low-altitude and mid-altitude overflights within the SUA complex would not be supersonic and would not generate sonic booms above 140 dB; therefore, there would be no potential for damage to structures.

The analysis of the potential impacts of the Proposed Action to historic property settings from lowaltitude and mid-altitude overflights is based on the noise assessment presented in Section 3.2. Changes in the overall noise environment and individual overflights would have no adverse effect on historic properties (see Section 3.2.4).

3.4.4 Environmental Consequences of the Proposed Action

The Proposed Action would introduce additional noise to historic properties located within the APE, but would not compromise those attributes which make the properties eligible for listing in the NRHP. The Proposed Action would not include construction, demolition, ground disturbance, renovation, infrastructure upgrades, chaff or flares, weapons firing, ordnance deployment, or supersonic aircraft operations. As such, the Proposed Action would have no potential to impact archaeological resources.

Section 106 consultation with the West Virginia State Historic Preservation Officer (SHPO) and Virginia SHPO was conducted to determine if historic properties eligible for or listing in the NRHP would be adversely affected by the proposed undertaking. The Virginia and West Virginia SHPO concurred that the Proposed Action would have no adverse effect on historic properties and that no further consultation is necessary. (see Appendix A, *Agency Coordination*).

3.4.4.1 Tribal Concerns

NGB invited 13 Tribal Nations to consult on the Proposed Action through a letter dated 13 June 2019. Tribal coordination was done through certified mail; follow-up phone calls to tribal recipients were conducted at 2 weeks and at 2 months after receipt verification to ask if there are any questions or concerns regarding the Proposed Action. Eight of the 13 Nations responded that they have no concerns with the project as described. The five remaining Nations did not comment or respond (see Appendix A, *Agency Coordination*).

3.4.5 No Action Alternative

The No Action Alternative would have no adverse effect to cultural resources. Cultural resources would remain unchanged when compared to existing conditions.

3.5 LAND USE

3.5.1 Definition of Resource

"Land use" is the term used to describe the human use of land. It represents the economic and cultural activities (e.g., agricultural, residential, industrial, mining, and recreational uses) that are practiced at a given place. Public and private lands frequently represent very different uses. For example, urban development seldom occurs on publicly owned lands (e.g., parks, wilderness areas), while privately owned lands are infrequently protected for wilderness uses.

Land use differs from land cover in that some uses are not always physically obvious (e.g., land used for producing timber but not harvested for many years and forested land designated as wilderness will both appear as forest-covered, but they have different uses). Natural land use categories include state and national forests, state and national parks, wilderness areas, and other similar areas. Human-modified land categories include recreation areas, agricultural areas, research areas, pipelines and powerlines, airports and private airstrips, and other areas developed from natural land cover conditions. Sensitive land use includes those uses intended to preserve natural or cultural resources, contain recreational opportunities and public access, or provide for the management of public lands.

3.5.2 Affected Environment

Almost 90 percent of the land use/land cover under the proposed Evers MOA Complex is forestland (see Figure 3-16). Most of the proposed Evers MOA Complex is in West Virginia. Chapter 8A of the West Virginia Code provides for county planning commissions to develop comprehensive plans for land development and zoning ordinances. The remainder of the proposed Evers MOA Complex is in Virginia. The Code of Virginia mandates that jurisdictions prepare and regularly update a comprehensive plan for the development of their communities. The counties or planning regions under the proposed Evers MOA Complex have comprehensive plans that include

land use planning at the local and state levels⁴. The existing land uses common in the comprehensive plans are primarily forestry and agriculture. Steep terrain and the high proportion of public ownership restrict the land area feasible for development. The common vision outlined in the comprehensive plans is for a sustainable, rural environment and effective growth management. The population density for most of the area under the proposed Evers MOA Complex is less than 25 people per SM (see Figure 3-10).

The Wilderness Act of 1964, Public Law 88-577 (16 U.S.C. 1131-1136) established the National Wilderness Preservation System. The U.S. Congress directed that designated wilderness areas "shall be administered for the use and enjoyment of the American people in such manner as will leave them unimpaired for future use and enjoyment as wilderness, and so as to provide for the protection of these areas, the preservation of their wilderness character, and for the gathering and dissemination of information regarding their use and enjoyment as wilderness." Official wilderness has the highest form of protection of any federal wildland. Except as specifically provided for in the Act, and subject to existing private rights, there shall be no commercial enterprise and no permanent road within any designated wilderness area and, except as necessary to meet minimum requirements for the administration of the area for the purpose of the Act (including measures required in emergencies involving health and safety of persons within the area), there shall be no temporary road, no use of motor vehicles, motorized equipment, or motorboats, no landing of aircraft, no other form of mechanical transport, and no structure or installation within any such areas⁵.

The national forests and wilderness areas beneath the proposed Evers MOA Complex are under federal jurisdiction by the U.S. Forest Service. The shared vision and common goals include efforts to improve and maintain recreation areas, improve watersheds, care for wilderness areas, and achieve sustainable stewardship of national forests⁶. These plans and policies determine the type and extent of land use allowable in specific areas and protect specially designated areas. There are no wind development projects, designated wild and scenic rivers, national historic trails, national recreation areas, Indian reservations, or tribal lands (see Section 3.4.2.3) under the proposed Evers MOA Complex. No appreciably different planned/future land use changes are expected.

3.5.2.1 Evers East and Evers Low MOAs

The human modified land uses under the proposed MOAs include 130 bridges, seven dams, eight state recreation areas, one ski resort, 93 oil/gas wells, and 66,557 acres of pasture/hay agricultural areas. The natural land uses under the proposed MOAS include 1,104,780 acres of national forest,

⁴Alleghany County (2019), Bath County (2014), Greenbrier County (2014), Harrison County (2016), Lewis County (2013), Planning and Development Council (2016), West Virginia University (2019)

⁵ https://www.justice.gov/enrd/wilderness-act-1964

⁶ USDA Forest Service (2011), USDA Forest Service (2014)

47,337 acres of state parks/forest, and one wilderness area. There are four private airports beneath the proposed Evers Low and Evers East MOAs (see Figure 3-8). Three of the airports are beneath the existing Evers MOA. (refer to Section 3.1, Airspace Management). Figure 3-19 shows land use features under the proposed MOAs.

The 47,815-acre Cranberry Wilderness in the Monongahela National Forest is part of the National Wilderness Preservation System and is the largest in the Eastern U.S. It is under the proposed Evers Low MOA. The area includes the entire drainage of the Middle Fork of the Williams and the North Fork of the Cranberry rivers. Elevations range from 2,400 ft to 4,600 ft above MSL.

3.5.2.2 Evers North, Center, and South MOAs

The human modified land uses under the proposed MOAs include 666 bridges, 24 dams, 35 state recreation areas, one ski resort, 9,383 oil/gas wells, 265 miles of gas pipelines, and 177,740 acres of pasture/hay agricultural areas. The natural land uses under the proposed MOAS include 3,359,452 acres of national forest, 196,866 acres of state parks/forest, and four wilderness areas. There are eight public and private airports beneath the proposed Evers North, Center, and South MOAs (see Figure 3-8). Figures 3-20 and 3-21 show land use features under the proposed MOAs.

The four wilderness areas in the Monongahela National Forest under the proposed MOAs are part of the National Wilderness Preservation System. The 20,698-acre Otter Creek Wilderness is under the proposed Evers North MOA. It lies in a bowl formed by Shavers Mountain and McGowan Mountain. Elevations range from 1,800 ft to 3,900 ft above MSL. The 11,839-acre Laurel Fork North Wilderness is under the proposed Evers North and Center MOAs. It is characterized by a narrow valley floor with regularly dissected slopes and long narrow ridges. Elevations range from 2,900 ft to 3,700 ft above MSL. The 6,030-acre Spice Run Wilderness Area is under the proposed Evers South MOA. Elevations range from 2,000 ft to 2,800 ft above MSL. The 5,144-acre Big Draft Wilderness is also under the proposed Evers South MOA. It is characterized by long ridges with narrow summits and mountain slopes. Elevations range from 1,800 ft to 3,100 ft above MSL.

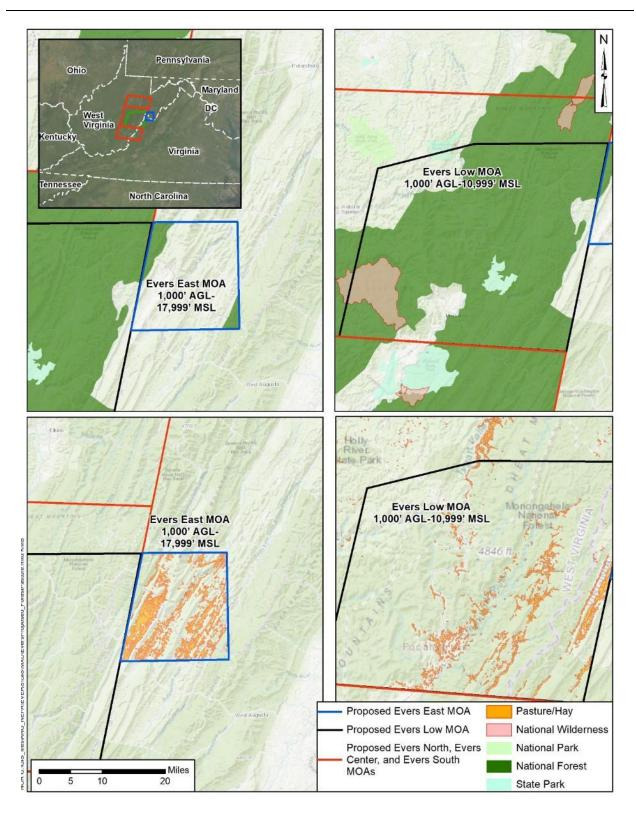


Figure 3-19. Land Use Features – Evers Low and Evers East MOAs

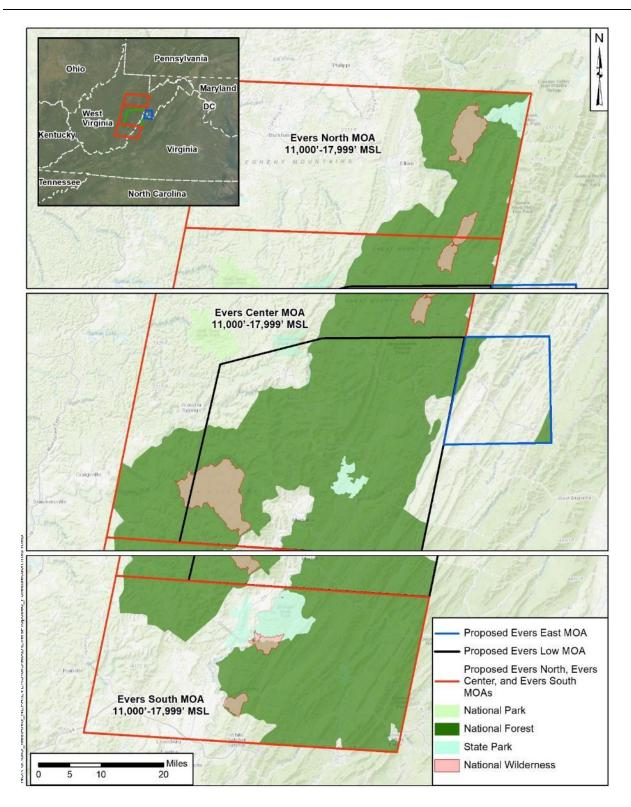


Figure 3-20. Forest Land Use Features – Evers North, Center, and South MOAs

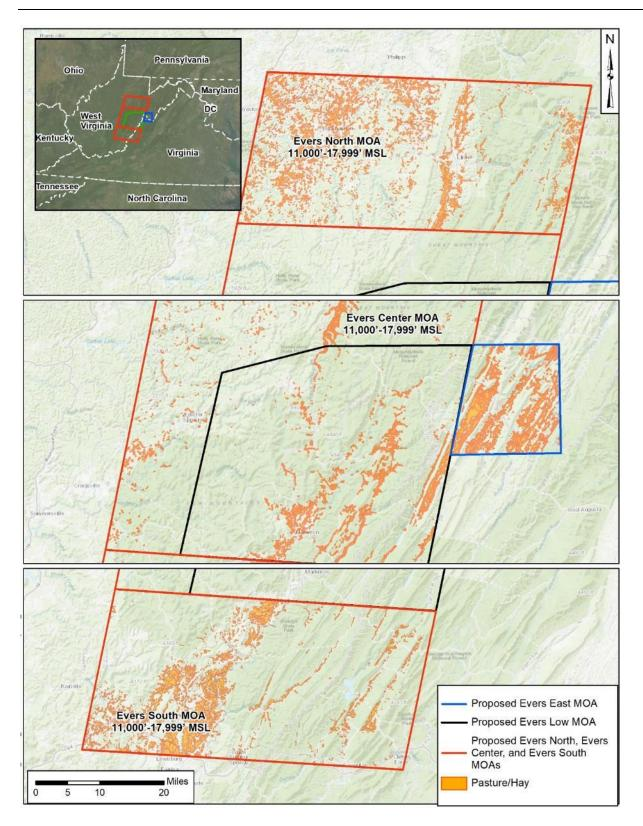


Figure 3-21. Pasture Land Use Features – Evers North, Center, and South MOAs

3.5.3 Significance Criteria

The Proposed Action would have significant effects on land use if the Proposed Action would: 1) be inconsistent with applicable land use plans or policies; 2) preclude an existing land use; 3) preclude continued use of an area; or 4) be incompatible with adjacent or vicinity land use to the extent that public health or safety is endangered. The analysis of environmental effects includes assessment of the regulatory setting for existing land uses and spatial analysis of land uses.

In accordance with FAA Order 1050.1, a land use impact would occur if a noise level over a land use was greater than the compatible noise levels associated with a range of land use activities presented in FAA Order 1050.1. For FAA purposes, a significant impact would occur if noise levels increased by 1.5 dB or more at or above 65 DNL.

3.5.4 Environmental Consequences of the Proposed Action

The Proposed Action would have less than significant adverse effects to land use. Effects would be due to the introduction of low- to mid-altitude military overflights beneath the proposed Evers Low MOA. There would be no short- or long-term changes in land use due to the Proposed Action. There would be no changes in personnel, no construction, and no changes in ground-based operations or training due to the Proposed Action. The Proposed Action would not 1) be inconsistent with applicable land use plans or policies; 2) preclude an existing land use; 3) preclude continued use of an area; or 4) be incompatible with adjacent or vicinity land use to the extent that public health or safety is endangered. All land uses would remain unchanged when compared to existing conditions.

Changes in the natural or constructed environment that alter, detract, or eliminate use or enjoyment of a place affect land use. Since the Proposed Action would not involve ground disturbance, the potential effects on land use would be associated with noise from aircraft operations in the proposed Evers MOA Complex. Aircraft operating within the ATCAAs would be comparable to high altitude civilian aircraft, and would not generate sound levels loud enough to affect land use or land users; therefore, they were no carried forward for detailed evaluation.

In accordance with 14 CFR § 91.119, *Minimum Safe Altitudes*, aircraft would continue to follow low-level guidance and remain 1,000 ft above the highest obstacle and 2,000 ft laterally when over congested or populated areas, as well as 500 ft above all known or observed antennas and obstacles. In addition, avoidance of noise-sensitive areas would be emphasized to all flying units using the Evers MOA Complex (see Section 5.0, Management Actions and Special Procedures).

The FAA considers 65 dBA DNL as the threshold of significance for assessing noise impacts (refer to Section 3.2, Noise). Under the Proposed Action, no areas beneath the Evers MOA Complex would experience noise levels greater than or equal to the 65 dBA DNL threshold. In addition, noise levels would remain under 55 dBA DNL which would be considered loud in outdoor areas

and other places in which quiet is a basis for use. Noise effects are described in greater detail in Section 3.2, Noise.

3.5.4.1 Evers East and Evers Low MOAs

The proposed MOAs extend above land uses considered sensitive. Sensitive areas include historic properties (refer to Section 3.4.2.2), parks and recreation areas, state and national forests, wilderness, and research areas. Aircraft operations and the periodic occurrence of aircraft-generated noise above sensitive land use settings could be perceived as intrusive. The Proposed Action would not affect the utilization of any part of the existing physical landscape and any land use effects associated with aircraft noise would be short-term.

The Proposed Action would decrease noise levels by 4.6 dBA DNL beneath the existing Evers MOA. Aircraft operations would be distributed throughout the proposed MOAs. The maximum estimated DNL under the Evers East and Evers low MOAs would be below the FAA threshold of significance (65 dBA DNL); therefore, effects on land use would be less than significant.

Brief and intermittent noise from individual overflights within the proposed low MOAs could be in excess of 75 dBA L_{max} at any given point on the ground (refer to Section 3.2). Flight operations could include aircraft diving to 1,000 ft AGL for a small amount of time and then returning to higher altitudes (refer to Section 3.2, Noise). Aircraft operations would normally not occur repeatedly at any one location. While individual flyover events would be loud at times, due to the infrequency of these events in any one location and the short duration of exposure, the land use under the proposed MOAs would not be subject to increases in overall noise level that would result in a significant effect on the land use or land users.

The noise level increase from the Proposed Action above the Cranberry Wilderness would be 5.2 dBA DNL above the estimated background noise level of 42 dBA DNL (see Table 3-11). Avoidance of noise-sensitive areas such as the Cranberry Wilderness to the maximum extent practicable would be emphasized by the 113 WG to all flying units during the flight planning stage so as not to appreciably increase the noise environment in the wilderness area. See Appendix A for IICEP coordination and response from the U.S. Forest Service.

The noise level increase from the Proposed Action above the human modified land uses would be 5.2 dBA DNL above the estimated background rural/remote noise level of 42 dBA DNL. Noise from aircraft operations under the Proposed Action would not exceed 65 dBA DNL and, in accordance with FAA Order 1050.1, would be compatible with the human modified land uses.

Aircraft using the airports under the proposed Evers East and Evers Low MOAs would arrive and depart essentially unimpeded; however, some revectoring may be required during periods when the Evers MOAs are active (refer to Section 3.1, Airspace Management). These effects would be less than significant on the existing airport land use.

3.5.4.2 Evers North, Center, and South MOAs

The proposed MOAs extend above land uses considered sensitive. Sensitive areas include historic properties (refer to Section 3.4.2.2), parks and recreation areas, state and national forests, wilderness, and research areas. Aircraft operations and the periodic occurrence of aircraft-generated noise above sensitive land use settings could be perceived as intrusive. Aircraft operations would be more than 5,000 ft AGL. The existing number of ft above MSL elevation under the proposed North, Center, and South MOAs would result in flight operations being at least 5,000 ft AGL for a floor altitude of 11,000 ft above MSL. The Proposed Action would not affect the utilization of any part of the existing physical landscape and any land use effects associated with aircraft noise would be short-term.

The maximum estimated DNL under the Evers East and Evers low MOAs would be below the FAA threshold of significance (65 dBA DNL); therefore, effects on land use would be less than significant. (see Section 3.2.4). Brief and intermittent noise from individual overflights within the proposed MOAs would range from approximately 50 to 80 dBA (see Figure 3-12 and Table 3-13). Aircraft operations would normally not occur repeatedly at any one location. While individual flyover events would be loud at times, due to the infrequency of these events in any one location and the short duration of exposure, the land use under the proposed MOAs would not be subject to increases in overall noise level that would result in a significant effect on the land use or land users.

The noise level increase from the Proposed Action above the four wilderness areas under the proposed MOAs would be 0.9 to 1.0 dBA DNL above the estimated background noise level of 42 dBA DNL (see Table 3-11). Although, overflights may be visible to the wilderness user at times, the Proposed Action would not appreciable increase the noise environment in the wilderness areas.

The noise level increase from the Proposed Action above the human modified land uses would be slightly greater than the estimated background rural/remote noise level of 42 dBA DNL. Noise from aircraft operations under the Proposed Action would not exceed 65 dBA DNL and, in accordance with FAA Order 1050.1, would be compatible with the human modified land uses.

Aircraft using the airports under the proposed Evers East and Evers Low MOAs would arrive and depart essentially unimpeded; however, some revectoring may be required during periods when the Evers MOAs are active (refer to Section 3.1, Airspace Management). These effects would be less than significant on the existing airport land use.

3.5.5 No Action Alternative

Selecting the No Action Alternative would result in no additional effects on land use or land users. The modification and expansion of the Evers MOA Complex would not occur. There would be no changes in the natural or built environment that could alter, detract, or eliminate use or enjoyment of a place. Land use conditions would remain unchanged when compared to existing conditions.

4.0 CUMULATIVE EFFECTS

Cumulative impacts on environmental resources result from the Proposed Action when combined with other past, present, and reasonably foreseeable projects in an affected area. Cumulative impacts can result from minor, but collectively substantial, actions undertaken over a period of time by various agencies (federal, state, or local) or persons. In accordance with NEPA, a discussion of cumulative impacts resulting from projects that are proposed, under construction, recently completed, or anticipated to be implemented in the near future is required.

4.1 APPROACH TO CUMULATIVE EFFECTS ANALYSIS

In accordance with CEQ guidelines for considering cumulative effects under NEPA (CEQ 1997b), this cumulative impact analysis includes three major considerations, including: (1) determine the scope of the cumulative analysis, including relevant resources, geographic extent, and timeframe; (2) conduct the cumulative effects analysis; and (3) determine the cumulative impacts to relevant resources.

4.1.1 Scope of Cumulative Effects Analysis

CEQ guidelines require that potential cumulative impacts be considered over a specified period (i.e., from past through future). The appropriate time for considering past, present, and reasonably foreseeable future projects can be the design life of a project, or future timeframes used in local master plans and other available predictive data. Determining the timeframe for the cumulative impacts analysis requires estimating the length of time the impacts of a Proposed Action would last and considering the specific resource in terms of its history of degradation. The Proposed Action includes the future military training exercises within the Evers MOA Complex. While training and testing requirements change over time – in response to world events and several other factors – the general types of activities addressed in this EA would be conducted as often as annually, and the potential impacts associated with those operations would occur as often as annually. Therefore, the cumulative impacts analysis presented herein is not bound by a specific future timeframe.

Per CEQ guidelines, to assess the influence of a given action, a cumulative impact analysis should be conducted using existing, readily available data and the scope of the cumulative impact analysis should be defined, in part, by data availability. Consequently, only past projects or reasonably foreseeable future projects with the potential to contribute to cumulative impacts of the Proposed Action or its alternatives have been evaluated in this section. While the cumulative impacts analysis is not limited by a specific timeframe, it should be recognized that available information, uncertainties, and other practical constraints limit the ability to analyze cumulative impacts for the indefinite future. Consequently, future actions that are speculative are not considered in this EA. Cumulative effects may occur when there is a relationship between an action and other actions expected to occur in a similar location or during a similar period. Actions overlapping with or in close proximity to the Proposed Action could reasonably be expected to have more potential for cumulative effects on "shared resources" than actions that may be geographically separated. Similarly, actions that coincide temporally would tend to offer a greater potential for cumulative effects.

4.1.2 Past, Present, and Reasonably Foreseeable Actions

No past, present, and reasonably foreseeable future action related to airspace use and management have been identified.

4.1.3 Cumulative Effects Analysis and Potential Effects

For the purposes of this EA, no projects with the potential to affect or interact with the proposed airspace complex were identified. Additionally, no other projects that typically affect or interact with airspace proposals were identified. For example, review of recently completed, in-progress, and planned projects did not identify any proposed wind towers, proposed federally designated critical habitat, or proposed protected areas (e.g., recreation areas, natural areas, etc.). Consequently, as no other projects have been identified as either in close proximity to the Evers MOA Complex or as having a cumulative impact on shared resources, implementation of the Proposed Action would not contribute to any significant adverse cumulative impacts. A review of cumulative effects under each resource carried forward for detailed analysis in the EA is provided below.

4.1.3.1 Airspace Management

The Proposed Action would have less than significant adverse effects on airspace management. Proposed airspace operations would pose constraints to existing and future commercial and civilian air traffic when activated. Cumulative effects on airspace management in the proposed Evers MOA Complex would be less than significant when compared to existing conditions.

4.1.3.2 Noise

The Proposed Action would have less than significant adverse effects on noise. Effects would be due to noise from the introduction of low- to mid-altitude military overflights in the proposed Evers Low MOA. The Proposed Action would not increase noise levels by more than 1.5 dBA DNL in a noise sensitive area that is exposed to noise above 65 dBA DNL or generate individual acoustic events loud enough to damage hearing or structures. Cumulative effects on the noise environment beneath the proposed Evers MOA Complex would be less than significant when compared to existing conditions.

4.1.3.3 Biological Resources

The Proposed Action would have less than significant adverse effects on biological resources. Effects would be due to the introduction of low- to mid-altitude military overflights in the proposed Evers Low MOA. The Proposed Action would not reduce the distribution or viability of species or of critical habitats. Effects on wildlife and their habitats beneath the proposed Evers MOA Complex would be negligible, and not measurably different when compared to existing conditions. Cumulative effects on biological resources beneath the proposed Evers MOA Complex would be less than significant when compared to existing conditions.

4.1.3.4 Cultural Resources

While effects resulting from the introduction of noise into historic property settings are expected from the Proposed Action, those effects would not significantly affect the features of those properties that make them eligible for listing in the NRHP; therefore, the proposed action would have no adverse effects to historic properties or culturally significant places.

4.1.3.5 Land Use

The Proposed Action would have less than significant adverse effects on land use or land users. Effects would be due to the introduction of low- to mid-altitude military overflights in the proposed Evers Low MOA. Noise from aircraft operations under the Proposed Action would not exceed 65 dBA DNL and would be consistent with all land uses. This includes being compatible with wilderness area, residential area, church, school, and recreational area guidelines. Cumulative effects on land use beneath the proposed Evers MOA Complex would be less than significant when compared to existing conditions.

Page intentionally left blank

5.0 MANAGEMENT ACTIONS AND SPECIAL PROCEDURES

This section summarizes special operating procedures associated with this EA. Evaluations contained in this EA have determined that no significant environmental effects would result from implementation of the Proposed Action; therefore, no mitigation would be required. This determination is based on thorough review and analysis of existing resource information, coordination with installation personnel, and relevant agency coordination.

The following management actions and special procedures are currently or would be implemented:

- The Evers MOAs would only be activated on an as-needed basis allowing for more responsible stewardship of the regional airspace, allowing use by others when not needed for training exercises, and helping to minimize potential conflicts with other users.
- The proposed airspace (ATCAA, North, Center, South) would be activated individually or all together depending on mission. Aircrews will not use airspace that has not been previously scheduled.
- The schedule for the Evers MOA Complex would be maintained on the FAA Special Use Airspace v4.0 application at: https://sua.faa.gov/sua/siteFrame.app.
- Flying schedules would normally be transmitted to ZDC the day prior to activation, but no later than 4 hours prior, at which time a NOTAM is generated.
- Standard preflight mission planning requirements would include monitoring the Avian Hazard Advisory System and modifying or cancelling sorties in areas or periods with "moderate" to "severe" Bird Aircraft Strike Hazard risks.
- Avoidance of noise-sensitive areas would be emphasized to all flying units where overflights at low altitudes should be avoided to the maximum extent practicable.
- Military aircraft training in the proposed Evers MOA Complex would maintain contact with the controlling agency to ensure proper separation with all non-participating aircraft.
- The proposed MOAs would only be activated and used during VMC, whereas VFR flight rules would always be permitted. (i.e., Pilots would always have sufficient visibility to maintain visual separation from terrain and other aircraft during approach and departure from the airports.)
- Military safety officers would continue to utilize the Mid-Air Collision and Avoidance educational and outreach program to conduct public awareness and outreach.

- Upon request from the FAA or airports affected, written procedures would be established (per FAA JO 7400.2) to ensure proper IFR separation.
- The 113 WG will be responsible for scheduling and managing airspace usage. The 113 WG will provide GBO an airspace schedule the week prior and notify of any changes or additions to the maximum extent.
- The 113 WG would coordinate with U.S. National Forest, Regions 8 and 9, to avoid potential conflicts with wildland fire and prescribed fire operations within the Evers MOA Complex.

In addition, the USAF and FAA outline other ongoing management requirements and special procedures for SUAs. The Proposed Action would proceed in full compliance with current USAF and FAA requirements, including:

- FAA Order JO 7610.4, Special Operations;
- FAA Order JO 7110.65, Air Traffic Control;
- FAA Order JO 7400.2, Procedures for Handling Airspace Matters;
- FAA Order 1050.1, Environmental Impacts: Policies and Procedure;
- AFI 13-201, Airspace Management;
- AFI 32-7063, Air Installation Compatible Use Zones Program;
- AFI 11-214, Air Operations Rules and Procedures; and
- AFI 11-200, Aircrew Training, Standardization/Evaluation, and General Operations Structure;

This listing is not all-inclusive; the ANG and users of the Evers MOA Complex would continue to comply with all applicable regulations and guidance.

6.0 **REFERENCES**

- Aircraft Owners and Pilots Association (AOPA). 2019. AOPA's 2019 Special Use Airspace Survey. https://eaa1361.org/wp-content/uploads/2019/03/AOPA-SUA-Survey-2019.pdf. Accessed April 2020.
- Alleghany County. 2019. Comprehensive Plan of Alleghany County, Virginia. Available at: http://www.co.alleghany.va.us/wp-content/uploads/2019/04/FullCompPlan 2019BlackWhite.pdf.
- American National Standard Institute (ANSI). 2013. Quantities and Procedures for Description and Measurement of Environmental Sound Part 3: Short-term measurements with an observer present.
- American National Standards Institute (ANSI), Acoustical Society of America (ASA). 2010. ANSI/ASA S12.60-2010 Part 1 Acoustical Performance Criteria, Design Requirements, and Guidelines for Schools, Part 1 Permanent Schools, R2015.
- Bath County. 2014. Bath County, Virginia Comprehensive Plan 2014-2019. Available at: http://www.bathcountyva.org/common/pages/DisplayFile.aspx?itemId=11785392.
- Bureau of Mines. 1980. Report No. RI 8485. Structure Response and Damage Produced by Airblast from Surface Mining.
- Committee on Hearing, Bioacoustics and Biomechanics Assembly of Behavioral and Social Sciences (CHABA) National Research Council (NRC). 1977. Guidelines for Preparing Environmental Impact Statements on Noise. Washington, DC: The National Academies Press. Available at: https://doi.org/10.17226/20340. Accessed on 22 January 2019.
- Council on Environmental Quality, (CEQ). 1997a. Environmental Justice Guidance Under the National Environmental Policy Act, Washington DC, December 10, 1997. Available at: https://www.energy.gov/sites/prod/files/nepapub/nepa_documents/RedDont/G-CEQ-EJGuidance.pdf.
- Council on Environmental Quality (CEQ). 1997b. Considering Cumulative Effects Under the National Environmental Policy Act. Executive Office of the President, Washington DC. January 1997.
- Department of Defense (DOD) Noise Working Group (DNWG) 2009. Technical Bulletin Using Supplemental Noise Metrics and Analysis Tools, December 2009. Available at: <u>https://nqsc.org/downloads/DOD.pdf</u>. Accessed 22 January 2019.
- Department of Defense (DOD). 2015. National Guard Bureau. DoD Directive (DoDD) 5105.77. October 30, 2015.

- Dufour, P. A. 1980. Effects of Noise on Wildlife and other Animals: Review of Research Since 1971. Report Number 550/9-80-100. Prepared for EPA/ONAC and Research, Triangle Park, NC
- EJSCREEN. 2019. United States Environmental Protection Agency, EJSCREEN, Demographic Indicators for the Selected Area in the State/Region/U.S. American Community Survey (ACS) 2012-2016. Available at: https://ejscreen.epa.gov/mapper/. Accessed 16 January 2019.
- EReferenceDesk. 2019a. Early History of Native Americans in Virginia. URL: http://www.ereferencedesk.com/resources/state-early-history/virginia.html. Accessed April 2019.
- EReferenceDesk. 2019b. Overview of Virginia History and Heritage. URL: http://www.ereferencedesk.com/resources/state-history/virginia.html. Accessed April 2019.
- EReferenceDesk. 2019c. Early History of Native Americans in West Virginia. URL: http://www.ereferencedesk.com/resources/state-early-history/west-virginia.html. Accessed April 2019.
- EReferenceDesk. 2019d. Overview of West Virginia History and Heritage. URL: http://www.ereferencedesk.com/resources/state-history/west-virginia.html. Accessed April 2019.
- Federal Aviation Administration (FAA). 2015. FAA Order 1050.1F, Environmental Impacts: Policies and Procedure.
- Federal Aviation Administration (FAA). 2018. Air Traffic by the Numbers. URL: <u>https://www.faa.gov/air_traffic/by_the_numbers/</u>. Accessed September 2018.
- Federal Aviation Administration (FAA). 2019a. FAA Order 7400.2M, Procedures for Handling Airspace Matters.
- Federal Aviation Administration (FAA). 2019b. Pilot's Handbook of Aeronautical Knowledge. URL: <u>https://www.faa.gov/regulations_policies/handbooks_manuals/aviation/phak/</u>. Accessed September 2019.
- Federal Aviation Administration (FAA). 2020. Email correspondence between FAA and NGB. Dated 4 February 2020, 9:20 AM.

- Greenbrier County. 2014. Greenbrier County, West Virginia Comprehensive Plan. Available at: <u>https://landuse.law.wvu.edu/files/d/4ed44fbc-95b8-4e9c-b2dd-1ba526cac290/greenbrier-county-comprehensive-plan.pdf</u>.
- Harris, C.M (Harris, C.M). 1998. Handbook of Acoustical Measurement and Noise Control. Acoustical Society of America. Sewickley, PA.
- Harrison County. 2016. Harrison County, West Virginia Comprehensive Plan. Available at: https://landuse.law.wvu.edu/files/d/b4f178a0-e951-47aa-8cd8-f6180f559e88/entire-plan-1.pdf
- Lewis County. 2013. Lewis County, West Virginia Comprehensive Plan. Available at: http://lewiscountywv.org/Agendas/CM000000191.pdf
- Lincoln, F.C., S.R. Peterson, and J.L. Zimmerman. 1998. Migration of Birds. U.S. Fish and Wildlife Service Circular 16. Washington, D.C.
- Morin, Randall S.; Domke, Grant M.; Walters, Brian F. 2017. Forests of West Virginia, 2016. Resource Update FS-123. Newtown Square, PA: U.S. Department of Agriculture Forest Service, Northern Research Station. 4 p. https://doi.org/10.2737/FS-RU-123.
- Multi-Resolution Land Characteristic Consortium (MRLC). 2018. National Land Cover Database. URL: https://www.mrlc.gov/finddata.php. Accessed April 2019.
- National Park Service (NPS). 2019a. National Register of Historic Places Database Spreadsheet of National Register of Historic Places Listed Properties in the 12 County Region of Influence in West Virginia. Current as of October 17, 2018. URL: https://www.nps.gov/subjects/nationalregister/database-research.htm. Accessed April 2019.
- National Park Service (NPS). 2019b. National Register of Historic Places Database Spreadsheet of National Register of Historic Places Listed Properties in the 4 County Region of Influence in Virginia. Current as of October 17. 2018. URL: https://www.nps.gov/subjects/nationalregister/database-research.htm. Accessed April 2019.
- National Park Service (NPS). 2019c. National Register of Historic Places Database Spreadsheet of National Historic Landmarks in Virginia and West Virginia. Current as of October 17, 2018. URL: https://www.nps.gov/subjects/nationalregister/database-research.htm. Accessed April 2019.

- Peurach, Susan C.; Dove, Carla J.; Stepko, Laura. 2009. A Decade of U.S. Air Force Bat Strikes. Human-Wildlife Interactions. 17. http://digitalcommons.unl.edu/hwi/17. Accessed May 2019.
- Planning and Development Council. 2016. West Virginia Region VII Planning and Development Council Comprehensive Economic Development Strategy. Available at: http://www.regionvii.com/sites/default/files/resourcefiles/Region%20VII%20PDC%20CEDS--DRAFT.pdf.
- Siskind. 1989. Vibrations and Airblast Impacts on Structures from Munitions Disposal Blasts. Proceedings, Inter-Noise 89, G.C. Maling, Jr., editor, pages 573 - 576.
- U.S. Air Force (USAF). 2013. Air Force Occupational Safety and Health Standard 48-20. May 10, 2013. Occupational Noise Hearing Conservation Program. Available online: http://static.e-publishing.af.mil/production/1/af_sg/publication/afoshstd48-20/afoshstd48-20.pdf>. Accessed July 2015.
- U.S. Air Force (USAF). 2015. Avian Hazard Advisory System. URL: http://www.usahas.com/. Accessed May 2019.
- U.S. Air Force (USAF). 2016. Air Force Instruction 32-7070, Air Force Noise Program.
- U.S. Air Force (USAF). 2016a. NOISEMAP Aircraft Noise Model, Version 7.3 Including MR_NMAP.
- U.S. Air Force (USAF). 2016b. Air Force Instruction 32-7070, Air Force Noise Program.
- U.S. Air Force (USAF). 2018. Bird/Wildlife Aircraft Strike Hazard (BASH) Management Program. Air Force Instruction 91-212. Revised May 2018.
- U.S. Air Force (USAF). 2019a. Air Conformity Applicability Model (ACAM).
- U.S. Air Force (USAF). 2019b. Air Force Safety Center, Aviation Safety Statistics. Available at: https://www.safety.af.mil/Divisions/Aviation-Safety-Division/Aviation-Statistics/. Accessed: July 2019.
- U.S. Bureau of Economic Analysis. 2019. CAINC1 Personal Income Summary: Personal Income, Population, Per Capita Personal Income, Bureau of Economic Analysis. Available at: https://apps.bea.gov/iTable/iTable.cfm?acrdn=7&isuri=1&reqid=70&step=1#acrdn=
- U.S. Census Bureau. 2018. Topologically Integrated Geographic Encoding and Referencing (TIGER) Dataset. Available online: Accessed December 2018.

- U.S. Census Bureau. 2019. DP05 ACS Demographic and Housing Estimates, 2012-2016 American Community Survey 5-Year Estimates. Available at: https://factfinder.census. gov/bkmk/table/1.0/en/ACS/16_5YR/DP05/0400000US20|0400000US36|0400000US42| 0400000US48|0400000US51|0400000US54. Accessed 18 January 2019.
- U.S. Environmental Protection Agency (USEPA).1974. Information on Levels of Environmental Noise Requisite to Protect Public Health and Welfare with An Adequate Margin of Safety. March 1974.
- U.S. Environmental Protection Agency (USEPA). 2018. Green Book National Area and County-Level Multi-Pollutant Information. URL: https://www.epa.gov/green-book/green-booknational-area-and-county-level-multi-pollutant-information. Accessed October 2018.
- U.S. Fish and Wildlife Service (USFWS). 2011. Virginia Big-eared Bat Fact Sheet. URL: https://www.fws.gov/southeast/pdf/fact-sheet/virginia-big-eared-bat.pdf. Accessed April 2019.
- U.S. Fish and Wildlife Service (USFWS). 2015. Status of the Species red knot (*Calidris canutus rufa*). https://www.fws.gov/verobeach/StatusoftheSpecies/20151104_SOS_RedKnot.pdf. Accessed April 2019.
- U.S. Fish and Wildlife Service (USFWS). 2018. Indiana Bat Fact Sheet. URL: https://www.fws. .gov/midwest/endangered/mammals/inba/inbafctsht.html. Accessed April 2019.
- U.S. Fish and Wildlife Service (USFWS). 2019a. Endangered Species. URL: https://www.fws. gov/endangered/. Accessed April 2019.
- U.S. Fish and Wildlife Service (USFWS). 2019b. Grey Bat Fact Sheet. URL: https://www.fws. gov/midwest/endangered/mammals/grbat_fc.html. Accessed April 2019.
- U.S. Fish and Wildlife Service (USFWS). 2019c. IPaC Resource List. Proposed Evers MOA Complex Polygon Area. https://ecos.fws.gov/ipac/location/ UKDNKPR26RF3ROPRIVOIRP4YXE/resources#endangered-species. Accessed April 2019.
- U.S. Fish and Wildlife Service (USFWS). 2019d. Northern Long-eared Bat Fact Sheet. URL: https://www.fws.gov/Midwest/endangered/mammals/nleb/nlebFactSheet.html. Accessed April 2019.
- U.S. Geological Service (USGS). 2019a. Map of Federal Lands and Indian Reservations for West Virginia. https://nationalmap.gov/small_scale/printable/fedlands.html#list. Accessed April 2019.

- U.S. Geological Service (USGS). 2019b. Map of Federal Lands and Indian Reservations for Virginia. URL: https://nationalmap.gov/small_scale/printable/fedlands.html#list. Accessed April 2019.
- USDA Forest Service. 2011. Monongahela National Forest Land and Resource Management Plan. Available at: https://www.fs.usda.gov/Internet/FSE_DOCUMENTS/stelprdb 5330420.pdf.
- USDA Forest Service. 2014. George Washington National Forest Land and Resource Management Plan. Available at: https://www.fs.usda.gov/Internet/FSE_DOCUMENTS/ fseprd525098.pdf
- Virginia Department of Agriculture and Consumer Services (VDACS). 2019. Endangered Species. URL: http://www.vdacs.virginia.gov/plant-industry-services-endangered-species.shtml. Accessed April 2019.
- West Virginia Department of Natural Resources (WV DNR). 2003a. Rare, Threatened, and Endangered Species. URL: http://www.wvdnr.gov/wildlife/endangered.shtm. Accessed May 2019.
- West Virginia Department of Natural Resources (WV DNR). 2003b. West Virginia Animals. URL: http://www.wvdnr.gov/Wildlife/Animals.shtm. Accessed May 2019.
- West Virginia Department of Natural Resources (WV DNR). 2003c. Wild Vegetation of West Virginia. URL: http://www.wvdnr.gov/Wildlife/Factsheets/HighFloodplain.shtm. Accessed May 2019.
- West Virginia University. 2019. An Action Plan for Economic Prosperity in the Potomac Highlands Region of West Virginia. Published by: Bureau of Business and Economic Research John Chambers College of Business and Economics, West Virginia University. Available at: https://business.wvu.edu/files/d/9b175f58-a125-4ce5-b071-1f4acb89ea5b/ potomac-highlands-4-action-plan-for-economic-prosperity_final.pdf.

7.0 LIST OF PREPARERS

Delight Buenaflor, Tetra Tech, Inc. Socioeconomics Specialist B.A., Biology Years of Experience: 20

Joseph J. Campo, Tetra Tech, Inc. *Project Manager* PhD, Wildlife Ecology M.S., Wildlife Ecology B.S., Forestry Years of Experience: 35

Katherine Gregory, Tetra Tech, Inc. *Biological Resources* B.S. Earth and Environmental Science Years of Experience: 3

Maher Itani, Tetra Tech, Inc. *Quality Assurance Manager* M.E.A. Engineering Administration B.S. Civil Engineering Years of Experience: 30

Timothy Lavallee, P.E., LPES, Inc. Engineering and Planning Senior Noise and Air Quality SpecialistM.S., Civil and Environmental EngineeringB.S., Mechanical EngineeringYears of Experience: 30

Joe Rexroad, Tetra Tech, Inc. Senior Airspace Analyst B.A., Architecture & Urban Design Years of Experience: 30

Kathy Roxlau, Tetra Tech, Inc. *Cultural Resources Specialist* M.A. Anthropology B.A. Anthropology Years of Experience: 28 Page intentionally left blank

Appendix A Public and Agency Coordination



ATO, Mission Support Services Airspace Services 800 Independence Avenue SW Washington, DC 20591

Scott P. Chambers, P.E., Colonel, USAF National Guard Bureau 3501 Fetchett Avenue Joint Base Andrews, Maryland 20762-5157

October 26, 2018

Dear Colonel Chambers,

Thank you for your letter of October 25, 2018 requesting that the Federal Aviation Administration (FAA) participate as a cooperating agency in the National Guard Bureau's (NGB) preparation of an Environmental Assessment (EA) for the Modification and/or Addition of Airspace Utilization of the Evers Military Operations Area (MOA), West Virginia. Per NGB's letter, this project will evaluate the following in the EA:

Establishment of Evers North MOA; Establishment of Evers Central MOA; Establishment of Evers South MOA; Establishment of Evers Low MOA; Establishment of Diesel North ATCAA; Establishment of Diesel Central ATCAA; Establishment of Diesel South ATCAA; and Elimination of the Existing Evers MOA

The FAA appreciates the NGB's recognition of our role in the evaluation of Special Use Airspace (SUA) and analysis of potential impacts to airspace associated with your project as required by the National Environmental Policy Act (NEPA) and its implementing regulations at 40 C.F.R. Part 1500. Since this proposal involves the use of SUA, the FAA accepts the NGB's request to act as a cooperating agency in accordance with the guidelines set forth in the Memorandum of Understanding (MOU) between the FAA and the Department of Defense (DoD) Concerning SUA Environmental Actions, dated October 4, 2005, and in accordance with the NEPA regulations at 40 C.F.R. Section 1501.6 regarding cooperating agencies, and with FAA Order 7400.2L, Chapter 32, Appendix 8 – FAA Special Use Airspace Environmental Processing Procedures which outlines the process by which FAA works with DoD as a cooperating agency on projects involving SUA.

FAA's participation in the development of the EA for this proposed action resides under the jurisdiction of FAA's Eastern Service Center, Operations Support Group, at 1701 Columbia Avenue, College Park, Georgia 30337. Debra Hogan is the Environmental Team Manager for Eastern Service Center who will assign an environmental specialist to coordinate NEPA

document development and reviews. The Eastern Service Center's environmental specialist will be the focal point for matters related to the review of the NGB's NEPA documentation for this project and any related airspace issues that will be tracked and coordinated by FAA Headquarters Environmental Policy Group (AJV-114).

While Appendix 8 of FAA Order 7400.2L indicates that the airspace review and environmental impacts review should be conducted in tandem as much as possible, they are still separate processes. Approval of either the aeronautical portion or the environmental impact analysis portion of the NEPA document does not automatically indicate approval of the entire proposal. Enclosed are Appendices 7 and 8 from FAA Order 7400.2L for additional details.

A copy of your request for FAA's cooperating agency status and this reply are being forwarded to Debra Hogan of the Service Center's Operations Support Group. Ms. Hogan can be contacted at 404-305-5618 or Debra.L.Hogan@faa.gov for further review of the NEPA document(s).

For questions regarding NEPA document processing and coordination with the Service Center, please contact either me in the Airspace Policy Group (AJV-11) at 202-267-1209, or Paula Miller 202-267-7378 in AJV-114 (Environmental Policy Team).

Sincerely,

Rodger A. Dean

Rodger**y**A. Dean Manager, Airspace Policy Group Air Traffic Organization Federal Aviation Administration

Cc: Kevin Marek, NGB/A4AM

Debra Hogan, Operations Support Group Environmental Team Manager, Eastern Service Center Paula Miller, AJV-114, FAA HQ/ATO Environmental Policy Team Lisa Favors, Environmental Specialist, FAA/AJV-114, Eastern Service Center Scan Hock Mai USAE Even Dir. USAE/EAA HQ/ATV 11

Sean Hook, Maj, USAF, Exec. Dir., USAF/FAA HQ/AJV-11 Paul Gallant, AJV-113, FAA HQ/ATO Regulatory Policy Team

Enclosures Chapter 32, Appendices 7 and 8 from FAA Order 7400.2L

Appendix 7. FAA/DOD Memorandum of Understanding

MEMORANDUM OF UNDERSTANDING BETWEEN

THE FEDERAL AVIATION ADMINISTRATION AND

THE DEPARTMENT OF DEFENSE

FOR

ENVIRONMENTAL REVIEW OF SPECIAL USE AIRSPACE ACTIONS

I. <u>Definitions</u>.¹

In addition to definitions in the Council on Environmental Quality (CEQ) regulations implementing the National Environmental Policy Act (NEPA) (40 CFR Part 1508), the following definitions also apply to this Memorandum of Understanding (MOU):

"DoD" means the Department of Defense or one or more components thereof, depending on the context.

"SUA" means "special use airspace," as defined in FAA Order JO 7400.2.

"DoD SUA Action" means a DoD activity for which the FAA determines an FAA SUA Action is required or otherwise warranted.

"Environmental Review Process" means all activities that are necessary for compliance with the following and must be completed before DoD and FAA SUA Actions can be implemented: the National Environmental Policy Act (NEPA); the CEQ Regulations; DoD and FAA NEPA-implementing procedures; and other federal environmental laws, regulations, executive orders, and administrative directives.

"Proponent" means: (1) DoD for FAA SUA Actions for which the FAA requires submission of a proposal by DoD; and (2) the FAA for other FAA SUA Actions.

"FAA SUA Action" means the FAA's establishment, designation, or modification of SUA for which a component of DoD is the "using agency," as defined in FAA Order JO 7400.2.

II. Purpose and Scope.

The purpose of this MOU is to describe guidelines for efficiently conducting the Environmental Review Process for DoD and FAA SUA Actions by avoiding unnecessary duplication of effort and reducing delay through effective coordination and cooperation between the agencies.

¹ Terms defined in this section are capitalized throughout the document.

This MOU applies "lead agency" (40 CFR §1501.5) and "cooperating agency" (40 CFR §1501.6) concepts and requirements to Categorical Exclusions (CATEXs), Environmental Assessments (EA), Environmental Impact Statements (EIS), and other related or supporting documents for DoD and FAA SUA Actions.

III. Designation of Lead and Cooperating Agencies (40 CFR §1508.16 and §1508.5).

A. <u>Introduction</u>. DoD and FAA SUA Actions can be subject to different levels and scope of environmental impact analyses pursuant to NEPA, as implemented by the CEQ regulations and by the DoD's and the FAA's agency-specific NEPA-implementing procedures. The CEQ regulations encourage designation of a lead agency where related actions by several Federal agencies are involved.

Either the DoD or the FAA may be the lead or cooperating agency for a NEPA review addressing both DoD and FAA SUA Actions. The lead agency, in such instances, is responsible for consultation with other agencies, for early and continuing coordination of appropriate environmental evaluations and analyses, and, in coordination with the cooperating agency, for making and documenting determinations under other applicable environmental laws and regulations (e.g., the Endangered Species Act and the National Historic Preservation Act) and incorporating such documentation into the appropriate NEPA document. The lead agency will invite other federal agencies having jurisdiction by law or special expertise with respect to any environmental issue that should be addressed in the NEPA process to become a cooperating agency (40 CFR §§1501.6, 1508.5).

Both the FAA and the DoD acknowledge the purposes of NEPA (40 CFR §1500.1), and the need to both eliminate unnecessary duplication and reduce delay. Accordingly, the FAA and the DoD will integrate NEPA considerations and requirements of both agencies into the SUA project planning process as early as possible in their respective project planning schedules. The agencies will also strive cooperatively to coordinate development of environmental documents that meet the standards for adequacy in accordance with both agencies' NEPA implementing procedures, thereby expediting completion of the Environmental Review Process.

B. <u>Designation of lead agency</u>. The Proponent will serve as the lead agency (40 CFR §1501.5).

C. <u>Designation of cooperating agency</u>. The DoD and the FAA will ensure designation of the cooperating agency early in the NEPA process (40 CFR §1501.6). Upon request of the lead agency, the DoD or the FAA will serve as a cooperating agency.

Federal Aviation Administration							
Airspace Regulations and Policy Group	OSG Manager of the applicable FAA						
(AJV-11)	Service Center						
Air F	orce						
Deputy Assistant Secretary of the Air	cc:						
Force for Installations (SAF/IEI)	AF/A3TI - Airspace Policy						
1665 Air Force Pentagon	Rm 5D756						
	1480 AF Pentagon						

Written requests by the FAA and the DoD will be directed to:

Rm 4B941	Washington, DC 20330-1480
Washington, DC 20330-1665	(703) 692-7752
	HQ AF/A4CP
	Installation Strategy and Plans
	Division
	Rm 4D950
	1260 Air Force Pentagon
	Washington DC, 20330-1260
Na	(703) 614-0237
Na	
	cc: Chief of Nevel Operations will direct
Chief of Naval Operations (N45) 2000 Navy Pentagon (Rm 2E259)	Chief of Naval Operations will direct
Washington, DC 20350-2000	to appropriate code
Washington, DC 20330-2000 Marine	Come
MCICOM (Attn: NEPA)	
Headquarters Marine Corps	
3000 Marine Corps Pentagon Room 2D153A	
Washington, DC 20350-3000	
Asst. Chief of Staff for Installation	my
	CC:
Management Installation Services, Environmental	Deputy Assistant Secretary of Army, Environmental Safety and
(DAIM-ISE)	Environmental Health
600 Army Pentagon (5A120-1)	(DASA(ESOH))
Washington, DC 20310-0600	(DASA(ESOII))
Washington, DC 20310-0000	Headquarters, U.S. Army
	Aeronautical Services Agency
	(Attn: Airspace Branch)
	9325 Gunston Road, Suite N319,
	Fort Belvoir, Virginia 22060
Major Range and Test F	Facility Base (MRTFB)*
Director, Test Resource Management	
Center (TRMC)	
4800 Mark Center Dr., Suite 07J22	
Alexandria, VA 22350	

*The MRTFB is managed by the TRMC and includes Army, Navy, and Air Force test ranges and associated airspace as designated by annual issuance. The TRMC will coordinate with the lead or cooperating agency as necessary

IV. Documentation.

A. <u>General</u>. To eliminate unnecessary duplication, reduce paperwork, and reduce delay, the FAA and the DoD will cooperatively develop necessary environmental documentation. The agencies will share and may use, as allowed by their respective regulations/directives, background data and impact analysis prepared by either agency in support of a DoD or FAA SUA Action. Documentation will be developed and processed in accordance with applicable FAA Orders, DoD directives and regulations, and established cooperating agency relationships (40 C.F.R. §1506.1).

The lead agency will provide, within scope (40 C.F.R. §1508.25), project-specific related data supporting the proposed action, alternatives, and impact analyses to the cooperating agency to facilitate the development of a legally defensible NEPA document and support appropriate determinations.

The lead and/or cooperating agency will independently evaluate any information or analysis before using it to support a NEPA review. The intent of the lead and cooperating agency relationship is to ensure mutually adequate documentation that complies with both the lead and cooperating agencies' NEPA-implementing procedures. Deficiencies in information, analysis, or other issues covered within the scope of the documentation will be addressed and corrected during cooperating agency concurrent review(s).

B. Categorical Exclusions.

The DoD and the FAA will address the availability of CATEXs early in the development of DoD and FAA SUA Actions. CATEXs are not interchangeable between the agencies. If the Proponent decides to rely on a CATEX for its action and the cooperating agency cannot rely on a CATEX for its action, the Proponent will provide information and analysis the cooperating agency identifies as necessary for the cooperating agency's NEPA review. To the extent consistent with the cooperating agency's NEPA-implementing procedures, the cooperating agency may request that the Proponent prepare an EA or fund the preparation of an EA or EIS.

V. General Guidance.

A. <u>Scheduling</u>. To help avoid unnecessary delay in the Environmental Review Process, the DoD and the FAA will establish a mutually agreed-upon schedule that reflects appropriate time limits to ensure that required actions are taken on a timely basis, consistent with the cooperating agency designation (ref. III.C.). The schedule will accommodate both agencies' requirements (e.g., DoD mission requirements, FAA requirements for processing SUA proposals, both agencies' NEPA-implementing procedures). Each agency will promptly notify the other of any difficulty with meeting scheduled deadlines or any need to revise the schedule.

B. <u>Administrative Records</u>. The FAA and the DoD, as either lead or cooperating agency, agree to develop and maintain an administrative record of each SUA project in accordance with their agency's respective administrative record and document retention rules and requirements. In the event either agency's action is timely challenged, the other agency will make its administrative record available to the agency whose action has been challenged.

C. <u>Resolution of disagreements</u>. If the FAA and the DoD fail to reach agreement at the normal working level on any issue relating to environmental processing of proposed SUA Actions, the matter will be referred, in ascending order, as outlined in the table below. At any time, the FAA's Office of the Chief Counsel and the Office of the General Counsel of the Service Department involved shall be consulted for assistance with legal issues.

Equivalent Levels of Responsibility for Resolution of Disagreements									
FAA Administrator	DoD Policy Board on Federal Aviation (PBFA) Chairman								
FAA Chief Operating Officer, Air Traffic Organization	DoD PBFA Executive Director Principal Member								
FAA VP, Mission Support Services	DoD PBFA Deputy Executive Director								
FAA Director, Airspace Services	DoD PBFA Airspace and Procedures Subgroup Chair								

D. <u>Funding</u>. Agency budget constraints may delay processing and implementation of DoD and FAA SUA Actions. As part of the lead agency-cooperating agency relationship, the DoD and the FAA will determine responsibilities, consistent with this MOU, for funding the preparation of NEPA documentation (40 CFR §1501.6(b)(5)) and, if appropriate, decision implementation measures (40 CFR §1505.3).

E. <u>Amendments</u>. If either party determines that it is necessary to amend this MOU, it will notify the other party in writing of the specific change(s) desired, with proposed language and the reason(s) for the amendment. The proposed amendment will become effective upon written agreement of both parties.

VI. Effective Date.

This MOU is effective from the last signature date below until rescinded or amended.

SIGNED:

_{DATE:} 30 Sep 2019

 SCHATZ.ROWA
 Digitally signed by SCHATZ.ROWAYNE.A.JR.1

 YNE.A.JR.1177
 177943386

 943386
 Date: 2019.09.30 18:45:49

 -04'00'
 -04'00'

Executive Director, DoD Policy Board On Federal Aviation

DATE:	OCT	1	7	2019	

ANGELA RENEE Digitally signed by ANGELA RENEE MCCULLOUGH MCCULLOUGH Date: 2019.10.17 06:33:25 -04'00'

VP, Mission Support Services Federal Aviation Administration

an () the

Appendix 8. FAA Special Use Airspace Environmental Processing Procedures

1. GENERAL.

This appendix provides guidance for FAA participation in the environmental review of proposed special use airspace (SUA) actions. The requirements in this appendix are in addition to the airspace proposal processing procedures contained in this order. The aeronautical and environmental processes for SUA proposals involve some overlap and the actions taken, or modifications made, to the proposal in one process may affect the actions required and/or the outcome of the other process.

2. BACKGROUND.

a. The SUA program is designed to accommodate national security requirements and military training activities wherein activities must be confined because of their nature, or wherein limitations are imposed upon aircraft operations.

b. SUA proposals are subject to both NEPA and aeronautical processing requirements. Since the FAA is the approval authority for SUA actions, the agency cannot make a final decision on any particular SUA proposal prior to the completion of the NEPA and aeronautical processing phases.

3. POLICIES.

The following policies apply to the processing of SUA proposals:

a. In addition to responsibilities of a cooperating agency as defined in 40 CFR Parts 1500–1508, FAA must:

1. Provide to DOD information and technical expertise within the special expertise and jurisdiction of the FAA as it relates to the proposed action.

2. Resolve or respond to environmental issues raised during the NEPA process relating to aeronautical

issues.

3. If an EA or EIS is required, identify and evaluate the environmental impacts relating to the proposal.

4. Furnish to DOD the names of organizations, agencies, or other parties the FAA believes may be

interested in the DOD proposal.

5. Notify and coordinate FAA proposed airspace actions with DOD components that may be affected.

b. FAA Participation in NEPA Meetings. The FAA must participate in scoping, interagency, and public NEPA meetings conducted by the proponent. The Air Traffic Service Center Director (or the Director's Designee) with responsibility for Cooperating Agency participation will determine FAA representation in the meetings. When FAA personnel participate in such meetings:

1. The audience must be informed that FAA participation is to provide aeronautical technical expertise and is not to be construed as FAA endorsement or support of any SUA proposal, and that no decisions concerning the proposal will be made at the meeting.

2. If requested, the FAA will provide an overview of the procedures followed by the FAA for processing SUA proposals.

3. The FAA will advise the audience of the Service Center handling the processing of the aeronautical proposal. Additionally, the audience should be advised that written comments on the aeronautical aspects of the proposal should be submitted during the public comment period associated with the aeronautical circularization.

JO 7400.2L 4/27/17

c. FAA NEPA Compliance Options. In accordance with CEQ regulations, the FAA must participate in the NEPA process as a cooperating agency. The FAA may adopt an EA or EIS prepared by DOD if the FAA independently evaluates the information in the document and takes full responsibility for the scope and content that addresses FAA actions. Where the proponent's NEPA documentation is insufficient, additional NEPA documentation will be required before the FAA can make a final decision. The FAA may ask the applicant to correct any deficiencies and re-submit the assessment if the FAA is not satisfied (see FAA Order 1050.1, "Environmental Impacts: Policies and Procedures," paragraphs 2–2.1 and 2–2.2). The FAA must issue its own FONSI and/or ROD. See FAA Order 1050.1, paragraph 8–2.

d. Time Limits for Final Environmental Impact Statements (EISs). If three years have expired following the approval of a final EIS, and major steps towards implementation have not commenced, a written reevaluation of the adequacy, accuracy, and validity of the final EIS must be prepared by the proponent. Written reevaluations must comply with the requirements set forth in FAA Order 1050.1, paragraph 9–2. The proponent may also elect to prepare new documentation if circumstances dictate.

4. LEAD AND COOPERATING AGENCIES.

The FAA/DOD MOU provides for the application of "lead agency" and "cooperating agency" responsibilities in the SUA environmental process. When the DOD is the proponent, the DOD will serve as lead agency for the evaluation of SUA environmental impacts and the preparation and processing of environmental documents.

a. The DOD, as lead agency, will determine whether an SUA proposal:

1. Is a major action significantly affecting the quality of the human environment requiring an environmental impact statement (EIS);

2. Requires an environmental assessment (EA); or,

3. Is categorically excluded in accordance with FAA Order 1050.1, paragraphs 5-6.1 through 5-6.5. These determinations must be coordinated with the FAA at the earliest possible time to prevent delay in preparation of any required NEPA documentation.

b. The appropriate FAA Service Center, as identified in response to a request to participate, will act as the point of contact for Cooperating Agency status during the evaluation of the proposal's environmental study. The FAA may use documents prepared by the proponent in its environmental process, provided the FAA has independently reviewed the scope and content of the documentation and assumes responsibility as described in subparagraph 3c, above. (See FAA Order 1050.1, paragraph 8–2.)

c. Where the actions of one agency are subject to a categorical exclusion and the actions of the other agency with respect to the same SUA is not subject to a categorical exclusion, then the other agency will prepare the appropriate environmental documentation. The applicability of a categorical exclusion to parts of the action will be noted in the environmental document. FAA budget constraints may delay processing and implementation of a proponent's proposal when the categorical exclusion of the proponent is not listed in FAA Order 1050.1, chapter 5.

5. SUA ENVIRONMENTAL CONCERNS.

In addition to other environmental considerations required under NEPA, CEQ regulations, and FAA Order 1050.1, the following are items the FAA expects to be considered, if applicable, in SUA environmental documents. This list should not be considered all-inclusive:

a. Other Times by NOTAM. When specified in the proposal, this provision permits access to the SUA area 24 hours per day. The environmental document must address the potential impact for use of the SUA during the "other times by NOTAM" period.

b. Flares and Chaff. Address the potential impact of flare and/or chaff use when this activity is specified in the SUA proposal.

c. "No Action Alternative." Include discussion of this alternative.

d. Coastal Zone Consistency Determination. Include if applicable.

e. Proposed Airspace Parameters. The environmental analysis in the EA or EIS for the SUA proposal must match the airspace parameters contained in the SUA proposal (for example, boundaries, altitudes, times of use, and type and extent of activities).

f. Non-participating Aircraft. Include a discussion of the effect of the SUA proposed action on non-participating aircraft, if applicable.

g. Mitigation. As defined in CEQ regulations, mitigation includes:

1. Avoiding the impact altogether by not taking a certain action or parts of an action;

2. Minimizing impacts by limiting the degree or magnitude of the action and its implementation;

3. Rectifying the impact by repairing, rehabilitating, or restoring the affected environment;

4. Reducing or eliminating the impact over time by preservation and maintenance operations during the life of the action; and

5. Compensating for the impact by replacing or providing substitute resources or environments.

h. Cumulative Impacts. Cumulative impacts on the environment are those that result from the incremental impact of the action when added to other past, present, and reasonably foreseeable future actions regardless of what agency (Federal or Non–Federal) or person undertakes such other actions. Cumulative impacts can result from individually minor but collectively significant actions taking place over a period of time.

i. Consultation. Consultation must be conducted in accordance with the National Historic Preservation Act, Section 106; the Endangered Species Act, Section 7; FAA Order 1210.20.

"American Indian and Alaska Native Tribal Consultation Policy and Procedures," and other applicable laws, regulations, and Department of Transportation and FAA Orders.

6. INTERAGENCY SUA ENVIRONMENTAL PLANNING MEETING.

To facilitate early coordination between the FAA and the DOD proponent, the DOD proponent must make a request to the FAA for Cooperating Agency status as soon as the proponent decides to initiate the environmental process.

When the FAA is invited to participate as a cooperating agency, it is suggested that a planning meeting be held as soon as practical. The agenda of the meeting should be based on the type of SUA proposal, the extent of the planned environmental analysis.

a. The appropriate Regional Military Representative (Milrep) will coordinate the proponent's request for a planning meeting with the appropriate Service Center Director (or his/her designee). Representatives of the FAA, the proponent, and the proponent's NEPA consultant, if any, should be invited to participate by the military representative.

b. The meeting should include discussion of pertinent issues, including but not limited to:

- 1. The type of SUA proposal to be submitted,
- 2. Identification of points-of-contact and establishment of liaison between concerned parties,
- 3. Determination of the appropriate type of environmental documentation,
- 4. The appropriate extent of FAA participation,
- 5. Identification of potentially significant impacts,
- 6. Consideration of the need for scoping, interagency, and/or other public meetings,
- 7. Setting processing milestones,

8. Clarifying any questions the proponent may have regarding the FAA's requirements for the environmental analysis and documentation; and,

9. Exchange of information on any environmental and/or aeronautical concerns in the area of potential

effect.

FAA Special Use Airspace Environmental Processing Procedures

Appendix 8-3

JO 7400.2L 4/27/17

1. Brief attendees on the airspace processing procedures in Part 5 of this order that will apply to the SUA proposal.

2. Encourage the proponent to work proactively with aviation user groups and individuals to address aeronautical issues as they arise. This should ensure early consideration of aeronautical mitigation.

d. At the meeting, the Service Center environmental representative should:

1. Brief attendees on the environmental processing procedures in FAA Order 1050.1 and Chapter 32 of this order that apply to the SUA proposal.

2. Encourage the proponent to work proactively with other Federal, State, and Local agencies; Tribal Governments; and the public on environmental concerns as they arise. This will ensure that mitigation to address environmental concerns is considered early in the process.

3. Advise attendees that the FAA cannot render a final determination on the environmental effects of the SUA proposal until after completion of the proponent's environmental process, the FAA's aeronautical process, the FAA's independent review of the proponent's environmental documentation, and any additional environmental analyses conducted by the FAA.

e. The meeting format may be tailored to the needs of the specific proposal. It may be conducted by a teleconference, if permitted by the scope of the proposal or if necessary due to funding or other constraints.

f. Additional meetings should be scheduled as needed to discuss changes, revise milestones, share updated environmental and/or aeronautical impact data or public comments, discuss alteration of the proposal in order to mitigate valid aeronautical objections, incorporate agreements by the proponent to mitigate environmental impacts, or discuss other matters.

7. RELATIONSHIPS AND TIMING OF ENVIRONMENTAL AND AERONAUTICAL PROCESSES.

a. SUA proposals are subject to both environmental and aeronautical processing requirements. These processes are separate but closely related. Any actions by a proponent to mitigate environmental impacts, and/or changes to the proposal to address valid aeronautical objections, may alter the type and extent of environmental analysis required.

b. Normally, the SUA proponent will initiate the environmental process well in advance of submitting an actual SUA proposal to the FAA for review. The appropriate Milrep should inform the appropriate Service Center as soon as possible after receiving notice that a DOD proponent plans to initiate the environmental study process. A letter requesting FAA participation in the environmental study process as a Cooperating Agency should be forwarded to the Director of the Office of Mission Support, Airspace Services, at FAA Headquarters.

c. Proponents should submit SUA proposals to the FAA Service Center prior to completion of the NEPA process. This will enable the FAA to initiate the aeronautical processing phase prior to completion of any required NEPA documents, which will facilitate the earlier consideration of aeronautical factors that may result in modification of the proposal and may affect the environmental analysis. In all cases, the FAA will defer a final decision on the proposal until the required NEPA process is completed.

d. During the aeronautical processing of a proposal with alternatives, only the alternative submitted to the FAA in accordance with Part 5. of this order will be subjected to the aeronautical process described in this order (such as non-rulemaking circularization or Notice of Proposed Rulemaking (NPRM)) by the FAA. However, all reasonable alternatives, including the alternative of no action, must be evaluated in the environmental document.

Appendix 8-4 FAA Special Use Airspace Environmental Processing Procedures

8. SERVICE CENTER PROCEDURES.

a. Normally, FAA participation in the SUA environmental process will begin at the headquarters level with a request by the proponent of an SUA proposal for the FAA to participate in the process as a Cooperating Agency. However, the FAA point of contact will generally be a representative from the Air Traffic Organization at the Service Center level. Close coordination is required between the Service Center Airspace Specialist and Environmental Specialist throughout the process. This will ensure that FAA concerns are provided to the proponent for consideration, and that NEPA and DOT/FAA environmental requirements are met.

b. Once notified of the initiation of the environmental process by the SUA proponent, the Service Center environmental specialist should request that the proponent provide a minimum of five copies of all preliminary, draft, and final environmental documents for FAA review. The Service Center environmental specialist will forward three copies of the documents to FAA Headquarters (Mission Support, Airspace Services, and Airspace Policy Group).

c. To the extent practicable, the Service Center should provide FAA representation at pre-scoping, scoping, and/or other NEPA public meetings concerning the SUA proposal. If requested by the Service Center, representation from the headquarters Airspace Policy and/or Airspace Management Groups will be provided.

d. Service Center Airspace Specialist Responsibilities:

1. Coordinate requests from the Milrep to schedule an interagency SUA environmental planning meeting with the Service Center Director (or the Director's designee) and the environmental specialist.

2. Participate in interagency SUA environmental planning meetings as directed, by the Service Center Director (or the Director's designee). (See paragraph 6, above.)

3. Participate in pre-scoping, scoping and/or other public meetings as directed.

4. Provide information and assistance as required to the proponent regarding the aeronautical aspects of the proposal and processing procedures under Part 5 of this order.

5. Coordinate with and assist the environmental specialist in the review of environmental documents to ensure consideration of pertinent aeronautical issues. Compare the SUA proposal parameters with the analysis in the environmental document to ensure that the analysis is consistent with the proponent's airspace request. Provide corrections and/or comments to the environmental specialist for transmittal to the proponent.

6. Maintain liaison with the proponent's environmental team to determine if any comments received pertain to aeronautical issues; provide information regarding the aeronautical aspects of alternatives developed by the proponent.

7. Provide to the proponent aeronautical impact information obtained from the formal aeronautical study conducted in accordance with Chapter 21 of this order and during the aeronautical public comment period. As required, negotiate with the proponent to modify the proposal to mitigate valid aeronautical objections or adverse aeronautical impact.

8. Upon receipt of the SUA proposal, initiate processing in accordance with Part 5 of this order.

(a). Determine if an Informal Airspace Meeting will be held in accordance with the procedures in Part 5. of this order. If a meeting is planned, request participation by the proponent to explain and answer questions about the proposal.

NOTE:

Informal Airspace Meetings are optional for SUA proposals. Normally, they are held only if the Service Center determines that there is a need to obtain additional aeronautical facts and information relevant to the SUA proposal under study. Informal airspace meetings may also be held based on known or anticipated controversy of the proposal.

(b). Complete the appropriate rulemaking or non-rulemaking processing requirements as defined in Part 5 of this order.

FAA Special Use Airspace Environmental Processing Procedures

9. In consultation with the Service Center environmental specialist and the Regional Counsel, review the proponent's decision document to ensure that it is consistent with any modifications made to the SUA proposal, if applicable, and that any agreed upon aeronautical mitigation measures are included.

10. If the Service Center airspace specialist recommends approval of the SUA proposal, submit the completed proposal package to the Airspace Policy Group for final review and determination. The Airspace and Rules Team will receive the SUA package from the Airspace Policy Group for review of any environmental documentation.

e. Service Center Environmental Specialist Responsibilities.

1. Coordinate as required with the Service Center Airspace Specialist regarding SUA matters.

2. Notify the Airspace Policy Group when informed of scheduled interagency SUA environmental planning meetings. Participate in such meetings as directed by the Service Center Director (or the Director's designee) (see paragraph 6 above).

3. Provide information as required to the SUA proponent regarding FAA environmental requirements and concerns.

4. In coordination with the Service Center Airspace Specialist, review the SUA proponent's environmental documents to ensure that applicable impact categories and any specific FAA environmental concerns are considered. After each review, forward any corrections and FAA comments to the proponent.

5. Review the proponent's final document to assess whether it meets the standards for an adequate document under NEPA, the CEQ regulations, DOT Order 5610.1C, and FAA Order 1050.1. Following consultation with the Regional Counsel, determine if the FAA considers the document adequate for adoption. Provide documentation of the results of this review and a recommendation regarding FAA adoption to the Airspace Policy Group.

6. If the proponent takes the position that a categorical exclusion (CATEX) applies to an SUA proposal: (a). Determine if FAA Order 1050.1, Chapter 5, Categorical Exclusions, lists the CATEX. Verify

that no extraordinary circumstances exist that would preclude use of the CATEX for the SUA proposal. Determine what additional environmental analysis would be required if the CATEX is not listed.

(b). Document the results of the review in subparagraph (a) above, and submit the findings to the Airspace Policy Group.

7. Retain the administrative record in accordance with FAA retention guidelines. If DOD is the lead agency for the proposed project, a copy of relevant documents in its administrative record should be obtained and included in the FAA record.

9. <u>MISSION SUPPORT, AIRSPACE SERVICES, AIRSPACE MANAGEMENT GROUP</u> <u>PROCEDURES:</u>

a. Review the proponent's environmental document(s) to verify that the analysis matches the parameters specified in the SUA aeronautical proposal and that any required environmental issues are considered. Conduct this review simultaneously with the Service Center's review as described in paragraph 8. Provide corrections and identify deficiencies to the Service Center Airspace and/or Environmental Specialist for transmittal to the proponent.

b. The Airspace Policy Group must review the proponent's environmental documents for content and compliance with NEPA, CEQ regulations, and applicable DOT and FAA Orders. Coordinate with the Airspace Policy Group as needed, regarding concerns, corrections, or other comments on aeronautical impacts. Provide FAA Headquarters comments to the Service Center Environmental Specialist for transmittal to the proponent.

c. Provide concurrent assistance and policy guidance regarding SUA environmental processing to the Service Center environmental specialist upon request.

d. Coordinate with the Airspace Policy Group as needed for additional information concerning the SUA proposal and aeronautical impact matters.

4/27/17 JO 7400.2L

e. Review the proponent's Final EIS or EA/Finding of No Significant Impact (FONSI), and the Service Center environmental specialists' comments regarding compliance with NEPA, CEQ, and applicable DOT and FAA requirements. Determine if the document is suitable for adoption by the FAA. Prepare FAA adoption memorandum and provide a copy to the Airspace Policy Group for inclusion in the airspace docket or case file.

f. Review the proponent's and Service Center environmental specialist's comments regarding applicability of a CATEX. If the CATEX does not apply, determine if additional environmental analysis is required. Consider if CATEX documentation is required in accordance with FAA Order 1050.1, chapter 5. Provide a copy of the determination to Airspace Policy Group for inclusion in the airspace docket or case file.

g. As appropriate, coordinate with the FAA Office of the Chief Counsel, Airports and Environmental Law Division. See FAA Order 1050.1, paragraphs 2-2.1b(2)(b); 4-3.3, 5-2a(2) and b(10); 5-3e; 6-4a; 7-1.2b; 7-1.2d(3)(c); 8-2c; 8-7; 9-2e; 10-2b, d, e; 10-3b; 10-4a(2); 10-6a(2), b; 11-3; 11-4a, b.

h. Prepare a separate FAA FONSI and/or Record of Decision (ROD) if circumstances dictate. Provide a copy to the Airspace Policy Group for inclusion in the airspace docket or case file.

i. In the case of rulemaking SUA actions, assist the Airspace Policy Group by preparing the statement to be included in the ENVIRONMENTAL REVIEW sections of the NPRM and the Final Rule. In the case of non-rulemaking SUA actions, prepare the FONSI/ROD for the airspace case file for the non-rulemaking documentation and notify the public in accordance with FAA Order 1050.1, paragraph 6–2.2b.

10. MISSION SUPPORT, AIRSPACE SERVICES, AIRSPACE POLICY GROUP:

a. Upon receipt at headquarters, review the proponent's environmental document(s) from an airspace/aeronautical impact perspective to verify that the environmental analysis matches the parameters specified in the SUA proposal and that any required aeronautical issues are considered. Conduct this review simultaneously with the Service Center aeronautical review as described in paragraph 8 above.

b. Ensure that the Service Center airspace specialist provided a copy of the proposal, including any environmental documentation, to the Service Center environmental specialist.

c. Coordinate with the Airspace Policy Group, as required, to discuss the environmental analysis of the proposal.

d. Submit all SUA NPRMs, final rules, and non-rulemaking airspace determinations to the Airspace Management Group for coordination prior to issuance.

e. Insert the following statement in the environmental review section of SUA NPRMs:

"This proposal will be subject to appropriate environmental impact analysis by the FAA prior to any final FAA regulatory action."

f. Consult with the Airspace Policy Group to draft the text for the ENVIRONMENTAL REVIEW section for SUA final rules. In the case of rulemaking SUA actions, assist the Airspace Policy Group by preparing the statement to be included in the ENVIRONMENTAL REVIEW sections of the NPRM and the Final Rule. In the case of non-rulemaking SUA actions, prepare the FONSI/ROD for the airspace case file for the non-rulemaking documentation and notify the public in accordance with FAA Order 1050.1, paragraph 6–2.2b.

FAA Special Use Airspace Environmental Processing Procedures

Appendix 8-7

JO 7400.2L 4/27/17

Note:

For "Direct–to–Final–Rule" actions which are categorically excluded under FAA Order 1050.1, the following statement may be inserted in the environmental review section of the Final Rule:

"This action is categorically excluded under FAA Order 1050.1, "Environmental Impacts: Policies and Procedures," Paragraph <u>(insert Paragraph Number)</u>. Therefore, this action is not subject to further environmental review."

g. Coordinate with the Airspace Policy Group to determine the status of FAA adoption of the proponent's environmental document(s). Obtain a copy of FAA adoption documentation for inclusion in the rulemaking docket file or non-rulemaking airspace case file.

h. Complete final airspace processing requirements in accordance with Part 5 of this order, including the final determination on the airspace request. In all cases the FAA must not issue a final decision until after the NEPA process is completed; the FAA has adopted the proponent's EIS or EA, as applicable; and any additional FAA environmental requirements are satisfied.

Appendix 8-8 FAA Special Use Airspace Environmental Processing Procedures

AGENCY			LAST NAME	TITLE	ORGANIZATION	MAILING ADDRESS	CITY	STATE	ZIP CODE
FEDERAL		FINST INAIV	LAJT NAIVIE	1116	ORGANIZATION	WAILING ADDRESS	CIT	JIAIE	ZIP CODE
USFWS VA	Mr.	Troy	Anderson	Supervisor	USFWS NE Region, Virginia Field Office	6669 Short Ln	Gloucester	VA	23061
USFWS WV	MR.	John	Schmidt	Project Leader	United States Fish and Wildlife Service West Virginia Field	90 Vance Drive	Elkins	wv	26241
USACE				Director	West Virginia USACE	502 Eighth Street	Huntington	WV	25701-2070
US National Forests WV	Mr.	Shawn	Cochran	Forest Supervisor	US National Forest	200 Sycamore Street	Elkins	WV	23241
US National Forests VA	Ms	Beth	LeMaster	Forest Supervisor	US National Forest	5162 Valleypointe Park	Roanoke	VA	24019
U.S. Geological Service	Ms.	Pamela	Ambrose	Administrative Officer	U.S. Geological Services	12201 Sunrise Valley Dr	Reston	VA	20192
USEPA	Mr.	Cosmo	Servidio	Regional Administrato	Environmental Protection Agency	Methodist Building 1060 Chapline Street	Wheeling	wv	26003-2995
National Radio Quiet Zone(NRQZ)	Ms.	Paulette	Woody	NRQZ Administrator	Green Bank Observatory	155 Observatory Road	Green Bank	wv	24944-0002
STATE									
Dept. of Environmental Quality				Director	Dept. of Environmental Protection	601 57th Street SE	Charleston	wv	25304
SHPO (WV)	Mr.	Randall	Reid-Smith	State Historic Preservation Officer	Historic Preservation Office	1900 Kanawha Blvd East	Charleston	WV	25305-0300
SHPO (VA)	Ms.	Julie	Langan	State Historic Preservation Officer	Dept. of Historic Resources	2801 Kensington Ave	Richmond	VA	23221
Dept. of Transportation (Aviation Division)				Director	USDOT Federal Aviation Administraton	301 Eagle Mt. Road, #13	Charleston	wv	23511
Dept. of Forestry	Mr.	Barry	Cook	State Forester/Director		7 Players Club Dr.	Charleston	wv	25311
Dept. of Natural Resources & Wildlife Resources Division (WV)	Mr.	John	Schmidt	Project Leader	West Virginia Ecological Services	90 Vance Drive	Elkins	WV	26241-9475
Dept. of Natural Resources & Wildlife Resources Division (VA)				Supervisor	Virginia Ecological Services	6669 Short Lane	Gloucester	VA	23061-4410
Dept. of Agriculture		Kris	Warner	State Director	West Virginia Dept. of Agriculture	1550 Earl Core Road, Su	Morgantown	wv	26505
LOCAL BY COUNTY									
Harrison									
Chamber of Commerce & Economic Development	Ms.	Kim	Drummond	Director	Harrison County Chamber of Commerce	520 Main St.	Clarksburg	wv	26301

		+	1						
AGENCY		FIRST NAM	LAST NAME	TITLE	ORGANIZATION	MAILING ADDRESS	CITY	STATE	ZIP CODE
Barbour									
Chamber of Commerce					Barbour County Commision	26 North Main Street	Philippi	WV	26416
Economic Development					Barbour County Economic Development	134 N. Main Street	Philippi	wv	26416
Tucker									
Chamber of Commerce					Tucker County Chamber of Commerce	410 William Ave	Davis	wv	26260
Economic Development	Mr.	Steve	Leyh	Executive Director	Tucker County Development Authority	264 E. Avenue	Thomas	wv	26292
Pendleton									
Chamber of Commerce	Ms.	Laura	Brown	Executive Director	Pendleton County Chamber of Commerce	47 Maple Avenue	Franklin	wv	26807
Economic Development					Pendleton County Economic and Community Development Authority	P.O. Box 602	Franklin	wv	26807
Lewis									
Chamber of Commerce					Lewis County Chamber of Commerce	115 East 2nd Street	Weston	wv	26452
Economic Development					Lewis County Economic Development	110 Center Ave, 2nd Flo	Weston	WV	26452
Upshur									
Chamber of Commerce	Ms.	Tammy	Reger	Director	Buckhannon-Upshur Chamber of Commerce	14 East Main Street	Buckhannon	wv	26201
Economic Development	Mr.	Robert	Hinton	Executive Director	Upshur County Development Authority	30 E. Main Street	Budkhannon	WV	26201
Randolph									
Chamber of Commerce	Ms.	Lisa	Messinger Wood	Executive Director	Elkins-Randolph County Chamber	10 Eleventh Street	Elkins	WV	26241
Economic Development				Director	Randolph Development Authority	10 Eleventh Street	Elkins	wv	26241
Highland (VA)									
Chamber of Commerce				Director	Highland County Chamber of Commerce	P.O. Box 223	Monterey	VA	24465
Economic Development	Ms.	Betty	Mitchell	Executive Director	The Highland Center of Economic Development	61 Highland Center Driv	Monterey	VA	24465

	-	1			1	1			
AGENCY		FIRST NAM	LAST NAME	TITLE	ORGANIZATION	MAILING ADDRESS	CITY	STATE	ZIP CODE
Braxton									
Chamber of Commerce					Summersville Area Chamber of Commerce	19 Memorial Park Rd	Summersville	WV	26651
Economic Development	Mr.	Richard	Jarvis	Director	Braxton County Development Authority	250 Skidmore Lane	Sutton	WV	26601
Webster									
Chamber of Commerce	Ms.	Nicole	Dudley	Director	Richwood Area Chamber of Commerce	38 Edgewood Avenue	Richwood	wv	26261
Economic Development				Director	Webster County Economic Development Authority	P.O. Box 4	Webster Springs	wv	26288
Pocahontas									
Chamber of Commerce & Economic Development				Director	Marlinton West Virginia Chamber of Commerce	P.O. Box 272	Marlinton	wv	24954
Alleghany (VA)									
Alleghany Highlands Chamber of Commerce & Tourism	Ms.	Pam	Warren	Office Manager	Alleghany Highlands Chamber of Commerce & Tourism	110 Mall Road	Covington	VA	24426
Alleghany Highlands Economic Development Corporation	Ms.	Marla	Akridge	Executive Director	Alleghany Highlands Economic Development Corporation	1000 Dabney Dr, Suite 5	Clifton Forge	VA	24422
Nicholas									
Chamber of Commerce				Director	Richwood Chamber of Commerce	One East Main Street	Richwood	wv	26261
Economic Development				Director	New River Gorge Regional Development Authority	116 N. Heber Street	Beckley	wv	25801
Greenbrier									
Chamber of Commerce				Director	Greater Greenbrier Chamber	200 W. Washington Stre	Lewisburg	WV	24901
Economic Development				Director	Greenbrier Valley Partnership	804 Industrial Park, Suit	Maxwelton	WV	24957
Bath (VA)									
Chamber of Commerce				Director	County of Bath Chamber of Commerce	2696 Main Street	Hot Springs	VA	24445
Borteourt (VA)									
Chamber of Commerce				Director	Botetourt Country Chamber	13 West Main Street	Fincastle	VA	24090
Economic Development				Director	Botetourt County Economic Development	One W. Main Street	Fnicastle	VA	24090

AGENCY		FIRST NAM	LAST NAME	TITLE	ORGANIZATION	MAILING ADDRESS	СІТҮ	STATE	ZIP CODE
TRIBES								017112	
Delaware Tribe		Chester	Brooks	Chief	Eastern Oklahoma	5100 Tuxedo Blvd.	Bartlesville	ОК	74006-2838
Delaware Nation		Deborah	Dotson	President	Southern Plains	P.O. Box 825	Anadarko	OK	73005
Cherokee Nation		Bill John	Baker	Principal Chief	Eastern Oklahoma	P.O. Box 948	Tahleguah	OK	74465
United Keetoowah Band of Cherokee									
Indians		Joe	Bunch	Chief	Eastern Oklahoma	P.O. Box 746	Tahleguah	ок	74465
Seneca Nation of Indians		Rickey	Armstrong, Sr.	President	Eastern	90 Ohi:Yo' Way	Salamanca	NY	14779
Seneca-Cayuga Nation (formerly Tribe of		,	0,			,			
Oklahoma)		William	Fisher	Chief	Eastern Oklahoma	23701 South 655 Road	Grove	ОК	74344
Tuscarora Nation		Leo	Henry	Chief	Eastern	2006 Mt. Hope Road	Lewistown	NY	14092
Chickahominy Indian Tribe	Mr.	Stephen	Adkins	Chief	Chickahominy Indian Tribe	7240 Adkins Road	Charles City	VA	23030
					Chickahominy Indians - Eastern	3120 Mount Pleasant			
Chickahominy Indians	Mr.	Gene	Adkins	Chief	Division	Road	Providence Forge	VA	23140
Monacan Indian Nation	Mr.	Dan	Branham	Chief	Monacan Indian Nation	104 Walnut Place	Lynchburg	VA	24502
Nansemond Indian Tribe	Mr.	Lee	Lockamy	Chief	Nansemond Indian Tribe	5005 Mosby Road	Virginia Beach	VA	23455
Rappahannock Tribe	Ms.	Anne	Richardson	Chief	Rappahannock Tribe	5036 Indian Neck Road	Indian Neck	VA	23148
Upper Mattaponi Indian Tribe	Mr.	Frank	Adams	Chief	Upper Mattaponi Indian Tribe	P.O. Box 184	King William	VA	23086
Airports									
					Elkins-Randolph Cty Airport				
Elkins-Randolph Co (EKN)	Ms.	Mary	Ricottilli	Airport Manager		400 Airport Rd	Elkins	wv	26241
					Bunkhannon-Upshor Airport				
Upshur Co Regional (W22)	Mr.	James	Wilt	Airport Manager	Authority	630 Airport Rd, Box 104	Bunkhannon	wv	26201
Greenbrier Valley (LWB)	Mr.	Stephen	Snyder	Airport Manager	Greenbrier Cty Airport Authority	· · ·	Lewisburg	WV	24901
Ingalls Field (HSP)	Mr.	Eric	Thompson	Airport Manager	Bath Cty Airport Authority	6240 Airport Rd	Hot Springs	WV	24445
Deer Creek Farm (WV00)	Mr.	Phillip	Doolittle	Airport Manager	(privately owned airport)	199 Green Bank Rd	Arbovale	WV	24915
Hannah Field (7VA9)	Mr.	Rob	Nicholson	Airport Manager	(privately owned airport)	1317 N. Bay Shore Dr	Virginia Beach	VA	23451
Singleton (97VA)	Mr/Mr	John&Catl	Singleton	Airport Manager	(privately owned airport)	PO Box 116	Warm Springs	VA	24484
Green Bank Observatory (WV52)	Mr.	Michael	Holstine	Airport Manager	(privately owned airport)	PO Box 2	Green Bank	WV	24944
Special Interest Groups									
					Aircraft Owners & Pilots				
АОРА	Mr.	Rune	Duke	Sr Director	Association	50 F St. NW, Ste 750	Washington	DC	20001
Green Bank Observatory (NRQZ)	Ms.	Paulette	Woody	NRQZ Administrator	Green Bank Observatory	155 Observatory Rd, PC	Green Bank	WV	24944
					National Business Aviation				
NBAA	Ms.	Heidi	Williams	Director	Association	1200 G St. NW, Ste 110	Washington	DC	20005
Valley Aerospace Team	Mr	Charles	Neff	President	Valley Aerospace Team	1115 Middlebrook Rd	Staunton	VA	24401



13 June 2019

Mr. Randall Reid-Smith State Historic Preservation Officer Historic Preservation Office 1900 Kanawha Blvd East Charleston, WV 25305-0300

Dear Mr. Reid-Smith

The United States Air Force National Guard Bureau (NGB) at Joint Base Andrews, Maryland would like to initiate consultation with your office under Section 106 of the National Historic Preservation Act of 1966 (NHPA), and its implementing regulations (36 CFR §800).

Pursuant to the National Environmental Policy Act of 1969 (NEPA) (42 USC 4321 et seq.), the NGB is preparing an Environmental Assessment (EA) for a proposed undertaking that will analyze potential effects to human health and the natural environment, including historic and traditional cultural properties. The purpose of the undertaking is to accommodate training requirements of the113th Wing (WG) of the District of Columbia Air National Guard (DCANG), stationed at Joint Base Andrews. The project consists of the Modification and Addition to Airspace Utilization for the Evers Military Operations Airspace.

A complete project description is provided in Attachment 1, but in general, the proposed action would replace the existing Evers Military Operations Airspace with four Military Operations Airspaces and establish three additional Air Traffic Control Assigned Airspaces (ATCAA). The current configuration of the Evers Military Operations Airspace is too small to meet the continuing training program for Air Combat Command units and for air refueling operations, which are critical training multipliers for the F-16C fleet. The proposed expansion has been coordinated with FAA representatives at the Washington Center to minimize civilian air traffic encroachment while maintaining its boundaries within a single air traffic controlling center.

The NGB has reviewed the proposed undertaking for potential effects to historic properties and, because there will be no associated ground disturbance, consider them to be minimal. Under the proposed action, there would be no infrastructure changes, no ground-disturbing activities, no weapons firing, and no ordnance deployment within the proposed air spaces. No supersonic operations or release of chaff and flares would be conducted. Weekend and night time operations at all altitudes would be limited.

Because there will be no ground disturbing activities or alterations to historic properties, the NGB has reached a determination of No Historic Properties Affected for the proposed undertaking. We respectfully request your concurrence with our determination. A hard copy of



13 June 2019

Ms. Julie Langan State Historic Preservation Officer Dept. of Historic Resources 2801 Kensington Ave Richmond, VA 23221

Dear Ms. Langan

The United States Air Force National Guard Bureau (NGB) at Joint Base Andrews, Maryland would like to initiate consultation with your office under Section 106 of the National Historic Preservation Act of 1966 (NHPA), and its implementing regulations (36 CFR §800).

Pursuant to the National Environmental Policy Act of 1969 (NEPA) (42 USC 4321 et seq.), the NGB is preparing an Environmental Assessment (EA) for a proposed undertaking that will analyze potential effects to human health and the natural environment, including historic and traditional cultural properties. The purpose of the undertaking is to accommodate training requirements of the113th Wing (WG) of the District of Columbia Air National Guard (DCANG), stationed at Joint Base Andrews. The project consists of the Modification and Addition to Airspace Utilization for the Evers Military Operations Airspace.

A complete project description is provided in Attachment 1, but in general, the proposed action would replace the existing Evers Military Operations Airspace with four Military Operations Airspaces and establish three additional Air Traffic Control Assigned Airspaces (ATCAA). The current configuration of the Evers Military Operations Airspace is too small to meet the continuing training program for Air Combat Command units and for air refueling operations, which are critical training multipliers for the F-16C fleet. The proposed expansion has been coordinated with FAA representatives at the Washington Center to minimize civilian air traffic encroachment while maintaining its boundaries within a single air traffic controlling center.

The NGB has reviewed the proposed undertaking for potential effects to historic properties and, because there will be no associated ground disturbance, consider them to be minimal. Under the proposed action, there would be no infrastructure changes, no ground-disturbing activities, no weapons firing, and no ordnance deployment within the proposed air spaces. No supersonic operations or release of chaff and flares would be conducted. Weekend and night time operations at all altitudes would be limited.

Because there will be no ground disturbing activities or alterations to historic properties, the NGB has reached a determination of No Historic Properties Affected for the proposed undertaking. We respectfully request your concurrence with our determination. A hard copy of

the Draft and Final EA documents will be provided to your office for review should you request one. We can also provide an electronic copy if you would prefer.

In order for the NGB to address any concerns in a timely manner, please respond within 30 days of receipt of this letter. Please provide any comments to Jennifer Harty, Cultural Resources Program Manager, 3501 Fetchet Avenue, Joint Base Andrews MD 20762-5157 or by email at Jennifer.L.Harty.civ@mail.mil. Thank you for your assistance and we look forward to working with you on this undertaking.

Sincerely

Jennifer L. Harty, GS13, NGB Cultural Resources Program Manager

Attachment: Description of proposed action The Air National Guard (ANG) is preparing an Environmental Assessment (EA) to consider the potential consequences to the human and natural environment associated with the modification, expansion, and utilization of the Evers Military Operations Airspace (MOA) to accommodate the training requirements of the 113th Wing (WG), District of Columbia. The 113 WG, stationed at Joint Base Andrews, Maryland, mission is to maintain a well-trained and well-equipped F-16C squadron available for prompt mobilization during war and to aid Allies during emergencies.

The purpose of the action is to expand the existing Evers MOA laterally and vertically to train and prepare for current and future conflicts. The existing MOA is 16 nautical mile [NM] x 30 NM over Highland County, Virginia and Pocahontas and Randolph counties, West Virginia. The airspace begins at 1,000 feet (ft) above ground level (AGL) and continues to 17,999 ft above mean sea level (MSL). The 113 WG maintains 30 combat mission ready (CMR) pilots to meet the Ready Aircrew Program (RAP) sortie and event requirements for training activities over land each year. The primary drivers of airspace shape, size, and feature requirements are the F-16C RAP Tasking Memorandum, in conjunction with AFI 11-2F-16V. These requirements define the minimum number and type of annual sorties, simulator missions and specific training events specialized aircrews must accomplish to sustain CMR pilots. Considering the notional timeline requirements for the F-16C, an 80 NM x 40 NM airspace represents the minimum lateral airspace required to effectively train to the 113 WG's widely varying missions.

The proposed Evers MOA airspace would occur over all or parts of the following West Virginia counties (Harrison, Barbour, Tucker, Pendleton, Lewis, Upshur, Randolph, Braxton, Webster, Pocahontas, Nicholas, and Greenbrier) and Virginia counties (Highland, Alleghany, Bath, and Botetourt). The Proposed Action would expand beyond the lateral footprint of the current Evers MOA, subdivide the new airspace into five portions (Figure 1) that increase the ability of air traffic control to accommodate civil operations, and establish three Air Traffic Control Assigned Airspaces (ATCAAs) above the MOAs (Figure 2). The components of the Proposed Action include:

- Delineate new airspace
 - Evers North, Center and South MOAs (11,000 ft 17,999 ft above MSL)
 - Evers Low MOA (1,000 ft AGL 10,999 ft above MSL)
 - Evers East MOA (1,000 ft AGL to 17,999 ft above MSL)
- Create three ATCAAs
 - Diesel North, Center and South ATCAA (Flight Level [FL]180 FL230 MSL)

Seven action alternatives were considered but were dismissed from detailed analysis because the alternatives did not meet the purpose and need for the action. The EA will analyze the Proposed Action and the No Action Alternative. Under the No Action Alternative, local and deployed units would continue losing adequate training opportunities, thus degrading the combat capability of the 113 WG.

Through the process of interagency and intergovernmental coordination for environmental planning (IICEP), the ANG will notify relevant federal, state, and local agencies, and federally recognized tribes to request their environmental concerns specific to the Proposed Action. The Draft EA will be available on the 113 WG website and sent to regional libraries to invite public participation during a 45-day comment period. Historic resources under the proposed airspace is depicted in Figure 3.

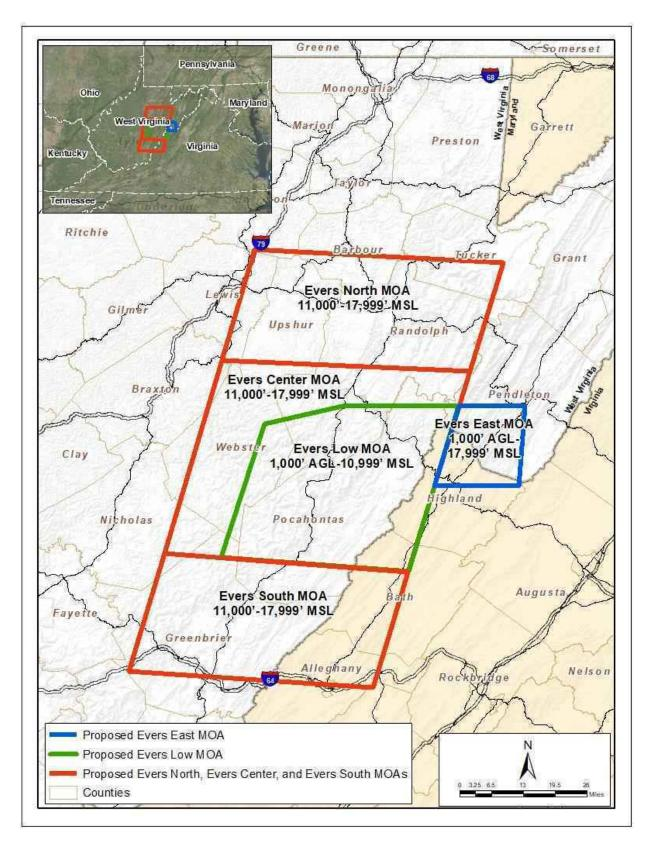


Figure 1. Proposed MOAs

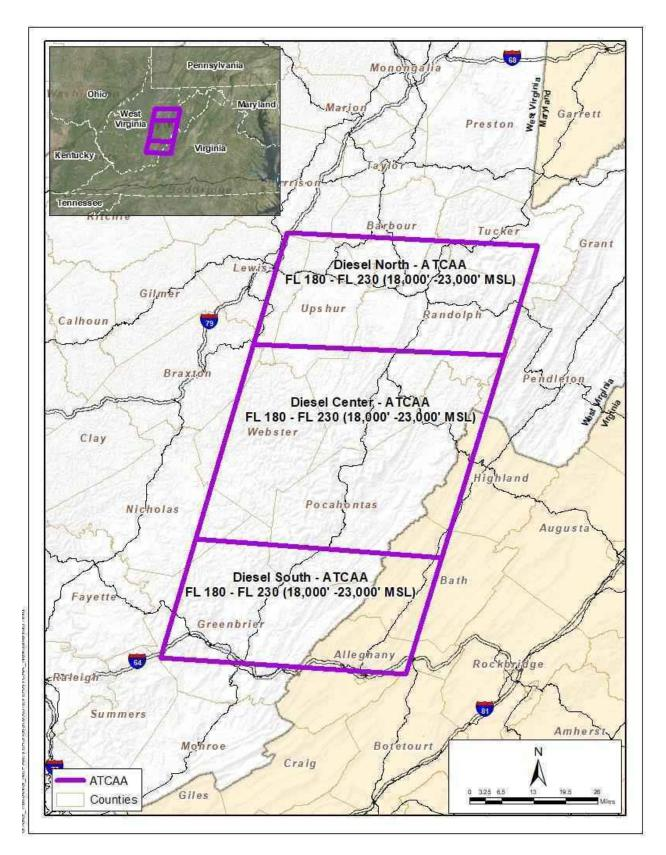


Figure 2. Proposed ATCAAs

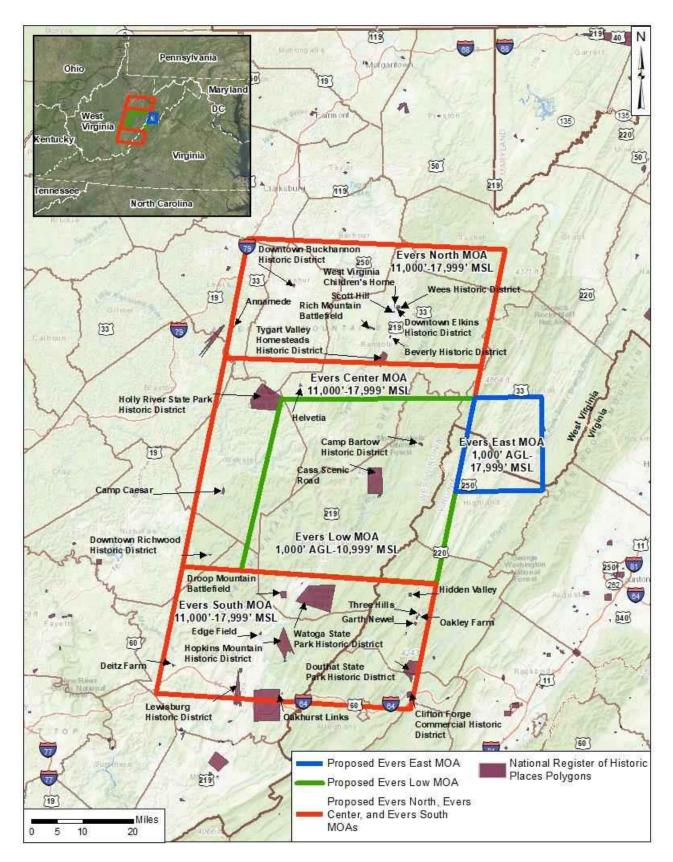


Figure 3. Historic Resources



13 June 2019

Mr. Troy Anderson Supervisor USFWS NE Region, Virginia Field Office 6669 Short Ln Gloucester, VA 23061

Dear Mr. Anderson

The Air National Guard (ANG) Joint Base Andrews, Maryland is preparing an Environmental Assessment (EA) for proposed Modification and Addition of Airspace Utilization of Evers Military Operations Airspace (MOA) to accommodate the113th Wing (WG) training requirements of the District of Columbia Air National Guard (DCANG). Pursuant to the National Environmental Policy Act (NEPA) of 1969 (42 United States Code [USC] 4321–4347), Council on Environmental Quality (CEQ) Regulations for Implementing the Procedural Provisions of NEPA (40 Code of Federal Regulations [CFR] Sections 1500–1508), and 32 CFR Part 989, et seq., the ANG will prepare an EA that considers the potential consequences to human health and the natural environment. In accordance with Executive Order 12372, Intergovernmental Review of Federal Programs, we are writing this letter to advise you of this effort and request your assistance in identifying any potential issues related to the proposal.

The National Guard Bureau (NGB) has invited the Federal Aviation Administration (FAA) to be a cooperating agency in the EA. The EA will assess the effects of the Proposed Action and will include analysis of the required No-Action alternative. Enclosed, please find a detailed description of the Proposed Action (Att.1).

The DCANG's mission is to maintain a well-trained and well-equipped F-16C squadron available for prompt mobilization during war and also provide assistance to Allies during emergencies. The federal mission during peacetime has the combat ready unit assigned to the Air Combat Command (ACC) to carry out missions compatible with training, mobilization readiness, humanitarian, and contingency operations.

The Proposed Action would replace the existing single Evers MOA with four MOA's and establish three Air Traffic Control Assigned Airspaces (ATCAA). The new MOA's would be designated as Evers North, Evers Central, Evers South (11,000 feet to 18,000 feet Mean Sea Level [MSL]), and Evers Low (1,000 feet Above Ground Level [AGL] to 11,000 feet MSL). The three ATCAA's would be Diesel North, Diesel Central, and Diesel South (Flight Level [FL]180 [18,000 feet] to FL230 [23,000 feet]). The ATCAA boundaries would be coincidental with the proposed boundaries of Evers North, Central, and South MOA's.

The current configuration of the Evers MOA is too small to meet the continuing training program for ACC units and for air refueling operations, which are critical training multipliers for the F-16C fleet. The proposed expansion has been coordinated with FAA representatives at the Washington Center to minimize civilian air traffic encroachment while maintaining its boundaries within a single air traffic controlling center.

Under the Proposed Action, there would be no infrastructure changes, no grounddisturbing activities and no ordnance deployment within the proposed MOA's. No supersonic operations or release of chaff and flares would be conducted. Weekend and night time operations at all altitudes would be limited.

The National Guard Bureau intends to maximize the use of electronic transmittals during subsequent coordination phases of this project. A hard copy of the Draft and Final EA documents will be provided to your office for review. Enclosed is a copy of the distribution list for those agencies and organizations to be contacted regarding this EA (Att.2). If you consider any additional agencies should review and comment on this proposal, please feel free to include them in a re-distribution of this letter and the attached materials.

In order for the ANG to address your concerns, in a timely manner, please respond within 30 days of receipt of this letter. Please provide any comments you may have within 30 days of receipt of this letter to me at Ramón E. Ortiz, 3501 Fetchet Avenue, Joint Base Andrews MD 20762-5157 or email to ramon.e.ortiz2.civ@mail.mil. Thank you for your assistance.

Sincerely

RAMÓN E. ORTIZ, P.E. Technical Lead Environmental Planner NGB/A4AM - Plans and Requirements

2 Attachments: 1. Description of Proposed Action

2. IICEP Distribution List



13 June 2019

Mr. John Schmidt Project Leader United States Fish and Wildlife Service West Virginia Field Office Ecological Services 90 Vance Drive Elkins, WV 26241

Dear Mr. Schmidt

The Air National Guard (ANG) Joint Base Andrews, Maryland is preparing an Environmental Assessment (EA) for proposed Modification and Addition of Airspace Utilization of Evers Military Operations Airspace (MOA) to accommodate the113th Wing (WG) training requirements of the District of Columbia Air National Guard (DCANG). Pursuant to the National Environmental Policy Act (NEPA) of 1969 (42 United States Code [USC] 4321–4347), Council on Environmental Quality (CEQ) Regulations for Implementing the Procedural Provisions of NEPA (40 Code of Federal Regulations [CFR] Sections 1500–1508), and 32 CFR Part 989, et seq., the ANG will prepare an EA that considers the potential consequences to human health and the natural environment. In accordance with Executive Order 12372, Intergovernmental Review of Federal Programs, we are writing this letter to advise you of this effort and request your assistance in identifying any potential issues related to the proposal.

The National Guard Bureau (NGB) has invited the Federal Aviation Administration (FAA) to be a cooperating agency in the EA. The EA will assess the effects of the Proposed Action and will include analysis of the required No-Action alternative. Enclosed, please find a detailed description of the Proposed Action (Att.1).

The DCANG's mission is to maintain a well-trained and well-equipped F-16C squadron available for prompt mobilization during war and also provide assistance to Allies during emergencies. The federal mission during peacetime has the combat ready unit assigned to the Air Combat Command (ACC) to carry out missions compatible with training, mobilization readiness, humanitarian, and contingency operations.

The Proposed Action would replace the existing single Evers MOA with four MOA's and establish three Air Traffic Control Assigned Airspaces (ATCAA). The new MOA's would be designated as Evers North, Evers Central, Evers South (11,000 feet to 18,000 feet Mean Sea Level [MSL]), and Evers Low (1,000 feet Above Ground Level [AGL] to 11,000 feet MSL). The three ATCAA's would be Diesel North, Diesel Central, and Diesel South (Flight Level [FL]180 [18,000 feet] to FL230 [23,000 feet]). The ATCAA boundaries would be coincidental with the proposed boundaries of Evers North, Central, and South MOA's.

The current configuration of the Evers MOA is too small to meet the continuing training program for ACC units and for air refueling operations, which are critical training multipliers for the F-16C fleet. The proposed expansion has been coordinated with FAA representatives at the Washington Center to minimize civilian air traffic encroachment while maintaining its boundaries within a single air traffic controlling center.

Under the Proposed Action, there would be no infrastructure changes, no grounddisturbing activities and no ordnance deployment within the proposed MOA's. No supersonic operations or release of chaff and flares would be conducted. Weekend and night time operations at all altitudes would be limited.

The National Guard Bureau intends to maximize the use of electronic transmittals during subsequent coordination phases of this project. A hard copy of the Draft and Final EA documents will be provided to your office for review. Enclosed is a copy of the distribution list for those agencies and organizations to be contacted regarding this EA (Att.2). If you consider any additional agencies should review and comment on this proposal, please feel free to include them in a re-distribution of this letter and the attached materials.

In order for the ANG to address your concerns, in a timely manner, please respond within 30 days of receipt of this letter. Please provide any comments you may have within 30 days of receipt of this letter to me at Ramón E. Ortiz, 3501 Fetchet Avenue, Joint Base Andrews MD 20762-5157 or email to ramon.e.ortiz2.civ@mail.mil. Thank you for your assistance.

Sincerely

RAMÓN E. ORTIZ, P.E. Technical Lead Environmental Planner NGB/A4AM - Plans and Requirements

2 Attachments: 1. Description of Proposed Action

2. IICEP Distribution List

The Air National Guard (ANG) is preparing an Environmental Assessment (EA) to consider the potential consequences to the human and natural environment associated with the modification, expansion, and utilization of the Evers Military Operations Airspace (MOA) to accommodate the training requirements of the 113th Wing (WG), District of Columbia. The 113 WG, stationed at Joint Base Andrews, Maryland, mission is to maintain a well-trained and well-equipped F-16C squadron available for prompt mobilization during war and to aid Allies during emergencies.

The purpose of the action is to expand the existing Evers MOA laterally and vertically to train and prepare for current and future conflicts. The existing MOA is 16 nautical mile [NM] x 30 NM over Highland County, Virginia and Pocahontas and Randolph counties, West Virginia. The airspace begins at 1,000 feet (ft) above ground level (AGL) and continues to 17,999 ft above mean sea level (MSL). The 113 WG maintains 30 combat mission ready (CMR) pilots to meet the Ready Aircrew Program (RAP) sortie and event requirements for training activities over land each year. The primary drivers of airspace shape, size, and feature requirements are the F-16C RAP Tasking Memorandum, in conjunction with AFI 11-2F-16V. These requirements define the minimum number and type of annual sorties, simulator missions and specific training events specialized aircrews must accomplish to sustain CMR pilots. Considering the notional timeline requirements for the F-16C, an 80 NM x 40 NM airspace represents the minimum lateral airspace required to effectively train to the 113 WG's widely varying missions.

The proposed Evers MOA airspace would occur over all or parts of the following West Virginia counties (Harrison, Barbour, Tucker, Pendleton, Lewis, Upshur, Randolph, Braxton, Webster, Pocahontas, Nicholas, and Greenbrier) and Virginia counties (Highland, Alleghany, Bath, and Botetourt). The Proposed Action would expand beyond the lateral footprint of the current Evers MOA, subdivide the new airspace into five portions (Figure 1) that increase the ability of air traffic control to accommodate civil operations, and establish three Air Traffic Control Assigned Airspaces (ATCAAs) above the MOAs (Figure 2). The components of the Proposed Action include:

- Delineate new airspace
 - Evers North, Center and South MOAs (11,000 ft 17,999 ft above MSL)
 - Evers Low MOA (1,000 ft AGL 10,999 ft above MSL)
 - Evers East MOA (1,000 ft AGL to 17,999 ft above MSL)
- Create three ATCAAs
 - Diesel North, Center and South ATCAA (Flight Level [FL]180 FL230 MSL)

Seven action alternatives were considered but were dismissed from detailed analysis because the alternatives did not meet the purpose and need for the action. The EA will analyze the Proposed Action and the No Action Alternative. Under the No Action Alternative, local and deployed units would continue losing adequate training opportunities, thus degrading the combat capability of the 113 WG.

Through the process of interagency and intergovernmental coordination for environmental planning (IICEP), the ANG will notify relevant federal, state, and local agencies, and federally recognized tribes to request their environmental concerns specific to the Proposed Action. The Draft EA will be available on the 113 WG website and sent to regional libraries to invite public participation during a 45-day comment period.




Figure 1. Proposed MOAs




Figure 2. Proposed ATCAAs

IICEP Recipients List Environmental Assessment

West Virginia & Virginia (Evers MOA)

		FIRST NAME	LAST NAME	TITLE	ORGANIZATION	MAILING ADDRESS	CITY	STATE	ZIP CODE	PHONE NUMBER	EMAIL ADDRESS
FEDERAL					ORGANIZATION		ciri	JIAIE	LIF CODE	THOME NOWBER	
USFWS VA	Mr.	Troy	Anderson	Supervisor	USFWS NE Region, Virginia Field Office	6669 Short Ln	Gloucester	VA	23061	(804) 693-6694	
USFWS WV	MR.	John	Schmidt	Project Leader	United States Fish and Wildlife Service West Virginia Field Office Ecological Services	90 Vance Drive	Elkins	wv	26241	304-636-6586	john_schmidt@fws.gov
USACE				Director	West Virginia USACE	502 Eighth Street	Huntington	wv	25701-2070	304-399-5211	
US National Forests WV	Mr.	Shawn	Cochran	Forest Supervisor	US National Forest	200 Sycamore Street	Elkins	wv	23241	(304) 636-1800	
US National Forests VA	Ms	Beth	LeMaster	Forest Supervisor	US National Forest	5162 Valleypointe Parkway	Roanoke	VA	24019	540-265-5100	
U.S. Geological Service	Ms.	Pamela	Ambrose	Administrative Officer	U.S. Geological Services	12201 Sunrise Valley Dr.	Reston	VA	20192	703-648-5953	pambrose@usgs.gov
USEPA	Mr.	Cosmo	Servidio	Regional Administrato	Environmental Protection Agency	Methodist Building 1060 Chapline Street	Wheeling	wv	26003-2995	215-814-2900	R3_RA@epa.gov
National Radio Quiet Zone(NRQZ)	Ms.	Paulette	Woody	NRQZ Administrator	Green Bank Observatory	155 Observatory Road	Green Bank	wv	24944-0002	304-456-2107	<u>nrqz@nrao.edu</u>
STATE											
Dept. of Environmental Quality				Director	Dept. of Environmental Protection	601 57th Street SE	Charleston	wv	25304	304-926-0440	
SHPO (WV) - Certified Mail	Mr.	Randall	Reid-Smith	State Historic Preservation Officer	Historic Preservation Office	1900 Kanawha Blvd East	Charleston	wv	25305-0300	304-558-0220	Susan.M.Pierce@wv.gov
SHPO (VA) - Certified Mail	Ms.	Julie	Langan	State Historic Preservation Officer	Dept. of Historic Resources	2801 Kensington Ave	Richmond	VA	23221	804-482-6087	julie.langan@dhr.virginia.gov
Dept. of Transportation (Aviation Division)				Director	USDOT Federal Aviation Administraton	301 Eagle Mt. Road, #133	Charleston	wv	23511	304-341-5387	
Dept. of Forestry	Mr.	Barry	Cook	State Forester/Directo	r	7 Players Club Dr.	Charleston	wv	25311	304-558-2788	Barry.L.Cook@wv.gov
Dept. of Natural Resources & Wildlife Resources Division (WV)	Mr.	John	Schmidt	Project Leader	West Virginia Ecological Services	90 Vance Drive	Elkins	wv	26241-9475	304-636-6586	john_schmidt@fws.gov
Dept. of Natural Resources & Wildlife Resources Division (VA)				Supervisor	Virginia Ecological Services	6669 Short Lane	Gloucester	VA	23061-4410	804-693-6694	troy_anderson@fws.gov
Dept. of Agriculture		Kris	Warner	State Director	West Virginia Dept. of Agriculture	1550 Earl Core Road, Suite 101	Morgantown	wv	26505	800-295-8228	
LOCAL BY COUNTY											
Harrison											
Chamber of Commerce & Economic Development	Ms.	Kim	Drummond	Director	Harrison County Chamber of Commerce	520 Main St.	Clarksburg	wv	26301	304-624-6331	
Barbour											
Chamber of Commerce					Barbour County Commision	26 North Main Street	Philippi	WV	26416	304-457-4339	
Economic Development					Barbour County Economic Development	134 N. Main Street	Philippi	wv	26416	304-457-1225	barbourcountywveda.org
Tucker											
Chamber of Commerce					Tucker County Chamber of Commerce	410 William Ave	Davis	wv	26260	304-259-5315	tuckerchamber@canaanvalley.org
Economic Development	Mr.	Steve	Leyh	Executive Director	Tucker County Development Authority	264 E. Avenue	Thomas	wv	26292	304-614-8839	tuckercounty@gmail.com
Pendleton											
Chamber of Commerce	Ms.	Laura	Brown	Executive Director	Pendleton County Chamber of Commerce	47 Maple Avenue	Franklin	wv	26807	304-358-3884	pencowv@sksrt.net
Economic Development					Pendleton County Economic and Community Development Authority	P.O. Box 602	Franklin	wv	26807	304-358-2074	eda@pendletoncounty.com
Lewis											
Chamber of Commerce					Lewis County Chamber of Commerce	115 East 2nd Street	Weston	WV	26452	304-269-2608	
Economic Development					Lewis County Economic Development	110 Center Ave, 2nd Floor	Weston	WV	26452	304-269-4993	lceda@lewiscountywv.org
Upshur											
Chamber of Commerce	Ms.	Tammy	Reger	Director	Buckhannon-Upshur Chamber of Commerce	14 East Main Street	Buckhannon	wv	26201	304-472-1722	info@gbuchamber.com
Economic Development	Mr.	Robert	Hinton	Executive Director	Upshur County Development Authority	30 E. Main Street	Budkhannon	wv	26201	304-472-1757	rob@upshurda.com
Randolph											

numberNNNo.												
name name <th< td=""><td>Chamber of Commerce</td><td>Ms.</td><td>Lisa</td><td>Messinger Woo</td><td>Executive Director</td><td>Elkins-Randolph County Chamber</td><td>10 Eleventh Street</td><td>Elkins</td><td>wv</td><td>26241</td><td>304-636-2717</td><td>chamber@erccc.com</td></th<>	Chamber of Commerce	Ms.	Lisa	Messinger Woo	Executive Director	Elkins-Randolph County Chamber	10 Eleventh Street	Elkins	wv	26241	304-636-2717	chamber@erccc.com
Ander adomande No No Norther Alter adomande No No Norther No No Norther Norther No Norther Norther No Norther No <th< th=""> N</th<>	Economic Development				Director	Randolph Development Authority	10 Eleventh Street	Elkins	wv	26241	304-637-0803	info@randolphwv.com
best Bern Bern <t< td=""><td>Highland (VA)</td><td></td><td></td><td></td><td></td><td></td><td></td><td></td><td></td><td></td><td></td><td></td></t<>	Highland (VA)											
main of main matrix main matrix	Chamber of Commerce				Director	Highland County Chamber of Commerce	P.O. Box 223	Monterey	VA	24465	540-468-2550	
index index <th< td=""><td>Economic Development</td><td>Ms.</td><td>Betty</td><td>Mitchell</td><td>Executive Director</td><td></td><td>61 Highland Center Drive</td><td>Monterey</td><td>VA</td><td>24465</td><td>540-468-4922</td><td>highlandcenterinfo@htcnet.org</td></th<>	Economic Development	Ms.	Betty	Mitchell	Executive Director		61 Highland Center Drive	Monterey	VA	24465	540-468-4922	highlandcenterinfo@htcnet.org
scame bit statu main performance	Braxton											
Heater No. No.<	Chamber of Commerce					Summersville Area Chamber of Commerce	19 Memorial Park Rd	Summersville	WV	26651	304-872-1588	
Name of ConnergyNo.N	Economic Development	Mr.	Richard	Jarvis	Director	Braxton County Development Authority	250 Skidmore Lane	Sutton	wv	26601	304-765-5900	
Image Image <th< td=""><td>Webster</td><td></td><td></td><td></td><td></td><td></td><td></td><td></td><td></td><td></td><td></td><td></td></th<>	Webster											
catacher conditioncondi	Chamber of Commerce	Ms.	Nicole	Dudley	Director	Richwood Area Chamber of Commerce	38 Edgewood Avenue	Richwood	wv	26261	304-846-6790	rwdchamber@frontier.com
Damber of Commers & ToomsongNo	Economic Development				Director		P.O. Box 4	Webster Springs	wv	26288	304-847-2145	wcda@websterwv.com
InvestigationInstruct	Pocahontas											
banker of commerce No No Percent Contropies Vegen Standard Sol Last Ridgewy St. Clifton Fore Vo. Advall Soles	Chamber of Commerce & Economic Development				Director		P.O. Box 272	Marlinton	wv	24954	304-799-4048	
Jamber of contract construct construct construct 	Alleghany (VA)											
community community performant (Mile Marked Ma	Chamber of Commerce				Director	Commerce	501 East Ridgeway St.	Clifton Forge	VA	24422	540-862-4969	
Linkber of CommerceNoNoNew New Concent of CommerceOne Sax Main StreetRichwoodNew New New New Concent Geogre Regional DevelopmentSak Nubber StreetRechwoodNew New New Concent Geogre Regional DevelopmentSak Nubber StreetRechwoodNew New New Concent Geogre Regional DevelopmentSak Nubber StreetRechwoodNew New New Concent Geogre Regional DevelopmentSak Nubber StreetRechwoodNubber StreetNubber Street<	Economic Development	Mr.	David	Nedved	Director		701 Kelly Road	Cumberland	MD	21502	301-777-5967	dnedved@alleganygov.org
connic beyongentkeykeynewnew forge segional Development Authority16 h. Heber StreetBeckleyW2501304-35.411Inition/MARGED.ArgGraneConnic DevelopmentConCo	Nicholas											
commend freework is leader of the service leader of the service <thl>leader of the serv</thl>	Chamber of Commerce				Director	Richwood Chamber of Commerce	One East Main Street	Richwood	wv	26261	304-846-6790	
independent	Economic Development				Director	0 0	116 N. Heber Street	Beckley	wv	25801	304-254-8115	info@NRGRDA.org
cononic DevelopmentIIIDirectorGreenbrier Valley Partnership804 Industrial Park, Suite 5MaweitonVV2495304-477.4Info@gved.comSath (VA)II<	Greenbrier											
Bath (VA)In <th< td=""><td>Chamber of Commerce</td><td></td><td></td><td></td><td>Director</td><td>Greater Greenbrier Chamber</td><td>200 W. Washington Street</td><td>Lewisburg</td><td>WV</td><td>24901</td><td>304-645-2818</td><td></td></th<>	Chamber of Commerce				Director	Greater Greenbrier Chamber	200 W. Washington Street	Lewisburg	WV	24901	304-645-2818	
Lamber of CommerceNNNDirectorCounty of Bath Chamber of Commerce2696 Main StreetHot SpringVA2445540-839-5409County of Bath Chamber of CommerceBoncourt (VA)NNN	Economic Development				Director	Greenbrier Valley Partnership	804 Industrial Park, Suite 5	Maxwelton	WV	24957	304-497-4	info@gvedc.com
And processAndRes <td>Bath (VA)</td> <td></td>	Bath (VA)											
Chamber of CommerceNNNDirectorBoteourt Country Chamber13 West Main StreetFincastleVA24090540-473-8230ControlEconomic DevelopmentNNNN24090540-473-8233ControlControlControlControlNSedo-473-8233ControlControlControlNSedo-473-8233ControlControlControlNSedo-473-8233ControlControlControlNSedo-473-8233ControlControlControlNSedo-473-8233ControlControlControlSedo-473-8233ControlControlControlSedo-473-8233ControlControlControlSedo-473-8233ControlControlControlSedo-473-8233ControlControlSedo-473-8233ControlControlSedo-473-8233ControlControlSedo-473-8233ControlControlSedo-473-8233ControlControlSedo-473-8233ControlControlSedo-473-8233ControlControlSedo-473-8233ControlControlSedo-473-8233ControlControlSedo-473-8233ControlControlSedo-473-8233ControlControlSedo-473-8233ControlControlSedo-473-8233ControlControlSedo-473-8233ControlControlSedo-473-8233ControlControlSedo-473-8233ControlControlSedo-473-8233ControlSedo-473-8233ControlSedo-473-8233ControlSedo-473-8233ControlSedo-473-82	Chamber of Commerce				Director	County of Bath Chamber of Commerce	2696 Main Street	Hot Springs	VA	24445	540-839-5409	
Conomic DevelopmentImage: Second DevelopmentDirectorBitedout County Economic DevelopmentOne W. Main StreetFinicatileVA24090540-473-8233Image: Second DevelopmentTRIBES (Certified Mail)Image: Second DevelopmentDirectorDirectorSecond DevelopmentDirectorDirectorSecond DevelopmentDirectorDi	Borteourt (VA)											
TRIBES (Certified Mail)Image: Second Sec	Chamber of Commerce				Director	Botetourt Country Chamber	13 West Main Street	Fincastle	VA	24090	540-473-8280	
Delaware TribeChesterBrooksChiefEastern Oklahoma5100 Tuxedo Blvd.BartlesvilleOK74006-2838(918) 337-6590cbrooks@delawaretribe.orgDelaware NationDeborahDotsonPresidentSouthern PlainsP.O. Box 825AnadarkoOK74065(918) 436-0671bill-baker@delawarenation.comCherokee NationBill JohnBakerPrincipal ChiefEastern OklahomaP.O. Box 948TahlequahOK74465(918) 456-0671bill-baker@derokee.orgJuited Keetowah Band of CherokeeJoeBunchChiefEastern OklahomaP.O. Box 7466TahlequahOK74465(918) 871-2800jbunch@ukb-nsn.govSeneca Nation of IndiansRickeyArstrong, Sr.PresidentEastern Oklahoma23701 South 655 RoadGroveOK74344(918) 787-5452wfisher@sctribe.comSkahoma)WilliamFisherChiefEastern Oklahoma23701 South 655 RoadGroveOK74344(918) 787-5452wfisher@sctribe.comTuscarora NationLeoHenryChiefEastern2006 Mt. Hope RoadLewistownNY14092(716) 601-4777Chickahominy Indian TribeMr.StephenAdkinsChiefChickahominy Indian Tribe7240 Adkins RoadCharles CityVA23030804-652-4701Info@charlescity.orgChickahominy Indian SMr.GeneAdkinsChiefChickahominy Indians1220 Mount Pleasant RoadProvidence ForgeVA23140804-966-7815	Economic Development				Director	Botetourt County Economic Development	One W. Main Street	Fnicastle	VA	24090	540-473-8233	
Delaware NationDeborahDotsonPresidentSouthern PlainsP.O. Box 825AnadarkoOK73005(405) 247-2448ddotson@delawarenation.comCherokee NationBill JohnBakerPrincipal ChiefEastern OklahomaP.O. Box 948TahlequahOK74465(918) 456-0671bill-baker@cherokee.orgInited Keetowah Band of CherokeejoeBunchChiefEastern OklahomaP.O. Box 746TahlequahOK74465(918) 871-2800jbunch@ukb-nsn.govseneca Nation of IndiansRickeyArstrong, Sr.PresidentEasternBatern90 Ohi:Yo' WaySalamancaNY14779(716) 945-1790Charisse.ground@sni.orgSeneca-Cayuga Nation (formerly Tribe of Dklahoma)WilliamFisherChiefEastern Oklahoma23701 South 655 RoadGroveOK74464(918) 787-5452wfisher@sctribe.comIf uscarora NationLeoHenryChiefEastern Oklahoma2006 Mt. Hope RoadLewistownNY14029(716) 601-4737Chickahominy Indian TribeMr.StephenAdkinsChiefChickahominy Indian Tribe7240 Adkins RoadCharles CityVA23030804-652-4701info@charlescity.orgChickahominy IndiansMr.GeneAdkinsChiefChickahominy Indian - Eastern Division3120 Mount Pleasant RoadProvidence ForgeVA23140804-966-7815Chickahominy IndiansMr.DanBrahamChiefChickahominy Indians - Eastern Division3120 Mount	TRIBES (Certified Mail)											
Cherokee NationNoBakerPrincipal ChiefEastern OklahomaP.O. Box 948TahlequahOK74465918, 945-0671bill-baker@cherokee.orgUnited Keetoowah Band of Cherokee ndiansjoeBunchChiefEastern OklahomaP.O. Box 746TahlequahOK74465918, 912-2800jounch@ukb-nsn.govSeneca Nation of IndiansRickeyArstrong, Sr.PresidentEastern Oklahoma90 Ohi:Yo' WaySalamancaNY14779716) 945-1790Charisse.ground@sni.orgSeneca-Cayuga Nation (formerly Tribe of Dklahoma)WilliamFisherChiefEastern Oklahoma23701 South 655 RoadGroveOK74446(918, 787-5452wfisher@sctribe.comUsacaror NationILeoHenryChiefEastern Oklahominy Indian Tribe23701 South 655 RoadGroveOK74446(918, 787-5452wfisher@sctribe.comChickahominy Indian TribeMr.StephenAdkinsChiefEastern Oklahominy Indian Tribe206 Mt. Hope RoadLewistownNY14092(716) 601-4737Chickahominy Indian TribeMr.StephenAdkinsChiefChickahominy Indian Tribe3120 Mount Pleasant RoadProvidence ForgeVA2310804-652-4701info@charlescity.orgChickahominy Indian NationNrDanStahenChiefChiefChickahominy Indian Tribe3120 Mount Pleasant RoadProvidence ForgeVA23140804-966-7815Chickahominy Indian NationNDanDanNona I	Delaware Tribe		Chester	Brooks	Chief	Eastern Oklahoma	5100 Tuxedo Blvd.	Bartlesville	ОК	74006-2838	(918) 337-6590	cbrooks@delawaretribe.org
Jnied Keetoowah Band of Cherokee Joe Bunch Chief Eastern Oklahoma P.O. Box 746 Tahlequah OK 74465 [918) 871-2800 jbunch@ukb-nsn.gov seneca Nation of Indians Rickey Astrong, Sr. President Eastern Oklahoma 90 Ohi:Y0' Way Salamanca NY 14779 [716) 945-1790 Charisse.ground@sni.org seneca-Cayuga Nation (formerly Tribe of Villiam Fisher Chief Eastern Oklahoma 23701 South 655 Road Grove OK 74446 [918) 787-5452 wfisher@sctribe.com Subahoma) Uklahoma) Fisher Chief Eastern Oklahoma 2006 Mt. Hope Road Lewistown NY 14092 [716) 601-4737 wfisher@sctribe.com Chickahominy Indian Tribe Mr. Stephen Adkins Chief Eastern Oklahominy Indian Tribe 206 Mt. Hope Road Lewistown NY 14092 [716) 601-4737 info@charlescity.org Chickahominy Indian Tribe Mr. Stephen Adkins Chief Chickahominy Indian Tribe 2200 Adkins Road Charlescity VA 2300 804-652-4701 info@charlescity.org Chickahominy Indian Tribe Pan <t< td=""><td>Delaware Nation</td><td></td><td>Deborah</td><td>Dotson</td><td>President</td><td>Southern Plains</td><td>P.O. Box 825</td><td>Anadarko</td><td>ОК</td><td>73005</td><td></td><td>ddotson@delawarenation.com</td></t<>	Delaware Nation		Deborah	Dotson	President	Southern Plains	P.O. Box 825	Anadarko	ОК	73005		ddotson@delawarenation.com
ndians i loe Bunch Chief Eatern Oklahoma P.O. Box 746 Tahlequah OK 7446 918 971-2800 jbunch@ubchsn.gov seneca Nation of Indians i Rickey Astrong, Sr. President Eastern Oklahoma 90h:Yo' Way Salamaca NY 14779 (76) 945-1790 Charise.ground@sni.org Seneca-Cayuga Nation (formerly Tribe of Dklahoma) Villiam Fisher Chief Eastern Oklahoma 2370 South 655 Road Grove OK 74344 (18) 873-5452 wfisher@sctribe.com ruscarora Nation Lo Len Chief Eastern Oklahoma 2006 Mt. Hope Road Lewistown NY 14092 (76) 601-4737 Misher@sctribe.com chickahominy Indian Tribe Mr. Stephen Akinso Chief Chickahominy Indian Tribe 240 Akins Road Charles City, and NY 14092 760 601-4737 Indecharlescity.org chickahominy Indian Tribe Mr. Stephen Akinso Chief Chickahominy Indian S-Eastern Division 3120 Mount Pleasant Road Providence Foreg VA 23100 804-966-7815 Indecharlescity.org chicka	Cherokee Nation		Bill John	Baker	Principal Chief	Eastern Oklahoma	P.O. Box 948	Tahlequah	OK	74465	(918) 456-0671	bill-baker@cherokee.org
Seneca-Cayuga Nation (formerly Tribe of William Fisher Vief Eastern Oklahoma 23701 South 655 Road Grove OK 74344 [918] 787-5452 wfisher@sctribe.com Oklahoma) Leo Henry Chief Eastern Oklahoma 2006 Mt. Hope Road Lewistown NY 14092 [716] 601-4737 Chickahominy Indian Tribe Mr. Stephen Adkins Chief Chickahominy Indian Tribe 7240 Adkins Road Charles City VA 23030 804-652-4701 info@charlescity.org Chickahominy Indian S Mr. Gene Adkins Chief Chickahominy Indians - Eastern Division 3120 Mount Pleasant Road Providence Forge VA 23140 804-966-7815 Vonacan Indian Nation Mr. Dan Branham Chief Monacan Indian Nation 104 Walnut Place Lynchburg VA 24502 434-946-0389	United Keetoowah Band of Cherokee Indians		Joe	Bunch	Chief	Eastern Oklahoma	P.O. Box 746	Tahlequah	ОК	74465	(918) 871-2800	jbunch@ukb-nsn.gov
Oklahoma Villiam Fisher Chief Eastern Oklahoma 2370 South 655 Road Grove OK 7434 918 787-5452 winsher@sctribe.com Lucarora Nation Image: Septem	Seneca Nation of Indians		Rickey	Arstrong, Sr.	President	Eastern	90 Ohi:Yo' Way	Salamanca	NY	14779	(716) 945-1790	Charisse.ground@sni.org
Chickahominy Indian Tribe Mr. Stephen Adkins Chief Chickahominy Indian Tribe 7240 Adkins Road Charles City VA 23030 804-652-4701 Info@charlescity.org Chickahominy Indian Tribe Mr. Gene Adkins Chief Chickahominy Indian Tribe 3120 Mount Pleasant Road Providence Forge VA 23140 804-652-4701 Info@charlescity.org Vonacan Indian Nation Mr. Dan Branham Chief Monacan Indian Nation 104 Walnut Place Lynchburg VA 24502 434-946-0389 Info@charlescity.org	Seneca-Cayuga Nation (formerly Tribe of Oklahoma)		William	Fisher	Chief	Eastern Oklahoma	23701 South 655 Road	Grove	ОК	74344	(918) 787-5452	wfisher@sctribe.com
Chickahominy Indians Mr. Gene Adkins Chief Chickahominy Indians - Eastern Division 3120 Mount Pleasant Road Providence Forge VA 23140 804-966-7815 Vonacan Indian Nation Mr. Dan Branham Chief Monacan Indian Nation 104 Walnut Place Lynchburg VA 24502 434-946-0389	Tuscarora Nation		Leo	Henry	Chief	Eastern	2006 Mt. Hope Road	Lewistown	NY	14092	(716) 601-4737	
Monacan Indian Nation Mr. Dan Branham Chief Monacan Indian Nation 104 Walnut Place Lynchburg VA 24502 434-946-0389	Chickahominy Indian Tribe	Mr.	Stephen	Adkins	Chief	Chickahominy Indian Tribe	7240 Adkins Road	Charles City	VA	23030	804-652-4701	info@charlescity.org
	Chickahominy Indians	Mr.	Gene	Adkins	Chief	Chickahominy Indians - Eastern Division	3120 Mount Pleasant Road	Providence Forge	VA	23140	804-966-7815	
Vansemond Indian Tribe Mr. Lee Inckamy Chief Nansemond Indian Tribe 5005 Moshy Road Virginia Reach VA 23455	Monacan Indian Nation	Mr.	Dan	Branham	Chief	Monacan Indian Nation	104 Walnut Place	Lynchburg	VA	24502	434-946-0389	
	Nansemond Indian Tribe	Mr.	Lee	Lockamy	Chief	Nansemond Indian Tribe	5005 Mosby Road	Virginia Beach	VA	23455		

Rappahannock Tribe	Ms.	Anne	Richardson	Chief	Rappahannock Tribe	5036 Indian Neck Road	Indian Neck	VA	23148	804-769-0260	info@rappahannocktribe.org
Upper Mattaponi Indian Tribe	Mr.	Frank	Adams	Chief	Upper Mattaponi Indian Tribe	P.O. Box 184	King William	VA	23086	804-769-0041	info@umitribe.org
Airports											
Elkins-Randolph Co (EKN)	Ms.	Mary	Ricottilli	Airport Manager	Elkins-Randolph Cty Airport Authority	400 Airport Rd	Elkins	WV	26241	304-636-2726	
Upshur Co Regional (W22)	Mr.	James	Wilt	Airport Manager	Bunkhannon-Upshor Airport Authority	630 Airport Rd, Box 1042	Bunkhannon	WV	26201	304-472-9437	
Greenbrier Valley (LWB)	Mr.	Stephen	Snyder	Airport Manager	Greenbrier Cty Airport Authority	584 Airport Rd, Box 1	Lewisburg	WV	24901	304-645-3961	
Ingalls Field (HSP)	Mr.	Eric	Thompson	Airport Manager	Bath Cty Airport Authority	6240 Airport Rd	Hot Springs	WV	24445	540-839-5326	
Deer Creek Farm (WV00)	Mr.	Phillip	Doolittle	Airport Manager	(privately owned airport)	199 Green Bank Rd	Arbovale	WV	24915	304-456-4827	
Hannah Field (7VA9)	Mr.	Rob	Nicholson	Airport Manager	(privately owned airport)	1317 N. Bay Shore Dr	Virginia Beach	VA	23451	757-621-1224	kingofused@aol.com
Singleton (97VA)	Mr/Mr	John&Cathy	Singleton	Airport Manager	(privately owned airport)	PO Box 116	Warm Springs	VA	24484	703-839-5009	-
Green Bank Observatory (WV52)	Mr.	Michael	Holstine	Airport Manager	(privately owned airport)	PO Box 2	Green Bank	WV	24944	304-456-2011	
Special Interest Groups											
AOPA	Mr.	Rune	Duke	Sr Director	Aircraft Owners & Pilots Association	50 F St. NW, Ste 750	Washington	DC	20001	202-737-7950	rune.duke@aopa.org
Green Bank Observatory (NRQZ)	Ms.	Paulette	Woody	NRQZ Administrator	Green Bank Observatory	155 Observatory Rd, PO Box 2	Green Bank	WV	24944	304-456-2107	pwoody@nrao.edu
NBAA	Ms.	Hedi	Williams	Director	National Business Aviation Association	1200 G St. NW, Ste 1100	Washington	DC	20005	202-783-9255	hwilliams@nbaa.org



13 June 2019

Sample Agency Letter Sample Agency Sample Address Sample Address

To Whom it May Concern

The Air National Guard (ANG) Joint Base Andrews, Maryland is preparing an Environmental Assessment (EA) for proposed Modification and Addition of Airspace Utilization of Evers Military Operations Airspace (MOA) to accommodate the113th Wing (WG) training requirements of the District of Columbia Air National Guard (DCANG). Pursuant to the National Environmental Policy Act (NEPA) of 1969 (42 United States Code [USC] 4321–4347), Council on Environmental Quality (CEQ) Regulations for Implementing the Procedural Provisions of NEPA (40 Code of Federal Regulations [CFR] Sections 1500–1508), and 32 CFR Part 989, et seq., the ANG will prepare an EA that considers the potential consequences to human health and the natural environment. In accordance with Executive Order 12372, Intergovernmental Review of Federal Programs, we are writing this letter to advise you of this effort and request your assistance in identifying any potential issues related to the proposal.

The National Guard Bureau (NGB) has invited the Federal Aviation Administration (FAA) to be a cooperating agency in the EA. The EA will assess the effects of the Proposed Action and will include analysis of the required No-Action alternative. Enclosed, please find a detailed description of the Proposed Action (Att.1).

The DCANG's mission is to maintain a well-trained and well-equipped F-16C squadron available for prompt mobilization during war and also provide assistance to Allies during emergencies. The federal mission during peacetime has the combat ready unit assigned to the Air Combat Command (ACC) to carry out missions compatible with training, mobilization readiness, humanitarian, and contingency operations.

The Proposed Action would replace the existing single Evers MOA with four MOA's and establish three Air Traffic Control Assigned Airspaces (ATCAA). The new MOA's would be designated as Evers North, Evers Central, Evers South (11,000 feet to 18,000 feet Mean Sea Level [MSL]), and Evers Low (1,000 feet Above Ground Level [AGL] to 11,000 feet MSL). The three ATCAA's would be Diesel North, Diesel Central, and Diesel South (Flight Level [FL]180 [18,000 feet] to FL230 [23,000 feet]). The ATCAA boundaries would be coincidental with the proposed boundaries of Evers North, Central, and South MOA's.

The current configuration of the Evers MOA is too small to meet the continuing training program for ACC units and for air refueling operations, which are critical training multipliers for the F-16C fleet. The proposed expansion has been coordinated with FAA representatives at the Washington Center to minimize civilian air traffic encroachment while maintaining its boundaries within a single air traffic controlling center.

Under the Proposed Action, there would be no infrastructure changes, no grounddisturbing activities and no ordnance deployment within the proposed MOA's. No supersonic operations or release of chaff and flares would be conducted. Weekend and night time operations at all altitudes would be limited.

The National Guard Bureau intends to maximize the use of electronic transmittals during subsequent coordination phases of this project. A hard copy of the Draft and Final EA documents will be provided to your office for review. Enclosed is a copy of the distribution list for those agencies and organizations to be contacted regarding this EA (Att.2). If you consider any additional agencies should review and comment on this proposal, please feel free to include them in a re-distribution of this letter and the attached materials.

In order for the ANG to address your concerns, in a timely manner, please respond within 30 days of receipt of this letter. Please provide any comments you may have within 30 days of receipt of this letter to me at Ramón E. Ortiz, 3501 Fetchet Avenue, Joint Base Andrews MD 20762-5157 or email to ramon.e.ortiz2.civ@mail.mil. Thank you for your assistance.

Sincerely

RAMÓN E. ORTIZ, P.E. Technical Lead Environmental Planner NGB/A4AM - Plans and Requirements

2 Attachments:

- 1. Description of Proposed Action
- 2. IICEP Distribution List

The Air National Guard (ANG) is preparing an Environmental Assessment (EA) to consider the potential consequences to the human and natural environment associated with the modification, expansion, and utilization of the Evers Military Operations Airspace (MOA) to accommodate the training requirements of the 113th Wing (WG), District of Columbia. The 113 WG, stationed at Joint Base Andrews, Maryland, mission is to maintain a well-trained and well-equipped F-16C squadron available for prompt mobilization during war and to aid Allies during emergencies.

The purpose of the action is to expand the existing Evers MOA laterally and vertically to train and prepare for current and future conflicts. The existing MOA is 16 nautical mile [NM] x 30 NM over Highland County, Virginia and Pocahontas and Randolph counties, West Virginia. The airspace begins at 1,000 feet (ft) above ground level (AGL) and continues to 17,999 ft above mean sea level (MSL). The 113 WG maintains 30 combat mission ready (CMR) pilots to meet the Ready Aircrew Program (RAP) sortie and event requirements for training activities over land each year. The primary drivers of airspace shape, size, and feature requirements are the F-16C RAP Tasking Memorandum, in conjunction with AFI 11-2F-16V. These requirements define the minimum number and type of annual sorties, simulator missions and specific training events specialized aircrews must accomplish to sustain CMR pilots. Considering the notional timeline requirements for the F-16C, an 80 NM x 40 NM airspace represents the minimum lateral airspace required to effectively train to the 113 WG's widely varying missions.

The proposed Evers MOA airspace would occur over all or parts of the following West Virginia counties (Harrison, Barbour, Tucker, Pendleton, Lewis, Upshur, Randolph, Braxton, Webster, Pocahontas, Nicholas, and Greenbrier) and Virginia counties (Highland, Alleghany, Bath, and Botetourt). The Proposed Action would expand beyond the lateral footprint of the current Evers MOA, subdivide the new airspace into five portions (Figure 1) that increase the ability of air traffic control to accommodate civil operations, and establish three Air Traffic Control Assigned Airspaces (ATCAAs) above the MOAs (Figure 2). The components of the Proposed Action include:

- Delineate new airspace
 - Evers North, Center and South MOAs (11,000 ft 17,999 ft above MSL)
 - Evers Low MOA (1,000 ft AGL 10,999 ft above MSL)
 - Evers East MOA (1,000 ft AGL to 17,999 ft above MSL)
- Create three ATCAAs
 - Diesel North, Center and South ATCAA (Flight Level [FL]180 FL230 MSL)

Seven action alternatives were considered but were dismissed from detailed analysis because the alternatives did not meet the purpose and need for the action. The EA will analyze the Proposed Action and the No Action Alternative. Under the No Action Alternative, local and deployed units would continue losing adequate training opportunities, thus degrading the combat capability of the 113 WG.

Through the process of interagency and intergovernmental coordination for environmental planning (IICEP), the ANG will notify relevant federal, state, and local agencies, and federally recognized tribes to request their environmental concerns specific to the Proposed Action. The Draft EA will be available on the 113 WG website and sent to regional libraries to invite public participation during a 45-day comment period.




Figure 1. Proposed MOAs




Figure 2. Proposed ATCAAs

IICEP Recipients List Environmental Assessment

West Virginia & Virginia (Evers MOA)

		FIRST NAME	LAST NAME	TITLE	ORGANIZATION	MAILING ADDRESS	CITY	STATE	ZIP CODE	PHONE NUMBER	EMAIL ADDRESS
FEDERAL					ORGANIZATION		ciri	JIAIE	LIF CODE	THOME NOWBER	
USFWS VA	Mr.	Troy	Anderson	Supervisor	USFWS NE Region, Virginia Field Office	6669 Short Ln	Gloucester	VA	23061	(804) 693-6694	
USFWS WV	MR.	John	Schmidt	Project Leader	United States Fish and Wildlife Service West Virginia Field Office Ecological Services	90 Vance Drive	Elkins	wv	26241	304-636-6586	john_schmidt@fws.gov
USACE				Director	West Virginia USACE	502 Eighth Street	Huntington	wv	25701-2070	304-399-5211	
US National Forests WV	Mr.	Shawn	Cochran	Forest Supervisor	US National Forest	200 Sycamore Street	Elkins	wv	23241	(304) 636-1800	
US National Forests VA	Ms	Beth	LeMaster	Forest Supervisor	US National Forest	5162 Valleypointe Parkway	Roanoke	VA	24019	540-265-5100	
U.S. Geological Service	Ms.	Pamela	Ambrose	Administrative Officer	U.S. Geological Services	12201 Sunrise Valley Dr.	Reston	VA	20192	703-648-5953	pambrose@usgs.gov
USEPA	Mr.	Cosmo	Servidio	Regional Administrato	Environmental Protection Agency	Methodist Building 1060 Chapline Street	Wheeling	wv	26003-2995	215-814-2900	R3_RA@epa.gov
National Radio Quiet Zone(NRQZ)	Ms.	Paulette	Woody	NRQZ Administrator	Green Bank Observatory	155 Observatory Road	Green Bank	wv	24944-0002	304-456-2107	<u>nrqz@nrao.edu</u>
STATE											
Dept. of Environmental Quality				Director	Dept. of Environmental Protection	601 57th Street SE	Charleston	wv	25304	304-926-0440	
SHPO (WV) - Certified Mail	Mr.	Randall	Reid-Smith	State Historic Preservation Officer	Historic Preservation Office	1900 Kanawha Blvd East	Charleston	wv	25305-0300	304-558-0220	Susan.M.Pierce@wv.gov
SHPO (VA) - Certified Mail	Ms.	Julie	Langan	State Historic Preservation Officer	Dept. of Historic Resources	2801 Kensington Ave	Richmond	VA	23221	804-482-6087	julie.langan@dhr.virginia.gov
Dept. of Transportation (Aviation Division)				Director	USDOT Federal Aviation Administraton	301 Eagle Mt. Road, #133	Charleston	wv	23511	304-341-5387	
Dept. of Forestry	Mr.	Barry	Cook	State Forester/Directo	r	7 Players Club Dr.	Charleston	wv	25311	304-558-2788	Barry.L.Cook@wv.gov
Dept. of Natural Resources & Wildlife Resources Division (WV)	Mr.	John	Schmidt	Project Leader	West Virginia Ecological Services	90 Vance Drive	Elkins	wv	26241-9475	304-636-6586	john_schmidt@fws.gov
Dept. of Natural Resources & Wildlife Resources Division (VA)				Supervisor	Virginia Ecological Services	6669 Short Lane	Gloucester	VA	23061-4410	804-693-6694	troy_anderson@fws.gov
Dept. of Agriculture		Kris	Warner	State Director	West Virginia Dept. of Agriculture	1550 Earl Core Road, Suite 101	Morgantown	wv	26505	800-295-8228	
LOCAL BY COUNTY											
Harrison											
Chamber of Commerce & Economic Development	Ms.	Kim	Drummond	Director	Harrison County Chamber of Commerce	520 Main St.	Clarksburg	wv	26301	304-624-6331	
Barbour											
Chamber of Commerce					Barbour County Commision	26 North Main Street	Philippi	WV	26416	304-457-4339	
Economic Development					Barbour County Economic Development	134 N. Main Street	Philippi	wv	26416	304-457-1225	barbourcountywveda.org
Tucker											
Chamber of Commerce					Tucker County Chamber of Commerce	410 William Ave	Davis	wv	26260	304-259-5315	tuckerchamber@canaanvalley.org
Economic Development	Mr.	Steve	Leyh	Executive Director	Tucker County Development Authority	264 E. Avenue	Thomas	wv	26292	304-614-8839	tuckercounty@gmail.com
Pendleton											
Chamber of Commerce	Ms.	Laura	Brown	Executive Director	Pendleton County Chamber of Commerce	47 Maple Avenue	Franklin	wv	26807	304-358-3884	pencowv@sksrt.net
Economic Development					Pendleton County Economic and Community Development Authority	P.O. Box 602	Franklin	wv	26807	304-358-2074	eda@pendletoncounty.com
Lewis											
Chamber of Commerce					Lewis County Chamber of Commerce	115 East 2nd Street	Weston	WV	26452	304-269-2608	
Economic Development					Lewis County Economic Development	110 Center Ave, 2nd Floor	Weston	WV	26452	304-269-4993	lceda@lewiscountywv.org
Upshur											
Chamber of Commerce	Ms.	Tammy	Reger	Director	Buckhannon-Upshur Chamber of Commerce	14 East Main Street	Buckhannon	wv	26201	304-472-1722	info@gbuchamber.com
Economic Development	Mr.	Robert	Hinton	Executive Director	Upshur County Development Authority	30 E. Main Street	Budkhannon	wv	26201	304-472-1757	rob@upshurda.com
Randolph											

numberNNNo.												
name name <th< td=""><td>Chamber of Commerce</td><td>Ms.</td><td>Lisa</td><td>Messinger Woo</td><td>Executive Director</td><td>Elkins-Randolph County Chamber</td><td>10 Eleventh Street</td><td>Elkins</td><td>wv</td><td>26241</td><td>304-636-2717</td><td>chamber@erccc.com</td></th<>	Chamber of Commerce	Ms.	Lisa	Messinger Woo	Executive Director	Elkins-Randolph County Chamber	10 Eleventh Street	Elkins	wv	26241	304-636-2717	chamber@erccc.com
Ander adomande No No Norther Alter adomande No No Norther No No Norther Norther No Norther Norther No Norther No <th< th=""> N</th<>	Economic Development				Director	Randolph Development Authority	10 Eleventh Street	Elkins	wv	26241	304-637-0803	info@randolphwv.com
best Bern Bern <t< td=""><td>Highland (VA)</td><td></td><td></td><td></td><td></td><td></td><td></td><td></td><td></td><td></td><td></td><td></td></t<>	Highland (VA)											
main of main matrix main matrix	Chamber of Commerce				Director	Highland County Chamber of Commerce	P.O. Box 223	Monterey	VA	24465	540-468-2550	
index index <th< td=""><td>Economic Development</td><td>Ms.</td><td>Betty</td><td>Mitchell</td><td>Executive Director</td><td></td><td>61 Highland Center Drive</td><td>Monterey</td><td>VA</td><td>24465</td><td>540-468-4922</td><td>highlandcenterinfo@htcnet.org</td></th<>	Economic Development	Ms.	Betty	Mitchell	Executive Director		61 Highland Center Drive	Monterey	VA	24465	540-468-4922	highlandcenterinfo@htcnet.org
scame bit statu main performance	Braxton											
Heater No. No.<	Chamber of Commerce					Summersville Area Chamber of Commerce	19 Memorial Park Rd	Summersville	WV	26651	304-872-1588	
Name of ConnergyNo.N	Economic Development	Mr.	Richard	Jarvis	Director	Braxton County Development Authority	250 Skidmore Lane	Sutton	wv	26601	304-765-5900	
Image Image <th< td=""><td>Webster</td><td></td><td></td><td></td><td></td><td></td><td></td><td></td><td></td><td></td><td></td><td></td></th<>	Webster											
catacher conditioncondi	Chamber of Commerce	Ms.	Nicole	Dudley	Director	Richwood Area Chamber of Commerce	38 Edgewood Avenue	Richwood	wv	26261	304-846-6790	rwdchamber@frontier.com
Damber of Commers & ToomsongNo	Economic Development				Director		P.O. Box 4	Webster Springs	wv	26288	304-847-2145	wcda@websterwv.com
InvestigationInstruct	Pocahontas											
banker of commerce No No Percent Contropies Vegen Standard Sol Last Ridgewy St. Clifton Fore Vo. Advall Soles	Chamber of Commerce & Economic Development				Director		P.O. Box 272	Marlinton	wv	24954	304-799-4048	
Jamber of contract construct construct construct 	Alleghany (VA)											
community community performant (Mile Marked Ma	Chamber of Commerce				Director	Commerce	501 East Ridgeway St.	Clifton Forge	VA	24422	540-862-4969	
Linkber of CommerceNoNoNew New Concent of CommerceOne Sax Main StreetRichwoodNew New New New Concent Geogre Regional DevelopmentSak Nubber StreetRechwoodNew New New Concent Geogre Regional DevelopmentSak Nubber StreetRechwoodNew New New Concent Geogre Regional DevelopmentSak Nubber StreetRechwoodNew New New Concent Geogre Regional DevelopmentSak Nubber StreetRechwoodNubber StreetNubber Street<	Economic Development	Mr.	David	Nedved	Director		701 Kelly Road	Cumberland	MD	21502	301-777-5967	dnedved@alleganygov.org
connic beyongentkeykeynewnew forge segional Development Authority16 h. Heber StreetBeckleyW2501304-35.411Inition/MARGED.ArgGraneConnic DevelopmentConCo	Nicholas											
commend freework is leader of the service leader of the service <thl>leader of the serv</thl>	Chamber of Commerce				Director	Richwood Chamber of Commerce	One East Main Street	Richwood	wv	26261	304-846-6790	
independent	Economic Development				Director	0 0	116 N. Heber Street	Beckley	wv	25801	304-254-8115	info@NRGRDA.org
cononic DevelopmentIIIDirectorGreenbrier Valley Partnership804 Industrial Park, Suite 5MaweitonVV2495304-477.4Info@gved.comSath (VA)II<	Greenbrier											
Bath (VA)In <th< td=""><td>Chamber of Commerce</td><td></td><td></td><td></td><td>Director</td><td>Greater Greenbrier Chamber</td><td>200 W. Washington Street</td><td>Lewisburg</td><td>WV</td><td>24901</td><td>304-645-2818</td><td></td></th<>	Chamber of Commerce				Director	Greater Greenbrier Chamber	200 W. Washington Street	Lewisburg	WV	24901	304-645-2818	
Lamber of CommerceNNNDirectorCounty of Bath Chamber of Commerce2696 Main StreetHot SpringVA2445540-839-5409County of Bath Chamber of CommerceBoncourt (VA)NNN	Economic Development				Director	Greenbrier Valley Partnership	804 Industrial Park, Suite 5	Maxwelton	WV	24957	304-497-4	info@gvedc.com
And processAndRes <td>Bath (VA)</td> <td></td>	Bath (VA)											
Chamber of CommerceNNNDirectorBoteourt Country Chamber13 West Main StreetFincastleVA24090540-473-8230ControlEconomic DevelopmentNNNN24090540-473-8233ControlControlControlControlNSedo-473-8233ControlControlControlNSedo-473-8233ControlControlControlNSedo-473-8233ControlControlControlNSedo-473-8233ControlControlControlNSedo-473-8233ControlControlControlSedo-473-8233ControlControlControlSedo-473-8233ControlControlControlSedo-473-8233ControlControlControlSedo-473-8233ControlControlSedo-473-8233ControlControlSedo-473-8233ControlControlSedo-473-8233ControlControlSedo-473-8233ControlControlSedo-473-8233ControlControlSedo-473-8233ControlControlSedo-473-8233ControlControlSedo-473-8233ControlControlSedo-473-8233ControlControlSedo-473-8233ControlControlSedo-473-8233ControlControlSedo-473-8233ControlControlSedo-473-8233ControlControlSedo-473-8233ControlControlSedo-473-8233ControlControlSedo-473-8233ControlSedo-473-8233ControlSedo-473-8233ControlSedo-473-8233ControlSedo-473-82	Chamber of Commerce				Director	County of Bath Chamber of Commerce	2696 Main Street	Hot Springs	VA	24445	540-839-5409	
Conomic DevelopmentImage: Second DevelopmentDirectorBitedout County Economic DevelopmentOne W. Main StreetFinicatileVA24090540-473-8233Image: Second DevelopmentTRIBES (Certified Mail)Image: Second DevelopmentDirectorDirectorSecond DevelopmentDirectorDirectorSecond DevelopmentDirectorDi	Borteourt (VA)											
TRIBES (Certified Mail)Image: Second Sec	Chamber of Commerce				Director	Botetourt Country Chamber	13 West Main Street	Fincastle	VA	24090	540-473-8280	
Delaware TribeChesterBrooksChiefEastern Oklahoma5100 Tuxedo Blvd.BartlesvilleOK74006-2838(918) 337-6590cbrooks@delawaretribe.orgDelaware NationDeborahDotsonPresidentSouthern PlainsP.O. Box 825AnadarkoOK74065(918) 436-0671bill-baker@delawarenation.comCherokee NationBill JohnBakerPrincipal ChiefEastern OklahomaP.O. Box 948TahlequahOK74465(918) 456-0671bill-baker@derokee.orgJuited Keetowah Band of CherokeeJoeBunchChiefEastern OklahomaP.O. Box 7466TahlequahOK74465(918) 871-2800jbunch@ukb-nsn.govSeneca Nation of IndiansRickeyArstrong, Sr.PresidentEastern Oklahoma23701 South 655 RoadGroveOK74344(918) 787-5452wfisher@sctribe.comSkahoma)WilliamFisherChiefEastern Oklahoma23701 South 655 RoadGroveOK74344(918) 787-5452wfisher@sctribe.comTuscarora NationLeoHenryChiefEastern2006 Mt. Hope RoadLewistownNY14092(716) 601-4777Chickahominy Indian TribeMr.StephenAdkinsChiefChickahominy Indian Tribe7240 Adkins RoadCharles CityVA23030804-652-4701Info@charlescity.orgChickahominy Indian SMr.GeneAdkinsChiefChickahominy Indians1220 Mount Pleasant RoadProvidence ForgeVA23140804-966-7815	Economic Development				Director	Botetourt County Economic Development	One W. Main Street	Fnicastle	VA	24090	540-473-8233	
Delaware NationDeborahDotsonPresidentSouthern PlainsP.O. Box 825AnadarkoOK73005(405) 247-2448ddotson@delawarenation.comCherokee NationBill JohnBakerPrincipal ChiefEastern OklahomaP.O. Box 948TahlequahOK74465(918) 456-0671bill-baker@cherokee.orgInited Keetowah Band of CherokeejoeBunchChiefEastern OklahomaP.O. Box 746TahlequahOK74465(918) 871-2800jbunch@ukb-nsn.govseneca Nation of IndiansRickeyArstrong, Sr.PresidentEasternBatern90 Ohi:Yo' WaySalamancaNY14779(716) 945-1790Charisse.ground@sni.orgSeneca-Cayuga Nation (formerly Tribe of Dklahoma)WilliamFisherChiefEastern Oklahoma23701 South 655 RoadGroveOK74464(918) 787-5452wfisher@sctribe.comIf uscarora NationLeoHenryChiefEastern Oklahoma2006 Mt. Hope RoadLewistownNY14029(716) 601-4737Chickahominy Indian TribeMr.StephenAdkinsChiefChickahominy Indian Tribe7240 Adkins RoadCharles CityVA23030804-652-4701info@charlescity.orgChickahominy IndiansMr.GeneAdkinsChiefChickahominy Indian - Eastern Division3120 Mount Pleasant RoadProvidence ForgeVA23140804-966-7815Chickahominy IndiansMr.DanBrahamChiefChickahominy Indians - Eastern Division3120 Mount	TRIBES (Certified Mail)											
Cherokee NationNoBakerPrincipal ChiefEastern OklahomaP.O. Box 948TahlequahOK74465918, 945-0671bill-baker@cherokee.orgUnited Keetoowah Band of Cherokee ndiansjoeBunchChiefEastern OklahomaP.O. Box 746TahlequahOK74465918, 912-2800jounch@ukb-nsn.govSeneca Nation of IndiansRickeyArstrong, Sr.PresidentEastern Oklahoma90 Ohi:Yo' WaySalamancaNY14779716) 945-1790Charisse.ground@sni.orgSeneca-Cayuga Nation (formerly Tribe of Dklahoma)WilliamFisherChiefEastern Oklahoma23701 South 655 RoadGroveOK74446(918, 787-5452wfisher@sctribe.comUsacaror NationILeoHenryChiefEastern Oklahominy Indian Tribe23701 South 655 RoadGroveOK74446(918, 787-5452wfisher@sctribe.comChickahominy Indian TribeMr.StephenAdkinsChiefEastern Oklahominy Indian Tribe206 Mt. Hope RoadLewistownNY14092(716) 601-4737Chickahominy Indian TribeMr.StephenAdkinsChiefChickahominy Indian Tribe3120 Mount Pleasant RoadProvidence ForgeVA2310804-652-4701info@charlescity.orgChickahominy Indian NationNrDanStahenChiefChiefChickahominy Indian Tribe3120 Mount Pleasant RoadProvidence ForgeVA23140804-966-7815Chickahominy Indian NationNDanDanNona I	Delaware Tribe		Chester	Brooks	Chief	Eastern Oklahoma	5100 Tuxedo Blvd.	Bartlesville	ОК	74006-2838	(918) 337-6590	cbrooks@delawaretribe.org
Jnied Keetoowah Band of Cherokee Joe Bunch Chief Eastern Oklahoma P.O. Box 746 Tahlequah OK 74465 [918) 871-2800 jbunch@ukb-nsn.gov seneca Nation of Indians Rickey Astrong, Sr. President Eastern Oklahoma 90 Ohi:Y0' Way Salamanca NY 14779 [716) 945-1790 Charisse.ground@sni.org seneca-Cayuga Nation (formerly Tribe of Villiam Fisher Chief Eastern Oklahoma 23701 South 655 Road Grove OK 74446 [918) 787-5452 wfisher@sctribe.com Subahoma) Uklahoma) Fisher Chief Eastern Oklahoma 2006 Mt. Hope Road Lewistown NY 14092 [716) 601-4737 wfisher@sctribe.com Chickahominy Indian Tribe Mr. Stephen Adkins Chief Eastern Oklahominy Indian Tribe 206 Mt. Hope Road Lewistown NY 14092 [716) 601-4737 info@charlescity.org Chickahominy Indian Tribe Mr. Stephen Adkins Chief Chickahominy Indian Tribe 2200 Adkins Road Charlescity VA 2300 804-652-4701 info@charlescity.org Chickahominy Indian Tribe Pan <t< td=""><td>Delaware Nation</td><td></td><td>Deborah</td><td>Dotson</td><td>President</td><td>Southern Plains</td><td>P.O. Box 825</td><td>Anadarko</td><td>ОК</td><td>73005</td><td></td><td>ddotson@delawarenation.com</td></t<>	Delaware Nation		Deborah	Dotson	President	Southern Plains	P.O. Box 825	Anadarko	ОК	73005		ddotson@delawarenation.com
ndians i loe Bunch Chief Eatern Oklahoma P.O. Box 746 Tahlequah OK 7446 918 971-2800 jbunch@ubchsn.gov seneca Nation of Indians i Rickey Astrong, Sr. President Eastern Oklahoma 90h:Yo' Way Salamaca NY 14779 (76) 945-1790 Charise.ground@sni.org Seneca-Cayuga Nation (formerly Tribe of Dklahoma) Villiam Fisher Chief Eastern Oklahoma 2370 South 655 Road Grove OK 74344 (18) 873-5452 wfisher@sctribe.com ruscarora Nation Lo Len Chief Eastern Oklahoma 2006 Mt. Hope Road Lewistown NY 14092 (76) 601-4737 Misher@sctribe.com chickahominy Indian Tribe Mr. Stephen Akinso Chief Chickahominy Indian Tribe 240 Akins Road Charles City, and NY 14092 760 601-4737 Indecharlescity.org chickahominy Indian Tribe Mr. Stephen Akinso Chief Chickahominy Indian S-Eastern Division 3120 Mount Pleasant Road Providence Foreg VA 23100 804-966-7815 Indecharlescity.org chicka	Cherokee Nation		Bill John	Baker	Principal Chief	Eastern Oklahoma	P.O. Box 948	Tahlequah	OK	74465	(918) 456-0671	bill-baker@cherokee.org
Seneca-Cayuga Nation (formerly Tribe of William Fisher Vief Eastern Oklahoma 23701 South 655 Road Grove OK 74344 [918] 787-5452 wfisher@sctribe.com Oklahoma) Leo Henry Chief Eastern Oklahoma 2006 Mt. Hope Road Lewistown NY 14092 [716] 601-4737 Chickahominy Indian Tribe Mr. Stephen Adkins Chief Chickahominy Indian Tribe 7240 Adkins Road Charles City VA 23030 804-652-4701 info@charlescity.org Chickahominy Indian S Mr. Gene Adkins Chief Chickahominy Indians - Eastern Division 3120 Mount Pleasant Road Providence Forge VA 23140 804-966-7815 Vonacan Indian Nation Mr. Dan Branham Chief Monacan Indian Nation 104 Walnut Place Lynchburg VA 24502 434-946-0389	United Keetoowah Band of Cherokee Indians		Joe	Bunch	Chief	Eastern Oklahoma	P.O. Box 746	Tahlequah	ОК	74465	(918) 871-2800	jbunch@ukb-nsn.gov
Oklahoma Villiam Fisher Chief Eastern Oklahoma 2370 South 655 Road Grove OK 7434 918 787-5452 winsher@sctribe.com Lucarora Nation Image: Septem	Seneca Nation of Indians		Rickey	Arstrong, Sr.	President	Eastern	90 Ohi:Yo' Way	Salamanca	NY	14779	(716) 945-1790	Charisse.ground@sni.org
Chickahominy Indian Tribe Mr. Stephen Adkins Chief Chickahominy Indian Tribe 7240 Adkins Road Charles City VA 23030 804-652-4701 Info@charlescity.org Chickahominy Indian Tribe Mr. Gene Adkins Chief Chickahominy Indian Tribe 3120 Mount Pleasant Road Providence Forge VA 23140 804-652-4701 Info@charlescity.org Vonacan Indian Nation Mr. Dan Branham Chief Monacan Indian Nation 104 Walnut Place Lynchburg VA 24502 434-946-0389 Info@charlescity.org	Seneca-Cayuga Nation (formerly Tribe of Oklahoma)		William	Fisher	Chief	Eastern Oklahoma	23701 South 655 Road	Grove	ОК	74344	(918) 787-5452	wfisher@sctribe.com
Chickahominy Indians Mr. Gene Adkins Chief Chickahominy Indians - Eastern Division 3120 Mount Pleasant Road Providence Forge VA 23140 804-966-7815 Vonacan Indian Nation Mr. Dan Branham Chief Monacan Indian Nation 104 Walnut Place Lynchburg VA 24502 434-946-0389	Tuscarora Nation		Leo	Henry	Chief	Eastern	2006 Mt. Hope Road	Lewistown	NY	14092	(716) 601-4737	
Monacan Indian Nation Mr. Dan Branham Chief Monacan Indian Nation 104 Walnut Place Lynchburg VA 24502 434-946-0389	Chickahominy Indian Tribe	Mr.	Stephen	Adkins	Chief	Chickahominy Indian Tribe	7240 Adkins Road	Charles City	VA	23030	804-652-4701	info@charlescity.org
	Chickahominy Indians	Mr.	Gene	Adkins	Chief	Chickahominy Indians - Eastern Division	3120 Mount Pleasant Road	Providence Forge	VA	23140	804-966-7815	
Vansemond Indian Tribe Mr. Lee Inckamy Chief Nansemond Indian Tribe 5005 Moshy Road Virginia Reach VA 23455	Monacan Indian Nation	Mr.	Dan	Branham	Chief	Monacan Indian Nation	104 Walnut Place	Lynchburg	VA	24502	434-946-0389	
	Nansemond Indian Tribe	Mr.	Lee	Lockamy	Chief	Nansemond Indian Tribe	5005 Mosby Road	Virginia Beach	VA	23455		

Rappahannock Tribe	Ms.	Anne	Richardson	Chief	Rappahannock Tribe	5036 Indian Neck Road	Indian Neck	VA	23148	804-769-0260	info@rappahannocktribe.org
Upper Mattaponi Indian Tribe	Mr.	Frank	Adams	Chief	Upper Mattaponi Indian Tribe	P.O. Box 184	King William	VA	23086	804-769-0041	info@umitribe.org
Airports											
Elkins-Randolph Co (EKN)	Ms.	Mary	Ricottilli	Airport Manager	Elkins-Randolph Cty Airport Authority	400 Airport Rd	Elkins	WV	26241	304-636-2726	
Upshur Co Regional (W22)	Mr.	James	Wilt	Airport Manager	Bunkhannon-Upshor Airport Authority	630 Airport Rd, Box 1042	Bunkhannon	WV	26201	304-472-9437	
Greenbrier Valley (LWB)	Mr.	Stephen	Snyder	Airport Manager	Greenbrier Cty Airport Authority	584 Airport Rd, Box 1	Lewisburg	WV	24901	304-645-3961	
Ingalls Field (HSP)	Mr.	Eric	Thompson	Airport Manager	Bath Cty Airport Authority	6240 Airport Rd	Hot Springs	WV	24445	540-839-5326	
Deer Creek Farm (WV00)	Mr.	Phillip	Doolittle	Airport Manager	(privately owned airport)	199 Green Bank Rd	Arbovale	WV	24915	304-456-4827	
Hannah Field (7VA9)	Mr.	Rob	Nicholson	Airport Manager	(privately owned airport)	1317 N. Bay Shore Dr	Virginia Beach	VA	23451	757-621-1224	kingofused@aol.com
Singleton (97VA)	Mr/Mr	John&Cathy	Singleton	Airport Manager	(privately owned airport)	PO Box 116	Warm Springs	VA	24484	703-839-5009	-
Green Bank Observatory (WV52)	Mr.	Michael	Holstine	Airport Manager	(privately owned airport)	PO Box 2	Green Bank	WV	24944	304-456-2011	
Special Interest Groups											
AOPA	Mr.	Rune	Duke	Sr Director	Aircraft Owners & Pilots Association	50 F St. NW, Ste 750	Washington	DC	20001	202-737-7950	rune.duke@aopa.org
Green Bank Observatory (NRQZ)	Ms.	Paulette	Woody	NRQZ Administrator	Green Bank Observatory	155 Observatory Rd, PO Box 2	Green Bank	WV	24944	304-456-2107	pwoody@nrao.edu
NBAA	Ms.	Hedi	Williams	Director	National Business Aviation Association	1200 G St. NW, Ste 1100	Washington	DC	20005	202-783-9255	hwilliams@nbaa.org



DEPARTMENT OF THE AIR FORCE 113TH WING (ANG) JOINT BASE ANDREWS MD

13 June 2019

Sample Tribes Letter Sample Recipient Sample Address Sample Address Sample Address

Dear Sample Recipient

The Air National Guard (ANG) at Joint Base Andrews, Maryland is preparing an Environmental Assessment (EA) for the proposed Modification and Addition of Airspace Utilization Evers Military Operations Airspace (MOA). The project would accommodate the113th Wing (WG) training requirements of the District of Columbia Air National Guard (DCANG), stationed at Joint Base Andrews. Pursuant to the National Environmental Policy Act (NEPA) of 1969 (42 United States Code [USC] 4321–4347), Council on Environmental Quality (CEQ) Regulations for Implementing the Procedural Provisions of NEPA (40 Code of Federal Regulations [CFR] Sections 1500–1508), and 32 CFR Part 989, et seq., the ANG will prepare an EA that considers the potential consequences to human health and the natural environment.

The National Guard Bureau (NGB) has invited the Federal Aviation Administration (FAA) to be a cooperating agency in the EA. The EA will assess the effects of the proposed action and will include analysis of the required no-action alternative. Enclosed, please find a description of proposed action (Att.1). In accordance with Executive Order 12372, Intergovernmental Review of Federal Programs, we are writing this letter to advise you of this effort and to offer an invitation to consult with NGB on the project.

The DCANG's mission is to maintain a well-trained and well-equipped F-16C squadron available for prompt mobilization during war and also provide assistance to Allies during emergencies. The federal mission during peacetime has the combat ready unit assigned to the Air Combat Command (ACC) to carry out missions compatible with training, mobilization readiness, humanitarian, and contingency operations.

The proposed action would replace the existing Evers Military Operations Airpsace (MOA) with four MOA's and establish three Air Traffic Control Assigned Airspaces (ATCAA). The new MOA's would be Evers North, Evers Central, Evers South (11,000 feet to 18,000 feet Mean Sea Level [MSL]), and Evers Low (1,000 feet Above Ground Level [AGL] to 11,000 feet MSL). The three ATCAA's would be Diesel North, Diesel Central, and Diesel South (Flight Level [FL]180 [18,000 feet] to FL230 [23,000 feet]). The ATCAA boundaries would be coincidental with the proposed boundaries of Evers North, Central, and South MOA's. The current configuration of the Evers MOA is too small to meet the continuing training program for

ACC units and for air refueling operations, which are critical training multipliers for the F-16C fleet. The proposed expansion has been coordinated with FAA representatives at the Washington Center to minimize civilian air traffic encroachment while maintaining its boundaries within a single air traffic controlling center.

The ANG has reviewed the proposed project for potential effects on historic properties and, because there will be no associated ground disturbance, consider them to be minimal. Under the proposed action, there would be no infrastructure changes, no ground-disturbing activities, no weapons firing, and no ordnance deployment within the proposed MOAs. No supersonic operations or release of chaff and flares would be conducted in the low airspace. Weekend and night time operations at all altitudes would be limited.

ANG intends to maximize the use of electronic transmittals during subsequent coordination phases of this project. A hard copy of the Draft and Final EA documents will be provided to your office for review. Enclosed is a copy of the distribution list for those agencies and organizations to be contacted regarding this EA (Att.2). If you consider any additional agencies should review and comment on this proposal, please feel free to include them in a redistribution of this letter and the attached materials.

In order for the ANG to address your concerns, in a timely manner for both the Tribe and the proposed undertaking, please respond within 30 days of receipt of this letter. Please provide any comments to Jennifer Harty, Cultural Resources Program Manager, 3501 Fetchet Avenue, Joint Base Andrews MD 20762-5157 or email to Jennifer.L.Harty.civ@mail.mil. Thank you for your assistance and we look forward to working with you on this undertaking.

> MACDONALD.KEITH.G Digitally signed by MACDONALD.KEITH.GRAVENER. RAVENER.1074300711 Date: 2019.05.17 16:43:22 -04'00' KEITH G. MACDONALD, Colonel, ANG Commander, 113th Wing

2 Attachments:
 1. Description of Proposed Action
 2. IICEP Distribution List

The Air National Guard (ANG) is preparing an Environmental Assessment (EA) to consider the potential consequences to the human and natural environment associated with the modification, expansion, and utilization of the Evers Military Operations Airspace (MOA) to accommodate the training requirements of the 113th Wing (WG), District of Columbia. The 113 WG, stationed at Joint Base Andrews, Maryland, mission is to maintain a well-trained and well-equipped F-16C squadron available for prompt mobilization during war and to aid Allies during emergencies.

The purpose of the action is to expand the existing Evers MOA laterally and vertically to train and prepare for current and future conflicts. The existing MOA is 16 nautical mile [NM] x 30 NM over Highland County, Virginia and Pocahontas and Randolph counties, West Virginia. The airspace begins at 1,000 feet (ft) above ground level (AGL) and continues to 17,999 ft above mean sea level (MSL). The 113 WG maintains 30 combat mission ready (CMR) pilots to meet the Ready Aircrew Program (RAP) sortie and event requirements for training activities over land each year. The primary drivers of airspace shape, size, and feature requirements are the F-16C RAP Tasking Memorandum, in conjunction with AFI 11-2F-16V. These requirements define the minimum number and type of annual sorties, simulator missions and specific training events specialized aircrews must accomplish to sustain CMR pilots. Considering the notional timeline requirements for the F-16C, an 80 NM x 40 NM airspace represents the minimum lateral airspace required to effectively train to the 113 WG's widely varying missions.

The proposed Evers MOA airspace would occur over all or parts of the following West Virginia counties (Harrison, Barbour, Tucker, Pendleton, Lewis, Upshur, Randolph, Braxton, Webster, Pocahontas, Nicholas, and Greenbrier) and Virginia counties (Highland, Alleghany, Bath, and Botetourt). The Proposed Action would expand beyond the lateral footprint of the current Evers MOA, subdivide the new airspace into five portions (Figure 1) that increase the ability of air traffic control to accommodate civil operations, and establish three Air Traffic Control Assigned Airspaces (ATCAAs) above the MOAs (Figure 2). The components of the Proposed Action include:

- Delineate new airspace
 - Evers North, Center and South MOAs (11,000 ft 17,999 ft above MSL)
 - Evers Low MOA (1,000 ft AGL 10,999 ft above MSL)
 - Evers East MOA (1,000 ft AGL to 17,999 ft above MSL)
- Create three ATCAAs
 - Diesel North, Center and South ATCAA (Flight Level [FL]180 FL230 MSL)

Seven action alternatives were considered but were dismissed from detailed analysis because the alternatives did not meet the purpose and need for the action. The EA will analyze the Proposed Action and the No Action Alternative. Under the No Action Alternative, local and deployed units would continue losing adequate training opportunities, thus degrading the combat capability of the 113 WG.

Through the process of interagency and intergovernmental coordination for environmental planning (IICEP), the ANG will notify relevant federal, state, and local agencies, and federally recognized tribes to request their environmental concerns specific to the Proposed Action. The Draft EA will be available on the 113 WG website and sent to regional libraries to invite public participation during a 45-day comment period.




Figure 1. Proposed MOAs




Figure 2. Proposed ATCAAs

IICEP Recipients List Environmental Assessment

West Virginia & Virginia (Evers MOA)

		FIRST NAME	LAST NAME	TITLE	ORGANIZATION	MAILING ADDRESS	CITY	STATE	ZIP CODE	PHONE NUMBER	EMAIL ADDRESS
FEDERAL					ORGANIZATION		ciri	JIAIE	LIF CODE	THONE NOWBER	
USFWS VA	Mr.	Troy	Anderson	Supervisor	USFWS NE Region, Virginia Field Office	6669 Short Ln	Gloucester	VA	23061	(804) 693-6694	
USFWS WV	MR.	John	Schmidt	Project Leader	United States Fish and Wildlife Service West Virginia Field Office Ecological Services	90 Vance Drive	Elkins	wv	26241	304-636-6586	john_schmidt@fws.gov
USACE				Director	West Virginia USACE	502 Eighth Street	Huntington	wv	25701-2070	304-399-5211	
US National Forests WV	Mr.	Shawn	Cochran	Forest Supervisor	US National Forest	200 Sycamore Street	Elkins	wv	23241	(304) 636-1800	
US National Forests VA	Ms	Beth	LeMaster	Forest Supervisor	US National Forest	5162 Valleypointe Parkway	Roanoke	VA	24019	540-265-5100	
U.S. Geological Service	Ms.	Pamela	Ambrose	Administrative Officer	U.S. Geological Services	12201 Sunrise Valley Dr.	Reston	VA	20192	703-648-5953	pambrose@usgs.gov
USEPA	Mr.	Cosmo	Servidio	Regional Administrato	Environmental Protection Agency	Methodist Building 1060 Chapline Street	Wheeling	wv	26003-2995	215-814-2900	R3_RA@epa.gov
National Radio Quiet Zone(NRQZ)	Ms.	Paulette	Woody	NRQZ Administrator	Green Bank Observatory	155 Observatory Road	Green Bank	wv	24944-0002	304-456-2107	<u>nrqz@nrao.edu</u>
STATE											
Dept. of Environmental Quality				Director	Dept. of Environmental Protection	601 57th Street SE	Charleston	wv	25304	304-926-0440	
SHPO (WV) - Certified Mail	Mr.	Randall	Reid-Smith	State Historic Preservation Officer	Historic Preservation Office	1900 Kanawha Blvd East	Charleston	wv	25305-0300	304-558-0220	Susan.M.Pierce@wv.gov
SHPO (VA) - Certified Mail	Ms.	Julie	Langan	State Historic Preservation Officer	Dept. of Historic Resources	2801 Kensington Ave	Richmond	VA	23221	804-482-6087	julie.langan@dhr.virginia.gov
Dept. of Transportation (Aviation Division)				Director	USDOT Federal Aviation Administraton	301 Eagle Mt. Road, #133	Charleston	wv	23511	304-341-5387	
Dept. of Forestry	Mr.	Barry	Cook	State Forester/Directo	r	7 Players Club Dr.	Charleston	wv	25311	304-558-2788	Barry.L.Cook@wv.gov
Dept. of Natural Resources & Wildlife Resources Division (WV)	Mr.	John	Schmidt	Project Leader	West Virginia Ecological Services	90 Vance Drive	Elkins	wv	26241-9475	304-636-6586	john_schmidt@fws.gov
Dept. of Natural Resources & Wildlife Resources Division (VA)				Supervisor	Virginia Ecological Services	6669 Short Lane	Gloucester	VA	23061-4410	804-693-6694	troy_anderson@fws.gov
Dept. of Agriculture		Kris	Warner	State Director	West Virginia Dept. of Agriculture	1550 Earl Core Road, Suite 101	Morgantown	wv	26505	800-295-8228	
LOCAL BY COUNTY											
Harrison											
Chamber of Commerce & Economic Development	Ms.	Kim	Drummond	Director	Harrison County Chamber of Commerce	520 Main St.	Clarksburg	wv	26301	304-624-6331	
Barbour											
Chamber of Commerce					Barbour County Commision	26 North Main Street	Philippi	WV	26416	304-457-4339	
Economic Development					Barbour County Economic Development	134 N. Main Street	Philippi	wv	26416	304-457-1225	barbourcountywveda.org
Tucker											
Chamber of Commerce					Tucker County Chamber of Commerce	410 William Ave	Davis	wv	26260	304-259-5315	tuckerchamber@canaanvalley.org
Economic Development	Mr.	Steve	Leyh	Executive Director	Tucker County Development Authority	264 E. Avenue	Thomas	wv	26292	304-614-8839	tuckercounty@gmail.com
Pendleton											
Chamber of Commerce	Ms.	Laura	Brown	Executive Director	Pendleton County Chamber of Commerce	47 Maple Avenue	Franklin	wv	26807	304-358-3884	pencowv@sksrt.net
Economic Development					Pendleton County Economic and Community Development Authority	P.O. Box 602	Franklin	wv	26807	304-358-2074	eda@pendletoncounty.com
Lewis											
Chamber of Commerce					Lewis County Chamber of Commerce	115 East 2nd Street	Weston	WV	26452	304-269-2608	
Economic Development					Lewis County Economic Development	110 Center Ave, 2nd Floor	Weston	WV	26452	304-269-4993	lceda@lewiscountywv.org
Upshur											
Chamber of Commerce	Ms.	Tammy	Reger	Director	Buckhannon-Upshur Chamber of Commerce	14 East Main Street	Buckhannon	wv	26201	304-472-1722	info@gbuchamber.com
Economic Development	Mr.	Robert	Hinton	Executive Director	Upshur County Development Authority	30 E. Main Street	Budkhannon	wv	26201	304-472-1757	rob@upshurda.com
Randolph											

numberNNNo.												
name name <th< td=""><td>Chamber of Commerce</td><td>Ms.</td><td>Lisa</td><td>Messinger Woo</td><td>Executive Director</td><td>Elkins-Randolph County Chamber</td><td>10 Eleventh Street</td><td>Elkins</td><td>wv</td><td>26241</td><td>304-636-2717</td><td>chamber@erccc.com</td></th<>	Chamber of Commerce	Ms.	Lisa	Messinger Woo	Executive Director	Elkins-Randolph County Chamber	10 Eleventh Street	Elkins	wv	26241	304-636-2717	chamber@erccc.com
Ander adomande No No Norther Alter adomande No No Norther No No Norther Norther No Norther Norther No Norther No <th< th=""> N</th<>	Economic Development				Director	Randolph Development Authority	10 Eleventh Street	Elkins	wv	26241	304-637-0803	info@randolphwv.com
best Bern Bern <t< td=""><td>Highland (VA)</td><td></td><td></td><td></td><td></td><td></td><td></td><td></td><td></td><td></td><td></td><td></td></t<>	Highland (VA)											
main of main matrix main matrix	Chamber of Commerce				Director	Highland County Chamber of Commerce	P.O. Box 223	Monterey	VA	24465	540-468-2550	
index index <th< td=""><td>Economic Development</td><td>Ms.</td><td>Betty</td><td>Mitchell</td><td>Executive Director</td><td></td><td>61 Highland Center Drive</td><td>Monterey</td><td>VA</td><td>24465</td><td>540-468-4922</td><td>highlandcenterinfo@htcnet.org</td></th<>	Economic Development	Ms.	Betty	Mitchell	Executive Director		61 Highland Center Drive	Monterey	VA	24465	540-468-4922	highlandcenterinfo@htcnet.org
scame bit statu main performance	Braxton											
Heater No. No.<	Chamber of Commerce					Summersville Area Chamber of Commerce	19 Memorial Park Rd	Summersville	WV	26651	304-872-1588	
Name of ConnergyNo.N	Economic Development	Mr.	Richard	Jarvis	Director	Braxton County Development Authority	250 Skidmore Lane	Sutton	wv	26601	304-765-5900	
Image Image <th< td=""><td>Webster</td><td></td><td></td><td></td><td></td><td></td><td></td><td></td><td></td><td></td><td></td><td></td></th<>	Webster											
catacher conditioncondi	Chamber of Commerce	Ms.	Nicole	Dudley	Director	Richwood Area Chamber of Commerce	38 Edgewood Avenue	Richwood	wv	26261	304-846-6790	rwdchamber@frontier.com
Damber of Commers & ToomsongNo	Economic Development				Director		P.O. Box 4	Webster Springs	wv	26288	304-847-2145	wcda@websterwv.com
InvestigationInstruct	Pocahontas											
banker of commerce No No Percent Contropies Vegen Standard Sol Last Ridgewy St. Clifton Fore Vo. Advall Soles	Chamber of Commerce & Economic Development				Director		P.O. Box 272	Marlinton	wv	24954	304-799-4048	
Jamber of contract construct construct construct 	Alleghany (VA)											
community community performant (Mile Marked Ma	Chamber of Commerce				Director	Commerce	501 East Ridgeway St.	Clifton Forge	VA	24422	540-862-4969	
Linkber of CommerceNoNoNew New Concent of CommerceOne Sax Main StreetRichwoodNew New New New Concent Geogre Regional DevelopmentSak Nubber StreetRechwoodNew New New Concent Geogre Regional DevelopmentSak Nubber StreetRechwoodNew New New Concent Geogre Regional DevelopmentSak Nubber StreetRechwoodNew New New Concent Geogre Regional DevelopmentSak Nubber StreetRechwoodNubber StreetNubber Street<	Economic Development	Mr.	David	Nedved	Director		701 Kelly Road	Cumberland	MD	21502	301-777-5967	dnedved@alleganygov.org
connic beyongentkeykeynewnew forge segional Development Authority16 h. Heber StreetBeckleyW2501304-35.411Inition/MARGED.ArgGraneConnic DevelopmentConCo	Nicholas											
commend freework is leader of the service leader of the service <thl>leader of the serv</thl>	Chamber of Commerce				Director	Richwood Chamber of Commerce	One East Main Street	Richwood	wv	26261	304-846-6790	
independent	Economic Development				Director	0 0	116 N. Heber Street	Beckley	wv	25801	304-254-8115	info@NRGRDA.org
cononic DevelopmentIIIDirectorGreenbrier Valley Partnership804 Industrial Park, Suite 5MaweitonVV2495304-477.4Info@gved.comSath (VA)II<	Greenbrier											
Bath (VA)In <th< td=""><td>Chamber of Commerce</td><td></td><td></td><td></td><td>Director</td><td>Greater Greenbrier Chamber</td><td>200 W. Washington Street</td><td>Lewisburg</td><td>WV</td><td>24901</td><td>304-645-2818</td><td></td></th<>	Chamber of Commerce				Director	Greater Greenbrier Chamber	200 W. Washington Street	Lewisburg	WV	24901	304-645-2818	
Lamber of CommerceNNNDirectorCounty of Bath Chamber of Commerce2696 Main StreetHot SpringVA2445540-839-5409County of Bath Chamber of CommerceBoncourt (VA)NNN	Economic Development				Director	Greenbrier Valley Partnership	804 Industrial Park, Suite 5	Maxwelton	WV	24957	304-497-4	info@gvedc.com
And processAndRes <td>Bath (VA)</td> <td></td>	Bath (VA)											
Chamber of CommerceNNNDirectorBoteourt Country Chamber13 West Main StreetFincastleVA24090540-473-8230ControlEconomic DevelopmentNNNN24090540-473-8233ControlControlControlControlNSedo-473-8233ControlControlControlNSedo-473-8233ControlControlControlNSedo-473-8233ControlControlControlNSedo-473-8233ControlControlControlNSedo-473-8233ControlControlControlSedo-473-8233ControlControlControlSedo-473-8233ControlControlControlSedo-473-8233ControlControlControlSedo-473-8233ControlControlSedo-473-8233ControlControlSedo-473-8233ControlControlSedo-473-8233ControlControlSedo-473-8233ControlControlSedo-473-8233ControlControlSedo-473-8233ControlControlSedo-473-8233ControlControlSedo-473-8233ControlControlSedo-473-8233ControlControlSedo-473-8233ControlControlSedo-473-8233ControlControlSedo-473-8233ControlControlSedo-473-8233ControlControlSedo-473-8233ControlControlSedo-473-8233ControlControlSedo-473-8233ControlSedo-473-8233ControlSedo-473-8233ControlSedo-473-8233ControlSedo-473-82	Chamber of Commerce				Director	County of Bath Chamber of Commerce	2696 Main Street	Hot Springs	VA	24445	540-839-5409	
Conomic DevelopmentImage: Second DevelopmentDirectorBitedout County Economic DevelopmentOne W. Main StreetFinicatileVA24090540-473-8233Image: Second DevelopmentTRIBES (Certified Mail)Image: Second DevelopmentDirectorDirectorSecond DevelopmentDirectorDirectorSecond DevelopmentDirectorDi	Borteourt (VA)											
TRIBES (Certified Mail)Image: Second Sec	Chamber of Commerce				Director	Botetourt Country Chamber	13 West Main Street	Fincastle	VA	24090	540-473-8280	
Delaware TribeChesterBrooksChiefEastern Oklahoma5100 Tuxedo Blvd.BartlesvilleOK74006-2838(918) 337-6590cbrooks@delawaretribe.orgDelaware NationDeborahDotsonPresidentSouthern PlainsP.O. Box 825AnadarkoOK74065(918) 436-0671bill-baker@delawarenation.comCherokee NationBill JohnBakerPrincipal ChiefEastern OklahomaP.O. Box 948TahlequahOK74465(918) 456-0671bill-baker@derokee.orgJuited Keetowah Band of CherokeeJoeBunchChiefEastern OklahomaP.O. Box 7466TahlequahOK74465(918) 871-2800jbunch@ukb-nsn.govSeneca Nation of IndiansRickeyArstrong, Sr.PresidentEastern Oklahoma23701 South 655 RoadGroveOK74344(918) 787-5452wfisher@sctribe.comSkahoma)WilliamFisherChiefEastern Oklahoma23701 South 655 RoadGroveOK74344(918) 787-5452wfisher@sctribe.comTuscarora NationLeoHenryChiefEastern2006 Mt. Hope RoadLewistownNY14092(716) 601-4777Chickahominy Indian TribeMr.StephenAdkinsChiefChickahominy Indian Tribe7240 Adkins RoadCharles CityVA23030804-652-4701Info@charlescity.orgChickahominy Indian SMr.GeneAdkinsChiefChickahominy Indians1220 Mount Pleasant RoadProvidence ForgeVA23140804-966-7815	Economic Development				Director	Botetourt County Economic Development	One W. Main Street	Fnicastle	VA	24090	540-473-8233	
Delaware NationDeborahDotsonPresidentSouthern PlainsP.O. Box 825AnadarkoOK73005(405) 247-2448ddotson@delawarenation.comCherokee NationBill JohnBakerPrincipal ChiefEastern OklahomaP.O. Box 948TahlequahOK74465(918) 456-0671bill-baker@cherokee.orgInited Keetowah Band of CherokeejoeBunchChiefEastern OklahomaP.O. Box 746TahlequahOK74465(918) 871-2800jbunch@ukb-nsn.govseneca Nation of IndiansRickeyArstrong, Sr.PresidentEasternBatern90 Ohi:Yo' WaySalamancaNY14779(716) 945-1790Charisse.ground@sni.orgSeneca-Cayuga Nation (formerly Tribe of Dklahoma)WilliamFisherChiefEastern Oklahoma23701 South 655 RoadGroveOK74464(918) 787-5452wfisher@sctribe.comIf uscarora NationLeoHenryChiefEastern Oklahoma2006 Mt. Hope RoadLewistownNY14029(716) 601-4737Chickahominy Indian TribeMr.StephenAdkinsChiefChickahominy Indian Tribe7240 Adkins RoadCharles CityVA23030804-652-4701info@charlescity.orgChickahominy IndiansMr.GeneAdkinsChiefChickahominy Indian - Eastern Division3120 Mount Pleasant RoadProvidence ForgeVA23140804-966-7815Chickahominy IndiansMr.DanBrahamChiefChickahominy Indians - Eastern Division3120 Mount	TRIBES (Certified Mail)											
Cherokee NationNoBakerPrincipal ChiefEastern OklahomaP.O. Box 948TahlequahOK74465918, 945-0671bill-baker@cherokee.orgUnited Keetoowah Band of Cherokee ndiansjoeBunchChiefEastern OklahomaP.O. Box 746TahlequahOK74465918, 912-2800jounch@ukb-nsn.govSeneca Nation of IndiansRickeyArstrong, Sr.PresidentEastern Oklahoma90 Ohi:Yo' WaySalamancaNY14779716) 945-1790Charisse.ground@sni.orgSeneca-Cayuga Nation (formerly Tribe of Dklahoma)WilliamFisherChiefEastern Oklahoma23701 South 655 RoadGroveOK74446(918, 787-5452wfisher@sctribe.comUsacaror NationILeoHenryChiefEastern Oklahominy Indian Tribe23701 South 655 RoadGroveOK74446(918, 787-5452wfisher@sctribe.comChickahominy Indian TribeMr.StephenAdkinsChiefEastern Oklahominy Indian Tribe206 Mt. Hope RoadLewistownNY14092(716) 601-4737Chickahominy Indian TribeMr.StephenAdkinsChiefChickahominy Indian Tribe3120 Mount Pleasant RoadProvidence ForgeVA2310804-652-4701info@charlescity.orgChickahominy Indian NationNrDanStahenChiefChiefChickahominy Indian Tribe3120 Mount Pleasant RoadProvidence ForgeVA23140804-966-7815Chickahominy Indian NationNDanDanNona I	Delaware Tribe		Chester	Brooks	Chief	Eastern Oklahoma	5100 Tuxedo Blvd.	Bartlesville	ОК	74006-2838	(918) 337-6590	cbrooks@delawaretribe.org
Jnied Keetoowah Band of Cherokee Joe Bunch Chief Eastern Oklahoma P.O. Box 746 Tahlequah OK 74465 [918) 871-2800 jbunch@ukb-nsn.gov seneca Nation of Indians Rickey Astrong, Sr. President Eastern Oklahoma 90 Ohi:Y0' Way Salamanca NY 14779 [716) 945-1790 Charisse.ground@sni.org seneca-Cayuga Nation (formerly Tribe of Villiam Fisher Chief Eastern Oklahoma 23701 South 655 Road Grove OK 74446 [918) 787-5452 wfisher@sctribe.com Subahoma) Uklahoma) Fisher Chief Eastern Oklahoma 2006 Mt. Hope Road Lewistown NY 14092 [716) 601-4737 wfisher@sctribe.com Chickahominy Indian Tribe Mr. Stephen Adkins Chief Eastern Oklahominy Indian Tribe 206 Mt. Hope Road Lewistown NY 14092 [716) 601-4737 info@charlescity.org Chickahominy Indian Tribe Mr. Stephen Adkins Chief Chickahominy Indian Tribe 2200 Adkins Road Charlescity VA 2300 804-652-4701 info@charlescity.org Chickahominy Indian Tribe Providence	Delaware Nation		Deborah	Dotson	President	Southern Plains	P.O. Box 825	Anadarko	ОК	73005		ddotson@delawarenation.com
ndians i loe Bunch Chief Eatern Oklahoma P.O. Box 746 Tahlequah OK 7446 918 971-2800 jbunch@ubchsn.gov seneca Nation of Indians i Rickey Astrong, Sr. President Eastern Oklahoma 90h:Yo' Way Salamaca NY 14779 (76) 945-1790 Charise.ground@sni.org Seneca-Cayuga Nation (formerly Tribe of Dklahoma) Villiam Fisher Chief Eastern Oklahoma 2370 South 655 Road Grove OK 74344 (18) 873-5452 wfisher@sctribe.com ruscarora Nation Lo Len Chief Eastern Oklahoma 2006 Mt. Hope Road Lewistown NY 14092 (76) 601-4737 Misher@sctribe.com chickahominy Indian Tribe Mr. Stephen Akinso Chief Chickahominy Indian Tribe 240 Akins Road Charles City, and NY 14092 760 601-4737 Indecharlescity.org chickahominy Indian Tribe Mr. Stephen Akinso Chief Chickahominy Indian S-Eastern Division 3120 Mount Pleasant Road Providence Foreg VA 23100 804-966-7815 Indecharlescity.org chicka	Cherokee Nation		Bill John	Baker	Principal Chief	Eastern Oklahoma	P.O. Box 948	Tahlequah	OK	74465	(918) 456-0671	bill-baker@cherokee.org
Seneca-Cayuga Nation (formerly Tribe of William Fisher Vief Eastern Oklahoma 23701 South 655 Road Grove OK 74344 [918] 787-5452 wfisher@sctribe.com Oklahoma) Leo Henry Chief Eastern Oklahoma 2006 Mt. Hope Road Lewistown NY 14092 [716] 601-4737 Chickahominy Indian Tribe Mr. Stephen Adkins Chief Chickahominy Indian Tribe 7240 Adkins Road Charles City VA 23030 804-652-4701 info@charlescity.org Chickahominy Indian S Mr. Gene Adkins Chief Chickahominy Indians - Eastern Division 3120 Mount Pleasant Road Providence Forge VA 23140 804-966-7815 Vonacan Indian Nation Mr. Dan Branham Chief Monacan Indian Nation 104 Walnut Place Lynchburg VA 24502 434-946-0389	United Keetoowah Band of Cherokee Indians		Joe	Bunch	Chief	Eastern Oklahoma	P.O. Box 746	Tahlequah	ОК	74465	(918) 871-2800	jbunch@ukb-nsn.gov
Oklahoma Villiam Fisher Chief Eastern Oklahoma 2370 South 655 Road Grove OK 7434 918 787-5452 winsher@sctribe.com Lucarora Nation Image: Septem	Seneca Nation of Indians		Rickey	Arstrong, Sr.	President	Eastern	90 Ohi:Yo' Way	Salamanca	NY	14779	(716) 945-1790	Charisse.ground@sni.org
Chickahominy Indian Tribe Mr. Stephen Adkins Chief Chickahominy Indian Tribe 7240 Adkins Road Charles City VA 23030 804-652-4701 Info@charlescity.org Chickahominy Indian Tribe Mr. Gene Adkins Chief Chickahominy Indian Tribe 3120 Mount Pleasant Road Providence Forge VA 23140 804-652-4701 Info@charlescity.org Vonacan Indian Nation Mr. Dan Branham Chief Monacan Indian Nation 104 Walnut Place Lynchburg VA 24502 434-946-0389 Info@charlescity.org	Seneca-Cayuga Nation (formerly Tribe of Oklahoma)		William	Fisher	Chief	Eastern Oklahoma	23701 South 655 Road	Grove	ОК	74344	(918) 787-5452	wfisher@sctribe.com
Chickahominy Indians Mr. Gene Adkins Chief Chickahominy Indians - Eastern Division 3120 Mount Pleasant Road Providence Forge VA 23140 804-966-7815 Vonacan Indian Nation Mr. Dan Branham Chief Monacan Indian Nation 104 Walnut Place Lynchburg VA 24502 434-946-0389	Tuscarora Nation		Leo	Henry	Chief	Eastern	2006 Mt. Hope Road	Lewistown	NY	14092	(716) 601-4737	
Monacan Indian Nation Mr. Dan Branham Chief Monacan Indian Nation 104 Walnut Place Lynchburg VA 24502 434-946-0389	Chickahominy Indian Tribe	Mr.	Stephen	Adkins	Chief	Chickahominy Indian Tribe	7240 Adkins Road	Charles City	VA	23030	804-652-4701	info@charlescity.org
	Chickahominy Indians	Mr.	Gene	Adkins	Chief	Chickahominy Indians - Eastern Division	3120 Mount Pleasant Road	Providence Forge	VA	23140	804-966-7815	
Vansemond Indian Tribe Mr. Lee Inckamy Chief Nansemond Indian Tribe 5005 Moshy Road Virginia Reach VA 23455	Monacan Indian Nation	Mr.	Dan	Branham	Chief	Monacan Indian Nation	104 Walnut Place	Lynchburg	VA	24502	434-946-0389	
	Nansemond Indian Tribe	Mr.	Lee	Lockamy	Chief	Nansemond Indian Tribe	5005 Mosby Road	Virginia Beach	VA	23455		

Rappahannock Tribe	Ms.	Anne	Richardson	Chief	Rappahannock Tribe	5036 Indian Neck Road	Indian Neck	VA	23148	804-769-0260	info@rappahannocktribe.org
Upper Mattaponi Indian Tribe	Mr.	Frank	Adams	Chief	Upper Mattaponi Indian Tribe	P.O. Box 184	King William	VA	23086	804-769-0041	info@umitribe.org
Airports											
Elkins-Randolph Co (EKN)	Ms.	Mary	Ricottilli	Airport Manager	Elkins-Randolph Cty Airport Authority	400 Airport Rd	Elkins	WV	26241	304-636-2726	
Upshur Co Regional (W22)	Mr.	James	Wilt	Airport Manager	Bunkhannon-Upshor Airport Authority	630 Airport Rd, Box 1042	Bunkhannon	WV	26201	304-472-9437	
Greenbrier Valley (LWB)	Mr.	Stephen	Snyder	Airport Manager	Greenbrier Cty Airport Authority	584 Airport Rd, Box 1	Lewisburg	WV	24901	304-645-3961	
Ingalls Field (HSP)	Mr.	Eric	Thompson	Airport Manager	Bath Cty Airport Authority	6240 Airport Rd	Hot Springs	WV	24445	540-839-5326	
Deer Creek Farm (WV00)	Mr.	Phillip	Doolittle	Airport Manager	(privately owned airport)	199 Green Bank Rd	Arbovale	WV	24915	304-456-4827	
Hannah Field (7VA9)	Mr.	Rob	Nicholson	Airport Manager	(privately owned airport)	1317 N. Bay Shore Dr	Virginia Beach	VA	23451	757-621-1224	kingofused@aol.com
Singleton (97VA)	Mr/Mr	John&Cathy	Singleton	Airport Manager	(privately owned airport)	PO Box 116	Warm Springs	VA	24484	703-839-5009	-
Green Bank Observatory (WV52)	Mr.	Michael	Holstine	Airport Manager	(privately owned airport)	PO Box 2	Green Bank	WV	24944	304-456-2011	
Special Interest Groups											
AOPA	Mr.	Rune	Duke	Sr Director	Aircraft Owners & Pilots Association	50 F St. NW, Ste 750	Washington	DC	20001	202-737-7950	rune.duke@aopa.org
Green Bank Observatory (NRQZ)	Ms.	Paulette	Woody	NRQZ Administrator	Green Bank Observatory	155 Observatory Rd, PO Box 2	Green Bank	WV	24944	304-456-2107	pwoody@nrao.edu
NBAA	Ms.	Hedi	Williams	Director	National Business Aviation Association	1200 G St. NW, Ste 1100	Washington	DC	20005	202-783-9255	hwilliams@nbaa.org



The Culture Center 1900 Kanawha Blvd., E. Charleston, WV 25305-0300

Randall Reid-Smith, Commissioner

Phone 304.558.0220 • www.wvculture.org Fax 304.558.2779 • TDD 304.558.3562 EEO/AA Employer

Ms. Jennifer Harty Cultural Resources Program Manager Air National Guard 3501 Fetchet Avenue Joint Base Andrews, District of Columbia 20762-5157

113th Wing of the District of Columbia Air National Guard RE: 19-1166-Multi FR#

Dear Ms. Harty:

We have reviewed the above mentioned project to determine its effects to cultural resources. As required by Section 106 of the National Historic Preservation Act of 1966, as amended, and its implementing regulations, 36 CFR 800: "Protection of Historic Properties," we submit our comments.

According to submitted information, the 113th Wing of the District of Columbia Air National Guard proposes to modify and add Every Military Operations Airspace over Barbour, Tucker, Grant, Upshur, Randolph, Webster, Pocahontas, Pendleton, and Greenbrier Counties in West Virginia. There will be no supersonic flights in the airspace and no ground disturbances.

Architectural Resources:

We have reviewed the submitted information and determined there are numerous properties considered eligible and listed on the National Register of Historic Places. There are also many properties that have yet to be evaluated for their eligibility to the National Register of Historic Places. However, we concur that the proposed use of the air space will not be an adverse effect on these resources. No further consultation is necessary regarding architectural resources; however, we do ask that you contact our office if your project should change or the event of an accident where cultural resources could be impacted.

We appreciate the opportunity to be of service. If you have questions regarding our comments or the Section 106 process, please contact Ernest Blevins, Structural Historian, at (304) 558-0240.

Sincerely.

M. Pierce Deputy State Historic Preservation Officer

SMP/EEB



COMMONWEALTH of VIRGINIA

Department of Historic Resources

2801 Kensington Avenue, Richmond, Virginia 23221

Matt Strickler Secretary of Natural Resources

MEMORANDUM

DATE: 1 July 2019 **DHR File #** 2019-0428

- TO: Ms Jennifer L. Harty National Guard Bureau
- FROM: Marc E. Holma, Architectural Historian (804) 482-6090
- PROJECT: Training requirements of 113th Wing of DC Air National Guard Joint Base Andrews
- This project will have an effect on historic resources. Based on the information provided, the effect will not be adverse.
- _____ This project will have an adverse effect on historic properties. Further consultation with DHR is needed under Section 106 of the NHPA.
- _____ Additional information is needed before we will be able to determine the effect of the project on historic resources. Please see below.
- X No further identification efforts are warranted. No historic properties will be affected by the project. Should unidentified historic properties be discovered during implementation of the project, please notify DHR.
- We have previously reviewed this project. Attached is a copy of our correspondence.
- ____ Other (Please see comments below)

COMMENTS:

Administrative Services 10 Courthouse Ave. Petersburg, VA 23803 Tel: (804) 862-6408 Fax: (804) 862-6196 Eastern Region Office 2801 Kensington Avenue Richmond, VA 23221 Tel: (804) 367-2323 Fax: (804) 367-2391 Westem Region Office 962 Kime Lane Salem, VA 24153 Tel: (540) 387-5443 Fax: (540) 387-5446 Northern Region Office 5357 Main Street PO Box 519 Stephens City, VA 22655 Tel: (540) 868-7029 Fax: (540) 868-7033

Julie V. Langan Director

Tel: (804) 367-2323 Fax: (804) 367-2391 www.dhr.virginia.gov



United States Department of Agriculture

June 21, 2019

National Guard Bureau Attention: Ramón E. Ortiz, P.E. 3501 Fetchet Avenue Joint Base Andrews, MD 20762

RE: BNGB/A4AM – Plans and Requirements Environmental Assessment Plans and Requirements Review

Dear Mr. Ortiz:

After reviewing the letter you provided us dated June 13, 2019, USDA – Rural Development has no objection to the description of the Proposed Action for Modification and Addition of Evers Operations Project.

If you should have any questions, contact Harry Taylor of this office at 304-284-4887.

Sincerely

and

ris Warner State Director



2 July 2019

Ramon E. Ortiz 3501 Fetchet Avenue Joint Base Andrews, MD 20762-5157

Re: Green Bank Observatory Comments – Evers MOA modification, expansion and utilization

Dear Mr. Ortiz,

The Green Bank Observatory (GBO) in Green Bank, WV is the origin site of the National Radio Astronomy Observatory (NRAO) and was formed in 1957 for the purpose of astronomical observations into the radio universe. The GBO operates and maintains several large, extremely sensitive radio telescopes for the purpose of collecting astronomical radio wavelength emissions for the study of the universe. In order to minimize harmful interference at the NRAO, Pocahontas County, WV and at the Naval Radio Research Observatory (NRRO), Sugar Grove, Pendleton County, WV, the Federal Communications Commission (FCC) re: Docket No. 11745, along with the National Telecommunications and Information Agency (NTIA), and through agreement with the Interdepartment Radio Advisory Committee (IRAC), created the National Radio Quiet Zone. This zone provides a unique area bounded by 39° 15' on the north, 78° 30' W on the east, 37° 30' N on the south and 80° 30' W on the west that provides for sensitive astronomical observations by NRAO and NRRO. An example of such observation is our collection of data for the Hyugens lander on Titan, a moon of Saturn, with a transponder power equivalent of a single cellphone.

While GBO understands the reasoning behind the expansion of the Evers MOA, especially for refueling of aircraft, the protection of our airspace for the collection of extremely weak astronomical signals must be maintained. The Robert C. Byrd Green Bank Telescope (GBT), for example, operates at frequencies between 200MHz and 116GHz, with a collecting sensitivity of 10^{-32} watts/sq.meter/Hz. Additionally, it is the largest fully-steerable telescope in the world, standing at maximum height 485' AGL. Evers Low MOA would place flights above this telescope at only 500' above its highest point.

There are at least two considerations in the effect of this flight scenario. The first deals with focused noise at the feed location of the structure and the safety of our workforce. Multiplication of the noise levels due to the accumulated reflection of sound waves by the 2.3 acre collecting area could cause substantial danger to employees working on the structure, both in terms of potential physical damage to their hearing and sudden fall potential due to

GREENBANKOBSERVATORY.ORG

unanticipated atmospheric and structural disturbance. The second deals with unknown frequency and power level radio transmissions, from unplanned directions. Due to the sensitivity of the electronic components of the telescope receivers, unwanted transmissions above certain power levels have the potential to overload and destroy the components. Both considerations noted have greater threat of impact as distance to the telescope decreases. Our sister telescope facility near Socorro, NM (telescopes of much smaller collecting area) has maintained a "gentlemen's" agreement with the U.S. Air Force for just such reasons.

Present operation of the Evers MOA through the Greenbrier River Valley to the west of the GBO has been mostly successful, however past operations have largely been accomplished at low level flight over the river valley providing mountainous protection between the telescopes and the aircraft. As we maintain operations on additional telescopes on site besides the GBT, distance requirements from mission flights to each of them would be difficult and unreasonable.

It is, therefore, the suggestion/comment/request of the GBO and NRAO that a "no-fly" zone be created around the GBO facility at a distance of 3 miles in radius from the center of the GBT. This zone would protect the operation of the GBO from spurious radio noise that would affect astronomical observations and would also serve to protect our employees from potential physical harm during routine operation and maintenance of the telescopes. We understand and acknowledge that the two existing private, local airstrips and their associated flight paths included within this zone would necessarily be excluded from the zone.

Additionally, we suggest that any activity within the Evers MOA include notification to the GBO as to date, time, type of aircraft and frequencies utilized prior to mission so that we can attempt to actively avoid potential interference and/or log the activity.

Thank you for your consideration of this request. We look forward to working with you jointly for the mutual mission success of our organizations. Should you have any questions regarding this request please do not hesitate to contact me at 304-456-2231 or by email at mholstin@nrao.edu or michaelholstine@gbobservatory.org.

Sincerely,

1 er port

Michael J. Holstine, P.E. **Business Manager**

GREENBANKOBSERVATORY.ORG

155 OBSERVATORY ROAD, P.O. BOX 2 GREEN BANK, WEST VIRGINIA 24944 ------ P: 304 456 2011 ----- F: 304 456 2229

The Green Bank Observatory is a facility of the National Science Foundation.



22 August 2019

Mr. Ramón E. Ortiz, P.E. Environmental Engineer/Program Manager Air National Guard Readiness Center 3501 Fetchet Avenue Joint Base Andrews, MD 20762

Mr. Michael J. Holstine, P.E. Business Manager The Green Bank Observatory P.O. Box 2 Green Bank, WV 24944

Dear Mr. Holstine,

Thank you for the opportunity to discuss the Green Bank Observatory, (GBO) airspace concerns by teleconference yesterday, 21 August 2019 with National Guard Bureau, (NGB) staff members and myself. I found the conversation to be both valuable and clarifying.

In addressing those concerns outlined in the GBO 2 July 2019 reply letter to the Evers Proposed Military Operations Area, (MOA) modification and the follow-up phone conversation; the NGB representing the 113th DC Air National Guard, agrees to minimize impacts to the GBO through the following accommodations:

- 1. To minimize noise and radio interference to the GBO, the NGB will propose a chart modification to establish a no-fly zone around the GBO facility that has a radius of 2.5 statute miles and a ceiling of 2,500 feet above ground level (AGL).
- 2. To address notification requirements requests from GBO, the NGB will provide notification to the GBO via email and via telephone of proposed activity every Friday with the proposed flight schedule for the following week. When circumstances warrant, weather changes and/or last minute changes will be forwarded to the GBO via telephone as soon as practicable but no later than one hour prior to the change actually occurring.
- 3. To prohibit NGB aircraft using the Evers MOA from targeting the GBO facility intentionally with any electromagnetic pulses.



Should you have any questions regarding this letter, please feel free to contact me by phone at 240-612-7042 or by email at ramon.e.ortiz2.civ@ mail.mil.

Sincerely

RAMÓN E. ORTIZ, GS-14, P.E. Environmental Engineer/Program Manager



50 F St. NW, Suite 750 Washington, D.C. 20001

T. 202-737-7950 F. 202-273-7951

www.aopa.org

January 18, 2019

Mr. Jamie A. Flanders Airspace Manager NGB/A2/3/6/10TA 3500 Fetchet Ave Joint Base Andrews, MD 20762

Re: Proposal by the District of Columbia Air National Guard 113th Wing, the United States Air Force, and the National Guard Bureau to Expand, Modify, and Establish Air-to-Air Training Airspace Areas Over Northern Virginia and West Virginia.

Dear Mr. Flanders,

The Aircraft Owners and Pilots Association (AOPA), the world's largest aviation membership association, submits the following comments in response to the initial proposal by the District of Columbia Air National Guard 113th Wing, the United States Air Force, and the National Guard Bureau to expand, modify, and establish Special Use Airspace (SUA) over Northern Virginia and West Virginia. We understand from our meetings with the military that the existing Evers MOA does not facilitate the training space required for surrounding units, and that the surrounding SUA also does not meet mission requirements. The military's proposal would expand the area of the Evers MOA from 635 square miles to a complex of adjoined MOAs that would be over 5,000 square miles in size – a 700% increase. We support the military's mission and their need to have airspace that meets their unique requirements; however, we believe the proposed expansion of the Evers MOA will have an excessive impact on General Aviation and on surrounding airports. The location of the SUA expansion is a highly trafficked area; therefore, AOPA requests the military reduce the size of their requested SUA to efficiently accommodate civil airspace users and to limit any economic impact, or to consider alternative SUA elsewhere.

New permanent airspace must be justified

As the Evers MOA expansion is still at an informal stage, we have yet to see documentation detailing airspace utilization rates or the specific justifications for why other preexisting SUA could not be utilized by military units. This information and justification is important, especially for an airspace proposal that is requesting an area nearly eight times as large as what is charted today. Additionally, it is not clear if the military aircraft that utilize the Evers MOA have changed or if their mission has changed such that it necessitates a noticeably different sized SUA. Clarification on what has changed is also important given the Evers MOA has been its current shape for many years.

Location of new airspace will have negative impact

The location of the proposed airspace expansion, although over primarily a rural area, is a highly trafficked area by transient General Aviation. Most of these aircraft are flying through that airspace going to and from the Washington, DC, area and north-south along the eastern United States. For example, the expanded airspace would limit the utilization of V-37, the 64th busiest airway in the United States. This airway alone was filed and flown thousands of times in 2015. We question why the military would expand the Evers MOA versus look to less trafficked areas that would also offer accessibility to

Mr. Flanders January 18, 2019 Page 2 of 5

surrounding units. The military must note what alternative areas or preexisting SUA were also discussed for either establishing new SUA or expanding other existing SUA.

The FAA's guidance on SUA, *Procedures for Handling Airspace Matters*, JO 7400.2L, is specific on avoiding establishment of SUA in congested areas. Per para. 21-1-7, Optimum Use of Airspace, it states, "SUA should be located to impose minimum impact on nonparticipating aircraft and [air traffic control] operations. This should be balanced with consideration of the proponent's requirements. To the extent practical, SUA should be located to avoid airways/jet routes, major terminal areas, and known high volume VFR routes." Evidence points to the Evers MOA area being one of the busier airspaces for transient General Aviation and air traffic control. The burden is on the military to show why this SUA will have a minimum impact on General Aviation.

Additionally, para. 25-1-5, Location, states "MOAs should be located to create minimum adverse impact on nonparticipating aircraft operations...To the extent possible, locate MOAs...Within 100 miles of the user's base of flight origin...Outside terminal area airspace, Federal airways, charted terminal VFR routes, and known high volume VFR flyways." Joint Base Andrews (ADW), the home of the 113th Wing, is over 100 NMs from the new SUA and other unit's bases are even further. The rationale for not meeting this documented standard should be addressed. There are many existing SUA areas within 100 NMs of ADW that should be given preferential consideration and that could be shared with other military branches.

As previously noted, there are several airways that transit the proposed Evers MOA complex. The Victor Airways will be canceled as their governing VORs are decommissioned as part of the FAA's VOR Minimum Operational Network initiative. AOPA supports the VOR MON and agrees that most pilots are flying point-to-point using GPS; however, at a December 2018 meeting at the Washington ARTCC to analyze the impacts of these decommissioning's, there was concurrence that there will be a need for T-Routes to transit this area as it is designated as mountainous per 14 CFR 95 and icing is routine during winter months. The working group identified several new T-Routes that would transit the proposed airspace. These routes were drawn without consideration of the military's proposal, which may adversely affect the military's proposal and the customer of the T-Routes: General Aviation. Mitigations to address the impact of this SUA on the airways has not yet been identified. The military must be proactive and collaborate with the FAA and civil users to identify T-Routes that will ensure efficient routing and minimize the effects of any new SUA, regardless of whether it is in the Evers MOA area or somewhere else.

Aircraft circumnavigating the increased size of the proposed Evers MOA complex will increase the cost for pilots flying in this area. A flight may need to fly tens of nautical miles out of their way to avoid active SUA. The cost per hour for operating a fighter jet is not insignificant, nor is the per hour cost of a Cessna 208. We discussed this proposal with several of AOPA's Airport Support Network volunteers that are located in proximity to Evers MOA. The responses indicated concern for the large size of the SUA and for it being at the altitudes many General Aviation aircraft normally cruise at. The military should consider moving the eastern boundary of the Evers South, Evers Center, and Evers North MOA boundaries to be in line with the western boundary of the Evers Low MOA. This reduction in size would shave many miles off a reroute for civil aircraft and create a mitigation worth thousands of dollars.

AIRCRAFT OWNERS AND PILOTS ASSOCIATION

Mr. Flanders January 18, 2019 Page 3 of 5

Pilots need advanced notification of activation

We understand the proposal includes varying times of use:

The airspace will be charted sunrise-sunset, daily, other times by NOTAM. The military anticipates 1-2 hours of activation per day. The units expect to conduct night flying by NOTAM less than 10% of the time.

The proposal states activation of the MOAs could take place by NOTAM but fails to state how much advance notice pilots would receive. Pilots cannot adequately flight plan should this airspace be activated after they depart. Modern General Aviation aircraft can have over six hours of fuel endurance; however, having to deal with a long reroute can lead to issues of the pilot not having enough fuel and thus being forced to divert for fuel. At least four hours advanced notice is necessary to assist pilots with their flight planning and to help them avoid costly reroutes or the need for fuel diversions. This amount of time is included in many SUA legal descriptions. Furthermore, the FAA states in para. 21-2-4(b)(3)(e), "the minimum advance notice should be at least 4 hours prior to the activation time." Therefore, we believe the times of use should be changed to "…other times by NOTAM at least 4 hours in advance."

Any change in airspace configuration must coincide with the VFR charting cycles to ensure the flying public is aware of the change. Safety could be significantly impacted should the airspace change be made before the change is charted and widely disseminated to pilots. We appreciate the ANG's long-standing commitment to General Aviation to ensure these steps do take place.

Requirements for lights-out training

The Evers MOA is listed as approved for lights-out training per FAA exemption 7960I, issued August 10, 2017. Lights-out training allows military aircraft to turn off their exterior lights. In this exemption the FAA notes that the use of night vision goggles limits a pilot's ability to perform see-and-avoid; therefore, monitoring activities must be conducted to ensure participating aircraft are alerted to the presence of non-participating aircraft.

AOPA considers lights-out training to be hazardous for non-participating aircraft. First, the mitigations in place for non-participating VFR traffic are one sided. In other words, every strategy has been predicated on the ability of the military pilots to see-and-avoid civilian traffic, and for controllers to de-conflict traffic they may not be talking to. This seems to be the logical focus, as lights-out operations would make it impossible for civilian pilots to meet their obligation to perform see-and-avoid. However, the inability of the General Aviation pilot to protect himself or herself is the cornerstone of our objection. It is concerning for a pilot to completely relinquish their responsibility for their safety, and the safety of their passengers, to the pilot of another aircraft, especially one with whom they have no contact (visual or otherwise).

As the Evers MOA would be increased significantly in size and would be used for lights-out training, the military should identify how this monitoring activity will be performed to ensure no increase in risk to General Aviation aircraft flying through the airspace VFR at night. A MOA floor of 1,000 feet AGL is effectively a floor to the surface given this is mountainous terrain and for safety reasons, such as known wind shear in the area, pilots will not be flying under the MOA – they will need to fly through it. Additional justification is needed on why lights-out training could not be limited to a finite area of the complex, such as the Evers Center MOA, instead of the entire complex. Limiting the area where this activity takes place would reduce the extent of the hazard. Regardless, communicating the activities

Mr. Flanders January 18, 2019 Page 4 of 5

taking place in MOAs, per FAA requirements, is important so that General Aviation pilots are aware of any hazards.

Underlying airports affected by new airspace

In reviewing the airspace proposal, we note additional public-use and private airports would underlie the SUA. In accordance with para. 25-1-4, MOA Floor, "if the MOA floor extends below 1,200 feet AGL over a charted private airport, coordination should be effected with the airport operator to determine whether there would be any conflict between the MOA activity and airport operations." We believe it is a responsibility for the military to coordinate their proposal with Singleton Airport (97VA) and we encourage the military to engage with other private airports affected by this proposal. As a good neighbor, communicating with those affected assists with understanding the proposal and why the military is requesting the establishment of this airspace.

By increasing the dimensions of the SUA from 16 NMs by 30 NMs to 44 NMs by 80 NMs, several additional public-use airports will have overlying SUA, including: Upshur County Regional (W22); Elkins-Randolph County (EKN); Greenbrier Valley (LWB); and Ingalls Field (HSP). Although the MOA may not affect instrument approaches at these airports or the ability to fly there VFR, charting SUA can have the adverse effect of discouraging use of an airport as a fuel stop. There is documented evidence of there being a negative economic impact from establishment of military airspace over civil airports. The military should limit the size of SUA proposals to avoid overlying civil airports.

Airspace dynamic deactivation needs documentation

During preflight planning pilots can access SUA information via NOTAMs and schedule information via SUA.FAA.gov. If a pilot sees the SUA along their route of flight is scheduled to be active, the pilot has no choice but to amend their flight to fly through that area before the SUA's activation or after it is scheduled to be inactive. The General Aviation flying public does not have access to Letters of Agreement or other information that states air traffic control will coordinate with the military to give way to IFR General Aviation aircraft to allow them access during a SUA's scheduled utilization. It is not reasonable to think a pilot will expend the money and time to fly IFR under the possibility the scheduled time in SUA.FAA.gov is incorrect. Pilots flying IFR are trained that they should plan to not have any access to that airspace when the SUA is active, and they will delay their flight if their destination is located below the SUA.

If there is to be "flexible use" or "dynamic deactivation" of the airspace formally documented with the FAA, that arrangement should be publicly disseminated so pilots can be informed that they will be provided access with minimal delay. Without clear communication of a mitigation to the pilot community, it is effectively non-existent and ineffective. Any arrangement must be noted for each airport in FAA publications utilized by pilots.

Conclusion

AOPA recognizes and fully supports the military's need to train as they fight. We appreciate being engaged early in the process and your willingness to enter into a dialogue about this new airspace. As we have noted, we expect significant impacts from several aspects of the proposed SUA, but we offer our ideas for mitigations and alternatives that we believe would still allow the military to conduct their mission successfully and would alleviate our concerns. Unfortunately, due to the government shutdown, we were unable to gather additional insight from the FAA so could not provide a complete assessment of the proposal.

Mr. Flanders January 18, 2019 Page 5 of 5

We look forward to future discussions and, should the proponent move forward with the proposal, submitting formal comments on the environmental and aeronautical impacts of the SUA as viewed by our many thousands of Virginia and West Virginia members. Thank you for reviewing our comment on this important issue. Please feel free to contact me at 202-509-9515 if you have any questions.

Sincerely,

122

Rune Duke Senior Director, Airspace and Air Traffic

Campo, Joe

From:	Valley AeroSpace Team <valleyaerospace@gmail.com></valleyaerospace@gmail.com>
Sent:	Monday, July 8, 2019 2:17 PM
То:	Flanders, Jamie A CIV USAF NGB A2/3/6 (USA)
Cc:	Ortiz, Ramon E CIV USAF NGB A4 (USA); Campo, Joe
Subject:	Re: Evers MOA expansion proposal - request for information

A CAUTION: This email originated from an external sender. Verify the source before opening links or attachments.

Hello Jamie,

Thank you for your message! I did receive the letter from Mr. Ortiz and appreciate being included in the assessment announcement. You will find my answers to your questions inline below in **RED**.

Let me know if you have any other questions or need anything else.

Thanks, Chuck Neff Valley AeroSpace Team (VAST) - President

On Tue, Jul 2, 2019 at 11:09 AM Flanders, Jamie A CIV USAF NGB A2/3/6 (USA) <<u>jamie.a.flanders.civ@mail.mil</u>> wrote:

Good morning, Mr. Neff,

Received your email and address from the FAA certificate of authorization for your rocket organization. You should have received, or will soon receive, a letter announcing the Air National Guard's intention to expand the Ever MOA in West Virginia/Virginia. Your operations area currently touches but does not encroach upon the current military airspace. Our expansion should not cross into your area as well – see attached picture.

We are in the process of completing an environmental assessment, and we welcome your consideration of this project. We have identified your rocket club as a point of interest that we want to include in our assessment. I clicked through your website (<u>www.valleyaerospace.com</u>) and would like to confirm some information.

- You normally conduct launches on the first weekend of every month unless there's conflicts, do you only launch on the weekends?

Yes, we normally (but not always) conduct our launches on the first weekend of the month and they are always on weekends.

- Can you provide any information on the types of rockets launched, average estimate of the number of launches each day, how long from first launch until last recovery, how high do to they go, how far laterally can they travel?

The smaller Class 1 rockets are typically made of a cardboard airframe with plastic or balsa wood fins and nose cone. Class 2 rocket airframes typically made of cardboard, cardboard covered with fiberglass, phenolic (cardboard/epoxy), fiberglass, or carbon fiber. The fins are typically plywood, fiberglass, or carbon fiber while the nose cones are typically plastic, fiberglass, or carbon fiber.

We typically launch between 24-48 rockets per day depending upon the weather conditions, the time of year, and the participation by our members. It can vary sometimes a little less or a little more. Summer launches are typically more well attended so see the most launches. Winter launches are at the other end of the spectrum.

Due to the various rocket sizes and flight profiles, flights (launch to landing) can last anywhere from a few seconds to over 3 minutes. During the summer hours on Saturdays, we usually start around 10:00 AM local and end our daytime launch activities around 6:00 PM, break for supper, and then resume for nighttime launches until 9:30 PM-10:00 PM. Sunday's start around 10:00 AM but typically end by 3:00 PM local. Winter hours are typically 11:00 AM to 3:00 PM local both days.

Most of our flights are under 6,000' AGL (daytime) and 2,000' AGL (nighttime). The lateral distance is typically under 1,500'. Larger Class 2 rockets as well as those with an intended flight altitude of over 2,500' AGL require the use of electronic dual-deployment. In this case, the electronics will deploy a drogue chute or other small recovery device at apogee which allows the rocket to descend at a fast, but controlled, rate (~50-60 fps) which reduces the amount of horizontal drift. Then, at a set altitude between 400' and 1,000' AGL (depends upon the electronics manufacturer as well as site conditions), the electronics will deploy the main parachute so recovery the rocket safely for reuse. A flight that travels more than 1,500' is typically due to the main accidentally being deployed at apogee and therefore increasing the drift distance. We've never had a rocket travel more than 1 NM from the range area, which is well within our approved 2 NM radius area.

- What's the difference in the types of launches you list on your calendar (sport, night, research, etc)

Sport Launches use only commercially available rocket motors and are typically conducted under the purview of the National Association of Rocketry (NAR) Model and High Power Rocketry Safety Codes; Night Launches are the same as Sport Launches except conducted during early evening hours (typically end by 10:00 PM local); Research Launches are conducted under the purview of the Tripoli Rocketry Association (TRA) Research Safety Code. Research Launches are to foster the research and development of payloads, electronics, recovery devices, air frame design, construction materials and to provide members of TRA with a venue in which they can static test and use their own composite or hybrid rocket motors.

- How long has this organization been around?

The Valley AeroSpace Team (VAST) was formed in early 2005. We started launching at our current launch site in 2010.

- What safety procedures are in place to ensure the rockets remain within height restrictions or within the lateral dimensions of your approved COA?

We have the ability to run flight simulations using several different computer software programs. We don't typically fly that close to Certificate of Waiver or Authorization issued to us by the FAA due to the weather conditions and proximity of trees around our site. If someone would like to make a flight that could possibly come close to that limit, our Board of Directors will scrutinize the simulation to determine whether the flyer has done their due diligence in assuring their flight will not exceed the limit before approving it. Also, the maximum launch altitude for flights containing research motors is 90% of the authorized altitude established by the FAA.

As for the lateral dimensions, all rockets are launched from launch pads comprised of a sturdy base and a rod/rail that provides the initial stability until the rocket reaches the minimum speed required for stable flight. Launch angles from vertical are also limited per our Safety Codes.

I'd also like to point out that all Class 2 flights as well as all research based flights are limited to high power certified individuals (i.e. they have passed a certification flight and test in order to be able to participate in high power rocketry.

- I see in the COA that you are required to contact the FAA, the Navy, and the Air National Guard at least one hour prior to first launch of the day. Have you had any difficulty with those contacts?

The 113th Wing Scheduling Office sometimes does not answer (I assume it's because it's on a weekend), but I just leave all my information about the launch as well as my contact information on the voicemail.

- Finally, do you see difficulties or conflicts between our proposed military airspace and your rocket operations?

I do not see any difficulties or conflicts based on our previous experiences. We appreciate to ability to fly our rockets and hope we can continue to do so without any disruptions to the military airspace.

Any other information you can provide will be greatly appreciated. If you have any questions on our airspace proposal, I would be happy to answer as well. Thank you for your time and consideration.

Our group has been looking at another site to the north of our existing site. It is a much larger site and would afford our group more recovery area. We would like to hold a couple of launches there a year while still holding launches at our current site at other times. The new site is located within the Evers East MOA (coordinates are 38.494614°, -79.577846°). Would it be possible to get permission to fly within the MOA at this site? The scheduling would be the same as our other launches (only on weekends).

Respectfully,

JAMIE A. FLANDERS, GS-13, DAF

Airspace Manager, NGB/A2/3/6/10TA

DSN 612-9253

Comm: 240-612-9253

Cell (Wed Only): 682-472-2185

Campo, Joe

From:	Ortiz, Ramon E CIV USAF NGB A4 (USA) <ramon.e.ortiz2.civ@mail.mil></ramon.e.ortiz2.civ@mail.mil>
Sent:	Friday, October 4, 2019 7:56 AM
То:	Campo, Joe; Sundy, Joseph T (Joe) Lt Col USAF NGB A4 (USA); Houghton, Bonnie L CTR
	USAF NGB A4 (USA); Flanders, Jamie A CIV USAF NGB A2/3/6 (USA)
Cc:	Frisch, Melanie A CIV USAF NGB A7 (USA); Scott, Georganne F CTR USAF NGB A4 (USA)
Subject:	FW: [Non-DoD Source] RE: ANG Joint Base Andrews EA Airspace Modification
Attachments:	Extract Region 8 NF.PDF
Signed By:	ramon.ortiz.6@us.af.mil

Dr. Campo:

Email from Forest Service (Evers MOA) received while I was on leave.

RAMÓN E. ORTIZ, P.E., GS-14

窗 Comm: 240-612-7042 | 窗 DSN: 612-7042 | 窗 Cell: 210-265-9449

From: Morris, Troy - FS <troy.morris@usda.gov>
Sent: Thursday, September 26, 2019 8:59 AM
To: Ortiz, Ramon E CIV USAF NGB A4 (USA) <ramon.e.ortiz2.civ@mail.mil>
Subject: [Non-DoD Source] RE: ANG Joint Base Andrews EA Airspace Modification

All active links contained in this email were disabled. Please verify the identity of the sender, and confirm the authenticity of all links contained within the message prior to copying and pasting the address to a Web browser.

This is in reference to the attached letter that was sent to Beth LeMaster, Deputy Forest Supervisor of the George Washington & Jefferson National Forests.

Thanks,



Troy W. Morris, CWB, RF Integrated Resources Staff Officer Forest Service George Washington & Jefferson National Forests p: 540-265-5170 c: 540-265-5170 f: 540-265-5145 troy.morris@usda.gov < Caution-mailto:troy.morris@usda.gov > 5162 Valleypoint Parkway Roanoke, VA 24019 Caution-www.fs.fed.us < Caution-https://www.fs.fed.us/ > Caution-www.fs.fed.us < Caution-https://www.fs.fed.us/ > Caution-https://usda.gov/ > From: Morris, Troy - FS
Sent: Thursday, September 26, 2019 8:57 AM
To: ramon.e.ortiz2.civ@mail.mil
Subject: ANG Joint Base Andrews EA Airspace Modification

Ramon,

It was recently brought to my attention that the ANG Joint Base Andrews are proposing to modify airspace operations that may overlap Federal lands managed by the US Forest Service on the George Washington & Jefferson National Forests. After reading through this proposal, I submit the following comments for consideration in development of the project:

- (1) Consider potential noise issues that could impact Federally designated wilderness areas within the air operations modifications zones, especially in the Low and East Zones where altitudes may be as low as 1000' AGL. I'm not sure what the minimum acceptable distance would be regarding wilderness but ask that considerations for noise impacts be considered for Federally designated wilderness.
- (2) Consider potential conflicts with both wildland fire and prescribed fire operations within the air operations modifications zones. Any air ops you plan may need to be coordinated with the Forest through the Virginia interagency Coordination Center. We also use aircraft on fire suppression and prescribed fire treatments, so we need to ensure coordination to de-conflict any airspace issues.
- (3) We've provided the Regional Foresters sensitive Species (RFSS) and locally rare species list for the Forest to Mr. Joe Campo. Consider any impacts regarding these species, especially avian and bat species. Also, consider any potential impacts to migratory bird species and certain raptors that could be impacted with regard to the Migratory Bird Treaty Act and the Bald and Golden Eagle Protection Act.

Thanks for the opportunity comment. Contact me if I can provide any further information.

Thanks,



Troy W. Morris, CWB, RF Integrated Resources Staff Officer **Forest Service George Washington & Jefferson National Forests** p: 540-265-5170 c: 540-520-7203 f: 540-265-5145 troy.morris@usda.gov < Caution-mailto:troy.morris@usda.gov > 5162 Valleypoint Parkway Roanoke, VA 24019 Caution-www.fs.fed.us < Caution-https://www.fs.fed.us/ > Caution-https://usda.gov/ > https://twitter.com/forestservice > If < Cautionhttps://www.facebook.com/pages/US-Forest-Service/1431984283714112 > Caring for the land and serving people



United States Forest Department of Service

Monongahela National Forest

200 Sycamore Street Elkins, WV 26241 304-636-1800

 File Code:
 1950; 6270

 Date:
 July 16, 2019

Ramon E. Ortiz, PE Technical Lead Environmental Planner 3501 Fetchet Avenue Joint Base Andrews, MD 20762-5157

Dear Mr. Ortiz:

The Monongahela National Forest (MNF) would like to offer some concerns we have identified for consideration when preparing the Environmental Assessment (EA) for proposed Modification and Addition of Airspace Utilization of Evers Military Operations Airspace (MOA). The MNF encompasses more than 921,000 acres in federal ownership in 10 counties of the Potomac Highlands in West Virginia. This is the largest expanse of public land in West Virginia and is the fourth largest national forest in the 20 northeastern states. The majority of the MNF is within the counties identified in the proposed Evers MOAs.

The MNF contains eight congressionally designated wildernesses. All or portions of these wilderness may be within the proposed MOAs. They include: Big Draft, Cranberry, Dolly Sods, Laurel Fork North, Laurel Fork South, Otter Creek, Roaring Plains West, and Spice Run Wilderness. Flights are discouraged within 2,000 feet of the ground surface, except in emergencies or for essential military missions. However, specific legislative provisions regarding overflight may pertain to certain wildernesses.

The MNF contains an estimated 52 percent of the publicly available recreation land in West Virginia and draws users from across the state and surrounding states. The national importance of the recreation resource has been recognized with Spruce Mountain-Seneca Rocks Recreation Area; eight Wildernesses, three Scenic Areas, a National Scenic Highway, a National Recreation Trail, and two visitor centers. Please consider addressing impacts to recreation users.

We are one of the most ecologically diverse forest in the National Forest System. The forest contains the northern-most population of some southern species, and the southern-most species populations of northern species. The forest provides habitat for 11 federally listed threatened, endangered and proposed species; we expect these species will be addressed as part of the Endangered Species Act requirements. The forest also provides habitat for 159 Regional Forester Sensitive Species. Therefore, we ask you to consider disclosing impacts to these species.

The MNF conducts aerial controlled burn operations at various locations across the forest. We issue NOTAMs when conducting aircraft operations. Please consider additional coordination and/or methods to ensure the air traffic controllers and/or pilots are aware of MNF aircraft operations.

Thank you for providing an opportunity for the MNF to provide input for the proposed





Ramon E. Ortiz, PE

modifications of the Evers MOA. Please contact Tami Conner, Ecosystem Staff Officer, if you need additional information. She can be reached via email at <u>tami.conner@usda.gov</u> or phone at 304-635-4457.

Sincerely,

Remare STran por

SHAWN M. COCHRAN Forest Supervisor

cc: Tami Conner, Karen Stevens



The Delaware Nation Historic Preservation Department 31064 State Highway 281 Anadarko, OK 73005 Phone (405)247-2448

July 9, 2019

To Whom It May Concern:

The Delaware Nation Historic Preservation Department received correspondence regarding the following referenced project(s).

Project: Modification and Addition of Airspace Utilization Evers Military Operations Airspace

Our office is committed to protecting tribal heritage, culture and religion with particular concern for archaeological sites potentially containing burials and associated funerary objects.

The Lenape people occupied the area indicated in your letter during prior to European contact until their eventual removal to our present locations. According to our files, the location of the proposed project does not endanger cultural, or religious sites of interest to the Delaware Nation. <u>Please continue with the project as planned</u> keeping in mind during construction should an archaeological site or artifacts inadvertently be uncovered, all construction and ground disturbing activities should immediately be halted until the appropriate state agencies, as well as this office, are notified (within 24 hours), and a proper archaeological assessment can be made.

Please note the Delaware Nation, the Delaware Tribe of Indians, and the Stockbridge Munsee Band of Mohican Indians are the only Federally Recognized Delaware/Lenape entities in the United States and consultation must be made only with designated staff of these three tribes. We appreciate your cooperation in contacting the Delaware Nation Cultural Preservation Office to conduct proper Section 106 consultation. Should you have any questions, feel free to contact our offices at 405-247-2448 ext. 1403.

brin n. Shompson

Erin Thompson Director of Historic Preservation Delaware Nation 31064 State Highway 281 Anadarko, OK 73005 Ph. 405-247-2448 ext. 1403 ethompson@delawarenation-nsn.gov



Appendix B Record of Non-Applicability

RECORD OF NON-APPLICABILITY In Accordance with the Clean Air Act - General Conformity Rule for the Proposed Environmental Assessment for Modification and/or Addition of Airspace Utilization of the Evers Military Operating Airspace

2 April 2020

This Record of Non-Applicability supports ANG's Environmental Assessment for Modification and/or Addition of Airspace Utilization of the Evers Military Operating Airspace. The proposed airspace would replace the existing Evers MOA and creates four MOAs (Evers North, Evers Central, Evers South [11,000ft MSL to 18,000ft MSL], and Evers Low [1,000ft AGL to 11,000ft MSL]) and three Air Traffic Control Assigned Airspaces (ATCAA) [Diesel North, Diesel Central, and Diesel South [FL180 to FL230]). ATCAA boundaries are coincidental with the proposed boundaries of Evers North, Central, and South.

General conformity under the Clean Air Act, Section 176 has been evaluated according to the requirements of 40 CFR §93, Subpart B. The requirements of this rule are not applicable to the Proposed Action because:

Activities would occur within areas designated full attainment for the National Ambient Air Quality Standards, and partially include emissions that were clearly *de minimis*, such as emissions from aircraft operations above the mixing height of 3,000 ft AGL (i.e. the height above which air emissions do not directly affect individuals on the ground.) (40 CFR §93.153 (c) (xxii)).

Supported documentation and emission estimates:

- () Are Attached
- () Appear in the NEPA Documentation
- (X) Other (Not Necessary)

Appendix C Aeronautical Proposal

FAAO 7400.2J Section 3. SUA PROPOSALS

21-3-3. PROPOSAL CONTENT

a. Proponent's Transmittal Letter. See proceeding.

b. Area Description.

Evers MOA, WV - Rescind		
Evers Low MOA.	WV	
Boundaries.	Beginning	at lat. 38°38'51"N, long. 79°34'41"W; to lat. 38°24'00"N, long. 79°38'44"W; to lat. 38°08'13"N, long. 79°43'13"W; to lat. 38°10'49"N, long. 80°25'30"W; to lat. 38°38'51"N, long. 80°00'00"W; to the point of beginning.
Altitudes.		1,000 feet AGL up to but not including 11,000 feet MSL
Times of use.		Sunrise to Sunset, Daily; other times by NOTAM
Expected usage.		2 hours per day; 260 days per year
Controlling agen	cy.	FAA, Washington, D.C. ARTCC
Using agency.		D.C. Air National Guard, 113 th Wing, JB Andrews, MD
<u>Evers East MOA.</u>	WV	
Boundaries.	Beginning	at lat. 38°38'51"N, long. 79°34'41"W; to lat. 38°38'51"N, long. 79°19'49"W; to lat. 38°24'00"N, long. 79°19'49"W; to lat. 38°24'00"N, long. 79°38'44"W; to the point of beginning.
Altitudes.		1,000 feet AGL up to but not including FL180
Times of use.		Sunrise to Sunset, Daily; other times by NOTAM

Expected usage.		2 hours per day; 260 days per year
Controlling agend	ey.	FAA, Washington, D.C. ARTCC
Using agency.		D.C. Air National Guard, 113 th Wing, JB Andrews, MD
Evers North MOA	<u>. WV</u>	
Boundaries.	Beginning	at lat. 38°08'13"N, long. 79°43'13"W; to lat. 37°46'49"N, long. 79°49'14"W; to lat. 37°49'51"N, long. 80°44'02"W; to lat. 38°11'36"N, long. 80°38'15"W; to the point of beginning.
Altitudes.		11,000 feet MSL up to but not including FL180
Times of use.		Sunrise to Sunset, Daily; other times by NOTAM
Expected usage.		2 hours per day; 260 days per year
Controlling agend	çy.	FAA, Washington, D.C. ARTCC
Using agency.		D.C. Air National Guard, 113 th Wing, JB Andrews, MD
Evers Center MO	<u>A. WV</u>	
Boundaries.	Beginning	at lat. 38°45'14"N, long. 79°32'49"W; to lat. 38°08'13"N, long. 79°43'13"W; to lat. 38°11'36"N, long. 80°38'15"W; to lat. 38°47'14"N, long. 80°28'50"W; to the point of beginning.
Altitudes.		1 1,000 feet MSL up to but not including FL180.
Times of use.		Sunrise to Sunset, Daily; other times by NOTAM
Expected usage.		2 hours per day; 260 days per year

Controlling agenc	y .	FAA, Washington, D.C. ARTCC
Using agency.		D.C. Air National Guard, 113 th Wing, JB Andrews, MD
Evers South MOA	<u>. WV</u>	
Boundaries.	Beginning	at lat. 39°05'19"N, long. 79°27'09"W; to lat. 38°45'14"N, long. 79°32'49"W; to lat. 38°47'14"N, long. 80°28'50"W; to lat. 39°07'42"N, long. 80°23'25"W; to the point of beginning.
Altitudes.		11,000 feet MSL up to but not including FL180
Times of use.		Sunrise to Sunset, Daily; other times by NOTAM
Expected usage.		2 hours per day; 260 days per year
Controlling agenc	у.	FAA, Washington, D.C. ARTCC
Using agency.		D.C. Air National Guard, 113 th Wing, JB Andrews, MD

c. Airspace Statement of Need and Justification.

1. Describe the purpose and need for the proposed airspace.

Modify the existing Evers MOA by expanding laterally to the North, South, and West, in addition to creating three Air Traffic Control Assigned Airspaces (ATCAAs) to meet military training needs and maximize efficient use of the airspace structure. This proposed action would provide a marked improvement by increasing the size of the training airspace necessary to meet the changing needs and evolutionary requirements of air-to-air combat, air-to-ground combat, and platform technology.

The primary drivers of airspace shape, size, and feature requirements are the F-16C Block 30 Ready Aircrew Program (RAP) Tasking Memorandum, in conjunction with AFI 11-2F-16V1 that outlines the continuing training program for ACC units. These requirements define the minimum number and type of annual sorties, simulator missions and specific training events specialized aircrews must accomplish to sustain Combat Mission Readiness (CMR). Per AFI 11-2F-16V1, an effective RAP mission requires accomplishment of a complete tactical scenario or a basic skills mission.

The 113 WG maintains 30 CMR F-16C pilots, requiring a combined 1,000 overland sorties to meet annual RAP requirements. The training environment must enable effective and accurate simulation several F-16C mission sets, to include Defensive Counter Air (DCA), Offensive Counter Air – Attack Operations (OCA-AO) Combat Search and Rescue (CSAR), Close Air Support (CAS), Forward Air Control (FAC-A), and Air Interdiction (AI). Considering a notional air-to-air intercept timeline of the F-16C and realistic surface attack/close air support scenario, 80 nautical mile (NM) x 40 NM represents the minimum lateral airspace required to effectively train for Basic Fighter Maneuvering (BFM), Aerospace Control Alert (ACA), Tactical Intercepts (TI), and Air Combat Maneuvering (ACM). This is over twice the lateral area of the current Evers MOA, which is 30 NM x 16 NM. Moreover, due to the F-16C's air-to-ground utility, low altitude (LOWAT) airspace is essential for maintaining currency and proficiency to execute safe and effective combat operations, including OCA-AO, Basic Surface Attack (BSA), CAS, FAC/A. These surface attack missions represent 45% of all 113th Wing RAP sorties.

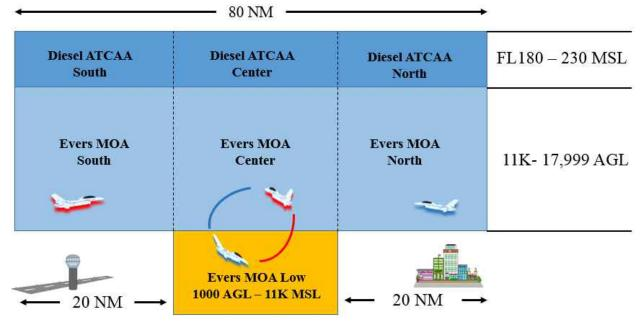
113th Wing RAP reporting from CY2017 demonstrates the negative impacts of "over land" training airspace non-availability and its weakening effect on pilot combat mission readiness. This report details that over 70% of aircrew assigned (21 of 30 pilots) were unable to meet the RAP required training for OCA-AO due to local airspace availability. The impact of this RAP deficiency was determined to be SEVERE and directly impacting the 113th Wing's ability to deploy and attack the enemy in a near peer engagement. Equally troubling was the Inertial Aided Munitions / Laser Guided Bomb Delivery (IAMS/LGB) events, with 0% of required training accomplished due to lack of available "over land" airspace.

Additionally, the current configuration of the Evers MOA is too small for air-to-air refueling (AAR) operations. Regular and predictable AAR operations has become a critical training multiplier as the F-16C fleet grows older and less healthy. The Evers MOA expansion conceives an organic ARCT track that would effectively double the training opportunities of every fighter in the MOA.

The creation of three ATCAAs over the proposed MOA expansion would provide a vertical airspace that creates opportunities for full-spectrum, doctrinally driven, tactical training. The 113 WG requires access to airspace that provides a spatially viable combat training environment to qualify and maintain aircrew capabilities, preserve readiness, and ultimately achieve our national objectives. Failure to create the minimum lateral airspace for 113th WG missions will result in training shortfalls and negatively impact combat readiness and pilot safety.

PROPOSED ACTION

Laterally and vertically expand the existing Evers MOA, and segregate it into Evers Low, Evers East, Evers North, Evers Center, and Evers South MOAs. Additionally, create three ATCAAs directly over the Evers North, Center, and South MOAs, and



name these ATCAAs Diesel North, Diesel Center, and Diesel South.

Aeronautical impact: Participation with Washington, D.C. ARTCC was instrumental in designing the proposed changes to Evers MOA. The MOA was de-conflicted with Standard Terminal Arrivals (STARs), Victor Routes, and approach corridors for underlying airports. Additionally, all proposed airspace falls within the scope of a single Washington, D.C. ARTCC sector, enabling single frequency communications. In the event that the EVERS MOA airspace will be needed by ARTCC, a Letter of Agreement with Washington, D.C. ARTCC will specify options the controllers can use to curtail military operations in order to allow joint use of the airspace.

2. Joint use. The Airspace will be available for joint use. The FAA joint-use policy per FAAO 7400.2J para 21-1-8 will be recognized. A Letter of Agreement with Washington, D.C. ARTCC will outline procedures for scheduling, activating, and deactivating the airspace.

d. Air Traffic Control Assigned Airspace (ATCAA). Yes, the proposal includes expanding the airspace to include 3 ATCAAs.

Diesel North ATCAA, WV

Boundaries. Beginni	ng at lat. 38°08'13"N, long. 79°43'13"W; to lat. 37°46'49"N, long. 79°49'14"W; to lat. 37°49'51"N, long. 80°44'02"W; to lat. 38°11'36"N, long. 80°38'15"W; to the point of beginning.
---------------------	---

Altitudes.		FL180 to FL230
Times of use.		Sunrise to Sunset, Daily; other times by NOTAM
Expected usage.		2 hours per day; 260 days per year
Controlling agend	sy.	FAA, Washington, D.C. ARTCC
Using agency.		D.C. Air National Guard, 113 th Wing, JB Andrews, MD
Diesel Center AT	CAA. WV	
Boundaries.	Beginning	at lat. 38°45'14"N, long. 79°32'49"W; to lat. 38°08'13"N, long. 79°43'13"W; to lat. 38°11'36"N, long. 80°38'15"W; to lat. 38°47'14"N, long. 80°28'50"W; to the point of beginning.
Altitudes.		FL180 to FL230
Times of use.		Sunrise to Sunset, Daily; other times by NOTAM
Expected usage.		2 hours per day; 260 days per year
Controlling agend	ey.	FAA, Washington, D.C. ARTCC
Using agency.		D.C. Air National Guard, 113 th Wing, JB Andrews, MD
Diesel South ATC	AA, WV	
Boundaries.	Beginning	at lat. 39°05'19"N, long. 79°27'09"W; to lat. 38°45'14"N, long. 79°32'49"W; to lat. 38°47'14"N, long. 80°28'50"W; to lat. 39°07'42"N, long. 80°23'25"W; to the point of beginning.
Altitudes.		FL180 to FL230
Times of use.		Sunrise to Sunset, Daily; other times by NOTAM
Expected usage.		2 hours per day; 260 days per year

Controlling agency.

FAA, Washington, D.C. ARTCC

Using agency.

D.C. Air National Guard, 113th Wing, JB Andrews, MD

e. Activities.

1. For areas that will contain aircraft operations.

(a) Average number and types of aircraft that will use the area.

F-16C: month	3 aircraft, 2 sorties per day, 10 days per
A-10C:	2 aircraft, 1 sortie per day, 3 days per month
F-22:	3 aircraft, 1 sortie per day, 10 days per month
T-38A:	3 aircraft, 1 sortie per day, 5 days per month
F-15E:	4 aircraft, 2 sorties per day, 12 days per month
C-17:	1 aircraft, 1 sortie per day, 2 days per month
C-130:	2 aircraft, 1 sortie per day, 4 days per month
KC-135:	1 aircraft, 1 sortie per day, 4 days per month

(b) Specific Activities and the maximum altitudes required for each type of activity planned.

Tactical combat maneuvering by fighter and transport category fixed wing aircraft involving abrupt, unpredictable changes in altitude, attitude, and direction of flight. Maximum altitude FL230.

Tactical Intercepts (TI). Maximum altitude FL230 Air Combat Maneuvering (ACM). Maximum altitude FL230 Basic Surface Attack (BSA). Maxinum altitude FL230 Offensive Counter Air (OCA-AO). Maximum altitude FL230 Air Combat Tactics (ACT). Maximum altitude FL230 Non-standard formation flights. Maximum altitude FL230 Close Air Support (CAS). Maximum altitude FL230 Surface Attack Tactics (SAT). Maximum altitude FL230

Forward Airstrike Control – Airborne (FAC-A). Maximum altitude FL230 Combat Search and Rescue (CSAR). Maximum altitude FL230 Air Interdiction (AI). Maximum altitude FL230 Opposed Surface Attack Tactics (OPSAT). Maximum altitude FL230 Defensive Counter Air (DCA). Maximum altitude FL230 Large Force Employment (LFE) combat training. Maximum altitude FL230 Basic Fighter Maneuvering (BFM). Maximum altitude FL230 Air-to-air Refueling. Maximum altitude FL230

(c) Supersonic Flight. N/A. Supersonic flight operations will be prohibited in the proposed airspace.

(d) Firing, Ordnance Delivery Runs, and Weapons Impact areas. N/A. Weapons, Chaff, Flairs and Ordnance will not be used in EVERS MOA or DIESEL ATCAA.

2. Surface-to-surface or surface-to-air weapons firing. N/A.

f. Environmental and land use information.

1. Mr. Ben Mains

113th Environmental Protection Specialist <u>benjamin.r.mains.nfg@mail.mil</u> (240) 857-0434

2. 113th Wing agrees to provide reasonable and timely aerial access to the underlying public and private land. This access will be coordinated via a proposed direct communication line with the 113th Wing Airfield Management Office.

3. Not applicable.

g. Communications and Radar.

1. Ground based radar and radio communications will be used by Washington, D.C. ARTCC to monitor the airspace.

2. N/A.

h. Safety considerations.

1. Activity will be contained within the MOA using geographic references, inertial navigation, global positioning systems and TACAN radial/DME references. In addition, the 113th Wing uses a Situational Awareness DATA Link (SADL) display in which airspace boundaries are depicted and area borders easily defined.

2. Malfunctions will be handled in accordance with aircraft technical orders, Service Directives, and FARs.

3. The employment of ordnance, flares, and chaff will not be authorized.

4. Eye-safe laser operations will be conducted within boundaries of the EVERS MOAs. The training laser beam does not actually emit energy and will not penetrate outside approved DoD boundaries.

i. Coordination summary.

National Guard Bureau/A3/3/6/10TA, Mr. Jamie Flanders, Airspace Manager Washington, D.C. ARTCC, Mr. Thomas Hall, Air Traffic Control Washington, D.C. ARTCC, Mr. Dan Glancey, Airspace & Procedures JB Andrews, MSgt Sheila King, Airspace Manager AFREP, Lt Col Vilachack Ladara ATREP, Mr. Derreck Boring

j. Area Chart

k. Environmental Documents. All applicable environmental documents will be provided separately.

I. Graphic Notice Information. N / A

m. Other

Page intentionally left blank

Appendix D Eastern Region Forester Sensitive Species

Enories	
Species	Common Name
Mamn	
Glaucomys sabrinus fuscus	WV Northern Flying Squirrel
Microtus chrotorrhinus carolinensis	Southern Rock Vole
Myotis leibii	Eastern Small-footed Myotis
Myotis lucifugus	Little Brown Myotis
Neotoma magister	Allegheny Woodrat
Perimyotis subflavus	Tri-colored Bat
Sorex dispar	Long-tailed Shrew
Sorex palustris punctulatus	Southern Water Shrew
Spilogale putorius	Eastern Spotted Skunk
Sylvilagus obscurus	Appalachian Cottontail
Bird	s
Accipiter gentilis	Northern Goshawk
Ammodramus henslowii	Henslow's Sparrow
Asio otus	Long-eared Owl
Contopus cooperi	Olive-sided Flycatcher
Falco peregrinus anatum	American Peregrine Falcon
Haliaeetus leucocephalus	Bald Eagle
Lanius ludovicianus migrans	Migrant Loggerhead Shrike
Melanerpes erythrocephalus	Red-headed Woodpecker
Oreothlypis ruficapilla	Nashville Warbler
Parkesia noveboracensis	Northern Waterthrush
Pooecetes gramineus	Vesper Sparrow
Setophaga cerulea	Cerulean Warbler
Setophaga discolor	Prairie Warbler
Vermivora chrysoptera	Golden-winged Warbler
Repti	
Crotalus horridus	Timber Rattlesnake
Glyptemys insculpta	Wood Turtle
Virginia valeriae pulchra	Mountain Earth Snake
Amphik	
Aneides aeneus	Green Salamander
Cryptobranchus alleganiensis	Eastern Hellbender
Pseudotriton montanus	Mud Salamander
Fish	
	Redside Dace
Clinostomus elongatus Etheostoma osburni	
	Candy Darter
Exoglossum laurae	Tonguetied Minnow
Margariscus margarita	Pearl Dace
Notropis scabriceps	New River Shiner
Pararhinichthys bowersi	Cheat Minnow
Percina gymnocephala	Appalachia Darter
Phenacobius teretulus	Kanawha Minnow
lnsec	
Arrhopalites pavo	A Cave Springtail
Brachionycha borealis	Boreal Fan Moth
Calephelis borealis	Northern Metalmark
Callophrys irus	Frosted Elfin
Cicindela ancocisconensis	Appalachian Tiger Beetle
Cicindela patruela	Northern Barrens Tiger Beetle
Cicindela purpurea	Cow Path Tiger Beetle
Danaus plexippus	Monarch

2019 Eastern Region Forester Sensitive Species List - Monongahela National Forest

Species	Common Name
Erora laeta	Early Hairstreak
Erynnis lucilius	Columbine Duskywing
Erynns nennes Euchlaena milnei	A Geometrid Moth
Gomphus quadricolor	Rapids Clubtail
Gomphus viridifrons	Green-Faced Clubtail
Hadena ectypa	A Noctuid Moth
Hesperia metea	Cobweb Skipper
Lycaena hyllus	Bronze Copper
Pieris virginiensis	West Virginia White
Polygonia faunus smythi	Smyth's Green Comma
Pseudanophthalmus fuscus	Greenbrier Cave Beetle
Pseudanophthalmus hadenoecus	Timber Ridge Cave Beetle
Pseudanophthalmus hypertrichosis	Martha's Cave Beetle
Pseudanophthalmus montanus	Dry Fork Valley Cave Beetle
Pseudosinella certa	Gandy Creek Cave Springtail
Pseudosinella fonsa	Cave Springtail
Pseudosinella gisini	A Springtail
Pyrgus wyandot	Grizzled Skipper
Sinella agna	A Springtail
Speyeria diana	
Crustac	Diana Fritillary
Crustac Caecidotea cannula	Cannulate Cave Isopod
Caecidotea holsingeri	Holsinger's Cave Isopod
Caecidotea sinuncus	A Cave Isopod
Caecidotea stygia	A Cave Isopod
Cambarus elkensis	Elk River Crayfish
Rheocyclops indiana	Indiana Groundwater Copepod
Bival	
Alasmidonta marginata	Elktoe
Lasmigona subviridis	
- aoning on a ball of the second of the seco	Green Floarer
Gastro	Green Floater
Gastro Fontigens tartarea	pods
Fontigens tartarea	oods Organ Cavesnail
Fontigens tartarea Other Inver	pods Organ Cavesnail tebrates
Fontigens tartarea Other Inver Apochthonius paucispinosus	ods Organ Cavesnail tebrates Dry Fork Valley Cave Pseudoscorpion
Fontigens tartarea Other Inver Apochthonius paucispinosus Phagocata angusta	ods Organ Cavesnail tebrates Dry Fork Valley Cave Pseudoscorpion A Cave Obligate Planarian
Fontigens tartarea Other Inver Apochthonius paucispinosus	ods Organ Cavesnail tebrates Dry Fork Valley Cave Pseudoscorpion
Fontigens tartarea Other Inver Apochthonius paucispinosus Phagocata angusta Pseudotremia lusciosa	ods Organ Cavesnail tebrates Dry Fork Valley Cave Pseudoscorpion A Cave Obligate Planarian Germany Valley Cave Millipede
Fontigens tartarea Other Inver Apochthonius paucispinosus Phagocata angusta Pseudotremia lusciosa Pseudotremia princeps	Organ Cavesnail Organ Cavesnail tebrates Dry Fork Valley Cave Pseudoscorpion A Cave Obligate Planarian Germany Valley Cave Millipede South Branch Valley Cave Millipede
Fontigens tartarea Other Inver Apochthonius paucispinosus Phagocata angusta Pseudotremia lusciosa Pseudotremia princeps Sphalloplana culveri	Organ Cavesnail Organ Cavesnail tebrates Dry Fork Valley Cave Pseudoscorpion A Cave Obligate Planarian Germany Valley Cave Millipede South Branch Valley Cave Millipede Culver's Planarian
Fontigens tartarea Other Inver Apochthonius paucispinosus Phagocata angusta Pseudotremia lusciosa Pseudotremia princeps Sphalloplana culveri Stygobromus culveri	ods Organ Cavesnail tebrates Dry Fork Valley Cave Pseudoscorpion A Cave Obligate Planarian Germany Valley Cave Millipede South Branch Valley Cave Millipede Culver's Planarian Culver's Cave Amphipod
Fontigens tartarea Other Inver Apochthonius paucispinosus Phagocata angusta Pseudotremia lusciosa Pseudotremia princeps Sphalloplana culveri Stygobromus culveri Stygobromus emarginatus	ods Organ Cavesnail tebrates Dry Fork Valley Cave Pseudoscorpion A Cave Obligate Planarian Germany Valley Cave Millipede South Branch Valley Cave Millipede Culver's Planarian Culver's Cave Amphipod Greenbrier Cave Amphipod
Fontigens tartarea Other Inver Apochthonius paucispinosus Phagocata angusta Pseudotremia lusciosa Pseudotremia princeps Sphalloplana culveri Stygobromus culveri Stygobromus emarginatus Stygobromus franzi	organ Cavesnail Organ Cavesnail tebrates Dry Fork Valley Cave Pseudoscorpion A Cave Obligate Planarian Germany Valley Cave Millipede South Branch Valley Cave Millipede Culver's Planarian Culver's Cave Amphipod Greenbrier Cave Amphipod Franz's Cave Amphipod
Fontigens tartarea Other Inver Apochthonius paucispinosus Phagocata angusta Pseudotremia lusciosa Pseudotremia princeps Sphalloplana culveri Stygobromus culveri Stygobromus emarginatus Stygobromus franzi Stygobromus nanus	Organ Cavesnail Organ Cavesnail tebrates Dry Fork Valley Cave Pseudoscorpion A Cave Obligate Planarian Germany Valley Cave Millipede South Branch Valley Cave Millipede Culver's Planarian Culver's Cave Amphipod Greenbrier Cave Amphipod Franz's Cave Amphipod Pocahontas Cave Amphipod
Fontigens tartarea Other Inver Apochthonius paucispinosus Phagocata angusta Pseudotremia lusciosa Pseudotremia princeps Sphalloplana culveri Stygobromus culveri Stygobromus emarginatus Stygobromus franzi Stygobromus nanus Stygobromus parvus	Organ Cavesnail Organ Cavesnail tebrates Dry Fork Valley Cave Pseudoscorpion A Cave Obligate Planarian Germany Valley Cave Millipede South Branch Valley Cave Millipede Culver's Planarian Culver's Cave Amphipod Greenbrier Cave Amphipod Franz's Cave Amphipod Pocahontas Cave Amphipod Minute Cave Amphipod
Fontigens tartarea Other Inver Apochthonius paucispinosus Phagocata angusta Pseudotremia lusciosa Pseudotremia princeps Sphalloplana culveri Stygobromus culveri Stygobromus emarginatus Stygobromus franzi Stygobromus parvus Trichopetalum weyeriensis	Organ Cavesnail Organ Cavesnail tebrates Dry Fork Valley Cave Pseudoscorpion A Cave Obligate Planarian Germany Valley Cave Millipede South Branch Valley Cave Millipede Culver's Planarian Culver's Planarian Culver's Cave Amphipod Greenbrier Cave Amphipod Franz's Cave Amphipod Pocahontas Cave Amphipod Minute Cave Amphipod Grand Caverns Blind Cave Millipede
Fontigens tartarea Other Inver Apochthonius paucispinosus Phagocata angusta Pseudotremia lusciosa Pseudotremia princeps Sphalloplana culveri Stygobromus culveri Stygobromus franzi Stygobromus franzi Stygobromus parvus Trichopetalum weyeriensis Trichopetalum whitei	Organ Cavesnail Organ Cavesnail tebrates Dry Fork Valley Cave Pseudoscorpion A Cave Obligate Planarian Germany Valley Cave Millipede South Branch Valley Cave Millipede Culver's Planarian Culver's Cave Amphipod Greenbrier Cave Amphipod Franz's Cave Amphipod Pocahontas Cave Amphipod Grand Caverns Blind Cave Millipede Luray Caverns Blind Cave Millipede Southeastern Cave Pseudoscorpion
Fontigens tartarea Other Inver Apochthonius paucispinosus Phagocata angusta Pseudotremia lusciosa Pseudotremia princeps Sphalloplana culveri Stygobromus culveri Stygobromus franzi Stygobromus franzi Stygobromus parvus Trichopetalum weyeriensis Trichopetalum whitei Hesperochernes mirabilis	Organ Cavesnail Organ Cavesnail tebrates Dry Fork Valley Cave Pseudoscorpion A Cave Obligate Planarian Germany Valley Cave Millipede South Branch Valley Cave Millipede Culver's Planarian Culver's Cave Amphipod Greenbrier Cave Amphipod Franz's Cave Amphipod Pocahontas Cave Amphipod Grand Caverns Blind Cave Millipede Luray Caverns Blind Cave Millipede Southeastern Cave Pseudoscorpion
Fontigens tartarea Other Inver Apochthonius paucispinosus Phagocata angusta Pseudotremia lusciosa Pseudotremia princeps Sphalloplana culveri Stygobromus culveri Stygobromus franzi Stygobromus franzi Stygobromus parvus Trichopetalum weyeriensis Trichopetalum whitei Hesperochernes mirabilis Plan	Organ Cavesnail Organ Cavesnail Crebrates Dry Fork Valley Cave Pseudoscorpion A Cave Obligate Planarian Germany Valley Cave Millipede South Branch Valley Cave Millipede Culver's Planarian Culver's Cave Amphipod Greenbrier Cave Amphipod Franz's Cave Amphipod Pocahontas Cave Amphipod Minute Cave Amphipod Grand Caverns Blind Cave Millipede Luray Caverns Blind Cave Millipede Southeastern Cave Pseudoscorpion ts
Fontigens tartarea Other Inver Apochthonius paucispinosus Phagocata angusta Pseudotremia lusciosa Pseudotremia princeps Sphalloplana culveri Stygobromus culveri Stygobromus marginatus Stygobromus franzi Stygobromus parvus Trichopetalum weyeriensis Trichopetalum whitei Hesperochernes mirabilis Plan Agrostis mertensii	oodsOrgan CavesnailtebratesDry Fork Valley Cave PseudoscorpionA Cave Obligate PlanarianGermany Valley Cave MillipedeSouth Branch Valley Cave MillipedeCulver's PlanarianCulver's Cave AmphipodGreenbrier Cave AmphipodFranz's Cave AmphipodPocahontas Cave AmphipodMinute Cave AmphipodGrand Caverns Blind Cave MillipedeLuray Caverns Blind Cave MillipedeSoutheastern Cave PseudoscorpiontsNorthern Bentgrass
Fontigens tartarea Other Inver Apochthonius paucispinosus Phagocata angusta Pseudotremia lusciosa Pseudotremia princeps Sphalloplana culveri Stygobromus culveri Stygobromus granzi Stygobromus franzi Stygobromus parvus Trichopetalum weyeriensis Trichopetalum whitei Hesperochernes mirabilis Plan Agrostis mertensii Allium allegheniense	oodsOrgan CavesnailtebratesDry Fork Valley Cave PseudoscorpionA Cave Obligate PlanarianGermany Valley Cave MillipedeSouth Branch Valley Cave MillipedeCulver's PlanarianCulver's Cave AmphipodGreenbrier Cave AmphipodFranz's Cave AmphipodPocahontas Cave AmphipodMinute Cave AmphipodGrand Caverns Blind Cave MillipedeLuray Caverns Blind Cave MillipedeSoutheastern Cave PseudoscorpiontsNorthern BentgrassAllegheny Onion
Fontigens tartarea Other Inver Apochthonius paucispinosus Phagocata angusta Pseudotremia lusciosa Pseudotremia princeps Sphalloplana culveri Stygobromus culveri Stygobromus marginatus Stygobromus franzi Stygobromus nanus Stygobromus parvus Trichopetalum weyeriensis Trichopetalum whitei Hesperochernes mirabilis Plan Agrostis mertensii Allium allegheniense Allium oxyphilum	oodsOrgan CavesnailtebratesDry Fork Valley Cave PseudoscorpionA Cave Obligate PlanarianGermany Valley Cave MillipedeSouth Branch Valley Cave MillipedeCulver's PlanarianCulver's PlanarianCulver's Cave AmphipodGreenbrier Cave AmphipodFranz's Cave AmphipodPocahontas Cave AmphipodGrand Caverns Blind Cave MillipedeLuray Caverns Blind Cave MillipedeSoutheastern Cave PseudoscorpiontsNorthern BentgrassAllegheny OnionLillydale Onion
Fontigens tartarea Other Inver Apochthonius paucispinosus Phagocata angusta Pseudotremia lusciosa Pseudotremia princeps Sphalloplana culveri Stygobromus culveri Stygobromus emarginatus Stygobromus franzi Stygobromus parvus Trichopetalum weyeriensis Trichopetalum whitei Hesperochernes mirabilis Plan Agrostis mertensii Allium allegheniense Allium oxyphilum Amelanchier bartramiana	odsOrgan CavesnailtebratesDry Fork Valley Cave PseudoscorpionA Cave Obligate PlanarianGermany Valley Cave MillipedeSouth Branch Valley Cave MillipedeCulver's PlanarianCulver's PlanarianCulver's Cave AmphipodGreenbrier Cave AmphipodFranz's Cave AmphipodPocahontas Cave AmphipodGrand Caverns Blind Cave MillipedeLuray Caverns Blind Cave MillipedeSoutheastern Cave PseudoscorpiontsNorthern BentgrassAllegheny OnionLillydale OnionBartram Shadbush

Astragabs reglectus Cooper's Milverch Baptisia australis var. australis Bue Wild indigo Baptisia australis var. australis var. Bue Ridge Sedge Carex tonensis Ban Mountain Sedge Clematis occidentalis var. occidentalis Wostern Blue Vriginsbower Caralian hiza bentieyi Bentley's Caraliool. Caralian hiza bentieyi Bentley's Caraliool. Caralian hiza bentieyi Showy Lady's Sipper Delphnium acutatum Tall Larkspur Eriogena alleni Shale Barren Bucksheat Exploration war. capitatum Shale Barren Bucksheat Exploration war. capitatum Apalachian Dak Fern Barternal Optimation Sciel Surge Goylasscia brachycera Davitatum? Myneckum michellianum Bue Ridge S1. John's wort Heacherts spicato Create Coralioot Hypericum michellianum Bue Ridge S2. John's wort Hace Carlia Sub Adameticum Bue Ridge S2. John's wort Hace Carlia Sub Adameticum Bue Ridge S2. John's wort Hace Carlia Sub Adameticum Bue Ridge S3. Hace Ridge Sard Turgid Blaing Sard	Species	Common Name
botychlum konceoletum var. angustisegmentum Lanceled Grapelern Gare Xuoram var. austrukcorum Blue Ridge Sedge Caren zonensis Rean Mountain Sedge Clematis occidentalis var. catelentalis Western Blue Viginsbower Carallarhiza bentley i Bentley's Coralicot Carallarhiza bentley i Bondleaf Digwood Carallarhiza bentley i Showy Lady's Slapper Delphnium exototum Tall Larkspur Erioganum alleri Shabe Barren Bucksheat Expinum capitatum var. capitatum Shabe Barren Bucksheat Gaylussocia brachycera Darlington's Gladé Surge Gaylussocia brachycera Darlington's Gladé Surge Gaylussocia brachycera Box Huckberry Gymanocrylum apapatahianun Apabelchian Dak Fern Heacherts spitata Crested Coralroot Hypericum mitchelliarum Blue Ridge Stath Holly Linacus Hiflias Highand Rush Linacus Hiflias Hi	- Astragalus neglectus	Cooper's Milkvetch
Carex roomsis Blue Ridge Sedge Carex roomsis Roin Mountain Sedge Contradis coldentalis survice Western Blue Vignatsower Contradis coldentalis survice Bentley's Contradion Contradis coldentalis survice Bentley's Contradion Contradiscoldentalis Bentley's Contradiscoldentalis Contradiscoldentalis Bentley's Contradiscoldentalis Contradiscoldentalis Bentley's Contradiscoldentalis Contradiscoldentalis Bentley's Contradiscoldentalis Contradiscoldentalis Standame Validiscoldentalis Contradiscoldentalis Contradiscoldentalis Contradis Contradiscoldentalis	Baptisia australis var. australis	Blue Wild Indigo
Carear roanensis Roan Mountain Sedge Clements occidentalis var. occidentalis Western Blue Virginsbower Carallohita betrely Geneticy's Corioot Carrus rugosa Roundled Dogwood Cynpedium reginae Showy Lady's Slipper Eriogonum alleni Tal Larkspur Eriogonum alleni Shole Barren Buckwheat Erysimum capitatum war. capitatum Sanddune Wallflower Edynobia pururea Darlington's Gale Spurge Goylussacia brachycera Box Huckberry Gymacargium applachtanum Appalachian Oak Fern Hesteola suaveolens False Indian Plantain Heuchera alba White Alumroot Headactris spicata Crested Caralroot Hypericum mitchellianum Blue Ridge St. John's-wort Lie collina Long-stalk Holly Juncus fijformis Thread Rush Linnae boreallis sp. americana Turgid Blaing Star Linnae boreallis sp. americana Turgid Blaing Star Linnae boreallis provisi Smoke Hole Bergamot Monorgahela Barbara's-buttons Monorgahela Barbara's-buttons Monorgahela Barbara's-butto	Botrychium lanceolatum var. angustisegmentum	Lanceleaf Grapefern
Care roanensis Roan Mountain Sedge Clamotiz occidentalis var. occidentalis Western Blue Virginsbower Caralloriziz betrafeyi Bentlery's Cariforot Cornols rugosa Roundleaf Dogwood Cypipedium reginae Showy Lady's Slipper Eriogonum alleni Tal Larkspur Eriogonum alleni Shale Barren Buckwheat Erysimum capitatum war. capit	Carex lucorum var. austrolucorum	Blue Ridge Sedge
Conlorhiza bentleyi Bentleyi S Carloot Corrus rugosa Roundledi Dogwood Corrus rugosa Roundledi Dogwood Delphinium reginae Shwi Lady's Bipper Delphinium exoltatum Tall Larkspur Eridgonum alleni Shale Barren Buckwheat Exphorbid purpurea Darlington's Glade Spurge Gaylassoia brachycera Bar Huckberry Gaylassoia brachycera Baylachian Oak Fern Hosteolas suaveolens False Indian Plantain Heuchera alba White Alumroot Hexalectris splata Crested Coraloot Hypericum mitchellianum Blue Ridge SL John's-wort Laccolling Long-stalk Holly Launcus triffus Hipelhand Rush Linucus triffus Hipelhand Rush Linucus triffus Hipelhand Rush Linucus triffus Hoononghela Barbara's buttons Mononghela Barbara's buttons Grooved Yellow Flax Linucus triffus Mononghela Barbara's buttons Mononghela Barbara's buttons Grooved Yellow Flax Linues obrealis sp. nervis Smoke Hole Bergamot Oph	Carex roanensis	Roan Mountain Sedge
Cornus rugosa Roundieal Dogwood Cyprijedium reginae Showy, Lady's Shipper Delphnium exattutum Tal Larkspur Eriogonum alleni Shale Barren Buckwheat Eriogonum copitatum vor. capitatum Sanddune Wallflower Egynhorib purpurea Darlington's Glade Sourge Gaylussacia brachycera Box Huckleberry Gynacodium appelachianum Applaichian Cak Fern Hesteols suevoens Fabe Indian Plantain Uncer stiffuis Ling Stat Lands suit Fried Rush Junces triffuis Highiand Rush Lartis turgido Turgid Blazing Star Linares buccell ssp. americana Twinflower Linares buccells ssp	Clematis occidentalis var. occidentalis	Western Blue Virginsbower
Cornus rugosa Roundleaf Dogwood Cyprigedium reginae Showy, Lady's Shpper Deplohinkur exolaturum Tal Larkspur Eriogonum alleni Shade Barren Buckwheat Erysinnur capitatum vor. capitatum Sanddune Wallflower Euphohink puryuma Darlington's Glade Spurge Gaylussacia brachycera Box Huckleberry Gynocolina appelachianum Appalachian Cak. Fern Hascalos succeosins False Indian Pitnatain Hexaclos succeosins False Indian Pitnatain Lances succeosins False Indian Pitnatain Uncurs suffyormis Thread Rush Lances succeosins spa. american Twinflower Linuma succtum Groowed Yellow Flax Libera condata Heartleal Twayblade Monordo fistulosa sp. brevis Sm	Corallorhiza bentleyi	Bentley's Coralroot
Delphinium exoltatum Tail Larkspur Eringonum alleni Shale Barren Buckwheat Eryinum cogitatum vax. capitatum Sanddune Wallflower Euphorbia purpurea Darlington's Glade Spurge Gaylussacia brachytera Box Huckbelerry Gymnocargium appalachianum Appalachian Ota Rern Hasteola suaveolens False Indian Plantain Heuchera alba White Alumroot Hexatectris sploata Crested Coralloot Mypericum mitchellionum Blue Ridge St. John's-wort Lagens cintrea Butternut Juglans cintrea Butternut Juglans cintrea Butternut Juncus filiformis Thread Rush Linnaea borzells sp. americana Twinflower Linnus suctum Groowed Yellow Flax Libera corada Heartleaf Twayblade Marshallia grandiffora Monongahela Barbara's-buttons Menyantes tuffolius sp. brevis Smoke Hole Bergamot Ophioglossum engelmannii Limerstone Adder's-tongue Paranychoi wignika Yellow Naliwort Paranychoi wignika Sheey Naliwort Paranychoi wignika Sheey Naliwort	Cornus rugosa	
Eriogonum alleni Shale Barren Buckwheat Erysimu capitatum var. copitatum Sanddure Wallfower Exphorbia purpurea Darlington's Glades Spurge Gaylassacia brachycera Box Huckleberry Gaylassacia brachycera Box Huckleberry Gaylassacia brachycera Box Huckleberry Heuchera alba White Alumroot Heuchera alba White Alumroot Heuchera alba Crested Coralroot Mypericum mitchellionum Blue Ridge St. John's-wort Liec collina Long-stalk Holly Jugios cinerea Butternut Juncus triffdus Highland Rush Lintris turgida Turgid Blaing Star Linnas obrealis sap. americana Twinflower Linna subcatum Grooved Yellow Flax Lister a cordata Heartleaf Twayblade Monsrahill grandiffora Moongahela Barbara's-buttons Monorda fistukosa sap. brevis Smoke Hole Bergamot Ophioglossum engelmannii Linescone Adder's-tongue Paranychia drygracoma Silvery Nailwort Parosybia drygracoma Silvery Nailwort Parosybia drygracoma Silvery Nailwort	Cypripedium reginae	Showy Lady's Slipper
Erysinum capitatum var. capitatum Sanddune Wallflower Euphorbis purpurea Darlington's Giade Spurge Gaylussacia brachycera Box Huckleberry Gaylussacia brachycera Box Huckleberry Gaylussacia brachycera Appalachian Oak Fern Hosteola suaveolens False Indian Plantain Heuchera alba White Alumroot Hexaltert's spicata Crested Coraloot Hypericum mitchellionum Blue Ridge St. John's-wort Ilea collina Long-stalk Holly Juglans cinerea Butternut Juncus filiformis Thread Rush Linures turfidus Highland Rush Linures turfidus Highland Rush Linures turfidus Highland Rush Linures turfidus Hortogeta Yange Marschilli grandiffora Monorghele Barbar's-buttons Marschill grandiffora Monorghele Barbar's-buttons Marschill grandiffora Bog Buckbean Marschill grandiffora Sinker Nallwort Paronychia argyrocoma Silvery Nallwort Paronychia argyrocoma Silvery Nallwort Paronychia argyrocoma Silver'y Nallwort Paro	Delphinium exaltatum	Tall Larkspur
Euphorbia purpurea Darlington's Glade Spurge Gaylussacka brachycera Box Huckleberry Gymoacarpium appalachianum Appalachian Oak Fern Hesteole sueveolens False Indian Plantain Heuchera alba White Alumroot Heuchera alba White Alumroot Hexalectris spicata Crested Coralroot Hypericum mitchellianum Blue Ridge St. John's-wort Ileo collina Long-stalk Holly Aglans cinerea Butternut Luncus Filfpornis Thread Rush Lineus surgido Turgid Blazing Star Linnees borealis ssp. americana Twinflower Linnea borealis ssp. americana Twinflower Linnea socialis sp. americana Twinflower Linnea borealis sp. americana Mononghele Barbara's-buttons Marshallin grandfilora Mononghele Barbara's-buttons Marshallin grandfilora Bog Euchean Monord Jistukosa ssp. brevis Smoke Hole Bergamot Ophiloglossum engelmannii Limeston Adder's-tongue Paronychia argyrocona Silvery Nailwort Paronychia argyrocona Silvery Nailwort <th>Eriogonum alleni</th> <th>Shale Barren Buckwheat</th>	Eriogonum alleni	Shale Barren Buckwheat
Gaylussacia brachycera Box Huckleberry Gymnocznjum appalachianum Appalachian Oak Fern Hasteola suaveolens False Indian Plantain Heuchera alba White Allumroot Heuchera alba White Allumroot Heuchera alba White Allumroot Heuchera alba Crested Caralroot Mypericum mitchellianum Blue Ridge St. John's-wort Ilex collina Long-stalk Holly Juncus fifdors Thread Rush Juncus triffdus Highand Rush Linneus triffdus Highand Rush Linneus triffdus Turgid Blazing Star Linneus triffdus Goroved Yellow Flax Listera cordat Heartleaf Twaylolade Marshallia grandiflora Monongahela Barbara's-buttons Menyanthes trifoliata Big Buckbean Monord Jistukou sep. brevis Smoke Hole Bergamoti Ophioglossum engelmannii Limestone Adder's-tongue Paronychia argyrocoma Silvery Nallwort Pastistina canbyi Canby's Mountain-lover Pedicularis Innecolata Swamp Lousewort Phox buckleyi Swordleaf Philox Piptatheropsis conadensis Canadirs Muncata Palemonium wahruntae Bog Bluegrass Polatongtos tennesseensis Tennessee Pondweed	Erysimum capitatum var. capitatum	Sanddune Wallflower
Gymnacarplum appalachianum Appalachian Oak Fern Hotscola suaveolens False Indian Plantain Heuchera alba White Alumroot Hexalectris spicata Crested Coralroot Hypericum mitchellianum Blue Ridge St. John's-wort Ilex collina Long-stalk Holly Juglans cinerea Butternut Juncus filiformis Thread Rush Linns strifdus Highland Rush Linns suctum Grooved Yellow Flax Linnea borealis ssp. americana Twinflower Linnus suctum Grooved Yellow Flax Listera cordata Monongahela Barbara's-buttons Marshalia grandiflora Monongahela Barbara's-buttons Manarda fistulosa ssp. brevis Smoke Hole Bergamot Ophlogiosum engelmannii Linnes Nue Hole Bergamot Paronychia argyrocoma Silvery Nailwort Paroshita racabyi Carbly's Mountain-lover Peticularis lancelata Swamp Lousewort Phota buckleyi Swordleaf Phiox Photabuckleyi Swordleaf Phiox Potanychia sincolata Baelle'S Mountain-lover Ped	Euphorbia purpurea	Darlington's Glade Spurge
Hasteola suaveolens False Indian Plantain Heuchertris spicata Crested Coratroot Hypericum mitchelllanum Blue Ridge St. John's-wort Ilex collina Long-stalk Holly Juglans Cinerea Butternut Juncus Itifformis Thread Rush Juncus Itifformis Turgid Blazing Star Linnes torgida Turgid Blazing Star Linnes borealls sp. americana Twinflower Linnes borealls sp. americana Twinflower Linnes uborealls sp. americana Monongahela Barbara's-buttons Menyanthes trifoliata Bog Buckbean Monongahela Barbara's-buttons Monongahela Barbara's-buttons Monarda fistulosa sp. brevis Sincke Hole Bergamot Ophioglosum engelmannii Limestone Adder's-tongue Paronychia wiginida Yellow Naliwort Paronychia wiginida Silvery Naliwort Paronychia wiginida Swamp Lousewort Phios buckleyi Swardel Phlox Phots buckleyi Swardel Phlox Polemonium wanbrutate Bog Bluegrass Polemonium wanbrutate Bog Bluegrass Polemonium wanbrutate Bog Bluegrass	Gaylussacia brachycera	Box Huckleberry
Heuchera albaWhite AlumrootHeuchera albaCrested CoralrootHypericum mitchellianumBlue Ridge St. John's-wortlex callinaLong-stalk HollyJugons cinereaButternutJuncus fijdiosThread RushJuncus trijdiusHighland RushLitaris turgidaTurgid Blazing StarLinnaea borealis ssp. americanaTwinflowerLinnaeu borealis ssp. americanaGrooved Yellow FlaxListera cordataMonongahela Barbara's-buttonsMarshalli grandfiloraMonongahela Barbara's-buttonsMenyanthes trijoliataBog BuckbeanMonarda Jistulosa ssp. brevisSmoke Hole BergamotOphlaglossum engelmanniiLimestone MalwortParonychia argyrocomaSilvery NailwortParonycha argyrocomaSilvery NailwortParonycha ingrincaYellow NailwortParonycha sirgincaSomap LongewortPhilos buckleyiSwamp LousewortPhilos buckleyiBog BluegrassPatathera shriveriBritver's Purple Fringed OrchidPoa pauludigenaBog BluegrassPolemanium wahruntaeBog Bluegrass <th>Gymnocarpium appalachianum</th> <th>Appalachian Oak Fern</th>	Gymnocarpium appalachianum	Appalachian Oak Fern
Hexalectris spicataCrested CoralrootHypericum mitchellianumBlue Ridge St. John's-wortIdex collinaLong-stalk HollyJuglans cinereaButternutJuncus filiformisThread RushJuncus filiformisThread RushLitatris turgidaTurgid Blazing StarLinnee obercalls ssp. americanaTivifolwerLinnee obercalls ssp. americanaGrooved Yellow FlaxLinnee obercalls ssp. americanaHeartleaf TwaybladeMarshallia grandifloraMonongahela Barbara's-buttonsMenyanthes trifolataBog BuckbeanMonarda fistulosa ssp. brevisSmoke Hole BergamotOphioglossum engelmanniiLimestone Adder's-tongueParonychia urginocomaSilvery NallwortParonychia virginicaYellow NallwortParonychia virginicaSowanp LousewortPhilos buckleyiSwordleaf PhilosPilos buckleyiSorolleaf PhilosPolemonium wuntutieBog BlucgrassPolemonium wuntutieBog BlucgrassPolemonium wuntutiePensylvania ButtercupRunancelat sp. JanceolataMenseleaf Singunia ButtercupRunancelus pensylvania kuttercupRistly Black CurrantRunancelus pensylvaniaInceleaf BucktornRunancelus pensylvaniaBroots-LadderSourcelat sp. JanceolataMichaux's SasifrageSourcelat sp. JanceolataSinceleaf BucktornRunancelus pensylvaniaBerney Singunia ButtercupRunancelus pensylvaniaSinceleaf BucktornRunancelus pensylvanicusPennsylvania Bu		False Indian Plantain
Hypericum mitchellianumBlue Ridge St. John's-wortlex collinaLong-stalk HollyJuglans cinereaButternutJuncus filformisThread RushJuncus filformisHighland RushLinarus filformisTurgid Blazing StarLinnes borealis ssp. americanaTwinflowerLinnum sukcatumGrooved Vellow FlaxListera cordatHeartleaf TwaybladeMarshollia grandfloraMonongahela Barbara's-buttonsMonarda fistulosa ssp. brevisBog BuckbeanOphioglosum engelmanniLimestone Adder's-tongueParonychia argyrocomaSilvery NailwortParonychia ingrinoVellow NalwortPakistima canbyiCanaby's Mountain-loverPedicularis lanceolataBog BuckbeanPhox buckleyiSwordleaf PhloxPilots buckleyiSwordleaf PhloxPilots buckleyiSwordleaf PhloxPhore bardigenaBog BucgrassPotangeton tennesseensisCanadian RicegrassPotandigenaBog BlucgrassPotandigenaBog BlucgrassPotantemus badleiBeadle's MountainmintRaunuculus pensylvanikusPennsylvanikutercupRaunus lanceolataPennykvania ButtercupPyrantemus badleiBeadle's MountainmintRaunus lanceolata sp. IanceolataPennykvania ButtercupPyrantemus badleiBeadle's MountainmintRaunus conceolata sp. IanceolataPennykvania ButtercupRoundus pensylvanikusPennykvania ButtercupRaunus lanceolata sp. IanceolataSimot Rose <t< th=""><th>Heuchera alba</th><th>White Alumroot</th></t<>	Heuchera alba	White Alumroot
Hypericum mitchellianum Blue Ridge St. John's-wort Idex collina Long-stalk Holly Jugians cinerea Butternut Juncus filjformis Thread Rush Juncus filjformis Highland Rush Linars turgida Turgid Blazing Star Linnes borealis sp. americana Tivinflower Linna subcatum Grooved Vellow Flax Listera cordat Heartleaf Twayblade Marshallia grandiflora Monongahela Barbara's-buttons Monarda fistulosa sp. brevis Smoke Hole Bergamot Ophoglossum engelmannii Limestone Adder's-tongue Paronychia argyrocoma Silvery Nailwort Paronychia virginica Yellow Nailwort Packistima canbyi Canby's Mountain-lover Pedicularis lanceolata Sward Lousgerass Phota buckleyi Swordleaf Phlox Plotarborpsis canadensis Canalian Ricegrass Platanthera shriveri Bog Bluegrass Polemonium vanbruntiae Bog Bluegrass Polemonium vanbruntiae Bog Bluegrass Polemonium vanbruntiae Ponsylvaniia Buttercup Ron	Hexalectris spicata	Crested Coralroot
Jurcus filiformisButternutJurcus filiformisThread RushJurcus filiformisTurgid Blazing StarLinace borealis ssp. americanaTurgid Blazing StarLinace borealis ssp. americanaTurgid Blazing StarLinace borealis ssp. americanaGrooved Yellow FlaxLister a cordataHeartleaf TwaybladeMarshallia grandifloraMonongahela Barbara's-buttonsMenyanthes trifoliataBog BuckbeanMonarda fistulosa ssp. brevisSmoke Hole BergamotOphioglossum engelmanniiLimestone Adder's-tongueParonychia argyrocomaSilvery NailwortParonychia argyrocomaSilvery NailwortParonychia argyrocomaSwamp LousewortPhiob kuckkyiSwordleaf PhloxPiptatheropsis canadensisSangerassPolatantera shriveriShriver's Purple Fringed OrchidPoa paludigenaBog BluegrassPolemonium vanhruntiaeBog Blacob's-ladderPolatantera shriveriBriver's Mountain-InverPoranychai supsylonicusPennsylonia ButtercupRhannus lanceolata sp. IanceolataBog BluegrassPolemonium vanhruntiaeBog Jacob's-ladderPolatontera shriveriBriver's Purple Fringed OrchidRosa blandk var. blandaSmocth RoseRhannus lanceolata sp. IanceolataLanceleaf BuckthornRibes lacustreBristly Black CurrantRosa blandk var. blandaSmocth RoseRubus pubescens var. pubescensDwarf Red BlackberrySavifraga michauxiiMichaux's SaxifrageSuchys aspe	Hypericum mitchellianum	Blue Ridge St. John's-wort
Juncus filjornisThread RushJuncus trifidusHighland RushLitaris turgidaTurgid Bizing StarLinnaea borealis ssp. americanaTwinflowerLinum sulcatumGrooved Yellow FlaxListera cordataHeartleaf TwaybladeMarshallia grandifloraMonongahela Barbara's-buttonsMenyanthes trifoliataBog BuckbeanMonarda fistulosa ssp. brevisSmoke Hole BergamotOphioglossum engelmanniiLimestone Adder's-tongueParonychia argyrocomaSilvery NailwortParonychia virginicaYellow NailwortPacial stanceolataSwordleaf PhloxPilok buckleyiSwordleaf PhloxPilotantero shriveriShriver's Purple Fringed OrchidPolemonium vabruntiaeBog BluegrassPolemonium vabruntiaeBog BluegrassPotanthesuntiaeBog BluegrassPotandada var. blandaSmort Red BlacktorrnRistoy Bandadavar.Sinstry Head ReseSityl Back CurrantRoseRusa turateBristyl Black CurrantRosa banda var. blandaMichaux's SaxifrageStudingar materiaSityl Black CurrantRosa standa var. blandaRock SkullcapStellaria barcealisRoseRubus pubescens var. pubescensParistyl Black CurrantRosa pubescens var. pubescensDwarf Red BlackberrySudifager HedgenettleSachys asperaStellaria borealis sp. borealisRock SkullcapStellaria borealis sp. borealisBrie Virginica aurot	llex collina	Long-stalk Holly
Juncus trifidusHighland RushLinneus borealis ssp. americanaTurgid Blazing StarLinnues borealis ssp. americanaTvinflowerLinum sukcatumGrooved Yellow FlaxListera cordataMonongahela Barbara's-buttonsMarshallia grandifloraMonongahela Barbara's-buttonsMenyanthes trifoliataBog BuckbeanMonarda fistulosa ssp. brevisSmoke Hole BergamotOphioglossum engelmanniiLimestone Adder's-tongueParonychia argyrocomaSilvery NailwortParonychia virginicaCanby's Mountain-loverPedicularis lanceolataSwamp LousewortPhlob buckleyiSwordleaf PhloxPiptatheropsis canadensisCanadian RicegrassPolemonium vanbruntiaeBog BluegrassPolemonium vanbruntiaeBog Jacob's-ladderPyranthemum beadleiBeadel's Mountain-InverRatanthemum beadleiBeadel's Mountain-InverPotamogeton tennesseensisTennessee PondweedPyranthemum beadleiBog BluegrassRannuculus pensylvanicusPennsylvania ButtercupRhammus lanceolata ssp. lanceolataSmooth RoseRubus pubescens var. pubescensDwarf Red BlackherrySoutingar differia sarvatilisMichaux's SaxifrageScutelaria saxatilisRock SkullcapStelevingar differia sarvatilisMichaux's SaxifrageStelevingar differia sarvatilisMichaux's SaxifrageStelevingar differia sarvatilisMichaux's SaxifrageStelevingar differia sarvatilisMichaux's SaxifrageStelevingar differia sarvat	Juglans cinerea	
Liatris turgidaTurgid Blazing StarLinnaea borealis ssp. americanaTwinflowerLinum sulcatumGrooved Yellow FlaxListera cordataHeartleaf TwaybladeMarshallia grandifloraMonongahela Barbara's-buttonsMenyanthes trifoliataBog BuckbeanMonarda fistulosa ssp. brevisSmoke Hole BergamotOphioglossum engelmanniiLimestone Adder's-tongueParonychia argyrocomaSilvery NailwortParonychia orgyrocomaSilvery NailwortParonychia argyrocomaCanby's Mountain-loverPedicularis lanceolataSwamp LousewortPhlox buckleyiSwordleaf PhloxPiptatheropsis canadensisCanadian RicegrassPolemonium wanbruntiaeBog BluegrassPolemonium wanbruntiaeBog BluegrassPolemonium wanbruntiaeBog Jacob's-IadderPyranthemus baceletaSmouthainnintRanneulus pensylvanicusPennsylvania ButtercupRahamus lanceolata sriveriBrity Black CurrantRosa blanda var. blandaSmooth RoseRubus pubescens var. pubescensDwaif Racd BlackberrySox/raga michauxiiMichaux's SaxifrageScutellaria saxatilisRock SkullcapStelevering separaHysopleaf HedgenettieStelevering separaHysopleaf HedgenettieStelevering separaHysopleaf HedgenettieStelevering separaHysopleaf HedgenettieStelevering separaHysopleaf HedgenettieStelevering separaHysopleaf HedgenettieStelevering separaHysopleaf Hedgenettie<	Juncus filiformis	Thread Rush
Linaea boreelis ssp. americanaTwinflowerLinum sulcatumGrooved Yellow FlaxListera cordataHeartleaf TwaybladeMarshallia grandifloraMonongahela Barbara's-buttonsMenyanthes trijoliataBog BuckbeanMonarda fistulosa ssp. brevisSmoke Hole BergamotOphioglossum engelmanniiLimestone Adder's-tongueParonychia argyrocomaSilvery NailwortParonychia virginicaYellow NailwortParonychia indicataSwamp LousewortPhlox buckleyiSwordleaf PhloxPiptatheropsis canadensisCanadian RicegrassPlatantheropsis canadensisCanadian RicegrassPolemonium vanbruntiaeBog BluegrassPolemonium vanbruntiaeBog BluegrassPoronychai beadleiBeadle's Mountain-InverPstatheropsis canadensisTennessee PondweedPyronathemum beadleiBeadle's MountainmintRanunculs pensylvanicusPennsylvania ButtercupRhamrus lanceolata sp. lanceolataLanceleaf BucktornRose blanda var. blandaSmooth RoseRubus pubescens var. pubescensDwart Red BlackberrySoxifraga michauxiiMichaux's SaxifrageSuterlaria saxetiliisRock SkullcapSilver variaFire PinkStachys asperaHysopleaf HedgenettleStachys asperaHysopleaf Hedgenettle		Highland Rush
Linaea borealis ssp. americanaTwinflowerLinum sukcatumGrooved Yellow FlaxListera cordataHeartleaf TwaybladeMarshallia grandifloraMonongahela Barbara's-buttonsMenyanthes trijoliataBog BuckbeanMonarda fistulosa ssp. brevisSmoke Hole BergamotOphioglossum engelmanniiLimestone Adder's-tongueParonychia argyrocomaSilvery NailwortParonychia virginicaYellow NailwortParonychia singuicaYellow NailwortPaktima canbyiCanby's Mountain-loverPedicularis lanceolataSwamp LousewortPhlox buckleyiSwordleaf PhloxPiptatheropsis canadensisCanadian RicegrassPlatanthera shriveriShriver's Purple Fringed OrchidPoa paludigenaBog BluegrassPolemonium vanbruntiaeBog Blacob's-ladderPornantinus pensylvanicusPennsylvania ButtercupRhamnus lanceolata sp. lanceolataInceleaf BucktornRosa blanda var. blandaSmooth RoseRounculs pensylvanicusPennsylvania ButtercupRhamnus lanceolata sp. lanceolataSmooth RoseRubes pubescens var. pubescensDwart Red BlackberrySoxifraga michauxiiMichaux's SaxifrageSaverteilisRock SkullcapSilene virginica var. robustaFire PinkStachys asperaHysopleaf HedgenettleStachys asperaHysopleaf Hedgenettle	Liatris turgida	Turgid Blazing Star
Listera cordataHeartleaf TwaybladeMarshallia grandifloraMonongahela Barbara's-buttonsMenyanthes trifoliataBog BuckbeanMonarda fistulosa ssp. brevisSmoke Hole BergamotOphiaglossum engelmanniiLimestone Adder's-tongueParonychia argyrocomaSilvery NailwortParonychia argyrocomaYellow NailwortParonychia sirginicaYellow NailwortParonychia sirginicaYellow NailwortPackistima canbyiCanby's Mountain-loverPedicularis lanceolataSwamp LousewortPhlox buckleyiSwordleaf PhloxPiptatheropsis canadensisCanadian RicegrassPlatanthera shriveriShriver's Purple Fringed OrchidPoamougeton tennesseensisTennessee PondweedPycnanthemum beadleiBeadle's MountainmintRanunculus pensylvanicusPennsylvania ButtercupRibes lacustreBristly Black CurrantRuss landa var. blandaSmoch RoseRubus pubescens var. pubescensDwarf Red BlackberrySaxifrage michauxiiMichaux's SaxifrageSautellaria saxatilisRock SkullapSilee virginica var. robustaFire PinkStachys asperaHyssopleaf HedgenettleStellaria borealis ssp. borealisBoreal Starwort	Linnaea borealis ssp. americana	Twinflower
Marshallia grandifloraMonongahela Barbara's-buttonsMenyanthes trifoliataBog BuckbeanMonarda fistulosa ssp. brevisSmoke Hole BergamotOphioglossum engelmanniiLimestone Adder's-tongueParonychia argyrocomaSilvery NailwortParonychia virginicaYellow NailwortPadicularis lanceolataSwamp LousewortPhitx buckleyiSwordleaf PhloxPittathera shriveriShriver's Purple Fringed OrchidPoatantine and surveriBog BluegrassPotamogeton tennesseensisTennessee PondweedPyrcanthemum beadleiBeadle's MountainmintRanuculus pensylvanicusPensylvania ButtercupRibes lacustreBristly Black CurrantRobal and arv. blandaSmooth RoseRubus pubescens var. pubescensDwarf Red BlackberrySaxifrage michauxiiMichaux's SaxifrageSautellaria saxtilisRock SkullcapSilene virginica var. robustaFire PingStelaria borealis ssp. borealisBoreal Starvort	Linum sulcatum	Grooved Yellow Flax
Menyanthes trifoliata Bog Buckbean Monarda fistulosa ssp. brevis Smoke Hole Bergamot Ophioglossum engelmannii Limestone Adder's-tongue Paronychia argyrocoma Silvery Nailwort Paronychia virginica Yellow Nailwort Paronychia virginica Yellow Nailwort Pariotychia inconduct Swamp Lousewort Paticularis lanceolata Swamp Lousewort Phlox buckleyi Swordleaf Phlox Platanthera shriveri Shriver's Purple Fringed Orchid Poa paludigena Bog Bluegrass Polemonium vanbruntiae Bog Jacob's-ladder Pyranthemum beadlei Beadle's Mountainmint Ranunculus pensylvanicus Pennsylvania Buttercup Ribes lacustre Bristly Black Currant Rosa blanda var. blanda Smooth Rose Rubus pubescens var. pubescens Dwarf Red Blackberry Saxifrage Saxifrage Sacuellaria saxatilis Rock Skullcap Silene virginica var. robusta Fire Pink Stachys aspera Hyssopleaf Hedgenettle	Listera cordata	Heartleaf Twayblade
Monarda fistulosa ssp. brevisSmoke Hole BergamotOphioglossum engelmanniiLimestone Adder's-tongueParonychia argyrocomaSilvery NailwortParonychia virginicaYellow NailwortPaxistima canbyiCanby's Mountain-loverPedicularis lanceolataSwamp LousewortPhlox buckleyiSwordleaf PhloxPiptatheropsis canadensisCanadian RicegrassPlatanthera shriveriShriver's Purple Fringed OrchidPoemonium vanbruntiaeBog BluegrassPotamogeton tennesseensisTennessee PondweedPyronanthemum beadleiBeadle's MountainmintRanuculus pensylvanicusPennsylvania ButtercupRibes lacustreBristly Black CurrantRosa blanda var. blandaSmooth RoseRubus pubescens var. pubescensDwarf Red BlackberrySaxifraga michauxiiMichaux's SaxifrageScutellaria soxatilisRock SkullcapSilene virginica var. robustaFire PinkStachys asperaHyssopleaf HedgenettleStellaria borealis ssp. borealisBoreal Starwort	Marshallia grandiflora	Monongahela Barbara's-buttons
Ophioglossum engelmanniiLimestone Adder's-tongueParonychia argyrocomaSilvery NailwortParonychia virginicaYellow NailwortParonychia virginicaYellow NailwortPaxistima canbyiCanby's Mountain-loverPedicularis lanceolataSwamp LousewortPhlox buckleyiSwordleaf PhloxPiptatheropsis canadensisCanadian RicegrassPlatanthera shriveriShriver's Purple Fringed OrchidPoaludigenaBog BluegrassPolemonium vanbrutiaeBog Jacob's-ladderPorantherum beadleiBeadle's MountainmintRannuclus pensylvanicusPensylvania ButtercupRhamus lanceolata ssp. lanceolataSintyl Black CurrantRosa blanda var. blandaSmooth RoseRubus pubescens var. pubescensDwarf Red BlackberrySaxifraga michauxiiMichaux's SaxifrageSutellaria soxatilisRock SkullcapSilene virginica var. robustaFire PinkStachys asperaHysopleaf HedgenettleStellaria borealis ssp. borealisBoreal Starwort	Menyanthes trifoliata	Bog Buckbean
Paronychia argyrocomaSilvery NailwortParonychia virginicaYellow NailwortParonychia virginicaYellow NailwortPaxistima canbyiCanby's Mountain-loverPedicularis lanceolataSwamp LousewortPhlox buckleyiSwordleaf PhloxPiptatheropsis canadensisCanadian RicegrassPlatanthera shriveriShriver's Purple Fringed OrchidPoa paludigenaBog BluegrassPolemonium vanbruntiaeBog Jacob's-ladderPotamogeton tennesseensisTennessee PondweedPyrnanthemum beadleiBeadle's MountainmintRanunculus pensylvanicusPennsylvania ButtercupRibes lacustreBristly Black CurrantRosa blanda var. blandaSmooth RoseRubus pubescens var. pubescensDwarf Red BlackberrySaxifraga michauxiiMichaux's SaxifrageSutellaria saxatilisRock SkullcapSilene virginica var. robustaFire PinkStachys asperaHyssopleaf HedgenettleStellaria borealis sp. borealisBoreal Starwort	Monarda fistulosa ssp. brevis	Smoke Hole Bergamot
Paronychia virginicaYellow NailwortPaxistima canbyiCanby's Mountain-loverPedicularis lanceolataSwamp LousewortPhlox buckleyiSwordleaf PhloxPiptatheropsis canadensisCanadian RicegrassPlatanthera shriveriShriver's Purple Fringed OrchidPoa paludigenaBog BluegrassPolemonium vanbruntiaeBog Jacob's-ladderPotamogeton tennesseensisTennessee PondweedPyranthemum beadleiBeadle's MountainmintRanunculus pensylvanicusPennsylvania ButtercupRibes lacustreBristly Black CurrantRosa blanda var. blandaSmooth RoseRubus pubescens var. pubescensDwarf Red BlackberrySaxifraga michauxiiMichaux's SaxifrageSutellaria saxatilisRock SkullcapSilene virginica var. robustaFire PinkStellaria borealis sp. borealisBoreal Starwort	Ophioglossum engelmannii	Limestone Adder's-tongue
Paxistima canbyiCanby's Mountain-loverPedicularis lanceolataSwamp LousewortPhlox buckleyiSwordleaf PhloxPiptatheropsis canadensisCanadian RicegrassPlatanthera shriveriShriver's Purple Fringed OrchidPoa paludigenaBog BluegrassPolemonium vanbruntiaeBog Jacob's-ladderPotamogeton tennesseensisTennessee PondweedPyranthemum beadleiBeadle's MountainmintRanuculus pensylvanicusPennsylvania ButtercupRibes lacustreBristly Black CurrantRoss blanda var. blandaSmooth RoseRubus pubescens var. pubescensDwarf Red BlackberrySaxifraga michauxiiMichaux's SaxifrageSutellaria saxatilisRock SkullcapSillene virginica var. robustaFire PinkStellaria borealis ssp. borealisBoreal Starwort	Paronychia argyrocoma	Silvery Nailwort
Pedicularis lanceolataSwamp LousewortPhox buckleyiSwordleaf PhloxPiptatheropsis canadensisCanadian RicegrassPlatanthera shriveriShriver's Purple Fringed OrchidPoa paludigenaBog BluegrassPolemonium vanbruntiaeBog Jacob's-ladderPotamogeton tennesseensisTennessee PondweedPyranthemum beadleiBeadle's MountainmintRanuculus pensylvanicusPennsylvania ButtercupRibes lacustreBristly Black CurrantRosa blanda var. blandaSmooth RoseRubus pubescens var. pubescensDwarf Red BlackberrySaxifraga michauxiiMichaux's SaxifrageSutellaria saxatilisRock SkullcapSilene virginica var. robustaFire PinkStellaria borealis ssp. borealisBoreal Starwort	Paronychia virginica	Yellow Nailwort
Phlox buckleyiSwordleaf PhloxPiptatheropsis canadensisCanadian RicegrassPlatanthera shriveriShriver's Purple Fringed OrchidPoa paludigenaBog BluegrassPolemonium vanbruntiaeBog Jacob's-ladderPotamogeton tennesseensisTennessee PondweedPycnanthemum beadleiBeadle's MountainmintRanuculus pensylvanicusPennsylvania ButtercupRhamnus lanceolata ssp. lanceolataLanceleaf BuckthornRibes lacustreBristly Black CurrantRosa blanda var. blandaSmooth RoseRubus pubescens var. pubescensDwarf Red BlackberrySaxifraga michauxiiMichaux's SaxifrageSilene virginica var. robustaFire PinkStachys asperaHyssopleaf HedgenettleStellaria borealis ssp. borealisBoreal Starwort	Paxistima canbyi	Canby's Mountain-lover
Piptatheropsis canadensisCanadian RicegrassPlatanthera shriveriShriver's Purple Fringed OrchidPoa paludigenaBog BluegrassPolemonium vanbruntiaeBog Jacob's-ladderPotamogeton tennesseensisTennessee PondweedPycnanthemum beadleiBeadle's MountainmintRanunculus pensylvanicusPennsylvania ButtercupRhamnus lanceolata ssp. lanceolataLanceleaf BuckthornRibes lacustreBristly Black CurrantRosa blanda var. blandaSmooth RoseRubus pubescens var. pubescensDwarf Red BlackberrySaxifraga michauxiiRock SkullcapSilene virginica var. robustaFire PinkStachys asperaHyssopleaf HedgenettleStellaria borealis ssp. borealisBoreal Starwort	Pedicularis lanceolata	Swamp Lousewort
Platanthera shriveriShriver's Purple Fringed OrchidPoa paludigenaBog BluegrassPolemonium vanbruntiaeBog Jacob's-ladderPotamogeton tennesseensisTennessee PondweedPycnanthemum beadleiBeadle's MountainmintRanunculus pensylvanicusPennsylvania ButtercupRhamnus lanceolata ssp. lanceolataLanceleaf BuckthornRibes lacustreBristly Black CurrantRosa blanda var. blandaSmooth RoseRubus pubescens var. pubescensDwarf Red BlackberrySaxifraga michauxiiMichaux's SaxifrageSilene virginica var. robustaFire PinkStachys asperaHyssopleaf HedgenettleStellaria borealis ssp. borealisBoreal Starwort	Phlox buckleyi	Swordleaf Phlox
Poa paludigenaBog BluegrassPolemonium vanbruntiaeBog Jacob's-ladderPotamogeton tennesseensisTennessee PondweedPycnanthemum beadleiBeadle's MountainmintRanunculus pensylvanicusPennsylvania ButtercupRhamnus lanceolata ssp. lanceolataLanceleaf BuckthornRibes lacustreBristly Black CurrantRosa blanda var. blandaSmooth RoseRubus pubescens var. pubescensDwarf Red BlackberrySaxifraga michauxiiMichaux's SaxifrageSilene virginica var. robustaFire PinkStachys asperaHyssopleaf HedgenettleStellaria borealis ssp. borealisBoreal Starwort	Piptatheropsis canadensis	Canadian Ricegrass
Polemonium vanbruntiaeBog Jacob's-ladderPotamogeton tennesseensisTennessee PondweedPycnanthemum beadleiBeadle's MountainmintRanunculus pensylvanicusPennsylvania ButtercupRhamnus lanceolata ssp. lanceolataLanceleaf BuckthornRibes lacustreBristly Black CurrantRosa blanda var. blandaSmooth RoseRubus pubescens var. pubescensDwarf Red BlackberrySaxifraga michauxiiMichaux's SaxifrageSilene virginica var. robustaFire PinkStachys asperaHyssopleaf HedgenettleStellaria borealis ssp. borealisBoreal Starwort	Platanthera shriveri	Shriver's Purple Fringed Orchid
Potamogeton tennesseensisTennessee PondweedPycnanthemum beadleiBeadle's MountainmintRanunculus pensylvanicusPennsylvania ButtercupRhamnus lanceolata ssp. lanceolataLanceleaf BuckthornRibes lacustreBristly Black CurrantRosa blanda var. blandaSmooth RoseRubus pubescens var. pubescensDwarf Red BlackberrySaxifraga michauxiiMichaux's SaxifrageScutellaria saxatilisRock SkullcapSilene virginica var. robustaFire PinkStachys asperaHyssopleaf HedgenettleStellaria borealis ssp. borealisBoreal Starwort	Poa paludigena	Bog Bluegrass
Pycnanthemum beadleiBeadle's MountainmintRanunculus pensylvanicusPennsylvania ButtercupRhamnus lanceolata ssp. lanceolataLanceleaf BuckthornRibes lacustreBristly Black CurrantRosa blanda var. blandaSmooth RoseRubus pubescens var. pubescensDwarf Red BlackberrySaxifraga michauxiiMichaux's SaxifrageScutellaria saxatilisRock SkullcapSilene virginica var. robustaFire PinkStachys asperaHyssopleaf HedgenettleStellaria borealis ssp. borealisBoreal Starwort	Polemonium vanbruntiae	Bog Jacob's-ladder
Ranunculus pensylvanicusPennsylvania ButtercupRhamnus lanceolata ssp. lanceolataLanceleaf BuckthornRibes lacustreBristly Black CurrantRosa blanda var. blandaSmooth RoseRubus pubescens var. pubescensDwarf Red BlackberrySaxifraga michauxiiMichaux's SaxifrageScutellaria saxatilisRock SkullcapSilene virginica var. robustaFire PinkStachys asperaHyssopleaf HedgenettleStellaria borealis ssp. borealisBoreal Starwort	Potamogeton tennesseensis	Tennessee Pondweed
Rhamnus lanceolata ssp. lanceolataLanceleaf BuckthornRibes lacustreBristly Black CurrantRosa blanda var. blandaSmooth RoseRubus pubescens var. pubescensDwarf Red BlackberrySaxifraga michauxiiMichaux's SaxifrageScutellaria saxatilisRock SkullcapSilene virginica var. robustaFire PinkStachys asperaHyssopleaf HedgenettleStellaria borealis ssp. borealisBoreal Starwort	Pycnanthemum beadlei	Beadle's Mountainmint
Ribes lacustreBristly Black CurrantRosa blanda var. blandaSmooth RoseRubus pubescens var. pubescensDwarf Red BlackberrySaxifraga michauxiiMichaux's SaxifrageSoutellaria saxatilisRock SkullcapSilene virginica var. robustaFire PinkStachys asperaHyssopleaf HedgenettleStellaria borealis ssp. borealisBoreal Starwort	Ranunculus pensylvanicus	Pennsylvania Buttercup
Rosa blanda var. blandaSmooth RoseRubus pubescens var. pubescensDwarf Red BlackberrySaxifraga michauxiiMichaux's SaxifrageSoutellaria saxatilisRock SkullcapSilene virginica var. robustaFire PinkStachys asperaHyssopleaf HedgenettleStellaria borealis ssp. borealisBoreal Starwort	Rhamnus lanceolata ssp. lanceolata	Lanceleaf Buckthorn
Rubus pubescens var. pubescens Dwarf Red Blackberry Saxifraga michauxii Michaux's Saxifrage Scutellaria saxatilis Rock Skullcap Silene virginica var. robusta Fire Pink Stachys aspera Hyssopleaf Hedgenettle Stellaria borealis ssp. borealis Boreal Starwort	Ribes lacustre	Bristly Black Currant
Saxifraga michauxii Michaux's Saxifrage Scutellaria saxatilis Rock Skullcap Silene virginica var. robusta Fire Pink Stachys aspera Hyssopleaf Hedgenettle Stellaria borealis ssp. borealis Boreal Starwort	Rosa blanda var. blanda	Smooth Rose
Scutellaria saxatilis Rock Skullcap Silene virginica var. robusta Fire Pink Stachys aspera Hyssopleaf Hedgenettle Stellaria borealis ssp. borealis Boreal Starwort	Rubus pubescens var. pubescens	Dwarf Red Blackberry
Silene virginica var. robusta Fire Pink Stachys aspera Hyssopleaf Hedgenettle Stellaria borealis ssp. borealis Boreal Starwort	Saxifraga michauxii	Michaux's Saxifrage
Stachys aspera Hyssopleaf Hedgenettle Stellaria borealis ssp. borealis Boreal Starwort	Scutellaria saxatilis	Rock Skullcap
Stellaria borealis ssp. borealis Boreal Starwort	Silene virginica var. robusta	Fire Pink
	Stachys aspera	Hyssopleaf Hedgenettle
Taenidia montana Mountain Pimpernel	Stellaria borealis ssp. borealis	Boreal Starwort
	Taenidia montana	Mountain Pimpernel

Species	Common Name
Taxus canadensis	Canada Yew
Tofieldia glutinosa	Sticky Tofieldia
Trichomanes boschianum	Bristle Fern
Trichostema setaceum	Narrow-leaved Blue-curls
Trifolium virginicum	Kate's Mountain Clover
Triphora trianthophora	Threebirds
Viburnum opulus L. var. americanum	American Cranberrybush
Viola appalachiensis	Appalachian violet
Vitis rupestris	Sand Grape
Woodwardia areolata	Netted Chainfern
	Non-vascular Plants
Tortula ammonsiana	Ammons' Tortula Moss

Documentation of Threatened, Endangered or Sensitive Species Occurrences for (PROJECT NAME) Coding for Occurrence Analysis Results (OAR) for 199 species

Forest updated November 26, 2018 (based on Region 8 sensitive species list effective March 15, 2018)

DAR	GW	J	Species Name	Common Name	Range on or near GWJNFs	Habitat - Detail	TES	GRank	VA SRank	WV SRanl
					VERTEBRAT	E				
		1	I		Fish		-			-
	-	Х	Ammocrypta clara	Western sand darter	Clinch R, Powell R	Aquatic-rivers.	S	G3	S1	-
	-	х	Chrosomus cumberlandensis	Blackside dace	Upper Cumberland R, Upper Powell R, Poor Fk Cumberland R, Clinch R drainage - Staunton Ck McGhee Ck	Aquatic-streams.	Т	G2	S1	S3 (KY
	-	Х	Erimonax monachus	Spotfin chub	Lower N Fk Holston R	Aquatic-streams.	Т	G2	S1	-
	-	Х	Erimystax cahni	Slender chub	Two sites - Powell R, Lee Co	Aquatic-rivers.	Т	G1	S1	-
	-	Х	Erimystax insignis	Blotched chub	Clinch-Powell system, S Fk Holston R	Aquatic-streams/rivers.	S	G4	S3	-
	-	Х	Etheostoma acuticeps	Sharphead darter	S and Middle Fk Holston R	Aquatic-rivers.	S	G3	S1	-
	-	Х	Etheostoma cinereum	Ashy Darter	Upper Clinch R, Guest R gorge	Aquatic-rivers.	S	G2G3	S1	-
	-	X	Etheostoma osburni	Candy darter	Big Stony Ck, Dismal Creek, Cripple Creek (New R watershed)	Aquatic-streams.	E	G3	S1	S2
	-	Х	Etheostoma percnurum	Duskytail darter	Copper Ck, Clinch R	Aquatic-rivers.	E	G1	S1	-
	-	Х	Etheostoma denoncourti	Golden darter	Four sites Clinch R, lower Copper Ck.	Aquatic-rivers. Formerly: Tippecanoe darter, Etheostoma tippecanoe.	S	G3G4	S1	S2
	-	Х	Etheostoma vulneratum	Wounded darter	N & S Fk Holston R, Clinch R, Powell R.	Aquatic-Rivers.	S	G3	S2S3	-
		х	Icthyomyzon greeleyi	Mountain brook lamprey	M, N Fk Holston R, Copper Ck, Indian Ck,	Aquatic-rivers.	s	G3G4	S2	S1
	-				Clinch R, Powell R	A.				
	-	Х	Notropis ariommus	Popeye shiner	N Fk Holston R, Clinch R, Powell R	Aquatic-rivers.	S	G3	S2S3	S2
	Х	Х	Notropis semperasper	Roughhead shiner	Upper James R watershed above Buchanan (Cowpasture R, Jackson R, Craig Ck)	Aquatic-rivers.	S	G2G3	S2S3	-
	-	Х	Noturus flavipinnis	Yellowfin madtom	Lower & Mid reaches of Copper Ck, Powell R	Aquatic-streams.	Т	G1	S1	-
	х	х	Noturus gilberti	Orangefin madtom	S Fk Roanoke R watershed, Roanoke R above Salem, Craig Ck, Johns Ck, Cowpasture R	Aquatic-streams.	s	G2	S2	-
	-	Х	Percina burtoni	Blotchside logperch	N Fk Holston R, Clinch R, Copper Ck, Little R	Aquatic-rivers.	S	G2G3	S1	-
	-	Х	Percina rex	Roanoke logperch	Upper Roanoke R watershed	Aquatic-rivers.	Е	G1G2	S1S2	-
	-	х	Percina williamsi	Sickle darter	S & N Fk Holston R above Saltville, Clinch R - lower Copper Ck.	Aquatic-rivers. Formerly: Percina macrocephala.	S	G2	S1S2	S2
	-	Х	Phenacobius teretulus	Kanawha minnow	Upper New R watershed	Aquatic-streams.	S	G3G4	S2S3	S1
					Amphibian					
	-	х	Aneides aeneus	Green colomondor	Bland, Dickenson (Skegg Boulderfield), Lee, Russell, Scott, Tazewell, Washington, Wise, Wythe Cos VA; Greenbrier, Monroe, Pendleton Cos WV	Damp (not wet) crevices in shaded rock outcrops and ledges; beneath loose bark; in cracks of standing or fallen trees; in or under logs on ground.	s	G3G4	S 3	S 3
	-	х	Cryptobranchus alleganiensis	Hellbender	N & S Fk Holston (Whitetop Laurel), Clinch R, Copper Ck, Powell R.	Aquatic-rivers, streams.	s	G3G4	S2S3	S2
	-	х	Desmognathus organi	Northern pygmy salamander	Grayson, Smyth, Washington Cos. Whitetop Mt. and Mt. Rogers	Spruce-fir forests and adjacent northern hardwoods, >3600'	S	G3	S2	-
	-	х	Plethodon hubrichti	Peaks of Otter salamander	Peaks of Otter, Apple Orchard Mtn	Mixed oak, late successional with loose rocks and logs, >1800'.	s	G2	S2	-
	х	-	Plethodon punctatus	Cow Knob salamander	Shenandoah Mtn, VA & WV	Mixed oak, late successional with loose rocks and logs, >2500'.	s	G3	S2	S1
	Х	-	Plethodon sherando	Big Levels salamander	Big Levels, Augusta Co	Forest and rocky talas slopes 1900' - 3580'.	S	G2	S2	-
	х	-	Plethodon virginia	Shenandoah Mountain salamander	Rockingham Co	Temperate forests between 3600' – 3900'.	s	G2G3	S2	SNE
	-	Х	Plethodon welleri	Weller's salamander	Mt Rogers & Whitetop Mtn	Spruce-fir forests and adjacent northern hardwoods.	S	G3	S2	-
					Reptile	1. J				
	х	-	Clemmys guttata	Spotted turtle	Maple Flats, Augusta Co	Mostly unpolluted, shallow bodies of water with a soft bottom and aquatic vegetation; small marshes, marshy pastures, bogs, fens, woodland streams, swamps, small ponds, vernal pools, and lake margins.		G5	S4	S1
	х	-	Glyptemys insculpta		Page, Rockingham, Shenandoah Cos; N Shenandoah R watershed	Along permanent streams during much of year; in summer may roam widely overland; variety of terrestrial habitats adjacent to streams, including deciduous woods, cultivated fields, and woodland bogs, marshy fields and pastures. Overwinters in streams.	S	G3	S2	S3
	x	х	Pituophis melanoleucus		Historic records from Alleghany, Augusta, Botetourt, Craig, Rockingham Cos., VA: Monroe Co, WV. No current records known from GWJNF.	Xeric, pine-dominated or pine-oak woodland with open, low understory established on sandy soils; require forest openings, with level, well-drained sandy soils and little shrub cover as nesting/hibernation sites.	S	G4	S1?	SH
					Bird					
	-	х	Ammodramus henslowii	Henslow's Sparrow	Pulaski Co (Radford Arsenal). No nest records known on GWJNF.	Open fields, meadows with grass interspersed with weeds or shrubby vegetation, especially in damp or	s	G4	S1B	S3I
						low-lying areas; unmowed hayfields.				I
		1			Mammal		I			r
	-	-	Corynorhinus rafinesquii	Rafinesque's big-eared bat	Has not been found in VA but has occurred nearby in WV, KY, & TN. In 1978, a large nursery colony was found in Hancock Co., TN, very close to the VA-TN border. Only possible in Lee, Scott, Washington Co.	Caves in winter, large hollow trees summer, may also use cliff-lines, buildings, and bridges in summer. Not on VADCR-NHP "Rare Animal" list.	s	G3G4	-	S 1

Solution	OAR	GW	J	Species Name	Common Name	Range on or near GWJNFs	Habitat - Detail	TES	GRank	VA SRank	WV SRank
i N Intervention Spring and support supp		х	х		Virginia big-eared bat	Co (1 cave); WV - Pendleton Co (4 caves); Winter: Highland, Rockingham, Bland, and Tazewell Cos (6 caves); Pendleton Co (6 caves). Largest VA population in Tazewell Co and largest WV population in Tazewell Co. Small numbers of bats (usually <10) in a few other widely scattered caves during summer months. Bath & Pulaski Co records are historic. Known winter population in Church Mtn Cave, North	migrant (<40 miles) between winter and summer caves. Forages primarily on moths and foraging habitat is common (fields, forests, meadows, etc.). Forages within 6 miles of summer caves. USFWS Critical Habitat is 5 caves in WV (4 Pendleton Co and 1 Tucker Co). Closest Critical Habitat cave to GWINF is ~3 miles in Pendleton Co, WV. OAR code of "2" used when project further than 6 miles from	E	G3G4T2	S1	S2
A Proces spling of the integration of an applicable integration. S Color 1 S		-	х			Mt Rogers & Whitetop area	Spruce-fir forests and adjacent northern hardwoods.	Е	G5T2	S1	-
N Affords protocols Disple A Valley, Clinch R ware old: Recent Hier E G3 51 X X A proto protocols Disple A Valley, Clinch R ware old: Recent Hier and Recent Hier A Valley, Clinch R ware old: Recent Hier Bissifier and Recent Hier A Valley, Clinch R ware old: Recent Hier A Valley, Clinch R Ware A Val		Х	-			Laurel Fork area, Highland Co	Spruce forests and adjacent northern hardwoods.	S	G5T2	S1	S2
X X Myoriz John Eastern small foods har Hile Råge, Råge & Valey, Casherland Marth Hile Råge, Råge & Valey, Casherland Marth Hile Råge, Råge & Valey, Casherland Marth S G1G3 S2 S X X Myoriz Johnson Sorthern Nong one bar Sorthern		-	х		*		Caves winter and summer, forages widely.	Е	G3	S1	-
$ \begin{array}{ c c c c c c c c c c c c c c c c c c c$		х	x	Myotis leibii	Eastern small-footed bat		of large rock outcrops, cliffs, and under large rocks in talus & boulder-fields during summer, plus similar man-made structures like rip-rap and bridges, forages widely in all forested and open habitat types over both	S	G1G3	S 2	S1
X X Noticity of the state state of the state of the s		х	x	Myotis septentrionalis	Northern long-eared bat	Blue Ridge, Ridge & Valley, Cumberland Mtns	Hibernates in crevices and cracks of cave walls during winter (sometimes mines & tunnels), difficult to find and rarely seen. During summer, forages widely and roosts singly or in colonies underneath bark, in cavities, or in crevices of both live and dead trees. Also may roost in structures like barns, sheds, &	Т	G1G2	S 3	\$3
X X Peringvoirs andfarm Ticobrea base Every ecourty in VA.WV, XY jummer months. Decline due to WNS. Formally: S G.3 S153 INVERTEBRATE INVERTEBRA		х	х	Myotis sodalis	Indiana bat	Blue Ridge, Ridge & Valley, Cumberland Mtns		Е	G2	S1	S1
Small (Mollusk, Class Gastropoda) x - Pontigent nature Organ cavesaall Rock Care (1 and from RS), McGange Cave, WV, Bah, Highland Co, VA Cave. Obligate troglobile. 5 G2 S182 S x x X X Reputching for all from RS), McGange Cave, WV, Bah, Highland Co, VA Damp, wooded environments, particularly in deep palse of wet king and anonal outing wood defix. 8 G3G4 SU SI x X Reputching random Maryland glyph Alleghany. Construction Calcipbile. (edic of segret within fail fitter. May harrow. 8 G3G4 SI		х	х	Perimyotis subflavus	Tricolored bat	Every county in VA, WV, KY	summer months. Decline due to WNS. Formally:	s	G3	\$1\$3	
X - Fontigent turtures Bock Camp Care (1mik from FN). MCHang: Zeniti Cover (1 stafe from FN). MCHang: Cover. Obligate troglobite. S G2 S1S2 S - - <i>Garradona funicula</i> Appelachia belytooh No known teords on CWJ. Scott and Wise O poils of set laf litter and noond rotting wood debts. S G2 S1S2 S X X <i>Cliphyloidiar adderi</i> Maryland glyph Alleghany. Mongonery Cos Cliphyloidiar adderis. S G2 S1S2 S X X <i>Cliphyloidiar adderis</i> Maryland glyph Alleghany. Mongonery Cos Cliphyloidiar adderis. S G2 S1S2 S X <i>Helicoldiscus triodus</i> Talus coll Alleghany. Bottourt, Rockhridge Cos S G2 S1S2 S - X <i>Hofierials</i> Spiny (versmail Clink R, N FR Hofoston R Aquali-vivers. S G2 S1S2 S - - <i>Parenitrine alignin</i> Hofierials No known records on GWJ. Cliphyloid (hister, adu on odd billides and novody dikhir, reckor odd billides and netwood dikhir, reckor odd billides and netwood diklilides and netwood						INVERTEBRA	ТЕ				
x x x Fortigers torrarea Organ cavesnall Zmith Cave (L.S mith form FS), Monre Co., W caves. Obligate tropleble. s G G S GG2 S1S2 S x x x Gattrodomit forticula Applachia bellytooth No known records on GW1. Scott and Wise O Damp, wooded environments, particularly in deep S GG2 S1S2 S x X X Glyphynelline raderi Maryland glyph Alleghany, Monrgomery Cos Calcephile. edge of seeps within led liter. M S GG2 S1S2 S x X Helicodizeus diadema Shagy coil Alleghany, Bottoom, Rockbridge Cos Calcephile. Instance nubble on wooded hilkides and linking wood S GG1 S1S2 S x X Helicodizeus rindus Shagy riversnail Cink, N. P. Hokkon R Calcephile. Instance nubble on wooded diversion, sind and avood debris. S GG2 S1S2 S x A Infarida Spiny riversnail Cink, N. P. Hokkon R Aquaticrivers. S GG2 S1S2 S x A Infarida seguad Sing formatificon andiversi S GG						· · · · · ·	stropoda)	1	1	1	1
- - Gastradomu funicala Applahenia bellytoon No hown records on GWJ. Scott and Wise Co. Damp, wordel environments, particularly in deep miles of wet leal litter and anomal roting worded withs? \$ G3G4 \$U \$S1 X X X Glyphyalinia raderi Maryland glyph Alleghany, Monigomery Cos Calephile, Geod seeps within leal litter. May solution worded for environments, especially linestone rubble have and thing worded for environments, especially linestone rubble have and thing worded for environments, especially linestone rubble have and thing worded for environments, especially linestone rubble have and thing worded for environments, especially linestone rubble have and thing words words for environments, especially linestone rubble on wooded hillsides and for environments, especially linestone rubble on wooded hillsides and in arxines. effect on environments, especially linestone rubble on wooded hillsides and in arxines. effect on environments and in arxines of environments, environmen		х	-	Fontigens tartarea	Organ cavesnail	Zenith Cave (1.5 mile from FS), Monroe Co, WV; Greenbrier, Pocahontas, Randolph, Tucker	Caves. Obligate troglobite.	s	G2	S1S2	S2
X X Chiphyalinia raderi Maryland glyph Alleghany, Montgomery Cos Calciphule, linescriptor, calcium rich environments, especially linescone rubble calus and thinly wooded S G1 S1 X - Helicodiscus diadema Slaggy coil Alleghany, Boneouri, Rockbridge Cos Calciphule, linescone rubble cans and thinly wooded S G1 S1 X X Helicodiscus triadus Talus coil Alleghany, Boneouri, Rockbridge Cos Calciphule, linescone rubble cans and thinly wooded S G2 S1S2 S - X Isoficions triadus Talus coil Alleghany, Boneouri, Rockbridge Cos Calciphule, linescone rubble cans wooded hilisides and new canses. S G2 S1S2 S - - No furnisitis Spiny riversanil Cinck N, N F. Holson R Aquatic-rivers. S G1 S1 - - Paravitrea septadens Brown supercoil No known records on GWJ. Grayson and Smyth Higher elevations, inleaf litter, mixed gest and navies. S G3 S1 - - Ventridens decassatus Crossed dome everified. No known records on GWJ. Canson and Smyth oright free levations, inleaf litter, and canses S G		-	-	Gastrodonta fonticula	Appalachia bellytooth			S	G3G4	SU	SNR
X - Helicodiscus diadema Shaggy coil Alleghany Co espectability linestone nibilealus and thinly wooled S G1 S1 X X X Helicodiscus triodus Talus coil Alleghany, Bostouri, Rockbridge Cos Caliphili, linestone nible on wooded hillsides and near cave entraces. S G2 S1 Z Z X X Influcidis Spiny riversail Clinch R, PH, Holson R Auguitari-rivers. S G2 S2 Z X A Influcidis Spiny riversail Clinch R, PH, Holson R Auguitari-rivers. S G1 S1 S1 X A Influcidis Spiny riversail Clinch R, PH, Holson R Auguitari-rivers. S G1 S1 S1 X A Influcidity and stand No known records on GWJ. Contane Contane and thindy wood stands. S G3 S1 C X A Verrigo clappi Delicate verigo No known records on GWJ. VA and W Local firth or divers. S G3 S1 C X A Verigo clappi Cuped verrigo Greenbrier & Pendelion Cos, WV		х	х	Glyphyalinia raderi	Maryland glyph	Alleghany, Montgomery Cos		S	G2	S1S2	S2
A X Y Periconstruct infraors S G.G.2 S1.2 S Image: Construct infraors S G.G.2 S1.2 S S.G.2 S1.2		х	-	Helicodiscus diadema	Shaggy coil	Alleghany Co	especially limestone rubble/talus and thinly wooded	s	G1	S1	-
- - Paravirea septadens Brown supercoil Breaks Interstate Park, Dickenson Co; Buchanan Steep forested slopes and in raises, often among eastern hermhock-handwood forest, also in richer mixed eastern hermhock-handwood forest, also in richer mixed S G1 S1 - - Stenotrema altispira Highland slitmouth No known records on GWJ, Grayson and Smyth Higher elevations, in leaf litter and woody debris. S G3 S1 - - Ventridens decussatus Crossed dome No known records on GWJ. Grayson and Smyth Higher elevations, in leaf litter and woody debris. S G3 S1 - - Ventridens decussatus Crossed dome No known records on GWJ. Scott Co records model ventified. High elevations, usually >3000°, in leaf litter, marked and heaves. S G3 SU - - Vertigo clappi Cupped vertigo Reentride Records on GWJ. VA and WV boulder tops in mesic upland forest, and damp mixer of models, tabus, elegas, and bases of forestel lime-rich S G1G2 SU SU		х	х	Helicodiscus triodus	Talus coil	Alleghany, Botetourt, Rockbridge Cos		S	G2	S1S2	SH
- - Paravitrea septadens Brown supercoil		-	Х	Io fluvialis	Spiny riversnail	Clinch R, N Fk Holston R		S	G2	S2	-
- - Stendorema altispirat Highland sittmouth Co records need to be verified. - Fighler elevations, in leal litter and woody debrs. S G3 SI - - - Ventridens decussatus Crossed dome No known records on GWJ. Soci Co records particularly oak kaves. S G3 SU SU - - Vertigo bollesiana Delicate vertigo No known records on GWJ. VA and WV records need to be verified. Leaf litter often under shrubs, on cliff-face ledges and boulder tops in mesic upland forest, and damad. S G4 SU X - Vertigo clappi Cupped vertigo Greenbrier & Pendelton Cos, WV Well-rotted, humid leaf litter and fine soil on shaded boulders, takus, kedges, and boulset forgos in mesic upland forest, and damad. S G1G2 SU SU X - Vertigo clappi Cupped vertigo Greenbrier & & New R, WV. Upper New R; Reced Creek: Sinking Creek (Giles Co.); Wolf Creek (Billor Co.); upper S Fk Holston: historical Upper Clinch. Aquatic-rivers. S G4 S1S S - X Alasmidonta marginata Elktoe Greenbrier R & New R, WV. Upper New R; Reced Creek: Sinking Creek (Giles Co.); Wolf Creek (Billor Co.); upper S Fk Holston Aquatic-rivers. S G4		-	-	Paravitrea septadens	Brown supercoil		woody debris, rocks, or deeper leaf litter; mixed eastern hemlock-hardwood forest, also in richer	S	G1	S 1	-
- - Vertraders decussatis Crossed dome need to be verified. particularly oak leaves. S G.3 SU - - Vertigo bollesiana Delicate vertigo No known records on GWJ. VA and WV records no GWJ. Cos in mesic upland forest, and damp microsis in northern white cedar wetlands. S G4 SU X - Vertigo bollesiana Delicate vertigo Greenbrier & Pendelon Cos, WV boulders, talus, ledges, and bases of forestel lime-rich be doubleds, talus, ledges, and bases of forestel lime-rich be derock outcrops. S G1G2 SU SU V - Vertigo clappi Cupped vertigo Greenbrier & Rev Re, WV, Upper New R: Reed Creek (Giles Co.); Wolf Creek (Biland Co.); upper S Pk Holston: historical Upper Clinch. Aquatic-rivers. S G43 S15 S X - Alasmidonta marginala Elktoe Greenbrier R & New R, WV, Upper New R: Reed Creek (Biland Co.); upper S Pk Holston: Aquatic-rivers. S G43 S1 - X Alasmidonta viridis Slippershell mussel Historic in Upper Clinch. R excluding Copper Creek (Maree e		-	-	Stenotrema altispira	Highland slitmouth		Higher elevations, in leaf litter and woody debris.	S	G3	S1	-
Vertigo bollesianaDelicate vertigoNo khown records on GWJ. VA and WV records ned to be verified.boulder tops in mesic upland forest, and dampSG4SUX-Vertigo clappiCupped vertigoGreenbrier & Pendelton Cos, WVWell-rotted, humid leaf litter and fine soil on shaded boulders, talus, kdges, and bases of forested lime-rich bedreck outcrops.SG1G2SUSUV-Vertigo clappiCupped vertigoGreenbrier & New R, WV. Upper New Creek (Blae Co.): Wolf Creek (Glae Co.): Wolf Creek where extant; Upper S Fk Holston; historical Upper Clinch.Aquatic-rivers.SG3S1S1-XAlasmidonta viridis Slippershell musselHistoric in Upper Clinch R excluding Copper Creek where extant; Upper S Fk HolstonAquatic-rivers.SG4G5S1S1-XAlasmidonta viridis Slippershell musselSpectaclecase2 sites Clinch RAquatic-rivers.EG1QS1S1-XCumberlandian comodontaD		-	-	Ventridens decussatus	Crossed dome			S	G3	SU	-
X-Vertigo clappiCupped vertigoGreenbrier & Pendelton Cos, WVboulders, talus, ledges, and bases of forested lime-rich bedrock outcrops.SG1G2SUSUV-XAlasmidonta marginataElktoeGreenbrier R & New R, WV. Upper New R; Reed Creek (Giles Co.); Wolf Creek (Giles Co.); Wolf Creek (Giles Co.); Wolf Instorical Upper Clinch.Aquatic-rivers.SG44S1S2SX-A lasmidonta marginataElktoeGreenbrier R & New R, WV. Upper New R; Reed Creek (Giles Co.); Wolf 		-	-	Vertigo bollesiana	Delicate vertigo		boulder tops in mesic upland forest, and damp	s	G4	SU	-
.XAlasmidonta marginataElktoeGreenbrier R & New R, WV. Upper New R; Reed Creek, Sinking Creek (Giles Co.); Wolf Creek (Giles Co.); Wolf Creek (Giles Co.); Wolf Aquatic-rivers.Aquatic-rivers.SG4S1S2SX-Alasmidonta varicosaBrook floaterPotomac drainageAquatic-rivers.SG3S1S-XAlasmidonta viridisSlippershell musselPotomac drainageAquatic-rivers.SG4G5S1-XAlasmidonta viridisSlippershell musselHistoric in Upper Clinch R excluding Copper Creek where extant; Upper S Fk HolstonAquatic-rivers.SG4G5S1-XCumberlandia monodontaSpectaclecase2 sites Clinch RAquatic-rivers.EG3S1-XDromus dromas Dromedary pearlymusselClinch R, Scott CoAquatic-rivers.EG1S1-XElliptio lanceolataYellow lanceRoanoke R, James RAquatic-rivers.EG1S1-XEpioblasma combshellClinch R, Powell R, N Fk Holston RAquatic-rivers.EG1S1-<		х	-	Vertigo clappi	Cupped vertigo	Greenbrier & Pendelton Cos, WV	boulders, talus, ledges, and bases of forested lime-rich	S	G1G2	SU	SNR
Image: Normal systemXAlasmidonta marginataElktoeReed Creek; Sinking Creek (Giles Co.); Wolf Creek (Bland Co.); upper S Fk Holston; historical Upper Clinch.Aquatic-rivers.SG4S1S2SXXA lasmidonta varicosaBrook floaterPotomac drainageAquatic-rivers.SG3S1S-XAlasmidonta viridisSlippershell musselHistoric in Upper Clinch R excluding Copper Creek where extant; Upper S Fk HolstonAquatic-rivers.SG4G5S1-XAlasmidonta viridisSlippershell musselHistoric in Upper Clinch R excluding Copper Creek where extant; Upper S Fk HolstonAquatic-rivers.EG3S1S-XCumberlandia monodontaSpectaclecase2 sites Clinch RAquatic-rivers.EG1QS1S-XCyprogenia stegaria monodontaFanshellLower Clinch R, Scott CoAquatic-rivers.EG1QS1S-XDromus dromasDromedary pearlymusselClinch R, Powell R, N Fk Holston RAquatic-rivers.EG1S1S1-XElipiolanceolataYellow lanceRoanoke R, James RAquatic-rivers.EG1S1S1-XEpioblasma capsaeformisOyster musselClinch R, Powell R, N Fk Holston RAquatic-rivers.EG1S1S1-XEpioblasma capsaeformisOyster musselClinch R, Powell R, N Fk Holston RAquatic-rivers. Formerly: tan riffleshell. </td <td></td> <td></td> <td>-</td> <td></td> <td></td> <td></td> <td>Bivalvia)</td> <td>-</td> <td>_</td> <td>_</td> <td></td>			-				Bivalvia)	-	_	_	
X-Alasmidonta varicosaBrook floaterPotomac drainageAquatic-rivers.SGGSS1S-XAlasmidonta viridisSlippershell musselHistoric in Upper Clinch R excluding Copper Creek where extant; Upper S Fk HolstonAquatic-rivers.SG4G5S1S1-XCumberlandia mondontaSpectaclecase2 sites Clinch RAquatic-rivers.EG3S1S2-XCyprogenia stegariaFanshellLower Clinch R, Scott CoAquatic-rivers.EG1QS1S2-XDromus dromasDromedary pearlymusselClinch R, Powell R, N Fk Holston RAquatic-rivers.EG1S1S1XXElliptio lanceolataYellow lanceRoanoke R, James RAquatic-rivers.TG2G3S2S3S2S3S1-XEpioblasma brevidensCumberlandia combshellClinch R, Powell R, N Fk Holston RAquatic-rivers.EG1S1S1-XEpioblasmaCumberlandia combshellClinch R, Powell R, N Fk Holston RAquatic-rivers.EG1S1S1-XEpioblasmaOyster musselClinch R, Powell R, N Fk Holston RAquatic-rivers.EG1S1S1-XEpioblasmaOyster musselClinch R, Powell R, N Fk Holston RAquatic-rivers.EG1S1S1-XEpioblasmaOyster musselClinch R, All other historical population		-	х	Alasmidonta marginata	Elktoe	Reed Creek; Sinking Creek (Giles Co.); Wolf Creek (Bland Co.); upper S Fk Holston;	Aquatic-rivers.	S	G4	\$1\$2	82
- X Advancement viruals Suppersident infusser Creek where extant; Upper S Fk Holston Aquate-rivers. S GGG S1 - X Cumberlandia monodonta Spectaclecase 2 sites Clinch R Aquatic-rivers. E G1Q S1 S1 - X Cyprogenia stegaria Fanshell Lower Clinch R, Scott Co Aquatic-rivers. E G1Q S1 S1 - X Dromus dromas Dromedary pearlymussel Clinch R, Powell R, N Fk Holston R Aquatic-rivers. E G1 S1 X X Elliptio lanceolata Yellow lance Roanoke R, James R Aquatic-rivers. T G2G3 S2S3 - X Epioblasma brevidens Cumberlandian combshell Clinch R, Powell R, N Fk Holston R Aquatic-rivers. E G1 S1 - X Epioblasma Oyster mussel Clinch R, Powell R, N Fk Holston R Aquatic-rivers. E G1 S1 - X Epioblasma Oyster mussel Clinch R, Powell R, N Fk Holston R Aquatic-rivers. E G1 S1 - <td></td> <td>Х</td> <td>-</td> <td>Alasmidonta varicosa</td> <td>Brook floater</td> <td>Potomac drainage</td> <td>Aquatic-rivers.</td> <td>S</td> <td>G3</td> <td>S1</td> <td>S1</td>		Х	-	Alasmidonta varicosa	Brook floater	Potomac drainage	Aquatic-rivers.	S	G3	S1	S1
- X monodonta Spectaclecase 2 sites Clinch R Aquatic-rivers. E G.3 S1 - X Cyprogenia stegaria Fanshell Lower Clinch R, Scott Co Aquatic-rivers. E G1Q S1 S1 - X Dromus dromas Dromedary pearlymussel Clinch R, Powell R, N Fk Holston R Aquatic-rivers. E G1 S1 X X Elliptio lanceolata Yellow lance Roanoke R, James R Aquatic-rivers. T G2G3 S2S3 S1 - X Epioblasma brevidens Cumberlandian combehall Clinch R, Powell R, N Fk Holston R Aquatic-rivers. E G1 S1 - X Epioblasma florentina combehall Clinch R, Powell R, N Fk Holston R Aquatic-rivers. E G1 S1 - X Epioblasma florentina combehall Clinch R, Powell R, N Fk Holston R Aquatic-rivers. E G1 S1 - X Epioblasma florentina combehall Clinch R, All other historical populations in M & Aquatic-rivers. Aquatic-rivers. E G1 S1 - X <		-	Х		Slippershell mussel		Aquatic-rivers.	S	G4G5	S1	-
- X Cyprogenia stegaria Fanshell Lower Clinch R, Scott Co Aquatic-rivers. E G1Q S1 S2 - X Dromus dromas Dromedary pearlymussel Clinch R, Powell R, N Fk Holston R Aquatic-rivers. E G1 S1 S1 X X Elliptio lanceolata Yellow lance Roanoke R, James R Aquatic-rivers. T G2G3 S2S3 S2 - X Epioblasma brevidens Cumberlandian combshell Clinch R, Powell R, N Fk Holston R Aquatic-rivers. E G1 S1 S1 - X Epioblasma Cumberlandian combshell Clinch R, Powell R, N Fk Holston R Aquatic-rivers. E G1 S1 S1 - X Epioblasma Oyster mussel Clinch R, Powell R, N Fk Holston R Aquatic-rivers. E G1 S1 S1 - X Epioblasma Oyster mussel Clinch R, All other historical populations in M & Aquatic-rivers. Aquatic-rivers. Formerly: tan riffleshell. E G1T S1 - X Epioblasma florentina aureola Golden riffleshell Restrict		L -]	Х		Spectaclecase	2 sites Clinch R	Aquatic-rivers.	Е	G3	S1	-
X X Elliptio lanceolata Yellow lance Roanoke R, James R Aquatic-rivers. T G2G3 S2S3 - X Epioblasma brevidens Cumberlandian combshell Clinch R, Powell R, N Fk Holston R Aquatic-rivers. E G1 S1 - X Epioblasma capsaeformis Oyster mussel Clinch R, Powell R, N Fk Holston R Aquatic-rivers. E G1 S1 - X Epioblasma capsaeformis Oyster mussel Clinch R, Powell R, N Fk Holston R Aquatic-rivers. E G1 S1 - X Epioblasma capsaeformis Oyster mussel Clinch R, All other historical populations in M & Upper Tennessee R system now extirpated. Aquatic-rivers. Formerly: tan rifleshell. E G1T1 S1		-							-		S1
- X Epioblasma brevidens Cumberlandian combshell Clinch R, Powell R, N Fk Holston R Aquatic-rivers. E G1 S1 - X Epioblasma lorentina combshell Oyster mussel Clinch R, Powell R, N Fk Holston R Aquatic-rivers. E G1 S1 - X Epioblasma consactornis Oyster mussel Clinch R, Powell R, N Fk Holston R Aquatic-rivers. E G1 S1 - X Epioblasma florentina consactornis Golden riffleshell Clinch R. All other historical populations in M & Aquatic-rivers. Formerly: tan riffleshell. E G1T1 S1					•••••						-
Image: A state of the commission of		X			Cumberlandian						-
- X capsaeformis Oyster musser Clinicit R, Fowen R, FFR Holston R Aquate-rivets. E Of S1 - X <i>Epioblasma florentina aureola</i> Golden riffleshell Restricted to lower 1.0 mile of Indian Ck to Upper Tennessee R system now extirpated. Aquate-rivers. Formerly: tan riffleshell. E G1T1 S1		-		*			*				
urreola Upper Tennessee R system now extirpated.		-		capsaeformis Epioblasma florentina		Restricted to lower 1.0 mile of Indian Ck to	-				-
- X Epioblasma torulosa Green-blossom gubernaculum pearlymussel Clinch R, N Fk Holston R Aquatic-rivers. E G2TX SX				Epioblasma torulosa	Green-blossom	Upper Tennessee R system now extirpated.	· · ·				_

OAR	GW	J	Species Name	Common Name	Range on or near GWJNFs	Habitat - Detail	TES		VA SRank	WV SRank
	-	X	Epioblasma triquetra	Snuffbox	Clinch R, Powell R, N Fk Holston R	Aquatic-rivers.	E	G3	S1	S2
	-	X	Fusconaia cor	Shiny pigtoe	Clinch R, Powell R, N Fk Holston R, Copper Ck		E	G1	S1 S1	-
	-	X	Fusconaia cuneolus Fusconaia masoni	Fine-rayed pigtoe Atlantic pigtoe	Clinch R, Powell R, Copper Ck, Little R Roanoke R, Craig Ck drainage	Aquatic-rivers. Aquatic-rivers.	PT	G1 G2	\$1 \$2	-
	-	X	Hemistena lata	Cracking pearlymussel	Clinch R, Powell R	Aquatic-rivers.	E	G1	S1	-
	-	Х	Lampsilis abrupta	Pink mucket	Clinch R	Aquatic-rivers.	E	G2	SX	S1
	Х	1	Lampsilis cariosa	Yellow lampmussel	N Fk Shenandoah R; Shenandoah, Warren Cos.	Aquatic-rivers.	S	G3G4	S2	S1
	-	х	Lasmigona holstonia	Tennessee heelsplitter	Upper Clinch, N and M Fk Holston R drainages; Wolf Ck, Bland Co below Burkes Garden	Aquatic-streams.	S	G3	S1	-
	х	-	Lasmigona subviridis	Green floater	Widely distributed in N & S Fk Shenandoah R, Pedlar R, James R	Aquatic-rivers.	S	G3	S2	S2
	-	Х	Lemiox rimosus	Birdwing pearlymussel	Clinch R, Powell R, Copper Ck, Little R	Aquatic-rivers.	Е	G1	S1	-
	Х	Х	Parvaspina collina	James spinymussel	Potts Ck, Craig Ck, Johns Ck, Patterson Run, Pedlar R, Cowpasture R, Mill Ck (Deerfield)	Aquatic-rivers. Formerly: Pleurobema collina.	Е	G1	S1	S1
	-	X	Pegias fabula	Little-winged pearlymussel	Clinch R, N Fk Holston R, S Fk Holston R, Little R	Aquatic-streams.	Е	G1	S1	-
	-	X	Plethobasus cyphyus	Sheepnose	Clinch R, Powell R	Aquatic-rivers.	E	G3	S1	S1
	-	X	Pleurobema cordatum Pleurobema oviforme	Ohio pigtoe Tennessee clubshell	Clinch R Clinch R, Powell R, N, Middle, S Fk Holston R	Aquatic-rivers. Aquatic-streams.	S S	G4 G2G3	\$1 \$2\$3	S2
	-	Х	Pleurobema plenum	Rough pigtoe	Clinch R	Aquatic-streams.	E	G1	SH	SH
	-	X	Pleurobema rubrum	Pyramid pigtoe	Upper Clinch R	Aquatic-rivers.	S	G2G3	SH	-
	-	X	Pleuronaia barnesiana	Tennessee pigtoe	Clinch R, Powell R, N Middle, S Fk Holston R	Aquatic-rivers.	S	G2G3	\$2	-
	-	х	Pleuronaia dolabelloides	Slabside pearlymussel	Clinch R, M Fk Holston, N Fk Holston R	Aquatic-rivers.	Е	G2	S2	-
	-	x	Ptychobranchus subtentum	Fluted kidneyshell	Holston R., Powell R., Indian R., Clinch R., Little R., Copper Ck., Big Moccasin Ck. Critical Habitat: Indian Ck., VA: M Fk Holston R. VA: Big Moccasin Ck., VA: Copper Ck., VA; Clinch R, TN, VA: Powell R., TN, VA	Aquatic-rivers.	Е	G2	S 2	-
	-	Х	Quadrula cylindrica strigillata	Rough rabbits foot	Clinch R, Powell R, N Fk Holston R, Copper Ck	Aquatic-streams.	Е	G3G4T2	S2	-
	-	Х	Quadrula intermedia	Cumberland monkeyface	Powell R	Aquatic-rivers.	Е	G1	S1	-
	-	Х	Quadrula sparsa	Appalachian monkeyface	Clinch R, Powell R	Aquatic-rivers.	Е	G1	S1	-
	-	Х	Toxolasma lividum	Purple lilliput	N Fk Holston R, Clinch R	Aquatic-rivers.	S	G3Q	SH	-
	-	Х	Villosa perpurpurea	Purple bean	Clinch R, Copper Ck	Aquatic-rivers.	Е	G1	S1	-
	-	Х	Villosa trabalis	Cumberland bean	Clinch R	Aquatic-rivers.	Е	G1	SX	-
	-	-		1	Spider (Arachnid					1
	-	Х	Microhexura montivaga	Spruce-fir moss spider	Whitetop Mtn	Damp, well-drained moss and liverwort mats on boulders in mature spruce-fir forests.	Е	G1	S1	-
	1	r	1	1	Amphipod (Crustacean, Order James, Sam Bells caves, Pulaski Co; Watsons	г Атрпірода)				1
	-	Х	Stygobromus abditus	James Cave amphipod	cave, Wythe Co; and other New River caves.	Aquatic-caves, water well.	S	G3	S 3	-
	-	х	Stygobromus emarginatus	Greenbrier Cave amphipod	Greenbrier, Monroe Cos, WV	Aquatic-caves. In caves under gravel in streambeds, occasionally in pools. Most abundant in smallest trickles of water. Primarily in tiny first and second order headwater cave streams.	S	G3	-	S3
	х	-	Stygobromus gracilipes	Shenandoah Valley cave amphipod	Frederick, Rockingham, Shenandoah, Warren Cos	Aquatic-caves.	S	G3G4	S 3	S1
	х	-	Stygobromus hoffmani	Alleghany County cave amphipod	Low Moor cave, Alleghany Co	Aquatic-caves, groundwater habitats including springs and seeps.	S	G2	S2	-
	х	_	Stygobromus mundus	Bath County cave	Alleghany, Bath Cos	Aquatic-caves.	S	G2G3	S1S2	_
	-	x	Stygobromus pollostus	amphipod Least Cave stygobromid	Greenbrier, Monroe Cos, WV	Aquatic-caves.	S	G2G3	-	S3
	-		Stygobromus spinatus	Spiny Cave stygobromid	Southern Monroe Co, north-northeast to central Pocahontas, Co, WV, primarily within the Greenbrier Valley. Covers a linear distance of ~67 miles.	Aquatic-caves. In gravels of small streams and in small cave pools.	s	G2G3	-	S2
					Isopod (Crustacean, Order	r Isopoda)				
	х	-	Antrolana lira	Madison Cave Isopod	Documented population centers in Waynesboro- Grottoes area, Augusta Co; Harrisonburg area Rockingham Co; valley of main stem of Shenandoah R, Warren, Cos, VA: Jefferson Co, WV. Not known from GWNF.	Aquatic-subterranean obligate in caves and karst groundwater.	Т	G2G4	S 2	S1
	-	Х	Caecidotea incurva	Incurved cave isopod	McCullin Cave, Smyth Co; Groseclose Cave No. 1, Wythe Co	Aquatic-caves.	S	G2G4	S2	-
	х	х	Miktoniscus racovitzai	Racovitza's terrestrial cave isopod	Alleghany, Botetourt, Page, Rockbridge, Shenandoah Cos	Aquatic-caves.	S	G3G4	S2	-
	-	-			Crayfish (Crustacean, Order	r Decapoda)				
	-	х	Cambarus callainus	Big Sandy crayfish	In VA, Upper Russell Fk drainage Big Sandy R	Aquatic-streams. Fast flowing streams of moderate width. Formerly: Cambarus veteranus.	Т	G2	S1S2	S1
			L		Centipede (Insect, Order C The Priest, Nelson Co; Whitetop Mtn, near		_			
	х		Escaryus cryptorobius	Montane centipede Whitetop Mountain	junction of Grayson, Washington, Smyth Co Whitetop Mtn, near junction of Grayson,	Upper soil horizon, spruce-birch forests.	S	G2	\$2	-
	-	Х	Escaryus orestes	centipede	Washington, Smyth Co	Dark moist soil and litter, spruce-birch forests.	S	G1G2	S1S2	-
	v		Dumment and the	A come employed 1	Springtail (Insect, Order C		ç	C2	62	
	Х	-	Pygmarrhopalites sacer	A cave springtail	Bath Co	Caves.	S	G2	S2	-
		-	a 1	Groop focad shukes?	Dragonfly (Insect, Order New R, Craig Ck, Pound R, Locust Spring	Aquatic-rivers.	S	G3G4	S 2	S2
	37	37				ACTIVAL C-TIVETS				• SZ
	- X	X X	Gomphus viridifrons Ophiogomphus howei	Green-faced clubtail Pygmy snaketail	Upper New R; Carroll, Grayson, Wythe Cos	Aquatic-rivers.	S	G3	S1S2	-

DAR	GW	J	Species Name	Common Name	Range on or near GWJNFs	Habitat - Detail	TES	GRank	VA SRank	WV SRank
	-	х	Allocapnia fumosa	Smokies snowfly	High elevation rheocrenes (flowing springs) of Mt. Rogers. Grayson, Smyth Cos.	Aquatic-streams.	S	G2	S1S2	
	-	_	Megaleuctra williamsae	Smokies needlefly	Mt Rogers & Whitetop Mtn	Aquatic-streams.	S	G2	S1S2	-
	-	Х	Taeniopteryx nelsoni	Cryptic willowfly	Lewis Fk & Grindstone Branch N of Mt Rogers	• • •	S	G1	S1	-
	Х	х	Cicindela patruela	Northern barrens tiger beetle	Beetle (Insect, Order Col Blue Ridge, Ridge & Valley	Eroded slopes of exposed sandstone and conglomerate.	s	G3	S2	S2S3
	-	-	Pseudanophthalmus avernus	Avernus Cave beetle	Endemic to Endless Caverns (commercial cave, non-FS) Rockingham Co.	Caves.	S	G1	S1	-
	-	х	Pseudanophthalmus cordicollis	Little Kennedy Cave beetle	Franklins Pit, Little Kennedy Cave, Omega Cave System, Wildcat Saltpetre Cave, Wise Co., VA	Caves.	s	G1	S1	-
	х	-	Pseudanophthalmus intersectus	Crossroads Cave beetle	Known only from Crossroads Cave, Millboro Springs, Bath Co.	Caves.	S	G1G2	S1	-
					Scorpionfly (Insect, Order I	Mecoptera)				
	-	х	Brachypanorpa jeffersoni	Jefferson's short-nosed scorpionfly	Sugar Run Mountain, Giles Co; Whitetop Mtn, Smyth Co.	Moist soil around seeps. Only known from high elevation. Larvae use short burrows in loose soil and moss.	s	G2	S1S2	-
			•	•	Butterfly, Skipper, Moth (Insect, O	rder Lepidoptera)				-
	-	x	Atrytone arogos	Arogos skipper	Historic records, Blacksburg area. Caldwell Fields records need to be verified.	Relatively undisturbed grasslands, prairies, sand prairies, serpentine barrens, grassland/herbaceous, old field. Larval host plant; big bluestem Andropogon gerardi.	s	G3	SH	-
	x	x	Calephelis borealis	Northern metalmark	Alleghany, Augusta, Bath, Botetourt, Craig, Lee, Montgomery, Russell, Scott Cos: Historic records from Giles, Rockbridge Cos.	Openings within forested or wooded areas, natural outcrops, shale or limestone barrens, glades or powerline right of ways. Larvae host plant; round-leaf ragwort, Senecio obovatus.	S	G3G4	S2S3	S2
	х	х	Callophrys irus	Frosted elfin	Frederick, Montgomery, Page, Roanoke Cos.	Dry, open woods, clearings, and road/powerline ROWs with abundant wild indigo, <i>Baptisia tinctoria</i> .	S	G3	S2?	S1
	х	x	Danaus plexippus	Monarch	Blue Ridge, Ridge & Valley	Mixed hardwood/conifer forest; shrubland; grassland/herbaceous; old field; suburban/orchard; cropland/hedgerow. Larval host plant; milkweeds Asclepias spp.	s	G4	S 4	S 4
	х	х	Speyeria idalia	Regal fritillary	Blue Ridge, Ridge & Valley	Riparian, grasslands-shrublands. Larval host plant, violets, Viola spp.	s	G3	S1	S1
	x	x	Erora laeta	Early hairstreak	Bedford, Botetourt, Page, Rockbridge, Warren, Wise Cos., VA; Monroe, Pendleton Cos., WV. Historic records from Giles, Montgomery Cos.	Hardwood forests or hardwood-northern conifer mixed forests. Larval host food, young fruit of American beech, <i>Fagus grandifolia</i> , nuts of beaked hazelnut <i>Corylus cornuta</i> . Canopy dweller.	S	GU	S2	S2
	x	x	Erynnis martialis	Mottled duskywing	Historic records from Augusta, Bedford, Botetourt, Craig, Montgomery, Rockbridge Cos.; St. Mary's R near entrance to Wilderness Area, Augusta Co.	Open woodland; barrens; open brushy fields. Larval host plant; New Jersey tea <i>Ceanothus americanus</i> .	s	G3	S1S3	\$3
	x	x	Erynnis persius persius	Persius duskywing	Blue Ridge, Ridge & Valley	Bogs, wet meadows, open seepages in boreal forests. Larval host plant; lupine, <i>Lupinus perennis</i> , wild indigo, <i>Baptisia tinctoria</i> .	s	G5T1T3	S1	-
	х	-	Pyrgus centaureae wyandot	Appalachian grizzled skipper	Ridge & Valley	Shale barrens, open shaley oak woodlands. Larval host plant; cinquefoil, <i>Potentilla</i> spp, strawberry, <i>Fragaria virginina.</i>	s	G5T1T2	S1	S1
	x	x	Catocala herodias gerhardi	Herodias underwing	Bald Knob, Bath Co; Poverty Hollow, Montgomery Co; Sand Mtn, Wythe Co (non FS property)	Pitch pine/bear oak scrub woodlands, >3000'. Larval host plant; oak, Quercus spp.	s	G3T3	\$2\$3	SU
	-	х	Catocala marmorata	Marbled underwing	Montgomery Co	Mesic montane hardwood forests; Forested wetland, riparian. Larval host plants; willows/cottonwoods, Salix/Populus.	s	G3G4	S2	-
	x	-	Euchlaena milnei	Milne's euchlaena moth	Warm Springs Mtn, Catawba Creek Slopes, Sweet Spring Hollow, Salt Pond Mtn. (Doe Creek)	Moist, forested slopes of mixed pine hardwoods. Acidic oak woods.	s	G2G4	S2	S2
					Bee (Insect, Order Hyme	noptera)				
	x	х	Bombus affinis	Rusty-patched bumble bee	Bath and Highland Co, VA: new location on Warm Springs RD, Duncan Knob found 6/2017. Following VA/WV county occurrences historic (Alleghany, Carroll, Frederick, Giles, Grayson, Montgomery, Nelson, Page, Pulaski, Rockbridge, Rockingham, Wythe Cos., VA; Hardy, Hampshire, Monroe, Pendleton, Pocahontas Cos, WV).	Habitat generalist: grasslands, old field, mature woods, open woodlands, mixed farmland edges, marshes, urban areas. Feeds from a variety of plants for pollen and nectar, including flowering rhododendron and mountain laurel. Nest sites include abandoned rodent burrows, fallen dead wood, stumps. Queen only overwinters.	Е	G1	SH	-
					NON-VASCULAR I	PLANT				
					Lichen					
	-	x	Alectoria fallacina	Witch's-hair lichen	Smyth, Grayson Co	 Appalachian endemic. Conifer trees, especially fir rarely on birch, in spruce-fir forests; rarely fire cherry communities. 	s	G2	SH	SNR
	-	Х	Gymnoderma lineare	Rock gnome lichen	Whitetop Mtn	Spruce-fir forests.	Е	G2	S1	-
	х	x	Heterodermia appalachensis	Appalachian shield lichen	St. Mary's Wilderness, Augusta Co.; Skidmore Fork, Rockingham Co.; Browns Run, Page Co.; rock outcrop, 6 mi. SE of Edinburg, Page Co.; summit of Whitetop Mt, Washington Co.	Bark of hardwoods, occasionally on shaded rocks.	S	G2?	S1	-
	-		Heterodermia erecta	A foliose lichen	Along Whitetop access road, 1.2 mile from summit, Grayson Co., VA.	S. Appalachian endemic.	S	G1?	S1	-
	-	x x	Hypotrachyna oostingii Hypotrachyna virginica	A foliose lichen Virginia hypotrachyna lichen	Mount Rogers, on Smyth, Grayson Co. line Mt Rogers & Whitetop Mtn	Spruce-fir forests. Spruce-fir forests. Found on spruce, fir, rhododendron in spruce-fir and fire-cherry communities in S. Appalachian Mtns. Typically at higher elevations, has	S S	G2? G1G2	SU S1	- SNR
	_	x	Lecanora masana	A lichen	Whiteton Mtn. and Gravson. Smuth Cos	been found at lower elevations. S. Appalachian endemic. Spruce-fir, northern	s			
	-		Hypotrachyna virginica Lecanora masana		Mt Rogers & Whitetop Mtn Whitetop Mtn, and Grayson, Smyth Cos	in spruce-fir and fire-cherry communities in S. Appalachian Mtns. Typically at higher elevations, has been found at lower elevations.	S S	G1G2		S1

OAR	GW	J	Species Name	Common Name	Range on or near GWJNFs	Habitat - Detail	TES	GRank	VA SRank	WV SRank
	х	-	Melanelia culbersonii	Culberson's Black- parmelia	Massanutten (Fridley watershed) Rockingham Co; along trail from Wolf Gap Campground to Big Schloss, Shenandoah Co.	Rocks in open areas and on talus slopes. Fully exposed, minimally weathered quartzite and sandstone boulderfields at elevations from about 1000-3300 ft.	s	G2	S 4	-
					Liverwort					
	- X	- -	Bazzania nudicaulis Cephaloziella spinicaulis	A liverwort A liverwort	Mt Rogers & Whitetop Mtn Along SR 33, 10 miles W of Harrisonburg.	Bark and rock outcrops in spruce-fir forests. Damp soil in crevices of shaded sedimentary rocks, in hemlock-hardwoods forest and humid to dry faces of	S S	G2G3 G3G4	S? SNR	-
		х	spinicauns Leptoscyphus	Wedge Flapwort	Grayson Co	ledges and cliffs in open oak-hickory forest. Bark of Fraser fir	S	G4G5	SH	
	-	x	cuneifolius Nardia lescurii	A liverwort	Blue Ridge, Ridge & Valley	Riparian - on peaty soil over rocks, usually in shade	s	G3?	S1	-
	-				Little Stony Ck – Cascades; Red Ck on Beartown	and associated with water, <3000'. Rich, moist, densely forested ravines; shaded	s	G3	\$?	
	-	х	Plagiochila austinii	A liverwort	Mtn	outcrops. Limited to densely shaded, humid, often fog-	3	63	5?	-
	-	х	Plagiochila corniculata	A liverwort	Grayson, Smyth Cos	enshrouded mountain summits, usually to the spruce- fir association. Most commonly found on Fraser fir.	S	G4?	SNR	-
	-	х	Plagiochila sullivantii var. sullivantii	A liverwort	Whitetop Mtn, Salt Pond Mtn	Moist shaded rock outcrops, under cliff ledges, in crevices.	S	G2T2	SNR	-
	Х	x	Plagiochila virginica	A liverwort	Bath, Giles, Highland, Roanoke Cos	S. Appalachian endemic. Damp to intermittently dry calcareous or sandstone ledges or cliffs in partially exposed sites.	S	G3	SNR	SNR
	x	x	Radula tenax	A liverwort	Alleghany, Amherst, Dickenson, Giles, Highland, Nelson, Smyth, Washington Cos	Moist rocks or trees in mountains below spruce-fir zone; Depressed, dense mats on moist rocks, less frequently on tree trunks, in mountainous and hilly regions. Two discrete modes of occurrence: on shaded, damp rocks, and on tree bark in deep, moist forests. Does not tolerate submersion.	S	G3G4	SU	SNR
	-	х	Sphenolobopsis pearsonii	A liverwort	Mt Rogers & Whitetop Mtn	Bark of Fraser fir, mountain ash, occasionally on red spruce, >5000'.	S	G2	S?	-
	1 1				Moss					
	-	Х	Sphagnum flavicomans	Northeastern peatmoss	Whitetop Mtn	Bogs, seeps.	S	G3	SU	-
					VASCULAR PLA	S. Appalachian endemic. Spruce–fir forests, bogs				1
	-	X	Abies fraseri	Fraser fir Trailing white	Grayson, Smyth Cos	 Splacenan endemie: Splace-in locas, obgs 5000° Rich cove sites, streambanks, seepages; all with high 	S	G2	S1	SNR
	Х	X	Aconitum reclinatum	monkshood Appalachian black	Blue Ridge, Ridge & Valley	pH.	S	G3	S3	S3
	-	X	Actaea rubifolia	cohosh	Lower Clinch R watershed, Scott, Wise Cos	Moist, rich wooded bluffs over limestone.	S	G3	S1	-
	X	Х	Allium oxyphilum	Nodding onion	Monroe, Summers, Mercer, Greenbrier Cos, WV Frederick, Lee, Page, Shenandoah, Warren Cos,	Shale barrens, sandstone glades.	S	G2	S1	\$2
	X X	- X	Arabis patens Berberis canadensis	Spreading rockcress American barberry	VA; Hampshire, Hardy, Pendleton Cos, WV Blue Ridge, Ridge & Valley	Shaded, calcareous cliffs, bluffs, and talus slopes. Calcareous open woods, bluffs, cliffs, and along	S S	G3 G3	S1 S3S4	\$2 \$1
	-	Х	Betula uber	Virginia round-leaf birch	One location: Cressy Ck, Smyth Co.	fencerows. Riparian, mixed open forest, usually disturbed sites.	T	G10	S1	-
	Х	-	Boechera serotina	Shale barren rockcress	Ridge & Valley N of James R watershed	Shale barrens and adjacent open oak woods.	E	G2	\$1 \$2	S2
	Х	-	Boltonia montana	Mountain doll's-daisy	Augusta Co	Sinkhole ponds.	S	G1G2	S1	-
	-	Х	Botrychium jenmanii	Alabama Grapefern	Russell & Wise Cos.	Open woods, old fields, pastures. Formerly: Sceptridium jenmanii	S	G3G4	SH	-
	Х	х	Buckleya distichophylla	Piratebush	Blue Ridge S of Roanoke R, Ridge & Valley S of James R	Open oak and hemlock woods.	S	G3	S2	-
	-	х	Cardamine clematitis	Mountain bittercress	Blue Ridge, Ridge & Valley, S of New R watershed	Riparian, spring seeps, rocky streamsides.	S	G3	S1	-
	Х	х	Carex polymorpha	Variable sedge	Blue Ridge, Ridge & Valley, N of James R	Open acid soil, oak-heath woodlands, responds positively to fire.	S	G3	S2	S1
	Х	х	Carex schweinitzii	Schweinitz's sedge	Augusta, Bath, Highland, Montgomery, Pulaski, Washington Cos	Bogs, limestone fens, marl marshes.	S	G3G4	S1	-
	-	х	Chelone cuthbertii	Cuthbert turtlehead	Blue Ridge Plateau, Grayson, Carroll Cos	Bogs, wet meadows, boggy woods and thickets.	S	G3	S2	-
	-	х	Cleistesiopsis bifaria	Small spreading pogonia	Craig, Dickenson, Scott, Wise Cos	Well drained, rather open, scrubby hillsides, oak-pine- heath woodlands, acidic soils.	S	G4?	S2	S1
	-	Х	Clematis addisonii	Addison's leatherflower	Montgomery, Roanoke, Botetourt, Rockbridge Cos	Open glades & rich woods over limestone and dolostone.	S	G1?	S2	-
	X	х	Clematis coactilis	Virginia white-haired leatherflower	Ridge & Valley, Rockbridge Co, S to Wythe Co	Shale barrens, rocky calcareous woodlands.	S	G3	S 3	-
	X	- V	Clematis viticaulis	Millboro leatherflower	Endemic to VA, only in Bath, Rockbridge Cos. Alleghany, Bath, Giles Cos VA; Monroe,	Shale barrens, open shaly woodlands.	S	G1	S1	-
	X X	X X	Corallorhiza bentleyi Delphinium exaltatum	Bentley's coralroot Tall larkspur	Pocahontas Cos WV Blue Ridge, Ridge & Valley	Dry, acid woods, along roadsides, well-shaded trails. Dry calcareous soil in open grassy glades or thin	S S	G2 G3	\$2 \$3	\$1 \$2
	X	-	Echinodorus tenellus	Dwarf burhead		woodlands. Pond margins, wet depressions in sandy soil	S	G5?	\$1	
		x		Smooth coneflower	Pines Chapel Pond, Augusta Co	Pond margins, wet depressions in sandy soil. Open woodlands and glades over limestone or	E	G2G3	\$1 \$2	-
	X X	X X	Echinacea laevigata Euphorbia purpurea		Alleghany, Montgomery Cos	dolomite.	E S	G2G3 G3	\$2 \$2	- S2
	X	X X	Euphorbia purpurea Gaylussacia brachycera	Glade spurge Box huckleberry	Blue Ridge, Ridge & Valley Alleghany, Bath, Bland, Carroll, Craig, Dickenson, Montgomery Cos	Rich, swampy woods, seeps and thickets. Dry, acidic forests, woodlands of oaks, pines, and other heaths.	s	G3 G3	\$2 \$1	\$2 \$2
	x	x	Gymnocarpium appalachianum	Appalachian oak fern	Alleghany, Augusta, Bath, Highland, Page, Rockbridge, Rockingham, Warren Cos	orner nearns. Maple-birch-hemlock woods on mountain slopes and summits, moist sandstone, talus slopes, or bouldery colluvium. Requires cool, moist microclimate, typically on north-facing slopes with cold air seepage >2000°.	S	G3	S3	S1
	х	-	Helenium virginicum	Virginia sneezeweed	Endemic to Augusta, Rockingham Cos.	Seasonally dry meadows and sinkhole depressions.	Т	G3	S2	-
					Augusta, Nelson Cos	Sphagnum bogs, seeps, and streamsides.	Т	G3		t

OAR	GW	J	Species Name	Common Name	Range on or near GWJNFs	Habitat - Detail	TES	GRank	VA SRank	WV SRank
	Х	-	Heuchera alba	White alumroot	Shenandoah Mtn	High elevation rocky woods and bluffs.	S	G2Q	S1	S2
	Х	Х	Ilex collina	Long-stalked holly	Blue Ridge, Ridge & Valley	Bogs, seep, shrubby streamheads, >3100'.	S	G3	S1	S2
	-	х	Iliamna corei	Peter's Mountain-mallow	One location: Narrows, Peters Mountain, Giles Co.	Rich, open woods along sandstone outcrops, soil pockets, fire maintained.	Е	G1	S1	-
	х	х	Isotria medeoloides	Small whorled pogonia	In mountains of VA known only from Bedford, Craig, and Lee Cos; other VA occurrences in Piedmont & Coastal Plain.	Open, mixed hardwood forests on level to gently sloping terrain with north to east aspect.	Т	G2?	S2	S1
	Х	х	Juglans cinerea	Butternut	Blue Ridge, Ridge & Valley	Well-drained bottomland and floodplain, rich mesophytic forests, mostly along toeslopes.	S	G4	S3?	S 3
	Х	х	Liatris helleri	Turgid gayfeather	Blue Ridge, Ridge & Valley	Shale barrens, mountain hillside openings. <i>L.turgida</i> synonymous with <i>L. helleri</i> .	S	GNR	S 3	S2
	-	х	Lilium grayi	Gray's lily	Blue Ridge, Mt Rogers & Whitetop Mtn (occurrences north of Floyd Co questionable).	Bogs, open seeps, wet meadows, grassy balds.	S	G3	S2	-
	Х	Х	Monotropsis odorata	Sweet pinesap	Blue Ridge, Ridge & Valley	Dry oak-pine-heath woodlands, soil usually sandy.	S	G3	S3	S1
	-	Х	Packera millefolium	Piedmont ragwort	Lee, Scott Cos	Open limestone outcrops and cedar barrens.	S	G2	S2	-
	х	х	Parnassia grandifolia	Largeleaf grass-of- Parnassus	Augusta, Bland, Giles, Grayson, Lee, Montgomery, Russell, Washington, Wythe	Fens, thinly wooded, gravelly seeps over limestone, dolomite, amphibolite, and ultramafic rocks; restricted to calcareous or magnesium-rich soils.	S	G3	S1	-
	х	-	Paxistima canbyi	Canby's mountain lover	Ridge & Valley, Sarver Barrens SBA, Craig Co	Calcareous cliffs and bluffs, usually undercut by stream.	s	G2	S2	S2
	x	x	Phemeranthus teretifolius	Quill fameflower	Amherst, Augusta (west side of Blue Ridge, near Laurel Springs Gap, Humpback Mtn SBA), Bedford, Carrol, Craig (Bald Mtn SBA), Grayson, Montgomery, Nelson, Page, Roanoke, Rockingham, Warren Cos, VA; Hardy & Hampshire Cos, WV	Calcareous sandstone glades, metabasalt barrens. Also <i>Talinum teretifolium</i> (Roundleaf fameflower)	S	G4	S4	S1
	х	х	Phlox buckleyi	Sword-leaf phlox	Blue Ridge, Ridge & Valley	Open, often dry oak woodlands and rocky slopes, usually over shale in humus rich soils, often along roadsides.	S	G2	S2	S2
	Х	Х	Poa paludigena	Bog bluegrass	Blue Ridge, Ridge & Valley	Shrub swamps and seeps, usually under shade.	S	G3	S2	S1
	Х	-	Potamogeton hillii	Hill's pondweed	Bath Co	Clear, cold calcareous ponds.	S	G3	S1	-
	Х	-	Potamogeton tennesseensis	Tennessee pondweed	Ridge & Valley	Ponds, back water of streams and rivers.	S	G2G3	S1	S2
	Х	х	Pycnanthemum torrei	Torrey's mountain-mint	Bland, Bath, Giles, Rockbridge, Wythe Cos	Open, dry rocky woods, roadsides, and thickets near streams, heavy clay soil over calcareous rock.	S	G2	S 2	S1
	Х	х	Scirpus ancistrochaetus	Northeastern bulrush	Ridge & Valley	Mountain ponds, sinkhole ponds in Shenandoah Valley.	Е	G3	S2	S1
	Х	х	Scutellaria saxatilis	Rock skullcap	Blue Ridge, Ridge & Valley	Rich, dry to mesic ridgetop woods, 32 counties in VA, likely G4/S4.	S	G3	S 3	S2
	-	х	Silene ovata	Mountain catchfly	Dickenson, Lee, Wise Cos	Rich woodlands and forests over limestone.	S	G3	S1	-
	-	х	Spiraea virginiana	Virginia spiraea	Blue Ridge, Ridge & Valley, S of New R	Scoured banks of streams, riverside or island shrub thickets.	Т	G2	S1	S 1
	Х	х	Thermopsis mollis	Montgomery, Rockbridge Cos		Dry, open forests, woodlands, and clearings.	s	G3G4	S 3	-
	х	х	Trifolium virginicum	Kate's Mountain clover	Alleghany, Augusta, Bath, Botetourt, Craig, Frederick, Highland, Rockbridge, Rockingham, Shenandoah, Warren Cos	Shale barrens.	S	G3	\$3	S 3
	-	х	Tsuga caroliniana	Carolina hemlock	Blue Ridge north to James R.	Rocky ridges and slopes, usually dry and well drained.	s	G3	S 3	-
	х	х	Vitis rupestris	Sand grape	Ridge & Valley	Scoured banks of rivers and streams over calcareous bedrock.	S	G3	S1	S2

LEGEND FOR TES SPECIES LIST IN OCCURRENCE ANALYSIS RESULTS:

OAR CODES:

- 1 = Project located out of known species range.
- 2 = Lack of suitable habitat for species in project area.
- 3 = Habitat present, species was searched for during field survey, but not found.
- 4 = Species occurs in project area, but outside of activity area.
- 5 = Field survey located species in activity area.
- 6 = Species not seen during field survey, but possibly occurs in activity area based on habitat observed; <u>or</u> field survey not conducted when species is recognizable (time of year or time of day). Therefore assume presence and no additional surveys needed.
- 7 = Aquatic species or habitat known or suspected downstream of project/activity area, but outside identified geographic bounds of water resource cumulative effects analysis area (defined as point below which sediment amounts are immeasurable and insignificant).
- 8 = Aquatic species or habitat known or suspected downstream of project/activity area, but inside identified geographic bounds of water resource cumulative effects analysis area.
- 9 = Project occurs in a 6th level watershed included in the USFWS/FS T&E Mussel and Fish Conservation Plan (August 8, 2007 U.S. Fish & Wildlife Service concurrence on updated watersheds). Conservation measures from the USFWS/FS T&E Mussel and Fish Conservation Plan applied.
- 10 = Historic records for this species only; <u>or</u> no known records on GWJ; <u>or</u> species considered extirpated from Virginia/West Virginia.

SPECIES: The term "species" includes any subspecies of fish, wildlife or plants, and any distinct population segment of any species or vertebrate fish or wildlife, which interbreeds when mature (Endangered Species Act of 1973, as amended through the 100th Congress).

RANGE: The geographical distribution of a species. For use here "range" is expressed as where a species is known or expected to occur on or near the George Washington and Jefferson National Forests in terms of landform (feature name, physiographic province), political boundary (county name), or watershed (river, or stream name).

HABITAT: A place where the physical and biological elements of ecosystems provide a suitable environment and the food, cover and space resources needed for plant and animal livelihood (FSM 2605-91-8, pg. 10 of 13).

TES CODES:

- T = Federally listed as Threatened
- E = Federally listed as Endangered
- P = Federally Proposed as T or E
- S = Southern Region (R8) Sensitive species

GLOBAL RANK: Global ranks are assigned by a consensus of the network of natural heritage programs, scientific experts, NatureServe and The Nature Conservancy to designate a rarity rank based on the range-wide status of a species or variety. This system was developed by The Nature Conservancy and is widely used by other agencies and organizations as the best available scientific and objective assessment of taxon rarity and level of threat to its existence. The ranks are assigned after considering a suite of factors including number of occurrences, numbers of individuals, and severity of threats.

- G1 = Extremely rare and critically imperiled with 5 or fewer occurrences or very few remaining individuals; or because of some factor(s) making it especially vulnerable to extinction.
- G2 = Very rare and imperiled with 6 to 20 occurrences or few remaining individuals; or because of some factor(s) making it especially vulnerable to extinction.
- G3 = Either very rare and local throughout its range or found locally (even abundantly at some of its locations) in a restricted range; or vulnerable to extinction because of other factors. Usually fewer than 100 occurrences are documented.
- G4 = Common and apparently secure globally, although it may be rare in parts of its range, especially at the periphery.
- G5 = Very common and demonstrably secure globally, although it may be rare in parts of its range, especially at the periphery.
- GH = Formally part of the world's biota with the exception that may be rediscovered.
- GX = Believed extinct throughout its range with virtually no likelihood of rediscovery.
- GU = Possibly rare, but status uncertain and more data needed.
- G? = Unranked, or, if following a ranking, ranking uncertain (ex. G3?).
- $G_Q = Taxon$ has a questionable taxonomic assignment, such as G3Q.
- G_T = Signifies the rank of a subspecies or variety. For example, a G5T1 would apply to a subspecies of a species that is demonstrably secure globally (G5) but the subspecies warrants a rank of T1, critically imperiled.

STATE RANK: The following ranks are used by the Virginia Department of Conservation and Recreation to set protection priorities for natural heritage resources. Natural Heritage Resources (NHRs) are rare plant and animal species, rare and exemplary natural communities, and significant geologic features. The criterion for ranking NHRs is the number of populations or occurrences, i.e. the number of known distinct localities; the number of individuals in existence at each locality or, if a highly mobile organism (e.g., sea turtles, many birds, and butterflies), the total number of individuals; the quality of the occurrences, the number of protected occurrences; and threats.

- **S1** Extremely rare; usually 5 or fewer populations or occurrences in the state; or may be a few remaining individuals; often especially vulnerable to extirpation.
- **S2** Very rare; usually between 6 and 20 populations or occurrences; or with many individuals in fewer occurrences; often susceptible to becoming extirpated.
- **S3** Rare to uncommon; usually between 21 and 100 populations or occurrences; may have fewer occurrences, but with a large number of individuals in some populations; may be susceptible to large-scale disturbances.
- **S4** Common; usually >100 populations or occurrences, but may be fewer with many large populations; may be restricted to only a portion of the state; usually not susceptible to immediate threats.
- **S5** Very common; demonstrably secure under present conditions.

- **SA** Accidental in the state.
- **S#B** Breeding status of an organism within the state.
- **SH** Historically known from the state, but not verified for an extended period, usually > 15 years; this rank is used primarily when inventory has been attempted recently.
- S#N Non-breeding status within the state. Usually applied to winter resident species.
- **SR** Reported for Virginia, but without persuasive documentation that would provide a basis for either accepting or rejecting the report.
- SU Status uncertain, often because of low search effort or cryptic nature of the element.
- **SX** Apparently extirpated from the state.
- SZ Long distance migrant, whose occurrences during migration are too irregular, transitory and/or dispersed to be reliably identified, mapped and protected.
- **NA** Not Applicable- A conservation status rank in not applicable because the species is not a suitable target for conservation activities.

These ranks should not be interpreted as legal designations.

			G	Hobal and State Ranks based on 2018 VA-DCR/DNH - Virginia Department of	0		•	19)		
					sion of Natural Resources, Wildlife Diver					
GW	J	Species Name	Common Name	Range on or near GWJNFs	Habitat - Detail	VA State Status	GRank	VA SRank	WV SRank	Comments
				· · · · · · · · · · · · · · · · · · ·	TERTEBRATES					•
					Fish	r	1	1	r	
x	-	Cottus girardi	Potomac sculpin	Ridge and Valley. James R drainage, Cowpasture R. Widespread. Occupies all major hydrographic subdivisions of Potomac drainage, except on lower Piedmont and Coastal Plain. Avoids the Blue Ridge, to which it has ready access.	Aquatic-streams.		G4	\$3\$4	S4S5	
-	x	Chrosomus tennesseensis	Tennessee dace	Lick Ck, N Fk Holston R, Beaverdam Ck, M Fk Holston R.	Aquatic-streams.	Е	G3	S1		Synonym: Phoxinus tennesseensis
-	x	Cyprinella whipplei Etheostoma	Steelcolor shiner	In VA, known from only five sites in the Clinch R. In VA, known only from L Whitetop Laurel Ck; Tributary	Aquatic-streams, rivers.	т	G5	S1	S 4	Synonym: Notropis whipplei.
-	X X	chlorobranchium Notropis spectrunculus	Greenfin darter Mirror shiner	to Laurel Ck of S Fk of Holston R system. U, S, M Fk Holston; Clinch; Powell R; Smyth Co.	Aquatic-streams. Aquatic-streams, rivers.	Т	G4 G4	\$1 \$2		
-		Phenacobius								
-	x x	crassilabrum Uranidea baileyi	Fatlips minnow Black sculpin	Unimpounded lower S Fk Holston R, Whitetop Laurel Ck. Little R, U Clinch R, S Fk Holston R.	Aquatic-rivers. Aquatic-streams.		G3G4 G4Q	\$2 \$2		Sumonum Cattur kailani
-		• • • • • • • • • • • • • • • • • • • •			-					Synonym: Cottus baileyi.
х	_	Ambystoma tigrinum	Tiger salamander	Augusta Co.	Amphibian Seasonally dry sinkhole ponds.	Е	G5	S1		
_	x	Desmognathus	Shovel-nosed	Five sites near Whitetop Mtn in Grayson, Washington Cos.	Aquatic-streams.		G4	\$2 \$2		
_	_	marmoratus Plethodon shenandoah	salamander Shenandoah	Three isolated populations in SNP, Hawksbill Mtn, The Pinnacles, Stony Man Mtn. Erroneous records from Three	Talus slopes.	E	Gl	S1		
			salamander	Ridges, The Priest, Pompeii on the Pedlar RD.	D41-					
					Reptile					
x	-	Opheodrys vernalis	Smooth greensnake	Alleghany, Augusta, Bath, Craig, Highland, Page, Rockingham, Roanoke Cos.	Mesic habitats; wet meadows; bog and marsh edges; open woodlands.		G5	S3	S5	Synonym: Liochlorophis vernali
x	-	Plestiodon anthracinus	Coal skink	Alleghany, Augusta, Bath, Botetourt, Montgomery, Rockbridge, Rockingham Cos.	Humid, wooded or rocky hillsides (mixed pine- hardwoods). Under logs, rocks, leaf litter on forest floor.		G5	S3	S 2	Synonym: Eumeces anthracinus.
x	-	Virginia valeriae pulchra	Mountain earthsnake	Northwestern Highland Co.	perianous natuwous, intee natuwou-pine, second growth; short grassy slopes over sandstone. Found in rich deciduous woodlands, fields, pastures and gardens where the soil is loose enough to burrow		G5T3T4	S1S2	S2	
			•		Bird					•
х	х	Accipiter cooperii	Cooper's Hawk	Potts Mtn, Craig Co.; Mt. Rogers, Grayson, Smyth Cos.;	Woodlands, forest edges, river groves, deciduous		G5	S3B/S3N	S3B/S4N	
v			- -	Highland, Lee, Scott, Wise Cos. Alleghany, Giles, Grayson, Scott, Smyth, Tazewell,	woods, broken woodlands, along streams. Coniferous forests; woodland edges; mixed			6264	60D/6 (D)	
x	x	Accipiter striatus	Sharp-shinned Hawk Northern Saw-whet	Washington Cos. Rare transient and winter visitor. Rare and very local summer resident at high elevations with summer records	woodlands, especially coniferous-birch-aspen forests.		G5	\$3\$4	S3B/S4N	
х	х	Aegolius acadicus	Owl	from Bath, Grayson, Highland, Smyth and Tazewell Cos. Breeding: Laurel Fk, Highland Co; Shenandoah Co; Mt Rogers, Grayson Co. Transient and winter visitor; winter resident in southwestern	Mixed coniferous-deciduous woods.		G5	S1B/S2N	S2B/S2N	
x	x	Aquila chrysaetos	Golden Eagle	VA and Highland Co. Rare Summer visitor. No firm breeding records. Common transient and uncommon winter resident.	Mostly forested ridgetops with scattered openings.		G5	SHB/S1N	S3N	
x	x	Catharus guttatus	Hermit Thrush	Common transent and uncommon winter restorn. Highland, Page, Russell Co; Shenandoah Min, Rockingham; Beartown Mtn, Tazewell; Whitetop Mtn, Mt Rogers, Grayson, Smyth, Washington Cos.	Northern and montane coniferous forests.		G5	\$1B/\$5N	S3B/S4N	
x	x	Catharus ustulatus	Swainson's Thrush	Rare summer resident on Mt. Rogers since 1966, Grayson Co; Beartown, Tazewell Co; Highland Co.	Dense shaded woods, mixed coniferous woods.		G5	S1B	S3B	
x	x	Certhia americana	Brown Creeper	Highland Co; Mt Rogers, Grayson, Smyth, Washington Cos.	Mature woods; dense coniferous, deciduous, mixed woodlands; wooded swamps with standing snags with loose bark.		G5	\$3B/\$5N	S3B/S4N	
х	х	Cistothorus platensis	Sedge Wren	Augusta, Bath, Bland Cos.	Wet meadows; damp, tall-grass meadows with scattered bushes.		G5	S1B/S1S2N	S1B	
x	x	Contopus cooperi	Olive-sided Flycatcher	Highland, Nelson, Smyth Cos.; Mt Rogers, Grayson, Smyth Cos.	Northern and montane coniferous forests.		G4	SHB	S1B	Synonym: Nuttallornis borealis.
x	x	Empidonax alnorum	Alder Flycatcher	Mt Rogers, Grayson Co. since 1974; Blacksburg; Bath, Highland, Tazewell Cos.	Alder swamps; near water in dense, low, damp thickets of alders, willows, sumacs, viburnum, elderberry, and red-osier dogwood.		G5	S1S2B	S3B	
-	x	Empidonax flaviventris	Yellow-bellied Flycatcher	Summer records since 1973, Mount Rogers, Grayson, Smyth Cos.	Predovery nar res over any tool and the source of the sour		G5	S1B	SHB	
x	x	Falco peregrinus	Peregrine Falcon	Hack sites late 80s and early 90s – Mt Rogers, Grayson; Cole Mtn, Amherst: Big Schloss, Shenandoah; Elliot Knob, Augusta; High Knob, Rockingham Cos. No nests, current migrant.	Nests on ledges or cliffs, buildings, bridges, quarry walls. Non-breeding sites, farmland, open country, lakeshores, broad river valleys, airports, cities.	т	G4	S1B/S2N	S1B/S2N	
x	x	Geothlypis philadelphia	Mourning Warbler	Locust Springs, Highland Co.; Elliott Knob, Augusta Co.; Paddy Knob, Bath Co.; Mount Rogers, Grayson, Smyth Cos.	Brushy, woodland clearings; forest edges; brushy edges of marshes and bogs; dense second-growth thickets.		G5	S1B	S3B	Synonym: Oporornis philadelph
х	х	Haemorhous purpureus	Purple Finch	Highland Co; Mt. Rogers and Whitetop Mtn, Grayson,	Spruce-Fir forests.		G5	S1B/S5N	S4B/S4N	Synonym: Carpodacus purpurei
x	-	Haliaeetus leucocephalus	-	Smyth, Washington Cos Potomac R, James R, New R, Upper Tennessee watersheds.	Feeds and nests on or near large lakes and rivers.		G5	S3S4B/S3S4 N		2016 VA-DCR/DNH, Rare Anir List: Grank (G5), VA SRank (S3B/S3N).
x	-	Lanius ludovicianus migrans	Migrant Loggerhead Shrike	Ridge & Valley (Shenandoah Valley).	Open grasslands with trees and shrubs, fencerows.	Т	G4T3Q	S1	S1B/S2N	2016 WV-DNR/WDU, Rare Animals List: Grank (G4T3Q), W SRank (S1B/S1N).
_	x	Limnothlypis swainsonii	Swainson's Warbler	Holston, Big Sandy drainages of the southwestern mountains; most abundant in Breaks SP, Dickenson Co.; Whitetop, Mt. Rogers, Smyth Co.; Wise Co.	Moist lower slopes of mountain ravines (≤ 2800') of Rhododendron and laurel species; sawtimber, pole stands of second-growth cove forests; Dense understory, vegetation.		G4	S2B	S3B	

GW	J	Species Name	Common Name	Range on or near GWJNFs	Habitat - Detail	VA State Status	GRank	VA SRank	WV SRank	Comments
x	x	Loxia curvirostra	Red Crossbill	Glen Alton, Giles Co.; Mt Rogers, Whitetop Mtn, Grayson, Smyth Cos.; Highland Co.; Shenandoah Mt. Area, Rockingham Co.	Associated with, but not confined to conifers; northern hardwood hemlocks and red spruce; On Shenandoah Mt in pine-oak woods.		G5	S1	S2N	2016 WV-DNR/WDU, Rare Animals List: Grank (G5), WV SRank (S2B/S2N).
x	-	Melospiza georgiana georgiana	Swamp Sparrow	Highland Co.	Prefers swampy wetlands with emergent vegetation; wetlands with bushes, brushy wet meadows, sloughs, bogs, swamps, freshwater marshes, along swampy shorelines of lakes.		G5T5	S1B/S4S5N	S3B/S4N	
x	x	Oreothlypis ruficapilla	Nashville Warbler	Augusta, Highland, Rockingham, Shenandoah, Warren Cos.; Mount Rogers, Grayson, Smyth Cos. No confirmed breeding records, but three adults with one fully fledged juvenile, 1986, Elliot Knob, Augusta Co.	Brushy sphagnum bogs, open second-growth woodlands, burned or cut areas, overgrown pastures, fields, woodland edges.		G5	S1B	S1B	Synonym: Vermivora ruficapilla.
x	x	Parkesia noveboracensis	Northern Waterthrush	Northwestern Highland Co.; Bath Co.; Peaks of Otter area; Mt Rogers, Grayson, Smyth, Washington Cos.	Cool, shady, wet, brushy areas with open pools and thickets along edges of swamps, ponds and wooded streams with numerous fallen trees. Woodlands and shrubs around standing water.		G5	S1B	S2B	Synonym: Seiurus noveboracensis.
х	x	Regulus satrapa	Golden-crowned Kinglet	Mt Rogers, Grayson Co.; Highland, Smyth, Washington, Wythe Cos.	Spruce-Fir forests.		G5	S2B/S5N	S4B/S4N	
х	x	Setophaga cerulea	Cerulean Warbler	Peaks of Otter area Bedford, Botetourt Cos.; Bath, Craig, Dickenson, Giles, Lee, Scott, Wise Cos.	Shady, mature upland woods. Prefers forests with tall deciduous trees and little undergrowth.		G4	S3S4B	S2B	Synonym: Dendroica cerulea.
x	x	Setophaga fusca	Blackburnian Warbler	Augusta Co.; Mountain Lake, Giles Co.; Laurel Fork, Highland Co.; Mount Rogers, Smyth, Grayson Cos.; Russell Co.	Upper canopy of mature conifer forests with few deciduous trees with sparse understory; shrubs around forest edges.		G5	S2B	S3B	Synonym: Dendroica fusca.
x	x	Setophaga magnolia	Magnolia Warbler	Northwestern Highland Co; Mt Rogers, Grayson, Smyth, Washington Cos; Russell, Scott Cos	Open coniferous or mixed coniferous-deciduous woodlands. Spruce-Fir forests; coniferous bogs; dense thickets of spruce-fir; old clearings with small conifers.		G5	S2B	S4B	Synonym: Dendroica magnolia.
x	x	Sitta canadensis	Red-breasted Nuthatch	Mt Rogers, Grayson, Smyth, Washington Cos.; Highland, Rockingham, Russell Cos.	Prefers coniferous forests, but sometimes occurs in mixed and deciduous woodlands.		G5	S2B/S4N	S4B/S4N	
x	x	Sphyrapicus varius	Yellow-bellied Sapsucker	In VA, rare and local summer resident. Amherst, Augusta, Bath, Highland Cos.; Mt Rogers, Grayson, Smyth Cos.	Deciduous, mixed deciduous-coniferous forests and woodlands with poplars. Usually > 3500'. Dead or live trees with heart rot for cavity nests.		G5	S1B/S4N	S1B/S3N	2016 WV-DNR/WDU, Rare Animals List: Grank (G5), WV SRank (S2B/S3N).
x	х	Troglodytes hiemalis	Winter Wren	Alleghany, Bland, Craig, Wise Cos.; Mt. Rogers area, Grayson, Smyth, Washington Cos.; Botetourt, Rockingham Cos.	Moist coniferous woodlands with low woody vegetation. Low lying cold bogs and swamps. Favors spruce-forests and dense, mixed and hardwood forests.		G5	S2B/S4N	S4B/S4N	Synonym: Troglodytes troglodytes.
х	x	Thryomanes bewickii altus	Appalachian Bewick's Wren	Historical records in Botetourt, Giles, Highland, Washington Cos.	Thickets, old fields, fencerows, old home sites.	Е	G5T2Q	SHB	S1	2016 WV-DNR/WDU, Rare Animals List: Grank (G5T2Q), WV SRank (SX).
х	х	Vermivora chrysoptera	Golden-winged Warbler	Augusta, Bath, Botetourt, Giles, Highland, Rockbridge, Tazewell, Washington Cos.	Brushy edge habitats; openings with saplings, forbs, and grasses.		G4	S3B	S1B	
Х	_	Lepus americanus	Snowshoe hare	Known from only three sites in Highland Co.	Mammal Spruce-Fir forests.	Е	G5	S1	S 3	
х	х	Lontra canadensis	Northern river otter	Millboro Springs; James R; Cowpasture R; N and S Fk Shenandoah R; Big Otter Ck; New R at McCoy.	Forested wetlands; herbaceous wetlands; riparian areas; scrub-shrub wetlands.		G5	S 4	S4	Also called North American river otter.
х	х	Martes pennanti	Fisher	No evidence of reproducing population in VA. Expanding from WV.	Red spruce and mixed hardwood forests.		G5	S1	S 3	
х	-	Microtus chrotorrhinus carolinensis	Southern rock vole	Alleghany Mtn, Bath Co.	Cool, moist, mossy talus under oaks/northern hardwoods.	Е	G4T3	S1	\$2	
х	х	Mustela nivalis	Least weasel	Upper piedmont and mountains.	Elevations 500'-3800' in pasturelands, brushy fence rows, weedy fence rows between hayfields, old fields.		G5	S 3	S 3	
х	x	Neotoma magister	Alleghany woodrat	Range in VA uncertain, sites are being monitored presently to determine status. Seems to be presently found over entire forest.	Rocky areas; Caves; large boulderfields.		G3G4	\$3	S3	
х	-	Sorex palustris punctulatus	Southern water shrew	Alleghany Mtn, Bath Co; Laurel Fork, Highland Co.	Riparian areas within spruce-fir forests and northern hardwoods.	Е	G5T3	S1S2	S1	
					VERTEBRATES					
				Snail (M Rock Camp Cave (1 mile from FS), McClung-Zenith Cave	ollusk, Class Gastropod)					
x	х	Fontigens tartarea	Organ Cave snail	Note Camp Cave (1 mile non 13), WC Grage Zeinh Cave (1.5 mile from FS), Monore Co., WV: Grage Zeinh Cave Pocahontas, Randolph, Tucker Cos., WV; Bath, Highland Cos., VA.	Caves. Inhabits cave streams under flat rocks.		G2	\$1\$2	S2	
x	-	Helicodiscus lirellus	Rubble coil	Rockbridge Co.	Calciphile; limestone rubble and rich fossiliferous shale talus. Found among leaf litter and limestone stones or talus, or rich shale scree, upon steep, forested slopes which are associated with certain rivers in the upper James River watershed, including Maury R & Ker's CK.	Е	G1	S1		
-	х	Paravitrea reesei	Round supercoil	Monroe Co., WV. Grayson, Montgomery, Pulaski, Smyth Cos., VA.	Calcareous woodlands and glades. Prefers moist environments.		G3	S2	S2	
			Par. 3. 1. 7	Mussel (Mollusk, Class Bivalvia)			<u></u>	60	
_	x x	Leptodea fragilis Ligumia recta	Fragile papershell Black sandshell	Lee, Russell, Scott, Wise Cos. Lower reaches M Fk Holston R, Washington Co.; N Fk Holston R, Scott Co. near VA/TN border; Clinch R from	Aquatic-streams, rivers. Aquatic-rivers.	Т	G5 G5	\$1 \$2	\$2 \$2	
	х	Truncilla truncata	Deertoe	Dungannon; Scott Co. near VA border Only in Clinch R from Dungannon, Scott Co. to VA/TN	Aquatic-rivers.	Е	G5	S1	S1	
			l	border; Powell R from Poteet Ford, Lee Co. to VA-TN line.	pider (Arachnid)	I	I		I	I
х	_	Amaurobius borealis	An amaurobiid	Known from only one site in VA: Tomahawk Mtn,	Mixed hardwoods.		G5	S1S3		
х	_	Clubiona spiralis	spider A two-clawed hunting spider	Rockingham Co. Known from only one site in VA: Tomahawk Mtn, Rockingham Co.	Mixed hardwoods.		G4	S1S3	SNR	Also called a Leafcurling sac spider.
х	x	Phanetta subterranea	A cave obligate spider	Ridge and Valley (common and widespread); Frederick to Lee Cos.	Caves.		G5	S 4	S 3	out spider.
	Х	Xysticus emertoni	Emerion's crao	Whitetop area of Mt. Rogers, Grayson Co	Open meadows.		G5	S1S3		
			Orpheus cave		rachnid, Order Pseudoscorpionida)					
-	Х	Kleptochthonius orpheus	pseudoscorpion	Patton Cave, Monroe Co., WV.	Caves.		G1		S1	
		Stygobromus	Cumberland cave		ustaceans, Order Amphipoda)					
-	х	cumberlandus	amphipod	Lee, Scott, Wise Cos.	Aquatic-caves.		G3G4	S1S2		
_	х	Stygobromus estesi	Craig County cave amphipod Montgomery County	Caves in U Sinking Ck Valley and Potts Ck, Poverty Hollow seeps, Captain seeps.	Aquatic-caves, seeps.		G4	S3		
-	х	Stygobromus fergusoni	Montgomery County cave amphipod	Botetourt, Montgomery Cos.	Aquatic-caves.		G2G3	S1		

GW	J	Species Name	Common Name	Range on or near GWJNFs	Habitat - Detail	VA State Status	GRank	VA SRank	WV SRank	Comments
х	-	Stygobromus morrisoni	Morrison's cave amphipod	Bath, Highland Cos., VA; Hardy, Pendleton Cos., WV.	Caves.		G2G3	S1S2	S1	
-	х	Stygobromus redactus	Patton cave stygobromid	Patton Cave, near Gap Mills, Monroe Co., WV.	Caves. Small, mud-bottomed seep pools.		G1		S1	
		Stygobromus sp. nov.	an amphipod Sherando spinosoid	Scott Co. Endemic to VA, apparently limited to the Sherando/Big	Aquatics - Caves.					
Х	-	Stygobromus sp. 7	amphipod	Levels area, Augusta Co.	Springs.		G2	S2		
-	-	Stygobromus sp. 17	Massanutten spring amphipod	No data.	No data.		G2	S 2		
-	-	Stygobromus sp. 18	Big Levels spring amphipod	No data.	No data.		G1?	S1?		
_	х	Stygobromus sp. 19	an amphipod Shenandoah	Scott Co.	Caves.		G1	S1		
-	-	Stygobromus sp. 23	Mountain spring amphipod	No data.	No data.		G1?	S1?		
		0.98000 op 11		Isopod (Cr	ustaceans, Order Isopoda)					
х	-	Caecidotea holsingeri	Greenbrier Valley cave isopod	Ridge and Valley; 10 sites throughout Allegheny, Bath, Giles, Highland Cos., VA.; Greenbrier Co., WV.	Caves and springs.		G5	S 3	S 3	
				Millip	ede (Class Diplopoda)					
_	X	Brachoria cedra	Cedar millipede Pennington Gap	Jonesville, Lee Co.; High Knob, Wise Co. Known only from Pennington Gap and Cave Spring	Cedar glades. Leaf litter within mixed hardwoods.		G2G3 G1	S2S3 S1		
-	х	Brachoria dentata	mimic millipede Hungry Mother	Recreation Area, Lee Co.	Leaf litter, deciduous forests.					
-	x	Brachoria eutypa ethotela	millipede	Pine Mtn above Troutdale.	Leaf litter, deciduous forests.		GNRTNR	\$3		
-	х	Brachoria insolita	A millipede	Known from only two sites: High Knob area, Scott, Wise Cos.	Leaf litter within mixed hardwoods.		G1	S1		
-	х	Buotus carolinus	A millipede	Brush Mt;, Whitetop Mtn; Apple Orchard Mtn; Tazewell Beartown.	Beech leaf litter, deciduous forests.		G3	S 3		
х	-	Cleidogona fidelitor	Faithful millipede	Known from only one site: Mt. Torry Furnace near Sherando Lake, Augusta Co.	Leaf litter within mixed hardwoods.		G2G4	S2S4		
_	х	Cleidogona hoffmani	cleidogonid	Mt Rogers, Whitetop Mtn, Elk Garden; Hamilton cave (private) Bland Co.	Mountaintop species, leaf litter, deciduous forests.		G3	S2S3		
_	х	Cleidogona lachesis	A millipede	Mt Rogers & Whitetop Mtn.	Beech leaf litter, deciduous forests.		G2	S1		
-	х	Conotyla aeto	Aeto millipede	Known from only one site in VA: Burks Garden area, Tazewell Co.	Leaf litter within mixed mesic hardwoods.		G1	S1		
-	х	Conotyla celeno	Celeno millipede	Known from only one site in VA: Comers Rock area of Mt Rogers, Grayson, Wythe Cos.	Leaf litter within mixed hardwoods.		G1	S1		
_	х	Dixioria fowleri	Fowler's millipede	Damascas; 1/2 mile west of NRA office; Tazewell	Leaf litter, deciduous forests.		G2T2	S2		
	x	Dixioria pela coronata	A millipede	Besteven Endemic to Mt Rogers.	Leaf litter, northern hardwood and spruce-fir forests.		G2T2	S2		
-		1	Mountain		Altitudinally restricted, >5000'.					
х	-	Nannaria shenandoah	xystodesmid	One site: along Long Run Road, Rockingham Co. Known from only three localized and disjunct sites: Potts	Leaf litter, mixed oak forest.		Gl	S1		
-	х	Rudiloria trimaculata tortua	A millipede	Mountain, Craig Co.; Mountain Lake, Giles Co.; Peaks of Otter, Bedford Co. Griffith Knob, Alleghany Co.; near Mountain Grove	Leaf litter within mixed hardwoods.		G5T2	S2		
Х	-	Pseudotremia alecto	A millipede	Saltpetre Cave, Bath Co.	Leaf litter, deciduous forests.		GNR	SNR		
Х	х	Semionellus placidus		Hawksbill Mtn; Apple Orchard Mtn; Tomahawk Mtn.	Leaf litter, deciduous forests.		G3	S3 (old rank S2)		
-	х	Zygonopus packardi	Packards blind cave millipede	Hopkins Cave, Starnes Cave, Giles Co.; Hamilton Cave, Bland Co.; Tawny Cave, (private) Giles Co.	Caves.		G4	\$3	S 2	Synonym: Trichopetalum packardi.
х	-	Zygonopus weyeriensis	Grand Caverns blind cave millipede	Breathing Cave, Star Chaple Cave, Bath Co.; Mystic Cave, Pendleton Co., WV.	Damp areas in caves on organic debris.		G4	S 2	S 2	Synonym: Trichopetalum weyeriensis.
			•		(Insect, Order Chilopoda)					
Х	_	Nampabius turbator	A cave centipede	One known site: Low Moor cave, Alleghany Co. Springtail (Caves. Insects, Order Collembola)		G1G2	S1		
х	-	Cliforga alleghaniensis	a springtail	Known from only one site in VA: Warm Springs Mtn, James River RD.	Forested area with predominantly oak, and rhododendron understory.		G1?	S1?		
х	x	Pseudosinella gisini virginia	A cave springtail	Spangler Cave, Indian Burial Cave, Lee Co.; Daugherty Cave, Russel Co.; Greenbrier, Monroe, Pocahontas Cos., WV.	Caves.		G3G4T2	\$2		
х	х	Pygmarrhopalites	A cave springtail	Augusta, Bath, Highland, Lee, Wise Cos.	Caves.		G4	\$3		
	х	carolynae Pygmarrhopalites	A cave springtail	Giles, Lee, Wise Cos.	Caves.		G2G3	\$2\$3	S1	Synonym: Arrhopalites carolynae
		commorus	pringuin		(Insects, Order Diplura)		3203	5205		Synonym: Arrhopalites commorus
	x	Litocampa holsingeri? sp.	A dipluran	3 caves, Scott Co.	Caves.		G2	S1S2		
		4?	-		ect, Order Ephemeroptera)			1		1
-	Х	Leptophlebia johnsoni	Johnson's pronggill	One location: Lewis Fk, north slope Mt Rogers.	Aquatic-streams.		G4	S1		
			mayfly		(Insects, Order Odonata)	1		I	I	1
х	х	Calopteryx angustipennis	Appalachian jewelwing	On island below ford of Craig Ck at Rt. 786, Botetourt Co.;	Aquatic-streams.		G4	S3	S3	
х	\vdash	Enallagma annexum	Jewelwing Northern bluet	along Passage Ck at Elizabeth Furnace, Shenandoah Co. Buck Run ponds near Locust Springs picnic area, Highland	Aquatic-ponds, still water.		G5	S1	S2	See and the second s
x	-		Hagen's bluet	Co. Buck Run ponds near Locust Springs picnic area, Highland			G5	\$3	\$3\$4	Synonym: Enallagma cyathigerum.
	-	Enallagma hageni	-	Co. Buck Run ponds near Locust Springs picnic area, Highland	Aquatic-ponds, streams.					
X X	-	Lestes disjunctus Nehalennia intergricollis	Northern spreadwing Southern sprite	Co. Maple Flats area, Augusta Co.	Aquatic-ponds, streams. Aquatic-ponds, still water.		G5 G5	\$2 \$3	S3	
X		Nehalennia intergricouis	Southern sprite Sedge sprite	Buck Run ponds near Locust Springs picnic area, Highland	Aquatic-ponds, still water. Aquatic-ponds, sphagnum bogs, still water.		G5	S1S2	S3	
				Co. Dragonfly		-		1	1	1
х	_	Aeshna canadensis	Canada darner	Buck Run Ponds near Locust Spring picnic area, Highland Co.	Aquatic-ponds, still water.		G5	S1	S3	
х	-	Aeshna tuberculifera	Black-tipped darner	Pond Flat, Alleghany Co.; Potts Pond, Alleghany, Craig Co.; Maple Flats, Augusta Co.; Buck Run Ponds near	Aquatic-ponds, streams.		G4	\$2\$3	S3	2016 VA-DCR/DNH, Rare Animals List: Grank (G4), VA SRank (S2S3).
		Aashna vartili-	Green-striped darner	Locust Spring picnic area, Highland Co. Buck Run ponds near Locust Springs picnic area, Highland	Aquatic-nonds streams	-	G5	S1	\$2\$3	List. Otalik (04), VA SKalik (5253).
v	1				Aquatic-ponds, streams.	I	0.5	51	3233	1
x x	-	Aeshna verticalis Anax longipes	Comet darner	Co. Quarles Lake, Big Levels, Augusta Co.	Aquatic-ponds.		G5	\$3	S3	
	-		-	Co. Quarles Lake, Big Levels, Augusta Co. Buck Run Ponds near Locust Spring picnic area, Highland	Aquatic-ponds. Aquatic-ponds, streams.		G5 G5	S3 SH	\$3	

GW	J	Species Name	Common Name	Range on or near GWJNFs	Habitat - Detail	VA State Status	GRank	VA SRank	WV SRank	Comments
х	-	Cordulegaster diastatops	Delta-spotted spiketail	Buck Run Ponds near Locust Spring picnic area, Highland	Aquatic-ponds, streams.		G5	S1	S3S4	
х	_	Cordulia shurtleffi	American emerald	Buck Run Ponds near Locust Spring picnic area, Highland	Aquatic-ponds, streams.		G5	\$3	G4	
x	_	Epitheca canis	Beaverpond baskettail	Co. Buck Run Ponds near Locust Spring picnic area, Highland Co.	Aquatic-ponds, streams.		G5	S1	S1	2016 VA-DCR/DNH, Rare Animals List: Grank (G4), VA SRank (SH).
х		C I I I I I I		Share Flast Dr. 250 and Hasherton Hisbland Co.	A		G4	S1	S 3	Synonym: Gomphus borealis. Animals List: Grank (G4), WV
л	- X	Gomphus descriptus Gomphus fraternus	Harpoon clubtail Midland clubtail	Shaws Fk at Rt. 250 near Headwaters, Highland Co. Phillips Ck, Wise Co.	Aquatic-ponds, streams. Aquatic-ponds, streams.		G5	\$1 \$2	\$5 \$2	SRank (S2S3).
x	x	Lanthus parvulus	Northern pygmy clubtail	Highland, Montgomery Cos., VA; Trout Branch, WV.	Aquatic-streams.		G4G5	S 2	S3	2016 VA-DCR/DNH, Rare Animals List: Grank (G4), VA SRank (S2).
х	_	Leucorrhinia frigida	Frosted whiteface	Buck Run Ponds near Locust Spring picnic area, Highland	Aquatic-ponds, streams.		G5	SH		
х	-	Leucorrhinia hudsonica	Hudsonian whiteface	Buck Run Ponds near Locust Spring picnic area, Highland Co.	Aquatic-ponds.		G5	S1	S 3	
х	х	Leucorrhinia intacta	Dot-tailed whiteface	Buck Run Ponds near Locust Spring picnic area, Highland Co.; Potts bog, Craig Co.	Aquatic-ponds, streams.		G5	S 3	S4	
х		Ladona julia	Chalk-fronted	Buck Run Ponds near Locust Spring picnic area, Highland	Aquatic-ponds, streams.		G5	\$2\$3	S4	Also called Chalk-fronted corporal
	x	Ophiogomphus incurvatus	corporal skimmer	Co.			G3T2T3	S1	SX	skimmer. Synonym: Ophiogomphus
-	л	alleghaniensis	Allegheny snaketail	Rich Ck, Giles Co. Buck Run Ponds near Locust Spring picnic area, Highland	Aquatic-streams.					alleghaniensis.
Х	-	Phanogomphus borealis	Beaverpond clubtail	Co.	Aquatic-ponds, streams.		G5	S1	SX	
х	x	Rhionaeschna mutata	Spatterdock darner	Bullpasture River gorge near Williamsville, Highland Co; Shenandoah Pond, Augusta Co; marsh near Paint Bank, Craig Co.	Aquatic-ponds.		G4	S2	S1	Synonym: Aeshna mutata.
х	-	Somatochlora elongata	Ski-tipped emerald	Bearwallow Run Beaver ponds; Buck Run ponds near Locust Spring Picnic area; headwaters of Slabcamp Run; headwaters of S ranch Locust Spring Run, Highland Co.	Aquatic-ponds, streams.		G5	\$1\$2	S2	2016 WV-DNR/WDU, Rare Animals List: Grank (G5), WV SRank (S3).
Х	-	Somatochlora williamsoni	winianison's	Buck Run beaver ponds, Locust Springs, Highland Co.	Aquatic-ponds, streams.		G5	SH		
x	-	Sympetrum obtrusum	White-faced meadowhawk	Bearwallow Run beaver ponds; Buck Run ponds near Locust Spring Picnic area; headwaters of Slabcamp Run, Highland Co.	Aquatic-ponds, streams.		G5	S2	S 3	
Х	-	Tramea onusta	Red saddlebags	Green Pond, Big Levels, Augusta Co.	Aquatic-ponds, streams.		G5	S1	S1	
	Х	Acroneuria kosztarabi	Virginia stonefly	Station Spring Ck, Tazewell Co.	Aquatic-streams.		G1G2	S1S2	1	
_	X	Isoperla major		Burkes Garden, Tazewell Co.	Aquatic-streams.		G1	S1		
	-1		Appalachian tiger	Alleghany, Bath, Highland, Lee, Rockbridge, Washington,	e (Insects, Coleoptera)					
х	х	Cicindela ancocisconensis	beetle	Wise Cos.	Riparian - sandy/silty edges of streams and rivers.		G3	S2	S3	
-	х	Cyclotrachelus incisus	A ground beetle	Breaks Interstate Park, Dickenson Co. Not on GWJ property.	Dry, well drained site, red maple, magnolia, mountain laurel.		G4	S1		
х	х	Hydraena maureenae	Maureen's hydraenan minute moss beetle	Alleghany, Bath, Botetourt, Bland, Craig, Cos.	Interstitial water in riparian-shale substrate along stream edge.		G2?	S2?		
-	х	Pseudanophthalmus fuscus	A cave beetle	Flecher's, Fulton, Patton caves, Monroe Co, WV.	Caves.		G4		S2	
х	х	Pseudanophthalmus hypertichosis	A cave beetle	Greenbrier, Monroe, Pocahontas, Randolph Cos, WV.	Caves.		G5		S 3	
х	-	Pseudanophthalmus limicola	Maddens cave beetle	Bakers Cave, Rockingham Co; Maddens Cave, Shenandoah Wild Cave, Shenandoah Caverns, Shenandoah Co.	Caves.		G1G2	S1	-	
х	_	Pseudanophthalmus nelsoni	Nelson's cave beetle	Arritt Mill Tunnel Cave, Blue Spring Cave, Alleghany Co.	Caves.		G1G2	S1		
х	-	neisoni Pseudanophthalmus petrunkevitchi	Petrunkevitch's cave beetle	Woods Cave, Page Co.; Skyline Caverns, Woods Cave, Warren Co.	Caves.		G1G2	S1		
х	x	Sphaeroderus schaumii	Schaum's false snail- eating beetle		Mixed hardwoods.		G4	S2		
			5	Co. Caddisfly (Insects, Order Tricoptera)			l		
х		Nemotaulius hostilis	A limnephilid	Buck Run beaver ponds, Locust Springs, Highland Co.	Boreal type wetlands, beaver ponds.		G5	S1	SNR	
	-		caddisfly		(nsects, Order Lepidoptera)					
x	x	Boloria selene	Silver-bordered fritillary	Bath, Giles, Highland, Nelson Cos.	Herbaceous wetland, scrub-shrub wetland.		G5	S2	S3	
x	x	Callophrys polios	Hoary elfin	Augusta, Highland, Roanoke Cos.	Rocky slopes and ridges; outcrops, dry rocky forests and forest edges; acid bogs.		G5	S1S3	SH	
х		Colias interior	Pink-edged sulphur	In VA, records are only from higher mountains of Highland	Canadian Life Zones with acidic soils; > 3280'; forest openings; beaver meadows; rocky balds; upland dry		G5	S1S2	S1	Synonym: Incisalia polia.
	-	contas interior	r nik eugen suipnu	Co. Augusta, Frederick, Giles, Highland, Lee, Rockingham,	fields; heaths; barrens; burn scars.			5152	51	
х	х	Euchloe olympia	Olympia marble	Shenandoah Cos.	Shale barrens and slopes; openings and right of ways. Moist meadows and pastures in northern part of		G5	S2	S1	2018 VA-DCR/DNH, Rare Plants List: Grank (G4G5), VA SRank (S2).
х	х	Phyciodes batesii	Tawny crescent	No data.	range; dry rocky sparsely wooded ridges or hillsides.		G5	SH	SX	Liste Crearly (CATEL) MA CD 1
х	x	Phyciodes batesii batesii	Tawny crescent	Mountain Lake, Giles Co; Bedford, Botetourt, Frederick Cos.	Moist meadows and pastures in northern part of range; dry rocky sparsely wooded ridges or hillsides.		G4G5T1	SX		List: Grank (G4T1), VA SRank (SX).
х	-	Phyciodes cocyta	Northern crescent	Augusta, Bath Cos.	Shale barrens; bare rock/talus/scree; old fields; mixed conifer-hardwood forests.		G5	S1S3	S2	
х	-	Speyeria atlantis	Atlantis fritillary	Augusta, Highland Cos.	Canadian Life Zones; cool open woods; along woodland streams; upland pastures; clearings.		G5	S2	S2S3	
х	x	Speyeria diana	Diana fritillary	Blue Ridge, Ridge & Valley.	Grasslands-shrublands, near streams with thistles and milkweeds. Larval host plant, violets, Viola spp.		G3G4	S3	S2	
			-		nsects, Order Lepidoptera)			~~	~-	
х	х	Euphyes bimacula	1 wo-spotted skipper	Augusta, Highland, Montgomery Cos.	Bogs/fens; herbaceous wetlands; shrub wetlands.		G4	S2	S1	
		Anaplectoides	Drown lined 4-1	Moth (Ins	sects, Order Lepidoptera)			1		
-	х	brunneomedia	Brown-lined dart moth	Grayson Highlands, Giles, Smyth Cos.	Mountains at high elevations.		G4	S2	SU	
	х	Catocala marmorata	Marbled underwing	Montgomery Co.	Breeding: mainly riparian forest areas; mostly mature, mesic hardwood forests.		G3G4	S 2		
-										
- X	x	Catocala pretiosa pretiosa	Precious underwing	Blue Ridge, Ridge and Valley.	Headwaters swamps; wet swales in pine barrens.		G4T2	SH		

GW	J	Species Name	Common Name	Range on or near GWJNFs	Habitat - Detail	VA State Status	GRank	VA SRank	WV SRank	Comments
-	-	Synanthedon castaneae	Chestnut clearwing moth	No data.	Mixed hardwoods; Prefers Quercus and Castanea.		G3G5	SH		
		L		Bee (Inse	ect, Order Hymenoptera)					2016 VA-DCR/DNH. Rare Animals
_	_	Bombus terricola	Yellow-banded	No data.	Select food plants: Vaccinium, Salix (Willows), Rosa (Roses), Rubus, Lonicera (Honeysuckles), Solidago		G3G4	SU		List: Grank (G2G4), VA SRank
			bumble bee	NON I	(Goldenrods), Asters.					(SU).
				NON-V	VASCULAR PLANTS Lichen					
х		Arctoparmelia centrifuga	Concentric ring	Pendleton, Tucker Cos, WV.	High elevations. Arctic/boreal disjunct. Saxicolous		G5	S1		
х	_	Buellia stellulata	lichen Button lichen	Blue Ridge; Shenandoah National Park.	(grows on rocks). Disjunct from the western US.		GNR	S1		Also called Disc lichen.
-	х	Cetrelia monachorum	Sea-storm lichen	Mt. Rogers, Grayson, Smyth Cos.	High elevation, spruce fir forests. Collected on Fagus.		G2G4	SU		List: Grank (G2G4), VA SRank (SH).
x	x	Cladonia coccifera	A cladonia	Blue Ridge; Shenandoah National Park.	Arctic/Boreal species disjunct in higher Appalachians. Found on soils and humus covered rocks in open woods.	_	G5	S1?		Also called Cup lichen.
-	x	Hypotrachyna lividescens	A loop lichen	Near Raven Cliff Karst Area, just southwest of Collins Cove Horse Camp; 2.1 mile south of intersection with Pope Rd.; along Cole Branch Drive, Washington Co.; Abrams Falls, NW of Bristol. Grayson, Wythe, Washington Cos.	No data.		GNR	S1		
х	_	Melanelia stygia	Alpine camouflage lichen	Pendleton Co, WV.	On exposed rocks in eastern Canada and New England southward in the mountains to TN.		G5	S3?	S2	Also called Stygian black-parmelia.
х	_	Parmelia omphalodes	Smoky crottle	Page Co.	No data.		G5	\$2		2018 VA-DCR/DNH, Rare Plants List: Grank (G2G4), VA SRank (S2?). Also called Smoky shield lichen.
x	x	Peltigera hydrothyria	Hydrothyria lichen	Augusta, Amherst, Alleghany, Bedford, Botetourt, Giles, Highland, Madison, Nelson, Rockbridge, Shenandoah, Smyth, Wythe Cos. VA.; Pendleton Co WV. Blue Bidrey Chemenderk Neurismed Development	Aquatic - in streams/springs/cascades. Grows at or below water level in cool, clear, partially-shaded streams.		G4	S1		Synonym: Hydrothyeria venosa.
X X		Porpidia lowiana Porpidia tuberculosa	A boulder lichen A boulder lichen	Blue Ridge; Shenandoah National Park. Blue Ridge; Shenandoah National Park.	Arctic / Boreal disjunct. Grows on acid rocks. Arctic / Boreal disjunct. Grows on acidic rocks in the		G2G3 G2G4	S1 S1		
~	- X				open. No data				<u>├</u> ──	2018 VA-DCR/DNH, Rare Plants
-	x	Psilolechia clavulifera	A lichen Speckled shield	Whitetop Mtn, Grayson, Smyth, Washington Cos.	No data.		GNR			List: Grank (GNR), VA SRank (S1).
x x	-	Punctelia semansiana Stereocaulon glaucescens	lichen	Pendleton Co. WV. Blue Ridge; Shenandoah National Park; Pendleton Co, WV.	No data. Grous on soil		GNR G4G5	\$1 \$2?		Synonym: Punctelia graminicola. 2018 VA-DCR/DNH, Rare Plants List: Grank (G3), VA SRank (S2?).
-	- X	Usnea angulata	A beard lichen	0.28 mile SSE of Hale Spring and 6 mile SW of	No data.		G3G5			Also called Snow lichen. 2018 VA-DCR/DNH, Rare Plants List: Grank (G3G5), VA SRank (S1)
				Nicklesville, along Copper Creek, Scott Co.	Liverwort					(00000, 000000, 0000000, 0000000, 0000000
_	X X	Frullania oakesiana Metzgeria fruticulosa	A liverwort A liverwort	Mt Rogers & Whitetop Mtn. Whitetop Mtn.	Bark in spruce-fir forests. Bark in spruce-fir forests, >5000'.		G3? G2Q	S? S?		
-	x	Lejeunea ruthii	A liverwort	Amherst, Dickenson, Giles Cos.	Occurs most commonly in mixed mesophytic and Oak Hickory forests, but extend into Fraser Fir-Red Spruce climax forest.		G3G4	SU		2018 VA-DCR/DNH, Rare Plants List: Grank (G3G4), VA SRank (S1)
	x	Plagiochasma rupestre	A liverwort	Giles Co.	Sandstone outcrops in a partially shaded xeric mixed		G5			2018 VA-DCR/DNH, Rare Plants List: Grank (G5), VA SRank (S1).
-					oak-hickory forest. Moss					List. Otalik (05), VA SKalik (51).
-	х	Sphagnum angustifolium	Narrowleaf peatmoss	s Giles, Grayson Cos, VA; Greenbrier, Pocahontas Cos, WV	Above water level in open acid bogs; dry margins of open woodland fens.		G5	S1S2	S1	
-	x	Sphagnum capillifolium	Pom-pom peatmoss	Giles, Grayson, Smyth Cos, VA; Pocahontas Co, WV.	On moist humus and rocks in Spruce Fir forests; uncommon at lower elevations on rock exposures; heath mires and spray waterfalls.		G5	S1S2		Also called Northern peatmoss.
-	x	Sphagnum fimbriatum	A peatmoss	Smyth Co, VA; Pocahontas Co, WV.	Loose carpets along edges in open fens; margins of bogs; spring seeps; on rocks and wet depressions in Spruce Fir forests at high elevations.		G5	S3?		Also called Fringed bogmoss.
-	х	Sphagnum flexuosum	Flexuous Peatmoss	Giles Co. (Wythe Co record needs verification)	Shrub and graminoid bogs; margins of vegetation mats; high elevation Spruce Fir forests.		G5	S1S2		
	Х	Sphagnum fuscum	Brown peatmoss Girgensohn's	Giles Co.	Short compact cushions along weak, poor fens.					
-	х	Sphagnum girgensohnii					G5	SH		
-	х		Peatmoss	Giles, Washington Cos, VA; Pocahontas Co, WV.	High elevation Spruce-Fir forests forming carpets on humus and large rocks; Possibly at waterfalls.		G5 G5	SH S1S2		
_	Х	Sphagnum quinquefarium		-	humus and large rocks; Possibly at waterfalls. Sheltered seepage areas; wet dripping cliffs; sloping					Also called Five-ranked bogmoss.
Х		Sphagnum rubellum	Peatmoss Five-rowed peatmoss Red peatmoss	Carroll, Giles, Grayson, Page, Smyth Cos. Giles, Grayson , Smyth Cos, VA; Pocahontas WV.	humus and large rocks; Possibly at waterfalls. Sheltered seepage areas; wet dripping cliffs; sloping banks in mountains; peaty soil in swamps. Hummocks and small carpets in Spruce Fir forests.		G5 G5 G5	\$1\$2 \$4\$5 \$2		
	X	Sphagnum rubellum Sphagnum russowii	Peatmoss Five-rowed peatmoss Red peatmoss Russow's peatmoss	Carroll, Giles, Grayson, Page, Smyth Cos. Giles, Grayson , Smyth Cos, VA; Pocahontas WV. Giles, Grayson, Rockingham Cos.	humus and large rocks; Possibly at waterfalls. Sheltered seepage areas; wet dripping cliffs; sloping banks in mountains; peaty soil in swamps. Hummocks and small carpets in Spruce Fir forests. Cushions and small mats at edges of heath bogs.		G5 G5 G5 G5	\$1\$2 \$4\$5 \$2 \$3		2018 VA-DCR/DNH, Rare Plants List: Grank (G5), VA SRank (S2).
	X X X	Sphagnum rubellum	Peatmoss Five-rowed peatmoss Red peatmoss	Carroll, Giles, Grayson, Page, Smyth Cos. Giles, Grayson , Smyth Cos, VA; Pocahontas WV. Giles, Grayson, Rockingham Cos. Grayson, Tazwell Cos. Giles, Russell Cos, VA; Pocahontas Co, WV.	humus and large rocks; Possibly at waterfalls. Sheltered scepage areas; wet dripping cliffs; sloping banks in mountains; peaty soil in swamps. Hummocks and small carpets in Spruce Fir forests. Cushions and small mats at edges of heath bogs. No data. Small carpets in heath bogs and Spruce-Fir forests.		G5 G5 G5	\$1\$2 \$4\$5 \$2		2018 VA-DCR/DNH, Rare Plants
	х	Sphagnum rubellum Sphagnum russowii Sphagnum subsecundum	Peatmoss Five-rowed peatmoss Red peatmoss Russow's peatmoss Subsecund peatmoss	Carroll, Giles, Grayson, Page, Smyth Cos. Giles, Grayson , Smyth Cos, VA; Pocahontas WV. Giles, Grayson, Rockingham Cos. Grayson, Tazwell Cos. Giles, Russell Cos, VA; Pocahontas Co, WV. VAS	humus and large rocks; Possibly at waterfalls. Sheltered scepage areas, wet dripping cliffs; sloping banks in mountains; peaty soil in swamps. Hummocks and small carpets in Spruce Fir forests. Cushions and small mats at edges of heath bogs. No data.		G5 G5 G5 G5	\$1\$2 \$4\$5 \$2 \$3 \$1		2018 VA-DCR/DNH, Rare Plants List: Grank (G5), VA SRank (S2).
X	х	Sphagnum rubellum Sphagnum russowii Sphagnum subsecundum	Peatmoss Five-rowed peatmoss Red peatmoss Russow's peatmoss Subsecund peatmoss	Carroll, Giles, Grayson, Page, Smyth Cos. Giles, Grayson , Smyth Cos, VA; Pocahontas WV. Giles, Grayson, Rockingham Cos. Grayson, Tazwell Cos. Giles, Russell Cos, VA; Pocahontas Co, WV.	humus and large rocks; Possibly at waterfalls. Sheltered seepage areas; wet dripping cliffs; sloping banks in mountains; peaty soil in swamps. Hummocks and small carpets in Spruce Fir forests. Cushions and small mats at edges of heath bogs. No data. Small carpets in heath bogs and Spruce-Fir forests. SCULAR PLANTS Wet soil; Streambanks, seeps, seepage swamps.		G5 G5 G5 G5	\$1\$2 \$4\$5 \$2 \$3 \$1		2018 VA-DCR/DNH, Rare Plants List: Grank (G5), VA SRank (S2).
х	х	Sphagnum rubellum Sphagnum russowii Sphagnum subsecundum Sphagnum subtile Alnus incana ssp. rugosa Anaphalis margaritacea	Peatmoss Five-rowed peatmoss Red peatmoss Russow's peatmoss Subsecund peatmoss Delicate peatmoss Speckled alder Pearly everlasting	Carroll, Giles, Grayson, Page, Smyth Cos. Giles, Grayson , Smyth Cos, VA; Pocahontas WV. Giles, Grayson, Rockingham Cos. Grayson, Tazwell Cos. Giles, Russell Cos, VA; Pocahontas Co, WV. VAS Augusta, Nelson, Page Cos. Augusta, Highland, Rockbridge Cos.	humus and large rocks; Possibly at waterfalls. Sheltered scepage areas, wet dripping cliffs; sloping banks in mountains; peaty soil in swamps. Hummocks and small carpets in Spruce Fir forests. Cushions and small mats at edges of heath bogs. No data. Small carpets in heath bogs and Spruce-Fir forests. SCULAR PLANTS Wet soil; Streambanks, seeps, seepage swamps. Various high elevation habitats, chiefly in dry, open areas.		G5 G5 G5 G5 G5 G5 G5 G5 G5	S1S2 S4S5 S2 S3 S1 S3 S2 S3	 	2018 VA-DCR/DNH, Rare Plants List: Grank (G5), VA SRank (S2).
	х	Sphagnum rubellum Sphagnum russowii Sphagnum subsecundum Sphagnum subtile Alnus incana ssp. rugosa	Peatmoss Five-rowed peatmoss Red peatmoss Russow's peatmoss Subsecund peatmoss Delicate peatmoss Speckled alder	Carroll, Giles, Grayson, Page, Smyth Cos. Giles, Grayson , Smyth Cos, VA; Pocahontas WV. Giles, Grayson, Rockingham Cos. Grayson, Tazwell Cos. Giles, Russell Cos, VA; Pocahontas Co, WV. VAS Augusta, Nelson, Page Cos.	humus and large rocks; Possibly at waterfalls. Sheltered scepage areas, wet dripping cliffs; sloping banks in mountains; peaty soil in swamps. Hummocks and small carpets in Spruce Fir forests. Cushions and small mats at edges of heath bogs. No data. Small carpets in heath bogs and Spruce-Fir forests. SCULAR PLANTS Wet soil; Streambanks, seeps, seepage swamps. Various high elevation habitats, chiefly in dry, open		G5 G5 G5 G5 G5 G5 G5T5	\$1\$2 \$4\$5 \$2 \$3 \$1 \$3	 S4	2018 VA-DCR/DNH, Rare Plants List: Grank (G5), VA SRank (S2). Also called Orange peatmoss.
х	- - - x	Sphagnum rubellum Sphagnum russowii Sphagnum subsecundum Sphagnum subtile Alnus incana ssp. rugosa Anaphalis margaritacea Anemone canadensis Anticlea glauca	Peatmoss Five-rowed peatmoss Red peatmoss Russow's peatmoss Subsecund peatmoss Delicate peatmoss Speckled alder Pearly everlasting	Carroll, Giles, Grayson, Page, Smyth Cos. Giles, Grayson , Smyth Cos, VA; Pocahontas WV. Giles, Grayson, Rockingham Cos. Grayson, Tazwell Cos. Giles, Russell Cos, VA; Pocahontas Co, WV. VAS Augusta, Nelson, Page Cos. Augusta, Highland, Rockbridge Cos. Rockingham Co. Scott Co, north to Page Co.	humus and large rocks; Possibly at waterfalls. Sheltered seepage areas; wet dripping cliffs; sloping banks in mountains; peaty soil in swamps. Hummocks and small carpets in Spruce Fir forests. Cushions and small mats at edges of heath bogs. No data. Small carpets in heath bogs and Spruce-Fir forests. SCULAR PLANTS Wet soil; Streambanks, seeps, seepage swamps. Various high elevation habitats, chiefly in dry, open areas. Along sandy shores, damp prairies, wet meadows. Dry calcareous woodlands, barrens and cliffs.		G5 G5 G5 G5 G5 G5 G5 G5 G5 G5 G5 G5 G5 G	\$1\$2 \$4\$5 \$2 \$3 \$1 \$3 \$2 \$3 \$1 \$3 \$1 \$3	 	2018 VA-DCR/DNH, Rare Plants List: Grank (G5), VA SRank (S2). Also called Orange peatmoss. Synonym: Zigadenus elegans ssp. glaucus.
x x x	- - - X X	Sphagnum rubellum Sphagnum russowii Sphagnum subsecundum Sphagnum subtile Alnus incana ssp. rugosa Anaphalis margaritacea Anemone canadensis	Peatmoss Five-rowed peatmoss Red peatmoss Russow's peatmoss Subsecund peatmoss Delicate peatmoss Speckled alder Pearly everlasting Canada anemone White camas Tower mustard	Carroll, Giles, Grayson, Page, Smyth Cos. Giles, Grayson , Smyth Cos, VA; Pocahontas WV. Giles, Grayson, Rockingham Cos. Grayson, Tazwell Cos. Giles, Russell Cos, VA; Pocahontas Co, WV. VAS Augusta, Nelson, Page Cos. Augusta, Highland, Rockbridge Cos. Rockingham Co. Scott Co, north to Page Co. Craig, Montgomery, Smyth Cos.	humus and large rocks; Possibly at waterfalls. Sheltered seepage areas; wet dripping cliffs; sloping banks in mountains; peaty soil in swamps. Hummocks and small carpets in Spruce Fir forests. Cushions and small mats at edges of heath bogs. No data. Small carpets in heath bogs and Spruce-Fir forests. SCULAR PLANTS Wet soil; Streambanks, seeps, seepage swamps. Various high elevation habitats, chiefly in dry, open areas. Along sandy shores, damp prairies, wet meadows. Dry calcareous woodlands, barrens and cliffs. Dry soil. Woodland borders, disturbed habitats.		65 65 65 65 65 65 65 65 65 65 65 65 65	\$1\$2 \$4\$5 \$2 \$3 \$1 \$3 \$2 \$3 \$1 \$3 \$1 \$3 \$3	 S4 S1	2018 VA-DCR/DNH, Rare Plants List: Grank (G5), VA SRank (S2). Also called Orange peatmoss.
x x	- - - x	Sphagnum rubellum Sphagnum russowii Sphagnum subsecundum Sphagnum subtile Alnus incana ssp. rugosa Anaphalis margaritacea Anemone canadensis Anticlea glauca Arabis glabra	Peatmoss Five-rowed peatmoss Red peatmoss Russow's peatmoss Subsecund peatmoss Delicate peatmoss Speckled alder Pearly everlasting Canada anemone White camas	Carroll, Giles, Grayson, Page, Smyth Cos. Giles, Grayson , Smyth Cos, VA; Pocahontas WV. Giles, Grayson, Rockingham Cos. Grayson, Tazwell Cos. Giles, Russell Cos, VA; Pocahontas Co, WV. VAS Augusta, Nelson, Page Cos. Augusta, Highland, Rockbridge Cos. Rockingham Co. Scott Co, north to Page Co. Craig, Montgomery, Smyth Cos. Bland, Rockingham, Shenandoah, Wythe Cos. Augusta, Frederick, Highland, Page, Rockbridge,	humus and large rocks; Possibly at waterfalls. Sheltered scepage areas; wet dripping cliffs; sloping banks in mountains; peaty soil in swamps. Hummocks and small carpets in Spruce Fir forests. Cushions and small mats at edges of heath bogs. No data. Small carpets in heath bogs and Spruce-Fir forests. SCULAR PLANTS Wet soil; Streambanks, seeps, seepage swamps. Various high elevation habitats, chiefly in dry, open areas. Along sandy shores, damp prairies, wet meadows. Dry calcareous woodlands, barrens and cliffs. Dry soil, Woodland borders, disturbed habitats. Calcareous regions; Woods, hillsides, barrens, cliffs. Dry, usually rocky, woods, especially in sandy or		G5 G5 G5 G5 G5 G5 G5 G5 G5 G5 G5 G5 G5 G	\$1\$2 \$4\$5 \$2 \$3 \$1 \$3 \$2 \$3 \$1 \$3 \$1 \$3	 	2018 VA-DCR/DNH, Rare Plants List: Grank (GS), VA SRank (S2). Also called Orange peatmoss. Synonym: Zigadenus elegans ssp. glaucus. Synonym: Turritis glabra.
X X X - X	- - - X X	Sphagnum rubellum Sphagnum russowii Sphagnum subsecundum Sphagnum subtile Alnus incana ssp. rugosa Anaphalis margaritacea Anaphalis margaritacea Anemone canadensis Anticlea glauca Arabis glabra Arabis pycnocarpa var. adpressipilis	Peatmoss Five-rowed peatmoss Red peatmoss Russow's peatmoss Subsecund peatmoss Subsecund peatmoss Subsecund peatmoss Canada anemone White camas Tower mustard Hairy rockcress	Carroll, Giles, Grayson, Page, Smyth Cos. Giles, Grayson, Smyth Cos, VA; Pocahontas WV. Giles, Grayson, Rockingham Cos. Grayson, Tazwell Cos. Grayson, Tazwell Cos. Giles, Russell Cos, VA; Pocahontas Co, WV. VAS Augusta, Nelson, Page Cos. Augusta, Highland, Rockbridge Cos. Rockingham Co. Scott Co, north to Page Co. Craig. Montgomery, Smyth Cos. Bland, Rockingham, Shenandoah, Wythe Cos.	humus and large rocks; Possibly at waterfalls. Sheltered seepage areas; wet dripping cliffs; sloping banks in mountains; peaty soil in swamps. Hummocks and small carpets in Spruce Fir forests. Cushions and small mats at edges of heath bogs. No data. Small carpets in heath bogs and Spruce-Fir forests. SCULAR PLANTS Wet soil; Streambanks, seeps, seepage swamps. Various high elevation habitats, chiefly in dry, open areas. Along sandy shores, damp prairies, wet meadows. Dry calcareous woodlands, barrens and cliffs. Dry soil. Woodland borders, disturbed habitats. Calcareous regions; Woods, hillsides, barrens, cliffs.		G5 G5 G5 G5 G5 G5 G5 G5 G5 G5 G5 G5 G5 G	\$1\$2 \$4\$5 \$2 \$3 \$1 \$3 \$1 \$2 \$3 \$1 \$3 \$1 \$3 \$1 \$3 \$1 \$3 \$1 \$3 \$1 \$1 \$1	 S4 S4 S1 S1 S1 S4 	2018 VA-DCR/DNH, Rare Plants List: Grank (G5), VA SRank (S2). Also called Orange peatmoss. Synonym: Zigadenus elegans ssp. glaucus. Synonym: Turritis glabra. Synonym: Turritis glabra.
X X X - X X	- - - X X	Sphagnum rubellum Sphagnum russowii Sphagnum subsecundum Sphagnum subtile Alnus incana ssp. rugosa Anaphalis margaritacea Anaphalis margaritacea Anaphalis margaritacea Anaphalis glabra Arabis glabra Arabis glabra Arabis pycnocarpa var. adpressipilis Aralia hispida	Peatmoss Five-rowed peatmoss Red peatmoss Russow's peatmoss Subsecund peatmoss Delicate peatmoss Canada anemone White camas Tower mustard Hairy rockcress Bristly sarsaparilla	Carroll, Giles, Grayson, Page, Smyth Cos. Giles, Grayson, Smyth Cos, VA; Pocahontas WV. Giles, Grayson, Rockingham Cos. Grayson, Tazwell Cos. Grayson, Tazwell Cos. Giles, Russell Cos, VA; Pocahontas Co, WV. VAS Augusta, Nelson, Page Cos. Augusta, Highland, Rockbridge Cos. Rockingham Co. Scott Co, north to Page Co. Craig, Montgomery, Smyth Cos. Bland, Rockingham, Shenandoah, Wythe Cos. Augusta, Frederick, Highland, Page, Rockbridge, Shenandoah, Warren Cos. Augusta Co. Allechony, Amberst Augusta, Bath Craig, Dickerson	humus and large rocks; Possibly at waterfalls. Sheltered scepage areas; wet dripping cliffs; sloping banks in mountains; peaty soil in swamps. Hummocks and small carpets in Spruce Fir forests. Cushions and small mats at edges of heath bogs. No data. Small carpets in heath bogs and Spruce-Fir forests. SCULAR PLANTS Wet soil; Streambanks, seeps, seepage swamps. Various high elevation habitats, chiefly in dry, open areas. Along sandy shores, damp prairies, wet meadows. Dry calcareous woodlands, barrens and cliffs. Dry soil, Woodland borders, disturbed habitats. Calcareous regions; Woods, hillsides, barrens, cliffs. Dry, usually rocky, woods, especially in sandy or sterile soil. Boggy scepage wetlands, shrub swamps, sphagnous hummocks. Af foot of western slope along the Blue		65 65 65 65 65 65 65 65 65 65 65 65 74Q 65	\$1\$2 \$4\$5 \$2 \$3 \$1 \$3 \$2 \$1 \$1 \$1 \$1 \$1 \$1 \$1 \$1 \$1 \$1 \$1 \$1 \$152 \$2	 S4 S4 S1 S1 S1 S4 	2018 VA-DCR/DNH, Rare Plants List: Grank (GS), VA SRank (S2), Also called Orange peatmoss. Synonym: Zigadenus elegans ssp. glaucus. Synonym: Turritis glabra. Synonym: Turritis glabra.
X X X - X X X X	x x - - x x x x x - -	Sphagnum rubellum Sphagnum russowii Sphagnum subsecundum Sphagnum subtile Alnus incana ssp. rugosa Anaphalis margaritacea Anaphalis margaritacea Anaphalis margaritacea Anaphalis glabra Anticlea glauca Arabis glabra Arabis glabra Arabis pycnocarpa var. adpressipilis Aralia hispida Arethusa bulbosa	Peatmoss Five-rowed peatmoss Red peatmoss Russow's peatmoss Subsecund peatmoss Delicate peatmoss Speckled alder Pearly everlasting Canada anemone White camas Tower mustard Hairy rockcress Bristly sarsaparilla Dragon's mouth	Carroll, Giles, Grayson, Page, Smyth Cos. Giles, Grayson, Smyth Cos, VA; Pocahontas WV. Giles, Grayson, Rockingham Cos. Grayson, Tazwell Cos. Grayson, Tazwell Cos. Giles, Russell Cos, VA; Pocahontas Co, WV. VAS Augusta, Nelson, Page Cos. Augusta, Highland, Rockbridge Cos. Rockingham Co. Scott Co, north to Page Co. Craig, Montgomery, Smyth Cos. Bland, Rockingham, Shenandoah, Wythe Cos. Augusta, Frederick, Highland, Page, Rockbridge, Shenandoah, Warren Cos. Augusta Co. Alleghany, Amherst, Augusta, Bath, Craig, Dickenson, Shenandoah, Nelson, Gray, Smyth Cos.	humus and large rocks; Possibly at waterfalls. Sheltered seepage areas; wet dripping cliffs; sloping banks in mountains; peaty soil in swamps. Hummocks and small carpets in Spruce Fir forests. Cushions and small mats at edges of heath bogs. No data. Small carpets in heath bogs and Spruce-Fir forests. SCULAR PLANTS Wet soil; Streambanks, seeps, seepage swamps. Various high elevation habitats, chiefly in dry, open areas. Along sandy shores, damp prairies, wet meadows. Dry calcareous woodlands, barrens and cliffs. Dry soil, Woodland borders, disturbed habitats. Calcareous regions; Woods, hillsides, barrens, cliffs. Dry, usually rocky, woods, especially in sandy or sterile soil. Boggy seepage wetlands, shrub swamps, sphagnous hummocks. At foot of western slope along the Blue Ridge.		G5 G5 G5 G5 G5 G5 G5 G5 G5 G5 G5 G5 G5 G	\$1\$2 \$4\$5 \$2 \$3 \$1 \$3 \$2 \$1 \$1 \$1 \$1 \$1 \$1 \$1 \$1 \$1 \$152 \$2 \$1 \$152 \$2 \$1 \$152 \$2 \$1		2018 VA-DCR/DNH, Rare Plants List: Grank (G5), VA SRank (S2). Also called Orange peatmoss. Synonym: Zigadenus elegans ssp. glaucus. Synonym: Arabis hirsuta var. adpressipilis.
x x x x x x x x x x	x x x x x x x x x x x x x x x x x x x	Sphagnum rubellum Sphagnum russowii Sphagnum subsecundum Sphagnum subtile Alnus incana ssp. rugosa Anaphalis margaritacea Anaphalis margaritacea Anaphalis margaritacea Anaphalis glabra Arabis glabra	Peatmoss Five-rowed peatmoss Red peatmoss Russow's peatmoss Subsecund peatmoss Delicate peatmoss Canada anemone White camas Tower mustard Hairy rockcress Bristly sarsaparilla Dragon's mouth Great Indian-plantair	Carroll, Giles, Grayson, Page, Smyth Cos. Giles, Grayson, Smyth Cos, VA; Pocahontas WV. Giles, Grayson, Rockingham Cos. Grayson, Tazwell Cos. Grayson, Tazwell Cos. Giles, Russell Cos, VA; Pocahontas Co, WV. VAS Augusta, Nelson, Page Cos. Augusta, Highland, Rockbridge Cos. Rockingham Co. Scott Co, north to Page Co. Craig, Montgomery, Smyth Cos. Bland, Rockingham, Shenandoah, Wythe Cos. Augusta, Frederick, Highland, Page, Rockbridge, Shenandoah, Warren Cos. Augusta Co. Alleghany, Amherst, Augusta, Bath, Craig, Dickenson, Shenandoah, Nelson, Gray, Smyth Cos.	humus and large rocks; Possibly at waterfalls. Sheltered seepage areas; wet dripping cliffs; sloping banks in mountains; peaty soli in swamps. Hummocks and small carpets in Spruce Fir forests. Cushions and small mats at edges of heath bogs. No data. Small carpets in heath bogs and Spruce-Fir forests. SCULAR PLANTS Wet soil; Streambanks, seeps, seepage swamps. Various high elevation habitats, chiefly in dry, open areas. Along sandy shores, damp prairies, wet meadows. Dry calcareous woodlands, barrens and cliffs. Dry soil. Woodland borders, disturbed habitats. Calcareous regions; Woods, hillsides, barrens, cliffs. Dry, usually rocky, woods, especially in sandy or sterife soil. Boggy seepage wetlands, shrub swamps, sphagnous hummocks. At foot of western slope along the Blue Ridge. Sandy, semi-open alluvial streambanks, often flood- scoured. Edge of young mixed hardwoods. Crevices of dry, exposed or party shaded cliffs and outcrops. Sandstone and felsic metasedimentary		G5 G4	\$1\$2 \$4\$55 \$2 \$3 \$1 \$3 \$2 \$1 \$1 \$3 \$1 \$1 \$1 \$1 \$1 \$1 \$1 \$1 \$1 \$1 \$1 \$1 \$1 \$2 \$2 \$1 \$2 \$2 \$2 \$2 \$2		2018 VA-DCR/DNH, Rare Plants List: Grank (G5), VA SRank (S2). Also called Orange peatmoss. Synonym: Zigadenus elegans ssp. glaucus. Synonym: Arabis hirsuta var. adpressipilis.
x x x x x x x x x x x	x x x x x x x x x x x x x x x x x x x	Sphagnum rubellum Sphagnum russowii Sphagnum subsecundum Sphagnum substele Alnus incana ssp. rugosa Anaphalis margaritacea Anemone canadensis Anticlea glauca Arabis glabra Arabis glabra Aralia hispida Arethusa bulbosa Arnoglossum reniforme Asplenium bradleyi	Peatmoss Five-rowed peatmoss Red peatmoss Russow's peatmoss Subsecund peatmoss Delicate peatmoss Speckled alder Pearly everlasting Canada anemone White camas Tower mustard Hairy rockcress Bristly sarsaparilla Dragon's mouth Great Indian-plantair Bradley's spleenwort	Carroll, Giles, Grayson, Page, Smyth Cos. Giles, Grayson, Smyth Cos, VA; Pocahontas WV. Giles, Grayson, Rockingham Cos. Grayson, Tazwell Cos. Giles, Russell Cos, VA; Pocahontas Co, WV. VAS Augusta, Nelson, Page Cos. Augusta, Highland, Rockbridge Cos. Rockingham Co. Scott Co, north to Page Co. Craig, Montgomery, Smyth Cos. Bland, Rockingham, Shenandoah, Wythe Cos. Augusta, Frederick, Highland, Page, Rockbridge, Shenandoah, Warren Cos. Augusta Co. Alleghany, Amherst, Augusta, Bath, Craig, Dickenson, Shenandoah, Nelson, Gray, Smyth Cos. Botetourt, Dickenson, Giles, Rockingham Cos.	humus and large rocks; Possibly at waterfalls. Sheltered seepage areas; wet dripping cliffs; sloping banks in mountains; peaty soli in swamps. Hummocks and small carpets in Spruce Fir forests. Cushions and small mats at edges of heath bogs. No data. Small carpets in heath bogs and Spruce-Fir forests. SCULAR PLANTS Wet soil; Streambanks, seeps, seepage swamps. Various high elevation habitats, chiefly in dry, open areas. Along sandy shores, damp prairies, wet meadows. Dry calcareous woodlands, barrens and cliffs. Dry calcareous woodlands, barrens and cliffs. Dry oul. Woodland borders, disturbed habitats. Calcareous regions; Woods, hillsides, barrens, cliffs. Dry, usually rocky, woods, especially in sandy or sterile soil. Boggy seepage wetlands, shrub swamps, sphagnous hummocks. At foot of western slope along the Blue Ridge. Sandy, semi-open alluvial streambanks, often flood- scoured. Edge of young mixed hardwoods. Crevices of dry, exposed or partly shaded cliffs and outcrops. Sandstone and felsic metasedimentary rocks.		G5 G4 G4	\$1\$2 \$4\$55 \$2 \$3 \$1 \$3 \$2 \$1 \$3 \$1 \$3 \$1 \$3 \$1 \$1 \$1 \$1 \$1 \$1 \$1 \$1 \$1 \$1 \$1 \$1 \$1 \$2 \$2 \$2 \$2 \$2 \$2 \$2		2018 VA-DCR/DNH, Rare Plants List: Grank (G5), VA SRank (S2). Also called Orange peatmoss. Synonym: Zigadenus elegans ssp. glaucus. Synonym: Arabis hirsuta var. adpressipilis.

GW	J	Species Name	Common Name	Range on or near GWJNFs	Habitat - Detail	VA State Status	GRank	VA SRank	WV SRank	Comments
-	x	Botrychium lanceolatum var. angustisegmentum	Triangle grape fern	Giles, Grayson Cos.	High elevation moist and shady forests, grassy balds, margins of swamps, meadows, bottoms, streambanks and sandy fields. Mostly subacid soils.		G5T4	SH	?	
х	х	Botrychium simplex var. simplex	Dwarf grape fern	Giles, Grayson, Page, Shenandoah Cos.	Mesic and dry-mesic forests.		G5T5	S 1	SNR	
-	x	Bromus ciliatus	Fringed brome grass	Grayson, Highland Cos.	Seepage slopes, moist woods, other wet sites.		G5	S1	S4	
x	1	Bromus kalmii	Arctic brome	Augusta, Bath, Highland Cos.	In VA, small scattered colonies (2600'-3600') along sandstone ridge crests, noses of slopes in thin oak woods, openings.		G5	S1	S5	
х	x	Calopogon tuberosus	Tuberous grass-pink	Ridge and Valley; Blue Ridge; Shenandoah, Warren Cos south to Lee Co, west to Grayson Co.	Bogs, fens, seeps. Basic and acidic substrates.		G5	S 2	S1	
x	x	Camassia scilloides	Wild hyacinth	Bath, Giles, Highland, Rockbridge, Scott, Smyth, Washington Cos.	Moist open woods, wet woods, thickets.		G4G5	S2	S4	
x	х	Campanula rotundifolia	Harebell	Giles, Rockbridge Cos.	Dry woods, barrens, cliffs, outcrops of calcareous substrates.		G5	S1	S2	
x	Х	Cardamine flagellifera Carex aquatilis	Acuatic sedae	Blue Ridge, Ridge & Valley, S of New R watershed. Big Levels, Augusta Co.	Riparian, spring seeps, rocky streamsides. Shallow water, wet soil, peat.		G3 G5TNR	SH S1	S2 S1	
X	_	Carex arctata	Aquatic sedge Black sedge	Highland Co.	Moist rich woods of hardwood and spruce.		G5	S1	S1	
	Х	Carex barrattii	Barratt's sedge	Augusta Co.	Sinkhole ponds.		G4	S2		
х	х	Carex buxbaumii	Brown bog sedge	Augusta, Bath, Giles, Nelson, Rockingham Cos.	Calcareous and mafic fens, peat-bogs, marshes, wet meadows, seeps. Calcareous and mafic fens, saturated meadows, old	_	G5	S2	S2	
х	х	Carex conoidea	Field sedge	Bath, Grayson, Highland, Washington Cos.	fields of calcareous substrates.		G5	S1S2	S1	
х	X X	Carex cristatella Carex flava	Crested sedge Yellow sedge	Augusta, Bath, Bland, Giles, Grayson, Montgomery, Tazwell, Smyth, Washington Cos. Dismal Creek, Giles Co.	Low, calcareous wet meadows, open swamp areas, seeps. Wet places in calcareous areas.		G5 G5	S1? S1	S4	
x	x	Carex interior	Inland sedge	Augusta, Bland, Grayson, Highland, Montgomery, Washington Cos.	Calcareous seeps, fens, wet meadows.		G5	S1	S1	
х	-	Carex lasiocarpa var. americana	Slender sedge	Augusta Co.	Acidic, semipermanently flooded sinkhole pond.		G5T5	S 1	S1	
-	x	Carex lucorum var. austrolucorum	Appalachian woodland sedge	Grayson , Lee, Scott, Smyth Cos.	Dry, open woods of oak, pine, or Fagus.		G4T3T5	S3	S1	
X	-	Carex lupuliformis	False hop sedge Blue Ridge purple	Amherst Co.	Floodplain forest, ephemeral pools.		G4	S2	S2	
-	X	Carex manhartii	sedge	Grayson, Smyth Cos.	High elevation northern hardwood forests.		G3G4	S1	S1	
x	Х	Carex oklahomensis	Sooner sedge	Giles Co.	Calcareous meadows, seeps.		G4 G4	SNA? S1	S1	
^	- X	Carex ormostachya Carex pallescens	Necklace spike sedge Pale sedge	Augusta Co. Wilburn Ridge, Mt. Rogers, Grayson Co.	Northern hardwood forests. Meadows, grassy woodland edges, glades.		G5	S1 S1	51	
x	x	Carex pedunculata var. pedunculata	Longstalk sedge	Scott to Montgomery Cos.; Rockbridge to Rockingham Cos.	Rich woods to rocky bluffs, usually in calcareous to mafic soils.		G5TNR	\$3	S2	
_	х	Carex purpurifera	Limestone purple sedge	Lee, Russell, Scott, Wise Cos.	Rich cove woods, dry calcareous woods.		G4?	S 3	S1	
x	x	Carex roanensis	Roan Mountains sedge	Augusta, Smith, Tazwell, Wise, Washington Cos.	Dry-mesic, rocky, oak, oak-hickory and mixed hardwood forests. Middle to high elevations.		G2G3	S2	S1	
-	х	Carex ruthii	Ruth's sedge	Grayson, Smyth, Tazwell, Wise Cos.	High elevations: Bogs, seeps, streambanks, seepage swamps.		G3	\$3		
x	x	Carex tetanica	Rigid sedge	Washington to Montgomery Cos; Allegheny, Augusta, Frederick, Highland, Shenandoah Cos.	Low woods, calcareous fens, spring marshes, meadows.		G4G5	\$3	S1	
x	x	Carex vesicaria	Inflated sedge	Amherst, Botetourt, Bath, Craig, Grayson, Wythe Cos.	Wet soil or shallow water in bogs, swamps, marshes, depression ponds, streams, seeps, springs.		G5	\$1\$2	S2	
x	х	Chenopodium foggii	Fogg's goosefoot	Alleghany, Bath, Giles, Rockingham, Shenandoah Cos.	Dry, rocky open forests and woodlands. Shale or calcareous sandstones. Often among oak-hickory vegetation.		G2G3	S1?		
х	х	Cheilanthes castanea	Chestnut lip fern	Alleghany, Giles , Montgomery, Page, Pulaski, Rockbridge, Shenandoah, Wythe Cos.	Dry exposed outcrops, shales; Calcareous sedimentary and metamorphic substrates.		G5?	S 2	S2	
-	х	Cheilanthes eatonii	Eaton's lipfern	Giles Co?	Calcareous or metamorphic substrates; Cliffs, in crevices, on shale or talus slopes.		G5?	S 2	S2	Synonym: Cheilanthes castanea.
x	х	Cirsium altissimum	Tall thistle	Botetourt, Giles, Shenandoah Cos.	Forests, rich thickets, river-banks, woods, fields, clearings.	_	G5	S1	S4	
х	х	Clematis catesbyana	Satin-curls	Augusta, Giles, Lee, Russell, Smyth, Tazwell, Wise Cos.	Woodlands, outcrops, clearings and roadsides. Calcareous substrates.		G4G5	S1		
x	х	Clematis occidentalis var. occidentalis	Purple clematis	Allegheny, Augusta, Giles, Highland, Montgomery, Page, Shenandoah, Warren Cos.	High elevation forests, rock outcrops, clearings, roadsides.		G5T5	S2	S2	
-	x	Collinsia verna	Eastern blue-eyed Mary	Giles, Russell, Scott, Smyth, Washington Cos.	Rich sites. Moist woods, often along streams, especially in alluvial soil. Ocassionally in early successional habitats. Dry sites. optiant woods, ourrens, creatings,		G5	\$2	S4	
X	х	Coreopsis verticillata Cornus canadensis	Whorled coreopsis Bunchberry	Ridge and Valley; Wythe Co to Frederick Cos. Bath, Highland, Rockbridge Cos.	Damp, cool woods at high elevations.		G5 G5	S4S5 S1	S1 S3	
X	x	Cornus obliqua	Silky dogwood	Botetourt, Frederick, Scott Cos.	Flood-scoured rocky river shores and outcrops.		G5	\$1 \$1	S4	
х	х	Cornus rugosa	Roundleaf dogwood	Augusta, Craig, Giles, Highland, Rockbridge, Shenandoah Cos.	Rocky forests, boulderfields.		G5	S1	S1	
-	-	Cornus stolonifera = Cornus sericea	Red-osier dogwood	Botetourt Co.	Riverbanks, shores. Basic or calcareous substrates: Open woods, thickets,		G5	S 1	SNA	
х	x x	Crataegus calpodendron Crataegus mollis var.	Pear hawthorn	Allegheny, Amherst, Page, Pulaski, Smyth, Wise Cos.	usually along small rocky streams.		G5 G5TNR	S1 S1	S1 SH	
- X	X X	mollis Crataegus pruinosa	Downy hawthorn Prunose hawthorn	Botetourt, Montgomery, Roanoke, Wise Cos. Ridge and Valley; Blue Ridge, except far southwest VA.	Mesic to dry upland forests, clearings and old fields. Thickets, fields, rocky ground. Middle elevations.		G51NK G5	SI SNA	SH S4	
X	x	Crataegus pruinosa Crataegus succulenta var. succulenta	Fleshy hawthorn	Alleghany, Craig, Highland, Montgomery, Wyth, Page, Smyth, Tazwell Cos.	Old fields, pastures, clearings, forest edges. Occasionally on forested slopes and ridges.		G5 G4G5TNR	SNA S1	S4 SH	
х	-	Crocanthemum bicknellii	Plains frostweed	Augusta, Highland, Rockingham Cos.	Mafic to calcareous substrates. Dry rocky, sandy or argillaceous open woods, clearings, shales.		G5	S1	S1	Synonym: Helianthemum bicknellii.
х		Crocanthemum propinquum	Low frostweed	Augusta Co.	Dry open woodlands, outcrops, and barrens.		G4	S1	S1	Synonym: Helianthemum propinquum.
х	-		Buttonbush dodder	Bath Co.	Alluvial swamps, wet clearings. Primarily on woody hosts. On herbacious Asteraceae.		G5	SH		
х	х	Cuscuta coryli	Hazel dodder	Augusta, Bath, Giles, Page, Rockingham, Russell, Warren Cos.	On various shrubs and herbs. Dry open forests, rocky woodlands and barrens.		G5?	S2?	SH	
x	х	Cuscuta rostrata	Beaked dodder	Bath, Buchanan, Giles, Highland, Rockbridge, Russell, Smyth, Tazwell, Washington Cos.	Herbacious hosts. High elevation forests and clearings in the mountains.		G4	S2	S2	

N N Constrained prime integra integr	GW	J	Species Name	Common Name	Range on or near GWJNFs	Habitat - Detail	VA State Status	GRank	VA SRank	WV SRank	Comments
X X X S Result of a probability of a p			Cyperus dentatus Cyperus houghtonii	Toothed flatsedge Houghton's flatsedge	Augusta Co. Page Co.	Seasonal soils in sinkhole ponds. Exposed outcrops.		G4 G4?	S1 SH	SNR S1	
D D		x		Showy lady's-slipper		· · ·					
N N Non-workport Number of the second s	-	-	Cystopteris tennesseensis		Pulaski, Montgomery Cos.	Mesic to xeric calcareous outcrops.					
N N N N N N N N N N N N N N N N N N N N N N N N N N N N N N N N N N N N N N N N N N N N N N N N N N N N N N N N N N N N N N N N N N N N N N N N N </td <td></td>											
N N Normal matrix matrix Normal matrix	х	х				-		G5T5?	\$2	S4	
N N Nomena material Instruct of metal and sequences alors Normal and sequences Normal	х	-	Desmodium sessilifolium		Augusta, Rockingham, Shenandoah Cos.	Dry to mesic woodlands, clearings, meadows.		G5	S2		
No. No. Agenetic and former interval interva		x	Dichanthelium annulum	Ringed panic grass	Craig, Giles, Lee Cos.			G3G4	82		
N N Normal	-				-	calcareous substrates.					Company D. (1911)
Image of the strength o		- v									Synonym: Fotentitia arguta.
A A A A A A A A A A A Anoma manual Manual manual Manual manual Landa manual A A A A A A A Anoma manual Manual manual Manual manual Manual manual A A A A A A Anoma manual Manual manual Manual manual Manual manual A A A A A A Anoma manual Manual manual Manual manual Manual manual Manual manual A A A A A Anoma manual Manual manual Man	л		var. compressa	Flattened spikerusii	Lee, Montgomery, Fage, warren Cos.						
No Nonline Open of the section of the sectin of the section of the section of the sectin of the se	-	х	Eleocharis intermedia		Montgomery, Pulaski, Russell, Tazwell, Wythe Cos.	disturbed areas.		G5	S1	S1	
N N	х	-	Eleocharis melanocarpa		Maple Flats area, Augusta Co.; Rockingham Co.		-	G4	S2		
N N Second Sec	х	1	Eleocharis robbinsii	Robbins spikerush	Augusta Co.			G4G5	S1		
No <td>х</td> <td></td> <td></td> <td>Nodding wild rve</td> <td>Giles, Rockbridge, Rockingham, Shenandoah Cos.</td> <td></td> <td></td> <td>G5TNR</td> <td>S2?</td> <td>S5</td> <td></td>	х			Nodding wild rve	Giles, Rockbridge, Rockingham, Shenandoah Cos.			G5TNR	S2?	S5	
N N </td <td></td> <td>-</td> <td></td> <td></td> <td></td> <td></td> <td></td> <td></td> <td></td> <td></td> <td></td>		-									
N N N Non-matrix	х	х	trachycaulus	-				G515	S2	S2	
N N N N Section dependence Concord and the	Х	х			Shenadoah Co.			G5T5	S 2	S4	
X X Eventome Solution formed and and a set of the set of	х	х	Epilobium leptophyllum	Bog willow-herb	Bland, Giles, Grayson, Highland, Scott, Smyth, Washington Cos			G5	S 2	S3	
Nominal methods Nominal m	Х	_	Equisetum sylvaticum		Bath, Frederick, Shenandoah Cos.	Calcareous sites. Seeps, swamps, fens.		G5	S1	S1	
No No No No No No No No No No No No No No No No No No No </td <td>х</td> <td>-</td> <td>Eriocaulon aquaticum</td> <td>-</td> <td>Augusta Co.</td> <td></td> <td></td> <td>G5</td> <td>S1</td> <td></td> <td></td>	х	-	Eriocaulon aquaticum	-	Augusta Co.			G5	S1		
Norma Solution <	_	х			Grayson Co.	Bogs, boggy sphagnous clearings, mafic fens and		G3	S2		
N N N Nome Nom						Open, dry often rocky, sandy banks and slopes. Open,					
Image:	х	-		Western wallflower	Alleghany, Bath Cos.			G5T5	S 2	S1	
X X Long output Inclusion Risk (Consequence) Description Risk (Consequence) Image of the set o	_	x	Fleischmannia incarnata	Pink thoroughwort	Southwest VA.	Mesic to dry open forests. Calcareous and mafic		G5	S2	S3	Companyant Eventuation in company
N N Partial marchine Conjugation of marchine<	- V	v		-	Pade Carlo Cillo Page Sant Car				61		Synonym: Eupatorium incarnatum.
A Control Cont	х	х	Eurybia radula	Low rough aster		places of various soil types.		GS	81	54	Synonym: Aster radula.
N N </td <td>-</td> <td>х</td> <td>Eurybia surculosa</td> <td></td> <td>Lee, Pulaski, Scott Cos.</td> <td>mountains. Sandy soils.</td> <td></td> <td>G4G5</td> <td>S1</td> <td></td> <td>Synonym: Aster surculosus.</td>	-	х	Eurybia surculosa		Lee, Pulaski, Scott Cos.	mountains. Sandy soils.		G4G5	S1		Synonym: Aster surculosus.
Image: Simplify Simpli	х	х						G5T5	S 2	S1	Synonym: Eupatorium maculatum.
X <i>Page and service in the page and se</i>	_	x		Hairy fimbry				G5T5?	S1	SNR	
Note Note Notes High decision functions Notes Notes<	x	x		Woodland strawberry	Bland Highland Washington Wythe Smyth Cos	Dry rocky woodlands, boulder fields, clearings		G5T5	\$22	SNA	
NNNGenetand laterialShare had pairedShare had paired <t< td=""><td>~</td><td></td><td></td><td></td><td></td><td></td><td></td><td></td><td></td><td></td><td></td></t<>	~										
A No Operation of the Net Height Appen Co. Operatheight Appen Co. Operatheight Appen	x		Gentiana linearis	Narrow-leaf gentian		Open grassy areas, wet woods, and meadows.		G4G5		S2	
A C Constraint information matrix matrix masses D Constraint matrix matr	-	х	Gentianopsis crinita		Bland, Montgomery Cos.			G5	S1	S1	
X Z Demonskeption Vision production Relating machany Learning management Constrained machany Set of the set of t	х	1	Geranium robertianum	Herb Robert	Highland, Page Cos.			G5	S 3	S2	
XXVOperator and/or 	Х	_	Geum aleppicum		Rockingham Co.			G5	SH	S1	
NNNNOrganity evaluationImages and evaluationImages and eval	х	х	Glyceria acutiflora	-	Ridge and Valley; Blue Ridge; Frederick Co. to Wythe Cos.	Depression ponds.		G5	S 3	S2	
X - Paradographic Campy events with Highdan Co. Dyf dids, clearing, pastures, borders of woods. - G S Songerty Computation mecanitis. X X Goaphera reports Diversame and the second metal second meta	х	х			Grayson, Highland Cos.	-		G5T5	S1	S2	
$ $ (a) (b)	x		Pseudognaphalium		Highland Co			G5	<u>\$1</u>	\$2	
XXSGunplation dignomeLow CalveedGrayon, Tiggland, Tage, Rockingham Co.parring, start place, High equations.pGSSSSPXGoodpera rependPoor fullewalkRege and Valley, Blue Ridge, Rockingham Co to Wis Co.Cos and henrick forsits, soully in mossy substrate.pGSS </td <td></td> <td>-</td> <td></td> <td></td> <td></td> <td></td> <td></td> <td></td> <td></td> <td></td> <td>Synonym: Gnaphalium macounii.</td>		-									Synonym: Gnaphalium macounii.
NXConstructionplantam (cx ,	х	х	Gnaphalium uliginosum			clearings, waste places. High elevations.		G5	S1	S4	
-1 X Instance <t< td=""><td>х</td><td>х</td><td>Goodyera repens</td><td>plantain</td><td></td><td></td><td></td><td>G5</td><td>S2?</td><td>S1S2</td><td></td></t<>	х	х	Goodyera repens	plantain				G5	S2?	S1S2	
X X Helanthulaviagiant Snooth sunflowed Ridge and Valley: Wythe Co. north to Sheanndanch. Derivings, root houss, can word, sourcess, open woods, over limistone Image and the standard and the	-	х	Hasteola suaveolens		Giles, Montgomery, Pulaski Cos.	Riverbanks, wet meadows.		G4	S 2	\$3	
AXHeuchera hinging hundingPurple alumnodRidge and Valley, Blue Ridge.Rocky woods, outcrops, open woods over limestone.Image for the standard and the sta	х	х		ŕ		Dry open forests, rocky woodlands, barrens,					
a b a λ Heucheral longifloraLong-flowered alumootFar southwest VA.Upland woods, hillsides, shales, rich woods on lineetone substrate; open or shaded areas. $ G4$ $S4$ $S2$ C λ k Heucherit's spicata c cested coralrootRidge and Valley; Blue Ridge.Rocky woods, wooding strame mangins. $ G3$ $S1$ C C λ k Heastrylis contractaMountain heartedWashington, Co; Cumberland Plateau, TN; Blue RidgeMeisic cove forests. Acidis substrates. $ G3$ $S1$ $ C$ z k Heastrylis contractaMountain heartedPiedmont and Coastal Plateau, TN; Blue Ridge $C_{\rm rescine corran, traines, stramabals, bog edges,seepage awarps. G3S1 S_{\rm rescine corran, traines, stramabals, bog edges,seepage awarps. G465S2S4S_{\rm rescine corran, traines, stramabals, bog edges,seepage awarps. G465S2S4S_{\rm rescine corran, traines, stramabals, bog edges,seepage awarps. G465S2S4S_{\rm rescine corran, traines, stranabals, bog edges,seepage awarps. G465S2S4S_{\rm rescine corran, traines, stranabals, bog edges,seepage awarps. G465S2S4SSXhhhhhhhhhhh$			-				-				Synonym: Heuchera americana var.
											hispida.
X ypicate Created contration Ridge and Value's Blue Redge. Circummental, or calcareous soils. ⁻¹ C.S S.S S.I - X Hexastylis contracta Mountain hearlieal Winsigno Co: Cumberland Plateau, TN; Blue Ridge Mesic core forests. Acidic substrates. G.G.S S.S S.I Synonym: Hexastylis shuttleworth Hexastylis lewisi Lewis's hearlead Piedmont and Coastal Plain. Sepage swamps. G.G.S S.S S.S Synonym: Hexastylis shuttleworth X Houstonia canadensis Canada blaets Giles, Lee, Pulaski, Scott, Washington, Sinyth, Page Co. Noodalands, openings, nccky woods, hillidids of G4G5 S.S S.S Synonym: Hexastylis shuttleworth X Huperzia appressa Applachian fir clubmoss Mit Rogers, Grayson Co.; Washington, Sinyth, Page Co. Damp or mossy nocks, barrens, seposed outcops, barrens, seposed outcops, barrens, seposed outcops, barrens, seposed outcops, barrens, Stand blaets G4G5 S.S S.S Synonym: Hexastylis chubianco X Hypericum fraseri Faser's marsh St. Mit Rogers, Grayson Co.; Washington Co.; W	-	Х			Far southwest VA.	limestone substrate; open or shaded areas.		G4	S4	S2	
Image: Contraction Moduman meaning Mins, NC. Mess over forests. Acids substrates. Image: Contraction Con	х	х		Crested coralroot				G5	\$3	S1	
- Hexastylis levisii Lewis's heartleaf Piedmont and Coastal Plain. Upland woods, ravines, streambanks, bog edges, seepage wamps. - G3 S3 - Symonym: Hexastylis shuttleworth seepage wamps. - X Houstonia canadensis Canada bluets Giles, Lee, Pulaski, Scott, Washington, Wise, Wythe Cos Woodlands, openings, rocky woods, hillsides of calcaroous substrates. - G4G5 S2 S4 X Huperzia appressa Applalchian fr Wr. Rogers, Grayson Co.; Washington, Smyth, Page Cos. Damp or mossy rocks, barrens, exposed outcrops, or alog banks of small streams at high elevations. - G4G5 S2 S4 Symonym: Huperzia applalchiane for alog banks of small streams at high elevations. - G4G5 S2 S4 Symonym: Huperzia applalchiane for alog banks of small streams at high elevations. - G4G5 S2 S4 Symonym: Huperzia applalchiane for alog banks of small streams at high elevations. - G4G5 S2 S4 Symonym: Huperzia applalchiane for alog banks of small streams at high elevations. - G5 S2 S4 Symonym: Friadenum frazeri. X Hypericum firsterif Fass's marsh St. John's-wort Alleghany Co north to Highland Co. Giles Co. Bogs, seeps, swamps, depressin ponds. - G5 <td>_</td> <td>х</td> <td>Hexastylis contracta</td> <td>Mountain heartleaf</td> <td></td> <td>Mesic cove forests. Acidic substrates.</td> <td></td> <td>G3</td> <td>S1</td> <td> </td> <td></td>	_	х	Hexastylis contracta	Mountain heartleaf		Mesic cove forests. Acidic substrates.		G3	S1		
Image: Control of the control of th			Hexastvlis lewisii	Lewis's heartleaf			-	G3	\$3	1	с. <i>п</i> . н. н. н. н.
- X Industroit a canda abutes Clina abutes Clina bites	-	- v								64	Synonym: Hexastylis shuttleworthii.
X Huperica appressa Appalachian fir clubmoss Mt Rogers, Grayson Co.; Washington, Smyth, Page Co. sheltered ledges, cold woods, bare mountains, seeps or along banks of small streams at high elevations. Image: Cold Stream Streams StreamsTreams Streams Streams Streams Streams Streams Streams Streams St	-	Ă	nousionia canadensis	canada biúets	Giles, Lee, Pulaski, Scott, washington, wise, wythe Cos.	calcareous substrates.		6465	52	54	
X Image: A sector of a long banks of small streams at nigh elevations. C C Synonym: HuperPaid appaid and and appaid appaid and and appaid and and appaid appaid and and appaid appaid and appaid appaid and and appaid appaid appaid appaid appaid appaid appaid appaid and appaid	x	x	Huperzia appressa		Mt Rogers, Grayson Co.; Washington, Smyth, Page Cos.	sheltered ledges, cold woods, bare mountains, seeps		G4G5	S 2		Companying The second second
X - Hypericum boreate wort wort Rockbridge Co. to Rockingtam Cos. Damp peat, sand, shallow water. - GS S2 S4 X X Hypericum fraseri Fraseri smarks IL, John's-wort Alleghany Co north to Highland Co; Giles Co. Bogs, seeps, swamps, depression ponds. - G5 S2 S4 Synonym: Triadenum fraseri. - X Hypericum drummondi Dummond's St. John's-wort Lee, Smyth, Washington Cos. Dry fields, woods, roadsides, barrens. - G5 S4 S1 X Hypericum flipticum Plee S1 John's-wort Alleghany Mountain, Highland Co. Damp sandy or gravelly shores, wet places. - G55 SH S4 X Hypericum mitchellinum Blue Ridge S1 John's-wort Blue Ridge, Ridge & Valley. Grassy blads, forest seepages. Moderate to high elevations. - G3 S3 S1 X Itianna remota Kainkakee globe- mallow Alleghany, Boteourt, Rockbridge, Bedford Cos. Open, disturbed riverbanks and roadsides. - G5 S1? - - X Itianna remota Kainakkee globe- mallow Alleghany, Boteourt, Rockbridge, Bedford Cos. Gravely shoals in streams. Slow wa					Particida Carta Particida - C						Synonym: Huperzia appalachiana.
X X Hypericum/fraserin John's-wort Alleghany Co north to Highland Co; Glies Co. Bogs, seeps, swamps, depression ponds.		-	Hypericum boreale	wort		Damp peat, sand, snallow water.					
- X Hypericum drammondi John's-wort Lee, Smyth, Washington Cos. Dry heids, woods, roadsides, barrens. G5 S3 S1 X Hypericum ellipticum Pale S1, John's-wort Alleghany Mountain, Highland Co. Damp sandy or gravelly shores, wet places.	Х	Х	Hypericum fraseri	John's-wort	Alleghany Co north to Highland Co; Giles Co.	Bogs, seeps, swamps, depression ponds.		G5	S 2	S4	Synonym: Triadenum fraseri.
X Image: A state of the	-	х	Hypericum drummondii		Lee, Smyth, Washington Cos.	Dry fields, woods, roadsides, barrens.		G5	S 3	S1	
X X Pypercum mitchelianum wort Bue Ridge, Ridge & Valley. elevations.	Х		Hypericum ellipticum	Pale St. John's-wort	Alleghany Mountain, Highland Co.			G5	SH	S4	
X X Itanina remota mallow Atlegnany, Boreourt, Rockondge, Bediord Cos. Open, disturbed riverbanks and rodastides. G1Q S1 X Isoetes lacustris Lake quillwort Passage Creek, Shenandoah Co. Gravely shoals in streams. Slow water. G5 S1? X Isoetes virginica Virginia quillwort Augusta Co. Summer-dry sinkhole ponds, seasonally wet upland depressions, and small, wet-weather drains, especially in moss hummocks. E G1 S1	х	х	Hypericum mitchellianum	wort	Blue Ridge, Ridge & Valley.			G3	S 3	S1	
X	х	х	Iliamna remota		Alleghany, Botetourt, Rockbridge, Bedford Cos.	Open, disturbed riverbanks and roadsides.		G1Q	S1		
X	Х	_	Isoetes lacustris		Passage Creek, Shenandoah Co.			G5	S1?		
	x	-	Isoetes virginica	Virginia quillwort	-	depressions, and small, wet-weather drains,	Е	Gl	S1		
	_	х	Juncus articulatus	Jointed rush		Wet meadows, seeps, gravel bars and shores.		G5	\$1\$2	S2	

GW	J	Species Name	Common Name	Range on or near GWJNFs	Habitat - Detail	VA State Status	GRank	VA SRank	WV SRank	Comments
	х		Small-head rush Narrow-panicled	Ridge and Valley.	Calcareous fens and seeps. Muddy, or wet places such as bogs and seeps. High		G5	S2		
х	Х	Juncus brevicaudatus	rush	Ridge and Valley.	elevations.		G5	S2	S4	
х	х	Juniperus communis var. depressa	Ground juniper	Bath, Grayson, Highland, Rockingham Cos.	Old fields, rock outcrops. Dry soils.		G5T5	S1	S2	Synonym: Juniperus communis.
Х	-	Lachnanthes caroliniana	Redroot	Augusta Co.	Peaty shores of natural ponds. Cove forests. Gentle slopes in open deciduous		G4	SH		
- X	Х	Leucothoe fontanesiana		Bland, Lee, Scott Cos. Hardy, Pochahontos Cos, WV.	hardwoods.		G5 G5	S1S2	 \$2	
х	х	Linum lewisii Linum sulcatum	Prairie flax Grooved yellow flax	Ridge and Valley, Blue Ridge; Lee, Russell, Pulaski Cos. to	Prairies, calcareous rocky banks. Shale barrens, dry rocky woodlands, clearings.		G5	\$3	S1	
x	х	Liparis loeselii	Bog twayblade	Warren Co. Ridge and Valley, Blue Ridge; Dismal Ck, Giles Co.	Damp or wet woods, bogs, fens, seeps, swamps, wet		G5	\$2	\$3	
					meadows of calcareous substrate.					
х	х	Lithospermum latifolium Lithospermum	American gromwell Virginia false-	Ridge and Valley; Blue Ridge.	Mesic to dry forests of calcareous substrate.		G4	S3	S4	Synonym: Onosmodium
х	х	virginianum	gromwell	Ridge and Valley; Blue Ridge; Roanoke Co. to Augusta Co.			G4	S2		virginianum.
х	-	Lonicera canadensis	American fly- honeysuckle	Highland, Page, Rockbridge, Shenandoah Cos	Moist northern hardwoods and bogs at high elevations, seeps and dry or moist, swamps.		G5	\$3	S2	
х	x	Lycopodiella inundata	Northern Bog clubmossb	Bath, Giles, Highland, Rockingham Cos. to Rockbridge Cos.	Damp peaty or sandy shores, bogs, seeps, swamps, pond edges.		G5	S1	S2?	
х	-	Lycopodiella margueritae	Marguerite's clubmoss	Bath Co.	Seasonally moist soils, wet acidic ditches, borrow pits.		G2	NA		
Х	-	Lysimachia radicans	Trailing loosestrife	Augusta Co.	Wet woods, bottomlands, swamps.		G4G5	SH		
X -	X	Lythrum alatum Magnolia macrophylla	Winged loosestrife Bigleaf magnolia	Augusta, Rockbridge, Warren, Washington Cos. Lee Co.	Calcareous fens, swamps, meadows, prairies, ditches. Mesic, calcareous forests.		G5 G5	S2 S1	S2 SNR	
х	х	Maianthemum stellatum	Stary Solomon's plume	Ridge and Valley; Russell Co. to Frederick, Warren Cos.	Riverside sand and rockbars, fens, seepage swamps, floodplane forests.		G5	S 2	S2	
х	x	Melica nitens	Three-flower Melic	Ridge and Valley.	Rocky woods, bluffs, dry clearings. Calcareous		G5	S1S2	S1	
	х	Micranthes careyana	Grass Carey's saxifrage	Scott Co.	substrates. Sheltered seeps on rock faces.		G3	S1	S3	Synonym: Saxifraga careyana.
	x	Micranthes caroliniana	Carolina saxifrage	Blue Ridge, Ridge & Valley, S of New R. Ridge and Valley, Blue Ridge; Botetourt Co. to Warren	Moist, shaded rocks and cliffs. Forested seeps, seepage swamps. Calcareous mafic		G3	S3	S1	
X X	X X	Micranthes pensylvanica Minuartia groenlandica	Swamp saxifrage Mountain sandwort	Cos.; Grayson, Giles Cos. Spy Rock, Nelson Co.; Lee Co.	substrates. Granitic ledges, gravel. High elevations.		G5 G5	S3S4 S1	S2 S1	Synonym: Saxifraga pensylvanica.
		0			Rocky woodlands, barrens, bogs, fens, seeps,					
х	х	Muhlenbergia glomerata	Marsh muhly	Augusta, Grayson, Page, Rockbridge Cos.	marshes, wet meadows. Mafic and ultramafic substrates.		G5	S 2	SNR	
х	-	Oryzopsis asperifolia	Rough-leaved ricegrass	Rockingham Co.	High elevation pine oak heathlands, sandy clearings.		G5	S1	S1	
v		Osmundastrum	Glandular cinnamon	Dire Didee Deer Co	A range of wet habitats from swamps and bogs to		C 5TP	61	CNID	Synonym: Osmunda cinnamomea
х	-	cinnamomeum var. glandulosum	fern	Blue Ridge; Page Co.	high elevation hardwood forests.		G5T?	S1	SNR	var. glandulosa.
	Х	Osmunda x ruggii		Single occurrence, Dicks Ck watershed, Craig Co.	Mesic, forested mountainside ravine. Swamps, ponds, ditches, marshes, pools, depression		GNR	SNR	<u> </u>	
х	-	Panicum hemitomon	Maidencane	Augusta Co.	ponds. Neutral to basic thinly wooded gravely seeps, wet,		G5?	S2		
х	x	Parnassia grandifolia	Large-leaved grass- of-parnassus	Augusta Co., Montgomery Co.	calcareous soil, fens, bogs, meadows, bases of dripping cliffs.		G3	S2	S1	
X X	X X	Paronychia virginica var. virginica Patis racemosa	Yellow nailwort Black-seed ricegrass	Alleghany, Botetourt, Giles, Wythe Cos. Ridge and Valley, Blue Ridge.	Rocky places, crevices and ledges, shale barrensand cliffs of calcareous substrates. Rich cove forests.		G4T1Q G5	S1 S4	\$1 \$2	Synonym: Oryzopsis racemosa.
x	-	Penstemon hirsutus	Hairy beardtoungue	Frederick Co.	Dry rocky woods, clearings, fields of calcareous		G4	\$3	S4	
	х	Phacelia fimbriata	Fringed scorpion-	Grayson, Smyth, Washington Cos.	substrates. Norther hardwoods, cove, alluvial forests.		G4	S2		
-		<i>v</i>	weed		Mesic woodlands, hardwood forests of calcareous					
х	х	Phlox amplifolia	Large-leaf phlox	Ridge and Valley; Alleghany Co. Ridge and Valley, Blue Ridge; Giles Co. north to Augusta	substrates. Meadows, rocky shores, marshes of calcareous		G3G5	S2		
Х	х	Poa palustris	Fowl bluegrass	Co.	substrate.		G5	S1S2	S4	
х	х	Poa saltuensis	Drooping bluegrass	Augusta, Highland, Rockbridge Cos.	Open woods, thickets, recent clearings; northern hardwoods. > 4000'.		G5	S 2	S1	
х	х	Polanisia dodecandra var. dodecandra	Common clammy- weed	Alleghany, Botetourt, Amherst Cos.	Sandy, or gravelly places, especially along the James R.		G5T5?	S2	SNA	Synonym: Polanisia dodecandra.
х	-		Oakes pondweed	Augusta, Rockingham Cos.	Shallow, acidic water along the edges of sinkhole ponds.		G4	S2	SH	
	х	Prenanthes roanensis	Roan Mountain	Mt Rogers & Whitetop Mtn.	Grassy balds, open high elevation forests and		G3	\$3		
-	х	Prosartes maculata	rattlesnake-root Spotted mandarin	Smyth, Tazwell Cos., southwest to Lee Co.	outcrops. Rich, mesic cove and slope forests, often over		G3G4	S3	S1	
-		Prunus alleghaniensis	-		calcareous substrates. Clacareous and mafic substrates. Dry uplands,					
х	х	var. alleghaniensis	Alleghany sloe	Ridge and Valley, Blue Ridge; Pulaski Co. to Warren Co. Ridge and Valley, Blue Ridge; Montgomery Co. to Warren	thickets, borders of woods, barrens, rocky woods.		G4T4	S3	S 3	Synonym: Prunus alleghaniensis.
X	х	Prunus nigra	Canada plum	Co.	Borders of woods, fencerows, old fields.		G4G5	S1?		
x x	- X		Greenish pyrola	Page Co. Tazwell Co. to Shenandoah Cos.	Dry, coniferous woods. Dry to moist woods, northern red oak and spruce		G5 G5	SH S2	SH S4	
	л	Pyrola elliptica	Shinleaf White water		forests.					
х	-	Ranunculus trichophyllus	crowfoot	Hardy Co, WV.	Fresh to brackish waters.		G5	SNR	SH	
	х	Rhododendron arborescens	Sweet azalea	Giles, Grayson Cos; Guest River Gorge, Wise Co.	Rocky forests, outcrops, banks of rivers, high gradient streams.		G4G5	\$2	S4	
	х	Rhododendron cumberlandense	Cumberland azalea	Southern Ridge and Valley.	Montane woodlands, balds, moist exposed slopes, rock outcrops.		G4?	\$3	SNR	
X X	_		Wild black currant Bristly black currant	Rockbridge, Shenandoah Cos. Pocahantos Co, WV.	Stream banks, swamps, calcareous marshes. Cold woods, swamps.		G5 G5	S1	S4 S2	
x	x	Rosa setigera	Climbing prairie rose	Ridge and Valley; Amherst, Highland, Lee, Montgomery,	Open woods, clearings, pastures, fields.		G5	S1	\$3 \$3	
х	-	Rubus idaeus var.	Redraspberry	Scott, Warren Cos. Ridge and Valley, Blue Ridge; Bath Co to Page Co.	Rocky woods, boulderfields, woodland edges,		G5T5	S2	S4	
	- v	strigosus Rudbeckia triloba var.	Pinnate-lobed		clearings.					
-	х	pinnatiloba	coneflower	Giles, Montgomery, Smyth, Wise Cos.	Dry calcareous soil of open woods and roadsides. Dry forests, rocky woodlands, barrens. Calcareous		G5T3	S1	<u> </u>	
х	х	Ruellia purshiana	Pursh's wild-petunia	Ridge and Valley, Blue Ridge; Lee Co to Frederick Co.	and mafic substrates.		G3	S3	\vdash	
х	х	Sabatia campanulata	Slender marsh-pink	Augusta, Grayson Cos.	Bogs, seeps, fens, depression ponds, power line strips, damp sands.	_	G5	S 2		
	х	Sagittaria calycina	Long-lobed arrowhead	Lee Co.	Mud flats, ponds, seasonally wet pools.		G5	S1	S2	Synonym: Sagittaria calycina var calycina.
х	х	Sagittaria rigida	Sessile-fruited arrowhead	Augusta, Frederick, Giles, Nelson, Page, Pulaski, Rockbridge Cos.	Natural, montane ponds, meadows.		G5	S1	SNA	
								1	1 ·	
х	х	Sanicula trifoliata	Large-fruited sanicle		Rich cove and slope forests, northern hardwood forests, dry-mesic oak-hickory forests.		G4	S4	S5	

GW	J	Species Name	Common Name	Range on or near GWJNFs	Habitat - Detail	VA State Status	GRank	VA SRank	WV SRank	Comments
х	-	Schizachne purpurascens	Purple oat grass	Highland Co.	Northern hardwood forests, Spruce-Fir forests, old fields, clearings.		G5	S 1	S1	
х	-	Schoenoplectus subterminalis	Water bulrush	Augusta Co.	Acid waters, sinkhole ponds, quaking bogs, peaty shores.		G4G5	S1S2		
х	-	Schoenoplectus torreyi	Torrey's bulrush	Augusta, Rockingham Cos.	Shallow water in peaty soils of Shenandoah Valley sinkhole ponds.	_	G5?	S1	S1	
х	x	Scutellaria ovata ssp. rugosa	Heart-leaf skullcap	Ridge and Valley; Giles, Montgomery Cos to Bath, Rockbridge Cos; Ridge and Valley in WV.	Calcareous woodlands, barrens; Shale, metabasalt substrates.		G5THQ	SNA	SNR	Synonym: Scutellaria ovata ssp. pseudoarguta.
х	х	Scutellaria leonardii	Small skullcap	Ridge and Valley; Frederick Co south to Lee Co.	Barrens, outcrops, grass balds at high elevations. Mafic to felsic substrates.	_	G4T4	S4	S2	Synonym: Scutellaria parvula.
х	х	Sibbaldia tridentata	Three-toothed cinquefoil	Grayson, Page, Rockingham, Smyth, Washington Cos.	High elevation barrens, outcrops and grassy balds.		G5	S2	S2	Synonym: Sibbaldiopsis tridentata.
Х	Х	Sida hermaphrodita	Virginia mallow	Ridge & Valley, James R watersheds.	Riverbank glades with loose rock or sandy soil.		G3	S1	S3	
-	х	Silene rotundifolia	Round-leaf catchfly	Dickenson, Lee, Wise Cos.	Shaded banks, exposed cliffs, rocky ledges and slopes, sandstone cliffs, talus.		G4	S2	S1	
Х	_	Solidago rupestris	Riverbank goldenrod	Page Co.	Rocky riverbanks, openings, cliffs, prairies.		G4?	S1		
х	-	Solidago randii	Rand's goldenrod	Blue Ridge; Warren Co. to Amherst Co.	Primarily over mafic rock. High elevation cliffs, barrens.		G4	S2S3	S1	Synonym: Solidago simplex var. randii.
х	х	Solidago rigida var. rigida	Stiff goldenrod	Ridge and Valley.	Dry rocky woods, barrens, outcrops, clearings, fields with prairie affinities.		G5T5	S2	S1	Synonym: Oligoneuron rigidum.
х	х	Solidago uliginosa var. uliginosa	Bog goldenrod	Grayson, Highland Cos.	Bogs meadows, fens, glades.	_	G4G5T4T5	S2	S4	Synonym: Solidago uliginosa.
х	х	Sparganium emersum	Narrow-leaf burreed	Bath, Frederick, Giles, Highland, Russell, Washington Cos.	Bogs, beaver wetlands, calcareous marshes. ≥2500'.		G5	S1		Synonym: Sparganium chlorocarpum.
х	х	Spartina pectinata	Freshwater cordgrass	Augusta, Bland, Dickenson, Giles, Rockbridge, Wise, Wythe Cos.	Rocky riverbanks, wet meadows, wet open streambanks, swamps, calcareous fens.	_	G5	S2	S4	
х	х	Spermacoce glabra	False smooth buttonweed	Bedford, Botetourt Cos.	Rocky river shores.		G4G5	S1	S1	
х	х	Spiranthes lucida	Shining ladies'- tresses	Ridge and Valley; Washington Co north to Frederick Co.	Calcareous fens and seeps, moist banks, damp meadows.		G5	S 1	S1S2	
x	x	Spiranthes ochroleuca	Yellow nodding ladies'-tresses	Ridge and Valley, Blue Ridge; Warren Co south to Scott Co.	Bogs, meadows, swamps, marshes, wet woods, edge of lakes and streams, peaty and gravelly soil in open barrens, on seepages slopes, forests clearings, meadows. High elevations.		G4	S2	S5	
х	х	Sporobolus neglectus	Small dropseed	Ridge and Valley, Blue Ridge; Lee Co north to Page Co.	Dry, sterile or sandy soil, mostly open areas. Limestone barrens, cliffs and rocky fields.		G5	S2	SNR	
	Х	Stylophorum diphyllum	Celandine poppy	Ridge and Valley; Roanoke Co south to Lee Co.	Rich woods, often calcareous, cove forests.		G5	S2	S4	
х	х	Symphoricarpos albus	Common snowberry	Russell Co north to Shenandoah Co	Calcareous ledges, barrens and gravels. Rocky woods and fields.		G5T5	S1	S2	
x	x	Symphyotrichum x schistosum	Millboro aster	Ridge and Valley. James R drainage, Cowpasture R. Widespread. Occupies all major hydrographic subdivisions of Potomac drainage, except those on lower Piedmont and Coastal Plain. Avoids the Blue Ridge, to which it has ready access.	Shale barrens.	_	GNA	SNA		Synonym: Aster schistosus.
-	х	Synandra hispidula	Gyandotte beauty	Far southwest VA, north to Tazewell Co.	Rich mesic wooded slopes, limestone. Requires permanently moist soil over siltstone, sandstone.		G4	S2	S2	
х	х	Taenidia montana	Mountain pimpernel	Ridge and Valley, Blue Ridge; Craig, Roanoke, Bedford Cos north to Frederick Co.	Dry woodlands, barrens, outcrops. Open rocky forests. Shale and calcareous sandstone.		G3	S 3	S 3	
х	-	Triantha racemosa	Coastal false asphodel	Augusta Co.	Wet sand, clay, bogs.		G5	SH		Synonym: Tofieldia racemosa.
х	x	Trichostema setaceum	Narrow-leaf blue curls	Washington, Rockbridge, Bath, Page, Shenandoah, Warren Cos.	Sandstone barrens and outcrops.		G5	S2	S2	
х	-	Trillium pusillum var. moniticulum	Virginia least trillium	Great North Mtn & Shenandoah Mtn, VA and WV.	Open oak woodlands in well-drained soil and margins of thickets.		G3T2	S2	S1	
х	х	Triphora trianthophora ssp. Trianthophora	Nodding pogonia	Washington, Grayson Cos north to Rockingham Co.	Damp rich woods, often on rotten logs.		G3G4T3T4	S1	S2	
Х	Х	Vaccinium macrocarpon	Cranberry	Augusta, Giles, Grayson Cos.	Open bogs and ponds. Mostly high elevations.		G4	S2	S2	
Х		Verbena scabra	Rough vervain	Rockingham Co north to Shenandoah Co.	Swamps, rich low woods and shores.		G5	S2	S1	
Х	Х	Veronica scutellata	Marsh speedwell	Augusta, Bath, Grayson Cos.	Bogs, fens, seeps. Calcareous substrates.		G5	S1	S2	
X X	x x	Viburnum lentago Vicia americana var.	Nannyberry American purple	Augusta, Giles, Highland, Page Cos. Ridge and Valley, Blue Ridge; Washington Co north to	Banks of streams, seeps, old fields. Dry shale woodlands, forest edges, clearings, prairies.		G5 G5T5	S1 S1S2	S1S2 S4	
~	x	americana Viola walteri var. walteri	vetch Prostrate blue violet	Rockingham Co.	Dry woods, rocky ledges, slopes. Calcareous		G4G5TNR	\$132 \$2	SNR	
- x	х			Botetourt Co south to Russell Co.	substrates. Acid bogs, swamps, wooded bottoms, sinkhole and		G5 G5	52 85	SNR	
Х	х	Woodwardia virginica	Virginia chain fern	Botetourt, Augusta, Rockingham Cos.	depression ponds.		ωs	55	SNK	

Documentation of Threatened, Endangered or Sensitive Species Occurrences for (PROJECT NAME) Coding for Occurrence Analysis Results (OAR) for 199 species

Forest updated November 26, 2018 (based on Region 8 sensitive species list effective March 15, 2018)

AR	GW	J	Species Name	Common Name	Range on or near GWJNFs	Habitat - Detail	TES	GRank	VA SRank	WV SRan
					VERTEBRAT	E				
			I		Fish		-			-
	-	Х	Ammocrypta clara	Western sand darter	Clinch R, Powell R	Aquatic-rivers.	S	G3	S1	-
	-	х	Chrosomus cumberlandensis	Blackside dace	Upper Cumberland R, Upper Powell R, Poor Fk Cumberland R, Clinch R drainage - Staunton Ck McGhee Ck	Aquatic-streams.	Т	G2	S1	S3 (KY
	-	Х	Erimonax monachus	Spotfin chub	Lower N Fk Holston R	Aquatic-streams.	Т	G2	S1	-
	-	Х	Erimystax cahni	Slender chub	Two sites - Powell R, Lee Co	Aquatic-rivers.	Т	G1	S1	-
	-	Х	Erimystax insignis	Blotched chub	Clinch-Powell system, S Fk Holston R	Aquatic-streams/rivers.	S	G4	S3	-
	-	Х	Etheostoma acuticeps	Sharphead darter	S and Middle Fk Holston R	Aquatic-rivers.	S	G3	S1	-
	-	Х	Etheostoma cinereum	Ashy Darter	Upper Clinch R, Guest R gorge	Aquatic-rivers.	S	G2G3	S1	-
	-	Х	Etheostoma osburni	Candy darter	Big Stony Ck, Dismal Creek, Cripple Creek (New R watershed)	Aquatic-streams.	E	G3	S1	S2
	-	Х	Etheostoma percnurum	Duskytail darter	Copper Ck, Clinch R	Aquatic-rivers.	E	G1	S1	-
	-	Х	Etheostoma denoncourti	Golden darter	Four sites Clinch R, lower Copper Ck.	Aquatic-rivers. Formerly: Tippecanoe darter, Etheostoma tippecanoe.	S	G3G4	S1	S2
	-	Х	Etheostoma vulneratum	Wounded darter	N & S Fk Holston R, Clinch R, Powell R.	Aquatic-Rivers.	S	G3	S2S3	-
		х		Manufala harah haran	M, N Fk Holston R, Copper Ck, Indian Ck,	· •	s	G3G4	S2	S1
	-		Icthyomyzon greeleyi	Mountain brook lamprey	Clinch R, Powell R	Aquatic-rivers.				
	-	Х	Notropis ariommus	Popeye shiner	N Fk Holston R, Clinch R, Powell R	Aquatic-rivers.	S	G3	S2S3	S2
	х	х	Notropis semperasper	Roughhead shiner	Upper James R watershed above Buchanan (Cowpasture R, Jackson R, Craig Ck)	Aquatic-rivers.	s	G2G3	S2S3	-
	-	Х	Noturus flavipinnis	Yellowfin madtom	Lower & Mid reaches of Copper Ck, Powell R	Aquatic-streams.	Т	G1	S1	-
	х	X	Noturus gilberti	Orangefin madtom	S Fk Roanoke R watershed, Roanoke R above Salem, Craig Ck, Johns Ck, Cowpasture R	Aquatic-streams.	s	G2	\$1 \$2	-
	-	Х	Percina burtoni	Blotchside logperch	N Fk Holston R, Clinch R, Copper Ck, Little R	Aquatic-rivers.	S	G2G3	S1	-
	-	Х	Percina rex	Roanoke logperch	Upper Roanoke R watershed	Aquatic-rivers.	Е	G1G2	S1S2	-
	-	х	Percina williamsi	Sickle darter	S & N Fk Holston R above Saltville, Clinch R - lower Copper Ck.	Aquatic-rivers. Formerly: Percina macrocephala.	S	G2	S1S2	S2
	-	Х	Phenacobius teretulus	Kanawha minnow	Upper New R watershed	Aquatic-streams.	S	G3G4	S2S3	S1
					Amphibian					
	-	x	Aneides aeneus	Green colomondor	Bland, Dickenson (Skegg Boulderfield), Lee, Russell, Scott, Tazewell, Washington, Wise, Wythe Cos VA; Greenbrier, Monroe, Pendleton Cos WV	Damp (not wet) crevices in shaded rock outcrops and ledges; beneath loose bark; in cracks of standing or fallen trees; in or under logs on ground.	S	G3G4	S 3	S3
	-	х	Cryptobranchus alleganiensis	Hellbender	N & S Fk Holston (Whitetop Laurel), Clinch R, Copper Ck, Powell R.	Aquatic-rivers, streams.	s	G3G4	S2S3	S2
	-	х	Desmognathus organi	Northern pygmy salamander		Spruce-fir forests and adjacent northern hardwoods, >3600'	S	G3	S2	-
	-	х	Plethodon hubrichti	Peaks of Otter salamander	Peaks of Otter, Apple Orchard Mtn	Mixed oak, late successional with loose rocks and logs, >1800'.	s	G2	S2	-
	х	-	Plethodon punctatus	Cow Knob salamander	Shenandoah Mtn, VA & WV	Mixed oak, late successional with loose rocks and logs, >2500'.	S	G3	S2	S1
	Х	-	Plethodon sherando	Big Levels salamander	Big Levels, Augusta Co	Forest and rocky talas slopes 1900' - 3580'.	S	G2	S2	-
	х	-	Plethodon virginia	Shenandoah Mountain salamander	Rockingham Co	Temperate forests between 3600' – 3900'.	s	G2G3	S2	SN
	-	Х	Plethodon welleri	Weller's salamander	Mt Rogers & Whitetop Mtn	Spruce-fir forests and adjacent northern hardwoods.	S	G3	S2	-
			1		Reptile	1				
	х	-	Clemmys guttata	Spotted turtle	Maple Flats, Augusta Co	Mostly unpolluted, shallow bodies of water with a soft bottom and aquatic vegetation; small marshes, marshy pastures, bogs, fens, woodland streams, swamps, small ponds, vernal pools, and lake margins.		G5	S4	S1
	x	-	Glyptemys insculpta		Page, Rockingham, Shenandoah Cos; N Shenandoah R watershed	Along permanent streams during much of year; in summer may roam widely overland; variety of terrestrial habitats adjacent to streams, including deciduous woods, cultivated fields, and woodland bogs, marshy fields and pastures. Overwinters in streams.	S	G3	S2	S3
	x	х	Pituophis melanoleucus		Historic records from Alleghany, Augusta, Botetourt, Craig, Rockingham Cos., VA: Monroe Co, WV. No current records known from GWJNF.	Xeric, pine-dominated or pine-oak woodland with open, low understory established on sandy soils; require forest openings, with level, well-drained sandy soils and little shrub cover as nesting/hibernation sites.	S	G4	S1?	SF
					Bird					
	-	x	Ammodramus henslowii	Henslow's Sparrow	Pulaski Co (Radford Arsenal). No nest records known on GWJNF.	Open fields, meadows with grass interspersed with weeds or shrubby vegetation, especially in damp or	s	G4	S1B	S31
						low-lying areas; unmowed hayfields.				I
					Mammal		I			т —
	-	-	Corynorhinus rafinesquii	Rafinesque's big-eared bat	Has not been found in VA but has occurred nearby in WV, KY, & TN. In 1978, a large nursery colony was found in Hancock Co., TN, very close to the VA-TN border. Only possible in Lee, Scott, Washington Co.	Caves in winter, large hollow trees summer, may also use cliff-lines, buildings, and bridges in summer. Not on VADCR-NHP "Rare Animal" list.	S	G3G4	-	S1

OAR	GW	J	Species Name	Common Name	Range on or near GWJNFs	Habitat - Detail	TES	GRank	VA SRank	WV SRank
	x	х	Corynorhinus townsendii virginianus	Virginia big-eared bat	Summer: VA - Tazewell Co (3 caves), Highland Co (1 cave); WV - Pendleton Co (4 caves); Winter: Highland, Rockingham, Bland, and Tazewell Cos (6 caves); Pendleton Co (6 caves). Largest VA population in Tazewell Co and largest WV population in Pendleton Co. Small numbers of bats (usually <10) in a few other widely scattered caves during summer months. Bath & Pulaski Co records are historic. Known winter population in Church Mtn Cave, North River RD, Rockingham county.	Resides in caves winter and summer. Short distance migrant (<40 miles) between winter and summer caves. Forages primarily on moths and foraging habitat is common (fields, forests, meadows, etc.). Forages within 6 miles of summer caves. USFWS Critical Habitat is 5 caves in WV (4 Pendleton Co and 1 Tucker Co). Closest Critical Habitat cave to GWJNF is ~3 miles in Pendleton Co, WV. OAR code of "2" used when project further than 6 miles from summer or winter occupied cave.	Е	G3G4T2	S1	S2
	-	х	Glaucomys sabrinus coloratus	Carolina northern flying squirrel	Mt Rogers & Whitetop area	Spruce-fir forests and adjacent northern hardwoods.	Е	G5T2	S1	-
	Х	-	Glaucomys sabrinus fuscus	Virginia northern flying squirrel	Laurel Fork area, Highland Co	Spruce forests and adjacent northern hardwoods.	S	G5T2	S1	S2
	-	х	Myotis grisescens	Gray bat	Ridge & Valley, Clinch R watershed; Russell Fk at Russell Fk/Pound R confluence.	Caves winter and summer, forages widely.	Е	G3	S1	-
	x	х	Myotis leibii	Eastern small-footed bat	Blue Ridge, Ridge & Valley, Cumberland Mtns	Hibernates in caves during winter, roosts in crevices of large rock outcrops, cliffs, and under large rocks in talus & boulder-fields during summer, plus similar man-made structures like rip-rap and bridges, forages widely in all forested and open habitat types over both ridges and valleys.	S	G1G3	82	S1
	x	x	Myotis septentrionalis	Northern long-eared bat	Blue Ridge, Ridge & Valley, Cumberland Mtns	Hibernates in crevices and cracks of cave walls during winter (sometimes mines & tunnels), difficult to find and rarely seen. During summer, forages widely and roosts singly or in colonies underneath bark, in cavities, or in crevices of both live and dead trees. Also may roost in structures like barns, sheds, & houses. Decline due to WNS.	Т	G1G2	S 3	S3
	Х	х	Myotis sodalis	Indiana bat	Blue Ridge, Ridge & Valley, Cumberland Mtns	Caves winter, upland hardwoods summer, forages widely along riparian areas and open woodlands.	Е	G2	S1	S1
	х	x	Perimyotis subflavus	Tricolored bat	Every county in VA, WV, KY	Caves in winter: Caves, trees, cliffs, barns during summer months. Decline due to WNS. Formally: Eastern pipistrelle.	S	G3	S1S3	
<u> </u>					INVERTEBRA					
<u> </u>					Snail (Mollusk, Class Gas Rock Camp Cave (1 mile from FS), McClung-	tropoda)				<u>г </u>
	х	-	Fontigens tartarea	Organ cavesnail	Zenith Cave (1.5 mile from FS), Monroe Co, WV; Greenbrier, Pocahontas, Randolph, Tucker Cos, WV; Bath, Highland Cos, VA	Caves. Obligate troglobite.	S	G2	S1S2	S2
	-	-	Gastrodonta fonticula	Appalachia bellytooth	No known records on GWJ. Scott and Wise Co records need to be verified.	Damp, wooded environments, particularly in deep piles of wet leaf litter and around rotting wood debris.	S	G3G4	SU	SNR
	Х	Х	Glyphyalinia raderi	Maryland glyph	Alleghany, Montgomery Cos	Calciphile, edge of seeps within leaf litter. May burrow.	S	G2	S1S2	S2
	х	-	Helicodiscus diadema	Shaggy coil	Alleghany Co	Calciphile; semi-open, calcium-rich environments, especially limestone rubble/talus and thinly wooded limestone hills.	s	G1	S1	-
	Х	х	Helicodiscus triodus	Talus coil	Alleghany, Botetourt, Rockbridge Cos	Calciphile, limestone rubble on wooded hillsides and near cave entrances.	S	G2	S1S2	SH
	-	Х	Io fluvialis	Spiny riversnail	Clinch R, N Fk Holston R	Aquatic-rivers.	S	G2	S2	-
	-	-	Paravitrea septadens	Brown supercoil	Breaks Interstate Park, Dickenson Co; Buchanan Co., VA. No known records on GWJ.	Steep forested slopes and in ravines, often among woody debris, rocks, or deeper leaf litter; mixed eastern hemlock-hardwood forest, also in richer hardwood stands.	S	G1	S 1	-
	-	-	Stenotrema altispira	Highland slitmouth	No known records on GWJ. Grayson and Smyth Co records need to be verified.	Higher elevations, in leaf litter and woody debris.	S	G3	S1	-
	-	-	Ventridens decussatus	Crossed dome	No known records on GWJ. Scott Co records need to be verified.	High elevations, usually >3000', in leaf litter, particularly oak leaves.	S	G3	SU	-
	-	-	Vertigo bollesiana	Delicate vertigo	No known records on GWJ. VA and WV records need to be verified.	Leaf litter often under shrubs, on cliff-face ledges and boulder tops in mesic upland forest, and damp microsites in northern white cedar wetlands.	s	G4	SU	-
	х	-	Vertigo clappi	Cupped vertigo	Greenbrier & Pendelton Cos, WV	Well-rotted, humid leaf litter and fine soil on shaded boulders, talus, ledges, and bases of forested lime-rich bedrock outcrops.	S	G1G2	SU	SNR
					Mussel (Mollusk, Class E	Bivalvia)				
	-	x	Alasmidonta marginata	Elktoe	Greenbrier R & New R, WV. Upper New R; Reed Creek; Sinking Creek (Giles Co.); Wolf Creek (Bland Co.); upper S Fk Holston; historical Upper Clinch.	Aquatic-rivers.	S	G4	S1S2	S2
	Х	-	Alasmidonta varicosa	Brook floater	Potomac drainage	Aquatic-rivers.	S	G3	S1	S1
	-	Х	Alasmidonta viridis	Slippershell mussel	Historic in Upper Clinch R excluding Copper Creek where extant; Upper S Fk Holston	Aquatic-rivers.	S	G4G5	S1	-
	-	х	Cumberlandia monodonta	Spectaclecase	2 sites Clinch R	Aquatic-rivers.	Е	G3	S1	-
	-	X	Cyprogenia stegaria	Fanshell	Lower Clinch R, Scott Co	Aquatic-rivers.	Е	G1Q	S1	S1
	- X		Dromus dromas Elliptio lanceolata	Dromedary pearlymussel Yellow lance	Clinch R, Powell R, N Fk Holston R Roanoke R, James R	Aquatic-rivers. Aquatic-rivers.	E	G1 G2G3	\$1 \$2\$3	-
	-	Х	Epioblasma brevidens	Cumberlandian combshell	Clinch R, Powell R, N Fk Holston R	Aquatic-rivers.	E	G1	\$255 \$1	-
	-	х	Epioblasma	Oyster mussel	Clinch R, Powell R, N Fk Holston R	Aquatic-rivers.	Е	G1	S1	-
		x	capsaeformis Epioblasma florentina aureola	Golden riffleshell	Restricted to lower 1.0 mile of Indian Ck to Clinch R. All other historical populations in M &	<u>^</u>	E	G1T1	S1	-
	-		ишевш		Upper Tennessee R system now extirpated.					

OAR	GW	J	Species Name	Common Name	Range on or near GWJNFs	Habitat - Detail	TES		VA SRank	WV SRank
	-	X	Epioblasma triquetra	Snuffbox	Clinch R, Powell R, N Fk Holston R	Aquatic-rivers.	E	G3	S1	S2
	-	X	Fusconaia cor	Shiny pigtoe	Clinch R, Powell R, N Fk Holston R, Copper Ck		E	G1	S1 S1	-
	-	X	Fusconaia cuneolus Fusconaia masoni	Fine-rayed pigtoe Atlantic pigtoe	Clinch R, Powell R, Copper Ck, Little R Roanoke R, Craig Ck drainage	Aquatic-rivers. Aquatic-rivers.	PT	G1 G2	\$1 \$2	-
	-	X	Hemistena lata	Cracking pearlymussel	Clinch R, Powell R	Aquatic-rivers.	E	G1	S1	-
	-	Х	Lampsilis abrupta	Pink mucket	Clinch R	Aquatic-rivers.	E	G2	SX	S1
	Х	-	Lampsilis cariosa	Yellow lampmussel	N Fk Shenandoah R; Shenandoah, Warren Cos.	Aquatic-rivers.	S	G3G4	S2	S1
	-	х	Lasmigona holstonia	Tennessee heelsplitter	Upper Clinch, N and M Fk Holston R drainages; Wolf Ck, Bland Co below Burkes Garden	Aquatic-streams.	S	G3	S1	-
	х	-	Lasmigona subviridis	Green floater	Widely distributed in N & S Fk Shenandoah R, Pedlar R, James R	Aquatic-rivers.	S	G3	S2	S2
	-	Х	Lemiox rimosus	Birdwing pearlymussel	Clinch R, Powell R, Copper Ck, Little R	Aquatic-rivers.	Е	G1	S1	-
	Х	Х	Parvaspina collina	James spinymussel	Potts Ck, Craig Ck, Johns Ck, Patterson Run, Pedlar R, Cowpasture R, Mill Ck (Deerfield)	Aquatic-rivers. Formerly: Pleurobema collina.	Е	G1	S1	S1
	-	X	Pegias fabula	Little-winged pearlymussel	Clinch R, N Fk Holston R, S Fk Holston R, Little	Aquatic-streams.	Е	G1	S1	-
	-	X	Plethobasus cyphyus	Sheepnose	Clinch R, Powell R	Aquatic-rivers.	E	G3	S1	S1
	-	X	Pleurobema cordatum Pleurobema oviforme	Ohio pigtoe Tennessee clubshell	Clinch R Clinch R, Powell R, N, Middle, S Fk Holston R	Aquatic-rivers. Aquatic-streams.	S S	G4 G2G3	\$1 \$2\$3	S2
	-	Х	Pleurobema plenum	Rough pigtoe	Clinch R	Aquatic-streams.	E	G1	SH	SH
	-	X	Pleurobema rubrum	Pyramid pigtoe	Upper Clinch R	Aquatic-rivers.	S	G2G3	SH	-
	-	X	Pleuronaia barnesiana	Tennessee pigtoe	Clinch R, Powell R, N Middle, S Fk Holston R	Aquatic-rivers.	S	G2G3	\$2	-
	-	х	Pleuronaia dolabelloides	Slabside pearlymussel	Clinch R, M Fk Holston, N Fk Holston R	Aquatic-rivers.	Е	G2	S2	-
	-	x	Ptychobranchus subtentum	Fluted kidneyshell	Holston R., Powell R., Indian R., Clinch R., Little R., Copper Ck., Big Moccasin Ck. Critical Habitat: Indian Ck, VA: M Fk Holston R. VA: Big Moccasin Ck., VA: Copper Ck., VA; Clinch R, TN, VA: Powell R., TN, VA	Aquatic-rivers.	Е	G2	S 2	-
	-	Х	Quadrula cylindrica strigillata	Rough rabbits foot	Clinch R, Powell R, N Fk Holston R, Copper Ck	Aquatic-streams.	Е	G3G4T2	S2	-
	-	Х	Quadrula intermedia	Cumberland monkeyface	Powell R	Aquatic-rivers.	E	G1	S1	-
	-	Х	Quadrula sparsa	Appalachian monkeyface	Clinch R, Powell R	Aquatic-rivers.	Е	G1	S1	-
	-	Х	Toxolasma lividum	Purple lilliput	N Fk Holston R, Clinch R	Aquatic-rivers.	S	G3Q	SH	-
	-	Х	Villosa perpurpurea	Purple bean	Clinch R, Copper Ck	Aquatic-rivers.	E	G1	S1	-
	-	Х	Villosa trabalis	Cumberland bean	Clinch R	Aquatic-rivers.	Е	G1	SX	-
	-	-	1	1	Spider (Arachnid					1
	-	Х	Microhexura montivaga	Spruce-fir moss spider	Whitetop Mtn	Damp, well-drained moss and liverwort mats on boulders in mature spruce-fir forests.	Е	G1	S1	-
	1	r	1	1	Amphipod (Crustacean, Order James, Sam Bells caves, Pulaski Co; Watsons	г Атрпірода)				1
	-	Х	Stygobromus abditus	James Cave amphipod	cave, Wythe Co; and other New River caves.	Aquatic-caves, water well.	S	G3	S 3	-
	-	х	Stygobromus emarginatus	Greenbrier Cave amphipod	Greenbrier, Monroe Cos, WV	Aquatic-caves. In caves under gravel in streambeds, occasionally in pools. Most abundant in smallest trickles of water. Primarily in tiny first and second order headwater cave streams.	S	G3	-	S3
	х	-	Stygobromus gracilipes	Shenandoah Valley cave amphipod	Frederick, Rockingham, Shenandoah, Warren Cos	Aquatic-caves.	S	G3G4	S 3	S1
	х	-	Stygobromus hoffmani	Alleghany County cave amphipod	Low Moor cave, Alleghany Co	Aquatic-caves, groundwater habitats including springs and seeps.	S	G2	S2	-
	х	_	Stygobromus mundus	Bath County cave	Alleghany, Bath Cos	Aquatic-caves.	S	G2G3	S1S2	_
	-	x	Stygobromus pollostus	amphipod Least Cave stygobromid	Greenbrier, Monroe Cos, WV	Aquatic-caves.	S	G2G3	-	S3
	-		Stygobromus spinatus	Spiny Cave stygobromid	Southern Monroe Co, north-northeast to central Pocahontas, Co, WV, primarily within the Greenbrier Valley. Covers a linear distance of ~67 miles.	Aquatic-caves. In gravels of small streams and in small cave pools.	s	G2G3	-	S2
			•	•	Isopod (Crustacean, Order	r Isopoda)				
	х	-	Antrolana lira	Madison Cave Isopod	Documented population centers in Waynesboro- Grottoes area, Augusta Co; Harrisonburg area Rockingham Co; valley of main stem of Shenandoah R, Warren, Cos, VA: Jefferson Co, WV. Not known from GWNF.	Aquatic-subterranean obligate in caves and karst groundwater.	Т	G2G4	S 2	S1
	-	Х	Caecidotea incurva	Incurved cave isopod	McCullin Cave, Smyth Co; Groseclose Cave No. 1, Wythe Co	Aquatic-caves.	S	G2G4	S2	-
	х	х	Miktoniscus racovitzai	Racovitza's terrestrial cave isopod	Alleghany, Botetourt, Page, Rockbridge, Shenandoah Cos	Aquatic-caves.	S	G3G4	S2	-
	-	-			Crayfish (Crustacean, Order	r Decapoda)				
	-	х	Cambarus callainus	Big Sandy crayfish	In VA, Upper Russell Fk drainage Big Sandy R	Aquatic-streams. Fast flowing streams of moderate width. Formerly: Cambarus veteranus.	Т	G2	S1S2	S1
			L		Centipede (Insect, Order (The Priest, Nelson Co; Whitetop Mtn, near		_			
	х		Escaryus cryptorobius	Montane centipede Whitetop Mountain	junction of Grayson, Washington, Smyth Co Whitetop Mtn, near junction of Grayson,	Upper soil horizon, spruce-birch forests.	S	G2	\$2	-
	-	Х	Escaryus orestes	centipede	Washington, Smyth Co	Dark moist soil and litter, spruce-birch forests.	S	G1G2	S1S2	-
	v		Dumment and the	A come employed 1	Springtail (Insect, Order C		ç	C 2	62	
	Х	-	Pygmarrhopalites sacer	A cave springtail	Bath Co	Caves.	S	G2	S2	-
				Cross food -1-11	Dragonfly (Insect, Order New R, Craig Ck, Pound R, Locust Spring	Aquatic-rivers.	S	G3G4	S 2	S2
	37	37				A OUR UC-TIVETS				 N2
	- X	X X	Gomphus viridifrons Ophiogomphus howei	Green-faced clubtail Pygmy snaketail	Upper New R; Carroll, Grayson, Wythe Cos	Aquatic-rivers.	S	G3	S1S2	-

DAR	GW	J	Species Name	Common Name	Range on or near GWJNFs	Habitat - Detail	TES	GRank	VA SRank	WV SRank
	-	х	Allocapnia fumosa	Smokies snowfly	High elevation rheocrenes (flowing springs) of Mt. Rogers. Grayson, Smyth Cos.	Aquatic-streams.	S	G2	S1S2	
	-	_	Megaleuctra williamsae	Smokies needlefly	Mt Rogers & Whitetop Mtn	Aquatic-streams.	S	G2	S1S2	-
	-	Х	Taeniopteryx nelsoni	Cryptic willowfly	Lewis Fk & Grindstone Branch N of Mt Rogers	• • •	S	G1	S1	-
	Х	х	Cicindela patruela	Northern barrens tiger beetle	Beetle (Insect, Order Col Blue Ridge, Ridge & Valley	Eroded slopes of exposed sandstone and conglomerate.	s	G3	S2	S2S3
	-	-	Pseudanophthalmus avernus	Avernus Cave beetle	Endemic to Endless Caverns (commercial cave, non-FS) Rockingham Co.	Caves.	S	G1	S1	-
	-	х	Pseudanophthalmus cordicollis	Little Kennedy Cave beetle	Franklins Pit, Little Kennedy Cave, Omega Cave System, Wildcat Saltpetre Cave, Wise Co., VA	Caves.	s	G1	S1	-
	х	-	Pseudanophthalmus intersectus	Crossroads Cave beetle	Known only from Crossroads Cave, Millboro Springs, Bath Co.	Caves.	S	G1G2	S1	-
					Scorpionfly (Insect, Order I	Mecoptera)				
	-	х	Brachypanorpa jeffersoni	Jefferson's short-nosed scorpionfly	Sugar Run Mountain, Giles Co; Whitetop Mtn, Smyth Co.	Moist soil around seeps. Only known from high elevation. Larvae use short burrows in loose soil and moss.	s	G2	S1S2	-
			•	•	Butterfly, Skipper, Moth (Insect, O	rder Lepidoptera)				-
	-	x	Atrytone arogos	Arogos skipper	Historic records, Blacksburg area. Caldwell Fields records need to be verified.	Relatively undisturbed grasslands, prairies, sand prairies, serpentine barrens, grassland/herbaceous, old field. Larval host plant; big bluestem Andropogon gerardi.	s	G3	SH	-
	x	x	Calephelis borealis	Northern metalmark	Alleghany, Augusta, Bath, Botetourt, Craig, Lee, Montgomery, Russell, Scott Cos: Historic records from Giles, Rockbridge Cos.	Openings within forested or wooded areas, natural outcrops, shale or limestone barrens, glades or powerline right of ways. Larvae host plant; round-leaf ragwort, Senecio obovatus.	S	G3G4	S2S3	S2
	х	х	Callophrys irus	Frosted elfin	Frederick, Montgomery, Page, Roanoke Cos.	Dry, open woods, clearings, and road/powerline ROWs with abundant wild indigo, <i>Baptisia tinctoria</i> .	S	G3	S2?	S1
	х	х	Danaus plexippus	Monarch	Blue Ridge, Ridge & Valley	Mixed hardwood/conifer forest; shrubland; grassland/herbaceous; old field; suburban/orchard; cropland/hedgerow. Larval host plant; milkweeds Asclepias spp.	s	G4	S4	S 4
	х	х	Speyeria idalia	Regal fritillary	Blue Ridge, Ridge & Valley	Riparian, grasslands-shrublands. Larval host plant, violets, Viola spp.	s	G3	S1	S1
	x	x	Erora laeta	Early hairstreak	Bedford, Botetourt, Page, Rockbridge, Warren, Wise Cos., VA; Monroe, Pendleton Cos., WV. Historic records from Giles, Montgomery Cos.	Hardwood forests or hardwood-northern conifer mixed forests. Larval host food, young fruit of American beech, <i>Fagus grandifolia</i> , nuts of beaked hazelnut <i>Corylus cornuta</i> . Canopy dweller.	S	GU	S2	S2
	x	x	Erynnis martialis	Mottled duskywing	Historic records from Augusta, Bedford, Botetourt, Craig, Montgomery, Rockbridge Cos.; St. Mary's R near entrance to Wilderness Area, Augusta Co.	Open woodland; barrens; open brushy fields. Larval host plant; New Jersey tea <i>Ceanothus americanus</i> .	s	G3	\$1\$3	\$3
	x	x	Erynnis persius persius	Persius duskywing	Blue Ridge, Ridge & Valley	Bogs, wet meadows, open seepages in boreal forests. Larval host plant; lupine, <i>Lupinus perennis</i> , wild indigo, <i>Baptisia tinctoria</i> .	s	G5T1T3	S1	-
	х	-	Pyrgus centaureae wyandot	Appalachian grizzled skipper	Ridge & Valley	Shale barrens, open shaley oak woodlands. Larval host plant; cinquefoil, <i>Potentilla</i> spp, strawberry, <i>Fragaria virginina.</i>	s	G5T1T2	S1	S1
	x	x	Catocala herodias gerhardi	Herodias underwing	Bald Knob, Bath Co; Poverty Hollow, Montgomery Co; Sand Mtn, Wythe Co (non FS property)	Pitch pine/bear oak scrub woodlands, >3000'. Larval host plant; oak, Quercus spp.	s	G3T3	\$2\$3	SU
	-	x	Catocala marmorata	Marbled underwing	Montgomery Co	Mesic montane hardwood forests; Forested wetland, riparian. Larval host plants; willows/cottonwoods, Salix/Populus.	s	G3G4	S2	-
	x	-	Euchlaena milnei	Milne's euchlaena moth	Warm Springs Mtn, Catawba Creek Slopes, Sweet Spring Hollow, Salt Pond Mtn. (Doe Creek)	Moist, forested slopes of mixed pine hardwoods. Acidic oak woods.	s	G2G4	S2	S2
					Bee (Insect, Order Hyme	noptera)				
	x	х	Bombus affinis	Rusty-patched bumble bee	Bath and Highland Co, VA: new location on Warm Springs RD, Duncan Knob found 6/2017. Following VA/WV county occurrences historic (Alleghany, Carroll, Frederick, Giles, Grayson, Montgomery, Nelson, Page, Pulaski, Rockbridge, Rockingham, Wythe Cos., VA; Hardy, Hampshire, Monroe, Pendleton, Pocahontas Cos, WV).	Habitat generalist: grasslands, old field, mature woods, open woodlands, mixed farmland edges, marshes, urban areas. Feeds from a variety of plants for pollen and nectar, including flowering rhododendron and mountain laurel. Nest sites include abandoned rodent burrows, fallen dead wood, stumps. Queen only overwinters.	Е	G1	SH	-
					NON-VASCULAR I	PLANT				
					Lichen					
	-	x	Alectoria fallacina	Witch's-hair lichen	Smyth, Grayson Co	 Appalachian endemic. Conifer trees, especially fir rarely on birch, in spruce-fir forests; rarely fire cherry communities. 	s	G2	SH	SNR
	-	Х	Gymnoderma lineare	Rock gnome lichen	Whitetop Mtn	Spruce-fir forests.	Е	G2	S1	-
	х	x	Heterodermia appalachensis	Appalachian shield lichen	St. Mary's Wilderness, Augusta Co.; Skidmore Fork, Rockingham Co.; Browns Run, Page Co.; rock outcrop, 6 mi. SE of Edinburg, Page Co.; summit of Whitetop Mt, Washington Co.	Bark of hardwoods, occasionally on shaded rocks.	S	G2?	S1	-
	-		Heterodermia erecta	A foliose lichen	Along Whitetop access road, 1.2 mile from summit, Grayson Co., VA.	S. Appalachian endemic.	S	G1?	S1	-
	-	x x	Hypotrachyna oostingii Hypotrachyna virginica	A foliose lichen Virginia hypotrachyna lichen	Mount Rogers, on Smyth, Grayson Co. line Mt Rogers & Whitetop Mtn	Spruce-fir forests. Spruce-fir forests. Found on spruce, fir, rhododendron in spruce-fir and fire-cherry communities in S. Appalachian Mtns. Typically at higher elevations, has	S S	G2? G1G2	SU S1	- SNR
	_	x	Lecanora masana	A lichen	Whiteton Mtn. and Gravson. Smuth Cos	been found at lower elevations. S. Appalachian endemic. Spruce-fir, northern	s			
	-		Hypotrachyna virginica Lecanora masana		Mt Rogers & Whitetop Mtn Whitetop Mtn, and Grayson, Smyth Cos	in spruce-fir and fire-cherry communities in S. Appalachian Mtns. Typically at higher elevations, has been found at lower elevations.	S S	G1G2		S1

OAR	GW	J	Species Name	Common Name	Range on or near GWJNFs	Habitat - Detail	TES	GRank	VA SRank	WV SRank
	х	-	Melanelia culbersonii	Culberson's Black- parmelia	Massanutten (Fridley watershed) Rockingham Co; along trail from Wolf Gap Campground to Big Schloss, Shenandoah Co.	Rocks in open areas and on talus slopes. Fully exposed, minimally weathered quartzite and sandstone boulderfields at elevations from about 1000-3300 ft.	s	G2	S 4	-
					Liverwort					
	- X	- -	Bazzania nudicaulis Cephaloziella spinicaulis	A liverwort A liverwort	Mt Rogers & Whitetop Mtn Along SR 33, 10 miles W of Harrisonburg.	Bark and rock outcrops in spruce-fir forests. Damp soil in crevices of shaded sedimentary rocks, in hemlock-hardwoods forest and humid to dry faces of	S S	G2G3 G3G4	S? SNR	-
		х	spinicauns Leptoscyphus	Wedge Flapwort	Grayson Co	ledges and cliffs in open oak-hickory forest. Bark of Fraser fir	S	G4G5	SH	
	-	x	cuneifolius Nardia lescurii	A liverwort	Blue Ridge, Ridge & Valley	Riparian - on peaty soil over rocks, usually in shade	s	G3?	S1	-
	-				Little Stony Ck – Cascades; Red Ck on Beartown	and associated with water, <3000'. Rich, moist, densely forested ravines; shaded	s	G3	\$?	
	-	х	Plagiochila austinii	A liverwort	Mtn	outcrops. Limited to densely shaded, humid, often fog-	3	63	5?	-
	-	х	Plagiochila corniculata	A liverwort	Grayson, Smyth Cos	enshrouded mountain summits, usually to the spruce- fir association. Most commonly found on Fraser fir.	S	G4?	SNR	-
	-	х	Plagiochila sullivantii var. sullivantii	A liverwort	Whitetop Mtn, Salt Pond Mtn	Moist shaded rock outcrops, under cliff ledges, in crevices.	S	G2T2	SNR	-
	Х	x	Plagiochila virginica	A liverwort	Bath, Giles, Highland, Roanoke Cos	S. Appalachian endemic. Damp to intermittently dry calcareous or sandstone ledges or cliffs in partially exposed sites.	S	G3	SNR	SNR
	x	x	Radula tenax	A liverwort	Alleghany, Amherst, Dickenson, Giles, Highland, Nelson, Smyth, Washington Cos	Moist rocks or trees in mountains below spruce-fir zone; Depressed, dense mats on moist rocks, less frequently on tree trunks, in mountainous and hilly regions. Two discrete modes of occurrence: on shaded, damp rocks, and on tree bark in deep, moist forests. Does not tolerate submersion.	S	G3G4	SU	SNR
	-	х	Sphenolobopsis pearsonii	A liverwort	Mt Rogers & Whitetop Mtn	Bark of Fraser fir, mountain ash, occasionally on red spruce, >5000'.	S	G2	S?	-
	1 1				Moss					
	-	Х	Sphagnum flavicomans	Northeastern peatmoss	Whitetop Mtn	Bogs, seeps.	S	G3	SU	-
					VASCULAR PLA	S. Appalachian endemic. Spruce–fir forests, bogs				1
	-	X	Abies fraseri	Fraser fir Trailing white	Grayson, Smyth Cos	 Space-in forests, obgs Source-in forests, obgs Source-in forests, obgs Rich cove sites, streambanks, seepages; all with high 	S	G2	S1	SNR
	X	X	Aconitum reclinatum	monkshood Appalachian black	Blue Ridge, Ridge & Valley	pH.	S	G3	S3	S3
	-	X	Actaea rubifolia	cohosh	Lower Clinch R watershed, Scott, Wise Cos	Moist, rich wooded bluffs over limestone.	S	G3	S1	-
	X	Х	Allium oxyphilum	Nodding onion	Monroe, Summers, Mercer, Greenbrier Cos, WV Frederick, Lee, Page, Shenandoah, Warren Cos,	Shale barrens, sandstone glades.	S	G2	S1	\$2
	X X	- X	Arabis patens Berberis canadensis	Spreading rockcress American barberry	VA; Hampshire, Hardy, Pendleton Cos, WV Blue Ridge, Ridge & Valley	Shaded, calcareous cliffs, bluffs, and talus slopes. Calcareous open woods, bluffs, cliffs, and along	S S	G3 G3	S1 S3S4	\$2 \$1
	-	Х	Betula uber	Virginia round-leaf birch	One location: Cressy Ck, Smyth Co.	fencerows. Riparian, mixed open forest, usually disturbed sites.	T	G10	S1	-
	Х	-	Boechera serotina	Shale barren rockcress	Ridge & Valley N of James R watershed	Shale barrens and adjacent open oak woods.	E	G2	\$1 \$2	S2
	Х	-	Boltonia montana	Mountain doll's-daisy	Augusta Co	Sinkhole ponds.	S	G1G2	S1	-
	-	Х	Botrychium jenmanii	Alabama Grapefern	Russell & Wise Cos.	Open woods, old fields, pastures. Formerly: Sceptridium jenmanii	S	G3G4	SH	-
	Х	х	Buckleya distichophylla	Piratebush	Blue Ridge S of Roanoke R, Ridge & Valley S of James R	Open oak and hemlock woods.	S	G3	S2	-
	-	х	Cardamine clematitis	Mountain bittercress	Blue Ridge, Ridge & Valley, S of New R watershed	Riparian, spring seeps, rocky streamsides.	S	G3	S1	-
	Х	х	Carex polymorpha	Variable sedge	Blue Ridge, Ridge & Valley, N of James R	Open acid soil, oak-heath woodlands, responds positively to fire.	S	G3	S2	S1
	Х	х	Carex schweinitzii	Schweinitz's sedge	Augusta, Bath, Highland, Montgomery, Pulaski, Washington Cos	Bogs, limestone fens, marl marshes.	S	G3G4	S1	-
	-	х	Chelone cuthbertii	Cuthbert turtlehead	Blue Ridge Plateau, Grayson, Carroll Cos	Bogs, wet meadows, boggy woods and thickets.	S	G3	S2	-
	-	х	Cleistesiopsis bifaria	Small spreading pogonia	Craig, Dickenson, Scott, Wise Cos	Well drained, rather open, scrubby hillsides, oak-pine- heath woodlands, acidic soils.	S	G4?	S2	S1
	-	Х	Clematis addisonii	Addison's leatherflower	Montgomery, Roanoke, Botetourt, Rockbridge Cos	Open glades & rich woods over limestone and dolostone.	S	G1?	S2	-
	X	х	Clematis coactilis	Virginia white-haired leatherflower	Ridge & Valley, Rockbridge Co, S to Wythe Co	Shale barrens, rocky calcareous woodlands.	S	G3	S 3	-
	X	- V	Clematis viticaulis	Millboro leatherflower	Endemic to VA, only in Bath, Rockbridge Cos. Alleghany, Bath, Giles Cos VA; Monroe,	Shale barrens, open shaly woodlands.	S	G1	S1	-
	X X	X X	Corallorhiza bentleyi Delphinium exaltatum	Bentley's coralroot Tall larkspur	Pocahontas Cos WV Blue Ridge, Ridge & Valley	Dry, acid woods, along roadsides, well-shaded trails. Dry calcareous soil in open grassy glades or thin	S S	G2 G3	\$2 \$3	\$1 \$2
	X	-	Echinodorus tenellus	Dwarf burhead		woodlands. Pond margins, wet depressions in sandy soil	S	G5?	\$1	
		x		Smooth coneflower	Pines Chapel Pond, Augusta Co	Pond margins, wet depressions in sandy soil. Open woodlands and glades over limestone or	E	G2G3	\$1 \$2	-
	X X	X X	Echinacea laevigata Euphorbia purpurea		Alleghany, Montgomery Cos	dolomite.	E S	G2G3 G3	\$2 \$2	- S2
	X	X X	Euphorbia purpurea Gaylussacia brachycera	Glade spurge Box huckleberry	Blue Ridge, Ridge & Valley Alleghany, Bath, Bland, Carroll, Craig, Dickenson, Montgomery Cos	Rich, swampy woods, seeps and thickets. Dry, acidic forests, woodlands of oaks, pines, and other heaths.	s	G3 G3	\$2 \$1	\$2 \$2
	x	x	Gymnocarpium appalachianum	Appalachian oak fern	Alleghany, Augusta, Bath, Highland, Page, Rockbridge, Rockingham, Warren Cos	orner nearns. Maple-birch-hemlock woods on mountain slopes and summits, moist sandstone, talus slopes, or bouldery colluvium. Requires cool, moist microclimate, typically on north-facing slopes with cold air seepage >2000°.	S	G3	S3	S1
	х	-	Helenium virginicum	Virginia sneezeweed	Endemic to Augusta, Rockingham Cos.	Seasonally dry meadows and sinkhole depressions.	Т	G3	S2	-
					Augusta, Nelson Cos	Sphagnum bogs, seeps, and streamsides.	Т	G3		t

OAR	GW	J	Species Name	Common Name	Range on or near GWJNFs	Habitat - Detail	TES	GRank	VA SRank	WV SRank
	Х	-	Heuchera alba	White alumroot	Shenandoah Mtn	High elevation rocky woods and bluffs.	S	G2Q	S1	S2
	Х	Х	Ilex collina	Long-stalked holly	Blue Ridge, Ridge & Valley	Bogs, seep, shrubby streamheads, >3100'.	S	G3	S1	S2
	-	х	Iliamna corei	Peter's Mountain-mallow	One location: Narrows, Peters Mountain, Giles Co.	Rich, open woods along sandstone outcrops, soil pockets, fire maintained.	Е	G1	S1	-
	х	х	Isotria medeoloides	Small whorled pogonia	In mountains of VA known only from Bedford, Craig, and Lee Cos; other VA occurrences in Piedmont & Coastal Plain.	Open, mixed hardwood forests on level to gently sloping terrain with north to east aspect.	Т	G2?	S2	S1
	Х	х	Juglans cinerea	Butternut	Blue Ridge, Ridge & Valley	Well-drained bottomland and floodplain, rich mesophytic forests, mostly along toeslopes.	S	G4	S3?	S 3
	Х	х	Liatris helleri	Turgid gayfeather	Blue Ridge, Ridge & Valley	Shale barrens, mountain hillside openings. <i>L.turgida</i> synonymous with <i>L. helleri</i> .	S	GNR	S 3	S2
	-	х	Lilium grayi	Gray's lily	Blue Ridge, Mt Rogers & Whitetop Mtn (occurrences north of Floyd Co questionable).	Bogs, open seeps, wet meadows, grassy balds.	S	G3	S2	-
	Х	Х	Monotropsis odorata	Sweet pinesap	Blue Ridge, Ridge & Valley	Dry oak-pine-heath woodlands, soil usually sandy.	S	G3	S3	S1
	-	Х	Packera millefolium	Piedmont ragwort	Lee, Scott Cos	Open limestone outcrops and cedar barrens.	S	G2	S2	-
	х	х	Parnassia grandifolia	Largeleaf grass-of- Parnassus	Augusta, Bland, Giles, Grayson, Lee, Montgomery, Russell, Washington, Wythe	Fens, thinly wooded, gravelly seeps over limestone, dolomite, amphibolite, and ultramafic rocks; restricted to calcareous or magnesium-rich soils.	S	G3	S1	-
	х	-	Paxistima canbyi	Canby's mountain lover	Ridge & Valley, Sarver Barrens SBA, Craig Co	Calcareous cliffs and bluffs, usually undercut by stream.	s	G2	S2	S2
	x	x	Phemeranthus teretifolius	Quill fameflower	Amherst, Augusta (west side of Blue Ridge, near Laurel Springs Gap, Humpback Mtn SBA), Bedford, Carrol, Craig (Bald Mtn SBA), Grayson, Montgomery, Nelson, Page, Roanoke, Rockingham, Warren Cos, VA; Hardy & Hampshire Cos, WV	Calcareous sandstone glades, metabasalt barrens. Also <i>Talinum teretifolium</i> (Roundleaf fameflower)	S	G4	S4	S1
	х	х	Phlox buckleyi	Sword-leaf phlox	Blue Ridge, Ridge & Valley	Open, often dry oak woodlands and rocky slopes, usually over shale in humus rich soils, often along roadsides.	S	G2	S2	S2
	Х	Х	Poa paludigena	Bog bluegrass	Blue Ridge, Ridge & Valley	Shrub swamps and seeps, usually under shade.	S	G3	S2	S1
	Х	-	Potamogeton hillii	Hill's pondweed	Bath Co	Clear, cold calcareous ponds.	S	G3	S1	-
	Х	-	Potamogeton tennesseensis	Tennessee pondweed	Ridge & Valley	Ponds, back water of streams and rivers.	S	G2G3	S1	S2
	Х	х	Pycnanthemum torrei	Torrey's mountain-mint	Bland, Bath, Giles, Rockbridge, Wythe Cos	Open, dry rocky woods, roadsides, and thickets near streams, heavy clay soil over calcareous rock.	S	G2	S 2	S1
	Х	х	Scirpus ancistrochaetus	Northeastern bulrush	Ridge & Valley	Mountain ponds, sinkhole ponds in Shenandoah Valley.	Е	G3	S2	S1
	Х	х	Scutellaria saxatilis	Rock skullcap	Blue Ridge, Ridge & Valley	Rich, dry to mesic ridgetop woods, 32 counties in VA, likely G4/S4.	S	G3	S 3	S2
	-	х	Silene ovata	Mountain catchfly	Dickenson, Lee, Wise Cos	Rich woodlands and forests over limestone.	S	G3	S1	-
	-	х	Spiraea virginiana	Virginia spiraea	Blue Ridge, Ridge & Valley, S of New R	Scoured banks of streams, riverside or island shrub thickets.	Т	G2	S1	S 1
	Х	х	Thermopsis mollis	Soft-haired thermopsis	Amherst, Bath, Bedford, Botetourt, Montgomery, Rockbridge Cos	Dry, open forests, woodlands, and clearings.	s	G3G4	S 3	-
	х	х	Trifolium virginicum	Kate's Mountain clover	Alleghany, Augusta, Bath, Botetourt, Craig, Frederick, Highland, Rockbridge, Rockingham, Shenandoah, Warren Cos	Shale barrens.	S	G3	\$3	S 3
	-	х	Tsuga caroliniana	Carolina hemlock	Blue Ridge north to James R.	Rocky ridges and slopes, usually dry and well drained.	s	G3	S 3	-
	х	х	Vitis rupestris	Sand grape	Ridge & Valley	Scoured banks of rivers and streams over calcareous bedrock.	S	G3	S1	S2

LEGEND FOR TES SPECIES LIST IN OCCURRENCE ANALYSIS RESULTS:

OAR CODES:

- 1 = Project located out of known species range.
- 2 = Lack of suitable habitat for species in project area.
- 3 = Habitat present, species was searched for during field survey, but not found.
- 4 = Species occurs in project area, but outside of activity area.
- 5 = Field survey located species in activity area.
- 6 = Species not seen during field survey, but possibly occurs in activity area based on habitat observed; <u>or</u> field survey not conducted when species is recognizable (time of year or time of day). Therefore assume presence and no additional surveys needed.
- 7 = Aquatic species or habitat known or suspected downstream of project/activity area, but outside identified geographic bounds of water resource cumulative effects analysis area (defined as point below which sediment amounts are immeasurable and insignificant).
- 8 = Aquatic species or habitat known or suspected downstream of project/activity area, but inside identified geographic bounds of water resource cumulative effects analysis area.
- 9 = Project occurs in a 6th level watershed included in the USFWS/FS T&E Mussel and Fish Conservation Plan (August 8, 2007 U.S. Fish & Wildlife Service concurrence on updated watersheds). Conservation measures from the USFWS/FS T&E Mussel and Fish Conservation Plan applied.
- 10 = Historic records for this species only; <u>or</u> no known records on GWJ; <u>or</u> species considered extirpated from Virginia/West Virginia.

SPECIES: The term "species" includes any subspecies of fish, wildlife or plants, and any distinct population segment of any species or vertebrate fish or wildlife, which interbreeds when mature (Endangered Species Act of 1973, as amended through the 100th Congress).

RANGE: The geographical distribution of a species. For use here "range" is expressed as where a species is known or expected to occur on or near the George Washington and Jefferson National Forests in terms of landform (feature name, physiographic province), political boundary (county name), or watershed (river, or stream name).

HABITAT: A place where the physical and biological elements of ecosystems provide a suitable environment and the food, cover and space resources needed for plant and animal livelihood (FSM 2605-91-8, pg. 10 of 13).

TES CODES:

- T = Federally listed as Threatened
- E = Federally listed as Endangered
- P = Federally Proposed as T or E
- S = Southern Region (R8) Sensitive species

GLOBAL RANK: Global ranks are assigned by a consensus of the network of natural heritage programs, scientific experts, NatureServe and The Nature Conservancy to designate a rarity rank based on the range-wide status of a species or variety. This system was developed by The Nature Conservancy and is widely used by other agencies and organizations as the best available scientific and objective assessment of taxon rarity and level of threat to its existence. The ranks are assigned after considering a suite of factors including number of occurrences, numbers of individuals, and severity of threats.

- G1 = Extremely rare and critically imperiled with 5 or fewer occurrences or very few remaining individuals; or because of some factor(s) making it especially vulnerable to extinction.
- G2 = Very rare and imperiled with 6 to 20 occurrences or few remaining individuals; or because of some factor(s) making it especially vulnerable to extinction.
- G3 = Either very rare and local throughout its range or found locally (even abundantly at some of its locations) in a restricted range; or vulnerable to extinction because of other factors. Usually fewer than 100 occurrences are documented.
- G4 = Common and apparently secure globally, although it may be rare in parts of its range, especially at the periphery.
- G5 = Very common and demonstrably secure globally, although it may be rare in parts of its range, especially at the periphery.
- GH = Formally part of the world's biota with the exception that may be rediscovered.
- GX = Believed extinct throughout its range with virtually no likelihood of rediscovery.
- GU = Possibly rare, but status uncertain and more data needed.
- G? = Unranked, or, if following a ranking, ranking uncertain (ex. G3?).
- $G_Q = Taxon$ has a questionable taxonomic assignment, such as G3Q.
- G_T = Signifies the rank of a subspecies or variety. For example, a G5T1 would apply to a subspecies of a species that is demonstrably secure globally (G5) but the subspecies warrants a rank of T1, critically imperiled.

STATE RANK: The following ranks are used by the Virginia Department of Conservation and Recreation to set protection priorities for natural heritage resources. Natural Heritage Resources (NHRs) are rare plant and animal species, rare and exemplary natural communities, and significant geologic features. The criterion for ranking NHRs is the number of populations or occurrences, i.e. the number of known distinct localities; the number of individuals in existence at each locality or, if a highly mobile organism (e.g., sea turtles, many birds, and butterflies), the total number of individuals; the quality of the occurrences, the number of protected occurrences; and threats.

- **S1** Extremely rare; usually 5 or fewer populations or occurrences in the state; or may be a few remaining individuals; often especially vulnerable to extirpation.
- **S2** Very rare; usually between 6 and 20 populations or occurrences; or with many individuals in fewer occurrences; often susceptible to becoming extirpated.
- **S3** Rare to uncommon; usually between 21 and 100 populations or occurrences; may have fewer occurrences, but with a large number of individuals in some populations; may be susceptible to large-scale disturbances.
- **S4** Common; usually >100 populations or occurrences, but may be fewer with many large populations; may be restricted to only a portion of the state; usually not susceptible to immediate threats.
- **S5** Very common; demonstrably secure under present conditions.

- **SA** Accidental in the state.
- **S#B** Breeding status of an organism within the state.
- **SH** Historically known from the state, but not verified for an extended period, usually > 15 years; this rank is used primarily when inventory has been attempted recently.
- S#N Non-breeding status within the state. Usually applied to winter resident species.
- **SR** Reported for Virginia, but without persuasive documentation that would provide a basis for either accepting or rejecting the report.
- SU Status uncertain, often because of low search effort or cryptic nature of the element.
- **SX** Apparently extirpated from the state.
- SZ Long distance migrant, whose occurrences during migration are too irregular, transitory and/or dispersed to be reliably identified, mapped and protected.
- **NA** Not Applicable- A conservation status rank in not applicable because the species is not a suitable target for conservation activities.

These ranks should not be interpreted as legal designations.

			G	Hobal and State Ranks based on 2018 VA-DCR/DNH - Virginia Department of	0		•	19)		
					sion of Natural Resources, Wildlife Diver					
GW	J	Species Name	Common Name	Range on or near GWJNFs	Habitat - Detail	VA State Status	GRank	VA SRank	WV SRank	Comments
				· · · · · · · · · · · · · · · · · · ·	TERTEBRATES					•
					Fish	r	1	1	1	
x	-	Cottus girardi	Potomac sculpin	Ridge and Valley. James R drainage, Cowpasture R. Widespread. Occupies all major hydrographic subdivisions of Potomac drainage, except on lower Piedmont and Coastal Plain. Avoids the Blue Ridge, to which it has ready access.	Aquatic-streams.		G4	\$3\$4	S4S5	
-	x	Chrosomus tennesseensis	Tennessee dace	Lick Ck, N Fk Holston R, Beaverdam Ck, M Fk Holston R.	Aquatic-streams.	Е	G3	S1		Synonym: Phoxinus tennesseensis
-	x	Cyprinella whipplei Etheostoma	Steelcolor shiner	In VA, known from only five sites in the Clinch R. In VA, known only from L Whitetop Laurel Ck; Tributary	Aquatic-streams, rivers.	т	G5	S1	S 4	Synonym: Notropis whipplei.
-	X X	chlorobranchium Notropis spectrunculus	Greenfin darter Mirror shiner	to Laurel Ck of S Fk of Holston R system. U, S, M Fk Holston; Clinch; Powell R; Smyth Co.	Aquatic-streams. Aquatic-streams, rivers.	Т	G4 G4	\$1 \$2		
-		Phenacobius								
-	x x	crassilabrum Uranidea baileyi	Fatlips minnow Black sculpin	Unimpounded lower S Fk Holston R, Whitetop Laurel Ck. Little R, U Clinch R, S Fk Holston R.	Aquatic-rivers. Aquatic-streams.		G3G4 G4Q	\$2 \$2		Sumonum Cattur kailani
-		• • • • • • • • • • • • • • • • • • • •			-					Synonym: Cottus baileyi.
х	_	Ambystoma tigrinum	Tiger salamander	Augusta Co.	Amphibian Seasonally dry sinkhole ponds.	Е	G5	S1		
_	x	Desmognathus	Shovel-nosed	Five sites near Whitetop Mtn in Grayson, Washington Cos.	Aquatic-streams.		G4	\$2 \$2		
_	_	marmoratus Plethodon shenandoah	salamander Shenandoah	Three isolated populations in SNP, Hawksbill Mtn, The Pinnacles, Stony Man Mtn. Erroneous records from Three	Talus slopes.	E	Gl	S1		
			salamander	Ridges, The Priest, Pompeii on the Pedlar RD.	D41-					
					Reptile					
x	-	Opheodrys vernalis	Smooth greensnake	Alleghany, Augusta, Bath, Craig, Highland, Page, Rockingham, Roanoke Cos.	Mesic habitats; wet meadows; bog and marsh edges; open woodlands.		G5	S3	S5	Synonym: Liochlorophis vernali
x	-	Plestiodon anthracinus	Coal skink	Alleghany, Augusta, Bath, Botetourt, Montgomery, Rockbridge, Rockingham Cos.	Humid, wooded or rocky hillsides (mixed pine- hardwoods). Under logs, rocks, leaf litter on forest floor.		G5	S3	S 2	Synonym: Eumeces anthracinus.
x	-	Virginia valeriae pulchra	Mountain earthsnake	Northwestern Highland Co.	perianous natuwous, intee natuwou-pine, second growth; short grassy slopes over sandstone. Found in rich deciduous woodlands, fields, pastures and gardens where the soil is loose enough to burrow		G5T3T4	S1S2	S2	
			•		Bird					•
х	х	Accipiter cooperii	Cooper's Hawk	Potts Mtn, Craig Co.; Mt. Rogers, Grayson, Smyth Cos.;	Woodlands, forest edges, river groves, deciduous		G5	S3B/S3N	S3B/S4N	
v			- -	Highland, Lee, Scott, Wise Cos. Alleghany, Giles, Grayson, Scott, Smyth, Tazewell,	woods, broken woodlands, along streams. Coniferous forests; woodland edges; mixed			6264	60D/6 /01	
x	x	Accipiter striatus	Sharp-shinned Hawk Northern Saw-whet	Washington Cos. Rare transient and winter visitor. Rare and very local summer resident at high elevations with summer records	woodlands, especially coniferous-birch-aspen forests.		G5	\$3\$4	S3B/S4N	
х	х	Aegolius acadicus	Owl	from Bath, Grayson, Highland, Smyth and Tazewell Cos. Breeding: Laurel Fk, Highland Co; Shenandoah Co; Mt Rogers, Grayson Co. Transient and winter visitor; winter resident in southwestern	Mixed coniferous-deciduous woods.		G5	S1B/S2N	S2B/S2N	
x	x	Aquila chrysaetos	Golden Eagle	VA and Highland Co. Rare Summer visitor. No firm breeding records. Common transient and uncommon winter resident.	Mostly forested ridgetops with scattered openings.		G5	SHB/S1N	S3N	
x	x	Catharus guttatus	Hermit Thrush	Common transent and uncommon winter restorn. Highland, Page, Russell Co; Shenandoah Min, Rockingham; Beartown Mtn, Tazewell; Whitetop Mtn, Mt Rogers, Grayson, Smyth, Washington Cos.	Northern and montane coniferous forests.		G5	\$1B/\$5N	S3B/S4N	
x	x	Catharus ustulatus	Swainson's Thrush	Rare summer resident on Mt. Rogers since 1966, Grayson Co; Beartown, Tazewell Co; Highland Co.	Dense shaded woods, mixed coniferous woods.		G5	S1B	S3B	
x	x	Certhia americana	Brown Creeper	Highland Co; Mt Rogers, Grayson, Smyth, Washington Cos.	Mature woods; dense coniferous, deciduous, mixed woodlands; wooded swamps with standing snags with loose bark.		G5	\$3B/\$5N	S3B/S4N	
х	х	Cistothorus platensis	Sedge Wren	Augusta, Bath, Bland Cos.	Wet meadows; damp, tall-grass meadows with scattered bushes.		G5	S1B/S1S2N	S1B	
x	x	Contopus cooperi	Olive-sided Flycatcher	Highland, Nelson, Smyth Cos.; Mt Rogers, Grayson, Smyth Cos.	Northern and montane coniferous forests.		G4	SHB	S1B	Synonym: Nuttallornis borealis.
x	x	Empidonax alnorum	Alder Flycatcher	Mt Rogers, Grayson Co. since 1974; Blacksburg; Bath, Highland, Tazewell Cos.	Alder swamps; near water in dense, low, damp thickets of alders, willows, sumacs, viburnum, elderberry, and red-osier dogwood.		G5	S1S2B	S3B	
-	x	Empidonax flaviventris	Yellow-bellied Flycatcher	Summer records since 1973, Mount Rogers, Grayson, Smyth Cos.	Predovery nar res over any tool and the source of the sour		G5	S1B	SHB	
x	x	Falco peregrinus	Peregrine Falcon	Hack sites late 80s and early 90s – Mt Rogers, Grayson; Cole Mtn, Amherst: Big Schloss, Shenandoah; Elliot Knob, Augusta; High Knob, Rockingham Cos. No nests, current migrant.	Nests on ledges or cliffs, buildings, bridges, quarry walls. Non-breeding sites, farmland, open country, lakeshores, broad river valleys, airports, cities.	т	G4	S1B/S2N	S1B/S2N	
x	x	Geothlypis philadelphia	Mourning Warbler	Locust Springs, Highland Co.; Elliott Knob, Augusta Co.; Paddy Knob, Bath Co.; Mount Rogers, Grayson, Smyth Cos.	Brushy, woodland clearings; forest edges; brushy edges of marshes and bogs; dense second-growth thickets.		G5	S1B	S3B	Synonym: Oporornis philadelph
х	х	Haemorhous purpureus	Purple Finch	Highland Co; Mt. Rogers and Whitetop Mtn, Grayson,	Spruce-Fir forests.		G5	S1B/S5N	S4B/S4N	Synonym: Carpodacus purpurei
x	-	Haliaeetus leucocephalus	-	Smyth, Washington Cos Potomac R, James R, New R, Upper Tennessee watersheds.	Feeds and nests on or near large lakes and rivers.		G5	S3S4B/S3S4 N		2016 VA-DCR/DNH, Rare Anir List: Grank (G5), VA SRank (S3B/S3N).
x	-	Lanius ludovicianus migrans	Migrant Loggerhead Shrike	Ridge & Valley (Shenandoah Valley).	Open grasslands with trees and shrubs, fencerows.	Т	G4T3Q	S1	S1B/S2N	2016 WV-DNR/WDU, Rare Animals List: Grank (G4T3Q), W SRank (S1B/S1N).
_	x	Limnothlypis swainsonii	Swainson's Warbler	Holston, Big Sandy drainages of the southwestern mountains; most abundant in Breaks SP, Dickenson Co.; Whitetop, Mt. Rogers, Smyth Co.; Wise Co.	Moist lower slopes of mountain ravines (≤ 2800') of Rhododendron and laurel species; sawtimber, pole stands of second-growth cove forests; Dense understory, vegetation.		G4	S2B	S3B	

GW	J	Species Name	Common Name	Range on or near GWJNFs	Habitat - Detail	VA State Status	GRank	VA SRank	WV SRank	Comments
x	x	Loxia curvirostra	Red Crossbill	Glen Alton, Giles Co.; Mt Rogers, Whitetop Mtn, Grayson, Smyth Cos.; Highland Co.; Shenandoah Mt. Area, Rockingham Co.	Associated with, but not confined to conifers; northern hardwood hemlocks and red spruce; On Shenandoah Mt in pine-oak woods.		G5	S1	S2N	2016 WV-DNR/WDU, Rare Animals List: Grank (G5), WV SRank (S2B/S2N).
x	-	Melospiza georgiana georgiana	Swamp Sparrow	Highland Co.	Prefers swampy wetlands with emergent vegetation; wetlands with bushes, brushy wet meadows, sloughs, bogs, swamps, freshwater marshes, along swampy shorelines of lakes.		G5T5	S1B/S4S5N	S3B/S4N	
x	x	Oreothlypis ruficapilla	Nashville Warbler	Augusta, Highland, Rockingham, Shenandoah, Warren Cos.; Mount Rogers, Grayson, Smyth Cos. No confirmed breeding records, but three adults with one fully fledged juvenile, 1986, Elliot Knob, Augusta Co.	Brushy sphagnum bogs, open second-growth woodlands, burned or cut areas, overgrown pastures, fields, woodland edges.		G5	S1B	S1B	Synonym: Vermivora ruficapilla.
x	x	Parkesia noveboracensis	Northern Waterthrush	Northwestern Highland Co.; Bath Co.; Peaks of Otter area; Mt Rogers, Grayson, Smyth, Washington Cos.	Cool, shady, wet, brushy areas with open pools and thickets along edges of swamps, ponds and wooded streams with numerous fallen trees. Woodlands and shrubs around standing water.		G5	S1B	S2B	Synonym: Seiurus noveboracensis.
х	x	Regulus satrapa	Golden-crowned Kinglet	Mt Rogers, Grayson Co.; Highland, Smyth, Washington, Wythe Cos.	Spruce-Fir forests.		G5	S2B/S5N	S4B/S4N	
х	x	Setophaga cerulea	Cerulean Warbler	Peaks of Otter area Bedford, Botetourt Cos.; Bath, Craig, Dickenson, Giles, Lee, Scott, Wise Cos.	Shady, mature upland woods. Prefers forests with tall deciduous trees and little undergrowth.		G4	S3S4B	S2B	Synonym: Dendroica cerulea.
x	x	Setophaga fusca	Blackburnian Warbler	Augusta Co.; Mountain Lake, Giles Co.; Laurel Fork, Highland Co.; Mount Rogers, Smyth, Grayson Cos.; Russell Co.	Upper canopy of mature conifer forests with few deciduous trees with sparse understory; shrubs around forest edges.		G5	S2B	S3B	Synonym: Dendroica fusca.
x	x	Setophaga magnolia	Magnolia Warbler	Northwestern Highland Co; Mt Rogers, Grayson, Smyth, Washington Cos; Russell, Scott Cos	Open coniferous or mixed coniferous-deciduous woodlands. Spruce-Fir forests; coniferous bogs; dense thickets of spruce-fir; old clearings with small conifers.		G5	S2B	S4B	Synonym: Dendroica magnolia.
x	x	Sitta canadensis	Red-breasted Nuthatch	Mt Rogers, Grayson, Smyth, Washington Cos.; Highland, Rockingham, Russell Cos.	Prefers coniferous forests, but sometimes occurs in mixed and deciduous woodlands.		G5	S2B/S4N	S4B/S4N	
x	x	Sphyrapicus varius	Yellow-bellied Sapsucker	In VA, rare and local summer resident. Amherst, Augusta, Bath, Highland Cos.; Mt Rogers, Grayson, Smyth Cos.	Deciduous, mixed deciduous-coniferous forests and woodlands with poplars. Usually > 3500'. Dead or live trees with heart rot for cavity nests.		G5	S1B/S4N	S1B/S3N	2016 WV-DNR/WDU, Rare Animals List: Grank (G5), WV SRank (S2B/S3N).
x	x	Troglodytes hiemalis	Winter Wren	Alleghany, Bland, Craig, Wise Cos.; Mt. Rogers area, Grayson, Smyth, Washington Cos.; Botetourt, Rockingham Cos.	Moist coniferous woodlands with low woody vegetation. Low lying cold bogs and swamps. Favors spruce-forests and dense, mixed and hardwood forests.		G5	S2B/S4N	S4B/S4N	Synonym: Troglodytes troglodytes.
х	x	Thryomanes bewickii altus	Appalachian Bewick's Wren	Historical records in Botetourt, Giles, Highland, Washington Cos.	Thickets, old fields, fencerows, old home sites.	Е	G5T2Q	SHB	S1	2016 WV-DNR/WDU, Rare Animals List: Grank (G5T2Q), WV SRank (SX).
х	х	Vermivora chrysoptera	Golden-winged Warbler	Augusta, Bath, Botetourt, Giles, Highland, Rockbridge, Tazewell, Washington Cos.	Brushy edge habitats; openings with saplings, forbs, and grasses.		G4	S3B	S1B	
Х	_	Lepus americanus	Snowshoe hare	Known from only three sites in Highland Co.	Mammal Spruce-Fir forests.	Е	G5	S1	S 3	
х	х	Lontra canadensis	Northern river otter	Millboro Springs; James R; Cowpasture R; N and S Fk Shenandoah R; Big Otter Ck; New R at McCoy.	Forested wetlands; herbaceous wetlands; riparian areas; scrub-shrub wetlands.		G5	S 4	S4	Also called North American river otter.
х	х	Martes pennanti	Fisher	No evidence of reproducing population in VA. Expanding from WV.	Red spruce and mixed hardwood forests.		G5	S1	S 3	
х	-	Microtus chrotorrhinus carolinensis	Southern rock vole	Alleghany Mtn, Bath Co.	Cool, moist, mossy talus under oaks/northern hardwoods.	Е	G4T3	S1	\$2	
х	х	Mustela nivalis	Least weasel	Upper piedmont and mountains.	Elevations 500'-3800' in pasturelands, brushy fence rows, weedy fence rows between hayfields, old fields.		G5	S 3	S 3	
х	x	Neotoma magister	Alleghany woodrat	Range in VA uncertain, sites are being monitored presently to determine status. Seems to be presently found over entire forest.	Rocky areas; Caves; large boulderfields.		G3G4	\$3	S3	
х	-	Sorex palustris punctulatus	Southern water shrew	Alleghany Mtn, Bath Co; Laurel Fork, Highland Co.	Riparian areas within spruce-fir forests and northern hardwoods.	Е	G5T3	S1S2	S1	
					VERTEBRATES					
				Snail (M Rock Camp Cave (1 mile from FS), McClung-Zenith Cave	ollusk, Class Gastropod)					
x	х	Fontigens tartarea	Organ Cave snail	Note Camp Cave (1 mile non 13), WC Grage Zeinh Cave (1.5 mile from FS), Monore Co., WV: Grage Zeinh Cave Pocahontas, Randolph, Tucker Cos., WV; Bath, Highland Cos., VA.	Caves. Inhabits cave streams under flat rocks.		G2	\$1\$2	S2	
x	-	Helicodiscus lirellus	Rubble coil	Rockbridge Co.	Calciphile; limestone rubble and rich fossiliferous shale talus. Found among leaf litter and limestone stones or talus, or rich shale scree, upon steep, forested slopes which are associated with certain rivers in the upper James River watershed, including Maury R & Ker's CK.	Е	G1	S1		
-	х	Paravitrea reesei	Round supercoil	Monroe Co., WV. Grayson, Montgomery, Pulaski, Smyth Cos., VA.	Calcareous woodlands and glades. Prefers moist environments.		G3	S2	S2	
			Par. 3. 1. 7	Mussel (Mollusk, Class Bivalvia)			<u></u>	<u></u>	
_	x x	Leptodea fragilis Ligumia recta	Fragile papershell Black sandshell	Lee, Russell, Scott, Wise Cos. Lower reaches M Fk Holston R, Washington Co.; N Fk Holston R, Scott Co. near VA/TN border; Clinch R from	Aquatic-streams, rivers. Aquatic-rivers.	Т	G5 G5	\$1 \$2	\$2 \$2	
	х	Truncilla truncata	Deertoe	Dungannon; Scott Co. near VA border Only in Clinch R from Dungannon, Scott Co. to VA/TN	Aquatic-rivers.	Е	G5	S1	S1	
			l	border; Powell R from Poteet Ford, Lee Co. to VA-TN line.	pider (Arachnid)	I	I		I	I
х	_	Amaurobius borealis	An amaurobiid	Known from only one site in VA: Tomahawk Mtn,	Mixed hardwoods.		G5	S1S3		
х	_	Clubiona spiralis	spider A two-clawed hunting spider	Rockingham Co. Known from only one site in VA: Tomahawk Mtn, Rockingham Co.	Mixed hardwoods.		G4	S1S3	SNR	Also called a Leafcurling sac spider.
х	x	Phanetta subterranea	A cave obligate spider	Ridge and Valley (common and widespread); Frederick to Lee Cos.	Caves.		G5	S 4	S 3	out spider.
	Х	Xysticus emertoni	Emerion's crao	Whitetop area of Mt. Rogers, Grayson Co	Open meadows.		G5	S1S3		
			Orpheus cave		rachnid, Order Pseudoscorpionida)					
-	Х	Kleptochthonius orpheus	pseudoscorpion	Patton Cave, Monroe Co., WV.	Caves.		G1		S1	
		Stygobromus	Cumberland cave		ustaceans, Order Amphipoda)					
-	х	cumberlandus	amphipod	Lee, Scott, Wise Cos.	Aquatic-caves.		G3G4	S1S2		
_	х	Stygobromus estesi	Craig County cave amphipod Montgomery County	Caves in U Sinking Ck Valley and Potts Ck, Poverty Hollow seeps, Captain seeps.	Aquatic-caves, seeps.		G4	S3		
-	х	Stygobromus fergusoni	Montgomery County cave amphipod	Botetourt, Montgomery Cos.	Aquatic-caves.		G2G3	S1		

GW	J	Species Name	Common Name	Range on or near GWJNFs	Habitat - Detail	VA State Status	GRank	VA SRank	WV SRank	Comments
х	-	Stygobromus morrisoni	Morrison's cave amphipod	Bath, Highland Cos., VA; Hardy, Pendleton Cos., WV.	Caves.		G2G3	S1S2	S1	
-	х	Stygobromus redactus	Patton cave stygobromid	Patton Cave, near Gap Mills, Monroe Co., WV.	Caves. Small, mud-bottomed seep pools.		G1		S1	
		Stygobromus sp. nov.	an amphipod Sherando spinosoid	Scott Co. Endemic to VA, apparently limited to the Sherando/Big	Aquatics - Caves.					
Х	-	Stygobromus sp. 7	amphipod	Levels area, Augusta Co.	Springs.		G2	S2		
-	-	Stygobromus sp. 17	Massanutten spring amphipod	No data.	No data.		G2	\$2		
-	-	Stygobromus sp. 18	Big Levels spring amphipod	No data.	No data.		G1?	S1?		
_	х	Stygobromus sp. 19	an amphipod Shenandoah	Scott Co.	Caves.		G1	S1		
-	-	Stygobromus sp. 23	Mountain spring amphipod	No data.	No data.		G1?	S1?		
		0.98000 op 11		Isopod (Cr	ustaceans, Order Isopoda)					
х	-	Caecidotea holsingeri	Greenbrier Valley cave isopod	Ridge and Valley; 10 sites throughout Allegheny, Bath, Giles, Highland Cos., VA.; Greenbrier Co., WV.	Caves and springs.		G5	\$3	S 3	
				Millip	ede (Class Diplopoda)					
_	X	Brachoria cedra	Cedar millipede Pennington Gap	Jonesville, Lee Co.; High Knob, Wise Co. Known only from Pennington Gap and Cave Spring	Cedar glades. Leaf litter within mixed hardwoods.		G2G3 G1	S2S3 S1		
-	х	Brachoria dentata	mimic millipede Hungry Mother	Recreation Area, Lee Co.	Leaf litter, deciduous forests.					
-	х	Brachoria eutypa ethotela	millipede	Pine Mtn above Troutdale.	Leaf litter, deciduous forests.		GNRTNR	\$3		
-	х	Brachoria insolita	A millipede	Known from only two sites: High Knob area, Scott, Wise Cos.	Leaf litter within mixed hardwoods.		G1	S1		
-	х	Buotus carolinus	A millipede	Brush Mt;, Whitetop Mtn; Apple Orchard Mtn; Tazewell Beartown.	Beech leaf litter, deciduous forests.		G3	S 3		
х	-	Cleidogona fidelitor	Faithful millipede	Known from only one site: Mt. Torry Furnace near Sherando Lake, Augusta Co.	Leaf litter within mixed hardwoods.		G2G4	S2S4		
-	х	Cleidogona hoffmani	cleidogonid	Mt Rogers, Whitetop Mtn, Elk Garden; Hamilton cave (private) Bland Co.	Mountaintop species, leaf litter, deciduous forests.		G3	S2S3		
_	х	Cleidogona lachesis	A millipede	Mt Rogers & Whitetop Mtn.	Beech leaf litter, deciduous forests.		G2	S1		
-	х	Conotyla aeto	Aeto millipede	Known from only one site in VA: Burks Garden area, Tazewell Co.	Leaf litter within mixed mesic hardwoods.		G1	S1		
-	х	Conotyla celeno	Celeno millipede	Known from only one site in VA: Comers Rock area of Mt Rogers, Grayson, Wythe Cos.	Leaf litter within mixed hardwoods.		G1	S1		
-	х	Dixioria fowleri	Fowler's millipede	Damascas; 1/2 mile west of NRA office; Tazewell	Leaf litter, deciduous forests.		G2T2	S2		
	x	Dixioria pela coronata	A millipede	Besteven Endemic to Mt Rogers.	Leaf litter, northern hardwood and spruce-fir forests.		G2T2	S2		
-		1	Mountain		Altitudinally restricted, >5000'.					
х	-	Nannaria shenandoah	xystodesmid	One site: along Long Run Road, Rockingham Co. Known from only three localized and disjunct sites: Potts	Leaf litter, mixed oak forest.		Gl	S1		
-	х	Rudiloria trimaculata tortua	A millipede	Mountain, Craig Co.; Mountain Lake, Giles Co.; Peaks of Otter, Bedford Co. Griffith Knob, Alleghany Co.; near Mountain Grove	Leaf litter within mixed hardwoods.		G5T2	S2		
Х	-	Pseudotremia alecto	A millipede	Saltpetre Cave, Bath Co.	Leaf litter, deciduous forests.		GNR	SNR		
Х	х	Semionellus placidus		Hawksbill Mtn; Apple Orchard Mtn; Tomahawk Mtn.	Leaf litter, deciduous forests.		G3	S3 (old rank S2)		
-	х	Zygonopus packardi	Packards blind cave millipede	Hopkins Cave, Starnes Cave, Giles Co.; Hamilton Cave, Bland Co.; Tawny Cave, (private) Giles Co.	Caves.		G4	\$3	S 2	Synonym: Trichopetalum packardi.
х	-	Zygonopus weyeriensis	Grand Caverns blind cave millipede	Breathing Cave, Star Chaple Cave, Bath Co.; Mystic Cave, Pendleton Co., WV.	Damp areas in caves on organic debris.		G4	S 2	S 2	Synonym: Trichopetalum weyeriensis.
			•		(Insect, Order Chilopoda)					
Х	_	Nampabius turbator	A cave centipede	One known site: Low Moor cave, Alleghany Co. Springtail (Caves. Insects, Order Collembola)		G1G2	S1		
х	-	Cliforga alleghaniensis	a springtail	Known from only one site in VA: Warm Springs Mtn, James River RD.	Forested area with predominantly oak, and rhododendron understory.		G1?	S1?		
х	x	Pseudosinella gisini virginia	A cave springtail	Spangler Cave, Indian Burial Cave, Lee Co.; Daugherty Cave, Russel Co.; Greenbrier, Monroe, Pocahontas Cos., WV.	Caves.		G3G4T2	\$2		
х	х	Pygmarrhopalites	A cave springtail	Augusta, Bath, Highland, Lee, Wise Cos.	Caves.		G4	\$3		
	х	carolynae Pygmarrhopalites	A cave springtail	Giles, Lee, Wise Cos.	Caves.		G2G3	\$2\$3	S1	Synonym: Arrhopalites carolynae
		commorus	pringuin		(Insects, Order Diplura)		3203	2000		Synonym: Arrhopalites commorus
	x	Litocampa holsingeri? sp.	A dipluran	3 caves, Scott Co.	Caves.		G2	S1S2		
		4?	-		ect, Order Ephemeroptera)			1		1
-	Х	Leptophlebia johnsoni	Johnson's pronggill	One location: Lewis Fk, north slope Mt Rogers.	Aquatic-streams.		G4	S1		
			mayfly		(Insects, Order Odonata)	I		I	I	1
х	х	Calopteryx angustipennis	Appalachian jewelwing	On island below ford of Craig Ck at Rt. 786, Botetourt Co.;	Aquatic-streams.		G4	S3	S3	
х	\vdash	Enallagma annexum	Jewelwing Northern bluet	along Passage Ck at Elizabeth Furnace, Shenandoah Co. Buck Run ponds near Locust Springs picnic area, Highland	Aquatic-ponds, still water.		G5	S1	S2	See and the second s
x	-		Hagen's bluet	Co. Buck Run ponds near Locust Springs picnic area, Highland			G5	\$3	\$3\$4	Synonym: Enallagma cyathigerum.
	-	Enallagma hageni	-	Co. Buck Run ponds near Locust Springs picnic area, Highland	Aquatic-ponds, streams.					
X X	-	Lestes disjunctus Nehalennia intergricollis	Northern spreadwing Southern sprite	Co. Maple Flats area, Augusta Co.	Aquatic-ponds, streams. Aquatic-ponds, still water.		G5 G5	\$2 \$3	S3	
X		Nehalennia intergricouis	Southern sprite Sedge sprite	Buck Run ponds near Locust Springs picnic area, Highland	Aquatic-ponds, still water. Aquatic-ponds, sphagnum bogs, still water.		G5	S1S2	S3	
				Co. Dragonfly		-		1	1	1
х	_	Aeshna canadensis	Canada darner	Buck Run Ponds near Locust Spring picnic area, Highland Co.	Aquatic-ponds, still water.		G5	S1	S3	
х	-	Aeshna tuberculifera	Black-tipped darner	Pond Flat, Alleghany Co.; Potts Pond, Alleghany, Craig Co.; Maple Flats, Augusta Co.; Buck Run Ponds near	Aquatic-ponds, streams.		G4	\$2\$3	S3	2016 VA-DCR/DNH, Rare Animals List: Grank (G4), VA SRank (S2S3).
		Aashna vartili-	Green-striped darner	Locust Spring picnic area, Highland Co. Buck Run ponds near Locust Springs picnic area, Highland	Aquatic-nonds streams	-	G5	S1	\$2\$3	List. Otalik (04), VA SKalik (5253).
v	1				Aquatic-ponds, streams.	I	0.5	51	3233	1
x x	-	Aeshna verticalis Anax longipes	Comet darner	Co. Quarles Lake, Big Levels, Augusta Co.	Aquatic-ponds.		G5	\$3	S3	
	-		-	Co. Quarles Lake, Big Levels, Augusta Co. Buck Run Ponds near Locust Spring picnic area, Highland	Aquatic-ponds. Aquatic-ponds, streams.		G5 G5	S3 SH	\$3	

GW	J	Species Name	Common Name	Range on or near GWJNFs	Habitat - Detail	VA State Status	GRank	VA SRank	WV SRank	Comments
х	-	Cordulegaster diastatops	Delta-spotted spiketail	Buck Run Ponds near Locust Spring picnic area, Highland	Aquatic-ponds, streams.		G5	S1	S3S4	
х	_	Cordulia shurtleffi	American emerald	Buck Run Ponds near Locust Spring picnic area, Highland	Aquatic-ponds, streams.		G5	\$3	G4	
x	_	Epitheca canis	Beaverpond baskettail	Co. Buck Run Ponds near Locust Spring picnic area, Highland Co.	Aquatic-ponds, streams.		G5	S1	S1	2016 VA-DCR/DNH, Rare Animals List: Grank (G4), VA SRank (SH).
х		C I I I I I I		Share Flast Dr. 250 and Hasherton Hisbland Co.	A		G4	S1	S 3	Synonym: Gomphus borealis. Animals List: Grank (G4), WV
л	- X	Gomphus descriptus Gomphus fraternus	Harpoon clubtail Midland clubtail	Shaws Fk at Rt. 250 near Headwaters, Highland Co. Phillips Ck, Wise Co.	Aquatic-ponds, streams. Aquatic-ponds, streams.		G5	\$1 \$2	\$5 \$2	SRank (S2S3).
x	x	Lanthus parvulus	Northern pygmy clubtail	Highland, Montgomery Cos., VA; Trout Branch, WV.	Aquatic-streams.		G4G5	S 2	S3	2016 VA-DCR/DNH, Rare Animals List: Grank (G4), VA SRank (S2).
х	_	Leucorrhinia frigida	Frosted whiteface	Buck Run Ponds near Locust Spring picnic area, Highland	Aquatic-ponds, streams.		G5	SH		
х	-	Leucorrhinia hudsonica	Hudsonian whiteface	Buck Run Ponds near Locust Spring picnic area, Highland Co.	Aquatic-ponds.		G5	S1	S 3	
х	х	Leucorrhinia intacta	Dot-tailed whiteface	Buck Run Ponds near Locust Spring picnic area, Highland Co.; Potts bog, Craig Co.	Aquatic-ponds, streams.		G5	S 3	S4	
х		Ladona julia	Chalk-fronted	Buck Run Ponds near Locust Spring picnic area, Highland	Aquatic-ponds, streams.		G5	\$2\$3	S4	Also called Chalk-fronted corporal
	x	Ophiogomphus incurvatus	corporal skimmer	Co.			G3T2T3	S1	SX	skimmer. Synonym: Ophiogomphus
-	л	alleghaniensis	Allegheny snaketail	Rich Ck, Giles Co. Buck Run Ponds near Locust Spring picnic area, Highland	Aquatic-streams.					alleghaniensis.
Х	-	Phanogomphus borealis	Beaverpond clubtail	Co.	Aquatic-ponds, streams.		G5	S1	SX	
х	x	Rhionaeschna mutata	Spatterdock darner	Bullpasture River gorge near Williamsville, Highland Co; Shenandoah Pond, Augusta Co; marsh near Paint Bank, Craig Co.	Aquatic-ponds.		G4	S2	S1	Synonym: Aeshna mutata.
х	-	Somatochlora elongata	Ski-tipped emerald	Bearwallow Run Beaver ponds; Buck Run ponds near Locust Spring Picnic area; headwaters of Slabcamp Run; headwaters of S ranch Locust Spring Run, Highland Co.	Aquatic-ponds, streams.		G5	\$1\$2	S2	2016 WV-DNR/WDU, Rare Animals List: Grank (G5), WV SRank (S3).
Х	-	Somatochlora williamsoni	winianison's	Buck Run beaver ponds, Locust Springs, Highland Co.	Aquatic-ponds, streams.		G5	SH		
x	-	Sympetrum obtrusum	White-faced meadowhawk	Bearwallow Run beaver ponds; Buck Run ponds near Locust Spring Picnic area; headwaters of Slabcamp Run, Highland Co.	Aquatic-ponds, streams.		G5	S2	S 3	
Х	-	Tramea onusta	Red saddlebags	Green Pond, Big Levels, Augusta Co.	Aquatic-ponds, streams.		G5	S1	S1	
	Х	Acroneuria kosztarabi	Virginia stonefly	Station Spring Ck, Tazewell Co.	Aquatic-streams.		G1G2	S1S2	1	
_	X	Isoperla major		Burkes Garden, Tazewell Co.	Aquatic-streams.		G1	S1		
	-1		Appalachian tiger	Alleghany, Bath, Highland, Lee, Rockbridge, Washington,	e (Insects, Coleoptera)					
х	х	Cicindela ancocisconensis	beetle	Wise Cos.	Riparian - sandy/silty edges of streams and rivers.		G3	S2	S3	
-	х	Cyclotrachelus incisus	A ground beetle	Breaks Interstate Park, Dickenson Co. Not on GWJ property.	Dry, well drained site, red maple, magnolia, mountain laurel.		G4	S1		
х	х	Hydraena maureenae	Maureen's hydraenan minute moss beetle	Alleghany, Bath, Botetourt, Bland, Craig, Cos.	Interstitial water in riparian-shale substrate along stream edge.		G2?	S2?		
-	х	Pseudanophthalmus fuscus	A cave beetle	Flecher's, Fulton, Patton caves, Monroe Co, WV.	Caves.		G4		S2	
х	х	Pseudanophthalmus hypertichosis	A cave beetle	Greenbrier, Monroe, Pocahontas, Randolph Cos, WV.	Caves.		G5		S 3	
х	-	Pseudanophthalmus limicola	Maddens cave beetle	Bakers Cave, Rockingham Co; Maddens Cave, Shenandoah Wild Cave, Shenandoah Caverns, Shenandoah Co.	Caves.		G1G2	S1	-	
х	_	Pseudanophthalmus nelsoni	Nelson's cave beetle	Arritt Mill Tunnel Cave, Blue Spring Cave, Alleghany Co.	Caves.		G1G2	S1		
х	-	neisoni Pseudanophthalmus petrunkevitchi	Petrunkevitch's cave beetle	Woods Cave, Page Co.; Skyline Caverns, Woods Cave, Warren Co.	Caves.		G1G2	S1		
х	x	Sphaeroderus schaumii	Schaum's false snail- eating beetle		Mixed hardwoods.		G4	S2		
			5	Co. Caddisfly (Insects, Order Tricoptera)			l		
х		Nemotaulius hostilis	A limnephilid	Buck Run beaver ponds, Locust Springs, Highland Co.	Boreal type wetlands, beaver ponds.		G5	S1	SNR	
	-		caddisfly		(nsects, Order Lepidoptera)					
x	x	Boloria selene	Silver-bordered fritillary	Bath, Giles, Highland, Nelson Cos.	Herbaceous wetland, scrub-shrub wetland.		G5	S2	S3	
x	x	Callophrys polios	Hoary elfin	Augusta, Highland, Roanoke Cos.	Rocky slopes and ridges; outcrops, dry rocky forests and forest edges; acid bogs.		G5	S1S3	SH	
х		Colias interior	Pink-edged sulphur	In VA, records are only from higher mountains of Highland	Canadian Life Zones with acidic soils; > 3280'; forest openings; beaver meadows; rocky balds; upland dry		G5	S1S2	S1	Synonym: Incisalia polia.
	-	contas interior	r nik eugen suipnu	Co. Augusta, Frederick, Giles, Highland, Lee, Rockingham,	fields; heaths; barrens; burn scars.			5152	51	
х	х	Euchloe olympia	Olympia marble	Shenandoah Cos.	Shale barrens and slopes; openings and right of ways. Moist meadows and pastures in northern part of		G5	S2	S1	2018 VA-DCR/DNH, Rare Plants List: Grank (G4G5), VA SRank (S2).
х	х	Phyciodes batesii	Tawny crescent	No data.	range; dry rocky sparsely wooded ridges or hillsides.		G5	SH	SX	Liste Crearly (CATEL) MA CD 1
х	x	Phyciodes batesii batesii	Tawny crescent	Mountain Lake, Giles Co; Bedford, Botetourt, Frederick Cos.	Moist meadows and pastures in northern part of range; dry rocky sparsely wooded ridges or hillsides.		G4G5T1	SX		List: Grank (G4T1), VA SRank (SX).
х	-	Phyciodes cocyta	Northern crescent	Augusta, Bath Cos.	Shale barrens; bare rock/talus/scree; old fields; mixed conifer-hardwood forests.		G5	S1S3	S2	
х	-	Speyeria atlantis	Atlantis fritillary	Augusta, Highland Cos.	Canadian Life Zones; cool open woods; along woodland streams; upland pastures; clearings.		G5	S2	S2S3	
х	x	Speyeria diana	Diana fritillary	Blue Ridge, Ridge & Valley.	Grasslands-shrublands, near streams with thistles and milkweeds. Larval host plant, violets, Viola spp.		G3G4	S3	S2	
			-		nsects, Order Lepidoptera)			~~	~-	
х	х	Euphyes bimacula	1 wo-spotted skipper	Augusta, Highland, Montgomery Cos.	Bogs/fens; herbaceous wetlands; shrub wetlands.		G4	S2	S1	
		Anaplectoides	Drown lined 4-1	Moth (Ins	sects, Order Lepidoptera)			1		
-	х	brunneomedia	Brown-lined dart moth	Grayson Highlands, Giles, Smyth Cos.	Mountains at high elevations.		G4	S2	SU	
	х	Catocala marmorata	Marbled underwing	Montgomery Co.	Breeding: mainly riparian forest areas; mostly mature, mesic hardwood forests.		G3G4	S 2		
-										
- X	x	Catocala pretiosa pretiosa	Precious underwing	Blue Ridge, Ridge and Valley.	Headwaters swamps; wet swales in pine barrens.		G4T2	SH		

GW	J	Species Name	Common Name	Range on or near GWJNFs	Habitat - Detail	VA State Status	GRank	VA SRank	WV SRank	Comments
-	-	Synanthedon castaneae	Chestnut clearwing moth	No data.	Mixed hardwoods; Prefers Quercus and Castanea.		G3G5	SH		
		L		Bee (Inse	ect, Order Hymenoptera)					2016 VA-DCR/DNH. Rare Animals
_	_	Bombus terricola	Yellow-banded	No data.	Select food plants: Vaccinium, Salix (Willows), Rosa (Roses), Rubus, Lonicera (Honeysuckles), Solidago		G3G4	SU		List: Grank (G2G4), VA SRank
			bumble bee	NON I	(Goldenrods), Asters.					(SU).
				NON-V	VASCULAR PLANTS Lichen					
х		Arctoparmelia centrifuga	Concentric ring	Pendleton, Tucker Cos, WV.	High elevations. Arctic/boreal disjunct. Saxicolous		G5	S1		
х	_	Buellia stellulata	lichen Button lichen	Blue Ridge; Shenandoah National Park.	(grows on rocks). Disjunct from the western US.		GNR	S1		Also called Disc lichen.
-	х	Cetrelia monachorum	Sea-storm lichen	Mt. Rogers, Grayson, Smyth Cos.	High elevation, spruce fir forests. Collected on Fagus.		G2G4	SU		List: Grank (G2G4), VA SRank (SH).
x	x	Cladonia coccifera	A cladonia	Blue Ridge; Shenandoah National Park.	Arctic/Boreal species disjunct in higher Appalachians. Found on soils and humus covered rocks in open woods.	_	G5	S1?		Also called Cup lichen.
-	x	Hypotrachyna lividescens	A loop lichen	Near Raven Cliff Karst Area, just southwest of Collins Cove Horse Camp; 2.1 mile south of intersection with Pope Rd.; along Cole Branch Drive, Washington Co.; Abrams Falls, NW of Bristol. Grayson, Wythe, Washington Cos.	No data.		GNR	S1		
х	_	Melanelia stygia	Alpine camouflage lichen	Pendleton Co, WV.	On exposed rocks in eastern Canada and New England southward in the mountains to TN.		G5	S3?	S2	Also called Stygian black-parmelia.
х	_	Parmelia omphalodes	Smoky crottle	Page Co.	No data.		G5	\$2		2018 VA-DCR/DNH, Rare Plants List: Grank (G2G4), VA SRank (S2?). Also called Smoky shield lichen.
x	x	Peltigera hydrothyria	Hydrothyria lichen	Augusta, Amherst, Alleghany, Bedford, Botetourt, Giles, Highland, Madison, Nelson, Rockbridge, Shenandoah, Smyth, Wythe Cos. VA.; Pendleton Co WV. Blue Bidrey Chemenderk Neurismed Development	Aquatic - in streams/springs/cascades. Grows at or below water level in cool, clear, partially-shaded streams.		G4	S1		Synonym: Hydrothyeria venosa.
X X		Porpidia lowiana Porpidia tuberculosa	A boulder lichen A boulder lichen	Blue Ridge; Shenandoah National Park. Blue Ridge; Shenandoah National Park.	Arctic / Boreal disjunct. Grows on acid rocks. Arctic / Boreal disjunct. Grows on acidic rocks in the		G2G3 G2G4	S1 S1		
~	- X				open. No data				<u>├</u> ──	2018 VA-DCR/DNH, Rare Plants
-	x	Psilolechia clavulifera	A lichen Speckled shield	Whitetop Mtn, Grayson, Smyth, Washington Cos.	No data.		GNR			List: Grank (GNR), VA SRank (S1).
x x	-	Punctelia semansiana Stereocaulon glaucescens	lichen	Pendleton Co. WV. Blue Ridge; Shenandoah National Park; Pendleton Co, WV.	No data. Grous on soil		GNR G4G5	\$1 \$2?		Synonym: Punctelia graminicola. 2018 VA-DCR/DNH, Rare Plants List: Grank (G3), VA SRank (S2?).
-	- X	Usnea angulata	A beard lichen	0.28 mile SSE of Hale Spring and 6 mile SW of	No data.		G3G5			Also called Snow lichen. 2018 VA-DCR/DNH, Rare Plants List: Grank (G3G5), VA SRank (S1)
				Nicklesville, along Copper Creek, Scott Co.	Liverwort					(00000, 000000, 0000000, 0000000, 0000000
_	X X	Frullania oakesiana Metzgeria fruticulosa	A liverwort A liverwort	Mt Rogers & Whitetop Mtn. Whitetop Mtn.	Bark in spruce-fir forests. Bark in spruce-fir forests, >5000'.		G3? G2Q	S? S?		
-	x	Lejeunea ruthii	A liverwort	Amherst, Dickenson, Giles Cos.	Occurs most commonly in mixed mesophytic and Oak Hickory forests, but extend into Fraser Fir-Red Spruce climax forest.		G3G4	SU		2018 VA-DCR/DNH, Rare Plants List: Grank (G3G4), VA SRank (S1)
	x	Plagiochasma rupestre	A liverwort	Giles Co.	Sandstone outcrops in a partially shaded xeric mixed		G5			2018 VA-DCR/DNH, Rare Plants List: Grank (G5), VA SRank (S1).
-					oak-hickory forest. Moss					List. Otalik (05), VA SKalik (51).
-	х	Sphagnum angustifolium	Narrowleaf peatmoss	s Giles, Grayson Cos, VA; Greenbrier, Pocahontas Cos, WV	Above water level in open acid bogs; dry margins of open woodland fens.		G5	S1S2	S1	
-	x	Sphagnum capillifolium	Pom-pom peatmoss	Giles, Grayson, Smyth Cos, VA; Pocahontas Co, WV.	On moist humus and rocks in Spruce Fir forests; uncommon at lower elevations on rock exposures; heath mires and spray waterfalls.		G5	S1S2		Also called Northern peatmoss.
-	x	Sphagnum fimbriatum	A peatmoss	Smyth Co, VA; Pocahontas Co, WV.	Loose carpets along edges in open fens; margins of bogs; spring seeps; on rocks and wet depressions in Spruce Fir forests at high elevations.		G5	S3?		Also called Fringed bogmoss.
-	х	Sphagnum flexuosum	Flexuous Peatmoss	Giles Co. (Wythe Co record needs verification)	Shrub and graminoid bogs; margins of vegetation mats; high elevation Spruce Fir forests.		G5	S1S2		
	Х	Sphagnum fuscum	Brown peatmoss Girgensohn's	Giles Co.	Short compact cushions along weak, poor fens.					
-	х	Sphagnum girgensohnii					G5	SH		
-	х		Peatmoss	Giles, Washington Cos, VA; Pocahontas Co, WV.	High elevation Spruce-Fir forests forming carpets on humus and large rocks; Possibly at waterfalls.		G5 G5	SH S1S2		
_	Х	Sphagnum quinquefarium		-	humus and large rocks; Possibly at waterfalls. Sheltered seepage areas; wet dripping cliffs; sloping					Also called Five-ranked bogmoss.
Х		Sphagnum rubellum	Peatmoss Five-rowed peatmoss Red peatmoss	Carroll, Giles, Grayson, Page, Smyth Cos. Giles, Grayson , Smyth Cos, VA; Pocahontas WV.	humus and large rocks; Possibly at waterfalls. Sheltered seepage areas; wet dripping cliffs; sloping banks in mountains; peaty soil in swamps. Hummocks and small carpets in Spruce Fir forests.		G5 G5 G5	\$1\$2 \$4\$5 \$2		
	X	Sphagnum rubellum Sphagnum russowii	Peatmoss Five-rowed peatmoss Red peatmoss Russow's peatmoss	Carroll, Giles, Grayson, Page, Smyth Cos. Giles, Grayson , Smyth Cos, VA; Pocahontas WV. Giles, Grayson, Rockingham Cos.	humus and large rocks; Possibly at waterfalls. Sheltered seepage areas; wet dripping cliffs; sloping banks in mountains; peaty soil in swamps. Hummocks and small carpets in Spruce Fir forests. Cushions and small mats at edges of heath bogs.		G5 G5 G5 G5	\$1\$2 \$4\$5 \$2 \$3		2018 VA-DCR/DNH, Rare Plants List: Grank (G5), VA SRank (S2).
	X X X	Sphagnum rubellum	Peatmoss Five-rowed peatmoss Red peatmoss	Carroll, Giles, Grayson, Page, Smyth Cos. Giles, Grayson , Smyth Cos, VA; Pocahontas WV. Giles, Grayson, Rockingham Cos. Grayson, Tazwell Cos. Giles, Russell Cos, VA; Pocahontas Co, WV.	humus and large rocks; Possibly at waterfalls. Sheltered scepage areas; wet dripping cliffs; sloping banks in mountains; peaty soil in swamps. Hummocks and small carpets in Spruce Fir forests. Cushions and small mats at edges of heath bogs. No data. Small carpets in heath bogs and Spruce-Fir forests.		G5 G5 G5	\$1\$2 \$4\$5 \$2		2018 VA-DCR/DNH, Rare Plants
	х	Sphagnum rubellum Sphagnum russowii Sphagnum subsecundum	Peatmoss Five-rowed peatmoss Red peatmoss Russow's peatmoss Subsecund peatmoss	Carroll, Giles, Grayson, Page, Smyth Cos. Giles, Grayson , Smyth Cos, VA; Pocahontas WV. Giles, Grayson, Rockingham Cos. Grayson, Tazwell Cos. Giles, Russell Cos, VA; Pocahontas Co, WV. VAS	humus and large rocks; Possibly at waterfalls. Sheltered scepage areas, wet dripping cliffs; sloping banks in mountains; peaty soil in swamps. Hummocks and small carpets in Spruce Fir forests. Cushions and small mats at edges of heath bogs. No data.		G5 G5 G5 G5	\$1\$2 \$4\$5 \$2 \$3 \$1		2018 VA-DCR/DNH, Rare Plants List: Grank (G5), VA SRank (S2).
X	х	Sphagnum rubellum Sphagnum russowii Sphagnum subsecundum	Peatmoss Five-rowed peatmoss Red peatmoss Russow's peatmoss Subsecund peatmoss	Carroll, Giles, Grayson, Page, Smyth Cos. Giles, Grayson , Smyth Cos, VA; Pocahontas WV. Giles, Grayson, Rockingham Cos. Grayson, Tazwell Cos. Giles, Russell Cos, VA; Pocahontas Co, WV.	humus and large rocks; Possibly at waterfalls. Sheltered seepage areas; wet dripping cliffs; sloping banks in mountains; peaty soil in swamps. Hummocks and small carpets in Spruce Fir forests. Cushions and small mats at edges of heath bogs. No data. Small carpets in heath bogs and Spruce-Fir forests. SCULAR PLANTS Wet soil; Streambanks, seeps, seepage swamps.		G5 G5 G5 G5	\$1\$2 \$4\$5 \$2 \$3 \$1		2018 VA-DCR/DNH, Rare Plants List: Grank (G5), VA SRank (S2).
х	х	Sphagnum rubellum Sphagnum russowii Sphagnum subsecundum Sphagnum subtile Alnus incana ssp. rugosa Anaphalis margaritacea	Peatmoss Five-rowed peatmoss Red peatmoss Russow's peatmoss Subsecund peatmoss Delicate peatmoss Speckled alder Pearly everlasting	Carroll, Giles, Grayson, Page, Smyth Cos. Giles, Grayson , Smyth Cos, VA; Pocahontas WV. Giles, Grayson, Rockingham Cos. Grayson, Tazwell Cos. Giles, Russell Cos, VA; Pocahontas Co, WV. VAS Augusta, Nelson, Page Cos. Augusta, Highland, Rockbridge Cos.	humus and large rocks; Possibly at waterfalls. Sheltered scepage areas, wet dripping cliffs; sloping banks in mountains; peaty soil in swamps. Hummocks and small carpets in Spruce Fir forests. Cushions and small mats at edges of heath bogs. No data. Small carpets in heath bogs and Spruce-Fir forests. SCULAR PLANTS Wet soil; Streambanks, seeps, seepage swamps. Various high elevation habitats, chiefly in dry, open areas.		G5 G5 G5 G5 G5 G5 G5 G5 G5	S1S2 S4S5 S2 S3 S1 S3 S2 S3	 	2018 VA-DCR/DNH, Rare Plants List: Grank (G5), VA SRank (S2).
	х	Sphagnum rubellum Sphagnum russowii Sphagnum subsecundum Sphagnum subtile Alnus incana ssp. rugosa	Peatmoss Five-rowed peatmoss Red peatmoss Russow's peatmoss Subsecund peatmoss Delicate peatmoss Speckled alder	Carroll, Giles, Grayson, Page, Smyth Cos. Giles, Grayson , Smyth Cos, VA; Pocahontas WV. Giles, Grayson, Rockingham Cos. Grayson, Tazwell Cos. Giles, Russell Cos, VA; Pocahontas Co, WV. VAS Augusta, Nelson, Page Cos.	humus and large rocks; Possibly at waterfalls. Sheltered scepage areas, wet dripping cliffs; sloping banks in mountains; peaty soil in swamps. Hummocks and small carpets in Spruce Fir forests. Cushions and small mats at edges of heath bogs. No data. Small carpets in heath bogs and Spruce-Fir forests. SCULAR PLANTS Wet soil; Streambanks, seeps, seepage swamps. Various high elevation habitats, chiefly in dry, open		G5 G5 G5 G5 G5 G5 G5T5	\$1\$2 \$4\$5 \$2 \$3 \$1 \$3	 S4	2018 VA-DCR/DNH, Rare Plants List: Grank (G5), VA SRank (S2). Also called Orange peatmoss.
х	- - - x	Sphagnum rubellum Sphagnum russowii Sphagnum subsecundum Sphagnum subtile Alnus incana ssp. rugosa Anaphalis margaritacea Anemone canadensis Anticlea glauca	Peatmoss Five-rowed peatmoss Red peatmoss Russow's peatmoss Subsecund peatmoss Delicate peatmoss Speckled alder Pearly everlasting	Carroll, Giles, Grayson, Page, Smyth Cos. Giles, Grayson , Smyth Cos, VA; Pocahontas WV. Giles, Grayson, Rockingham Cos. Grayson, Tazwell Cos. Giles, Russell Cos, VA; Pocahontas Co, WV. VAS Augusta, Nelson, Page Cos. Augusta, Highland, Rockbridge Cos. Rockingham Co. Scott Co, north to Page Co.	humus and large rocks; Possibly at waterfalls. Sheltered seepage areas; wet dripping cliffs; sloping banks in mountains; peaty soil in swamps. Hummocks and small carpets in Spruce Fir forests. Cushions and small mats at edges of heath bogs. No data. Small carpets in heath bogs and Spruce-Fir forests. SCULAR PLANTS Wet soil; Streambanks, seeps, seepage swamps. Various high elevation habitats, chiefly in dry, open areas. Along sandy shores, damp prairies, wet meadows. Dry calcareous woodlands, barrens and cliffs.		G5 G5 G5 G5 G5 G5 G5 G5 G5 G5 G5 G5 G5 G	\$1\$2 \$4\$5 \$2 \$3 \$1 \$3 \$2 \$3 \$1 \$3 \$1 \$3	 	2018 VA-DCR/DNH, Rare Plants List: Grank (G5), VA SRank (S2). Also called Orange peatmoss. Synonym: Zigadenus elegans ssp. glaucus.
x x x	- - - X X	Sphagnum rubellum Sphagnum russowii Sphagnum subsecundum Sphagnum subtile Alnus incana ssp. rugosa Anaphalis margaritacea Anemone canadensis	Peatmoss Five-rowed peatmoss Red peatmoss Russow's peatmoss Subsecund peatmoss Delicate peatmoss Speckled alder Pearly everlasting Canada anemone White camas Tower mustard	Carroll, Giles, Grayson, Page, Smyth Cos. Giles, Grayson , Smyth Cos, VA; Pocahontas WV. Giles, Grayson, Rockingham Cos. Grayson, Tazwell Cos. Giles, Russell Cos, VA; Pocahontas Co, WV. VAS Augusta, Nelson, Page Cos. Augusta, Highland, Rockbridge Cos. Rockingham Co. Scott Co, north to Page Co. Craig, Montgomery, Smyth Cos.	humus and large rocks; Possibly at waterfalls. Sheltered seepage areas; wet dripping cliffs; sloping banks in mountains; peaty soil in swamps. Hummocks and small carpets in Spruce Fir forests. Cushions and small mats at edges of heath bogs. No data. Small carpets in heath bogs and Spruce-Fir forests. SCULAR PLANTS Wet soil; Streambanks, seeps, seepage swamps. Various high elevation habitats, chiefly in dry, open areas. Along sandy shores, damp prairies, wet meadows. Dry calcareous woodlands, barrens and cliffs. Dry soil. Woodland borders, disturbed habitats.		65 65 65 65 65 65 65 65 65 65 65 65 65	\$1\$2 \$4\$5 \$2 \$3 \$1 \$3 \$2 \$3 \$1 \$3 \$1 \$3 \$3	 S4 S1	2018 VA-DCR/DNH, Rare Plants List: Grank (G5), VA SRank (S2). Also called Orange peatmoss.
x x	- - - x	Sphagnum rubellum Sphagnum russowii Sphagnum subsecundum Sphagnum subtile Alnus incana ssp. rugosa Anaphalis margaritacea Anemone canadensis Anticlea glauca Arabis glabra	Peatmoss Five-rowed peatmoss Red peatmoss Russow's peatmoss Subsecund peatmoss Delicate peatmoss Speckled alder Pearly everlasting Canada anemone White camas	Carroll, Giles, Grayson, Page, Smyth Cos. Giles, Grayson, Smyth Cos, VA; Pocahontas WV. Giles, Grayson, Rockingham Cos. Grayson, Tazwell Cos. Giles, Russell Cos, VA; Pocahontas Co, WV. VAS Augusta, Nelson, Page Cos. Augusta, Highland, Rockbridge Cos. Rockingham Co. Scott Co, north to Page Co. Craig, Montgomery, Smyth Cos. Bland, Rockingham, Shenandoah, Wythe Cos. Augusta, Frederick, Highland, Page, Rockbridge,	humus and large rocks; Possibly at waterfalls. Sheltered scepage areas; wet dripping cliffs; sloping banks in mountains; peaty soil in swamps. Hummocks and small carpets in Spruce Fir forests. Cushions and small mats at edges of heath bogs. No data. Small carpets in heath bogs and Spruce-Fir forests. SCULAR PLANTS Wet soil; Streambanks, seeps, seepage swamps. Various high elevation habitats, chiefly in dry, open areas. Along sandy shores, damp prairies, wet meadows. Dry calcareous woodlands, barrens and cliffs. Dry soil, Woodland borders, disturbed habitats. Calcareous regions; Woods, hillsides, barrens, cliffs. Dry, usually rocky, woods, especially in sandy or		G5 G5 G5 G5 G5 G5 G5 G5 G5 G5 G5 G5 G5 G	\$1\$2 \$4\$5 \$2 \$3 \$1 \$3 \$2 \$3 \$1 \$3 \$1 \$3	 	2018 VA-DCR/DNH, Rare Plants List: Grank (GS), VA SRank (S2). Also called Orange peatmoss. Synonym: Zigadenus elegans ssp. glaucus. Synonym: Turritis glabra.
X X X - X	- - - X X	Sphagnum rubellum Sphagnum russowii Sphagnum subsecundum Sphagnum subtile Alnus incana ssp. rugosa Anaphalis margaritacea Anaphalis margaritacea Anemone canadensis Anticlea glauca Arabis glabra Arabis pycnocarpa var. adpressipilis	Peatmoss Five-rowed peatmoss Red peatmoss Russow's peatmoss Subsecund peatmoss Subsecund peatmoss Subsecund peatmoss Canada anemone White camas Tower mustard Hairy rockcress	Carroll, Giles, Grayson, Page, Smyth Cos. Giles, Grayson, Smyth Cos, VA; Pocahontas WV. Giles, Grayson, Rockingham Cos. Grayson, Tazwell Cos. Grayson, Tazwell Cos. Giles, Russell Cos, VA; Pocahontas Co, WV. VAS Augusta, Nelson, Page Cos. Augusta, Highland, Rockbridge Cos. Rockingham Co. Scott Co, north to Page Co. Craig. Montgomery, Smyth Cos. Bland, Rockingham, Shenandoah, Wythe Cos.	humus and large rocks; Possibly at waterfalls. Sheltered seepage areas; wet dripping cliffs; sloping banks in mountains; peaty soil in swamps. Hummocks and small carpets in Spruce Fir forests. Cushions and small mats at edges of heath bogs. No data. Small carpets in heath bogs and Spruce-Fir forests. SCULAR PLANTS Wet soil; Streambanks, seeps, seepage swamps. Various high elevation habitats, chiefly in dry, open areas. Along sandy shores, damp prairies, wet meadows. Dry calcareous woodlands, barrens and cliffs. Dry soil. Woodland borders, disturbed habitats. Calcareous regions; Woods, hillsides, barrens, cliffs.		G5 G5 G5 G5 G5 G5 G5 G5 G5 G5 G5 G5 G5 G	\$1\$2 \$4\$5 \$2 \$3 \$1 \$3 \$1 \$2 \$3 \$1 \$3 \$1 \$3 \$1 \$3 \$1 \$3 \$1 \$3 \$1 \$1 \$1	 S4 S4 S1 S1 S1 S4 	2018 VA-DCR/DNH, Rare Plants List: Grank (G5), VA SRank (S2). Also called Orange peatmoss. Synonym: Zigadenus elegans ssp. glaucus. Synonym: Turritis glabra. Synonym: Turritis glabra.
X X X - X X	- - - X X	Sphagnum rubellum Sphagnum russowii Sphagnum subsecundum Sphagnum subtile Alnus incana ssp. rugosa Anaphalis margaritacea Anaphalis margaritacea Anaphalis margaritacea Anaphalis glabra Arabis glabra Arabis glabra Arabis pycnocarpa var. adpressipilis Aralia hispida	Peatmoss Five-rowed peatmoss Red peatmoss Russow's peatmoss Subsecund peatmoss Delicate peatmoss Canada anemone White camas Tower mustard Hairy rockcress Bristly sarsaparilla	Carroll, Giles, Grayson, Page, Smyth Cos. Giles, Grayson, Smyth Cos, VA; Pocahontas WV. Giles, Grayson, Rockingham Cos. Grayson, Tazwell Cos. Grayson, Tazwell Cos. Giles, Russell Cos, VA; Pocahontas Co, WV. VAS Augusta, Nelson, Page Cos. Augusta, Highland, Rockbridge Cos. Rockingham Co. Scott Co, north to Page Co. Craig, Montgomery, Smyth Cos. Bland, Rockingham, Shenandoah, Wythe Cos. Augusta, Frederick, Highland, Page, Rockbridge, Shenandoah, Warren Cos. Augusta Co. Allechony, Amberst Augusta, Bath Craig, Dickerson	humus and large rocks; Possibly at waterfalls. Sheltered scepage areas; wet dripping cliffs; sloping banks in mountains; peaty soil in swamps. Hummocks and small carpets in Spruce Fir forests. Cushions and small mats at edges of heath bogs. No data. Small carpets in heath bogs and Spruce-Fir forests. SCULAR PLANTS Wet soil; Streambanks, seeps, seepage swamps. Various high elevation habitats, chiefly in dry, open areas. Along sandy shores, damp prairies, wet meadows. Dry calcareous woodlands, barrens and cliffs. Dry soil, Woodland borders, disturbed habitats. Calcareous regions; Woods, hillsides, barrens, cliffs. Dry, usually rocky, woods, especially in sandy or sterile soil. Boggy scepage wetlands, shrub swamps, sphagnous hummocks. At foot of western slope along the Blue		65 65 65 65 65 65 65 65 65 65 65 65 74Q 65	\$1\$2 \$4\$5 \$2 \$3 \$1 \$3 \$2 \$1 \$1 \$1 \$1 \$1 \$1 \$1 \$1 \$1 \$1 \$1 \$1 \$152 \$2	 S4 S4 S1 S1 S1 S4 	2018 VA-DCR/DNH, Rare Plants List: Grank (GS), VA SRank (S2), Also called Orange peatmoss. Synonym: Zigadenus elegans ssp. glaucus. Synonym: Turritis glabra. Synonym: Turritis glabra.
X X X - X X X X	x x - - x x x x x - -	Sphagnum rubellum Sphagnum russowii Sphagnum subsecundum Sphagnum subtile Alnus incana ssp. rugosa Anaphalis margaritacea Anaphalis margaritacea Anaphalis margaritacea Anaphalis glabra Anticlea glauca Arabis glabra Arabis glabra Arabis pycnocarpa var. adpressipilis Aralia hispida Arethusa bulbosa	Peatmoss Five-rowed peatmoss Red peatmoss Russow's peatmoss Subsecund peatmoss Delicate peatmoss Delicate peatmoss Canada anemone White camas Tower mustard Hairy rockcress Bristly sarsaparilla Dragon's mouth	Carroll, Giles, Grayson, Page, Smyth Cos. Giles, Grayson, Smyth Cos, VA; Pocahontas WV. Giles, Grayson, Rockingham Cos. Grayson, Tazwell Cos. Grayson, Tazwell Cos. Giles, Russell Cos, VA; Pocahontas Co, WV. VAS Augusta, Nelson, Page Cos. Augusta, Highland, Rockbridge Cos. Rockingham Co. Scott Co, north to Page Co. Craig, Montgomery, Smyth Cos. Bland, Rockingham, Shenandoah, Wythe Cos. Augusta, Frederick, Highland, Page, Rockbridge, Shenandoah, Warren Cos. Augusta Co. Alleghany, Amherst, Augusta, Bath, Craig, Dickenson, Shenandoah, Nelson, Gray, Smyth Cos.	humus and large rocks; Possibly at waterfalls. Sheltered seepage areas; wet dripping cliffs; sloping banks in mountains; peaty soil in swamps. Hummocks and small carpets in Spruce Fir forests. Cushions and small mats at edges of heath bogs. No data. Small carpets in heath bogs and Spruce-Fir forests. SCULAR PLANTS Wet soil; Streambanks, seeps, seepage swamps. Various high elevation habitats, chiefly in dry, open areas. Along sandy shores, damp prairies, wet meadows. Dry calcareous woodlands, barrens and cliffs. Dry soil. Woodland borders, disturbed habitats. Calcareous regions; Woods, hillsides, barrens, cliffs. Dry, usually rocky, woods, especially in sandy or sterile soil. Boggy seepage wetlands, shrub swamps, sphagnous hummocks. At foot of western slope along the Blue Ridge.		65 65 65 65 65 65 65 65 65 65 65 65 65 40 65 64	\$1\$2 \$4\$5 \$2 \$3 \$1 \$3 \$2 \$1 \$1 \$1 \$1 \$1 \$1 \$1 \$1 \$1 \$1 \$152 \$2 \$1 \$152 \$2 \$1 \$152 \$2 \$1		2018 VA-DCR/DNH, Rare Plants List: Grank (G5), VA SRank (S2). Also called Orange peatmoss. Synonym: Zigadenus elegans ssp. glaucus. Synonym: Arabis hirsuta var. adpressipilis.
x x x x x x x x x x	x x x x x x x x x x x x x x x x x x x	Sphagnum rubellum Sphagnum russowii Sphagnum subsecundum Sphagnum subtile Alnus incana ssp. rugosa Anaphalis margaritacea Anaphalis margaritacea Anaphalis margaritacea Anaphalis glabra Arabis glabra	Peatmoss Five-rowed peatmoss Red peatmoss Russow's peatmoss Subsecund peatmoss Delicate peatmoss Canada anemone White camas Tower mustard Hairy rockcress Bristly sarsaparilla Dragon's mouth Great Indian-plantair	Carroll, Giles, Grayson, Page, Smyth Cos. Giles, Grayson, Smyth Cos, VA; Pocahontas WV. Giles, Grayson, Rockingham Cos. Grayson, Tazwell Cos. Grayson, Tazwell Cos. Giles, Russell Cos, VA; Pocahontas Co, WV. VAS Augusta, Nelson, Page Cos. Augusta, Highland, Rockbridge Cos. Rockingham Co. Scott Co, north to Page Co. Craig, Montgomery, Smyth Cos. Bland, Rockingham, Shenandoah, Wythe Cos. Augusta, Frederick, Highland, Page, Rockbridge, Shenandoah, Warren Cos. Augusta Co. Alleghany, Amherst, Augusta, Bath, Craig, Dickenson, Shenandoah, Nelson, Gray, Smyth Cos.	humus and large rocks; Possibly at waterfalls. Sheltered seepage areas; wet dripping cliffs; sloping banks in mountains; peaty soil in swamps. Hummocks and small carpets in Spruce Fir forests. Cushions and small mats at edges of heath bogs. No data. Small carpets in heath bogs and Spruce-Fir forests. SCULAR PLANTS Wet soil; Streambanks, seeps, seepage swamps. Various high elevation habitats, chiefly in dry, open areas. Along sandy shores, damp prairies, wet meadows. Dry calcareous woodlands, barrens and cliffs. Dry soil. Woodland borders, disturbed habitats. Calcareous regions; Woods, hillsides, barrens, cliffs. Dry usually rocky, woods, especially in sandy or sterife soil. Boggy seepage wetlands, shrub swamps, sphagnous hummocks. At foot of western slope along the Blue Ridge. Sandy, semi-open alluvial streambanks, often flood- scoured. Edge of young mixed hardwoods. Crevices of dry, exposed or party shaded cliffs and outcrops. Sandstone and felsic metasedimentary		G5 G4	\$1\$2 \$4\$55 \$2 \$3 \$1 \$3 \$2 \$1 \$1 \$3 \$1 \$1 \$1 \$1 \$1 \$1 \$1 \$1 \$1 \$1 \$1 \$1 \$1 \$2 \$2 \$1 \$2 \$2 \$3 \$2 \$2 \$3		2018 VA-DCR/DNH, Rare Plants List: Grank (G5), VA SRank (S2). Also called Orange peatmoss. Synonym: Zigadenus elegans ssp. glaucus. Synonym: Arabis hirsuta var. adpressipilis.
x x x x x x x x x x x	x x x x x x x x x x x x x x x x x x x	Sphagnum rubellum Sphagnum russowii Sphagnum subsecundum Sphagnum substele Alnus incana ssp. rugosa Anaphalis margaritacea Anemone canadensis Anticlea glauca Arabis glabra Arabis glabra Aralia hispida Arethusa bulbosa Arnoglossum reniforme Asplenium bradleyi	Peatmoss Five-rowed peatmoss Red peatmoss Russow's peatmoss Subsecund peatmoss Delicate peatmoss Speckled alder Pearly everlasting Canada anemone White camas Tower mustard Hairy rockcress Bristly sarsaparilla Dragon's mouth Great Indian-plantair Bradley's spleenwort	Carroll, Giles, Grayson, Page, Smyth Cos. Giles, Grayson, Smyth Cos, VA; Pocahontas WV. Giles, Grayson, Rockingham Cos. Grayson, Tazwell Cos. Giles, Russell Cos, VA; Pocahontas Co, WV. VAS Augusta, Nelson, Page Cos. Augusta, Highland, Rockbridge Cos. Rockingham Co. Scott Co, north to Page Co. Craig, Montgomery, Smyth Cos. Bland, Rockingham, Shenandoah, Wythe Cos. Augusta, Frederick, Highland, Page, Rockbridge, Shenandoah, Warren Cos. Augusta Co. Alleghany, Amherst, Augusta, Bath, Craig, Dickenson, Shenandoah, Nelson, Gray, Smyth Cos. Botetourt, Dickenson, Giles, Rockingham Cos.	humus and large rocks; Possibly at waterfalls. Sheltered seepage areas; wet dripping cliffs; sloping banks in mountains; peaty soli in swamps. Hummocks and small carpets in Spruce Fir forests. Cushions and small mats at edges of heath bogs. No data. Small carpets in heath bogs and Spruce-Fir forests. SCULAR PLANTS Wet soil; Streambanks, seeps, seepage swamps. Various high elevation habitats, chiefly in dry, open areas. Along sandy shores, damp prairies, wet meadows. Dry calcareous woodlands, barrens and cliffs. Dry soil. Woodland borders, disturbed habitats. Calcareous regions; Woods, hillsides, barrens, cliffs. Dry, usually rocky, woods, especially in sandy or sterile soil. Boggy seepage wetlands, shrub swamps, sphagnous hummocks. At foot of western slope along the Blue Ridge. Sandy, semi-open alluvial streambanks, often flood- scoured. Edge of young mixed hardwoods. Crevices of dry, exposed or partly shaded cliffs and outcrops. Sandstone and felsic metasedimentary rocks.		G5 G4 G4	\$1\$2 \$4\$5 \$2 \$3 \$1 \$3 \$2 \$1 \$3 \$1 \$3 \$1 \$3 \$1 \$1 \$1 \$1 \$1 \$1 \$1 \$1 \$1 \$1 \$1 \$1 \$1 \$2 \$2 \$2 \$2 \$2 \$2 \$2 \$2		2018 VA-DCR/DNH, Rare Plants List: Grank (G5), VA SRank (S2). Also called Orange peatmoss. Synonym: Zigadenus elegans ssp. glaucus. Synonym: Arabis hirsuta var. adpressipilis.

GW	J	Species Name	Common Name	Range on or near GWJNFs	Habitat - Detail	VA State Status	GRank	VA SRank	WV SRank	Comments
-	x	Botrychium lanceolatum var. angustisegmentum	Triangle grape fern	Giles, Grayson Cos.	High elevation moist and shady forests, grassy balds, margins of swamps, meadows, bottoms, streambanks and sandy fields. Mostly subacid soils.		G5T4	SH	?	
х	х	Botrychium simplex var. simplex	Dwarf grape fern	Giles, Grayson, Page, Shenandoah Cos.	Mesic and dry-mesic forests.		G5T5	S 1	SNR	
-	x	Bromus ciliatus	Fringed brome grass	Grayson, Highland Cos.	Seepage slopes, moist woods, other wet sites.		G5	S1	S4	
x	1	Bromus kalmii	Arctic brome	Augusta, Bath, Highland Cos.	In VA, small scattered colonies (2600'-3600') along sandstone ridge crests, noses of slopes in thin oak woods, openings.		G5	S1	S5	
х	x	Calopogon tuberosus	Tuberous grass-pink	Ridge and Valley; Blue Ridge; Shenandoah, Warren Cos south to Lee Co, west to Grayson Co.	Bogs, fens, seeps. Basic and acidic substrates.		G5	S 2	S1	
x	x	Camassia scilloides	Wild hyacinth	Bath, Giles, Highland, Rockbridge, Scott, Smyth, Washington Cos.	Moist open woods, wet woods, thickets.		G4G5	S2	S4	
x	х	Campanula rotundifolia	Harebell	Giles, Rockbridge Cos.	Dry woods, barrens, cliffs, outcrops of calcareous substrates.		G5	S1	S2	
x	Х	Cardamine flagellifera Carex aquatilis	Acuatic sedae	Blue Ridge, Ridge & Valley, S of New R watershed. Big Levels, Augusta Co.	Riparian, spring seeps, rocky streamsides. Shallow water, wet soil, peat.		G3 G5TNR	SH S1	S2 S1	
X	_	Carex arctata	Aquatic sedge Black sedge	Highland Co.	Moist rich woods of hardwood and spruce.		G5	S1	S1	
	Х	Carex barrattii	Barratt's sedge	Augusta Co.	Sinkhole ponds.		G4	S2		
х	х	Carex buxbaumii	Brown bog sedge	Augusta, Bath, Giles, Nelson, Rockingham Cos.	Calcareous and mafic fens, peat-bogs, marshes, wet meadows, seeps. Calcareous and mafic fens, saturated meadows, old	_	G5	S2	S2	
х	х	Carex conoidea	Field sedge	Bath, Grayson, Highland, Washington Cos.	fields of calcareous substrates.		G5	S1S2	S1	
х	X X	Carex cristatella Carex flava	Crested sedge Yellow sedge	Augusta, Bath, Bland, Giles, Grayson, Montgomery, Tazwell, Smyth, Washington Cos. Dismal Creek, Giles Co.	Low, calcareous wet meadows, open swamp areas, seeps. Wet places in calcareous areas.		G5 G5	S1? S1	S4	
x	x	Carex interior	Inland sedge	Augusta, Bland, Grayson, Highland, Montgomery, Washington Cos.	Calcareous seeps, fens, wet meadows.		G5	S1	S1	
х	-	Carex lasiocarpa var. americana	Slender sedge	Augusta Co.	Acidic, semipermanently flooded sinkhole pond.		G5T5	S 1	S1	
-	x	Carex lucorum var. austrolucorum	Appalachian woodland sedge	Grayson , Lee, Scott, Smyth Cos.	Dry, open woods of oak, pine, or Fagus.		G4T3T5	S3	S1	
X	-	Carex lupuliformis	False hop sedge Blue Ridge purple	Amherst Co.	Floodplain forest, ephemeral pools.		G4	S2	S2	
-	X	Carex manhartii	sedge	Grayson, Smyth Cos.	High elevation northern hardwood forests.		G3G4	S1	S1	
x	Х	Carex oklahomensis	Sooner sedge	Giles Co.	Calcareous meadows, seeps.		G4 G4	SNA? S1	S1	
^	- X	Carex ormostachya Carex pallescens	Necklace spike sedge Pale sedge	Augusta Co. Wilburn Ridge, Mt. Rogers, Grayson Co.	Northern hardwood forests. Meadows, grassy woodland edges, glades.		G5	S1 S1	51	
x	x	Carex pedunculata var. pedunculata	Longstalk sedge	Scott to Montgomery Cos.; Rockbridge to Rockingham Cos.	Rich woods to rocky bluffs, usually in calcareous to mafic soils.		G5TNR	\$3	S2	
_	х	Carex purpurifera	Limestone purple sedge	Lee, Russell, Scott, Wise Cos.	Rich cove woods, dry calcareous woods.		G4?	S 3	S1	
x	x	Carex roanensis	Roan Mountains sedge	Augusta, Smith, Tazwell, Wise, Washington Cos.	Dry-mesic, rocky, oak, oak-hickory and mixed hardwood forests. Middle to high elevations.		G2G3	S2	S1	
-	х	Carex ruthii	Ruth's sedge	Grayson, Smyth, Tazwell, Wise Cos.	High elevations: Bogs, seeps, streambanks, seepage swamps.		G3	\$3		
x	х	Carex tetanica	Rigid sedge	Washington to Montgomery Cos; Allegheny, Augusta, Frederick, Highland, Shenandoah Cos.	Low woods, calcareous fens, spring marshes, meadows.		G4G5	\$3	S1	
x	x	Carex vesicaria	Inflated sedge	Amherst, Botetourt, Bath, Craig, Grayson, Wythe Cos.	Wet soil or shallow water in bogs, swamps, marshes, depression ponds, streams, seeps, springs.		G5	\$1\$2	S2	
x	х	Chenopodium foggii	Fogg's goosefoot	Alleghany, Bath, Giles, Rockingham, Shenandoah Cos.	Dry, rocky open forests and woodlands. Shale or calcareous sandstones. Often among oak-hickory vegetation.		G2G3	S1?		
х	х	Cheilanthes castanea	Chestnut lip fern	Alleghany, Giles , Montgomery, Page, Pulaski, Rockbridge, Shenandoah, Wythe Cos.	Dry exposed outcrops, shales; Calcareous sedimentary and metamorphic substrates.		G5?	S 2	S2	
-	х	Cheilanthes eatonii	Eaton's lipfern	Giles Co?	Calcareous or metamorphic substrates; Cliffs, in crevices, on shale or talus slopes.		G5?	S 2	S2	Synonym: Cheilanthes castanea.
x	х	Cirsium altissimum	Tall thistle	Botetourt, Giles, Shenandoah Cos.	Forests, rich thickets, river-banks, woods, fields, clearings.	_	G5	S1	S4	
х	х	Clematis catesbyana	Satin-curls	Augusta, Giles, Lee, Russell, Smyth, Tazwell, Wise Cos.	Woodlands, outcrops, clearings and roadsides. Calcareous substrates.		G4G5	S1		
x	х	Clematis occidentalis var. occidentalis	Purple clematis	Allegheny, Augusta, Giles, Highland, Montgomery, Page, Shenandoah, Warren Cos.	High elevation forests, rock outcrops, clearings, roadsides.		G5T5	S2	S2	
-	x	Collinsia verna	Eastern blue-eyed Mary	Giles, Russell, Scott, Smyth, Washington Cos.	Rich sites. Moist woods, often along streams, especially in alluvial soil. Ocassionally in early successional habitats. Dry sites. optiant woods, ourrens, creatings,		G5	\$2	S4	
X	х	Coreopsis verticillata Cornus canadensis	Whorled coreopsis Bunchberry	Ridge and Valley; Wythe Co to Frederick Cos. Bath, Highland, Rockbridge Cos.	Damp, cool woods at high elevations.		G5 G5	S4S5 S1	S1 S3	
X	x	Cornus obliqua	Silky dogwood	Botetourt, Frederick, Scott Cos.	Flood-scoured rocky river shores and outcrops.		G5	\$1 \$1	S4	
х	х	Cornus rugosa	Roundleaf dogwood	Augusta, Craig, Giles, Highland, Rockbridge, Shenandoah Cos.	Rocky forests, boulderfields.		G5	S1	S1	
-	-	Cornus stolonifera = Cornus sericea	Red-osier dogwood	Botetourt Co.	Riverbanks, shores. Basic or calcareous substrates: Open woods, thickets,		G5	S 1	SNA	
х	x x	Crataegus calpodendron Crataegus mollis var.	Pear hawthorn	Allegheny, Amherst, Page, Pulaski, Smyth, Wise Cos.	usually along small rocky streams.		G5 G5TNR	S1 S1	S1 SH	
- X	X X	mollis Crataegus pruinosa	Downy hawthorn Prunose hawthorn	Botetourt, Montgomery, Roanoke, Wise Cos. Ridge and Valley; Blue Ridge, except far southwest VA.	Mesic to dry upland forests, clearings and old fields. Thickets, fields, rocky ground. Middle elevations.		G51NK G5	SI SNA	SH S4	
X	x	Crataegus pruinosa Crataegus succulenta var. succulenta	Fleshy hawthorn	Alleghany, Craig, Highland, Montgomery, Wyth, Page, Smyth, Tazwell Cos.	Old fields, pastures, clearings, forest edges. Occasionally on forested slopes and ridges.		G5 G4G5TNR	SNA S1	S4 SH	
х	-	Crocanthemum bicknellii	Plains frostweed	Augusta, Highland, Rockingham Cos.	Mafic to calcareous substrates. Dry rocky, sandy or argillaceous open woods, clearings, shales.		G5	S1	S1	Synonym: Helianthemum bicknellii.
х		Crocanthemum propinquum	Low frostweed	Augusta Co.	Dry open woodlands, outcrops, and barrens.		G4	S1	S1	Synonym: Helianthemum propinquum.
х	-		Buttonbush dodder	Bath Co.	Alluvial swamps, wet clearings. Primarily on woody hosts. On herbacious Asteraceae.		G5	SH		
х	х	Cuscuta coryli	Hazel dodder	Augusta, Bath, Giles, Page, Rockingham, Russell, Warren Cos.	On various shrubs and herbs. Dry open forests, rocky woodlands and barrens.		G5?	S2?	SH	
x	х	Cuscuta rostrata	Beaked dodder	Bath, Buchanan, Giles, Highland, Rockbridge, Russell, Smyth, Tazwell, Washington Cos.	Herbacious hosts. High elevation forests and clearings in the mountains.		G4	S2	S2	

N N Constrained prime integra integr	GW	J	Species Name	Common Name	Range on or near GWJNFs	Habitat - Detail	VA State Status	GRank	VA SRank	WV SRank	Comments
X X X S Result of a probability of a p			Cyperus dentatus Cyperus houghtonii	Toothed flatsedge Houghton's flatsedge	Augusta Co. Page Co.	Seasonal soils in sinkhole ponds. Exposed outcrops.		G4 G4?	S1 SH	SNR S1	
D D		x		Showy lady's-slipper		· · ·					
N N Non-workport Number of the second s	-	-	Cystopteris tennesseensis		Pulaski, Montgomery Cos.	Mesic to xeric calcareous outcrops.					
N N N N N N N N N N N N N N N N N N N N N N N N N N N N N N N N N N N N N N N N N N N N N N N N N N N N N N N N N N N N N N N N N N N N N N N N N </td <td></td>											
N N Normal matrix matrix Normal matrix	х	х				-		G5T5?	\$2	S4	
N N Nomena material Instruct of metal and sequences alors Normal and sequences Normal	х	-	Desmodium sessilifolium		Augusta, Rockingham, Shenandoah Cos.	Dry to mesic woodlands, clearings, meadows.		G5	S2		
No. No. Agenetic and former interval interva		x	Dichanthelium annulum	Ringed panic grass	Craig, Giles, Lee Cos.			G3G4	82		
N N Normal	-				-	calcareous substrates.					Company D. (1911)
Image of the strength o		- v									Synonym: Fotentitia arguta.
A A A A A A A A A A A Anoma manual Manual manual Manual manual Landa manual A A A A A A A Anoma manual Manual manual Manual manual Manual manual A A A A A A Anoma manual Manual manual Manual manual Manual manual A A A A A A Anoma manual Manual manual Manual manual Manual manual Manual manual A A A A A Anoma manual Manual manual Man	л		var. compressa	Flattened spikerusii	Lee, Montgomery, Fage, warren Cos.						
No Nonline Open of the section of the sectin of the section of the section of the sectin of the se	-	х	Eleocharis intermedia		Montgomery, Pulaski, Russell, Tazwell, Wythe Cos.	disturbed areas.		G5	S1	S1	
N N	х	-	Eleocharis melanocarpa		Maple Flats area, Augusta Co.; Rockingham Co.		-	G4	S2		
N N Second Sec	х	1	Eleocharis robbinsii	Robbins spikerush	Augusta Co.			G4G5	S1		
No <td>х</td> <td></td> <td></td> <td>Nodding wild rve</td> <td>Giles, Rockbridge, Rockingham, Shenandoah Cos.</td> <td></td> <td></td> <td>G5TNR</td> <td>S2?</td> <td>S5</td> <td></td>	х			Nodding wild rve	Giles, Rockbridge, Rockingham, Shenandoah Cos.			G5TNR	S2?	S5	
N N </td <td></td> <td>-</td> <td></td> <td></td> <td></td> <td></td> <td></td> <td></td> <td></td> <td></td> <td></td>		-									
N N N Non-matrix	х	х	trachycaulus	-				G515	S2	S2	
N N N N Section dependence Concord and the	Х	х			Shenadoah Co.			G5T5	S 2	S4	
X X Eventome Solution formed and and a set of the set of	х	х	Epilobium leptophyllum	Bog willow-herb	Bland, Giles, Grayson, Highland, Scott, Smyth, Washington Cos			G5	S 2	S3	
Nominal methods Nominal m	Х	_	Equisetum sylvaticum		Bath, Frederick, Shenandoah Cos.	Calcareous sites. Seeps, swamps, fens.		G5	S1	S1	
No No No No No No No No No No No No No No No No No No No </td <td>х</td> <td>-</td> <td>Eriocaulon aquaticum</td> <td>-</td> <td>Augusta Co.</td> <td></td> <td></td> <td>G5</td> <td>S1</td> <td></td> <td></td>	х	-	Eriocaulon aquaticum	-	Augusta Co.			G5	S1		
Norma Solution <	_	х			Grayson Co.	Bogs, boggy sphagnous clearings, mafic fens and		G3	S2		
N N N Nome Nom						Open, dry often rocky, sandy banks and slopes. Open,					
Image:	х	-		Western wallflower	Alleghany, Bath Cos.			G5T5	S 2	S1	
X X Long output Inclusion Risk (Consequence) Description Risk (Consequence) Image of the set o	_	x	Fleischmannia incarnata	Pink thoroughwort	Southwest VA.	Mesic to dry open forests. Calcareous and mafic		G5	S2	S3	Companyant Eventuation in company
N N Partial marchine Conjugation of marchine<	- V	v		-	Pade Carlo Cillo Page Sant Car				61		Synonym: Eupatorium incarnatum.
A Control Cont	х	х	Eurybia radula	Low rough aster		places of various soil types.		GS	81	54	Synonym: Aster radula.
N N </td <td>-</td> <td>х</td> <td>Eurybia surculosa</td> <td></td> <td>Lee, Pulaski, Scott Cos.</td> <td>mountains. Sandy soils.</td> <td></td> <td>G4G5</td> <td>S1</td> <td></td> <td>Synonym: Aster surculosus.</td>	-	х	Eurybia surculosa		Lee, Pulaski, Scott Cos.	mountains. Sandy soils.		G4G5	S1		Synonym: Aster surculosus.
Image: Simplify Simpli	х	х						G5T5	S 2	S1	Synonym: Eupatorium maculatum.
X <i>Page and service in the page and se</i>	_	х		Hairy fimbry				G5T5?	S1	SNR	
Note Note Notes High decision functions Notes Notes<	x	x		Woodland strawberry	Bland Highland Washington Wythe Smyth Cos	Dry rocky woodlands, boulder fields, clearings		G5T5	\$22	SNA	
NNNGenetand laterialShare had pairedShare had paired <t< td=""><td>~</td><td></td><td></td><td></td><td></td><td></td><td></td><td></td><td></td><td></td><td></td></t<>	~										
A No Operation of the Net Height Appen Co. Operatheight Appen Co. Operatheight Appen	x		Gentiana linearis	Narrow-leaf gentian		Open grassy areas, wet woods, and meadows.		G4G5		S2	
A C Constraint information matrix matrix masses D Constraint matrix matr	-	х	Gentianopsis crinita		Bland, Montgomery Cos.			G5	S1	S1	
X Z Demonskeption Vision production Relating machany Learning management Constrained machany Set of the set of t	х	1	Geranium robertianum	Herb Robert	Highland, Page Cos.			G5	S 3	S2	
XXVOperator and/or 	Х	_	Geum aleppicum		Rockingham Co.			G5	SH	S1	
NNNNOrganity evaluationImages and evaluationImages and eval	х	х	Glyceria acutiflora	-	Ridge and Valley; Blue Ridge; Frederick Co. to Wythe Cos.	Depression ponds.		G5	S 3	S2	
X - Paradographic Campy events with Highdan Co. Dyf dids, clearing, pastures, borders of woods. - G S Songerty Computation mecanitis. X X Goaphera reports Diversame and the second metal second meta	х	х			Grayson, Highland Cos.	-		G5T5	S1	S2	
$ $ (a) (b)	x		Pseudognaphalium		Highland Co			G5	<u>\$1</u>	\$2	
XXSGunplation dignomeLow CalveedGrayon, Tiggland, Tage, Rockingham Co.parring, start place, High equations.pGSSSSPXGoodpera rependPoor fullewalkRege and Valley, Blue Ridge, Rockingham Co to Wis Co.Cos and henrick forsits, soully in mossy substrate.pGSS </td <td></td> <td>-</td> <td></td> <td></td> <td></td> <td></td> <td></td> <td></td> <td></td> <td></td> <td>Synonym: Gnaphalium macounii.</td>		-									Synonym: Gnaphalium macounii.
NXConstructionplantam (cx ,	х	х	Gnaphalium uliginosum			clearings, waste places. High elevations.		G5	S1	S4	
-1 X Instance <t< td=""><td>х</td><td>х</td><td>Goodyera repens</td><td>plantain</td><td></td><td></td><td></td><td>G5</td><td>S2?</td><td>S1S2</td><td></td></t<>	х	х	Goodyera repens	plantain				G5	S2?	S1S2	
X X Helanthulaviagiant Snooth sunflowed Ridge and Valley: Wythe Co. north to Sheanndanch. Derivings, root houss, can word, sourcess, open woods, over limistone Image and the standard and the	-	х	Hasteola suaveolens		Giles, Montgomery, Pulaski Cos.	Riverbanks, wet meadows.		G4	S 2	\$3	
AXHeuchera hinging hundingPurple alumnodRidge and Valley, Blue Ridge.Rocky woods, outcrops, open woods over limestone.Image for the standard and the sta	х	х		ŕ		Dry open forests, rocky woodlands, barrens,					
a b a λ Heucheral longifloraLong-flowered alumootFar southwest VA.Upland woods, hillsides, shales, rich woods on lineetone substrate; open or shaded areas. $ G4$ $S4$ $S2$ C λ k Heucherit's spicata c cested coralrootRidge and Valley; Blue Ridge.Rocky woods, wooding strame mangins. $ G3$ $S1$ C C λ k Heastrylis contractaMountain heartedWashington, Co; Cumberland Plateau, TN; Blue RidgeMeisic cove forests. Acidis substrates. $ G3$ $S1$ $ C$ z k Heastrylis contractaMountain heartedPiedmont and Coastal Plateau, TN; Blue Ridge $C_{\rm rescine corran, traines, stramabals, bog edges,seepage awarps. G3S1 S_{\rm rescine corran, traines, stramabals, bog edges,seepage awarps. G465S2S4S_{\rm rescine corran, traines, stramabals, bog edges,seepage awarps. G465S2S4S_{\rm rescine corran, traines, stramabals, bog edges,seepage awarps. G465S2S4S_{\rm rescine corran, traines, stranabals, bog edges,seepage awarps. G465S2S4S_{\rm rescine corran, traines, stranabals, bog edges,seepage awarps. G465S2S4SSXhhhhhhhhhhh$			-				-				Synonym: Heuchera americana var.
											hispida.
X ypicate Created contration Ridge and Value's Blue Redge. Circummental, or calcareous soils. ⁻¹ C.S S.S S.I - X Hexastylis contracta Mountain hearlieal Winsigno Co: Cumberland Plateau, TN; Blue Ridge Mesic core forests. Acidic substrates. G.G.S S.S S.I Synonym: Hexastylis shuttleworth Hexastylis lewisi Lewis's hearlead Piedmont and Coastal Plain. Sepage swamps. G.G.S S.S S.S Synonym: Hexastylis shuttleworth X Houstonia canadensis Canada blaets Giles, Lee, Pulaski, Scott, Washington, Sinyth, Page Co. Noodalands, openings, nccky woods, hillidids of G4G5 S.S S.S Synonym: Hexastylis shuttleworth X Huperzia appressa Applachian fir clubmoss Mit Rogers, Grayson Co.; Washington, Sinyth, Page Co. Damp or mossy nocks, barrens, seposed outcops, barrens, seposed outcops, barrens, seposed outcops, barrens, seposed outcops, barrens, Stand blaets G4G5 S.S S.S Synonym: Hexastylis chubianco X Hypericum fraseri Faser's marsh St. Mit Rogers, Grayson Co.; Washington Co.; W	-	Х			Far southwest VA.	limestone substrate; open or shaded areas.		G4	S4	S2	
Image: Contraction Moduman meaning Mins, NC. Mess over forests. Acids substrates. Image: Contraction Con	х	х		Crested coralroot				G5	\$3	S1	
- Hexastylis levisii Lewis's heartleaf Piedmont and Coastal Plain. Upland woods, ravines, streambanks, bog edges, seepage wamps. - G3 S3 - Symonym: Hexastylis shuttleworth seepage wamps. - X Houstonia canadensis Canada bluets Giles, Lee, Pulaski, Scott, Washington, Wise, Wythe Cos Woodlands, openings, rocky woods, hillsides of calcaroous substrates. - G4G5 S2 S4 X Huperzia appressa Applalchian fr Wr. Rogers, Grayson Co.; Washington, Smyth, Page Cos. Damp or mossy rocks, barrens, exposed outcrops, or alog banks of small streams at high elevations. - G4G5 S2 S4 Symonym: Huperzia applalchiane for alog banks of small streams at high elevations. - G4G5 S2 S4 Symonym: Huperzia applalchiane for alog banks of small streams at high elevations. - G4G5 S2 S4 Symonym: Huperzia applalchiane for alog banks of small streams at high elevations. - G4G5 S2 S4 Symonym: Huperzia applalchiane for alog banks of small streams at high elevations. - G5 S2 S4 Symonym: Friadenum frazeri. X Hypericum firsterif Fass's marsh St. John's-wort Alleghany Co north to Highland Co. Giles Co. Bogs, seeps, swamps, depressin ponds. - G5 <td>_</td> <td>х</td> <td>Hexastylis contracta</td> <td>Mountain heartleaf</td> <td></td> <td>Mesic cove forests. Acidic substrates.</td> <td></td> <td>G3</td> <td>S1</td> <td> </td> <td></td>	_	х	Hexastylis contracta	Mountain heartleaf		Mesic cove forests. Acidic substrates.		G3	S1		
Image: Control of the control of th			Hexastvlis lewisii	Lewis's heartleaf			-	G3	\$3	1	с. <i>п</i> . н. н. н. н.
- X Industroit a canda abutes Clina abutes Clina bites	-	- v								64	Synonym: Hexastylis shuttleworthii.
X Huperica appressa Appalachian fir clubmoss Mt Rogers, Grayson Co.; Washington, Smyth, Page Co. sheltered ledges, cold woods, bare mountains, seeps or along banks of small streams at high elevations. Image: Cold Stream Streams StreamsTreams Streams Streams Streams Streams Streams Streams Streams St	-	Ă	nousionia canadensis	Canada biuets	Giles, Lee, Pulaski, Scott, washington, wise, wythe Cos.	calcareous substrates.		6465	52	54	
X Image: A sector of a long banks of small streams at nigh elevations. C C Synonym: HuperPaid appaid and and appaid appaid and and appaid and and appaid appaid and and appaid appaid and appaid appaid and and appaid appaid appaid appaid appaid appaid appaid appaid and appaid	x	x	Huperzia appressa		Mt Rogers, Grayson Co.; Washington, Smyth, Page Cos.	sheltered ledges, cold woods, bare mountains, seeps		G4G5	S 2		Companying Harris 1
X - Hypericum boreate wort wort Rockbridge Co. to Rockingtam Cos. Damp peat, sand, shallow water. - GS S2 S4 X X Hypericum fraseri Fraseri smarks IL, John's-wort Alleghany Co north to Highland Co; Giles Co. Bogs, seeps, swamps, depression ponds. - G5 S2 S4 Synonym: Triadenum fraseri. - X Hypericum drummondi Dummond's St. John's-wort Lee, Smyth, Washington Cos. Dry fields, woods, roadsides, barrens. - G5 S4 S1 X Hypericum flipticum Plee S1 John's-wort Alleghany Mountain, Highland Co. Damp sandy or gravelly shores, wet places. - G55 SH S4 X Hypericum mitchellinum Blue Ridge S1 John's-wort Blue Ridge, Ridge & Valley. Grassy blads, forest seepages. Moderate to high elevations. - G3 S3 S1 X Itianna remota Kainkakee globe- mallow Alleghany, Boteourt, Rockbridge, Bedford Cos. Open, disturbed riverbanks and roadsides. - G5 S1? - - X Itianna remota Kainakkee globe- mallow Alleghany, Boteourt, Rockbridge, Bedford Cos. Gravely shoals in streams. Slow wa					Particida Carta Particida - C						Synonym: Huperzia appalachiana.
X X Hypericum/fraserin John's-wort Alleghany Co north to Highland Co; Glies Co. Bogs, seeps, swamps, depression ponds.		-	Hypericum boreale	wort		Damp peat, sand, snallow water.					
- X Hypericum drammondi John's-wort Lee, Smyth, Washington Cos. Dry heids, woods, roadsides, barrens. G5 S3 S1 X Hypericum ellipticum Pale S1, John's-wort Alleghany Mountain, Highland Co. Damp sandy or gravelly shores, wet places.	Х	Х	Hypericum fraseri	John's-wort	Alleghany Co north to Highland Co; Giles Co.	Bogs, seeps, swamps, depression ponds.		G5	S 2	S4	Synonym: Triadenum fraseri.
X Image: A state of the	-	х	Hypericum drummondii		Lee, Smyth, Washington Cos.	Dry fields, woods, roadsides, barrens.		G5	S 3	S1	
X X Pypercum mitchelianum wort Bue Ridge, Ridge & Valley. elevations.	Х		Hypericum ellipticum	Pale St. John's-wort	Alleghany Mountain, Highland Co.			G5	SH	S4	
X X Itanina remota mallow Atlegnany, Boreourt, Rockondge, Bediord Cos. Open, disturbed riverbanks and rodastides. G1Q S1 X Isoetes lacustris Lake quillwort Passage Creek, Shenandoah Co. Gravely shoals in streams. Slow water. G5 S1? X Isoetes virginica Virginia quillwort Augusta Co. Summer-dry sinkhole ponds, seasonally wet upland depressions, and small, wet-weather drains, especially in moss hummocks. E G1 S1	х	х	Hypericum mitchellianum	wort	Blue Ridge, Ridge & Valley.			G3	S 3	S1	
X	х	х	Iliamna remota		Alleghany, Botetourt, Rockbridge, Bedford Cos.	Open, disturbed riverbanks and roadsides.		G1Q	S1		
X	Х	_	Isoetes lacustris		Passage Creek, Shenandoah Co.			G5	S1?		
	x	-	Isoetes virginica	Virginia quillwort	-	depressions, and small, wet-weather drains,	Е	Gl	S1		
	_	х	Juncus articulatus	Jointed rush		Wet meadows, seeps, gravel bars and shores.		G5	\$1\$2	S2	

GW	J	Species Name	Common Name	Range on or near GWJNFs	Habitat - Detail	VA State Status	GRank	VA SRank	WV SRank	Comments
	х		Small-head rush Narrow-panicled	Ridge and Valley.	Calcareous fens and seeps. Muddy, or wet places such as bogs and seeps. High		G5	S2		
х	Х	Juncus brevicaudatus	rush	Ridge and Valley.	elevations.		G5	S2	S4	
х	х	Juniperus communis var. depressa	Ground juniper	Bath, Grayson, Highland, Rockingham Cos.	Old fields, rock outcrops. Dry soils.		G5T5	S1	S2	Synonym: Juniperus communis.
Х	-	Lachnanthes caroliniana	Redroot	Augusta Co.	Peaty shores of natural ponds. Cove forests. Gentle slopes in open deciduous		G4	SH		
- X	Х	Leucothoe fontanesiana		Bland, Lee, Scott Cos. Hardy, Pochahontos Cos, WV.	hardwoods.		G5 G5	S1S2	 \$2	
х	х	Linum lewisii Linum sulcatum	Prairie flax Grooved yellow flax	Ridge and Valley, Blue Ridge; Lee, Russell, Pulaski Cos. to	Prairies, calcareous rocky banks. Shale barrens, dry rocky woodlands, clearings.		G5	\$3	S1	
x	х	Liparis loeselii	Bog twayblade	Warren Co. Ridge and Valley, Blue Ridge; Dismal Ck, Giles Co.	Damp or wet woods, bogs, fens, seeps, swamps, wet		G5	\$2	\$3	
					meadows of calcareous substrate.					
х	х	Lithospermum latifolium Lithospermum	American gromwell Virginia false-	Ridge and Valley; Blue Ridge.	Mesic to dry forests of calcareous substrate.		G4	S3	S4	Synonym: Onosmodium
х	х	virginianum	gromwell	Ridge and Valley; Blue Ridge; Roanoke Co. to Augusta Co.			G4	S2		virginianum.
х	-	Lonicera canadensis	American fly- honeysuckle	Highland, Page, Rockbridge, Shenandoah Cos	Moist northern hardwoods and bogs at high elevations, seeps and dry or moist, swamps.		G5	\$3	S2	
х	x	Lycopodiella inundata	Northern Bog clubmossb	Bath, Giles, Highland, Rockingham Cos. to Rockbridge Cos.	Damp peaty or sandy shores, bogs, seeps, swamps, pond edges.		G5	S1	S2?	
х	-	Lycopodiella margueritae	Marguerite's clubmoss	Bath Co.	Seasonally moist soils, wet acidic ditches, borrow pits.		G2	NA		
Х	-	Lysimachia radicans	Trailing loosestrife	Augusta Co.	Wet woods, bottomlands, swamps.		G4G5	SH		
X -	X	Lythrum alatum Magnolia macrophylla	Winged loosestrife Bigleaf magnolia	Augusta, Rockbridge, Warren, Washington Cos. Lee Co.	Calcareous fens, swamps, meadows, prairies, ditches. Mesic, calcareous forests.		G5 G5	S2 S1	S2 SNR	
х	х	Maianthemum stellatum	Stary Solomon's plume	Ridge and Valley; Russell Co. to Frederick, Warren Cos.	Riverside sand and rockbars, fens, seepage swamps, floodplane forests.		G5	S 2	S2	
х	x	Melica nitens	Three-flower Melic	Ridge and Valley.	Rocky woods, bluffs, dry clearings. Calcareous		G5	S1S2	S1	
	х	Micranthes careyana	Grass Carey's saxifrage	Scott Co.	substrates. Sheltered seeps on rock faces.		G3	S1	S3	Synonym: Saxifraga careyana.
	x	Micranthes caroliniana	Carolina saxifrage	Blue Ridge, Ridge & Valley, S of New R. Ridge and Valley, Blue Ridge; Botetourt Co. to Warren	Moist, shaded rocks and cliffs. Forested seeps, seepage swamps. Calcareous mafic		G3	\$3	S1	
X X	X X	Micranthes pensylvanica Minuartia groenlandica	Swamp saxifrage Mountain sandwort	Cos.; Grayson, Giles Cos. Spy Rock, Nelson Co.; Lee Co.	substrates. Granitic ledges, gravel. High elevations.		G5 G5	S3S4 S1	S2 S1	Synonym: Saxifraga pensylvanica.
		0			Rocky woodlands, barrens, bogs, fens, seeps,					
х	х	Muhlenbergia glomerata	Marsh muhly	Augusta, Grayson, Page, Rockbridge Cos.	marshes, wet meadows. Mafic and ultramafic substrates.		G5	S 2	SNR	
х	-	Oryzopsis asperifolia	Rough-leaved ricegrass	Rockingham Co.	High elevation pine oak heathlands, sandy clearings.		G5	S1	S1	
v		Osmundastrum	Glandular cinnamon	Dire Didee Deer Co	A range of wet habitats from swamps and bogs to		C 5TP	61	CNID	Synonym: Osmunda cinnamomea
х	-	cinnamomeum var. glandulosum	fern	Blue Ridge; Page Co.	high elevation hardwood forests.		G5T?	S1	SNR	var. glandulosa.
	Х	Osmunda x ruggii		Single occurrence, Dicks Ck watershed, Craig Co.	Mesic, forested mountainside ravine. Swamps, ponds, ditches, marshes, pools, depression		GNR	SNR	<u> </u>	
х	-	Panicum hemitomon	Maidencane	Augusta Co.	ponds. Neutral to basic thinly wooded gravely seeps, wet,		G5?	S2		
х	x	Parnassia grandifolia	Large-leaved grass- of-parnassus	Augusta Co., Montgomery Co.	calcareous soil, fens, bogs, meadows, bases of dripping cliffs.		G3	S2	S1	
X X	X X	Paronychia virginica var. virginica Patis racemosa	Yellow nailwort Black-seed ricegrass	Alleghany, Botetourt, Giles, Wythe Cos. Ridge and Valley, Blue Ridge.	Rocky places, crevices and ledges, shale barrensand cliffs of calcareous substrates. Rich cove forests.		G4T1Q G5	S1 S4	\$1 \$2	Synonym: Oryzopsis racemosa.
x	-	Penstemon hirsutus	Hairy beardtoungue	Frederick Co.	Dry rocky woods, clearings, fields of calcareous		G4	\$3	S4	
	х	Phacelia fimbriata	Fringed scorpion-	Grayson, Smyth, Washington Cos.	substrates. Norther hardwoods, cove, alluvial forests.		G4	S2		
-		<i>v</i>	weed		Mesic woodlands, hardwood forests of calcareous					
х	х	Phlox amplifolia	Large-leaf phlox	Ridge and Valley; Alleghany Co. Ridge and Valley, Blue Ridge; Giles Co. north to Augusta	substrates. Meadows, rocky shores, marshes of calcareous		G3G5	S2		
Х	х	Poa palustris	Fowl bluegrass	Co.	substrate.		G5	S1S2	S4	
х	х	Poa saltuensis	Drooping bluegrass	Augusta, Highland, Rockbridge Cos.	Open woods, thickets, recent clearings; northern hardwoods. > 4000'.		G5	S 2	S1	
х	х	Polanisia dodecandra var. dodecandra	Common clammy- weed	Alleghany, Botetourt, Amherst Cos.	Sandy, or gravelly places, especially along the James R.		G5T5?	S2	SNA	Synonym: Polanisia dodecandra.
х	-		Oakes pondweed	Augusta, Rockingham Cos.	Shallow, acidic water along the edges of sinkhole ponds.		G4	S2	SH	
	х	Prenanthes roanensis	Roan Mountain	Mt Rogers & Whitetop Mtn.	Grassy balds, open high elevation forests and		G3	\$3		
-	х	Prosartes maculata	rattlesnake-root Spotted mandarin	Smyth, Tazwell Cos., southwest to Lee Co.	outcrops. Rich, mesic cove and slope forests, often over		G3G4	S3	S1	
-		Prunus alleghaniensis	-		calcareous substrates. Clacareous and mafic substrates. Dry uplands,					
х	х	var. alleghaniensis	Alleghany sloe	Ridge and Valley, Blue Ridge; Pulaski Co. to Warren Co. Ridge and Valley, Blue Ridge; Montgomery Co. to Warren	thickets, borders of woods, barrens, rocky woods.		G4T4	S3	S 3	Synonym: Prunus alleghaniensis.
X	х	Prunus nigra	Canada plum	Co.	Borders of woods, fencerows, old fields.		G4G5	S1?		
x x	- X		Greenish pyrola	Page Co. Tazwell Co. to Shenandoah Cos.	Dry, coniferous woods. Dry to moist woods, northern red oak and spruce		G5 G5	SH S2	SH S4	
	л	Pyrola elliptica	Shinleaf White water		forests.					
х	-	Ranunculus trichophyllus	crowfoot	Hardy Co, WV.	Fresh to brackish waters.		G5	SNR	SH	
	х	Rhododendron arborescens	Sweet azalea	Giles, Grayson Cos; Guest River Gorge, Wise Co.	Rocky forests, outcrops, banks of rivers, high gradient streams.		G4G5	\$2	S4	
	х	Rhododendron cumberlandense	Cumberland azalea	Southern Ridge and Valley.	Montane woodlands, balds, moist exposed slopes, rock outcrops.		G4?	\$3	SNR	
X X	_		Wild black currant Bristly black currant	Rockbridge, Shenandoah Cos. Pocahantos Co, WV.	Stream banks, swamps, calcareous marshes. Cold woods, swamps.		G5 G5	S1	S4 S2	
x	x	Rosa setigera	Climbing prairie rose	Ridge and Valley; Amherst, Highland, Lee, Montgomery,	Open woods, clearings, pastures, fields.		G5	S1	\$3 \$3	
х	-	Rubus idaeus var.	Redraspberry	Scott, Warren Cos. Ridge and Valley, Blue Ridge; Bath Co to Page Co.	Rocky woods, boulderfields, woodland edges,		G5T5	S2	S4	
	- v	strigosus Rudbeckia triloba var.	Pinnate-lobed		clearings.					
-	х	pinnatiloba	coneflower	Giles, Montgomery, Smyth, Wise Cos.	Dry calcareous soil of open woods and roadsides. Dry forests, rocky woodlands, barrens. Calcareous		G5T3	S1	<u> </u>	
х	х	Ruellia purshiana	Pursh's wild-petunia	Ridge and Valley, Blue Ridge; Lee Co to Frederick Co.	and mafic substrates.		G3	S3	\vdash	
х	х	Sabatia campanulata	Slender marsh-pink	Augusta, Grayson Cos.	Bogs, seeps, fens, depression ponds, power line strips, damp sands.	_	G5	S 2		
	х	Sagittaria calycina	Long-lobed arrowhead	Lee Co.	Mud flats, ponds, seasonally wet pools.		G5	S1	S2	Synonym: Sagittaria calycina var calycina.
х	x	Sagittaria rigida	Sessile-fruited arrowhead	Augusta, Frederick, Giles, Nelson, Page, Pulaski, Rockbridge Cos.	Natural, montane ponds, meadows.		G5	S1	SNA	
								1	1 ·	
х	х	Sanicula trifoliata	Large-fruited sanicle		Rich cove and slope forests, northern hardwood forests, dry-mesic oak-hickory forests.		G4	S4	S5	

GW	J	Species Name	Common Name	Range on or near GWJNFs	Habitat - Detail	VA State Status	GRank	VA SRank	WV SRank	Comments
х	-	Schizachne purpurascens	Purple oat grass	Highland Co.	Northern hardwood forests, Spruce-Fir forests, old fields, clearings.		G5	S 1	S1	
х	-	Schoenoplectus subterminalis	Water bulrush	Augusta Co.	Acid waters, sinkhole ponds, quaking bogs, peaty shores.		G4G5	S1S2		
х	-	Schoenoplectus torreyi	Torrey's bulrush	Augusta, Rockingham Cos.	Shallow water in peaty soils of Shenandoah Valley sinkhole ponds.	_	G5?	S1	S1	
х	x	Scutellaria ovata ssp. rugosa	Heart-leaf skullcap	Ridge and Valley; Giles, Montgomery Cos to Bath, Rockbridge Cos; Ridge and Valley in WV.	Calcareous woodlands, barrens; Shale, metabasalt substrates.		G5THQ	SNA	SNR	Synonym: Scutellaria ovata ssp. pseudoarguta.
х	х	Scutellaria leonardii	Small skullcap	Ridge and Valley; Frederick Co south to Lee Co.	Barrens, outcrops, grass balds at high elevations. Mafic to felsic substrates.	_	G4T4	S4	S2	Synonym: Scutellaria parvula.
х	х	Sibbaldia tridentata	Three-toothed cinquefoil	Grayson, Page, Rockingham, Smyth, Washington Cos.	High elevation barrens, outcrops and grassy balds.		G5	S2	S2	Synonym: Sibbaldiopsis tridentata.
Х	Х	Sida hermaphrodita	Virginia mallow	Ridge & Valley, James R watersheds.	Riverbank glades with loose rock or sandy soil.		G3	S1	S3	
-	х	Silene rotundifolia	Round-leaf catchfly	Dickenson, Lee, Wise Cos.	Shaded banks, exposed cliffs, rocky ledges and slopes, sandstone cliffs, talus.		G4	S2	S1	
Х	_	Solidago rupestris	Riverbank goldenrod	Page Co.	Rocky riverbanks, openings, cliffs, prairies.		G4?	S1		
х	-	Solidago randii	Rand's goldenrod	Blue Ridge; Warren Co. to Amherst Co.	Primarily over mafic rock. High elevation cliffs, barrens.		G4	S2S3	S1	Synonym: Solidago simplex var. randii.
х	х	Solidago rigida var. rigida	Stiff goldenrod	Ridge and Valley.	Dry rocky woods, barrens, outcrops, clearings, fields with prairie affinities.		G5T5	S2	S1	Synonym: Oligoneuron rigidum.
х	х	Solidago uliginosa var. uliginosa	Bog goldenrod	Grayson, Highland Cos.	Bogs meadows, fens, glades.	_	G4G5T4T5	S2	S4	Synonym: Solidago uliginosa.
х	х	Sparganium emersum	Narrow-leaf burreed	Bath, Frederick, Giles, Highland, Russell, Washington Cos.	Bogs, beaver wetlands, calcareous marshes. ≥2500'.		G5	S1		Synonym: Sparganium chlorocarpum.
х	х	Spartina pectinata	Freshwater cordgrass	Augusta, Bland, Dickenson, Giles, Rockbridge, Wise, Wythe Cos.	Rocky riverbanks, wet meadows, wet open streambanks, swamps, calcareous fens.	_	G5	S2	S4	
х	х	Spermacoce glabra	False smooth buttonweed	Bedford, Botetourt Cos.	Rocky river shores.		G4G5	S1	S1	
х	х	Spiranthes lucida	Shining ladies'- tresses	Ridge and Valley; Washington Co north to Frederick Co.	Calcareous fens and seeps, moist banks, damp meadows.		G5	S 1	S1S2	
x	x	Spiranthes ochroleuca	Yellow nodding ladies'-tresses	Ridge and Valley, Blue Ridge; Warren Co south to Scott Co.	Bogs, meadows, swamps, marshes, wet woods, edge of lakes and streams, peaty and gravelly soil in open barrens, on seepages slopes, forests clearings, meadows. High elevations.		G4	S2	S5	
х	х	Sporobolus neglectus	Small dropseed	Ridge and Valley, Blue Ridge; Lee Co north to Page Co.	Dry, sterile or sandy soil, mostly open areas. Limestone barrens, cliffs and rocky fields.		G5	S2	SNR	
	Х	Stylophorum diphyllum	Celandine poppy	Ridge and Valley; Roanoke Co south to Lee Co.	Rich woods, often calcareous, cove forests.		G5	S2	S4	
х	х	Symphoricarpos albus	Common snowberry	Russell Co north to Shenandoah Co	Calcareous ledges, barrens and gravels. Rocky woods and fields.		G5T5	S1	S2	
x	x	Symphyotrichum x schistosum	Millboro aster	Ridge and Valley. James R drainage, Cowpasture R. Widespread. Occupies all major hydrographic subdivisions of Potomac drainage, except those on lower Piedmont and Coastal Plain. Avoids the Blue Ridge, to which it has ready access.	Shale barrens.	_	GNA	SNA		Synonym: Aster schistosus.
-	х	Synandra hispidula	Gyandotte beauty	Far southwest VA, north to Tazewell Co.	Rich mesic wooded slopes, limestone. Requires permanently moist soil over siltstone, sandstone.		G4	S2	S2	
х	x	Taenidia montana	Mountain pimpernel	Ridge and Valley, Blue Ridge; Craig, Roanoke, Bedford Cos north to Frederick Co.	Dry woodlands, barrens, outcrops. Open rocky forests. Shale and calcareous sandstone.		G3	S 3	S 3	
х	-	Triantha racemosa	Coastal false asphodel	Augusta Co.	Wet sand, clay, bogs.		G5	SH		Synonym: Tofieldia racemosa.
х	x	Trichostema setaceum	Narrow-leaf blue curls	Washington, Rockbridge, Bath, Page, Shenandoah, Warren Cos.	Sandstone barrens and outcrops.		G5	S2	S2	
х	-	Trillium pusillum var. moniticulum	Virginia least trillium	Great North Mtn & Shenandoah Mtn, VA and WV.	Open oak woodlands in well-drained soil and margins of thickets.		G3T2	S2	S1	
х	х	Triphora trianthophora ssp. Trianthophora	Nodding pogonia	Washington, Grayson Cos north to Rockingham Co.	Damp rich woods, often on rotten logs.		G3G4T3T4	S1	S2	
Х	Х	Vaccinium macrocarpon	Cranberry	Augusta, Giles, Grayson Cos.	Open bogs and ponds. Mostly high elevations.		G4	S2	S2	
Х		Verbena scabra	Rough vervain	Rockingham Co north to Shenandoah Co.	Swamps, rich low woods and shores.		G5	S2	S1	
Х	Х	Veronica scutellata	Marsh speedwell	Augusta, Bath, Grayson Cos.	Bogs, fens, seeps. Calcareous substrates.		G5	S1	S2	
X X	x x	Viburnum lentago Vicia americana var.	Nannyberry American purple	Augusta, Giles, Highland, Page Cos. Ridge and Valley, Blue Ridge; Washington Co north to	Banks of streams, seeps, old fields. Dry shale woodlands, forest edges, clearings, prairies.		G5 G5T5	S1 S1S2	S1S2 S4	
~	x	americana Viola walteri var. walteri	vetch Prostrate blue violet	Rockingham Co.	Dry woods, rocky ledges, slopes. Calcareous		G4G5TNR	\$132 \$2	SNR	
- x	х			Botetourt Co south to Russell Co.	substrates. Acid bogs, swamps, wooded bottoms, sinkhole and		G5 G5	52 85	SNR	
Х	х	Woodwardia virginica	Virginia chain fern	Botetourt, Augusta, Rockingham Cos.	depression ponds.		ωs	55	SNK	

Enories	
Species	Common Name
Mamn	
Glaucomys sabrinus fuscus	WV Northern Flying Squirrel
Microtus chrotorrhinus carolinensis	Southern Rock Vole
Myotis leibii	Eastern Small-footed Myotis
Myotis lucifugus	Little Brown Myotis
Neotoma magister	Allegheny Woodrat
Perimyotis subflavus	Tri-colored Bat
Sorex dispar	Long-tailed Shrew
Sorex palustris punctulatus	Southern Water Shrew
Spilogale putorius	Eastern Spotted Skunk
Sylvilagus obscurus	Appalachian Cottontail
Bird	s
Accipiter gentilis	Northern Goshawk
Ammodramus henslowii	Henslow's Sparrow
Asio otus	Long-eared Owl
Contopus cooperi	Olive-sided Flycatcher
Falco peregrinus anatum	American Peregrine Falcon
Haliaeetus leucocephalus	Bald Eagle
Lanius ludovicianus migrans	Migrant Loggerhead Shrike
Melanerpes erythrocephalus	Red-headed Woodpecker
Oreothlypis ruficapilla	Nashville Warbler
Parkesia noveboracensis	Northern Waterthrush
Pooecetes gramineus	Vesper Sparrow
Setophaga cerulea	Cerulean Warbler
Setophaga discolor	Prairie Warbler
Vermivora chrysoptera	Golden-winged Warbler
Repti	
Crotalus horridus	Timber Rattlesnake
Glyptemys insculpta	Wood Turtle
Virginia valeriae pulchra	Mountain Earth Snake
Amphik	
Aneides aeneus	Green Salamander
Cryptobranchus alleganiensis	Eastern Hellbender
Pseudotriton montanus	Mud Salamander
Fish	
	Redside Dace
Clinostomus elongatus Etheostoma osburni	
	Candy Darter
Exoglossum laurae	Tonguetied Minnow
Margariscus margarita	Pearl Dace
Notropis scabriceps	New River Shiner
Pararhinichthys bowersi	Cheat Minnow
Percina gymnocephala	Appalachia Darter
Phenacobius teretulus	Kanawha Minnow
lnsec	
Arrhopalites pavo	A Cave Springtail
Brachionycha borealis	Boreal Fan Moth
Calephelis borealis	Northern Metalmark
Callophrys irus	Frosted Elfin
Cicindela ancocisconensis	Appalachian Tiger Beetle
Cicindela patruela	Northern Barrens Tiger Beetle
Cicindela purpurea	Cow Path Tiger Beetle
Danaus plexippus	Monarch

2019 Eastern Region Forester Sensitive Species List - Monongahela National Forest

Species	Common Name
Erora laeta	Early Hairstreak
Erynnis lucilius	Columbine Duskywing
Erynns nennes Euchlaena milnei	A Geometrid Moth
Gomphus quadricolor	Rapids Clubtail
Gomphus viridifrons	Green-Faced Clubtail
Hadena ectypa	A Noctuid Moth
Hesperia metea	Cobweb Skipper
Lycaena hyllus	Bronze Copper
Pieris virginiensis	West Virginia White
Polygonia faunus smythi	Smyth's Green Comma
Pseudanophthalmus fuscus	Greenbrier Cave Beetle
Pseudanophthalmus hadenoecus	Timber Ridge Cave Beetle
Pseudanophthalmus hypertrichosis	Martha's Cave Beetle
Pseudanophthalmus montanus	Dry Fork Valley Cave Beetle
Pseudosinella certa	Gandy Creek Cave Springtail
Pseudosinella fonsa	Cave Springtail
Pseudosinella gisini	A Springtail
Pyrgus wyandot	Grizzled Skipper
Sinella agna	A Springtail
Speyeria diana	
Crustac	Diana Fritillary
Crustac Caecidotea cannula	Cannulate Cave Isopod
Caecidotea holsingeri	Holsinger's Cave Isopod
Caecidotea sinuncus	A Cave Isopod
Caecidotea stygia	A Cave Isopod
Cambarus elkensis	Elk River Crayfish
Rheocyclops indiana	Indiana Groundwater Copepod
Bival	
Alasmidonta marginata	Elktoe
Lasmigona subviridis	
- aoning on a ball of the second of the seco	Green Floarer
Gastro	Green Floater
Gastro Fontigens tartarea	pods
Fontigens tartarea	oods Organ Cavesnail
Fontigens tartarea Other Inver	pods Organ Cavesnail tebrates
Fontigens tartarea Other Inver Apochthonius paucispinosus	ods Organ Cavesnail tebrates Dry Fork Valley Cave Pseudoscorpion
Fontigens tartarea Other Inver Apochthonius paucispinosus Phagocata angusta	ods Organ Cavesnail tebrates Dry Fork Valley Cave Pseudoscorpion A Cave Obligate Planarian
Fontigens tartarea Other Inver Apochthonius paucispinosus	ods Organ Cavesnail tebrates Dry Fork Valley Cave Pseudoscorpion
Fontigens tartarea Other Inver Apochthonius paucispinosus Phagocata angusta Pseudotremia lusciosa	ods Organ Cavesnail tebrates Dry Fork Valley Cave Pseudoscorpion A Cave Obligate Planarian Germany Valley Cave Millipede
Fontigens tartarea Other Inver Apochthonius paucispinosus Phagocata angusta Pseudotremia lusciosa Pseudotremia princeps	Organ Cavesnail Organ Cavesnail tebrates Dry Fork Valley Cave Pseudoscorpion A Cave Obligate Planarian Germany Valley Cave Millipede South Branch Valley Cave Millipede
Fontigens tartarea Other Inver Apochthonius paucispinosus Phagocata angusta Pseudotremia lusciosa Pseudotremia princeps Sphalloplana culveri	Organ Cavesnail Organ Cavesnail tebrates Dry Fork Valley Cave Pseudoscorpion A Cave Obligate Planarian Germany Valley Cave Millipede South Branch Valley Cave Millipede Culver's Planarian
Fontigens tartarea Other Inver Apochthonius paucispinosus Phagocata angusta Pseudotremia lusciosa Pseudotremia princeps Sphalloplana culveri Stygobromus culveri	ods Organ Cavesnail tebrates Dry Fork Valley Cave Pseudoscorpion A Cave Obligate Planarian Germany Valley Cave Millipede South Branch Valley Cave Millipede Culver's Planarian Culver's Cave Amphipod
Fontigens tartarea Other Inver Apochthonius paucispinosus Phagocata angusta Pseudotremia lusciosa Pseudotremia princeps Sphalloplana culveri Stygobromus culveri Stygobromus emarginatus	ods Organ Cavesnail tebrates Dry Fork Valley Cave Pseudoscorpion A Cave Obligate Planarian Germany Valley Cave Millipede South Branch Valley Cave Millipede Culver's Planarian Culver's Cave Amphipod Greenbrier Cave Amphipod
Fontigens tartarea Other Inver Apochthonius paucispinosus Phagocata angusta Pseudotremia lusciosa Pseudotremia princeps Sphalloplana culveri Stygobromus culveri Stygobromus emarginatus Stygobromus franzi	organ Cavesnail Organ Cavesnail tebrates Dry Fork Valley Cave Pseudoscorpion A Cave Obligate Planarian Germany Valley Cave Millipede South Branch Valley Cave Millipede Culver's Planarian Culver's Cave Amphipod Greenbrier Cave Amphipod Franz's Cave Amphipod
Fontigens tartarea Other Inver Apochthonius paucispinosus Phagocata angusta Pseudotremia lusciosa Pseudotremia princeps Sphalloplana culveri Stygobromus culveri Stygobromus emarginatus Stygobromus franzi Stygobromus nanus	Organ Cavesnail Organ Cavesnail tebrates Dry Fork Valley Cave Pseudoscorpion A Cave Obligate Planarian Germany Valley Cave Millipede South Branch Valley Cave Millipede Culver's Planarian Culver's Cave Amphipod Greenbrier Cave Amphipod Franz's Cave Amphipod Pocahontas Cave Amphipod
Fontigens tartarea Other Inver Apochthonius paucispinosus Phagocata angusta Pseudotremia lusciosa Pseudotremia princeps Sphalloplana culveri Stygobromus culveri Stygobromus emarginatus Stygobromus franzi Stygobromus nanus Stygobromus parvus	Organ Cavesnail Organ Cavesnail tebrates Dry Fork Valley Cave Pseudoscorpion A Cave Obligate Planarian Germany Valley Cave Millipede South Branch Valley Cave Millipede Culver's Planarian Culver's Cave Amphipod Greenbrier Cave Amphipod Franz's Cave Amphipod Pocahontas Cave Amphipod Minute Cave Amphipod
Fontigens tartarea Other Inver Apochthonius paucispinosus Phagocata angusta Pseudotremia lusciosa Pseudotremia princeps Sphalloplana culveri Stygobromus culveri Stygobromus emarginatus Stygobromus franzi Stygobromus parvus Trichopetalum weyeriensis	Organ Cavesnail Organ Cavesnail tebrates Dry Fork Valley Cave Pseudoscorpion A Cave Obligate Planarian Germany Valley Cave Millipede South Branch Valley Cave Millipede Culver's Planarian Culver's Planarian Culver's Cave Amphipod Greenbrier Cave Amphipod Franz's Cave Amphipod Pocahontas Cave Amphipod Minute Cave Amphipod Grand Caverns Blind Cave Millipede
Fontigens tartarea Other Inver Apochthonius paucispinosus Phagocata angusta Pseudotremia lusciosa Pseudotremia princeps Sphalloplana culveri Stygobromus culveri Stygobromus franzi Stygobromus franzi Stygobromus parvus Trichopetalum weyeriensis Trichopetalum whitei	Organ Cavesnail Organ Cavesnail tebrates Dry Fork Valley Cave Pseudoscorpion A Cave Obligate Planarian Germany Valley Cave Millipede South Branch Valley Cave Millipede Culver's Planarian Culver's Cave Amphipod Greenbrier Cave Amphipod Franz's Cave Amphipod Pocahontas Cave Amphipod Grand Caverns Blind Cave Millipede Luray Caverns Blind Cave Millipede Southeastern Cave Pseudoscorpion
Fontigens tartarea Other Inver Apochthonius paucispinosus Phagocata angusta Pseudotremia lusciosa Pseudotremia princeps Sphalloplana culveri Stygobromus culveri Stygobromus franzi Stygobromus franzi Stygobromus parvus Trichopetalum weyeriensis Trichopetalum whitei Hesperochernes mirabilis	Organ Cavesnail Organ Cavesnail tebrates Dry Fork Valley Cave Pseudoscorpion A Cave Obligate Planarian Germany Valley Cave Millipede South Branch Valley Cave Millipede Culver's Planarian Culver's Cave Amphipod Greenbrier Cave Amphipod Franz's Cave Amphipod Pocahontas Cave Amphipod Grand Caverns Blind Cave Millipede Luray Caverns Blind Cave Millipede Southeastern Cave Pseudoscorpion
Fontigens tartarea Other Inver Apochthonius paucispinosus Phagocata angusta Pseudotremia lusciosa Pseudotremia princeps Sphalloplana culveri Stygobromus culveri Stygobromus franzi Stygobromus franzi Stygobromus parvus Trichopetalum weyeriensis Trichopetalum whitei Hesperochernes mirabilis Plan	Organ Cavesnail Organ Cavesnail Crebrates Dry Fork Valley Cave Pseudoscorpion A Cave Obligate Planarian Germany Valley Cave Millipede South Branch Valley Cave Millipede Culver's Planarian Culver's Cave Amphipod Greenbrier Cave Amphipod Franz's Cave Amphipod Pocahontas Cave Amphipod Minute Cave Amphipod Grand Caverns Blind Cave Millipede Luray Caverns Blind Cave Millipede Southeastern Cave Pseudoscorpion ts
Fontigens tartarea Other Inver Apochthonius paucispinosus Phagocata angusta Pseudotremia lusciosa Pseudotremia princeps Sphalloplana culveri Stygobromus culveri Stygobromus marginatus Stygobromus franzi Stygobromus parvus Trichopetalum weyeriensis Trichopetalum whitei Hesperochernes mirabilis Plan Agrostis mertensii	oodsOrgan CavesnailtebratesDry Fork Valley Cave PseudoscorpionA Cave Obligate PlanarianGermany Valley Cave MillipedeSouth Branch Valley Cave MillipedeCulver's PlanarianCulver's Cave AmphipodGreenbrier Cave AmphipodFranz's Cave AmphipodPocahontas Cave AmphipodMinute Cave AmphipodGrand Caverns Blind Cave MillipedeLuray Caverns Blind Cave MillipedeSoutheastern Cave PseudoscorpiontsNorthern Bentgrass
Fontigens tartarea Other Inver Apochthonius paucispinosus Phagocata angusta Pseudotremia lusciosa Pseudotremia princeps Sphalloplana culveri Stygobromus culveri Stygobromus granzi Stygobromus franzi Stygobromus parvus Trichopetalum weyeriensis Trichopetalum whitei Hesperochernes mirabilis Plan Agrostis mertensii Allium allegheniense	oodsOrgan CavesnailtebratesDry Fork Valley Cave PseudoscorpionA Cave Obligate PlanarianGermany Valley Cave MillipedeSouth Branch Valley Cave MillipedeCulver's PlanarianCulver's Cave AmphipodGreenbrier Cave AmphipodFranz's Cave AmphipodPocahontas Cave AmphipodMinute Cave AmphipodGrand Caverns Blind Cave MillipedeLuray Caverns Blind Cave MillipedeSoutheastern Cave PseudoscorpiontsNorthern BentgrassAllegheny Onion
Fontigens tartarea Other Inver Apochthonius paucispinosus Phagocata angusta Pseudotremia lusciosa Pseudotremia princeps Sphalloplana culveri Stygobromus culveri Stygobromus marginatus Stygobromus franzi Stygobromus nanus Stygobromus parvus Trichopetalum weyeriensis Trichopetalum whitei Hesperochernes mirabilis Plan Agrostis mertensii Allium allegheniense Allium oxyphilum	oodsOrgan CavesnailtebratesDry Fork Valley Cave PseudoscorpionA Cave Obligate PlanarianGermany Valley Cave MillipedeSouth Branch Valley Cave MillipedeCulver's PlanarianCulver's PlanarianCulver's Cave AmphipodGreenbrier Cave AmphipodFranz's Cave AmphipodPocahontas Cave AmphipodGrand Caverns Blind Cave MillipedeLuray Caverns Blind Cave MillipedeSoutheastern Cave PseudoscorpiontsNorthern BentgrassAllegheny OnionLillydale Onion
Fontigens tartarea Other Inver Apochthonius paucispinosus Phagocata angusta Pseudotremia lusciosa Pseudotremia princeps Sphalloplana culveri Stygobromus culveri Stygobromus emarginatus Stygobromus franzi Stygobromus parvus Trichopetalum weyeriensis Trichopetalum whitei Hesperochernes mirabilis Plan Agrostis mertensii Allium allegheniense Allium oxyphilum Amelanchier bartramiana	odsOrgan CavesnailtebratesDry Fork Valley Cave PseudoscorpionA Cave Obligate PlanarianGermany Valley Cave MillipedeSouth Branch Valley Cave MillipedeCulver's PlanarianCulver's PlanarianCulver's Cave AmphipodGreenbrier Cave AmphipodFranz's Cave AmphipodPocahontas Cave AmphipodGrand Caverns Blind Cave MillipedeLuray Caverns Blind Cave MillipedeSoutheastern Cave PseudoscorpiontsNorthern BentgrassAllegheny OnionLillydale OnionBartram Shadbush

Astragabs reglectus Cooper's Milverch Baptisia australis var. australis Bue Wild indigo Baptisia australis var. australis var. Bue Ridge Sedge Carex tonensis Ban Mountain Sedge Clematis occidentalis var. occidentalis Wostern Blue Vriginsbower Caralian hiza bentieyi Bentley's Caraliool. Caralian hiza bentieyi Bentley's Caraliool. Caralian hiza bentieyi Showy Lady's Sipper Delphnium acutatum Tall Larkspur Eriogena alleni Shale Barren Bucksheat Exploration war. capitatum Shale Barren Bucksheat Exploration war. capitatum Apalachian Dak Fern Barternal Optimation Sciel Surge Goylasscia brachycera Davitatum? Myneckum michellianum Bue Ridge S1. John's wort Heacherts spicato Create Coralioot Hypericum michellianum Bue Ridge S2. John's wort Hace Carlia Sub Adameticum Bue Ridge S2. John's wort Hace Carlia Sub Adameticum Bue Ridge S2. John's wort Hace Carlia Sub Adameticum Bue Ridge S3. Hace Ridge Sard Turgid Blaing Sard	Species	Common Name
botychlum konceoletum var. angustisegmentum Lanceled Grapelern Gare Xuoram var. austrukcorum Blue Ridge Sedge Caren zonensis Rean Mountain Sedge Clematis occidentalis var. catelentalis Western Blue Viginsbower Carallarhiza bentley i Bentley's Coralicot Carallarhiza bentley i Bondleaf Digwood Carallarhiza bentley i Showy Lady's Slapper Delphnium exototum Tall Larkspur Erioganum alleri Shabe Barren Bucksheat Expinum capitatum var. capitatum Shabe Barren Bucksheat Gaylussocia brachycera Darlington's Gladé Surge Gaylussocia brachycera Darlington's Gladé Surge Gaylussocia brachycera Box Huckberry Gymanocrylum apapatahianun Apabelchian Dak Fern Heacherts spitata Crested Coralroot Hypericum mitchelliarum Blue Ridge Stath Holly Linacus Hiflias Highand Rush Linacus Hiflias Hi	- Astragalus neglectus	Cooper's Milkvetch
Carex roomsis Blue Ridge Sedge Carex roomsis Roin Mountain Sedge Contradis coldentalis survice Western Blue Vignatsower Contradis coldentalis survice Bentley's Contradion Contradis coldentalis survice Bentley's Contradion Contradiscoldentalis Bentley's Contradiscoldentalis Contradiscoldentalis Bentley's Contradiscoldentalis Contradiscoldentalis Bentley's Contradiscoldentalis Contradiscoldentalis Bentley's Contradiscoldentalis Contradiscoldentalis Standame Validiscoldentalis Contradiscoldentalis Contradiscoldentalis Contradis Contradiscoldentalis	Baptisia australis var. australis	Blue Wild Indigo
Carear roanensis Roan Mountain Sedge Clements occidentalis var. occidentalis Western Blue Virginsbower Carallohita betrely Geneticy's Corioot Carrus rugosa Roundled Dogwood Cynpedium reginae Showy Lady's Slipper Eriogonum alleni Tal Larkspur Eriogonum alleni Shole Barren Buckwheat Erysimum capitatum war. capitatum Sanddune Wallflower Edynobia pururea Darlington's Gale Spurge Goylussacia brachycera Box Huckberry Gymacargium applachtanum Appalachian Oak Fern Hesteola suaveolens False Indian Plantain Heuchera alba White Alumroot Headactris spicata Crested Caralroot Hypericum mitchellianum Blue Ridge St. John's-wort Lie collina Long-stalk Holly Juncus fijformis Thread Rush Linnae boreallis sp. americana Turgid Blaing Star Linnae boreallis sp. americana Turgid Blaing Star Linnae boreallis provisi Smoke Hole Bergamot Monorgahela Barbara's-buttons Monorgahela Barbara's-buttons Monorgahela Barbara's-butto	Botrychium lanceolatum var. angustisegmentum	Lanceleaf Grapefern
Care roanensis Roan Mountain Sedge Clamotiz occidentalis var. occidentalis Western Blue Virginsbower Caralloriziz betrafeyi Bentlery's Cariforot Cornols rugosa Roundleaf Dogwood Cypipedium reginae Showy Lady's Slipper Eriogonum alleni Tal Larkspur Eriogonum alleni Shale Barren Buckwheat Erysimum capitatum war. capit	Carex lucorum var. austrolucorum	Blue Ridge Sedge
Conlorhiza bentleyi Bentleyi S Carloot Corrus rugosa Roundledi Dogwood Corrus rugosa Roundledi Dogwood Delphinium reginae Shwi Lady's Bipper Delphinium exoltatum Tall Larkspur Eridgonum alleni Shale Barren Buckwheat Exphorbid purpurea Darlington's Glade Spurge Gaylassoia brachycera Bar Huckberry Gaylassoia brachycera Baylachian Oak Fern Hosteolas suaveolens False Indian Plantain Heuchera alba White Alumroot Hexalectris splata Crested Coraloot Hypericum mitchellianum Blue Ridge SL John's-wort Laccolling Long-stalk Holly Launcus triffus Hipelhand Rush Linucus triffus Hipelhand Rush Linucus triffus Hipelhand Rush Linucus triffus Hoononghela Barbara's buttons Mononghela Barbara's buttons Grooved Yellow Flax Linucus triffus Mononghela Barbara's buttons Mononghela Barbara's buttons Grooved Yellow Flax Linues obrealis sp. nervis Smoke Hole Bergamot Oph	Carex roanensis	Roan Mountain Sedge
Cornus rugosa Roundieal Dogwood Cyprijedium reginae Showy, Lady's Shipper Delphnium exattutum Tal Larkspur Eriogonum alleni Shale Barren Buckwheat Eriogonum copitatum vor. capitatum Sanddune Wallflower Egynhorib purpurea Darlington's Glade Sourge Gaylussacia brachycera Box Huckleberry Gynacodium appelachianum Applaichian Cak Fern Hesteols suevoens Fabe Indian Plantain Uncer stiffuis Ling Stat Lands suit Fried Rush Junces triffuis Highiand Rush Lartis turgido Turgid Blazing Star Linares buccell ssp. americana Twinflower Linares buccells ssp	Clematis occidentalis var. occidentalis	Western Blue Virginsbower
Cornus rugosa Roundleaf Dogwood Cyprigedium reginae Showy, Lady's Shpper Deplohinkur exolaturum Tal Larkspur Eriogonum alleni Shade Barren Buckwheat Erysinnur capitatum vor. capitatum Sanddune Wallflower Euphohink puryuma Darlington's Glade Spurge Gaylussacia brachycera Box Huckleberry Gynocolina appelachianum Appalachian Cak. Fern Hascalos succeosins False Indian Pitnatain Hexaclos succeosins False Indian Pitnatain Lances succeosins False Indian Pitnatain Uncurs suffyormis Thread Rush Lances succeosins spa. american Twinflower Linuma succtum Groowed Yellow Flax Libera condata Heartleal Twayblade Monordo fistulosa sp. brevis Sm	Corallorhiza bentleyi	Bentley's Coralroot
Delphinium exoltatum Tail Larkspur Eringonum alleni Shale Barren Buckwheat Eryinum cogitatum vax. capitatum Sanddune Wallflower Euphorbia purpurea Darlington's Glade Spurge Gaylussacia brachytera Box Huckbelerry Gymnocargium appalachianum Appalachian Ota Rern Hasteola suaveolens False Indian Plantain Heuchera alba White Alumroot Hexatectris sploata Crested Coralloot Mypericum mitchellionum Blue Ridge St. John's-wort Lagens cintrea Butternut Juglans cintrea Butternut Juglans cintrea Butternut Juncus filiformis Thread Rush Linnaea borzells sp. americana Twinflower Linnus suctum Groowed Yellow Flax Libera corada Heartleaf Twayblade Marshallia grandiffora Monongahela Barbara's-buttons Menyantes tuffolius sp. brevis Smoke Hole Bergamot Ophioglossum engelmannii Limerstone Adder's-tongue Paranychoi wignika Yellow Naliwort Paranychoi wignika Sheey Naliwort Paranychoi wignika Sheey Naliwort	Cornus rugosa	
Eriogonum alleni Shale Barren Buckwheat Erysimu capitatum var. copitatum Sanddure Wallfower Exphorbia purpurea Darlington's Glades Spurge Gaylassacia brachycera Box Huckleberry Gaylassacia brachycera Box Huckleberry Gaylassacia brachycera Box Huckleberry Heuchera alba White Alumroot Heuchera alba White Alumroot Heuchera alba Crested Coralroot Mypericum mitchellionum Blue Ridge St. John's-wort Liec collina Long-stalk Holly Jugios cinerea Butternut Juncus triffdus Highland Rush Lintris turgida Turgid Blaing Star Linnas obrealis sap. americana Twinflower Linna subcatum Grooved Yellow Flax Lister a cordata Heartleaf Twayblade Monsrahill grandiffora Moongahela Barbara's-buttons Monorda fistukosa sap. brevis Smoke Hole Bergamot Ophioglossum engelmannii Linescone Adder's-tongue Paranychia drygracoma Silvery Nailwort Parosybia drygracoma Silvery Nailwort Parosybia drygracoma Silvery Nailwort	Cypripedium reginae	Showy Lady's Slipper
Erysinum capitatum var. capitatum Sanddune Wallflower Euphorbis purpurea Darlington's Giade Spurge Gaylussacia brachycera Box Huckleberry Gaylussacia brachycera Box Huckleberry Gaylussacia brachycera Appalachian Oak Fern Hosteola suaveolens False Indian Plantain Heuchera alba White Alumroot Hexaltert's spicata Crested Coraloot Hypericum mitchellionum Blue Ridge St. John's-wort Ilea collina Long-stalk Holly Juglans cinerea Butternut Juncus filiformis Thread Rush Linures turfidus Highland Rush Linures turfidus Highland Rush Linures turfidus Highland Rush Linures turfidus Hortogeta Yange Marschilli grandiffora Monorghele Barbar's-buttons Marschill grandiffora Monorghele Barbar's-buttons Marschill grandiffora Bog Buckbean Marschill grandiffora Sinker Nallwort Paronychia argyrocoma Silvery Nallwort Paronychia argyrocoma Silvery Nallwort Paronychia argyrocoma Silver'y Nallwort Paro	Delphinium exaltatum	Tall Larkspur
Euphorbia purpurea Darlington's Glade Spurge Gaylussacka brachycera Box Huckleberry Gymoacarpium appalachianum Appalachian Oak Fern Hesteole sueveolens False Indian Plantain Heuchera alba White Alumroot Heuchera alba White Alumroot Hexalectris spicata Crested Coralroot Hypericum mitchellianum Blue Ridge St. John's-wort Ileo collina Long-stalk Holly Aglans cinerea Butternut Luncus Filfpornis Thread Rush Lineus surgido Turgid Blazing Star Linnees borealis ssp. americana Twinflower Linnea borealis ssp. americana Twinflower Linnea socialis sp. americana Twinflower Linnea borealis sp. americana Mononghele Barbara's-buttons Marshallin grandfilora Mononghele Barbara's-buttons Marshallin grandfilora Bog Euchean Monord Jistukosa ssp. brevis Smoke Hole Bergamot Ophiloglossum engelmannii Limeston Adder's-tongue Paronychia argyrocona Silvery Nailwort Paronychia argyrocona Silvery Nailwort <th>Eriogonum alleni</th> <th>Shale Barren Buckwheat</th>	Eriogonum alleni	Shale Barren Buckwheat
Gaylussacia brachycera Box Huckleberry Gymnocznjum appalachianum Appalachian Oak Fern Hasteola suaveolens False Indian Plantain Heuchera alba White Allumroot Heuchera alba White Allumroot Heuchera alba White Allumroot Heuchera alba Crested Caralroot Mypericum mitchellianum Blue Ridge St. John's-wort Ilex collina Long-stalk Holly Juncus fifdors Thread Rush Juncus triffdus Highand Rush Linneus triffdus Highand Rush Linneus triffdus Turgid Blazing Star Linneus triffdus Goroved Yellow Flax Listera cordat Heartleaf Twaylolade Marshallia grandiflora Monongahela Barbara's-buttons Menyanthes trifoliata Big Buckbean Monord Jistukou sep. brevis Smoke Hole Bergamoti Ophioglossum engelmannii Limestone Adder's-tongue Paronychia argyrocoma Silvery Nallwort Pastistina canbyi Canby's Mountain-lover Pedicularis Innecolata Swamp Lousewort Phox buckleyi Swordleaf Philox Piptatheropsis conadensis Canadirs Muncata Palemonium wahruntae Bog Bluegrass Polatongtos tennesseensis Tennessee Pondweed	Erysimum capitatum var. capitatum	Sanddune Wallflower
Gymnacarplum appalachianum Appalachian Oak Fern Hotscola suaveolens False Indian Plantain Heuchera alba White Alumroot Hexalectris spicata Crested Coralroot Hypericum mitchellianum Blue Ridge St. John's-wort Ilex collina Long-stalk Holly Juglans cinerea Butternut Juncus filiformis Thread Rush Linns strifdus Highland Rush Linns suctum Grooved Yellow Flax Linnea borealis ssp. americana Twinflower Linnus suctum Grooved Yellow Flax Listera cordata Monongahela Barbara's-buttons Marshalia grandiflora Monongahela Barbara's-buttons Manarda fistulosa ssp. brevis Smoke Hole Bergamot Ophlogiosum engelmannii Linnes Nue Hole Bergamot Paronychia argyrocoma Silvery Nailwort Paroshita racabyi Carbly's Mountain-lover Peticularis lancelata Swamp Lousewort Phota buckleyi Swordleaf Phiox Photabuckleyi Swordleaf Phiox Potanychia sincolata Baelle'S Mountain-lover Ped	Euphorbia purpurea	Darlington's Glade Spurge
Hasteola suaveolens False Indian Plantain Heuchertris spicata Crested Coratroot Hypericum mitchelllanum Blue Ridge St. John's-wort Ilex collina Long-stalk Holly Juglans Cinerea Butternut Juncus Itifformis Thread Rush Juncus Itifformis Turgid Blazing Star Linnes torgida Turgid Blazing Star Linnes borealls sp. americana Twinflower Linnes borealls sp. americana Twinflower Linnes uborealls sp. americana Monongahela Barbara's-buttons Menyanthes trifoliata Bog Buckbean Monongahela Barbara's-buttons Monongahela Barbara's-buttons Monarda fistulosa sp. brevis Sincke Hole Bergamot Ophioglosum engelmannii Limestone Adder's-tongue Paronychia wiginida Yellow Naliwort Paronychia wiginida Silvery Naliwort Paronychia wiginida Swamp Lousewort Phios buckleyi Swardel Phlox Phots buckleyi Swardel Phlox Polemonium wanbrutate Bog Bluegrass Polemonium wanbrutate Bog Bluegrass Polemonium wanbrutate Bog Bluegrass	Gaylussacia brachycera	Box Huckleberry
Heuchera albaWhite AlumrootHeuchera albaCrested CoralrootHypericum mitchellianumBlue Ridge St. John's-wortlex callinaLong-stalk HollyJugons cinereaButternutJuncus fijdiosThread RushJuncus trijdiusHighland RushLitaris turgidaTurgid Blazing StarLinnaea borealis ssp. americanaTwinflowerLinnaeu borealis ssp. americanaGrooved Yellow FlaxListera cordataMonongahela Barbara's-buttonsMarshalli grandfiloraMonongahela Barbara's-buttonsMenyanthes trijoliataBog BuckbeanMonarda Jistulosa ssp. brevisSmoke Hole BergamotOphlaglossum engelmanniiLimestone MalwortParonychia argyrocomaSilvery NailwortParonycha argyrocomaSilvery NailwortParonycha sirgincaYellow NailwortParonycha sirgincaSomap LongewortPhilos buckleyiSwamp LousewortPhilos buckleyiBog BluegrassPatathera shriveriBritver's Purple Fringed OrchidPoa pauludigenaBog BluegrassPolemanium wahruntaeBog Bluegrass <th>Gymnocarpium appalachianum</th> <th>Appalachian Oak Fern</th>	Gymnocarpium appalachianum	Appalachian Oak Fern
Hexalectris spicataCrested CoralrootHypericum mitchellianumBlue Ridge St. John's-wortIdex collinaLong-stalk HollyJuglans cinereaButternutJuncus filiformisThread RushJuncus filiformisThread RushLitatris turgidaTurgid Blazing StarLinnee obercalls ssp. americanaTivifolwerLinnee obercalls ssp. americanaGrooved Yellow FlaxLinnee obercalls ssp. americanaHeartleaf TwaybladeMarshallia grandifloraMonongahela Barbara's-buttonsMenyanthes trifolataBog BuckbeanMonarda fistulosa ssp. brevisSmoke Hole BergamotOphioglossum engelmanniiLimestone Adder's-tongueParonychia urginocomaSilvery NallwortParonychia virginicaYellow NallwortParonychia virginicaSowanp LousewortPhilos buckleyiSwordleaf PhilosPilos buckleyiSorolleaf PhilosPolemonium wuntutieBog BlucgrassPolemonium wuntutieBog BlucgrassPolemonium wuntutiePensylvania ButtercupRunancelat sp. JanceolataMenseleaf SwontiaminitPyrantherum beadleiBeadle's MountaiminitPyrantherum beadleiBeadle's MountaiminitRunanculus pensylvanicusPennsylvania ButtercupRhannus lanceolata sp. IonceolataSmort Red BlackberrySwirter BarbardisTennessee PondweedPyrantherum beadleiBeadle's MountaiminitRunanculus pensylvanicusPennsylvania ButtercupRhannus lanceolata sp. IonceolataSmort Rese		False Indian Plantain
Hypericum mitchellianumBlue Ridge St. John's-wortlex collinaLong-stalk HollyJuglans cinereaButternutJuncus filformisThread RushJuncus filformisHighland RushLinarus filformisTurgid Blazing StarLinnes borealis ssp. americanaTwinflowerLinnum sukcatumGrooved Vellow FlaxListera cordatHeartleaf TwaybladeMarshollia grandfloraMonongahela Barbara's-buttonsMonarda fistulosa ssp. brevisBog BuckbeanOphioglosum engelmanniLimestone Adder's-tongueParonychia argyrocomaSilvery NailwortParonychia ingrinoVellow NalwortPakistima canbyiCanaby's Mountain-loverPedicularis lanceolataBog BuckbeanPhox buckleyiSwordleaf PhloxPilots buckleyiSwordleaf PhloxPilots buckleyiSwordleaf PhloxPhore bardigenaBog BluegrassPotandigenaBog BluegrassPotandigenaBog BluegrassPotandigenaBog BluegrassPotandigenaBog BluegrassPotantemum beadleiBeadle's MountainmintRaunuculus pensylvanikusPennsylvanikutercupRaunus lanceolataPennykhai BittercupSkob nanda var. blandaSmottercupSourdleanBog BluegrassPotantemum beadleiBeadle's MountainmintRaunus Lister as hirkeriPrityl Black CurrantRaunus Lister as hirkeriSmottercupRaunus Lister as handaSmottercupRaunus Lister as handa<	Heuchera alba	White Alumroot
Hypericum mitchellianum Blue Ridge St. John's-wort Idex collina Long-stalk Holly Jugians cinerea Butternut Juncus filjformis Thread Rush Juncus filjformis Highland Rush Linars turgida Turgid Blazing Star Linnes borealis sp. americana Tivinflower Linna subcatum Grooved Vellow Flax Listera cordat Heartleaf Twayblade Marshallia grandiflora Monongahela Barbara's-buttons Monarda fistulosa sp. brevis Smoke Hole Bergamot Ophoglossum engelmannii Limestone Adder's-tongue Paronychia argyrocoma Silvery Nailwort Paronychia virginica Yellow Nailwort Packistima canbyi Canby's Mountain-lover Pedicularis lanceolata Sward Lousgerass Phota buckleyi Swordleaf Phlox Plotarborpsis canadensis Canalian Ricegrass Platanthera shriveri Bog Bluegrass Polemonium vanbruntiae Bog Bluegrass Polemonium vanbruntiae Bog Bluegrass Polemonium vanbruntiae Ponsylvaniia Buttercup Ron	Hexalectris spicata	Crested Coralroot
Jurcus filiformisButternutJurcus filiformisThread RushJurcus filiformisTurgid Blazing StarLinace borealis ssp. americanaTurgid Blazing StarLinace borealis ssp. americanaTurgid Blazing StarLinace borealis ssp. americanaGrooved Yellow FlaxLister a cordataHeartleaf TwaybladeMarshallia grandifloraMonongahela Barbara's-buttonsMenyanthes trifoliataBog BuckbeanMonarda fistulosa ssp. brevisSmoke Hole BergamotOphioglossum engelmanniiLimestone Adder's-tongueParonychia argyrocomaSilvery NailwortParonychia argyrocomaSilvery NailwortParonychia argyrocomaSwamp LousewortPhiob kuckkyiSwordleaf PhloxPiptatheropsis canadensisSangerassPolatantera shriveriShriver's Purple Fringed OrchidPoa paludigenaBog BluegrassPolemonium vanhruntiaeBog Blacob's-ladderPolatantera shriveriBriver's Mountain-InverPoranychai supsylonicusPennsylonia ButtercupRhannus lanceolata sp. IanceolataBog BluegrassPolemonium vanhruntiaeBog Jacob's-ladderPolatontera shriveriBriver's Purple Fringed OrchidRosa blandk var. blandaSmocth RoseRhannus lanceolata sp. IanceolataLanceleaf BuckthornRibes lacustreBristly Black CurrantRosa blandk var. blandaSmocth RoseRubus pubescens var. pubescensDwarf Red BlackberrySavifraga michauxiiMichaux's SaxifrageSuchys aspe	Hypericum mitchellianum	Blue Ridge St. John's-wort
Juncus filjornisThread RushJuncus trifidusHighland RushLitaris turgidaTurgid Bizing StarLinnaea borealis ssp. americanaTwinflowerLinum sulcatumGrooved Yellow FlaxListera cordataHeartleaf TwaybladeMarshallia grandifloraMonongahela Barbara's-buttonsMenyanthes trifoliataBog BuckbeanMonarda fistulosa ssp. brevisSmoke Hole BergamotOphioglossum engelmanniiLimestone Adder's-tongueParonychia argyrocomaSilvery NailwortParonychia virginicaYellow NailwortPacial stanceolataSwordleaf PhloxPilok buckleyiSwordleaf PhloxPilotantero shriveriShriver's Purple Fringed OrchidPolemonium vabruntiaeBog BluegrassPolemonium vabruntiaeBog BluegrassPotanthesuntiaeBog BluegrassPotandada var. blandaSmort Red BlacktorrnRistoy Bandadavar.Sinstry Head ReseSityl Back CurrantRoseRusa turateBristyl Black CurrantRosa banda var. blandaMichaux's SaxifrageStudinga milasRock SkullcapStellaria saxatilisRock SkullcapStellaria saxatilisRoseRubus pubescens var. pubescensParit PerinkeStellaria saxatilisRock SkullcapStellaria saxatilisRock SkullcapStellaria saxatilisRock SkullcapStellaria saxatilisBoreal Starwort	llex collina	Long-stalk Holly
Juncus trifidusHighland RushLinneus borealis ssp. americanaTurgid Blazing StarLinnues borealis ssp. americanaTvinflowerLinum sukcatumGrooved Yellow FlaxListera cordataMonongahela Barbara's-buttonsMarshallia grandifloraMonongahela Barbara's-buttonsMenyanthes trifoliataBog BuckbeanMonarda fistulosa ssp. brevisSmoke Hole BergamotOphioglossum engelmanniiLimestone Adder's-tongueParonychia argyrocomaSilvery NailwortParonychia virginicaCanby's Mountain-loverPedicularis lanceolataSwamp LousewortPhlob buckleyiSwordleaf PhloxPiptatheropsis canadensisCanadian RicegrassPolemonium vanbruntiaeBog BluegrassPolemonium vanbruntiaeBog Jacob's-ladderPyranthemum beadleiBeadel's Mountain-InverRatanthemum beadleiBeadel's Mountain-InverPotamogeton tennesseensisTennessee PondweedPyranthemum beadleiBog BluegrassRannuculus pensylvanicusPennsylvania ButtercupRhammus lanceolata ssp. lanceolataSmooth RoseRubus pubescens var. pubescensDwarf Red BlackherrySoutingar differia sarvatilisMichaux's SaxifrageScutelaria saxatilisRock SkullcapStelevingar differia sarvatilisMichaux's SaxifrageStelevingar differia sarvatilisMichaux's SaxifrageStelevingar differia sarvatilisMichaux's SaxifrageStelevingar differia sarvatilisMichaux's SaxifrageStelevingar differia sarvat	Juglans cinerea	
Liatris turgidaTurgid Blazing StarLinnaea borealis ssp. americanaTwinflowerLinum sulcatumGrooved Yellow FlaxListera cordataHeartleaf TwaybladeMarshallia grandifloraMonongahela Barbara's-buttonsMenyanthes trifoliataBog BuckbeanMonarda fistulosa ssp. brevisSmoke Hole BergamotOphioglossum engelmanniiLimestone Adder's-tongueParonychia argyrocomaSilvery NailwortParonychia orgyrocomaSilvery NailwortParonychia argyrocomaCanby's Mountain-loverPedicularis lanceolataSwamp LousewortPhlox buckleyiSwordleaf PhloxPiptatheropsis canadensisCanadian RicegrassPolemonium wanbruntiaeBog BluegrassPolemonium wanbruntiaeBog BluegrassPolemonium wanbruntiaeBog Jacob's-IadderPyranthemus baceletaSmouthainnintRanneulus pensylvanicusPennsylvania ButtercupRahamus lanceolata sriveriBrity Black CurrantRosa blanda var. blandaSmooth RoseRubus pubescens var. pubescensDwaif Racd BlackberrySox/raga michauxiiMichaux's SaxifrageScutellaria saxatilisRock SkullcapStelevering separaHysopleaf HedgenettieStelevering separaHysopleaf HedgenettieStelevering separaHysopleaf HedgenettieStelevering separaHysopleaf HedgenettieStelevering separaHysopleaf HedgenettieStelevering separaHysopleaf HedgenettieStelevering separaHysopleaf Hedgenettie<	Juncus filiformis	Thread Rush
Linaea boreelis ssp. americanaTwinflowerLinum sulcatumGrooved Yellow FlaxListera cordataHeartleaf TwaybladeMarshallia grandifloraMonongahela Barbara's-buttonsMenyanthes trijoliataBog BuckbeanMonarda fistulosa ssp. brevisSmoke Hole BergamotOphioglossum engelmanniiLimestone Adder's-tongueParonychia argyrocomaSilvery NailwortParonychia virginicaYellow NailwortParonychia indicataSwamp LousewortPhlox buckleyiSwordleaf PhloxPiptatheropsis canadensisCanadian RicegrassPlatantheropsis canadensisCanadian RicegrassPolemonium vanbruntiaeBog BluegrassPolemonium vanbruntiaeBog BluegrassPoronychai beadleiBeadle's Mountain-InverPstatheropsis canadensisTennessee PondweedPyronathemum beadleiBeadle's MountainmintRanunculs pensylvanicusPennsylvania ButtercupRahamus lanceolata sp. lanceolataLanceleaf BucktornRose blanda var. blandaSmooth RoseRubus pubescens var. pubescensDwart Red BlackberrySoxifraga michauxiiMichaux's SaxifrageSuterlaria saxetiliisRock SkullcapSilver saperaHysopleaf HedgenettleStarbys asperaHysopleaf HedgenettleStarbys asperaHysopleaf Hedgenettle		Highland Rush
Linaea borealis ssp. americanaTwinflowerLinum sukcatumGrooved Yellow FlaxListera cordataHeartleaf TwaybladeMarshallia grandifloraMonongahela Barbara's-buttonsMenyanthes trijoliataBog BuckbeanMonarda fistulosa ssp. brevisSmoke Hole BergamotOphioglossum engelmanniiLimestone Adder's-tongueParonychia argyrocomaSilvery NailwortParonychia virginicaYellow NailwortParonychia singuicaYellow NailwortPaktima canbyiCanby's Mountain-loverPedicularis lanceolataSwamp LousewortPhlox buckleyiSwordleaf PhloxPiptatheropsis canadensisCanadian RicegrassPlatanthera shriveriShriver's Purple Fringed OrchidPoa paludigenaBog BluegrassPolemonium vanbruntiaeBog Blacob's-ladderPornantinus pensylvanicusPennsylvania ButtercupRhamnus lanceolata sp. lanceolataInceleaf BucktornRosa blanda var. blandaSmooth RoseRounculs pensylvanicusPennsylvania ButtercupRhamnus lanceolata sp. lanceolataSmooth RoseRubes pubescens var. pubescensDwart Red BlackberrySoxifraga michauxiiMichaux's SaxifrageSaverteilisRock SkullcapSilene virginica var. robustaFire PinkStachys asperaHysopleaf HedgenettleStachys asperaHysopleaf Hedgenettle	Liatris turgida	Turgid Blazing Star
Listera cordataHeartleaf TwaybladeMarshallia grandifloraMonongahela Barbara's-buttonsMenyanthes trifoliataBog BuckbeanMonarda fistulosa ssp. brevisSmoke Hole BergamotOphiaglossum engelmanniiLimestone Adder's-tongueParonychia argyrocomaSilvery NailwortParonychia argyrocomaYellow NailwortParonychia sirginicaYellow NailwortParonychia sirginicaYellow NailwortPackistima canbyiCanby's Mountain-loverPedicularis lanceolataSwamp LousewortPhlox buckleyiSwordleaf PhloxPiptatheropsis canadensisCanadian RicegrassPlatanthera shriveriShriver's Purple Fringed OrchidPoamougeton tennesseensisTennessee PondweedPycnanthemum beadleiBeadle's MountainmintRanunculus pensylvanicusPennsylvania ButtercupRibes lacustreBristly Black CurrantRuss landa var. blandaSmoch RoseRubus pubescens var. pubescensDwarf Red BlackberrySaxifrage michauxiiMichaux's SaxifrageSautellaria saxatilisRock SkullapSilee virginica var. robustaFire PinkStachys asperaHyssopleaf HedgenettleStellaria borealis ssp. borealisBoreal Starwort	Linnaea borealis ssp. americana	Twinflower
Marshallia grandifloraMonongahela Barbara's-buttonsMenyanthes trifoliataBog BuckbeanMonarda fistulosa ssp. brevisSmoke Hole BergamotOphioglossum engelmanniiLimestone Adder's-tongueParonychia argyrocomaSilvery NailwortParonychia virginicaYellow NailwortPadicularis lanceolataSwamp LousewortPhitx buckleyiSwordleaf PhloxPittathera shriveriShriver's Purple Fringed OrchidPoatantiaeBog BucgrassPolamolutineBog BucgrassPotamogeton tennesseensisTennessee PondweedPyrcantherum beadleiBeadle's MountainmintRanuculus pensylvanicusPensylvania ButtercupRibes lacustreBristly Black CurrantRoso IbandaSmooth RoseRubus pubescens var. pubescensDwarf Red BlackberrySaxifrage michauxiiMichaux's SaxifrageSutellaria saxtilisRock SkullcapSilene virginica var. robustaFire PingStellaria borealis ssp. borealisBoreal Starvort	Linum sulcatum	Grooved Yellow Flax
Menyanthes trifoliata Bog Buckbean Monarda fistulosa ssp. brevis Smoke Hole Bergamot Ophioglossum engelmannii Limestone Adder's-tongue Paronychia argyrocoma Silvery Nailwort Paronychia virginica Yellow Nailwort Paronychia virginica Yellow Nailwort Pariotychia inconduct Swamp Lousewort Paticularis lanceolata Swamp Lousewort Phlox buckleyi Swordleaf Phlox Platanthera shriveri Shriver's Purple Fringed Orchid Poa paludigena Bog Bluegrass Polemonium vanbruntiae Bog Jacob's-ladder Pyranthemum beadlei Beadle's Mountainmint Ranunculus pensylvanicus Pennsylvania Buttercup Ribes lacustre Bristly Black Currant Rosa blanda var. blanda Smooth Rose Rubus pubescens var. pubescens Dwarf Red Blackberry Saxifrage Saxifrage Sacuellaria saxatilis Rock Skullcap Silene virginica var. robusta Fire Pink Stachys aspera Hyssopleaf Hedgenettle	Listera cordata	Heartleaf Twayblade
Monarda fistulosa ssp. brevisSmoke Hole BergamotOphioglossum engelmanniiLimestone Adder's-tongueParonychia argyrocomaSilvery NailwortParonychia virginicaYellow NailwortPaxistima canbyiCanby's Mountain-loverPedicularis lanceolataSwamp LousewortPhlox buckleyiSwordleaf PhloxPiptatheropsis canadensisCanadian RicegrassPlatanthera shriveriShriver's Purple Fringed OrchidPoemonium vanbruntiaeBog BluegrassPotamogeton tennesseensisTennessee PondweedPyronanthemum beadleiBeadle's MountainmintRanuculus pensylvanicusPennsylvania ButtercupRibes lacustreBristly Black CurrantRosa blanda var. blandaSmooth RoseRubus pubescens var. pubescensDwarf Red BlackberrySaxifraga michauxiiMichaux's SaxifrageScutellaria soxatilisRock SkullcapSilene virginica var. robustaFire PinkStachys asperaHyssopleaf HedgenettleStellaria borealis ssp. borealisBoreal Starwort	Marshallia grandiflora	Monongahela Barbara's-buttons
Ophioglossum engelmanniiLimestone Adder's-tongueParonychia argyrocomaSilvery NailwortParonychia virginicaYellow NailwortParonychia virginicaYellow NailwortPaxistima canbyiCanby's Mountain-loverPedicularis lanceolataSwamp LousewortPhlox buckleyiSwordleaf PhloxPiptatheropsis canadensisCanadian RicegrassPlatanthera shriveriShriver's Purple Fringed OrchidPoaludigenaBog BluegrassPolemonium vanbrutiaeBog Jacob's-ladderPorantherum beadleiBeadle's MountainmintRannuclus pensylvanicusPensylvania ButtercupRhamus lanceolata ssp. lanceolataSintyl Black CurrantRosa blanda var. blandaSmooth RoseRubus pubescens var. pubescensDwarf Red BlackberrySaxifraga michauxiiMichaux's SaxifrageSutellaria soxatilisRock SkullcapSilene virginica var. robustaFire PinkStachys asperaHysopleaf HedgenettleStellaria borealis ssp. borealisBoreal Starwort	Menyanthes trifoliata	Bog Buckbean
Paronychia argyrocomaSilvery NailwortParonychia virginicaYellow NailwortParonychia virginicaYellow NailwortPaxistima canbyiCanby's Mountain-loverPedicularis lanceolataSwamp LousewortPhlox buckleyiSwordleaf PhloxPiptatheropsis canadensisCanadian RicegrassPlatanthera shriveriShriver's Purple Fringed OrchidPoa paludigenaBog BluegrassPolemonium vanbruntiaeBog Jacob's-ladderPotamogeton tennesseensisTennessee PondweedPyrnanthemum beadleiBeadle's MountainmintRanunculus pensylvanicusPennsylvania ButtercupRibes lacustreBristly Black CurrantRosa blanda var. blandaSmooth RoseRubus pubescens var. pubescensDwarf Red BlackberrySaxifraga michauxiiMichaux's SaxifrageSutellaria saxatilisRock SkullcapSilene virginica var. robustaFire PinkStachys asperaHyssopleaf HedgenettleStellaria borealis sp. borealisBoreal Starwort	Monarda fistulosa ssp. brevis	Smoke Hole Bergamot
Paronychia virginicaYellow NailwortPaxistima canbyiCanby's Mountain-loverPedicularis lanceolataSwamp LousewortPhlox buckleyiSwordleaf PhloxPiptatheropsis canadensisCanadian RicegrassPlatanthera shriveriShriver's Purple Fringed OrchidPoa paludigenaBog BluegrassPolemonium vanbruntiaeBog Jacob's-ladderPotamogeton tennesseensisTennessee PondweedPyranthemum beadleiBeadle's MountainmintRanunculus pensylvanicusPennsylvania ButtercupRibes lacustreBristly Black CurrantRosa blanda var. blandaSmooth RoseRubus pubescens var. pubescensDwarf Red BlackberrySaxifraga michauxiiMichaux's SaxifrageSutellaria saxatilisRock SkullcapSilene virginica var. robustaFire PinkStellaria borealis sp. borealisBoreali Starwort	Ophioglossum engelmannii	Limestone Adder's-tongue
Paxistima canbyiCanby's Mountain-loverPedicularis lanceolataSwamp LousewortPhlox buckleyiSwordleaf PhloxPiptatheropsis canadensisCanadian RicegrassPlatanthera shriveriShriver's Purple Fringed OrchidPoa paludigenaBog BluegrassPolemonium vanbruntiaeBog Jacob's-ladderPotamogeton tennesseensisTennessee PondweedPyranthemum beadleiBeadle's MountainmintRanuculus pensylvanicusPennsylvania ButtercupRibes lacustreBristly Black CurrantRoss blanda var. blandaSmooth RoseRubus pubescens var. pubescensDwarf Red BlackberrySaxifraga michauxiiMichaux's SaxifrageSutellaria saxatilisFire PinkStellaria borealis ssp. borealisBoreal Starwort	Paronychia argyrocoma	Silvery Nailwort
Pedicularis lanceolataSwamp LousewortPhox buckleyiSwordleaf PhloxPiptatheropsis canadensisCanadian RicegrassPlatanthera shriveriShriver's Purple Fringed OrchidPoa paludigenaBog BluegrassPolemonium vanbruntiaeBog Jacob's-ladderPotamogeton tennesseensisTennessee PondweedPyranthemum beadleiBeadle's MountainmintRanuculus pensylvanicusPennsylvania ButtercupRibes lacustreBristly Black CurrantRosa blanda var. blandaSmooth RoseRubus pubescens var. pubescensDwarf Red BlackberrySaxifraga michauxiiMichaux's SaxifrageSutellaria saxatilisRock SkullcapSilene virginica var. robustaFire PinkStellaria borealis ssp. borealisBoreal Starwort	Paronychia virginica	Yellow Nailwort
Phlox buckleyiSwordleaf PhloxPiptatheropsis canadensisCanadian RicegrassPlatanthera shriveriShriver's Purple Fringed OrchidPoa paludigenaBog BluegrassPolemonium vanbruntiaeBog Jacob's-ladderPotamogeton tennesseensisTennessee PondweedPycnanthemum beadleiBeadle's MountainmintRanuculus pensylvanicusPennsylvania ButtercupRhamnus lanceolata ssp. lanceolataLanceleaf BuckthornRibes lacustreBristly Black CurrantRosa blanda var. blandaSmooth RoseRubus pubescens var. pubescensDwarf Red BlackberrySaxifraga michauxiiMichaux's SaxifrageSilene virginica var. robustaFire PinkStachys asperaHyssopleaf HedgenettleStellaria borealis ssp. borealisBoreal Starwort	Paxistima canbyi	Canby's Mountain-lover
Piptatheropsis canadensisCanadian RicegrassPlatanthera shriveriShriver's Purple Fringed OrchidPoa paludigenaBog BluegrassPolemonium vanbruntiaeBog Jacob's-ladderPotamogeton tennesseensisTennessee PondweedPycnanthemum beadleiBeadle's MountainmintRanunculus pensylvanicusPennsylvania ButtercupRhamnus lanceolata ssp. lanceolataLanceleaf BuckthornRibes lacustreBristly Black CurrantRosa blanda var. blandaSmooth RoseRubus pubescens var. pubescensDwarf Red BlackberrySaxifraga michauxiiRock SkullcapSilene virginica var. robustaFire PinkStachys asperaHyssopleaf HedgenettleStellaria borealis ssp. borealisBoreal Starwort	Pedicularis lanceolata	Swamp Lousewort
Platanthera shriveriShriver's Purple Fringed OrchidPoa paludigenaBog BluegrassPolemonium vanbruntiaeBog Jacob's-ladderPotamogeton tennesseensisTennessee PondweedPycnanthemum beadleiBeadle's MountainmintRanunculus pensylvanicusPennsylvania ButtercupRhamnus lanceolata ssp. lanceolataLanceleaf BuckthornRibes lacustreBristly Black CurrantRosa blanda var. blandaSmooth RoseRubus pubescens var. pubescensDwarf Red BlackberrySaxifraga michauxiiMichaux's SaxifrageSilene virginica var. robustaFire PinkStachys asperaHyssopleaf HedgenettleStellaria borealis ssp. borealisBoreal Starwort	Phlox buckleyi	Swordleaf Phlox
Poa paludigenaBog BluegrassPolemonium vanbruntiaeBog Jacob's-ladderPotamogeton tennesseensisTennessee PondweedPycnanthemum beadleiBeadle's MountainmintRanunculus pensylvanicusPennsylvania ButtercupRhamnus lanceolata ssp. lanceolataLanceleaf BuckthornRibes lacustreBristly Black CurrantRosa blanda var. blandaSmooth RoseRubus pubescens var. pubescensDwarf Red BlackberrySaxifraga michauxiiMichaux's SaxifrageSilene virginica var. robustaFire PinkStachys asperaHyssopleaf HedgenettleStellaria borealis ssp. borealisBoreal Starwort	Piptatheropsis canadensis	Canadian Ricegrass
Polemonium vanbruntiaeBog Jacob's-ladderPotamogeton tennesseensisTennessee PondweedPycnanthemum beadleiBeadle's MountainmintRanunculus pensylvanicusPennsylvania ButtercupRhamnus lanceolata ssp. lanceolataLanceleaf BuckthornRibes lacustreBristly Black CurrantRosa blanda var. blandaSmooth RoseRubus pubescens var. pubescensDwarf Red BlackberrySaxifraga michauxiiMichaux's SaxifrageSilene virginica var. robustaFire PinkStachys asperaHyssopleaf HedgenettleStellaria borealis ssp. borealisBoreal Starwort	Platanthera shriveri	Shriver's Purple Fringed Orchid
Potamogeton tennesseensisTennessee PondweedPycnanthemum beadleiBeadle's MountainmintRanunculus pensylvanicusPennsylvania ButtercupRhamnus lanceolata ssp. lanceolataLanceleaf BuckthornRibes lacustreBristly Black CurrantRosa blanda var. blandaSmooth RoseRubus pubescens var. pubescensDwarf Red BlackberrySaxifraga michauxiiMichaux's SaxifrageScutellaria saxatilisRock SkullcapSilene virginica var. robustaFire PinkStachys asperaHyssopleaf HedgenettleStellaria borealis ssp. borealisBoreal Starwort	Poa paludigena	Bog Bluegrass
Pycnanthemum beadleiBeadle's MountainmintRanunculus pensylvanicusPennsylvania ButtercupRhamnus lanceolata ssp. lanceolataLanceleaf BuckthornRibes lacustreBristly Black CurrantRosa blanda var. blandaSmooth RoseRubus pubescens var. pubescensDwarf Red BlackberrySaxifraga michauxiiMichaux's SaxifrageScutellaria saxatilisRock SkullcapSilene virginica var. robustaFire PinkStachys asperaHyssopleaf HedgenettleStellaria borealis ssp. borealisBoreal Starwort	Polemonium vanbruntiae	Bog Jacob's-ladder
Ranunculus pensylvanicusPennsylvania ButtercupRhamnus lanceolata ssp. lanceolataLanceleaf BuckthornRibes lacustreBristly Black CurrantRosa blanda var. blandaSmooth RoseRubus pubescens var. pubescensDwarf Red BlackberrySaxifraga michauxiiMichaux's SaxifrageScutellaria saxatilisRock SkullcapSilene virginica var. robustaFire PinkStachys asperaHyssopleaf HedgenettleStellaria borealis ssp. borealisBoreal Starwort	Potamogeton tennesseensis	Tennessee Pondweed
Rhamnus lanceolata ssp. lanceolataLanceleaf BuckthornRibes lacustreBristly Black CurrantRosa blanda var. blandaSmooth RoseRubus pubescens var. pubescensDwarf Red BlackberrySaxifraga michauxiiMichaux's SaxifrageScutellaria saxatilisRock SkullcapSilene virginica var. robustaFire PinkStachys asperaHyssopleaf HedgenettleStellaria borealis ssp. borealisBoreal Starwort	Pycnanthemum beadlei	Beadle's Mountainmint
Ribes lacustreBristly Black CurrantRosa blanda var. blandaSmooth RoseRubus pubescens var. pubescensDwarf Red BlackberrySaxifraga michauxiiMichaux's SaxifrageSoutellaria saxatilisRock SkullcapSilene virginica var. robustaFire PinkStachys asperaHyssopleaf HedgenettleStellaria borealis ssp. borealisBoreal Starwort	Ranunculus pensylvanicus	Pennsylvania Buttercup
Rosa blanda var. blandaSmooth RoseRubus pubescens var. pubescensDwarf Red BlackberrySaxifraga michauxiiMichaux's SaxifrageSoutellaria saxatilisRock SkullcapSilene virginica var. robustaFire PinkStachys asperaHyssopleaf HedgenettleStellaria borealis ssp. borealisBoreal Starwort	Rhamnus lanceolata ssp. lanceolata	Lanceleaf Buckthorn
Rubus pubescens var. pubescens Dwarf Red Blackberry Saxifraga michauxii Michaux's Saxifrage Scutellaria saxatilis Rock Skullcap Silene virginica var. robusta Fire Pink Stachys aspera Hyssopleaf Hedgenettle Stellaria borealis ssp. borealis Boreal Starwort	Ribes lacustre	Bristly Black Currant
Saxifraga michauxii Michaux's Saxifrage Scutellaria saxatilis Rock Skullcap Silene virginica var. robusta Fire Pink Stachys aspera Hyssopleaf Hedgenettle Stellaria borealis ssp. borealis Boreal Starwort	Rosa blanda var. blanda	Smooth Rose
Scutellaria saxatilis Rock Skullcap Silene virginica var. robusta Fire Pink Stachys aspera Hyssopleaf Hedgenettle Stellaria borealis ssp. borealis Boreal Starwort	Rubus pubescens var. pubescens	Dwarf Red Blackberry
Silene virginica var. robusta Fire Pink Stachys aspera Hyssopleaf Hedgenettle Stellaria borealis ssp. borealis Boreal Starwort	Saxifraga michauxii	Michaux's Saxifrage
Stachys aspera Hyssopleaf Hedgenettle Stellaria borealis ssp. borealis Boreal Starwort	Scutellaria saxatilis	Rock Skullcap
Stellaria borealis ssp. borealis Boreal Starwort	Silene virginica var. robusta	Fire Pink
	Stachys aspera	Hyssopleaf Hedgenettle
Taenidia montana Mountain Pimpernel	Stellaria borealis ssp. borealis	Boreal Starwort
	Taenidia montana	Mountain Pimpernel

Species	Common Name
Taxus canadensis	Canada Yew
Tofieldia glutinosa	Sticky Tofieldia
Trichomanes boschianum	Bristle Fern
Trichostema setaceum	Narrow-leaved Blue-curls
Trifolium virginicum	Kate's Mountain Clover
Triphora trianthophora	Threebirds
Viburnum opulus L. var. americanum	American Cranberrybush
Viola appalachiensis	Appalachian violet
Vitis rupestris	Sand Grape
Woodwardia areolata	Netted Chainfern
	Non-vascular Plants
Tortula ammonsiana	Ammons' Tortula Moss

Monongahela National Forest

TE and RFSS Terrestrial Wildlife Potentially Impacted by Proposed Project Activities

Bats:

The presence of human-created noise can disrupt animal communication and cause damage to sensory cells of the inner ear, which can result in deafness. In addition interference by natural or mechanical means, can interfere with a bats ability to forage. There is also concern that the noise and vibration from these activities could disturb maternity roosts and hibernaculum. Two vulnerable and critical stages in these species life cycle. Time of year restrictions or buffers could be put in place to minimize potential disturbance. A more extensive literature review is needed to provide a full analysis of impacts and should be provided in the project BA/EA.

Bats potentially impacted by project activities:

Myotis leibii	Eastern Small-footed Myotis (RFSS)
Myotis lucifugus	Little Brown Myotis (RFSS)
Perimyotis subflavus	Tri-colored Bat (RFSS)
Myotis sodalist	Indiana Bat (Endangered)
Corynorhinus townsendii virginianus	Virginia Big-eared Bat (Endangered)
Myotis septentrionalis	Northern Long-eared Bat (Threatened)

Other RFSS Mammals:

Allegheny Woodrats are highly sensitive to disturbance and human related activities. Noise disturbance from aircraft would likely have a potential adverse impact on the species. A more extensive literature review is needed on the species and similar species in order to provide a full analysis of impacts and should be provided in the project BA/EA. There is little to no research done on the remaining RFSS mammals in relation to such activities and impacts from activities are unknown. However a more extensive literature review of similar species should be conducted and reflected in project BA/EA.

Neotoma magister	Allegheny Woodrat
	Anogheny woodrat

Birds:

Aircraft related noise (to include sonic booms) can result in disturbance of breeding birds to include nest abandonment. Allowing activities to occur between April 1st and Aug 31st could result in the take (kill, harass, harm) of birds nesting. Ideally to result in a no take of these birds and to be consistent with The Migratory Bird Treaty Act, activities should occur between Sep 1st and March 31st. These time of year restrictions are recommended, unless activities can otherwise show that they would not result in a take. Analysis should be provided in the project BA/EA. The

Monongahela National Forest is also located on a major migration route, as this may increase the chance of a bird strike or bird mortality. This should be kept in mind when providing project analysis for the BA/EA.

RFSS Birds potentially impacted by project activities:

Accipiter gentilis	Northern Goshawk
Ammodramus henslowii	Henslow's Sparrow
Asio otus	Long-eared Owl
Contopus cooperi	Olive-sided Flycatcher
Falco peregrinus anatum	American Peregrine Falcon
Haliaeetus leucocephalus	Bald Eagle
Lanius ludovicianus migrans	Migrant Loggerhead Shrike
Melanerpes erythrocephalus	Red-headed Woodpecker
Oreothlypis ruficapilla	Nashville Warbler
Parkesia noveboracensis	Northern Waterthrush
Pooecetes gramineus	Vesper Sparrow
Setophaga cerulea	Cerulean Warbler
Setophaga discolor	Prairie Warbler
Vermivora chrysoptera	Golden-winged Warbler

T&E Inverts:

Potential impact (although unlikely) due to potential collision during low flying activities. Time of year restriction could mitigate impacts.

Bombus affinis

Rusty-patched Bumble Bee (Endangered)

RFSS Inverts:

Potential impact (although unlikely) due to potential collision during low flying activities. Time of year restriction could mitigate impacts.

Brachionycha borealis	Boreal Fan Moth
Calephelis borealis	Northern Metalmark
Callophrys irus	Frosted Elfin
Cicindela ancocisconensis	Appalachian Tiger Beetle
Cicindela patruela	Northern Barrens Tiger Beetle
Cicindela purpurea	Cow Path Tiger Beetle
Danaus plexippus	Monarch
Erora laeta	Early Hairstreak
Erynnis lucilius	Columbine Duskywing
Euchlaena milnei	A Geometrid Moth
Gomphus quadricolor	Rapids Clubtail

Gomphus viridifrons Hadena ectypa Hesperia metea Lycaena hyllus Pieris virginiensis Polygonia faunus smythi Pyrgus wyandot Speyeria diana Green-Faced Clubtail A Noctuid Moth Cobweb Skipper Bronze Copper West Virginia White Smyth's Green Comma Grizzled Skipper Diana Fritillary

Monongahela National Forest

TE and RFSS Terrestrial Wildlife Potentially Impacted by Proposed Project Activities

Bats:

The presence of human-created noise can disrupt animal communication and cause damage to sensory cells of the inner ear, which can result in deafness. In addition interference by natural or mechanical means, can interfere with a bats ability to forage. There is also concern that the noise and vibration from these activities could disturb maternity roosts and hibernaculum. Two vulnerable and critical stages in these species life cycle. Time of year restrictions or buffers could be put in place to minimize potential disturbance. A more extensive literature review is needed to provide a full analysis of impacts and should be provided in the project BA/EA.

Bats potentially impacted by project activities:

Myotis leibii	Eastern Small-footed Myotis (RFSS)
Myotis lucifugus	Little Brown Myotis (RFSS)
Perimyotis subflavus	Tri-colored Bat (RFSS)
Myotis sodalist	Indiana Bat (Endangered)
Corynorhinus townsendii virginianus	Virginia Big-eared Bat (Endangered)
Myotis septentrionalis	Northern Long-eared Bat (Threatened)

Other RFSS Mammals:

Allegheny Woodrats are highly sensitive to disturbance and human related activities. Noise disturbance from aircraft would likely have a potential adverse impact on the species. A more extensive literature review is needed on the species and similar species in order to provide a full analysis of impacts and should be provided in the project BA/EA. There is little to no research done on the remaining RFSS mammals in relation to such activities and impacts from activities are unknown. However a more extensive literature review of similar species should be conducted and reflected in project BA/EA.

Neotoma magister	Allegheny Woodrat
	Anogheny woodrat

Birds:

Aircraft related noise (to include sonic booms) can result in disturbance of breeding birds to include nest abandonment. Allowing activities to occur between April 1st and Aug 31st could result in the take (kill, harass, harm) of birds nesting. Ideally to result in a no take of these birds and to be consistent with The Migratory Bird Treaty Act, activities should occur between Sep 1st and March 31st. These time of year restrictions are recommended, unless activities can otherwise show that they would not result in a take. Analysis should be provided in the project BA/EA. The

Monongahela National Forest is also located on a major migration route, as this may increase the chance of a bird strike or bird mortality. This should be kept in mind when providing project analysis for the BA/EA.

RFSS Birds potentially impacted by project activities:

Accipiter gentilis	Northern Goshawk
Ammodramus henslowii	Henslow's Sparrow
Asio otus	Long-eared Owl
Contopus cooperi	Olive-sided Flycatcher
Falco peregrinus anatum	American Peregrine Falcon
Haliaeetus leucocephalus	Bald Eagle
Lanius ludovicianus migrans	Migrant Loggerhead Shrike
Melanerpes erythrocephalus	Red-headed Woodpecker
Oreothlypis ruficapilla	Nashville Warbler
Parkesia noveboracensis	Northern Waterthrush
Pooecetes gramineus	Vesper Sparrow
Setophaga cerulea	Cerulean Warbler
Setophaga discolor	Prairie Warbler
Vermivora chrysoptera	Golden-winged Warbler

T&E Inverts:

Potential impact (although unlikely) due to potential collision during low flying activities. Time of year restriction could mitigate impacts.

Bombus affinis

Rusty-patched Bumble Bee (Endangered)

RFSS Inverts:

Potential impact (although unlikely) due to potential collision during low flying activities. Time of year restriction could mitigate impacts.

Brachionycha borealis	Boreal Fan Moth
Calephelis borealis	Northern Metalmark
Callophrys irus	Frosted Elfin
Cicindela ancocisconensis	Appalachian Tiger Beetle
Cicindela patruela	Northern Barrens Tiger Beetle
Cicindela purpurea	Cow Path Tiger Beetle
Danaus plexippus	Monarch
Erora laeta	Early Hairstreak
Erynnis lucilius	Columbine Duskywing
Euchlaena milnei	A Geometrid Moth
Gomphus quadricolor	Rapids Clubtail

Gomphus viridifrons Hadena ectypa Hesperia metea Lycaena hyllus Pieris virginiensis Polygonia faunus smythi Pyrgus wyandot Speyeria diana Green-Faced Clubtail A Noctuid Moth Cobweb Skipper Bronze Copper West Virginia White Smyth's Green Comma Grizzled Skipper Diana Fritillary