#### COMBINED VEGETATION AND THREATENED, ENDANGERED AND SENSITIVE SPECIES ASSESSMENT -FINAL COMBINED REPORT-

#### MASON DAM PROJECT BAKER COUNTY, OREGON Project Number P-12686-001



**Prepared for** 

Baker County 1995 Third Street Baker City, Oregon 97814

Prepared by

EcoWest Consulting, Inc. 13740 Red Fox Baker, OR 97814 541-523-5572

# TABLE OF CONTENTS

1.0	INTI	ODUCTION	
	1.1	Overview1	
	1.2	Project Description3	
2.0	MET	HODS	
	2.1	Introduction	
		2.1.1 Federal and State-Listed Species4	
		2.1.2 Forest Service Sensitive Species4	
		2.1.3 Rare Species Summary	5
	2.2	TES PreField Screening	
		2.2.1 2007 TES Prefield Screening	5
		2.2.2 2008 TES Prefield Screening	5
		2.2.3 TES Plant Phenology	7
	2.3	Field Methods	
		2.3.1 TES Species	7
		2.3.2 Vegetation Mapping/Characterization1	0
	2.4	Analysis Methods	
		2.4.1 TES Species	
		2.4.2 Vegetation Characterization1	
		2.4.3 Wetland/Riparian Functional Assessment1	
		2.4.4 Wetland and Riparian Impacts1	3
3.0	FED	ERAL AND STATE-LISTED SPECIES ACCOUNTS	
	3.1	Federally Listed Species1	4
	3.2	State -Listed Species1	7
	3.3	FWS Species of Concern2	2
4.0	TES	RESULTS	
	4.1	Federal and State-listed Species	
		4.1.1 Pre-Field Screening	31
		4.1.2 Summary of Federal/State-Listed Species Pre-Field Screening	9
	4.2	Forest Service Sensitive Species	
		4.2.1 Pre-Field Screening	9
		4.2.2 Summary of Forest Service Sensitive Species Pre-Field Screening4	7
	4.3	Species Phenology4	7
	4.4	Field Survey Results4	9
		4.4.1 Wetland/Aquatic Dependent TES Species4	9
		4.4.2 Upland Forest Dependent TES Species	
		4.4.3 Rock/Talus Slope Dependent TES Species	
		4.4.4 Bats and Myotis	
		4.4.5 Summary of Surveys and Habitat Assessments6	0

# 5.0 TES SPECIES IMPACTS AND MITIGATION MEASURES

5.1	Federal and State-listed Species	
	5.1.1 Introduction	67
	5.1.2 Bald Eagle	67
	5.1.3 Bull Trout	70
	5.1.4 Gray Wolf	70
	5.1.5 Blue Mountain Cryptochian Caddisfly	71
5.2	Forest Service Sensitive Species	
	5.2.1 Introduction	
	5.2.2 Red Band Trout	71
5.3	Enhancement Measures	

# 6.0 VEGETATION STUDY RESULTS

7.0

6.1	Intro	duction	73
6.2	Wetla	and and Aquatic Habitats	
	6.2.1	Open Water	
	6.2.2	Powder River Riparian	75
	6.2.3	Tributary Wetlands	76
	6.2.4	Functional Assessment	80
	6.2.5	Wetland and Aquatic Habitat Summary	82
6.3	Uplan	nd Habitats	
	6.3.1	Upland Forest	84
	6.3.2	Dry Grassland	
	6.3.3	•	
	6.3.4	Bare	
	6.3.5	Upland Habitat Summary	
6.4	Poten	itial Impacts	
	6.4.1		
	6.4.2	<b>*</b>	
	6.4.3	Summary of Potential Impacts	
REF	ERENC	CES	96

# APPENDIX A: MASON DAM PROJECT MAPS AND FIGURES......101

Figure 1.	Mason Dam Project Study Area for TES Species
Figure 2.	Mason Dam Project Study Area for TES Species and Additional Potential
	Impact area for Bald Eagle
Figure 3a.	Bald Eagle Nest Site and BEMA Boundaries.
Figure 3b.	Potential Construction Noise Impact Zones
Figure 4.	Known and Potential TES Habitat in the Vicinity of the Mason Dam Project.
Figure 5a.	Mason Dam Study Area
Figure 5b.	Mason Dam Study Area Vegetation Map
Figure 5c.	Mason Dam Vegetation Data Points Map

<b>APPENDIX B:</b>	AGENCY TES SPECIES LISTS	.110
<b>APPENDIX C:</b>	REPRESENTATIVE HABITAT PHOTOGRAPHS	119
APPENDIX D:	PLANT SPECIES OBSERVED DURING 2007 AND 2008 TES FIELD ASSESSMENTS	134
APPENDIX E:	WILDLIFE SPECIES/SIGN OBSERVED DURING 2007 AND 2008 TES FIELD ASSESSMENTS	
<b>APPENDIX F:</b>	VEGETATION STUDY DATA SHEETS	147
APPENDIX G:	BAKER BIRD CLUB OBSERVATIONS WITHIN THE MASON DAM VICINITY	189
APPENDIX H:	NOXIOUS WEED ASSESSMENT	191
APPENDIX I:	ODFW SENSITIVE SPECIES ASSESSMENT	264

# **1.0 INTRODUCTION**

#### 1.1 Overview

Baker County has applied to the Federal Energy Regulatory Commission (FERC) to develop hydroelectric energy at the existing Mason Dam. Mason Dam is located in Baker County, Oregon approximately 15 miles southwest of Baker City off of State Highway 7.

Mason Dam was built by the US Bureau of Reclamation (BOR) on the Powder River for irrigation, water delivery and flood control. Water is stored behind Mason Dam in Phillips Lake, and released during the irrigation season by Baker Valley Irrigation District. Water is generally stored between October and March and released April through September (Baker County 2006). Releases average approximately 10 cfs between October and January, increase to an average 20 to 50 cfs during February and March and generally remain above 100 to 200 cfs through the remainder of the year.

As part of the licensing process, FERC and other resource agencies requested a number of studies to be completed. Two of the requested studies were: Study Plan 2-Vegetation, Rare Plants, and Noxious Weeds and Study Plan 3 -Threatened, Endangered, and Special Status Species Assessment. These studies are made up of the following components, (1) threatened, endangered, or sensitive (TES) species and (2) general botanical resources including wetland/riparian habitats, rare plants and noxious weeds. The study plan results overlap, and FERC (2008) approved the combination of the two study plan results into a single final report for all TES species, habitats and botanical resources. Instead of splitting the discussion of TES plant species into listed, rare, sensitive, or other species of concern, all rare or sensitive plants are discussed in the TES species sections. Hereafter in this report, the acronym "TES" is used to refer to any species listed as threatened, endangered, sensitive or rare.

#### This report:

- Summarizes the results of existing data review, field surveys and habitat assessments for the TES species occurring or potentially occurring within the Mason Dam project study area.
- Summarizes the botanical resources within the study area, including vegetation cover types and descriptions.
- Provides an evaluation of potential impacts to TES species (including rare plants), identifies measures to reduce or avoid TES impacts (if necessary) and identifies measures that could be used to enhance TES species habitat.
- Identifies project-related actions that could affect wetland/riparian habitats.
- Includes a weed analysis that is described separately in the appendices, but which uses the same study area and project descriptions that are described in the main body of the report.

The work was conducted according to Study Plans 2 and 3 as listed in Baker County (2006). Table 1 provides a summary of the objectives for each study plan and notes the sections in which the results are discussed.

Table 1. Report Sections in V	Which Study Plan Results are I	Discussed.
Study Plan	Objective	Section In Which Results Discussed
Study Plan 3: Threatened, Endangered, Sensitive and	3.1.1 Identify and map habitat for TES species	Section 4.2
other Plant or Wildlife Species of Concern (including rare plants)	3.1.2 Determine presence and distribution of TES species	Section 4.2
	3.1.3a. Determine/assess project-related actions that may affect TES species	Sections 5.1 and 5.2
	3.1.3.b. Identify measures to protect, mitigate or enhance TES species or their habitat	Section 5.3
Study Plan 2: Vegetation, Rare Plants and Noxious Weeds	2.1.1 Identify, map and describe vegetation cover types	Sections 6.1, 6.2 and 6.3
	2.1.2. Determine extent and quality of wetlands/riparian along Powder River in study area	Section 6.2
	2.1.3a Determine presence and distribution of rare plants	Section 4.2
	2.1.3b Determine the presence and distribution of noxious weeds	Appendix H
	<ul> <li>2.1.4. Determine/assess project-related actions that may affect:</li> <li>wetlands/riparian</li> <li>rare plants</li> <li>noxious weeds</li> </ul>	Section 6.4 Section 5.3 Appendix H

# **1.2 Project Description**

The Mason Dam project is described below according to the components most pertinent to botanical resources and TES species. This description is summarized from FERC pre-application exhibits for project P-12686-001 and more complete details and maps can be found in these documents (Baker County 2006).

The Mason Dam project would consist of the following physical components:

- Turbines located in a powerhouse to be built near the base of the existing dam spillway. The facility would be approximately 40 feet by 50 feet in size and located in a bare, fenced upland area. The existing Mason Dam water intake would be used for the facility. Water would be returned to the Powder River via the existing stilling pond with additional discharge valves potentially added.
- Addition of a fish screen on the existing Mason Dam intake, which is currently unscreened, to prevent fish entrainment through the turbines.
- A new underground transmission line to be constructed within the existing Black Mountain Road right-of-way. The new transmission line would be approximately 1 mile long and connect with an existing 138 kv transmission line. A new substation would be built within the existing Idaho Power Company transmission line right-of-way.
- A construction staging area located on bare ground within the existing parking lot and access road at the base of the dam.

Construction of all project components is expected to occur during portions of a 1 to 2-year construction period. The County would prefer to schedule work within the Powder River between October and March when both the Mason Dam releases (average of 10 to 50 cfs) and recreational use are at a minimum. However, according to the *Oregon Guidelines for Timing of In-water Work*, any in-stream work would need to occur between August 1 and October 31, unless an exemption is granted. Other construction could occur at any time during the year.

A mix of equipment, such as bulldozers, loaders, graders, compactors and cement trucks, would be used during construction. This equipment typically produces noise in the range of 70 to 96 decibels, with a nominal noise level between 80 to 85 decibels at a distance of 50 feet from the source (EPA 1974 and 1981). There is no anticipated blasting or helicopter use. Following construction, the hydroelectric turbines would typically produce noise between 60 to 62 decibels directly outside of the turbine enclosure.

During operation, the Mason Dam hydroelectric project would generate power from releases made by the Irrigation District but will not change the timing or manner in which the Irrigation District releases water from Mason Dam to the Powder River (Baker County 2006).

The study area for TES species (including rare plants) has been defined as 100 feet beyond the proposed new facilities and includes the construction staging area. This study area is approximately 40 acres in size (see Appendix A, Figure 1) and is located between approximately 3,900 feet (base of the dam) to 4,300 feet (substation) above Mean Sea Level (MSL). A second, indirect area of influence has also been defined for the bald eagle which includes the Bald Eagle Management Area (BEMA) around and including Phillips Lake, which is managed by the US Forest Service (FS) (Appendix A, Figure 2). The study area for vegetation and noxious weeds is generally similar to the TES and rare plant study area, with the difference being that the BEMA is not included.

# 2.0 METHODS

# 2.1 Introduction

Rare plant, fish and wildlife species (including invertebrates and non vascular plants) are categorized as to their legal status, degree of rarity and management/protection needs. This report addresses all rare species identified by the regulatory agencies as potentially occurring in the Mason Dam study area, regardless of their status. This discussion is organized as follows:

## 2.1.1 Federal and State-Listed Species

Federal and State-listed species refers to those species listed or otherwise protected under the Federal or State Endangered Species Acts, as summarized below. Individual descriptions for each of these species is provided in Section 3.0.

- <u>Federally-Listed Species</u>: Species listed by the US Fish and Wildlife Service (FWS) as threatened, endangered or candidate species under the Endangered Species Act, as identified in "Federally Listed, Proposed, Candidate, Delisted Species for Baker County", dated September 20, 2008.
- <u>State-Listed Species</u>: Species listed by the Oregon Department of Fish and Wildlife (ODFW) or Oregon Department of Agriculture (ODA) as threatened, endangered or candidate species under the Oregon Threatened and Endangered Species Act, as of September 20, 2008. Wildlife species listed as sensitive by ODFW are addressed in Appendix I.
- <u>Federal Species of Concern</u>: Species listed by the FWS as species of concern as identified in "Federally Listed, Proposed, Candidate, Delisted Species for Baker County", dated September 20, 2008.

# 2.1.2 Forest Service Sensitive Species

Forest Service Sensitive Species refers to those species managed solely under the FS Special Status Species Program (SSSP) which require a pre-project clearance prior to habitat-disturbing activities. The species covered in this report cover those sensitive or rare species listed by the Regional Forester as potentially occurring on the Wallowa-Whitman National Forest (WWNF), as of January 1, 2008 and subsequently partially screened by the WWNF on July 8, 2008 to identify those species with the potential to occur in the Mason Dam vicinity.

# 2.1.3 TES Species Summary

There are four species listed as federally threatened, endangered or candidates for listing that may occur within Baker County. These species are the gray wolf, bull trout, Howell's spectacular thelypody and the Columbia spotted frog (see Table 3-1 in Section 3), of which three species are also listed by Oregon as threatened or endangered. There is one additional mammal species, one additional bird species and nine additional plants listed by Oregon as threatened, endangered or candidate species that may occur within Baker County. These include the bald eagle, which was recently delisted by the federal government, the California wolverine, Oregon semaphore grass, clustered lady's slipper, three grape-fern/moonwort species, Cronquist's stickseed, red-fruited desert parsley, Cusick's lupine and the Snake River goldenweed (see Table 3-2 in Section 3). There are an additional 29 species of concern identified by the FWS that may occur in Baker County (38 total FWS species of concern, of which 9 are also State-listed;Table 3-3). Overall, there are 44 species listed as threatened, endangered or candidates for listing or federal species of concern under the Federal and State Endangered Species Acts that may occur in Baker County.

There are 51 other sensitive species identified by the WWNF as potentially occurring in the Mason Dam vicinity. Collectively, these species are referred to as TES species (threatened, endangered, candidate, species of concern or sensitive [SSSP]).

Appendix B contains the FWS list for Baker County, the ODFW state list for wildlife species, and the WWNF screened list of Forest Service sensitive species (SSSP).

# 2.2 TES Pre-Field Screening

# 2.2.1 2007 TES Pre-Field Screening

The 2007 field studies focused solely on federal and state listed species or federal species of concern, as identified in Baker County (2006). Not all of the species that may occur within Baker County occur or have the potential to occur in the Mason Dam study area. To identify which species had the potential to occur near the Mason Dam site, several pre-field tasks were conducted. First, existing data was compiled on each TES species general distribution and habitat requirements. Data sources included the following:

- Existing federal agency survey records for the study area and vicinity, including results of the FS Little Dean plant surveys conducted by the FS adjacent to Phillips Lake in 2007
- Review of the federal government on-line TES database, which includes data from the Oregon Natural Heritage Program, as updated June 28, 2007
- Review of data collected as part of the Interior Columbia Basin Ecosystem Management Plan (ICBEMP) and the Powder River Subbasin Plan
- Published literature on species habitat requirements and limiting factors

- FS BEMA Plan and associated FS data on bald eagle nesting and perch trees
- Information from the FS regarding the TES species updates being developed for the Blue Mountain Area Forest Plan revision
- Bird survey observations collected by a local bird club

Both known and historical occurrences were noted. The existing data on each of the TES species potentially occurring in Baker County are summarized in Section 3.

The second step was to conduct a pre-survey reconnaissance of the Mason Dam study area to identify the general habitat types, dominant vegetation species, and overall habitat structure. Habitat extent and juxtaposition were also evaluated. For example, a small patch of managed grassland within a parking lot surrounded by forest would provide habitat for a different suite of species than a large extent of native grassland interspersed with shrub-steppe.

Because the Mason Dam Vegetation Study was being conducted concurrently, a separate habitat assessment was conducted to collect data for the 2007 TES species assessments. Based on the preliminary habitat reconnaissance, the following general habitat types were identified:

Wetland or aquatic habitat

- Open water, riverine
- Riparian herbaceous wetland
- Riparian shrub wetland

#### Upland

- Dry coniferous forest (ponderosa pine), open canopy
- Mixed coniferous forest (mixed ponderosa pine, western larch and Douglas fir), moderately closed canopy
- Young regenerating forest
- Dry grassland
- Rock/talus slope on a road cut

The habitat requirements and known distributions for each of the potential TES species in Baker County were compared to the habitats occurring in the Mason Dam study area to develop a list of potential TES species for which field evaluations would be made.

# 2.2.2 2008 TES Pre-Field Screening

Several changes were made to the species listed by the US Fish and Wildlife Service (FWS) as threatened, endangered, candidate species or species of concern in 2008. These changes resulted in a number of species being delisted, removed from the candidate or species of concern lists (slender moonwort, bighorn sheep, inland redband trout), or removed from the Baker County list to be considered for this project (yellow-billed cuckoo). Conversely, there were several species added to the Baker County lists: gray wolf, Pacific lamprey, pallid bat, Townsend's big-eared bat and Blue Mountain crytochian caddisfly. There were no changes to the State species lists.

Additionally, in March 2008, the Forest Service requested that surveys be conducted for species on the January 2008 Regional Forester's SSSP List. The original list was partially screened by the Forest Service (July 8, 2008) to identify the species that could occur within the Mason Dam project vicinity.

As described for the 2007 pre-field screening, the habitat requirements and known distributions for each of the new FWS and FS sensitive species with the potential to occur in the area were compared to the habitats occurring in the Mason Dam study area to develop a list of potential TES species for which field evaluations would be made. This was particularly important for those SSSP species groups in which only partial screening had been done by the FS and for which SSSP protocols identify literature review and habitat assessments as being quite important (i.e., snails and mussels, non-vascular plants).

The screening lists of species to be assessed in the field can be found in Sections 4.1 (Federal and State-Listed Species) and 4.2 (Forest Service Sensitive Species).

# 2.2.3 TES Plant Phenology

The phenology for each of the plant species likely to occur in the project area was identified to ensure that rare plant surveys were conducted at the appropriate time. The timing of key life history stages for each plant species listed in Tables 4-1 and 4-4 was identified using a combination of literature review and data from either other surveys in the area (e.g., the 2007 Little Dean unit survey data sheets) or surveys for the target species on other local projects (e.g., the Elkhorn Project in which the rare *Trifolium douglasii* was located). The phenological summary is provided in Section 4.3.

# 2.3 Field Methods

# 2.3.1 TES Species

# 2007 Field Surveys

Detailed field surveys were conducted for each of the species identified in the pre-field surveys. During 2007, surveys were conducted between October 21 and November 1. Weather during the survey period was generally clear, with daytime highs near or above 50 degrees Fahrenheit and night time lows approaching 20 degrees Fahrenheit.

In general, surveys were conducted according to a parallel meandering transect approach throughout the entire study area by a team of two TES biologists, with specific attention on key microsites, such as small rock openings that could provide habitat for sensitive bats, ferns and nonvascular plants.

During the 2007 field surveys, all vascular plant species observed were recorded. Species were noted both in an overall list and by habitat type. All wildlife species (birds, mammals, fish, amphibians) observed were noted, as well as wildlife sign (e.g., scat, tracks, nests) and their location recorded.

Recorded habitat features included:

- Percent cover by strata (canopy, shrub layer, herb layer), with cover extrapolated to full leafon cover
- Dominant plant species by strata
- Key wildlife food species
- Number of snags, trees and stumps with cavities, amount and type of downed wood
- Range of tree diameters (dbh)
- Presence of caves, rock openings or fissures, and evidence of wildlife use
- Litter depth and substrate type
- Sediment depth within wetland and aquatic habitats
- Presence of streambanks with overhanging vegetation
- Riparian floodplain characteristics such as water level fluctuation range, degree of scouring
- Location of any seeps or springs.

Each habitat was subsequently given a preliminary habitat classification according to Crowe and Clausnitzer (1997) and Powell et al. (in progress) to allow correlation with the FS TES databases.

In addition to the daytime field observations, the rock faces adjacent to Mason Dam were visited twice at dusk to observe any nocturnal activity. Species for which the fall surveys might be inconclusive due to the survey dates were noted.

#### 2008 Field Surveys

During 2008, surveys were expanded to include both vascular and nonvascular plant species, invertebrates, and to provide additional wildlife habitat assessments. Surveys were conducted between July 23 and July 29, 2008. Weather during the survey period was clear, with daytime highs above 80 degrees Fahrenheit and nighttime lows generally between 40 to 50 degrees Fahrenheit. During this time period, target spring flowering species/genera (e.g., *Calochortus, Trifolium*) were still blooming and many later flowering species had emerged to an identifiable stage (such as *Botrychium* spp.). Target nonvascular plants and invertebrates were also identifiable during this period.

Additional observations were made on August 20, 2008 to confirm species identification for some later blooming species or other species for which additional observations needed to be collected. Observations of aquatic species within the Powder River were made on October 1 when the dam releases lowered to a safe level for sensitive aquatic mollusks/nonvascular species surveys within the stream channel.

Surveys were generally conducted in a similar manner as in 2007, with complete surveys for vascular plants and wildlife habitat features. The data regarding plant species composition and percent cover by strata collected during the fall 2007 TES plant surveys for each habitat type were updated during the 2008 TES surveys to:

• Ensure that any species potentially missed during the 2007 fall surveys were included in the

species list. All vascular plant species observed were recorded and added to the 2007 species list to provide a single species list.

• Provide percent species cover estimates by strata during the height of the plant growing season.

The area examined in 2008 was expanded slightly south of the existing Idaho Power transmission line to include portions of an old road that might be usable for substation construction access or staging.

Vegetation data were collected using the releve or plotless method in which a representative site within each community type was located and then ocular estimates of percent cover made for the entire representative area. When collecting the community type data, the entire community was examined to a definable feature, such as a slope break, that could be subsequently re-located. As a result, the area characterized was sometimes larger than the study area. Data collection locations were marked on an aerial photograph.

All observed wildlife species or sign were recorded and added to the 2007 species list. Habitat assessments made in 2007 were reviewed to identify if any mid-summer wildlife or habitat observations required a change in the 2007 assessments. This was particularly important for the spotted frog, which was likely in hibernation during the fall 2007 surveys. Habitat for the gray wolf was not assessed in 2007. This species is not known from the area, but could occur in the future. The gray wolf assessment focused on the presence/habitat suitability of the wolf's ungulate prey species.

Non-vascular plant and invertebrate surveys were conducted at the same time using targeted surveys (also referred to as "intuitive controlled" according to the FS TES survey protocols [BLM and Forest Service 2002]) with a focus on microhabitats such as: damp, shaded rocky areas and damp rotting logs for the sensitive mosses, liverworts and snails; tree bark, foot bridges and rocks for terrestrial lichens; and small submerged branches for the sensitive caddisfly. Non-vascular plant species and invertebrates were characterized by the presence/absence of sensitive genera or species, with identification of dominant species occurring within the target habitats. Any species suspected of being sensitive were collected for verification by FS Regional Specialists.

Habitat assessment and surveys for the Blue Mountains cryptochian caddisfly were based on the data and key habitat features provided in Betts and Wisseman (1995). The following habitat data were collected during the surveys:

- Average number of pieces of small wood or bark per 100 meters of stream length, and degree of contact with the water (above water level, submerged, partially submerged)
- Percent stream shaded

- Water regime characterization
- Substrate type.

Each piece of wood was examined on all sides for insect larvae. Larvae were also searched for in representative bed samples. Surveys were conducted for the larvae and not the adults, as Betts and Wisseman (1995) recommended larval surveys as providing more reliable results than adult surveys.

Habitat assessments and surveys for sensitive mollusks within the Powder River were conducted by using visual observations of the substrate along parallel transects spaced 10 feet apart, with bed samples taken wherever sediment deposits occurred. The shoreline (newly exposed cobbles and adjacent riparian vegetation) was also examined for evidence of shells. During the mollusk surveys, all suitable rocks within the channel were investigated for aquatic lichens. A comparison reach one mile downstream was also examined to compare habitat and mollusk presence/absence in a reach with much greater sediment deposition.

Representative photographs of each habitat type are in Appendix C. A list of all plant species observed during both survey years can be found in Appendix D with a list of wildlife observations/sign in Appendix E. Completed FS TES Field Survey forms (FS Data Form F, as revised in 2008 by the FS) for all major vegetated habitat types are in Appendix F. FS Data Form E-TES Plant Element Occurrence forms (Form E) were only prepared if TES plant occurrences were located.

# 2.3.2 Vegetation Cover Type Mapping/Characterization

Vegetation data collected during the October 2007 and July 2008 TES field surveys were used to characterize the plant community composition and structure. These data were also used to develop a draft vegetation community type map on a 1:3,200 scale orthorectified aerial photograph.

Plant community boundaries were verified between December 5 to December 10, 2008, with GPS coordinates of plots and community type boundaries collected at that time. The GPS data were used to revise the draft community type boundaries, as necessary, and add the location of data points. GPS unit accuracy varied according to canopy cover and topographic obstacles affecting satellite signals. The accuracy was generally  $\pm$  12 to 14 feet (approximately 3 meters). Data were collected using the NAD 83 Datum.

Vegetation data were digitized in Xmap GIS 5.2 and transferred to GIS Arcview for the impact analysis. Vegetation attributes for each data point were added to a GIS layer. The attribute data sheet can also be found in Appendix F.

Weather was cool, clear and dry during the December site visits with daytime highs around 40 degrees Fahrenheit and nighttime lows between 15 to 20 degrees Fahrenheit. The ground was snow free. Structural data such as the number of large wood pieces, an update of the snag information, and additional tree dbh measurements were also collected at this time.

# 2.4 Analysis Methods

# 2.4.1 TES Species

The TES analyses varied by species group (i.e., vascular plant, aquatic invertebrate, etc.) and are described in more detail in Section 5.0.

# 2.4.2 Vegetation Characterization

The preliminary community classifications developed in 2007 for the TES assessments were reviewed using the 2008 data. In many cases, slight modifications were required to refine the characterization from a general community type to a more specific association, or to reflect changes in either the PLANTS database names or the community classifications. Wetlands were also characterized according to the Cowardin classification used on the National Wetland Inventory maps (Cowardin et al.1979) and the newer hydrogeomorphic (HGM) classification for Oregon (Adamus 2001). The Phillips Lake and Blue Canyon NWI quadrangles were reviewed to identify if the wetlands had previously been mapped according to the Cowardin system. If so, the map classification was listed. If not, the wetlands were classified according to the protocols described in Cowardin et al. (1979).

As a result, habitats were classified according to several different systems, each with a different focus.

- The preliminary, general habitat types used for TES species pre-field screening were based on a distinction among wetland/riparian, upland and bare habitats, and then classified according to the dominant vegetation structure.
- The FS community type classification system is a vegetation-based system that includes both wetlands and uplands, but not bare areas or open water. The community type/association is determined by the dominant species and the large-scale temperature/moisture regime (e.g., warm and moist, cool and dry).
- The Cowardin classification of wetlands and deepwater habitats is also vegetation based. The classification is determined by large-scale habitat type (e.g., riverine, lacustrine) and either vegetation structure for vegetated wetlands or substrate characteristics for deepwater habitats. The duration of hydrology is a secondary classification factor.
- The wetland HGM classification is based on hydrology (water source and direction of flow) and landscape position. HGM addresses only vegetated wetlands and not open water areas.

Wetland hydrology for the Cowardin and HGM classifications (water source, direction and duration) was determined through a combination of field examination of the depth of water, degree of soil saturation, evidence of flooding and gage data (available for the Powder River and not the

unnamed tributary) over a 2-year period. Observations of wetland hydrology were made:

- Between October 21 and November 1, 2007
- Between July 23 and 29, 2008
- August 10, October 1, and December 5, 9 and 10, 2008.

Tables 6.1 and 6.2 provide a summary and cross reference of the different classifications for each of the habitat types in the study area.

Identification of the vegetation seral stage was identified by comparing the canopy tree composition and size (dbh), and plant association data to the data collected by the FS on identifying successional relationships in the Blue Mountains (Crowe and Clausnitzer 1997, Powell et al. 2007, Johnson and Clausnitzer 1992).

# 2.4.3 Wetland/Riparian Functional Assessment

Wetland functional assessment was conducted according to the HGM-based assessment recommended by the Oregon Department of State Lands (DSL). This assessment was used as it is required by the DSL for wetland permitting, which will likely be necessary in subsequent project stages, and it provides for an assessment of 10 different functions. DSL refers to the method as a "structured Best Professional Judgement", in which 10 different functions are evaluated qualitatively and given a High, Moderate or Low ranking according to the criteria listed in Adamus (2001).<sup>1</sup>

The functions evaluated were:

- Water storage and delay
- Sediment stabilization
- Phosphorus retention
- Nitrogen removal
- Thermo-regulation
- Primary production
- Fish habitat
- Amphibian habitat
- Waterbird habitat
- Biodiversity support:

Variables used in the HGM wetland functional assessment are often used to assess more than one function. Key assessment variables include:

<sup>&</sup>lt;sup>1</sup>The DSL is in the process of revising the wetland functional assessment methodology and the new version is anticipated in 2009 (release date unknown). For subsequent CWA permitting the 2009 assessment method may need to be used.

#### **Physical Variables**

- Topography, valley type
- Gradient
- Soil texture and depth
- Channel substrate

#### Hydrologic Variables

- Wetland size in relation to watershed/stream flow
- Presence/absence of constrictions, inlets, outlets
- Direct observations of sediment deposits
- Water depths, variety of depth classes
- Hydrologic sources
- Degree and timing of water level fluctuation

## **Biological Variables**

- Habitat structure and interspersion
- Exposure, percent shade
- Overall species richness
- Presence/absence of nitrogen fixing species
- Wildlife and macroinvertebrate observations
- Presence of TES species or unique habitat features

# 2.4.4 Wetland and Riparian Impacts

Study Plan 2 requires that project-related actions that may influence the distribution of wetland and riparian habitats be identified. Potential impacts that could occur to these habitats were separated according to potential direct and indirect impacts. Direct impacts were identified as the potential loss of habitat during construction. Direct vegetation impacts were calculated by electronically overlaying the project construction area over the vegetation cover type map.

Indirect impacts were assessed by first identifying general construction-related and operational actions that could influence wetland habitats outside of the construction area. These potential actions were then compared to the actual project details, and the location of construction activities in relation to the wetlands to identify potential indirect impacts for the Mason Dam project.

Impacts to upland habitats will be addressed during subsequent FERC permit steps.

## 3.0 FEDERAL AND STATE LISTED SPECIES ACCOUNTS

This section provides habitat and distribution descriptions for those species listed by the federal government as threatened, endangered, candidate or species of concern, and by the State of Oregon as threatened, endangered or candidate species. Wildlife species listed as sensitive by ODFW are addressed in Appendix I.

## 3.1 Federally Listed Species

There are four federally listed or candidate species that may occur in Baker County (Table 3-1). Three of these species, the gray wolf, bull trout and spectacular thelypody, are also listed by the State as threatened or endangered.

Occur in Baker County.			
Scientific Name	Federal Status	State	<b>Documented in Mason</b>
		Status	Dam Study Area/Vicinity
Mammal Species			
Canis lupus	Endangered	Endangered	No
(Gray wolf)			
Fish Species			
Salvelinus confluentus	Threatened	Threatened	Yes
(Bull trout [Columbia River Basin])			
Amphibians and Reptiles			
Rana luteiventris	Candidate	Not listed	Yes
(Columbia spotted frog)	•		1
Plant Species			1
Thelypodium howelli spp. spectabilis	Threatened	Endangered	No

(Spectacular thelypody)

# 3.1.1 Gray Wolf

As of September 20, 2008, the Rocky Mountain population of the gray wolf was listed by the federal government listing as endangered. This population occurs or has the potential to occur in the eastern third of Oregon, defined as east of the boundary of Highways 395/78/20. The Rocky Mountain gray wolf population was delisted on March 28, 2008 and then at least preliminarily restored to federal protection on July 18, 2008.

Although historically present in Oregon, wolves were not specifically re-introduced to Oregon. Instead, the gray wolf naturally dispersed into the state from Idaho. Wolves that enter the state are protected under both the federal and state Endangered Species Acts and managed under ODFW's Wolf Plan.

The wolf can occur in a number of different habitat types, with key features being relatively low road density/human access and an abundant food supply. The key habitat feature seems to be an abundance of prey, with the primary prey being ungulates (deer, elk and moose), and territory size can vary considerably depending on changes in prey availability and distribution. Secondary prey food sources include smaller animals such as rabbits, beavers, grouse, ravens, skunks, coyotes, porcupines, eagles and fish. When necessary, wolves also will eat insects, nuts and berries.

Since 1999, there have been six confirmed wolf occurrences in northeast Oregon, with the active occurrences being a female wolf observed near the Eagle Cap Wilderness in January 2008, and a pack in northern Union County in July 2008 (ODFW 2008). The ODFW (2007) suspects that additional wolf packs occur near the Oregon border. The other occurrences have been in the Blue Mountains near the North Fork John Day River, Highway 84 south of Baker, and unknown locations in Union County and between Ukiah and Pendleton. These occurrences represent either dead or relocated wolves.

There are no known wolf occurrences in the vicinity of Mason Dam, but according to ODFW (2007), all of the Blue Mountains could provide suitable habitat.

# 3.1.2 <u>Bull Trout</u>

The Columbia and Klamath River populations of the bull trout are listed by both the federal government and the State of Oregon as threatened. The portions of the Columbia River bull trout population within the Powder River Basin are part of the Hells Canyon Complex Recovery Unit. Within the Powder River Basin, bull trout are currently known from the Powder River upstream of Mason Dam (Silver, Little Cracker and Lake Creeks), Powder River tributaries between Mason Dam and the North Powder River (Salmon Creek, Pine Creek, Rock Creek, Big Muddy Creek) and the North Powder River and some of its tributaries. Each of these populations are isolated from each other by a number of physical and water quality barriers (e.g., dams, diversions, channel characteristics, temperature)(FWS 2002 and 2005a). The occupied Powder and North Powder River tributaries on private land are designated as critical habitat, with the occupied tributaries on federal land managed under other federal programs (FWS 2005).

According to the FWS (2002), bull trout in the Powder River basin are thought to be resident fish, as there have been no documented observations of migratory bull trout in the reservoirs, including Phillips Lake (FWS 2002). However, ODFW suspects that bull trout could currently occur in Phillips Lake (Fagan 2008), and the FWS (2002) identifies that bull trout could expand their distribution into Phillips Lake during recovery.

Bull trout require a combination of the following habitat elements, although not all occupied habitats contain all of these elements (FWS 2002):

- Relatively cool water temperatures (32 to 72 degrees F, with 36 to 59 degrees F preferred)
- Complex channels
- Specifically sized substrate with a minimum of fine material
- A natural hydrograph
- Cold water sources to contribute to surface flow
- An abundant food base (terrestrial invertebrates, aquatic macroinvertebrates, forage fish)
- Permanent water of sufficient quantity and quality
- Migratory corridors

# 3.1.3 <u>Columbia Spotted Frog</u>

The Columbia spotted frog is candidate for federal listing as threatened or endangered. The range of the species has declined substantially in the past 50 years, with the decline thought to be associated with wetland loss and introduction of nonnative predators, such as bullfrogs and bass. Populations in eastern Oregon are part of the Great Basin subpopulation of the Columbia spotted frog, which is one of four recognized subpopulations of the species (FWS 2005b).

The spotted frog is an aquatic species that is associated with open, non-turbid, slack or ponded water. It is often found in association with seeps and springs, open water with floating vegetation, and larger bodies of ponded water such as lakes and stream backwaters. Habitats tend to have relatively constant water levels and temperatures (Bull 2005). Breeding occurs in these open water areas with egg masses being laid in shallow water fringes (generally 6 to 12 inches or less) where they can float freely. Breeding occurs in late winter or early spring, generally between late March to April in mid-elevation areas.

The spotted frog tends to forage in adjacent wet meadows (i.e., wetland areas containing sedges, grasses and rushes), but can also be found hiding under decaying vegetation or upland habitats near water with dense cover to allow protection from predators and ultraviolet radiation. The frog is relatively inactive during winter, generally hibernating or aestivating in deep silt or muck substrates, spring heads, or undercut perennial streambanks with overhanging vegetation. The key feature of overwintering habitat is a microhabitat that is protected from freezing. The frogs can use different wetlands for breeding, foraging and overwintering and are sensitive to fragmentation of their travel routes among different wetland habitats.

There are a number of known breeding sites in northeastern Oregon in Union, Baker, Wallowa, Grant and Umatilla counties (Bull 2005). One of the known sites occurs immediately upstream of Phillips Reservoir in the series of ponds that have developed in the Sumpter mine tailings (Bull 2005). These ponds are not connected to the river and have no fish or bullfrogs as predators. The spotted frog also occurs in wetlands adjacent to the campgrounds on the south shore of Phillips Lake (A Kuehl, BLM [former FS], pers. comm.). There have been no spotted frog surveys below Mason Dam, although there is likely potential habitat near the Powder River trails approximately 1 mile

downstream of Mason Dam (B. Mason, FS, pers. comm) (see also Appendix A).

## 3.1.4 Spectacular Thelypody

Spectacular thelypody is listed as endangered by the State of Oregon and as threatened by the federal government. It is known only from 11 sites (five populations) in Baker and Union Counties, Oregon. All of the known sites are located within a 15-mile radius of Haines in Baker County, within the Baker-Powder River valley. Occupied habitats include alkaline wet to mesic meadows within valley bottoms between elevations of 3,000 to 3,500 feet. Common associates include great basin wild rye (*Leymus cinereus*), with greasewood (*Sarcobatus vermiculatus*) typically occurring along the habitat fringes. The FWS considers that all moist, alkaline meadows dominated by greasewood, great basin wild rye or saltgrass between 3,000 to 3,500 feet in elevation within Baker, Union and Malheur Counties represent potential suitable habitat for the species (FWS 1999).

#### 3.2 State Listed Species

#### 3.2.1 Introduction

There are 14 species listed by the State of Oregon as threatened, endangered or candidate that may occur in Baker County (Table 3-2). Three of these species, the gray wolf, bull trout and spectacular thelypody, are also listed by the federal government and discussed in Section 3.1. The remaining 11 state-listed species are discussed below.

Table 3-2.State Listed ThreatenedCounty.	, Endangered or Cand	idate Species th	at May Occur in Baker
Scientific Name	Federal Status	State Status	Documented in Mason Dam Study Area/Vicinity
Bird Species			
Haliaeetus leucocephalus (Bald eagle)	None-federally downlisted	Threatened	Yes
Mammal Species			
Canis lupus (Gray wolf)	Endangered	Endangered	No
<i>Gulo gulo luteus</i> (California wolverine)	Species of Concern	Threatened	No
Fish Species			
Salvelinus confluentus (Bull tout [Columbia River Basin])	Threatened	Threatened	Yes

Table 3-2. Continued			
Scientific Name	Federal Status	State Status	Documented in Mason Dam Study Area/Vicinity
Plant Species			
<i>Thelypodium howelli</i> spp. <i>spectabilis</i> (Spectacular thelypody)	Threatened	Endangered	No
Pleuropogon= Lophochlaena oreganus (Oregon semaphore grass)	Not listed	Threatened	No
Cypripedium fasciculatum (Clustered lady's-slipper)	Species of Concern	Candidate	No
Botrychium crenulatum (Crenulate grape-fern)	Species of Concern	Candidate	No
<i>Botrychium paradoxum</i> (Twin spike moonwort)	Species of Concern	Candidate	No
Botrychium pedunculosum (Stalked moonwort)	Species of Concern	Candidate	No
Hackelia cronquistii (Cronquist's stickseed)	Species of Concern	Endangered	No
Lomatium erythrocarpum (Red-fruited desert parsley)	Species of Concern	Endangered	No
<i>Lupinus lepidus</i> var. <i>cusickii</i> (Cusick's lupine)	Species of Concern	Endangered	No
Pyrrocoma radiata (Snake River goldenweed)	Species of Concern	Endangered	No

# 3.2.2 Bald Eagle

The bald eagle was listed as a federally threatened species but a notice of delisting was placed in the federal register on July 9, 2007, with the delisting effective August 8, 2007. The species is still listed by Oregon as threatened. It is managed by the FS as a Region 6 Regional Forester's sensitive species and continues to be protected under the Bald and Golden Eagle Protection Act (Eagle Act) and the Migratory Bird Treaty Act. Both laws prohibit killing, selling or otherwise harming eagles, their nests or eggs. The Eagle Act was modified on June 5, 2007 to define "disturb" as a prohibited act. The final definition defines "disturb" as to "agitate or bother a bald or golden eagle to a degree that causes, or is likely to cause, based on the best scientific information available, 1) injury to an eagle, 2) a decrease in its productivity, by substantially interfering with normal breeding, feeding, or sheltering behavior, or 3) nest abandonment, by substantially interfering with normal breeding, feeding, feeding, or sheltering behavior" (72 FR 31132).

The bald eagle prefers habitats near large bodies of water that contain an abundance of fish and requires mature trees for perching, roosting, and nesting. Selected trees must have good visibility, an open structure (canopy cover between 20 to 60%), and proximity to prey, but the height or species of tree is not as important as an abundance of comparatively large trees surrounding the body of water (Natureserve 2007).

The bald eagle is known to both nest and overwinter around Phillips Lake upstream of the Mason Dam direct area of influence, although the wintering eagles may move to other locales, such as Unity Reservoir, elsewhere on the Powder River, the Burnt River or nearby agricultural fields, according to prey availability. Between zero to four eagles have been documented wintering at Phillips Lake and Unity Reservoir, with up to 15 eagles documented using the Powder and Burnt River watersheds during the winter (FWS 2005c). The eagles tend to forage along the rivers in January and early February while the lakes are still frozen, and move to agricultural areas in February and March where they feed on cow after-birth. In addition, wintering eagles also feed on carrion.

The Phillips Lake bald eagle population consists of a single breeding pair of eagles along with a variable number of wintering eagles. An accurate record of nesting outcome has been kept since 1989. The history of this nesting territory prior to 1989 is unknown. The eagle nest has been used annually since 1989 (continuous nest use of 17 years). Reproductive success has generally been good, with between one to two young fledged most years. However, even though the eagles returned to the nest in 2004, 2005 and 2007, no young were produced (Isaacs and Anthony 2007). The cause or causes of nest failure in these years are unknown (P. Rivera, FS, pers. comm.).

The bald eagle breeding season generally extends from January through August. The eagles arrive at Phillips Lake in January, with mating during January and February. Egg laying occurs from mid-February through April, hatching from late March through early May, and fledging from late June through mid-August. The adults generally leave the nest at the end of August, after fledging occurs.

The Wallowa Whitman National Forest manages the nesting pair of eagles under *The Management Plan for the Phillips Reservoir Bald Eagle Nest Site* (1991). This Plan defines the boundaries of the BEMA to encompass the nest site, alternative nest sites, foraging areas and eagle flyways. The outline of the BEMA is depicted in Appendix A, Figures 3a and 3b. The nest site is on the south shore of Phillips Lake. Most of the BEMA is closed year round to motorized vehicles, with no restriction on over-snow vehicles as long as the snow depth is greater than 12 inches. There are no boat use restrictions on the reservoir.

Except for a small area to the west of Black Mountain Road, the BEMA is outside of the direct Mason Dam Study area. The majority of the BEMA is in the indirect area of influence. Specific BEMA management prescriptions that apply to indirect impacts include noise and flyway disruption. Other activities such as stand age management within the BEMA are not pertinent to this project.

Bald eagles are sensitive to disturbance at any time, but particularly so during the breeding season especially when returning to the area to mate. As a result, nesting occurs most commonly in areas

free of human disturbance. Nesting sites are often chosen to be more than 0.75 miles (approximately 4,000 feet) from low-density human disturbance and more than 1.2 miles (approximately 6,400 feet) from medium- to high-density human disturbance (Forest Service 2007). The nest site at Phillips Lake is approximately 2.5 miles from the base of Mason Dam, 0.25 miles from the nearest open FS road, and a similar distance to Phillips Lake. The nearest campground to the nest site is 1 mile and the nearest boat ramp is 1.5 miles.

There is no set buffer around the eagle nest specified in the BEMA. Buffer zones of approximately 500 to 1,000 feet<sup>2</sup> from active nests have been recommended in the Northwest (Grubb and King 1991, Powder River Subbasin Plan 2004). Some, however, (see for example, Anthony and Isaacs [1989]) recommend larger buffer zones in which general human activities are restricted within 0.5 miles of nests (2,640 feet) between January and August, with logging, road building, boat launch facilities and other relatively loud activities prohibited within 0.25 miles (1,320 feet) of nests.

Bald eagles appear to respond differently to the type of human disturbance, with the response a function of not only the distance to the disturbance, but also the type of activity, noise level, visibility of activity, location in relation to the nest, and timing, frequency and duration of activity. For example, Grubb and King (1991) identified that pedestrian and vehicular activities resulted in a greater bald eagle disturbance response than aquatic activities or aircraft. As a result, these authors recommend both visual and noise buffering from activities, if necessary.

# 3.2.3 <u>California Wolverine</u>

The California wolverine is an Oregon-threatened species that is found in California, Oregon, Washington, and part of southern British Columbia. The wolverine is a high elevation species that is found in subalpine forest and alpine meadows and fellfields. In Oregon, the species has been recorded from Mount Hood, McKenzie Valley, near Three Fingered Jack Mountain and Steen's Mountain in Harney County.

# 3.2.4 Oregon Semaphore Grass

Oregon semaphore grass is an Oregon-threatened grass that was considered extinct for most of this century until it was rediscovered in 1975. It is currently known from eight sites in Lake and Union Counties, Oregon, including portions of the Powder and Grand Ronde River watersheds in Union County. The known populations occur in level topography with slow-moving water at elevations between 3,600 and 5,600 feet, with the habitat described as "sluggish water in depressions and sloughs within wet meadows". Associated species include tufted hairgrass (*Deschampsia caespitosa*), meadow barley (*Hordeum brachyantherum*), creeping spikerush (*Eleocharis palustris*) and Nebraska sedge (*Carex nebrascensis*). Because of its rarity, little else is known about the species' ecology. The semaphore grass superficially resembles the much more common manna grass (*Glyceria borealis*), with which it can co-occur, but can easily be distinguished by the presence

<sup>&</sup>lt;sup>2</sup>Most distances have been converted from meters so that distance conversions are approximate.

or absence of awns (pointed tips of grass flowers). Both the paleas and lemna of Oregon semaphore grass are awned, versus the unawned manna grass floret.

# 3.2.5 <u>Clustered Lady's Slipper</u>

The clustered lady's slipper is a candidate for listing in Oregon. The orchid occurs in cool coniferous forests along the Cascade-Sierran axis from Washington to central California and at widely scattered locations in the Rocky Mountains in Idaho, Montana, Wyoming, Utah and Colorado. Typical habitat is mid- to late seral Douglas fir (*Pseudotsuga menziesii*) or ponderosa pine (*Pinus ponderosa*) forest with a closed herbaceous layer and variable shrub layer, mostly on northerly aspects. Populations are found in areas with 60 to 100 percent shade. Elevations range considerably, from approximately 1,200 feet to more than 5,000 feet above MSL. Associated species include Oregon boxwood (*Pachistima myrsinites*), oceanspray (*Holodiscus discolor*), spiraea (*Spiraea betulifolia*), Oregon grape (*Berberis nervosa*), pinegrass (*Calamagrostis rubescens*), heartleaf arnica (*Arnica cordifolia*) and elk sedge (*Carex geyeri*). The species is thought to be affected by forest activities that alter the moisture or temperature regime, actions that disturb the soil and litter layer, or decrease vegetation cover to less than 60 percent.

The related, but more common mountain lady's slipper (*Cypripedium montanum*) was found during 2007 TES surveys completed by the FS within the vicinity of Phillips Lake (Thomas 2007), but the candidate species was not observed.

# 3.2.6 Grape-Ferns and Moonworts

There are three grape-fern/moonwort species (*Botrychium* spp.) listed by the State of Oregon as candidate species and also by the FWS as species of concern (see Table 3-2). There are an additional two *Botrychium* species listed by the FWS as species of concern with no State status (Table 3-3). Because all five species are listed as FWS species of concern, and the species have some similar habitat requirements, and often co-occur, all grape-fern and moonwort species are discussed together in Section 3.3.

# 3.2.7 Cronquist's Stickseed

The Cronquist's stickseed is known only from the eastern border of Malheur and Baker Counties and the adjacent areas of Idaho, with most of the occurrences within a 20-mile radius of Vale, Oregon. It typically occurs on sandy soils, north-facing slopes and in association with big sagebrush (*Artemesia tridentata*) and Indian ricegrass (*Oryzopsis hymenoides*).

# 3.2.8 <u>Red-Fruited Desert Parsley</u>

The red-fruited desert parsley is a narrow endemic found only the Elkhorn Mountains, and only known currently from the Powder River watershed. It is restricted to high elevations (above 8,000 feet) on dry, relatively steep slopes in the ecotone between shrub-steppe vegetation (dominated by mountain mahogany [*Cercocarpus ledifolius*] and big sagebrush) and subalpine woodland

(dominated by white-bark pine [Pinus albicaulis] and Engelmann's spruce [Picea engelmannii]).

# 3.2.9 Cusick's Lupine

Cusick's lupine is a narrow endemic with only five small populations in the Burnt River watershed of Baker County. Its habitat is characterized as loose, rocky slopes formed from eroding, tuffaceous material (Kaye and Gisler 2002). This lupine occurs in sparsely vegetated areas in association with scattered junipers and sagebrush.

# 3.2.10 Snake River Goldenweed

The Snake River goldenweed is a narrow endemic resticted to the lower portions of the Snake River Canyon and adjacent slopes of Baker and perhaps Malheur Counties, Oregon and Washington County, Idaho (Kaye 2001). Most of the population is centered around Huntington, in the eastern portion of Baker County. The species habitat has been characterized as dry, rolling hills with an open rocky, calcareous soil. Associated species include Sandberg bluegrass, cheatgrass and big sagebrush.

# 3.3 FWS Species of Concern

There are 38 species of concern listed by the FWS with the potential to occur in Baker County (Table 3-3), of which several species are also listed by Oregon as threatened, endangered or candidate species. Those species of concern that are also listed by the State as threatened, endangered or candidate species are indicated by an asterisk in Table 3 and discussed in Section 3.2. The remaining FWS species of concern, and all *Botrychium* species, are discussed below.

Unless otherwise noted, the species accounts in this section are summarized from data developed for ICBEMP (Quigley and Arbelbide 1997), Powder River Subbasin Plan (2004) and Natureserve (2007 and 2008).

# 3.3.1 Special Status Bird Species

In addition to agency surveys and studies of the following special status species, a local bird group conducts periodic bird surveys of the Mason Dam area. Appendix G contains a copy of the 2007 observations. These observations are included in this report to supplement the more formal bird surveys and habitat assessments, where appropriate.

# 3.3.1.1 Northern Goshawk

The northern goshawk is a relatively widespread species, but is a species that is sensitive to disturbance, especially timber harvest. The species typically nests in mature or old-growth coniferous forests and generally selects larger tracts of forest over smaller tracts. Nests are generally constructed in the largest trees of dense, old or mature stands with high canopy closure (65 to 95 %) and sparse groundcover, near the bottom of moderate slopes, and near water.

Common Name	Scientific Name
BIRD SPECIES	
Northern goshawk	Accipiter gentilis
Western burrowing owl	Athene cunicularia hypugea
Ferruginous hawk	Buteo regalis
Greater sage-grouse	Centrocercus urophasianus
Olive-sided flycatcher	Contopus cooperi
Willow flycatcher	Empidonax trailli adastus
Yellow-breasted chat	Icteria virens
Lewis' woodpecker	Melanerpes lewis
Mountain quail	Oreortyx pictus
White-headed woodpecker	Picoides albolarvatus
MAMMAL SPECIES	
Pygmy rabbit	Brachylagus idahoensis
Pallid bat	Antrozous pallidus pacificus
Pale western big-eared bat	Corynorhinus townsendii pallescens
Townsend's western big-eared bat	Corynorhinus townsendii townsendii
California wolverine*	Gulo gulo luteus
Silver-haired bat	Lasionycteris noctivagans
Small-footed myotis (bat)	Myotis ciliolabrum
Long-eared myotis (bat)	Myotis evotis
Fringed myotis (bat)	Myotis thysanodes
Long-legged myotis (bat)	Myotis volans
Yuma myotis (bat)	Myotis yumanensis
Preble's shrew	Sorex preblei
FISH SPECIES	
Pacific lamprey	Lampetra tridentata
INVERTEBRATE SPECIES	
Blue Mountains cryptochian caddisfy	Crypthocia neosa
AMPHIBIANS AND REPTILES	
Tailed frog	Ascaphus montanus
Northern sagebrush lizard	Sceloporus graciosus graciosus
PLANT SPECIES	
Wallowa ricegrass	Achnatherum wallowaensis
Upward-lobed moonwort	Botrychium ascendens
Crenulate grape-fern*	Botrychium crenulatum
Mountain grape-fern	Botrychium montanum
Twin spike moonwort*	Botrychium paradoxum
Stalked moonwort*	Botrychium pedunculosum
Clustered lady's slipper*	Cypripedium fasciculatum
Cronquist's stickseed*	Hackelia cronquistii

**Table 3-3. FWS Species of Concern that May Occur in Baker County.** Those species that are also State-listed are identified by an "\*".

species that are also State-listed an	re identified by an "*".
Common Name	Scientific Name
Red-fruited desert parsley *	Lomatium erythrocarpum
Cusick's lupine*	Lupinus lepidus var. cusickii
Snake River goldenweed *	Pyrrocoma radiata
Biennial stanleya	Stanleya confertiflora

Table 3-3. Continued. FWS Species of Concern that May Occur in Baker County. Those

#### 3.3.1.2 Western Burrowing Owl

Burrowing owl habitat is typified by short vegetation and presence of fresh small mammal burrows. The species is found in open grasslands, especially prairie, plains, and savanna, and sometimes in open areas near human habitation (such as vacant lots, golf courses, agricultural field edges, irrigation canal banks). The burrowing owl was not mapped by Quigley and Arbelbide (1997) as occurring in the central or western portions of Baker County.

#### 3.3.1.3 Ferruginous Hawk

The ferruginous hawk breeds in Oregon but is not a permanent resident. Its preferred habitat consists of open grasslands and shrub-steppe communities, and the hawk also uses pastures and cropland for feeding. As a species requiring open country for foraging and nesting, it avoids high elevations, forest interiors, narrow canyons and cliff areas.

#### 3.3.1.4 Greater Sage Grouse

The greater sage grouse occurs in habitats where sagebrush species (*A. tridentata, A. cana, A. nova, A. tripartita*) are dominant, occasionally using areas dominated by grasses or other shrubs. The species is currently known from eastern Baker County and adjacent counties in southeast Oregon in sagebrush steppe habitat, and is not known to occur in forested habitats.

#### 3.3.1.5 Olive-Sided Flycatcher

The olive-sided flycatcher is considered an indicator species of high elevation coniferous forest in the Blue Mountains, although it is occasionally found in mixed deciduous/coniferous forests or lower elevations during migration. Most nesting sites contain dead standing trees, which are used as singing and feeding perches. As a result the species is often found near backwaters of lakes and rivers, small mountain ponds, beaver flows and forest openings created by fire or blowdowns. These birds avoid large areas of dense, second growth forests.

#### 3.3.1.6 <u>Willow flycatcher</u>

The willow flycatcher is a breeding resident throughout much of the US including eastern Oregon, Washington and Idaho. Breeding is strongly tied to brushy areas of willow (*Salix* spp.) and similar

shrubs (alder, dogwood, elderberry, hawthorn, rose) and the species can be common in mountain meadows, swampy thickets and along streams. The presence of water (running water, pools, or saturated soils) and willow, alder or other deciduous riparian shrubs are essential habitat elements, but large contiguous willow thickets without openings are typically avoided, as is dense tree cover.

# 3.3.1.7 <u>Yellow Breasted Chat</u>

The yellow-breasted chat is a breeding resident throughout most of the interior Columbia Basin, including Baker County. This bird is very secretive and is restricted to dense shrubby vegetation with few tall trees such as second growth, shrubby old pastures, wetland thickets, woodland undergrowth and fence rows. The species is common in early successional stages of forest regeneration. Key habitat features include both a dense shrub layer and the lack of trees. The chat is known to occur along the lower Powder River downstream of Baker.

# 3.3.1.8 Lewis Woodpecker

The Lewis woodpecker occupies a relatively large range in the western US and adjacent southern Canada, but its distribution can be spotty. The species' distribution is closely associated with open ponderosa pine forest, especially fire maintained old-growth ponderosa pine at higher elevations, or cottonwood riparian woodlands at lower elevations. Important habitat features include an open tree canopy, a brushy understory, dead trees for nest cavities and perch sites, dead or downed woody debris and abundant insects. Because the Lewis woodpecker can not excavate cavities in hard wood, it tends to nest in a natural cavity, an abandoned northern flicker (*Colaptes auratus*) hole, or a previously used cavity. Occasionally it will excavate a new cavity in a soft snag (standing dead tree) or rotting utility pole. The Lewis woodpecker catches insects in flight; as a result, perches near openings or in an open canopy are important for foraging.

The Lewis woodpecker is a breeding resident in eastern Oregon, including Baker County, between February and October. In Baker County, the woodpecker is found in the northeast corner adjacent to the Wallowas and along the western edge adjacent to the John Day drainage.

Activities that remove mature ponderosa pine or cottonwood can be detrimental to the species. Conversely, maintaining open, park-like stands of forest containing mature trees, snags, and a shrubby understory benefit the species.

# 3.3.1.9 Mountain Quail

Mountain quail occur in a variety of habitats from southwestern British Columbia to Mexico, favoring areas with tall, very dense shrubs that are close to water for breeding. The ecology of this species differs from other North American quail in a number of ways. Unlike other quail species, mountain quail use high-elevation habitats during the breeding season, migrating downslope in the fall to lower elevations. During the downslope migration, birds travel in coveys or groups, while in the springtime, migrants travel back upslope alone or in pairs. The species also requires dense, brushy areas for cover during its altitudinal migration.

The mountain quail is found in remnant populations along the Snake and Imnaha Rivers in the steep canyons also covered by dense brush. The mountain quail has not been observed by the FS in the Mason Dam area. Neither has the species been observed in the local bird club surveys. However, the more common California quail has been observed.

# 3.3.1.10 <u>White-Headed Woodpecker</u>

The white-headed woodpecker occurs in coniferous forests from British Columbia to California, generally above 3,900 feet. Important habitat components are an abundance of mature pines, a relatively open canopy of 30 to 50 percent closure, a sparse understory, and numerous snags and stumps for nesting. Nests are preferentially built in large diameter trees. In Oregon, mean diameters of nest trees or snags have been reported from 25.6 to 31.5 inches. In the Interior Columbia River Basin, including Baker County, highest woodpecker densities are reached in mixed coniferous forests where ponderosa pine is dominant. The species tends to avoid monospecific ponderosa pine forests or forests dominated by closed-cone species such as lodgepole pine. The Powder River Subbasin Plan (2004) suggests that optimal white-headed woodpecker habitat in the Blue Mountains consists of large patches of open mature or old growth ponderosa pine, with canopy closure of 10 to 50 percent and snags or stumps greater than 31 inches dbh for nesting.

The white headed woodpecker has been observed fairly often in the Phillips Lake area (B. Mason, FS, pers. comm.). A white headed woodpecker was also observed during the 2004 local bird club surveys perched on a snag along FS Road 1145 approximately one mile south of Mason Dam. The snags in this area have been removed and the bird has not been observed along Rd 1145 since that time.

# 3.3.2 Special Status Mammals

# 3.3.2.1 Bats and Myotis

There are four species of bat and five species of myotis with the potential to occur in Baker County. There have been a number of bat species observed by the FS in the vicinity of Mason Dam. In particular, the silver-haired bat has been observed in California Gulch (approximately two miles from Mason Dam) in the summer (B. Mason, FS, pers. comm.). However, the FS surveys are more than 10 years old and the dataset is not available. The best that can be said is that at least one of the sensitive species has been observed in the Mason Dam vicinity.

The general habitat requirements of the nine bat and myotis species are similar. They are nocturnal species that tend to forage over water, especially the Yuma myotis. They need to have roost and maternity sites near foraging areas to minimize energy expenditure. They roost in caves, mine tunnels, buildings, under bridges, in rock crevices and under tree bark. Surrounding trees appear to be important for thermal protection and snags are often used for daytime roosts. Individuals generally return to the same maternity roost in successive years.

In general, bats are active April through September and either migrate or hibernate in October.

Timing of breeding varies among species, but maternity colonies are generally formed in April with birth in late June to mid July, and the maternity colonies persisting through August or September. The exact dates of each life history stage varies with species, and also with the year according to weather patterns.

Bats are very sensitive to disturbance during hibernation, as this can cause the bats to use up their stored fat and starve to death. Bats are also sensitive to maternity colony disturbance as it can cause the young to lose their grasp and fall, resulting in injury or death. These species may also be sensitive to disturbance as they either arrive in the area from migration or emerge from hibernation.

Differences among species specific roost requirements (maternity, hibernation, daytime) and migratory/hibernation strategies are listed below in Table 3-4.

# 3.3.2.2 Pygmy Rabbit

The pygmy rabbit occurs within shrub-steppe habitat, typically in dense stands of big sagebrush growing in deep loose soils. It is dependent upon sagebrush for food, as the plant comprises 98 percent of its winter diet and much of its spring and summer diet. A petition to list the pygmy rabbit as federally threatened or endangered was found not to be warranted (Federal Register 2005 May 20), although the Columbia Basin [Washington State] Distinct Population Segment has been listed as endangered.

# 3.3.2.3 Preble's Shrew

The Preble's shrew occurs in semiarid shrub-grass associations, other habitats in which sagebrush occurs, or in habitats (such as wet meadows) interspersed with sagebrush. It is known from Harney County in Oregon and may occur in similar habitats in Baker County.

# 3.3.3 Special Status Fish Species

# 3.3.3.1 Pacific Lamprey

The Pacific lamprey is primarily an anadromous fish of medium to large rivers, known from the Columbia, Snake, John Day, Deschutes and Willamette Rivers in Oregon, as well as a number of coastal rivers such as the Rogue and Umpqua. The lamprey occurs in the Snake River up to the Hells Canyon Dam, but is not known to occur in the Snake River or any tributaries upstream of that point.

Adult lampreys are ocean-dwelling and migrate into freshwater to spawn, dying shortly thereafter. After hatching, lamprey remain in a larval stage for 4 to 6 years. The young or larval stage is a filter-feeder that occurs in shallow muddy backwaters and eddies along the river's edge. There are two known landlocked lamprey populations in Oregon, in the Klamath Basin and in Cottonwood Reservoir, Lake County. In these systems, the adults migrate locally into tributary streams with gravelly substrates to spawn, upstream of the muddy backwater habitat necessary for the larvae.

Species Gene				
	General Habitat	Roost Habitat (Maternity, Hibernation and/or Daytime)	Potential Habitat	Migration Status
Small footed myotis Deser	Desert and semi-arid areas	Rock crevices, caves, buildings	No	Hibernates in summer range
Long cared myotis Forested especially dense con	Forested habitat along streams, reservoirs especially with rock outcrops; most common in dense coniferous forest	Trees, buildings, occasionally caves or rock fissures	Yes	Migratory
Fringed myotis Deser	Desert and open grassland	Trees, buildings, caves, rock fissures	No	Mixed data on migratory status
Long legged myotis Mont using will u prefer	Montane coniferous forest; prefers old growth using the oldest or most mature stand available but will use younger stands with high snag density; prefers firs or other species with exfoliating bark	Caves, buildings, trees; requires undisturbed caves for hibernation	Yes	Unknown
Yuma myotis Low grass close	Low to mid-elevation forest and forest edge (also grassland and desert shrub) along water, more closely associated with water than other species	Buildings, rock crevices, caves, mines, bridges	Yes	Unknown
Pallid bat Deser	Desert and open grassland, often near rocky outcrops and water	Rock crevices and overhangs, buildings, bridges	No	Unknown
Pale western/Townsend's Mesi big eared bats	Mesic coniferous forest	Spacious caves and mine tunnels; does not use rock crevices or fissures	Maybe	Hibernates in summer range
Silver haired bat Coni stream	Coniferous forest adjacent to lakes, ponds, streams; prefers old growth but will occur in younger forest with high snag density	Tree foliage, cavities, loose bark; rarely in caves	Yes	Migratory

ECW-28

Mason Dam Hydroelectric Project FERC No. P-12686

28

# Combined Vegetation and TES assesment Final Report May 2009

## 3.3.4 Special Status Invertebrate Species

## 3.3.4.1 Blue Mountain Crytochia Caddisfly

The Blue Mountain Crytochia caddisfly is the only species of the genus Crytochia in the Blue Mountains. It is widespread, and common in Baker, Grant, and Union counties, occurring in most high-gradient, low order streams and also seepage areas and spring runs. Habitat requirements are for sediment-free pieces of small wood (twigs and branches) and bark (average of 79 pieces per 100 meters of stream length)(Betts and Wisseman 1995). Streams are typically shaded by trees or shrubs (mean of 69% shade cover), with a gravelly substrate and range between 0.5 to 2.8 meters in width. Other characteristics such as pool depth (0 to 17.5 meters) and degree of permanent water are variable. During the fall, the caddisfly may move into damp leaves. The caddisfly does not occur in large, fast streams or low-gradient streams.

The Crytochia is a case-dwelling caddisfly that grazes on fungal spores, algae, leaves and fine particulate matter. Its case is constructed out of transversely arranged pieces of wood and bark, which is unique to the genus (Betts and Wisseman 1995).

#### 3.3.5 Special Status Amphibians/Reptiles

## 3.3.5.1 Interior Tailed Frog

The interior tailed frog is a species that is endemic to the Pacific Northwest and adjacent western Montana. It is a high elevation species, generally occurring above 6,000 feet in northeast Oregon. The species requires very cold and swift-moving mountain streams with coarse substrate. Although known from the Powder River in Baker County, the species occurs at a much higher elevation than the Mason Dam site.

#### 3.3.5.2 Northern Sagebrush Lizard

The northern sagebrush lizard is a widespread species that is apparently secure in Oregon. Typical habitats are rock outcrops in sagebrush, juniper and mountain shrubland communities. In northeast Oregon, the species prefers open sagebrush and bitterbrush communities in sandy soil over communities either (1) on other substrates or (2) with rabbitbrush, cheatgrass or needle and thread grass.

#### 3.3.6 Special Status Plant Species

#### 3.3.6.1 Wallowa Ricegrass

The Wallowa ricegrass is limited to dry grasslands referred to as *Poa secunda* [*sandbergii*](or Sandberg bluegrass) grasslands. It is currently known from 30 populations within two main areas: the Ochoco Mountains in Crook County (area of about 3.5 miles by 1 mile) and the Lower Grande Ronde and Imnaha watersheds of Wallowa County (area of about 30 miles by 15 miles). Additional

potential habitat occurs in the eastern portion of Baker and surrounding counties and more populations may be found in the eastern part of the County.

# 3.3.6.2 Grape-ferns and Moonworts

Five moonwort/grape-fern species were identified as species of concern potentially occurring within Baker County. These species are discussed together as they have similar habitat requirements and often occur together, although their microhabitat habitat varies along a moisture and light gradient.

Their overall habitat in Oregon can be characterized as mixed forb and grass openings within mesic coniferous forests (Zika 1994, Croft et al. 1997). They favor partial shade from conifers or riparian shrubs but also occur in meadows with shade provided by forbs, grasses or encroaching pines. Soil moisture ranges from moist to wet, but is very rarely xeric. Canopy species tend to include or be restricted to spruces (*Picea engelmanii*) and lodgepole pine, although western red cedar (*Thuja plicata*) can dominate in western parts of the state. In northeast Oregon, these five grape-fern and moonwort species generally occur at elevations above 5,000 feet and up to 6,000 feet. Common landforms include riparian floodplains, alluvial fans, and other recent geologic deposits. Understory associates are variable but include a mix of sedges, rushes and grasses. Field strawberry (*Fragaria virginiana*) is a common forb associate.

Along a light/moisture gradient, the upward-lobed, twin spike and stalked moonworts tend to occur in open sunlight to partial shade, in seasonally flooded and mesic soils (Croft et al. 1997). The crenulate grape-fern has similar light requirements, but tends to occur in saturated soils or "marshy" habitats. The mountain grape-fern occurs in partial to full shade, but still requires mesic soils.

The center of moonwort/grape-fern diversity in Oregon occurs in the calcareous drainages of Wallowa Mountains, but all five of the Botrychium species listed in Table 3 have been documented in Baker County (NatureServe 2007), all well above 5,000 feet.

There were no moonwort or grape-fern species observed either during the summer 2007 Vegetation Study for the Mason Dam project or during the FS surveys of the nearby Little Dean units (Thomas 2007).

# 3.3.6.3 Biennial Stanleya.

The biennial stanleya is known from western Idaho and eastern Oregon. In Oregon it occurs in Baker, Harney and Malheur counties in the Burnt River, Bownlee Reservoir and Malheur River watersheds. The species tends to be concentrated in the Ontario/Weiser area, with scattered populations extending to Unity in Baker County. It typically occurs in sagebrush steppe on barren to sparsely vegetated clays.

## 4.0 TES SPECIES RESULTS

#### 4.1 Federal and State-Listed Species

#### 4.1.1 **Pre-Field Screening**

As noted in Section 2.0 there are three wetland/aquatic habitats and five upland habitat types in the project study area. These are:

Wetland or Aquatic Habitat

- Open water, riverine
- Riparian herbaceous wetland
- Riparian shrub wetland

Upland Habitat

- Upland Forest
  - Dry coniferous forest (ponderosa pine), open canopy
  - Mixed coniferous forest (mixed ponderosa pine, larch and Douglas fir), moderately closed canopy
  - Young regenerating forest
- Dry grassland
- Rock/talus slope on a road cut

Not all of the species that may occur within Baker County occur or have the potential to occur in the habitats found within the Mason Dam study area. For example, a number of TES species that may occur in Baker County are known only from sagebrush steppe, low elevation grasslands, subalpine forest or other habitats which do not occur in the project area. The potential for each of the 44 TES species described in Section 3.0 to occur in the Mason Dam study area is discussed below by habitat type.

# 4.1.1.1 Wetland/Aquatic Dependent TES Species

All TES species with the potential to occur in mid-elevation riparian wetlands or aquatic habitats were identified as potentially occurring in the Mason Dam study area. These species are listed in Table 4-1. Table 4-1 also identifies those wetland species that have been observed either in or adjacent to the study area. These species are the spotted frog and bald eagle. (See also Appendix A.)

The bull trout is known to occur in the Powder River upstream of Phillips Lake. ODFW suspects that bull trout could currently occur in Phillips Lake (Fagan 2008), and the FWS (2002) identifies that bull trout could expand their distribution into Phillips Lake during recovery. As per the agreed-

upon study plan (Baker County [2006], FERC [2007], FERC[2008]), no new surveys for the bull trout were conducted in either 2007 or 2008 and the existing data was used to assess impacts to this species.

Two wetland/riparian dependent and one aquatic TES species that may occur in Baker County do not have the potential to occur in the Mason Dam study area (Table 4-2). These are the spectacular thelypody (known only from lower elevation alkaline wet meadows), the interior tailed frog (higher elevation species) and the Pacific lamprey (medium to large rivers connected to the ocean and containing shallow muddy backwaters). In addition, the wetland/riparian habitat within the project area is more than 700 feet lower than the elevational range for the five grape-fern/moonwort species (see also discussion in Section 4.1.1.2). The remaining wetland/riparian dependent species were evaluated in the subsequent field surveys.

# 4.1.1.2 Upland Forest Dependent TES Species

Most of the Mason Dam st udy area consists of forests dominated by ponderosa pine. The majority of the forested areas have a relatively open canopy ( $\leq$  50%) and can be characterized as "warm, dry forest" according to the FS classification system (Powell et al. 2007). There are nine TES species<sup>3</sup> that can occur within this mid-elevation habitat type (see Table 4-1). All were evaluated in the subsequent field survey.

Approximately 15 percent of forested areas in the study area are dominated by a mixed coniferous forest (ponderosa pine, Douglas fir and larch) with a greater canopy closure (50 to 60%). With the greater canopy closure, this habitat was considered potentially suitable for the clustered lady's slipper and northern goshawk, even though these species typically require a more closed canopy and a later seral stage of forest. Because of the proximity to water as foraging habitat, the moderately closed forest was also examined for its suitability as roosting habitat for the six bat/myotis species.

The five grape-fern/moonwort species that occur in the Blue Mountains are known from elevations above 5,000 feet in mesic forest openings. With the exception of the mountain grape-fern, these species require full sun to only partial shade, relatively high soil moisture, and are associated with early successional habitats within the larger forest matrix. There are no such habitats (open, early successional and mesic) within the project area. The mountain grape-fern has been found in a range of light conditions, all above 5,800 feet elevation in Oregon. There is no habitat for the mountain grape-fern in the Mason Dam study area.

There is a small area of second growth within a timber sale unit along the transmission line interconnect. Depending on the density and height of the young trees, this area was identified as potentially suitable for the yellow-breasted chat and evaluated for that species during the field

<sup>&</sup>lt;sup>3</sup> Six of these species (bats and myotis) can occur in different forest types or rock slopes, and are listed in Table 4-1 under three habitat types. Likewise, the gray wolf is listed under all forest types.

surveys. The young forest represents an early successional habitat, however, it is too xeric and at too low of an elevation to provide habitat for the sensitive grape-fern/moonwort species.

#### 4.1.1.3 Dry Grassland Dependent TES Species

The grassland within the Mason Dam study area consists of small patches or linear strips of seeded mostly non-native species including crested and intermediate wheatgrass (*Agropyron cristatum*, *A. intermedium*). These habitats occur adjacent to the recreation area parking lot where there is considerable human and domestic dog use, and along the existing transmission line off Black Mountain Road. Although sagebrush and rabbitbrush occur sporadically in these areas, there is no sagebrush steppe or desert habitat. Both habitats are bordered by forest. As a result, those species restricted to large expanses of grassland, desert or sagebrush habitats were identified as species with no potential to occur in the Mason Dam study area.

Table 4-2 lists 14 species that are restricted to these lower elevation habitats that do not occur in the Mason Dam area.

# 4.1.1.4 Rock/Talus Slope Dependent TES Species

The rock/talus slope habitat is sparsely vegetated and located on a steep slope between the Mason Dam recreation area parking lot and the adjacent Black Mountain Road. There are a couple of rock outcrops on the slope that have some small fissures and openings. These outcrops were examined in the subsequent field survey for potential bat/myotis use.

#### 4.1.1.5 Other Species

Several of the potential TES species are restricted to high elevation forests, meadows or talus slopes, well above the elevation of the Mason Dam site. These species include the red-fruited desert parsley (known from steep slopes above 8,000 feet), the California wolverine (requires subalpine and alpine habitats) and the olive-sided flycatcher (requires high elevation forests with abundant standing, dead trees).

The mountain quail requires very dense shrublands for cover and mostly occurs in remnant populations along the Snake and Imnaha Rivers in the steep canyons also covered by dense brush. There is no such habitat in the Mason Dam study area.

Table 4-1. Federal/State Additional Field Assessn	Table 4-1. Federal/State-listed Species with the Potential to Occur Additional Field Assessments or Other Analyses Were Conducted.	tential to ( /ere Cond	Table 4-1. Federal/State-listed Species with the Potential to Occur within the Mason Dam Study Area and For Which Additional Field Assessments or Other Analyses Were Conducted.	d For Which
General Mason Dam Habitat Type	Potential TES Species	Species Status <sup>1</sup>	TES Species Requirements within the General Habitat Type	Known From Study Area or Project Vicinity
Wetland/Aquatic Habitat	ıt			
Open Water <sup>2 3</sup> <ul> <li>Riverine</li> <li>Bedrock/Cobble bed</li> </ul>	Spotted Frog	FC	Open, slack or ponded water with constant water levels and temperatures, bordered by wet meadows or uplands with dense cover	Yes
	Bald eagle	ST	Large bodies of water with abundant fish and bordered by large trees	Yes
	Bull trout	FC, ST	Cool, clear permanent water, substrate with a minimum of fine material, diverse food base from riparian and aquatic sources	N/A
	Blue Mt Cryptochia	FSOC	High gradient, low order streams in Blue Mountains	No
Riparian Herbaceous Wetland	Oregon Semaphore Grass	ST	Sluggish water in depressions between 3,600-5,600 ft.	No
Riparian Shrub • Along Powder River and small tributaries	Willow flycatcher	FSOC	Willow, alder or other deciduous shrub thickets in wetlands or along streams, avoids dense tree cover	No
<ul> <li>Scattered cottonwood or aspen trees</li> <li>Perennial water source</li> </ul>	Yellow breasted chat	FSOC	Dense wetland thickets lacking tree cover, known from the lower Powder River below Baker	No

Mason Dam Hydroelectric Project FERC No. P-12686

34

Table 4-1. Continued.				
General Mason Dam Habitat Type	Potential TES Species	Species Status <sup>1</sup>	TES Species Requirements within the General Habitat Type	Known From Study Area or Project Vicinity
Upland Forest				
Dry coniferous forest- open	Gray wolf	FE, SE	Variety of habitats, mostly forested in Oregon, abundant prey base	No
<ul> <li>Ponderosa pine dominant</li> <li>Less than 50% canopy</li> </ul>	Myotis and bats (6 species)	FSOC	Forest and forest edge along water	Yes, some species
<ul> <li>cover</li> <li>3900 to 4300'</li> </ul>	Lewis woodpecker	FSOC	Open tree cover with brushy understory, dead trees for nest cavities,	No
aspects	White-headed woodpecker	FSOC	Less than 50-65% closure, numerous snags and stumps	Yes
<ul><li>Mixed Coniferous Forest</li><li>Mix of pine, Douglas</li></ul>	Clustered lady's slipper	FSOC, SC	Closed canopy (>60% to 100% shade), late seral, primarily Douglas fir	No
fir and larch • 4,200-4,300' elevation	Myotis and bats (6 species)	FSOC	Forest and forest edge along water	Yes, some species
<ul> <li>Northwest slope</li> <li>50 to 60% canopy</li> <li>cover</li> </ul>	Gray wolf	FE, SE	Variety of habitats, mostly forested in Oregon, abundant prey base	No
	Northern goshawk	FSOC	Closed canopy (>65%) and sparse ground cover	No
Regenerating Forest	Yellow breasted chat	FSOC	Woodland undergrowth, shrubby old pastures	No
	Gray wolf	FE, SE	Variety of habitats, mostly forested in Oregon, abundant prey base	No

Mason Dam Hydroelectric Project FERC No. P-12686

35

Table 4-1. Continued.				
General Mason Dam Habitat Type	Potential TES Species	Species Status <sup>1</sup>	TES Species Requirements within the General Habitat Type	Known From Study Area or Project Vicinity
Non-Forested Upland				
Dry Grassland	No Species-see Table 6			
Rock/Talus Slope	Myotis and bats (6 species) FSOC	FSOC	Rock fissures and caves near water	Yes, some species
<sup>1</sup> FE=Federal Endangered, FT=Federal Threatened, SE=State Endangered, ST=State Threatened, SC=S <sup>2</sup> Existing data is used in the assessment for bull tro <sup>3</sup> Bald eagle is known to forage over open water, the	FE=Federal Endangered, FT=Federal Threatened, FC=Federal Candidate for listing; FSOC SE=State Endangered, ST=State Threatened, SC=State Candidate for listing; Existing data is used in the assessment for bull trout and no new surveys were conducted; Bald eagle is known to forage over open water, the existing data supplied by the FS is used	Candidate fo tte for listing w surveys w a supplied by	<sup>1</sup> FE=Federal Endangered, FT=Federal Threatened, FC=Federal Candidate for listing; FSOC=Federal Species of Concern SE=State Endangered, ST=State Threatened, SC=State Candidate for listing; <sup>2</sup> Existing data is used in the assessment for bull trout and no new surveys were conducted; <sup>3</sup> Bald eagle is known to forage over open water, the existing data supplied by the FS is used in this assessment and no new surveys were conducted.	were conducted.

Combined Vegetation and TES assesment Final Report May 2009

1 able 4-2. 1 ES Species that May Occur in Ba Area.	t May Occur in Baker Cou	unty but which do	ker County but which do NOT have the Potential to Occur within the Mason Dam Study
General Habitat	<b>Potential TES Species</b>	Species Status <sup>1</sup>	Specific habitat features
Wetland/Aquatic Habitat			
Open Water-High elevation	Interior tailed frog	FSOC	Very cold, swift moving streams above 6,000'
Open water-Low elevation	Pacific lamprey	FSOC	Medium to large rivers containing shallow muddy backwater habitat and connected to the ocean
Riparian Forest	Yellow-billed cuckoo	FC	Riparian gallery forests > 25-100 acres
Alkaline wet/mesic meadow	Spectacular thelypody	FT, SE	Greasewood and wild rye dominated meadows between 3,000-3,500'
Upland Habitats			
Dry Grassland	Burrowing owl	FSOC	Very open grasslands with short stature vegetation
	Ferruginous hawk	FSOC	Avoids narrow canyons, forests
Low elevation, dry	Wallowa ricegrass	FSOC	Dry sandberg bluegrass grasslands
grassland or desert	Small footed myotis	FSOC	Desert and semi-arid habitats, not forested
	Pallid bat	FSOC	Desert and open grasslands
	Fringed myotis	FSOC	Desert and open grasslands
Sagebrush steppe	Cronquist's stickseed	FSOC, SE	Sandy soils with big sagebrush and Indian ricegrass, only in Vale area
	Cusick's lupine	FSOC, SE	Loose, rocky slopes in sparsely vegetated sagebrush and juniper habitat; only in Burnt River drainage
	Snake River goldenweed	FSOC, SE	Dry, rolling hills with open, calcareous soil, near Huntington
	Biennial stanleya	FSOC	Barren to sparsely vegetated clays

Combined Vegetation and TES assesment Final Report May 2009

ECW-37

37

# Mason Dam Hydroelectric Project FERC No. P-12686

Table 4-2. Continued			
General Habitat	<b>Potential TES Species</b>	<b>Species Status</b>	Specific habitat features
Sagebrush steppe	Northern sagebrush lizard	FSOC	Open sagebrush and mountain shrub on sandy soil
	Preble's shrew	FSOC	Semi-arid shrub-grass associations
	Pygmy rabbit	FSOC	Dense sagebrush stands in deep, loose soils
	Greater sage grouse	FSOC	Dependent on sagebrush
Dense, brushy habitats	Mountain quail	FSOC	Dense shrubs on steep slopes
High elevation forests, meadows or other specialized habitats	Grape-ferns and moonworts (5 species)	FSOC/SC	Mixed forb and grass openings within mesic coniferous forest generally between 5,000 to 6,000 ft; full sun to partial shade from canopy or understory; associated with spruce, lodgepole pine, western red cedar
	Red-fruited desert parsley	FSOC, SE	Steep slopes above 8,000'
	Olive-sided flycatcher	FSOC	Hi elevation coniferous forest with adundant standing, dead trees
	California wolverine	FSOC, ST	Subalpine forest and alpine meadows and fell fields
<sup>1</sup> FE=Federal Endangered, FT=Federal Threatened, FC=Federal Candidate fo SE=State Endangered, ST=State Threatened, SC=State Candidate for listing	<sup>2</sup> ederal Threatened, FC=Federa e Threatened, SC=State Candi	ll Candidate for listin date for listing	<sup>1</sup> FE=Federal Endangered, FT=Federal Threatened, FC=Federal Candidate for listing; FSOC=Federal Species of Concern SE=State Endangered, ST=State Threatened, SC=State Candidate for listing

38

# 4.1.2 Summary of Federal/State-Listed Species Pre-Field Screening

Of the 44 Federal or State listed or candidate species, or Federal species of concern with the potential to occur in Baker County:

- Existing data will be used to assess impacts to two species (bald eagle and bull trout).
- Potential impacts to the gray wolf will be based on an assessment of impacts to ungulate prey populations.
- Based on the preliminary habitat assessment, only three other listed or candidate species: the Columbia spotted frog, clustered lady's slipper and semaphore grass have potential habitat in the Mason Dam study area, with the likelihood of the two plant species occurring being relatively low.
- There are an additional 13 federal species of concern that could occur in the mid-elevation wetlands and forested habitats in the project area (see Table 4-1). Additional surveys and/or habitat evaluations were conducted for these species.

# 4.2 Forest Service Sensitive Species

# 4.2.1 **Pre-Field Screening**

As noted in Section 2.1.2, in July 2008 the FS provided a list of sensitive fish, wildlife and vascular plant species that could occur in the Mason Dam vicinity. However, the potential invertebrates and non-vascular species that could occur on the Wallowa-Whitman National Forest were not prescreened. More detailed pre-field screenings were conducted for species within these two taxon than the other species. As a result, the pre-field screening results are listed separately for invertebrates, non-vascular plant species, and fish, wildlife and vascular plants.

Data used for the screening includes data developed for ICBEMP (Quigley and Arbelbide 1997), Powder River Subbasin Plan (2004) and Natureserve (2007 and 2008), as well as other specific literature cited below.

#### 4.2.1.1 Invertebrates

Table 4-3 lists four aquatic mollusks and two terrestrial snails that could occur on the Wallowa-Whitman National Forest. The aquatic mollusks are primarily species of cold, medium to large rivers that lack major changes in water levels or are seasonally dewatered (Nadeau et al. 2005). These species typically require backwaters or other high flow refugia which are absent in the Powder River study area. These species also generally require fine substrates in which to burrow.

The only sensitive aquatic mollusk with any potential to occur in the Powder River is the western ridged mussel, but its occurrence is unlikely because of the lack of high flow refugia. However, a

survey was conducted for the mussel and to evaluate the aquatic habitat potential for mollusks in general.

There is no habitat for the sensitive aquatic mollusks in the unnamed tributary.

The sensitive terrestrial snails occur in moist Douglas fir and spruce forests at higher elevations than the project study area. These species have no potential habitat in the study area.

# 4.2.1.2 Non-Vascular Plants

Pre-field screening for the non-vascular plants relied on the results from an intensive survey of the moss, lichen and liverwort flora of the Powder River and adjacent uplands below Mason Dam in 2006 (Stone et al. 2006), Christy and Wagner (2007), McCune and Geiser (1997), Glavich (2007), and review of unpublished species information provided by the FS.

The 2006 non-vascular plant surveys below Mason Dam did not locate any sensitive non-vascular species. This is not unsurprising, as most of the sensitive species are associated with higher elevation sites (above 5,000 feet), montane fens or bogs, calcareous substrates (or a combination of these 3 habitat characteristics), or much lower elevation sites (less than 2,300 feet) (see Table 4-4).

There is no habitat for the sensitive liverworts as they are all species of higher elevation sites. However, liverworts were still searched for during the 2008 surveys.

There is potential habitat for two moss species, *Rhizomnium nudum* and *Schistostega pennata*. Habitat for the former species could occur within the upland forests on rotting logs. Habitat for the *Schistostega pennata*, also known as goblin's gold or luminescent moss, could occur in some microhabitats within the talus/rock slope, or on overturned tree roots in the upland forest.

There is potential habitat for the two sensitive tree bark lichens (*Leptogium burnetiae*, *L. cyanescens*) in the Powder River riparian area and along the unnamed tributary on deciduous trees. The aquatic lichen, *Dermatocarpum meiophyllizum*, is mostly known from above 5,000 feet in elevation, but can occur at lower elevations. There is no habitat for the aquatic lichen in the unnamed tributary. It is not likely to occur in the Powder River, but because there is some potential for occurrence, it was surveyed for.

# 4.2.1.3 Fish, Wildlife and Vascular Plants

*Wetland/Aquatic Dependent Species.* The redband trout is known to occur in the Powder River. The west slope cutthroat trout is a Rocky Mountain species with a disjunct population in the John Day River. It has not been observed in the Powder River watershed. As per the agreed-upon study plan (Baker County [2006], FERC [2007], FERC[2008]), no new surveys for any fish species were conducted in either 2007 or 2008 and the existing data was used to assess impacts to these species.

There are four wetland/aquatic dependent SSSP species that may occur in the project vicinity, but

which do not have the potential to occur in the Mason Dam study area (Table 4-5). These are the bufflehead (winters in Oregon on open water), the short-seeded waterwort and the lowland toothcup (annual mudflats around lakes and reservoirs), and Rafinesque's pondweed (shallow water of ponds and marshes). These species may occur in Phillips Lake or along its shoreline, but Phillips Lake is outside of the Mason Dam study area for all species except the bald eagle.

All other wetland/aquatic SSSP species were considered to have potential habitat in the project study area, as documented in Table 4-5.

*Upland Forest Dependent TES Species.* The many-flowered phlox and the gray moonwort are the only SSSP species with potential habitat within the forested portions of the project study area. Both were evaluated in the subsequent field survey.

**Dry Grassland Dependent TES Species.** As noted in Section 2.0, the grassland within the Mason Dam study area consists of small patches or linear strips of seeded mostly non-native species including crested and intermediate wheatgrass (*Agropyron cristatum*, *A. intermedium*). These habitats occur adjacent to the recreation area parking lot where there is considerable human and domestic dog use, and along the existing transmission line off Black Mountain Road. As a result, those species restricted to either large expanses of grassland or native grassland were identified as species with no potential to occur in the Mason Dam study area. These species include the upland sandpiper, green band mariposa lily and the prairie moonwort.

*Rock/Talus Slope Dependent TES Species.* The rock/talus slope habitat is mostly dry, but there is a small seepy area with aspen shade (see appendix Figure C-8) near the eastern end of the study area. This seep, as well as all other rock outcrops were surveyed for the Steller's rockbrake.

The membrane-leaved monkey flower occurs on moist, forested cliffs within the sagebrush steppe. This habitat does not occur within the Mason Dam study area. However, all seepy areas were surveyed intensively for sensitive species, including monkey flowers.

*Other Species.* Several of the potential SSSP species are restricted to unique habitats such as calcareous substrates (two moonwort species), mesic, early successional habitats (western moonwort) or Great Basin woodlands (broad-tailed hummingbird). There are no such habitats in the Mason Dam study area.

Table 4-3. Forest Service S	Sensitive (SSSP) Invertebra	Table 4-3. Forest Service Sensitive (SSSP) Invertebrate Species with the Potential to Occur in The Mason Dam Vicinity.	Mason Dam Vicinity.
Scientific Name	Common Name	Specific Habitat	Habitat in Study Area?
Aquatic: Open water-riverine	ine		
Fisherola nuttalli	Shortface lanx	Cold, medium to large rivers, more than 150 ft wide (such as the lower John Day, lower	No
Fluminicola fuscus	Columbia pebblesnail	Snake, Deschutes); no large changes in water levels	No
Gonidea angulata	Western ridged mussel	Freshwater creeks and rivers, in shallows, backwaters or other high flow refugia; permanent flow, not seasonally dewatered	Unknown but unlikely
Pristinicola hemphilli	Pristine springsnail	Low elevation, large rivers; known from Lower Snake and Lower Columbia Rivers	No
Terrestrial:Moist Upland Forest	Torest		
Polygyrella polygyrella	Humped coin	Moist Doug fir and spruce forests, known only from extreme Northeast Oregon	No
Pristiloma wascoense	Shiny tightcoil	Moderate to high elevation Doug fir forests, moist shaded cliffs, within moist patches of moss; not known from Oregon	No

42

Table 4-4. Forest Service Sensitive Fish, Wildlife and Vascular Plant Species with the Potential to Occur in The Mason Dam Vicinity.	, Wildlife and Vascular Plant	t Species with the Potential to Occur in	The Mason Dam Vicinity.
Scientific Name/ Habitat Type	Common Name	Specific Habitat	Habitat in Study Area?
OpenWater/Riverine			
$\mathbf{Fish}^{1}$			
Oncorhynchus clarkii lewisii	West slope cutthroat trout	Cool, clear permanent water, substrate with a minimum of fine	No
Oncorhynchus mykiss	Inland redband trout	material, diverse food base from riparian and aquatic sources	Yes
Birds			
Bucephala albeola	Bufflehead	Winters on open water in Oregon	No
Plants			
Potamogeton diversifolius	Rafinesque's Pondweed	Shallow water in ponds, marshes	No
Wetland/Riparian			
Plants			
Carex lasiocarpa var. americana	Slender Sedge	Wetlands, generally organic soils	Yes
Carex retrorsa	Retrorse Sedge	Shaded wetlands	Yes
Cyperus lupulinus ssp. lupulinus	Great Plains Flatsedge	Wetlands	Yes
Eleocharis bolanderi	Bolander's Spikerush	Wet meadow	Yes
Phacelia minutissima	Dwarf phacelia	Seasonal wetland	Yes
Platanthera obtusata	Small northern bog-orchid	Wet meadow, river gravel	Yes

Mason Dam Hydroelectric Project FERC No. P-12686

43

Table 4-4. Continued.			
Scientific Name/ Habitat Type	Common Name	Specific Habitat	Habitat in Study Area?
Trifolium douglasii	Douglas' Clover	Wet meadow	Yes
Elatine brachysperma	Short Seeded Waterwort	Muddy shores, annual mudflat	No
Rotala ramosior	Lowland Toothcup	Annual mudflat	No
Upland Forest			
Phlox multiflora	Many-flowered phlox	rocky places in forests and openings	Yes
Botrychium minganese	Gray moonwort	Variety of habitats	Yes
Grassland			
Birds			
Bartramia longicauda	Upland sandpiper	Extensive, open tracts of short grassland	No
Plants			
Calochortus macrocarpus var maculosa	Green band mariposa lily	Grassland	No
Botrychium campestre	Prairie moonwort	Glacial till, dry prairies and hillsides	No
Rock Slopes/Cliffs/Talus			
Cryptogramma stelleri	Steller's rockbrake	Moist, shaded cliffs	Yes
Mimulus hymenophyllus	Membrane-leaved monkey flower	Moist, forested cliffs within sagebrush steppe	No

44

Table 4-4 Continued.			
Scientific Name/ Habitat Type	<b>Common Name</b>	Specific Habitat	Habitat in Study Area?
Other Habitats			
Birds			
Selasphorus platycercus	Broad-tailed hummingbird	Breeds in mountain meadows, open woodland, riparian shrub primarily in the Great Basin and Southwestern US	No
Plants			
Botrychium hesperium	Western moonwort	Open, early successional habitats	No
Botrychium lineare	Slender moonwort	Calcareous substrates in the Lostine River drainage	No
Botrychium lunaria	Moonwort	Calcareous soils, open fields, woodland edges	No
<sup>1</sup> Existing data is used for sensitive fish species in this assessment and no new surveys were conducted;	s in this assessment and no new su	rrveys were conducted;	

45

Peaty soil on damp ledges of rock outcrops and cliffs; high elevation spruce-fir associations High elevation in mountain hemlock and subalpine fir Alpine or subalpine calcareous or ultramific rock outcrops Cool, moist habitats on decaying wood, among boulders, at tree bases; generally considered boreal species		Duruy More
ck outcrops and cliffs; high elevation llock and subalpine fir or ultramific rock outcrops g wood, among boulders, at tree bases; cies		
nlock and subalpine fir or ultramific rock outcrops g wood, among boulders, at tree bases; cies	No	No
or ultramific rock outcrops g wood, among boulders, at tree bases; cies	No	No
g wood, among boulders, at tree bases; cies	No	No
	No	No
Protected overhangs on calcareous outcrops	No	No
	No	No
Damp, shaded sites on organic soil, rotting logs	No	Yes; in
		microhabitats
Wet rocks, rock crevices or intermittent streams above 5,000'	No	No
Dark, damp microsites-cave openings, fallen tree rootballs	No	Yes; in
		microhabitats
vation (below 2,300') streams	No	No
	No	No
,000' on well rotted logs	No	No
	No	No
elevation riparian forests; 5,000-7,000'	No	No
ur in shaded habitats with highly cur above 5,000'	No	Not likely
ccidous trees, but can also occur on	No	Yes
	No	Yes
il lichen.	No	No
ljacent to low elev bogs and fens ous forest above 5 s in fir and higher n not likely to occ mflow; tends to oc and mossy rocks i (below 2,200') so	Rocks in or adjacent to low elevation (below 2,300') streams Dung around bogs and fens Moist coniferous forest above 5,000' on well rotted logs Montane fens Rock outcrops in fir and higher elevation riparian forests; 5,000-7,000' Rock outcrops in fir and higher elevation riparian forests; 5,000-7,000' Montane fens Rock outcrops in fir and higher elevation riparian forests 5,000-7,000' Rock outcrops in fir and higher elevation riparian forests 5,000-7,000' Rock outcrops in fir and higher elevation riparian forests 5,000-7,000' Rock outcrops in fir and higher elevation riparian forests 5,000-7,000' Rock outcrops in fir and higher elevation riparian forests 5,000-7,000' Rock outcrops in fir and higher elevation riparian forests 5,000-7,000' Low elevation (below 2,200') soil lichen.	000

ECW-46 Combined Vegetation and TES assesment Final Report May 2009

# 4.2.2 Summary of Forest Service Sensitive Species Pre-Field Screening

Of the 51 SSSP species with the potential to occur in either the WWNF or the Mason Dam vicinity:

- The only sensitive invertebrate with any potential to occur in the Powder River is the western ridged mussel, and its occurrence is unlikely because of the lack of high flow refugia. However, a survey was conducted for the mussel and to evaluate the aquatic habitat potential for mollusks in general.
- There is potential habitat for two sensitive mosses, two tree bark lichens and one aquatic lichen in selected microhabitats.
- Existing data will be used to assess impacts to the two SSSP fish species.
- There are no additional sensitive wildlife species with potential habitat in the study area, beyond those already being evaluated under the Federal and State ESA lists.
- There are an additional 10 sensitive vascular plant species with potential habitat.

# 4.3 TES Plant Species Phenology

The features required for identification of individual TES plant species vary. However, identification generally requires a flower, inflorescence (group of flowers) or fruit (fruiting body for fern allies). Table 4-6 summarizes the main features required for identification of the vascular plant species in tables 4-1 and 4-4, and for which surveys would be made. The distinguishing features are summarized from technical botanical details into less technical terms. For example, instead of discussing the importance of "intercostal membrane calyx morphology" for the many-flowered phlox identification, the table identifies that a mature flower is necessary for identification. The flowering times are then listed as the period in which surveys must be conducted. Other species, such as the Bolander's spikerush require a fruit for identification and the fruiting times are listed as the necessary survey period.

The listed grasses, sedges and ferns produce reproductive structures in mid summer, with reproductive features recognizable into the fall. The other species have more restricted periods in which they can be identified. Douglas'clover, northern bog-orchid and the clustered lady's slipper flower between June to July. The least phacelia flowers in July. The many-flowered phlox flowers between June to August, and the gray moonwort is identifiable between July and August.

In any given year, plant phenology can vary according to weather conditions. The timing of plant emergence and flowering in 2008 was generally two weeks later than usual. As a result, the 2008 phenology of species with restricted survey periods (e.g., gray moonwort, Douglas' clover) was verified by visiting known populations. This step ensured that surveys were conducted at the appropriate time for the 2008 conditions. The July 2008 surveys were conducted at a time when all of the target species would have been recognizable.

Table 4-6. Structural Characteristics FCharacteristics Can Be Best Observed.	eristics Required to Identify the bserved.	Table 4-6. Structural Characteristics Required to Identify the Target TES Vascular Plants and the Months in which These Characteristics Can Be Best Observed.	d the Months in which These
Scientific Name	Common Name	Key Features Required for Identification	Survey Months
Botrychium minganese	Gray moonwort	Pinnae (fern leaf parts) morphology, spore-bearing structures	July-August
Cryptogramma stelleri	Steller's rockbrake	Spore case (sori) distribution on fronds (fern leaves), rhizome morphology	June-October
Carex lasiocarpa var. americana	Slender sedge	Pistillate (female) spikes	late June-September
Carex retrorsa	Retrorse sedge	Pistillate (female) spikes	July-October
Cyperus lupulinus ssp. lupulinus	Great Plains flatsedge	Pistillate (female) spikes, rhizome morphology	July-October
Cypripedium fasciculatum	Clustered lady's slipper	Leaf arrangement on stem, floral structure	June-July
Eleocharis bolanderi	Bolander's spikerush	Flower bracts, fruit	June-August
Phacelia minutissima	Least phacelia	Inflorescence and floral structures	July
Phlox multiflora	Many-flowered phlox	Floral structure	June-August
Platanthera obtusata	Small northern bog-orchid	Leaf arrangement on stem, floral structure	June-July
Pleuropogon= Lophochlaena oreganus	Oregon semaphore grass	Leaf characteristics, spikelet (grass flower) structure	Flowers late June-late July, fruit retained until fall
Trifolium douglasii	Douglas' clover	Leaflet #, floral structure	June-July

48

# Mason Dam Hydroelectric Project FERC No. P-12686

# 4.4 Field Survey Results

More than 200 vascular plant species were observed during the combined October 2007 and July 2008 surveys (see Appendix D). No listed or sensitive plant species were observed. However, species within the same genus as the sensitive species were often observed. For example, three species of clover (*Trifolium repens, wormskjoldii, longipes*) were observed, but the sensitive *T. douglasii* was not. There were nine sedge species identified, but none of them were sensitive species. There was a similar pattern for many of the TES/SSSP species. However, there were also genera for which no species were observed (e.g., *Botrychium*).

Thirty wildlife species/sign (22 birds, 7 mammals and 1 fish) were observed during the habitat assessments. There were no raptor nests observed in the study area, although there is an active osprey nest near the study area, on the north side of Highway 7. The only bird nests located within the study area during either survey were a robin and hummingbird nest that were in the planted horticultural trees in the recreation area in 2007. A rock wren was observed with a young brood on the dam face in 2008, indicating nesting in the area. No other bird nests or evidence of nesting were observed in 2008, and the planted trees have since been removed.

The non-vascular species surveys were targeted surveys. Although there were 11 lichens, and a number of moss species/genera identified in key microhabitats, none of these were sensitive species (see Appendix D). No liverworts were observed in the study area, but the common *Marchantia polymorpha* was observed upstream of the study area along the unnamed tributary.

The invertebrate surveys were also targeted surveys. There were no sensitive mussels observed and the instream habitat assessment verified the lack of suitable refugia. The cryptochian caddisfly was not observed. There is potential, but unoccupied habitat for the species in portions of the unnamed tributary.

Details of the surveys are discussed below by habitat type.

# 4.4.1 Wetland/Aquatic Dependent TES Species

# 4.4.1.1 Detailed Habitat Description

*Powder River Wetland/Aquatic Habitats.* Wetlands occur along the Powder River downstream of Mason Dam. There are approximately 850 feet of the Powder River included in the project study area. At the time of the October 2007 survey, the wetted channel averaged 30 feet in width, bordered by 10 to 15 feet of bare cobble on each side of the channel. This zone of fluctuation was bordered on the upslope side by a narrow vegetated riparian zone that averaged 10 feet in width<sup>4</sup>. Conversely, during the July 2008 surveys, the channel width extended 50 to 60 feet, with portions of the vegetated riparian zone under water. Between midsummer and fall, 2008, the stream water

<sup>&</sup>lt;sup>4</sup>Distances and acres were field estimated; see Section 6.0 for habitat details.

surface level decreased by approximately 3.5 feet (1.53 at the gage which is at a wider, shallower river section). In contrast, the water level in the Powder River above Phillips Lake changed 0.13 feet during the same time period.

The stream bed substrate is large cobble with scattered boulders. There is little to no sediment accumulation within the active channel. Exceptions occur along the downstream sides of boulders where up to an inch of sediment deposition (mostly sand) can be found. There are aquatic vascular plant/algal beds within the portion of the channel containing permanent pools. These beds are dominated by water buttercup (*Ranunculus aquatilis*) along with green algae, blue green algae and aquatic mosses.

Between the dam base and the end of the stilling basin (a distance of approximately 150 feet), the adjacent upland is sparsely vegetated and dominated by weedy upland species such as teasel (*Dipsacus fullanum*), mullein (*Verbascum thapsus*), hounds' tongue (*Cynoglossum officinale*) and crested wheatgrass. The river channel here is unshaded.

Below the first rock weir placed by the FS at the end of the stilling basin, the riparian zone is vegetated. Between the rock weir and the recreation area foot bridge (approximately 360 feet, or 510 feet from the base of the dam), the habitat is dominated by bentgrasses and sedges (*Carex* spp), with shrub cover provided by red osier dogwood (*Cornus stolonifera*) and willow (*Salix* spp.) clumps, and some canopy cover by cottonwoods (*Populus trichocarpa*). The zone of lateral fluctuation slowly narrows in a downstream direction so that it is less than 10 feet below the foot bridge. Here, the riparian zone changes to a shrub community dominated by dogwood and alder (*Alnus incana*). Shrub cover is higher (30%) with shade also provided by scattered mature cottonwoods and large alders (25%) and by ponderosa pines on the upland terrace south of the river (another 20% cover). However, the wetland riparian habitat remains restricted in width. Soils are very cobbly both within the zone of fluctuation and the vegetated riparian area. There is no litter accumulation and very little soil development.

The few pines and cottonwoods within the riparian zone range from 10 to 15 inches dbh. There are three standing dead trees (snags).

*Unnamed Tributary Wetland/Aquatic Habitats.* Riparian wetlands also occur along a small unnamed stream just east of Black Mountain Road, crossing under the road near Mason Dam to enter Phillips Lake (see Section 6.0 for further information and Appendix A for vegetation maps). The unnamed tributary is a spring-fed stream with a narrow channel ranging from 1 to 3 feet wide and 1 foot deep. The water depth in the channel ranged in depth from 0 to 6 inches at the time of the fall 2007 surveys, with portions of the channel dry. The channel contained flow throughout the growing season in 2008 in the upper segment, but dried during the fall in the lower, steeper segment. Besides spring support, the tributary streamflow is likely also supplemented by snowmelt and other runoff, as the floodplain is 6 to 12 inches above the fall water level. The channel is mostly underlain by a gravel bed, with 0 to 2 inches of fines on top of the gravel. Deeper soils occur at one of the tributary spring heads, approximately 300 feet upstream of the study area.

The entire riparian area, including the channel, ranges from 10 to 30 (50) feet wide and is dominated by riparian shrubs. Dominant shrub species include alder, red-osier dogwood and a mix of currants (*Ribes cereum, R. aureum, R. hudsonianum*, and *R. lacustre*). Shrubs provide 50 to 60 percent cover and are additionally shaded by the adjacent forest (50% cover) in most of the study area. The exception is under the existing power line where the cover is reduced to a total of 30 to 40 percent. Herbaceous species provide much less cover (30%) and are dominated by bentgrasses and blue wild rye (*Elymus glaucus*). There is a narrow, discontinuous strip of mesic ponderosa pine-snowberry habitat east of the riparian area before a strong slope break to the drier forest.

There is one clump of large aspen within the riparian habitat, but no other trees.

#### 4.4.1.2 Federal/State Listed Species Assessment

*Bald Eagle.* The bald eagle was observed flying over Phillips Lake during the surveys and it is known to nest and winter there. Suitable habitat exists throughout the BEMA as depicted in Appendix A, Figures 3a and 3b (see Section 3.2.2 for additional details).

*Spotted frog.* No spotted frogs were observed in the October 2007 field surveys, which is not unsurprising as the frogs were likely already in hibernation. Therefore, the wetlands in the study area were evaluated for the potential as spotted frog habitat based on the criteria listed below. The 2007 assessment was re-evaluated during the July 2008 field surveys.

- Provides semi-permanent or permanent shallow water with a relatively constant water level
- Known to lack, or likely lack frog or fish predators
- Provides cover (wetland or upland, or dense litter)

OR

• Within a potential travel route to or from the above habitat

#### OR

• Able to provide hibernating habitat (deep silt or muck substrate, undercut streambank, or spring head)

None of the riparian wetlands along the Powder River within the study area meet any of the above criteria. The wetlands directly border the Powder River, which does have fish predators. The wetlands also are subject to substantial water level fluctuation during the frog's active season. Herbaceous or other low-to-the ground cover (such as litter) necessary for thermal and other protection is minimal. There are no adjacent wetlands meeting the above criteria, so the riparian corridor does not function as a regular travel corridor. There is no hibernating habitat as there is no deep substrate, or cut streambanks with overhanging cover to provide protection from freezing. The Powder River riparian area near the eastern end of the recreation area contains wetlands that are both isolated from the fish predators and water level fluctuations in the river and with dense cover and litter. This area is well outside the Mason Dam study area (approximately one mile) and thus was not evaluated for the species other than a quick visual comparison of this potentially suitable spotted

frog habitat to the habitat within the study area.

The wetlands along the unnamed tributary lack fish predators, and provide much greater cover than the Powder River wetlands. The tributary is spring-fed, but also subject to seasonal water level fluctuations of 6 to 12 inches. As a result of the seasonal flooding, there is little to no litter accumulation and not much sediment deposition. Riparian soils are shallow to cobble.

The tributary spring head approximately 350 feet upstream of the study area contains deep soils with small areas of permanent water. This spring is outside of the study area and was not investigated in detail, but does contain some suitable spotted frog habitat elements. However, the actual use by the frog is likely limited by substantial horse trampling associated with the adjacent dispersed campsite.

According to Bull (2005), spotted frog use of streams and creeks is rare (less than 2% of the breeding sites) and restricted to slow moving creeks. The relatively high water level fluctuations limit the tributary as potential breeding habitat with hibernating habitat limited by lack of deep soils or other substrate to protect against freezing. The upstream spring might provide spotted frog habitat if protected but in its current condition does not. As a result, there are no known suitable habitats within at least 0.2 miles limiting the stream's value as a regular travel corridor.

*Cryptochian Caddisfly*. The cryptochian caddisfly is not known to occur in low gradient or lower order streams such as the Powder River, and both the large cobble/boulder substrate and lack of small branches and bark within the channel limit its suitability as cryptochia habitat.

The unnamed tributary contains a suitable gravel substrate and is heavily shaded along most of its length by a combination of riparian shrub and adjacent forest canopy. The exception is where the stream passes under the existing transmission line and total canopy cover is substantially decreased to 30 percent. Overall, there is an average of 160 pieces of small wood and bark/100 meters of stream length, with the degree of small wood in contact with the water surface variable. The other stream characteristics (width, depth and water regime) are within the range of appropriate habitat parameters.

In spite of detailed surveys for the species, the cryptochia was not observed. There were abundant stone case-building caddisflies in the small stream (identified as silverstreak caddisfly, *Hesperophylax designatus*, see Appendix C, Figure 5), but no caddisflies that build cases out of small transverse pieces of wood, a unique characteristic of the genus (Betts and Wisseman 1995).

The unnamed tributary could provide habitat for the cryptochian caddisfly, but it was not found there during detailed surveys for the species. Based on stream characteristics, the potential for future colonization within the unnamed tributary was rated as high, medium or low as follows:

• Study area upstream of transmission line (100 feet): Abundant small wood, almost all in contact with the stream. Appropriate substrate and shade. Colonization potential affected by heavy adjacent dispersed camping use and associated stream trampling. Habitat Rating:

Low to Moderate Potential.

- Study area within transmission right-of-way(100 feet): Abundant small wood, almost all in contact with the stream. Appropriate substrate. Shade not adequate. Colonization potential affected by some adjacent dispersed camping use. Habitat Rating: Low Potential.
- Study area from transmission line to slope break: (547 feet): Abundant small wood, almost all in contact with the stream. Appropriate substrate and shade. Minimal human disturbance. Habitat Rating: High Potential.
- Study area from slope break to Mason Dam Road: (568 feet): Abundant small wood, approximately 50 percent in contact with the stream. Appropriate substrate and shade. Habitat Rating: Moderate Potential.

**TES plants**. The Oregon semaphore grass was not observed in the herbaceous wetlands bordering the Powder River in either 2007 or 2008. The lack of the state-threatened species was not unsurprising as the herbaceous wetland occurs in an area of relatively high stream power, subject to much water level fluctuation and floodplain scouring during the irrigation season. This wetland habitat is not similar to the backwater or sluggish water, depressional type wetland required by the semaphore grass.

**TES Birds**. The willow flycatcher and yellow-breasted chat are both species that occur in riparian shrub thickets dominated by willow, alder or other deciduous shrubs. Key habitat features include both a dense shrub layer and a lack of tree cover. The riparian shrub wetlands along the Powder River within the Mason Dam study area do not provide suitable habitat for these two species as the riparian shrubs are limited in width (10 foot strip). Additionally, the adjacent tree cover likely provides too much shade. The Powder River riparian area near the eastern end of the recreation area widens considerably with much higher shrub cover and a corresponding decrease in overhanging tree cover and may provide habitat for the willow flycatcher (although it has not been observed there; see Appendix G). This area is well outside the Mason Dam study area (approximately one mile) and thus was not evaluated for the species other than a quick visual comparison of this more well-developed riparian shrub habitat to the habitat within the study area.

The riparian shrub wetlands along the unnamed tributary have higher shrub cover (60%) than in the Powder River study area with a continuous shrub layer and slightly larger area (approximately 0.25 miles in length and from 10 to 30 feet wide). However, this riparian wetland is located within a moderately closed coniferous forest which provides 50 percent canopy cover over the riparian shrubs. This amount of tree cover precludes the unnamed tributary from providing suitable habitat for the willow flycatcher and yellow-breasted chat.

#### 4.4.1.3 Forest Service Sensitive Species

Western Ridged Mussel. The western ridged mussel was not found in the stream surveys.

As described in Section 4.4.1.1, the Powder River bed is dominated by large cobble with scattered boulders. There is little to no sediment deposition within the channel, even behind boulders. Pools within the low flow channel are dominated by beds of aquatic buttercup, aquatic mosses and algae. This habitat is not suitable for mussels in general, but especially the western ridged mussel. This species requires a firm mud to gravel substrate in which it can burrow at least half its length during the active season (approximately  $2\frac{1}{2}$  inches) and into which it can completely burrow during the winter. There is no such substrate within the Powder River study area. Although the species can occur along the edges of macrophyte beds, it does not grow within them. Additionally, the western ridged mussel requires relatively constant river flow with no abrupt changes such as a change of 3.5 feet from mid-summer to fall. The species also requires high flow refugia, such as backwaters where shear stresses are lower, minimizing chances of displacement. There are no such refugia in the study area. As a result, the Powder River does not provide habitat for the western ridged mussel.

#### Sensitive Lichens

**Dermatocarpon meiophyllizum.** This aquatic lichen attaches to rocks within stream channels and generally in open habitats. The species was not observed in either the 2006 nonvascular surveys of the Powder River by Stone and Ruchy (2006) or during the 2008 surveys for this project. The common, non-aquatic *Dermatocarpum miniatum* was observed on rocks adjacent to the recreation parking lot.

*Leptogium spp. Leptogium burnetiae* and *L. cyanescens* are tree bark lichens that primarily occur on deciduous trees such as alders, cottonwoods and willows (Stone and Ruchy 2006, McCune and Geiser 1997). The bark of these trees, especially the cottonwoods, contained the common *Melanelia elegantula* but not the rarer *Leptogium* species.

The common *Leptogium lichenoides* was observed on the rocks adjacent to the parking lot along with a number of other relatively common lichen species such as *Phaeophyscia decolor*, *Phaeophyscia sciastra*, *Umbilicaria hyperborea* and *Xanthoria elegans* (see Appendix C, Figure 10).

*Sensitive Plants.* Although there are small herbaceous wetlands adjacent to the Powder River and on the edges of the unnamed tributary, none of the SSSP plant species potentially occurring in wetlands were observed There were nine sedge species and one bulrush (a sedge family member) observed, but none of the species were sensitive sedges and there were no species in the genus *Cyperus* observed. Similarly, there were three clovers observed in the wetlands, but none of them were the sensitive Douglas clover. The upland linear-leaved phacelia was observed, but not the wetland dwarf phacelia.

There were no spikerushes observed in the study area, although several spikerush species were observed during a casual review of the Phillips Lake shoreline (outside of the study area). There were no orchids observed in the study area.

#### 4.4.2 Upland Forest Dependent TES Species

**4.4.2.1 Detailed Habitat Description**. Most of the Mason Dam study area is forested with the forests dominated by a warm-dry ponderosa pine habitat type, but with small areas of mixed coniferous forest and young second-growth. The canopy in all of the ponderosa pine dominated habitats is relatively open, with canopy closure ranging from 30 to 50 percent. Shrub cover varies from 5 to 30 percent. Herbaceous cover is generally high (60 to 80%). Tree sizes are mostly small to medium (10 to 15" dbh), with a few larger trees. The largest trees occur adjacent to the FS picnic area and dispersed camping pull-outs east of Black Mountain Road (i.e., adjacent to recreational facilities). As a result, trees that might otherwise naturally become snags or provide large diameter trees for cavity nesters are typically removed so as to not provide a hazard to recreational users. There are a few snags in the pine forest north of the existing transmission line, but otherwise the study area is mostly devoid of snags.

Approximately 15 percent of forested areas in the study area are dominated by a mixed coniferous forest (ponderosa pine, Douglas fir and larch) with a greater canopy closure (50 to 60%). Although providing higher cover than the adjacent ponderosa pine habitats, there are not a lot of large trees. Trees mostly have a dbh up to 15 inches, and have mostly not self-pruned (i.e., are heavily branched to the base). There are two snags, which also have cavities indicating some woodpecker use. The shrub cover is low (5%) and dominated by young Douglas and grand fir (less than 3.3 feet in height). Herbaceous cover (80%) is dominated by a mix of pinegrass and elk sedge. This forest habitat is also considered warm and dry and is in transition between a ponderosa pine dominated habitat to a Douglas fir dominated habitat.

There is a small area of ponderosa pine second growth north of the transmission line interconnect. There were a few older trees left uncut within the sale unit providing 15 percent canopy cover. There is also one snag, heavily used by cavity-nesting birds. The remainder of the habitat is dominated by young pines, which provide 35 percent cover, combined, in the shrub and sapling layers. Because the regeneration is clumped and not evenly distributed, the cover in these two strata varies from very dense to none. Herbaceous cover is 60 percent and dominated by elk sedge and prairie junegrass.

Snag density within the forested areas ranges from 0 per acre within and adjacent to the FS recreation areas to a high of between 0.5 to 0.7 snags per acre in the forested areas east of Black Mountain Road. For comparison, many snag-dependent species require densities of 5 to 10 snags per acre.

#### 4.4.2.2 Federal/State Listed Species Assessment

#### 4.4.2.2.1 Open Coniferous Forest

Lewis and White-headed woodpeckers. Both Lewis and white-headed woodpeckers occur in open ponderosa pine forest, the dominant habitat type in the Mason Dam study area. However, both woodpecker species require large diameter trees, as well as numerous snags or stumps for nesting. The pine forest in the study area is dominated by trees less than 20 inches dbh. The exception occurs in the FS picnic area and adjacent to dispersed camping spots along Black Mountain Road. Here, trees are larger, with some trees up to 25 (37) inches dbh. However, there are no snags, stumps or trees with cavities in these areas. With different management to create snags or allow dead trees to remain, these areas could provide sensitive woodpecker species habitat. However, this is not feasible due to the liability of maintaining such "hazards" in recreational areas. Such habitat was formed naturally in other portions of the Mason Dam recreational area. The snags providing habitat for the white-headed woodpecker were removed as hazard trees and the species has not been observed in the recreational area since that time.

The remaining pine forest areas consist of lesser diameter trees. The only area with snags occurs north of the existing transmission line in the former Mountain Sale. Here the snags with cavities are small, likely excavated by pygmy nuthatch and not large enough for woodpeckers.

Although superficially providing sensitive woodpecker habitat (i.e., open pine canopy), the pine forests in the study area do not provide other required habitat elements and there is no habitat for the Lewis or white-headed woodpecker in the project area.

<u>Myotis and Bats.</u> The six sensitive bats/myotis species with the potential to occur in forested habitats within Baker County require a mix of elements for foraging and roosting. They are discussed separately in Section 4.3.4.

**Gray Wolf.** There are no known wolf occurrences in the vicinity of Mason Dam, with the nearest known occurrences being near the Eagle Cap Wilderness and northern Union County. According to ODFW (2007), all of the Blue Mountains could provide suitable habitat. The wolf can occur in a number of different habitat types, with the Oregon occurrences all in forested habitats.

The Mason Dam area provides suitable forested habitats with an abundance of deer prey, along with secondary prey such as beavers, ravens, eagles and fish. As such, the wolf could enter the Mason Dam area and occupy it in the future.

#### 4.4.2.2.2 Mixed Coniferous Forest

**Northern Goshawk.** The northern goshawk requires large tracts of mature or old-growth conifers with canopy closure between 65 to 95 percent. The mixed coniferous forest is only moderately closed (50 to 60%) with a high ground cover (80%). Trees are relatively small ( $\bar{x}=13.7$ " dbh) indicating a mid, not a late seral successional stage. There is no goshawk habitat within the Mason Dam study area.

**TES Plants**. The mixed coniferous forest was considered relatively low potential habitat for the clustered lady's slipper, with no habitat in the open ponderosa pine forest, and the field survey confirmed this. Although Douglas fir occurs in the mixed forest canopy and is dominating the new tree regeneration, the late seral stage associated with the lady's slipper does not occur. The lady's slipper phenology is such that key distinguishing features (fruits, leaf remnants) would have been visible even during the October 2007 surveys, or in flower during the July 2008 surveys. The species was not observed.

<u>Myotis and Bats.</u> The six sensitive bats/myotis species with the potential to occur in forested habitats within Baker County require a mix of elements for foraging and roosting. They are discussed separately in Section 4.3.4.

**<u>Gray Wolf.</u>** The gray wolf is discussed above in Section 4.3.2.2.1.

# 4.4.2.2.3 Regenerating Forest

<u>Yellow-Breasted Chat</u>. The yellow-breasted chat is a very secretive bird that can occur in young second-growth, as long as the new forest growth is very dense. The cover in the regenerating forest south of the existing transmission line is clumped, and does not provide the dense shrub cover required by this species. There is no habitat for the yellow-breasted chat in the Mason Dam study area.

**<u>Gray wolf.</u>** The gray wolf is discussed above in Section 4.3.2.2.1.

# 4.4.2.3 Forest Service Sensitive Species

**Sensitive Mosses and Lichens**. The sensitive mosses (*Rhizomnium nudum*, *Schistostega pennata*) and lichens (*Leptogium burnetiae*, *L. cyanescens*) that occur within forested areas occur in damp sites, such as fallen tree root balls, damp rotting logs, and damp organic soil. There were no areas of damp organic soil in the study area, although the seep at the head of unnamed tributary (outside of the study area) appears to have some organic matter accumulation. There were also no fallen trees with uprooted root balls. In general, downed trees and logs were relatively rare in the study area. The nonvascular flora on the fallen logs and also on the adjacent conifers was dominated by the lichens *Bryoria* spp., *Letharia vulpina* and *Nodobryoria abbreviata*. The sensitive *Leptogium* species were not observed. Mosses were less abundant but included species in common genera such as *Dicranum* and *Pohlia*. The sensitive mosses (*Rhizomnium nudum*, *Schistostega pennata*) were not observed.

<u>Sensitive Plants</u>. The forested area was searched in detail for grape-fern and moonwort species (*Botrychium* spp.), with an emphasis on particular microsites in which *Botrychium* species often occur, such as edges of riparian areas where soils are moist but not wet, and moist tree bases. No *Botrychium* species were observed during the July 2008 surveys, which were conducted at a time

in which they would have been visible<sup>5</sup>.

The common *Phlox pulvinata* was observed in the surveys, but the rare *Phlox multiflora* was not.

# 4.4.3. Rock/Talus Slope Dependent TES Species

**4.4.3.1 Detailed Habitat Description**. The rock/talus slope habitat occurs along a steep slope east of the Mason Dan spillway, and between the FS recreation area parking lot and Black Mountain Road. The area is mostly open with a mix of grasses providing 20 percent ground cover with 10 to 15 percent cover provided by scattered ponderosa pines and a small clump of aspen at the slope base. The pines mostly occur on the upper slope near Black Mountain Road. Tree dbh generally ranges between 7 and 15 inches, with a few larger pines. There are no trees with noticeable cavities, but there is one snag mid-slope and two snags at the slope top. The snags at the slope top provide an overview of the lake and were used consistently by red-tailed hawk during the October field surveys. Shrub cover consists of scattered clumps of bitterbrush (*Purshia tridentata*), rabbitbrush and serviceberry (*Amelanchier alnifolia*).

There are two rock outcrops on the slope that have some small fissures and openings. There was no sign of bat use (guano) around the fissures or within the small openings (mostly less than 8" but one up to 18"). There are evident human trails to each of the rock outcrops including the largest opening, with evidence of human and dog disturbance at the entrance. There is a seep emerging at the base of these outcrops (see photographs in Appendix C) and portions of the rocks at the base of the outcrop are moist.

**4.4.3.2 Federal/State Listed Species Assessment** There are no TES species evaluated in this assessment that use rock outcrops exclusively for habitat. However, the six sensitive bats/myotis species with the potential to occur in forested habitats within Baker County could use the rock outcrops in combination with other habitat elements for roosting and foraging. These species are discussed together in Section 4.4.4.

# 4.4.3.3 Forest Service Sensitive Species

<u>Schistostega pennata</u>. This sensitive moss, also known as goblin's gold or luminescent moss, could occur in the small aspen seep area. The rock outcrops, opening and small fissures within the seep were searched specifically for the luminescent moss, and it was not found. It is likely that the seep emerging below the rocks and not within them results in a drier habitat than the luminescent moss can tolerate as the rock outcrops were shaded, but not particularly damp. This species was not observed in the 2006 moss surveys of the Powder River by Stone and Ruchy (2006) either.

<u>Steller's rockbrake</u>. The rock and talus slope, as well as rocky areas within the forest, were searched for the Stellar's rockbrake. This species was not observed, but the common ferns

<sup>&</sup>lt;sup>5</sup>The *Botrychium* phenology was verified by a visit to a known *Botrychium* site.

# 4.4.4. Bats and Myotis

As noted in Section 3.3.2.1 and Table 3-4, the six sensitive bat and myotis species potentially occurring within the Mason Dam study area are found within coniferous forests, but these species also require a number of different habitat elements (e.g., rock outcrops, dense conifers near water, snags) for maternity, hibernation and daytime roosts. The specific mix of habitat elements varies among species.

Because there was no available bat survey data and the 2007 field assessment for this project occurred after either hibernation was initiated or the species had migrated, habitat was evaluated based on its potential for individual bat/myotis species use. Overall, it is likely that some of the sensitive bat species occur in the vicinity of Mason Dam, but that the habitat within the 40-acre study area has fairly low potential to support sensitive bat species. General limitations include (1) the lack of snags or trees with exfoliating bark for the species that roost in trees, (2) a high level of existing disturbance to small openings within rock outcrops and (3) lack of thermal protection adjacent to rock outcrops. Limitations for each species are discussed below.

The long eared myotis is most common in dense coniferous forests along streams or reservoirs. The forests within the Mason Dam study area are neither particularly dense, nor provide particularly high cover. Cover is highest in the mixed coniferous forest (50 to 60%), and higher density may be achieved within 20 years with natural development of multiple strata. In its current condition, the forest provides low potential long eared myotis habitat.

The long legged myotis and silver haired bat both prefer old growth habitat, but will use younger stands with high snag density. Densities of 8 to 9 snags per acre have been reported from high quality habitat for old-growth dependent bat species (Campbell et al. 1996). As noted by Taylor (1999), the preference for later successional stands reflects not only the greater availability of snags, but also the potential for greater production of bark crevices. Tree species such as Douglas fir and ponderosa pine tend to exfoliate by losing large pieces of bark at a time. Conversely, grand fir bark tends to peel like shingles on a roof providing more accessible crevices for roosting. There is no old growth in the Mason Dam study area, the dominant species is medium diameter ponderosa pine which does not generally produce accessible tree crevices for roosting and the snag density ranges from 0 to less than 1 per acre, much less than the preferred density for these species. As a result, the forested habitat is rated as low potential for long legged myotis and silver haired bat. The silver haired bat has been observed in California Gulch, approximately two miles south of the Mason Dam study area, and it is likely that management of the BEMA for higher densities of snag production and retention along the south shore of Phillips Lake would provide habitat for both the long legged myotis and silver haired bat.

The Yuma myotis occurs in a larger range of forested habitats than the other species, but tends to roost in buildings, caves or rock crevices adjacent to water. There are no such undisturbed habitats in the Mason Dam study area. The juxtaposition of the rock outcrops to Phillips Lake and the

Powder River for insect foraging could provide high quality bat habitat. However, the consistent human use and exploration of the rocks and openings, as well as the lack of adjacent trees for thermal regulation, precludes their use as roosting habitat. There are rock outcrops with crevices and fissures located within the pine forest east of the study area and south of the FS picnic area. This area was not assessed in detail but was noted during the field surveys as an area in which the FS has previously targeted wildlife mitigation and enhancement efforts (see Appendices A and C), as it is close to both Phillips Lake and the Powder River, but is outside of and also not visible from the recreation area. These rock outcrops are less subject to human disturbance and the adjacent forest provides thermal cover.

There is no large or mine tunnel habitat for the western big eared bat in the Mason Dam study area. This species does not use rock crevices, fissures or tree bark for roosts.

These habitats were reviewed again during July 2008 and there were no observations made that warranted a change in the October 2007 assessment.

# 4.4.5 Summary of Survey/Field Assessment Results

# 4.4.5.1 Federal and State-Listed Species

The only wetland/aquatic dependent TES species known to occur in the Mason Dam study area is the bald eagle, which was observed foraging in Phillips Lake and known to nest in the forest adjacent to Phillips Lake. The bull trout is not known to occur in the study area, but does occur in the project vicinity and could expand into Phillips Lake in the future<sup>6</sup>. Impacts are assessed for this potential scenerio. The spotted frog is known from isolated wetlands adjacent to the Phillips Lake south shore and upstream of Phillips Lake. However, the high stream power and water level fluctuations in the Mason Dam study area wetlands limit their potential as spotted frog habitat. Although not included in the Mason Dam study area or field-assessed in this document, the wetlands approximately one mile east of Mason Dam may provide spotted frog habitat.

The Blue Mountain cryptochian caddisfly was not observed during detailed surveys for the species. The unnamed tributary contains a number of appropriate habitat elements for the species, such as a high number of small pieces of wood and appropriate shading. This suggests that the small stream could provide habitat in the future, but it is not currently occupied.

There is no habitat for the willow flycatcher, yellow breasted chat, Lewis woodpecker, white-headed woodpecker or northern goshawk in the Mason Dam study area. There may be potential habitat for the first two bird species in the Powder River riparian area near the eastern end of the recreation area. Here, the valley widens considerably with much higher shrub cover in the wetlands along with a corresponding decrease in overhanging tree cover. This area is well outside the Mason Dam study area (approximately one mile) and was not evaluated for the species, other than a quick visual

<sup>&</sup>lt;sup>6</sup>The bull trout is known to occur in the Powder River upstream of Phillips Lake. ODFW suspects that bull trout could currently occur in Phillips Lake (Fagan 2008).

comparison of this more well-developed riparian shrub habitat to the habitat within the study area. The two woodpecker species are limited by a lack of large diameter trees combined with snags for perching or nesting. The white headed woodpecker does occur in the vicinity in areas with large trees and in which snags are retained. Such areas are outside of the Mason Dam study area.

There are no known wolf occurrences in the vicinity of Mason Dam, with the nearest known occurrences being near the Eagle Cap Wilderness and northern Union County. According to ODFW (2007), all of the Blue Mountains could provide suitable habitat. The wolf can occur in a number of different habitat types. The Oregon occurrences are all in forested habitats. The Mason Dam area provides suitable forested habitats with an abundance of deer prey, along with secondary prey such as beavers, ravens, eagles and fish. As such, the wolf could enter the Mason Dam area and occupy it in the future.

The silver haired bat is known from California Gulch, approximately two miles south of Mason Dam, and it is likely that other sensitive bat species occur in the project vicinity. However, the habitat within the 40-acre Mason Dam study area has fairly low potential to support sensitive bat species. General limitations include (1) the lack of snags or trees with exfoliating bark for the species that roost in trees, (2) a high level of existing disturbance to small openings within rock outcrops and (3) lack of thermal protection adjacent to rock outcrops. It is likely that management of the BEMA for higher quality habitat for both the long legged myotis and silver haired bat than that within the Mason Dam study area. There is also an area east of the study area and south of the FS picnic area that could provide habitat for the Yuma myotis. This area was not assessed in detail but was noted during the field surveys as an area in which the FS has previously targeted wildlife mitigation and enhancement efforts (see Appendices A and C), as it is close to both Phillips Lake and the Powder River, but is outside of and also not visible from the recreation area.

Neither the Oregon semaphore grass nor the clustered lady's slipper were observed and both species would have been identifiable during the field surveys. The five Federal/State-listed grape-fern/moonwort species that occur in the Blue Mountains are known from elevations above 5,000 feet in mesic forest openings. With the exception of the mountain grape-fern, these species require full sun to only partial shade, relatively high soil moisture, and are associated with early successional habitats within the larger forest matrix. There are no such habitats (open, early successional and mesic) within the project area. The mountain grape-fern has been found in a range of light conditions, all above 5,800 feet elevation (more than 1,600 feet above the maximum project elevation). There are a number of FS sensitive moonworts that were also surveyed for, of which the gray moonwort had the highest potential to occur in the study area. However no grapefern-moonwort species at all were observed during the July 2008 surveys.

#### 4.4.5.2 Forest Service Sensitive Species

No Forest Service Sensitive species were observed in the Mason Dam study area during the 2008 surveys.

Table 4-7. Summary of Field Asseswithin the Mason Dam Study Area.	Table 4-7. Summary of Field Assessment Results for Those Federal or State Listed Species with the Potential to Occur within the Mason Dam Study Area.	for Those F	ederal or State Liste	d Species with the P	otential to Occur
General Mason Dam Habitat Type	Potential TES Species	Species Status <sup>1</sup>	Species Observed	Habitat Observed	Nearest Potential or Known Habitat <sup>4</sup>
Wetland/Aquatic Habitat	ıt				
Open Water <sup>2 3</sup> • Riverine • Bedrock/Cobble bed	Spotted Frog	FC	No	No	Potential habitat 1 mile east, Known habitat 2.5-3 miles west and southwest
	Bald eagle	ST	Yes	Yes	Known habitat within sudy area
	Bull trout	FC, ST	N/A	N/A	N/A
	Blue Mt Cryptochia	FSOC	No	Yes, but unoccupied	Potential, but unoccupied habitat within study area; no documented nearby habitat
Riparian Herbaceous Wetland	Oregon Semaphore Grass	ST	No	No	None
Riparian Shrub • Along Powder River and small tributaries	Willow flycatcher	FSOC	No	No	Potential habitat 1 mile east
<ul> <li>Scattered cottonwood or aspen trees</li> <li>Perennial water source</li> </ul>	Yellow breasted chat	FSOC	No	No	Potential habitat (maybe) 1 mile east

Mason Dam Hydroelectric Project FERC No. P-12686

62

Table 4-7. Continued.					
General Mason Dam Habitat Type	Potential TES Species	Species Status <sup>1</sup>	Species Observed	Habitat Observed	Nearest Potential or Known habitat <sup>4</sup>
Upland Forest					
Dry coniferous forest-	Gray wolf	FE, SE	No	Yes <sup>5</sup>	Northern Union County
<ul> <li>Ponderosa pine dominant</li> <li>Less than 50% canopy cover</li> <li>3900 to 4300' elevation,</li> </ul>	Myotis and bats (6 species)	FSOC	No	No	Known habitat 2 miles east, Potential habitat possibly in BEMA and southeast of FS picnic area
various aspects	Lewis woodpecker	FSOC	No	No	Potential habitat possibly in BEMA
	White-headed woodpecker	FSOC	No	No	Potential habitat possibly in BEMA, historical observation 1 mile east
Mixed Coniferous Forest • Mix of pine, Douglas fir	Clustered lady's slipper	FSOC, SC	No	No	None
and larch • 4,200-4,300' elevation	Myotis and bats (6 species)	FSOC	No	No	See above
<ul><li>Northwest slope</li><li>50 to 60% canopy cover</li></ul>	Gray wolf	FE, SE	No	$\mathrm{Yes}^{5}$	See above
	Northern goshawk	FSOC	No	No	None
Regenerating Forest	Yellow breasted chat	FSOC	No	No	Possibly, 1 mile south
	Gray wolf	FE, SE	No	Yes <sup>5</sup>	See above

Mason Dam Hydroelectric Project FERC No. P-12686

63

Table 4-7 Continued.					
General Mason Dam Habitat Type	Potential TES Species	Species Status <sup>1</sup>	Species Observed	Habitat Observed	Nearest Potential or Known habitat <sup>4</sup>
Non-Forested Upland					
Dry Grassland	No Species-see Table 6				
Rock/Talus Slope	Myotis and bats (6species)	FSOC	No	No	See above
<ul> <li><sup>1</sup> FE=Federal Endangered, FT=1 SE=State Endangered, ST=Stal</li> <li><sup>2</sup> Existing data is used in the as</li> <li><sup>3</sup> Bald eagle is known to forage e</li> <li><sup>4</sup> Potential nearby habitat not fie</li> <li><sup>5</sup> Habitat not occupied, but prey</li> </ul>	<sup>1</sup> FE=Federal Endangered, FT=Federal Threatened, FC=Federal Candidate for listing; FSOC=Federal Species of Concern SE=State Endangered, ST=State Threatened, SC=State Candidate for listing; <sup>2</sup> Existing data is used in the assessment for bull trout and no new surveys were conducted; <sup>3</sup> Bald eagle is known to forage over open water, the existing data supplied by the FS is used in this assessment and no new surveys were conducted. <sup>4</sup> Potential nearby habitat not field assessed other than rapid visual review. <sup>5</sup> Habitat not occupied, but prey base is suitable if the species moved into the area in the future	Candidate for ate for listing; w surveys wei a supplied by al review.	listing; FSOC=Federal S <sub>I</sub> e conducted; he FS is used in this asse: ea in the future	pecies of Concern ssment and no new surve	ys were conducted.

Combined Vegetation and TES assesment Final Report May 2009

ECW-64

Table 4-8. Summary of Field Assessmentwithin the Mason Dam Study Area.		or Those Forest Serv	rice Sensitive (SSSP)	Results for Those Forest Service Sensitive (SSSP) Species with the Potential to Occur
General Mason Dam Habitat Type	Potential SSSP Species	Species Observed	Habitat Observed <sup>1</sup>	Nearest Potential or Known habitat
Wetland/Aquatic Habitat	at			
Open Water <sup>2</sup>	Western ridged mussel	No	No	John Day River
<ul><li>Riverine</li><li>Bedrock/Cobble bed</li></ul>	Dermatocarpon meiophyllizum	No	No	Wallowa Mountains
	West slope cutthroat trout	N/A	N/A	N/A
	Inland redband trout	N/A	N/A	N/A
Riparian Herbaceous Wetland	Slender sedge	No	N/A	Wallowa County
	Retrorse sedge	No	N/A	Unknown
	Great Plains flatsedge	No	N/A	Wallowa County
	Bolander's spikerush	No	N/A	Wallowa County
	Dwarf phacelia	No	N/A	Unknown
	Small northern bog-orchid	No	N/A	Unknown
	Douglas' clover	No	N/A	Clover Creek, Union County
<ul><li>Riparian Shrub/Forest</li><li>Along Powder River and small tributaries</li></ul>	Leptogium burnetiae	No	N/A	Unknown
Cottonwood or aspen trees	Leptogium cyanescens	No	N/A	Unknown

Combined Vegetation and TES assesment Final Report May 2009

ECW-65

Table 4-8. Continued.				
General Mason Dam Habitat Type	Potential TES Species	Species Observed	Habitat Observed <sup>1</sup>	Nearest Potential or Known habitat
Upland Forest				
Damp shaded sites, tree	Rhizomnium nudum	No	No	None
rootballs, rotting logs	Schistostega pennata	No	No	None
	Leptogium burnetiae, L. cyanescens	No	No	None
Openings, other habitats	Many-flowered phlox	No	N/A	None
	Gray moonwort	No	N/A	None
Non-Forested Upland				
Dry Grassland	No Species			
Rock/Talus Slope	Schistostega pennata	No	No	None
	Steller's rockbrake	No	N/A	None
$^{1}$ N/A=Gross habitat features observed, such as wet rc $^{2}$ Existing data is used in the assessment for trout and	<sup>1</sup> N/A=Gross habitat features observed, such as wet rocks and wetlands, but species evaluation based on presence during detailed surveys <sup>2</sup> Existing data is used in the assessment for trout and no new surveys were conducted	ocks and wetlands, but species evalua no new surveys were conducted	tion based on presence du	rring detailed surveys

Combined Vegetation and TES assesment Final Report May 2009

# 5.0 TES SPECIES IMPACTS AND MITIGATION MEASURES

#### 5.1 Federal and State-Listed Species

#### 5.1.1 Introduction

There is known or potential habitat for the bald eagle and bull trout in the Mason Dam study area. The gray wolf is not known from the project vicinity. The Mason Dam area could provide suitable habitat for potential future wolf occupation. The Blue Mountain cryptochian caddisfly was not observed during detailed surveys for the species, but the unnamed tributary contains a number of appropriate habitat elements for the species. This suggests that the small stream could provide cryptochia habitat in the future, even though it is not currently occupied. Impacts and mitigation measures are discussed below for these four species.

There is known habitat for the spotted frog upstream of Phillips Lake and adjacent to the FS campgrounds on the South Shore of the lake. These areas are well outside of the project study area and would not be affected by either direct or indirect impacts.

There is no other habitat for TES species in the project area. There may be potential riparian wetland habitat for the spotted frog, willow flycatcher, and possibly yellow breasted chat approximately one mile south of Mason Dam in the easternmost portion of the FS recreation area. The white headed woodpecker has also been observed near this point. This habitat is well outside of the Mason Dam study area. Measures to maintain water quality (especially TDS and turbidity) and flow characteristics, as described in other study plan reports, will protect these habitats from adverse impacts due to the Mason Dam project.<sup>7</sup>

There may be suitable habitat for some bat species southeast of the Mason Dam study area (see Appendix A, Figure 4), and also within the BEMA. Measures to protect the bald eagle from indirect noise impacts should also protect any potential bat use of the BEMA. Enhancement measures are suggested for the potential bat habitat, and to also protect key habitat elements that could provide for other TES species in the future.

# 5.1.2 Bald Eagle

# 5.1.2.1 Impacts

The known bald eagle nesting site is located 2.5 miles from the base of Mason Dam and between 2.4 to 2.6 miles from the transmission line construction. There would not be any direct project

<sup>&</sup>lt;sup>7</sup>Changes in flow characteristics such as the timing, duration, degree of fluctuation and both peak and base flow levels, as well as changes in sediment loads, have been shown to affect habitat for riparian dependent TES species (see for example, Gecy 1999, Gecy and Gecy 2004). However, the County will not be changing the operation of Mason Dam and will be implementing measures to ensure no adverse change in TDS levels as part of the water quality study.

impacts to the nests. Potential impacts to the bald eagle could occur if nesting sites were disrupted by noise or human activity during project construction or operation.

There are no noise studies specific to the Phillips Lake BEMA, so data obtained from other breeding bird-noise studies were reviewed to identify threshold levels of noise at which breeding could be disrupted. Jones and Stokes (2004) modeled the potential responses of nine breeding birds, including the bald eagle, to various levels of highway and associated construction noise. This study identified that noise levels greater than 45 decibels generally had the potential to affect breeding birds, whereas noise levels less than 45 decibels generally did not disrupt breeding. For comparison, 45 decibels is less than the noise level within an average house (50 decibels), but greater than an average library (40 decibels) or rustling leaves (20 decibels) (EPA 1981).

For purposes of this assessment, two measures were used to assess potential impacts to breeding bald eagles (1) the area in which the noise level could exceed 45 decibels and (2) the degree to which activities would be conducted within the 0.25 to 0.5 mile buffer zones recommended for Oregon by Anthony and Isaacs (1989).

The nominal noise levels at 50 feet during construction would be 85 decibels. Noise attenuation with distance was calculated using the methods described in Reagan and Grant (1977). Without any sound barriers, such as the dam face, trees, or landscape irregularities, construction noise would be reduced to a level below 45 decibels 1.2 miles from the source. However, both the adjacent forest and the presence of Mason Dam between the construction zone and the nest site would result in a more rapid noise attenuation rate in portions of the study area. As a result, construction noise at the base of the dam would be attenuated to 45 decibels within 0.3 miles (1,600 feet) and within 0.6 miles (3,200 feet) where there is a continuous stand of trees between the construction area and the nest. Construction noise would extend 1.2 miles only where construction would occur adjacent to areas with a lesser or discontinuous adjacent forest cover. Figure 3b in Appendix A depicts the area in which construction noise could exceed 45 decibels, as well as the area encompassed by the 0.5 mile recommended buffer for Oregon bald eagle nests. There are three noise contours marked, one for each of the three construction noise attenuation areas (below the dam, between the dam and the "Y" with the 1626 FS spur road, and between this junction and the substation). As depicted on Figure 3b, construction noise would be attenuated much more rapidly both below the dam and above the "Y". These areas are also visually buffered from the nest site. The largest extent of impacts would occur from the transmission line between the dam and the "Y" as depicted on Figure 3b.

Construction noise would not be sufficient to disturb the bald eagle nest as the potential noise disturbance zones are still located more than 0.6 to 1.6 miles from the outer edge of the recommended nest buffer and from 1.1 to 2.1 miles from the nest itself. However, noise levels greater than 45 decibels could occur in foraging or mating areas at the eastern end of Phillips Lake.<sup>8</sup>

<sup>&</sup>lt;sup>8</sup>It is important to note that a boat ramp occurs closer to the nest site than the proposed construction and that snowmobiles are allowed throughout the BEMA during winter. There are no reported or known adverse effects of either motor boats or snowmobiles on bald eagle nesting. Typical outboard motor and snowmobile noises are 80 decibels. Depending on the frequency and duration of

Because construction noise would be limited to portions of a 1 to 2 year construction period, and only a small part of the BEMA would be affected by noise, it is not likely that construction would affect the long term provision of alternative bald eagle nest sites.

Hydroelectric turbine noise outside a cement enclosure averages 60 to 62 decibels. During operation, noise levels would not exceed 45 decibels west of Mason Dam and, therefore, there would be no levels greater than 45 decibels within the BEMA. Operational noise could exceed 45 decibels up to 400 feet east of powerhouse, but this area is outside of the BEMA.

## 5.1.2.2 Mitigation

Impacts to bald eagles are limited to potential construction noise disruption of bald eagle foraging or other habitat at the eastern end of Phillips Lake. This would be a temporary displacement with no long term effects. There would be no construction noise impacts on the nest site itself, and no long term effects on the BEMA.

Construction noise impacts could be minimized even further, if necessary, by one or more of the following measures:

- Scheduling construction activities in the most exposed portion of the new transmission line (i.e., between the dam and the 1626 Y) to occur as much as possible between the end of August and December (earlier in summer, if the FS district biologist identifies that the nest has been vacated),
- Restricting construction activities during peak eagle dawn and dusk foraging times,
- Limiting the loudest construction activities during the critical January through March period, as disturbances are most likely to affect bald eagles when they occur in the early portion of the breeding season.

This analysis assumes that no blasting or helicopters will be used. Specifications should be written to ensure that this prohibition is included. The analysis also assumes that a concrete enclosure sufficient to provide a 10 decibel decrease in noise between the turbines and the outside of the enclosure would be constructed. If a different enclosure design is used then additional noise mitigation may need to be provided in the form of earthen berms, sound fences or dense, tall vegetation around the enclosure.

There is a small area of the BEMA west of Black Mountain Road that is mapped as occurring in the project study area. This area needs to be excluded from the area in which direct impacts can occur.

these activities, it is possible that the Mason Dam construction would not exceed ambient motorized recreational noise levels, although changes in the timing and duration of the noise would be important.

Direct impacts in this area are unlikely however as it represents the west slope face of Mason Dam for which there are no planned facilities. Additionally, the indirect area of influence for the bald eagle in future documents needs to be revised to include the entire BEMA.

## 5.1.3 Bull Trout

## 5.1.3.1 Impacts

The bull trout is not known to occur in the study area, but does occur in the project vicinity and could expand into Phillips Lake in the future. The FWS has concluded that the operation and maintenance of Mason Dam by Reclamation was "not likely to adversely affect" the bull trout (FWS 2005c). The County would not change the operation of Mason Dam. However, impacts to this species could occur if it entered Phillips Lake and then was drawn through the hydroelectric turbines.

## 5.1.3.2 Mitigation

One of the Mason Dam project components is to install a fish screen over the currently unscreened intake. This would eliminate the entrainment through the dam that currently occurs, and prevent fish from entering the intake and being killed or injured by turbine blades once the hydroelectric facility is in operation. With proper screen design, there would be little or no impacts to TES or other fish species through entrainment and impingement. This conclusion was previously noted by FERC (2007).

#### 5.1.4 Gray Wolf

#### 5.1.4.1 Impacts

Potential future habitat for the gray wolf could be affected by the project if the primary wolf food base (deer) were impacted. There were abundant deer observations and sign (pellet groups, tracks) throughout and adjacent to the project area. The exception was along the dam face where the powerhouse would be constructed. Construction of the powerhouse would not affect any deer habitat. During construction, human activity and machinery noise would likely displace deer from forested habitats immediately adjacent to the construction. However, this displacement would be temporary and would not affect the long term availability of deer as wolf prey in the future.

#### 5.1.4.2 Mitigation

There would be no impacts to future potential wolf habitat and therefore no mitigation is necessary.

## 5.1.5 Blue Mountain Cryptochian Caddisfly

## 5.1.5.1 Impacts

The unnamed tributary does not contain the cryptochia, but has habitat suitable for colonization in some portions. Impacts to the stream in high potential habitat could affect future colonization opportunities.

## 5.1.5.2 Mitigation

Existing roads would be used for construction access, so that the only impacts to the potential caddisfly habitat would occur with the powerline crossing or sediment input to the stream during construction. These impacts could be minimized by (1) providing standard erosion control measures (e.g, sterile straw bales or wattles) where construction is adjacent to the stream, (2) crossing at the narrowest part of the stream in the low potential habitat under the existing powerline, and (3) minimizing branch or other shade removal from the stream.

#### 5.2 Forest Service Sensitive Species

#### 5.2.1 Introduction

The redband trout is the only Forest Service sensitive species in the Mason Dam study area.

#### 5.2.2. Redband Trout

#### 5.2.2.1 Impacts

The redband trout occurs in both the upper and lower Powder River, and according to ODFW (Fagan 2008), occurs in Phillips Lake. Impacts would be similar to redband trout in or entering Phillips Lake as those described for the bull trout.

Potential impacts to redband trout in the lower Powder River could occur through adverse changes in dissolved gas or TDS concentrations, either during construction or project operation. Potential adverse changes in water quality (turbidity, dissolved gases) are being addressed in a separate study.

#### 5.2.2.1 Mitigation

Any necessary water quality mitigation measures will be developed in the Study Plan 1 Report that is being completed concurrently with this report.

#### 5.3 Enhancement Measures

There are few snags and large trees in the Mason Dam study area, which along with the lower seral stage of the forests, limits appropriate habitat for a number of sensitive wildlife species. As trees grow and the seral stage changes, these areas could provide improved sensitive species habitat. If

construction requires cutting of trees within the right-of-way, it will be important to preserve existing snags, trees with cavities and larger trees. An associated measure would be to protect the existing aspens from cutting or damage during construction. Deciduous trees, especially aspen, are important TES/SSSP species habitat elements.

The most important potential TES habitat occurs downstream of the Mason Dam study area. There are a number of noxious weeds in the Powder River riparian zone and FS recreation area parking lot. It will be important to ensure that the construction Standard Operating Procedures and/or the project weed control plan, being developed for the license application, include measures to prevent any expansion of the existing weeds within the riparian zone that could subsequently spread to the potential TES habitat. If additional enhancement is necessary, a more detailed assessment of the potential TES habitat should be conducted and enhancement measures developed for the wetland/riparian complex near the junction of FS Road 1145 and Highway 7.

Another potential TES enhancement area occurs approximately 400 feet south of the study area at the head of the unnamed tributary. This seep, adjacent wetland and small stream channel could be enhanced to provide TES habitat, with a variety of measures ranging from (1) a provision of barricades and a watering trough to eliminate the current heavy trampling, to (2) the relocation of the existing dispersed camping area to another location. As noted above, it is not likely that the Mason Dam project needs additional enhancement measures. However, if additional measures were necessary, this location would be suitable for potential caddisfly habitat enhancement.

## 6.0 VEGETATION STUDY RESULTS

#### 6.1 Introduction

The eight general habitat types (three wetland/aquatic and five upland habitats) identified for the TES species assessment were classified into 14 plant community types/associations. The wetland habitats were also characterized according to the Cowardin and HGM classifications (Cowardin et al. 1979, Adamus 2001). Table 6-1 provides a correlation among the different classifications for each habitat and community type. Appendix A, Figure 5 contains the vegetation map for the Mason Dam project.

Vegetation types are described separately below by wetland/aquatic habitats (Section 6.2) and upland habitats (Section 6.3). In this assessment, all of the riparian habitats were also wetlands, and all of the wetlands occurred along streams (so were riparian). Therefore, there was no need to distinguish which habitats were "wetlands" and which were "riparian".

## 6.2 Wetland and Aquatic Habitats

## 6.2.1 Open Water

Open water is defined as an area with a depth greater than 3.3 feet (1 meter)(Cowardin et al. 1979). Open water habitat occurs within the Powder River, where water depths generally exceed 1 meter during the growing season. There is no FS community type classification for open water or withinchannel riverine habitats. Neither is there an HGM class, as both of these classification systems apply only to vegetated habitats. The Cowardin classification, as identified on the NWI map is R3UB1H: upper riverine, unconsolidated cobble bottom, permanently flooded. The open water, riverine habitat is characterized by water depths of approximately five feet during the growing season, with relatively sudden reductions in the water depth by up to 3.5 feet when the irrigation flows cease (see Appendix C, Figures C-1 and C-2).

The stream bed substrate is large cobble with scattered boulders. There is little to no sediment accumulation within the active channel. Exceptions occur along the downstream sides of boulders where up to an inch of sediment deposition (mostly sand) can be found. There are aquatic vascular plant beds within the portion of the channel containing permanent pools. These beds contain aquatic buttercup (*Ranunculus aquatilis*) along with green algae, blue green algae and aquatic mosses.

There was one large piece of coarse woody debris (CWD) across the channel during the field surveys. Three additional pieces of CWD were added between October and December through beaver activity.

There are 0.78 acres of open water habitat in the study area.

General Mason Dam Acres Data Preliminary Final Community Type	Acres	Data	Preliminary	Final Community Type		Wetland Classification	ion
Habitat Type		Points	Community Type Classification <sup>1</sup>	Classification <sup>2</sup>	Cowardin <sup>3</sup>	HGM Class <sup>4</sup>	HGM Subclass
Powder River							
Open Water <sup>5</sup>	0.78	1	N/A	N/A	R3UB1H	N/A	N/A
Riparian Herbaceous Wetland	0.07	2b-1	AGDI cotton	Undefined, depauperate black cottonwood series; POTR15 series	PEMK on north bank	Riverine Flow Through	Low gradient, sm floodplain
		2b-2		CAAM association	PEMB on south bank	Mix of Riverine Flow Through and Headwater Slope	cliante
Riparian Shrub/Cottonwood	0.52	2a	ALIN2/COST4	POTR15/ALIN2-COST4	PSSK	Riverine Flow Through	Low gradient, sml floodplain channel
Unnamed Tributary							
Riparian Shrub	1.04	3-1 3-2 3-3	ALIN2/COST4	ALIN2/COST4 POTR5/ALIN2-COST4 COST4	PSSC PFO/PSSC PSSC	Riverine Flow Through	Moderate gradient, moderately confined channel
Total Acres	2.41						
$^1$ See EcoWest. 2007. Draft TES Assessment. $^2$ Crowe and Clausnitzer 1997, Pov $^3$ Cowardin et al. 1979 $^4$ Adamus 2001 $^5$ N/A indicates that the classification system has no category for this habitat type	ft TES As Adamus 2 assificatio	sessment. 001 n system h	<sup>2</sup> Crowe and Clausnitz as no category for this	d Clausnitzer 1997, Powell et al. 2007 ory for this habitat type			

ECW-74

74

# Combined Vegetation and TES assesment Final Report May 2009

## 6.2.2 Powder River Riparian

Two wetland community types were identified along the Powder River during the preliminary habitat assessments: herbaceous wetland and alder-dogwood shrub wetland (see Section 4.3.1.1, and Table 6-1). These community types were re-classified to reflect newer information from the FS (e.g., Powell et al. 2007), resulting in a distinction of three riparian wetland community types along the Powder River:

- Shrub/Cottonwood wetland
- Herbaceous wetland: undefined cottonwood series
- Herbaceous wetland: big leaved sedge association

These wetlands are depicted in Appendix C, Figures C-1 through C-3.

#### 6.2.2.1 Shrub/Cottonwood

The shrub/cottonwood habitat along the Powder River is classified as a POTR15/ALIN2-COST4 (black cottonwood/mountain alder-red-osier dogwood) community type. Black cottonwood (*Populus trichocarpa*) provides 5 percent cover, with 20 percent overhanging cover provided by ponderosa pine (*Pinus ponderosa*) rooted outside of the riparian zone. Dominant shrubs include mountain alder (*Alnus incana*, 25 % cover), red-osier dogwood (*Cornus stolonifera*, 15% cover) and peach-leaf willow (*Salix amalygoides*, 7% cover). Creeping bentgrass (*Agrostis stolonifera* var *alba*) is the dominant species in the herbaceous layer, providing 60 percent cover.

The current cottonwood size ranges from 10.5 to 11 inches dbh. There are 3 snags and 4 pieces of large CWD (3 of which were larger cottonwoods downed in 2008 by beaver). Snag and CWD density in 2008 was 0.06 and 0.08 per acre, respectively.

Flow releases from Phillips Lake provide the current hydrologic support for the shrub/cottonwood community. These releases are made according to a schedule set by the BOR and the Baker Valley Irrigation District (BVID). The NWI map for the Blue Canyon quadrangle did not map the vegetated areas adjacent to Powder River, likely because they are too narrow to map at the quadrangle scale (generally 12 to 15 feet each side of the river). However, the classification according to the Cowardin system is PSSK: palustrine scrub-shrub<sup>9</sup>. The "K" is a designation used when the amount and duration of flooding is primarily controlled by artificial means such as dam releases (see Figures C-1 and C-2). According to the HGM Classification, the wetlands are Riverine Flow Through (RFT), low gradient channel, small floodplain.

Because the hydrology for this community is artificially maintained, no seral designation is appropriate.

<sup>&</sup>lt;sup>9</sup>According to the Cowardin system, the cottonwood would need to provide more than 25 percent cover for the habitat to be classified as a forested wetland. This differs from the FS classification in which 5 percent cover with some regeneration is sufficient to classify the habitat as a forested association.

There are 0.52 acres of cottonwood/shrub habitat within the study area.

## 6.2.2.2 Herbaceous Wetland

Herbaceous wetlands occur in three small patches (totaling 0.07 acres) within the Powder River riparian zone. One herbaceous wetland patch occurs along the north bank of the Powder River at the beginning of the vegetated zone below the stilling basin. The wetland is dominated by creeping bentgrass (80% cover), but young black cottonwoods provide 20 percent cover in the shrub layer. There are no trees, snags or CWD in the wetland. This wetland was originally classified as a bentgrass type (AGDI) but is more appropriately classified as an undefined depauperate association within the black cottonwood community type (POTR15 series). Flow releases from Phillips Lake provide the current hydrologic support for the wetland. The Cowardin classification is PEMK: palustrine emergent marsh, hydrology artificially maintained. The HGM class is RFT, low gradient channel, small floodplain. Because the hydrology for this community is artificially maintained, no seral designation is appropriate. However, it is possible that the community could succeed to cottonwood dominance in 20 to 30 years.

The other two herbaceous wetlands occur on the south bank of the Powder River. These wetlands have a mix of hydrologic support. They are supported in part by flow releases from Mason Dam, but also by hillslope seeps. They are much more diverse than the other wetland communities along the Powder River. Ponderosa and lodgepole pines provide 10 to 15 percent overhanging cover, with mountain alder and red-osier dogwood providing 10 to 15 percent cover. Creeping bentgrass remains a dominant (20% cover), but greater cover is provided by water sedge (*Carex aquatilis*, 25%) and big leaved-sedge (*Carex amplifolia*, 25%). Numerous other species occur in these seepy habitats (see Appendix D) including the more showy Lewis' monkey flower (*Mimulus guttaus* var *guttatus*), cow's clover (*Trifolium wormskjoldii*), and Jacob's ladder (*Polemonium occidentale*). These seeps also support a large number of weed species, perhaps because their more gentle slope allows easy human access to the river. Hound's tongue (*Cynoglossum officinale*), creeping thistle (*Cirsium arvense*), and bull thistle (*Cirsium vulgare*) were the most common weed species, with teasel (*Dipsacus fullonum*) establishing in places.

There are no trees, snags or CWD in these two wetland seeps. The seeps were not originally classified separately. The FS classification is a *Carex amplifolia* association (CAAM), which is a stable community type not likely to change or succeed to another community. The Cowardin class is PEMB: palustrine emergent marsh, permanently saturated. The HGM class is Headwater Slope, with some characteristics of an RFT.

# 6.2.3 Tributary Wetlands

Riparian wetlands also occur along a small unnamed stream east of Black Mountain Road that enters Phillips Lake (see Appendix C, Figures C-4 and C-5). The unnamed tributary is spring-fed, with a narrow channel ranging from 1 to 3 feet wide and 1 foot deep. The water depth in the channel ranged in depth from 0 to 6 inches at the time of the fall 2007 surveys, with portions of the channel dry. The channel contained flow throughout the growing season in 2008 in the upper segment, but

dried during the fall in the lower, steeper segment. Besides spring support, the tributary streamflow is likely also supplemented by snowmelt and other runoff, as the floodplain is 6 to 12 inches above the fall water level. The channel bed consists of gravel, with 0 to 2 inches of silt on top of the gravel. Deeper soils occur at one of the tributary spring heads, approximately 300 feet upstream, and outside of the study area.

During the TES surveys for the crytochian caddisfly, the tributary was divided into four segments based on slope, percent shade and degree of disturbance. These distinctions also correspond to changes in vegetation community type, as follows:

- The southern edge of the study area to a point at which the stream changes direction from north to northeast and from a 6 percent grade to 12 percent grade is generally an alder-dogwood community (ALIN2/COST4, undefined association; 0.48 acres), with two inclusions:
  - Within the transmission line right-of-way (0.06 acres), the tall shrub canopy has been removed so that while still the same potential community type, it would be considered an early seral version.
  - There is a small aspen clump along the tributary that is classified as aspen/alderdogwood ( POTR5/ALIN2-COST4) (0.12 acres).
- The study area from the slope break to Black Mountain Road (0.56 acres) is dominated by red-osier dogwood and is classified as COST4.

With the exception of the aspen clump, the community types are classified as PSSC: palustrine shrub-scrub, seasonally flooded according to the Cowardin classification. The aspen clump is a classified as PFO/PSSC: palustrine forested, with shrub-scrub understory, seasonally flooded. According to the HGM classification, all community types are RFT, moderate gradient, moderately confined.

Dominant shrub species in all of the communities include alder, red-osier dogwood and a mix of currants (*Ribes cereum, R. aureum, R. hudsonianum*, and *R. lacustre*). However, the percent dominance of both the shrub and herbaceous layers changes among the community types. Table 6-2 summarizes the differences in dominant species composition among the different community types.

In general, shrubs provide 50 to 60 percent cover and are additionally shaded by the adjacent forest (35 to 50% cover)(see Table 6-2). The exception is under the existing power line where the total tree and shrub cover is reduced to 30 percent. The POTR5/ALIN2-COST4 community (aspen clump) is the only community in which trees are rooted in the riparian habitat. In this 0.12 acre clump, there are 14 aspen stems ranging in size from 2.25 to 24 inches dbh, with an average of 9 inches dbh.

The herbaceous layer in all communities is dominated by creeping bentgrass, with blue wild rye

(*Elymus glaucus*) a subdominant above the slope break and a combination of drooping woodreed (*Cinna latifolia*) and manna grass (*Glyceria elata*) subdominant below the slope break. Large-leaf avens (*Geum macrophyllum*) occurs throughout the riparian area.

The riparian wetlands contain an abundance of small pieces of wood and bark, with CWD limited to the aspen stand (3 pieces) and the lower COST4 community (5 pieces). There is one snag in the entire tributary study area and that occurs in the aspen stand. Overall, there is a density of approximately 1 snag and 7.7 pieces of CWD per acre.

The ALIN2/COST4 and POTR5/ALIN2-COST4 community types are generally stable communities that, according to Crowe and Clausnitzer (1997), may be variants of the ALIN2/COST4-mesic forb community type. Under current conditions, there are no indicators that these communities would change to another type. The exception is within the existing transmission line corridor where alders were cut or broken during the winter of 2007 to 2008 as a result of the high snowpack and/or maintenance activities. In this area, the resultant decrease in canopy cover led to a strong increase in weed species, especially the light-loving Fuller's teasel. The long-term successional status of this small area (0.06 acres) is not clear.

The COST4 community is maintained by high seasonal flows that subsequently decrease during the majority of the growing season. Absent a hydrologic change, the community is stable.

There are a total of 1.04 acres of riparian wetlands along the unnamed tributary, of which 0.48 acres of wetlands are located above the slope break (and within the potential construction area) and 0.56 acres below the slope break (and outside of the construction area).

Table 6-2. Comparison	Table 6-2. Comparison of Dominant Species among the Different Tributary Wetland Community Types.	ng the Different Tributary	Vetland Community Tyl	pes.
Dominant Species		Community Type (% co	Community Type (% cover by dominant species)	
	ALIN2/COST4-canopy intact (DP 3-1, 2007)	ALIN2/COST4-canopy removed (DP3-1, 2008)	POTR5/ALIN2-COST4 (DP3-2)	COST4 (DP3-3)
<b>Overhanging Trees</b>				
Pinus ponderosa	10%	10%	35%	20%
Pseudotsuga menziesii	0	0	0	30%
Trees rooted within community	nunity			
Populus tremuloides	0	0	30%	0
Shrub/Sapling Layer				
Alnus incana	40%	15%	30%	5%
Cornus stolonifera	10%	2%	20%	50%
Ribes spp.	5%	2%	5%	5%
Herbaceous Layer				
Agrostis stolonifera	30%	30%	25%	15%
Cinna latifolia/Glyceria elata	0	0	0	15%
Dipsacus fullonum	not a dominant	15%	not a dominant	0
Elymus glaucus	10%	10%	15%	0
Geum macrophyllum	15%	5%	3%	10%

ECW-79

Mason Dam Hydroelectric Project FERC No. P-12686

79

# Combined Vegetation and TES assesment Final Report May 2009

#### 6.2.4 Functional Assessment

Functional assessments were conducted for the (1) RFT, low gradient Powder River riparian wetlands as a group, (2) wetland seeps along the Powder River, and (3) tributary RFT, moderate gradient wetlands as a group. This is because the HGM methodology recommends wetland assessment by HGM class and subclass. Amphibian habitat assessments were not made using the HGM methodology. Instead this function was rated based on the field assessments for the spotted frog described in Section 4.4, in which no wetlands were identified as providing native amphibian habitat. Table 6-3 provides a comparison of the wetland functional assessments.

#### 6.2.4.1 Powder River RFT Wetlands

The main HGM functions provided by the Powder River RFT wetlands are stabilization of the existing banks, thermo-regulation, some waterbird habit and biodiversity support. There is little to no sediment retention within the channel or the riparian wetlands, however, stabilization of the current streambank is a crucial function. Nutrient recycling functions (phosphorus retention, nitrogen removal) and the related primary production function are low. The season long flow releases and lack of local sediment or biomass retention limit the ability to provide these functions.

The fish habitat rating is based on the degree of shading, presence of permanent water, variety of depth classes and substrate. Aquatic habitat within the study area does not contain a mix of depth classes, or side channels, and there is no spawning gravel. However, the habitat is shaded in parts and the water remains cool right below the dam during the summer. As a result, the habitat is rated as moderate.

Under the Oregon HGM method (Adamus 2001), waterbird habitat includes habitat for those birds typically classified as waterbirds (e.g., herons), waterfowl and passerines (songbirds) that rely on wetland habitats. The Powder River wetlands are used by a number of relatively common passerines (e.g., American dipper) and have some important habitat structural elements. The wetlands lack sufficient size and interspersion for a high ranking. The RFT wetlands approximately 1 mile downstream contain much greater habitat interspersion and would likely rank much higher for waterbird habitat. These wetlands are outside of the study area and were not assessed, per se. Rather they were used as a general reference or comparison to the study area wetland structure and habitat diversity.

Biodiversity support contains a number of elements: high species richness within the wetland, support of rare or sensitive species, or provision of support for a habitat element that is regionally rare or declining. The Powder River RFT wetlands are not particularly diverse, nor do they support TES species. However, they contain a small cottonwood stand and cottonwoods are in decline regionally. As such, these wetlands are rated as moderate for biodiversity support.

Table 6-3.         Comparison of Function	ns among Wetlands in	n the Mason Dar	n Study Area.			
	Rating by Wetland HGM Class					
Function	PR-RFT low gradient	PR-Slope	Trib-RFT moderate gradient			
Water storage and delay	L	L	М			
Sediment stabilization Sediment retention Bank stabilization	L H	L H	M M			
Phosphorus retention	L	М	М			
Nitrogen removal	L	М	L			
Thermo-regulation	Н	Н	Н			
Primary production	L	М	М			
Fish Habitat	М	N/A	N/A			
Amphibian habitat	L	L	L			
Waterbird habitat	М	L	L			
Biodiversity support	М	М	M-H			
L=Low, L=Medium, H=High						

## 6.2.4.1 Powder River Slope Wetlands

The two small Powder River slope wetlands differ from the RFT wetlands, in that they are supported hydrologically both by the river and by groundwater discharge. They are also located outside of the high water level and not subject to scour.

As for the adjacent RFT wetlands, the slope wetlands provide bank stabilization and thermoregulation functions. Nutrient cycling and primary production functions are rated higher in the slope wetlands than the RFT wetlands. Both the greater soil development and lack of scour in the slope wetlands allow soil nutrient retention and adsorption. The deeper soils and dense herbaceous cover also provide substrates for the microbial and invertebrate activity important in nutrient cycling.

There are no fish in the slope wetlands.

Species diversity is relatively high in the slope wetlands and even though they contain no TES species or unique elements, they are rated moderate for biodiversity support.

### 6.2.4.1 Tributary RFT Wetlands

The tributary wetlands are supported by a combination of upstream seasonal spring discharge and snowmelt. Seasonal water level fluctuations in the channel are up to 12 inches, with the floodplain inundated only in the spring. The floodplain is well vegetated with a mix of herbaceous and shrub species. These characteristics are indicative of a moderate potential for water storage during seasonal flooding events, instream sediment stabilization and phosphorus retention. Although these characteristics can also promote nitrogen removal, the dominance of the nitrogen-fixing alder suggests that more nitrogen may be exported from, than removed within, the wetland.

Primary production represents a combination of the wetlands' ability to both produce a high amount of leaf or other exportable biomass, and also provide the nutrients in a form readily used by aquatic biota. The dominant species within the tributary wetlands (e.g., alder, creeping bentgrass) are not known for very high biomass productivity, but alder provides a high quality leaf litter (see for example, Wipfli and Gregovich 2002). Additionally, the abundance of common caddisflies and other macroinvertebrates known to shred or process leaf litter results in a moderate rating for primary production.

There are no fish in the tributary.

Species diversity varies within the wetland, with the highest diversity below the slope break (outside the direct construction area). There are no TES species in the wetlands, but portions contain moderate to high potential habitat for the crytochian caddisfly. There is also a small aspen stand within the wetland. Aspen is in decline within the Blue Mountain area. Overall, the tributary wetlands are rated moderate to high for biodiversity support.

#### 6.2.5 Wetland and Aquatic Habitat Summary

There are 0.78 acres of open water and 0.59 acres of riparian wetlands along the Powder River in the project study area. There are an additional 1.04 acres of riparian wetlands associated with a small tributary to Phillips Lake. Overall, there are 1.63 acres of riparian wetland and 0.78 acres of aquatic habitats within the Mason Dam project study area (total of 2.41 acres).

Wetland, aquatic and riparian habitats are considered unique habitat elements by the FS. Additional emphasis is placed on those areas with seeps or springs, cottonwoods or aspen, all of which occur in small areas of the riparian wetland habitats

#### 6.3 Upland Habitats

There are five general upland habitats and eight plant community types. Table 6-4 provides a correlation among the different classifications for each habitat and community type.

Table 6-4. Summary of V	<sup>7</sup> egetation Clas	sification Inform	6-4. Summary of Vegetation Classification Information for Upland Habitats.	
General Mason Dam Habitat Type	Acres	Data Points	Preliminary Community Type Classification <sup>1</sup>	Final Community Type Classification <sup>2</sup>
Forested Upland				
Dry coniferous forest- open, Ponderosa pine dominant	22.25	7a-1, 7a-2 7b 7c	PIPO/SYAL PIPO/CARU PIPO/CAGE	PIPO/SYAL PIPO/CARU PIPO/CAGE
Regenerating Forest	4.86	7d	Not classified	PIPO/CAGE, early seeral
Mixed Coniferous Forest	7.52	8	PSME/CAGE2 or PIPO/CAGE2	PSME/CAGE2
Non-Forested Upland				
Dry Grassland	4.14	4a 4b	Not classified	Non-native ruderal grassland ARTRV-PUTR2/FEID.
Rock/Talus Slope	5.93	5	Not classified	Undefined, depauperate ponderosa pine series
Bare <sup>3</sup>	7.33	9	None	None
Total Acres	52.03			
<sup>1</sup> See EcoWest. 2007. Draft TES Assessment. <sup>2</sup> Johnson and Clausnitze <sup>2</sup> Parking lots, roads, existing dam and facilities, $\leq$ 5% vegetative cover	TES Assessmer g dam and facil	it. <sup>2</sup> Johnson and ities, ≤5% vegetat	<sup>1</sup> See EcoWest. 2007. Draft TES Assessment. <sup>2</sup> Johnson and Clausnitzer 1992, Powell et al. 2007 <sup>2</sup> Parking lots, roads, existing dam and facilities, $\leq 5\%$ vegetative cover	2007

ECW-83

83

## 6.3.1 Upland Forest

#### 6.3.1.1 Dry Coniferous Ponderosa Pine Forest

As noted in Section 4.1, most of the Mason Dam study area consists of forests dominated by ponderosa pine. The majority of the forested areas have a relatively open canopy ( $\leq$ 50%) and can be characterized as "warm, dry forest" according to the FS classification system (Powell et al. 2007). There are three Ponderosa Pine plant associations and two seral stages within the study area. Each plant association-seral stage is discussed separately below. Table 6-5 provides a comparison of the key characteristics among the different ponderosa pine associations. Appendix C, Figures 6a and 6b provide representative habitat photographs.

*Ponderosa Pine-Snowberry Asssociation-Mid Seral*. The ponderosa pine-snowberry association is also referred to as *Pinus ponderosa-Symphoricarpos albus* or PIPO/SYAL. The canopy is dominated by ponderosa pine (40% cover) with minor cover (less than 1% each) provided by Douglas fir (*Pseudotsuga menziesii*) and lodgepole pine (*Pinus contorta*)(see Appendix C, Figure C-6). There is a mix of tree sizes, with tree dbh mostly between 10 to 15 inches and an overall mean of 13 inches. A few trees have a dbh greater than 20 inches, with one 37 inch dbh tree. Conifer regeneration is spotty, with young ponderosa pine providing from 0 to 7 percent cover in the shrub/sapling layer.

Snowberry dominates the shrub layer (20 to 25% cover). Other shrubs or subshrubs include Oregon grape (*Mahonia repens*, 5% cover), green rabbitbrush (*Chrysothamnus viscidiflorus*, 5% cover) and bitterbrush (*Purshia tridentata*, 2% cover). Two stems of mountain mahogany (*Cercocarpus ledifolia*) were observed.

Herbaceous species dominants include pine grass (*Calamagrostis rubescens*, 10% cover), Idaho fescue (*Festuca idahoensis*, 20% cover), bearded wheatgrass (*Thinopyrum trichophorum*, 20% cover). Other common species include Geyer's sedge (*Carex geyeri*), mountain brome (*Bromus carinatus*), prairie junegrass (*Koehleria cristata*) and yarrow (*Achillea millefolium*), all with 5 percent cover.

According to Johnson and Clausnitzer (1992), the PIPO/SYAL association is a mid seral association that will remain a ponderosa pine community through late seral stages, without replacement of the pine canopy by Douglas fir or other conifers. The conifer regeneration data (spotty, but where it occurs, it is all ponderosa pine) supports that conclusion.

This association occurs within the FS picnic area, adjacent to the Mason Dam slope and adjacent to the former campground on Black Mountain Road (now a dispersed camping spot). As a result, trees that might otherwise naturally become snags or provide large diameter trees for cavity nesters are typically removed so as to not provide a hazard to recreational users. There are no snags and 2 pieces of CWD (0.3 pieces per acre) in this association.

There are 5.20 acres of PIPO/SYAL in the Mason Dam study area.

Ponderosa Pine-Pinegass Asssociation-Mid Seral. The ponderosa pine-pinegrass association is also

referred to as *Pinus ponderosa-Calamagrostis rubescens* or PIPO/CARU. The canopy is dominated by ponderosa pine (50% cover) with Douglas fir providing 10 percent cover. There is a mix of tree sizes, with tree dbh ranging between 5 and 23 inches. Trees are mostly between 10 to 15 inches, with an overall mean of 12.6 inches. Conifer regeneration includes both ponderosa pine (15% cover) and Douglas fir (5% cover) in the shrub/sapling layer.

The young conifers dominate the shrub layer (total of 20%). Snowberry (5% cover) and Oregon grape (7% cover) also occur.

Dominant herbaceous species include pine grass (25% cover), Idaho fescue (20 to 30% cover in scattered patches), Geyer's sedge (15% cover) and little sunflower (*Helianthella uniflora*, 10% cover). Bearded wheatgrass, wood strawberry, several lupine species (*Lupinus* spp.) and yarrow also occur with 3 to 5 percent cover.

According to Johnson and Clausnitzer (1992), the PIPO/CARU association is a mid seral association that will remain a ponderosa pine community through late seral stages, without replacement of the pine canopy by Douglas fir or other conifers. The dominance of ponderosa pine in the shrub and sapling layers over other conifers supports that conclusion.

The PIPO/CARU association occurs along Black Mountain Road and is separated from the road by relatively steep road cuts. As a result, snags are not routinely removed for safety. There are 3 snags (0.2 per acre) and 10 pieces of CWD (0.7 pieces per acre) in this association.

There are 8.92 acres of PIPO/CARU in the Mason Dam study area.

**Ponderosa Pine-Geyer's Sedge Asssociation-Mid Seral.** The ponderosa pine-Geyer's sedge association is also referred to as *Pinus ponderosa-Carex geyeri* or PIPO/CAGE. The canopy is dominated by ponderosa pine (40% cover). There is a mix of tree sizes, with tree dbh mostly between 10 to 15 inches, and a mean of 13 inches. Conifer regeneration is dominated by Douglas fir (10% cover) in the shrub/sapling layer. Young ponderosa pine also provides 5 percent cover in this layer.

Snowberry and Oregon grape co-dominate the shrub layer (up to 15% cover each, but with a patchy distribution for a total shrub cover of 20%). Other shrubs include birch-leaved spirea (*Spirea betuloides*).

The dominant herbaceous species is Geyer's sedge (40% cover). Pinegrass provides 15 percent cover. Other common species include little sunflower, wood strawberry, lupines and showy penstemon (*Penstemon speciosus*).

According to Johnson and Clausnitzer (1992), the PIPO/CAGE association is a mid seral association that will remain a ponderosa pine community through late seral stages, without replacement of the pine by other conifers. However, the Douglas fir dominance of the conifer regeneration (10%) over ponderosa pine (5%) suggests that this habitat may succeed to a PSME/CAGE2 community, similar

to the community described in Section 6.3.1.2.

This association occurs along Black Mountain Road and adjacent to the existing transmission line, interspersed among other community types in four different patches. There is 1 snag (0.1 per acre) and 5 pieces of CWD (0.6 pieces per acre) in this association. There are 8.13 acres of PIPO/CAGE in the Mason Dam study area.

**Ponderosa Pine-Geyer's Sedge Asssociation-Early Seral.** The area north of the existing transmission line was logged in the 1990's. Remnant ponderosa pine trees left by the logging operation provide 15 percent canopy cover. The remnant trees are relatively large with a 25 to 26 inch dbh. Young ponderosa pines dominate the cover (35% cover in the shrub/sapling layer, on average)(see Appendix C, Figure C-7a). The young pines are clumped and not evenly distributed. As a result, the strata cover varies from 10 to 80 percent. The saplings are from 15 to 20 feet tall.

Snowberry and Oregon grape dominate the shrub layer where pine regeneration is sparse. These species also have a patchy distribution (5 to 15% cover each, depending on the patch, for a combined average total of 20% shrub cover).

Herbaceous species dominants include Geyer's sedge (40% cover) and prairie junegrass (20% cover). Other common species include timothy (*Phleum pratense*), orchard grass (*Dactylis glomerata*) and yarrow, all with 2 to 5 percent cover.

The tree, sapling and shrub layers are dominated by ponderosa pine, which is the only tree species establishing in the community. With Geyer's sedge dominating the understory, this community is classified as early seral PIPO/CAGE that will likely succeed to the same forest association as the adjacent habitats.

Early seral PIPO/CAGE occurs south of the existing transmission line. There are 3 snags (0.7 per acre) and 10 pieces of CWD<sup>10</sup> (2.4 pieces per acre) in this association. There are 4.14 acres of early seral PIPO/CAGE in the Mason Dam study area.

<sup>&</sup>lt;sup>10</sup>With the exception of the old log landing in which 25 variously-sized wood pieces were left.

Plant Association	Cover by S	Strata (%)		Tree dbh	Snags	CWD	
and Dominant Species	Т	ree	Shrub	Herb	Range and mean (x̄)	(#/density per acre)	(#/density per acre)
	Canopy	Sapling/ Shrub (Species)					
<b>PIPO-SYAL</b> Pinus ponderosa Symphoricarpos albus Festuca idahoensis	40%	0-7% (PIPO)	20-35%	60-80%	Mix of sizes, 7-37", but mostly 10-15" $\bar{x}=13$ "	0/0	2/0.3
PIPO-CARU Pinus ponderosa Pinus ponderosa saplings Calamagrostis rubescens	50%	20% (PIPO)	12%	100%	Mix of sizes, 5-23", but mostly 10-15" ≅=12.6"	3/0.2	10/0.7
PIPO-CAGE-mid seral Pinus ponderosa Symphoricarpos albus, Mahonia repens Carex geyeri	40%	15% (PSME)	20%	60%	Mix of sizes, 9-23", but mostly 12-15" $\bar{x}=15$ "	1/0.1	6/0.6
PIPO-CAGE-early seral Pinus ponderosa Pinus ponderosa saplings Carex geyeri	15%	35% (PIPO)	20%	60%	Remnant trees 25-26" Saplings 15- 20' tall	3/0.7	10/2.4

## 6.3.1.2 Mixed Coniferous Forest

Approximately 15 percent of forested areas in the study area are dominated by a Douglas fir-mixed coniferous forest community. There is only one mid seral association in the study area. That is a Douglas Fir-Geyer's Sedge association, also known as *Pseudotsuga menziesii-Carex geyeri* or PSME/CAGE2.

The canopy is dominated by Douglas fir (45%). Ponderosa pine is a subdominant species with 15 percent cover. Larch (*Larix occidentalis*) and grand fir (*Abies grandis*) each provide 1 to 2 percent canopy cover (see Appendix C, Figure C-7b). Although providing higher canopy cover than the adjacent ponderosa pine habitats, there are few large trees. Trees range in size from 5 to 25 inches dbh, with a mean of 13.7 inches.

Shrub cover is variable, ranging from five percent cover and dominated by young Douglas and grand firs (less than 3.3 feet in height), to 35 percent cover and dominated by snowberry and birch-leaved spiraea. Other common shrub species include Oregon grape and wood's rose (*Rosa woodsii*).

Herbaceous cover is dominated by a mix of pinegrass (25%), elk sedge (25%) and blue wild rye (25%). Heart-leaved arnica also commonly occurs (5%).

According to Johnson and Clausnitzer (1992), PSME/CAGE2 is a climax association that will remain dominated by Douglas fir through late seral stages. The Douglas fir dominance of tree regeneration supports that conclusion. Canopy trees are relatively small (15" dbh) indicating a current mid, not a late seral successional stage

PSME/CAGE2 occurs east of Mason Dam Road between the 1636 Y and the transmission line. There are two snags (0.3 per acre) and 3 pieces of CWD (0.4 per acre).

There are 7.52 acres of PSME/CAGE2 in the Mason Dam study area.

## 6.3.2 Dry Grassland

The grassland within the Mason Dam study area consists of small patches or linear strips of seeded mostly non-native species including crested, intermediate and bearded wheatgrasses (*Agropyron cristatum, Thinopyrum intermedium, T. tricophorum*). These habitats occur (1) adjacent to the recreation area parking lot where there is considerable human and domestic dog use, and (2) along the existing transmission line crossing Black Mountain Road. These habitats were not given a preliminary community type classification during the TES assessment, as there is no specific classification for seeded grassland. To classify these habitats, the potential natural community type needs to determined and successional relationships identified. The composition of the two grassland areas and their potential community types are described separately below.

## 6.3.2.1 Recreation Area Grassland

The grassland within the recreation area is dominated by herbaceous species that are 26 to 30 inches

tall (see Appendix C, Figure C-8b) Dominant species include crested wheatgrass (30% cover), bearded wheatgrass (20%), cheat grass (*Bromus tectorum*; 25% cover), Idaho fescue (5% cover) and panicled willow-herb (*Epilobium paniculatum*, 5% cover). Other frequently-observed species include mullein (*Verbascum thapsus*), prickly lettuce (*Lactuca serriola*), hound's tongue, thistles (*Cirsium spp.*), diffuse knapweed (*Centaurea diffusa*) and tarweed (*Madia gracilis*).

There are scattered ponderosa pine and planted horticultural trees (*Acer plantanoides, Betula papyrifera*) that provide a total of 7 percent cover. Tree dbhs are 3 to 15 inches, with a mean of 7 inches. Sagebrush (*Artemisia tridentata*) and rabbitbrushes (*Chrysothamnus* spp.) provide 2 percent cover in the shrub layer. Conifer regeneration is absent.

There are no snags and no CWD in the grassland.

The potential natural community is not determinable for this habitat, as it was constructed and is maintained as a grassland. There is no conifer regeneration and native species are sparse. This habitat is best classified as a non-native ruderal community that has no associated FS community type classification.

There are 1.33 acres of ruderal grassland within the recreation parking lot area.

## 6.3.2.2 Transmission Line Grassland

The transmission line is dominated by a mix of grasses and forbs (18" tall, 75% total cover) and shrubs (2.5 to 3' tall, 20% total cover with an additional 15 percent cover in the low or subshrub layer) (see Appendix C, Figure C-8a). Dominant species in the herbaceous layer are intermediate and bearded wheatgrass (each with 20% cover). Other common species, each with 5 percent cover, include prairie junegrass, timothy (*Phleum pratense*), pinegrass, Geyer's sedge, Idaho fescue and yarrow.

Dominant species in the shrub layer are young ponderosa pine (3% cover), sagebrush (3% cover) and rabbitbrushes (15% cover). Creeping Oregon grape provides 15 percent cover in the low shrub layer. There are two mountain mahogany plants in the study area.

There are no trees in this community, but ponderosa pine provides 1 percent overhanging cover. There are no snags and 2 CWD pieces (0.7 per acre).

The potential natural community is a ponderosa pine community, likely a PIPO/CAGE community similar to the communities which border the transmission line. However, with ongoing maintenance, a forested community will not be attained. Instead, there is a trend towards a Mountain Big Sagebrush-Bitterbrush-Idaho Fescue community, also referred to as *Artemisia tridentata-Purshia tridentata/Festuca idahoensis* or ARTRV-PUTR2/FEID. The transmission line grassland would be an early seral form of that community.

There are 2.82 acres of grassland (early seral shrubland) within the transmission line corridor.

## 6.3.3 Rock/Talus Slope

The rock/talus slope habitat is primarily located on a steep slope between the Mason Dam recreation area parking lot and the adjacent Black Mountain Road, east of Mason Dam (5.68 acres). There is an additional small rock outcrop area southeast of Mason Dam (0.12 acres).

The area is relatively open with 10 to 15 percent cover provided by scattered ponderosa pines and a small clump of aspen at the slope base (described separately below). The pines mostly occur on the upper slope near Black Mountain Road (see Appendix C, Figures 9 and 9a). Tree dbh primarily ranges between 7 and 15 inches with a few larger pines, and a mean of 9 inches dbh.

Shrub cover is also scattered with a total cover of 17 percent and a height of 3.5 to 4 feet. Serviceberry (*Amelanchier alnifolia*) is the most common shrub, providing 10 percent cover. Other shrub species include golden currant (*Ribes aureum*), green rabbitbrush, big sagebrush, bitterbrush, and western juniper (*Juniperus occidentalis*).

As for the other strata, the herbaceous cover is patchy. It is dominated by Idaho fescue, crested wheatgrass and cheatgrass, each with approximately 7 percent cover. The base of the talus slope adjacent to the road is quite weedy with a mix of thistles, cheatgrass, and mullein, with teasel and sweet clover concentrated at the eastern edge of the study area.

There are two rock outcrops on the slope that have some small fissures and openings. There is a seep emerging at the base of one of these outcrops (see Appendix C, Figure 9) and portions of the rocks at the base of the outcrop are moist. There is a small aspen clump at the base of these rocks (0.13 acres). The aspen trees range in size from 1 to 9 inches dbh, with a mean of 5.4 inches. The understory here is more diverse and contains golden currant, western goldenrod (*Euthamia occidentalis*), tall butterweed (*Senecio serra*), hosetail (*Equisetum hyemale*) and a number of ferns such as *Woodsia oregana* and *W. scopulina* on the adjacent rocks.

The rock outcrop southeast of Mason Dam is not seepy and has a sparse cover of buckwheats (*Eriogonum* spp), sagebrush buttercup (*Ranunculus glaberrimus*) and ferns (*Cystopteris fragilis*).

There is no specific FS community type classification for mid elevation rock/talus slopes. However, with the 15 percent cover of ponderosa pine, this community is best described as an early seral, undefined, depauperate association within the ponderosa pine series.

There are three snags (0.5 per acre) and 5 pieces of CWD (0.8 per acre).

There are a total of 5.93 acres of rock/talus slope habitat in the study area (5.68 acres of the main rock/talus slope, 0.12 acres of a disjunct rock outcrop, and 0.13 acres of aspen clump).

#### 6.3.4 Bare

Bare areas (5% or less overall cover) occur at the existing dam and facilities, in the existing parking

lot and along the Mason Dam and Black Mt. Roads. Although constructed and maintained as bare gravel areas, portions of each of the areas contain small patches of vegetation, often dominated by weedy species. A brief description of each of these areas is listed below.

**Existing Dam and Facilities**. The dam and facility area are maintained free of vegetation. There is an old road adjacent to the dam and immediately south of the existing facility area with 5 percent vegetation cover, with mullein, thistles (*Cirsium arvense, C. vulgare*) and cheatgrass comprising the cover. There is also a trace amount of teasel.

**Parking Lot and Access Road**. There is a small fringe of vegetation (a couple of inches wide) around portions of the existing parking lot. This results in a total of 1 percent cover by cheatgrass. The access road to the parking lot and dam has a greater roadside cover of up to 3 percent in some places. Species occurring along the road side include cheat grass, mullein and creeping thistle.

**Black Mt Road**. Black Mountain Road is bordered by a fringe of seeded grasses, such as bearded wheatgrass, cheat grass and orchard grass. There are small scattered patches of thistles, sulfur cinquefoil (*Potentilla recta*), spotted knapweed and yellow sweet clover along the road. These species provide small amounts of cover in scattered patches along the road, with an overall cover of less than 5 percent.

## 6.3.5 Upland Habitat Summary

There are four ponderosa pine associations totaling 27.11 acres and 7.52 acres of mixed coniferous forest in the study area (34.63 acres of upland forest). Dry grassland comprises 4.14 acres and rock/talus slope 5.93 acres. The remainder of the upland habitat is bare or sparsely vegetated ( $\leq 5\%$ )(7.33 acres).

The habitats are dominated by relatively common species. Unique components or special features include a 0.13 acre aspen clump. There are a few scattered stems of mountain mahogany, but nothing that would qualify as a mountain mahogany stand or association.

## 6.4. Potential Impacts

Study Plan 2 requires that project-related actions that may influence the distribution of wetland and riparian habitats be identified. This section describes potential impacts that could occur to these habitats, separating them according to direct (Section 6.4.1) and indirect (Section 6.4.2) impacts. Impacts to upland habitats will be addressed during subsequent FERC permit steps.

## 6.4.1 Direct Impacts

There are three construction activities that could directly affect wetland and riparian habitats:

- Installation of new discharge valves, including construction equipment access to the installation point,
- Construction of the new underground transmission line along Black Mountain Road, and
- Construction of the interconnect between the existing and new transmission lines.

## 6.4.1.1 Discharge Valve Installation

Details regarding the number, type and necessity for new discharge valves are currently unknown. Therefore, for identifying potential impacts, a general construction area was delineated between the existing dam and the rock weir as the maximum impact area. This area includes two older access roads near the dam, and areas where there is a gentle bank slope to allow equipment access. The maximum delineated area is much larger than would be required and was delineated for the purposes of assessing potential, not actual, impacts.

The habitat area between the dam and the rock weir consists of 0.34 acres of open water, riverine, cobble bed. There is no bordering riparian vegetation in this area. The habitats next to the maximum construction area are generally bare. Depending on the construction methods, up to 0.34 acres of direct impacts could occur to the riverine, cobble bed habitat. There would be no direct impacts to the adjacent riparian wetlands.

However, it is likely that the discharge valves would be installed in a much smaller area, using the existing dam facilities for construction access. The more likely construction area would impact 0.05 acres of riverine, cobble bed habitat.

## 6.4.1.2 Transmission Line Construction

There are 0.48 acres of tributary riparian shrub wetlands located within the construction right-of-way (i.e., 50 feet from Black Mountain Road). All of these wetlands could be subject to direct impacts during construction. As discussed for the discharge valve installation, this includes the area potentially subject to impacts, but not the actual impacts, as the construction details are still being developed.

#### 6.4.1.2 Transmission Line Interconnect

Baker County plans to connect the existing and new transmission lines within the existing transmission line right-of-way. There are 0.06 acres of tributary riparian shrub wetland within the right-of-way that could be impacted.

## 6.4.2. Indirect Impacts

In general, indirect impacts to wetlands can occur through a variety of means such as changes in hydrology, changes in sediment routing or weed expansion. The degree to which these impacts could occur on the Mason Dam project is discussed below.

## 6.4.2.1 Hydrologic Impacts

Changes in the timing, duration or frequency of flooding can and will affect riparian wetlands. The BOR has specified that the current pattern of releases from Mason Dam can not be changed from current operations (see exhibits in Baker County [2006]). As a result, wetland impacts along the Powder River as a result of changes in flow release were not considered further.

Other potential impacts of the turbine operation could occur from changes in the velocity of the flow release into the Powder River, which could then affect within-stream hydraulics and sediment transport (B. Gecy, FS Plan hydrologist, pers. comm.). Release velocity depends on the position, height and configuration of the outlet and adjacent stilling basin. Additionally, changes in the inlet height could alter the outlet flow velocity, resulting in higher turbulence at the outlet.

Neither the intake location nor the height will be changed. The position of the new outlets near the existing discharge valves would result in most energy being dissipated in the stilling basin immediately below Mason Dam. If flow volume and timing approximate existing conditions and the new valves do not substantially change discharge velocities, then channel hydraulics will be essentially the same under project operation as current conditions and should result in no measurable changes in downstream channel conditions or affect riparian wetlands.

The tributary wetland hydrology could be affected if the transmission line interconnect was constructed above-ground without a culvert, or if open bed construction to lay a pipe and then refill was used without ensuring proper soil replacement. Directional drilling under the stream bed would avoid these impacts, as would including some rather simple specifications to the construction plans (e.g., how topsoil and subsoil are to be treated, proper culvert sizing).

#### 6.4.2.2 Sedimentation Impacts

Sediment input to wetlands during construction would impact the mapped wetlands, and the impacts could extend well outside the mapped study area. This potential impact is easily minimized by use of standard erosion control measures that will likely be included in the project 401, 404/DSL and Construction Stormwater permit applications.

Without erosion control measures along Black Mountain Road, up to 1.04 acres of tributary wetlands could be affected. On the Powder River, lack of erosion control adjacent to the discharge valve installation area could result in sediment filling the stilling basin or being dispersed downstream and affecting wetlands outside of the study area. Given the existing high stream power during irrigation season, it is not likely that any sediment would be deposited in the study area wetlands. These impacts are speculative, however, at this point and not likely to occur under standard Clean Water Act permit conditions.

## 6.4.2.3 Weed Expansion Impacts

There are a number of noxious weeds in or adjacent to the wetlands. These include creeping and bull thistle, diffuse knapweed and teasel. Introduction of noxious weed seeds that could establish in the study areas wetlands or downstream wetlands could have a large impact on riparian wetlands both within and downstream of the study area.

Teasel dramatically increased in the tributary wetland after the 2008 canopy removal, and teasel expansion could be an issue if additional canopy is removed along the stream.

Weed impacts and weed management strategies are discussed in Appendix H.

## 6.4.2.4 Miscellaneous Impacts

As in any project, accidental spills or unplanned movement of construction equipment outside the designated construction corridor could result in wetland impacts that propagate downstream. Implementation of Standard Operating Procedures (SOPs) regarding equipment maintenance and permissable travel routes near wetlands should prevent this impact.

#### 6.4.3 Summary of Potential Impacts

The Mason Dam project design and associated construction details will not be complete until the preliminary license application is filed in August 2009. As a result, the impacts described herein represent potential impacts that would likely be avoided or minimized using standard construction procedures.

Potential impacts could include:

- Direct impacts to 0.05 to 0.34 acres of riverine, cobble bed habitat (non-wetland, but water of US), and
- Direct impacts to 0.48 acres of tributary habitat, indirect impacts up to 1.04 acres if the crossing affects tributary hydrology.

Indirect wetland impacts would most likely occur through sediment input during construction or weed expansion as a result of construction. These issues will be addressed in other plans or permits.

Until these permits or plans are completed, it is too speculative to identify the potential magnitude or extent of impacts.

Unless the timing, frequency or duration of flow releases are changed from the current release pattern, or the discharge release velocity is substantially changed, there is no reason to expect riparian wetland impacts along the Powder River as a result of hydrologic changes associated with the Mason Dam project.

#### 7.0 **REFERENCES**

Adamus, P.R. 2001. Guidebook for Hydrogeomorphic (HGM)-based Assessment of Oregon Wetland and Riparian Sites: Statewide Classification and Profiles. Oregon Division of State Lands, Salem, OR.

Anthony, R. G., and F. B. Isaacs. 1989. Characteristics of bald eagle nest sites in Oregon. J. Wildlife Management. 53:148-159.

Antell, K. 2007. Presentation on *Trifolium douglassii* distribution and ecology for the Native Plant Society of Oregon, November 2007, LaGrande, OR.

Baker County. 2006. Exhibits 1-12. FERC Application #P-125058-002. http://www.bakercounty.org/mason\_dam/home.html.

Behnke, R.J. 1992. Native Trout of North America. American Fisheries Society Monograph 6, American Fisheries Society, Bethesda, Maryland.

Bull, E. 2005. Ecology of the Columbia Spotted Frog in Northeastern Oregon. General Technical Report. PNW-GTR-640. Portland, Oregon.

Betts, B.J and R.W. Wisseman. 1995. Geographic range and habitat characteristics of the caddisfly *Cryptochia neosa*. Northwest Science 69:46-51.

BLM and Forest Service. 2007. <u>http://www.blm.gov/or/plans/surveyandmanage</u>

Campbell, L. A., J. G. Hallett, and M. A. O'Connell. 1996. Conservation of bats in managed forests: use of roosts by *Lasionycteris Noctivagans*. Journal of Mammalogy 77:976-984.

Christy, J.A and D.H Wagner 2007. USFS Species Notes.

Cowardin, L.M., V. Carter, F.C. Golet and E.T. LaRoe. 1979. Classification of Wetland and Deepwater Habitats of the United States. Technical Report FWS/OBS-79/31.

Croft, L.K., W.R. Owen and J.S. Shelly. 1997. Interior Columbia Basin Ecosystem Management Project Analysis of Vascular Plants.

Crowe, E.E. and R.R. Clausnitzer. 1997. Mid-Montane Wetland Plant Associations of the Malheur, Umatilla and Wallowa-Whitman National Forests. Wallowa-Whitman National Forest Technical Report R6-NR-Ecol-TP-22-97.

EPA. 1974. Information on Levels of Environmental Noise Requisite to Protect Public Health and Welfare with an Adequate Margin of Safety. EPA Report No. 550/9-74-004.

EPA. 1981. Noise Effects Handbook: A Desk Reference to Health and Welfare Effects of Noise. Published by the National Association of Noise Control Officials, Fort Walton Beach, Florida 32549. EPA Report No. 500-9-82-106

Fagan, C. 2008. April 20, 2008 letter from Colleen Fagan, ODFW to Kimberly Bose, FERC regarding the Initial Study Reports.

FERC. 2007. March 9, 2007 letter to Fred Warner, Jr, Baker County Commission Chair. Study Plan Determination for the Proposed Mason Dam Hydroelectric Project.

FERC. 2008. July 1, 2008 letter to Fred Warner, Jr, Baker County Commission Chair. Study Plan Determination for the Proposed Mason Dam Hydroelectric Project.

Forest Service. 2007. Index of bald eagle species information. http://www.fs.fed.us/database/feis/animals/bird/hale/all.html.

FWS. 1999. Endangered and Threatened Wildlife and Plants; Threatened status for the plant *Thelypodium howellii* ssp. *spectabilis* (Howell's spectacular thelypody). Federal Register 64(101):28393-28403.

\_\_\_\_\_. 2000. Endangered and Threatened Wildlife and Plants;90-Day Finding for a Petition to Add *Botrychium lineare* (slender moonwort) to the list of threatened and endangered species. 50 CFR Part 17. Federal Register 65(91):30048-30049.

\_\_\_\_\_. 2001. Endangered and Threatened Wildlife and Plants;12-Month Finding for a Petition to List the Yellow-Billed Cuckoo (*Coccyzus americanus*) in the Western Continental United States. 66 FR 38611-38626.

\_\_\_\_\_. 2002. Chapter 13, Hells Canyon Complex Recovery Unit, Oregon and Idaho. US Fish and Wildlife Service. 2002. Bull Trout (*Salvelinus confluentus*) Draft Recovery Plan. Portland, Oregon

\_\_\_\_\_. 2005a. Endangered and Threatened Wildlife and Plants; Designation of Critical Habitat for the Bull Trout; Final Rule. 70 FR 56212-56311.

\_\_\_\_\_. 2005b. Species Assessment Form for the Columbia Spotted Frog.

\_\_\_\_\_. 2005c. Biological Opinion for Bureau of Reclamation Operations and Maintenance in the Snake River Basin above Brownlee Reservoir. Snake River Fish and Wildlife Office, Boise, ID.

\_\_\_\_\_. 2007. Species Assessment Form for the Yellow-billed Cuckoo, Western U.S. DPS (Western U.S. DPS).

Gecy, L. 1999. Recommendations for maintenance of *Spiranthes diluvialis* habitat associated with the reoperation of Flaming Gorge Dam. IN Ute Ladies'-Tresses Management in the Green River

Watershed. Report prepared for the Bureau of Land Management, Vernal, Utah.

Gecy, R. and L Gecy. 2004. Effect of flow augmentation on channel morphology and riparian establishment in a gravel-bed stream. Proceedings of Northwest Stream Restoration Design Symposium. River Restoration Northwest. Stevenson, WA.

Glavich, D. 2007. Conservation Assessment for *Dermatocarpon meiophyllizum* Vainio. Prepared for Region 6 US Forest Service. Corvallis, Oregon.

Grubb, Teryl G.; King, Rudy M. 1991. Assessing human disturbance of breeding bald eagles with classification tree models. Journal of Wildlife Management. 55(3): 500-511.

Isaacs, F.B. and R.G. Anthony. 2007. Bald eagle nest trends in Oregon: 1971-2006. Oregon Cooperative Fish and Wildlife Research Unit, Oregon State University. Spreadsheet provide by Bill Price, Oregon Bald Eagle Nest Survey, June 22, 2007.

Johnson, Matthew J., J. A. Holmes, C. Calvo, I. Samuels, S. Krantz, and M. K. Sogge. 2007. Yellow-Billed Cuckoo distribution, abundance, and habitat use along the lower Colorado and tributaries - 2006 Annual Report. Open File Report 2007-1097. USGS.

Jones and Stokes. 2004. Legacy Parkway Wildlife Impacts Analysis. Technical Memorandum prepared for the Federal Highway Administration and the US Army Corps of Engineers.

Kaye, T.N. 2001. Effects of cattle grazing, insect interactions, and population ecology of Snake River goldenweed (*Haplopappus radiatus*). Institute for Applied Ecology, Corvallis, Oregon and USDI Bureau of Land Management, Vale District.

Kaye, T., and S. Gisler. 2002. Population monitoring of Cusick's lupine (*Lupinus cusickii*) on the Vale District, BLM. Vale District Bureau of Land Management and Institute for Applied Ecology, Corvallis, Oregon.

ODFW. 2007. Public Wolf Testimony, Pendleton, OR. <u>http://www.dfw.state.or.us/Wolves/index.asp.</u>

. 2008. Wolf pack with pups confirmed in northeastern Oregon. <u>http://www.dfw.state.or.us/news/2008/july/072108b.asp.</u>

Oregon State University. 2007. Spatial Climate Analysis. http://mole.nacse.org/prism/nn/

McCune, B. and L. Geiser. 1997. Macrolichens of the Pacific Northwest. Oregon State University Press. Corvallis, Oregon.

Nadeau, E., A.K. Smith and J. Stone. 2005. Freshwater Mussels of the Pacific Northwest. US Fish and Wildlife Service, Vancouver, WA.

NatureServe. 2007, and as updated in 2008. http://www.natureserve.org

Powder River Subbasin Plan. 2004. Prepared by the Baker County Association of Conservation Districts for the Northwest Power and Conservation Council.

Powell, D.C., and C.G. Johnson, E.A. Crowe, A.Wells, and D.K. Swanson. In progress. Draft Potential Vegetation Hierachy of the Blue Mountains Section of Northeastern Oregon, Southeastern Washington, and West-Central Idaho.

Powell, D.C., and C.G. Johnson, E.A. Crowe, A.Wells, and D.K. Swanson. 2007. Potential Vegetation Hierachy of the Blue Mountains Section of Northeastern Oregon, Southeastern Washington, and West-Central Idaho. General Technical Report PNW-GTR-709

Reagan, J.A. and C.A. Grant. 1977. Special Report Highway Construction Noise: Measurement, Prediction and Mitigation. Federal Highways Administration, Washington, DC.

Stone, D., R. Hamill, D. Kofranek and E. McEwen. 2006. Survey of Byrophytes and Lichens of the Wallowa-Whitman National Forest and Umatilla National Forest. Unpublished report prepared for the Wallowa-Whitman National Forest, Baker, OR.

Stone, D. and A. Ruchy. 2006. Leptogium cyanescens - a catchall name for gray isidiate *Leptogium* species in the Pacific Northwest?

Taylor. 1999. Roost-site Selection and Habitat Use of the Long-legged Myotis (*Myotis volans*) in the Managed Forests of the Eastern Slopes of the Cascade Range http://www.msu.edu/~taylo110/bats.html.

Thomas, Duncan. 2007. Plant survey results for the Little Dean Unit. Unpublished report prepared for the Wallowa-Whitman National Forest, Baker, OR.

Quigley, T.M. and S.J. Arbelbide. (eds). 1997. An Assessment of Ecosystem Components in the Interior Columbia Basin and Portions of the Klamath and great Basins. General Technical report PNW-GTR-405. Portland, Oregon.

Wagner, W.H. & F.S. Wagner. 1994. Another widely disjunct, rare and local North American moonwort (Ophioglossaceae: *Botrychium* subg. *Botrychium*). *American Fern Journal* 84: 510.

Wilson, B.L., R. Brainerd, D. Lytjen, B. Newhouse and N. Otting. 2008. Field Guide to the Sedges of the Pacfic Northwest. Oregon State University Press, Corvallis Oregon.

Wipfli, M.S. and D.P. Gregovich. 2002. Export of invertebrates and detritus from fishless headwater streams in southeastern Alaska: implications for downstream salmonid production.

Witmer, G., and T. A. O'Neil. 1990. Assessing cumulative impacts to wintering bald eagles in

western Washington. Pages 144-150 in Mitchell et al., eds. Ecosystem management: rare species and significant habitats. New York State Museum Bull. 471.

Zika, P.F. 1992. The results of a survey for rare <u>Botrychium</u> species (moonworts and grape-ferns) July-September 1991 in the Wallowa-Whitman National Forest. Unpublished document, Oregon Natural Heritage Program.

Zika, P.F. 1994. A draft management plan for the moonworts *Botrychium ascendens, B. crenulatum,* /720B. paradoxum and B. pedunculosum in the Wallowa-Whitman, Umatilla & Ochoco National Forests. Unpublished document prepared for the US Forest Service.

# APPENDIX A

# MASON DAM PROJECT MAPS AND FIGURES

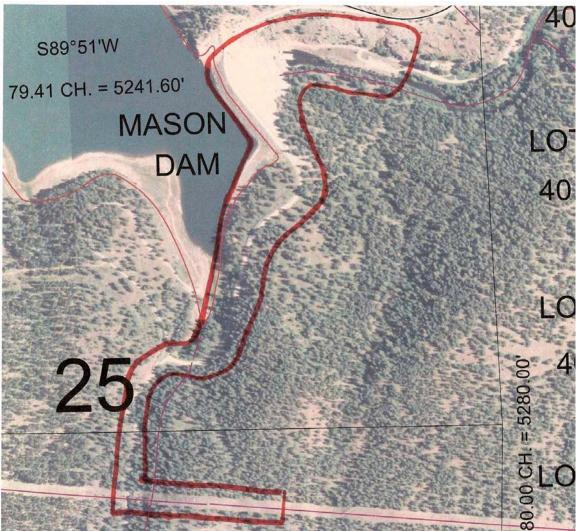


Figure 1. Mason Dam Study Area for TES Species as identified in Baker County (2006).

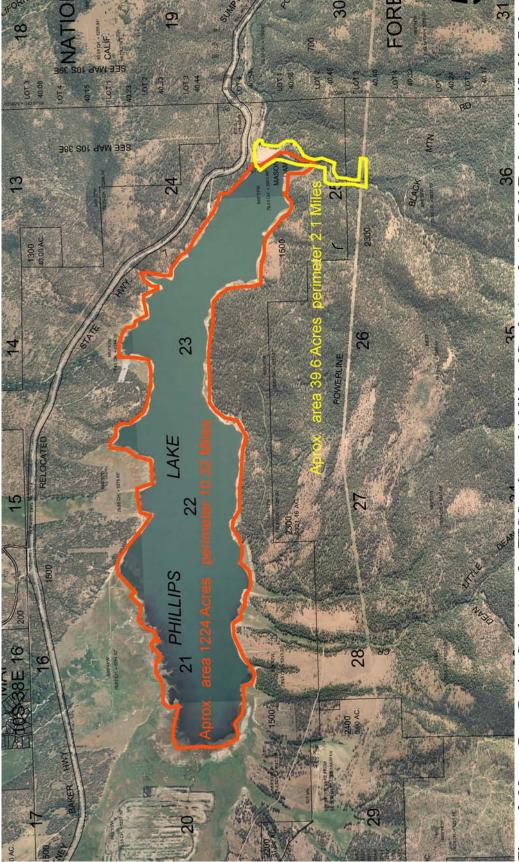
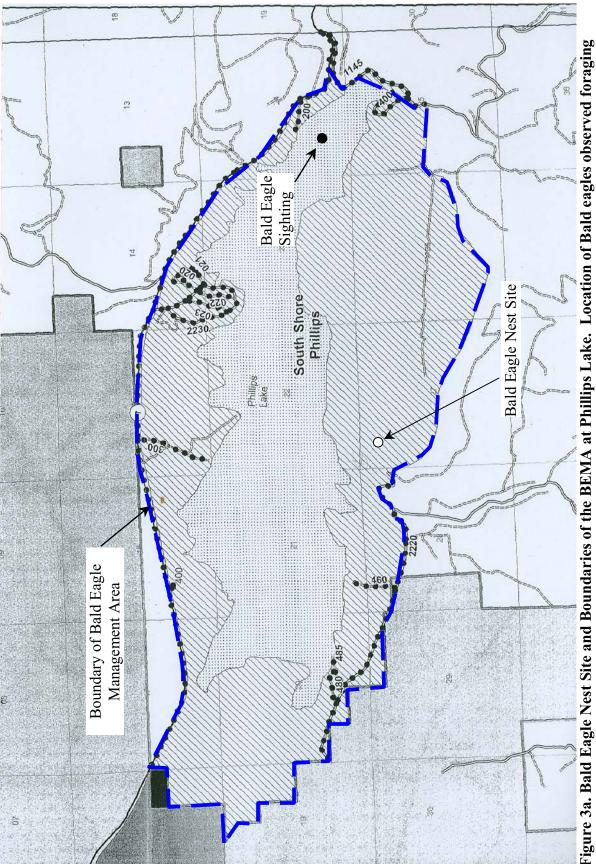


Figure 2. Mason Dam Project Study Area for TES Species and Additional Study Area for the Bald Eagle as identified in Baker County (2006).

103

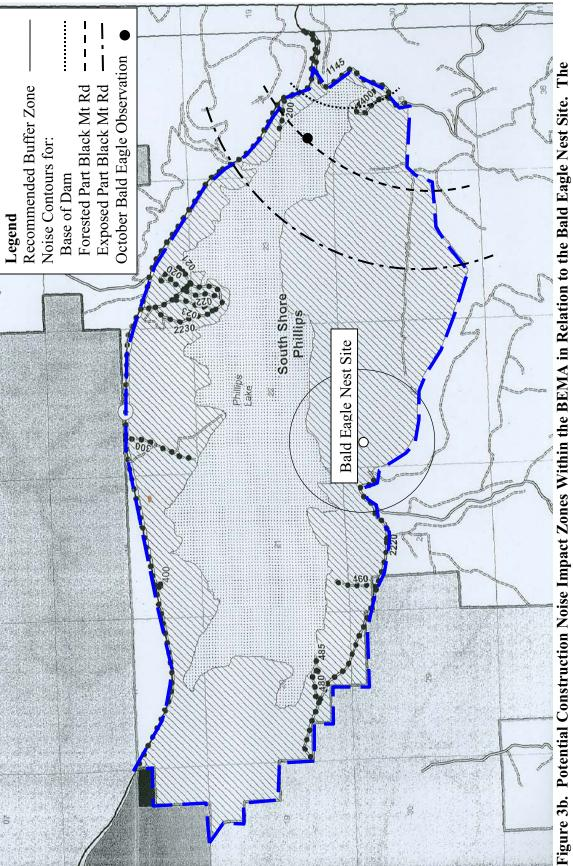


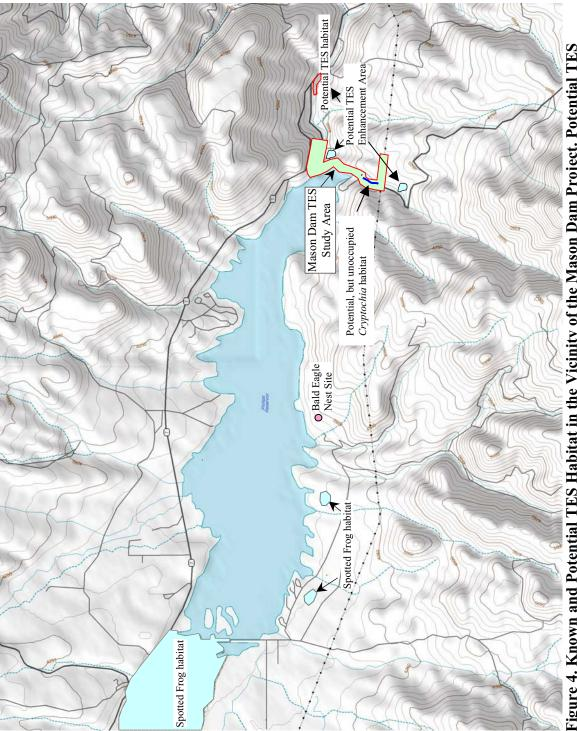


Combined Vegetation and TES assesment Final Report May 2009

104







habitat outside of the Study Area was not evaluated for occupancy in this report. See Figure 3 for BEMA Figure 4. Known and Potential TES Habitat in the Vicinity of the Mason Dam Project. Potential TES boundaries and the indirect area of influence for the bald eagle.

106

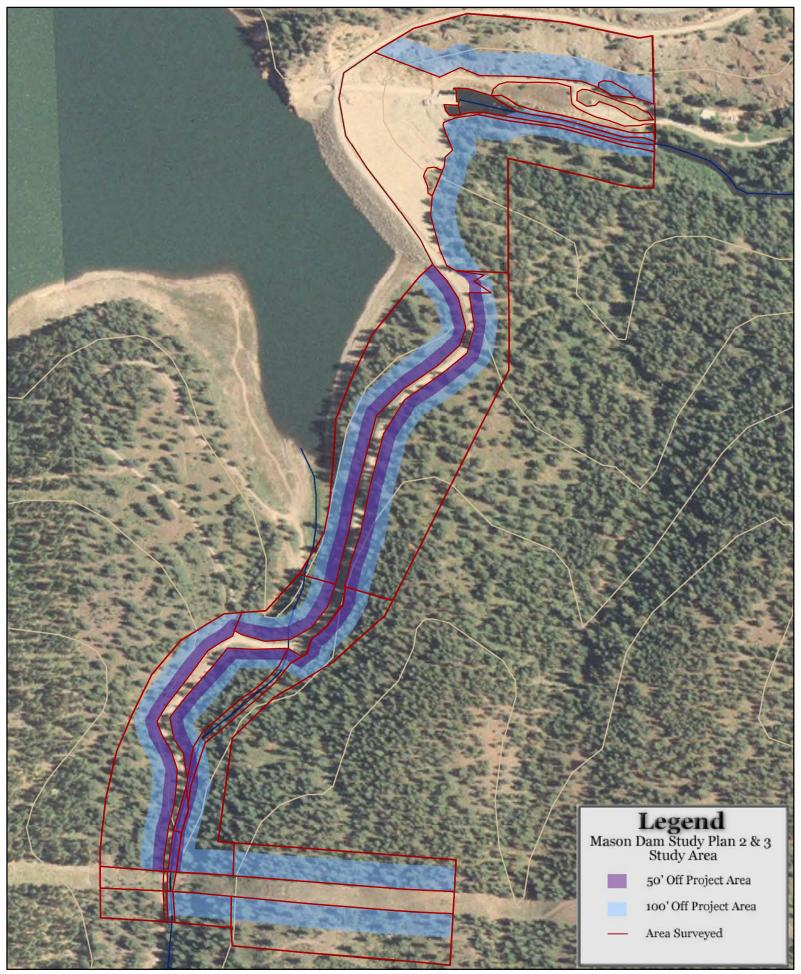


Figure 5a Mason Dam Study Plan 2 and 3 Project Boundary





Mixed Coniferous Forest (PSME/CAGE2)

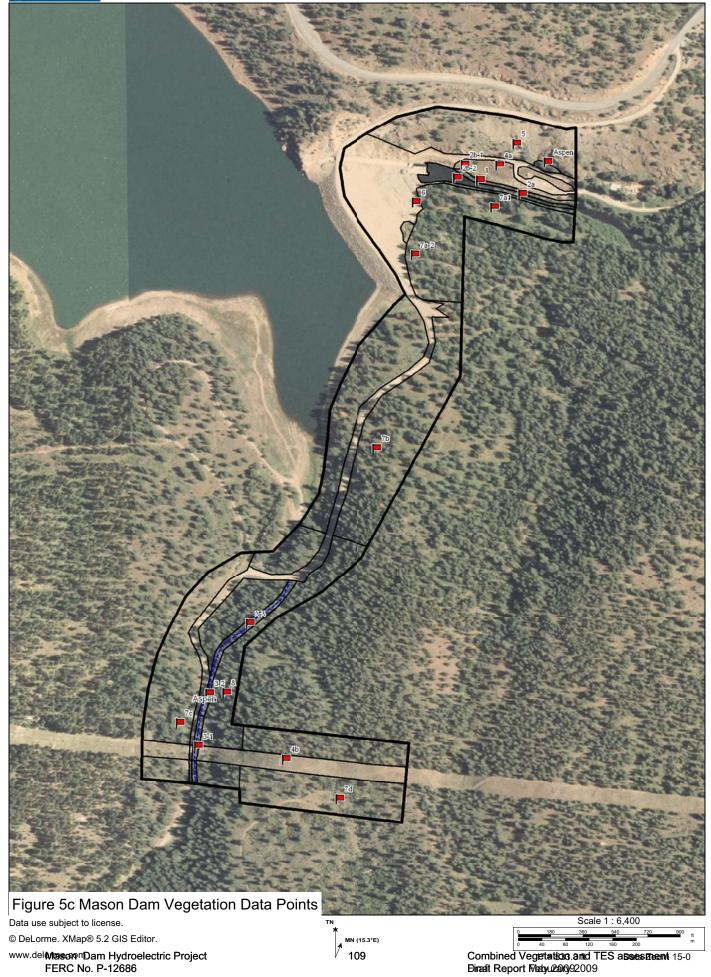
Conifirous Forest-Ponderosa Pine Dominated

PIPO/SYAL PIPO/CARV PIPO/CAGE PIPO/CAGE - early seral

# No Fill - Bare

Figure 5b Mason Dam Vegetation

5 of 9



**APPENDIX B** 

## AGENCY LISTS

#### FEDERALLY LISTED, PROPOSED, CANDIDATE SPECIES AND SPECIES OF CONCERN UNDER THE JURISDICTION OF THE FISH AND WILDLIFE SERVICE WHICH MAY OCCUR WITHIN BAKER COUNTY, OREGON

Greater sage-grouse Olive-sided flycatcher Willow flycatcher Yellow-breasted chat Lewis' woodpecker Mountain quail White-headed woodpecker

#### **Reptiles and Amphibians**

Rocky Mountain tailed frog Northern sagebrush lizard

Fish Pacific lamprey

#### Invertebrates

Insects: Blue Mountains cryptochian caddisfly

#### Plants

Wallowa ricegrass Upward-lobed moonwort Crenulate grape fern Mountain grape fern Twin-spike moonwort Stalked moonwort Clustered lady's-slipper Cronquist's stickseed Red-fruited desert parsley Cusick's lupine Snake River goldenweed Biennial stanleya

# DELISTED SPECIES

**Birds** American Peregrine falcon Bald eagle Centrocercus urophasianus Contopus cooperi Empidonax traillii adastus Icteria virens Melanerpes lewis Oreortyx pictus Plcoides albolarvatus

Ascaphus montanus Sceloporus graciosus graciosus

Lampetra tridentata

#### Cryptochia neosa

Achnatherum wallowaensis Botrychium ascendens Botrychium crenulatum Botrychium montanum Botrychium paradoxum Botrychium pedunculosum Cypripedium fasciculatum Hackelia cronquistii Lomatium erythrocarpum Lupinus cusickii Pyrrocoma radiata Stanleya confertiflora

Falco peregrinus anatum Haliaeetus leucocephalus

#### Definitions:

<u>Listed Species</u>: An endangered species is one that is in danger of extinction throughout all or a significant portion of its range. A threatened species is one that is likely to become endangered in the foreseeable future.

<u>Proposed Species:</u> Taxa for which the Fish and Wildlife Service or National Marine Fisheries Service has published a proposal to list as endangered or threatened in the Federal Register.

<u>Candidate Species</u>: Taxa for which the Fish and Wildlife Service has sufficient biological information to support a proposal to list as endangered or threatened.

#### FEDERALLY LISTED, PROPOSED, CANDIDATE SPECIES AND SPECIES OF CONCERN UNDER THE JURISDICTION OF THE FISH AND WILDLIFE SERVICE WHICH MAY OCCUR WITHIN BAKER COUNTY, OREGON

<u>Species of Concern</u>: Taxa whose conservation status is of concern to the U.S. Fish and Wildlife Service (many previously known as Category 2 candidates), but for which further information is still needed. Such species receive no legal protection and use of the term does not necessarily imply that a species will eventually be proposed for listing.

<u>Delisted Species</u>: A species that has been removed from the Federal list of endangered and threatened wildlife and plants.

#### Key:

- E Endangered
- T Threatened
- CH Critical Habitat has been designated for this species
- PE Proposed Endangered
- PT Proposed Threatened
- PCH Critical Habitat has been proposed for this species

#### Notes:

<u>Marine & Anadromous Species:</u> Please consult the National Marine Fisheries Service (NMFS) (<u>http://www.nmfs.noaa.gov/pr/species/</u>) for marine and anadromous species. The National Marine Fisheries Service (NMFS) manages mostly marine and anadromous species, while the U.S. Fish and Wildlife Service manages the remainder of the listed species, mostly terrestrial and freshwater species.

Last Updated September 20, 2008 (2:36:53 PM) U.S. Fish and Wildlife Service, Oregon Fish and Wildlife Office Page 3 of 3

#### **Threatened and Endangered Species:**

The State of Oregon and the federal government maintain separate lists of Threatened and Endangered (T & E) species. These are species whose status is such that they are at some degree of risk of becoming extinct. View a list of the Oregon species listed by the state and federal governments (This will be a link to the table below).

Under State law (ORS 496.171-496.192)(<u>http://www.leg.state.or.us/ors/496.html</u>) the Fish and Wildlife Commission through ODFW maintains the list of native wildlife species in Oregon that have been determined to be either "threatened" or "endangered" according to criteria set forth by rule (OAR 635-100-0105)(<u>http://www.dfw.state.or.us/OARs/100.pdf</u>). Plant listings are handled through the Oregon Department of Agriculture (<u>http://www.oregon.gov/ODA/PLANT/CONSERVATION/index.shtml</u>). Most invertebrate listings are handled through the Oregon Natural Heritage Program (http://oregonstate.edu/ornhic/inverts.html).

Under federal law the U.S. Fish and Wildlife Service (<u>http://www.fws.gov/endangered/</u>) and National Oceanic and Atmospheric Administration (<u>http://www.nmfs.noaa.gov/pr/species/esa/</u>) share responsibility for implementing the federal Endangered Species Act of 1973 (Public Law 93-205, 16 U.S.C. § 1531), as amended (<u>http://epw.senate.gov/esa73.pdf</u>). In general, USFWS has oversight for land and freshwater species and NOAA for marine and anadromous species. In addition to information about species already listed, the USFWS-Oregon Field Office maintains a list of Species of Concern (<u>http://www.fws.gov/oregonfwo/Species/Lists/default.asp</u>).

Additional information about the federal programs in place in Oregon can be found at the following Web sites: U.S. Fish and Wildlife-Oregon http://www.fws.gov/oregonfwo/

Northwest Region of NOAA-Fisheries http://www.nwr.noaa.gov/ESA-Salmon-Listings/Index.cfm

List of Threatened and Endangered Wildlife Species in Oregon [pdf] (link to pdf of list below (attached))

# Threatened, Endangered, and Candidate Fish and Wildlife Species in Oregon (T=threatened, E=endangered, C=candidate, DPS=Distinct Population Segment)

Common Name	Scientific Name	State status	Federal status
FISH			
Borax Lake Chub	Gila boraxobius	E	E
Lost River Sucker	Deltistes luxatus	E	E
Shortnose Sucker	Chasmistes brevirostris	E	E
Lower Columbia River Coho Salmon	Oncorhynchus kisutch	E	Т
Modoc sucker	Catostomus microps		E
Oregon Chub	Oregonichthys crameri		E
Snake River Sockeye Salmon	Oncorhynchus nerka		E
Upper Columbia River Spring Chinook	Oncorhynchus tshawytscha		E
Salmon			
Foskett Speckled Dace	Rhinichthys osculus ssp	Т	Т
Hutton Spring Tui Chub	Gila bicolor ssp.	Т	Т
Lahontan Cutthroat Trout	Oncorhynchus clarki henshawi	Т	Т
Snake River Chinook Salmon (Fall)	Oncorhynchus tshawytscha	Т	Т
Snake River Chinook Salmon	Oncorhynchus tshawytscha	Т	Т
(Spring/Summer)			
Warner Sucker	Catostomus warnerensis	Т	Т
Green sturgeon (Southern DPS)	Acipenser medirostris		Т

Common Name	Scientific Name	State status	Federal status
Columbia River Chum Salmon	Oncorhynchus keta		Т
Southern Oregon Coho Salmon	Oncorhynchus kisutch		Т
Lower Columbia River Steelhead	Oncorhynchus mykiss		Т
Middle Columbia River Steelhead	Oncorhynchus mykiss		Т
Snake River Steelhead	Oncorhynchus mykiss		Т
Upper Willamette River Steelhead	Oncorhynchus mykiss		Т
Lower Columbia River Chinook	Oncorhynchus tshawytscha		Т
Salmon			
Upper Willamette River Chinook Salmon	Oncorhynchus tshawytscha		Т
Bull Trout (Columbia DPS)	Salvelinus confluentus		Т
Bull Trout (Klamath DPS)	Salvelinus confluentus		Т
AMPHIBIANS AND REPTILES			
Green Sea Turtle	Chelonia mydas	E	E
Leatherback Sea Turtle	Dermochelys coriacea	E	E
Loggerhead Sea Turtle	Caretta caretta	T	T
Pacific Ridley Sea Turtle	Lepidochelys olivacea	T	T
Columbia spotted frog	Rana luteiventris	1	C
			C
Oregon spotted frog	Rana pretiosa		
BIRDS			
Short-tailed Albatross	Diomedea albatrus	E	E
Brown Pelican	Pelecanus occidentalis	E	E
California Least Tern	Sterna antillarum browni	E	E
Marbled Murrelet	Brachyramphus marmoratus	Т	Т
Northern Spotted Owl	Strix occidentalis caurina	Т	T
Western Snowy Plover	Charadrius alexandrinus nivosus	Т	T (Coastal population only)
Bald Eagle	Haliaeetus leucocephalus	Т	
Yellow-billed cuckoo	Coccyzus americanus		С
Streaked horned lark	Eremophila alpestris strigata		C
MAMMALS			
Blue Whale	Balaenoptera musculus	E	E
Fin Whale	Balaenoptera physalus	E	E
Gray Wolf	Canis lupus	E	E
Humpback Whale	Megaptera novaeangliae	E	E
MAMMALS (cont'd)	Megaptera novaeangilae		
North Pacific Right Whale	Eubalaena japonica	E	E
Sei Whale	Balaenoptera borealis	E	E
Sperm Whale	Physeter macrocephalus	E	E
Sea Otter	Enhydra lutris	T	T
Columbian White-tailed Deer	Odocolieus virginianus		E
(Lower Columbia River population only)	leucurus		L
Gray Whale	Eschrichtius robustus	E	
Washington Ground Squirrel	Spermophilus washingtoni	E	
		T	
	Vulnes macrofis		
Kit Fox	Vulpes macrotis Gulo gulo		
	Vulpes macrotis       Gulo gulo       Eumetopias jubatus	T	Т

REGIONAL FORESTER'S SPECIAL STATUS SPECIES LIST - Federally Threatened, Endangered, and Proposed (TE&P) USDA FOREST SERVICE - PACIFIC NORTHWEST REGION Date: January 2008

Taxon	ScientificName	CommonName	ESU_DPS	Federal Status [	Date Listed	Critical Habitat	Recovery Plan	ISSSSP Status	WAW	Mason Dam area
MA	CANIS LUPUS	GRAY WOLF		FT	2003	2003 None in OR or WA	Final 1987		٥	UNKL
MA	LYNX CANADENSIS	CANADA LYNX		FT	2000	2000 Designated 2006	None		۵	z
VA	MIRABILIS MACFARLANEI	MACFARLANE'S FOUR O'CLOCK		FT	1979	1979 None	Final 2000		D	
VA	SILENE SPALDINGII	SPALDING'S CATCHFLY		FT	2001	2001 None	Final 2007		D	
ΡN	SALVELINUS CONFLUENTUS	BULL TROUT	COLUMBIA RIVER	FT	6/10/1998	6/10/1998 Final 2005	Draft 2002		D	×
ŋ	CRYPTOMASTIX POPULI	HELLS CANYON LAND SNAIL						SEN	S	z
IG	FISHEROLA NUTTALLI	SHORTFACE LANX						SEN	D	
IG	FLUMINICOLA FUSCUS	COLUMBIA PEBBLESNAIL						SEN	D	
181	GONDEA ANGULATA	WESTERN RIDGED MUSSEL						SEN	S	
ß	POLYGYRELLA POLYGYRELLA	HUMPED COIN						STR	S	UNK
ß	PRISTILOMA WASCOENSE	SHINY TIGHTCOIL						STR	S	UNK
IG	PRISTINICOLA HEMPHILLI	PRISTINE SPRINGSNAIL						STR	D	UNK
D	RADIODISCUS ALBIETUM	FIR PINWHEEL						SEN	S	Z
IILE	BOLORIA BELLONA	MEADOW FRITILLARY						SEN	S	Z
IILE	BOLORIA SELENE	SILVER-BORDERED FRITILLARY						SEN	S	Z
IILE	CALLOPHRYS JOHNSONI	JOHNSON'S HAIRSTREAK						SEN	S	Z
BI	BARTRAMIA LONGICAUDA	UPLAND SANDPIPER						SEN	D	Y
BI	BUCEPHALA ALBEOLA	BUFFLEHEAD						SEN	S	UNKL
BI	CENTROCERCUS UROPHASIANUS	GREATER SAGE-GROUSE						SEN	S	z
BI	FALCO PEREGRINUS ANATUM	AMERICAN PEREGRINE FALCON						SEN	D	z
BI	HALIAEETUS LEUCOCEPHALUS	BALD EAGLE						SEN	D	Y
BI	MELANERPES LEWIS	LEWIS' WOODPECKER						SEN	٥	UNKL
BI	PICOIDES ALBOLARVATUS	WHITE-HEADED WOODPECKER						SEN	٥	Y
BI	SELASPHORUS PLATYCERCUS	BROAD-TAILED HUMMINGBIRD						STR	S	UNK
BI	PINICOLA ENUCLEATOR	PINE GROSBEAK						STR	٥	z
BI	I YMPANUCHUS PHASIANELLUS COLUMBIANUS	COLUMBIAN SHARP-TAILED GROUSE						SEN	D	z
HA	ASCAPHUS MONTANUS	INLAND TAILED FROG						SEN	۵	z
НА	RANA LUTEIVENTRIS	COLUMBIA SPOTTED FROG	GREAT BASIN DPS					SEN	D	UNK
MA	GULO GULO LUTEUS	CALIFORNIA WOLVERINE						SEN	٥	z
MA	MARTES PENNANTI	FISHER	OUTSIDE WEST COAST DPS					SEN	S	z
FN	ONCORHYNCHUS CLARKII LEWISI	WESTSLOPE CUTTHROAT TROUT	ALL					SEN	۵	UNK
FN	ONCORHYNCHUS MYKISS	INLAND REDBAND TROUT (All stocks)						SEN	۵	۲ /

Mason Dam Hydroelectric Project FERC No. P-12686

Combined Vegetation and TES assessment Final Report May 2009

Taxon	ScientificNama	CommonName	FSLL DPS Status	al Date Lictor	Critical Habitat	Recovery Plan Status	ISSSSP Statue	IALAVAL	Macon Dam area
							0000		
BK	BARBILOPHOZIA LYCOPODIOIDES	LIVERWORT					SEN		UNK
BR	ENCALYPTA INTERMEDIA	MOSS					SEN		UNK
BR	HELODIUM BLANDOWII	MOSS					SEN	S	UNK
BR	JUNGERMANNIA POLARIS	LIVERWORT					SEN	٥	UNK
BR	PELTOLEPIS QUADRATA	LIVERWORT					SEN	٥	UNK
BR	PTILIDIUM PULCHERRIMUM	LIVERWORT					SEN	S	UNK
BR	RHIZOMNIUM NUDUM (*)	MOSS					SEN	S	UNK
BR	SCHISTIDIUM CINCLIDODONTEUM	SSOW					SEN	Ω	UNK
BR	SCHISTOSTEGA PENNATA (*)	MOSS					SEN	s	UNK
BR	SCOULERIA MARGINATA	MOSS					STR	S	UNK
BR	SPLACHNUM AMPULLACEUM	MOSS					SEN	S	UNK
BR	TETRAPHIS GENICULATA (*)	MOSS					SEN	S	UNK
BR	TOMENTYPNUM NITENS	MOSS					SEN	S	UNK
BR	TORTULA MUCRONIFOLIA	MOSS					SEN	S	UNK
П	UEKMAI UCAKPON MEIUPHYLLIZUM (*)	LICHEN					SEN	S	UNK
LI LI	LEPTOGIUM BURNETIAE (*)	LICHEN					SEN	s	UNK
LI	LEPTOGIUM CYANESCENS (*)	LICHEN					SEN	s	UNK
П	PELTIGERA PACIFICA (*)	LICHEN					SEN	s	UNK
VA	ACHNATHERUM WALLOWAENSIS	WALLOWA RICEGRASS					SEN	D	z
VA	ALLIUM GEYERI VAR. GEYERI	GEYER'S ONION					SEN	٥	z
VA	ARABIS HASTATULA	HELLS CANYON ROCKCRESS					SEN	D	z
VA	ASPLENIUM IRICHOMANES- RAMOSUM	GREEN SPLEENWORT					SEN	۵	z
VA	<b>BOTRYCHIUM ASCENDENS</b>	UPWARD-LOBED MOONWORT					SEN	D	≻
VA	BOTRYCHIUM CAMPESTRE	PRAIRIE MOONWORT					SEN	D	Y
VA	BOTRYCHIUM CRENULATUM	CRENULATE MOONWORT					SEN	٥	Y
VA	BOTRYCHIUM HESPERIUM	WESTERN MOONWORT					STR	۵	۲
VA	BOTRYCHIUM LINEARE	SLENDER MOONWORT					SEN	٥	Y
VA	BOTRYCHIUM LUNARIA	MOONWORT					SEN	٥	~
VA	BOTRYCHIUM MINGANENSE (*)	GRAY MOONWORT					SEN	٥	~
VA	BOTRYCHIUM MONTANUM	MOUNTAIN GRAPE-FERN					SEN	٥	×
VA	BOTRYCHIUM PARADOXUM	TWIN-SPIKED MOONWART					SEN	۵	Y
VA	BOTRYCHIUM PEDUNCULOSUM	STALKED MOONWORT					SEN	D	Y
VA	BUPLEURUM AMERICANUM	BUPLEURUM					SEN	٥	z
VA	CALOCHORI US MACKOCARPUS VAR. MACULOSUS	GREEN-BAND MARIPOSA-LILY					SEN	D	×
VA	CALOCHORTUS NITIDUS	BROAD-FRUIT MARIPOSA-LILY		1			SEN	٥	z
VA	CAREX ABRUPTA	ABRUPT-BEAKED SEDGE					SEN	٥	z
VA	CAREX ATROSQUAMA	BLACKENED SEDGE					SEN	٥	z
VA	CAREX CAPITATA	CAPITATE SEDGE					SEN	S	z
VA	CAREX CORDILLERANA	CORDILLERAN SEDGE					SEN	0	z

116

Taxon	ScientificName	CommonName	ESU_DPS	Status D	Date Listed	Critical Habitat	Recovery Plan	Status	WAW	Mason Dam area
VA	CAREX DIANDRA	LESSER PANICLED SEDGE						SEN	s	z
VA	CAREX DIOICA (VAR. GYNOCRATES) YELLOW BOG SE	YELLOW BOG SEDGE						SEN	D	z
VA	CAREX IDAHOA	IDAHO SEDGE						SEN	s	Z
VA	CAREX LASIOCARPA VAR. AMERICANA	SLENDER SEDGE						SEN	D	7
VA	CAREX MEDIA	INTERMEDIATE SEDGE						SEN	٥	z
VA	CAREX NARDINA	SPIKENARD SEDGE						SEN	٥	z
VA	CAREX PELOCARPA	NEW SEDGE						SEN	٥	z
VA	CAREX PYRENAICA SSP. MICROPODA	PYRENAEAN SEDGE						SEN	D	z
VA	CAREX RETRORSA	RETRORSE SEDGE						SEN	٥	7
VA	CAREX SUBNIGRICANS	DARK ALPINE SEDGE						SEN	٥	z
VA	CAREX VERNACULA	NATIVE SEDGE						SEN	٥	z
VA	CASTILLEJA FRATERNA	FRATERNAL PAINTBRUSH						SEN	D	z
VA	CASTILLEJA RUBIDA	PURPLE ALPINE PAINTBRUSH						SEN	۵	z
VA	CHEILANTHES FEEI	FEE'S LIP-FERN						STR	S	z
VA	CRYPTOGRAMMA STELLERI	STELLER'S ROCKBRAKE						SEN	S	٢
VA	CYPERUS LUPULINUS SSP. LUPULINUS	A CYPERUS						SEN	D	×
VA	CYPRIPEDIUM FASCICULATUM (*)	CLUSTERED LADY'S-SLIPPER						SEN	D	≻
VA	ELATINE BRACHYSPERMA	SHORT SEEDED WATERWORT						SEN	S	7
VA	ELEOCHARIS BOLANDERI	BOLANDER'S SPIKERUSH						SEN	s	٢
VA	ERIGERON DISPARIPILUS	WHITE CUSHION ERIGERON						SEN	۵	z
VA	EKIGEKUN ENGELMANNII VAK. DAVISII	ENGELMANN'S DAISY						SEN	D	z
VA	GENTIANA PROSTRATA	MOSS GENTIAN						SEN	s	z
VA	GENTIANELLA TENELLA SSP. TENELLA	SLENDER GENTIAN						SEN	S	z
VA	AVICUM	SALT HELIOTROPE						SEN	S	z
VA	JUNCUS TRIGLUMIS VAR. ALBESCENS	THREE-FLOWERED RUSH						SEN	۵	z
VA	KOBRESIA BELLARDII	BELLARD'S KOBRESIA						SEN	D	z
VA	KOBRESIA SIMPLICIUSCULA	SIMPLE KOBRESIA						SEN	D	Z
VA	LIPOCARPHA ARISTULATA	ARISTULATE LIPOCARPHA						SEN	D	Z
VA	LISTERA BOREALIS	NORTHERN TWAYBLADE						SEN	D	N
VA	LOMATIUM RAVENII	RAVEN'S LOMATIUM						SEN	S	N
VA	LYCOPODIUM COMPLANATUM	GROUND CEDAR						SEN	D	N
VA	MIMULUS HYMENOPHYLLUS	MEMBRANE-LEAVED MONKEYFLOWER						SEN	D	٢
VA	MUHLENBERGIA MINUTISSIMA	ANNUAL DROPSEED						SEN .	s	z
VA	NSILLUM	ADDER'S-TONGUE						SEN	٥	z
VA	PELLAEA BRIDGESII	BRIDGES' CLIFF-BRAKE						SEN	۵	z
VA	IMA	DWARF PHACELIA						SEN	۵	≻
VA		MANY-FLOWERED PHLOX						SEN	٥	~
VA	PLATANTHERA OBTUSATA	SMALL NORTHERN ROG-ORCHID						ULN I	4	~~

VA PLE	PLEUROPOGON OREGONUS		Contraction and States and Decision	ALCONT OF THE REAL OF	Date Listed	Critical Habitat	Incourd I tall orange	A REAL PROPERTY AND A REAL	WAW	Mason Dam area
		OREGON SEMAPHOREGRASS					S	SEN	s	z
	POTAMOGETON DIVERSIFOLIUS	RAFINESQUE'S PONDWEED					S	SEN	S	Y
VA ROF	RORIPPA COLUMBIAE	COLUMBIA CRESS					S	SEN	s	z
VA ROT	ROTALA RAMOSIOR	LOWLAND TOOTHCUP					S	SEN	s	٢
VA RUB	RUBUS BARTONIANUS	BARTONBERRY					S	SEN	٥	z
VA SAL	SALIX FARRIAE	FARR'S WILLOW					S	SEN	٥	z
VA SAL	SALIX WOLFII	WOLF'S WILLOW					S	SEN	۵	z
VA ORE	SAXIFRAGA ADSCENDENS SSP. OREGONENSIS	WEDGE-LEAF SAXIFRAGE					S	SEN	٥	z
VA SEN	SENECIO DIMORPHOPHYLLUS	PAYSON'S GROUNDSEL					S	SEN	٥	z
VA SUK	SUKSDORFIA VIOLACEA	VIOLET SUKSDORFIA					S	SEN	S	z
VA THA	THALICTRUM ALPINUM	ALPINE MEADOWRUE					S	SEN	٥	z
VA THE	THELYPODIUM EUCOSMUM	ARROW-LEAF THELYPODY					S	SEN	s	z
VA TOW	TOWNSENDIA MONTANA	MOUNTAIN TOWNSENDIA					S	SEN	۵	z
VA TOW	TOWNSENDIA PARRYI	PARRY'S TOWNSENDIA					S	SEN	٥	z
VA TRIF	TRIFOLIUM DOUGLASII	DOUGLAS' CLOVER					S	SEN	٥	Υ
VA TRO	TROLLIUS LAXUS VAR. ALBIFLORUS AMERICAN GLOBEFLOWER	AMERICAN GLOBEFLOWER					S	SEN	D	z
VA UTR	UTRICULARIA MINOR	LESSER BLADDERWORT					S	SEN	s	z

Taxon:

FT = Federal Threatened	FPT = Federal Proposed Threatened
	FT = Federal Threatened

Vertebrates BI = Birds

FA = Anadromous Fish HA = Amphibians MA = Mammals HR = Reptiles

VA = Vascular Plants Vascular

FN = Non-anadromous Fish

SEN = Sensitive in OR STR = Strategic in OR **ISSSSP Status:** 

IT = Class Turbellaria: Flatworms

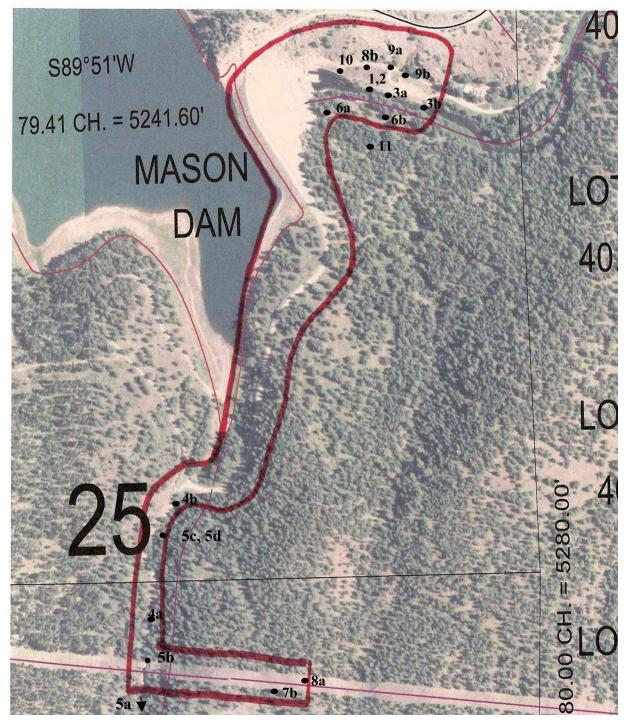
Non-Vascular Plants BR = Bryophytes LI = Lichens

# Invertebrates

IIOR = Order Orthoptera: Grasshoppers, Crickets & Roaches IA = Class Arachnida: Spiders, Scorpions, Mites & Ticks IITR = Order Trichoptera: Caddisflies & Water Moths IIOD = Order Odonata: Dragonflies & Damselflies IIHY = Order Hymenoptera: Ants, Bees & Wasps IBI = Class Bivalva: Clams, Oysters & Mussels ICL = Class Clitellata: Leeches & Earthworms IILE = Order Lepidoptera: Butterflies & Moths IIC = Order Collembola: Springtails IICO = Order Coeloptera: Beetles & Weevils IG = Class Gastropoda: Snails & Slugs ICR = Class Crustacea: Crustaceans IIHE = Order Hemiptera: True Bugs IIPL = Order Plecoptera: Stoneflies

## **APPENDIX C**


# **REPRESENTATIVE HABITAT PHOTOGRAPHS**




Appendix C. Approximate Location of Representative Habitat Photographs.



Figure C-1. Powder River below Mason Dam, July 2008 (top) and the Channel Bed Early October 2008 (bottom). Compare the top photograph to figure C-2 to see the amount of seasonal lateral fluctuation. The bottom photograph shows the cobble bed substrate and the dense macrophyte and algal beds limiting mussel habitat.



**Figure C-2.** Powder River Riparian Habitat below Mason Dam. Note the large zone of fluctuation (area of exposed cobble) and the narrow extent of riparian vegetation. These features plus the presence of fish predators limits this habitat for spotted frog. The lack of shrub cover limits the habitat for riparian-dependent bird species. There is no habitat for listed plant species



**Figure C-3.** Powder River Riparian Habitat at the FS Recreation Area Bridge (top) and the Eastern Study Area Boundary (bottom). Evidence of lateral water level fluctuations is still evident, although reduced. TES habitat is limited by the same factors as listed in figure C-2.



**Figure C-4. Unnamed Phillips Lake Tributary, October 2007.** There is little sediment in the channel, with seasonal water level fluctuations of 6 to 12 inches. The high stream power, water level changes and narrowness of the riparian corridor limit the tributary as spotted frog and TES riparian bird species habitat.



Figure C-5c. Aspens with the 0.12 acre aspen clump along the tributary.




Figure C-5d. Aspen-dominated riparian wetland along the unnamed tributary.



**Figure C-6. Ponderosa Pine Forest in the Mason Dam Study Area.** The forest is open and generally lacks snags. The largest trees occur within or adjacent to the recreational areas.



Figure C-7. Young PIPO/CAGE pine forest (top) and mid-successional mixed forest (PSME/CAGE2) (bottom).





Figure C-8. Transmission line grassland (top) and parking lot grassland (below).



Figure C-9a. Talus Slope/Rock Outcrops along FS Road 1145. The slopes contain numerous human trails, including trails to the small outcrop openings in the top photo.



Figure C-9b. Aspen Seep East of FS Road 1145. Although supporting wetland plants and providing potential microhabitats for sensitive mosses, no sensitive moss species were located.



**Figure C-10. Boulders in the Powder River Recreation Area, July and October 2008.** The lichen flora on the boulders is diverse but contains common and widespread lichen species such as *Xanthoria elegans* (orange, bottom photo) and *Umbillicaria hyperborea* (dark brown, bottom photo).



combined with a lack of human disturbance and adjacent forest cover make this adjacent area suitable for TES habitat Figure C-11. Potential TES Enhancement Area. The rock outcrops with numerous fissures and small openings, enhancement.

## **APPENDIX D**

## PLANT SPECIES OBSERVED DURING TES FIELD ASSESSMENTS

							Т Т			-	ULLAND	_		
				MO	FO/SS	MM	Trib SS	GR	Talus	Pipo-1	Pipo-2	Pipo-3 Young	Young	Mixed
	NRCS													
St:	Veg PLANTS Status* Code	Scientific Name	Ime	٢	7	3a	3b	4	5	Та	7b	7c	7d	8
z	ABGR	Abies grandis									×			X
NN	I ACPL	Acer platanoides						х						
z	BEPA	Betula papyrifera						×						
z	JUOC	Juniperus occidentalis							×		×			
z	LAOC	Larix occidentalis								×				×
z	PICO	Pinus contorta								×				
z	OdId	Pinus ponderosa			Х		×	×	×	×	×	×	×	×
z	POBAT	Populus balsamifera ssp. trichoc	trichocarpa (P. trichocarpa)		Х	×								
Ν	POTR5	Populus tremuloides			Х		×		×					
z	PREM	Prunus emarginata			Х				×					
N	PSME	Pseudotsuga menziesii								Х	Х	Х		×
z	SAAM2	Salix amygdaloides			Х		×		X					
z	SALUC	Salix lucida ssp. caudata (S. las	lasiandra var. caudata)		Х									
Z	ALIN2	Alnus incana			Х	x	×							
z	AMAL2	Amelanchier alnifolia			X			х	×					
z	ARTR2	Artemisia tridentata						Х	X					
z	CELE3	Cercocarpus ledifolius						Х						
z	CHVI8	Chrysothamnus viscidiflorus						Х	X	×	х			
z	COSE16	5 Cornus sericea (C. stolonifera)			Х	×	Х							
z	CRD02	Crataegus douglasii			Х									
z	ERNA10	<ol> <li>Ericameria nauseosa (Chrysothamnus nauseosus)</li> </ol>	amnus nauseosus)					х						
Ζ	LOIN5	Lonicera involucrata			X									

Shrub N	MARE11	Mahonia repens				×		×	×	×	×	×
Shrub N	PRVI	Prunus virginiana					×					
Shrub N	PUTR2	Purshia tridentata				Х	Х	X				
Shrub N	RIAU	Ribes aureum	×		×		×					
Shrub N	RICE	Ribes cereum	×		×	×					×	
Shrub N	RIHU	Ribes hudsonianum			×				X			
Shrub N	RILA	Ribes lacustre			×							
Shrub N	<b>RIVI3</b>	Ribes viscosissimum						Х				
Shrub N	RONU	Rosa nutkana			X							
Shrub N	ROWO	Rosa woodsii		×	×		×		X		×	×
Shrub N	RUPA	Rubus parviflorus			X							
Shrub N	SAEA	Salix eastwoodiae	×									
Shrub NN	SOAU	Sorbus aucuparia	×									
Shrub N	SPBE2	Spiraea betulifolia	×									×
Shrub N	SYAL	Symphoricarpos albus			×		Х	×	×	Х	Х	×
Herb Monocol N	ACOC3	Achnatherum occidentale (Stipa occidentalis)				×					-	
Herb Monocol NN	AGCR	Agropyron cristatum				Х						
Herb Monocol NN	THIN6	Thinopyrum intermedium (Agropyron intermedium)				Х	Х					
Herb Monocol NN	THIN6	Thinopyrum intermedium (Agropyron trichophorum)				Х	Х	×	×			
Herb Monocol NN	AGST2	Agrostis stolonifera (A.alba var. stolonifera)	×	×	×							
Herb Monocol N	ALAE	Alopecurus aequalis		×								
Herb Monocol NN	ALPR3	Alopecurus pratensis		×								
Herb Monocol N	BESY	Beckmannia syzigachne		×								
Herb Monocol N	<b>BRCA5</b>	Bromus carinatus				Х		X	×			
Herb Monocol NN	BRTE	Bromus tectorum				Х	X	X			×	
Herb Monocol N	CARU	Calamagrostis rubescens				X		×	×	X		×
Herb Monocol N	CAMAM9	Calochortus macrocarpus var. macrocarpus						×	×	×		
Herb Monocol N	CAAM10	Carex amplifolia		×								
Herb Monocol N	CAAQA	Carex aquatilis var. aquatilis		×								
Herb Monocol N	CAAT3	Carex athrostachya		×								
Herb Monocol N	CAC011	Carex concinnoides										×
Herb Monocol N	CADE9	Carex deweyana			×							
Herb Monocol N	CAGE2	Carex geyeri				Х		×	×	X	X	×
Herb Monocol N	CAMI7	Carex microptera		×								
Herb Monocol N	CASU6	Carex subfusca		×								
Herb Monocol N	CILA2	Cinna latifolia			×							
Herb Monocol NN	DAGL	Dactylis glomerata	_			×						

Mason Dam Hydroelectric Project FERC No. P-12686

136

# Combined Vegetation and TES assesment Final Report May 2009

Elymus canadensis
(Sitanion hystrix)
balticus)
stellata)
Disporum trachycarpum)
(A.retrorsa)

x       x
· · · · · · · · · · · · · · · · · · ·
·       ·
× × ×
××
× ×
x
-
×
X
X         X

138

	Galium trifidum Galium triflorum Geranium viscosissimum Geum macrophyllum
× ×	
X	
×	
×	
x x	guttatus)

139

		-		-		-	-	<	
PHLI	Phacelia linearis			$\mid$		×		:	×
<b>PHPU5</b>	Phlox pulvinata						×		
P00C2	Polemonium occidentale			×					
POAV	Polygonum aviculare					X			
POBI7	Potentilla biennis		X						
POGL9	Potentilla glandulosa					X	X		
POGR9	Potentilla gracilis					X	X		
PORE5	Potentilla recta						×		
PRVU	Prunella vulgaris			×	×				
PSST7	Pseudognaphalium stramineum					×			
<b>PTAN2</b>	Pterospora andromedea						×		
<b>PYCA3</b>	Pyrrocoma carthamoides						×		
RAAQ	Ranunculus aquatilis	×							
RAGLG	Ranunculus glaberrimus var. glaberrimus						X		
RAUN	Ranunculus uncinatus				Х				
RUSA	Rumex salicifolius			×					
SESE2	Senecio serra						×		
SIOR	Sidalcea oregana			X					
SIME	Silene menziesii						X		
<b>SIOR3</b>	Silene oregana					X	×		×
SIAL2	Sisymbrium altissimum						×		
SOMIM	Solidago missouriensis var. missouriensis					×	X		
SYF02	Symphyotrichum foliaceum (Aster foliaceus)					X			Х
IdSYS	Symphyotrichum spathulatum var. intermedium					X			
N & NN TAOF	Taraxacum officinale					X			
THFE	Thalictrum fendleri								
TRDU	Tragopogon dubius					X			
TRLO	Trifolium longipes			×	X				
<b>TRRE3</b>	Trifolium repens			Х					
TRWO	Trifolium wormskioldii			Х					
N & NN URDI	Urtica dioica				Х				
VETH	Verbascum thapsus					×	X X		×
VEBR	Verbena bracteata					X			
<b>VEAM2</b>	Veronica americana			×					
VIOLA	Viola sp.		×		×				
	::				Í				

Mason Dam Hydroelectric Project FERC No. P-12686

Combined Vegetation and TES assesment Final Report May 2009

																, 100 J
_			×						าล	scopulii	Voodsia scopulina	Λ	WOSC	Z	<sup>-</sup> em Allies	Fem /
_			×						в	oregana	Voodsia oregana	Λ	WOOR	Z	<sup>-</sup> em Allies	Fem /
_			×	X	Х				ale	n hyem	Equisetum hyemale		ЕQHY	z	<sup>-</sup> em Allies	Fem /
_					X				se	n arven	Equisetum arvense		EQAR	Z	Fem Allies	Fem /

Key: Vegetation Type= N=Native NN=Nonnative U=Unknown PIPO-1=PIPO/SYAL PIPO-2=PIPO/CARU PIPO-3=PIPO/CAGE-mid Young=PIPO-CAGE-early

Mason Dam Hydroelectric Project FERC No. P-12686

Vegetation Type	Veg Status N=Native NN=Nonnative	NRCS PLANTS Code	Scientific Name
	U=Unknown		
Non-vasc lichen	z	<b>BRYOR2</b>	Bryoria sp.
Non-vasc lichen	Z	DEMI60	Dermatocarpon miniatum
Non-vasc lichen	Z	LEGA4	Lecanora garovaglii
Non-vasc lichen	N	LELI60	Leptogium lichenoides
Non-vasc lichen	N	LEVU2	Letharia vulpina
Non-vasc lichen	N	MEEL5	Melanelia elegantula
Non-vasc lichen	N	NOAB	Nodobryoria abbreviata
Non-vasc lichen	N	PHDE18	Phaeophyscia decolor
Non-vasc lichen	N	PHSC60	Phaeophyscia sciastra
Non-vasc lichen	N	UMHY2	Umbilicaria hyperborea
Non-vasc lichen	N	XAEL60	Xanthoria elegans
Liverwort	N	MAPO16	Marchantia polymorpha (outside study area)
Moss	N	DICRA8	Dicranum spp.
Moss	N	na	Distichum capillaceum
Moss	Ν	ENRH70	Encalypta rhaptocarpa (E. rhapdocarpa)
Moss	Ν	POHLI2	Pohlia sp.
Moss	N	ΡΟJU70	Polytrichum juniperinum

## **APPENDIX E**

## WILDLIFE SPECIES/SIGN OBSERVED DURING TES 2007 AND 2008 FIELD ASSESSMENTS

Table E-1. Wildlife Species or Sign Observed in the Mason Dam Study Area during TES 2007 and 2008 Field Assessments.	es or Sign	Observed i	n the Maso	n Dam Stud	y Area during	TES 2007 and	d 2008 Field A	Assessments.
Species	Open Water	Riparian Herb	Riparian Shrub	Mixed Forest	Open Pine Forest	Young Pine Forest	Grassland	Rock/Talus
Raptors								
<i>Aquila chrysaetus</i> Golden eagle				X				
Buteo jamaicensis Red Tailed Hawk	Х							X
Haliaeetus leucocephalus Bald eagle	X							
Pandion haliaetus Osprey	X							
Waterfowl								
Anas platyrhynchos Mallard	X							
Mergus merganser Common merganser	X							
Other Birds								
Cinclus mexicanus American dipper	X		X					
<i>Cyanocitta stelleri</i> Stellar's jay					X			

Table E-1. Continued				
Parus atricapillus Black capped chickadee		X		
<i>Parus gambeli</i> Mountain chickadee		X		
<i>Pica pica</i> Black-billed Magpie			X	
Corvus corax Raven				X
Picoides pubescens Downy woodpecker		X		
Sitta canadensis Red breasted nuthatch	Х	X		
<i>Sitta pygmaea</i> Pygmy nuthatch *		X		
<i>Certhia americana</i> Brown creeper	Х	X		
Sphyrapicus nuchalis Red-naped sapsucker*			X	
<i>Turdus migratorius</i> American robin*			X	
Hummingbird* Species unknown			X	
Salpinctes obsoletus Rock wren				X
Table E-1. Continued				
<i>Chaetura vauxi</i> Vaux's Swift				X

Caspian tern Sterna caspia	X							
Mammals								
<i>Odocoileus hemionus</i> Mule deer	X	X	Х	X	X	Х	Х	Х
<i>Cervus elaphus</i> Elk*						Х	Х	
Castor canadensis Beaver*			Х					
Taxidea taxus Badger*					X			
<i>Tamias amoenus</i> Yellow pine chipmunk					X			
<i>Tamiasciurus douglasii</i> Douglas squirrel				X	X			
Thomomys talpoides Northern pocket gopher*							Х	
Fish								
Perca flavescens Yellow perch (carcass)	X							
* Sign only (tracks, scat, nests, other)	sts, other)							

## **APPENDIX F**

## **VEGETATION STUDY DATA SHEETS**

## **APPENDIX F-1**

## **FS TES SURVEY FORMS**

## USDA FOREST SERVICE 2008 PLANT SURVEY FIELD FORM (® = Required Fields)

		General In	forma	ation		
1) SURVEY ID	® 061601S00MD0078	2) SURVEY	NAME:	Mason Dam	Project	
3) SURVEY ST	ATUS: ® COMPLETE	4) TARGET: ® TE	SP		5) SOURCE O	F WORK: CONTRACT
6) Survey Ty	<b>pe:</b> ® GENERAL / SYSTEM	ATIC				
7) Survey Fo	CUS: ® TERRESTRIAL					
8) Estimate o	of Survey Area Size (acr	res): 34.63	9) No.	of Travers	es: 8	
10) Elevatior	<b>n:</b> Min: 3910 Max: 43	75 Average: 409	90		11) Ele	vation UOM: Feet
12) State: ®	13) County: ®	14) Region:	R	15) Fo	orest: ®	16) District: ®
OR	Baker	06			16	01
the survey. (I.e	ers of Survey (Describe a ., north slopes, specific hab ncludes upland habitats o	itat types, certain soi	ls within	ertain fores	st conditions, si	urvey timing, etc.):
See areas lat	comments (Directions, ar beled "7a-1", "7a-2", "7b", ttachment 1 is located at	"7c", "7d", and "8"	of the a	attached ma	p (Attachmer	nt 1) for a description of

# **Survey Visits**

*Required.* Enter a Date (MM/DD/YYYY) and Examiners for each visit made.

19) VISIT DATE ®	20) LAST NAME ® AND FIRST NAME ® OF EXAMINERS FOR EACH VISIT
10/30/2007	GECY, LESLIE AND CHRISTIE, CHRIS
11/01/2007	GECY, LESLIE AND CHRISTIE, CHRIS
11/02/2007	GECY, LESLIE AND CHRISTIE, CHRIS
07/23/2008	GECY, LESLIE AND CHRISTIE, CHRIS
07/29/2008	GECY, LESLIE AND CHRISTIE, CHRIS

## **Target Species**

**Required.** List all targeted plant species (TES, INPA, special forest products, or other species of concern) that are the focus of the survey. It may be helpful to separate TES from INPA species by page or block if survey is for both purposes. Enter all the species individually using the NRCS *PLANTS* code and/or scientific name. All columns are required.

21) ® NRCS Plant Code	22) ® Scientific name	23) ® Suitable habitat found	24) ® Plant found	25) ® FS Site ID(s) for EOs (If EO forms completed)
CYFA	Cypripedium fasciculatum	no	no	
BOMI	Botrychium minganense	yes	no	
PHMU3	Phlox multiflora	yes	no	
RHNU4	Rhizomnium nudum	no	no	
SCPE9	Schistostega pennata	no	no	
LEBU5	Leptogium burnetiae	no	no	
LECY60	Leptogium cyanescens	no	no	

## **Species List of Surveyed Area**

**Optional.** List other species found during the survey. Record the NRCS *PLANTS* Code, scientific name or both. Indicate habitat (locally defined), lifeform and cover abundance (all optional). Indicate non-native plants with "X"

26) Completeness of species list: Complete 27) Cover Method (*if cover recorded*): Actual

28) Comments (e.g. details about species list approach, habitat focus, vegetation types or structure, etc.):

Only dominant plant information is provided below. See Attachment 2 for a complete species list for this survey.

29) NRCS Plant Code	30) Scientific Name	31) Life Form	32) Habitat	33) % Cover or Class	34) Non- native
PIPO	Pinus ponderosa		Upland Forest		n
PSME	Pseudotsuga menziesii		Upland Forest		n
PICO	Pinus contorta		Upland Forest		n
ABGR	Abies grandis		Upland Forest		n
JUOC	Larix occidentalis		Upland Forest		n
SYAL	Symphoricarpos albus		Upland Forest		n
PUTR2	Purshia tridentata		Upland Forest		n
MARE11	Mahonia repens		Upland Forest		n
CHVI8	Chrysothamnus viscidiflorus		Upland Forest		n
SPBE2	Spiraea betulifolia		Upland Forest		n
ROWO	Rosa woodsii		Upland Forest		n
THIN6	Thinopyrum intermedium (Agropyron trichophorum)		Upland Forest		у*
FEID	Festuca idahoensis		Upland Forest		n
CARU	Calamagrostis rubescens		Upland Forest		n
CAGE2	Carex geyeri		Upland Forest		n
BRCA5	Bromus carinatus		Upland Forest		n
КОМА	Koeleria macrantha (K. cristata)		Upland Forest		n
ACMI2	Achillea millefolium		Upland Forest		n
HEUN	Helianthella uniflora		Upland Forest		n
LUPIN	Lupinus spp.		Upland Forest		n
FRVI	Fragaria virginiana		Upland Forest		n
PHPR3	Phleum pratense		Upland Forest		y*
POPR	Poa pratensis		Upland Forest		у*
ELGL	Elymus glaucus		Upland Forest		n
ARCO9	Arnica cordifolia		Upland Forest		n

## **Optional Location Information**

Location information to represent the survey area may be recorded, in addition to entering the spatial feature in the application

			<u></u>		
35) USGS Quad Number:		36) U	SGS Quad Na	me: Blue Can	yon & Phillips Lake
37) Forest Quad Number:		38) F	orest Quad Na	ame:	
39) Legal Description: Re	equired where p	ublic land survey	y is available.		
Meridian:	Township and	Range:			
Section:	Q Sec:	QQ Sec:	QQQ Se	c: C	QQQQ Sec:
40) Latitude and Longitud	de (either in deg	rees, minutes, s	econds or in d	lecimal degree	es)
Geodetic Datum:					
Latitude: Degrees	N	Minutes	Sec	onds	
Longitude: Degrees	W	Minutes	Sec	onds	
GPS Datum:					
GPS Lat. Dec. Degrees:		GPS	Long. Dec. De	egrees:	
41) UTM					
UTM Datum: NAD 83		UTM Zo	one: 11T		
Easting: 0420984.0		Northing	g: 4947007.0		
Easting: 0420849.0		Northing	g: 4946928.0		
Easting: 0420780.0		Northing	g: 4946602.0		
Easting: 0420440.0		Northing	g: 4946141.6		
Easting: 0420708.2		Northing	g: 4946009.8		
Easting: 0420519.0		Northing	g: 4946192.0		
42) GPS Equipment: Ma	nufacturer: Garr	nin	Μ	lodel: V	
43) Metes and Bounds					

## 44) Directions to Survey Area

From Baker City, Oregon travel southwest (towards Sumpter) on State Highway 7 for approximately 16 miles until you reach the Powder River Recreation Area. Turn left at the second entrance and continue west to the parking area closest to the dam. The survey area can be accessed from there (see Attachments 1).

## 45) Sketch of Survey Area

	- Ale
SEE ATTACHMENT 1	

ATTACHMENT 2

# COMPLETE SPECIES LIST OF UPLAND FOREST TESP SURVEY

				Ved Status
NRCS PLANTS	Scientific Name	Vegetation Type	Habitat	N=Native NN=Nonnative
Code				U=Unknown
ABGR	Abies grandis	Tree	Upland Forest	Z
JUOC	Juniperus occidentalis	Tree	Upland Forest	Z
LAOC	Larix occidentalis	Tree	Upland Forest	N
PICO	Pinus contorta	Tree	Upland Forest	N
DIPO	Pinus ponderosa	Tree	Upland Forest	N
PSME	Pseudotsuga menziesii	Tree	Upland Forest	Z
CHVI8	Chrysothamnus viscidiflorus	Shrub	Upland Forest	N
MARE11	Mahonia repens	Shrub	Upland Forest	N
PUTR2	Purshia tridentata	Shrub	Upland Forest	Ζ
RIHU	Ribes hudsonianum	Shrub	Upland Forest	Z
RICE	Ribes cereum	Shrub	Upland Forest	Z
<b>RIVI3</b>	Ribes viscosissimum	Shrub	Upland Forest	Z
ROWO	Rosa woodsii	Shrub	Upland Forest	Z
SPBE2	Spiraea betulifolia	Shrub	Upland Forest	Z
SYAL	Symphoricarpos albus	Shrub	Upland Forest	Z
<b>BRCA5</b>	Bromus carinatus	Herb Monocot	Upland Forest	Z
BRTE	Bromus tectorum	Herb Monocot	Upland Forest	NN
CARU	Calamagrostis rubescens	Herb Monocot	Upland Forest	z
CAMAM9	Calochortus macrocarpus var. macrocarpus	Herb Monocot	Upland Forest	z
CAC011	Carex concinnoides	Herb Monocot	Upland Forest	z
CAGE2	Carex geyeri	Herb Monocot	Upland Forest	z
ELEL5	Elymus elymoides (Sitanion hystrix)	Herb Monocot	Upland Forest	z
ELGL	Elymus glaucus	Herb Monocot	Upland Forest	z
FEID	Festuca idahoensis	Herb Monocot	Upland Forest	Z
FESU	Festuca subulata	Herb Monocot	Upland Forest	z
FRAT	Fritillaria atropurpurea	Herb Monocot	Upland Forest	z
IRMI	Iris missouriensis	Herb Monocot	Upland Forest	z
KOMA	Koeleria macrantha (K. cristata)	Herb Monocot	Upland Forest	z

Combined Vegetation and TES assesment Final Report May 2009

153

	-			
PHPR3	Phleum pratense	Herb Monocot	Upland Forest	NN
POPR	Poa pratensis	Herb Monocot	Upland Forest	NN
POSE	Poa secunda (P. sandbergii)	Herb Monocot	Upland Forest	z
PRTR4	Prosartes trachycarpa (Disporum trachycarpum)	Herb Monocot	Upland Forest	Z
STAM2	Streptopus amplexifolius	Herb Monocot	Upland Forest	Z
THIN6	Thinopyrum intermedium (Agropyron trichophorum)	Herb Monocot	Upland Forest	NN
TRGRG2	Triteleia grandiflora var. grandiflora	Herb Monocot	Upland Forest	z
ACM12	Achillea millefolium	Dicot	Upland Forest	N & NN
ADBI	Adenocaulon bicolor	Dicot	Upland Forest	Z
AGGR	Agoseris grandiflora	Dicot	Upland Forest	Z
ANPI	Anemone piperi	Dicot	Upland Forest	Z
<b>ANLU2</b>	Antennaria luzuloides	Dicot	Upland Forest	Ζ
ANRO2	Antennaria rosea	Dicot	Upland Forest	Z
AQFO	Aquilegia formosa	Dicot	Upland Forest	Z
ARCO9	Arnica cordifolia	Dicot	Upland Forest	Z
ARSO2	Arnica sororia	Dicot	Upland Forest	Z
ARDR4	Artemisia dracunculus	Dicot	Upland Forest	Z
ARLU	Artemisia Iudoviciana	Dicot	Upland Forest	Z
ASPU9	Astragalus purshii	Dicot	Upland Forest	z
CALI4	Castilleja linariifolia	Dicot	Upland Forest	Z
CHUM	Chimaphila umbellata	Dicot	Upland Forest	Z
CIAR4	Cirsium arvense	Dicot	Upland Forest	NN
CICA6	Cirsium canovirens	Dicot	Upland Forest	Z
CLHI	Clematis hirsutissima	Dicot	Upland Forest	Z
CYOF	Cynoglossum officinale	Dicot	Upland Forest	NN
DIAR	Dianthus armeria	Dicot	Upland Forest	NN
ERCO5	Erigeron corymbosus	Dicot	Upland Forest	z
ERPU2	Erigeron pumilus	Dicot	Upland Forest	z
ERLA6	Eriophyllum lanatum	Dicot	Upland Forest	z
EUCO36	Eurybia conspicua (Aster conspicuus)	Dicot	Upland Forest	z
FRVI	Fragaria virginiana	Dicot	Upland Forest	z
FRSP	Frasera speciosa	Dicot	Upland Forest	z
GABO2	Galium boreale	Dicot	Upland Forest	z
<b>GEVI2</b>	Geranium viscosissimum	Dicot	Upland Forest	z

Combined Vegetation and TES assesment Final Report May 2009

GETR	Geum triflorum	Dicot	Upland Forest	N
HEUN	Helianthella uniflora	Dicot	Upland Forest	Z
HISCA	Hieracium scouleri var. albertinum	Dicot	Upland Forest	Z
IPAG	Ipomopsis aggregata	Dicot	Upland Forest	Z
LIRU4	Lithospermum ruderale	Dicot	Upland Forest	N
LOTR2	Lomatium triternatum	Dicot	Upland Forest	Z
LULE3	Lupinus leucophyllus	Dicot	Upland Forest	Z
LUSES2	Lupinus sericeus ssp. sericeus	Dicot	Upland Forest	Z
LUPIN	Lupinus sp.	Dicot	Upland Forest	Z
MIPE	Mitella pentandra	Dicot	Upland Forest	N
PACA15	Packera cana	Dicot	Upland Forest	Z
PESP	Penstemon speciosus	Dicot	Upland Forest	Z
PHLI	Phacelia linearis	Dicot	Upland Forest	Z
<b>PHPU5</b>	Phlox pulvinata	Dicot	Upland Forest	Z
POGL9	Potentilla glandulosa	Dicot	Upland Forest	Z
POGR9	Potentilla gracilis	Dicot	Upland Forest	Z
<b>PORE5</b>	Potentilla recta	Dicot	Upland Forest	NN
PTAN2	Pterospora andromedea	Dicot	Upland Forest	Z
PYCA3	Pyrrocoma carthamoides	Dicot	Upland Forest	Z
RAGLG	Ranunculus glaberrimus var. glaberrimus	Dicot	Upland Forest	Z
SIME	Silene menziesii	Dicot	Upland Forest	Z
<b>SIOR3</b>	Silene oregana	Dicot	Upland Forest	Z
SYFO2	Symphyotrichum foliaceum (Aster foliaceus)	Dicot	Upland Forest	Z
THFE	Thalictrum fendleri	Dicot	Upland Forest	z
VETH	Verbascum thapsus	Dicot	Upland Forest	NN
CYFR2	Cystopteris fragilis	Fern Allies	Upland Forest	Z

## **USDA FOREST SERVICE 2008** PLANT SURVEY FIELD FORM (® = Required Fields)

		General Ir	nforma	ation			
1) SURVEY ID	® 061601S00MD004	2) SURVEY	NAME:	MASON DAM	1 Pro	JECT	
3) SURVEY ST	ATUS: ® COMPLETE	4) TARGET: ® TE	SP		5) S	OURCE O	F WORK: CONTRACT
6) Survey Ty	<b>pe:</b> ® General, System	ATIC					
7) Survey Fo	<b>cus:</b> ® Terrestrial, Fe	ATURES					
8) Estimate o	of Survey Area Size (acr	res): 4.15	9) No.	of Travers	es: 4	1	
10) Elevation: Min: 3951         Max: 4354         Average: 4152         11) Elevation UOM: Feet							
					16) District: ®		
OR	BAKER	06		16			01
the survey. (I.e Survey area	ers of Survey (Describe a ., north slopes, specific hab consists of seeded grassl sting transmission line cro	itat types, certain so ands located adja	oils withir cent to	the Mason [	st con	ditions, sı	ırvey timing, etc.):
See areas lat	<b>comments</b> <i>(Directions, ar</i> beled "4a" and "4b" of the he end of all of the Maso	attached map (At	tachme	nt 1) for a de			,

**Survey Visits** *Required.* Enter a Date (MM/DD/YYYY) and Examiners for each visit made.

19) VISIT DATE ®	20) LAST NAME ® AND FIRST NAME ® OF EXAMINERS FOR EACH VISIT
7/23/2008	GECY, LESLIE AND CHRISTIE, CHRIS
10/31/2007	GECY, LESLIE AND CHRISTIE, CHRIS

## **Target Species**

**Required.** List all targeted plant species (TES, INPA, special forest products, or other species of concern) that are the focus of the survey. It may be helpful to separate TES from INPA species by page or block if survey is for both purposes. Enter all the species individually using the NRCS *PLANTS* code and/or scientific name. All columns are required.

21) ® NRCS Plant Code	22) ® Scientific name	23) ® Suitable habitat found	24) ® Plant found	25) ® FS Site ID(s) for EOs (If EO forms completed)
CAMAM	Calochortus macrocarpus var. maculosus	no	no	
BOCA5	Botrychium campestre	no	no	
			1	
<u> </u>				
<u> </u>				
		<u> </u>	<u> </u>	
		<u> </u>		<u> </u>

## **Species List of Surveyed Area**

Optional. List other species found during the survey. Record the NRCS *PLANTS* Code, scientific name or both. Indicate habitat (locally defined), lifeform and cover abundance (all optional). Indicate non-native plants with "X"
26) Completeness of species list: Complete
27) Cover Method (*if cover recorded*): Actual

28) Comments (e.g. details about species list approach, habitat focus, vegetation types or structure, etc.):

Only dominant plant information is provided below. See Attachment 2 for a complete species list for this survey.

29) NRCS Plant Code	30) Scientific Name	31) Life Form	32) Habitat	33) % Cover or Class	34) Non- native
PIPO	Pinus ponderosa		Dry Grassland		n
n/a	Horticultural spp. (shrubs)		Dry Grassland		у*
ARTR2	Artemisia tridentata		Dry Grassland		n
MARE11	Mahonia repens		Dry Grassland		n
CHRYS	Chrysothamnus spp.		Dry Grassland		n
AGCR	Agropyron cristatum Thinopyrum intermedium (Agropyron		Dry Grassland		y*
THIN6	intermedium)		Dry Grassland		у*
BRTE	Bromus tectorum		Dry Grassland		у*
FEID	Festuca idahoensis		Dry Grassland		n
EPBR3	Epilobium brachycarpum (E. paniculatum)		Dry Grassland		n
THIN6	Thinopyrum intermedium (Agropyron trichophorum)		Dry Grassland		у*
KOMA	Koeleria macrantha (K. cristata)		Dry Grassland		n
PHPR3	Phleum pratense		Dry Grassland		у*
CARU	Calamagrostis rubescens		Dry Grassland		n
CAGE2	Carex geyeri		Dry Grassland		n
ACMI2	Achillea millefolium		Dry Grassland		n

1	in addition to ent	1			2		
35) USGS Quad Number:			36) USGS	Quad	Name:	Blue Canyon & Phillips Lake	
37) Forest Quad Number	:		38) Forest Quad Name:				
39) Legal Description: Re	quired where put	olic land s	survey is a	vailabl	e.		
Meridian:	Township and R	Range:					
Section:	Q Sec:	QQ Sec:		QQQ	Sec:	QQQQ Sec:	
40) Latitude and Longitue	de (either in degre	ees, minu	tes, secor	nds or i	n decim	al degrees)	
Geodetic Datum:							
Latitude: Degrees	N	Minute	s	S	econds	;	
Longitude: Degrees	W	Minute	S	S	econds	•	
GPS Datum:							
GPS Lat. Dec. Degrees:			GPS Lon	g. Dec.	Degree	es:	
41) UTM							
UTM Datum: NAD 83		U	TM Zone:	11T			
Easting: 0420994.0		Ν	orthing: 4	947078.	.0		
Easting: 0420618.0		N	orthing: 4	946078.	.0		
42) GPS Equipment: Ma	nufacturer: Garmi	n			Model	: V	
43) Metes and Bounds							

## **Optional Location Information**

Location information to represent the survey area may be recorded

## 44) Directions to Survey Area

From Baker City, Oregon travel southwest (towards Sumpter) on State Highway 7 for approximately 16 miles until you reach the Powder River Recreation Area. Turn left at the second entrance and continue west to the parking area closest to the dam. The survey area can be accessed from there.

## .45) Sketch of Survey Area

	- Ale
SEE ATTACHMENT 1	

				Ved Status
NRCS				N-Native
PLANTS	Scientific Name	Vegetation Type	Habitat	NN=Nonnative
apon				U=Unknown
ACPL	Acer platanoides	Tree	Dry Grassland	NN
BEPA	Betula papyrifera	Tree	Dry Grassland	Ν
DIPO	Pinus ponderosa	Tree	Dry Grassland	Ν
AMAL2	Amelanchier alnifolia	Shrub	Dry Grassland	N
ARTR2	Artemisia tridentata	Shrub	Dry Grassland	N
CELE3	Cercocarpus ledifolius	Shrub	Dry Grassland	N
CHVI8	Chrysothamnus viscidiflorus	Shrub	Dry Grassland	N
ERNA10	Ericameria nauseosa (Chrysothamnus nauseosus)	Shrub	Dry Grassland	N
MARE11	Mahonia repens	Shrub	Dry Grassland	N
PUTR2	Purshia tridentata	Shrub	Dry Grassland	Ν
RICE	Ribes cereum	Shrub	Dry Grassland	Ν
ACOC3	Achnatherum occidentale (Stipa occidentalis)	Herb Monocot	Dry Grassland	Ν
AGCR	Agropyron cristatum	Herb Monocot	Dry Grassland	NN
<b>BRCA5</b>	Bromus carinatus	Herb Monocot	Dry Grassland	Ν
BRTE	Bromus tectorum	Herb Monocot	Dry Grassland	NN
CARU	Calamagrostis rubescens	Herb Monocot	Dry Grassland	Ν
CAGE2	Carex geyeri	Herb Monocot	Dry Grassland	Ν
DAGL	Dactylis glomerata	Herb Monocot	Dry Grassland	NN
ELEL5	Elymus elymoides (Sitanion hystrix)	Herb Monocot	Dry Grassland	Z
FEID	Festuca idahoensis	Herb Monocot	Dry Grassland	Z
KOMA	Koeleria macrantha (K. cristata)	Herb Monocot	Dry Grassland	Z
PHPR3	Phleum pratense	Herb Monocot	Dry Grassland	NN
POBU	Poa bulbosa	Herb Monocot	Dry Grassland	NN
POPR	Poa pratensis	Herb Monocot	Dry Grassland	NN
POSE	Poa secunda (P. sandbergii)	Herb Monocot	Dry Grassland	Z
THIN6	Thinopyrum intermedium (Agropyron intermedium)	Herb Monocot	Dry Grassland	NN
THIN6	Thinopyrum intermedium (Agropyron trichophorum)	Herb Monocot	Dry Grassland	NN
ACM12	Achillea millefolium	Dicot	Dry Grassland	N & NN
AMPA	Amaranthus palmeri	Dicot	Dry Grassland	z

# **COMPLETE SPECIES LIST OF DRY GRASSLANDS TESP SURVEY**

Combined Vegetation and TES assesment Final Report May 2009

160

AMMEM2	Amsinckia menziesii var. menziesii (A.retrorsa)	Dicot	Dry Grassland	z
ANLU2	Antennaria luzuloides	Dicot	Dry Grassland	Ν
APAN2	Apocynum androsaemifolium	Dicot	Dry Grassland	Z
ARHI	Arabis hirsutus	Dicot	Dry Grassland	Z
<b>BASA3</b>	Balsamorhiza sagittata	Dicot	Dry Grassland	Z
CED13	Centaurea diffusa	Dicot	Dry Grassland	NN
CHCH	Chenopodium chenopodioides	Dicot	Dry Grassland	Z
CIAR4	Cirsium arvense	Dicot	Dry Grassland	NN
CIVU	Cirsium vulgare	Dicot	Dry Grassland	NN
CYOF	Cynoglossum officinale	Dicot	Dry Grassland	NN
EPBR3	Epilobium brachycarpum (E. paniculatum)	Dicot	Dry Grassland	Z
ERCH4	Erigeron chrysopsidis	Dicot	Dry Grassland	Z
ERPU2	Erigeron pumilus	Dicot	Dry Grassland	Z
GATR3	Galium triflorum	Dicot	Dry Grassland	Z
GRNA	Grindelia nana	Dicot	Dry Grassland	Z
LASE	Lactuca serriola	Dicot	Dry Grassland	NN
LATHY	Lathyrus sp.	Dicot	Dry Grassland	U
LOTR2	Lomatium triternatum	Dicot	Dry Grassland	Z
LULE3	Lupinus leucophyllus	Dicot	Dry Grassland	Z
MACA2	Machaeranthera canescens	Dicot	Dry Grassland	Z
<b>MAGR3</b>	Madia gracilis	Dicot	Dry Grassland	Z
MELU	Medicago lupulina	Dicot	Dry Grassland	NN
MESA	Medicago sativa	Dicot	Dry Grassland	NN
MEOF	Melilotus officinalis (M. alba)	Dicot	Dry Grassland	NN
PENST	Penstemon sp.	Dicot	Dry Grassland	Z
PHLI	Phacelia linearis	Dicot	Dry Grassland	Z
POAV	Polygonum aviculare	Dicot	Dry Grassland	NN
POGL9	Potentilla glandulosa	Dicot	Dry Grassland	Z
POGR9	Potentilla gracilis	Dicot	Dry Grassland	Z
PSST7	Pseudognaphalium stramineum	Dicot	Dry Grassland	Z
<b>SIOR3</b>	Silene oregana	Dicot	Dry Grassland	Z
SOMIM	Solidago missouriensis var. missouriensis	Dicot	Dry Grassland	z
SYFO2	Symphyotrichum foliaceum (Aster foliaceus)	Dicot	Dry Grassland	Z
SYSPI	Symphyotrichum spathulatum var. intermedium	Dicot	Dry Grassland	z

161

# Combined Vegetation and TES assesment Final Report May 2009

TAOF	Taraxacum officinale	Dicot	Dry Grassland	N & NN
TRDU	Tragopogon dubius	Dicot	Dry Grassland	NN
VETH	Verbascum thapsus	Dicot	Dry Grassland	NN
VEBR	Verbena bracteata	Dicot	Dry Grassland	Z

## USDA FOREST SERVICE 2008 PLANT SURVEY FIELD FORM (® = Required Fields)

		General Inform	ation		
1) SURVEY ID	:®® 061601S00MD00	5 2) SURVEY NAME:	MASON DAM PRO	OJECT	
3) SURVEY ST	ATUS: ® COMPLETE	4) TARGET: ® TESP	5) S		RK: CONTRACT
6) Survey Ty	<b>pe:</b> ® General, Systema	TIC			
7) Survey Fo	CUS: ® TERRESTRIAL				
8) Estimate o	of Survey Area Size (acr	es): 5.93 9) No	. of Traverses:	4	
10) Elevatior	<b>ı:</b> Min: 3948 Max: 405	2 Average: 3	967	11) Elevatio	n UOM: Feet
12) State: ®	13) County: ®	nty: ® 14) Region: ® 15) Forest:			
OR	Baker	06	16		01
the survey. (I.e This survey ir recreation are additional sm	ers of Survey (Describe an e., north slopes, specific habi includes rock/talus slope h ea parking lot and the adja all rock outcrop area sout	tat types, certain soils with abitat primarily located o acent Black Mountain Ro heast of Mason Dam.	n certain forest con on a steep slope b oad, east of Maso	nditions, survey between the M on Dam. Also i	<i>timing, etc.):</i> Iason Dam
See area labe	comments (Directions, an eled "5" of the attached m all of the Mason Dam Pro	ap (Attachment 1) for a	·		hment 1 is located

# **Survey Visits**

## *Required.* Enter a Date (MM/DD/YYYY) and Examiners for each visit made.

19) VISIT DATE ®	20) LAST NAME ® AND FIRST NAME ® OF EXAMINERS FOR EACH VISIT
10/31/2007	GECY, LESLIE AND CHRISTIE, CHRIS
7/23/2008	GECY, LESLIE AND CHRISTIE, CHRIS

## **Target Species**

**Required.** List all targeted plant species (TES, INPA, special forest products, or other species of concern) that are the focus of the survey. It may be helpful to separate TES from INPA species by page or block if survey is for both purposes. Enter all the species individually using the NRCS *PLANTS* code and/or scientific name. All columns are required.

21) ® NRCS Plant Code	22) ® Scientific name	23) ® Suitable habitat found	24) ® Plant found	25) ® FS Site ID(s) for EOs (If EO forms completed)
CRST2	Cryptogramma stelleri	yes	no	
MIHY	Mimulus hymenophyllus	no	no	
SCPE9	Schistostega pennata	no	no	

# **Species List of Surveyed Area**

	tat (locally defined), lifeform and cover abundan eness of species list: Complete 27) Cover		d (if cover recorded):		
	nts (e.g. details about species list approach, hat				) <i>.</i>
20) Commer	te.g. details about species list approach, hat	παι τουμ	s, vegetation types o	i siluciule, eic	.).
Only domina	nt plant information is provided below. See Atta	chment	2 for a complete spe	cies list for this	survey.
29) NRCS Plant Code	30) Scientific Name	31) Life Form	32) Habitat	33) % Cover or Class	34) Non- native
PIPO	Pinus ponderosa		Rock/talus slope		n
POTR5	Populus tremuloides		Rock/talus slope		n
AMAL2	Amelanchier alnifolia		Rock/talus slope		n
RIAU	Ribes aureum		Rock/talus slope		n
CHVI8	Chrysothamnus viscidiflorus		Rock/talus slope		n
ARTR2	Artemisia tridentata		Rock/talus slope		n
PUTR2	Purshia tridentata		Rock/talus slope		n
JUOC	Juniperus occidentalis		Rock/talus slope		n
FEID	Festuca idahoensis		Rock/talus slope		n
AGCR	Agropyron cristatum		Rock/talus slope		у*
BRTE	Bromus tectorum		Rock/talus slope		у*
		<u> </u>			

	O	otional	Location	Information
--	---	---------	----------	-------------

Location information to represent the survey area may be recorded,

			feature in the application		
35) USGS Quad Numb	er:	36) L	JSGS Quad Name:	Blue Canyon, Phillips Lake	
37) Forest Quad Numb	ber:	38) F	orest Quad Name:		
39) Legal Description:	Required where p	oublic land surve	y is available.		
Meridian:	Township and	d Range:			
Section:	Q Sec:	QQ Sec:	QQQ Sec:	QQQQ Sec:	
40) Latitude and Long	itude (either in deg	grees, minutes, s	econds or in decim	nal degrees)	
Geodetic Datum:					
Latitude: Degrees	N	Minutes	Seconds	s	
Longitude: Degrees	W	Minutes	Seconds	s	
GPS Datum:					
GPS Lat. Dec. Degrees	GPS Lat. Dec. Degrees: GPS Long. Dec. Degrees:				
41) UTM					
UTM Datum: NAD 83		UTM Z	one: 11T		
Easting: 0421023.0					
42) GPS Equipment: Manufacturer: Garmin     Model: V					
43) Metes and Bounds	5				
43) Metes and Bounds	•				

## 44) Directions to Survey Area

From Baker City, Oregon travel southwest (towards Sumpter) on State Highway 7 for approximately 16 miles until you reach the Powder River Recreation Area. Turn left at the second entrance and continue west to the parking area closest to the dam. The survey area can be accessed from there (see Attachment 1).

## 45) Sketch of Survey Area

	- AAAAAAAAAAAAAAAAAAAAAAAAAAAAAAAAAAAA
SEE ATTACHMENT 1	
SEE ATTACHMENT T	

~
Ű
2
SUI
6
ËS
E
Ē
Ľ O
S
Ĩ
AL
5
ŠČ
2
Ľ
0
S
Ë
S
Ë
Щ
S
Ш
ш
μ
õ
Õ

JUOC Jun PIPO Pin	Scientific Name	Vegetation Type	Habitat	Veg Status N=Native NN=Nonnative U=Unknown
	Juniperus occidentalis	Tree	Rock/talus slope	z
	Pinus ponderosa	Tree	Rock/talus slope	Ν
POTR5 Pop	Populus tremuloides	Tree	Rock/talus slope	Z
PREM Prui	Prunus emarginata	Tree	Rock/talus slope	Z
SAAM2 SAAM2	Salix amygdaloides	Tree	Rock/talus slope	N
AMAL2 AM6	Amelanchier alnifolia	Shrub	Rock/talus slope	N
ARTR2 Arte	Artemisia tridentata	Shrub	Rock/talus slope	N
CHVI8 Chr	Chrysothamnus viscidiflorus	Shrub	Rock/talus slope	N
PRVI Prui	Prunus virginiana	Shrub	Rock/talus slope	N
PUTR2 Purc	Purshia tridentata	Shrub	Rock/talus slope	N
RIAU RIbe	Ribes aureum	Shrub	Rock/talus slope	N
ROWO Ros	Rosa woodsii	Shrub	Rock/talus slope	N
SYAL Syn	Symphoricarpos albus	Shrub	Rock/talus slope	N
AGCR Agr	Agropyron cristatum	Herb Monocot	Rock/talus slope	NN
BRTE Bro	Bromus tectorum	Herb Monocot	Rock/talus slope	NN
FEID Fes	Festuca idahoensis	Herb Monocot	Rock/talus slope	Z
HOJU Hor	Hordeum jubatum	Herb Monocot	Rock/talus slope	N
THIN6 Thir	Thinopyrum intermedium (Agropyron intermedium)	Herb Monocot	Rock/talus slope	NN
THIN6 Thir	Thinopyrum intermedium (Agropyron trichophorum)	Herb Monocot	Rock/talus slope	NN
CIAR4 Cirs	Cirsium arvense	Dicot	Rock/talus slope	NN
CIVU Cirs	Cirsium vulgare	Dicot	Rock/talus slope	NN
CYOF Cyn	Cynoglossum officinale	Dicot	Rock/talus slope	NN
DIFU2 Dip	Dipsacus fullonum (D. sylvestris)	Dicot	Rock/talus slope	NN
ERHE2 Eric	Eriogonum heracleoides	Dicot	Rock/talus slope	Z
ERST4 Erio	Eriogonum strictum	Dicot	Rock/talus slope	Z
EUOC4 Eut	Euthamia occidentalis (Solidago occidentalis)	Dicot	Rock/talus slope	Z
GATR2 Gali	Galium trifidum	Dicot	Rock/talus slope	Z
HECY2 Heu	Heuchera cylindrica	Dicot	Rock/talus slope	Z

Combined Vegetation and TES assesment Final Report May 2009

MEOF	Melilotus officinalis	Dicot	Rock/talus slope	NN
NECA2	Nepeta cataria	Dicot	Rock/talus slope	NN
PEDE4	Penstemon deustus	Dicot	Rock/talus slope	Z
RAGLG	Ranunculus glaberrimus var. glaberrimus	Dicot	Rock/talus slope	Z
SESE2	Senecio serra	Dicot	Rock/talus slope	Z
SIAL2	Sisymbrium altissimum	Dicot	Rock/talus slope	NN
SOMIM	Solidago missouriensis var. missouriensis	Dicot	Rock/talus slope	Z
VETH	Verbascum thapsus	Dicot	Rock/talus slope	NN
CYFR2	Cystopteris fragilis	Fern Allies	Rock/talus slope	Z
ЕQНҮ	Equisetum hyemale	Fern Allies	Rock/talus slope	Z
WOOR	Woodsia oregana	Fern Allies	Rock/talus slope	N
WOSC	Woodsia scopulina	Fern Allies	Rock/talus slope	z

## USDA FOREST SERVICE 2008 PLANT SURVEY FIELD FORM (® = Required Fields)

		General Informat	ion		
I) SURVEY ID:	® 061601S00MD002	2) SURVEY NAME: M	ASON DAM		
3) SURVEY ST	ATUS: ® COMPLETE	4) TARGET: ® TESP	5) SOURCE O	F WORK: CONTRACT	
ა) Survey Ty	<b>pe:</b> ® General / System	ATIC			
/) Survey Fo	cus: ® Riparian				
8) Estimate of Survey Area Size (acres): 0.59       9) No. of Traverses: 6					
0) Elevation	<b>:</b> Min: 3919 Max: 392	4 Average	11) Elev	vation UOM: Feet	
12) State: ®	13) County: ®	14) Region: ®	15) Forest: ®	16) District: ®	
OR	Baker	06	16	01	
	ncludes riparian wetland h Dam downstream to the g	abitats that occur along the auging station.	north and south banks	of the Powder River	
18) Survey C	omments (Directions, ar	ea description, specific con	nments by visit date, etc	s.):	

## **Survey Visits**

## Required. Enter a Date (MM/DD/YYYY) and Examiners for each visit made.

19) VISIT DATE ®	20) LAST NAME ® AND FIRST NAME ® OF EXAMINERS FOR EACH VISIT
11/02/2007	GECY, LESLIE AND CHRISTIE, CHRIS
07/02/2008	GECY, LESLIE AND CHRISTIE, CHRIS

## **Target Species**

**Required.** List all targeted plant species (TES, INPA, special forest products, or other species of concern) that are the focus of the survey. It may be helpful to separate TES from INPA species by page or block if survey is for both purposes. Enter all the species individually using the NRCS *PLANTS* code and/or scientific name. All columns are required.

21) ® NRCS Plant Code	22) ® Scientific name	23) ® Suitable habitat found	24) ® Plant found	25) ® FS Site ID(s) for EOs (If EO forms completed)
PLOR3	Pleuropogon oregonus	no	no	
CALAA	Carex lasiocarpa var. americana	yes	no	
CARE4	Carex retrorsa	yes	no	
CYLUL	Cyperus lupulinus ssp. lupulinus	yes	no	
ELBO	Eleocharis bolanderi	yes	no	
PHMI7	Phacelia minutissima	yes	no	
PLOB	Platanthera obtusata	yes	no	
TRDO	Trifolium douglasii	yes	no	
ELBR5	Elatine brachysperma	no	no	
RORA	Rotala ramosior	no	no	
LEBU5	Leptogium burnetiae	yes	no	
LECY60	Leptogium cyanescens	yes	no	
			-	

Species List of Surveyed Area								
	st other species found during the sur itat (locally defined), lifeform and cov							
26) Comple	teness of species list: Complete	27) Cover	Method (if	cover recorded):	Actual			
28) Comments (e.g. details about species list approach, habitat focus, vegetation types or structure, etc.):								
Only dominant plant information is provided below. See Attachment 2 for a complete species list for this survey.								
29) NRCS Plant Code	30) Scientific Name		31) Life Form	32) Habitat	33) % Cover or Class	34) Non- native		
PIPO	Pinus ponderosa			Riparian shrub/ wetland		n		
POBAT	Populus balsamifera ssp. trichocarp trichocarpa)	ра (Р.		Riparian shrub/ wetland		n		
ALIN2	Alnus incana			Riparian shrub/ wetland		n		
COSE16	Cornus sericea (C. stolonifera)			Riparian shrub/ wetland		n		
SAAM2	Salix amygdaloides			Riparian shrub/ wetland		n		
AGST2	Agrostis stolonifera (A.alba var. stol	onifera)		Riparian shrub/ wetland		У*		
CAAM10	Carex amplifolia			Riparian shrub/ wetland		n		
CAAQA	Carex aquatilis var. aquatilis			Riparian shrub/ wetland		n		

Location information to represent the survey area may be recorded, in addition to entering the spatial feature in the application

35) USGS Quad Number:	36) USGS Quad Name: Blue Canyon & Phillips Lake						
37) Forest Quad Number:	38) Forest Quad Name:						
39) Legal Description: Required where public land	survey is available						
Meridian: Township and Range:							
	000 5						
Section:Q Sec:QQ Sec:	QQQ Sec: QQQQ Sec:						
40) Latitude and Longitude (either in degrees, minu	utes, seconds or in decimal degrees)						
Geodetic Datum:							
Latitude: Degrees N Minute	es Seconds						
Longitude: Degrees W Minute	es Seconds						
GPS Datum:							
GPS Lat. Dec. Degrees:	GPS Long. Dec. Degrees:						
41) UTM							
UTM Datum: NAD 83	JTM Zone: 11⊺						
Easting: 0421032.0	lorthing: 4947029.0						
Easting: 0420922.0 Northing: 4947057.0							
Easting: 0420935.0 Northing: 4947080.0							
42) GPS Equipment: Manufacturer: Garmin       Model: V							
43) Metes and Bounds							

## 44) Directions to Survey Area

From Baker City, Oregon travel southwest (towards Sumpter) on State Highway 7 for approximately 16 miles until you reach the Powder River Recreation Area. Turn left at the second entrance and continue west to the parking area closest to the dam. The survey area can be accessed from there (see Attachment 1).

## 45) Sketch of Survey Area

COMPLETE SPECIES LIST OF POWDER RIVER RIPARIAN WETLANDS TESP SURVEY

Construction         Scientific Name         Vegetation         Habitat           Populus belsamifera ssp. trichocarpa (P. trichocarpa)         Tree         Riparian shrub/welland         N           Populus belsamifera ssp. trichocarpa (P. trichocarpa)         Tree         Riparian shrub/welland         N           Populus termuloides         Populus termuloides         Tree         Riparian shrub/welland         N           Populus septimized         Tree         Riparian shrub/welland         N         N           Salix strub/welland         Tree         Riparian shrub/welland         N           Ameliancia         Tree         Riparian shrub/welland         N           Ameliancia         Sinub         Riparian shrub/welland         N           Corrus serices of C. stolonifera)         Sinub         Riparian shrub/welland         N           Corrus serices of C. stolonifera)         Sinub         Riparian shrub/welland         N           Corrus serices of C. stolonifera)         Sinub         Riparian shrub/welland         N           Ribes aureu         Riparian shrub/welland         N         Riparian shrub/welland         N           Ribes aureu         Riparian shrub/welland         N         Riparian shrub/welland         N           Ribes aureu         Ribe </th <th></th> <th></th> <th></th> <th></th> <th>Veg Status</th>					Veg Status
Mathematical         Tree         Riparian strub/wetland         N           Populus termuloides         Populus termuloides         N         N           Populus termuloides         Populus termuloides         N         N           Populus termuloides         Populus termuloides         N         N           Populus termuloides         Free         Riparian strub/wetland         N           Salix amyodioides         Sinub         Riparian strub/wetland         N           Salix burgoloides         Sinub         Riparian strub/wetland         N           Almus incara         Almus incara         Sinub         Riparian strub/wetland         N           Catalegus douglasi         Catalegus douglasi         Sinub         Riparian strub/wetland         N           Sinub         Ribes aureum         Sinub         Riparian strub/wetland         N           Ribes aureum         Sinub         Riparian strub/wetland         N           Ribes cereum         Sinub         Riparian strub/wetland         N           Social         Sinub         Riparian strub/wetland         N           Ribes cereum         Sinub         Riparian strub/wetland         N           Ribes cereum         Sinub         Riparian strub/wetland	PLANTS	Scientific Name	Vegetation Type	Habitat	N=Native NN=Nonnative
Pinus ponderosa         Tree         Riparian shrubwetland           Populus batamifera ssp. trichocarpa (P. trichocarpa)         Tee         Riparian shrubwetland           Populus batamifera ssp. trichocarpa (P. trichocarpa)         Tee         Riparian shrubwetland           Populus batamifera ssp. trichocarpa (P. trichocarpa)         Tee         Riparian shrubwetland           Shrub         Tee         Riparian shrubwetland           Shrub         Tree         Riparian shrubwetland           Shrub         Shrub         Riparian shrubwetland           Shrub	Code				U=Unknown
Populus balsamifera ssp. trichocarpa (P. trichocarpa)         Tree         Riparian shrubwetland           Proutus emarginata         Tree         Riparian shrubwetland           Proutus emarginata         Tree         Riparian shrubwetland           Salix amygdaloides         Tree         Riparian shrubwetland           Salix amygdaloides         Tree         Riparian shrubwetland           Salix amygdaloides         Sinub         Riparian shrubwetland           Salix amygdaloides         Sinub         Riparian shrubwetland           Sinub         Sinub         Riparian shrubwetland           Crataegus douglasii         Sinub         Riparian shrubwetland           Distaegus douglasii         Sinub         Riparian shrubwetland           Ribes aureum         Sinub         Riparian shrubwetland           Ribes aureum         Sinub         Riparian shrubwetland           Ribes aucuparia         Sinub         Riparian shrubwetland           Sorbus aucuparia         Sinu	DdId	Pinus ponderosa	Tree	Riparian shrub/wetland	N
Populus tremuloidesTreeRiparian shrub/wetlandPrunts emarginataTreeRiparian shrub/wetlandSalik arnygdaloidesTreeRiparian shrub/wetlandSalik arnygdaloidesTreeRiparian shrub/wetlandSalik arnygdaloidesSinubRiparian shrub/wetlandAlnus incanaSinubRiparian shrub/wetlandAnus sericaSinubRiparian shrub/wetlandAnus sericaSinubRiparian shrub/wetlandAnus sericaSinubRiparian shrub/wetlandCratagus douglastiSinubRiparian shrub/wetlandLonicera involucrataSinubRiparian shrub/wetlandRibes aureumSinubRiparian shrub/wetlandRibes aureumSinubRiparian shrub/wetlandRibes cereumSinubRiparian shrub/wetlandSinubRibes cereumRiparian shrub/wetlandSinubSinubRiparian shrub/wetlan	POBAT	-	Tree	Riparian shrub/wetland	N
Prunus emarginataTreeRiparian shrub/wetlandSalik armygdafoldesTreeRiparian shrub/wetlandSalik armygdafoldesTreeRiparian shrub/wetlandSalik armygdafoldesTreeRiparian shrub/wetlandSalik armygdafoldesShrubRiparian shrub/wetlandAmelanchier alnifoliaShrubRiparian shrub/wetlandin tocanaShrubRiparian shrub/wetlandin tocanaShrubRiparian shrub/wetlandin tocaraShrubRiparian shrub/wetlandin tocaraAgrostis stoloniferaHerb Monocotin tocaraAlopecurus sequalitisHerb Monocotin tocaraR	POTR5	Populus tremuloides	Tree	Riparian shrub/wetland	Ν
Salix amygdaloides     Tree     Riparian shrub/wetland       Salix Lucida sep: caudata (S. lasiandra var. caudata)     Tree     Riparian shrub/wetland       Almus incare     Shrub     Riparian shrub/wetland       Almus incare     Shrub     Riparian shrub/wetland       Anna inchirer alnifolia     Shrub     Riparian shrub/wetland       Cortus sericea (C. stolonifera)     Shrub     Riparian shrub/wetland       Crataegus douglasii     Shrub     Riparian shrub/wetland       Crataegus douglasii     Shrub     Riparian shrub/wetland       Ribes cereum     Shrub     Riparian shrub/wetland       Ribes avoodsii     Shrub     Riparian shrub/wetland       Salix eavopadiae     Shrub     Riparian shrub/wetland       Solix aucupati     Shrub     Riparian shrub/wetland       Salix eavoodsii     Shrub     Riparian shrub/wetland       Solix aucupati     Shrub     Riparian shrub/wetland       Agrostis stolonifera (A alba var. stolonifera)     Bhrub     Riparian shrub/wetland       Alopecurus aequalis     Herb Monocot     Riparian shrub/wetland       Alopecurus aequalis     Herb Monocot     Riparian shrub/wetland       Alopecurus aequalis     Herb Monocot     Riparian shrub/wetland       Carex amplifolia     Carex amplifolia     Herb Monocot     Riparian shrub/wetland	PREM	Prunus emarginata	Tree	Riparian shrub/wetland	Ν
Saitx lucida ssp. caudata (S. lasiandra var. caudata)TreeRiparian shrub/wetlandAlnus incanaShrubShrubRiparian shrub/wetlandincanaCorrus sericea (IC stolonifera)ShrubRiparian shrub/wetlandincaraCorrus sericea (S. stolonifera)ShrubRiparian shrub/wetlandincaraCorrus sericea (S. stolonifera)ShrubRiparian shrub/wetlandincera involucrataShrubRiparian shrub/wetlandincera into stoloniferaShrubRiparian shrub/wetlandincera into stoloniferaHerb MonocotRiparian shrub/wetlandincera athrositachBeckmannis syzigachneHerb MonocotRiparian shrub/wetlandi	SAAM2	Salix amygdaloides	Tree	Riparian shrub/wetland	N
Alnus incana         Shuub         Riparian shrub/wetland           inclanchier alnifolia         Shrub         Riparian shrub/wetland           inclanchier alnifolia         Shrub         Riparian shrub/wetland           inclanchier alnifolia         Shrub         Riparian shrub/wetland           inclance alricola         Shrub         Riparian shrub/wetland           Ribes aureum         Shrub         Riparian shrub/wetland           Ribes aureum         Shrub         Riparian shrub/wetland           Sorbus aucuparia         Shrub         Riparian shrub/wetland           Sorbus aucuparia         Shrub         Riparian shrub/wetland           Alopecurus sequitificia         Shrub         Riparian shrub/wetland           Alopecurus adultas stolonifera         Shrub         Riparian shrub/wetland           Alopecurus stolonifera         Alopecurus stolonifera         Herb Monocot         Riparian shrub/wetland           Carex auptifolia         Alopecurus stolonifera         Herb Monocot         Riparian shrub/wetland           Carex auptifolia         Herb	SALUC		Tree	Riparian shrub/wetland	Ν
Amelanchier alnifolia         Shrub         Riparian shrub/wetland           i         Comus sericea (c. stolonifera)         Shrub         Riparian shrub/wetland           Lonicatagus douglasii         Shrub         Riparian shrub/wetland           Lonicatagus douglasii         Shrub         Riparian shrub/wetland           Ribes arenoullocrata         Shrub         Riparian shrub/wetland           Ribes arenoullocrata         Shrub         Riparian shrub/wetland           Ribes arenoullocrata         Shrub         Riparian shrub/wetland           Sobus aucuparia         Shrub         Riparian shrub/wetland           Sobus aucuparia         Shrub         Riparian shrub/wetland           Sobus aucuparia         Shrub         Riparian shrub/wetland           Agrostis stolonifera (A.alba var. stolonifera)         Herb Monocot         Riparian shrub/wetland           Agrostis stolonifera (A.alba var. stolonifera)         Herb Monocot         Riparian shrub/wetland           Agrostis stolonifera (A.alba var. stolonifera)         Herb Monocot         Riparian shrub/wetland           Agrostis stolonifera         Carex auplifolia         Herb Monocot         Riparian shrub/wetland           Carex auplifolia         Leb Monocot         Riparian shrub/wetland         Leb Karian shrub/wetland           Carex auplifolia	ALIN2	Alnus incana	Shrub	Riparian shrub/wetland	Ν
bCorrue sericea (C. stolonifera)ShrubRiparian shrubwetlandCrataegus douglasiiShrubShrubRiparian shrubwetlandLonicera involucrataShrubRiparian shrubwetlandRibes aureumShrubRiparian shrubwetlandRibes areeumShrubRiparian shrubwetlandRibes areeumShrubRiparian shrubwetlandRibes areeumShrubRiparian shrubwetlandRibes areeumShrubRiparian shrubwetlandSalix eastwoodiaeShrubRiparian shrubwetlandSorbus aucupariaShrubRiparian shrubwetlandSorbus aucupariaShrubRiparian shrubwetlandSorbus aucupariaShrubRiparian shrubwetlandJorostis stolonifera (A alba var. stoloniferaShrubRiparian shrubwetlandAppecturus pratensisHerb MonocotRiparian shrubwetlandAppecturus pratensisHerb MonocotRiparian shrubwetlandDopecturus pratensisHerb MonocotRiparian shrubwetlandDorex athrostachyaHerb MonocotRiparian shrubwetlandCarex amplifoliaLuncus arcticus ssp. littoralisLuncus arcticus ssp. littoralisDorex athrostachyaHerb MonocotRiparian shrubwetlandDurucus pratensisHerb MonocotRi	AMAL2	Amelanchier alnifolia	Shrub	Riparian shrub/wetland	Ν
Crataegus douglasii         Shrub         Riparian shrub/wetland           Lonicera involucrata         Shrub         Riparian shrub/wetland           I Ribes aureum         Shrub         Riparian shrub/wetland           Ribes aucuparia         Shrub         Riparian shrub/wetland           Salix eastwoodiae         Shrub         Riparian shrub/wetland           Sorbus aucuparia         Shrub         Riparian shrub/wetland           Agrostis stolonifera (A-alba var. stolonifera)         Herb Monocot         Riparian shrub/wetland           Agrostis stolonifera (A-alba var. stolonifera)         Herb Monocot         Riparian shrub/wetland           Aprostis stolonifera (A-alba var. stolonifera)         Herb Monocot         Riparian shrub/wetland           Aprostis stolonifera (A-alba var. stolonifera)         Herb Monocot         Riparian shrub/wetland           Aprostis stolonifera (A-alba var. stolonifera)         Herb Monocot         Riparian shrub/wetland           Dicrex amplifolia         Herb Monocot         Riparian shrub/wetland           Dicrex andronisi         Herb Monocot         Riparian shrub/wetland     <	COSE16	Cornus sericea (C. stolonifera)	Shrub	Riparian shrub/wetland	N
Lonicera involucrataShrubRiparian shrub/wetlandRibes aureumShrubRiparian shrub/wetlandRibes cereumShrubRiparian shrub/wetlandRibes cereumShrubRiparian shrub/wetlandRibes cereumShrubRiparian shrub/wetlandRibes cereumShrubRiparian shrub/wetlandSorbus auxoodsiiShrubRiparian shrub/wetlandSorbus auxoodsiaShrubRiparian shrub/wetlandSorbus auxoodiaeShrubRiparian shrub/wetlandSorbus auxoodiaeShrubRiparian shrub/wetlandJagostis stolonifera (A.alba var. stolonifera)Herb MonocotRiparian shrub/wetlandAgostis stolonifera (A.alba var. stolonifera)Herb MonocotRiparian shrub/wetlandJapoecurus aequalisHerb MonocotRiparian shrub/wetlandCarex aqualisHerb MonocotRiparian shrub/wetlandDopecurus pratensisHerb MonocotRiparian shrub/wetlandDocres autilis var. aquatilis var. aquatilis var. ad	CRD02	Crataegus douglasii	Shrub	Riparian shrub/wetland	N
Ribes aureumShrubRiparian shrub/wetlandRibes cereumShrubRiparian shrub/wetlandRibes cereumShrubRiparian shrub/wetlandRise astwoodiaeShrubRiparian shrub/wetlandSorbus aucupariaShrubRiparian shrub/wetlandSorbus aucupariaShrubRiparian shrub/wetlandSorbus aucupariaShrubRiparian shrub/wetlandJagostis stolonifera (A.alba var. stolonifera)Herb MonocotRiparian shrub/wetlandAdpoecurus aequalisHerb MonocotRiparian shrub/wetlandJopecurus pratensisHerb MonocotRiparian shrub/wetlandOCarex amplifoliaHerb MonocotRiparian shrub/wetlandDCarex atmostachyaHerb MonocotRiparian shrub/wetlandDCarex atmostachyaHerb MonocotRiparian shrub/wetlandDCarex atmostachyaHerb MonocotRiparian shrub/wetlandDCarex atmostachyaHerb MonocotRiparian shrub/wetlandDCarex subfuscaHerb Monocot	LOIN5	Lonicera involucrata	Shrub	Riparian shrub/wetland	Ν
Ribes cereumShrubRiparian shrub/wetlandRosa woodsiiShrubShrubRiparian shrub/wetlandSalix eastwoodiaeShrubShrubRiparian shrub/wetlandSalix eastwoodiaeShrubShrubRiparian shrub/wetlandSorbus aucupariaShrubShrubRiparian shrub/wetlandSorbus aucupariaShrubRiparian shrub/wetlandAppecurus aequalisHerb MonocotRiparian shrub/wetlandAlopecurus pratensisHerb MonocotRiparian shrub/wetlandAlopecurus aquatilis var. aquatilis var. aquatilisHerb MonocotRiparian shrub/wetlandDCarex amplifoliaHerb MonocotRiparian shrub/wetlandDCarex anguitilis var. aquatilis var. aquatilisHerb MonocotRiparian shrub/wetlandCarex anguitilis var. aquatilisHerb MonocotRiparian shrub/wetlandDCarex antrostachyaHerb MonocotRiparian shrub/wetlandDCarex antrostachyaHerb MonocotRiparian shrub/wetlandDCarex antrostachyaHerb MonocotRiparian shrub/wetlandDCarex antrostachyaHerb MonocotRiparian shrub/wetlandDCarex subfuscaHerb MonocotRiparian shrub/wetlandDJuncus arctic	RIAU	Ribes aureum	Shrub	Riparian shrub/wetland	N
Rosa woodsiiShrubShrubRiparian shrub/wetlandSalix eastwoodiaeShrubShrubRiparian shrub/wetlandSorbus aucupariaShrubShrubRiparian shrub/wetlandSorbus aucupariaShrubShrubRiparian shrub/wetlandSorbus aucupariaShrubShrubRiparian shrub/wetlandAgrostis stolonifera (A.alba var. stolonifera)Herb MonocotRiparian shrub/wetlandAlopecurus pratensisHerb MonocotRiparian shrub/wetlandAlopecurus pratensisHerb MonocotRiparian shrub/wetlandDCarex amplifoliaHerb MonocotRiparian shrub/wetlandDCarex aturostachyaHerb MonocotRiparian shrub/wetlandDCarex aturostachyaHerb MonocotRiparian shrub/wetlandDCarex aturostachyaHerb MonocotRiparian shrub/wetlandDCarex aturostachyaHerb MonocotRiparian shrub/wetlandDCarex subfuscaHerb MonocotRiparian shrub/wetlandDJuncus arcticus ssp. l	RICE	Ribes cereum	Shrub	Riparian shrub/wetland	Ν
Salix eastwoodiaeShrubRiparian shrub/wetlandSorbus aucupariaShrubShrubRiparian shrub/wetlandSorbus aucupariaShrubShrubRiparian shrub/wetlandSpiraea betulifoliaShrubHerb MonocotRiparian shrub/wetlandAgrostis stolonifera (A.alba var. stolonifera)Herb MonocotRiparian shrub/wetlandAlopecurus pratensisHerb MonocotRiparian shrub/wetlandAlopecurus pratensisHerb MonocotRiparian shrub/wetlandDCarex amplifoliaHerb MonocotRiparian shrub/wetlandDCarex amplifoliaHerb MonocotRiparian shrub/wetlandDCarex amplifoliaHerb MonocotRiparian shrub/wetlandDCarex amplifoliaHerb MonocotRiparian shrub/wetlandDCarex autorstachyaHerb MonocotRiparian shrub/wetlandDJuncus arcticus ssp. littoralis (J. balticus)Herb MonocotRiparian shrub	ROWO	Rosa woodsii	Shrub	Riparian shrub/wetland	Ν
Sorbus aucupariaSorbus aucupariaSorbus aucupariaSorbus aucupariaSpiraea betulifoliaShrubRiparian shrub/wetlandAgrostis stolonifera (A.alba var. stolonifera)Herb MonocotRiparian shrub/wetlandAlopecurus pratensisHerb MonocotRiparian shrub/wetlandAlopecurus pratensisHerb MonocotRiparian shrub/wetlandDCarex amplifoliaHerb MonocotRiparian shrub/wetlandDCarex aquatilis var. aquatilisHerb MonocotRiparian shrub/wetlandDCarex aquatilis var. aquatilisHerb MonocotRiparian shrub/wetlandDCarex authorstachyaHerb MonocotRiparian shrub/wetlandCarex authorstachyaHerb MonocotRiparian shrub/wetlandCarex subfuscaHerb MonocotRiparian shrub/wetlandCarex subfuscaHerb MonocotRiparian shrub/wetlandCarex subfuscaHerb MonocotRiparian shrub/wetlandLyncus arcticus ssp. littoralisUnocusRiparian shrub/wetlandJuncus arcticus ssp. littoralisHerb MonocotRiparian shrub/wetlandJuncus arcticus ssp. littoralisHerb MonocotRiparian shrub/wetlandAconitum columianumDicotRiparian shrub/wetlandAconitum columbanumDicotRiparian shrub/wetlandAconitum columbanumDicotRiparian shrub/wetlandAconitum columbanumDicotRiparian shrub/wetlandAconitum columbanumDicotRiparian shrub/wetlandAconitum columbanumDicotRiparian shrub/wetland </td <td>SAEA</td> <td>Salix eastwoodiae</td> <td>Shrub</td> <td>Riparian shrub/wetland</td> <td>Ν</td>	SAEA	Salix eastwoodiae	Shrub	Riparian shrub/wetland	Ν
Spiraea betulifoliaShrubRiparian shrub/wetlandAgrostis stolonifera (A.alba var. stolonifera)Herb MonocotRiparian shrub/wetlandAlopecurus aequalisHerb MonocotRiparian shrub/wetlandAlopecurus pratensisHerb MonocotRiparian shrub/wetlandDCarex amplifoliaHerb MonocotRiparian shrub/wetlandDCarex anplifoliaHerb MonocotRiparian shrub/wetlandDCarex anplifoliaHerb MonocotRiparian shrub/wetlandDCarex athrostachyaHerb MonocotRiparian shrub/wetlandCarex uticropteraHerb MonocotRiparian shrub/wetlandCarex subfuscaHerb MonocotRiparian shrub/wetlandJuncus arcticus ssp. littoralis (J. balticus)Herb MonocotRiparian shrub/wetlandJuncus arcticus ssp. littoralis (J. balticus)Herb MonocotRiparian shrub/wetlandAconitum columbianumDicotRiparian shrub/wetlandAconitum columbianumDicotRiparian shrub/wetlandAconitum columbianumDicotRiparian shrub/wetlandAconitum columbianumDicotRiparian shrub/wetlandAconitum columbianumDicotRiparian shrub/wetlandAconitum co	SOAU	Sorbus aucuparia	Shrub	Riparian shrub/wetland	NN
Agrostis stolonifera (A.alba var. stolonifera)Herb MonocotRiparian shrub/wetlandAlopecurus aequalisHerb MonocotRiparian shrub/wetlandAlopecurus pratensisHerb MonocotRiparian shrub/wetlandDBeckmannia syzigachneHerb MonocotRiparian shrub/wetlandDCarex amplifoliaHerb MonocotRiparian shrub/wetlandDCarex amplifoliaHerb MonocotRiparian shrub/wetlandDCarex anduatilis var. aquatilis var. aquatilis var. aquatilisHerb MonocotRiparian shrub/wetlandCarex athrostachyaHerb MonocotRiparian shrub/wetlandCarex subfuscaJuncus atricus ssp. littoralis (J. balticus)Herb MonocotJuncus atriata (G. elata)Herb MonocotRiparian shrub/wetlandJuncus atriata (G. elata)Herb MonocotRiparian shrub/wetlandJuncus atriata (G. elata)Herb MonocotRiparian shrub/wetlandJuncus atriata (G. elata)Herb MonocotRiparian shrub/wetlandAcoritum control <t< td=""><td>SPBE2</td><td>Spiraea betulifolia</td><td>Shrub</td><td>Riparian shrub/wetland</td><td>Ν</td></t<>	SPBE2	Spiraea betulifolia	Shrub	Riparian shrub/wetland	Ν
Alopecurus aequalisHerb MonocotRiparian shrub/wetlandAlopecurus pratensisHerb MonocotRiparian shrub/wetlandDBeckmannia syzigachneHerb MonocotRiparian shrub/wetlandDCarex amplifoliaHerb MonocotRiparian shrub/wetlandDCarex amplifoliaHerb MonocotRiparian shrub/wetlandCarex athrostachyaHerb MonocotRiparian shrub/wetlandCarex athrostachyaHerb MonocotRiparian shrub/wetlandCarex athrostachyaHerb MonocotRiparian shrub/wetlandCarex subfuscaHerb MonocotRiparian shrub/wetlandJuncus arcticus ssp. littoralisHerb MonocotRiparian shrub/wetlandJuncus arcticus ssp. littoralisHerb MonocotRiparian shrub/wetlandPoa trivialisScirpus microcarpusHerb MonocotRiparian shrub/wetlandAconitum columbianumAconitum columbianumDicotRiparian shrub/wetlandAconitum columbianumDicotRiparian shrub/wetlandAconitum columbianumDicotRiparian shrub/wetlandAconitum columbianumDicotRiparian shrub/wetlandAconitum columbianumDicotRiparian shrub/wetlandAconitum columbianumDico	AGST2	(A.alb	Herb Monocot	Riparian shrub/wetland	NN
Alopecurus pratensisHerb MonocotRiparian shrub/wetlandDBeckmannia syzigachneHerb MonocotRiparian shrub/wetlandDCarex amplifoliaHerb MonocotRiparian shrub/wetlandCarex adquatilis var. aquatilisHerb MonocotRiparian shrub/wetlandCarex adquatilis var. aquatilisHerb MonocotRiparian shrub/wetlandCarex athrostachyaHerb MonocotRiparian shrub/wetlandCarex athrostachyaHerb MonocotRiparian shrub/wetlandCarex subfuscaHerb MonocotRiparian shrub/wetlandJuncus arcticus ssp. littoralis (J. balticus)Herb MonocotRiparian shrub/wetlandJuncus arcticus ssp. littoralis (J. balticus)Herb MonocotRiparian shrub/wetlandAconitum columbianumCarex andocotRiparian shrub/wetlandAconitum columbianumDicotRiparian shrub/wetlandAconitum columbianumDicotRiparian shrub/wetlandAconitum columbianumDicotRiparian shrub/wetlandAconitum columbianumDicotRiparian shrub/wetlandAconitum columbianumDicot<	ALAE	Alopecurus aequalis	Herb Monocot	Riparian shrub/wetland	N
Beckmannia syzigachneHerb MonocotRiparian shrub/wetlandDCarex amplifoliaHerb MonocotRiparian shrub/wetlandCarex aquatilis var. aquatilisHerb MonocotRiparian shrub/wetlandCarex athrostachyaHerb MonocotRiparian shrub/wetlandCarex athrostachyaHerb MonocotRiparian shrub/wetlandCarex micropteraHerb MonocotRiparian shrub/wetlandCarex subfuscaHerb MonocotRiparian shrub/wetlandJuncus arcticus ssp. littoralis (J. balticus)Herb MonocotRiparian shrub/wetlandJuncus arcticus ssp. littoralis (J. balticus)Herb MonocotRiparian shrub/wetlandScirpus microcarpusRontine columRiparian shrub/wetlandAconitum columDicotRiparian shrub/wetlandAconitum columDicot<	ALPR3	Alopecurus pratensis	Herb Monocot	Riparian shrub/wetland	NN
DCarex amplifoliaHerb MonocotRiparian shrub/wetlandCarex aquatilis var. aquatilisHerb MonocotRiparian shrub/wetlandCarex athrostachyaHerb MonocotRiparian shrub/wetlandCarex micropteraHerb MonocotRiparian shrub/wetlandCarex micropteraHerb MonocotRiparian shrub/wetlandCarex subfuscaHerb MonocotRiparian shrub/wetlandJuncus arcticus ssp. littoralis(J. balticus)Herb MonocotPoa trivialisNuncus arcticus ssp. littoralisHerb MonocotRiparian shrub/wetlandHerb MonocotRiparian shrub/wetlandAchillea millefoliumDicotRiparian shrub/wetlandAchillea millefoliumDicotRiparian shrub/wetlandAconitum columbianumDicotRiparian shrub/wetland	BESY	Beckmannia syzigachne	Herb Monocot	Riparian shrub/wetland	N
Carex aquatilis var. aquatilisHerb MonocotRiparian shrub/wetlandCarex athrostachyaHerb MonocotRiparian shrub/wetlandCarex ubfuscaHerb MonocotRiparian shrub/wetlandCarex subfuscaHerb MonocotRiparian shrub/wetlandJuncus arcticus ssp. littoralis(J. balticus)Herb MonocotRiparian shrub/wetlandJuncus arcticus ssp. littoralis(J. balticus)Herb MonocotRiparian shrub/wetlandPoa trivialisScirpus microcarpusHerb MonocotRiparian shrub/wetlandAconitum columbianumDicotRiparian shrub/wetlandAconitum columbianumDicotRiparian shrub/wetlandAconitum columbianumDicotRiparian shrub/wetlandAconitum columbianumDicotRiparian shrub/wetland	CAAM10	Carex amplifolia	Herb Monocot	Riparian shrub/wetland	Ν
Carex athrostachyaHerb MonocotRiparian shrub/wetlandCarex micropteraHerb MonocotRiparian shrub/wetlandCarex subfuscaHerb MonocotRiparian shrub/wetlandJuncus arcticus ssp. littoralis (J. balticus)Herb MonocotRiparian shrub/wetlandPoa trivialisScirpus microcarpusHerb MonocotRiparian shrub/wetlandAconitum columbianumDicotRiparian shrub/wetlandAconitum columbianumDicotRiparian shrub/wetlandAconitum columbianumDicotRiparian shrub/wetlandAconitum columbianumDicotRiparian shrub/wetland	CAAQA	Carex aquatilis var. aquatilis	Herb Monocot	Riparian shrub/wetland	Z
Carex micropteraHerb MonocotRiparian shrub/wetlandCarex subfuscaHerb MonocotRiparian shrub/wetlandCarex subfuscaHerb MonocotRiparian shrub/wetlandElymus canadensisHerb MonocotRiparian shrub/wetlandJuncus arcticus ssp. littoralis(J. balticus)Herb MonocotRiparian shrub/wetlandJuncus arcticus ssp. littoralis(J. balticus)Herb MonocotRiparian shrub/wetlandPoa trivialisScirpus microcarpusHerb MonocotRiparian shrub/wetlandScirpus microcarpusHerb MonocotRiparian shrub/wetlandAconitum columbianumDicotRiparian shrub/wetlandAconitum columbianumDicotRiparian shrub/wetlandAconitum columbianumDicotRiparian shrub/wetland	CAAT3	Carex athrostachya	Herb Monocot	Riparian shrub/wetland	Ν
Carex subfuscaHerb MonocotRiparian shrub/wetlandElymus canadensisHerb MonocotRiparian shrub/wetlandClyceria striata (G. elata)Herb MonocotRiparian shrub/wetlandJuncus arcticus ssp. littoralis (J. balticus)Herb MonocotRiparian shrub/wetlandPoa trivialisHerb MonocotRiparian shrub/wetlandScirpus microcarpusHerb MonocotRiparian shrub/wetlandAconitum columbianumDicotRiparian shrub/wetlandAconitum columbianumDicotRiparian shrub/wetlandAconitum columbianumDicotRiparian shrub/wetland	CAMI7	Carex microptera	Herb Monocot	Riparian shrub/wetland	Z
Elymus canadensisHerb MonocotRiparian shrub/wetlandGlyceria striata (G. elata)Herb MonocotRiparian shrub/wetlandJuncus arcticus ssp. littoralis (J. balticus)Herb MonocotRiparian shrub/wetlandPoa trivialisHerb MonocotRiparian shrub/wetlandScirpus microcarpusHerb MonocotRiparian shrub/wetlandAchillea millefoliumDicotRiparian shrub/wetlandAconitum columbianumDicotRiparian shrub/wetlandAconitum columbianumDicotRiparian shrub/wetland	CASU6	Carex subfusca	Herb Monocot	Riparian shrub/wetland	N
Glyceria striata (G. elata)Herb MonocotRiparian shrub/wetlandJuncus arcticus ssp. littoralis (J. balticus)Herb MonocotRiparian shrub/wetlandPoa trivialisHerb MonocotRiparian shrub/wetlandScirpus microcarpusHerb MonocotRiparian shrub/wetlandAchillea millefoliumDicotRiparian shrub/wetlandAconitum columbianumDicotRiparian shrub/wetland	ELCA4	Elymus canadensis	Herb Monocot	Riparian shrub/wetland	N
Juncus arcticus ssp. littoralis (J. balticus)Herb MonocotRiparian shrub/wetlandPoa trivialisHerb MonocotRiparian shrub/wetlandScirpus microcarpusHerb MonocotRiparian shrub/wetlandAchillea millefoliumDicotRiparian shrub/wetlandAconitum columbianumDicotRiparian shrub/wetland	GLST	Glyceria striata (G. elata)	Herb Monocot	Riparian shrub/wetland	Ν
Poa trivialis     Herb Monocot     Riparian shrub/wetland       Scirpus microcarpus     Herb Monocot     Riparian shrub/wetland       Achillea millefolium     Dicot     Riparian shrub/wetland       Aconitum columbianum     Dicot     Riparian shrub/wetland	JUARL		Herb Monocot	Riparian shrub/wetland	Z
Scirpus microcarpus     Herb Monocot     Riparian shrub/wetland       Achillea millefolium     Dicot     Riparian shrub/wetland       Aconitum columbianum     Dicot     Riparian shrub/wetland	POTR2	Poa trivialis	Herb Monocot	Riparian shrub/wetland	NN
Achillea millefolium         Dicot         Riparian shrub/wetland           Aconitum columbianum         Dicot         Riparian shrub/wetland	SCM12	Scirpus microcarpus	Herb Monocot	Riparian shrub/wetland	z
Aconitum columbianum	ACMI2	Achillea millefolium	Dicot	Riparian shrub/wetland	N & NN
	ACCO4	Aconitum columbianum	Dicot	Riparian shrub/wetland	N

Combined Vegetation and TES assesment Final Report May 2009

173

Mason Dam Hydroelectric Project FERC No. P-12686

AQFO	Aquilegia formosa	Dicot	Riparian shrub/wetland	Z
<b>ARAM2</b>	Arnica amplexicaulis	Dicot	Riparian shrub/wetland	N
CEAR4	Cerastium arvense	Dicot	Riparian shrub/wetland	N & NN
CENU2	Cerastium nutans	Dicot	Riparian shrub/wetland	N
CHAN9	Chamerion angustifolium (Epilobium angustifolium)	Dicot	Riparian shrub/wetland	N
CIAR4	Cirsium arvense	Dicot	Riparian shrub/wetland	NN
CIVU	Cirsium vulgare	Dicot	Riparian shrub/wetland	NN
CYOF	Cynoglossum officinale	Dicot	Riparian shrub/wetland	NN
DIFU2	Dipsacus fullonum (D. sylvestris)	Dicot	Riparian shrub/wetland	NN
EPCI	Epilobium ciliatum (E. glandulosum)	Dicot	Riparian shrub/wetland	N
GABO2	Galium boreale	Dicot	Riparian shrub/wetland	N
GEMA4	Geum macrophyllum	Dicot	Riparian shrub/wetland	N
GNPA	Gnaphalium palustre	Dicot	Riparian shrub/wetland	N
MEAR4	Mentha arvensis	Dicot	Riparian shrub/wetland	N
MIGU	Mimulus guttatus (M. guttatus var. guttatus)	Dicot	Riparian shrub/wetland	z
MYLA	Myosotis laxa	Dicot	Riparian shrub/wetland	N
P00C2	Polemonium occidentale	Dicot	Riparian shrub/wetland	N
POBI7	Potentilla biennis	Dicot	Riparian shrub/wetland	N
PRVU	Prunella vulgaris	Dicot	Riparian shrub/wetland	N
RUSA	Rumex salicifolius	Dicot	Riparian shrub/wetland	N
SIOR	Sidalcea oregana	Dicot	Riparian shrub/wetland	z
TRLO	Trifolium longipes	Dicot	Riparian shrub/wetland	N
<b>TRRE3</b>	Trifolium repens	Dicot	Riparian shrub/wetland	NN
TRWO	Trifolium wormskioldii (T. wormskjoldii)	Dicot	Riparian shrub/wetland	N
VEAM2	Veronica americana	Dicot	Riparian shrub/wetland	N
VIOLA	Viola sp.	Dicot	Riparian shrub/wetland	N
EQAR	Equisetum arvense	Fern Allies	Riparian shrub/wetland	z
EQHY	Equisetum hyemale	Fern Allies	Riparian shrub/wetland	Z

## USDA FOREST SERVICE 2008 PLANT SURVEY FIELD FORM (® = Required Fields)

General Information							
1) SURVEY ID:   061601S00MD003  2) SURVEY NAME: MASON DAM PROJECT							
3) SURVEY ST	ATUS: ® COMPLETE	4) TARGET: ® TE	SP		5) Sc	OURCE O	F WORK: CONTRACT
6) Survey Type: ® General/ Systematic							
7) Survey Focus: ® Riparian							
8) Estimate of Survey Area Size (acres): 1.04 9) No. of Traverses: 6							
10) Elevation: Min: 4100         Max: 4200         Average: 4150         11) Elevation UOM: Feet							
12) State: ®	13) County: ®	14) Region:			16) District: ®		
OR	Baker	06		16			01
<i>the survey. (I.e</i> This survey ir	ers of Survey (Describe a ., north slopes, specific habi ncludes riparian wetland h enters Philips Lake.	tat types, certain so	ils within	certain fores	st cona	litions, su	ırvey timing, etc.):
See areas lab	comments (Directions, ar beled "3-1", "3-2", and "3-3 1 is located at the end of a	3" of the attached	map (A	ttachment 1	) for a	a descrip	

# **Survey Visits**

*Required.* Enter a Date (MM/DD/YYYY) and Examiners for each visit made.

19) VISIT DATE ®	20) LAST NAME ® AND FIRST NAME ® OF EXAMINERS FOR EACH VISIT
11/2/2007	GECY, LESLIE AND CHRISTIE, CHRIS
07/29/08	GECY, LESLIE AND CHRISTIE, CHRIS

## **Target Species**

**Required.** List all targeted plant species (TES, INPA, special forest products, or other species of concern) that are the focus of the survey. It may be helpful to separate TES from INPA species by page or block if survey is for both purposes. Enter all the species individually using the NRCS *PLANTS* code and/or scientific name. All columns are required.

21) ® NRCS Plant Code	22) ® Scientific name	23) ® Suitable habitat found	24) ® Plant found	25) ® FS Site ID(s) for EOs (If EO forms completed)
LEBU5	Leptogium burnetiae	no	no	
LECY60	Leptogium cyanescens	no	no	
PLOR3	Pleuropogon oregonus	no	no	
CALAA	Carex lasiocarpa var. americana	yes	no	
CARE4	Carex retrorsa	yes	no	
CYLUL	Cyperus lupulinus ssp. lupulinus	yes	no	
ELBO	Eleocharis bolanderi	yes	no	
PHMI7	Phacelia minutissima	yes	no	
PLOB	Platanthera obtusata	yes	no	
TRDO	Trifolium douglasii	yes	no	
ELBR5	Elatine brachysperma	no	no	
RORA	Rotala ramosior	no	no	
			ļ	

### **Species List of Surveyed Area**

Optional.List other species found during the survey.Record the NRCS PLANTS Code, scientific name or both.Indicate habitat (locally defined), lifeform and cover abundance (all optional).Indicate non-native plants with "X"26) Completeness of species list:Completeness of species list:Completeness of species list:

28) Comments (e.g. details about species list approach, habitat focus, vegetation types or structure, etc.):

Only dominant plants information is provided below. See Attachment 2 for a complete species list for this survey.

29) NRCS Plant Code	30) Scientific Name	31) Life Form	32) Habitat	33) % Cover or Class	34) Non- native
PIPO	Pinus ponderosa		Riparian shrub		n
POTR5	Populus tremuloides		Riparian shrub		n
ALIN2	Alnus incana		Riparian shrub		n
SYAL	Symphoricarpos albus		Riparian shrub		n
COSE16	Cornus sericea (C. stolonifera)		Riparian shrub		n
RIBES	Ribes spp.		Riparian shrub		n
SAAM2	Salix amygdaloides		Riparian shrub		n
AGST2	Agrostis stolonifera (A.alba var. stolonifera)		Riparian shrub		у*
ELGL	Elymus glaucus		Riparian shrub		n
DIFU2	Dipsacus fullonum (D. sylvestris)		Riparian shrub		у*
CYOF	Cynoglossum officinale		Riparian shrub		у*
GEMA4	Geum macrophyllum		Riparian shrub		n
CIRSI	Cirsium spp.		Riparian shrub		у*
JUEN	Juncus ensifolius		Riparian shrub		n
JUAR4	Juncus articulatus		Riparian shrub		n
GALIU	Galium spp.		Riparian shrub		n
TRLO	Trifolium longipes		Riparian shrub		n
CILA2	Cinna latifolia		Riparian shrub		n
GLST	Glyceria striata (G. elata)		Riparian shrub		n
EQHY	Equisetum hyemale		Riparian shrub		n
MIMO3	Mimulus moschatus		Riparian shrub		n
CIAL	Circaea alpina		Riparian shrub		n
MAST4	Maianthemum stellatum (Smilacina stellata)		Riparian shrub		n

Ι			nt the survey area m patial feature in the		,
35) USGS Quad Number:		8			Canyon & Phillips Lake
37) Forest Quad Number:			38) Forest Quad	Name:	
39) Legal Description: Re	quired where p	oublic land s	survey is availab	le.	
Meridian:	Township and	d Range:			
Section:	Q Sec:	QQ Sec:	ପ୍ରପ୍ର	Sec:	QQQQ Sec:
40) Latitude and Longitud	le (either in de	grees, minu	tes, seconds or i	n decimal de	grees)
Geodetic Datum:					
Latitude: Degrees	_ N	Minute	s S	Seconds	
Longitude: Degrees	w	Minute	s S	Seconds	<u>.                                    </u>
GPS Datum:					
GPS Lat. Dec. Degrees:			GPS Long. Dec	. Degrees:	
41) UTM					
UTM Datum: NAD 83		U	TM Zone: 11T		
Easting: 0420047.0		Ν	orthing: 4946102	0	
Easting: 0420490.3		Ν	orthing: 4946191	.2	
Easting: 0420560.0		N	orthing: 4946308	.0	
42) GPS Equipment: Mar	nufacturer: Ga	rmin		Model: V	
43) Metes and Bounds					

**Optional Location Information** 

### 44) Directions to Survey Area

From Baker City, Oregon travel southwest (towards Sumpter) on State Highway 7 for approximately 16 miles until you reach the Powder River Recreation Area. Turn left at the second entrance and continue west to the parking area closest to the dam. The survey area can be accessed from there (see Attachment 1).

### 45) Sketch of Survey Area

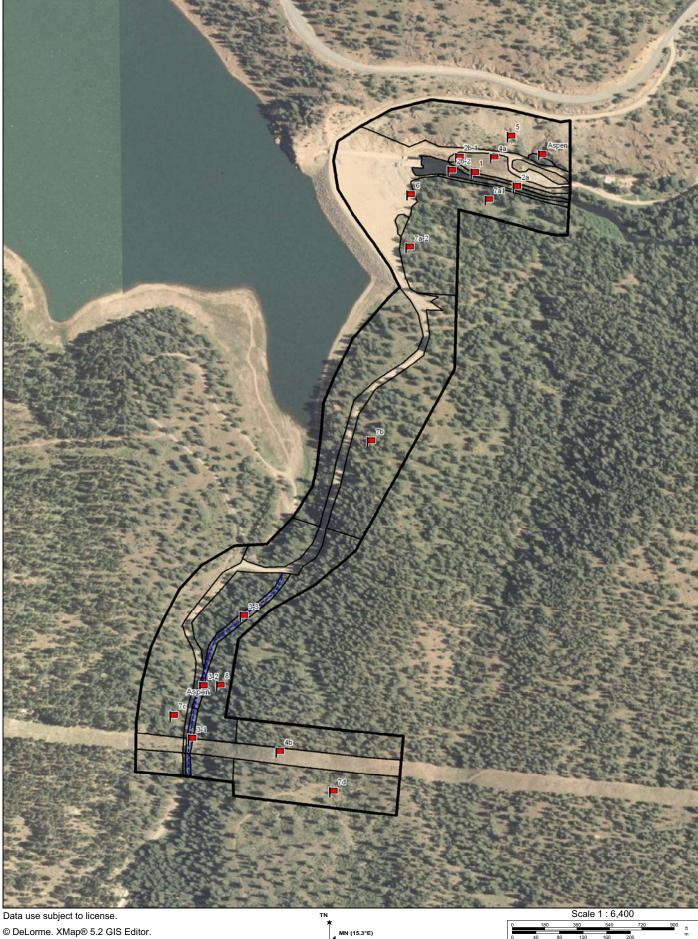
	-
SEE ATTACHMENT 1	

2
H
7
Ξ
2
F
щ
()
~
4
Ē
Ē
· /
< ↓

# COMPLETE SPECIES LIST OF TRIBUTARY RIPARIAN WETLANDS TESP SURVEY

NRCS	Coment of Structure	Vocotetion Truc		Veg Status N=Native
Code			חמטונמנ	NN=Nonnative U=Unknown
PIPO	Pinus ponderosa	Tree	Riparian shrub	Ν
POTR5	Populus tremuloides	Tree	Riparian shrub	Ν
SAAM2	Salix amygdaloides	Tree	Riparian shrub	Ν
ALIN2	Alnus incana	Shrub	Riparian shrub	Z
COSE16	Cornus sericea (C. stolonifera)	Shrub	Riparian shrub	Ν
RIAU	Ribes aureum	Shrub	Riparian shrub	Ν
RICE	Ribes cereum	Shrub	Riparian shrub	Ζ
RIHU	Ribes hudsonianum	Shrub	Riparian shrub	Z
RILA	Ribes lacustre	Shrub	Riparian shrub	Z
RONU	Rosa nutkana	Shrub	Riparian shrub	Z
ROWO	Rosa woodsii	Shrub	Riparian shrub	Ζ
RUPA	Rubus parviflorus	Shrub	Riparian shrub	Ζ
SYAL	Symphoricarpos albus	Shrub	Riparian shrub	Z
AGST2	Agrostis stolonifera (A.alba var. stolonifera)	Herb Monocot	Riparian shrub	NN
CADE9	Carex deweyana	Herb Monocot	Riparian shrub	Z
CILA2	Cinna latifolia	Herb Monocot	Riparian shrub	Z
ELGL	Elymus glaucus	Herb Monocot	Riparian shrub	Z
FESU	Festuca subulata	Herb Monocot	Riparian shrub	z
GLST	Glyceria striata (G. elata)	Herb Monocot	Riparian shrub	z
IRMI	Iris missouriensis	Herb Monocot	Riparian shrub	Z
JUAR4	Juncus articulatus	Herb Monocot	Riparian shrub	Z
JUEN	Juncus ensifolius	Herb Monocot	Riparian shrub	z
MAST4	Maianthemum stellatum (Smilacina stellata)	Herb Monocot	Riparian shrub	z
SCM12	Scirpus microcarpus	Herb Monocot	Riparian shrub	z
STAM2	Streptopus amplexifolius	Herb Monocot	Riparian shrub	z
ACM12	Achillea millefolium	Dicot	Riparian shrub	N & NN
ACCO4	Aconitum columbianum	Dicot	Riparian shrub	Z

ACRU2	Actaea rubra	Dicot	Riparian shrub	z
CAOL	Cardamine oligosperma	Dicot	Riparian shrub	z
CIAL	Circaea alpina	Dicot	Riparian shrub	Z
CIAR4	Cirsium arvense	Dicot	Riparian shrub	NN
CIVU	Cirsium vulgare	Dicot	Riparian shrub	NN
CYOF	Cynoglossum officinale	Dicot	Riparian shrub	NN
DIFU2	Dipsacus fullonum (D. sylvestris)	Dicot	Riparian shrub	NN
EPCI	Epilobium ciliatum (E. glandulosum)	Dicot	Riparian shrub	Z
ERPH	Erigeron philadelphicus	Dicot	Riparian shrub	Ζ
FRVE	Fragaria vesca	Dicot	Riparian shrub	Ζ
GAAP2	Galium aparine	Dicot	Riparian shrub	Z
GABO2	Galium boreale	Dicot	Riparian shrub	Z
GATR2	Galium trifidum	Dicot	Riparian shrub	Z
<b>GATR3</b>	Galium triflorum	Dicot	Riparian shrub	Z
GEMA4	Geum macrophyllum	Dicot	Riparian shrub	Z
HYCA4	Hydrophyllum capitatum	Dicot	Riparian shrub	z
MEAR4	Mentha arvensis	Dicot	Riparian shrub	Z
MIGU	Mimulus guttatus (M. guttatus var. guttatus)	Dicot	Riparian shrub	z
MIM03	Mimulus moschatus	Dicot	Riparian shrub	Z
MIPE	Mitella pentandra	Dicot	Riparian shrub	Z
MYLA	Myosotis laxa	Dicot	Riparian shrub	Z
OSBE	Osmorhiza berteroi (O. chilensis)	Dicot	Riparian shrub	Z
PEPR2	Penstemon procerus	Dicot	Riparian shrub	Z
PRVU	Prunella vulgaris	Dicot	Riparian shrub	Z
RAUN	Ranunculus uncinatus	Dicot	Riparian shrub	Z
TRLO	Trifolium longipes	Dicot	Riparian shrub	Z
URDI	Urtica dioica	Dicot	Riparian shrub	N & NN
VIOLA	Viola sp.	Dicot	Riparian shrub	Z
ЕQHY	Equisetum hyemale	Fern Allies	Riparian shrub	z



MN (15.3°E) 1 181

Combined Vegetations and TES assessment 15-0 Final Report May 2009

5 of 9

### **APPENDIX F-2**

### DATA POINT ATTRIBUTE FILE

Wetland dominant type classification (Cowardin) R3UB1H					SSC	
Wet domina classif (Cow	PSSK	PEMK	PEMB	PSSC	PFO/PSSC	PSSC
Wetland hydro- geomorphic classification (HGM) <sup>n/a</sup>	Riverine Flow Through	Riverine Flow Through	Riverine Flow Through/	Riverine Flow Through/ Hedwater Slope	Riverine Flow Through	Riverine Flow Through
Wetland hydrology source(s) n/a	Mason Dam Releases	Mason Dam Releases	Mason Dam Releases	Springs, snowmelt	Springs, snowmelt	Springs, snowmelt
Special status species present?	ou	р	оп	2	оц	оц
Special status species potential? Yes	yes	yes	yes	Aes	yes	yes
Sample area photo # C-1,C-2		C-2		4a		
UTM northing 4947053.0	0421032.0 4947029.0 C-1,C-2	0420922.0 4947057.0	0420935.0 4947080.0 C-2	0420047.0 4946102.0 C	0420490.3 4946191.2 C5-c,C5d	0420560.0 4946308.0 C4-b
UTM easting 0420961.2	0421032.0	0420922.0	0420935.0	0420047.0	0420490.3	0420560.0
UTM grid zone 11T	11T	11T	11T	117	11T	11T
Map datum NAD 83	NAD 83	NAD 83	NAD 83	NAD 83	NAD 83	NAD 83
Data point 1	2a 2a 2a	2b-1	2b-2 2b-2 2b-2	3-1 3-1 3-1 3-1 3-1 3-1 3-1	<u>3-2</u> <u>3-2</u> <u>3-2</u> <u>3-2</u> <u>3-2</u>	3-3 3-3 3-3 3-3

n/a	n/a	n/a	n/a n/a
n/a	n/a	n/a	n/a n/a
n/a	n/a	n/a	n/a n/a
2	2	2	22
yes	yes	yes	yes
0420994.0 4947078.0 C-8b	0420618.0 4946078.0 C-8a	0421023.0 4947114.0 C-9	0420851.9 4947017.4 n/a 0420984.0 4947007.0 C-6b
0420994.0	0420618.0	0421023.0	0420851.9
11T	11	111	11T 11T
NAD 83	NAD 83	NAD 83	NAD 83 NAD 83
 4a 4a 4a 4a	4     4     4     4     4       4     4     4     4     4	៴៴៴៴៴	6 7a-1 7a-1 7a-1 7a-1 7a-1 7a-1

7a-2	NAD 83	11T	0420849.0 4946928.0	4946928.0	C-6a	yes	ou	n/a	n/a	n/a
7a-2										
7a-2										
7a-2										
7b	NAD 83	11T	0420780.0 4946602.0		n/a	yes	no	n/a	n/a	n/a
7b										
7b										
7b										
7b										
7b										
7b										
7b										
7c	NAD 83	11T	0420440.0	0420440.0 4946141.6	n/a	yes	no	n/a	n/a	n/a
7c										
7c										
7c										
7d	NAD 83	11T	0420708.2	0420708.2 4946009.8	C-7a	yes	no	n/a	n/a	n/a
7d										
7d										
7d										
	NAD 83	11T	0420519.0	0420519.0 4946192.0	C-7b	yes	no	n/a	n/a	n/a
8										

Combined Vegetation and TES assesment Final Report May 2009

> Mason Dam Hydroelectric Project FERC No. P-12686

185

Plant community type/	, Dominant/Sub-			Cover dominant	Cover dominant shrubs	Cover dominant herbs	ine DBH (in) or height (ft.) in non- forested	Snag density	Coarse woody debris density
association	dominant trees	<b>Dominant shrubs</b>	Dominant Herbs	trees (%)	(%)	(%)	areas	(#/ acre)	(#/ acre)
n/a	n/a	n/a	Ranunculus aquatili	n/a	n/a	2	n/a	n/a	n/a
POTR15/ALI	POTR15/ALIN Populus trichocarp Alnus incana	Alnus incana	Agrostis stolonifera	5	25	60	10.5-11	0.06	0.08
		Cornus sericea (C. s	stolonifera)		15				
		Salix amygdaloides			7				
Undefined, den/a	en/a	Populus trichocarpa	Agrostis stolonifera	n/a	20	80.	80 1.5 (non-tree)	0	0
			-		L	ć			
CAAM	n/a	Cornus sericea (C. 9.	Agrostis stolonitera	n/a	CI CI	20	z (non-tree)	n/a	n/a
			Carex amplifolia			25			
			Carex aquatilis var. a	aquatilis		25			
ALIN2/COST4 n/a	4n/a	Alnus incana	Agrostis stolonifera	n/a	15	30	2 (non-tree)	0	0
		Symphoricarpos albu	Elymus glaucus		5	10			
		Cornus sericea (C. §	Dipsacus fullonum (I	(D. sylvestris	2	15			
		Ribes spp.	Cynoglossum officinale	ale	2	5			
			Geum macrophyllum			5			
			Cirsium spp.			2			
		-	Juncus ensifolius			1			
			Juncus articulatus			trace			
POTR5/ALIN	POTR5/AI INJ Populus tremuloide Alnus incana	d Alnus incana	Aarostis stolonifera	30	30	25	2.25-24	1.0	7.7
		Symphoricarpos albu	Elymus glaucus		20	15			
		Cornus sericea (C. 9	Geum macrophyllum		20	m			
		Ribes spp.	Galium spp.		5	2			
COST4	n/a	Alnus incana	Agrostis stolonifera	n/a	Ŋ	15	15	1.0	7.7
		Symphoricarpos albu	Cinna latifolia		trace	10			
		Cornus sericea (C. 9	<u>Glyceria striata (G. elata)</u>	elata)	50	5			
		Ribes spp.	Equisetum hyemale		2	1			

		Salix amygdaloides	Geum macrophyllum		ε	10			
			Galium triflorum			3			
			Mimulus moschatus			1			
			Circaea alpina			1			
			Maianthemum stellatum	_	(Smilacina stellata)	1			
Non-native ru	u Pinus ponderosa	Horticultural spp.	Agropyron cristatum	7	<1		2.5 (non-tree)	0	0
		Artemisia tridentata	Thinopyrum intermedium	dium (Agrop	<1	20			
			Bromus tectorum			25			
			Festuca idahoensis			5			
			Epilobium brachycarpum	Е.	paniculatum)	5			
ARTRV-PUTR	t¦n/a	Pinus ponderosa (yo	Thinopyrum interme	n/a	3	40	40 5-3 (non-tree)	0	0.7
		Artemisia tridentata	Ja	(K. cristata)	3	5			
		Mahonia repens	Phleum pratense		15	5			
		Chrysothamnus spp.		cens	15	5			
						5			
			Achillea millefolium			5			
			Festuca idahoensis			5			
Undefined, d	Undefined, de Pinus ponderosa	Amelanchier alnifolia	Agropyron cristatum	15	10	7	7-15	0.5	0.8
	Populus tremuloide Ribes aureum	e Ribes aureum	Bromus tectorum	1	4	7			
		Chrysothamnus visci	Festuca idahoensis		2	7			
		Artemisia tridentata			1				
		Purshia tridentata			1				
		Juniperus occidental	lis		trace				
				·	·				
n/a	n/a	n/a	Cirsium spp.	n/a	n/a	<1	n/a	0	0
PIPO/SYAL	Pinus ponderosa	Symphoricarpos albu	Thinopyrum interme	40	20-25	20	13 (ava)	G	0.15
	Pseudotsuga menz	Pseudotsuga menz Purshia tridentata		<1	2	20	5		
	Pinus contorta		Calamagrostis rubes	<1		10			
			Carex geyeri			5			
			Bromus carinatus			5			
			Koeleria macrantha (	(K. cristata)		5			
			Achillea millefolium			Ŋ			

i	Pinus ponderosa		interme	40	60	20	13 (avg)	0	0.15
Pseudotsuga n	nen	Pseudotsuga mendSymphoricarpos albyFestuca idahoensis	oensis	1	20	20			
		Mahonia repens Calamagrostis rubescens	is rubesce	sus	5	10			
		Chrysothamnus visci Carex geyeri			5	5			
Pinus ponderosa	rosa	Pinus ponderosa (ydFestuca idahoensis	oensis	50	15	30	5-23	0.2	0.7
Pseudotsuga	men	Pseudotsuga menzPseudotsuga menzidCalamagrostis rubes	is rubes	10	5	25			
		Symphoricarpos albuCarex geyeri			5	15			
		Mahonia repens  Thinopyrum intermedium (Agrop	intermedi	um (Agrop	2	5			
		Helianthella uniflora	uniflora			10			
		Achillea millefolium	efolium			5			
		Lupinus spp.				3			
		Fragaria virginiana	iniana			3			
Pinus ponderosa	erosa	Pinus ponderosa (ydCarex geyeri		40	5	40	15 (avg)	0.1	0.6
		Pseudotsuga menzie Calamagrostis rubescens	is rubesce	sus	10	15			
		Symphoricarpos albus			15				
		Mahonia repens			15				
PIPO/CAGE, dPinus ponderosa	erosa	Pinus ponderosa (ydCarex geyeri		15	35	40	25-26	0.7	2.4
		Mahonia repens Koeleria macrantha		(K. cristata)	10-15	20			
		Symphoricarpos albuPhleum pratense	ense		5-10	5			
		Poa pratensis	S			5			
Pseudotsug	a men.	PSME/CAGE2 Pseudotsuga mendSymphoricarpos alblCalamagrostis rubes	is rubes	45	20	25	5-25	0.3	0.4
Pinus ponderosa	erosa	Spiraea betulifolia Carex geyeri		15	15	25			
		Mahonia repens Elymus glaucus	sna		12	25			
		Rosa woodsii Arnica cordifolia	olia		2	5			

### APPENDIX G

### BAKER BIRD CLUB OBSERVATIONS WITHIN THE MASON DAM VICINITY

"PHILLIPS LAKE AND SURROUNDING AREA (including dredge tailings) BIRD SIGHTINGS We saw others outside this area, including wood duck, Brewer's sparrow, Swainson's hawk, Virginia rail, vesper sparrow, and I've seen (in the past) a warbling vireo and gray catbird at the dredge park, and a veery at both the dredge park and the Powder River trail. I also picked up a rock wren at the railroad depot trail through the tailings.

4/28/07 and 5/5/07 Tree swallow Oregon junco American robin Western bluebird Brown-headed cowbird Cassin's finch Red crossbill Pine siskin Clark's nutcracker Red-breasted nuthatch White-breasted nuthatch Canada goose Mountain chickadee Evening grosbeak Common raven Red-winged blackbird Spotted towhee Snadhill crane Yellow-rumped warbler (Audubon's) Brewer's blackbird Opsrey Common loon Western/Clark's grebe Killdeer -Ring-billed gull Gadwall Ruby-crowned kinglet Mallard Red-shafted flicker Williamson's sapsucker Song sparrow Calliope hummingbird Western meadowlark Black-billed magpie Red-tailed hawk Bald eagle Sharp-shinned hawk Violet-green swallow Kingfisher Cliff swallow Pygmy nuthatch Steller's jay Ring-necked duck American coot Turkey vulture Cinnamon teal Mountain bluebird American avocet Green-winged teal Northern shoveler Pied-billed grebe American kestrel Northern rough-winged swallow White-crowned sparrow American dipper Townsend's solitaire Savannah sparrow Hairy woodpecker

Mourning dove Great gray owl Barn swallow Black-capped chickadee Spotted sandpiper Vaux] s swift Eurasian starling California quail Yellow warbler Merlin Common yellowthroat Chipping sparrow Common merganser

### **APPENDIX H**

### NOXIOUS WEED ASSESSMENT

### Noxious Weed Assessment

Table of Contents for Appendix H

### 1.0 Introduction

1.1 Weed Assessment Study Plan Area

2.0 Study Goals and Objectives

### 3.0 Methods

- 3.1 Pre Field Screening
- 3.2 Field Methods

### 4.0 Results

- 5.0 Discussion/Recommendation
  - 5.1 Discussion
  - 5.2 Recommendation

### 6.0 References

### 7.0 Exhibits

- 7.1 Pre Field Noxious Weed List likely to occur in Baker County
- 7.2 Invasive Weed Species Observed in the Mason Dam Study Area
  - 7.2.1 Noxious and Invasive Weed Species Observed in the Mason Dam Study Area During the July 2008 plant surveys
  - 7.2.2 Invasive Weed Species on the PNW Regional List Observed in the Mason Dam Study Area During the July 2008 plant surveys that are not on any of the local lists
- 7.3 2008 Baker County Noxious Weeds List
- 7.4 Wallowa-Whitman National Forest Weed List
  - 7.4.1 WWNF Invasive species by Ranger District by Priorities
  - 7.4.2 WWNF Invasive species by Ranger District by Acres
  - 7.4.3 WWNF PNW Regional Forester Invasives List
- 7.5 Maps
  - 7.5.1 Mason Dam Study Plan 2 and 3 Project Boundary
  - 7.5.2 GIS Weed Location in the Upper half of the Study Area
  - 7.5.3 GIS Weed Location in the Lower half of the Study Area
  - 7.5.4 Map key for the Upper and Lower half GIS maps
  - 7.5.5 Forest Service GIS Weed map of the area
- 7.6 Study Plan 2

### 1.0 Introduction

Baker County has applied to the Federal Energy Regulatory Commission (FERC) to develop hydroelectric energy at the existing Mason Dam. Mason Dam is located in Baker County, Oregon approximately 15 miles southwest of Baker City off of State Highway 7. The majority of the Project is located within the Wallowa-Whitman National Forest.

Mason Dam was built by the US Bureau of Reclamation (BOR) on the Powder River for irrigation, water delivery, and flood control. Water is stored behind Mason Dam in Phillips Lake (or Phillips Reservoir), and released during the irrigation season by Baker Valley Irrigation District. Water is generally stored between October and March and released April through September (Baker County 2006). Releases average approximately 10 cfs (cubic feet per second) between October and January, increase to an average 20 to 50 cfs during February and March and generally remain above 100 to 200 cfs through the remainder of the year.

### 1.1 Weed Assessment Study Area

The study area for the noxious weed survey consists of 100 feet beyond the area that contains the powerhouse and tailrace facilities, and the substation to the interconnect with IPC (Idaho Power) transmission line. It also includes 50 feet on each side of the underground power line that will be placed with in the Black Mountain Road right of way. See Exhibit 7.5.1 for a map showing the Mason Dam noxious weed study area.

### 2.0 Study Goals and Objectives

The goals of the noxious weed survey of the Mason Dam Hydroelectric Project was to evaluate the effects of project construction, operation and maintenance, and other related activities on the location, distribution and abundance of noxious weed infestation in the Project area (see Exhibit 7.5.1). For the survey, the term "noxious weed" includes species listed on the Baker County Weed Control Noxious Weed List (see Exhibit 7.3) and any additional noxious weeds on the Wallowa-Whitman National Forest list (see Exhibit 7.4).

### 3.0 Methods

The noxious weed survey of the Mason Dam study area was performed using commonly accepted botanical survey methods to systematically locate and identify noxious weed presence and distribution. Survey methods are straight forward, and involve visually searching the study area for the presence of noxious weeds.

The objective was to measure the density and presence of individuals within a given area. Line transects provided the most efficient, cost-effective method to quantify this measurement. Noxious weeds from the Baker County Weed Control Noxious Weed List (Exhibit 7.3) and the Wallowa-Whitman National Forest list (Exhibit 7.4) were documented on Forest Service forms, Invasive Plant field form (found in Exhibit 7.6 Attachment G) and Rangeland General Form (found in Exhibit 7.6 Attachment H). Noxious weeds are defined as any plants listed on Baker County's noxious weed list (Exhibit 7.3) and the Forest Service (Exhibit 7.4). Identification references for noxious weeds are listed in the bibliography.

### 3.1 Pre Field Screening

Existing information on noxious weeds in and near the Project area is limited. No known dedicated noxious weed surveys had been conducted in Forest Service-owned portions of the study area. A spreadsheet defining the features required for identification of noxious weeds generally requires a flowering and identifiability time table. Exhibit 7.1 summarizes the floral start and end time pertaining to identification.

### 3.2 Field Methods

Noxious and invasive weed species were observed during the Vegetation and TES studies. Field surveys were done using three linear transects, measuring 300' paralleling the Black Mountain Road, during the surveys that were conducted June-August in 2007 (BCWD 2007). As noted in section 2.0 of the combined Vegetation and TES report, the Mason Dam study area was subject to a complete vascular plant survey during the fall of 2007, July and August of 2008. During these surveys, a running list was maintained with notes pertaining to the location of noxious/invasive weed concentrations. The timing of the surveys were done to better quantify all noxious/invasive weeds present based on their identifiable time (ECW 2009).

### 4.0 Results

A total of 211 vascular plant species were observed and verified to species/subspecies during these surveys. Of the above 211 plant species 13 are on the noxious/invasive weed lists provided by Baker County (Exhibit 7.3) and Forest Service (Exhibit 7.4). In December 2008, the locations of the previously noted weed populations were mapped and the number of individuals tallied. The data collected during the previous surveys for the related botanical resources allowed these weed concentrations to be readily relocated. The weather during Fall 2008 was relatively mild and the ground was snow-free in early December. Some of the species had senesced and detailed data was not able to be collected. However, most of the weed species were still intact and able to be censused. In particular, all of the Baker County Class A and B weeds were still recognizable. Tables 1 and 2 provide an evaluation of which previously observed species were in suitable condition for an accurate late season census and which species were not. The following criteria were used to evaluate the accuracy of the late season census:

• Excellent: Species was readily identifiable in previously noted occurrences and able to be mapped in other small patches that were encountered. It is not likely that any occurrences were missed or species numbers underestimated due to the late mapping date.

• **Good:** Species was readily identifiable in previously noted occurrences. Some small patches may have been missed or the numbers slightly underestimated due to the late mapping date.

Fair: Evidence of species visible in previously noted occurrences, allowing a general location to be mapped, but no tally possible. Some patches may have been missed
Poor: Species observed during July 2008 surveys not able to be re-located. There were no noxious or invasive species in the Mason Dam study area that fell into this mapping category.

The December mapping included all species listed on the Baker County 2008 Noxious Weed List and the species listed as invasive species in the Wallowa-Whitman National Forest (WWNF) Invasive Plant Program EIS (http://www.fs.fed.us/r6/ww/projects/invasive-plants/index.shtml). The WWNF Invasive Plant EIS addressed all 40 invasive species known on the WWNF and assigned each species a treatment priority by Ranger District (see Appendix A). According to the Regional Forester's List for the entire Pacific Northwest (PNW)(received in February 2009), there are additional invasive species that occur in the study area. These species are listed in table 2. Some of these species had been mapped as they can affect special habitats (e.g., sweet clover). However, other species, such as orchard grass and stinging nettle, which are invasive in western Oregon are not necessarily invasive in this locale. These species were not mapped as they were not identified as invasive species prior to the field work, and there was no indication that the species were acting as invasives during the field surveys.

However, as noted in section 6.4 of the TES/Vegetation report, the species of greatest concern in the study area due to (1) their highly invasive nature, (2) proximity to special habitats and (3) proximity to construction or staging areas are diffuse knapweed, creeping and bull thistles, teasel and sulfur cinquefoil. (ECW 2009)

### 5.0 Discussion/Recommendation

### 5.1 Discussion

Though construction details and project design have not been formulated, project related activities, especially ground disturbing activities will have potential impacts on noxious weeds establishing themselves in the project area. These activities include construction of the powerhouse, power line, substation, and travel in and out of the project area.

Project-related disturbance has a very high potential to spread noxious weeds with in the project site and onto adjacent land. Steps must be taken to minimize that potential. Since the project site includes NFD RD 1145 (Black Mountain Road), a well-traveled arterial road, all Baker County and US Forest Service listed species present on the site must be given high priority status for treatment.

### 5.2 Recommendation

For this study area, there are two types of management strategies to be considered, Sitespecific or Adaptive Management approach. Due to the sensitivity of the surrounding areas the management strategies must be consistent with an Early Detection, Rapid Response approach. For the following reasons, we submit that the noxious weed management strategies should not take a site-specific approach, but an adaptive management approach of the project area.

- 1. Considering the relatively small elements of scale, we believe it would be erroneous to focus on specific sites (including along the road or around structures), and potentially exclude areas of future weed encroachment of the species currently present.
- 2. This site-specific approach has the potential to ignore other species that may encroach once the site is opened to project-related disturbance.
- 3. The very nature of the noxious weed species present on the site requires a comprehensive rather than exclusive focus. Inherent within the nature of invasive noxious weeds is their ability to occupy new sites.

An adaptive management approach should be implemented consistent with the way Baker County treats other "A" and "B" listed weeds. Past history on similar projects have taught us that this approach will provide results that are more effective. We propose that the study area will be grid surveyed in June and again in September for the first 2 years post-project completion for all "A" and "B" listed weeds. Within this time frame, all noxious weeds will be treated using site-appropriate herbicides, consistent with the programmatic Forest Service noxious Weeds. After the initial 2 years, the site will be monitored and treated using effective methods, timing, and rates of appropriate herbicides.

Current EIS limitations, Scotch Thistle-Onopordum ancathium and Canada thistle-Circium vulgare, are best treated with a late spring or mid-fall application of Picloram (Tordon 22K). Unfortunately, with current court injunction limitations in place, there are no effective herbicide options available for Whitetop – Cardia draba. As the programmatic EIS is finalizes and in place, there may be additional options available for treatment of these weeds. For this reason, we highly recommend that these options be updated periodically to reflect current available herbicide technologies.

## References

Ball, D.A. et al. 2002. Weeds of the West. Western Society of Weed Science. Grand Teton Lithography.

Bonham, C.D. Measurements of Terrestrial Vegetation. 1989. John Wiley and Sons. New York

Crowe, E.A. and Clausnitzer, R.A. 1997. Mid Montane Wetland Plant Associations of the Malheur, Umatilla, and Wallowa-Whitman National Forests. USDA Forest Service, Pacific Northwest Region.

Gecy, Leslie. Eco West Consulting, Inc. March 2, 2009. Technical Memorandum, Mason Dam Noxious and Invasive Species.

Hawkes, R.B., Whitson, T.D., and Dennis, L.R. 1975. A Guide to Selected Weeds of Oregon. Oregon Department of Agriculture. Oregon State University.

Johnson, C.G. and Simon, S.A. 1987. Plant Associations of the Wallowa-Snake Province-Wallowa-Whitman National Forest.

Johnson, C.G. 1998. Common Plants of the Inland Pacific Northwest. USDA Forest Service, Pacific Northwest Region.

Johnson, C.J. and Causnitzer, R.R. 1992. Plant Associations of the Blue and Ochoco Mountains. Wallowa-Whitman National Forest.

Mason, G. 1975. Guide to the Plants of the Wallowa Mountains of Northeastern Oregon. Museum of Natural History, University of Oregon.

Roche, Ben. 1983. Range Plants, Their Identification, Usefulness, and Management. Washington State University Student Book Corporation.

Soil Survey of Baker County. U.S. Department of Agriculture. Natural Resources Conservation District.

Hitchcock and A. Cronquist. 1973. Flora of the Pacific Northwest. University of Washington Press. Seattle and London.

Watch List-Few Known						
Common Name (Scientific Name)	Occurrence within Project Area	Flowering ID Start	ID End	U PNW	Priority	District
	N	<b>F1</b>	*	N7	Level	Acres
Musk Thistle (Carduus nutans)	No	Flowers in Early June	*	Yes	1	0
Mediterranean Sage (Salvia aethiopis)	No	June	July	Yes	1	0
Dyers Woad (Istasis tinctoria)	No	April	July	Yes	NL	
Common bugloss (Anchusa officianalis) Moved from an "A" Designated Weed in 2006-07 to a "Watch List" Weed in 2008	No	May	October *	Yes	1	0
"A" Desig	nated-Mandatory	Control Cou	nty-wide			
Common Name	Occurrence	ID Start	ID End	U	SFS Listed	
(Scientific Name)	within Project Area			PNW	Baker Priority Level	District
Tansy ragwort (Senecio jacobaea)	No	July	September	Yes	NL	

	"A" Designated	-Mandatory Con	trol County-w	vide Continue	ed		
	Common Name (Scientific Name)	Occurrence within Project Area	Flowering ID Start	ID End	US PNW	SFS Listed Baker Priority Level	District Acres
	Leafy spurge (Euphorbia esula)	No	mid-May	June **	Yes	1	51.60
	Rush skeletonweed (Chondrilla juncea)	No	July	September	Yes	1	0
CALLER 14	Spotted knapweed (Centaurea maculosa)	Yes	August	September *	Yes	1	0
Pallieles	Diffuse knapweed (Centaurea diffusa)	Yes	June	September *	Yes	1	417.85
	Dalmation toadflax (Linaria dalmatica)	No	July	September	Yes	1	258.36
	Yellow star-thistle (Centaurea solstitialis)	No	June	Frost *	Yes	1	9.93

	"A" Designated	-Mandatory Cont	trol County-w	vide Continuo	ed		
	Common Name (Scientific Name)	Occurrence within Project Area	Flowering ID Start	ID End	US PNW	Priority	District
	Perennial pepperweed (Lepidium latifolium)	No	May	September	Yes	Level NL	Acres
	Purple loosestrife (Lyrum salicaria)	No	June	September	Yes	1	0
	Black henbane (Hyoscyamus niger)	No	May	September	Yes	NL	
	Jointed goatgrass (Aegilops cylindrica)	No	June	August *	No	NL	
No.	Buffalobur (Solanum rostratum)	No	Mid- Summer	September *	No	NL	

"A" Designated	-Mandatory Con	trol County-w	vide Continu	ed		
Common Name (Scientific Name)	Occurrence within Project Area	Flowering ID Start	ID End	US PNW	<b>FS Listed</b> <b>Baker</b> Priority Level	l District Acres
Japanese knotweed (Polygonum cuspidatum)	No	July	October	Yes	1	0
Scotch thistle (Onopordum acanthium)	Yes	Purple Flower In June	*	Yes	2	88.78
Yellow flag iris (Iris pseudacorus) Recently added to list in 2008	No	April	May	No	NL	
Salt Cedar (Tamarix ramosissima) Recently added to list in 2008	No	April	October *	No	NL	
Whitetop (Lepidium draba)	No	Flower in early May	September	Yes	2	104.34

"B" Design	ated-Widespread	and/or of Hig	h Concern			
 Common Name (Scientific Name)	Occurrence within Project Area	Flowering ID Start	ID End	U PNW	SFS Lister Baker Priority Level	District Acres
Russian knapweed (Centaurea repens)	No	June	October	Yes	2	
Canada/Bull thistle (Cirsium vulgare)	Yes	July	October *	Yes	2	470.91
Venice mallow (Hibiscus trionum)	No	June	End of August	No	NL	
Yellow toadflax (Linaria vulgaris)	No	Flowering May Fruiting August	October November	No	2	0
Dodder (Cuscuta campestris)	No	June	October	No	4	0
Chickory (Cichorium intybus)	No	As early as March June	October	Yes	NL	

-		Widespread and/or						
	Common Name (Scientific Name)	Occurrence within	Flowering ID Start	ID End	ι	USFS Listed Baker District		
	(Sciencific Ivame)	Project Area	ID Start		PNW	Priority	District	
					Level	Acres		
	Teasel (Dipsacus fullonum)	Yes	July	October *	Yes	2	22.02	
	Common Tansy (Tanacetum vulgare)	No	July	October	Yes	NL		
	Klamathweed (Hypericum perforatum)	No	June	September *	No	NL	0	
	Puncturevine (Tribulus terrestris)	No	July	October	Yes	3	0	
	Myrtle spurge (Euphorbia myrsinites) Moved from an "A" Designated Weed in 2006-07 to a "B" Designated Weed in 2008	No	May	June **	No	NL		
	Sulfur cinquefoil (Potentilla recta) Recently added in 2008	Yes	Late May	October	Yes	2	80.89	

	"C" Desig	gnated-Widespread a	and/or Moder	ate Concern			
	Common Name (Scientific Name)	Occurrence within Project Area	Flowering ID Start	ID End	US PNW	Priority	District
	Poison hemlock (Conium maculatum)	No	June	September	Yes	Level 3	Acres 0
	Morningglory (Convolvulus arvensis)	No			Yes	1	0
C Smithering	Russian thistle (Salsola iberica)	No	Flowering July Fruiting August	Frost Winter	Yes	3	0
	Medusahead wildrye (Taeniatherum caput-medusae)	No	May	September	Yes	1	0
	Kochia (Kochia scoparia)	No	July	September	Yes	NL	
	Common mullein (Verbascum thapsis)	Yes	June	*	Yes	NL	

	"C" Designated	-Widespread and/o	r Moderate Co	oncern Conti	nued		
	Common Name (Scientific Name)	Occurrence within Project Area	Flowering ID Start	ID End	U PNW	SFS Listed Baker Priority Level	<b>District</b> Acres
D St. Mary's college of california	Moth mullein (Verbascum blattaria)	No	June	September	No	NL	
	Bur buttercup (Ranunculus testiculatus)	No	May	July	No	NL	
	Water hemlock (Cicuta douglasii)	No	June	September	No	NL	
	Common Name	Occurrence	Flowering	ID End	U	SFS Listed	
	(Scientific Name)	within Project Area	ID Start		PNW	Baker Priority Level	<b>District</b> Acres
	Slender Meadow Foxtail (Alopecurus myosuroides)	NO				1	
	Broadleaved Pepperweed (lepidium latitollum)					1	
	Squarrose Knapweed (Centaurea Triumfettii)	No	June	September		1	
	Silverleaf Nightshade (Solanum elaeagnifolium)	No				1	

Common Name (Scientific Name)	Occurrence within	Flowering ID Start	ID End	U	SFS Listed Baker	l District
(Seleningie Trume)	Project Area	1D Start		PNW	Priority	Distillet
					Level	Acres
Clary Sage (senecio sp.)	No				1	
Stinking Willie (Senecio jacobaca)	No				1	3.0
Creeping Thistle (Cirsium arvense)		July	October		2	470.9
Italian thistle (Cirsium subniveum)		July	October		1	2.19
Houndstounge (Cynoglossum officinale)		June	September		3	210.8
Scotchbroom (Cytisus scoparius)		May	June ***		1	.32

\*

Identified by fruit until hard frost the genus Euphorbia is recognizable year-round vegetatively identifiable most of the year \*\*

\*\*\*

Not Listed NL

# Exhibit 7.2

Invasive Weed Species Observed in the Mason Dam Study Area

Area During the July 2008 plant surveys. <sup>1</sup>						
Species	Noxious or Invasi	ive Weed Status <sup>2</sup>	Evaluation of December			
	Baker County List	Baker Ranger District Priority	Mapping			
Centaurea diffusa	А	1	Excellent			
Centaurea maculosa (=C. biebersteinii)	А	1	Excellent			
Cirsium arvense	Not on list	2	Good			
Cirsium vulgare	В	4	Good			
Cynoglossum officinale	Not on list	3	Good			
Dipsacus fullonum	В	2	Excellent			
Potentilla recta	В	2	Good			
Verbascum thapsus	С	Not on list	Excellent			

Exhibit 7.2.1 Noxious and Invasive Weed Species Observed in the Mason Dam Study Area During the July 2008 plant surveys.<sup>1</sup>

<sup>1</sup> Onopordum acanthium (Class A, FS priority 2) was observed in spring 2007 by A. Grammon, but has not been observed since treatment. Hypericum perforatum (Class B, FS priority 2) has been previously observed in the vicinity by the FS but was not observed in the 2008 summer surveys.

<sup>2</sup> See table 3 for Baker County weed classes and Appendix A for Baker Ranger District Invasives priorities.

# Exhibit 7.2.2 Invasive Weed Species on the PNW Regional List Observed in the Mason Dam Study Area During the July 2008 plant surveys that are not on any of the local lists.

Species	<b>Evaluation of December Mapping</b>
Bromus tectorum	Excellent
Dactylis glomerata	N/A not mapped <sup>1</sup>
Lactuca serriola	Fair-Good
Melilotus officinale	Fair
Urtica dioica	N/A not mapped <sup>1</sup>
	······································

<sup>1</sup> These species were not on any list received during 2008 and are not known to threaten special habitats in this locale and therefore were not mapped.

### Exhibit 7.3

# 2008 Baker County Noxious Weeds "Watch List", "A", "B" & "C" Designated Weeds

"A" List Weeds are Eligible for Cost-Share

"Watch List" - Few Known Sites; Controlled by Weed Supervisor County-Wide

	neronea by need beper more commy				
1. Musk Thistle	Carduus nutans				
<ol><li>Mediterranean sage</li></ol>	Salvia aethiopis				
3. Dyers Woad	Istasis tinctoria				
4. Common bugloss	Anchusa officinalis				
"A" Designated Weeds - Mandatory	Control County-wide				
1. Tansy ragwort	Senecio jacobaea				
2. Leafy spurge	Euphorbia esula				
3. Rush skeletonweed	Chondrilla juncea				
<ol><li>Spotted knapweed</li></ol>	Centaurea maculosa				
5. Diffuse knapweed	Centaurea diffusa				
6. Dalmation toadflax	Linaria dalmatica				
7. Yellow starthistle	Centaurea solstitialis				
8. Perennial pepperweed	Lepidium latifolium				
9. Purple loosestrife	Lyrum salicaria				
10. Black henbane	Hyoscyamus niger				
11. Jointed goatgrass	Aegilops cylindrica				
12. Buffalobur	Solanum rostratum				
13. Japanese knotweed	Polygonum cuspidatum				
14. Scotch Thistle	Onopordum acanthium				
15. Yellow flag iris	Iris pseudacorus				
16. Salt Cedar	Tamarix ramosissima				

17. Whitetop Lepidium draba

Whitetop is listed as an "A" weed in designated areas of the County. Pine Valley and West Baker Valley and Bowen Valley/Sumpter areas are Mandatory Control. Contact Baker County Weed Control for specific information at 523-0618.

### "B" Designated Weeds - Widespread and/or of High Concern

1. Whitetop *Lepidium draba* NOTE!: Whitetop is a "B" weed in all other areas of the County not listed in the above section.

2.	Russian knapweed	Centaurea repens
3.	Canada thistle	Cirsium vulgare
4.	Venice mallow	Hibiscus trionum
5.	Yellow toadflax	Linaria vulgaris
6.	Dodder	Cuscuta campestris
7.	Chickory	Cichorium intybus
8.	Teasel	Dipsacus fullonum
9.	Common Tansy	Tanacetum vulgare
10	Klamathweed	Hypericum perforatum
11	. Puncturevine	Tribulus terrestris
12	. Myrtle spurge	Euphorbia myrsinites
	. Sulfur cinquefoil	Potentilla recta
		and/or of Moderate Concern
1.	Poison hemlock	Conium maculatum
2.	Morningglory	Convolvulus arvensis
3.	Russian thistle	Salsola iberica
4.	Medusahead wildrye	Taeniatherum caput-medusae
5.	Kochia	Kochia scoparia
6.	Common mullein	Verbascum thapsis
7.	Moth mullein	Verbascum blattaria
10.00	Bur buttercup	Ranunculus testiculatus
9.	Water hemlock	Cicuta douglasii

"C"

# Exhibit 7.4

Wallowa-Whitman National Forest Weed Lists

Exhibit 7.4.1 Invasive species priorities by Ranger District

	01	02	wa-Whitman Natio 04	012111012313	06	07	09
	01	Wallowa	Hells Canyon	Eagle	La	01	00
Common Name	Baker	Valley	NRA	Cap	Grande	Pine	Unity
Russian Knapweed	2	1	1	1	1	2	2
Slender Meadow				4			4
Foxtail	1	1	1	1	1	1	1
Common Bugloss	1	1	1	•	1 2	1	1
Whitetop Musk Thistle	2	1	1	<u>1</u> 1		2	2
Plumeless Thistle	1	1	1		1	1	1
(Italian)	1	1	1	1	1	1	1
Diffuse Knapweed	1	1	1	1	2	1	1
Spotted Knapweed	1	1	1	1	1	1	1
Meadow Knapweed	1	1	1	1	1	1	1
Yellow Star-Thistle	1	1	1	1	2	1	1
Squarrose Knapweed	1	1	1	1	1	1	1
Rush Skeletonweed	1	1	1	1	1	1	1
Canada Thistle	2	2	2	2	2	2	2
Bull Thistle	4	4	4	4	4	4	4
Field Bindweed	3	2	2	2	3	3	3
Poison Hemlock	3	2	2	2	3	3	3
Common Crupina	1	1	1	1	1	1	1
Chaparral Dodder	4	4	4	4	2	4	4
Houndstongue	3	3	3	3	3	3	3
Scotchbroom	1	1	1	1	1	1	1
Common Teasel	2	2	2	2	2	2	2
Leafy Spurge	1	1	1	1	1	1	1
Meadow Hawkweed	1	1	1	1	1	1	1
St. Johnswort	2	2	2	2	2	2	2
Broadleaved							
Pepperweed	1	1	1	1	1	1	1
Dalmatian Toadflax	1	1	1	1	1	1	1
Yellow Toadflax	2	3	3	3	2	2	2
Purple Loosestrife	1	1	1	1	1	1	1
Scotch Thistle	2	1	1	1	3	2	2
Japanese Knotweed	1	1	1	1	1	1	1
Sulfur Cinquefoil	2	1	1	1	2	2	2
Himalayan Blackberry	2	2	2	2	2	2	2
Mediterranean Sage	1	1	1	1	2	1	1
Prickly Russian Thistle	3	3	3	3	3	3	3
Bouncingbet	3	3	3	3	3	3	3
Clary Sage	2	2	2	2	2	2	2
Stinking Willie	1	1	1	1	1	1	1
Silverleaf Nightshade	1	1	1	1	1	1	1
Medusahead	3	1	1	1	3	3	3

		Wallov	wa-Whitman Nati	onal Forests	s - Ranger D	istricts	
	01	02	04	05	06	07	09
		Wallowa	Hells Canyon	Eagle	La		
Common Name	Baker	Valley	NRA	Сар	Grande	Pine	Unity
Puncturevine	2	2	2	2	2	2	2

Priority 1 = Generally State Class A or T listed species. Goal is to eradicate new populations and/or control existing populations of these aggressive and harmful species

Priority 2 = Goal is to contain existing populations of aggressive species

Priority 3 = Goal is to eradicate new populations and/or control existing populations of these less aggressive invasive species Priority 4 = Goal is to contain existing populations of less aggressive invasive spp.

#### Wallowa-Whitman National Forest Invasive Plant Treatment Project Proposed Action

#### Exhibit 7.4.2. Acres of Invasive Plants by Ranger District

			Rang	ger District				
Invasive Plant Scientific Name	Baker	Eagle Cap	Hells Canyon NRA	La Grande	Pine	Unity	Wallowa Valley	Total
Acroptilon repens	21.03		5.26					26.28
Alopecurus myosuroides			0.30					0.30
Anchusa arvensis			5808.26					5808.26
Cardaria draba	104.34		555.51	87.72	475.30	250.12	15.30	1488.29
Carduus nutans				1.62		25.57		27.19
Centaurea biebersteinii	75.79	34.54	416.92	31.79	11.43	123.87	211.23	905.58
Centaurea debeauxii		0.03						0.03
Centaurea diffusa	417.85	704.25	432.80	887.63	336.44	537.84	826.52	4143.33
Centaurea solstitialis	9.93		867.24	418.67	571.81		96.84	1964.49
Centaurea sp.	35.02		2.15	2.30	31.37	10.21	37.54	118.60
Centaurea triumfettii	6.62							6.62
Chondrilla juncea			375.24		15.32			390.56
Cirsium arvense	470.91	127.39	737.73	462.20	167.71	1226.81	200.03	3392.79
Cirsium subniveum	2.19							2.19
Cirsium vulgare				22.20				22.20
Conium maculatum			6.53		0.62			7.16
Convvolvulus arvensis					3.28			3.28
Crupina vulgaris							284.02	284.02
Cuscuta sp.			7.16					7.16
Cyanopsis sp.		1.80					0.58	2.38
Cynoglossum officinale	210.85			39.84	406.23	321.46		978.38
Cytisus scoparius	0.32			0.13			114.62	115.07
Dipsacus fullonum	22.02					8.07		30.09
Euphorbia esula	51.60		0.95	22.28		26.55	0.63	102.01
Hieracium caespitosum		9.23	6.87				0.09	16.20
Hypericum perforatum	258.36		212.92		100.32	31.46		603.06
Lepidium latifolium					0.70			0.70
Linaria dalmatica	77.70	2.92	14.90	1.68	136.85	301.98	191.65	727.68
Linaria sp.							3.79	3.79
Linaria vulgaris	34.86		7.45		6.23	0.06	1.92	50.52
Lythrum salicaria			2.53					2.53
Onopordum acanthium	88.78		1142.96	16.77	20.56	96.79	426.46	1792.32
Potentilla recta	80.89			9.81	96.03		0.09	186.82
Salsola tragus					9.73			9.73
Senecio jacobaea	3.00	0.51	0.95	7.39		63.90	2.44	78.18
Senecio sp.			4.12				4.30	8.42
Solanum elaeagnifolium			10.88					10.88
Taeniatherum caput- medusae			6.01		916.39			922.40
Tribulus terrestris			12.30					12.30
								-
Total	1972.06	880.67	10637.94	2012.05	3306.35	3024.69	2418.05	24251.81

SCIENTFIC NAME	COMMON NAME	HABITAT PREFERENCE	LIFE CYCLE	HABIT	MODE OF REPRODUCTION
Acaena novae- zelandica	biddy-biddy	Open, disturbed, well-drained sites, including stable dunes, open scrub, grassy areas, and trampled sites in coastal habitats where some summer moisture is available and frosts are infrequent. Plants thrive on poor soils and compete poorly with established vegetation.	perennial	shrub, subshrub	seed
Acroptilon repens	Russian knapweed	Prefers heavy, often saline soils of bottomlands and sub- perennial irrigated slopes and plains. Commonly found along roadsides, riverbanks, irrigation ditches, pastures, waste places, clearcuts, croplands, and hayfields. Prefers similar sites to those occupied by basin wildrye ( <i>Elymus</i> <i>cinereus</i> ). Does not readily establish in healthy native vegetation, requires disturbance.	perennial	forb/herb	seed and deep growing, creeping roots (penetrate up to 8 feet depth)
Alopecurus myosuroides	blackgrass	Blackgrass prefers moist soils. It grows most abundantly annual in the low areas of fields and on heavy soils with a high winter water table, but is not confined to these areas.		grass	seed
Ammophila arenaria	European beachgrass	European beachgrass Found along the west coast of the United States, it thrives in areas of active sand movement and most often occupies the windward slopes of exposed dunes. However, it may extend inland for several miles. It grows on well-drained soils with various mineral compositions, including the sands of the Pacific Coast.	perennial	grass	rhizomes, few low vigor seeds
Anchusa arvensis	small bugloss	Annual bugloss grows along roadsides, in disturbed habitats, pastures, and cultivated fields.	annual	forb/herb	seed

7.4.3-1 Combined Vegetation and TES assesment Final Report May 2009

tional Forest Lands in		
Invasive Plant Species on National Forest Lands in	: Region	
Exhibit 7.4.3 Current	the Pacific Northwest	

		2			
SCIENTFIC NAME	COMMON NAME	HABITAT PREFERENCE	LIFE CYCLE	HABIT	MODE OF REPRODUCTION
Anchusa officianalis	common bugloss	Often found in waste places and roadsides.	bienneial perennial	forb/herb	seed
Artemisia absinthium	absinth wormwood	Frequently found near streams, lakes or irrigation ditches.	perennial	shrub/ subshrub/ seed forb/herb	seed
Arctium minus	lesser burrdock	Commonly found growing along roadsides, ditchbanks, biennial in pastures and waste areas.	biennial	forb/herb	seed
Brassica rapa	field mustard	Found in cultivated fields, roadsides and waste areas.	annual biennial	forb/herb	seed
Bromus rigidus	ripgut brome	Common in waste areas, roadsides and railroads. Is also annual invasive on rangelands.	annual	grass	seed
Brachypodium sylvaticum	slender false brome	Closed-canopy coniferous forests, riparian forests, forest perennial edges, and upland prairies in full sun. Can become dominant in the understory of forests that it invades, forming nearly monospecific stands that appear to outcompete and completely exclude native forbs and grasses. Tom Kaye (Institute of Applied Ecology) reports that <i>B. sylvaticum</i> can competitively exclude other species (including endangered plants and butterfly species that depend on them) in the understory of coniferous forests it invades, and that it even inhibits establishment of tree seedlings by sequestering muchneeded soil moisture.	perennial	grass	seed; though not rhizomatous, can resprout from small stem or root fragments when cut

National Forest Lands in		_
Invasive Plant Species on National Forest Lands in	Region	
Exhibit 7.4.3 Current I	the Pacific Northwest	

SCIENTFIC NAME	COMMON NAME	HABITAT PREFERENCE	LIFE CYCLE	HABIT	MODE OF REPRODUCTION
Bromus tectorum	cheatgrass	Although cheatgrass can be found in both disturbed and undisturbed shrub-steppe and intermountain grasslands (e.g., where dominant grasses are bluebunch wheatgrass [ <i>Pseudoroegneria spicata</i> ] and Idaho fescue [ <i>Festuca</i> <i>idahoenesis</i> ]), the largest infestations are usually found in disturbed shrub-steppe areas, overgrazed rangeland, abandoned fields, eroded areas, sand dunes, roads, and waste places.	annual	grass	seed
Buddleja 'davidii	orange eye butterflybush	Prefers well drained, average soil. Once established, can perennial thrive in fairly dry condition.	berennial	shrub	seed
Carduus acanthoides	spiny plumeless thistle	Infrequently to locally abundant in pastures, stream valleys, fields and roadsides.	biennial	forb/herb	seed
Cardaria draba	whitetop	Variety of non-shaded, disturbed conditions, including lroadsides, waste places, fields, gardens, feedlots, watercourses, open grasslands, and along irrigation ditches. Found in variety of soil types, even in saline soils, except not found in acidic soils. Most aggressive, rapid expansion occurs in irrigated conditions or during moist years.	perennial	forb/herb	seed (viable up to 3 years) and deep creeping roots
Carduus nutans	musk thistle	Musk thistle thrives in disturbed areas, such as roadsides, grazed pastures, burned areas, and old fields, but also can invade deferred pastures and native grasslands. It can occur in almost all habitats except dense forests, high mountains, deserts, and frequently cultivated farmlands.	biennial perennial forb/herb	forb/herb	seed (viable up to 10 years)

7.4.3-3 Combined Vegetation and TES assesment Final Report May 2009

Ivasive Plant Species on National Forest Lands in		
<b>Invasive Plant Species on</b>	t Region	
<b>Exhibit 7.4.3 Current</b>	he Pacific Northwest	

SCIENTFIC NAME	COMMON NAME	HABITAT PREFERENCE	LIFE CYCLE	HABIT	MODE OF REPRODUCTION
Cardaria pubescenshairy whitetop	hairy whitetop	Well adapted to moist habitats, especially sub-irrigated pastures, rangeland, roadsides, and ditch banks.	perennial	forb/herb	seed
Carduus pycnocephalus	Italian plumeless thistle	Invades pasture, range and forest lands along with roadsides, waste areas, ditch banks, stream banks and grain fields.	annual	forb/herb	seed
Carduus tenuiflorus	winged plumeless thistle	Infests roadsides and waste areas, and can be a major problem on hill pastureland.	annual	forb/herb	seed
Centaurea biebersteinii	spotted knapweed	Best adapted to well-drained, light-textured soils in areas that receive some summer rainfall. This includes ponderosa pine ( <i>Pinus ponderosa</i> ) and Douglas-fir ( <i>Pseudotsuga menziesii</i> ) forests and shrub-steppe habitats with bluebunch wheatgrass, needle-and-thread, and Idaho fescue. Infestations may change soil conditions to the advantage of this species (see 3.1.2)	biennial perennial		seed (viable up to 8 years) and lateral shoots
Centaurea cyanus	garden cornflower	No description.	annual	forb/herb	seed
Centaurea debeauxii (C. pratensis)	meadow knapweed	Best adapted to well-drained, light-textured soils in areas that receive some summer rainfall. This includes ponderosa pine and Douglas-fir forests and shrub-steppe habitats with bluebunch wheatgrass, needle-and-thread, and Idaho Fescue.	perennial	forb/herb	seed
Centaurea diffusa	diffuse knapweed	Disturbed or overgrazed lands are prime habitat, but can biennial perennial forb/herb also invade undisturbed grasslands, shrublands, riparian communities, forested benchlands, and rugged terrain.	oiennial perennial	forb/herb	seed, tumbleweed
Centaurea jacea	brownray knapweed	Infests roadsides, waste areas, fields and pastures.	perennial	forb/herb	seed

7.4.3-4 Combined Vegetation and TES assesment Final Report May 2009

าvasive Plant Species on National Forest Lands in Region	
4.3 Current l c Northwest	
Exhibit 7.4.3 the Pacific N	

SCIENTFIC NAME	COMMON NAME	HABITAT PREFERENCE	LIFE CYCLE	HABIT	MODE OF REPRODUCTION
Centaurea melitensis	Maltese star-thistle	Grows on various soil types; usually introduced on roadsides and waste areas.	annual biennial	forb/herb	seed
Centa urea solstitialis	yellow starthistle	Best adapted to open grasslands with deep well-drained soils and average annual precipitation of 10 to 60 inches.	annual	forb/herb	seed
Centaurea triumfettii	squarrose knapweed	Invades juniper-Idaho fescue and big sagebrush- bunchgrass rangelands, and dry rocky sites of degraded juniper-shrub savanna with scattered western juniper and ponderosa pine.	perennial	forb/herb	seed
Chondrilla juncea rush skeletonweed	rush skeletonweed	Sandy to gravelly, well-drained soils or shallow soils. Seedlings require moisture for up to 6 weeks to develop a persistent root system.	perennial	forb/herb	seed
Cirsium arvense	Canada thistle	Prefers and is invasive in prairies and other grasslands and riparian areas with deep, well-aerated, mesic soils, but also occurs in almost every upland herbacious community, especially roadsides, abandoned fields, and pastures.	perennial	forb/herb	seed and shoots from lateral roots (dormant buried seed viable up to 26 years)
Cichorium intybus chicory	chicory	Widespread along roadsides and disturbed sites.	biennial perennial forb/herb	forb/herb	seed
Cirsium ochrocentrum	yellow spine thistle	Can be found in dry sandy and gravelly soil in prairies, pastures and open disturbed sites.	biennial perennial forb/herb	forb/herb	seed
Cirsium undulatum wavyleaf thistle	wavyleaf thistle	Found in foothills, meadows and rangeland.	biennial perennial forb/herb	forb/herb	seed

7.4.3-5 Combined Vegetation and TES assesment Final Report May 2009

SCIENTFIC NAME	COMMON NAME	HABITAT PREFERENCE	LIFE CYCLE	HABIT	MODE OF REPRODUCTION
Cirsium vulgare	bull thistle	Occurs in dry to moist habitat, fields, pastures, grasslands, roadways, forest clearings, rock outcrops, and along waterways. Does best in areas with moderate slope. It is not shade tolerant.	biennial	forb/herb	seed (viable 3 years or less)
Clematis vitalba	evergreen clematis	Found in forest lands and in the margins and openings I of forested lands. It is also found in riparian areas established with willows, in waste areas, and in coastal and lowland areas (Cronk and Fuller 1995).	perennial	vine, subshrub	seed
Convolvulus arvensis	field bindweed	Cultivated fields, orchards, vineyards, gardens, pastures, perennial abandoned fields, roadsides, waste places. Grows best on moist fertile soils. Tolerates poor, dry, gravelly soils, but seldom grows in wet soils. Inhabits regions with temperate, Mediterranean, and tropical climates.		vine, forb/herb	seed and long, deep (~10 feet) taproot that gives rise to lateral roots
Conium maculatum	poison hemlock	Tolerates poorly drained soils and frequents stream and the ditch banks. Commonly occurs along roadsides, field margins, ditches, and in low-lying waste places. Can invade native riparian woodlands and open floodplains along waterways.	biennial	forb/herb	seed
Cortaderia spp.	pampas grass	Highly competitive with native plants once seedlings become established and is a substantial threat to the ecological quality of preserves, particularly in coastal and grassland sites. Particularly threatened habitats include coastal sand dunes and inland sand hills.	perennial	grass	seed
Crupina vulgaris	common crupina	Primary habitat is southern slopes in steep canyon grasslands, waste areas, arid hillsides, rangelands, and grassy slopes.	annual	forb/herb	seed

7.4.3-6 Combined Vegetation and TES assesment Final Report May 2009

SCIENTFIC NAME	COMMON NAME	HABITAT PREFERENCE	LIFE CYCLE	HABIT	MODE OF REPRODUCTION
Cyperus esculentus yellow nutsedge	yellow nutsedge	Prefers moist, sandy soils.	perennial	sedge	seed, creeping rootstock, and/or small underground nutlets
Cynoglossum officinale	houndstongue	Well-adapted to forested areas, roadsides, meadows, pastures, and waste places, often found on gravelly, somewhat alkaline soils.	biennial	forb/herb	seed
Cytisus scoparius	Scot's broom	Found in pastures, forest, and wastelands. This nitrogen perennial fixer which has prolific and vigorous growth patterns may have the ability to alter native plant succession.		shrub	seed (long-lived)
Cytisus striatus	striated broom	Found in open disturbed sites, such as logged or burned sites, roadsides, and pastures, and can invade +/- undisturbed grasslands, coastal scrub, oak woodlands, and open forests. Does not tolerate heavy shade, but can tolerate minimal shade along the edges of forest canopies. Drought-resistant.	perennial	shrub	seed
Daucus carota	wild carrot	Found in pastures, meadows, dry areas and rocky soils.	biennial	forb/herb	seed
Dactylis glomerata	orchardgrass	Found along roadsides and in disturbed habitats.	perennial	grass	seed
Dipsacus fullonum Fuller's teasel	Fuller's teasel	Found in moist sites, especially along irrigation ditches, biennial canals and disturbed sites.	biennial	forb/herb	seed
<i>Dipsacus laciniatus</i> cutleaf teasel	cutleaf teasel	Grows in open, sunny habitats that range from wet to dry levels. Optimal conditions seem to be mesic habitats. Roadsides and heavily disturbed areas are the most common habitats of teasel. Teasel sometimes occurs in high quality prairies, savannas, seeps, and sedge meadows.	biennial	forb/herb	seed

7.4.3-7 Combined Vegetation and TES assesment Final Report May 2009

orest Lands in		
National F		
Invasive Plant Species on National Forest Lands in	t Region	
Exhibit 7.4.3 Current	the Pacific Northwes	_

C         COMMON NAME         HABITAT PREFERENCE         LIFE CYCLE           rat         purple foxglove         Found in logged areas, along roadsides, gravel bars, and sand biennial pastures.         LIFE CYCLE           rat         purple foxglove         Found in logged areas, along roadsides, gravel bars, and sand biennial pastures.         biennial perennial           rbueweed/vipers         Found in waste ground, roadsides, gravel bars, and sand biennial perennial         biugloss           rbueweed/vipers         Tolerates a variety of soil types, including saline         perennial           quackgrass         Tolerates a variety of soil types, including saline         perennial           oquackgrass         Tolerates a variety of soil types, including saline         perennial           opuackgrass         Tolerates and praviles.         perennial           a leafy spurge         North America, quackgrass invades wet meadows, welland borders and other low-lying wet areas of grasslands and prairies.         perennial           a leafy spurge         Occurs in untilled, non-eropland habitats, including both perennial         disturbed and undisturbed sites, especially abandoned           a leafy spurge         Occurs in untilled, non-eropland habitats, including both perennial         disturbed and undisturbed sites, especially abandoned         cropland, patters, rangelands, wordsides, including both perennial           a leafy spurge         Occurs in untilled,						
real       purple foxglove       Found in pastures.         >       blueweed/vipers       Found in pastures.         >       bugloss       Found in vasta         quackgrass       Tolerates       conditions         quackgrass       Tolerates       conditions         quackgrass       Tolerates       conditions         quackgrass       Tolerates       conditions         d       leafy spurge       Corolation of standed         d       leafy spurge       Occurs in disturbed         soils of w       soils of w       semi-arid         sweet fennel       Species is       hillsides, o         french broom       See Scot's       see Scot's	SCIENTFIC NAME	COMMON NAME	HABITAT PREFERENCE	LIFE CYCLE	HABIT	MODE OF REPRODUCTION
e       blueweed/vipers       Found in variables         bugloss       bars.         quackgrass       Tolerates         quackgrass       Tolerates         conditions       6.5-8.0. V         n       bars.         b       bars.         conditions       6.5-8.0. V         abandom       bouth Am         wetland b       grasslands         a       leafy spurge       Occurs in disturbed         cropland, and waste       cropland, and waste         and waste       frich, mois       soils of w         sweet fennel       found alo       species is         French broom       See Scot's       See Scot's	Digitalis purpurea	purple foxglove	logged areas, along roadsides and in coastal	biennial	forb/herb	seed
quackgrassTolerates a variety of soil types, including salineperennialaconditions, but grows most vigorously in soils of pH6.5-8.0. Will dominate fields for several years afterperennial6.5-8.0. Will dominate fields for several years afterabandonment, but will not tolerate shade. In westernperennial6.5-8.0. Wrth America, quackgrass invades wet meadows, wetland borders and other low-lying wet areas of grasslands and prairies.perennial, but will not tolerate shade. In westernaleafy spurgeOccurs in untilled, non-cropland habitats, including both perennialdisturbed and undisturbed sites, especially abandonedcropland, pastures, rangelands, woodlands, roadsides, and waste places. Tolerant of a wide range of soils fromand waste places. Tolerant of a wide range of soils fromrich, moist soils of riparian zones to nutrient-poor, drysoils of western rangelands. It is most aggressive inspecies is less intense, so invades most rapidly on dryhillsides, dry prairies, or rangelands.premial on drysweet fennelFound along waste places, roadsides, indsweet fennelFound along waste places, roadsides, indtrench broomSee Scot's broom ( <i>Cytisus scopartus</i> ).French broomSee Scot's broom ( <i>Cytisus scopartus</i> ).	Echium vulgare	blueweed/vipers bugloss	d in '	biennial perennial	forb/herb	seed
a         leafy spurge         Occurs in untilled, non-cropland habitats, including both perennial disturbed and undisturbed sites, especially abandoned cropland, pastures, rangelands, woodlands, roadsides, and waste places. Tolerant of a wide range of soils from rich, moist soils of riparian zones to nutrient-poor, dry soils of western rangelands. It is most aggressive in semi-arid situations where competition from associated species is less intense, so invades most rapidly on dry hillsides, dry prairies, or rangelands.           sweet fennel         Found along waste places, roadsides, riverbanks, and other nonagricultural situations (Parsons 1973)           French broom         See Scot's broom ( <i>Cytisus scoparius</i> ).	Elymus repens	quackgrass	Tolerates a variety of soil types, including saline conditions, but grows most vigorously in soils of pH 6.5-8.0. Will dominate fields for several years after abandonment, but will not tolerate shade. In western North America, quackgrass invades wet meadows, wetland borders and other low-lying wet areas of grasslands and prairies.		grass	seed and rhizomes
sweet fennel     Found along waste places, roadsides, riverbanks, and       other nonagricultural situations (Parsons 1973)       French broom     See Scot's broom ( <i>Cytisus scoparius</i> ).	Euphorbia esula	leafy spurge	Occurs in untilled, non-cropland habitats, including both disturbed and undisturbed sites, especially abandoned cropland, pastures, rangelands, woodlands, roadsides, and waste places. Tolerant of a wide range of soils from rich, moist soils of riparian zones to nutrient-poor, dry soils of western rangelands. It is most aggressive in semi-arid situations where competition from associated species is less intense, so invades most rapidly on dry hillsides, dry prairies, or rangelands.	perennial	forb/herb	seed (viable up to 8 years, usually germinate within 2) deep, spreading roots
French broom See Scot's broom ( <i>Cytisus scoparius</i> ). perennial	Foeniculum vulgare	sweet fennel		biennial perennial	forb/herb	seed
	Genista monspessulana	French broom	See Scot's broom (Cytisus scoparius).		shrub	seed

National Forest Lands in		
Invasive Plant Species on National Forest Lands in	t Region	
<b>Exhibit 7.4.3 Current</b>	the Pacific Northwes	

SCIENTFIC NAME	COMMON NAME	HABITAT PREFERENCE	LIFE CYCLE	HABIT	MODE OF REPRODUCTION
Geranium robertianum	stinky bob	Highly adaptable. It is found in moist forests with varying amounts of canopy closure (i.e., from closed canopy to forest gaps to more open canopies), and on dry rocky outcrops.	annual biennial	forb/herb	seed
Gypsophila paniculata	babysbreath	Found in pastures, open areas and rangeland.	perennial	forb/herb	seed
Hedera helix	English ivy	Grows easily in many types of soil and in sun or shade. English ivy is fairly drought tolerant once it is established.	perennial	vine/subshrub	vegetative, stoloniferous, seed
Heracleum mantegazzianum	giant hogweed	Thrives in many habitats but does particularly well where the soil has been disturbed, such as on wasteground or on riverbanks, where erosion combined with a good supply of groundwater provide ideal conditions.	perennial	forb/herb	seed
Hieracium aurantiacum	orange hawkweed	Elevational range of 2000 to 5500 ft. in abandoned farmlands, pastures, lawns, fields, roadsides, mountain meadows, and forest clearings. They do not tolerate full shade, so they are not found in densely forested areas, but can dominate forest openings and margins. Prefer well-drained, coarse-textured soils moderately low in organic matter.	perennial	forb/herb	seed

7.4.3-9Combined Vegetation and TES assesment Final Report May 2009

<b>National Forest Lands in</b>		
Invasive Plant Species on I	: Region	
Exhibit 7.4.3 Current	the Pacific Northwest	

SCIENTFIC NAME	COMMON NAME	HABITAT PREFERENCE	LIFE CYCLE	HABIT	MODE OF REPRODUCTION
Hieracium caespitosum	meadow hawkweed	Elevational range of 2000 to 5500 ft. in abandoned farmlands, pastures, lawns, fields, roadsides, mountain meadows, and forest clearings. They do not tolerate full shade, so they are not found in densely forested areas, but can dominate forest openings and margins. Prefer well-drained, coarse-textured soils moderately low in organic matter.	perennial	forb/herb	seed
Hieracium laevigatum	Smooth hawkweed	Area of highest concentration is in Whatcom County, Washington, where it is most common along road shoulders. However, plants are starting to invade fields and other areas adjacent to roadside infestations.	perennial	forb/herb	seed
Hyoscyamus niger	black henbane	Disturbed open sites, roadsides, fields, waste places, and annual biennial abandoned gardens. Grows best in sandy or well- drained loam soils with moderate fertility. Does not tolerate waterlogged soils.	annual biennial	forb/herb	seed (viable up to 4 years)
Hypericum perforatum	common St. Johnswort	Rangeland and pastures (especially when poorly managed), fields, roadsides, forest clearings in temperate regions with cool, moist winters and dry summers. Grows best in open, disturbed sites and on slightly acidic to neutral soils. Does not tolerate saturated soils.	perennial	forb/herb	seed and short runners
Hypochaeris radicata	hairy catsear	Found in disturbed sites, waste areas, lawns, gardens, pastures and cultivated fields.	perennial	forb/herb	seed
Ilex aquifolium	English holly	Grows in forests, parks, gardens and in plains and mountain areas	perennial	tree/shrub	seed

SCIENTFIC NAME	COMMON NAME	HABITAT PREFERENCE	LIFE CYCLE	HABIT	MODE OF REPRODUCTION
Isatis tinctoria	dyer's woad	Disturbed and undisturbed sites, roadsides, railroad rights-of-ways, fields, pastures, grain and alfalfa fields, forest and rangeland. Often grows on dry, rocky or sandy soils.	biennial perennial forb/herb		seed and thick, deep taproot
Kochia scoparia	kochia	Commonly found in cultivated fields, gardens, roadsides, ditchbanks and waste areas.	annual	forb/herb	seed
Lathyrus latifolius	perennial pea	No description	perennial	vine/subshrub/fo rb/herb	vine/subshrub/fo seed and rhizomes rb/herb
Lactuca serriola	prickly lettuce	A weed in orchards, ornamental stock, horticultural and annual biennial agronomic crops, most irrigated crops, and roadsides.		forb/herb	seed and rhizomes
Lepidium latifolium	broadleaved pepperweed	Thrives in nutrient-rich soils.	perennial	forb/herb	seed
Leucanthemum vulgare	oxeye daisy	Fields, pastures, waste places, roadsides, railroads, prairies, slopes, disturbed sites.	perennial	forb/herb	seed and rhizomes
Linaria dalmatica	Dalmatian toadflax	Rapidly colonizes open or disturbed areas, especially roadsides, fences, rangelands, croplands, clearcuts, and pastures. Seedlings are ineffective competitors for soil moisture against established perennials and winter annuals, but, once established, both species of toadflax suppress other vegetation mainly by intense competition for limited soil water. Mature plants are particularly competitive with winter annuals and shallow-rooted perennials. Dalmatian toadflax prefers sandy or gravelly soil. It is most commonly found along roadsides, rangelands, dry forests and pastures but can adapt to fit a wide range of habitats.	perennial	forb/herb	seed and rhizomes

7.4.3-11 Combined Vegetation and TES assesment Final Report May 2009

		<b>`</b>			
SCIENTFIC NAME	COMMON NAME	HABITAT PREFERENCE	LIFE CYCLE	HABIT	MODE OF REPRODUCTION
Ligustrum vulgare	European privet	Prefers fine and medium textured soils.	perennial	shrub	seed
Linaria vulgaris	butter and eggs	Found along roadsides, waste places, and cultivated fields.	perennial	forb/herb	seed and rhizomes
Lotus corniculatus birdfoot deervetch	birdfoot deervetch	Found in fields, roadsides, and disturbed areas along railroads.	perennial	forb/herb	seed
Lotus pedunculatus big trefoil	big trefoil	Big trefoil can grow in standing water, high acid soils, or soils with a high aluminum content. It does well in soils with low fertility.	perennial	forb/herb	seed
Lythrum salicaria	purple loosestrife	Grows in aquatic areas, including wetlands, bogs, along stream and river banks, lake shores, in ditches and disturbed wet soil areas.	perennial	forb/herb	seed and rhizomes
Marrubium vulgare horehound	horehound	Widely distributed along roadsides, dry waste areas and perennial in gardens.	perennial	forb/herb	seed
<i>Meillotus</i> yellow sweetclove <i>officinalis, M. alba</i> white sweetclover	yellow sweetclover, white sweetclover	Common along roadsides and waste areas (often first plants to appear on disturbed sites) and is sometimes promoted for soil stabilization and improvement.	annual biennial perennial	forb/herb	seed
Onopordum acanthium	Scotch cottonthistle	Invades most habitats, from dry to moist sites. Occurs in biennial waste places, along roadsides, in dry meadows, rangelands, pastures, and sometimes waterways.	<b>viennia</b> l	forb/herb	seed
Phalaris arundinacea	reed canarygrass	Found in wet areas along streams and in marshes.	perennial	grass	seed and rootstock
Plantago lanceolata	narrowleaf plantain	Found along roadsides, pastures and other disturbed sites such as lawns and gardens.	biennial perennial forb/herb		seed
Polygonum cuspidatum	Japanese knotweed	Found along roadsides, waste areas, ditchbanks, wetlands, streambanks and hillsides.	perennial	subshrub, shrub, seed, rhizomes, forb/herb vegetative	seed, rhizomes, vegetative

7.4.3-12Combined Vegetation and TES assesment Final Report May 2009

SCIENTFIC NAME	COMMON NAME	HABITAT PREFERENCE	LIFE CYCLE	HABIT	MODE OF REPRODUCTION
Polygonum polystachyum	Himalayan knotweed	Grows in wet meadows and marshes of forested areas between 2500-4000 m (8200-13000 ft) elevation in its native range, but can be found to sea level in the Pacific Northwest.	perennial	forb/herb	seed and creeping rhizomes
Potentilla recta	sulphur cinquefoil	Found in open grasslands, shrubby areas, open forests, logged areas, roadsides, waste places, and abandoned fields. Sulfur cinquefoil is an early successional species that colonizes disturbed sites, as well as forest edges. It cannot survive shade, such as full forest canopy. Sulfur cinquefoil is becoming co-dominant with spotted knapweed on many sites and now is apparently replacing knapweed in some areas of western Montana.	perennial	forb/herb	seed
Polygonum sachalinense	giant knotweed	Giant knotweed shares habitat with Japanese knotweed. perennial Both species are found along stream banks, in moist waste places, neglected gardens, roadsides, and railroad right-of-ways. In Washington it is more commonly found west of the Cascade Mountains.	perennial	forb/herb	seed and creeping rhizomes
Ranunculus repens creeping buttercup	creeping buttercup	Most often found in lowland pastures and wet areas.	perennial	forb/herb	seed and creeping roots
Rubus discolor	Himalayan blackberry	Himalayan blackberry Grows along roadsides, creek gullies, river flats, fence lines (Parsons and Amor 1968), and right-of-way corridors. <i>R. discolor</i> tends to prefer wet sites (Amor and Stevens 1976), but can also be found on dry roadsides in western parts of the region.	perennial	shrub	seed, adventitious root

7.4.3-13 Combined Vegetation and TES assesment Final Report May 2009

SCIENTFIC NAME	COMMON NAME	HABITAT PREFERENCE	LIFE CYCLE	HABIT	MODE OF REPRODUCTION
Rubus laciniatus	cutleaf blackberry	Found in disturbed upland sites. It may often be found growing along fence rows, roadsides, railroad grades, and in disturbed pastures.	perennial	Vine/ shrub/ subshrub	seed, adventitious root
Salvia aethiopis	Mediterranean sage	Invades pastures, meadows, rangeland and other open areas.	biennial	forb/herb	seed (tumbleweed)
Salsola kali	Russian thistle	Well-adapted in cultivated dryland agriculture, but is also found on disturbed wasteland, over-grazed rangeland, and irrigated cropland.	annual	forb/herb	seed (tumbleweed)
Saponaria officinalis	bouncingbet	Grows in moist ditches, waste places, near old homesites, along roadsides, and as a planted ornamental in some areas of the country.	perennial	forb/herb	seed
Sasa palmata	broadleaf bamboo	No description.	perennial	shrub, forb/herb	shrub, forb/herb rhizomes, few low vigor seeds
Salsola tragus	prickly Russian thistle Found in frequently	disturbed sites, rocky slopes, and flats, / occurring on clay soils.	annual	forb/herb	seed
Secale cereal	cereal rye	Found along established roadsides, waste places and open rangeland.	annual biennial	grass	seed
Senecio jacobaea	tansy ragwort	Invades cut-over forest lands, irrigated and non-irrigated perennial pastures, woodland pastures, and fallow lands. Although it prefers light, well-drained soils in cool, moist climates and rarely is tolerant of high water tables or acidic soils, it can grow in most soil moisture regimes, even where there are hot, dry summers. It can over-winter in areas where temperatures reach -20°F or lower if there is good snow cover.	perennial	forb/herb	seed

SCIENTFIC NAME	COMMON NAME	HABITAT PREFERENCE	LIFE CYCLE	HABIT	MODE OF REPRODUCTION
Sonchus arvensis	field sowthistle	Adapted to many soil types and moisture regimes, seems perennial to prefer low, fine-textured soils, like loams, and does better under alkaline or neutral conditions.	perennial	forb/herb	seed and creeping roots
Solanum dulcamara	climbing nightshade	Typically found growing in moist waste areas, fence rows, drainage ditches and waterways, and may form large colonies or thickets. Also becomes established in orchards, vineyards and residential landscapes.	perennial	subshrub, forb/herb	seed, spreading stems
Solanum elaeagnifolium	silverleaf nightshade	Found in disturbed sites such as fallow fields, gardens, and vacant areas, especially those with sandy soil.	perennial	forb/herb	seed and rhizomes
Taeniatherum caput-medusae	medusahead	Areas most susceptible to invasion by medusahead are soils with high clay content, well-developed profiles, and those receiving run-off from infested areas (The Nature Conservancy 1988). Medusahead is displacing cheat grass on more mesic sites.	annual	grass	seed
Tanacetum parthenium	feverfew	Found in mountain scrub, rocky slopes, walls, waste places and gardens, but avoids acid soils.	perennial	forb/herb	seed
Tanacetum vulgare common tansy	common tansy	Prefers full sun and well-drained but moist soils and is prevalent along ditches, creeks, and roadways. Commonly occurs in disturbed areas at low elevations.	perennial	forb/herb	seed
Tribulus terrestris	puncturevine	Grows on disturbed sites where it needs relatively high temperatures for germination and growth. Adapted to a wide range of soil conditions.	perennial	forb/herb	seed

	))) .) )				
SCIENTFIC NAME	COMMON NAME	HABITAT PREFERENCE	LIFE CYCLE	HABIT	MODE OF REPRODUCTION
Ulex europaeus	common gorse	Found along coastal areas of Oregon and Washington, often in upper elevation pasture land.	perennial	shrub	seed (viable for up to 30 years)
Urtica dioica	stinging nettle	Grows in shaded moist areas along streams, or in deep, rich, undisturbed soils. Difficult to distinguish from the native species of <i>Urtica</i> .	perennial	forb/herb	peed
Ventenata dubia	North Africa grass	Occurs in grain crops, rangeland and disturbed sites.	perennial	grass	seed
Verbascum thapsus common mullein	common mullein	Natural meadows and forest openings, where it adapts easily to a wide variety of site conditions. Prefers, but is not limited to, dry sandy soils. It is shade intolerant. Primarily a weed of pastures, hay fields, roadsides, rights-of-way, and abandoned areas.	biennial	forb/herb	seed (one plant can produce 100,000 to 180,00 seeds with viability up to 100 years)
Vinca major	bigleaf periwinkle	Grows most vigorously in moist soil with only partial sun, "but it will grow in the deepest shade, even in poor soil" (Bailey 1914). It is liable to cold damage during hard winters (Stearn 1973). Hot, dry weather will cause it to die back. It is most frequently found as an escape in moist rich soils bordering gardens, lawns, roadsides, cemeteries, and shaded waste places, in localities where it has been planted extensively as ground cover (Muenscher 1955).	perennial	vine, subshrub	Seed, trailing and freely rooting branches

# Exhibit 7.5

# Maps

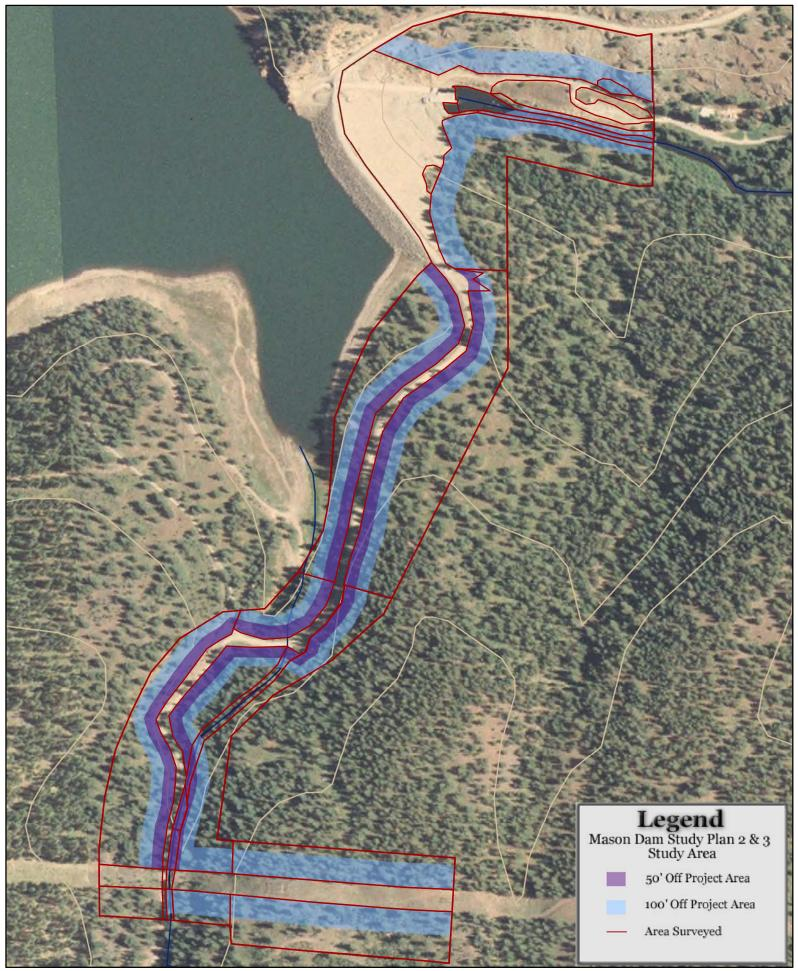
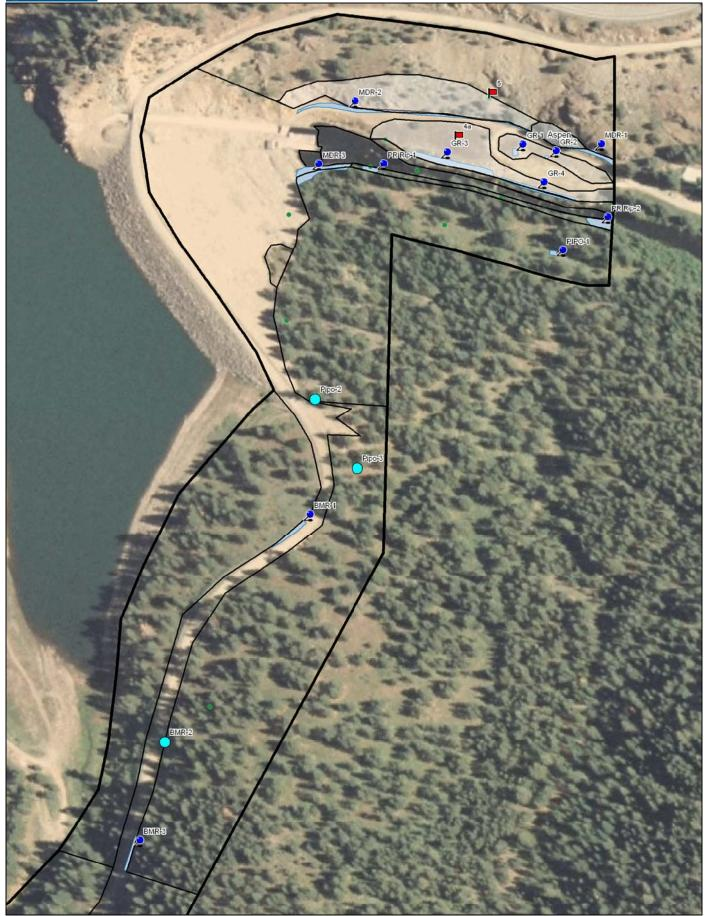


Exhibit 7.5.1 Mason Dam Study Plan 2 and 3 Project Boundary

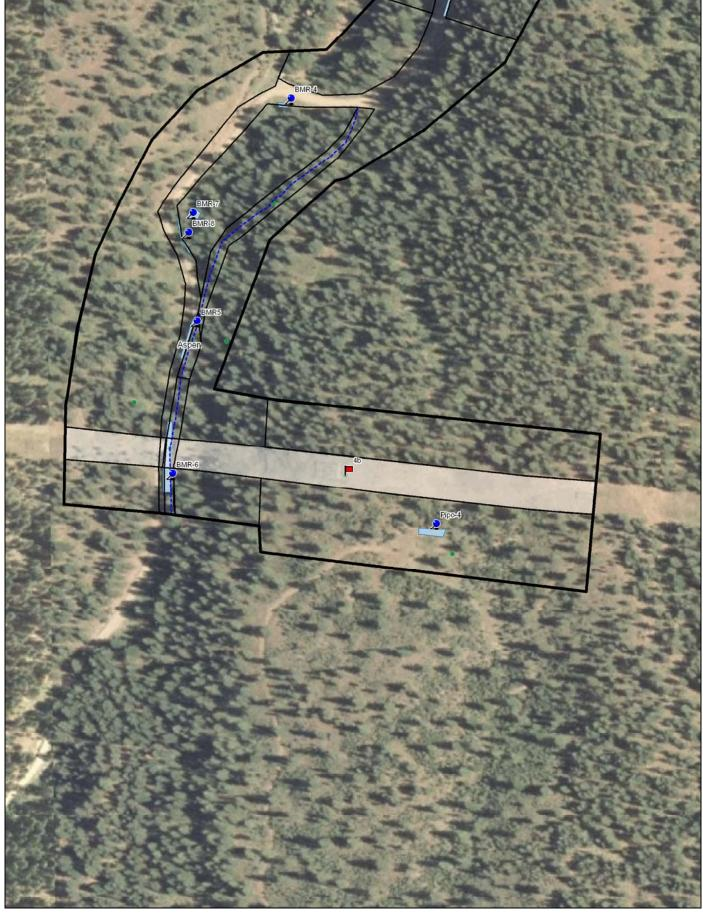
DELORME



Data use subject to license. © DeLorme. XMap® 5.2 GIS Editor.

#### Exhibit 7.5.2 Combined Vegetation and TES assessment Final Report May 2009

5 of 9



Scale 1 : 3,200 2 80 160 240 330 400 m 2 20 360 Dam Hydr<sup>100</sup>Oelectric Project 1" FERC No. P-12686



Exhibit 7.5.4		List of Noxious and Inv	asive Speci	and Invasive Species Occurrences	Ses			
Hab Type	Occurrence # Description		Area	Lineal Feet	Lineal Feet PLANTS Code	Status	Count	Cover (%)
Bare								
P. Lot Area	MDR-1	moist area east of	1295 sqft	100	CIVU	B,4	125	20%
		aspen patch			DIFU2	B,2	45	5%
					MEOF	Regional FS list	unk	1%
	MDR-2	rd edge at base	4750 sq ft	659	CIAR4	2	9	t
		of talus			CIVU	B,4	1	t
					BRTE	Regional FS list	na	1-5%
					VETH	C, Regional FS list	64	<1%
	P.lot-gen	very minor (inches)	na	na	CED13	A,1	2	<1%
		around edges			BRTE	Regional FS list	62	±
		not mapped			LASE	Regional FS list	2	t
	MDR-3	old road	3438 sq ft	100	CIAR4	2	6	3%
		inludes part of adj			CIVU	B,4	21	
		forest edge			CIRSI	2	7	
					DIFU2	B,2	157	5%
					BRTE	Regional FS list	3	t
					VETH	C, Regional FS list	423	5%
BMR	BMR-1	west edge, linear	1003 sq ft	115	PORE5	B,2	200	15%
	BMR-2	west edge, spot	na	na	CEMA	A,1	1	na
	BMR-3	east edge, linear	754 sq ft	97	CIAR4	2	8	5-7%
					DIFU2	B,2	1	of ROW
					VETH	C, Regional FS list	24	
	BMR-4	south edge, at Y	341 sq ft	33	CIAR4	2	50	10%
					VETH	C, Regional FS list	-	t
	BMR-5	parallels aspen,	917 sq ft	100	CYOF	3	17	5-7%
		linear			CIAR4	2	5	of ROW
					VETH	C, Regional FS list	2	
	BMR-6	extends from rd	3370 sq ft	200	СҮОF	3	100	5%
		into tributary			DIFU2	B,2	696	20%
					CIAR4	2	54	3%
					CIVU	A,4	6	t
					VETH	C, Regional FS list	65	3%
	BMR-7	E side, below culvert	792 sq ft	na	CIAR4	2	25	5%
	BMR-8	east side, linear	unkn	100 ft	MEOF	Regional FS list	unk	unk

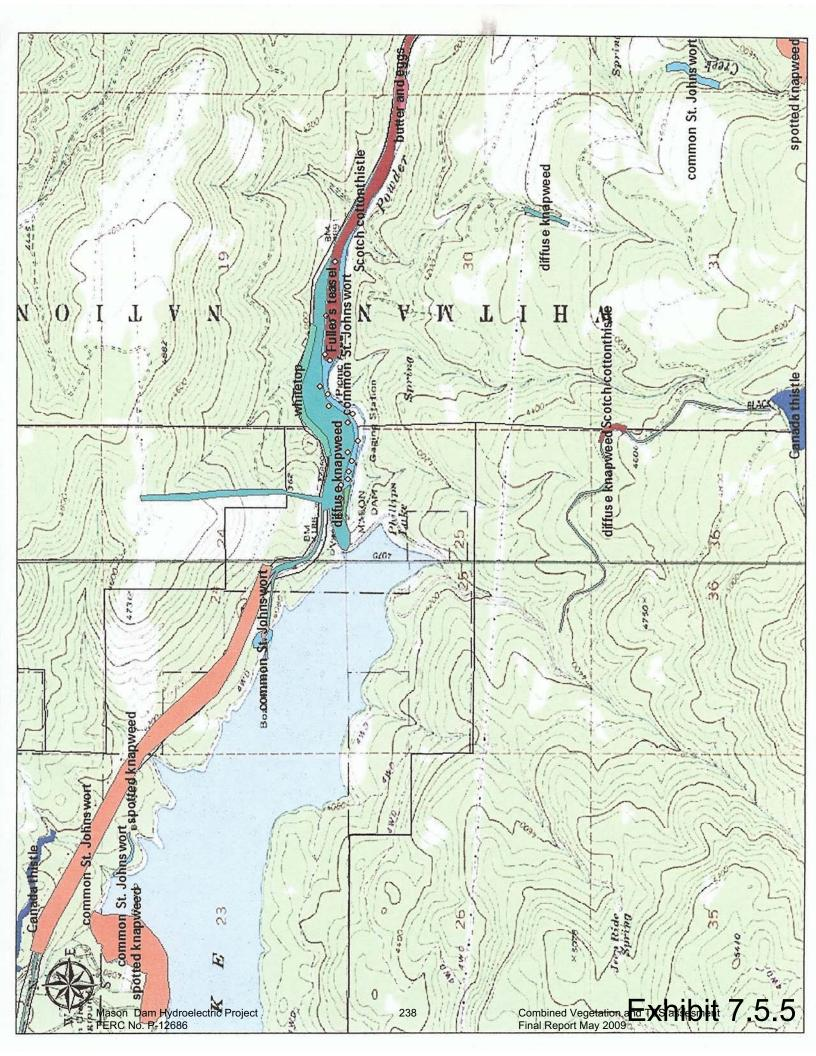
Combined Vegetation and TES assesment Final Report May 2009

235

Mason Dam Hydroelectric Project FERC No. P-12686

	+~  0	201/100 10	1 37 55	C 4	DDTC		0	JE0/_
20	- 101		1.72 au	19			19	0/ 77
	grassland	scattered			CYOF	3		t
	general				VETH	C, Regional FS list		t
	Gr-1	outhouse, 5 ft	na	65	CED13	A,1	2	<1%
		path around			LASE	Regional FS list	110	20%
	Gr-2	new, sm patch	64 sq ft	na	CED13	A,1	5	50%
	Gr-3	N Bank Powder River	3858 sq ft	238	CED13		147	10%
		West of foot bridge			DIFU2		13	1%
					СУОF		Ļ	t
					CIAR4		1	t
					VETH	Regional FS list	15	1%
	Gr-4	N Bank Powder River	2296 sq ft	210	DIFU2		354	25%
		East of foot bridge			CYOF		6	1
		extends into rip habit			CIAR4		9	1
					VETH	Regional FS list	-	t
	T. Line	polygon 4b	2.82 ac	na			2	t
	grassland	scattered					3	t
							na	1%
					VETH	C, Regional FS list	350	2%
Talus	5-gen	polygon 5	5.8 ac	na			Ļ	t
		scattered				B,2	8	<:05%
					BRTE		na	2%
					VETH	st	50	1-2%
	asp-gen	in polygon 5	5663 sq ft	na	CIAR4		22	1%
					CIVU		2	t
					CYOF		1	t
Upland	Pipo-1	in 7a, picnic area	237 sq ft	na	PORE5	B,2	6	na
Forest	Pipo-2	dispersed camp area	200 sq ft	na	VETH	C, Regional FS list	37	15%
	Pipo-3	in 7b, 15' circle	176 sq ft	na	PORE5		25	na
	Pipo-4	old log landing	1400 sq ft	na	CIVU	B,4	2	t
					CYOF		10	1%
					VETH	Regional FS list	246	15%
PR Rip	PR Rip-1	DP 2b-1	683 sq ft	na	CIAR4		45	5%
		west seep			CIVU	B,4	2	t
	PR Rip-2	polygon 2b-2	1623 sq ft	na	CIAR4	2	196	15%
		east seep			CIVU		15	2
					DIFU2		38	7
					CYOF		2	t

LEGEND			
Habitat Types	S	PLANTS Code	
P.Lot=Existin	P.Lot=Existing Mason Dam Recreation Parking Lot	BRTE	Bromus tectorum
MDR=Mason Dam Road	Dam Road	CED13	Centaurea diffusa
BMR=Black N	BMR=Black Mountain Road	CEMA	Centuarea maculosa
<b>GR=Grassland</b>	pt	CIAR4	Cirsium arvense
Pipo=Ponder	Pipo=Ponderosa Pine Forest	CIVU	Cirsium vulgare
PR Rip=Powc	PR Rip=Powder River Riparian	CISRSI	Cirsium spp.
Asp=Aspen		CYOF	Cynoglossum officinale
Gen=In gene	Gen=In general, weeds are scattered and not concentrated in this polygon	DIFU2	Dipsacus fullonum
		LASE	Lactuca serriola
		MEOF	Melilotus officinale
		PORE5	Potentilla recta
		VETH	Verbascum thapsus
Status Codes	S		
A, B, C	Class A, B or C as per Baker County Noxious Weed List		
1,2,3,4	Baker Ranger District Priority Number		



## Exhibit 7.6 STUDY PLAN 2: Vegetation, Rare Plant and Noxious Weeds

These studies were requested by FERC and US Forest Service. In consultation with US Fish and Wildlife and the Oregon Dept. of Fish and Wildlife these issues also arose.

#### 2.0 Introduction

Baker County filled for their preliminary license and received it on October 8, 2003 for the 3 MW Mason Dam Hydroelectric Project (Project No. P-12058-002). The project is run of release meaning Baker County does not and will not have any control over the release of the water at Mason Dam. The Bureau Of Reclamation and Baker Valley Irrigation District have control of the release of water and will not change water flows at Baker County's request.

The project consists of two small turbines that will be housed in a power plant at the base of Mason Dam. The power generated will be sent approximately 1 mile to an existing Idaho Power Company 138kv transmission line. The 34.5kv power line connecting the power plant to the substation and then to the 138kv transmission line will be buried in the Black Mountain Road right of way.

The project boundary consists of 100 feet beyond the area that contains the powerhouse and tailrace facilities, and the substation to the interconnect with IPC transmission line. It also includes 50 feet on each side of the underground power line that will be placed in the Black Mountain Road right of way.

#### 2.1 Goals and Objectives

The goal of this study is to evaluate the effects of project construction, operation and maintenance and other related activities on the distribution and composition of botanical resources, including wetland and riparian habitats, rare plants, and noxious weeds, in the project area. The objectives of the study are to:

- 1. Identify, describe, classify, and delineate land map vegetation cover types on a map. Describe each cover type by species composition, successional stage, and aerial extent (acreage). Wetland classifications should distinguish the degree of inundation (seasonally flooded, permanently flooded) in areas affected by project construction, operation and maintenance.
- 2. Determine the extent and relative quality of wetlands and riparian habitat in the tailrace, along the Powder River and in areas that would be affected by project construction, operation and maintenance.
- 3. Determine the presence and distribution of rare plants and noxious weeds within the influence of project construction, operation and maintenance activities through ground truth mapping efforts.
- 4. Identify project-related actions that may influence the distribution of wetlands, riparian habitat, rare plants and noxious weeds.

5. After collection of the above information is complete prepare a report that Mason Dam Hydroelectudes the above mapping effort<sub>9</sub> and identifies, describes, and assesses the FERC No. P-12686 extent to which project-related actions and activities and profileer piperian and wetland habitats (and species dependent on these habitats), rare plants, and noxious weeds.

The project is proposed to work primarily in areas that have previously been disturbed. The goal to protect vegetation and rare plants and to control noxious weeds can be accomplished with a compilation of known and gathered data.

### 2.2 Relevant Resource Management Goals

All resource agencies are responsible for the protection of sensitive or threatened and endangered species. In making its license decision, the Commission must equally consider the environmental, recreational, fish and wildlife, and other non-developmental values of the project, as well as power generation. Any license issued shall be best adapted to a comprehensive plan for improving or developing a waterway for all beneficial public uses.

Wetlands, riparian habitat, rare plant communities, and invasive and noxious weeds are resources of particular interest because of their rarity and/or ecological functions. Ensuring that environmental measures pertaining to these resources are considered relevant to the Commission's public interest determination.

Control of noxious weeds is a priority in Baker County and we have a Weed Department that works with all resource agencies to formulate plans and control noxious weeds.

## 2.3 Background and Existing Information

Information on botanical resources in the following attachments:

- 1. A list of federally designated and special status species that have been documented or may occur in the Wallowa-Whitman National Forest or Powder River Subbasin. (Attachment A)
- 2. A list of state and federal special status plant species found in the Upper Powder River Subbasin. (Attachment B)
- 3. A map of wetland and deep-water habitats in the State of Oregon. (Attachment C)
- 4. A list of noxious weeds designated in the Baker County Noxious Weed Rating System. (Attachment D)

While this information is useful in narrowing the scope of the requested studies, we agree that an assessment of the area within the project boundary is necessary. As the project boundary and work area are all to be contained within previously disturbed areas, assessment for special status species, rare plants, wetlands and other types of vegetation can be accomplished in a cost effective manner. The issues associated with invasive and noxious weeds will be mitigated with effective baseline data, revegetation of disturbed areas and control of post construction weeds during the life of the project. Baker County intends to work with all agencies to identify and mitigate these issues.

#### 2.4 Project Nexus

Project related activities, especially ground disturbing activities, related to construction of powerhouse, power lines and substation, could adversely affect wetland and riparian habitats and their associated wildlife and botanical resources. These could include special status species, and rare plant communities, through direct loss, disturbance or habitat alterations. If potential effects on these resources are identified, environmental measures may be developed to reduce or eliminate these effects. Baker County agrees that there is a project nexus within close proximity to the Project Boundary.

### 2.5 Study Area and Methods

A vegetation, rare plant, and noxious weed survey in the Mason Dam project area will identify the vegetation type, rare plant and noxious weed species, and their distribution and abundance in the project area. The following sections describe the planned survey.

### 2.5.1 Study Area

The study area is defined in section 2.0 as the project boundary.

### 2.5.2 Survey Methodology

The rare plant and noxious weed survey of the Mason Dam study area will be performed using commonly accepted botanical survey methods to systematically locate and identify rare plant and noxious weed presence and distribution. Survey methods are straightforward, and involve visually searching the study area for the presence of rare plants and noxious weeds. The timing of field surveys will be concurrent with the flowering times and identifiability of potential plant and weed species. A spreadsheet will be formulated by the surveyor of the plant and weed species found on attachments A, B, and D of their flowering and identifiablity times prior to the field survey. Findings will be documented on Forest Service forms TES Plant Element Occurrence field forms (Attachment E) and TES Plant Survey field form (Attachment F) for the plant survey. Findings for the weed survey will be documented on Forest Service Invasives Plant field form (Attachment G) and Rangeland General Form (Attachment H). The following Forest Service reference guides will be used The Threatened, endangered and Sensitive Plants Survey field guide, The Threatened, Endangered and Sensitive Plant Element Occurrence field guide, and The Invasive Plant Inventory, Monitoring and Mapping Protocol field guide.

The vegetation survey of the Mason Dam study area will be done by using existing Forest Service GIS vegetation data. From this data, base maps will be created of the study area. Field sampling points will be selected from these maps. Each major cover type will be sampled. The general locations for each sample point will be assigned prior to fieldwork; exact location will be determined in the field to ensure that sample points are representative of the cover type. Major vegetative and structural characteristics will be documented using a plotless, rapid vegetation assessment technique. The following data will be collected at each point:

- Universal Transverse Mercator (UTM) coordinates
- Representative photograph(s)
- Species and estimated cover for dominant and subdominant trees and shrubs
- Estimated diameter at breast height (DBH) of dominant trees, or height of dominants in non-forested areas
- Plant community type

- Plant association, if defined for the habitat
- Estimated local density of snags and coarse woody debris
- Potential for or occurrence of special status species
- At wetland sites, observe source(s) of wetland hydrology
- At wetland sites, hydrogeomorphic classification
- At wetland sites, classification of dominant wetland types

Revisions to the draft maps will be digitized and final GIS vegetation coverage will be prepared, with all sampling information included in a layer of the GIS map data. The total acreage of each cover type will also be determined.

The focus of the rare plant survey will be on those listed on the State and Federal special status plant species in the Powder River Subbasin as listed in attachments A and B.

The noxious weed survey will be focused on Baker County Weed Control Noxious Weed List (see attachment D). Baker County's list is composed of four major classifications; the Watch List, the "A" List, the "B" List, and the "C" list.

The Watch List is defined as small, isolated and identified sites of very high concern. These sites are designated for periodic treatment by the Baker County Weed Supervisor. At this time, there are no known sites of this classification of noxious weeds within the project boundary.

The second classification, known as the "A" List, is defined as those noxious weeds that are found in limited numbers and distribution, but have a high likelihood of detrimentally affecting Baker County's agriculture and environment. The Baker County Board of Commission and the County Weed Board has designated these weeds "Mandatory Control" countywide.

The third classification, known as the "B" List, is defined as those weeds that are widespread, but still of economic and environmental concern throughout the county.

The fourth and final classification, known as the "C" list, is composed of weeds that are widespread and of moderate concern. This classification includes species that are ubiquitous throughout the county, and therefore are of lesser priority than the above-defined classifications.

Rare plants and noxious weeds will be identified using the Flora of the Pacific Northwest (Hitchcock and Cronquist, 1973) and Weeds of the West (Western Society of Weed Science, 2000).

Once identified, sites for each species will be quantifiably surveyed using the measurement of Density (the number of individual plants in a given unit of area) and Frequency (the number of species within a given site) using a Line-Transect methodology as outlined in Measurement of Terrestrial Vegetation (Bonham, 1989). Individual sites where species are located will be mapped using GPS and ArcView® technology. Given the modest size of the study area, this process will be a simple but highly effective method at defining the amount of individual plants within each species present in the study area.

#### 2.5.3 Products

#### With this information:

- 1. A noxious weed report will be prepared by Baker County Weed Control that includes the above mapping effort. This report will include a description of the methodology used, dates of surveys, identify, describe and assess the extent to which project-related activities may potentially affect all noxious weeds present within the study area, and include the survey forms as an appendix to the report. In addition, this report will also outline effective noxious weed management strategies to address and alleviate project-related actions. The maps included in the noxious weed report should show any concentrations of weeds in relationship to any project facilities and disturbance areas as well as roads and trails.
- 2. A rare plant report will be prepared that discusses the methodology used, dates of surveys, the rare species found, their distribution, habitat associations, and include survey forms as an appendix to the report. If results indicate that there is a demonstrated impact or likely impact, a management plan will be developed to include some combination of avoiding impacts, protecting resources, and conducting mitigation as needed. The report should include maps showing any rare plants in relationship to any project facilities and disturbance as well as roads and trails.
- 3. A vegetation coverage report that will include study objectives, study area, methods, tabulated results, descriptions of habitats, and electronic GIS files of vegetation cover types and sample points.

#### 2.6 Level of Effort and Cost

A literature review to obtain information on rare and special status species will need to be done. The mapping and survey efforts can be completed within one year.

Technicians would be expected to spend approximately one to two days to assess and review ground vegetation. With the relative low acreage of the project boundary and working in disturbed areas, aerial photos would be of little use. Baker County intends to contract with local agency personnel to do the appropriate mapping, assessment and report preparations.

It is proposed this study will begin with the field season starting in May 1, 2007 and ending in October 31, 2007. A draft report will be submitted by December 15, 2007. Comments will be due by January 15, 2008. The final report will be completed by February 15, 2008.

#### Attachment A

#### FEDERALLY LISTED THREATENED, ENDANGERED, PROPOSED, CANDIDATE SPECIES AND SPECIES OF CONCERN WHICH MAY OCCUR WITHIN BAKER COUNTY, OREGON LISTED SPECIES

LISTED SPECIES		
Bald eagle <u>Fish</u>	Haliaeetus leucocephalus	Т
Bull trout (Columbia River Basin) <sup>3/</sup> Plants	Salvelinus confluentus	CH T
Howell's spectacular thelypody	Thelypodium howellii ssp. Spectabilis	Т
PROPOSED SPECIES		
None 5/		
CANDIDATE SPECIES		
<u>Birds</u> Yellow-billed cuckoo	Cooperation and organized	
Amphibians and Reptiles	Coccyzus americanus	
Columbia spotted frog	Rana luteiventris	
<u>Plants</u>		
Slender	moonwort Botrychium lineare	
SPECIES OF CONCERN		
<u>Mammals</u>	Puzzla la cuzida la cuzia	
Pygmy rabbit Pala wastern big agred bet	Brachylagus idahoensis	
Pale western big-eared bat California wolverine	Corynorhinus townsendii pallescens Gulo gulo luteus	
Silver-haired bat	Lasionycteris noctivagans	
Small-footed myotis (bat)	Myotis ciliolabrum	
Long-eared myotis (bat)	<i>Myotis evotis</i>	
Fringed myotis (bat)	Myotis thysanodes	
Long-legged myotis (bat)	Myotis volans	
Yuma myotis (bat)	Myotis yumanensis	
California bighorn	Ovis canadensis californiana	
Preble's shrew	Sorex preblei	
Birds Northern and and	1	
Northern goshawk	Accipiter gentilis	
Western burrowing owl Ferruginous hawk	Athene cunicularia hypugea Buteo regalis	
Greater sage-grouse	Centrocercus urophasianus	
Olive-sided flycatcher	Contopus cooperi	
Willow flycatcher	Empidonax trailli adastus	
Yellow-breasted chat	Icteria virens	
Lewis' woodpecker	Melanerpes lewis	
Mountain quail	Oreortyx pictus	
White-headed woodpecker	Picoides albolarvatus	
Amphibians and Reptiles	4 1	
Tailed frog	Ascaphus truei	
Northern sagebrush lizard Fishes	Sceloporus graciosus graciosus	
Interior redband trout	Oncorhynchus mykiss gibbsi	
Plants	Checking hereis Sicosi	
Wallowa ricegrass	Achnatherum wallowaensis	
Upward-lobed moonwort	Botrychium ascendens	
Crenulate grape-fern	Botrychium crenulatum	
Mountain grape-fern	Botrychium montanum	
Twin spike moonwort	Botrychium paradoxum	
Stalked moonwort	Botrychium pedunculosum	
Clustered lady's-slipper	Cypripedium fasciculatum	hment A
	Attac	minent A

 $\begin{array}{c} Attachment \; A \; page \; 1 \; of \; 2 \\ \mbox{Combined Vegetation and TES assessment} \\ \mbox{Final Report May 2009} \end{array}$ 

Cronquist's stickseed Red-fruited desert parsley Cusick's lupine Oregon semaphore grass Snake River goldenweed Biennial stanleya Hackelia cronquistii Lomatium erythrocarpum Lupinus lepidus var. cusickii Pleuropogon oregonus Pyrrocoma radiata Stanleya confertiflora

(E) - Listed Endangered (T) - Listed Threatened (CH) - Critical Habitat has been designated for this species

(PE) - Proposed Endangered (PT) - Proposed Threatened (PCH) - Critical Habitat has been proposed for this species Species of Concern - Taxa whose conservation status is of concern to the Service (many previously known as Category 2 candidates), but for which further information is still needed.

\* Consultation with NOAA's National Marine Fisheries Service may be required.

<sup>11</sup> U.S. Department of Interior, Fish and Wildlife Service, October 31, 2000, <u>Endangered and Threatened Wildlife and Plants</u>, 50 CFR 17.11 and 17.12

<sup>37</sup> Federal Register Vol. 63, No. 111, June 10, 1998, Final Rule - Columbia River and Klamath River Bull Trout

<sup>4</sup> Federal Register Vol. 64, No. 101, May 26, 1999, Final Rule - Thelypodium howellii ssp. spectabilis

<sup>5/</sup> Federal Register Vol. 69, No. 86, May 4, 2004, Notice of Review - Candidate or Proposed Animals and Plants

<sup>&</sup>lt;sup>2/</sup> Federal Register Vol. 60, No. 133, July 12, 1995, - Final Rule - Bald Eagle

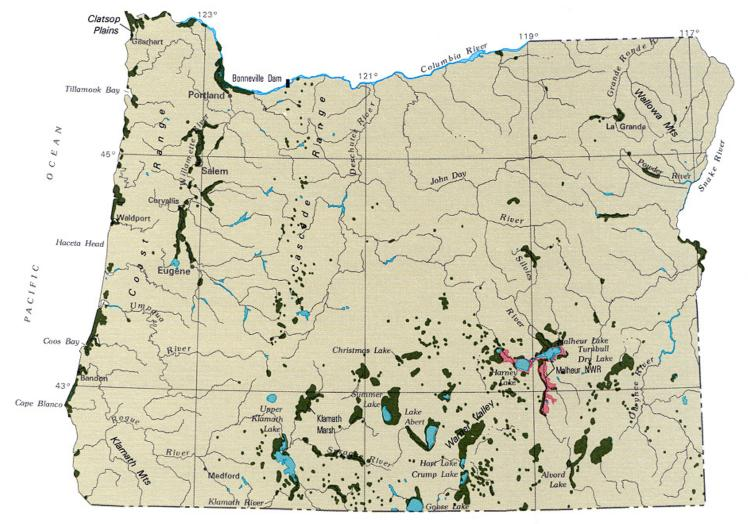
#### Attachment B State and Federal Special Status Plant Species in the Powder River Subbasin

Common Name	Scientific Name	Federal Status	State Status	Documented Locations
				(drainages
Upward-lobed	Botrychium	Species of	Candidate	Powder,
moonwort	ascendens	Concern	Species	Upper John
				Day
crenulate	Botrychium	Species of	Candidate	
moonwort	crenulatum	Concern	Species	
skinny	Botrychium	Species of	None	
moonwort	lineare	Concern		
Twin-spike	Botrychium	Species of	Candidate	Powder,
moonwort	paradoxium	Concern	Species	Upper John
				Day, NF John
				Day
Clustered	Cypripedium	Species of	Candidate	
lady's-slipper	fasciculatum	Concern	Species	
Red-fruited	Lomatium	Species of	Listed	Powder
lomatium	erythrcarpum	Concern	Endangered	
Oregon	Pleuropogon	Species of	Listed	Powder
semaphoregrass	oregonus	Concern	Threatened	
Snake River	Pyrrocoma	Species of	Listed	
goldenweed	radiata	Concern	Endangered	
Howell's	Thelypodium	Listed	Listed	Powder
spectacular	howellii	Threatened	Endangered	
thelypody				

Table from Powder River Subbasin Plan (10)

10. M. Cathy Nowak, Cat Tracks Wildlife Consulting. Powder River Subbasin Plan. May 28, 2004. Prepared for the Northwest Power and Conservation Council.

#### Attachment C



#### A WETLANDS AND DEEPWATER HABITATS

#### Distribution of wetlands and deepwater habitats-

This map shows the approximate distribution of large wetlands in the State. Because of limitations of scale and source material, some wetlands are not shown



Predominantly wetland

Predominantly deepwater habitat

0 25 50 MILES 0 25 50 KILOMETERS

#### Attachment D Baker County Noxious Weeds List 2006-2007

"Watch List", "A", "B" & "C" Designated Weeds

## "Watch List" - Known Sites; Controlled by Weed Supervisor County-Wide

1. Musk Thistle	Carduus nutans
2. Mediterranean sage	Salvia aethiopis
3. Dyers Woad	Istasis tinctoria

#### "A" Designated Weeds - Mandatory Control County-wide

1. Tansy ragwort	Senecio jacobaea
2. Leafy spurge	Euphorbia esula
3. Rush skeletonweed	Chondrilla juncea
4. Spotted knapweed	Centaurea maculosa
5. Diffuse knapweed	Centaurea diffusa
7. Dalmation toadflax	Linaria dalmatica
8. Yellow starthistle	Centaurea solstitialis
9. Perennial pepperweed	Lepidium latifolium
10. Purple loosestrife	Lyrum salicaria
11. Black henbane	Hyoscyamus niger
12. Jointed goatgrass	Aegilops cylindrica
13. Buffalobur	Solanum rostratum
14. Common bugloss	Anchusa officinalis
15. Japanese knotweed	Polygonum cuspidatum
15. Myrtle spurge	Euphorbia myrsinites
16. Scotch Thistle	Onopordum acanthium
17. Whitetop	Lepidium draba

Whitetop is listed as an "A" weed in designated areas of the County. Pine Valley, West Baker Valley and the Bowen Valley-Sumpter areas North and West of Oregon State Highway 7 are classified as Mandatory Control for whitetop.

#### "B" Designated Weeds - Widespread and/or of High Concern

Lepidium	draba
----------	-------

(	(Whitetop is a "B"	weed in all o	other areas of the C	County not listed in	the above section.)

5 13 0	i D weed in an other area	as of the County not instea in the above
2.	Russian knapweed	Centaurea repens
3.	Canada thistle	Cirsium vulgare
4.	Venice mallow	Hibiscus trionum
5.	Yellow toadflax	Linaria vulgaris
6.	Dodder	Cuscuta campestris
7.	Chickory	Cichorium intybus
8.	Teasel	Dipsacus fullonum
9.	Common Tansy	Tanacetum vulgare
10.	Klamathweed	Hypericum perforatum
11.	Puncturevine	Tribulus terrestris

#### "C" Designated Weeds - Widespread and/or of Moderate Concern

	C Designated freeds	in lacopreta and or or moderate et
1.	Water hemlock	Circuta maculata
2.	Poison hemlock	Conium maculatum
3.	Morningglory	Convolvulus arvensis
4.	Russian thistle	Salsola iberica
5.	Medusahead wildrye	Taeniatherum caput-medusae
6.	Kochia	Kochia scoparia
7.	Common mullein	Verbascum thapsis
8.	Moth mullein	Verbascum blattaria
9.	Bur buttercup	Ranunculus testiculatus

1. Whitetop

#### Attachment E

#### R6 TES PLANT ELEMENT OCCURRENCE - FIELD FORM - USDA FOREST SERVICE 2005

® = required field, ®\* = conditionally required field, ® = R6 REQUIRED FIELD

#### **General Information**

1) FS SITE ID: ®			2) DATE: ®	3) SITE NAME:		:	
4) NRCS PLANT CODE: ®							
5) SCIENTIFIC NAME: ®	1						
6) RECORD SOURCE: ®	, -	7) SURVEY ID: ®*	:	8) Survey Name:			
9) EXAMINER(S)- LAST:	R			FIRST:		MIDDLE INITIAL:	
LAST:	:			FIRST:		MIDDLE INITIAL:	
10) OWNERSHIP: ®							
11) E.O. #				12) New	OCCURRENCE -	- Yes: OR No:	
13) STATE: ®*		14) COUNTY: ®*	ł				
15) REGION: ®* 16) FOREST: ®* 17) DISTRICT: ®*							
<b>18) Entire extent mapped:</b> Yes: No: Uncertain: <b>19)</b>				a (Est):	20) Are	ea UOM: ®*	
21) Canopy Cover Method ®* (circle one): Cover Percent; Dauben; Nrmcov							

#### **Element Occurrence Data**

22) EO Canopy Cover:	® %Cov: 0	r Cover Class Code:	23) Lifeform:				
24) Number of subpop	24) Number of subpopulations:						
25) Plant Count: 🔞	26)Count Type:	® Genet/Ramet/Undetermined	27)Count: ® Actual or Est.				
28) Revisit needed - Ye	es <i>or</i> No	29) Revisit Date:					
30) Revisit Justificatio	n:						
(Sum to 100%): Vegetative	33) Evidence of d	omments: (e.g., distribution, vigor, lisease, competition, predation, o s or No nments:					
35) Pollinator observe	<b>d –</b> Yes <i>or</i> No 🕄	36) Pollinator type(s):					
37) Pollinator commer	its:						

#### **Site Morphometry**

38) Percent Slope: ®			39) Slope position: ®
40) Aspect:   azimuth:		<b>or</b> cardinal:	
41) Elev.: ®Ave:	Min:	Max:	42) Elev UOM: ®*

#### **Soil Characteristics and Light Conditions**

43) Substrate on which EO occurs:						
44) Parent Material:	45) Soil Moisture:	46) Soil Texture:				
47) Soil Type:		48) Light Exposure: ®				

Mason Dam Hydroelectric Project FERC No. P-12686

#### FS SITE ID:

#### **Site Classifications**

Record taxonomic units of the given type(s) if published classifications exist for the area.						
CLASS TYPE	CLASS CODE CLASS SHORT NAME CLASS SET					
49) Existing Veg						
50) Potential Veg	®	®	®			
51) Ecotype						

#### Habitat Quality and Management Comments

52) Habitat Description:	
53) Dominant Process:	
54) Community Quality ( <i>L, M, H</i> ):	55) Landscape Integrity (L, M, H):
56) Process Comment:	
57) Disturbance/Threats (present or imminent):	
58) Disturbance/Threats Comment:	
59) Non-Native Comment:	
60) Current Land Use Comment:	

#### **Canopy Cover**

Record % canopy cover by actu	Record % canopy cover by actual percent, or by cover class (as indicated in General Information Block).						
Lifeform Canopy Cover	61)% Cov <i>or</i> Code	Ground Cover	62) % Cov <i>or</i> Code				
Tree		Bare					
Shrub		Gravel					
Forb		Rock					
Graminoid		Bedrock					
Non-vascular		Moss					
Lichen		Litter/Duff					
Algae		Basal Veg					
		Water					
		Road surface					
		Lichen					

Attachment E page 2 of 5

#### FS SITE ID:

#### **Associated Species**

List species of or both. If des	lirectly associated with the EO species on this site. Record t sired, indicate lifeform, dominant species, % cover for each s	he NRC	S Plant and flag	Code, scient non-native s	ific name pecies.				
63) Complete	63) Completeness of Species List: ®* C, R, or S ® 64) Species List Comment:								
65) NRCS Plant Code	66) Scientific Name	67) Life Form	68) Dom. (Y/N)	69) % Cov or Class	70) Non- native				
R	®								
	1								
		<u> </u>	<u> </u>						

#### **EO Specimen Documentation**

71) Reference for ID:			
72) Primary Collector – ® Last Name:	First Name:		M.I.
Other Collectors –      R Last Name:	First Name:		M.I.
73) Collection #:®*	74) ID Confirmed: ®* Y:	or N:	or Questionable:
75) Verification: ®			
76) Specimen Repository: ®*			

Attachment E page 3 of 5

#### Image Information ® (IF IMAGES TAKEN)


77) Image ID	78) Image Description

#### **Location Information**

	er:	80) (	JSGS Quad Name:	
81) Forest Quad Number:			orest Quad Name:	
83) Legal Description:	Required who	ere public land sur	vey is available.	
Meridian:	Township a	ind Range:		
Section:	Q Sec:	QQ Sec:	QQQ Sec:	QQQQ Sec:
84) Latitude and Longi Geodetic Datum:	tude (either in c	legrees, minutes, s	econds or in decimal of	degrees)
Latitude: Degrees _	N	Minutes	Seconds	
Longitude: Degrees _		Minutes	 Seconds	
GPS Datum:				
GPS Lat. Dec. Degrees	:	GPS	S Long. Dec. Degrees:	
85) UTM				
UTM Datum:		UTM Z	one:	
Easting: Northing:				
86) GPS Equipment Us	ed (Manufactur	er and Model):		
87) Metes and Bounds				

88) Directions to Site

89) Sketch of Site or Area



#### ATTACHMENT F USDA FOREST SERVICE TES PLANT SURVEY FIELD FORM (® = Required Fields)

#### **General Information**

1) SURVEY ID	1) SURVEY ID: ® 061604S0001         2) SURVEY NAME: KIRKWOOD ROAD						
3) SURVEY STATUS: ® COMPLETE 4) SOURCE OF WORK: FORCE ACCT.							
5) Survey Ty	pe:						
6) Survey Fo	CUS: ® INTUITIVE						
7) Estimate o	of Survey Area Size (acr	r <b>es):</b> ® 60					
8) Elevation:	Min: Max:	Average:		9) Elev	ation UOM:		
10) State: ®	11) County: ®	12) Region: ®	13) Forest:	®	14) District: ®		
Idaho	Idaho	06	16		04		
<b>15) Parameters of Survey</b> ( <i>Describe any ecological parameters, criteria or combinations of these used to focus the survey. (I.e., north slopes, specific habitat types, certain soils within certain forest conditions, etc.):</i> Survey was limited to 33 feet either side of the Kirkwood Road, except where TES plants were encountered.							
	comments (Directions, ar		•	date, etc	<i>.):</i>		
Survey commenced from the "Green Gate" to the Kirkwood Historic Ranch Site.							

#### **Survey Visits**

*Required.* Enter a Date (MM/DD/YYYY) and Examiners for each visit made.

17) VISIT DATE ®	18) LAST NAME ® AND FIRST NAME OF EXAMINERS FOR EACH VISIT
JULY 14, 2006	YATES, GENE AND HUSTAFA, JERRY

#### **Target Species**

**Required.** List all targeted plant species (TES, special forest products, or other species of concern) that are the focus of the survey. Enter all the species individually using the NRCS *PLANTS* code and/or scientific name. All columns are required.

19) ® NRCS Plant Code	20) ® Scientific name	21) ® Suitable habitat found	22) ® Plant found	23) ® FS Site ID(s) for EOs (If EO forms completed)
CANI	Calochortus nitidus	yes	yes	
EREND	Erigeron engelmannii var. davisii = E. davisii	yes	yes	
	Calochortus macrocarpus var. maculosus	yes	no	
	Mirabilis macfarlanei	yes	no	
	Silene spaldingii	yes	no	
	Cheilanthes feei	yes	no	
			1	
2				
			1	
			<u> </u>	
<u> </u>	1		1	
	1		1	
			1	

Attachment F page 2 of 4

#### **Species List of Surveyed Area**

*Optional.* List other species found during the survey. Record the NRCS *PLANTS* Code, scientific name or both. Indicate habitat (locally defined), lifeform and cover abundance (all optional). Indicate non-native plants with "X"

24) Completeness of species list: Reduced 25) Cover Method (*if cover recorded*):

26) Comments (e.g. details about species list approach, habitat focus, vegetation types or structure, etc.):

27) NRCS Plant Code	28) Scientific Name	29) Life Form	30) Habitat	31) % Cover or Class	32) Non- native
	Pseudoreigneria spicata ssp. spicata				
	Festuca idahoensis				
	Balsamorrhiza sagitata				
	Asclepias fascicularis				
	Artemisia absinthimum				
	Salvia sclarea				
	Aegilops cylindrica				
	Centarea solstitialis				
	l				
	<u> </u>				
	<u> </u>				
					_

Attachment F page 3 of 4

**Optional Location Information** Location information to represent the survey area may be recorded, in addition to entering the spatial feature in the application

	dition to entering th	ne spatial te	ature in the applicat	101				
33) USGS Quad Number:		34) USGS Quad Name:						
35) Forest Quad Number		36) Forest Quad Name:						
37) Legal Description: Required where public land survey is available.								
Meridian:	Township and	Range:						
Section:	Q Sec:	QQ Sec:	QQQ	Sec:	QQQQ Sec:			
38) Latitude and Longitud	de (either in degi	rees, minu	tes, seconds or	in decimal d	legrees)			
Geodetic Datum:					·			
Latitude: Degrees	N	Minute	S	Seconds	·			
Longitude: Degrees	W	Minute	S	Seconds	<u>·_</u>			
GPS Datum:								
GPS Lat. Dec. Degrees:			GPS Long. Dec	. Degrees:				
39) UTM								
UTM Datum:		U	TM Zone:					
Easting:		N	orthing:					
40) GPS Equipment: Manufacturer: Model:								
41) Metes and Bounds								
<u> </u>								

#### 42) Directions to Survey Area

#### 43) Sketch of Survey Area

		- AN

Attachment F page 4 of 4

#### ATTACHMENT G

#### **INVASIVES PLANT FIELD FORM**

G

#### **General Information**

		R	DATE (MMDDYYYY)		R
EXAMINER:	Last	R	First	R	Middle Initial

#### **Data Elements**

Plant Code	R	Com	mon Name_		
Genus Spe			ecies		
Subspecies	Variety_				Authority
Phenology	Life Form			Distribution	
Infested Area	R		Unit of Mea	isure	R
Gross Area			Unit of Mea	isure	
Gross Area to Infested Area C	alculation:				
Gross area X (%	of land area occu	bied by	weeds) =		Infested Area
Plant Status			Plant Treat	ment Priority	

#### **Canopy Cover**

 Canopy Cover is a required data element. You can describe canopy cover by either entering the actual percent, (Canopy Cover Percent) or by using canopy cover classes (Canopy Cover Set and Cover Code). R

 Canopy Cover Set
 Cover Code

 Canopy Cover Set
 Cover Code

#### **Distance to Water**

Horizontal Distance to Water	Unit of Measure I
Vertical Distance to Water	Unit of Measure

#### **Associated Species**

Associated Species Code					
Assoc. Genus	Assoc. Species				
Assoc. Subspecies	Assoc. Variety				
Associated Species Code					
Assoc. Genus	Assoc. Species				
Assoc. Subspecies	Assoc. Variety				
Associated Species Code					
Assoc. Genus	Assoc. Species				
Assoc. Subspecies	Assoc. Variety				

#### Map to Site



Attachment G page 2 of 2

#### ATTACHMENT H RANGELAND GENERAL FORM – FOR INTERIM INVASIVE TOOL

(® INDICATES A REQUIRED FIELD)

#### **Site Information**

			®
DATE (MMDDYYY)		®	
Project Name		®	Project Purpose
Site Sample Type	®		

#### **General Information**

EXAMINER:	LAST Nam	e®	FIRST Name		R	Middle Initial	
Ownership		®	)				
Region	R	National Forest/0	Grassland	R	District	®	
Proclaimed N	lational For	est/Grassland					
Proclaimed National Forest/Grassland Name							
State®	)	County Number	®	Count	y Name		
Sample Area	Sample Area Size Unit of Measure						

#### **Location Information**

QUADS	
USGS Quad Number	USGS Quad Name
Forest Quad Number	Forest Quad Name

#### Data Entry is Required in at least one of the displayed location methods below.

The site location can be described through at least one, and maybe more of the following methods. Users with GIS technology may link the location directly with that information. Some users may substitute Metes and Bounds (**Required.**)

Legal Descript Meridian		Direction R	ange/Direction _		
SEC	Q SEC				
	m Degrees Degrees m Decimal Degr	N W  rees	Minutes Minutes 	Seconds _	

UTM	
UTM Datum	UTM Zone
Easting:	Northing:

**Metes and Bounds**: (narrative) Metes are the bearing and distance to get to someplace or to return to the place of origin. Bounds are the written directions going to something or someplace.

#### **Management Area**

Allotment (RMU) Number	Allotment Name
Pasture (Sub-RMU) Number	Pasture Name
Key Area Number	Key Area Name
-	

Area Number

Area Name

Watershed HUC # **	®
HUC Name	
**Required for aquatic invasive species	

#### Site Information

Elevation Average	Min Elevation
Max Elevation	Elevation UOM
Aspect-Azimuth	Aspect-Cardinal Direction
Percent Slope	Slope Position

#### **Existing Vegetation Information**

Please enter one or more of the three listed existing vegetation classification types.

Plant Community		
Class Set Name	Class Code	
Class Name		
SAF Cover Type Code	SAF Cover Type	
SRM Cover Type Code	SRM Cover Type	

Dominant Life Form	®
Dominant Species	(Genus, Species, Subspecies, Variety)
Co-Dominant Species	(Genus, Species, Subspecies, Variety)
Co-Dominant Species	(Genus, Species, Subspecies, Variety)
Co-Dominant Species	(Genus, Species, Subspecies, Variety)

#### **Potential Vegetation Information**

Range Site/Eco Classification	
Class Code	Class Name

Habitat Type Code	Habitat Type Name
HT Phase Code	HT Phase Name
Plant Association Code	Plant Association Name
Seral Stage	Ecological Status (%)

Ecological Map Unit Code
Ecological Map Unit Name
Ecological Type Code
Ecological Type Name

#### **Soil/Geo Climate Information**

Soil Name	Class Level	
Texture	Common Landform Code	
Common Landform Description		
Mean Annual Precipitation	UOM	

#### Reference

Include information in locating the starting point for the traverse leg and other important description information.

Narrative (detailed description of location, direction to site and map location if applicable.)

Attachment H page 3 of 4

Traverse information for start point to sample point.

Azimuth (degrees)	Distance
Distance UOM	

#### Photo/Image

Aerial Photo Information	
Photo Label	Aerial Photo Set
Photo Number	Flight Line Code
Photo Date\Time (mm/dd/yyyy hh:mm)	·

Photo Information	
Photo Number	Film Type
File Name	File Directory

#### Comments

#### Comments

Attachment H page 4 of 4

### **APPENDIX I: TECHNICAL MEMORANDUM**

**DATE:** May 5, 2009

**TO:** Jason Yencopal, Baker County

#### RE: Mason Dam: ODFW Sensitive Species

**FROM:** Leslie Gecy, EcoWest Consulting, Inc.

On March 16, 2009, the Oregon Department of Fish and Wildlife (ODFW) requested that the State sensitive wildlife species list, dated December 8, 2008 be considered in the Combined Study Plan 2/3 report (Combined Report). ODFW noted during the meeting that most of these species have been addressed under the discussions for federal and state-listed species in the Combined Report, and requested that (1) the list be acknowledged in the study plan report and (2) any additional sensitive species not previously discussed, be addressed. The ODFW list is attached as Appendix A to this memorandum and includes all sensitive species regardless of their location in the State.

EcoWest reviewed the State wildlife sensitive species to identify:

- Species that had already been addressed in the Combined Report
- Species that had the potential to occur in the project area or vicinity
- Any additional sensitive species with the potential to occur in the project area that had not previously been discussed.

To screen which species had the potential to occur in the project vicinity, the Wallowa-Whitman National Forest (WWNF) pre-field screening of the Regional Forester's Sensitive Species List for the Pacific Northwest (see Appendix B of the Combined Report) was examined. Those species identified by the FS with no potential to occur in the project vicinity were not considered further. The complete FWS list of species of concern for Oregon was also examined to identify which species the FWS had also determined were not likely to occur in the project vicinity. For example, a number of torrent salamanders (*Rhyacotriton* spp) are listed as sensitive by ODFW and also as species of concern by FWS on a statewide basis. However, the FWS has identified that these species are only likely to occur in western Oregon and would not likely occur east of the Cascades. As a result, these species were identified as not likely occurring in the project vicinity.

The results are discussed by major species group: fish, amphibians, reptiles, birds and mammals. Both the sensitive-critical and sensitive-vulnerable lists are discussed together for each group.

Unless otherwise noted, the species accounts in this section are summarized from data developed for ICBEMP (Quigley and Arbelbide 1997), Powder River SubBasin Plan (2004), Natureserve (2009), Jones et al. (2005), Csuti et al. (2001) and from data and summaries already presented in the

#### Combined Report.

#### <u>Fishes</u>

Most of the fish species on the ODFW list represent geographically Distinct Population Segments (DPS), Evolutionarily Significant Units (ESU) or Species Management Units (SMU) of salmon, steelhead or redband trout. The inland redband trout (*Oncorhynchus mykiss gairderi*) is known to occur in the project vicinity but other *O. mykiss* subspecies are not know to occur. Similarly, the bull trout (*Salvelinus confluentus*) Columbia Basin DPS (also referred to as the Hell's Canyon bull trout SMU) is known to occur in the project vicinity, but not other bull trout SMUs. The only other fish species with the potential to occur in the project vicinity are the westslope cutthroat trout (*O. Clarki lewisi*) and the Pacific lamprey (*Lampetra tridentate*). All four species were addressed in the Combined Report (See Table 1 for the report section in which the species were discussed).

#### Amphibians

There are four amphibian species listed as critical on the ODFW list and 17 species listed as vulnerable. A number of the species are also listed as threatened, endangered, candidate or species of concern by the FWS on a statewide basis. However, many of theses species are strictly restricted to western or southwestern Oregon. This includes the Oregon spotted frog (*Rana pretiosa*; federal Candidate), foothill yellow-legged, northern red legged and Cascades frogs (*Rana boylii, R. aurora, R. cascadae*; federal species of concern), and the coastal tailed frog (*Ascaphus truei*, federal species of concern). In addition, all of the ODFW sensitive salamander species (*Dicamptodon copei, Rhyacotrition* spp., *Plethodon* spp. *Aneides* spp. And *Batrachoseps wrightorum*), are geographically restricted to the wetter western areas of the state.

The Northern leopard frog (*Lithobates pipiens*), western toad (*Anaxyrus boreas*), Rocky mountain tailed frog (*Ascaphus truei*) and the Columbia spotted frog (*Rana luteiventris*) have the potential to occur in the project vicinity. The Columbia spotted frog and Rocky Mountain tailed frog were addressed in the Combined Report (see Table 1). The Northern leopard frog and western toad are addressed below.

*Northern leopard frog.* The northern leopard frog has a relatively large range throughout much of the US and is still common in many areas. However, the historic populations in Oregon have declined and the species is restricted to southeast Oregon. The leopard frog habitat includes a variety of wetland/open water habitats requiring shallow, still permanent open water with rooted aquatic vegetation. They do not occupy areas with rapidly flowing water, areas with large seasonal fluctuations in water level, or areas with fish predator access. There is no available habitat for the leopard frog in the project area (see aquatic habitats descriptions in the Combined Report, section 6.2 and also the discussions regarding the Columbia spotted frog which has similar habitat requirements in sections 3.1 and 4.4).

Table 1. ODFW Sensitiv Occur In the Mason Day	· •	-	Species with th	e Potential to
Species	ODFW Sensitive Status	Federal Status	FS Status- WWNF	Addressed in Existing TES Report
Fish Species				
West slope cutthroat trout Oncorhynchus clarki lewisi	Critical	None	Sensitive	Yes, section 4.2
Bull trout-Hells Canyon SMU Salvelinus confluentus	Critical, also state listed as threatened	Threatened	Federally- Listed	Yes, section 3.1 and 5.1
Pacific lamprey Lampetra tridentata	Vulnerable	Species of Concern	Federally- Listed	Yes, section 3.3
Inland Columbia Redband trout <i>Oncorhynchus mykiss</i> gairderi	Vulnerable	None	Sensitive	Yes, section 4.2 and 5.2
Amphibians	_		_	
Columbia spotted frog <i>Rana luteiventris</i>	Vulnerable in Blue Mts	Candidate	Federally- Listed	Yes, section 3.1, 4.4 and 5.3
Northern leopard frog <i>Lithobates pipiens</i>	Critical	None	None	No, see discussion in this memo
Rocky Mountain tailed frog <i>Ascaphus truei</i>	Vulnerable	Species of Concern	Sensitive	Yes, section 3.3
Western toad Anaxyrus boreas	Vulnerable	None	None	No, see discussion in this memo
Reptiles				
Northern sagebrush lizard Sceloporus graciosus graciosus	Critical	Species of Concern	None	Yes, section 3.3

٦

Г

*Western toad.* The western toad is known to occur in the Powder River watershed and Baker County. Substantial declines have occurred in many populations recently, with diseases, fungal infections and parasites thought to be large contributing factors. In the Cascades, common raven predation during the breeding season appears to have contributed significantly to declines of some populations. Habitat loss and non-native predators have also played a role in the species decline.

Western toads inhabit a variety of habitats such as slow-moving streams, shallow lake margins, and wetlands with shallow, stable open water. As described for the Columbia spotted frog (sections 3.1 and 4.4 of the Combined Report), these habitats may occur in the project vicinity but do not occur in the Mason Dam project area.

#### **Reptiles**

There are six reptile species on the ODFW sensitive species list including two turtles (*Chrysemys picta belii* and *Actinemys marmorata*) and three snakes (*Crotalus oreganus, Lampropeltis* spp). These species are either restricted to western or southwestern Oregon, or are locally common (e.g., the western rattlesnake [*Crotalus oreganus*,] which is considered sensitive in the Williamette Valley only). The northern sagebrush lizard (*Sceloporus graciosus graciosus*) is the only ODFW sensitive reptile species with the potential to occur in the Mason Dame project vicinity. This species was addressed in the Combined Report (section 3.3).

#### <u>Birds</u>

There are 48 sensitive bird species on the ODFW list. Most of these species fall into one of the following categories:

- Addressed in the Combined Report (e.g., white headed woodpecker, *Picoides albolarvatus*),
- Not considered sensitive by ODFW in the Blue Mountain Ecoregion (e.g., white-breasted nuthatch, *Sitta carolinensis aculeata*, or
- TES species that are not considered by the FWS or FS to occur in Baker County or within the Wallowa-Whitman National Forest (e.g., yellow-billed cuckoo [*Coccyzus americanus*], acorn woodpecker [*Melanerpes formicivorus*], red-necked grebe [*Podiceps grisegena*]).

Table 2 provides a summary of which species fall into each of these categories (already addressed in report, not sensitive locally, pre-screened on other agency lists) and which ODFW sensitive species have not been addressed in another fashion. The remaining 15 species are listed in Table 3 according to whether or not their Oregon geographical range overlaps the project vicinity. As noted in Table 3, the arctic peregrine falcon (*Falco peregrinus tundrius*), Cassin's and rhinocerus auklets (*Ptychoramphus aleuticus* and *Cerorhinca monocerata*) and the tufted puffin (*Fratercula cirrhata*) are either boreal forest or coastal species that do not occur in eastern Oregon. The grasshopper sparrow (*Ammodramus savannarum*) is an important indicator species in the Columbia Plateau Ecoregion of Oregon, but does not extend south of this ecoregion. These species are not discussed further. The other ten sensitive bird species listed in Table 3 are discussed individually below.

Species	ODFW Status	Addressed in Study Plan 2/3 Report	/ Plan 2/3 Report	Pre-Screened by Agencies-TES Elsewhere but not Locally	but not Locally		<b>Not Previously</b>
		FWS Baker Co List	Co List WWNF List	Not ODFW Sensitive in EcoRegion FWS List -elsewhere OR	ist -elsewhere OR	FS List-elswhere R6	Addressed
Columbian sharp tailed grouse	Critical		×	×			
Red necked grebe	Critical					X	
Ferruginous hawk	Critical-Columbia Plateau			×			
Yellow Rail	Critical			×		X	
Upland sandpiper	Critical		×	×			
Yellowbilled cuckoo	Critical			X			
Burrowing owl	Critical	×	×				
Common nighthawk	Critical			×			
-ewis' woodpecker	Critical	×	×				
White headed woodpecker	Critical	×	×				
Streaked horned lark	Critical			X			
	Critical			×		×	
Yellow breasted chat	Critical	×					
Oregon vesper sparrow	Critical			×			
Sage sparrow	Critical			×			
Western meadowlark	Critical			X			
Greater sage grouse	Vulnerable	×					
Spruce grouse	Vulnerable						×
Mountain quail	Vulnerable	×		X		Х	
American white pelican	Vulnerable						×
Snowy egret	Vulnerable						
Northern goshawk	Vulnerable	X	×				
Swainson's hawk	Vulnerable						×
Ferruginous hawk	Vulnerable-Blue mts	X	×				
American peregrine falcon	Vulnerable		×			Х	
Arctic peregrine falcon	Vulnerable						×
Greater sandhill crane	Vulnerable			X		Х	
Black oystercatcher	Vulnerable			×			
Long-billed curlew	Vulnerable						×
Franklin's gull	Vulnerable						×
Cassin's auklet	Vulnerable						×
Rhinocerous auklet	Vulnerable						×
Tufted puffin	Vulnerable						×
Flammulated owl	Vulnerable						×
Burrowing owl	Vulnerable-Basin/Range			X			
Great Gray owl	Vulnerable					×	
Acorn woodpecker	Vulnerable			X		Х	
American three-toed woodpecker	Vulnerable						×
Pileated woodpecker	Vulnerable						×
Olive sided flycatcher	Vulnerable	×					
Willow flycatcher	Vulnerable	×					
Little willow flycatcher	Vulnerable			X			
Loggerhead shrike	Vulnerable						×

Mason Dam Hydroelectric Project FERC No. P-12686

	×	×
×		
е	е	e
Vulnerable	Vulnerabl	Vulnerabl
	MC	
Western bluebird	shopper sparro	link
	Grassł	Boboli

Combined Vegetation and TES assesment Final Report May 2009

Species	Geographical Range	Habitat	Potential Habitat in Project Vicinity
Geographic Range Include	s Eastern Oregon		
Spruce grouse Falcipennis canadensis	Canada and northern US	Spruce-fir, spruce pine forests; dense cover close to ground	No
American white pelican (Breeding population) <i>Pelecanus erythrorhynchos</i>	Breeds in southern Oregon near the CA border; migrant through eastern OR	Open islands/ peninsulas in lakes and rivers; open marshes	No-breeding range is much further south; may occur as a migrant
Swainson's hawk Buteo swainsoni	Western US	Prairies and open arid land	No
Long billed curlew Numenius americanus	Occurs in Baker County	Grassy meadows, herbaceous wetlands	Yes
Franklin's gull <i>Leucophaeus pipixcan</i>	Northern prairies, extends into southeast Oregon	Large marshes, lake edges in sagebrush steppe and prairie	No
Flammulated owl Otus flammeolus	Western US, "ponderosa pine belt"	Ponderosa pine forest	Yes
American three-toed woodpecker <i>Picoides dorsalis</i>	Canada and US; occurs in Baker County	Dense spruce or lodgepole forests	No
Pileated woodpecker Dryocopus pileatus	North America, occurs in Baker Co	Ponderosa pine forest	Yes
Loggerhead shrike Lanius ludovicianus	North America	Open grassland or steppe	No
Bobolink Dolichonyx oryzivorus	Eastern US, extends into small portion of eastern Oregon	Tall grass prairie or agricultural fields	No

Table 3. Continued			
Species	Geographical Range	Habitat	Potential Habitat in Project Vicinity
Geographic Range Does No	ot Include Eastern Orego	n	
Arctic peregrine falcon Falco peregrinus tundrius	Breeds in tundra, winters in Latin and South America	Tundra, cliffs/talus, wetlands, estuaries	No
Cassin's auklet <i>Ptychoramphus aleuticus</i>	Coastal species	Ocean, coastal bluffs, offshore	No
Rhinocerus auklet Cerorhinca monocerata	Coastal species	rocks, beaches	No
Tufted puffin Fratercula cirrhata	Coastal species		No
Grasshopper sparrow Ammodramus savannarum	East and Midwest US, small populations in Columbia Plateau	Open grassland	No

*Spruce grouse*. The spruce grouse occurs in the northern latitudes of the US and Canada with its range extending only slightly into northeast Oregon. The grouse is associated strictly with boreal-type forests (spruce-fir, spruce-lodgepole pine, wet spruce) which do not occur in the Mason Dam project area or vicinity.

*American white pelican*. The American white pelican migrates through eastern Oregon, but its breeding population (not the migratory) is the population of concern. The pelican breeds in southern Oregon near the California border in Malheur, Harney and Lake counties. It is not known to breed in Baker County. Breeding habitat includes open islands or peninsulas within rivers or lakes, and open marshes. This habitat does not occur in the Mason Dam project area (see section 6.2 of the Combined Report). The pelican may rest in the project vicinity during migration, but there is no breeding habitat for it in the project area.

*Swainson's hawk*. The Swainson's hawk has a large range throughout the western and midwestern US and is known to occur in Baker County and in the Powder River watershed. Its habitat is similar to that of the ferruginous hawk (described in section 3.3 of the Combined Report), but within moister areas of farmland, sagebrush steppe or prairies. Swainson's hawks nest in wooded groves along streams, windbreaks, or other treed or brushy areas near large areas of open habitat. As described for the ferruginous hawk, these habitats do not occur within the Mason Dam project area.

Long billed curlew. The long billed curlew breeds in eastern Oregon and is known from Baker

County and the Powder River watershed. Habitat includes grassy meadows near water, generally with short grass. Breeding begins in March and is completed by July. Although an opportunistic feeder, the curlew often feeds on aquatic invertebrates and insect larvae by probing its long bill into the mud or soil. The only grassland in the Mason Dam project area near water is in the recreation area parking lot. This habitat is not suitable for curlew nesting (vegetation too tall, ongoing human and dog disturbance, soil not suitable for probing either in the grassland or the nearby Powder River) and no nest remnants were observed during the July 2009 surveys.

*Franklin's gull*. Franklin's gull is a northern prairie bird that is not common in Oregon. It breeds within prairie or steppe habitat in extensive marshes or shallow lake edges. Nests are made of grasses and other dead marsh plants and often are floating structures anchored to living plant stems. There is a breeding colony at the Malheur National Wildlife Refuge, but the gull is uncommon elsewhere in Oregon. The extensive marshes required for the colonial-nesting bird do not occur in the Mason Dam project area (see section 6.2 of the Combined Report).

*Flammulated owl.* The flammulated owl is closely associated with the western "yellow pine belt" which is dominated by ponderosa and Jeffrey pines. The preferred habitat is an open pine stand containing large, mature trees. In northeast Oregon, the average dbh of nest trees is 28 inches, with the nest trees in stands where the average dbh exceeds 20 inches (Bull et al. 1990). The owl is most often found on ridges and upper slopes in Oregon, and absent from warm and humid pine forests and mesic ponderosa pine/Douglas-fir (Bull et al. 1990). The owl occupies similar habitats as the Lewis woodpecker, described in section 3.3 of the Combined Report. As noted in section 4.4.2 of this report, the trees within the Mason Dam project area are mostly small to medium size (10 to 15 inches dbh. Although superficially providing habitat for the ponderosa pine-dependent species, the small tree size and lack of snags limit the habitat value for old growth cavity nesting species such as the flammulated owl.

*American three-toed woodpecker*. The American three-toed woodpecker is widespread in the US and Canada, and known to occur in Baker County. Nesting occurs in coniferous forest (primarily spruce), and less frequently in mixed forest. The woodpecker is associated with subalpine fir and Engelmann spruce at higher elevations, and lodgepole pine forests or in mixed-conifer forests with a lodgepole component at lower elevations. It prefers trees with thin, flaky bark such as spruce and lodgepole pine. Optimal habitat includes areas with 4.2-5.2 snags per acre, with snags occurring in clumps. Preferred snag size is 12-16 inches dbh and 20-40 feet tall, with bark still present.

The spruce or lodgepole habitat required by the three-toed woodpecker does not occur in the Mason Dam project area or its close vicinity. Additionally, the snag density in the project area is 0 to 0.7 snags/acre (see Combined Report section 6.3.1 and Appendix F), well under the density required by the woodpecker.

*Pileated woodpecker*. The pileated woodpecker is widely distributed in wooded areas of North America, and known to occur in Baker County. In northeast Oregon, the woodpecker nests are primarily in large ponderosa pine, with a mean dbh of 84 cm (33 inches)(Bull 1987). Nests are in shaded snag cavities, with cavity entrances well above the ground (over 30 feet), and often in trees

over 100 years old.

The large size, old growth ponderosa pine required by the pileated woodpecker does not occur in the Mason Dam project area (see Combined Report section 6.3.1 and Appendix F). The woodpecker may occur in the project vicinity but there is no habitat for it in the project area.

*Loggerhead shrike.* Loggerhead shrikes historically occurred across North America, breeding in open country, including grasslands and shrub-steppes with scattered trees, tall shrubs, fence posts, utility wires, or other lookout posts. In Oregon, the shrike occurs in relatively undisturbed shrub-steppe or grassland habitat at low to middle elevations. The species is considered to be an important shrub-steppe indicator species. Although occurring in eastern Oregon, the habitats required by the loggerhead strike do not occur in the Mason Dam project area.

**Bobolink**. The bobolink occurs throughout much of the eastern and midwestern US, with a small portion of its range extending into eastern Oregon. It is known to breed in Baker County. Habitats include tall grasslands, croplands (grains) and hayfields with moderate to dense vegetation, moderately deep litter and little bare ground. Where no natural tall-grass prairie occurs, the bobolink is generally associated with irrigated hay fields and other agricultural crops that are similar in structure to tall-grass prairies. Bobolinks are strongly polygamous and nest in small, loose colonies, building loosely woven nests on the ground in dense, high grass. During migration they can be found in freshwater marshes, especially rice fields, and at coastal areas.

The only tall grassland in the Mason Dam project area is in the recreation area parking lot. However, the low vegetation density, lack of litter and degree of bare ground limits its value for bobolink and no nest remnants were observed during the July 2009 surveys.

#### Mammals

All except four of the mammal species on the ODFW sensitive species list were previously addressed, either in the Combined Report or in other agency screening. The white-tailed jackrabbit (*Lepus townsendii*) is fairly common in the western US, including eastern Oregon, but its range extends to the east of the Mason Dam project area in lower grassland and sagebrush steppe habitats and does not occur in the project vicinity. The ringtail (*Bassariscus astutus*) occurs only in southwest Oregon and its range does not overlap Baker or adjacent counties. The California myotis (*Myotis californicus*) occurs in low elevation habitats of the western US. The bat species roosts in man-made structures, other small crevices, on small desert shrubs or on the ground. It hibernates in caves, mines, tunnels or buildings. Maternity colonies may be formed in rock crevices, or in buildings. The California myotis is known to occur in Baker County near Brownlee Reservoir and similar low elevation habitats, but it is not likely to occur in the Mason Dam project area.

One ODFW sensitive bat species may occur in the project vicinity. The hoary bat (*Lasiurus cinereus*) occurs in forested habitats where it typically roosts in trees (foliage, bark, cavities) and rock crevices.

Section 4.4.4 of the Combined Report notes that it is likely that sensitive bat species occur in the project vicinity but that roosting, maternity and hibernation habitat is limited within the project area. This is primarily due to human disturbance of the rock outcrops and lack of appropriately-sized trees. It is possible that the hoary bat uses the project area, especially for foraging, but use of the higher quality bat habitat described in section 4.4.4 for roosting is more likely.

#### Summary and Conclusions

Almost all of the 143 fish, reptile, amphibian, bird and mammal species considered sensitive by ODFW fall into one of the following categories:

- Previously addressed in the Combined Report
- Not considered sensitive by ODFW in the Blue Mountain Ecoregion
- TES species that are not considered by the FWS or FS to occur in Baker County or within the Wallowa-Whitman National Forest
- Range does not include eastern Oregon.

There are a few sensitive wildlife species that were not addressed in the Combined Report and whose range both includes eastern Oregon and whose general habitats (e.g., wetland, river, pine forest) are similar to those in the project area. These species are:

- Northern leopard frog: wetlands/open water habitats
- Western toad: wetlands/open water habitats
- Long-billed curlew: grassy meadows near water
- Flammulated owl: ponderosa pine forest
- Pileated woodpecker: ponderosa pine forest
- Hoary bat: forested habitats

Except for the hoary bat, the specific habitat elements required for these species do not occur within the Mason Dam project area. The wetland-dependent sensitive amphibians require shallow, stable water levels without predatory fish access, which does not occur in the project area (although it occurs in the project vicinity). The curlew requires moist, short grass meadows near water and suitable, soft substrate feeding habitat. The ponderosa-pine dependent species require large, old growth trees with a high snag density, not the smaller trees in the project area. As noted above, it is possible that the hoary bat uses the project area, especially for foraging, but use of the higher quality bat habitat described in section 4.4.4 of the Combined Report for roosting is more likely.

As a result, there are no new ODFW sensitive species/species groups, which haven't already been considered, that would be affected by the Mason Dam project. The avoidance and enhancement measures described in the Combined Report (e.g., existing snag retention, wetland impact

minimization, weed control, bat habitat enhancement) would serve to protect and enhance habitat for potential future sensitive species occupation and for any existing hoary bat use.

#### Literature Cited

Bull, E. L. 1987. Ecology of the pileated woodpecker in northeastern Oregon. Journal of Wildlife Management 51:472-81.

Bull, E. L., A. L. Wright and M. G. Henjum. 1990. Nesting habitat of flammulated owls in Oregon. J. Raptor Res. 24:52-55.

Combined Vegetation and Threatened, Endangered and Sensitive Species Assessment-Combined Report, Mason Dam Project. 2009. Prepared for Baker County by EcoWest Consulting Inc. Baker, OR.

Csuti, B, T. A. O'Neil, M.M. Shaughnessy, E.P. Gaines, and J.C. Hak. 2001. Atlas of Oregon Wildlife. Second Edition. Oregon State University Press, Corvallis, Oregon.

Jones, L.C. W.P. Leonard and D.H. Olson. 2005. Amphibians of the Pacific Northwest. Seattle Audubon Society, Seattle, WA.

Natureserve (2009). http://www.natureserve.org.

Powder River Subbasin Plan. 2004. Prepared by the Baker County Association of Conservation Districts for the Northwest Power and Conservation Council.

Quigley, T.M. and S.J. Arbelbide. (eds). 1997. An Assessment of Ecosystem Components in the Interior Columbia Basin and Portions of the Klamath and great Basins. General Technical Report PNW-GTR-405. Portland, Oregon.

#### **APPENDIX 1**

#### **ODFW SENSITIVE WILDLIFE SPECIES LIST**

_		
B	∖३	dlife
ß		& Wi
Б		Fish

# **Oregon Department of Fish and Wildlife** SENSITIVE SPECIES LIST **Organized By Taxa**

An asterisk (\*) indicates that the species, Distinct Population Segment (DPS) or Evolutionarily Significant Unit (ESU) is federally listed as threatened or endangered by either NOAA's National Marine Fisheries Service or the U.S. Fish and Wildlife Service. Parenthetical scientific names are proposed taxonomic changes not yet adopted by the American Fisheries Society Committee on Names of Fishes.

## FISH

Sensitive Species: Fish. USGS Hydrologic Unit (HU) distribution is based on current known distribution as described in the ODFW Native Fish the HU where appropriate habitat exists. For anadromous species, the distribution does not include migration corridors. Figure 2 displays the Status Report, literature review, or expert information. A species or Species Management Unit (SMU) may be distributed in all or a portion of location of the hydrologic units in Oregon.

Common Name	Scientific Name	USGS HU distribution (current)
CRITICAL		
Modoc Sucker*	Catostomus microps	Goose Lake (18020001)
Westslope Cutthroat Trout	Oncorhynchus clarki lewisi (Behnke 2002)	Upper John Day (17070201)
Chum Salmon (Columbia River ESU)*	Oncorhynchus keta	Lower Columbia (17080006), Lower Columbia-Clatskanie (17080003), Lower Willamette (17090012), Lower Columbia-Sandy (17080001)
Chum Salmon (Coastal Chum Salmon SMU/Pacific Coast ESU)	Oncorhynchus keta	Nehalem (17100202), Necanicum (17100201), Wilson-Trask-Nestucca (17100203), Yamhill (17090008), Siletz-Yaquina (17100204)
Steelhead (Klamath Mountains Province ESU, Klamath Summer Steelhead SMU)	Oncorhynchus mykiss	Upper Klamath River (18010206)
Steelhead (Lower Columbia River ESU/SMU, winter run)*	Oncorhynchus mykiss	Lower Columbia (17080006), Lower Columbia-Clatskanie (17080003), Lower Willamette (17090012), Lower Columbia-Sandy (17080001), Clackamas (17090011), Middle Columbia-Hood (17070105)
Steelhead (Lower Columbia River ESU/SMU, summer run)*	Oncorhynchus mykiss	Middle Columbia-Hood (17070105)
Steelhead (Middle Columbia River ESU, summer run)*	Oncorhynchus mykiss	Lower Deschutes (17070306), Trout (17070307), Upper Deschutes (17070301), Lower Crooked (17070305), Upper John Day (17070201), North Fork John Day (17070202), Middle Fork John Day (17070203), Lower John Day (17070204), Umatilla (17070103), Walla Walla (17070102)
Great Basin Redband Trout (Cattow Valley Redband Trout SMU)	Oncorhynchus mykiss newberrii (Behnke 2002)	Guano (17120008)
ZUUS UDEW Sensitive Species List, organized by taxon	st, organized by taxon	

Common Name	Scientific Name	USGS HU distribution (current)
Great Basin Redband Trout (Goose Lake Redband Trout SMU)	Oncorhynchus mykiss newberrii (Behnke 2002)	Goose Lake (18020001)
Great Basin Redband Trout (Warner Lakes Redband Trout SMU)	Oncorhynchus mykiss newberrii (Behnke 2002)	Warner Lake (17120007)
Great Basin Redband Trout (Fort Rock Redband Trout SMU)	Oncorhynchus mykiss newberrii (Behnke 2002)	Summer Lake (17120005)
Chinook Salmon (Upper Willamette River ESU, spring run/Willamette Spring Chinook SMU)*	Oncorhynchus tshawytscha	Molalla-Pudding (17090009), North Santiam (17090005), South Santiam (17090006), Mckenzie (17090004), Middle Fork Willamette (17090001), Coast Fork Willamette (17090002), Upper Willamette (17090003)
Chinook Salmon (Coastal Spring Chinook SMU)	Oncorhynchus tshawytscha	Wilson-Trask-Nestucca (17100203), Siletz-Yaquina (17100204), Alsea (17100205), Coquille (17100305), North Umpqua (17100305), North Umpqua (17100302)
Chinook Salmon (Lower Columbia River Chinook ESU/SMU, fall run)*	Oncorhynchus tshawytscha	Lower Columbia (17080006), Lower Columbia-Clatskanie (17080003), Lower Columbia-Sandy (17080001), Clackamas (17090011), Middle Columbia-Hood (17070105), Lower Willamette (17090012)
Chinook Salmon (Lower Columbia River Chinook ESU/SMU, spring run)*	Oncorhynchus tshawytscha	Lower Columbia-Sandy (17080001), Clackamas (17090011)
Oregon Chub*	Oregonichthys crameri	North Santiam (17090005), Upper Willamette (17090003), South Santiam (17090006), Mckenzie (17090004), Middle Fork Willamette (17090004), Coast Fork Willamette (17090002)
Umpqua Chub	Oregonichthys kalawatseti	Umpqua (17100303), North Umpqua (17100301), South Umpqua (17100302)
Bull Trout (Willamette Bull Trout SMU)*	Salvelinus confluentus	Mckenzie (17090004), Middle Fork Willamette (17090001)
Bull Trout (John Day Bull Trout SMU)*	Salvelinus confluentus	North Fork John Day (17070202), Middle Fork John Day (17070203), Upper John Day (17070201)
Bull Trout (Umatilla Bull Trout SMU)*	Salvelinus confluentus	Umatilla (17070103)
Bull Trout (Grande Ronde Bull Trout SMU)*	Salvelinus confluentus	Upper Grande Ronde River (17060104), Wallowa River (17060105), Lower Grande Ronde (17060106)
Bull Trout (Imnaha Bull Trout SMU)*	Salvelinus confluentus	İmnaha River (17060102)
Bull Trout (Hells Canyon Bull Trout SMU)*	Salvelinus confluentus	Brownlee Reservoir (17050201), Powder River (17050203)
Bull Trout (Hood River Bull Trout SMU)*	Salvelinus confluentus	Middle Columbia-Hood (17070105)
Bull Trout (Malheur River Bull Trout SMU)*	Salvelinus confluentus	Upper Malheur (17050116)
Bull Trout (Odell Lake Bull Trout SMU)*	Salvelinus confluentus	Upper Deschutes (17070301)
Bull Trout (Klamath Lake Bull         Salvelinus confluent           Trout SMU)*         2008 ODEW Secretivity Secretion 1 ist secretized by taxee	Salvelinus confluentus	Upper Klamath Lake (18010203), Sprague (18010202)
ZUUQ UDEVV SEIISIIIVE SPECIES L	isi, oiganizeu by taxon	0

Combined Vegetation and TES assesment Final Report May 2009

278

Common Name	Scientific Name	USGS HU distribution (current)
VULNERABLE		
Goose Lake Sucker	Catostomus occidentalis Iacusanserinus (Moyle 2002)	Goose Lake (18020001)
Alvord Chub	Gila alvordensis (Siphateles alvordensis)	Alvord Lake (17120009)
Miller Lake Lamprey	Lampetra minima (Entosphenus minimus)	Williamson (18010201), Sprague (18010202)
Western Brook Lamprey	Lampetra richardsoni	Columbia River system and coastal streams including the Rogue
Pacific Lamprey	Lampetra tridentate (Entosphenus tridentata)	Columbia River system and coastal streams including the Rogue
Coastal Cutthroat Trout (Lower Columbia Coastal Cutthroat Trout SMU/ Southwestern Washington/Columbia River ESU)	Oncorhynchus clarkii clarkii	Lower Columbia-Clatskanie (17080003), Lower Columbia (17080006), Lower Willamette (17090012), Middle Columbia-Hood (17070105), Lower Columbia-Sandy (17080001), Clackamas (17090011)
Coho Salmon (Coastal Coho Salmon SMU/Oregon Coast ESU)*	Oncorhynchus kisutch	Nehalem (17100202), Necanicum (17100201), Wilson-Trask-Nestucca (17100203), Siletz-Yaquina (17100204), Alsea (17100205), Siuslaw (17100206), Siltcoos (17100207), Umpqua (17100303), Coos (17100304), South Umpqua (17100302), Coquille (17100305), Sixes (17100306), North Umpqua (17100301)
Coho Salmon (Southern Oregon/Northem California Coasts ESU/Rogue (and Klamath) Coho SMU)*	Oncorhynchus kisutch	Middle Rogue (17100308), Lower Rogue (17100310), Illinois (17100311), Upper Rogue (17100307), Applegate (17100309)
Inland Columbia Redband Trout	Oncorhynchus mykiss gairdneri	Lower Owyhee (17050110), Jordan (17050108), Middle Owyhee (17050107), South Fork Owyhee (17050105), East Little Owyhee (17050106), Lower Malheur (17050116), Bully (17050118), Willow (17050119), Burnt River (17050202), Lower Snake-Asotin (17050103), Walla Walla (17070102), Lower Grande Ronde (17060106), Middle Fork John Day (17070203), Lower John Day (17070204), Brownlee Reservoir (17050201), Powder River (17050203), Imnaha River (17060105), Willow (17070203), Lower John Day (17070203), Lower John Day (17070204), Brownlee Reservoir (17050201), Powder River (17050203), Imnaha River (17060105), North Fork John Day (17070202), Upper Grande Ronde River (17060104), Wallowa River (17060105), Willow (17070104), Umatilla (17070103), South Fork Crooked (17070303), Upper Crooked (17070304), Upper John Day (17070201), Little Deschutes (17070305), Middle Columbia-Hood (17070105), Lower Deschutes (17070306)
Great Basin Redband Trout (Malheur Lakes Redband SMU)	Oncorhynchus mykiss newberrii (Behnke 2002)	Silvies (17120002), Harney-Malheur Lakes (17120001), Silver (17120004), Donner Und Blitzen (17120003),
Great Basin Redband Trout (Chewaucan Redband Trout SMU)	Oncorhynchus mykiss newberrii (Behnke 2002)	Lake Abert (17120006)
Great Basin Redband Trout (Upper Klamath Basin Redband Trout SMU)	Oncorhynchus mykiss newberrii (Behnke 2002)	Sprague (18010202), Upper Klamath Lake (18010203), Williamson (18010201), Lost River (18010204), Upper Klamath River (18010206)
Steelhead (Upper Willamette     Oncorhynchus mykis       River ESU, winter     Oncorhynchus mykis       run/Willamette Winter     Steelhead SMU)*       2008 ODFW Sensitive Species List, organized by taxon	Oncorhynchus mykiss ist, organized by taxon	Tualatin (17090010), Yamhill (17090008), Molalla-Pudding (17090009), North Santiam (17090005), South Santiam (17090006), Upper Willamette (17090003), Middle Willamette (17090007) 9
-		

Mason Dam Hydroelectric Project FERC No. P-12686

Combined Vegetation and TES assesment Final Report May 2009

279

Steelhead (Oregon Coast ESU, summer run/Coastal Summer steelhead SMU)Oncorhynchus mykissSiletz-Yaquina (17100 siletz-Yaquina (17100202), bealhead SMU)Steelhead SMU)Steelhead SMU)Nehalem (17100202), Umpqua (17100204), Alsea (17 Steelhead SMU)Steelhead SMU)Oncorhynchus mykissNehalem (17100203), Umpqua (17100301), Umpqua (17100301), Steelhead SMU)Steelhead Klamath Mountains Steelhead SMU)Oncorhynchus mykissUpper Rogue (17100301), Umpqua (17100310)Steelhead SMU)Oncorhynchus mykissUpper Rogue (17100301), Umpor Rogue (17100310)Steelhead SMU)Oncorhynchus mykissUpper Rogue (17100301), Umpor Rogue (17100301), Umpor Rogue Summer Steelhead SMU)Steelhead (Snake River Basin SMU)Oncorhynchus mykissLower Grande Ronde Lower Grande Ronde SMU)Steelhead (Snake Summer Steelhead SNU)Oncorhynchus tshawytschaLower Deschutes (1700300), Lower Grande Ronde Chinook Salmon (Midle Chinook Salmon (MidleOncorhynchus tshawytschaChinook Salmon (Midle Columbia Spring Chinook SMUOncorhynchus tshawytschaLower Deschutes (17003001), Lower Deschutes (17003001)	
Oncorhynchus mykiss       1         Oncorhynchus mykiss       1         Oncorhynchus mykiss       1         Oncorhynchus tshawytscha       1	
Oncorhynchus mykiss Oncorhynchus mykiss Oncorhynchus tshawytscha Oncorhynchus tshawytscha	
Oncorhynchus mykiss Oncorhynchus tshawytscha Oncorhynchus tshawytscha Oncorhynchus tshawytscha	
Oncorhynchus tshawytscha Oncorhynchus tshawytscha Oncorhynchus tshawytscha	
Oncorhynchus tshawytscha Oncorhynchus tshawytscha	
<ul> <li>Oncorhynchus tshawytscha</li> <li>SMU</li> </ul>	
	Lower Deschutes (17070306), Upper Deschutes (17070301), Lower Crooked (17070305), Upper John Day (17070201), North Fork John Day (17070202), Middle Fork John Day (17070203)
Oncorhynchus tshawytscha	
Millicoma Dace Rhinichthys cataractae ssp. Coos (17100304)	Coos (17100304)
Bull Trout (Deschutes Bull Trout         Salvelinus confluentus         Lower Deschutes (1707           2008 ODFW Sensitive Species List, organized by taxon	Lower Deschutes (17070306), Upper Deschutes (17070301) 10

Combined Vegetation and TES assesment Final Report May 2009

Common Name CRITICAL CRITICAL Columbia Spotted Frog Oregon Spotted Frog Foothill Yellow-legged Frog Northern Leopard Frog Northern Leopard Frog Columbia Torrent Salamander Columbia Torrent Salamander Columbia Torrent Salamander Cascade Torrent Salamander	Name	AMPHIBIANS Columbia Plateau, Northern Basin and Range Willamette Valley Villamette Valley Columbia Plateau, Northern Basin and Range Villamette Valley Villamette Valley Vil
black Salamander Oregon Slender Salamander Rocky Mountain Tailed Frog Coastal Tailed Frog Western Toad Northern Red-legged Frog Cascades Frog Columbia Spotted Frog	Anerdes Travpunctatus Batrachoseps wrightorum Ascaphus truei Anaxyrus boreas Rana aurora Rana cascadae Rana luteiventris	Klamath Mountains, Willamette Valley Blue Mountains, Eastern Cascades Slopes and Foothills
Foothill Yellow-legged Frog Common Name CRITICAL	Rana boylii Scientific Name	Coast Range, Klamath Mountains, West Cascades REPTILES Ecoregion
Western Painted Turtle Western Pond Turtle Western Rattlesnake	Chrysemys picta bellii Actinemys marmorata Crotalus oreganus	Willamette Valley
VULNERABLE Northern Sagebrush Lizard Common Kingsnake California Mountain Kingsnake	Sceloporus graciosus graciosus Lampropeltis getula Lampropeltis zonata	Columbia Plateau

 California Mountain Kingsnake
 Lampropeltis zona

 2008 ODFW Sensitive Species List, organized by taxon

281

11

		BIRDS
Common Name	Scientific Name	Ecoregion
CRITICAL		
Columbian Sharp-tailed Grouse	Tympanuchus phasianellus columbianus	
Red-necked Grebe	Podiceps grisegena	Breeding Population
Ferruginous Hawk	Buteo regalis	Columbia Plateau
Yellow Rail	Coturnicops noveboracensis	
Upland Sandpiper	Bartramia longicauda	
Yellow-billed Cuckoo	Coccyzus americanus	
	A 44	Blue Mountains, Columbia Plateau, Eastern Cascades Slopes and Foothills, Klamath
	Athene cunicularia	Wountains, willamette valley
Common Nighthawk	Chordeiles minor	Willamette Valley
Lewis's Woodpecker	Melanerpes lewis	
White-headed Woodpecker	Picoides albolarvatus	
Streaked Horned Lark	Eremophila alpestris strigata	Coast Range, Klamath Mountains, Willamette Valley
Purple Martin	Progne subis	
Yellow-breasted Chat	Icteria virens	Willamette Valley
Oregon Vesper Sparrow	Pooecetes gramineus affinis	Klamath Mountains, Willamette Valley
Sage Sparrow	Amphispiza belli	Columbia Plateau
Western Meadowlark	Stumella neglecta	Willamette Valley
VULNERABLE		
Greater Sage-Grouse	Centrocercus urophasianus	Blue Mountains, Columbia Plateau, Eastern Cascades Slopes and Foothills
Spruce Grouse	Falcipennis canadensis	
Mountain Quail	Oreortyx pictus	Northern Basin and Range
American White Pelican	Pelecanus erythrorhynchos	Breeding Population
Snowy Egret	Egretta thula	Breeding Population
Northern Goshawk	Accipiter gentilis	
Swainson's Hawk	Buteo swainsoni	
Ferruginous Hawk	Buteo regalis	Blue Mountains, Eastern Cascades Slopes and Foothills
American Peregrine Falcon	Falco peregrinus anatum	
Arctic Peregrine Falcon	Falco peregrinus tundrius	
Greater Sandhill Crane	Grus canadensis tabida	Central Valley Population (Oregon Breeding Population)
Black Oystercatcher	Haematopus bachmani	
Long-billed Curlew	Numenius americanus	Blue Mountains, Columbia Plateau, Eastern Cascades Slopes and Foothills
Franklin's Gull	Larus pipixcan	
Cassin's Auklet	Ptychoramphus aleuticus	
Rhinocerous Auklet	Cerorhinca monocerata	
Tufted Puffin	Fratercula cirrhata	
Flammulated Owl	Otus flammeolus	
Burrowing Owl	Athene cunicularia	Northern Basin and Range
Great Gray Owl	Strix nebulosa	
2008 ODFW Sensitive Species List, organized by taxon	t, organized by taxon	12

ckrabbit Lepus californicus ckrabbit Lepus townsendii Squirrel Sciurus griseus	
Red Tree Vole Arborimus longicaudus Coast Range	Lepus californicus Lepus townsendii Sciurus griseus
	Arborimus longicaudus

Columbian White-tailed Deer\* Odocoileus virginianus leucurus 2008 ODFW Sensitive Species List, organized by taxon

Martes americana

American Marten

283

<del>3</del>

Blue Mountains, Coast Range Coast Range (Columbia River Population)