
The Red List of Nothofagus

Harry Baldwin, Megan Barstow & Malin Rivers

















BOTANIC GARDENS CONSERVATION INTERNATIONAL (BGCI) is the world's largest plant conservation network, comprising more than 500 botanic gardens in over 100 countries, and provides the secretariat to the IUCN/SSC Global Tree Specialist Group. BGCI was established in 1987 and is a registered charity with offices in the UK, US, China and Kenya.





IUCN/SSC GLOBAL TREE SPECIALIST GROUP (GTSG) forms part of the Species Survival Commission's network of over 7,000 volunteers working to stop the loss of plants, animals and their habitats. SSC is the largest of the six Commissions of IUCN – The International Union for Conservation of Nature. It serves as the main source of advice to the Union and its members on the technical aspects of species conservation. The aims of the IUCN/SSC Global Tree Specialist Group are to promote and implement global red listing for trees through the Global Tree Assessment and to act in an advisory capacity to the Global Trees Campaign.



THE ROYAL BOTANIC GARDENS, KEW is a world-famous scientific organisation and two major visitor attractions, internationally respected for its outstanding collections as well as its global expertise in plant diversity, conservation and sustainable development around the world. Kew Gardens is a major international and a top London visitor attraction. Kew receives approximately one third of its funding from Government through the Department for the Environment, Food and Rural Affairs (Defra) and research councils. Further funding needed to support Kew's vital work comes from donors, membership and commercial activities including ticket sales.

Published by Botanic Gardens Conservation International Descanso House, 199 Kew Road, Richmond, Surrey, TW9 3BW, UK. redlist@bgci.org

© 2018 Botanic Gardens Conservation International

ISBN-10: 1-905164-70-X ISBN-13: 978-1-905164-70-7 EAN: 9781905164707

Reproduction of any part of the publication for educational, conservation and other non-profit purposes is authorized without prior permission from the copyright holder, provided that the source is fully acknowledged.

Reproduction for resale or other commercial purposes is prohibited without prior written permission from the copyright holder. Recommended citation: Baldwin, H., Barstow, M. and Rivers, M. (2018) *The Red List of Nothofagus* BGCI, Richmond, UK.

AUTHORS

Harry Baldwin is the Taxonomist of the Arboretum, Royal Botanic Gardens, Kew and member of the IUCN/SSC Global Tree Specialist Group.

Megan Barstow is the Red List Conservation Assistant at Botanic Gardens Conservation International.

Malin Rivers is the Head of Conservation Prioritisation at Botanic Gardens Conservation International.

The opinion of the individual authors does not necessarily reflect the opinion of either the authors or Botanic Gardens Conservation International.

The authors and Botanic Gardens Conservation International take no responsibility for any misrepresentation of material from translation of this document into any other language.

COVER PHOTOS

Front cover: *Nothofagus dombeyi* tree in Fuy river, Andes (Cristian Echeverria) Back cover: *Nothofagus glauca* (Martin Gardner)

DESIGN

Seascape. www.seascapedesign.co.uk

Printed on 75% recycled, 25% Mixed Credit FSC certified paper.

The Red List of Nothofagus

December 2018

Harry Baldwin, Megan Barstow & Malin Rivers














Contents

Foreword	3
Acknowledgements	
Acronyms	
Executive Summary	5
PART 1	
Background	6
Method Taxonomic scope and concepts Conservation assessment method Review and evaluation Red list report format	8
Red List results Threat status Criteria used Country analysis Major threats Population trends Uses	10 10 10 11
Case study 1: Threats to Nothofagus	. 13
Ex situ survey of Nothofagus	16
Case study 2: Nothofagus alessandrii in conservation	. 18
Conclusions and recommendations	19
Case study 3: Nothofagus in New Caledonia	. 20
References	21

PART 2

A Nothofagus species evaluated as threatened
B Nothofagus species evaluated as Near Threatened
C Nothofagus species evaluated as Least Concern
APPENDIX 1 Full list of evaluated <i>Nothofagus</i> species 28
APPENDIX 2 Participating institutions
APPENDIX 3 IUCN Red List Categories and Criteria (version 3.1)



Nothofagus alpina (Cristian Echeverria)

FOREWORD



Nothofagus antarctica (Arboretum Wespelaar)

lack of conservation assessments for trees can limit the extent of conservation efforts directed to species most in need, causing trees to be missed out of important conservation legislation and forgotten in terms of funding opportunities. The Global Tree Assessment aims to produce conservation assessments for all the world's 60,065 tree species by 2020, providing essential information for the protection of tree species. The Red List of Nothofagus, along with 15 other Red List publications contributes to the completion of this ambitious initiative.

Nothofagaceae is a relatively small family containing 37 species of tree (and occasionally shrub), all in the genus of *Nothofagus*. Despite the limited number of species in the Southern Hemisphere the group is ecologically significant. Across parts of South America and Oceania, *Nothofagus* have made up large tracts of forests, across various altitudes for centuries. However, many of these forests are now in decline due to anthropogenic threats; thus many species of *Nothofagus*

have become threatened with extinction in the wild. *Nothofagus* is a particularly good group for highlighting the variety of threats faced by tree species across the globe. It illustrates how threats to trees can evolve with time. For Nothofagaceae threats have changed over time from historical over exploitation for timber, to current pressures from land use conversion and into the future, the impacts of climate change.

One of the largest areas of Nothofagus forests is found in Chile. Here, Nothofagus species occur across a wide range of latitudes (32° to 56° S) and altitudes (0 to 2,500 m a.s.l). Since the Spanish conquest in the 16th century, Nothofagus forests have been cleared and over exploited. The only three Nothofagus species endemic to Chile are at risk of extinction due to historical expansion of agricultural land and, more recently, conversion to forest plantations of exotic species and recurrent forest fires in dry seasons. This risk of extinction suddenly increased for N. alessandrii, whose area of occupancy declined by 45% in only one event of forest fire in 2017.

The Red List of Nothofagus provides a unique opportunity to look at conservation efforts already in place for the group. Luckily, many Nothofagus species are found in protected areas. The ex situ survey of Nothofagus, finds twenty species of Nothofagus are held in botanic gardens, arboreta or seed bank collections but this does not include all threatened taxa. This will now become a conservation priority for the group, offering the most at risk species a lifeline into the future.

Due to the family's dominance in landscapes it is well understood in comparison to many other tree families. Having this knowledge helps us identify variation in threats which in turn informs the variety of vital conservation action needed to protect Nothofagus in the wild. The majority of Nothofagus were assessed as Least Concern only experiencing minor threats and no species were identified as Data Deficient. However, synergetic effects between stochastic (e.g. climate change and natural disasters) and deterministic (e.g. human-induced land change) factors can lead to an irreversible change in the threat status of many of them. Therefore, for Nothofagus, and in fact for all trees, every assessment counts, even for those that are not assessed as threatened. Where possible regional and taxonomic experts are encouraged to contribute this information and support the Global Tree Assessment, to improve our understanding of global tree species conservation.

> Associate Professor and Director of Landscape Ecology Lab, Faculty of Forest Sciences, University of Concepción

ACKNOWLEDGEMENTS

o achieve an evaluation of conservation assessments for *Nothofagus*, many specialists have contributed their knowledge and shared their expertise about this fascinating group of species and the habitat in which they grow. Without their generous assistance, we would have been unable to complete this global *Red List of* Nothofagus. We are thankful for everyone's contributions.

We would explicitly like to thank the many contributors and reviewers for their work to produce these assessments: Randi Agusti, Laure Barrabé, Cristian Echeverría, Martin Gardner, Paulina Hechenleitner, Robert Hill, Tiberius Jimbo, Peter de Lange, Greg Leach, Enzo Martelli, Shankar Meyer, Sara Oldfield, Jenny Read, Rebecca Stanley, Greg Steward, Vincent Tanguy, Philip Thomas and Neville Walsh.

All the gardens that shared their collection information and published data on BGCI's PlantSearch database are also gratefully acknowledged.

The provision of photographs is also gratefully acknowledged with credits given alongside each image. With particular thanks to Jan de Langhe, Benoît Henry, Martin Gardner, Gildas Gâteblé, Thierry Salesne, Tim Utteridge and Joanna Wenham. We also thank our Case Study authors.

Fondation Franklinia have generously provided financial assistance for this work.

We thank the Royal Botanic Gardens, Kew for funding the print of this work.

UCN RED LIST CATEGORIES

EX

Extinct

EW

Extinct in the Wild

CR

Critically Endangered

EN

Endangered



Vulnerable



Near Threatened



Least Concern



Data Deficient



Not Evaluated

LIST OF ACRONYMS

BGCI Botanic Gardens Conservation International

CBD Convention on Biological Diversity

FFI Fauna & Flora International

GSPC Global Strategy for Plant Conservation

GTA Global Tree Assessment
GTC Global Trees Campaign
GTSG Global Tree Specialist Group

IUCN International Union for Conservation of Nature

SSC Species Survival Commission



Collecting Nothofagus cunninghamii, Australia (Daniel Luscombe)

EXECUTIVE SUMMARY



Nothofagus alpina (Arboretum Wespelaar)

Il Nothofagus species are native to the Southern Hemisphere, often forming the major component of forests in parts of Chile, Argentina, New Zealand, New Caledonia and Australia. Outside of these countries, species are also present in Papua New Guinea and Indonesia. Stands of Nothofagus trees can be several centuries old. Many species were historically important sources of timber and there is still some minor harvest for this purpose. Nothofagus are used for fuel wood and certain trees are popular in horticulture.

The *Red List of* Nothofagus contains IUCN Red List Assessments for all 37 species of *Nothofagus*, including 11 species (30%) threatened with extinction.


The island of New Guinea holds the greatest diversity of *Nothofagus* species. Species on this island are threatened by

restricted geographic range and population decline caused by deforestation. Australia is home to three species of Nothofagus and has the highest proportion of threatened taxa. This is due to the impact of climate change on all species and in particular, the increased mortality of Nothofagus cunninghamii due to Myrtle Wilt infection. In Chile, whilst non-native plantations have reduced the logging of Nothofagus forests, this has in turn increased threats such as natural fire and disturbance, resulting in further decline. Similarly, in New Caledonia, human land use change is threatening 40% of native Nothofagus.

An increase in both *in situ* and *ex situ* conservation is needed to protect all threatened *Nothofagus* and maintain the health of currently lower risk taxa. Currently 20 species of *Nothofagus* are held in *ex situ* collections, including 90 collections of

threatened taxa, representing six out of the 11 threatened species. However, none of the most threatened, Critically Endangered, species are reported from botanical collections. The species most frequently found in ex situ collections are those that are at less risk of extinction. It is essential that collections of threatened Nothofagus are made and that these collections are diverse and as genetically representative of the species in the wild as possible. Due to this, the family currently falls short of The Global Strategy for Plant Conservation Target 8 as fewer than 75% of threatened Nothofagaceae are in ex situ collections.

The Red List of Nothofagus identifies those Nothofagus species most at risk of extinction in the wild, highlighting the need to target conservation action to some 11 threatened taxa. A diverse array of conservation will be required to protect the species from the number of threats affecting them.



Nothofagus obliqua (Arboretum Wespelaar)

PART 1

BACKGROUND

Nothofagaceae is a family of deciduous and evergreen forest trees. The family is made up of 37 species, all in the genus *Nothofagus*. The genus has a disjunct Southern Hemisphere distribution. Species occur in South America (south-western Argentina and Chile), Australia (south-eastern Australia and Tasmania), New Zealand, Indonesia, Papua New Guinea and New Caledonia.

The group has an abundant fossil record. Both pollen and macrofossil records indicate that *Nothofagus* occurred throughout much of southern Gondwana before the breakup of the supercontinent. Since this time the change in climate and continental shift has led to pre-historic extinction of some *Nothofagus* species and has resulted in the reduction of the genus in comparison to a rich fossil history (Zamaloa and Berreda, 1992). The widespread distribution and excellent fossil record of *Nothofagus* has resulted in it being a key focus of Southern Hemisphere biogeographic research (Hill, 2001; Heenan and Smissen, 2013).

The genus is found in an array of different environments at varying altitudes; from sea level to 4,000 m dominating lowland, montane or subalpine forests, both in temperate and tropical habitats. Many Nothofagus (especially those from the tropics) can live for well over 500 years (Marshall and Beehler, 2011) and play an integral role in supporting the ecology and biodiversity of these forests. However, Nothofagus species and forests are at increasing threat from anthropogenic activities which are exacerbating natural decline in Nothofagus forests (See Case Study 1). Pressures from timber harvesting, plantations, pests and diseases, fire, grazing, perennial and non-timber crops and climate change are the current and immediate threats that are changing the dynamics of Nothofagus forest ecology and affecting the future of these species.



Nothofagus fusca (Arboretum Wespelaar)

Red List	Year published
The Red List of Endemic Trees and Shrubs of Ethiopia and Eritrea	2005
The Red List of Trees of Guatemala	2006
The Red List of Magnoliaceae	2007
The Red List of Oaks	2007
The Red List of Maples	2009
The Red List of Trees of Central Asia	2009
The Red List of Mexican Cloud Forest Trees	2011
The Red List of Rhododendrons	2011
A Regional Red List of Montane Tree Species of the Tropical Andes	2014
The Red List of Betulaceae	2014
The Red List of Magnoliaceae – revised and extended	2016
The Red List of US Oaks	2017
The Red List of Theaceae	2017
The Red List of Fraxinus	2018
The Red List of Zelkova	2018
The Red List of Nothofagus	2018

Table 1. Tree Red List reports produced by Botanic Gardens Conservation International in partnership with Fauna & Flora International, the Global Tree Specialist Group and others.

The Red List of Nothofagus addresses the need to evaluate the conservation status of Nothofagus trees and to contribute towards both Target 2 of the Global Strategy for Plant Conservation and the Global Tree Assessment (Box 1). It identifies those species most at risk of extinction in the wild and enables the direction of conservation effort towards these species. Prioritising the most at risk tree species is the first step in safeguarding threatened trees species as part of the Global Trees Campaign. This programme is a partnership between BGCI and Fauna & Flora International and over the last thirteen years 15 tree Red List publications (Table 1) have been produced which have guided the conservation of many at risk species. The Red List of Nothofagus will now inform these efforts for the genus.



Mixed Papua New Guinea forest including Nothofagus pullei (Timothy Utteridge)

Box 1: Global Tree Assessment (GTA)

There are about 60,000 tree species globally, but many of them have not had their conservation status assessed.



The Global Tree Assessment aims to provide conservation assessments of all the world's tree species by 2020.

Despite the importance of trees, many are threatened by over-exploitation and habitat destruction, as well as by pests, diseases, drought and their interaction with global climate change. In order to estimate the impact of such threats to trees there is an urgent need to conduct a complete assessment of the conservation status of the world's tree species – the Global Tree Assessment.

The Global Tree Assessment, led by BGCl and the IUCN SSC Global Tree Specialist Group, prioritises the tree species at greatest risk of extinction. The Global Tree Assessment provides information to ensure that conservation efforts are directed at the right species so that no tree species becomes extinct.

www.globaltreeassessment.org



Nothofagus dombeyi (Arboretum Wespelaar)

METHOD



Nothofagus obliqua, N. alpina and N. domeyi trees in Araucania region, Andes (Cristian Echeverria)

TAXONOMIC SCOPE AND CONCEPTS

This publication includes IUCN Red List assessments for all species in the genus *Nothofagus* s.l. and hence the family Nothofagaceae.

Nothofagus were originally classified in the genus Fagus; they were transferred to their own genus in 1850 and into their own family, Nothofagaceae, in 1962. Many authors and botanists have disagreed over the taxonomy and relationships of the group. A recent paper proposed that Nothofagus should be split into four genera (Lophozonia, Fuscospora, Nothofagus and Trisyngene). This proposal would create substantial taxonomic complications for fossil Nothofagus as well as difficulties in the use of the extensive current literature on

the genus. Therefore, it has not yet been widely adopted and is not followed here, but synonyms are given for threatened species in this report.

For this publication the taxonomic concepts followed are those reflected in The World Checklist of Selected Plant Families (WCSP, 2018), with the exception of *Nothofagus rutila*, where there is not sufficient information to establish if this is a species (C. Echeverría pers com. 2018). The genus consists of 37 species. Infraspecific taxa were not included, as the IUCN Red List of Threatened Species only accepts these conservation assessments if a species has also been assessed. Plant authority names follow those from The International Plant Names Index (IPNI, 2018).

CONSERVATION ASSESSMENT METHOD

For each species, information was collected on geographic distribution, population data, population trends, habitat and ecology, use and trade, threats, and conservation measures (in place and required). Information for the assessments was collated from published and unpublished sources including national and regional floras, scientific papers, published and unpublished reports, herbarium records, and expert knowledge. National red lists were consulted when available. For a full list of references used for each species, see the individual species Red List assessment available online at the IUCN Red List website (www.iucnredlist.org). A Red List category was then assigned to each species,

using all the available information and the 2001 IUCN Red List Categories and Criteria Version 3.1 (IUCN, 2012).

Species are assigned one of eight categories (Figure 1): Extinct (EX), Extinct in the Wild (EW), Critically Endangered (CR), Endangered (EN), Vulnerable (VU), Near Threatened (NT), Least Concern (LC) and Data Deficient (DD). Critically Endangered, Endangered and Vulnerable are the three threatened categories. Taxa that do not qualify for a threatened category, but are close to qualifying for or are likely to qualify for a threatened category in the near future, can be assigned to the category Near Threatened. Least Concern is used for species that are assessed but are not considered threatened including widespread species and rare but stable species. The use of the category Data Deficient may be assigned to poorly known taxa. In this report NT and LC are grouped as "Not Threatened".

In order to assess whether a species belongs to a threatened category (CR. EN, VU) the species are evaluated in relation to five criteria: A) Population reduction; B) Geographic range; C) Small population size and decline; D) Very small restricted population; and E) Quantitative analysis. The criteria are based on a set of thresholds and subcriteria. Extensive guidelines are available to facilitate the process for the conservation assessors (IUCN Standards and Petitions Subcommittee, 2017). Assessors evaluate taxa using all five criteria, but a taxon only needs to fulfil one of the five criteria to qualify for a threatened category. When several criteria are met resulting in different status assessments, the precautionary principle is applied and the most threatened category should be assigned (IUCN, 2012). It is recommended that species on the list are revaluated at least once every 5-10 years (IUCN, 2012). Once completed and reviewed the assessments are sent to the IUCN Red List for publication on the IUCN Red List of Threatened Species (IUCN, 2018).

All assessments in this report are completed to a global scale.

REVIEW AND EVALUATION

Wherever possible, expert opinions were sought for all species assessed. Sometimes experts carried out the conservation assessment for their own species (assessors), and sometimes they contributed data for the conservation assessment to be carried out (contributors). Inaccordance with IUCN Red List regulations, all assessments were also reviewed by a member of the Global Tree Specialist Group (reviewer).

For full details of the assessors, contributors and reviewers see the IUCN Red List of Threatened Species website (www.iucnredlist.org).

RED LIST REPORT FORMAT

This report lists all species with their authors, country distribution and the conservation assessment ratings. The threatened species are also listed with the rationale for the conservation assessment. All other information (including synonyms, full distribution information, habitat, ecology, conservation measures, threats and uses) are listed on the website for the IUCN Red List of Threatened Species 2018 (IUCN, 2018, www.iucnredlist.org).

The threatened (Critically Endangered, Endangered and Vulnerable) species are listed alphabetically in Part 2A.

The Near Threatened species are listed alphabetically in Part 2B.

The Least Concern species are listed alphabetically in Part 2C.

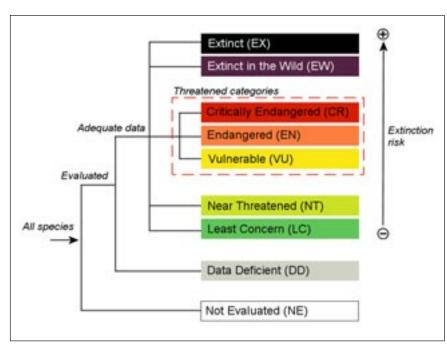


Figure 1. Structure of the IUCN Categories (version 3.1) (Credit: IUCN)

RED LIST RESULTS

THREAT STATUS OF NOTHOFAGUS

All 37 species of Nothofagus were assessed during this project. Globally, 11 species are listed as threatened (Critically Endangered, Endangered or Vulnerable) and 26 species are not threatened (Near Threatened or Least Concern) (Figure and Table 2). The percentage of threatened species is 30%.

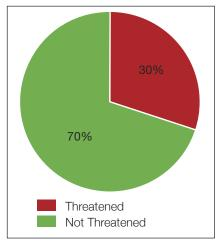


Figure 2. Summary of threat status of Nothofagus

CRITERIA USED

The majority of threatened Nothofagus are assessed using criterion B (Table 3), indicating these species are threatened due to their restricted range. The remaining threatened species were listed under criterion A, threatened by population declines. No species were assessed using criteria C or D, indicating that population size is difficult to estimate as this information is lacking for many tree species and also that Nothofagus are often abundant in their habitat. No species were assessed under criterion E.



Nothofagus species are distributed across seven countries in both temperate and tropical biomes. The centres of diversity are Papua New Guinea and Indonesia (14 species) and Chile and Argentina (10 species) (Figure 3). Twenty-two species (59%) of Nothofagus are single country endemics. The threatened species of Nothofagus are found in Australia, New Caledonia, Chile, Indonesia and Papua New Guinea (Figure 4).



TOTAL

Table 2. The number of Nothofagus species in each IUCN Red List category

37

Nothofagus pumilio (Arboretum Wespelaar)

IUCN Red List category	Number of species
Criterion A	3
Criterion B	8
Criterion C	0
Criterion D	0
Criterion E	0

Table 3. The number of threatened Nothofagus conservation assessments using the five different Red List criteria.



Figure 3. Nothofagus species richness per country

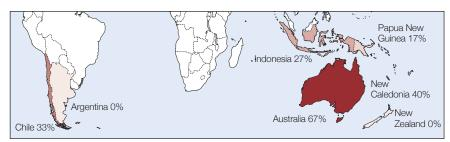


Figure 4. The percentage of threatened Nothofagus per country

MAJOR THREATS TO NOTHOFAGUS

The primary threat to *Nothofagus*, affecting two-thirds of all species, is deforestation and wood harvesting (Figure 5). This threat not only clears the habitat of many species, but directly removes *Nothofagus* trees from their environment. Historically this threat was much greater for species in New Zealand and Australia, pressure has eased in these countries but logging remains a threat to *Nothofagus* on New Guinea as well as, in other localities.

The second greatest threat to the group is modification of natural systems, such as an increase and alteration of fire regimes. This is a particular threat to the species in Chile, Australia and on New Guinea. It can be driven by climate change, development of plantations and habitat fragmentation. There is further unnatural disturbance from pollution and conversion of habitats to agriculture, road networks and other infrastructure developments. These activities fragment the habitat of the species and can reduce the ability for Nothofagus to regenerate as germination conditions deteriorate and land available for growth is reduced. Deforestation for agriculture is a major threat impacting both threatened and not threatened Nothofagus.

A growing threat to *Nothofagus* is climate change, where both habitat shifting, droughts and temperature extremes have been mentioned as major threats. This is of particular concern as *Nothofagus* exhibit poor dispersal ability and may not be able to adapt and migrate in response to a warming climate. Those species already at high elevations such as *Nothofagus* baumanniae are greatest at risk.



Nothofagus glauca (Martin Gardner)

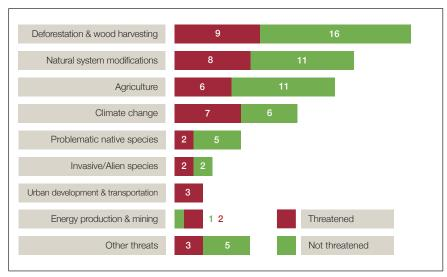


Figure 5. Threats to threatened and not threatened Nothofagus species

Fore more information on country specific threats see Case Study 1. For threats to individual species, see full species accounts on the IUCN Red List (www.iucnredlist.org).

POPULATION TRENDS

One third of *Nothofagus* species (12 species) are experiencing population decline, whilst only 16% of species (6 species) are considered to have a stable population. For more than half of the species (19 species), population trend is unknown (Figure 6).

USES

Two thirds of *Nothofagus* have an identified use. Seven uses of *Nothofagus* are recorded, including use for timber, which can be used in construction and the manufacture of household goods and handicrafts (Figure 7). The species can be further utilised for fibre and fuelwood. The genus also has some ornamental value, being used in horticulture. For more information on *Nothofagus* in cultivation see Case Study 2.

Twelve species (32%) have no recorded uses.



Nothofagus pullei (Timothy Utteridge)

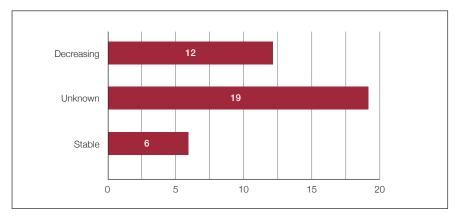


Figure 6: Population trends of Nothofagus species

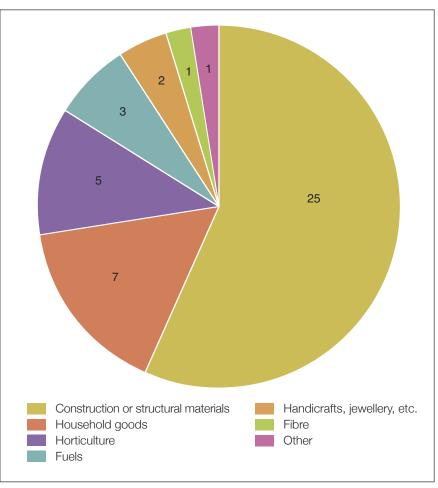


Figure 7: The recorded uses of Nothofagus species

Case study 1: Threats to Nothofagus

NEW GUINEA

The island of New Guinea is home to 14 species of *Nothofagus* across Indonesia and Papua New Guinea. Despite the island's high floral diversity, there has been a paucity of botanical exploration in each country, leading to a limited understanding of both ecology and the specific threats to the flora.

Fire

One of the most significant threats to forests in Papua New Guinea is fire. Repeated burning eventually leads to dieback which allows invasion of common grasses such as *Imperata cylindrica*. Once grasses have established, this reduces the fertility of the soils, depletes the soil seed bank and changes the microclimate and ecology; therefore preventing further regeneration.

Logging and Agriculture

Traditionally *Nothofagus* have been harvested at low, subsistence volumes for both non-timber and timber products owing to the use of hand tools such as

stone axes. Locally, harvested wood is utilised for fuel and construction purposes. Since the 1950's, where greater mechanisation was brought onto the island, there has been a rapid increase in logging and commercial activities. An equally large threat to Nothofagus is the expansion of subsistence farming, with traditional agricultural activities occupying 20% of Papua New Guinean land surface. New clearings are left fallow and invasive grasses appear. For Papua New Guinea, a combination of these activities has meant that between 1972 and 2002, 15% of tropical forests have been cleared and 8.8% were degraded through logging. These threats are likely to continue into the future as much land is allocated for logging concessions as the island's human population continues to grow.

NEW CALEDONIA

Five species of *Nothofagus* are native to New Caledonia. They occur in the rainforest and upper montane regions of the island from 160 to 1,350 m. Here some species exhibit very narrow geographic

ranges (*N. baumanniae*), while others are present across the length of the island (*N. aequilateralis*). Currently there are over 50 nature reserves across New Caledonia, covering over 10% of the land area.

Logging and Agriculture

Rainforests in New Caledonia previously occupied a much larger range, decreasing from 70% of land area to 21.5% today. Remaining forest is fragmented and surrounded by agriculture and grasslands. With clearing of land, comes the greater occurrence of fire which invades the perimeter of *Nothofagus* forests. This increases the fragmentations of forests potentially increasing the inbreeding of *Nothofagus* and leading to a loss of genetic diversity. This is a particular threat to those species which already have a restricted range and small population size.

Climate Change

New Caledonian *Nothofagus* have a long history of persistence through periods of considerable climatic fluctuation which has been mirrored in changes and movements of many species geographical ranges.

Global warming coupled with anthropogenic threats may again displace these ranges. For *Nothofagus baumanniae*, already confined to the uppermost altitudes of New Caledonia, there is limited opportunity for migration.

Mining

The main economic income for the country is nickel which is heavily mined throughout New Caledonia, causing huge environmental impact to forests which are exposed to mining and mine spoils. New Caledonia produces half of the worlds nickel, the development of these mines causes terrible soil erosion and has destroyed thousands of hectares of forest.



Threats from land clearing and grazing, Chile (Cristian Echeverría)

AUSTRALIA AND NEW ZEALAND

Nothofagus is the dominant genus of cool temperate rainforest trees in parts of Australia; in the states of Victoria, New South Wales and Tasmania. Three Nothofagus species are native to Australia and five species are native to New Zealand.

Logging

Nothofagus timber is used to make furniture, flooring and panelling. The greatest threat from logging occurred during the period of European colonisation in the 18th and 19th century. Historically N. menziesii was threatened by overexploitation and this activity led to the isolation of some stands, leading to its now patchy distribution in New Zealand. This pressure has now eased. Commercial logging of Nothofagus is now limited in Australia and New Zealand, but there is still harvesting of trees in Tasmania and from private estates. There is also some commercial cultivation and harvest of N. cunninghamii.

Fire

Fire remains the greatest threat to the survival of Nothofagus species in Victoria, New South Wales and Tasmania. Evidence suggests that many fires do not penetrate far into undisturbed rainforest, but repeated burning can lead to the establishment of more flammable vegetation. Fire is facilitated by disturbance to the Nothofagus canopy from pathogens, road construction and logging. Historically, both N. cunninghamii and *N. moorei* have suffered from fire but can regenerate and maintain populations albeit with loss of genetic diveristy. Large areas of Tasmanian montane forest and woodland has been burnt in the last 50 years, and N. gunnii shows very little regeneration in these sites. This is partly due to the absence of surviving seed



Burned Nothofagus alessandrii trees, Chile (Cristian Echeverría)

trees and poor dispersability. New Zealand species are susceptible to fire which is occurring in greater frequency due to a warming climate.

Pests and Pathogens

Myrtle Wilt is a fungal disease which Australian endemic. N. attacks. cunninghamii caused by the hyphomycete pathogenic fungus Chalara australis. The disease is considered native to Australia. and N. cunninghamii is the only known naturally infected host. Following infection, the trees become susceptible to the tiny pin hole borer Platypus subgranosus which spreads the diseases further; risk to N. cunninghamii is greatest on sites of forest disturbance. In New Zealand. Platypus species can also affect native Nothofagus at times of stress. This is of growing concern due to the potential stress that increasing global temperatures is having on Nothofagus; resulting in a potential combined affect on mortality.

Introduced fauna particularly browsing animals (such as red deer, pigs and goats), alters *Nothofagus* forest structure and composition, all of which has an adverse impact on the regeneration of *Nothofagus* forests.

Climate Change

Climate change is likely to put Nothofagus forests under new stresses such as drought. In general, trees in the genus exhibit poor dispersal ability and therefore migration is likely to be slow, especially if species are intolerant of climatic stresses. Species such as N. gunnii and N. moorei which are already restricted to the coolest, most humid sites are both likely to become more fragmented as the climate changes, therefore making migration more difficult. In North Island, New Zealand, stands of N. cliffortioides have experienced dieback due to drier conditions. Climate change is having a compound affect making the



Border between Pine plantation and native Nothofagus alessandrii forest, Chile (Cristian Echeverria)

species more susceptible to pests, as well as increasing mortality from fires and extreme cold events. Changing temperatures can reduce the viability of seed and make germination conditions unviable. This will further extend the time needed for these species to regenerate.

CHILE AND ARGENTINA

Chile and Argentina collectively encompass 11 species of *Nothofagus*, with five species endemic to Chile. In Chile and Argentina, all *Nothofagus* species are poorly represented in national parks and reserves. There is a need to develop larger sized reserves which encourage natural disturbances and the natural regeneration of the species.

Introduced Species

The introduction of deer to South America has impeded regeneration of Nothofagus species through browsing. This has also been seen with the introduction of the European hare (*Lepus capensis*) and wild boars (*Sus scrofa*).

Logging and Deforestation

All Nothofagus species in South America are an important economic and ethnobotanical resource. Timber is used for a wide variety of purposes, including construction, structural materials, fuel, handicrafts, furniture and jewellery, all of which show an ongoing threat. However, the Nothofagus forests of Chile and Argentina have been subject to large destructive exploitation for timber and for non-native plantations. Beginning in the 1950's, areas planted with Pinus radiata in Chile have grown exponentially until recent years. Increased coverage by plantations also increases the occurrence of fire, as well as destroying Nothofagus forest. The remaining mosaic of plantations and forests, limits genetic exchange between Nothofagus stands and alters the habitat so that germination is less favourable. It is hoped that the current scale of plantations is adequate to support paper and timber demand, so the threat to *Nothofagus* forests will be relieved.

By Harry Baldwin

REFERENCES

FAO (2018), 'Country Overviews' in Brown. C (eds.) Asia Pacific Forestry sector Outlook Study: Regional Study - The South Pacific. Rome. Available from http://www.fao.org/docrep/003/w4354e/w4354e02.htm. (Accessed: 07/11/2018)

Heilmayr, R., Echeverría, C., Fuentes, R. and Lambin, E.F. (2016). A plantation-dominated forest transition in Chile. *Applied Geography*, 75, 71-82.

Marshall, A.J. and Beehler, B.M. (2011) *Ecology of Indonesian Papua Part One*. Tuttle Publishing.

Pollmann, W. (2002) Effects of natural disturbance and selective logging on *Nothofagus* forest in South - Central Chile. *Journal of Biogeography*. 29 (7), 955-970.

Shearman, P.L., Ash, J., Mackey, B., Bryan, J.E. and Lokes, B. (2009) Forest conversion and degradation in Papua New Guinea 1972–2002. *Biotropica*, 41(3), 379-390.

Veblen, T.T., Hill, R.S. and Read, J. eds. (1996) *The Ecology and Biogeography of* Nothofagus *Forests*. Yale University Press, USA.

Wardle, P., Harris, W. and Buxton, R.P. (1988) Effects of glacial climates on floristic distribution in New Zealand. The role of long-distance hybridisation in disjunct distributions. *New Zealand Journal of Botany*, 26(4), 557-564.

Ex situ survey of Nothofagus



Nothofagus pumilio (Arboretum Wespelaar)

An ex situ survey allows us to assess the coverage of species within botanic gardens, arboreta and seed banks. Ex situ collections provide an important back up to protect species from extinction. Using BGCl's PlantSearch database (Box 2), we analysed the presence of Nothofagaceae collections in botanic gardens, arboreta and seed banks across the world. Nothofagus trees are found in many European gardens and institutions in the Southern Hemisphere.

For this ex situ survey to inform conservation action, cultivar and hybrid records (downloaded 22.10. 2018) were excluded; infraspecific records were included and assigned to their appropriate

PlantSearch

BGCI's PlantSearch database is the only global database of plants in cultivation in botanic gardens and related institutions. It is available online and is free to access. Data included in PlantSearch is provided by *ex situ* collection holders and this data



provides the basis for broader ex situ assessments, such as this survey. By uploading a taxa list to PlantSearch, collection holders not only contribute data to the global botanical community, but they can also assess the conservation value of their own collections, including the threat status and number of other ex situ collections each taxon is known from. BGCI encourages collection holders to upload up-to-date taxa lists on an annual basis to ensure accuracy and enhance usability of the data provided through PlantSearch.

www.bgci.org/plant_search.php

species. Collections held under synonyms were also included in the analysis. In total there are 449 records of Nothofagaceae species in collections, from 132 institutions in 29 countries (Table 4) (see Appendix 2 for a full list of institutions).

SPECIES FOUND IN EX SITU COLLECTIONS

Fifty-four percent (20 species) of *Nothofagus* are in *ex situ* collections. Of the threatened taxa, 45% (5 species) are in *ex situ* collections. Currently there are no Critically Endangered *Nothofagus* species recorded from *ex situ* collections (Figure 8). The seven threatened species currently not in *ex situ* collections should be brought into collections as a priority

	2018 <i>ex situ</i> survey
Number of records	449
Number of institutions	132
Number of countries	29

Table 4. Summary statistics for Nothofagus ex situ survey.

(Table 5). Those species not in collections are found in Chile, New Caledonia, Papua New Guinea and Indonesia.

Target 8 of the Global Strategy for Plant Conservation calls for 75% of threatened plants to be held in *ex situ* collections (CBD, 2012), therefore *Nothofagus* (with 42%) falls short of this target. However, *Nothofagus* does perform better than trees on average, where a study in 2015 (Rivers *et al.* 2015) show that only a quarter of threatened trees are found in *ex situ* collections.



Nothofagus macrocarpa (Martin Gardner)



Nothofagus nervosa (Arboretum Wespelaar)

Species	Red List Category
Nothofagus baumanniae	EN
Nothofagus crenata	VU
Nothofagus discoidea	EN
Nothofagus glauca	VU
Nothofaguse nuda	CR
Nothofagus stylosa	CR
Nothofagus womersleyi	CR

Table 5. Threatened Nothofagus species not in ex situ collections

NUMBER OF EX SITU COLLECTIONS

Some Nothofagus are well represented in ex situ collections (Table 6). Others are found in fewer than ten collections, for example Nothofagus grandis is found in just one collection. Small numbers of ex situ collections are unlikely to capture the full genetic diversity of a wild population and therefore do not provide adequate material for restoration and reintroduction. Furthermore, the occurrence of a species in a single collection, at one institution does not give protection for threatened taxa against stochastic events. Ex situ collections for Nothofagus should be diverse and held at multiple institutions, for greatest conservation impact.

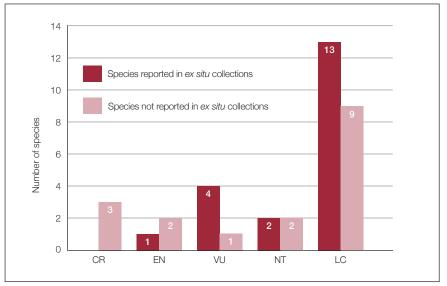


Figure 8. Presence and absence of Nothofagus species in ex situ collections per IUCN Red List Category.

Species	Number of <i>ex situ</i> collections	Red List Category
Nothofagus antarctica	86	LC
Nothofagus obliqua	66	LC
Nothofagus alpina	42	LC
Nothofagus dombeyi	35	LC
Nothofagus cunninghamii	28	VU

Table 6. Nothofagus species with the largest numbers of ex situ collections.



Nothofagus antarctica collecting, Chile (Daniel Luscombe)

Case study 2: Nothofagus alessandrii in conservation



Nothofagus alessandrii (Cristian Echeverfia)

The Royal Botanic Garden Edinburgh's network of 'safe sites' established by the International Conifer Conservation Programme (ICCP), is also used to distribute known provenance plant material of threatened Chilean plant species. Included in this programme is one of the most threatened tree species of continental Chile - Nothofagus alessandrii. This very distinctive species was probably first introduced to cultivation in the British Isles in 1976 by

Lord Bradford and since this date cultivation has been restricted to a few specialist collections. Notable trees include one at Hergest Croft Arboretum (Herefordshire) which measured 22 m in 2013 and three closely planted trees at Plas Newydd Gardens (Anglesey) which are of a similar height.

Since this initial introduction, little new plant material has come from Chile, except those accessioned by the Royal

Nothofagus alessandrii (Martin Gardner)



Botanic Gardens, Kew, Wakehurst and the Royal Botanic Garden Edinburgh. The ICCP plants originate from just two of the 15 known locations of *N. alessandrii* one of these sites, Piedra del Montaña, was severely affected by forest fires in 2017. To date, the ICCP, together with the help of Bedgebury Pinetum and The National Trust Conservation unit in Devon, has distributed 140 plants to 42 'safe sites'.

The establishment and cultivation of *N. alessandrii* in the British Isles is not entirely straight forward as trees can be susceptible to low winter temperatures the warm temperate coastal forests of Chile, from where this species hails, has a minimum winter temperature of 6°C. The establishment in cultivation of trees in areas with sub-zero winter temperatures requires careful siting in locations with plenty of protection from cold winds but open to full sun. Freely drained, southfacing slopes are preferred sites.

Regular monitoring of planted trees within the ICCP's network of sites has given the first detailed recorded observations of growth rates in the formative years of N. alessandrii in cultivation. For example, a tree planted in 2008 at Bowood House in Wiltshire, is now just over 10 m tall. While a tree planted in Murthly Estate (Perthshire) in 2009 is now 5.3 m tall and one at the nearby Cluny Garden (Perthshire) planted in 2008 measures 4.2 m. The latter trees are very healthy but not surprisingly, the slower growth rates reflect the cooler weather conditions of Perthshire in Scotland. The intention is to continue to broaden the genetic base of N. alessandrii in cultivation by adding more material collected from across its natural range.

By Martin Gardner

CONCLUSIONS AND RECOMMENDATIONS



Nothofagus antarctica (Cristian Echeverria)

POLICY RELEVANCE

The Red List of Nothofagus aims to inspire and encourage conservation action by prioritising those species most at risk of extinction. This publication also directly contributes to the Global Strategy for Plant Conservation Target 2, which calls for "an assessment of the conservation status of all known plant species, as far as possible, to guide conservation action" by 2020 (CBD, 2012). This Red List also contributes to the Global Tree Assessment, an initiative to assess the conservation status of all the world's tree species by 2020 (Box 1). The Global Tree Assessment, led by BGCI and the IUCN SSC Global Tree Specialist Group, provides information to ensure that conservation efforts are directed at the right species so that no tree species becomes extinct.

Nothofagus are keystone species in many parts of their range, therefore the protection of these species is essential to the functioning of different forest habitats in the Southern Hemisphere. The genus has strong historical value as a preferential timber tree and is significant in understanding prehistoric environments and ecology due to its occurrence in the fossil record. It is therefore vital that Nothofagus are conserved.

RECOMMENDATIONS

Ensure threatened species of Nothofagus are protected both in situ and ex situ

- The threatened species that are not currently found in ex situ collections should be brought into collections as a priority.
- Genetic diversity should be considered when curating ex situ collections, particularly developing multiple collections of one species, which are diverse and held in different institutions.



Nothofagus pullei (Timothy Utteridge)

- Assess the extent to which Nothofagus species are contained within protected areas and the potential to expand these sites to include more species where possible.
- Develop integrated conservation action plans for the most threatened species.

Increase understanding of *Nothofagus* species in a changing world

- It would be valuable to further survey populations of Nothofagus across New Guinea, in particular those species, which are assessed as threatened to better understand population size and ecology.
- It is essential to monitor the species of Nothofagus assessed as Least Concern and Near Threatened as they may be experiencing slow decline. It should be ensured that this rate does not change and these populations are maintained.
- More research into the genus and its adaptibility to climate change should be undertaken.

Raise awareness, build local capacity and mobilise action

- Use local nurseries to produce material for both conservation action and to ease the pressure on local wild populations.
- Build capacity in horticulture, propagation and conservation techniques to empower local partners and communities.

The Red List of Nothofagus provides a baseline for the status of Nothofagus species worldwide. It aims to provide information to prioritise conservation action to protect threatened Nothofagus species from extinction. Equally, it aims to inspire action to improve the conservation status of these species and promote the importance of this unique and interesting group of trees.

CASE STUDY 3: NOTHOFAGUS IN NEW CALEDONIA



Aenetus cohici female (Thierry Salesne)

A small island in the South Pacific, New Caledonia has been recognised as a global biodiversity hotspot conservation priorities for over thirty years. It is home to almost 3,400 vascular plant species, of which ca. 75% are endemic with many cases of microendemism. New Caledonian Nothofagus are no exception, as all five species are endemic, and some, like Nothofagus baumanniae and N. discoidea are restricted to very small areas. Another microendemic and a sixth species of Nothofagus may even be present on the Tchingou massif, following further taxonomic observation and clarification.

Tall Nothofagus trees grow up to 20 m in height and occur in dense humid forest at low and medium altitudes. They have adapted well to serpentine soil, but can also be found on ferrallitic volcano-



Nothofagus aequilateralis (Benoît Henry)

sedimentary substrate. Thus, all New Caledonian Nothofagus are somewhat impacted by mining activities, one of three major threats to the territory's flora. Bushfires, another threat, can also have huge effects on Nothofagus as these trees usually form gregarious monospecific groups, stimulating their own regeneration and impeding other species' development. Animal invasive species are also a threat in New Caledonia but seem to have minimal impact on Nothofagus. Of more concern is climate change which is predicted to impact those Nothofagus species found at high altitudes across the territory such as N. baumanniae.

Two out of five New Caledonian Nothofagus are assessed as threatened. This is in line with the assessment results of the New Caledonia Plants Red List Authority, which found that 42% of 1,040 native species are threatened in the wild. Nothofagus species provide important habitat for wildlife on New Caledonia. These trees are the preferred host plants for New Caledonia's largest moth, Aenetus cohici, an endemic species and the only representative of the Hepialidae family. The larvae bore a tunnel into the wood, where they can remain for several vears. Unfortunately this insect species is as threatened as its host on the ultramafic massifs of New Caledonia.



Nothofagus codonandra (Benoît Henry)

By Laure Barrabé, Jérémy Girardi, Thierry Salesne and Hervé Vandrot

REFERENCES

Morat, P. et al. (2012) The taxonomic reference base Florical and characteristics of the native vascular flora of New Caledonia. *Adansonia*. 34(2), pp.179-221.

Myers, N. (1988) Threatened biotas: "hot spots" in tropical forests. *Environmentalist* 8:187–208

Wulff, A.S. et al. (2013) Conservation priorities in a biodiversity hotspot: analysis of narrow endemic plant species in New Caledonia. *PLoS one*, 8(9), p.e.73371.



Nothofagus balansae (Gildas Gâteblé)

REFERENCES



Nothofagus dombeyi, N. alpina and N. antarctica in Biobio Region, Andes (Cristian Echeverria)

CBD (2012) Global Strategy for Plant conservation: 2011-2020. Botanic Gardens Conservation International, Richmond UK.

Heenan, P.B. and Smissen, R.D. (2013) Revised circumscription of *Nothofagus* and recognition of the segregate genera *Fuscospora, Lophozonia*, and *Trisyngyne* (Nothofagaceae). *Phytotaxa*, 146(1), 1-31.

Hill, R.S. (2001) Biogeography, evolution and palaeoecology of *Nothofagus* (Nothofagaceae): the contribution of the fossil record. *Australian Journal of Botany*, 49(3), 321-332.

IPNI (2018) The International Plant Names Index. Royal Botanic Gardens, Kew, UK. Available from: http://www.ipni.org (Accessed 01/11/2018)

IUCN (2012) IUCN Red List categories and criteria: Version 3.1. Second Edition. IUCN, Gland, Switzerland and Cambridge, UK.

IUCN (2018) The IUCN Red List of Threatened Species. Version 2018.1. IUCN Red List of Threatened Species. Available from: http://www.iucnredlist.org/

(Downloaded 01.11.2018)

IUCN Standards and Petitions Subcommittee (2017) Guidelines for Using the IUCN Red List Categories and Criteria. Version 13. Prepared by the standards and Petitions Subcommittee.

Marshall, A.J. and Beehler, B.M. (2011) Ecology of Indonesian Papua Part One. Tuttle Publishing, USA.

Rivers, M., Shaw, K., Beech, E., Jones, M. (2015) Conserving the World's Most threatened trees: A global survey of *ex situ* collections. BGCI, Richmond, UK.

Veblen, T.T., Hill, R.S. and Read, J. eds. (1996) The Ecology and Biogeography of Nothofagus Forests. Yale University Press, USA.

WCSP (2018) World Checklist of Selected Plant Families. Facilitated by the Royal Botanic Gardens, Kew. Available from: http://wcsp.science.kew.org (Accessed 01/11/2018)

Zamaloa, M.D.C. and Barreda, V.D. (1992) *Nothofagidites tehuelchesii*, a new species from the tertiary of Patagonia. *Review of Palaeobotany and Palynology*, 72(1-2), 55-59.

PART 2

A. NOTHOFAGUS SPECIES EVALUATED AS THREATENED

Nothofagus alessandrii Espinosa

Syn. *Fuscospora alessandrii* (Espinosa) Heenan & Smissen

EN B1ab(i,ii,iii,iv,v)+2ab(i,ii,iii,iv,v) Chile

Nothofagus alessandrii is a large tree endemic to Chile in the Coastal Cordillera of Region VII. It has a restricted area of occupancy (AOO) of 116 km² and an extent of occurrence (EOO) of 755 km². The population is thought to be fragmented, small and remnant of a much larger population. The species has experienced historical population decline due to habitat loss and over exploitation. These still threaten the species but to a lesser degree. The main threat to the species at present are forest fires, which have resulted in recent decline in species AOO and caused fluctuation in the number of mature individuals. The species is globally assessed as Endangered.

Nothofagus baumanniae (Baum.-

Bod.) Steenis

Syn. *Trisyngyne baumanniae* (Baum,-Bod) **EN B1ab(i,ii,iii,v)+2ab(i,ii,iii,v)**

New Caledonia

This species is endemic to New Caledonia where it is found in just three sites. In these sites it is a keystone species of stunted cloud forest habitat which many understory plants, invertebrates, mammals and birds rely on. It is restricted to altitudes above 900 m with an extent of occurrence (EOO) of 558.7 km² and an area of occupancy (AOO) that is not anticipated to be much greater than 24 km². It is suggested that this species never extended far beyond its current geographical range, but there has been some decline due to the impact of fire. This threat causes continuing decline to habitat, population size and both, AOO and EOO. The species is found in the protected reserves of Botanique du Mount Mou and Mount Kouakoué. It also experiences disturbance from anthropogenic pressures such as



Nothofagus cunninghamii (Jan De Langhe / Arboretum Wespelaar)

agriculture and nickel mining. Considering the species has three locations and is impacted regularly by fire, it has been globally assessed as Endangered.

Nothofagus crenata Steenis

Syn. *Trisyngyne crenata* (Steenis) Heenan & Smissen

VU B1ab(iii.v)

Indonesia; Papua New Guinea

This large tree species is native to New Guinea. It has a restricted range with an estimated extent of occurrence (EOO) of 5,341 km² and is known from only four locations. Being a large tree it is likely used as a timber species, yet there is no literature to support this. Between 1972 and 2002, 13% of Papua New Guinea's rainforests have been logged which is a continuing threat to the species. Considering the species fractured population and continuing decline due to timber and deforestation, it has been globally assessed as Vulnerable.

Nothofagus cunninghamii (Hook.) Oerst.

Syn. Fagus cunninghamii Hook; Lophozonia cunninghamii (Hook.) Heenan & Smissen

VU A4bce

Australia

Nothofagus cunninghamii is a large tree species. It is native to Australia (Victoria) and Tasmania where it experiences threats from fire, habitat loss, poor regeneration, timber harvest and Myrtle Wilt infection. All of these factors have caused major historical population decline. Threats to the species remain, although pressure from logging has eased and therefore there is continuing population decline into the future. In Victoria, the species is more severely affected by these threats than in Tasmania. The species is also predicted to experience a greater decline as a result of climate change and its adverse impact on regeneration. Overall population is predicted to decline between 30 and 50% over three generations (past and future). The species is globally assessed as Vulnerable.

Nothofagus discoidea (Baum.-Bod.) Steenis

Syn. *Trisyngyne discoidea* Baum.-Bod. **EN B1ab(i,ii,iii,v)+2ab(i,ii,iii,v)**

New Caledonia

Nothofagus discoidea is endemic to New Caledonia. It is restricted to ultramafic soils and is found in just five locations. This species was thought to be more widespread but now has a restricted extent of occurrence (EOO) of 2,598 km². The species has experienced natural historical population decline due to climate change but this has been exacerbated by nickel mining and fire. These activities still threaten the species and are suspected to be causing a decline in the species habitat quality, EOO and area of occupancy (AOO). This shows a decline in the species native habitat range and there is also anticipated decline in mature individuals. Current threats to the species reduce the chance of regeneration as they do not encourage, and even limit, the largescale disturbance needed to promote regeneration. The species is globally assessed as Endangered.

Nothofagus glauca (Phil.) Krasser Syn. Fagus glauca Phil.; Lophozonia glauca (Phil.) Heenan & Smissen

VU A2c

Chile

Nothofagus glauca is a large tree species. It is endemic to south-central Chile and is dominant over much of its native range. The species was historically threatened due to its use as a timber, leading to over exploitation. More recently, the expansion of Pinus radiata and other non-native species plantations. although reducing the harvest pressure on N. glauca, have caused significant habiat loss across the range of the species. Due to the use of the species for timber and deforestation of the native habitat, population is estimated to have declined by at least 30% over the last three generations. The population has become fragmented putting it at greater risk from anthropogenic forest fires. The species is found in both ex situ collections and protected areas, and has been globally assessed as Vulnerable.



Nothofagus glauca (Martin Gardner)

Nothofagus macrocarpa (A.DC.)

F.M.Vázquez & R.A.Rodr.

Syn. Lophozonia macrocarpa (A.DC.)

Heenan & Smissen

VU B1ab(iii)

Chile

The species is endemic to Chile and confined to three localities in the area of Santiago. It grows in a mountain range between 500–2,000 m with an area of occupancy (AOO) of 2,372 km² and an extent of occurrence (EOO) of 12,625 km². It is known to be harvested for wood and coal purposes. It is likely the species had a wider EOO in the past, but due to logging and conversion of land use, the species is now confined to a very small area. The species reproduces vegetatively which may cause genetic problems in the future. The species has been globally assessed as Vulnerable.



Nothofagus macrocarpa (Martin Gardner)



Nothofagus moorei (Jan De Langhe / Arboretum Wespelaar)

Nothofagus moorei (F.Muell.) Krasser Syn. *Fagus moorei* F.Muell.; *Lophozonia moorei* (F.Muell.) Heenan & Smissen

VU A2cd

Australia

This species is native to south-eastern Queensland and north-eastern New South Wales, Australia. It has an estimated extent of occurrence (EOO) of 58,000 km². It grows to a large tree of 40 m and is typically a component of cool temperate rainforests. This habitat is predicted to be at risk from climate change. Southeast Australia is responding to climate change by becoming warmer and drier, which puts pressure on this rainforest species. In addition, fires are becoming more prevalent with a drier, warmer climate which is likely to be the cause for its patchy distribution. Fire will continue to threaten the species in the future. The species was historically coppiced and used for timber, but this is no longer a major use or threat to the species. Clonal regeneration has been reported to be

common, while sexual regeneration is believed to be rare, potentially reducing the genetic diversity of the species. Overall, the species is probably in slow decline due to climate change and fires, while human practices are exacerbating this. Historically the species has been dramatically reduced in extent and abundance through forestry and clearing for agriculture. This is estimated to have caused at least a 30% reduction over three generations. The species is globally assessed as Vulnerable.

Nothofagus nuda Steenis

Syn. *Trisyngyne nuda* (Steenis) Heenan & Smissen

CR B1ab(iii)

Papua New Guinea

This species is only known from a single collection near the Tauri River in the Gulf province of Papua New Guinea which was made in 1966. Considering the species' particularly small range and very few individuals, dispersal and regeneration of the species is limited. There may have also been historical population decline due to habitat loss or over exploitation. From the research undertaken, it is known that logging of rainforest and montane forest has occurred historically and has reduced Nothofagus forest dramatically. The most prominent threats to the species are currently fire, logging and conversion of land use which has resulted in recent decline in many mature individuals. This species is globally assessed as Critically Endangered.

Nothofagus stylosa Steenis

Syn. *Trisyngyne stylosa* (Steenis) Heenan & Smissen

CR B2ab(iii)

Indonesia

This species is confined to one population found in central New Guinea within the mountain range of West Papua, Indonesia. It has an area of occupancy (AOO) of

4 km². The species is known to grow alongside other species of *Nothofagus* which are more widespread and used for timber. The species may be used similarly and therefore logging is a potential risk. It is known that logging of rainforest and montane forest has been undertaken historically and has reduced *Nothofagus* forest dramatically. The main threats to this species are logging, fire and conversion of land use. These threats are causing a decline in habitat area. The species has been globally assessed as Critically Endangered.

Nothofagus womersleyi Steenis

Syn. *Trisyngyne womersleyi* (Steenis) Heenan & Smissen

CR B1ab(i,ii,v)+2ab(i,ii,v)

Indonesia

The species is restricted to one location in West Papua, Indonesia, presenting an extent of occurrence (EOO) and area of occupancy (AOO) of 4 km². It is known to occur at 1,200 m alongside Nothofagus flaviramea which is a much more widespread species. There is no record of any specific threats to this species, yet considering it grows alongside a more abundant and highly sourced timber species, it is likely that N. womersleyi could be lost due to logging. It is known that logging of rain forest and montane forest has been undertaken historically and has reduced Nothofagus forest dramatically. The main threats to this species are logging, fire and conversion of land use. In conclusion, the species small EOO, severely fragmented population and the continued threat of logging leads to the assessment of this species as Critically Endangered.

B. NOTHOFAGUS SPECIES EVALUATED AS NEAR THREATENED

Nothofagus aequilateralis (Baum.-Bod.) Steenis

New Caledonia

Nothofagus codonandra (Baill.) Steenis New Caledonia

Nothofagus gunnii (Hook.f.) Oerst. Australia

Nothofagus pseudoresinosa Steenis Papua New Guinea



Landscape including Nothofagus gunnii, Tasmania (Joanna Wenham)

C. NOTHOFAGUS SPECIES EVALUATED AS LEAST CONCERN



Nothofagus alpina (Jan De Langhe / Arboretum Wespelaar)

Nothofagus alpina (Poepp. & Endl.) Oerst.

Argentina; Chile

Nothofagus antarctica (G.Forst.) Oerst. Argentina; Chile

Nothofagus balansae (Baill.) Steenis New Caledonia

Nothofagus betuloides (Mirb.) Oerst. Argentina; Chile Nothofagus brassii Steenis Papua New Guinea; Indonesia

Nothofagus carrii Steenis Papua New Guinea; Indonesia

Nothofagus cliffortioides (Hook.f.)
Oerst.

New Zealand

Nothofagus dombeyi (Mirb.) Oerst. Argentina; Chile

Nothofagus flaviramea Steenis Papua New Guinea; Indonesia

Nothofagus fusca (Hook.f.) Oerst. New Zealand

Nothofagus grandis Steenis Papua New Guinea; Indonesia

Nothofagus menziesii (Hook.f.) Oerst. New Zealand



Nothofagus antarctica (Jan De Langhe / Arboretum Wespelaar)



Nothofagus betuloides (Jan De Langhe / Arboretum Wespelaar)



Nothofagus fusca (Jan De Langhe / Arboretum Wespelaar)






Above: Nothofagus dombeyi, Above right: Nothofagus obliqua (Jan De Langhe / Arboretum Wespelaar)

Nothofagus nitida (Phil.) Krasser Chile

Nothofagus obliqua (Mirb.) Oerst. Argentina; Chile

Nothofagus perryi Steenis Papua New Guinea

Nothofagus pullei Steenis Papua New Guinea; Indonesia



Nothofagus pumilio (Jan De Langhe / Arboretum Wespelaar)

Nothofagus pumilio (Poepp. & Endl.) Krasser Argentina; Chile

Nothofagus resinosa Steenis Papua New Guinea; Indonesia

Nothofagus rubra Steenis Papua New Guinea; Indonesia

Nothofagus solandri (Hook.f.) Oerst. New Zealand




Nothofagus menziesii (Jan De Langhe / Arboretum Wespelaar)

Nothofagus starkenborghiorum

Steenis

Papua New Guinea; Indonesia

Nothofagus truncata (Colenso) Cockayne New Zealand



Nothofagus nitida (Jan De Langhe / Arboretum Wespelaar)

APPENDIX 1

Full list of evaluated Nothofagus species and the number of ex situ collections

Taxon name	Red List Category	Red List Criteria	Ex situ Collections
Nothofagus aequilateralis (BaumBod.) Steenis	NT		0
Nothofagus alessandrii Espinosa	EN	B1ab(i,ii,iii,iv,v)+2ab(i,ii,iii,iv,v)	17
Nothofagus alpina (Poepp. & Endl.) Oerst.	LC		42
Nothofagus antarctica (G.Forst.) Oerst.	LC		86
Nothofagus balansae (Baill.) Steenis	LC		0
Nothofagus baumanniae (BaumBod.) Steenis	EN	B1ab(i,ii,iii,v)+2ab(i,ii,iii,v)	0
Nothofagus betuloides (Mirb.) Oerst.	LC		17
Nothofagus brassii Steenis	LC		0
Nothofagus carrii Steenis	LC		0
Nothofagus cliffortioides (Hook.f.) Oerst.	LC		14
Nothofagus codonandra (Baill.) Steenis	NT		2
Nothofagus crenata Steenis	VU	B1ab(iii,v)	0
Nothofagus cunninghamii (Hook.) Oerst.	VU	A4bce	28
Nothofagus discoidea (BaumBod.) Steenis	EN	B1ab(i,ii,iii,v)+2ab(i,ii,iii,v)	0
Nothofagus dombeyi (Mirb.) Oerst.	LC		35
Nothofagus flaviramea Steenis	LC		0
Nothofagus fusca (Hook.f.) Oerst.	LC		21
Nothofagus glauca (Phil.) Krasser	VU	A2c	18
Nothofagus grandis Steenis	LC		1
Nothofagus gunnii (Hook.f.) Oerst.	NT		10
Nothofagus macrocarpa (A.DC.) F.M.Vázquez & R.A.Rodr.	VU	B1ab(iii)	5
Nothofagus menziesii (Hook.f.) Oerst.	LC		21
Nothofagus moorei (F.Muell.) Krasser	VU	A2cd	22
Nothofagus nitida (Phil.) Krasser	LC		7
Nothofagus nuda Steenis	CR	B1ab(iii)	0
Nothofagus obliqua (Mirb.) Oerst.	LC		66
Nothofagus perryi Steenis	LC		0
Nothofagus pseudoresinosa Steenis	NT		0
Nothofagus pullei Steenis	LC		0
Nothofagus pumilio (Poepp. & Endl.) Krasser	LC		20
Nothofagus resinosa Steenis	LC		0
Nothofagus rubra Steenis	LC		0
Nothofagus solandri (Hook.f.) Oerst.	LC		13
Nothofagus starkenborghiorum Steenis	LC		0
Nothofagus stylosa Steenis	CR	B2ab(iii)	0
Nothofagus truncata (Colenso) Cockayne	LC		4
Nothofagus womersleyi Steenis	CR	B1ab(i,ii,v)+2ab(i,ii,v)	0

APPENDIX 2

Participating institutions

Alpengarten auf dem Schachen	Jardin Botanico (Instituto de Botanica)
Arboretum (Institute of Silviculture, Forestry Faculty)	Jardín Botánico Cascada Escondida""
Arboretum at the University of California, Santa Cruz	Jardín Botánico de Bahía Blanca
Arboretum des Grands-Murcins	Jardin Botanique de la Ville de Caen
Arboretum Freiburg-Günterstal	Jardin Botanique de la Ville de Lyon
Arboretum Groenendaal - Flemish Forest Department - Houtvesterij Groenendaal	Jardin Botanique de Marnay sur Seine
Arboretum National des Barres (et Fruticetum Vilmorinianum)	Jardin botanique de Paris
Arboretum Oudenbosch	Jardin des Plantes
Arboretum Wespelaar	Jardins botaniques du Grand Nancy et de l'Université de Lorraine
Auckland Botanic Gardens	JC Raulston Arboretum
Australian National Botanic Gardens	Jerusalem Botanical Gardens
Australian PlantBank - Mount Annan Botanic Garden	Kalmthout Arboretum
Bedgebury National Pinetum & Forest	Karwarra Australian Native Botanic Garden (Yarra Ranges Council)
Belmonte Arboretum	Kirstenbosch National Botanical Garden
Benmore Botanic Garden	Kunming Botanical Garden
Birmingham Botanical Gardens and Glasshouses	Kurpark Bad Bellingen
Blue Mountains Botanic Garden, Mount Tomah	Les Jardins Suspendus
Bokrijk Arboretum	Leuven Botanic Garden
Booderee Botanic Gardens	Lipizauga Botanical Sanctuary
Botanic Garden Meise	Logan Botanic Garden
Botanic Garden of Rostock University	Maribor University Botanic Garden
Botanic Garden, Delft University of Technology Botanic Gardens of South Australia	Millennium Seed Bank Montreal Retanical Cardon / Jardin hotanique de Montréal
	Montreal Botanical Garden / Jardin botanique de Montréal Mount Usher Gardens
Botanical Garden of Moscow Palace of Pioneers Botanical Garden of Tartu University	National Arboretum Canberra
	National Botanic Garden of Wales
Botanical Garden of the University of Bern Botanical Garden of Vilnius University	National Rhododendron Garden
Botanical Garden University of Duesseldorf	Neuer Botanischer Garten der Universität Göttingen
Botanical Garden, Natural History Museum of Denmark	Oekologisch-Botanischer Garten Universitäet Bayreuth
Botanical Garden-Institute, Ufa Research Center	Oxford University Botanic Garden & Arboretum
Botanische Gärten der Universität Bonn	Paignton Zoo Environmental Park
Botanischer Garten der Carl von Ossietzky-Universität Oldenburg	Pukekura Park
Botanischer Garten der Justus-Liebig Universität Giessen	Rhododendron Species Foundation and Botanical Garden
Botanischer Garten der Buhr-Universität Bochum	Rogów Arboretum of Warsaw University of Life Sciences
Botanischer Garten der Technischen Universitäet Darmstadt	Royal Botanic Garden Edinburgh
Botanischer Garten der Technischen Universitäet Dresden	Royal Botanic Gardens Kew (Wakehurst)
Botanischer Garten der Universitaet des Saarlandes	Royal Botanic Gardens Sydney
Botanischer Garten der Universität Freiburg	Royal Botanic Gardens, Kew
Botanischer Garten der Universitat Kiel	Royal Botanic Gardens, Victoria - Melbourne Gardens
Botanischer Garten der Universität Osnabruck	Royal Horticultural Society's Garden, Harlow Carr
Botanischer Garten der Universität Ulm	Royal Horticultural Society's Garden, Hyde Hall
Botanischer Garten Frankfurt am Main	Royal Horticultural Society's Garden, Rosemoor
Brooklyn Botanic Garden	Royal Horticultural Society's Garden, Wisley
Burrendong Botanic Garden & Arboretum	Royal Roads University Botanical Gardens
Cambridge University Botanic Garden	Royal Tasmanian Botanical Gardens
Conservatoire Botanique National du Brest	Royal Veterinary and Agricultural University Arboretum
Conservatoire et Jardin botaniques de la Ville de Genève	San Francisco Botanical Garden
Dawyck Botanic Garden	Sentier de Decouverte
Dendrological garden of the Silva Tarouca Research Institute for Landscape	Sheffield Botanical Gardens
and Ornamental Gardening	St. Andrews Botanic Garden
Denver Botanic Gardens	Stavanger Botanic Garden
Eden Project, The	Tasmanian Arboretum Inc
EEB Biodiversity Education and Research Greenhouses	Tatton Garden Society/Quinta Arboretum
Elisabeth C. Miller Botanical Garden	The Australian Botanic Garden, Mount Annan
Finnish Museum of Natural History / Helsinki University Botanic Garden	The Sir Harold Hillier Gardens
Forstbotanischer Garten der Technischen Universitaet Dresden	The Tree Register of the British Isles
Forstbotanischer Garten und Arboretum	Timaru Botanic Garden
Fundacion Jardín Botánico Nacional Viña del Mar	Tregothnan Estate
Ghent University Botanic Garden	University of British Columbia Botanical Garden
Glasgow Botanic Gardens	University of California Botanical Garden at Berkeley
Gothenburg Botanical Garden	University of Dundee Botanic Garden
High Beeches Gardens Conservation Trust	University of Melbourne Grounds and Gardens
Hof ter Saksen Arboretum	University of Washington Botanic Gardens
Hortus Botanicus Amsterdam	Utrecht Úniversity Botanic Gardens
Hortus Botanicus Reykjavikensis	VanDusen Botanical Garden
Hoyt Arboretum	Von Gimborn Arboretum
Jardi Botanic de Barcelona	Westonbirt, The National Arboretum

APPENDIX 3

IUCN Red List Categories and Criteria

EXTINCT (EX)

A taxon is Extinct when there is no reasonable doubt that the last individual has died. A taxon is presumed Extinct when exhaustive surveys in known and/or expected habitat, at appropriate times (diurnal, seasonal, annual), throughout its historic range have failed to record an individual. Surveys should be over a time-frame appropriate to the taxon's life cycle and life form.

EXTINCT IN THE WILD (EW)

A taxon is Extinct in the Wild when it is known only to survive in cultivation, in captivity or as a naturalized population (or populations) well outside the past range. A taxon is presumed Extinct in the Wild when exhaustive surveys in known and/or expected habitat, at appropriate times (diurnal, seasonal, annual), throughout its historic range have failed to record an individual. Surveys should be over a time-frame appropriate to the taxon's life cycle and life form.

CRITICALLY ENDANGERED (CR)

A taxon is Critically Endangered when the best available evidence indicates that it meets any of the criteria A to E for Critically Endangered (see Section V), and it is therefore considered to be facing an extremely high risk of extinction in the wild.

ENDANGERED (EN)

A taxon is Endangered when the best available evidence indicates that it meets any of the criteria A to E for Endangered (see Section V), and it is therefore considered to be facing a very high risk of extinction in the wild.

VULNERABLE (VU)

A taxon is Vulnerable when the best available evidence indicates that it meets any of the criteria A to E for Vulnerable (see Section V), and it is therefore considered to be facing a high risk of extinction in the wild.

NEAR THREATENED (NT)

A taxon is Near Threatened when it has been evaluated against the criteria but does not qualify for Critically Endangered, Endangered or Vulnerable now, but is close to qualifying for or is likely to qualify for a threatened category in the near future.

LEAST CONCERN (LC)

A taxon is Least Concern when it has been evaluated against the criteria and does not qualify for Critically Endangered, Endangered, Vulnerable or Near Threatened. Widespread and abundant taxa are included in this category.

DATA DEFICIENT (DD)

A taxon is Data Deficient when there is inadequate information to make a direct, or indirect, assessment of its risk of extinction based on its distribution and/or population status. A taxon in this category may be well studied, and its biology well known, but appropriate data on abundance and/or distribution are lacking. Data Deficient is therefore not a category of threat. Listing of taxa in this category indicates that more information is required and acknowledges the possibility that future research will show that threatened classification is appropriate. It is important to make positive use of whatever data are available. In many cases great care should be exercised in choosing between DD and a threatened status. If the range of a taxon is suspected to be relatively circumscribed, and a considerable period of time has elapsed since the last record of the taxon, threatened status may well be justified.

NOT EVALUATED (NE)

A taxon is Not Evaluated when it is has not yet been evaluated against the criteria.

THE CRITERIA FOR CRITICALLY ENDANGERED, ENDANGERED AND VULNERABLE

CRITICALLY ENDANGERED (CR)

A taxon is Critically Endangered when the best available evidence indicates that it meets any of the following criteria (A to E), and it is therefore considered to be facing an extremely high risk of extinction in the wild:

- A. Reduction in population size based on any of the following:
 - An observed, estimated, inferred or suspected population size reduction of ≥90% over the last 10 years or three generations, whichever is the longer, where the causes of the reduction are clearly reversible AND understood AND ceased, based on (and specifying) any of the following:
 - (a) direct observation
 - (b) an index of abundance appropriate to the taxon
 - (c) a decline in area of occupancy, extent of occurrence and/or quality of habitat
 - (d) actual or potential levels of exploitation
 - (e) the effects of introduced taxa, hybridization, pathogens, pollutants, competitors or parasites.
 - 2 An observed, estimated, inferred or suspected population size reduction of ≥80% over the last 10 years or three generations, whichever is the longer, where the reduction or its causes may

not have ceased OR may not be understood OR may not be reversible, based on (and specifying) any of (a) to (e) under A1.

- 3. A population size reduction of ≥80%, projected or suspected to be met within the next 10 years or three generations, whichever is the longer (up to a maximum of 100 years), based on (and specifying) any of (b) to (e) under A1.
- 4. An observed, estimated, inferred, projected or suspected population size reduction of ≥80% over any 10 year or three generation period, whichever is longer (up to a maximum of 100 years in the future), where the time period must include both the past and the future, and where the reduction or its causes may not have ceased OR may not be understood OR may not be reversible, based on (and specifying) any of (a) to (e) under A1.
- B. Geographic range in the form of either B1 (extent of occurrence) OR B2 (area of occupancy) OR both:
 - 1. Extent of occurrence estimated to be less than 100 km², and estimates indicating at least two of a-c:
 - Severely fragmented or known to exist at only a single location.
 - b. Continuing decline, observed, inferred or projected, in any of the following:
 - (i) extent of occurrence
 - (ii) area of occupancy
 - (iii) area, extent and/or quality of habitat
 - (iv) number of locations or subpopulations
 - (v) number of mature individuals.
 - c. Extreme fluctuations in any of the following:
 - (i) extent of occurrence
 - (ii) area of occupancy
 - (iii) number of locations or subpopulations
 - (iv) number of mature individuals.
 - 2. Area of occupancy estimated to be less than 10 km², and estimates indicating at least two of a-c:
 - Severely fragmented or known to exist at only a single location.
 - b. Continuing decline, observed, inferred or projected, in any of the following:
 - (i) extent of occurrence
 - (ii) area of occupancy
 - (iii) area, extent and/or quality of habitat
 - (iv) number of locations or subpopulations
 - (v) number of mature individuals.

- c. Extreme fluctuations in any of the following:
 - (i) extent of occurrence
 - (ii) area of occupancy
 - (iii) number of locations or subpopulations
 - (iv) number of mature individuals.
- C. Population size estimated to number fewer than 250 mature individuals and either:
 - 1. An estimated continuing decline of at least 25% within three years or one generation, whichever is longer, (up to a maximum of 100 years in the future) OR
 - 2. A continuing decline, observed, projected, or inferred, in numbers of mature individuals AND at least one of the following (a-b):
 - (a) Population structure in the form of one of the following:
 - (i) no subpopulation estimated to contain more than 50 mature individuals, OR
 - (ii) at least 90% of mature individuals in one subpopulation.
 - (b) Extreme fluctuations in number of mature individuals.
- D. Population size estimated to number fewer than 50 mature individuals.
- E. Quantitative analysis showing the probability of extinction in the wild is at least 50% within 10 years or three generations, whichever is the longer (up to a maximum of 100 years).

ENDANGERED (EN)

A taxon is Endangered when the best available evidence indicates that it meets any of the following criteria (A to E), and it is therefore considered to be facing a very high risk of extinction in the wild:

A. Reduction in population size based on any of the following:

- An observed, estimated, inferred or suspected population size reduction of ≥70% over the last 10 years or three generations, whichever is the longer, where the causes of the reduction are clearly reversible AND understood AND ceased, based on (and specifying) any of the following:
 - (a) direct observation
 - (b) an index of abundance appropriate to the taxon
 - (c) a decline in area of occupancy, extent of occurrence and/or quality of habitat
 - (d) actual or potential levels of exploitation
 - (e) the effects of introduced taxa, hybridization, pathogens, pollutants, competitors or parasites.

- 2. An observed, estimated, inferred or suspected population size reduction of ≥50% over the last 10 years or three generations, whichever is the longer, where the reduction or its causes may not have ceased OR may not be understood OR may not be reversible, based on (and specifying) any of (a) to (e) under A1.
- 3. A population size reduction of ≥50%, projected or suspected to be met within the next 10 years or three generations, whichever is the longer (up to a maximum of 100 years), based on (and specifying) any of (b) to (e) under A1.
- 4. An observed, estimated, inferred, projected or suspected population size reduction of ≥50% over any 10 year or three generation period, whichever is longer (up to a maximum of 100 years in the future), where the time period must include both the past and the future, AND where the reduction or its causes may not have ceased OR may not be understood OR may not be reversible, based on (and specifying) any of (a) to (e) under A1.
- B. Geographic range in the form of either B1 (extent of occurrence) OR B2 (area of occupancy) OR both:
 - 1. Extent of occurrence estimated to be less than 5000 km², and estimates indicating at least two of a-c:
 - Severely fragmented or known to exist at no more than five locations.
 - b. Continuing decline, observed, inferred or projected, in any of the following:
 - (i) extent of occurrence
 - (ii) area of occupancy
 - (iii) area, extent and/or quality of habitat
 - (iv) number of locations or subpopulations
 - (v) number of mature individuals.
 - c. Extreme fluctuations in any of the following:
 - (i) extent of occurrence
 - (ii) area of occupancy
 - (iii) number of locations or subpopulations
 - (iv) number of mature individuals.
 - 2. Area of occupancy estimated to be less than 500 km², and estimates indicating at least two of a-c:
 - Severely fragmented or known to exist at no more than five locations.
 - Continuing decline, observed, inferred or projected, in any of the following:
 - (i) extent of occurrence

- (ii) area of occupancy
- (iii) area, extent and/or quality of habitat
- (iv) number of locations or subpopulations
- (v) number of mature individuals.
- c. Extreme fluctuations in any of the following:
 - (i) extent of occurrence
 - (ii) area of occupancy
 - (iii) number of locations or subpopulations
 - (iv) number of mature individuals.
- C. Population size estimated to number fewer than 2500 mature individuals and either:
 - An estimated continuing decline of at least 20% within five years or two generations, whichever is longer, (up to a maximum of 100 years in the future) OR
 - 2. A continuing decline, observed, projected, or inferred, in numbers of mature individuals AND at least one of the following (a-b):
 - (a) Population structure in the form of one of the following:
 - (i) no subpopulation estimated to contain more than 250 mature individuals, OR
 - (ii) at least 95% of mature individuals in one subpopulation.
 - (b) Extreme fluctuations in number of mature individuals.
- D. Population size estimated to number fewer than 250 mature individuals.
- E. Quantitative analysis showing the probability of extinction in the wild is at least 20% within 20 years or five generations, whichever is the longer (up to a maximum of 100 years).

VULNERABLE (VU)

A taxon is Vulnerable when the best available evidence indicates that it meets any of the following criteria (A to E), and it is therefore considered to be facing a high risk of extinction in the wild:

- A. Reduction in population size based on any of the following:
 - An observed, estimated, inferred or suspected population size reduction of ≥50% over the last 10 years or three generations, whichever is the longer, where the causes of the reduction are: clearly reversible AND understood AND ceased, based on (and specifying) any of the following:
 - (a) direct observation
 - (b) an index of abundance appropriate to the taxon
 - (c) a decline in area of occupancy, extent of occurrence and/or quality of habitat

- (d) actual or potential levels of exploitation
- (e) the effects of introduced taxa, hybridization, pathogens, pollutants, competitors or parasites.
- 2. An observed, estimated, inferred or suspected population size reduction of ≥30% over the last 10 years or three generations, whichever is the longer, where the reduction or its causes may not have ceased OR may not be understood OR may not be reversible, based on (and specifying) any of (a) to (e) under A1.
- 3. A population size reduction of ≥30%, projected or suspected to be met within the next 10 years or three generations, whichever is the longer (up to a maximum of 100 years), based on (and specifying) any of (b) to (e) under A1.
- 4. An observed, estimated, inferred, projected or suspected population size reduction of ≥30% over any 10 year or three generation period, whichever is longer (up to a maximum of 100 years in the future), where the time period must include both the past and the future, AND where the reduction or its causes may not have ceased OR may not be understood OR may not be reversible, based on (and specifying) any of (a) to (e) under A1.
- B. Geographic range in the form of either B1 (extent of occurrence) OR B2 (area of occupancy) OR both:
 - Extent of occurrence estimated to be less than 20,000 km², and estimates indicating at least two of a-c:
 - a. Severely fragmented or known to exist at no more than 10 locations.
 - b. Continuing decline, observed, inferred or projected, in any of the following:
 - (i) extent of occurrence
 - (ii) area of occupancy
 - (iii) area, extent and/or quality of habitat
 - (iv) number of locations or subpopulations
 - (v) number of mature individuals.
 - c. Extreme fluctuations in any of the following:
 - (i) extent of occurrence
 - (ii) area of occupancy
 - (iii) number of locations or subpopulations
 - (iv) number of mature individuals.
 - 2. Area of occupancy estimated to be less than 2000 km², and estimates indicating at least two of a-c:
 - Severely fragmented or known to exist at no more than 10 locations.

- b. Continuing decline, observed, inferred or projected, in any of the following:
 - (i) extent of occurrence
 - (ii) area of occupancy
 - (iii) area, extent and/or quality of habitat
 - (iv) number of locations or subpopulations
 - (v) number of mature individuals.
- c. Extreme fluctuations in any of the following:
 - (i) extent of occurrence
 - (ii) area of occupancy
 - (iii) number of locations or subpopulations
 - (iv) number of mature individuals.
- C. Population size estimated to number fewer than 10,000 mature individuals and either:
 - An estimated continuing decline of at least 10% within 10 years or three generations, whichever is longer, (up to a maximum of 100 years in the future) OR
 - 2. A continuing decline, observed, projected, or inferred, in numbers of mature individuals AND at least one of the following (a-b):
 - (a) Population structure in the form of one of the following:
 - (i) no subpopulation estimated to contain more than 1000 mature individuals, OR
 - (ii) all mature individuals are in one subpopulation.
 - (b) Extreme fluctuations in number of mature individuals.
- D. Population very small or restricted in the form of either of the following:
 - Population size estimated to number fewer than 1000 mature individuals.
 - 2. Population with a very restricted area of occupancy (typically less than 20 km²) or number of locations (typically five or fewer) such that it is prone to the effects of human activities or stochastic events within a very short time period in an uncertain future, and is thus capable of becoming Critically Endangered or even Extinct in a very short time period.
- E. Quantitative analysis showing the probability of extinction in the wild is at least 10% within 100 years.

Source: IUCN (2012)



The Red List of Nothofagus

For further information please contact:

BGCI

Descanso House 199 Kew Road, Richmond Surrey, TW9 3BW United Kingdom

Tel: +44 (0)20 8332 5953 Fax: +44 (0)20 8332 5956 E-mail: info@bgci.org Web: www.bgci.org

www.globaltrees.org

www.globaltreeassessment.org/