

# **Vegetation and Fungi Survey Report**

# Marys Peak Bonneville Power Administration Communications Site Project: West Point Spur Component

April 11, 2019

Prepared by: United State Department of Agriculture, Forest Service Region 6 Restoration Services Team

**Prepared for: Bonneville Power Administration** 

# **CONTENTS**

Introduction	4
Project Location	5
Description of Alternatives that Include West Point Spur	7
West Point Spur Site Climate, Soils, and Vegetation	7
Vegetation Survey Area	8
Background Research	10
Special-status Vascular Plant Species	10
Special Status Non-Vascular Plant and Fungal Species	11
Noxious Weeds	12
Plant communities	13
Field Survey Methodology	13
Vascular Plant Survey Methodology	13
Non-Vascular Vegetation Survey Methodology	14
Field Documentation	15
Special-status Plant Species	16
Noxious Weeds	16
Plant Communities	16
Botanists Resumes	17
Field Survey Results	18
Plant Species Observed	18
Target Special-status Species Present	18
Vascular Plants	18
Non-vascular Plants and Fungi	18
Target Noxious Weed Species Present	21
Description of Habitat Types/Plant Communities	23
Forest	24
Meadow	26
Project Land Uses	28
Potential Impacts from Project Implementation	28
Removal of Native Vegetation and Seedbank, Soil compaction/Topsoil Removal, Erosion	29
Introduction or Spread of non-native and noxious weeds	29
Effects of Increased trampling of Plants and Effects of Disturbance on Meadow Habitat	30

Tree Removal	30
Impacts Specific to Non-vascular Species	31
Best Management Practices	35
Construction-related BMPs:	35
Revegetation-related BMPs:	36
Weed-related BMPs:	36
Non-vascular Plant and Fungi Related BMP's:	37
Additional BMPs Recommended by RST:	37
Construction-related BMPs:	37
Revegetation-related BMPs:	38
Weed-related BMPs:	38
Control of Noxious Weeds	38
References	40
Attachment 1 - U.S. Fish and Wildlife Service List	44
Attachment 2 - Known and Suspected Occurrences of Special-Status Vascular and Non-vascular Plant Species and Fungi	52
Attachment 3 - ORBIC List of Vascular and Non-Vascular Plant Species and Fungi that Occur in Benton County, Oregon	56
Attachment 4 - Vascular and Non-vascular Plant Species and Fungi on the SNF and Salem District BLM Sensitive Plant Lists	68
Attachment 5 - Target Survey Special-Status Species List	80
Attachment 6 - Target Noxious Weed Species	83
Attachment 7 - 2018 Vascular Plants Observed	85
Attachment 8 - Field Data Forms	89
Attachment 9 Resumes	97
Attachment 10 - 2018 Non-vascular Plants and Fungi Observed	103

# INTRODUCTION

The Bonneville Power Administration (BPA) needs to maintain and upgrade the existing BPA communications site located at Marys Peak, approximately 15 miles southwest of Corvallis, in Benton County, Oregon. Some communications equipment at the site is outdated and unstable and needs to be replaced. The site needs a more reliable back-up power source due to potential power outages. These proposed actions are part of the Marys Peak BPA Communications Site Project (Project).

The Project has four action Alternatives in addition to the No Action Alternative. Each Alternative has two geographic components. An unobstructed microwave beam path is needed between two communications sites in two different locations in order for voice and other data to be transmitted in either direction between them.

BPA contracted with the US Forest Service Region 6 Restoration Services Team (RST) to provide vegetation services for the Project. During 2017, only the Project area associated with the Marys Peak component of Alternative 2 and Alternative 3 were developed enough to define a vegetation survey area. RST performed field surveys and documented vegetation within the Marys Peak vegetation survey area in support of the environmental review of the Project. The results of that survey are the subject of a previous report (USFS, 2017). Table 1 lists all Alternatives and the vegetation survey activities that have been completed or are planned.

Table 1. Vegetation Surveys for Components of Marys Peak BPA Communications Site Project Alternatives

Alternative #	Alternative Name	Vegetation Survey Activities Completed in 2018 by Alternative	Vegetation Survey Activities Completed in 2017 by Alternative	Components where Vegetation surveys are not needed by Alternative
1	No Action (the communications sites would not be maintained or upgraded)	None, no survey needed since no actions are proposed	None, no survey needed since no actions are proposed	Marys Peak existing communication site and BPA Prospect Hill site
2	Marys Peak at existing BPA site – BPA Albany Substation	None	Marys Peak existing communication site	BPA Albany Substation*
3	Marys Peak Co-locate with USFS – BPA Albany Substation	None	Marys Peak existing communication site	BPA Albany Substation*
4	West Point Spur Co- locate at existing Consumer's Power,	West Point Spur existing CPI site	None	BPA Prospect Hill site*

	Inc. (CPI) Site – BPA			
	Prospect Hill site			
5	West Point Spur proposed new BPA communications site	West Point Spur new BPA communications	None	BPA Prospect Hill site*
	– BPA Prospect Hill	site		
	site			

<sup>\*</sup> The proposed actions at these sites would all be contained within the communications sites' existing chain link fences and in the graveled communications yard where vegetation is lacking

This report documents existing vegetation resource conditions in the West Point Spur component of the Project and analyzes potential environmental impacts of the Project on plant communities and special-status plant species, including Siuslaw National Forest and Benton County Sensitive and strategic plant species and their habitats, and noxious weeds. This report also includes recommendations for measures (in addition to Project best management practices [BMPs]) to avoid, minimize, or mitigate for potential impacts to vegetation.

Objectives for the Project vegetation surveys addressed in this report are to:

- Document, map, and assess the condition of the various plant communities
- Survey for and document special-status plant species occurrences and habitat
- Survey for and document noxious weed species
- Describe plant communities and assess their ecological condition

# **Project Location**

The West Point Spur site is located on property owned by the city of Corvallis, Oregon; located approximately 16 miles southwest of Corvallis, in Benton County, Oregon off of Oregon Highway 34 (Figure 1). The West Point Spur site is located approximately 1 mile west of the Marys Peak summit, and is part of the larger Marys Peak mountain complex.

The West Point Spur site includes the existing Consumer's Power, Inc. (CPI) Site (Alternative 4) and a proposed new BPA site with its associated unpaved spur access road (Alternative 5). Forest Service Road 3010-1122 (FS Road 3010-112) is the access road leading to both alternatives at the West Point Spur site, from Marys Peak Road.

Although most of the West Point Spur site is situated on land owned by the City of Corvallis, a portion of the access road (FS Road 3010-112) passes through land managed by the United States Department of Agriculture, Forest Service (USFS), Central Coast Ranger District of the Siuslaw National Forest (Siuslaw NF). About half (roughly 1,050 feet [0.2 mile] of the 2,000 foot long road [0.38 mile]) is also located within the Marys Peak Scenic Botanical Area, which is managed by the USFS under the terms of the Siuslaw National Forest Land and Resource Management Plan (USDA 1990) as amended by the Northwest Forest Plan (USDA USDI 1994). Accordingly, BPA is currently coordinating with the Siuslaw NF concerning this Project.

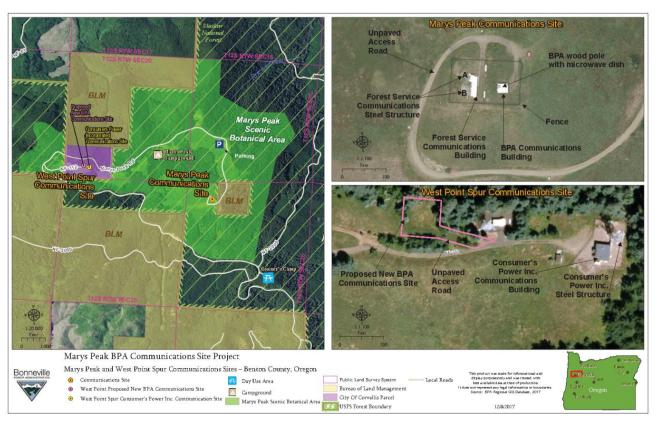


Figure 1. Vicinity map of proposed Marys Peak BPA Communications site and alternative West Point Spur site Project areas (figure courtesy of Bonneville Power Administration).

# DESCRIPTION OF ALTERNATIVES THAT INCLUDE WEST POINT SPUR

The West Point Spur site (one component of Alternatives 4 and 5) that was surveyed in June 2018 includes the existing CPI site and the new BPA site, including an unpaved access road. The West Point Spur site is accessed via FS Road 3010-112, which is approximately 0.38 mile long and dead ends at the CPI communications site; this road was also surveyed. The CPI site is within a chain link fence and includes the CPI building and a steel-lattice structure.

Under Alternative 4, vegetation could be impacted from the following activities proposed at the CPI site due to area disturbance and removal of plants and their habitat:

- Staging and stock piling equipment, materials and vehicles within the CPI facility's fence, if
  possible. However, additional staging areas outside of the fence in meadow habitat could be
  required and will be determined upon further design
- Improving the existing unpaved access road (FS Road 3010-112) leading from Marys Peak Road to CPI's communications facility, as needed for construction access
- Repairing CPI's existing chain link fence and gate, as needed
- Removing up to 20 trees located on the northeast side of the CPI site for a new beam path

Under Alternative 5, vegetation could be impacted from the following activities proposed at the new BPA site due to area disturbance and removal of plants and their habitat:

- Staging and stock piling equipment, materials and vehicles near the new BPA communications site, which could occur in adjacent meadow habitat
- Reconstructing and improving the existing unpaved access roads (the spur road leading to Alternative 5's site and FS Road 3010-112)
- Preparing the site for construction, including excavating to a depth of up to 6 feet (approx. 2,300 cubic yards of soil), grading and filling to create a level construction site for the new facility.
- Constructing of a new BPA-owned communications building (about 20 ft. by 36 ft.)
- Constructing a new 100-foot tall steel-lattice structure
- Installing electrical service to the building via trenching or directional boring
- Installing at least one 2,000 gallon propane tank and supply lines
- Installing a chain link fence and gate around the new communications facility
- Removal of up to 65 trees on the NE side of the facility for a new beam path

### West Point Spur Site Climate, Soils, and Vegetation

The West Point Spur site has an elevation of approximately 3,600 feet. The climate is driven by elevation and proximity to the Pacific Ocean. The majority of the annual precipitation at the communications site occurs in the winter months and sharply declines during the summer months. The ten-year precipitation average was just over 129 inches for October through April and 13 inches for May through September (2008 through 2017, data from PRISM Climate Group).

The soil types at West Point Spur vary depending on aspect but are mostly loamy colluvium and residuum derived basalt. All soils types present are well drained (USDA Natural Resources Conservation Service, Web Soil Survey).

The West Point Spur site is a spur off of the greater Marys Peak mountain feature. Marys Peak as a whole features forest and grassland habitat types. The forests on Marys Peak, including West Point Spur, are dominated by noble fir at higher elevations, and by Douglas fir (*Pseudostuga menziesii*) and

western hemlock (*Tsuga heterophylla*) at lower elevations. Western hemlock is mostly found at lower elevations on the wetter north and west slopes. The meadow at the summit of Marys Peak is a 130 acre grass bald. While no grass balds of this size occur at West Point Spur, some of the species found in the Marys Peak meadow are present in the open areas of West Point Spur. This species suite includes dense grasses and a diverse assemblage of forbs including lilies, yarrow, violets, ferns, and other perennials.

Marys Peak is the highest point of the Coastal Ranges Province (Franklin and Dyrness, 1988). This Province extends from Oregon at the middle fork of the Coquille River northward into southwestern Washington covering the Willapa Hills. Geologic history of the area begins in the early Eocene Epoch with the deposition of basalt "pillows". Further into the Eocene, the Tyee formation was deposited in marine conditions, making up much of the southern coastal range. Marys Peak was capped by igneous intrusions during the Oligocene (Franklin and Dyrness 1973).

# **Vegetation Survey Area**

The 2018 vegetation survey area is approximately 6 acres in size and includes areas where direct impacts and potential indirect impacts to vegetation could occur from Project activities (Figure 2). Direct impacts would occur in construction work areas from activities such as: removal, crushing, and cutting of vegetation, and soil removal. Indirect impacts could occur in areas adjacent to construction from erosion and sedimentation, and from the introduction of weed species.



Figure 2. Boundary (in red) of the vegetation survey area for the West Point Spur site of the Marys Peak BPA Communications Site Project.

The vegetation survey area includes six focal areas, as seen in Figure 3:

- CPI fenced communications site (which was not entered, but assessed from outside the fence) plus a 50 foot buffer around the outside perimeter of the fence (purple polygon), located on City of Corvallis fee-owned land, 0.55 acres
- Access road, FS Road 3010-112, leading from Marys Peak Road to the CPI site plus a 50 foot wide buffer centered on the access road (25 feet on either side of the road centerline), (yellow polygon), located on both USFS-administered land and City of Corvallis fee-owned land, 2.22 acres
- New BPA site and associated spur access road plus a 50 foot wide buffer (royal blue polygon), located on City of Corvallis fee-owned land, 0.54 acre
- Two mixed forest areas located northeast of each of the communications sites, no survey buffer needed, located on City of Corvallis fee-owned land, [1.50 acre (dark orange polygon) and 0.90 acre (light orange polygon)]
- Two material/equipment staging and vehicle parking areas (neon green polygon), no survey buffer needed, located on City of Corvallis fee-owned land, 0.39 acre and 0.18 acre
- Two areas that could be traversed during project activities, located on City of Corvallis feeowned land, [0.12 acre (red polygon) and 0.06 acre (maroon polygon)]

**Purple polygon** = CPI fenced communications site plus a 50 foot buffer (Alternative 4)

**Yellow polygon** = Access road, FS Road 3010-112 (Alternatives 4 and 5)

Royal blue polygon = New BPA site and associated spur access road with 50 foot buffer (Alternative 5)

**Dark and light orange polygons** = Two mixed forest areas for potential beam paths, (Light orange - Alternative 4; dark orange - Alternative 5)

Green and neon green polygons = Two material/equipment staging and vehicle parking areas (Alternatives 4 and 5)

Red and maroon polygons = Two areas that could be traversed (Red - Alternative 4; maroon – Alternatives 4 and 5)



Figure 3. Six focal areas of the survey area for the West Point Spur components of the Marys Peak BPA Communications Site Project.

# **BACKGROUND RESEARCH**

Prior to conducting the vegetation surveys, RST performed background research and then created a Vegetation Survey Plan for the Project. The Survey Plan included information on all of the special-status species that were surveyed for (target special-status species list) and the research methods that were used to develop that list. The Survey Plan was reviewed by BPA, USFS, and the BLM. This section includes information from the Survey Plan.

# **Special-status Vascular Plant Species**

For the purposes of this survey, special-status plant species are defined as those plant species that are tracked as rare plant species by the Oregon Biodiversity Information Center (ORBIC 2018), those species managed as special staus by the Siuslaw National Foreset (SNF) and Central Coast Ranger District of the Bureau of Land Management (BLM) Salem District that have the potential to occur in the Project area. ORBIC's rare plant species database is comprehensive, and encompasses species from throughout Oregon.

The target special-status species list for this Project's vegetation Survey Plan was compiled based on information from ORBIC, as well as the U.S. Fish and Wildlife Service (USFWS), the USFS Central Coast Ranger District, the BLM, Salem District, and the available body of literature.

The U.S. Fish and Wildlife Service (2016) provided BPA a list of federally listed, proposed, and candidate species for Benton County (Attachment 1). Bradshaw's desert-parsley (*Lomatium bradshawii*), golden paintbrush (*Castilleja levisecta*), Kincaid's lupine (*Lupinus oreganus*), Nelson's checker-mallow (*Sidalcea nelsoniana*), water howellia (*Howellia aquatilis*), and Willamette daisy (*Erigeron decumbens*) are the only federally listed plant species identified by the U.S. Fish and Wildlife Service (2016) with the potential to occur in the Project area. There are no plant species that are proposed for federal listing or that are federal candidate species.

BPA also conducted a query of the ORBIC rare plant database in June 2018 to acquire a list of special-status plant species known to occur within 1 mile of the West Point Spur project area (Attachment 2). There were no threatened, endangered, nor designated critical habitat for botanical species within a 1 mile radius buffer of West Point Spur Project area (B. Hill, BPA Environmental Protection Specialist, pers. comm.).

The Rare, Threatened and Endangered species of Oregon, 2016 ORBIC document was then queried specifically for Benton County and this list of plants (Attachment 3) was added to the developing target species list for the City of Corvallis lands and FS Road 3010-112. The two queries (BPA rare plant database query and Benton County ORBIC Lists) resulted in 119 species occurrences, including 53 fungi, 15 lichen, 17 nonvascular plants and 34 vascular plants. Of the 119 species, 89 appeared on at least the SNF or the BLM Special Status lists (ISSSSP website 2014), while 30 appeared on neither of the two lists. The BLM list was included because BLM manages property less than one mile from the West Spur site, so plants from this list could be present at the site even though the site itself is not on BLM property.

As part of the early planning process for the Project, BPA obtained a copy of the SNF and BLM Sensitive plant species list (ISSSSP website 2014). The combined Sensitive plant species list for the SNF and BLM Salem District includes 297 species (Attachment 4). In an effort to elucidate the probability of species occurrence at the West Point Spur site, the species that appeared on the SNF and BLM Sensitive plant lists that weren't already on the ORBIC lists were then cross-referenced using the Consortium of Pacific

Northwest Herbaria in order to locate the specimen records nearest to the Project site. This online portal provides access to 16 herbaria from multiple institutions across Canada and the United States. These same species were then cross-referenced again using The Oregon Plant Atlas mapping tool of the Oregon Flora Project and against additional historical species lists (Unknown 1992; McEvoy et al. 2005; and Hays et al. 2012). Those species showing historic presence within one mile of the project area were then added to the potential special status survey list.

The vegetation survey area is limited in total acreage and diversity of habitats. Species whose distributions are restricted by substantive habitat requirements that are not supported within the Project area, such as aquatic, riparian, low elevation, coastal species, etc., were then removed from target special-status species list. Additionally, species for which historical observations had occurred at the limits of their historic range, and where the environment of that historic range has experienced significant alteration (i.e., development, ecological succession, prolonged land management changes, etc.) were also removed.

This process produced the list of 13 target special-status vascular plant species to be surveyed for during the Project's vegetation survey (Attachment 5).

### **Special Status Non-Vascular Plant and Fungal Species**

A 5-step process was used to develop a list of the non-vascular species additions to the target special-status species list for the Project. The Regional Forester's Sensitive Species List for the Siuslaw National Forest (FSM 2672.4), was used to develop the non-vascular Sensitive species contributions to the target survey special-status species list.

The 5-step assessment process consisted of 1) pre-field review of existing information; 2) a field reconnaissance if listed species or habitats were determined to be present and potentially affected by the proposed action; 3) an evaluation of project effects on species and habitats; 4) an analysis of the significance of the project's effects on local and entire populations of Sensitive species; 5) if needed (due to lack of information), a biological investigation was completed.

Through this process 20 non-vascular species were identified as having suitable habitat either present or assumed present within West Point Spur site's Project area. Of these, five had been previously included on the Known and Suspected Occurrences of Special-Status Vascular and Non-vascular Plant Species and Fungi list (Attachment 2), and 15 were new additions to the Known and Suspected Occurrences of Special-Status Vascular and Non-Vascular Plant Species and Fungi list. Therefore, the additional 15 non-vascular species (6 fungi, 5 mosses, and 4 lichens) were included on the target special-status species list (Attachment 5). Eleven of the fungi species included in Attachment 2 are designated as USFS Regional Forester's Sensitive species.

In addition, the Project follows direction for implementation of the January 2001 Record of Decision and Standards and Guidelines for Amendments to the Survey and Manage, Protection Buffer, and other Mitigation Measures Standards and Guidelines (USFS et al. 2001). It is based on the district court's remedy order issued on February 18, 2014 (Conservation Northwest v. Bonnie, W.WA No. C08-1067-JCC). A pre-field review (NRM TESP/Invasive 2017) summer of 2018 found no known occurrences within the Project area for Survey and Manage species. However, potential habitat was determined to be present for six Management Category A or C species that require pre-disturbance surveys. Management Category A species are considered rare, are managed at all known sites, and require pre-disturbance and strategic surveys. Management Category C species are considered uncommon and managed at high-

priority sites only. Category C species also require pre-disturbance surveys and strategic surveys. Therefore, these six species (Table 2) were added to the target survey special-status species list (Attachment 5).

Table 2. Non-vascular Survey and Manage species for which suitable habitat is present at the West Point Spur site.

Species	Group	Suitable Habitat	Management Category
Schistostega pennata	Bryophyte	Grows primarily on mineral soil in cave entrances or crevices and sheltered areas on the root mass of fallen trees. Found to be associated with silver fir, western hemlock, mountain hemlock, Sitka spruce, western red cedar, and lodgepole pine.	A
Tetraphis geniculata	Bryophyte	Found on large decaying logs in cool moist areas. Known to exist in stands of Sitka spruce, western hemlock, and Douglasfir.	А
Bridgeoporus nobilissimus	Fungi	On true fir (Abies spp.) trees, snags and stumps particularly noble fir (A. procera).	А
Hypogymnia duplicata	Lichen	Grows as an epiphyte on mountain hemlock, western hemlock, Pacific silver fir, and subalpine fir in old-growth forests of the western Cascades, Olympics, and Coast Range.  Primarily found between 1,100 – 5,450 feet elevation.	С
Lobaria linita var. tenuoir	Lichen	Lower boles of conifers and moss covered rocks in cool microsites. Only known coastal Oregon location near the summit of Mt. Hebo.	A
Pseudocyphellaria rainierensis	Lichen	Grows as an epiphyte in cool, humid, old-growth coniferous forests. Endemic to the Pacific Northwest and grows between 330-4,000 feet in elevation.	A

### **Noxious Weeds**

The Oregon Department of Agriculture Noxious Weed Lists include 132 species (Oregon Department of Agriculture 2017), 68 of which are included in the Benton County Noxious Weed Species list (Benton Soil and Water Conversation District 2017). Nearly all species on the Benton County noxious weeds list have the potential to occur at, or near, the Project area, including in the vicinity of the access road. The list of noxious weeds that were surveyed for (target noxious weed species list) includes all species on the

Benton County list except the following ten aquatic species: flowering rush (*Butomus umbellatus*), South American waterweed (*Egeria densa*), Hydrilla (*Hydrilla verticillata*), large-flower primrose (*Ludwigia grandiflora*), floating primrose (*Ludwigia hexapetala*), water primrose (*Luwigia peploides*), parrot feather (*Myriophyllum aquaticum*), Eurasian watermilfoil (*Myriphyllum spicatum*), yellow floating heart (*Nymphoides peltata*), and European water chestnut (*Trapa natans*). The target noxious weed species list is provided in Attachment 6.

### Plant communities

Aerial imagery was reviewed prior to initiating field surveys to assess general vegetation patterns and plant communities in the Project area. This information facilitated mapping the plant communities for ecological assessment purposes.

# FIELD SURVEY METHODOLOGY

# **Vascular Plant Survey Methodology**

The 2018 vascular plant survey was conducted between June 26<sup>th</sup> and June 29<sup>th</sup>, 2018, a time when many vascular plants in the survey area were flowering. The survey was conducted using the methodology described below.

Botanists walked along a series of closely-spaced meandering transects from west to east in the Project vegetation survey area (Figure 4), except for the area inside of the fenced CPI communications site.

Of the four vegetation survey areas identified in Figure 4, The survey area labeled CPI site includes one of the two mixed forest areas (0.9 acres) and both of the meadow staging areas (0.57 acres combined). The inside of the fenced CPI communications site was not accessed, but the area within the fence was visually surveyed from outside of the fence. The second vegetation survey area, labeled new BPA communications site includes the other 1.5 acre mixed forest area. All observed plants are designated "forest", "meadow", or "both" in the habitat column of Attachment 7 to distinguish which species are only found in the forest, meadow, or in both habitats. The access road, FS Road 3010-112, leading from Marys Peak Road to the CPI site, was split into two vegetation survey areas because the Forest Service portion of the road is part of Marys Peak Scenic Botanical Area, while the City of Corvallis's portion is not part of it. In summary, this created four distinct botanical survey areas within the larger vegetation survey area (Figure 4):

- (1) CPI Site (Alternatives 4 and 5)
- (2) New BPA Site (Alternative 5)
- (3) City of Corvallis Road (Alternatives 4 and 5)
- (4) FS Road (Alternatives 4 and 5)



Figure 4. Four survey areas for the West Point Spur component of the Marys Peak BPA Communications Site Project.

All observed plant species within the vegetation survey area were identified using botanical knowledge, field guides, and dichotomous keys. Species that could not be identified in the field were collected for later identification using herbarium and other botanical resources.

Target species occurrences in the survey area were recorded using: an Arc Geographical Information Systems Online (AGOL); a Series 6S iPhone with the Collector Application (Collector) installed; and a Garmin GLO Portable GPS/GLONASS Receiver for Mobile Devices (GLO) to boost the satellite signals for the iPhone. The published accuracy of this system is plus or minus five meters, although field experience in a variety of settings has consistently produced greater accuracy than with traditional handheld units. In addition a Trimble Juno SB field unit, which has an accuracy of 1-3 meters, was loaded with the spatial files in case of any type of failure in the other system.

# **Non-Vascular Vegetation Survey Methodology**

The 2018 non-vascular survey, which included non-vascular plants (byophytes), fungi and lichens, was performed on October 29, 2018 by Matthew Smith and Rolando Beorchia. The non-vascular vegetation survey was conducted by walking a series of closely-spaced meandering transects that traversed the variety of habitats present as well as an intuitive-controlled element whereby areas with slight differences in microsite or vegetation were explored. The surveys were intensive and habitats throughout the Project area were surveyed, leading to high survey coverage of the Project area. Habitats surveyed included rock, soil, soil crust, live tree boles and branches, litter, snags, and down wood.

The non-vascular survey was not designed to detect the 11 USFS Sensitive fungi species identified as having potential suitable habitat in the Project area (Attachment 2). Positive identification of fungi requires fruiting bodies (mushrooms) that may not reliably appear each year, or if they successfully fruit each year, the fruiting bodies can sometimes be below-ground, as is the case of truffle species. Therefore, a one-time survey cannot reliably determine species presence or absence for fungi that fruit above-ground, and searching for underground fruiting species would involve extensive, undesirable soil disturbance by removing soil, duff, and litter by raking the ground. These fungi species are therefore considered to be non-detectable by the RST survey efforts, and presence was assumed if there was a documented site, or if suitable habitat was found in the Project area. Preliminary analysis determined that suitable habitat was confirmed to be present in the West Point Spur Project area for all 11 USFS Sensitive fungi species. Therefore, they have been included in the target survey special-status species list (Attachment 5), as well as in the Field Survey Results section below.

The vast majority of the non-vascular species for which surveys were conducted require an affiliation with coniferous trees. The exceptions to this are *Haplomitrium hookerii*, *Andreaea schofieldiana*, *Bryum calabryoides*, *Encalypta brevicollis*, *Racomitrium ryszardii*, and *Grimmia anomala*. Suitable habitat for *Haplomitrium hookerii* is sandy outwash areas adjacent to coastal streams. Suitable habitat for the remaining five species not affiliated with coniferous trees includes grassy, rocky, or moist shaded rocky habitats, such as potentially along the road, within the fenced area, and on moist rocks found on north facing aspects within the forested area. As such, the remaining are assumed to be present, even though not observed in the field, due to the presence of suitable habitat of grassy, rocky, and moist shaded rocky areas.

# **Field Documentation**

Mapping of target special-status species, target noxious weed species, and vegetation communities observed during the vegetation surveys was recorded in paper and electronic format (Attachment 8).

The noxious weed species survey was conducted simultaneously with the special-status species survey, and covered the same vegetation survey area. Temporary flagging was used in the delineation of target noxious weed species plant populations. Surveyors placed flagging tape to demarcate the perimeter of populations with large or complex distributions, adjusting as needed during the survey process. Once satisfied that a population was accurately delineated the surveyor retraced their steps, capturing the population distribution with GPS, and removing the flagging as they progressed.

Spatial data were collected utilizing the Geographic Coordinate System (GCS) WGS\_1984 and referencing the datum (D) of WGS\_1984. Populations of noxious weeds were mapped independently if they were separated by a distance of approximately 50 feet or greater.

Photographic documentation of target species occurrences and plant communities within the survey area are provided in this Vegetation Survey Report in the Field Survey Results section. No special status target species were observed during the survey, so there is no photo-documentation for these species. One close up and one wide-framed habitat photograph of an exemplar for each target noxious weed species observed within the Project area is provided in the section labeled "Target Noxious Weed Species Present" in the Field Survey Results. Each plant community encountered was photographically documented at an appropriate angle to communicate the greatest information about that community or

habitat. These photograghs are found in the "Description of Habitat Types/Plant Communities" in the Field Survey Results.

# Special-status Plant Species

Special-status plant species observed during the vegetation survey were to be documented, their location recorded with a GPS unit and then mapped in Arc GIS. Abundance, habitat, and other conservation-related information were intended to be collected for each special-status plant species encountered during the survey. Information collected for each occurrence would have been used to complete an element occurrence form data sheet. However, documentation was not needed because no special-status plant species were observed in the field.

### **Noxious Weeds**

The noxious weed species survey was conducted simultaneously with the special-status species survey, and covered the same vegetation survey area. The locations of noxious weed populations encountered during the survey were recorded with GPS and mapped. Information regarding the abundance and extent of the noxious weed species was collected. Representative photographs were taken of each noxious weed species encountered during the survey. In addition, all noxious weed species were vouchered with a plant collection.

### Plant Communities

The vegetation survey efforts mapped, characterized, and assessed the ecological condition of plant communities within the West Point Spur site's area. Dominant species in each stratum (tree, shrub, grass, and forb) within each community type was recorded. Ecological condition of each mapped plant community was characterized as low, moderate, or high quality based on community composition, structure, seral status, and disturbance level attributes. Ecological condition assessments were based on the surveyor's best professional judgment to estimate the difference in vegetation attributes observed, versus those of the likely potential natural community (late seral condition) for the area. The following criteria were applied:

- "High" ecological condition was used for areas having late seral plant composition and structure, minimal disturbance, and <5% estimated cover introduced (non-native) species.
- "Moderate" ecological condition was used for areas having incomplete or skewed plant community structure and composition, most likely due to disturbance factors. Introduced species may be well represented, with up to approximately 25% cover.
- "Low" ecological condition was used for communities with substantially altered plant composition and structure. These are areas dominated by weed and/or "increaser" species with greater than 25% cover, and/or have relatively sparse vegetation with high bare ground cover and ample evidence of past disturbance.

### **Botanists Resumes**

The botanists that conducted and documented the vegetation survey are Lynda Moore, Kathleen Sale, and Matthew Smith. Project field support was provided by Sean Perks and Rolando Beorchia. Lynda Moore's, Kathleen Sale's and Sean Perks's resumes are included as Attachment 9 to this report.

# FIELD SURVEY RESULTS

# **Plant Species Observed**

The lists of all vascular plant species and the non-vascular species [non-vascular plants (bryophytes), fungi and lichens] observed during the 2018 field surveys are provided in Attachment 7, and 10 respectively.

# **Target Special-status Species Present**

Vascular Plants

No target special-status vascular plant species (which included federally listed plants) were observed during 2018 Project vegetation surveys.

The Federally listed vascular plants that were surveyed for included: Bradshaw's desert-parsley (Lomatium bradshawii), golden paintbrush (Castilleja levisecta), Kincaid's lupine, (Lupinus oreganus), Nelson's checker-mallow (Sidalcea nelsoniana), and Willamette daisy (Erigeron decumbens). Water howelia (Howellia aquatilis), which was on the federally listed plant species list provided by the U.S. Fish and Wildlife Service, was not included in the targeted special-status survey list as the West Spur site lacked any wetlands.

Bradshaw's desert-parsley, golden paintbrush, Willamette daisy and Nelson's checker mallow all lacked either habitat or did not grow at the elevational range for the area that was surveyed. Kincaid's lupine was the only federally listed species which had habitat at the site. This potential habitat was in the ecotones between the forest and meadow areas.

Non-vascular Plants and Fungi

The 2018 non-vascular survey, which included non-vascular plants (bryophytes), fungi and lichen, found suitable habitat within the conifer stands for the 11 Sensitive fungi identified in the pre-field research (Table 3, Attachments 2 and 5). Because suitable habitat was present, it was assumed that all 11 Sensitive fungi could occur within the forested portion of the Project area, despite no observations made in the field. No threatened, endangered, or sensitive species were detected during the non-vascular survey.

Table 3. Eleven USFS Sensitive species of fungi for which suitable habitat was observed in the Project area, and should be assumed present.

Species	Status	Suitable Habitat
Bridgeoporus nobilissimus	ORBIC List 1 G3, S3	On true fir (Abies spp.) trees, snags and stumps particularly noble fir (A. procera)
Chamonixia caespitosa	ORBIC List 2 G5, S1	Mycorrhizal with conifers. Known from Cape Perpetua and Cascade Head Experimental Forest

Species	Status	Suitable Habitat
Cortinarius barlowensis	ORBIC List 2 G3,S2	Terrestrial in coastal to montane conifer forests
Cystangium idahoensis	ORBIC List 1 G2G3, S1	Mycorrhizal with true fir above 3600 feet. Known on Marys Peak
Gastrolactarius camphoratus	ORBIC List 1 G2, S2	Mycorrhizal with Douglas-fir and western hemlock. Known from Cummins Creek Area
Phaeocollybia californica	ORBIC List 1 G3, S3	Mycorrhizal with conifers. Known from Cascade Head Experimental Forest
Phaeocollybia dissiliens	ORBIC List 3 G3, S3	Mycorrhizal with conifers. Endemic to the Oregon coast and Coast Range. Known from Marys Peak
Phaeocollybia gregaria	ORBIC list 1 G1G2, S1S2	Mycorrhizal with Douglas-fir and Sitka spruce. Known from Cascade Head Experimental Forest
Phaeocollybia oregonensis	ORBIC List 1 G2? S2?	Terrestrial in conifer forest. Endemic to the Oregon Cascades and Coast Range
Pseudorhizina californica	ORBIC List 2 ODA/ODFW: SE G4, S2	Well-rotted stumps or logs of coniferous trees and litter or soil rich in brown rotted wood. One site on the Siuslaw National Forest
Rhizopogon exiguus	ODA/ODFW: SE G2G3, S1S2	Mycorrhizal with Douglas fir and w. hemlock. Known from Marys Peak

The Ranks "S" for state and "G" for global follow a 1-5 ranking system:

1 = Critically imperiled; 2 = Imperiled; 3 = Rare and uncommon, vulnerable; 4 = Not rare and apparently secure; 5 = Demonstrably widespread, abundant and secure

A "?" after a rank denotes an ORBIC probable rank:

ORBIC List 1 = Threatened or endangered throughout range

ORBIC List 2 = Threatened or endangered in Oregon but secure elsewhere

ORBIC List 3 = Review species, taxa for which more information is needed

ORBIC List 4 = Watch, taxa of conservation concern but are not currently threatened or endangered Oregon Department of Agriculture/Oregon Department of Fish and Wildlife state designations are as follow: SC = state candidate; ST = state threatened; SE = state endangered

Brief descriptions of the 11 Sensitive fungi (Table 3) and their associated potential threats are described below:

**Bridgeoporus nobilissimus** is endemic to the Pacific Northwest. Approximately 104 documented sites occur in the Olympic Mountains, western Cascades of both Oregon and Washington, and the Oregon Coast Range (ISSSSP 2007). Because the fungus generally requires noble fir (*Abies procera*) and Pacific silver fir (*Abies amabilis*) as a host, its range coincides with these two tree species. Both of these tree species are in the area surveyed. The fruiting body (conk) is one of the largest of any fungi, growing up to 3-4 feet across and persisting for many years. Typically, conks are found on the boles of large snags (3 ft. or more in diameter), but the mycelium has been found within live trees and in trees as small as 19

inches dbh. Threats to the persistence of a population would include any activity that results in the loss of noble fir trees in the short or long-term.

**Chamonixia caespitosa** is endemic to the Pacific Northwest from 9 widely scattered sites from the coast of northern California to the Olympic Mountains in Washington. One site is documented on the Siuslaw National Forest (ISSSSP 2013). The species is mycorrhizal and found in association with a variety of coniferous tree species, including Douglas fir and spruce species. Habitat is most often associated with forested wetlands (ISSSSP 2013), which are not present in the areas surveyed. Threats to the persistence of a population would include activities that remove host trees.

Cortinarius barlowensis is endemic to the Pacific Northwest in western Washington and Oregon and along the northern California coast (ISSSSP 2007). Within this area it is known from 25 sites including one documented from Siuslaw National Forest (ISSSSP 2013). The general habitat description is forested wetlands (ISSSSP 2013), which are not present in the areas surveyed. As a mycorrhizal species, threats to the species persistence would include activities that remove host trees.

**Cystangium idahoensis** is endemic to the western US where it is known from three locations in Oregon and Idaho. One population occurs at the Marys Peak Campground within Siuslaw National Forest lands (ISSSSP 2013). Populations of this species are located in Pacific silver fir and western hemlock plant associations. Both of these tree species are present in the area surveyed. It is a mycorrhizal species; threats that impact host trees or actions that disturb the soil and duff could adversely impact the species.

*Gastrolactarius camphoratus* is endemic to the Pacific Northwest. It is known from 17 sites in the Siskiyou Mountains, Oregon Coast Range and Olympic Mountains (ISSSSP 2013). There are no known sites on the Siuslaw National Forest. The species is mycorrhizal with conifers, especially Douglas-fir and western hemlock. Both of these tree species are present in the area surveyed. Threats to the persistence of a population would include activities that remove host trees.

**Phaeocollybia californica** is endemic to the Pacific Northwest, where it is known 56 sites in western Washington, western Oregon and northern California (Norvell and Exeter 2008, ISSSSP 2013). There are three sites known to occur on the Siuslaw National Forest (ISSSSP 2013). This species is mycorrhizal, associated with the roots of Douglas-fir, western hemlock and Pacific silver fir. These three tree species are present in the area surveyed. Threats to the species' persistence would include activities that remove host trees.

**Phaeocollybia dissilliens** is endemic to the Oregon coast, Coast Range, and west slope of the Cascades (Norvell and Exeter 2008). There are a total of 20 known sites, one of which occurs on the Siuslaw National Forest in the vicinity of Marys Peak. The species is mycorrhizal with conifers. Threats include any activities that remove host trees.

**Phaeocollybia gregaria** is endemic to Oregon, where it is known from ten sites, including four on the Siuslaw National Forest (ISSSSP 2013). The species is mycorrhizal, associated with the roots of Douglasfir and Sitka spruce. Douglas fir is in the area surveyed but Sitka spruce was not present. Threats to the species' persistence would include activities that remove host trees.

**Phaeocollybia oregonensis** is endemic to the Pacific Northwest from British Columbia to Oregon. A total of 9 sites are known from Oregon (Norvell and Exeter 2008), two of which occur on the Siuslaw National

Forest (NRM TESP/Invasive 2015). This species is mycorrhizal, associated with the roots of Douglas-fir, western hemlock and Pacific silver fir. Douglas fir, western hemlock and Pacific silver fir are present in the area surveyed. Threats to the species' persistence would include activities that remove host trees.

**Pseudorhizina californica** is known from 14 sites in Oregon and Washington, primarily in the Cascade and Olympic Mountains (ISSSP 2013). There is one site documented from the Siuslaw National Forest (ISSSSP 2013). The species is a litter and wood saprobe occurring on or adjacent to well-rotted stumps or logs of coniferous trees, and on litter or soil rich in brown rotted wood. Fruiting occurs in June. As either a wood or litter saprobe, *Pseudorhizina californica* may form symbiotic associations with the fine root systems of plants, growing out into the soil matrix, or it may be confined to the available substrate (log, stump, etc.). Threats to the species' persistence would include removing large woody debris or live conifers that it may be associated with.

**Rhizopogon exiguous** is endemic to Oregon and Washington where it known from seven sites, including one on the Siuslaw National Forest in the vicinity of Marys Peak (Castellano et al. 1999, ISSSP 2013). An underground-fruiting fungus in the truffle group, this species is associated with the roots of Douglas-fir and western hemlock. Both of these tree species are present in the area surveyed. Threats to its persistence would include activities that remove host trees.

# **Target Noxious Weed Species Present**

Two species of noxious weeds on the Benton County weed list were observed within the vegetation survey area: common St. Johnswort (*Hypericum perforatum*) (Figure 5) and tansy ragwort (*Senecio jacobaea*) (Figure 6). The phenology of tansy ragwort was vegetative, but distinct enough to positively identify. Common St. Johnswort was flowering and easily identifiable.

<u>Common St. Johnswort</u> (*Hypericum perforatum*) – This weed species is a rhizomatous perennial, 1-3 feet; stems branching, green to rust color, becoming woody at base; flowers yellow with black dots at edge of sepals; leaves opposite, with translucent glandular dots. This plant is an Oregon 'B' listed plant, which is targeted for management by the USFS. Common St. John's wort is designated as an Oregon Category B weed, which is designated for management by ODA in priority areas only in Benton County.

Common St. Johnswort plants were observed throughout all of the survey areas except the forested areas (Figure 7). The highest density of common St. Johnswort was found on or near the road, but it was also prevalent through much of the meadow. Because of its prevalence and spacing (less than 50 foot gaps between plants), it was mapped as one large population.

<u>Tansy ragwort</u> (*Senecio jacobaea*) – This plant is a biennial or short-lived perennial, 1-6 feet; flower stalks branching; flowers bright yellow, usually with 13 petals; stems purplish-red; leaves ruffled looking, dark green, deeply lobed. Tansy ragwort is an invasive noxious weed that is toxic to most livestock. This species is listed as a category 'B' noxious weed which is designated for management in priority areas by ODA in Benton County. This species is also targeted for biocontrol in Oregon and is of management concern to the USFS.

Tansy ragwort was found in sparse, patchy distribution along the road, with the highest concentration on the Forest Service owned part of the road closer to the entrance gate (Figure 7). No tansy ragwort was found in the meadow or forested areas.





Figure 5. Representative photograph of common St. Johnswort plant (left) and habitat (right) observed at the proposed West Point Spur Component. Photograph taken June 26, 2018.





Figure 6. Representative photograph of common tansy ragwort plant (left) and habitat (right) observed at the proposed West Point Spur component. Photograph taken June 26, 2018.

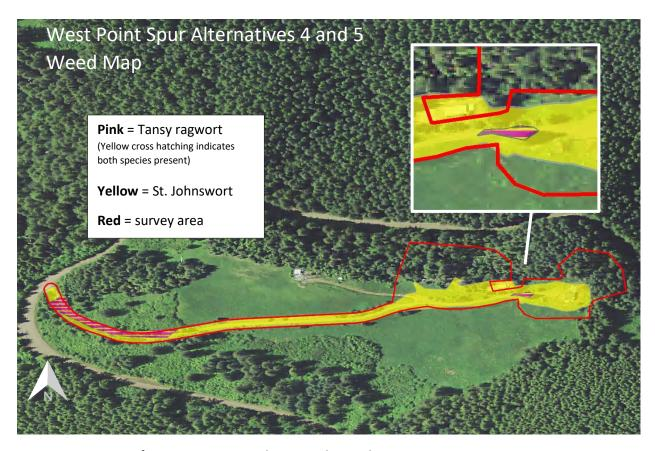


Figure 7. Overview of target noxious weed species observed at West Point Spur Component.

# **Description of Habitat Types/Plant Communities**

The two dominant types of habitat types/plant communities in the survey area are:

- 1. **Forest** Includes two mixed forest areas located northeast of the new BPA site (1.5 acre) and the CPI site (0.90 acre), and mixed forest patches along the Forest Service road (Figures 8,9 and Table 4).
- 2. Meadow The meadow area includes all non-forested portions of the survey area including a portion of the new BPA site and the CPI communication site, potential staging areas, and buffer zones (Figures 10, 11, 12 and Table 4).

Table 4. Habitat locations and associated habitat quality, target species observed, and land use.

Location	Date Surveyed	Surveyors	Habitat	Habitat Quality	Target Plants Observed	Land Use
Existing CPI Communications Facility	6/26/2018	Lynda Moore, Sean Perks, and Kathleen Sale	Meadow	Moderate	common St. Johnswort	Access for maintenance / parking
Potential Tree Removal Areas	6/27/2018	Sean Perks, and Kathleen Sale	Forest	High	None observed	Undeveloped forest land
Potential Staging Areas	6/27/2018	Sean Perks, and Kathleen Sale	Meadow	Moderate	common St. Johnswort	Undeveloped meadow
Proposed New BPA Communications Facility	6/27- 28/2018	Sean Perks, and Kathleen Sale	Meadow	Moderate	common St. Johnswort	Undeveloped meadow
Access Roads (existing and potential roads/traversed areas)	6/28/2018	Sean Perks, and Kathleen Sale	Meadow and Forest	Meadow portion Moderate, Forest portion High	common St. Johnswort and tansy ragwort	Vehicle access to communications sites

### Forest

The forest habitat (Figures 8 and 9) is classified as "high" ecological condition because it exhibits late seral plant composition, there were no noxious weeds observed, and disturbance is low. The dominant tree species in the forest habitat include noble fir, Douglas fir, grand fir, and western hemlock (most dominant near the new BPA communications site under Alternative 5). Based on visual assessment using various site traits, including crown structure, diameter, and tree height, the age structure is well dispersed between large older trees, medium growth trees, and young and new growth trees. Dominant forbs include starry false lily of the valley (*Mianthemum stellatum*) and threeleaf woodsorrel (*Oxalis trillifolia*); dominant shrubs include oceanspray (*Holodiscus discolor*) and red elderberry (*Sambucus racemosa*). The two species of non-native forbs observed in the forest include one occurrence of garden vetch (*Vicia sativa*) and a few occurrences of purple foxglove (*Digitalis purpurea*).

The main disturbance in the forest habitat is naturally occurring downed woody debris. There are downed logs and snags with broken tops. Very few cut trees were observed. This forest structure promotes areas of higher forb diversity because of microclimates and small openings in the canopy due to downed woody debris. Two pieces of large metal wire and rebar were found near the new BPA communications site, but there was no evidence of recreation or other uses.

The forest habitat along the road occurs in patches, interspersed with the meadow habitat type. These areas contain similar species to the other forested areas but at a lower density.



Figure 8. Example of forest habitat north of the proposed new BPA communications site. Photograph taken June 28, 2018 looking north.



Figure 9. Forest habitat south of the CPI communications site. Photograph taken June 27, 2018 facing south.

### Meadow

The meadow habitat (Figures10, 11 and 12) is classified as "moderate" ecological condition because it exhibits mid - to late seral plant composition, but noxious weeds are present, and disturbance level is relatively high. Dominant forbs in the meadow include non-native common sheep sorrel (Rumex acetosella), and native riverbank lupine (Lupinus rivularis), native Virginia strawberry (Fragaria virginiana)., native western brackenfern (Pteridium aquilinium), and non-native California blackberry (Rubus ursinus). The most dominant graminoids are native and include California sedge (Carex californica) and Idaho fescue (Festuca idahoensis). The most prominent non-native species observed are oxeye daisy (Leucanthemum vulgare), common sheep sorrel (Rumex acetosella), and purple foxglove (Digitalis purpurea).

The two noxious weeds present are tansy ragwort (*Senecio jacobaea*), which is found only by the road in very small numbers, and common St. Johnswort (*Hypericum perforatum*). The highest occurrences of common St. Johnswort are found on or near the road and communication sites where the soil is compacted or vegetation is cleared. Disturbance and occurrence of noxious weeds become sparser and habitat quality increases with distance away from the road or communication sites.

The CPI Site contains approximately 8% cover of common St. Johnswort (*Hypericum perforatum*) and >1% cover of tansy ragwort (*Senecio jacobaea*). The new BPA site contains approximately 6% of common St. Johnswort and >1% cover of tansy ragwort, and the roads contain approximately 10% of common St. Johnswort and >1% cover of tansy ragwort.



Figure 10. Example of meadow habitat south of the CPI communications site. Photograph taken June 27, 2018 facing south.



Figure 11. Example of meadow habitat south of the CPI communications site. Photograph taken June 27, 2018 facing northeast.



Figure 12. Example of meadow habitat south of the new BPA site. Photograph taken June 27, 2018 facing south.

# **Project Land Uses**

Marys Peak as a whole has been affected by historical livestock grazing and logging, fire suppression, construction/maintenance of various structures on the summit, and recreation (USFS 1989). Historical logging and grazing may have impacted meadow quality in the past and guided the ecosystems observed today. It is believed that fire suppression led to forest encroachment into the grasslands on Marys Peak.

The 2018 vegetation survey area has been affected by the construction of two existing communication sites. Road building, trenching, and construction can create barriers between plant communities, remove/compact topsoil, increase erosion, and aid in the establishment of introduced species and noxious weeds (Frenkel *et al.* 2012). Soil removal and erosion can also deplete the native seed bank in existing vegetation and soil, hindering the ability of native species to reestablish themselves in disturbed areas. Recreational activities are not common in the vegetation survey area because it has restricted access.

# POTENTIAL IMPACTS FROM PROJECT IMPLEMENTATION

Despite efforts to avoid or reduce Project impacts to vegetation, direct and indirect impacts from implementation could affect vegetation resources, which would impact habitat quality immediately or over time. Direct effects are caused by the action and occur at the same time and place (40 CFR § 1508.8). Indirect effects are caused by the action and are later in time or farther removed in distance, but are still reasonably foreseeable (40 CFR § 1508.8).

The potential impacts of the proposed Project could include:

- Removal of native vegetation
- Soil compaction/topsoil removal
- Erosion
- Native seed bank reduction or depletion
- Introduction or spread of non-native and noxious weed
- Tree cutting and removal for communication site development or beam path clearing would degrade forest habitat quality
- General trampling of plants that may or may not affect their long term viability
- Increased disturbance could decrease meadow quality, especially as the size of disturbed area increases.

There would only be minimal impacts to plants on USFS managed lands under Alternatives 4 and 5 due to access road improvements as they would not require the cutting of trees or any disturbance to meadow or forest habitats because grading and addition of surface rock would occur within the existing road surface. For this reason, USFS sensitive fungi that could be present in the survey area would not be impacted on USFS managed lands.

# Removal of Native Vegetation and Seedbank, Soil compaction/Topsoil Removal, Erosion

To develop the new BPA communications site under Alternative 5, about 0.54 acres of soils and vegetation would be disturbed, thus increasing the impacts on soils and vegetation. Alternative 4 does not include any site development impacts because CPI, Inc. is an existing communications site.

Vegetation removal and soil compaction/topsoil disturbance and removal at the proposed new BPA communications site under Alternative 5 would result in direct impacts to vegetation from the following activities:

- Staging and stock piling equipment, materials and vehicles
- Reconstructing and improving the existing upaved access roads
- Preparing the site for construction including excavating, grading and filling
- Constructing a new building and a new 100-foot tall steel lattic structure
- Installing a new propane tank and supply line and chain link fence and gate.
- Removal of up to 65 trees

Removing vegetation creates gaps in plant communities and obstructs revegetation by reducing the quantity and diversity of seed presence through vegetation removal during construction activities. This could also increase erosion, which would further deplete soil nutrients, and inhibit plant reestablishment.

There would be less vegetation removal, soil compaction/topsoil disturbance and virtually no soil removal associated with the CPI co-locate under Alternative 4. Under Alternative 4, direct impacts would result to vegetation from the following activities:

- Staging and stock piling equipment, materials and vehicles within the CPI facility's fence, if
  possible. However, additional staging areas outside of the fence in meadow habitat could be
  required and will be determined upon further design
- Improving the existing unpaved access road (FS Road 3010-112) leading from Marys Peak Road to CPI's communications facility, as needed for construction access
- Repairing CPI's existing chain link fence and gate, as needed
- Removal of up to 20 trees

# Introduction or Spread of non-native and noxious weeds

Alternative 5 would have more direct impacts on introduction or spread of non-native and noxious weds than Alternative 4. To develop the new communications site under Alternative 5, about 0.54 acres of soils and vegetation would be disturbed. Alternative 4 does not include any site development impacts because CPI, Inc. is an existing communications site.

- Invasive and non-native species thrive in disturbed areas and often establish themselves before native plants can re-establish because they are more competitive in degraded habitats. Areas with eroded, cleared, or compacted soil could host an invasive plant community without human intervention. Once an invasive plant community becomes established, invasive species could spread and decrease surrounding biodiversity and native plant species.
- Invasive species are often accidentally spread by humans and they can establish themselves
  within native plant communities. Many introduced species become a long term or permanent
  problem. Seeds, vegetation fragments, and spores latch onto construction equipment, tools,
  vehicles, shoes/clothing, pets, and other objects. This Project could potentially introduce non-

native species, including noxious weeds, by inadvertently introducing their seed, vegetation fragments, or spores.

# Effects of Increased trampling of Plants and Effects of Disturbance on Meadow Habitat

Alternative 5 would have an increased trampling of plants as compared to Alternative 4 due to the larger area of construction which would also increase the level of disturbance on meadow habitat.

Although the overall meadow quality is "moderate", meadow habitat increases in quality the farther away from the road or communication sites (disturbed areas). There is less soil compaction, less non-native species cover, and increasingly less noxious weed presence at greater distances from disturbed areas. The use of staging areas that increase the size of disturbed meadow habitat areas would decrease meadow quality that could currently be classified as "high" quality, depending on size of area and spread of invasive plant and success of invasive plant control efforts

### Tree Removal

Alternative 5 would have a greater impact because it would require more trees to be removed (up to 65), to create a new beam path and to develop the site, whereas Alternative 4 would only require the removal of up to 20 trees for the beam path.

If trees located near the proposed new BPA communications site (Alternative 5) or the existing CPI site (Alternative 4) would be cut for construction site preparation (Alternative 5) or a new beam path (both Alternatives), then the forest habitat in those areas would be degraded. Because the canopy would be removed and vegetation cleared, the amount of light reaching the forest floor would increase. The diversity and survival capability of forest forbs and shrubs would decline. Meadow type plants and weeds that tend to be compaction tolerant would be more likely to colonize the disturbed area. Furthermore, because of the slope in the forest habitat, tree removal could greatly increase erosion because there would be less live roots holding the soil in place. There is also potential for increased erosion from sheet flow since there would be fewer trees present to absorb excess water.

Potential direct and indirect impacts from the Project, if implementation of the recommended mitigation measures does not occur, are depicted in Table 5.

Table 5. List of potential impacts to vegetation and potential length of persistence. (Short-term = less than 10 years, long-term = between 10-100 years, and permanent = over 100 years, without human intervention.)

Impact (Direct or Indirect)	Timeframe of impact
Vegetation removal (Direct)	Permanent in Project footprint and short-
	term in adjacent disturbed areas
Forest (tree) removal (Direct)	Long term - permanent
Reduction in native seed bank (Direct)	Long-term
Topsoil removal (Direct)	Permanent in Project footprint areas
Soil compaction (Direct)	Long-term
Erosion (Direct and indirect)	Short-term or permanent
Invasive species introduction into	Long term – permanent*
native plant communities not disturbed	
by construction (Indirect)	
Invasive species colonization of areas	Long term – permanent*
disturbed by construction (Indirect)	
General trampling of vegetation	Short term
(Direct)	

# Impacts Specific to Non-vascular Species

The source of potential impacts to non-vascular plant species and fungi include removal of habitat and disturbance of habitat. Many of the non-vascular species require a host tree to persist, and removing host trees would negatively impact those species. Soil disturbance could occur from vehicle/foot traffic, road extension, and the use of staging areas. Physical disturbance or removal of vegetation, soil, or duff layers would impact non-vascular species by disturbing removing habitat/substrate. Indirect impacts that would have the potential to alter habitat composition and moisture availability include erosion and invasive species introduction. Evaluation of impacts is provided in Table 6 below.

Table 6. Biological evaluation summary of effects specific to the non-vascular species. Analysis of effects and biological investigation were not required because it is anticipated that the cumulative effect of these activities would result in no impact to Sensitive fungi species.

SPECIES	Potential habitat?	Habitat Description	Species present?	Determination of Effects	Analysis of Effects	Biological Investigation
Bryophytes						
Andreaea schofieldiana	Yes <sup>a</sup> Rock garden/meadow /road	On igneous rock outcrops at middle to high elevation. Known from British Colombia to California.	No	No Impact	N/A	N/A
Bryum calobryoides	Yes <sup>a</sup> Rock garden/meadow /road	Damp soil, rock ledges, and outcrops at middle to higher elevations.	No	No Impact	N/A	N/A
Encalypta brevicollis	Yes <sup>a</sup> Rock garden/meadow /road	Igneous rock outcrops at mid- elevations subject to frequent fog. Known from across Canada and sites in the Siskiyou Mountains.	No	No Impact	N/A	N/A
Entosthodon fascicularis	Yes <sup>a</sup> Much of project area	Seasonally wet soil below 3,000 feet.	No	No Impact	N/A	N/A
Grimmia anomala	Yes <sup>a</sup> Rock garden	Exposed igneous rocks at mid-upper elevations.	No	No Impact	N/A	N/A
Haplomitrium hookerii	Yes <sup>a</sup> Rock garden/meadow /road	Pacific northwest on sandy outwash areas adjacent to coastal streams.	No	No Impact	N/A	N/A
Tetraphis geniculata	Yes <sup>a</sup> Forested areas	Older conifer forest, occurring on snags, logs and stumps.	No	No Impact	N/A	N/A
Lichens						
Bryoria subcana	Yes <sup>a</sup> Forested areas	On conifers, generally in mature stands with high	No	No Impact	N/A	N/A

SPECIES	Potential habitat?	Habitat Description	Species present?	Determination of Effects	Analysis of Effects	Biological Investigation
		humidity microsites. Year- round.				
Lobaria linita	Yes <sup>a</sup> Forested areas	Lower boles of conifers and moss covered rocks in cool microsites. Only coastal Oregon location near the summit of Mt. Hebo.	No	No Impact	N/A	N/A
Pannaria rubiginella	Yes <sup>a</sup> Forested areas	Epiphytic on trees and shrubs in cool moist forests along the Pacific coast.	No	No Impact	N/A	N/A
Tholurna dissimilis	Yes <sup>a</sup> Forested areas	Epiphytic on exposed branches and twigs in humid alpine and subalpine habitats.	No	No Impact	N/A	N/A
Fungi	1	1	l .			I
Bridgeoporus nobilissimus	Yes <sup>a</sup> Forested areas	On true fir (Abies spp.) trees, snags and stumps particularly noble fir (A. procera).	Assumed b	MIIH c	N/A	N/A
Chamonixia caespitosa	Yes <sup>a</sup> Forested areas	Mycorrhizal with conifers. Known from Cape Perpetua and Cascade Head Experimental Forest.	Assumed b	WIIH	N/A	N/A
Chrysomphalina grossula	Yes <sup>a</sup> Forested areas	On water-soaked coniferous wood in mixed forests.	Assumed b	MIIH <sup>c</sup>	N/A	N/A
Cortinarius barlowensis	Yes <sup>a</sup> Forested areas	Terrestrial in coastal to montane conifer forests.	Assumed b	MIIH¢	N/A	N/A
Cystangium idahoensis	Yes <sup>a</sup> Forested areas	Mycorrhizal with true fir above 3600 feet. Known on Marys Peak.	Assumed b	MIIH c	N/A	N/A

SPECIES	Potential habitat?	Habitat Description	Species present?	Determination of Effects	Analysis of Effects	Biological Investigation
Elaphomyces subviscidus	Yes <sup>a</sup> Forested areas	Mycorrhizal with conifers. Known from Connors Camp, Marys Peak area.	Assumed	MIIHc	N/A	N/A
Gastrolactarius camphoratus	Yes <sup>a</sup> Forested areas	Mycorrhizal with Douglas-fir and western hemlock. Known from Cummins Creek Area.	Assumed b	MIIH¢	N/A	N/A
Melanogaster natsii	Yes <sup>a</sup> Forested areas	Western Washington to southern California. Associated with the Pinaceae family.	Assumed .	MIIHc	N/A	N/A
Otidea smithii	Yes <sup>a</sup> Forested areas	Known from lower elevations of Marys Peak.	Assumed .	MIIHc	N/A	N/A
Phaeocollybia californica	Yes <sup>a</sup> Forested areas	Mycorrhizal with conifers. Known from Cascade Head Exp. Forest.	Assumed b	MIIH¢	N/A	N/A
Phaeocollybia dissiliens	Yes <sup>a</sup> Forested areas	Mycorrhizal with conifers. Endemic to the Oregon coast and Coast Range. Known from Marys Peak.	Assumed b	WIIH	N/A	N/A
Phaeocollybia gregaria	Yes <sup>a</sup> Forested areas	Mycorrhizal with Douglas-fir and Sitka spruce. Known from Cascade Head Experimental Forest.	Assumed b	MIIH	N/A	N/A
Phaeocollybia oregonensis	Yes <sup>a</sup> Forested areas	Terrestrial in conifer forest. Endemic to the Oregon Cascades and Coast Range.	Assumed b	WIIH¢	N/A	N/A
Phaeocollybia sipei	Yes <sup>a</sup> Forested areas	Terrestrial in moist coniferous forests.	Assumed b	MIIH ¢	N/A	N/A

SPECIES	Potential habitat?	Habitat Description	Species present?	Determination of Effects	Analysis of Effects	Biological Investigation
Phaeocollybia spadiceae	Yes <sup>a</sup> Forested areas	Terrestrial in moist coniferous forests	Assumed <sub>b</sub>	MIIH¢	N/A	N/A
Podostroma alutaceum	Yes <sup>a</sup> Forested areas	Terrestrial in coniferous and deciduous forests.	Assumed b	WIIH¢	N/A	N/A
Pseudorhizina californica	Yes <sup>a</sup> Forested areas or areas with down rotting wood or stumps	Well-rotted stumps or logs of coniferous trees and litter or soil rich in brown rotted wood. One site on the Siuslaw National Forest.	Assumed b	No Impact This species requires down wood or stumps to persist and this project does not propose to remove any existing down material.	N/A	N/A
Ramaria rubribrunnescen s	Yes <sup>a</sup> Forested areas	Late successional Douglas-fir and western hemlock forests.	Assumed b	MIIH¢	N/A	N/A
Rhizopogon exiguus	Yes <sup>a</sup> Forested areas	Mycorrhizal with Douglas fir and western hemlock. Known from Marys Peak.	Assumed b	WIIH¢	N/A	N/A

<sup>&</sup>lt;sup>a</sup> Potential habitat present within the action area based on occurrence records, review of normal range and associated habitat.

# **BEST MANAGEMENT PRACTICES**

If the one of the Proposed Actions is implemented, BPA would implement construction Best Management Practices (BMPs) to avoid or minimize impacts from the Project on vegetation resources. BPA would coordinate with public land managers to implement vegetation-related BMPs and mitigation measures to ensure they are consistent with their policies. BPA would implement the following BMPs:

# Construction-related BMPs:

• Prepare a site-specific Safety Plan before starting construction; specify how to manage hazardous materials, such as fuel and any toxic materials found in work sites; include a Fire Prevention and Suppression Plan and detail how to respond to emergency situations; keep the Safety Plan on site during construction and maintain and update, as needed.

<sup>&</sup>lt;sup>b</sup> Species detection based on species-specific survey of individuals or habitat.

<sup>&</sup>lt;sup>c</sup> MIIH = May Impact Individuals or Habitat, but would not likely contribute to a trend towards federal listing or cause a loss of viability to the population or species

- Explain vegetation-related BMPs and mitigation measures to construction contractors and inspectors during a preconstruction meeting covering environmental requirements.
- Employ an on-site monitor during construction to ensure all construction-related mitigation measures and BMPs are correctly implemented
- Restrict construction personnel and their vehicles to designated work areas.
- Restrict construction activities (including trenching work) to the minimum work area needed to work safely and effectively to limit disturbance of native vegetation communities.
- Cut or crush vegetation rather than blading or clearing areas that would remain vegetated.
- Limit vehicle speeds on unpaved roads and surfaces to 15 miles per hour, or less, as approved by USFS or City of Corvallis, to minimize the production of dust.
- Control dust during construction, using water, lay down mats, or other physical means not including chemical application, as needed.
- Avoid mixing subsoil and top soil as much as possible.
- Stockpile topsoil and subsoil separately in small, low piles for a short period of time, so that it remains biological active.
- Replace topsoil and subsoil in the reverse order it was removed, so that the final vertical position of the soil horizons match the native soil configuration.
- Avoid spreading any excavated soils in high-quality plant communities and do not spread
  excavated soils more than 10 feet from excavated areas; replace excavated soils in
  excavated holes, or if too much excavated material remains, remove from sensitive areas, or
  dispose of in an approved area, off-site.
- Leave vegetative strips adjacent to any open trench areas to avoid or minimize erosion and sedimentation.

# Revegetation-related BMPs:

- Develop and implement a Revegetation Plan to revegetate areas disturbed by construction, including soil preparation as necessary, using site-specific methods developed for use within the Marys Peak Scenic Botanical Area and approved by USFS for use on USFS-managed lands and by City of Corvallis for use on City-managed lands.
- Monitor seed germination of seeded areas and growth of any planted materials until site stabilization is achieved (defined by an appropriate level of cover by native species or other appropriate objective); if vegetative cover is inadequate, implement adaptive management and reseed/replant to ensure adequate revegetation of disturbed soils.

### Weed-related BMPs:

- Before construction, control noxious weeds in construction work areas manually, mechanically, and/or chemically as recommended for each species, prior to construction, if needed, with a focus on species with small, contained infestations to reduce the potential for widespread establishment and the need for long-term management.
- Before construction ensure that all hay, hay cubes, straw, and mulch possessed, used, or stored on public lands has proof of weed-free certification that meet or exceed North American Weed Management Association Weed-Free Forage certification standards.
- Ensure all aggregate (sand, crushed rock, gravel, etc.) is certified weed free prior to importation.

- During construction, follow the Fire Prevention and Suppression Plan, including equipping all
  construction vehicles with basic fire-fighting equipment, including extinguishers and shovels
  to be used to prevent fires that could harm native vegetation and result in disturbed areas
  that could be vulnerable to colonization by noxious weeds.
- Clean equipment and vehicles at air or water-wash stations at a location approved by USFS and BLM, prior to entering Marys Peak Road and as soon as possible after leaving each work area to minimize the introduction and spread of weeds during construction.
- During construction, use local sources of rock, if rock is needed, and obtain road fill
  materials from certified noxious weed–free quarries.
   Conduct a post-construction noxious weed survey approximately 1 year after construction,
  of all areas disturbed by construction activities, to determine if there are new or expanded
  noxious weed infestations; implement appropriate control measures of noxious weed
  infestations.

#### Non-vascular Plant and Fungi Related BMP's:

- Avoid removing trees, when possible.
- Avoid removing snags, downed trees, and woody debris, when possible, to minimize impacts to non-vascular species that grow on decaying wood or snags.
- During construction, minimize the area where soils are compacted to avoid physical damage to soil dwelling non-vascular species.
- Avoid soil disturbance from foot/vehicle traffic in forested areas where fungal species could be present in the soils
- Avoid staging equipment in forested areas.

#### Additional BMPs Recommended by RST:

In addition to the BMPs that BPA would incorporate into the project, the following recommendations would avoid or minimize or potential negative impacts before, during, and after construction.

#### Construction-related BMPs:

- Prior to the start of construction, provide training to all Project personnel on the ecological importance of the botanical resources at Marys Peak.
- Create staging areas in previously disturbed areas if possible, minimize the size of staging areas, and avoid placing staging areas in or directly next to the forest habitat.
- Minimize the number of trees that would be cut to preserve the high ecological quality of the forest habitat.
- Avoid soil compacting activities such as back blading, track walking, etc. to facilitate revegetation.

#### Revegetation-related BMPs:

• If the existing BPA communications site is decommissioned and the vegetation restored, allow the existing fence to remain in place for two to three years after restoration in order to protect restoration plants during establishment.

#### Weed-related BMPs:

- Prior to the start of construction, provide training to all Project personnel on the ecological
  and economic importance of controlling invasive species, how they can be spread during
  construction, and ways to avoid spreading or introducing weeds.
- Clean equipment and vehicles at air or water-wash stations at a location approved by USFS
  and BLM, prior to entering Marys Peak Road and as soon as possible after leaving each work
  area to minimize the introduction and spread of weeds during construction; inspect cleaned
  equipment prior to entering Marys Peak Road.
- Install boot scrapers at point(s) of entry and ensure all construction workers and visitors clean boots before entering and leaving work areas.

### CONTROL OF NOXIOUS WEEDS

Tansy ragwort occurs in low numbers in two places along the road and can currently be controlled by hand pulling. When hand pulling, the entire plant, including the roots, should be removed because it can sprout from the roots even if the above-ground vegetation is removed. To reduce the seed bank, pulling should be done before the plants flower and produce seed. The shoulders of the access road should be monitored for additional occurrences of tansy ragwort and any plants observed should be pulled. Because there is ragwort seed present in the seed bank along the road, it will continue to germinate in the future.

Common St. Johnswort occurs throughout almost all of the survey area except within the forest and a few edges of the meadow. It is found in higher densities near the road, but is also present throughout the meadow. Because it is so numerous and has been allowed to flower and set seed, the seed bank is likely high, and there may be too many individuals to locate and hand pull. There are similar challenges associated with chemical control of common St. Johnswort. It would be difficult to locate all individuals, and may require many applications over several years because un-germinated seed may germinate in subsequent years, and any individuals not killed would add to the seed bank. Additionally, a chemical application would likely have a negative effect on native plants because common St. Johnswort is integrated into dense native plant populations. The most practical option to control common St. Johnswort in this setting would be using an appropriate biological control (Coombs 2004). BPA should discuss the use of these biological controls with the appropriate land manager.

The three main biological controls for common St. Johnswort that could be an option are:

- **St. Johnswort root borer** is currently established in Washington, Oregon, Idaho, Montana, and California. This species usually attacks plants growing in the shade and can be used in conjunction with other biological controls.
- **St. Johnswort moth** is present in eastern Washington and Oregon, and northern Idaho. It prefers drier open sites with a summer that is long enough to allow for two life cycles. This species is effective, but may not thrive in a wetter climate.

root borer.			

Klamath weed beetles are widely available and do better in areas with strong fall rains where

### REFERENCES

- Arora, David. *Mushrooms Demystified: a Comprehensive Guide to the Fleshy Fungi of the Central California Coast*. Ten Speed Press, 1986.
- Benton County Soil and Water Conservation District. 2017. Invasive Species: Weed Profiles, Corvallis, Oregon, at http://bentonswcd.org/programs/invasive-species/weed-profiles/. Web site accessed April 24 and 25, May 2 and 9, 2017.
- Camp, P. and J. G. Gamon, editors. 2011. Field Guide to Rare Plants of Washington. University of Washington Press, Seattle, Washington. 404 p.
- Carex Working Group. 2017. Draft Key to Grasses of Oregon and Washington. Oregon State University, Corvallis, Oregon.
- Castellano, M; J. Smith, T. O'Dell, E. Cázares, S. Nugent. 1999. Handbook to strategy 1 fungal species in the Northwest Forest Plan. General Technical Report PNW-GTR-476. Portland, OR. U.S. Department of Agriculture, Forest Service, Pacific Northwest Research Station. 195 p.
- Coombs, E. M., J. K. Clark, G. L. Piper, and A. F. Cofrancesco, Jr. 2004. Biological Control of Invasive Plants in the United States. Western Society of Weed Science, Oregon State Univ. Press, Corvallis.
- Consortium of Pacific Northwest Herbaria. University of Washington Herbarium, Burke Museum of Natural History and Culture, and University of Washington, Seattle, WA, at http://pnwherbaria.org. Web site accessed April 22 and 26, May 2, 7, and 8, 2017.
- Exeter, Ronald L., Charity Glade and Scot Loring. 2016. Rare Lichens of Oregon, Salem District, Bureau of Land Management, Salem, Oregon. 195p.
- Exeter, Ronald L., Hudoth Harpel and David Wagner. 2016. Rare Bryophytes of Oregon. Salem District, Bureau of Land Management, Salem, OR, 97306. 378 p.
- Flora of North America. 1993+. Flora of North America Editorial Committee, eds. New York and Oxford, at http://efloras.org. Web site accessed April 22 and 24, May 7 and May 8, 2017.
- Franklin, J. F. and C. T. Dyrness. 1973. Natural Vegetation of Oregon and Washington. Oregon State University Press. United States Forest Service. Page 11.
- Frenkel E, Hays P, McEvoy E. 2012. Marys Peak Scenic Botanical Area. Kalmiopsis Journal of the Native Plant Society of Oregon 19(1):21-24.
- Gibson, I. (n.d.). Trial Field Key to the Club-shaped Fungi. Retrieved April 3, 2019, from <a href="http://www.svims.ca/council/Clubs.htm#nln">http://www.svims.ca/council/Clubs.htm#nln</a>. Accessed on April 3, 2019
- Gilkey, H. M, and L. J. Dennis. 2001. Handbook of Northwestern Plants. Oregon State University Press, Corvallis, Oregon.
- Harpel, Judith A., and Helliwell, Richard. 2005. Conservation Assessment for *Schistostega pennata*.

  United States Department of Agriculture, Region 6 and the United States Department of the Interior Bureau of Land Management, Oregon and Washington. Available at:

- https://www.fs.fed.us/r6/sfpnw/issssp/documents/planning-docs/ca-br-schistostega-pennata-2010-02.pdf. Accessed on February 5, 2018.
- Harpel, Judith A., and Helliwell, Richard. 2005. Conservation Assessment for *Tetraphis geniculata*. United States Department of Agriculture, Region 6 and the United States Department of the Interior Bureau of Land Management, Oregon and Washington. Available at: https://www.fs.fed.us/r6/sfpnw/issssp/documents/planning-docs/ca-br-schistostega-pennata-2010-02.pdf. Accessed on February 5, 2018.
- Hays, P. R., Frenkel, R. E., and E. H. G. McEvoy. 2012. Marys Peak Scenic Botanical Area. Kalmiopsis. Volume 19, pages 21 to 35.
- Hitchcock, C. L., and Cronquist, A. 2001. Flora of the Pacific Northwest. University of Washington Pres, Seattle, Washington.
- ISSSSP. 2005. USDI-USDA. Interagency Special Status and Sensitive Species Program. Conservation Assessments for 5 species of Lichens Hypogymnia duplicata (Ach.) Rass. Pilophorus nigricaulis Sato Pseudocyphellaria rainierensis Imshaug Sticta arctica Degel. Tholurna dissimilis (Norman) Norman. Available at https://www.fs.fed.us/r6/sfpnw/issssp/documents2/ca-li-5-lichens-2013-04.pdf. Accessed on February 5, 2018.
- ISSSSP. 2006. Inter-agency Special Status Sensitive Species Program. USDI-USDA. Species factsheets, Byrophytes. Unpublished report available at https://www.fs.fed.us/r6/sfpnw/issssp/species-index/flora-bryophytes.shtml. Accessed on January 25, 2018.
- ISSSSP 2007. Inter-agency Special Status Sensitive Species Program. USDI-USDA. Conservation Assessment for Fungi Included in Forest Service Regions 5 and 6 Sensitive and BLM California, Oregon and Washington Special Status Species Programs, Appendix 1. Unpublished report available on-line at http://www.fs.fed.us/r6/sfpnw/issssp/
- ISSSSP 2013. Inter-agency Special Status Sensitive Species Program. USDI-USDA. Species fact sheets. Unpublished report available on-line at http://www.fs.fed.us/r6/sfpnw/issssp/
- Knobel, E. 1980. Field Guide to the Grasses, Sedges, and Rushes of the United States. Dover Publications, Inc., Mineola, NY. 83 pages.
- Kozloff, E. N. 2005. Plants of Western Oregon, Washington, and British Columbia. Timber Press, Portland, Oregon.
- McEvoy, E. H. G, Fenkel, R. E, and P. R. Hays. 2005. Selected Comments on the Vegetation and Flora of Marys Peak, Benton County. Native Plant Society of Oregon, Corvallis Chapter.
- NatureServe. 2017. NatureServe Explorer: an online encyclopedia of life. Version 7.1. NatureServe, Arlington, Virginia. Available at http://explorer.natureserve.org. Accessed on January 25<sup>th</sup>, 2018.
- Norvell, L. and Ronald Exeter. 2008. Phaeocollybia of the Pacific Northwest North America. USDI BLM/OR/WA/gi-08/100-1792. Salem, OR.
- NRM TESP 2015. Natural Resources Information System. Ad hoc query of the TESP/Invasive database.

- NRM TESP 2017. Natural Resources Information System. Ad hoc query of the TESP/Invasive database.
- Oregon Department of Agriculture. Unknown date. Coast Range Fawn Lily (*Erythronium elegans*) Plant Profile. Oregon Department of Agriculture, Salem, Oregon, at https://www.oregon.gov/ODA/shared/Documents/Publications/PlantConservation/ErythroniumElegansProfile.pdf. Web site accessed 8 May, 2017.
- Oregon Department of Agriculture. 2017. Noxious Weed Policy and Classification System.
- Oregon Flora Project, the Oregon Plant Atlas. Oregon State University, Corvallis OR, at http://oregonflora.org/atlas. Website accessed April 24 and May 8, 2017.
- Pojar, J. and A. MacKinnon. 2006. Plants of the Pacific Northwest Coast: Washington, Oregon, British Columbia, and Alaska. Lone Pine Publishing, Renton, Washington.
- Raphael K. Didham, Jason M. Tylianakis, Melissa A. Hutchison, Robert M. Ewers, Neil J. Gemmell, Are invasive species the drivers of ecological change? Trends in Ecology & Evolution, Volume 20, Issue 9, 2005, Pages 470-474, ISSN 0169-5347, http://dx.doi.org/10.1016/j.tree.2005.07.006.
- Scates, Kit, et al. "Trial Field Key to the Boletes in the Pacific Northwest." *BOLETES in the Pacific Northwest*, Pacific Northwest Key Council, <a href="www.svims.ca/council/Bolete.htm">www.svims.ca/council/Bolete.htm</a>. Website accessed April 3, 2019.
- Trappe, James M.; Molina, Randy; Luoma, Daniel L.; Cázares, Efren; Pilz, David; Smith, Jane E.; Castellano, Michael A.; Miller, Steven L.; Trappe, Matthew J. 2009. Diversity, ecology, and conservation of truffle fungi in forests of the Pacific Northwest. Gen. Tech. Rep. PNW-GTR-772. Portland, OR: U.S. Department of Agriculture, Forest Service, Pacific Northwest Research Station. 194 pp.
- United States Department of Agriculture Forest Service. 1989. Management Direction for Marys Peak Scenic Botanical Special Interest Area. Alsea Ranger District, Siuslaw National Forest. Available at https://www.fs.usda.gov/Internet/FSE\_DOCUMENTS/stelprdb5436383.pdf. Retrieved from website June 26th, 2017.
- United States Department of Agriculture Forest Service. 1990. Siuslaw National Forest: Land and Resource Management Plan. United States Forest Service, Pacific Northwest Region, Portland, Oregon.
- United States Department of Agriculture Forest Service and United States Department of Interior Bureau of Land Management. 1994. Amendments to Forest Service and Bureau of Land Management Planning Documents within the Range of the Northern Spotted Owl. USDA Forest Service, Portland, Oregon and BLM, Moscow, Idaho.
- United States Department of Agriculture Forest Service and United States Department of Interior Bureau of Land Management 2001. Final Supplemental Environmental Impact Statement for Amendment to the Survey & Manage, Protection Buffer, and other Mitigation Measures Standards and Guidelines. Portland, OR.
- United States Department of Agriculture Natural Resources Conservation Service, Web Soil Survey

#### @https://websoilsurvey.sc.egov.usda.gov/App/HomePage.htm

- United States Department of the Interior Bureau of Land Management. Unknown Date. Management recommendations for *Pseudocyphellaria rainierensis*. Version 2.0. Available at: https://www.blm.gov/or/plans/surveyandmanage/MR/Lichens/PSRA\_V2.pdf. Accessed on February 5, 2018.
- United States Department of the Interior Bureau of Land Management. 1997. Management Recommendations for Survey and Manage: Fungi. Group4. Available at https://www.blm.gov/or/plans/surveyandmanage/MR/Fungi/GRP04.htm. Accessed on January 25th, 2018.
- United States Department of Interior Bureau of Land Management and United States Department of Agriculture Forest Service. 2014. Interagency Special Status/Sensitive Species Program, Portland Oregon, at https://www.fs.fed.us/r6/sfpnw/issssp/.
- United States Fish and Wildlife Service. 2003. Wolf Western Great Lakes. What is the Difference between Endangered and Threatened? Available at https://www.fws.gov/midwest/wolf/esastatus/e-vs-t.htm. Accessed on June 27th, 2017.
- Western Society of Weed Science. 2004. Weeds of the West. The Western Society of Weed Science, University of Wyoming, Jackson, Wyoming.
- Wilson, B. L., Brainerd, R.E., Lytjen, D., Newhouse, B., and N. Otting. 2008. Field Guide to the Sedges of the Pacific Northwest. Oregon State University Press, Corvallis, Oregon.
- Wisconsin Department of Natural Resources (DNR). 2011. Best Management Practices for Preventing the Spread of Invasive Species in Wetlands. Available at http://dnr.wi.gov/topic/wetlands/documents/wetlandinvasivebmp.pdf Retrieved from website June, 26th, 2017.

## ATTACHMENT 1 - U.S. FISH AND WILDLIFE SERVICE LIST



## U.S. Fish & Wildlife Service Contact Information

Trust resources in this location are managed by:

Oregon Fish And Wildlife Office 2600 Southeast 98th Avenue, Suite 100 Portland, OR 97266-1398 (503) 231-6179

## **Endangered Species**

Proposed, candidate, threatened, and endangered species are managed by the Endangered Species Program of the U.S. Fish & Wildlife Service.

This USFWS trust resource report is for informational purposes only and should not be used for planning or analyzing project level impacts.

For project evaluations that require USFWS concurrence/review, please return to the IPaC website and request an official species list from the Regulatory Documents section

<u>Section 7</u> of the Endangered Species Act requires Federal agencies to "request of the Secretary information whether any species which is listed or proposed to be listed may be present in the area of such proposed action" for any project that is conducted, permitted, funded, or licensed by any Federal agency.

A letter from the local office and a species list which fulfills this requirement can only be obtained by requesting an official species list either from the Regulatory Documents section in IPaC or from the local field office directly.

The list of species below are those that may occur or could potentially be affected by activities in this location:

#### Birds

Marbled Murrelet Brachyramphus marmoratus

CRITICAL HABITAT

There is final critical habitat designated for this species.

http://ecos.fws.gov/tess\_public/profile/speciesProfile.action?spcode=B08C

Northern Spotted Owl Strix occidentalis caurina Threatened

Threatened

CRITICAL HABITAT

There is final critical habitat designated for this species.

http://ecos.fws.gov/tess\_public/profile/speciesProfile.action?spcode=B08B

Streaked Horned Lark Eremophila alpestris strigata Threatened

CRITICAL HABITAT

There is final critical habitat designated for this species.

http://ecos.fws.gov/tess\_public/profile/speciesProfile.action?spcode=B0B3

Yellow-billed Cuckoo Coccyzus americanus Threatened

CRITICAL HABITAT

There is proposed critical habitat designated for this species.

http://ecos.fws.gov/tess\_public/profile/speciesProfile.action?spcode=B06R

			_	
_	100	L/O EID	~	lants
	101	V C		Tall to

Bradshaw's Desert-parsley Lomatium bradshawii

Endangered

CRITICAL HABITAT

No critical habitat has been designated for this species.

http://ecos.fws.gov/tess\_public/profile/speciesProfile.action?spcode=Q1YN

Golden Paintbrush Castilleja levisecta

Threatened

Threatened

CRITICAL HABITAT

No critical habitat has been designated for this species.

http://ecos.fws.gov/tess\_public/profile/speciesProfile.action?spcode=Q26U

Kincaid's Lupine Lupinus sulphureus ssp. kincaidii

CRITICAL HABITAT

There is final critical habitat designated for this species.

http://ecos.fws.gov/tess\_public/profile/speciesProfile.action?spcode=Q35E

Nelson's Checker-mallow Sidalcea nelsoniana Threatened

CRITICAL HABITAT

No critical habitat has been designated for this species.

http://ecos.fws.gov/tess\_public/profile/speciesProfile.action?spcode=Q21M

Water Howellia Howellia aquatilis Threatened

CRITICAL HABITAT

No critical habitat has been designated for this species.

http://ecos.fws.gov/tess\_public/profile/speciesProfile.action?spcode=Q2RM

Willamette Daisy Erigeron decumbens Endangered

CRITICAL HABITAT

There is final critical habitat designated for this species.

http://ecos.fws.gov/tess\_public/profile/speciesProfile.action?spcode=Q2TF

Insects

Fender's Blue Butterfly Icaricia icarioides fenderi Endangered

CRITICAL HABITAT

There is final critical habitat designated for this species.

http://ecos.fws.gov/tess\_public/profile/speciesProfile.action?spcode=IDIS

Taylor's (=whulge) Checkerspot Euphydryas editha taylori Endangered

CRITICAL HABITAT

There is final critical habitat designated for this species.

http://ecos.fws.gov/tess\_public/profile/speciesProfile.action?spcode=I0T6

#### Mammals

#### Red Tree Vole Arborimus longicaudus

Candidate

CRITICAL HABITAT

No critical habitat has been designated for this species.

http://ecos.fws.gov/tess\_public/profile/speciesProfile.action?spcode=A0J3

#### Critical Habitats

This location overlaps all or part of the critical habitat for the following species:

Chinook Salmon Oncorhynchus (=Salmo) tshawytscha

Final designated critical habitat

http://ecos.fws.gov/tess\_public/profile/speciesProfile.action?spcode=E06D#crithab

Fender's Blue Butterfly Icaricia icarioides fenderi

Final designated critical habitat

http://ecos.fws.gov/tess\_public/profile/speciesProfile.action?spcode=IDIS#crithab

Kincaid's Lupine Lupinus sulphureus ssp. kincaidii

Final designated critical habitat

http://ecos.fws.gov/tess\_public/profile/speciesProfile.action?spcode=Q35E#crithab

Marbled Murrelet Brachyramphus marmoratus

Final designated critical habitat

http://ecos.fws.gov/tess\_public/profile/speciesProfile.action?spcode=B08C#crithab

Northern Spotted Owl Strix occidentalis caurina

Final designated critical habitat

http://ecos.fws.gov/tess\_public/profile/speciesProfile.action?spcode=B08B#crithab

Steelhead Oncorhynchus (=Salmo) mykiss

Final designated critical habitat

http://ecos.fws.gov/tess\_public/profile/speciesProfile.action?spcode=E08D#crithab

Streaked Horned Lark Eremophila alpestris strigata

Final designated critical habitat

http://ecos.fws.gov/tess\_public/profile/speciesProfile.action?spcode=B0B3#crithab

Taylor's (=whulge) Checkerspot Euphydryas editha taylori

Final designated critical habitat

http://ecos.fws.gov/tess\_public/profile/speciesProfile.action?spcode=10T6#crithab

Willamette Daisy Erigeron decumbens

Final designated critical habitat

http://ecos.fws.gov/tess\_public/profile/speciesProfile.action?spcode=Q2TF#crithab

10/11/2016 10:39 AM

IPaC v3.0.9

Page 4

## Migratory Birds

Birds are protected by the <u>Migratory Bird Treaty Act</u> and the <u>Bald and Golden Eagle</u> Protection Act.

Any activity that results in the take of migratory birds or eagles is prohibited unless authorized by the U.S. Fish & Wildlife Service.<sup>[1]</sup> There are no provisions for allowing the take of migratory birds that are unintentionally killed or injured.

Any person or organization who plans or conducts activities that may result in the take of migratory birds is responsible for complying with the appropriate regulations and implementing appropriate conservation measures.

1. 50 C.F.R. Sec. 10.12 and 16 U.S.C. Sec. 668(a)

Additional information can be found using the following links:

- Birds of Conservation Concern http://www.fws.gov/birds/management/managed-species/ birds-of-conservation-concern.php
- Conservation measures for birds
   http://www.fws.gov/birds/management/project-assessment-tools-and-guidance/conservation-measures.php
- Year-round bird occurrence data <u>http://www.birdscanada.org/birdmon/default/datasummaries.jsp</u>

The following species of migratory birds could potentially be affected by activities in this location:

Bald Eagle Haliaeetus leucocephalus Bird of conservation concern

Season: Year-round

http://ecos.fws.gov/tess\_public/profile/speciesProfile.action?spcode=B008

Burrowing Owl Athene cunicularia Bird of conservation concern

Season: Wintering http://ecos.fws.gov/less\_public/profile/speciesProfile.action?spcode=B0NC

Fox Sparrow Passerella iliaca Bird of conservation concern

Seasons: Breeding, Wintering

Lewis's Woodpecker Melanerpes lewis Bird of conservation concern

Season: Year-round http://ecos.fws.gov/tess\_public/profile/speciesProfile.action?spcode=B0HQ

IPaC Trust Resources Report Migratory Birds

Loggerhead Shrike Lanius Iudovicianus

Bird of conservation concern

Season: Breeding

http://ecos.fws.gov/tess\_public/profile/speciesProfile.action?spcode=B0FY

Marbled Godwit Limosa fedoa

Season: Wintering

http://ecos.fws.gov/tess\_public/profile/speciesProfile.action?spcode=B0JL

Olive-sided Flycatcher Contopus cooperi

Bird of conservation concern

Bird of conservation concern

Season: Breeding

http://ecos.fws.gov/tess\_public/profile/speciesProfile.action?spcode=B0AN

Peregrine Falcon Falco peregrinus

Bird of conservation concern

Bird of conservation concern

Season: Year-round

http://ecos.fws.gov/tess\_public/profile/speciesProfile.action?spcode=B0FU

Purple Finch Carpodacus purpureus Bird of conservation concern

Season: Year-round

Rufous Hummingbird selasphorus rufus

Season: Breeding

http://ecos.fws.gov/tess\_public/profile/speciesProfile.action?spcode=B0E1.

Short-eared Owl Asio flammeus Bird of conservation concern

SHOIL-Calcu OWI ASIO HAITIITICU

Season: Year-round

http://ecos.fws.gov/tess\_public/profile/speciesProfile.action?spcode=B0HD

Vesper Sparrow Pooecetes gramineus ssp. affinis Bird of conservation concern

Season: Breeding

http://ecos.fws.gov/tess\_public/profile/speciesProfile.action?spcode=B0F9

Western Grebe aechmophorus occidentalis Bird of conservation concern

Seasons: Breeding, Wintering

http://ecos.fws.gov/tess\_public/profile/speciesProfile.action?spcode=B0EA

Whimbrel Numenius phaeopus Bird of conservation concern

Season: Wintering http://ecos.fws.gov/tess\_public/profile/speciesProfile.action?spcode=B0JN

Willow Flycatcher Empidonax traillii Bird of conservation concern

Season: Breeding

http://ecos.fws.gov/tess\_public/profile/speciesProfile.action?spcode=B0F6

## Wildlife refuges and fish hatcheries

Any activity proposed on <u>National Wildlife Refuge</u> lands must undergo a 'Compatibility Determination' conducted by the Refuge. Please contact the individual Refuges to discuss any questions or concerns.

This location overlaps all or part of the following National Wildlife Refuges:

#### William L. Finley National Wildlife Refuge

11,406.36 acres

PHONE (541) 757-7236

ADDRESS
C/o Williamette Valley Nwr Complex
26208 Finley Refuge Road
Corvaills, OR 97333

http://www.fws.gov/refuges/profiles/index.cfm?id=13589

## Wetlands in the National Wetlands Inventory

Impacts to NWI wetlands and other aquatic habitats may be subject to regulation under Section 404 of the Clean Water Act. or other State/Federal statutes.

For more information please contact the Regulatory Program of the local <u>U.S. Army</u>.

Corps of Engineers District.

#### DATA LIMITATIONS

The Service's objective of mapping wetlands and deepwater habitats is to produce reconnaissance level information on the location, type and size of these resources. The maps are prepared from the analysis of high altitude imagery. Wetlands are identified based on vegetation, visible hydrology and geography. A margin of error is inherent in the use of imagery; thus, detailed on-the-ground inspection of any particular site may result in revision of the wetland boundaries or classification established through image analysis.

The accuracy of image interpretation depends on the quality of the imagery, the experience of the image analysts, the amount and quality of the collateral data and the amount of ground truth verification work conducted. Metadata should be consulted to determine the date of the source imagery used and any mapping problems.

Wetlands or other mapped features may have changed since the date of the imagery or field work. There may be occasional differences in polygon boundaries or classifications between the information depicted on the map and the actual conditions on site.

#### DATA EXCLUSIONS

Certain wetland habitats are excluded from the National mapping program because of the limitations of aerial imagery as the primary data source used to detect wetlands. These habitats include seagrasses or submerged aquatic vegetation that are found in the intertidal and subtidal zones of estuaries and nearshore coastal waters. Some deepwater reef communities (coral or tuberficid worm reefs) have also been excluded from the inventory. These habitats, because of their depth, go undetected by aerial imagery.

#### DATA PRECAUTIONS

Federal, state, and local regulatory agencies with jurisdiction over wetlands may define and describe wetlands in a different manner than that used in this inventory. There is no attempt, in either the design or products of this inventory, to define the limits of proprietary jurisdiction of any Federal, state, or local government or to establish the geographical scope of the regulatory programs of government agencies. Persons intending to engage in activities involving modifications within or adjacent to wetland areas should seek the advice of appropriate federal, state, or local agencies concerning specified agency regulatory programs and proprietary jurisdictions that may affect such activities.

Wetland data is unavailable at this time.

# Attachment 2 - Known and Suspected Occurrences of Special-Status Vascular and Non-vascular Plant Species and Fungi

Known occurrences of special-status plant species within 1 mile of West Point Spur component (data source: ORBIC). Species status/rank is designated by an ORBIC supported international system for ranking rare, threatened, and endangered species. Asterisks (\*) denote species not suspected or documented on the SNF's or BLM's lists, and crosses (†) denote additional non-vascular species suspected to occur on the SNF and for which potential habitat is present or assumed within the Project area. An 'R' denotes USFS Regional Forester's Sensitive fungi species.

Scientific Name	Taxon	Species Status/Rank	Suitable Habitat	General Location within 1 mile radius of BPA Communications Site and Access Road
Bridgeoporus nobilissimus <sup>R</sup>	Fungus	ORBIC List 1 G3, S3	On true fir (Abies spp.) trees, snags and	Noble fir stand southwest of paved
Hobilissimus		03,33	stumps particularly noble fir	parking lot
Chamonixia caespitosa† <sup>R</sup>	Fungus	ORBIC List 2 G5, S1	Mycorrhizal with conifers; known from Cape Perpetua and Cascade Head Experimental Forest.	Habitat present (forested areas)
Chrysomphalina grossula	Fungus	ORBIC List 3 G3G4	Gregarious to caespitose substrate on wet coniferous woody debris in forests or parks	Access road, BPA communications site, surrounding area
Cortinarius barlowensis† <sup>R</sup>	Fungus	ORBIC List 2 G3,S2	Terrestrial in coastal to montane conifer forests.	Habitat present (forested areas)
Cystangium idahoensis <sup>R</sup>	Fungus	ORBIC List 1 G2G3, S1	Mycorrhizal with true fir above 3600 feet. Known on Marys Peak	Vicinity of existing City of Corvallis communications site
Elaphomyces subviscidus*	Fungus	ORBIC List 3 G2G3, S1S2	Associated with lodgepole pine and mountain hemlock in high elevations	Southeast of BPA communications site, downslope
Gastrolactarius camphoratus† <sup>R</sup>	Fungus	ORBIC List 1 G2, S2	Mycorrhizal with Douglas-fir and western hemlock; known from Cummins Creek Area	Habitat present (forested area)
Melanogaster natsii*	Fungus	ORBIC List 3	Western Washington to southern California; associated with the Pinaceae family	Much of the Project area (forested areas)
Otidea smithii	Fungus	ORBIC List 3 G2, S2	Exposed soil, duff, or moss under Douglas fir, western hemlock, and black cottonwood	Much of the Project area (forested areas)

Scientific Name	Taxon	Species Status/Rank	Suitable Habitat	General Location within 1 mile radius of BPA Communications Site and Access Road
Phaeocollybia californica <sup>R</sup>	Fungus	ORBIC List 1 G3, S3	Mycorrhizal with conifers; known from Cascade Head Experimental Forest.	Northeast of BPA communications site outside of the perimeter fence.
Phaeocollybia dissiliens† <sup>R</sup>	Fungus	ORBIC List 3 G3, S3	Mycorrhizal with conifers; Endemic to the Oregon coast and Coast Range; known from Marys Peak.	Habitat present (forested areas)
Phaeocollybia gregaria <sup>R</sup>	Fungus	ORBIC List 1 G1G2, S1S2	Mycorrhizal with Douglas-fir and Sitka spruce; nown from Cascade Head Experimental Forest	Small area near road downslope of paved parking lot as well as small area southeast of BPA communications site
Phaeocollybia oregonensis† <sup>R</sup>	Fungus	ORBIC List 1 G2?, S2?	Terrestrial in conifer forest; ndemic to the Oregon Cascades and Coast Range	Habitat present (forested areas)
Phaeocollybia sipei*	Fungus	ORBIC List 3 G3?, S3?	Association with the roots of noble fir, Douglas fir, and western hemlock.	Much of the Project area
Phaeocollybia spadicea*	Fungus	ORBIC List 4 G4, S3?	Moist old growth coastal forests; ectomycorrhizal association with western hemlock, Sitka spruce, and Douglas fir	Small area near road downslope of paved parking lot
Podostroma alutaceum	Fungus	G3G4, S2	Mature forests with abundant rotting wood; found in the Pacific Northwest	Small area, south and downslope of BPA communications site
Pseudorhizina californica† <sup>R</sup>	Fungus	ORBIC List 2 G4, S2	Well-rotted stumps or logs of coniferous trees and litter or soil rich in brown rotted wood;one site on the Siuslaw National Forest	Habitat present (forested areas)
Ramaria rubribrunnescens	Fungus	ODA/ODFW: SE, ORBIC List 3 G2G3, S2?	Fruits in humus or soil and is associated with Pinaceae family	Northwest of BPA communications site
Rhizopogon exiguous <sup>R</sup>	Fungus	ODA/ODFW: SE G2G3, S1S2	Mycorrhizal with Douglas fir and western hemlock Known from Marys Peak	Much of southeastern portion of Project area

Scientific Name	Taxon	Species Status/Rank	Suitable Habitat	General Location within 1 mile radius of BPA Communications Site and Access Road
Bryoria subcana†	Lichen	ORBIC List 2 G3G4	In humid microsites on conifers of mature stands	None
Lobaria linita†	Lichen	ORBIC List 2 G4G5 S2	Lower boles of conifers and moss covered rocks in cool microsites;only coastal Oregon location near the summit of Mt. Hebo	Habitat present (forested areas)
Tholurna dissimilis†	Lichen	ORBIC List 2 G4G5, S3	Epiphytic on exposed branches and twigs in humid alpine and subalpine habitats	Habitat present (forested areas)
Haplomitrium hookerii†	Liverwort	ORBIC List 2 G4, S1	Pacific Northwest on sandy outwash areas adjacent to coastal streams	Habitat present
Andreaea schofieldiana†	Moss	ORBIC List 2 G2G3, S1	On igneous rock outcrops at middle to high elevation;known from British Colombia to California	Habitat present (rock garden/road/meadow)
Bryum calobryoides†	Moss	ORBIC List 2 G3, S2	Damp soil, rock ledges, and outcrops at middle to higher elevations	Habitat present (rock garden/road/meadow)
Encalypta brevicollis†	Moss	ORBIC List 2 G4, S1	Igneous rock outcrops at mid-elevations subject to frequent fog;known from across Canada and sites in the Siskiyou Mountains	Habitat present (rock garden/meadow/road)
Entosthodon fascicularis†	Moss	ORBIC List 2 G4G5, S1	Seasonally wet soils below 3000 ft elevation	None
Grimmia anomala*	Moss	G5, S2	Forms cushions on igneous or serpentine rocks in shade or crevices of exposed rocks	Small area at edge of noble fir stand, east of BPA communications site
Tetraphis geniculata†	Moss	ORBIC List 2 G3G5, S1	Older conifer forest, occurring on snags, logs and stumps	Habitat present (forested areas)
Poa laxiflora*	Vascular plant	ORBIC List 4 G3G4, S3	Moist areas including riparian zones, bogs, seeps and springs; tolerates partial	Near edge of 1-mile buffer, west of BPA communications site

Scientific Name	Taxon	Species Status/Rank	Suitable Habitat	General Location within 1 mile radius of BPA Communications Site and Access Road
			to full shade and associates with western hemlock; elevation ranges from 55 – 3800 feet.	

The Ranks "S" for state and "G" for global follow a 1-5 ranking system:

1 = Critically imperiled; 2 = Imperiled; 3 = Rare and uncommon, vulnerable; 4 = Not rare and apparently secure; 5 = Demonstrably widespread, abundant and secure

A "?" after a rank denotes an ORBIC probable rank:

ORBIC List 1 = Threatened or endangered throughout range

ORBIC List 2 = Threatened or endangered in Oregon but secure elsewhere

ORBIC List 3 = Review species, taxa for which more information is needed

ORBIC List 4 = Watch, taxa of conservation concern but are not currently threatened or endangered Oregon Department of Agriculture/Oregon Department of Fish and Wildlife state designations are as follow: SC = state candidate; ST = state threatened; SE = state endangered

## ATTACHMENT 3 - ORBIC LIST OF VASCULAR AND NON-VASCULAR PLANT SPECIES AND FUNGI THAT OCCUR IN BENTON COUNTY, OREGON

The following are the ORBIC sensitive plant species list returned from the Rare Threatened and Endangered species of Oregon, 2016 ORBIC document when queried for Benton County, to develop a plant list for the city of Corvallis lands. Vascular plant species whose distributions are restricted by substantive habitat requirements that are not supported within the Project area, such as aquatic, riparian, low elevation, coastal species, etc. are marked with a hashtag and were not included in the final target survey special-status species list (Attachment 5). Asterisks denote species not suspected or documented on the SNF's or BLM's lists. Crosses denote additional non-vascular species suspected to occur on the SNF and for which potential habitat is present or assumed within the Project area and an 'R' denotes USFS Regional Forester's Sensitive fungi species.

The Ranks "S" for state and "G" for global follow a 1-5 ranking system:

1 = Critically imperiled; 2 = Imperiled; 3 = Rare and uncommon, vulnerable; 4 = Not rare and apparently secure; 5 = Demonstrably widespread, abundant and secure

A "?" after a rank denotes an ORBIC probable rank:

ORBIC List 1 = Threatened or endangered throughout range

ORBIC List 2 = Threatened or endangered in Oregon but secure elsewhere

ORBIC List 3 = Review species, taxa for which more information is needed

ORBIC List 4 = Watch, taxa of conservation concern but are not currently threatened or endangered

Oregon Department of Agriculture/Oregon Department of Fish and Wildlife state designations are as follow: SC = state candidate; ST = state threatened; SE = state endangered

Scientific Name	Taxon	Species	Suitable Habitat	Habitat Present
		Status/Rank		
Arcangeliella*	Fungus	ORBIC List 1	Occurs principally in soil	None, out of elevational
camphorata		G2, S2	and litter in Western	range
			Hemlock (44%), Tan Oak	
			(31%) and Sitka Spruce	
			(19%) series at	
			elevations of 20-3039	
			(1418) feet	
Balsamia nigrans	Fungus	ORBIC List 3	Fir, oak, Douglas fir,	Habitat present
		G2G4, S2	Jeffery pine, low to mid	(forested areas)
			elevation	
Boletus regius	Fungus	ORBIC List 3	Usually found with oaks	Habitat present
		G5, S2?	in coastal forests, with	(forested areas)
			conifers in mountains	
Chrysomphalina	Fungus	ORBIC List 3	Gregarious to	Access road, BPA
grossula		G3G4	caespitose substrate on	communications site,
			wet coniferous woody	surrounding area
			debris in forests or	
			parks	
Clavariadelphus	Fungus	ORBIC List 3	Found in scattered to	Habitat present
subfastigiatus		G3?, S2?	gregarious or bundled in	(forested areas)
			clusters of 6-20, on	

			well-decayed humus of	
all live	-	000101111	coniferous woods	
Clitocybe senilis*	Fungus	ORBIC List 3 G3G4Q, S3?	On duff in coniferous forests	Habitat present (forested areas)
Cortinarius cyanites	Fungus	ORBIC List 2 G3,S2	On soil in coniferous forests	Habitat present (forested areas)
Cystangium idahoensis	Fungus	ORBIC List 1 G2G3, S1	Mycorrhizal with true fir above 3600 feet. Known on Marys Peak	Vicinity of existing City of Corvallis communications site
Elaphomyces decipiens	Fungus	ORBIC List 3 G2?, S1	Mycorrhizal with Pinaceae species	Habitat present (forested areas)
Elaphomyces subviscidus	Fungus	ORBIC List 3 G2G3, S1S2	Associated with lodgepole pine and mountain hemlock in high elevations	Habitat present (forested areas)
Endogone oregonensis	Fungus	ORBIC List 3 G2G3, S2	Mycorrhizal; associated with <i>Picea sitchensis</i> , <i>Pseudotsuga menziesii</i> , and <i>Tsuga heterophylla</i>	Habitat present (forested areas)
Gastroboletus ruber	Fungus	ORBIC List 3 G3, S3	Mycorrhizal; associated with various Pinaceae	Habitat present (forested areas)
Gymnomyces cremeus*	Fungus	ORBIC List 3	Mycorrhizal with oaks	None, no oaks present
Gymnomyces monosporus*	Fungus	ORBIC List 3 G1, S1	Mycorrhizal with Douglas fir	Habitat present (forested areas)
Leptonia occidentalis var. occidentalis*	Fungus	ORBIC List 1 G1, S1	Found in low to midelevation mixed coniferhardwood stands that may include Pseudotsuga menziesii, Calocedrus decurrens, Pinus lambertiana, Arbutus menziesii, Notholithocarpus densiflorus, and Berberis nervosa. Historical collection sites in the vicinity of Corvallis OR are likely non extant	Habitat present (forested areas)
Leucogaster microspores*	Fungus	ORBIC List 4 G3, S3	Mycorrhizal; associated with roots of Pseudotsuga menziesii and Tsuga heterophylla	Habitat present (forested areas)

Melanogaster natsii*	Fungus	ORBIC List 3	Western Washington to southern California; associated with the Pinaceae family	Much of the Project area (forested areas)
Mycena tenax	Fungus	ORBIC List 3 G3G4, S2S3	In duff under Abies, Pseudotsuga, Picea, and Sequoia	Habitat present (forested areas)
Otidea smithii	Fungus	ORBIC List 3 G2, S2	Exposed soil, duff, or moss under Douglas fir, western hemlock, and black cottonwood	Much of the Project area (forested areas)
Phaeocollybia dissiliens† <sup>R</sup>	Fungus	ORBIC List 3 G3, S3	Mycorrhizal with conifers; endemic to the Oregon coast and Coast Range;known from Marys Peak	Habitat present (forested areas)
Phaeocollybia gregaria	Fungus	ORBIC List 1 G1G2, S1S2	Mycorrhizal with Douglas-fir and Sitka spruce; known from Cascade Head Experimental Forest	Small area near road downslope of BPA communications site
Phaeocollybia pseudofestiva	Fungus	G3, S3?	Scattered to caespitose, in humus or soil associated with species of Pinaceae, mixed conifers and hardwoods. In Oregon and Washington: occurs primarily in the Western Hemlock series (63%) at elevations of 35-3682 (1420) feet	Habitat present (forested areas)
Phaeocollybia radicata	Fumgus	ORBIC List 3 G2, S1	Mycorrhizal, under conifers, moist forests	Habitat present (forested areas)
Podostroma alutaceum	Fungus	G3G4, S2	Mature forests with abundant rotting wood; Found in the Pacific Northwest	Small area, south and downslope of BPA communications site
Ramaria abietina  Ramaria aurantiisiccescens	Fungus	ORBIC List 2 G4G5, S2 ORBIC List 4 G3, S3	On coniferous debris  In humus or soil associated with species of Pinaceae, mixed	Habitat present (forested areas) Habitat present (forested areas)

			conifers and	
			hardwoods.	
			In Oregon and	
			Washington: occurs	
			primarily in the Western	
			Hemlock series (63%) at	
			elevations of 35-3682	
			(1420) feet	
Ramaria	Fungus	ORBIC List 3	Occurs on litter and soil,	Habitat present
gelatiniaurantia		G4, S2?	associated with	(forested areas)
			Pinaceae spp.	
			In Oregon and	
			Washington: occurs	
			primarily in Western	
			Hemlock series (88%) at	
			elevations of 1632-3618	
			(2409) feet	
Ramaria gracilis	Fungus	ORBIC List 3	In humous or soil,	Habitat present
		G4G5, S2?	associated with Abies	(forested areas)
			spp., Pseudotsuga	
			menziesii, and Tsuga	
			heterophylla	
Ramaria largentii	Fungus	ORBIC List 3	Occurs on soil, litter and	Habitat present
		G3, S2?	humus, associated with	(forested areas)
			Pinaceae spp. In	
			Oregon and	
			Washington: occurs	
			primarily in Western	
			Hemlock (48%), White	
			Fir (19%), Douglas Fir	
			(14%) and Pacific Silver	
			Fir (14%) series at	
			elevations of 1332-5108	
			(3339) feet	
Ramaria	Fungus	ORBIC List 3	In humous or soil,	Habitat present
maculatipes		G3, S2?	associated with Abies	(forested areas)
			spp., Pseudotsuga	
			menziesii, Tsuga	
			heterophylla	
Ramaria	Fungus	ODA/ODFW: SE,	Fruits in humus or soil	Northwest of BPA
rubribrunnescens		ORBIC List 3	and is associated with	communications site
		G2G3, S2?	Pinaceae family	
Ramaria suecica	Fungus	ORBIC List 3	On litter	Habitat present
		G2G3, S1S3		(forested areas)

Rhizopogon brunneiniger	Fungus	ORBIC List 3 G2G3, S2?	Mycorrhizal species associated with Pinaceae	Habitat present (forested areas)
Rhizopogon exiguous	Fungus	ODA/ODFW: SE G2G3, S1S2	Mycorrhizal with Douglas fir and western hemlock; known from Marys Peak	Much of southeastern portion of Project area
Rhizopogon subcinnamomeus	Fungus	ORBIC List 3 G2G3, S1	Mychorrhizal with Pinaceae	Habitat present (forested areas)
Rhizopogon subradicatus	Fungus	ORBIC List 2-ex G2G3, SH	Found under <i>Pinus</i> ponderosa. Known from west of the Cascade crest in Benton Co., Oregon	None, no Ponderosa pine present
Stropharia albivelata*	Fungus	ORBIC List 3 G3?, S3?	Associated with conifer litter	Habitat present (forested areas)
Tuber asa <sup>R</sup>	Fungus	ORBIC List 3 G3, S1	Mycorrhizal species associated with Pseudotsuga menziesii and Tsuga heterophylla	Habitat present (forested areas)
Tuber quercicola	Fungus	Orbic List 3	Mycorrhizal with oaks	None, no oaks present
Urnula craterium	Fungus	ORBIC List 2-ex G4, SH	Solitary or more often in groups or clusters on or near rotting hardwood sticks and logs (the wood often buried); common in eastern North America in the spring	Habitat present (forested areas)
Calicium abietinum*	Lichen	ORBIC List 4 G4G5, S3	Found on lignum or occasionally bark of conifer trees or lignum of oak logs and stumps. Usually occurs on snags and old wood of trees at least 200 years old, but occasionally is found on old weathered wooden fenceposts mostly in sparsely forested regions	Marginal habitat (forested areas)
Calicium adspersum	Lichen	ORBIC List 2 G3G4, S1	Old-growth conifer forests in relatively	Habitat present (forested areas)

			cool-humid stands with	
			maritime climactic	
			influence; relatively	
			dense trees but sparse	
			understory	
Calicium quercinum	Lichen	ORBIC List 3,	Single known	None, no oak present
•		G3G4, S1	occurrence in the PNW,	,
			documented on bark of	
			old Quercus garryana	
			trunks in an open grove	
Chaenothecopsis	Lichen	ORBIC List 3	In Oregon, found at the	None, no oaks present
rubescens*			base of Oregon white	
			oak	
Cladidium bolanderi	Lichen	ORBIC List 2,	Found on a variety of	None, out of elevational
		G4, S1	rock types (sandstone,	range
			chert, granite,	
			serpentine) on coastal	
			bluffs and coastal	
			grasslands; elevation:	
			sea level to 1000 feet	
Pseudocyphellaria	Lichen	ORBIC List 4,	Found on conifers,	Marginal habitat
hawaiiensis*		G4, S3	hardwoods and	present as area is inland
			ericaceous shrubs,	(forested areas)
			usually in	
			hypermaritime locations	
			in Oregon, but	
			infrequently found	
			inland	
Pseudocyphellaria	Lichen	ORBIC List 2	Humid stands of	Habitat present
malotta		G4, S3	Pseudotsuga menziesii	(forested areas)
			and Tsuga heterophylla;	
			sites usually occur along	
			with an abundant and	
			diverse cyanolichen	
			flora;small conifer	
			branches are the most	
			common substrate	
Schaereria dolodes	Lichen	ORBIC List 3,	On bark of conifers	Habitat present
		G3G4, S2	(mostly <i>Pseudotsuga</i>	(forested areas)
			menziesii but also Abies	
			spp, Larix occidentalis,	
			Thuja plicata,	
			Libocedrus decurrens,	

			Betula papyrifera, and	
			Arctostaphylos	
			columbiana) and	
			decaying wood in	
			mature, dry, open	
			forests. Elevation	
			ranges from 1500 feet	
			to 11,000 feet at the	
			southern end of its	
			range	
Sclerophora	Lichen	ORBIC List 2,	In Polk County, Oregon	None, out of elevational
peronella	Licitett	G5, S1	it is found on the bark	range
, , , , , , , , , , , , , , , , , , , ,			and lignon big leaf	. 0
			maples and on lignon of	
			basal scars at 1200 feet	
			in elevation. In other	
			parts of Oregon it has	
			been found on oaks, big	
			leaf maples, alder and	
			other hardwoods	
Usnea rubicunda*	Lichen	ORBIC List 4,	On the bark of trees and	None area is not coastal
Usilea labicalida	Lichen	G4G5, S3		None, area is not coastal
		0.03,33	shrubs along the coast.  Forest types are <i>Picea</i>	
			sitchensis, Pinus	
			contorta ssp. contorta,	
			and Pseudotsuga	
			menziesii associations	
Uspag subgracilis*	Lichen	OPPIC List 2	Found on conifer bark	None area not coastal
Usnea subgracilis*	Lichen	ORBIC List 2, G5, S1		None, area not coastal
		03, 31	and wood, occasionally	
			hardwoods, in maritime	
			habitats. Rarely found	
District the second second	11	OBBIGLISTS	on rock	11.1.9.1
Blepharostoma arachnoideum	Liverwort	ORBIC List 2 G3G4, S2	Moist decayed wood,	Habitat present (mostly forested areas)
arucinioideani		0304, 32	rock, or soil. Known	(mostly lorested areas)
			from NW California to	
6.1		ODDIO!: 1	southwest BC	
Sphaerocarpos hians <sup>R</sup>	Liverwort	ORBIC list 1	Grows on mud of river	None, no rivers or
IIIUIIS		G1, S1	bank (Upper Willamette	streams present
			River). The liverwort is a	
			seasonal ephemeral	
			which is evident in	
			summer and fall, when	
			the water levels are low	

Bruchia flexuosa*	Moss	ORBIC List 2 G4,S1	In the Pacific Northwest is known only from native, degraded in the Willamette Valley and in mud flats around reservoirs. Restricted to low elevations of about 500 feet	None, no mud flats and out of elevational range
Ephemerum serratum	Moss	ORBIC List G4, S1	Occurs on damp disturbed soil, often in old fields, pastures, and along the edges of ponds	None , no water bodies, disturbed soil is mostly associated with roads
Micromitrium synoicum	Moss	ORBIC List 2 G4, S1	Forming small to extensive turfs on beds and banks of seasonal lakes, ponds, and streams at elevations below 800 feet	None, out of elevational range, no water bodies
Physcomitrella patens	Moss	ORBIC List 2 G4, S1	Forming small to extensive turfs on beds and banks of seasonal lakes, ponds, and streams at elevations below 800 feet	None, out of elevational range, no water bodies
Physcomitrium immersum	Moss	ORBIC List 3 G4, S1	Occurs in damp soil in floodplains, mud flats, on the banks of streams, bottoms of dried up reservoirs, and on bare soil in fields and roadsides	None, out of elevational range, no water bodies
Plagiothecium piliferum*	Moss	ORBIC List 3 G5, S3	Occurring in openings among grasses, or forming larger colonies on open expanses of seasonally moist bare soil such as fallow fields or mud flats	Marginal habitat present (meadows)
Racomitrium brevipes*	Moss	ORBIC List 3	Occurs on dry and exposed acidic rocks from 60 -7,000 feet. Known on Marys Peak	Marginal habitat (small amounts of rock on the edge of the meadows)

Tetrapladon mnioides				at 4,000 feet on south	
Tetraplodon mnioides  Moss ORBIC List 3 GS, S3  Ammonnia volume of plant of Callitriche fassettii#  Callitriche plant orachieuris orachieuris plant orachieuris orachieuris plant orachieuris orachieuris plant orachieuris or					
Tetraplodon mnioides				on the edge of	
mnioides  G5, S3  or soil and rotten wood enriched by dung, on roadsides, trails, in dry to moist coniferous forest of various age classes including early seral, and in peatlands  Ammannia plant G5  ORBIC List 3 Wet places, drying ponds, ditch margins; occurs at less than 1,650 feet in elevation  Callitriche fassettii# Vascular plant G1Q  Callitriche Vascular plant G3?  Callitriche Vascular plant G3?  Callitriche Vascular plant G3?  Corrected various age classes including early seral, and in peatlands  Deligate wetland plant present on the plant G3Q  ORBIC List 3 Obligate wetland plant present  None, no wetlands present  None, out of elevational frange  Cypripedium wet) coniferous, deciduous, and broadleaf evergreen forests, openings, and thickets, around shrubs on open slopes; occurs from sea level up to 7,874 feet in elevation  Delphinium pavonaceum#  Delphinium pavonaceum#  Delphinium plant  Delphinium pavonaceum#  Delphinium pavonaceum#  Pavonaceum#  None, out of elevational range  None, out of elevational range				graminoid meadows	
enriched by dung, on roadsides, trails, in dry to moist coniferous forest of various age classes including early seral, and in peatlands  Ammannia Vascular plant G5 Wet places, drying ponds, ditch margins; occurs at less than 1,650 feet in elevation  Callitriche fassettii# Vascular plant G3?  Callitriche Vascular plant G3?  Chloropyron waterifeatures plant G4, S2  Palustre# ORBIC List 1 G4, S2  Clinicifuga elata Nutt. var. elata#*  Cimicifuga elata Nutt. var. elata#*  Cypripedium Montanum*  Vascular montanum*  Vascular plant G4 S3S4  Cypripedium Vascular montanum*  Vascular plant G5 Wetplaces, damp forest margins and roadsides, along shaded streams, rather open to closed woods, mountain hemlock habitats; occurs at 197 to 2953 feet in elevation  Cypripedium wetplaces, occurs from sea level up to 7,874 feet in elevation  Cypripedium Name Vascular plant G10, S1  Cypripedium Wascular montanum*  Vascular plant G10, S1  Cypripedium Vascular plant G10, S1  Cypripedium Name Vascular plant G2  Cypripedium Name Vascular plant G3?  Cypripedium Name Name Name Name Name Name Name Na	Tetraplodon	Moss	ORBIC List 3	On old carnivore dung,	Habitat present
Ammannia Vascular robusta# Plant G3?  Callitriche fassettii# Vascular rochlearis# Plant G3?  Chloropyron maritimum ssp. Palustre# Cimicifuga elata Nutt. var. elata#*  Cypripedium montanum*  Cypripedium montanum*  Delphinium Vascular plant G4, S1  Delphinium pavonaceum#  Delphinium palont Dista G10, ORBIC List 1 plant G4, S1  Delphinium pavonaceum#  Delphinium pavonaceum#  Vascular plant G10, S1  Delphinium pavonaceum#  Vascular plant G4, S1  DORBIC List 3 plant G3?  ORBIC List 1 plant G4, S2  Moist, wooded slopes, damp forest margins and roadsides, along shaded streams, rather open to closed woods, mountain hemlock habitats; occurs at 197  to 2953 feet in elevation  Mesic to dry (rarely wet) coniferous, deciduous, and broadleaf evergreen forests, openings, and thickets, around shrubs on open slopes; occurs from sea level up to 7,874 feet in elevation  None, out of elevational range	mnioides		G5, S3	or soil and rotten wood	(mostly in forested
to moist coniferous forest of various age classes including early seral, and in peatlands  Ammannia Vascular robusta# Plant G5 Wet places, drying ponds, ditch margins; occurs at less than 1,650 feet in elevation Plant G1Q OBBIC List 3 G3? Obligate wetland plant plant of G1Q Obligate wetland plant plant of G3? Obligate wetland plant plant of G4, S2 Obligate wetland plant plant of G4, S4 Obligate wetland plant plant of G4, S4 Obligate wetland plant plant of G4, S4 Obligate wetland plant plant of G4, S2 Obligate wetland plant plant of G4, S2 Obligate wetland plant plant of G4, S4 Obligate wetland plant plant of G4, S4 Obligate wetland plant present one wetlands present of G4, S4 Obligate wetland plant plant of G4, S4 Obligate wetland plant plant of G4, S4 Obligate wetland plant present of G4, S4 Obligate wetland plant present obligate wetland plant present obligate wetland plant present of G4, S4 Obligate wetland plant present				enriched by dung, on	areas)
Ammannia   Vascular robusta#   Vascular plant   GS   Wet places, drying ponds, ditch margins; occurs at less than 1,650 feet in elevation   None, no wetlands present   Vascular trochlearis#   Vascular plant   G32   ORBIC List 3   OBligate wetland plant trochlearis#   ORBIC List 3   OBligate wetland plant plant   ORBIC List 3   Obligate wetland plant present   None, no wetlands present   None, no wetlands present   None, no wetlands present   ORBIC List 1   OBLIGATION   ORBIC List 1   OBLIGATION   ORBIC List 1   ORBIC List 4   ORBIC List 5   OBLIGATION   ORBIC List 4   ORBIC List 5   ORBIC List 6   ORBIC List 1				roadsides, trails, in dry	
Classes including early seral, and in peatlands   Classes including early seral, and in peatlands				to moist coniferous	
Seral, and in peatlands   Seral, and in peatlands				forest of various age	
Ammannia robusta# Vascular plant G5				classes including early	
robusta#       plant       G5       ponds, ditch margins; occurs at less than 1,650 feet in elevation       present, out of elevational range         Callitriche fassettii#       Vascular plant       ORBIC List 3 G1Q       Obligate wetland plant present       None, no wetlands present         Callitriche trochlearis#       Vascular plant       ORBIC List 3 G3?       Obligate wetland plant plant       None, no wetlands present         Chloropyron maritimum ssp. Palustre#       Vascular plant       ORBIC List 1 G4, S2       Obligate wetland plant dampersent       None, no wetlands present         Cimicifuga elata Nutt. var. elata#*       Vascular plant       ORBIC List 4 G4, S4       Moist, wooded slopes, damp forest margins and roadsides, along shaded streams, rather open to closed woods, mountain hemlock habitats; occurs at 197 to 2953 feet in elevation       None, out of elevational range         Cypripedium montanum*       Vascular plant       ORBIC List 4 G4 S3S4       Mesic to dry (rarely wet) coniferous, deciduous, and broadleaf evergreen forests, openings, and thickets, around shrubs on open slopes; occurs from sea level up to 7,874 feet in elevation       Habitat Presen (forested areas)         Delphinium pavonaceum#       Vascular plant       ORBIC List 1 Meanly flat areas in moist, silty soils of the Willamette Valley River       None, out of elevational range				seral, and in peatlands	
Callitriche fassettii# Vascular plant G1Q   ORBIC List 3 G1Q   OBBIC List 3 G1Q   ORBIC List 3 G1Q   OBBIC List 3 G1Q   OBBIC List 3 G1Q   ORBIC List 3 G1Q   OBBIC List 3 G1Q   OBBIC List 3 G1Q   OBBIC List 1 G1Q   OBBIC List 4 G1Q   OBBIC List 1 G1Q   OBBIC	Ammannia	Vascular	ORBIC List 3	Wet places, drying	None, no water features
Callitriche fassettii#   Vascular plant   1,650 feet in elevation	robusta#	plant	G5	ponds, ditch margins;	present, out of
Callitriche fassettii# plant       Vascular plant       ORBIC List 3 G1Q       Obligate wetland plant present       None, no wetlands present         Callitriche trochlearis# plant trochlearis# plant       Vascular plant       ORBIC List 3 G3?       Obligate wetland plant present       None, no wetlands present         Chloropyron maritimum ssp. Palustre#       Vascular plant       ORBIC List 1 G4, S2       Moist, wooded slopes, damp forest margins and roadsides, along shaded streams, rather open to closed woods, mountain hemlock habitats; occurs at 197 to 2953 feet in elevation       None, out of elevational range         Cypripedium montanum*       Vascular plant       ORBIC List 4 G4 S3S4       Mesic to dry (rarely wet) coniferous, deciduous, and broadleaf evergreen forests, openings, and thickets, around shrubs on open slopes; occurs from sea level up to 7,874 feet in elevation       Habitat Presen (forested areas)         Delphinium pavonaceum#       Vascular plant       ORBIC List 1 G1Q, S1       Nearly flat areas in moist, silty soils of the Willamette Valley River       None, out of elevational range				occurs at less than	elevational range
Delphinium plant   Delphinium present				1,650 feet in elevation	
trochlearis#       plant       G3?       Description       present         Chloropyron maritimum ssp. Palustre#       Vascular plant       ORBIC List 1 G4, S2       Obligate wetland plant present       None, no wetlands present         Cimicifuga elata Nutt. var. elata#*       Vascular plant       ORBIC List 4 G4, S4       Moist, wooded slopes, damp forest margins and roadsides, along shaded streams, rather open to closed woods, mountain hemlock habitats; occurs at 197 to 2953 feet in elevation       None, out of elevational range         Cypripedium montanum*       Vascular plant       ORBIC List 4 G4 S3S4       Mesic to dry (rarely wet) coniferous, deciduous, and broadleaf evergreen forests, openings, and thickets, around shrubs on open slopes; occurs from sea level up to 7,874 feet in elevation       Habitat Presen (forested areas)         Delphinium pavonaceum#       Vascular plant       ORBIC List 1 G1Q, S1       Nearly flat areas in moist, silty soils of the Willamette Valley River       None, out of elevational range	Callitriche fassettii#			Obligate wetland plant	· ·
Chloropyron maritimum ssp. Palustre#       Vascular plant       ORBIC List 1 G4, S2       Obligate wetland plant plant       None, no wetlands present         Cimicifuga elata Nutt. var. elata#*       Vascular plant       ORBIC List 4 G4, S4       Moist, wooded slopes, damp forest margins and roadsides, along shaded streams, rather open to closed woods, mountain hemlock habitats; occurs at 197 to 2953 feet in elevation       None, out of elevational range         Cypripedium montanum*       Vascular plant       ORBIC List 4 G4 S3S4       Mesic to dry (rarely wet) coniferous, deciduous, and broadleaf evergreen forests, openings, and thickets, around shrubs on open slopes; occurs from sea level up to 7,874 feet in elevation       (forested areas)         Delphinium pavonaceum#       Vascular plant       ORBIC List 1 G1Q, S1       Nearly flat areas in moist, silty soils of the Willamette Valley River       None, out of elevational range	Callitriche	Vascular	ORBIC List 3	Obligate wetland plant	None, no wetlands
maritimum ssp. Palustre#       plant       G4, S2       Moist, wooded slopes, damp forest margins and roadsides, along shaded streams, rather open to closed woods, mountain hemlock habitats; occurs at 197 to 2953 feet in elevation       None, out of elevational range         Cypripedium montanum*       Vascular plant       ORBIC List 4 G4 S3S4       Mesic to dry (rarely wet) coniferous, deciduous, and broadleaf evergreen forests, openings, and thickets, around shrubs on open slopes; occurs from sea level up to 7,874 feet in elevation       Habitat Presen (forested areas)         Delphinium pavonaceum#       Vascular plant       ORBIC List 1 G1Q, S1       Nearly flat areas in moist, silty soils of the Willamette Valley River       None, out of elevational range		† ·			•
Palustre#       Cimicifuga elata       Vascular plant       ORBIC List 4 G4, S4       Moist, wooded slopes, damp forest margins and roadsides, along shaded streams, rather open to closed woods, mountain hemlock habitats; occurs at 197 to 2953 feet in elevation       None, out of elevational range         Cypripedium montanum*       Vascular plant       ORBIC List 4 G4 S3S4       Mesic to dry (rarely wet) coniferous, deciduous, and broadleaf evergreen forests, openings, and thickets, around shrubs on open slopes; occurs from sea level up to 7,874 feet in elevation       Habitat Presen (forested areas)         Delphinium pavonaceum#       Vascular plant       ORBIC List 1 G1Q, S1       Nearly flat areas in moist, silty soils of the Willamette Valley River       None, out of elevational range				Obligate wetland plant	
Cimicifuga elata Nutt. var. elata#*  Vascular plant  ORBIC List 4 G4, S4  Moist, wooded slopes, damp forest margins and roadsides, along shaded streams, rather open to closed woods, mountain hemlock habitats; occurs at 197 to 2953 feet in elevation  Cypripedium montanum*  Vascular plant  ORBIC List 4 G4 S3S4  Mesic to dry (rarely wet) coniferous, deciduous, and broadleaf evergreen forests, openings, and thickets, around shrubs on open slopes; occurs from sea level up to 7,874 feet in elevation  Delphinium pavonaceum#  Vascular plant  ORBIC List 1 G1Q, S1  Moist, wooded slopes, damp forest margins and roadsides, along shaded streams, rather open to closed woods, mountain hemlock habitats; occurs at 197 to 2953 feet in elevation  Habitat Presen (forested areas)  Form sea level up to 7,874 feet in elevation  None, out of elevational range	•	piant	G4, 52		present
Nutt. var. elata#*  plant  G4, S4  damp forest margins and roadsides, along shaded streams, rather open to closed woods, mountain hemlock habitats; occurs at 197 to 2953 feet in elevation  Cypripedium montanum*  ORBIC List 4 G4 S3S4  G4 S3S4  Mesic to dry (rarely wet) coniferous, deciduous, and broadleaf evergreen forests, openings, and thickets, around shrubs on open slopes; occurs from sea level up to 7,874 feet in elevation  Delphinium pavonaceum#  ORBIC List 1 Saray flat areas in moist, silty soils of the Willamette Valley River  damp forest margins and roadsides, along shaded streams, rather open to closed woods, mountain hemlock habitats; occurs at 197 to 2953 feet in elevation  Mesic to dry (rarely wet) coniferous, deciduous, and broadleaf evergreen forests, openings, and thickets, around shrubs on open slopes; occurs from sea level up to 7,874 feet in elevation  None, out of elevational range		Vascular	ORBIC List 4	Moist, wooded slopes,	None, out of elevational
and roadsides, along shaded streams, rather open to closed woods, mountain hemlock habitats; occurs at 197 to 2953 feet in elevation  Cypripedium montanum*  Vascular plant  G4 S3S4  ORBIC List 4 G4 S3S4  Wesic to dry (rarely wet) coniferous, deciduous, and broadleaf evergreen forests, openings, and thickets, around shrubs on open slopes; occurs from sea level up to 7,874 feet in elevation  Delphinium pavonaceum#  ORBIC List 1 Nearly flat areas in moist, silty soils of the Willamette Valley River  And roadsides, along shaded streams, rather open to closed woods, mountain hemlock habitats; occurs at 197 to 2953 feet in elevation  Mesic to dry (rarely wet) coniferous, deciduous, and broadleaf evergreen forests, openings, and thickets, around shrubs on open slopes; occurs from sea level up to 7,874 feet in elevation  None, out of elevational range		plant	G4, S4	•	
shaded streams, rather open to closed woods, mountain hemlock habitats; occurs at 197 to 2953 feet in elevation  Cypripedium montanum*  Vascular plant  G4 S3S4  Wesic to dry (rarely wet) coniferous, deciduous, and broadleaf evergreen forests, openings, and thickets, around shrubs on open slopes; occurs from sea level up to 7,874 feet in elevation  Delphinium pavonaceum#  Vascular plant  ORBIC List 1 ORBIC List 1 Mearly flat areas in moist, silty soils of the Willamette Valley River				,	
Open to closed woods, mountain hemlock habitats; occurs at 197 to 2953 feet in elevation  Cypripedium montanum*  Vascular plant  G4 S3S4  Wet) coniferous, deciduous, and broadleaf evergreen forests, openings, and thickets, around shrubs on open slopes; occurs from sea level up to 7,874 feet in elevation  Delphinium pavonaceum#  Vascular plant  ORBIC List 1 G1Q, S1  Nearly flat areas in moist, silty soils of the Willamette Valley River  Open to closed woods, mountain hemlock habitats; at 197  to 2953 feet in elevation  Mesic to dry (rarely wet) coniferous, (forested areas)  forested, areas)  Habitat Presen (forested areas)  Forested, areas in moist, silty soils of the Willamette Valley River					
Cypripedium montanum*  Vascular plant  ORBIC List 4 G4 S3S4  Mesic to dry (rarely wet) coniferous, deciduous, and broadleaf evergreen forests, openings, and thickets, around shrubs on open slopes; occurs from sea level up to 7,874 feet in elevation  Delphinium pavonaceum#  Vascular plant  ORBIC List 1 ORBIC List 1 Mearly flat areas in moist, silty soils of the Willamette Valley River  mountain hemlock habitats; occurs at 197 to 2953 feet in elevation  Mesic to dry (rarely wet) coniferous, deciduous, and broadleaf evergreen forests, openings, and thickets, around shrubs on open slopes; occurs from sea level up to 7,874 feet in elevation  None, out of elevational range					
Cypripedium montanum*  Vascular plant  G4 S3S4  ORBIC List 4 Mesic to dry (rarely wet) coniferous, deciduous, and broadleaf evergreen forests, openings, and thickets, around shrubs on open slopes; occurs from sea level up to 7,874 feet in elevation  Delphinium pavonaceum#  Vascular plant  ORBIC List 1 Nearly flat areas in moist, silty soils of the Willamette Valley River  to 2953 feet in elevation  Mesic to dry (rarely wet) coniferous, (forested areas)  forestes, openings, and thickets, around shrubs on open slopes; occurs from sea level up to 7,874 feet in elevation  None, out of elevational range				•	
Cypripedium montanum*Vascular plantORBIC List 4 G4 S3S4Mesic to dry (rarely wet) coniferous, deciduous, and broadleaf evergreen forests, openings, and thickets, around shrubs on open slopes; occurs from sea level up to 7,874 feet in elevationHabitat Presen (forested areas)Delphinium pavonaceum#Vascular plantORBIC List 1 G1Q, S1Nearly flat areas in moist, silty soils of the Willamette Valley RiverNone, out of elevational range				habitats; occurs at 197	
montanum*  plant  G4 S3S4  wet) coniferous, deciduous, and broadleaf evergreen forests, openings, and thickets, around shrubs on open slopes; occurs from sea level up to 7,874 feet in elevation  Delphinium pavonaceum#  Vascular plant  ORBIC List 1 G1Q, S1  Nearly flat areas in moist, silty soils of the Willamette Valley River  (forested areas)  (forested areas)  None, out of elevational range				to 2953 feet in elevation	
montanum*  plant  G4 S3S4  wet) coniferous, deciduous, and broadleaf evergreen forests, openings, and thickets, around shrubs on open slopes; occurs from sea level up to 7,874 feet in elevation  Delphinium pavonaceum#  Vascular plant  ORBIC List 1 G1Q, S1  Mearly flat areas in moist, silty soils of the Willamette Valley River  (forested areas)  (forested areas)  None, out of elevational range	Cypripedium	Vascular	ORBIC List 4	Mesic to dry (rarely	Habitat Presen
broadleaf evergreen forests, openings, and thickets, around shrubs on open slopes; occurs from sea level up to 7,874 feet in elevation  Delphinium pavonaceum#  Vascular plant  G1Q, S1  Droadleaf evergreen forests, openings, and thickets, around shrubs on open slopes; occurs from sea level up to 7,874 feet in elevation None, out of elevational moist, silty soils of the Willamette Valley River		plant	G4 S3S4	wet) coniferous,	(forested areas)
forests, openings, and thickets, around shrubs on open slopes; occurs from sea level up to 7,874 feet in elevation  Delphinium pavonaceum#  Vascular plant  ORBIC List 1 Mearly flat areas in moist, silty soils of the Willamette Valley River  Mone, out of elevational range				deciduous, and	
thickets, around shrubs on open slopes; occurs from sea level up to 7,874 feet in elevation  Delphinium pavonaceum#  ORBIC List 1 Nearly flat areas in moist, silty soils of the Willamette Valley River  thickets, around shrubs on open slopes; occurs from sea level up to 7,874 feet in elevation  None, out of elevational range				broadleaf evergreen	
thickets, around shrubs on open slopes; occurs from sea level up to 7,874 feet in elevation  Delphinium pavonaceum#  Vascular plant  G1Q, S1  Willamette Valley River  thickets, around shrubs on open slopes; occurs from sea level up to 7,874 feet in elevation  None, out of elevational range				_	
from sea level up to 7,874 feet in elevation  Delphinium pavonaceum#  Vascular plant  G1Q, S1  From sea level up to 7,874 feet in elevation  None, out of elevational moist, silty soils of the Willamette Valley River					
from sea level up to 7,874 feet in elevation  Delphinium pavonaceum#  Vascular plant  G1Q, S1  From sea level up to 7,874 feet in elevation  None, out of elevational moist, silty soils of the Willamette Valley River				on open slopes; occurs	
Delphinium pavonaceum#Vascular plantORBIC List 1 G1Q, S1Nearly flat areas in moist, silty soils of the Willamette Valley RiverNone, out of elevational range					
pavonaceum# plant G1Q, S1 moist, silty soils of the Willamette Valley River range				7,874 feet in elevation	
Willamette Valley River	Delphinium	Vascular	ORBIC List 1	Nearly flat areas in	None, out of elevational
Willamette Valley River	pavonaceum#	plant	G1Q, S1	moist, silty soils of the	range
floodplains; occurs from				Willamette Valley River	
				floodplains; occurs from	

			150 to 400 feet in	
5: 1	1	000101111	elevation	
Diplacus tricolor3	Vascular plant	ORBIC List 2 G4, S2	Obligate wetland plant	None, no wetlands present in survey area
Enemion stipitatum*	Vascular plant	ORBIC List 4 G4, S3	Shaded shrubby areas, oak woodlands, and moist deciduous or mixed evergreen forests, occasionally in open pastures; occurs from 656 to 4,921 feet in elevation	Marginal habitat present (forested areas)
Erigeron decumbens#	Vascular plant	ORBIC List 1 G1, S1	Seasonally flooded bottomland prairies and well-drained upland prairies; Elevation: 240 to 950 feet	None, out of elevational range
Erythronium revolutum#*	Vascular plant	ORBIC List 4 G4G5, S4	Shaded stream banks, river terraces, wet places in forests; Elevation: 0-1969 feet	None, no water features present or significantly wet places in forested areas
Horkelia congesta. ssp. Congesta#	Vascular plant	ORBIC List 1 G4, S2	Wet to dry remnant prairies, generally near valley bottoms, or on balds of low hills in oakconifer woodlands, generally on volcanic soil; Elevation: 263 to 2297 feet	None, no oak conifer woodlands present
Howellia aquatilis#	Vascular plant	ORBIC List 1 G3, S1	Obligate wetland plant	None,no wetlands present
Hydrocotyle verticillata#	Vascular plant	ORBIC List 2 G4G5, S1	Obligate wetland plant	None, no wetland present
Lathyrus holochlorus#	Vascular plant	ORBIC List 1 G2?, S2	Prairie edge/oak savanna/prairie-oak woodland; Elevation: 984 to 1969	None, no oak savanna or prarie oak woodland present in survey area
Lipocarpha micrantha#	Vascular plant	ORBIC List 2 G5?, S1	Obligate wetland plant	None, no wetlands present
Lomatium bradshawii#	Vascular plant	ORBIC List 1 G2, S2	Wet prairie habitats in clay soil or substrates having a dense clay layer below the surface, in flooded praries near	None, no wetlands or stream channels present

Lupinus oreganus	Vascular plant	ORBIC List 1 G2, S2	creeks and small rivers, and in shallow well-drained soils underlain by basalt, usually in vernal wetlands or along stream channels  Upland prairie remnants and ecotones between grasslands and forest, in heavy well-drained soils elevation: < 2750 feet	Marginal habitat present (meadows)
Montia howellii#*	Vascular plant	ORBIC List 4 G3G4, S3S4	Moist woods; Elevation: 0 to 1640 feet	None, out of elevational range
Navarretia willamettensis#	Vascular plant	ORBIC List 1 G1, S1	Margins of ponds and lakes, bottoms of ephemeral streams and pools, and wet clay flats	None, no water bodies or wetlands
Poa laxiflora	Vascular plant	ORBIC List 4 G3G4, S3	Moist areas including riparian zones, bogs, seeps and springs. Tolerates partial to full shade and associates with western hemlock; Elevation: 55 to 3800 feet	Near edge of 1-mile buffer, west of BPA communications site Some small areas of habitat with enough moisture to support <i>Poalaxiflora are</i> present in the forested locations
Potamogeton robbinsii#* Pyrrocoma racemose var. racemossa#	Vascular plant Vascular plant	ORBIC List 3 G5 ORBIC List 2 G5, S2?	Obligate wetland plant  Coastal valleys and marshes, neutral or saline soils; Elevation: 0 to 984feet	None, no wetlands present  None, out of elevational range
Rotala ramosior#  Sclerolinem	Vascular plant Vascular	ORBIC List 3 G5 ORBIC List 3	Obligate wetland plant  Vernally moist	None, no wetlands present  Marginal habitat
digynum	plant	G5	meadows, equally likely to occur in wetlands and non-wetlands; Elevation: 984 to 6234 feet	present (meadow)
Sidalcea campestris#*	Vascular plant	ORBIC List 4 G4, S4	Open shrub lands, meadows, hedgerows, prairies; Elevation: 131 to 656 feet	None, outside of elevational range

Sidalcea	Vascular	ORBIC List 1,	Open prairie remnants	None
nelsoniana#	plant	G2G3, S2	along margins of	(out of elevational
	P. S. S. S.	0=00,0=	steams, sloughs,	range)
			ditches, roadsides,	
			fence rows, , drainage	
			swales and fallow fields;	
			Elevation: 140 to 2000	
			feet	
Sisyrinchium	Vascular	ORBIC List 1	Grassy areas, openings	Marginal habitat
hitchcockii	plant	G2, S1	in woods, mostly where	present
			somewhat dry later in	(forest and meadow
			season; of conservation	areas)
			concern; Elevation: 656	
			to 3281 feet	
Taraxia ovata#	Vascular	ORBIC List 2	Mixed conifer forest;	None, outside
	plant	G3G4, S1	Elevation: < 1640 feet	elevational range
Utricularia gibba#	Vascular	ORBIC List 2,	Obligate wetland plant	None, no wetlands
	plant	G5, S1		present
Viola praemorsa	Vascular	ORBIC List 3	Found in vernally moist	Habitat present
ssp. Praemorsa*	plant	G5	soil, slopes, meadows,	(forest and meadow
			conifer forest,	areas)
			sagebrush; Elevation:	
			400 to 7349 feet	
Wolffia borealis#	Vascular	ORBIC List 2	Obligate wetland plant	None, no wetlands
orgina borcanon	plant	G5, S1	Salgate Wetland plant	present
Wolffia	Vascular	ORBIC List 3	Obligate wetland plant	None, no wetlands
brasiliensis#*	plant	G5	J	present
Wolffia	Vascular	ORBIC List 2,	Obligate wetland plant	None, no wetlands
Columbiana#	plant	G5, S1		present

## ATTACHMENT 4 - VASCULAR AND NON-VASCULAR PLANT SPECIES AND FUNGI ON THE SNF AND SALEM DISTRICT BLM SENSITIVE PLANT LISTS

SNF and BLM Sensitive plant species list obtained from ISSSSP query, and their potential to occur on SNF and Salem District BLM lands. Potential to occur defined as follows:

Low = not on ORBIC, and has only one suspected with no documented occurrences on SNF or Salem District BLM lands Moderate = Occurs on ORBIC or has at least one documented occurrence on SNF or Salem District BLM lands High= occurs on ORBIC and has one documented and one suspected, or two documented occurrences on SNF or Salem District BLM lands

Oregon Department of Agriculture/Oregon Department of Fish and Wildlife state designations: SC = state candidate; ST = state threatened; SE = state endangered. Federal ESA Status designations: FT = Federally threatened; FE = Federally Endangered.

		Potential to Occur on SNF and Salem	Federal	
Scientific Name	Common Name	District BLM Lands	ESA Status	ODA/ODFW Status
Lichens and Mosses				
Anaptychia crinalis	hanging fringe lichen	Moderate	None	None
Andreaea nivalis	Schofield's Andreaea moss	Moderate	None	None
Andreaea schofieldiana	moss	Low	None	None
Anomobryum julaceum	Anomobryum moss	Moderate	None	None
Anthelia julacea	alpine silverwort (liverwort)	Low	None	None
Barbilophozia barbata	liverwort	Moderate	None	None
Blepharostoma arachnoideum	liverwort	Low	None	None
Bruchia bolanderi	Bolander's pygmy moss (Bolander's candle moss)	Low	None	None
Bryoria bicolor	lichen	Moderate	None	None
Bryoria pseudocapillaris (formerly B. spiralifera)	horse hair lichen	Moderate	None	None
Bryoria subcana	lichen	Moderate	None	None
Bryum calobryoides	moss	Low	None	SC
Buellia oidalea	disc lichen	Low	None	None
Calicium adspersum	lichen	Low	None	None
Calicium quercinum	lichen	Low	None	None
Caloplaca stantonii	Stanton's orange lichen	Low	None	None
Calypogeia sphagnicola	liverwort	Low	None	None
Campylopus schmidii	moss	Moderate	None	None

Scientific Name	Common Name	Potential to Occur on SNF and Salem District BLM Lands	Federal ESA Status	ODA/ODFW Status
Campylopus subulatus	awl-leaved swan-neck moss	Moderate	None	None
Cephaloziella spinigera	liverwort	Low	None	None
Cladidium bolanderi	lichen	Moderate	None	None
Cynodontium jenneri	Jenner's dog-tooth moss	Moderate	None	None
Encalypta brevicollis	extinguisher moss	Moderate	None	None
Encalypta brevipes	moss	Moderate	None	None
Entosthodon fascicularis	moss	Low	None	None
Ephebe solida	lichen	Moderate	None	None
Ephemerum serratum	serrated earth-moss	Low	None	None
Fissidens fontanus	moss	Low	None	None
Grimmia anomala	Grimmia dry rock moss	Moderate	None	None
Grimmia lisae	Flett's dry rock moss	Moderate	None	None
Gymnomitrion concinnatum	liverwort	Low	None	None
Haplomitrium hookeri	liverwort	Moderate	None	None
Herbertus aduncus ssp.				
aduncus	liverwort	Low	None	None
Herbertus dicranus	Pacific scissorleaf liverwort	Low	None	None
Heterodermia japonica	Japanese centipede lichen	Low	None	None
Heterodermia leucomelos	chin strap lichen	Moderate	None	None
Heterodermia sitchensis	seaside centipede (Lichen)	Low	None	None
Hygrobiella laxifolia	liverwort	Low	None	None
Hypogymnia pulverata	tube lichen	Low	None	None
Hypogymnia subphysodes	Austral bone lichen	Low	None	None
Hypotrachyna riparia	riparian loop lichen	Low	None	None
lwatsukiella leucotricha	moss	Low	None	None
Kurzia makinoana	liverwort	Low	None	None
Lecanora caesiorubella ssp. merrillii	Merrill's rim lichen	Moderate	None	None
Leioderma sorediatum	lichen	Moderate	None	None
Leptogium burnetiae	Burnet's skin lichen	Low	None	None

Calandifia Nama	Common Name	Potential to Occur on SNF and Salem	Federal	ODA (ODEIW Status
Scientific Name	Common Name	District BLM Lands	ESA Status	ODA/ODFW Status
Leptogium cyanescens	lichen	Moderate	None	None
Leptogium platynum	skin lichen	Moderate	None	None
Limbella fryei	moss	Low	None	None
Lobaria linita	lichen	Moderate	None	None
Lophozia gillmanii	Gillman's pawwort (liverwort)	Low	None	None
Lophozia laxa	stream ladderwort	Moderate	None	None
Marsupella emarginata var. aquatica	(robust rustwort; liverwort)	Low	None	None
Melanelia commixta	lichen	Low	None	None
Metzgeria violacea	liverwort	Moderate	None	None
Microcalicium arenarium	rock broom (sandwort microcalicium, lichen)	Low	None	None
Micromitrium synoicum	micromitrium moss	Low	None	None
Niebla cephalota	lichen	Moderate	None	None
Ochrolechia subplicans ssp. subplicans	crabseye lichen	Moderate	None	None
Pannaria rubiginella	lichen	Moderate	None	None
Pannaria rubiginosa	Brown-eyed shingle Lichen	Low	None	None
Physcomitrella patens	physcomitrella moss	Low	None	None
Physcomitrium immersum	immersed bladder-moss	Low	None	None
Pilophorus nigricaulis	lichen	Moderate	None	None
Plagiochila semidecurrens var. alaskana	liverwort	Low	None	None
Plagiothecium cavifolium	moss	Low	None	None
Pohlia bolanderi	Bolander's thread-moss	Low	None	None
Pohlia ludwigii	Ludwig's thread-moss	Low	None	None
Polytrichastrum sexangulare var. sexangulare	northern haircup (moss)	Low	None	None
Polytrichum strictum	moss	Low	None	None
Porella vernicosa ssp. fauriei	Pacific scalemoss (liverwort)	Low	None	None

		Potential to Occur on SNF and Salem	Federal	
Scientific Name	Common Name	District BLM Lands	ESA Status	ODA/ODFW Status
Preissia quadrata	blister ribbon (narrow mushroom-headed liverwort)	Low	None	None
Racomitrium ryszardii	moss	Low	None	None
Radula brunnea	brown flatwort (liverwort)	Moderate	None	None
Ramalina pollinaria	lichen	Low	None	None
Rhytidiadelphus subpinnatus	moss	Low	None	None
Rhytidium rugosum	crumpled-leaf moss	Moderate	None	ST
Rosulabryum gemmascens	moss	Low	None	None
Scapania gymnostomophila	liverwort	Low	None	SC
Schaereria dolodes	tricky lecidea (lichen)	Low	None	None
Sclerophora peronella	lichen	Moderate	None	None
Scouleria marginata	moss	Low	None	None
Sigridea californica	California dirina (lichen)	Low	None	None
Sphaerocarpos hians	liverwort	Low	None	ST
Sphagnum oregonense	moss	Low	None	None
Stereocaulon spathuliferum	chalk foam (snow lichen)	Low	None	None
Sticta arctica	lichen	Moderate	None	None
Sticta weigelii	lichen	Low	None	ST
Teloschistes flavicans	lichen	Moderate	None	None
Tetraphis geniculata	moss	Low	None	None
Thamnobryum neckeroides	moss	Moderate	None	None
Thelomma mammosum	rock nipple lichen (doll's eye)	Low	None	None
Tholurna dissimilis	lichen	Low	None	None
Tortella fragilis	moss	Low	None	None
Trichostomum tenuirostre var. tenuirostre	moss	Low	None	None
Triquetrella californica	three-ranked knob moss	Low	None	ST
Tritomaria quinquedentata	liverwort	Low	None	None
Umbilicaria rigida	rigid naval lichen	Low	None	ST

Scientific Name	Common Name	Potential to Occur on SNF and Salem District BLM Lands	Federal ESA Status	ODA/ODFW Status
Usnea lambii	zebra beard (banded beard, lichen)	Low	None	None
Usnea nidulans	lichen	Moderate	None	None
Fungi				
Acanthophysium farlowii	fungus	Moderate	None	None
Albatrellus avellaneus	fungus	Moderate	None	None
Albatrellus caeruleoporus	fungus	Low	None	None
Albatrellus dispansus	fungus	Low	None	None
Albatrellus skamanius	fungus	Low	None	None
Amanita novinupta	fungus	Moderate	None	None
Balsamia nigrans	fungus	Low	None	None
Boletus regius	fungus	Low	None	None
Brauniellula albipes	fungus	Low	None	None
Bridgeoporus nobilissimus	giant polypore fungus	High	None	None
Chamonixia caespitosa	fungus	High	None	None
Choiromyces alveolatus	fungus	Low	None	None
Chrysomphalina grossula	fungus	High	None	None
Clavariadelphus subfastigiatus	fungus	Low	None	None
Clavulina castaneopes var. lignicola	fungus	Low	None	None
Clitocybe subditopoda	fungus	Moderate	None	None
Conocybe subnuda	fungus	Low	None	None
Cortinarius barlowensis	fungus	Low	None	None
Cortinarius cyanites	fungus	Moderate	None	None
Cortinarius depauperatus	fungus	Moderate	None	None
Cortinarius pavelekii	fungus	Low	None	None
Cystangium idahoensis (=Martellia idahoensis)	fungus	High	None	None
Dendrocollybia racemosa	fungus	Low	None	None
Elaphomyces asperulus	fungus	Moderate	None	None
Elaphomyces decipiens	fungus	Low	None	None

		Potential to Occur on SNF and Salem	Federal	
Scientific Name	Common Name	District BLM Lands	ESA Status	ODA/ODFW Status
Elaphomyces reticulatus	fungus	Low	None	None
Elaphomyces subviscidus	fungus	Low	None	None
Endogone oregonensis	fungus	Moderate	None	None
Fevansia aurantiaca	fungus	Low	None	None
Gastroboletus imbellus	fungus	Low	None	None
Gastroboletus ruber	fungus	Moderate	None	None
Gastrolactarius camphoratus	fungus	High	None	None
Gastrolactarius crassus	fungus	Low	None	None
Genea compacta	fungus	Low	None	None
Glomus pubescens	fungus	Low	None	None
Gymnomyces nondistincta	fungus	Low	None	None
Hebeloma occidentale	fungus	Low	None	None
Hydnotrya inordinata	fungus	Low	None	None
Hydropus marginellus	fungus	Moderate	None	None
Hygrophorus albicarneus	fungus	Low	None	None
Hygrophorus albiflavus	fungus	Low	None	None
Leptonia caesiocincta	fungus	Low	None	None
Leptonia subeuchroa	fungus	Low	None	None
Leptonia violaceonigra	fungus	Low	None	None
Leucogaster odoratus	fungus	Low	None	None
Lyophyllum acutipes	fungus	Low	None	None
Lyophyllum furfurellum	fungus	Low	None	None
Lyophyllum lubricum	fungus	Low	None	None
Lyophyllum pallidum	fungus	Low	None	None
Lyophyllum solidipes	fungus	Low	None	None
Macowanites chlorinosmus	fungus	Low	None	None
Martellia medlockii	fungus	Low	None	None
Melanogaster natsii	fungus	Moderate	None	None
Mycena gaultheri	fungus	Low	None	None
Mycena quinaultensis	fungus	Low	None	None

		Potential to Occur on SNF and Salem	Federal	
Scientific Name	Common Name	District BLM Lands	ESA Status	ODA/ODFW Status
Mycena tenax	fungus	High	None	None
Mythicomyces corneipes	fungus	Low	None	None
Octaviania macrospora	fungus	Low	None	None
Omphalina isabellina	fungus	Low	None	None
Otidea smithii	fungus	High	None	None
Phaeocollybia californica	fungus	High	None	None
Phaeocollybia dissiliens	fungus	High	None	None
Phaeocollybia gregaria	fungus	High	None	None
Phaeocollybia lilacifolia	fungus	High	None	None
Phaeocollybia oregonensis	fungus	High	None	None
Phaeocollybia pseudofestiva	fungus	High	None	None
Phaeocollybia radicata	fungus	Moderate	None	None
Phaeocollybia sipei	fungus	Moderate	None	None
Phaeocollybia spadicea	fungus	Moderate	None	None
Podostroma alutaceum	fungus	Moderate	None	None
Pseudaleuria quinaultiana	fungus	Moderate	None	SE
Pseudorhizina californica	fungus	Low	None	SC
Radiigera bushnellii	fungus	Low	None	None
Ramaria abietina	fungus	Moderate	None	SC
Ramaria amyloidea	fungus	Moderate	None	None
Ramaria conjunctipes var.	fungus			
sparsiramosa		Moderate	None	None
Ramaria gelatiniaurantia	fungus	Moderate	None	None
Ramaria gracilis	fungus	Low	None	None
Ramaria largentii	fungus	Low	None	None
Ramaria maculatipes	fungus	Moderate	None	None
Ramaria rainierensis	fungus	Low	None	None
Ramaria rubella forma blanda	fungus	Low	None	SE
Ramaria rubribrunnescens	fungus	High	None	SE
Ramaria suecica	fungus	Moderate	None	None

Scientific Name	Common Name	Potential to Occur on SNF and Salem District BLM Lands	Federal ESA Status	ODA/ODFW Status
Rhizopogon abietis	fungus	Low	None	None
Rhizopogon alexsmithii	fungus	Low	None	SC
Rhizopogon atroviolaceus	fungus	Low	None	None
Rhizopogon brunneiniger	fungus	Low	None	SE
Rhizopogon clavitisporus	fungus	Low	None	None
Rhizopogon ellipsosporus	fungus	Low	None	SC
Rhizopogon exiguus	fungus	High	None	SE
Rhizopogon inquinatus	fungus	Low	None	None
Rhizopogon masoniae	fungus	Low	None	None
Rhizopogon rogersii	fungus	Low	None	None
Rhizopogon semireticulatus	fungus	Low	None	None
Rhizopogon subcinnamomeus	fungus	Low	None	SE
Rhizopogon subradicatus	fungus	Low	None	SC
Rickenella swartzii	fungus	High	None	None
Sarcodon fuscoindicus	fungus	High	None	None
Squamanita paradoxa	fungus	Low	None	None
Stagnicola perplexa	fungus	Low	None	SC
Stephensia bynumii	fungus	Low	None	None
Stropharia albivelata	fungus	Moderate	None	None
Tricholomopsis fulvescens	fungus	Low	None	None
Tuber asa	fungus	High	None	SC
Tuber pacificum	fungus	Moderate	None	ST
Urnula craterium	fungus	Low	None	SC
Vibrissea truncorum	fungus	Moderate	None	None

Vascular Plants				
Abronia umbellata ssp. breviflora	pink sand-verbena	Moderate	None	SE
Agrostis howellii	Howell's bentgrass	Low	None	SC

		Potential to Occur on SNF and Salem	Federal	
Scientific Name	Common Name	District BLM Lands	ESA Status	ODA/ODFW Status
Anemone oregana var. felix	bog anemone	Low	None	None
Artemisia pycnocephala	coastal sagewort	Low	None	None
Atriplex gmelinii	Gmelin's saltbush	Low	None	None
Brodiaea terrestris	dwarf brodiaea	Low	None	None
Calamagrostis breweri	Brewer's reedgrass	Low	None	None
Cardamine pattersonii	Saddle Mountain bittercress	Moderate	None	SC
Carex brevicaulis	short stemmed sedge	Low	None	None
Carex comosa	bristly sedge (bottlebrush sedge)	Low	None	None
Carex livida	pale sedge	Low	None	None
Carex macrocephala	bighead sedge	Moderate	None	None
Carex macrochaeta	large-awn sedge	Low	None	None
Carex pluriflora	many-flowered sedge	Low	None	None
Castilleja chambersii	Chamber's paintbrush	Low	None	None
Castilleja levisecta	golden paintbrush	Low	FT	SE
Chloropyron maritimum ssp. palustre	Pt. Reyes bird's-beak	Moderate	None	SE
Cicendia quadrangularis	timwort	Low	None	None
Coptis trifolia	three-leaf goldthread	Low	None	None
Corydalis aquae-gelidae	cold-water corydalis	Moderate	None	SC
Cyperus acuminatus	short-pointed cyperus	Low	None	None
Delphinium leucophaeum	white rock larkspur	Low	None	SE
Delphinium nuttallii	Nutall's larkspur	Low	None	None
Delphinium oreganum	Willamette Valley larkspur	Low	None	SC
Delphinium pavonaceum	peacock larkspur	Low	None	SE
Diplacus tricolor (Mimulus tricolor)	three-colored monkeyflower	Low	None	None
Dodecatheon austrofrigidum	frigid shootingstar	Moderate	None	None
Douglasia laevigata	smooth-leaved douglasia	Low	None	None
Elatine brachysperma	short seeded waterwort	Low	None	None

Scientific Name	Common Name	Potential to Occur on SNF and Salem District BLM Lands	Federal ESA Status	ODA/ODFW Status
Erigeron decumbens var. decumbens	Willamette Valley daisy	Low	FE	SE
Erigeron howellii	Howell's daisy	Low	None	SC
Erigeron peregrinus var. peregrinus	wandering daisy	Low	None	None
Eriophorum chamissonis	russet cotton-grass	Low	None	None
Erythronium elegans	Coast Range fawn-lily	High	None	ST
Eucephalus gormanii	Gorman's aster	Moderate	None	None
Filipendula occidentalis	queen-of-the-forest	Low	None	SC
Fritillaria camschatcensis	black lily	Moderate	None	None
Geum triflorum var. campanulatum	western red avens	Low	None	None
Gilia millefoliata	seaside gilia	Low	None	None
Horkelia congesta ssp. congesta	shaggy horkelia	Low	None	SC
Howellia aquatilis	water howellia	Low	FT	None
Huperzia miyoshiana	Pacific fir-moss	Low	None	None
Hydrocotyle verticillata	whorled marsh-pennywort	Moderate	None	None
Impatiens ecornuta	spurless jewelweed (Spurless touch-me-not)	Low	None	None
Iris tenax var. gormanii	Gorman's iris	Moderate	None	None
Juncus kelloggii	Kellogg's rush	Low	None	None
Lathyrus holochlorus	thin-leaved peavine	Moderate	None	None
Lewisia columbiana var. columbiana	Columbia lewisia	Low	None	None
Lewisia columbiana var. rupicola	rosy lewisia	Low	None	None
Lilium occidentale	western lily	Low	FE	SE
Limonium californicum	western marsh-rosemary	Low	None	None
Lipocarpha micrantha	small-flowered lipocarpha	Low	None	None
Lomatium bradshawii	Bradshaw's desert parsley	Low	FE	SE
Lupinus oreganus	Kincaid's lupine	Low	FT	ST

		Potential to Occur on SNF and Salem	Federal	
Scientific Name	Common Name	District BLM Lands	ESA Status	ODA/ODFW Status
Lycopodiella inundata	bog club-moss	Moderate	None	None
Lycopodium complanatum	ground cedar	Low	None	None
Micranthes hitchcockiana	Saddle Mt. saxifrage	Low	None	SC
Microseris bigelovii	coast microseris	Low	None	None
Myrica gale	sweet bayberry	Low	None	None
Ophioglossum pusillum	Adder's-tongue	Moderate	None	None
Packera flettii	Flett's groundsel	Low	None	None
Phacelia argentea	silvery phacelia	Low	None	ST
Plantago macrocarpa	North Pacific plantain (Alaska plantain)	Low	None	None
Poa laxiflora	loose-flowered bluegrass	High	None	None
Poa unilateralis ssp. pachypholis	ocean bluff bluegrass	Low	None	None
Polystichum californicum	California sword-fern	Low	None	None
Pyrrocoma racemosa var.		Law	Nava	News
racemosa	racemose pyrrocoma	Low	None	None
Rhynchospora alba	white beakrush	Moderate	None	None
Romanzoffia thompsonii	Thompson's mistmaiden	Low	None	None
Rotala ramosior	lowland toothcup	Low	None	None
Scheuchzeria palustris ssp. americana	Scheuchzeria	Low	None	None
Schoenoplectus subterminalis	water clubrush	Moderate	None	None
Scirpus pendulus	drooping bulrush	Low	None	None
Sericocarpus rigidus	white-topped aster	Low	None	ST
Sidalcea hendersonii	Henderson's sidalcea (checkermallow)	Low	None	None
Sidalcea hirtipes	bristly-stemmed sidalcea	Moderate	None	SC
Sidalcea nelsoniana	Nelson's checker-mallow	Moderate	FT	ST
Silene douglasii var. oraria	Cascade Head catchfly	Low	None	ST
Sisyrinchium sarmentosum	pale blue-eyed grass	Low	None	SC
Stellaria humifusa	creeping chickweed	Low	None	None

		Potential to Occur on SNF and Salem	Federal	
Scientific Name	Common Name	District BLM Lands	ESA Status	ODA/ODFW Status
Streptopus streptopoides	Kruhsea	Low	None	None
Sullivantia oregana	Oregon sullivantia	Low	None	SC
Taraxia ovata	golden eggs (Suncup)	Low	None	None
Utricularia gibba	humped bladderwort	Moderate	None	None
Utricularia minor	lesser bladderwort	Low	None	None
Utricularia ochroleuca	northern bladderwort	Low	None	None
Wolffia borealis	dotted water-meal	Low	None	None
Wolffia columbiana	Columbia water-meal	Low	None	None

## **ATTACHMENT 5 - TARGET SURVEY SPECIAL-STATUS SPECIES LIST**

USFS and BLM Sensitive plant species list returned from ISSSSP query, and their potential to occur at the West Point Spur Project area. Potential to occur within Project area designations are as follow: Low = not on ORBIC, and has only one suspected with no documented occurrences on SNF or BLM lands; Moderate = Occurs on ORBIC or has at least one documented occurrence; High= occurs on ORBIC and has one documented and one suspected, or two documented occurrences on SNF and BLM lands. Oregon Department of Agriculture/Oregon Department of Fish and Wildlife state designations are as follow: SC = state candidate; ST = state threatened; SE = state endangered.

		Potential to Occur in the	Federal ESA	ODA/ODFW
Scientific Name	Common Name	Project Area	Status	Status
Fungi				
Bridgeoporus nobilissimus	noble polypore	High	None	None
Chamonixia caespitosa	Fungus	High	None	None
Chrysomphalina grossula	Fungus	High	None	None
Cortinarius barlowensis	Fungus	Moderate	None	None
Cystangium idahoensis (=Martellia idahoensis)	Fungus	High	None	None
Elaphomyces subviscidus	Fungus	Low	None	None
Gastrolactarius camphoratus	Fungus	High	None	None
Melanogaster natsii	Fungus	Low	None	None
Mycena tenax	Fungus	High	None	None
Otidea smithii	Fungus	High	None	None
Phaeocollybia californica	Fungus	High	None	None
Phaeocollybia dissiliens	Fungus	High	None	None
Phaeocollybia lilacifolia	Fungus	High	None	None
Phaeocollybia gregaria	Fungus	High	None	None
Phaeocollybia oregonensis	Fungus	High	None	None
Phaeocollybia pseudofestiva	Fungus	High	None	None
Phaeocollybia sipei	Fungus	Low	None	None
Phaeocollybia spadicea	Fungus	Low	None	None
Podostroma alutaceum	Fungus	Low	None	None
Pseudorhizina californica	Fungus	Low	None	None
Ramaria rubribrunnescens	Fungus	High	None	SE

		Potential to Occur in the	Federal ESA	ODA/ODFW
Scientific Name	Common Name	Project Area	Status	Status
Rhizopogon exiguus	Fungus	High	None	SE
Rickenella swartzii	Fungus	High	None	None
Sarcodon fuscoindicus	Fungus	High	None	None
Tuber asa	Fungus	High	None	SC
Bryophytes				
Andreaea schofieldiana	Moss	Low	None	None
Bryum calobryoides	Bryum moss	Low	None	None
Encalypta brevicollis	extinguisher moss	Low	None	None
Entosthodon fascicularis	Moss	Low	None	None
Grimmia anomala	Moss	Low	None	None
Haplomitrium hookerii	Liverwort	Moderate	None	None
Schistostega pennata	schistostega moss	Low	None	None
Tetraphis geniculata	tetraphis moss	Low	None	None
Lichen				
Bryoria subcana	Lichen	Moderate	None	None
Hypogymnia duplicate	Lichen	Low	None	None
Lobaria linita	lung lichen	Low	None	None
Lobaria linita var. tenuoir	Lichen	Low	None	None
Pseudocephellaria malotta	Lichen	High	None	None
Pseudocyphellaria rainierensis	Lichen	Low	None	None
Tholurna dissimilis	urn lichen	Low	None	None
Vascular Plants				
Castelleja levisecta	golden paintbrush	Low	Threatened	SE
Cypropedium montanum	mountain lady's slipper	Moderate	None	None
Enemion stipitatum	Siskiyou false rue	Moderate	None	None
Erigeron decumbens	Willamette daisy	Low	Endangered	SE
Erythronium elegans	Coast Range fawn-lily	High	None	ST
Lomatium bradshawii	Bradshaw's desert-parsley	Low	Endangered	SE
Lupinus oreganus	Kincaid's lupine	Low	Threatened	ST

Scientific Name	Common Name	Potential to Occur in the Project Area	Federal ESA Status	ODA/ODFW Status
Navarretia williamettensis	Willamette navarrretia	Moderate	None	None
Poa laxiflora	loose-flowered bluegrass	High	None	None
Sclerolinen digynum	Northwestern yellow flax	Moderate	None	none
Sidalcea nesoniana	Nelson's checker-mallow	Low	Threatened	ST
Sisyrinchium hitchcockii	Hitchcock's blue eyed grass	Moderate	None	None
Viola praemorsa ssp. praemorsa	Canary violet	Moderate	None	None

# **ATTACHMENT 6 - TARGET NOXIOUS WEED SPECIES**

Scientific Name	Common Name	Designation*
Abutilon theophrasti	velvetleaf	В
Acaena novae-zelandiae	biddy-biddy	В
Aegilops triuncialis	barbed goatgrass	A, T
Alliaria petiolata	garlic mustard	B, T
Amorpha fruticosa	indigo bush	В
Brachypodium sylvaticum	false brome	В
Carduus pycnocephalus	Italian thistle	В
Carthamus Ianatus	woolly distaff thistle	A, T
Centaurea calcitrapa	purple starthistle	A, T
Centaurea iberica	Iberian starthistle	A, T
Centaurea pratensis	meadow knapweed	В
Centaurea solstitialis	yellow starthistle	В
Centaurea stoebe (C. maculosa)	spotted knapweed	B, T
Cirsium arvense	Canada thistle	В
Cirsium vulgare	bull thistle	В
Clematis vitalba	old man's beard	В
Conium maculatum	poison hemlock	В
Convolvulus arvensis	field bindweed	B, T
Cortaderia jubata	Jubata grass	В
Cuscuta spp.	dodder	В
Cyperus rotundus	purple nutsedge	А
Cytisus scoparius	Scotch broom	В
Cytisus striatus	Portuguese broom	B, T
Daphne laureola	spurge laurel	В
Dipsacus laciniatus	cutleaf teasel	В
Echium plantagineum	Paterson's curse	A, T
Erica lusitanica	Spanish heath	В
Euphorbia esula	leafy spurge	В, Т
Euphorbia oblongata	oblong spurge	A, T
Fallopia japonica (Polygonum)	Japanese knotweed	В
Fallopia sachalinensis (Polygonum)	giant knotweed	В
Galega officinalis	goatsrue	A, T
Genista monspessulana	french broom	В
Hedera helix	English ivy	В
Heracleum mantegazzianum	giant hogweed	Α, Τ
Hypericum perforatum	St. Johnswort	В
Impatiens glandulifera	policeman's helmet	В

Isatis tinctoria	Dyer's woad	В
Lamiastrum galeobdolon	yellow archangel	В
Lathyrus latifolius	perennial peavine	В
Linaria dalmatica	dalmatian toadflax	B, T
Lythrum salicaria	purple loosestrife	В
Onopordum acanthium	Scotch thistle	В
Phragmities australis ssp. australis	common reed	В
Pilosella aurantiacum (Hieracium)	orange hawkweed	A, T
Pilosella caespitosum (Hieracium)	meadow hawkweed	B, T
Pilosella pilosella (Hieracium)	mouse-ear hawkweed	A, T
Pilosella piloselloides (Hieracium)	king-devil hawkweed	A
Polygonum polystachyum	Himalayan knotweed	В
Potentilla recta	sulfur cinquefoil	В
Pueraria lobata	kudzu	A, T
Ranunculus ficaria	lesser celandine	В
Rubus armeniacus (R. procerus, R.	Armenian (Himalayan)	В
discolor)	blackberry	
Senecio jacobaea (Jacobaea vulgaris)	tansy ragwort	B, T
Taeniatherum caput-medusae	Medusahead rye	В
Trapa natans	European water chestnut	А
Tribulus terrestris	puncturevine	В
Tussilago farfara	coltsfoot	А
Ulex europaeus	gorse	B, T

<sup>\*</sup>Designation definitions: A= designates populations small enough for eradication or containment; B= designates management of species with limited distribution in some counties; T= designates priority targets for control for Oregon State.

# ATTACHMENT 7 - 2018 VASCULAR PLANTS OBSERVED

Life form	Family	Botanical name	Common Name	CODE	CPI Site	Road FS	Road City	New BPA Site	Nativity	Ownership	Habitat
Shrub	Aceraceae	Acer circinatum	vine maple	ACCI		Х	Х		native	USFS/City	Meadow
Tree	Aceraceae	Acer macrophyllum	bigleaf maple	ACMA3		Х			native	USFS	Meadow
Forb	Apiaceae	Osmorhiza purpurea	purple sweetroot	OSPU	Х	Х		Χ	native	USFS/City	Both
Forb	Aristolochiaceae	Asarum caudatum	British Colombia wildginger	ASCA2		Х			native	USFS	Meadow
Forb	Asteraceae	Achillea millefolium	common yarrow	ACMI2	Х	Х	Х	Х	native	USFS/City	Meadow
Forb	Asteraceae	Adenocaulon bicolor	American trailplant	ADBI	Х		Х		native	City	Forest
Forb	Asteraceae	Agoseris grandiflora	bigflower agoseris	AGGR	Х	Х	Х	Х	native	USFS/City	Meadow
Forb	Asteraceae	Anaphalis margaritacea	western pearly everlasting	ANMA	Х	Х	Х	Х	native	USFS/City	Meadow
Forb	Asteraceae	Cirsium edule	edible thistle	CIED	Х				native	City	Meadow
Forb	Asteraceae	Leucanthemum vulgare	oxeye daisy	LEVU	Х	Х	Х	Х	not native	USFS/City	Meadow
Forb	Asteraceae	Matricaria discoidea	disc mayweed	MADI6			Х		not native	City	Meadow
Forb	Asteraceae	Mycelis muralis	wall-lettuce	MYMU		Х	Х		not native	USFS/City	Meadow
Forb	Asteraceae	Senecio jacobaea	stinking willie	SEJA		Х	Х		not native	USFS/City	Meadow
Forb	Asteraceae	Senecio triangularis	arrowleaf ragwort	SETR	Х	Х		Х	native	USFS/City	Forest
Forb	Berberidaceae	Achlys triphylla	sweet after death	ACTR	Х	Х		Х	native	USFS/City	Forest
Shrub	Berberidaceae	Mahonia aquifolium	hollyleaved barberry	MAAQ2		Х			native	USFS	Meadow
Shrub	Berberidaceae	Mahonia nervosa	Cascade barberry	MANE2	Х		Х	Х	native	City	Forest
Forb	Berberidaceae	Vancouveria hexandra	white insideout flower	VAHE	Х		Х	Х	native	City	Forest
Tree	Betulaceae	Alnus rubra	red Alder	ALRU2		Х			native	USFS	Meadow
Shrub	Betulaceae	Corylus cornuta	beaked hazelnut	COCO6		Х			native	USFS	Meadow
Shrub	Celastraceae	Paxistima myrsinites	Oregon boxwood	PAMY	Х				native	City	Meadow
Forb	Clusiaceae	Hypericum perforatum	common St. Johnswort	НҮРЕ	Х	Х	Х	Х	not native	USFS/City	Meadow
Gram	Cyperaceae	Carex californica	California sedge	CACA9	Х	Х	Х	Х	native	USFS/City	Meadow
Gram	Cyperaceae	Carex hoodii	Hood's sedge	CAHO5	Х			Х	native	City	Forest
Gram	Cyperaceae	Carex mertensii	Marten's sedge	CAME6				Х	native	City	Forest

Life form	Family	Botanical name	Common Name	CODE	CPI Site	Road FS	Road City	New BPA Site	Nativity	Ownership	Habitat
Forb	Cucurbitaceae	Marah oreganus	coastal manroot	MAOR3		Х			native	USFS	Meadow
Forb	Dennstaedtiaceae	Pteridium aquilinum	western brackenfern	PTAQ	Х	Х	Х	Χ	native	USFS/City	Forest
Forb	Dryopteridaceae	Polystichum munitum	western swordfern	POMU	Х	Х	Х	Х	native	USFS/City	Forest
Shrub	Ericaceae	Vaccinium parvifolium	red huckleberry	VAPA	Х	Х		Х	native	USFS/City	Forest
Forb	Fabaceae	Lotus parviflorus	smallflower bird's-foot trefoil	LOPA81			х		native	City	Forest
Forb	Fabaceae	Lupinus polyphyllus	bigleaf lupine	LUPO2		Х			native	USFS	Meadow
Forb	Fabaceae	Lupinus rivularis	riverbank lupine	LURI	Х	Х	Х	Χ	native	USFS/City	Meadow
Forb	Fabaceae	Trifolium repens	white clover	TRRE3	Х	Х	Х		not native	USFS/City	Meadow
Forb	Fabaceae	Vicia sativa	garden vetch	VISA	Х		Х	Х	not native	City	both
Shrub	Fagaceae	Chrysolepis chrysophylla	giant chinquapin	CHCH7	Х				native	City	Forest
Forb	Fumariaceae	Dicentra formosa	Pacific bleeding heart	DIFO	Х	Х		Χ	native	USFS/City	both
Shrub	Grossulariaceae	Ribes lacustre	prickly currant	RILA	Х				native	City	Forest
Shrub	Grossulariaceae	Ribes sanguineum	redflower current	RISA		Х			native	City	Forest
Forb	Hydrophyllaceae	Phacelia heterophylla	varileaf phacelia	PHHE2		Х			native	USFS	Meadow
Forb	Iridaceae	Iris tenax	toughleaf iris	IRTE	Х	Х	Х	Х	native	USFS/City	Meadow
Gram	Juncaceae	Luzula comosa ssp comosa	Pacific woodrush	LUCO6	Х	Х		Х	native	USFS/City	Forest
Gram	Juncaceae	Luzula parviflor	smallflowered woodrush	LUPA4	х			Χ	native	City	Forest
Forb	Liliaceae	Calochortus tolmiei	Tolmi star-tulip	CATO	Х		Х	Х	native	City	Meadow
Forb	Liliaceae	Clintonia uniflora	bride's bonnet	CLUN2	Х			Х	native	City	Forest
Forb	Liliaceae	Lilium columbianum	Columbia lily	LICO	Х		Х	Х	native	City	Meadow
Forb	Liliaceae	Maianthemum racemosum	feathery false lilly of the valley	MARA7		Х			native	USFS	Meadow
Forb	Liliaceae	Maianthemum stellatum	starry false lily of the valley	MAST4	Х	Х	х	Х	native	USFS/City	Forest
Forb	Liliaceae	Prosartes smithii	largeflower fairybells	PRSM	Х			Х	native	City	Forest
Forb	Liliaceae	Streptopus amplexifolius	claspleaf twistedstalk	STAM2	Х				native	City	Forest
Forb	Liliaceae	Trillium ovatum	Pacific trillium	TROV2	Х	Х		Х	native	USFS/City	Forest
Forb	Liliaceae	Veratrum californicum	California false hellebore	VECA2				Х	native	City	Forest

Life form	Family	Botanical name	Common Name	CODE	CPI Site	Road FS	Road City	New BPA Site	Nativity	Ownership	Habitat
Forb	Onagraceae	Chamerion angustifolium	fireweed	CHANA2	Χ	Х	Х	Х	native	USFS/City	Forest
Forb	Orchidaceae	Listera caurina	northwestern twayblade	LICA10		Х		Х	native	USFS/City	Meadow
Forb	Oxalidaceae	Oxalis trilliifolia	threeleaf woodsorrel	OXTR	Х			Х	native	City	Forest
Tree	Pinaceae	Abies amabilis	Pacific silver fir	ABAM	Х			Х	native	City	Forest
Tree	Pinaceae	Abies grandis	grand fir	ABGR	Х	Х	Х	Х	native	USFS/City	Forest
Tree	Pinaceae	Abies procera	noble fir	ABPR	Х	Х	Х	Х	native	USFS/City	Forest
Tree	Pinaceae	Pseudotsuga menziesii	Douglas-fir	PSME	Х	Х	Х	Х	native	USFS/City	Forest
Tree	Pinaceae	Tsuga heterophylla	western hemlock	TSHE	Х	Х		Х	native	USFS/City	Forest
Forb	Plantaginaceae	Plantago lanceolata	narrowleaf plantain	PLAA	Х	Х	Х	Х	not native	USFS/City	Meadow
Forb	Plantaginaceae	Plantago major	common plantain	PLMA2			Х		not native	City	Meadow
Gram	Poaceae	Agrostis exarata	spike bentgrass	AGEX	Х	Х	Х		native	USFS/City	Forest
Gram	Poaceae	Aira caryophyllea	siver hairgrass	AICA		Х	Х		not native	USFS/City	Meadow
Gram	Poaceae	Bromus sitchensis	Alaska brome	BRSI	Х	Х	Х		native	USFS/City	Forest
Gram	Poaceae	Bromus spp.	bromus species	BROMU	Х			Х	unknown	City	Meadow
Gram	Poaceae	Cynosurus echinatus	bristly dogstail grass	CYEC			Х		not native	City	Meadow
Gram	Poaceae	Dactylis glomerata	ochardgrass	DAGL	Х			Х	native	City	Meadow
Gram	Poaceae	Danthonia californicu	California oatgrass	DACA3			Х		native	City	Meadow
Gram	Poaceae	Elymus glaucus	blue wildrye	ELGL				Х	native	City	Meadow
Gram	Poaceae	Festuca idahoensis	Idaho fescue	FEID	Х	Х	Х	Х	native	USFS/City	Meadow
Gram	Poaceae	Festuca rubra ssp commutata	red fesue	FERU2	Х		Х		both	City	Forest
Gram	Poaceae	Lolium perenne ssp perrene	perrenial ryegrass	LOPEP			х		Both	City	Forest
Gram	Poaceae	Poa pratensis	Kentucky bluegrass	POPR	Х	Х	Х		both	USFS/City	Meadow
Gram	Poaceae	Poa secunda	Sandberg bluegrass	POSE			Χ	Χ	native	City	Forest
Forb	Polemoniaceae	Microsteris gracilis	slender phlox	MIGR	Х	Х	Х	Х	native	USFS/City	Meadow
Forb	Polygonaceae	Rumex acetosella	common sheep sorrel	RUAC3	Х	Χ	Х	Х	not native	USFS/City	Meadow
Forb	Portulacaceae	Claytonia sibirica	Siberian springbeauty	CLSI2	Χ	Χ	Χ	Х	native	USFS/City	Forest
Forb	Primulaceae	Trientalis latifolia	broadleaf starflower	TRLA6	Х			Х	native	City	Forest

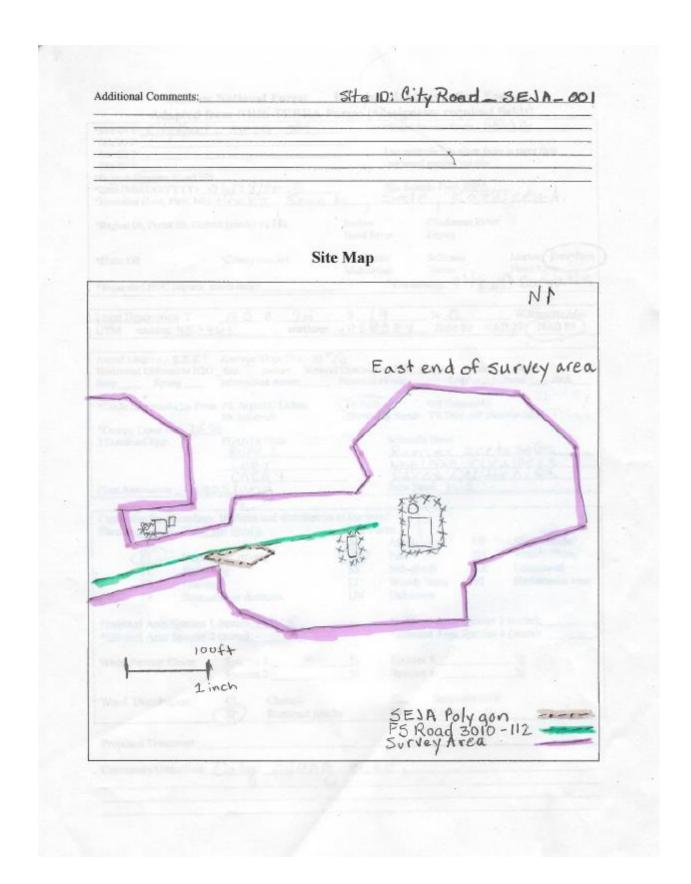
Life form	Family	Botanical name	Common Name	CODE	CPI Site	Road FS	Road City	New BPA Site	Nativity	Ownership	Habitat
Forb	Ranunculaceae	Anemone deltoidea	Columbian windflower	ANDE3	Х				native	City	Forest
Forb	Ranunculaceae	Aquilegia formosa	western columbine	AQFO		Х			native	USFS	Meadow
Forb	Ranunculaceae	Coptis lancionata	Oregon goldenthread	COLA3		Х		Х	native	USFS/City	Forest
Forb	Ranunculaceae	Delphinium nuttallii	upland larkspur	DENU3	Х		Х		native	City	Meadow
Forb	Rosaceae	Amelanchier alnifolia	Saskatoon serviceberry	AMAL2				Х	native	City	Meadow
Forb	Rosaceae	Fragaria virginiana	Virginia strawberry	FRVIP2	Х	Х	Х	Х	native	USFS/City	Meadow
Shrub	Rosaceae	Holodiscus discolor	oceanspray	HODI	Х	Х	Х	Х	native	USFS/City	Forest
tree	Rosaceae	Malus spp.	commercial apple species	MALUS		Х			not native	USFS	Forest
Shrub	Rosaceae	Prunus emarginata	bitter cherry	PREM			Х		native	City	Meadow
Shrub	Rosaceae	Rosa gymnocarpa	dwarf rose	ROGY	Х	Х	Х	Х	native	USFS/City	Forest
Forb	Rosaceae	Rubus parviflorus	thimbleberry	RUPA		Х	Х	Х	native	USFS/City	Forest
Shrub	Rosaceae	Rubus ursinus	California blackberry	RUUR	Х	Х	Х	Х	native	USFS/City	Forest
Forb	Rubiaceae	Galium trifidum	threepetal bedstraw	GATR2			Х	Х	native	City	Forest
Forb	Rubiaceae	Galium triflorum	fragrent bedstraw	GATR3	Х	Х	Х	Х	native	USFS/City	Forest
Fob	Saxifragaceae	Heuchera chlorantha	tall alumroot	HECH		Х			native	USFS	Meadow
Forb	Scrophulariaceae	Castilleja hispida	harsh Indian paintbrush	CAHI9		Х			native	USFS	Meadow
Forb	Scrophulariaceae	Collinsia parviflora	blue eyed Mary	COPA3		Х			native	USFS	Meadow
Forb	Scrophulariaceae	Digitalis purpurea	purple foxglove	DIPU	Х	Х	Х	Х	not native	USFS/City	both
Forb	Scrophulariaceae	Penstemon cardwellii	Cardwell's beardtongue	PECA16	Х	Х	Х	Х	native	USFS/City	Forest
Forb	Scrophulariaceae	Scrophularia oregana	Oregon figwort	SCOR		Х	Х	Х	native	USFS/City	both
Forb	Violaceae	Viola adunca	Violet family	VIAD	Х		Х	Х	native	City	Forest
Forb	Violaceae	Viola glabella	pioneer violet	VIGL	Х	Х	Х	Х	native	USFS/City	Forest

# **ATTACHMENT 8 - FIELD DATA FORMS**

- Gorack	a. a. la.								
Habitat Type <u>FoveS</u>	Date								
Observers Sean Perks Ka	thleen Sale								
Locations CPI site, edge of site to the north teast.  (Describe) New BPA site - Northern 2/3 of site									
Ecological Condition	V								
Plant Composition and structure:									
CPI: late seral plant composition NEW BPA: City Road: FS Road Alternated fores Introduced Species Cover:									
New BPA: 9	100								
FS+City road: &									
Disturbance:	f C A - Later and an and								
CPI + New BIA: Low disturbance city Road:	except for a few cut + downed uncut								
FS Road: Low dietusbanes	except for the use of the roadbed								
Circle 1: High Moderate Low									
	ring late seral plant composition and structure, minimal								
disturbance, and <5% estimated cover introduced (no	on-native) species.								
"Moderate" ecological condition will be used for are	as having incomplete or skewed plant community structure and								
composition, most likely due to disturbance factors.	Introduced species may be well represented, with up to								
approximately 25% cover.	•								
"Low" ecological condition will be used for communi	ties with substantially altered plant composition and structure.								
These will be areas dominated by weed and/or "incre	easer" species with greater than 25% cover, and/or have relatively								
sparse vegetation with high bare ground cover and a	mple evidence of past disturbance.								
Dominant Species									
Trees	Shrub								
Abjes procera	Holodiscus discolor								
Psuedotsuga menziesii	Sambucus racemosa								
Touga heterophula (Now BPA)									
Touga heterophylla (Now BPA)									
Forb	Grass								
Mianthemum stellatatum	Key								
oxalis trillifolia									

Habitat Type Meadow Date 05/26									
Observers Sean Perks, Kath leen Sale									
Observers Sean Perks Kath len Sale Locations CPI site: most of site where there were or buildings or forest, (Describe) Page % of site - most by southern 1/3 of site.									
Ecological Condition									
Plant Composition and structure:  CPI - Miel to Cate seral structure with forbs + graminoids.  New BPA - 1 " FS + City Road Alternating for ested + meadow									
Introduced Species Cover:									
New BPA - 6% of a single species HYPE.									
Roads - 10% HYPEASEJA									
COTI + NOVIRON - Little sign of magest disturbance mages in									
in front of communication building which has very little regetation									
F5+ City Ronds weeds in meadow, roadside or is middle of road									
Dad 5 do									
"High" ecological condition will be used for areas having late seral plant composition and structure, minimal									
disturbance, and <5% estimated cover introduced (non-native) species.									
"Moderate" ecological condition will be used for areas having incomplete or skewed plant community structure and									
composition, most likely due to disturbance factors. Introduced species may be well represented, with up to									
approximately 25% cover.									
"Low" ecological condition will be used for communities with substantially altered plant composition and structure.  These will be areas dominated by weed and/or "increaser" species with greater than 25% cover, and/or have relatively									
sparse vegetation with high bare ground cover and ample evidence of past disturbance.									
Dominant Species									
Trees Shrub									
Trees Shrub									
Forb Grass									
Forb Rumex aceto sella  Grass  Carex californica									
Forb Rumex aceto sella Lupinus rivularis Fragavia virainiana (in some parts)  Shrub  Grass Carex californica Festuca idahoensis									
Forb Rumex aceto sella Lupinus rivularis  Grass Carex californica Festuca idahoensis									


Siuslaw National Forest **Invasive Plant Inventory Form** Adapted from NRIS TERRA Forms (\*designates required fields) \*Site ID 1: City Road - SEJA-001 \*Weed Species Code: SECA Site ID 2: Site ID 3: Use multiple IDs when there is more than Site ID 4: one weed species per site. \*Project: Noxious Weed EIS \*Date (MM/DD/YYYY): 06/29/2018 Site Sample Type: INPA \*Examiner (Last, First, MI): Per \*Region 06, Forest 06, District (circle) NIA Clackamas River Barlow Hood River Zigzag Marion Benton Hood River \*State: OR Clackamas Jefferson \*County (circle) Multnomah Wasco Corvalis \*Ownership: Ci \*Watershed HUC (aquatic weeds only): Legal Description T Willamette Mer UTM casting: 45 4461 northing: 4928384 Zone 10 NAD 276 **NAD 83** Aspect (degrees): 22.2 Average Slope (%); 10 % Vertical Distance to H2O: Unk Horizontal Distance to H2O: \_ feet \_\_\_ meters meters Intermittent stream Perennial stream Lake Pond. \*Circle Dominant Life Form AL AlgaeLC Lichen FB Forb GR Graminoid SH Woody Shrub TR Tree NP Non-vascular SS Subshrub \*Canopy Cover (%): 25 % 3 Dominant Spp. PLANTS Code Scientific Name RVAC 2 Rungex Carex C Plant Association: grassland Seral Stage: Circle one for phenology, lifeform and distribution of the weed. Phenology: Forbs and Shrubs Life Form: AL. Algae NP Non-vascular Vegetative, rosette FB Forb SH Woody Shrub Flowering SS Sub-shrub Graminoid F2 GR F3 Fruiting Woody liana LI VI Herbaceous vine F4 Senescent or dormant Unknown \*Infested Area Species 1 (acres): 0.025 \*Infested Area Species 3 (acres): \*Infested Area Species 2 (acres):\_ \*Infested Area Species 4 (acres): Weed Percent Cover: Species 1: Species 3: Species 2: Species 4: Weed Distribution: Scattered even Clumpy SP Scattered patchy LI Linear Proposed Treatment: Comments/Directions:



Siuslaw National Forest **Invasive Plant Inventory Form** Adapted from NRIS TERRA Forms (\*designates required fields) Site ID 1: CPI\_HYPE -001 \*Weed Species Code: HYPE Site ID 2: Site ID 3: Use multiple IDs when there is more than Site ID 4: one weed species per site. \*Project: Noxious Weed EIS Site Sample Type: INPA \*Date (MM/DD/YYYY): 06/26/2018 Moore Lynda K. \*Examiner (Last, First, MI): Solle Perks, Sean \*Region 06, Forest 06, District (circle) N/P Clackamas River Barlow Hood River Zigzag \*State: OR \*County (circle) Clackamas Jefferson Marion Hood River Multnomah Wasco + City \*Watershed HUC (aquatic weeds only): N/A \*Ownership: USFS 20 S Legal Description T Sw Willamette Mer UTM casting: 45 northing: 9283 Zone 10 NAD 27 (NAD 83 Aspect (degrees): 120° Average Slope (%): 15% Horizontal Distance to H2O: feetUKN meters Vertical Distance to H2O: VAL Spring \_\_\_\_ Intermittent stream\_ Perennial stream Lake Pond \*Circle Dominant Life Form AL AlgaeLC Lichen GR Graminoid FB)Forb SS Subshrub Woody Shrub TR Tree NP Non-vascular \*Canopy Cover (%): 90° 3 Dominant Spp. PLANTS Code Scientific Name Rumex aceto sello Lupinus rivulari Seral Stalge: Mid Plant Association: Circle one for phenology, lifeform and distribution of the weed. Phenology: Forbs and Shrubs Life Form: AL Algae NP Non-vascular FB Vegetative, rosette Forb SH Woody Shrub Flowering SS Sub-shrub GR. Graminoid F3 Fruiting Woody liana LI VI Herbaceous vine Senescent or dormant UN Unknown \*Infested Area Species 1 (acres): 0.9 octe \*Infested Area Species 3 (acres): \*Infested Area Species 2 (acres): \*Infested Area Species 4 (acres): Weed Percent Cover: Species 1: Species 3: Species 2: Species 4: Weed Distribution: Clumpy SE Scattered even LI Scattered patchy Linear Proposed Treatment: Bis contro Comments/Directions: On the down ni South

site ID: CPI\_HYPE\_001 Site Map 1 inch HYPE Polygon FS Road 3010-211 Jurvey boundry

Siuslaw National Forest **Invasive Plant Inventory Form** Adapted from NRIS TERRA Forms (\*designates required fields) Site ID 1: FSROAD\_SEJA\_001 \*Weed Species Code: SEJA Site ID 2: Site ID 3: Use multiple IDs when there is more than Site ID 4: one weed species per site. \*Project: Noxious Weed EIS \*Date (MM/DD/YYYY): 06 28 20 18 \*Examiner (Last, First, MI): Per K5, Sean H Site Sample Type; INPA Kathleen \*Region 06, Forest 06, District (circle) N/A Barlow Clackamas River Hood River Zigzag \*State: OR \*County (circle) Clackamas Jefferson Marion Bentan Multnomah Wasco Hood Rive \*Watershed HUC (aquatic weeds only): \*Ownership: USF Legal Description T 125 20 1/4 SW Willamette Mer UTM easting: 453 980 492834 northing: Zone 10 NAD 27 / NAD 83 Aspect (degrees): Average Slope (%); Horizontal Distance to H2O: feet / meters Vertical Distance to H2O: UKV meters Intermittent stream\_ Perennial stream Lake Pond \*Circle Dominant Life Form AL AlgaeLC Lichen FB Forb GR Graminoid SS Subshrub SH Woody Shrule TR Tree NP Non-vascular \*Canopy Cover (%): 66 3 Dominant Spp. ANTS Code Scientific Name Pseudotsuga Holodicus discolor Acer circinatum Seral Stage: Late Plant Association: Circle one for phenology, lifeform and distribution of the weed. Phenology: Forbs and Shrubs Life Form: Algae NP Non-vascular Vegetative, rosette FB Forb SH Woody Shrub Flowering 88 Sub-shrub GR Graminoid F3 Fruiting Woody liana LI VI Herbaceous vine Senescent or dormant UN Unknown \*Infested Area Species 1 (acres): 0,4 \*Infested Area Species 3 (acres): \*Infested Area Species 2 (acres): \*Infested Area Species 4 (acres): Weed Percent Cover: Species 1: Species 3: Species 2: Species 4: Weed Distribution: CL Clumpy SE Scattered even Scattered patchy Linear Proposed Treatment: the edges Comments/Directions:



## **ATTACHMENT 9 RESUMES**

## Lynda Moore

Natural Resource Specialist USDA Forest Service Pacific Northwest Region Portland, Oregon

<b>Education:</b>	
M. S. 2009	Environmental Sciences and Management, Portland State University, Portland, Oregon
B. S. 2006	Botany, Oregon State University, Corvallis, Oregon
<b>Employment:</b>	
2014 to Present	Natural Resource Specialist, USDA Forest Service Region 6 Restoration Services Team, Portland, Oregon (8/25/2014 to present, GS-11, Competitive service with permanent tenure)
2014 to 2014	Botanist, USDA Forest Service TEAMS Enterprise Unit, Bend, Oregon (5/5/2014 to 8/25/2014, GS-9, Permanent Seasonal Appointment)
2013 to 2014	Botanist, USDA Forest Service Region 6 Restoration Services Team, Bend, Oregon (5/11/2013 to 4/25/2014, GS-11, Detail)
2013 to 2013	Botanist, USDA Forest Service Region 6 Restoration Services Team, Bend, Oregon
2011 to 2013	(7/22/2013 to 8/17/2013, GS-9, Temporary Inner Service Agreement) Botanist, USDA Forest Service TEAMS Enterprise Unit, Portland, Oregon (4/24/2011 to 7/22/2013, GS-9, Permanent Seasonal Appointment)
2010 to 2011	Biological Science Technician- Plants, USDA Forest Service TEAMS Enterprise Unit, Portland, Oregon
2009 to 2010	(6/18/2010 to 10/16/2010, GS-7, Temporary Seasonal Appointment) Research Associate, Portland State University Center for Lakes and Reservoirs, Portland, Oregon
2006 to 2009	Graduate Student Research Assistant, Portland State University, Portland, Oregon
2006 to 2008 2004 to 2006	Research Associate, Earth Design Consultants, Inc., Corvallis, Oregon Undergraduate Student Worker, Oregon State University, Oregon Flora Project, Corvallis, Oregon
2001 to 2004 2001 to 2002 1999 to 2001	Loader and Pick-Off, United Parcel Service, Portland, Oregon Tile Setter, Mad Dog Construction, Portland, Oregon Associate Vice President, Manager, Kasch's Garden Centers and Nurseries, Inc., Portland, Oregon
1994 to 1999	Sales Associate, Assistant Manager, Kasch's Garden Centers and Nurseries, Inc., Portland, Oregon

Invited Presentations: (\* denotes presenting author)

2017	USDA Forest Service International Programs Forest Landscape Restoration
	Seminar, Bend, Oregon. "Design, implementation, and partnerships for non-
	forested restoration projects", LK Moore.
2016	7th Annual Native Plants Conference, Vancouver, Washington. "Revegetation
	with an emphasis on pollinator conservation: resources for practitioners", LK
	Moore* and ME Horning.
2016	7th Annual Native Plants Conference, Vancouver, Washington. "The art,
	science, and humiliation of restoration", LE Riley* and LK Moore*
2015	Advanced biology class, Access to Success Program, University of Montana,
	Helena, Montana. "Botany, a senescing science", LK Moore.
2010	Urban Pest Management Course, Oregon City, Oregon. "Aquatic weeds:
	Identification and treatment", LK Moore
2009	The Society for Northwestern Vertebrate Biology and the Washington Chapter
	of the Wildlife Society joint annual meeting, Stevenson, Washington. "Current
	status of four invasive plant species", LK Moore* and Vanessa Howard*.

## **Training and Certifications:**

2017	S1 Mobile Android Field Collection Training, Portland, Oregon
	G
2016	Western Grasses Identification Workshop, Portland, Oregon
2016	Eastern Grasses Identification Workshop, Bend, Oregon
2015	Contracting Officer Representative II, Bend, Oregon
2015	Wetland Construction, State College, Pennsylvania
2015	Wetland Delineation, Whitefish, Montana
2014	Contracting Officer Representative I, Bend, Oregon
2012	Trailer Towing Certification

#### Sean Perks

**USDA Forest Service** 

Dorena Genetic Resource Center

#### Summarv

- Skill in native species restoration, seed and vegetation collection, plant identification, and outplanting.
- Experience working in and leading a team to grow, weed, fertilize, prune, and maintain a large volume of plants in a controlled nursery environment.
- Effective leader with experience directing student work crews in a Southwestern white pine epigenetic common garden study, and leading vegetation collection and outplanting work crews.
- Safe and effective tree climber instructor skillful in climbing trees for purpose of collecting seed for genetic testing, reforestation, hurricane relief, and wildlife surveys.
- Aid in the completion of revegetation plans and vegetation survey reports to effectively complete restoration projects.

#### **Education**

### Northern Arizona University, Flagstaff, Arizona Graduated: December 2015

MS - Climate Science and Solutions Professional Science Masters Program

This Professional Science Masters program integrates science into professional settings. This applied program was molded to my interests of understanding the link between plants, climate, and disease.

- Initiated a Southwestern white pine (SWWP) distribution model based on future projected
- Developed GIS maps documenting climate and elevation gradients to determine ideal seed collection sites
- Directed environmental science undergraduate students in applied biological fieldwork
- Collected, grew, and measured thousands of seeds for climate change and disease resistance research

### Northern Arizona University, Flagstaff, Arizona Graduated: May 2014

BS - Environmental Science - Biology Emphasis

Relevant course work:

- Sustainable Botany
- Organic Chemistry
- Ecological Niche Modeling
- Biochemistry
- Conservation Biology
- Climate Dynamics
- Forest Measurements
- Environmental Ecology
- Atmosphere and Hydrosphere
   Biology / microbiology lab

#### **Work Experience**

Forest Service Detail: El Yunque National Forest Puerto Rican Parrot Hurricane Relief November 6<sup>th</sup> 2017 – December 4<sup>th</sup> 2017

Assist with the recovery, repair, and construction of artificial parrot nests, and parrot viewing platforms after hurricane Maria in El Yunque National forest for the endangered Puerto Rican Parrot program.

- Locate and assess damage of artificial parrot nests and viewing platforms in a dense rainforest environment
- Recover pieces of broken nests/platforms, and climb trees to recover parts or assess integrity of intact nests/platforms

- Choose new trees to install or build new nests/platforms, and install climbing spikes on new trees for easier future access
- Safely climb trees to install or rebuild artificial parrot nests and parrot viewing platforms
- Climb trees to install rigging lines for a broken 12" iron water pipeline that restored water to nearby town
- Use machete daily to rebuild/reopen trails and access points

## Forest Service: Dorena Genetic Resource Center January 2017 – Present

Assist nursery crew leader in maintaining plant quality and nursery operations. Collect and grow/propagate native plants from cuttings and seed and outplant them for restoration purposes.

- Lead work crews on vegetation collection and outplanting trips
- Participate in completion of vegetation surveys and use dichotomous keys to identify plant species
- Fertilize, transplant, weed and prune dozens of native species and thousands of individual plants including our Port Orford cedar (POC) seed orchards
- Successfully trained for safe operation of utility vehicles required to complete nursery/horticultural duties which include a bobcat and flatbed, with experience using a tractor and aerial lift
- Plant propagation and seed collection/extraction on site and in the field for native plants and pines
- Strictly control disease and insects by conforming to a high standard of sanitation and monitoring
- Use seed inventories from various ranger districts and private seed companies to aid in developing an inventory and GIS map of available seed for restoration purposes
- Outplant hundreds of native species for native plant restoration projects in the Umpqua,
   Willamette, Deschutes, Siskiyou, Boise, and other National Forests
- Aid in the writing of revegetation plans and vegetation survey reports to complete restoration projects

### Forest Service: Dorena Genetic Resource Center April 2016 – January 2017

Maintain smooth nursery operations and keep plants and facility in premium condition. Involved in native plant restoration, seed collection, and tree climbing.

- Skilled and safe tree climbing with experience collecting/caging cones, pruning trees, and conducting wildlife surveys. Have climbed for the Umpqua, Deschutes, and Fremont National Forests.
- Keep accurate seedling and general plant inventories of raised beds and greenhouses
- Knowledge of Dorena's irrigation system and Irritrols. Plumb new greenhouses with PVC and repair PVC plumbing when necessary
- Use and maintenance of waterjet planting system for restoration planting
- Record, download, enter, and send daily weather station data to NOAA
- Work in groups to effectively inoculate pines with blister rust and perform spore density counts using a compound microscope

## NAU: Merriam Powell Center and School of Forestry December 2014 – April 2016

Researched climate impacts and disease resistance for southwestern white pine (SWWP) as part of a 4 million dollar NSF grant. Worked with supervisor and teammates to collect, process, grow, and maintain over 10,000 seedlings.

 Worked with NAU faculty and Forest Service employees across multiple disciplines including forest pathology, ecology, climate science, and epigenetics to develop SWWP studies

- Took initiative to produce quality climate and distribution maps of SWWP using Arcmap to choose ideal seed collection sites
- Basic distribution modeling for SWWP using MAXENT
- Directed student work crews to take scientific measurements of SWWP for common garden study
- Worked in an interdisciplinary team of professionals to install solar panels and maintain remote irrigation systems for Southwestern Experimental Garden Array (SEGA)
- Over 200 hours spent in the greenhouse/remote common gardens with experience maintaining and taking scientific measurements of over 8,000 seedlings in a small team of graduate students/professors.
- Tested/processed over 5,000 seeds, measured/process over 500 cones for collaborative epigenetic common garden study
- Presented SWWP distribution maps to a group of 20 SWWP, genetic, and modeling professionals
- Forest Service certified tree climber with over 100 hours of climbing experience, cone collecting, and cone manipulation while in tree for purpose of epigenetic and disease resistance research

### **Certifications and Awards**

- Contracting Officer Representative Level I
- Forest Service Tree Climbing Instructor
- USDA Certificate of Merit Award

#### Resume of Kathleen A. Sale

**Botanist** 

**USDA Forest Service** 

**Enterprise Unit** 

Klamath Falls, Oregon

#### Education:

Southern Oregon University, Ashland, OR 97520 M.S. in Science, Biology

Oregon Institute of Technology, Klamath Falls, OR 97601 B.S., Nursing. (Summa cum Laude)

## **Employment:**

April 2018 to Present Botanist, USDA Forest Service Region 6 Restoration Services Team, Klamath Falls, Oregon

April1, 2018 to Present USDA Forest Service Botanist GS-0430-11, Detail

June 2002 to May 2018 USDA Forest Service TEAMS Enterprise Unit (now operating as the Enterprise Unit)

April 2011 – May 2018 USDA Forest Service Botanist GS-0430-09 Permanent Seasonal Appointment June 2002 – September 2010 USDA Forest Service Ecologist GS-0408-09 Temporary Seasonal

Appointment.

September 1994 to 2011 Oregon Institute of Technology, 3201 Campus Drive, Klamath Falls, OR 97601

June, 2011 Awarded Emeritus Status in Natural Sciences

2003-2011 Associate Professor of Natural Science

2003 Awarded indefinite tenure.

1999 - 2003 Assistant Professor, Department of Natural Science

1994 – 1998 Instructor, Department of Natural Science

June 1999 to September 2001 Fish and Wildlife Biologist, United States Fish and Wildlife Service, Klamath Falls, Oregon

June 1999 to September 2001, GS-7, Temporary Seasonal Appointment

June 1986 to September 1994, Registered Nurse, Klamath Falls, Oregon

June to September Registered Nurse with Klamath Hospice, Klamath Falls, OR

August 1993 to June 1994 Registered Nurse with Dr.Degan, Family Practice, Klamath Falls, OR March 1992 to August 1993 Registered Nurse, Medical Floor, Merle West Medical Center, Klamath Falls, OR

June 1986- to March 1992 Registered Nurse, Klamath Family Practice Center, Klamath Falls, OR Scholarly Activities:

2008 Article: Kayes , L. J., Van Wormer, K., Kofranek, D., Sale, K., and McCune, B. (2008) Chemical variation of *Usnea longissima* Ach. in the central Oregon Coast Range. *North American Fungi 5*:1-10 2006 Assistant in research project, using thin layer chromatography to determine chemo-types in Usnealongissima at Oregon State University, Corvallis, OR.

#### Training and Certifications:

2018 Contracting Officer Representative I Certification, Klamath Falls, OR

2016 Arc GIS Online (AGOL) training, Klamath Falls, OR

2011 ArcGIS10-Editing Webcast, Tonya Jepson instructor, Geospatial Training and Awareness website.

2011 Completed Forest Plan Implementation Course 1900-01, Kelly Fike instructor.

2011 Completed Modules 1-14, Overview of NEPA on AgLearn

2009 Introduction to ArcGIS 1, John Ritter Instructor, Aspen GIS Services, Inc.

2007 National Science Foundation conference on grant writing in Portland, O

2006 BOT 514 Agrostology, CSS 305 Principles of Soil Science, audited BOT 542 Plant

Population Ecology / Oregon State University, Corvallis, OR

2005 Training and Certification on conducting Mexican Spotted owl inventories USDA Forest Service, Lincoln National Forest, Cloudcroft, New Mexico

2004 BI 471 Ornithology / Southern Oregon University

2004 Attended training: Reference Reach Stream Channels: Documenting Form and Function

# ATTACHMENT 10 - 2018 NON-VASCULAR PLANTS AND FUNGI OBSERVED

					CPI Site	Road FS	Road City	New BPA Site			
Life form	Family	Botanical name	Common Name	CODE	0	œ	&	New	Nativity	Ownership	Habitat
Bryophyte	Leucodontaceae	Antitrichia curtipendula	antitrichia moss	ANCU3	Х	Х		Х	native	USFS/Corvallis	Forest
Bryophyte	Brachytheciaceae	Brachythecium frigidum	cold brachythecium moss	BRFR70	Х			Х	native	Corvallis	Forest
Bryophyte	Cephaloziellaceae	Cephaloziella divaricata	cephalozia liverwort	CEDI11		Х	Х		native	USFS/Corvallis	Meadow
Bryophyte	Cephaloziellaceae	Cephalozia bicuspidata	cephalozia liverwort	CEBI4	Х			Х	native	Corvallis	Forest
Bryophyte	Cephaloziellaceae	Cephalozia lacinulata	cephalozia liverwort	CELA6	Х			Х	native	Corvallis	Forest
Bryophyte	Ditrichaceae	Ceratodon purpureus	ceratodon moss	CEPU12	Х	Х	Х	Х	native	USFS/Corvallis	Forest, Meadow, Disturbed
Bryophyte	Leskeaceae	Claopodium bolanderi	Bolander's claopodium moss	CLBO10	Х	Х		Х	native	USFS/Corvallis	Forest
Bryophyte	Dicranaceae	Dicranum fuscescens	dicranum moss	DIFU5		Х			native	USFS	Forest
Bryophyte	Dicranaceae	Dicranum howellii	Howell's dicranum moss	DIHO5	Х	Х		Х	native	USFS/Corvallis	Forest
Bryophyte	Scapaniaceae	Douinia ovata		DOOV	Х	Х		Х	native	USFS/Corvallis	Forest
Bryophyte	Brachytheciaceae	Eurhynchium oreganum	Oregon eurhynchium moss	EUOR2	Х	Х		Х	native	USFS/Corvallis	Forest
Bryophyte	Jubulaceae	Frullania sp.		FRNI3		Х			native	USFS	Hardwood
Bryophyte	Grimmiaceae	Grimmia trichophylla	grimmia dry rock moss	GRTR3	Х				native	Corvallis	Rock/Meadow
Bryophyte	Grimmiaceae	<i>Grimmia</i> sp	grimmia dry rock moss	GRIMM2	Х	Х	Х		native	USFS/Corvallis	Rock/Meadow
Bryophyte	Hypnaceae	Hypnum circinale	hypnum moss	HYCI70	Х	Х		Х	native	USFS/Corvallis	Forest
Bryophyte	Brachytheciaceae	Isothecium myosuroides	isothecium moss	ISMY2	Х	Х		Х	native	USFS/Corvallis	Forest
Bryophyte	Neckeraceae	Metaneckera menziesii	Menzies' metaneckera moss	MEME8	Х	Х		Х	native	USFS/Corvallis	Forest/hardwood
Bryophyte	Mniaceae	Mnium spinulosum	largetooth calcareous moss	MNSP2	Χ			Х	native	Corvallis	Forest
Bryophyte	Neckeraceae	Neckera douglasii	Douglas' neckera moss	NEDO70	X	Х		Х	native	USFS/Corvallis	Forest/hardwood
Bryophyte	Orthotrichaceae	Orthotrichum speciosum	lanceolateleaf rock moss	ORSP6	Χ			Χ	native	Corvallis	Forest/hardwood
Bryophyte	Mniaceae	Plagiomnium insigne	plagiomnium moss	PLIN11	X			Х	native	Corvallis	Forest

					CPI Site	Road FS	Road City	New BPA Site			
Life form	Family	Botanical name	Common Name	CODE					Nativity	Ownership	Habitat
Bryophyte	Polytrichaceae	Polytrichastrum alpinum	alpine polytrichastrum moss	POAL24	Х			Х	native	Corvallis	Forest
Bryophyte	Polytrichaceae	Polytrichum juniperinum	juniper polytrichum moss	POJU70		Х	Х		native	USFS/Corvallis	Open/meadow
Bryophyte	Porellaceae	Porella navicularis	porella liverwort	PONA7	Х	Х		Х	native	USFS/Corvallis	Forest/hardwood
Bryophyte	Hypnaceae	Pseudotaxiphyllum elegans	elegant pseudotaxiphyllum moss	PSEL3	Х	Х		Х	native	USFS/Corvallis	Forest
Bryophyte	Grimmiaceae	Racomitrium elongatum	elongate racomitrium moss	RAEL3		Х	Х		native	USFS/Corvallis	Open/meadow
Bryophyte	Grimmiaceae	Racomitrium varium	racomitrium moss	RAVA3	Х	Х	Х		native	USFS/Corvallis	Open/meadow/forest
Bryophyte	Radulaceae	Radula bolanderi	radula liverwort	RABO5		Х			native	USFS	Hardwood
Bryophyte	Mniaceae	Rhizomnium nudum	naked rhizomnium moss	RHNU4	Х			Х	native	Corvallis	Forest
Bryophyte	Hylocomiaceae	Rhytidiadelphus triquetrus	rough goose neck moss	RHTR70	Х	Х		Х	native	USFS/Corvallis	Forest/open
Bryophyte	Hylocomiaceae	Rhytidiopsis robusta	robust rhytidiopsis moss	RHRO7				Х	native	Corvallis	Forest
Bryophyte	Aneuraceae	Riccardia latifrons		RILA6	Х			Х	native	Corvallis	Forest
Bryophyte	Scapaniaceae	Scapania bolanderi	scapania liverwort	SCBO4	Х	Х		Х	native	USFS/Corvallis	Forest
Bryophyte	Orthotrichaceae	Ulota megalospora	largespore ulota moss	ULME		Х			native	USFS	Hardwood
Fungus	Amanitaceae	Amanita constricta			Х			Х	native	Corvallis	Forest
Fungus	Amanitaceae	Amanita gemmata			Х				native	Corvallis	Forest
Fungus	Amanitaceae	Amanita silvicola				Х			native	USFS/Corvallis	Forest
Fungus	Boletaceae	Boletus chrysenteron				Х			native	USFS/Corvallis	Forest
Fungus	Inocybaceae	Crepidotus applanatus						Х	native	Corvallis	Forest
Fungus	Polyporaceae	Cryptoporus volvatus						Х	native	Corvallis	Forest
Fungus	Agaricaceae	Cyathus stercoreus					Х	Х	native	USFS/Corvallis	Forest
Fungus	Fomitopsidaceae	Fomitopsis ochracea			Х			Х	native	Corvallis	Forest

Life form	Family	Botanical name	Common Name	CODE	CPI Site	Road FS	Road City	New BPA Site	Nativity	Ownership	Habitat
Fungus	Fomitopsidaceae	Fomitopsis pinicola	3011110111111111	3022	Х			Х	native	Corvallis	Forest
Fungus	Strophariaceae	Hebeloma crustuliniforme			Х	Х			native	USFS/Corvallis	Forest
Fungus	Hygrophoraceae	Hygrocybe acutoconica						Х	native	Corvallis	Forest
Fungus	Hygrophoraceae	Hygrocybe punicea				Х			native	Corvallis	Forest
Fungus	Inocybaceae	Inocybe pyriodora				Х			native	Corvallis	Forest
Fungus	Fomitopsidaceae	Ischnoderma benzoinum						Х	native	Corvallis	Forest
Fungus	Russulaceae	Lactarius rubrilacteus				Х			native	USFS/Corvallis	Forest
Fungus	Mycenaceae	Mycena flavoalba			Х				native	Corvallis	Forest
Fungus	Strophariaceae	Naematoloma capnoides			Х				native	Corvallis	Forest
Fungus	Tricholomataceae	Pleurotus porrigens				Х		Х	native	Corvallis	Forest
Fungus	Exidiaceae	Phlogiotis helvelloides					Х	Х	native	Corvallis	Forest
Fungus	Pluteaceae	Pluteus cervinus			Х			Х	native	Corvallis	Forest
Fungus	Polyporaceae	Poria incrassata					Х		native	USFS/Corvallis	Forest
Fungus	Russulaceae	Russula cremoricolor				Χ			native	USFS/Corvallis	Forest
Fungus	Russulaceae	Russula placita				Х		Х	native	USFS/Corvallis	Forest
Fungus	Russulaceae	Russula rosea				Х		Х	native	USFS/Corvallis	Forest
Fungus	Russulaceae	Russula xerampelina				Х			native	USFS/Corvallis	Forest
Fungus	Tremellaceae	Tremella mesenterica					Х		native	USFS/Corvallis	Forest
Lichen	Alectoriaceae	Alectoria sarmentosa	witch's hair lichen	ALSA9	Х			Х	native	Corvallis	Forest
Lichen	Baeomycetaceae	Baeomyces rufus	cap lichen	BARU5		Х	Х		Native	USFS/Corvallis	Open/meadow
Lichen	Lecideaceae	Bryobilimbia sp.			Х			Х	Native	Corvallis	Forest
Lichen	Parmeliaceae	Bryoria capillaris	horsehair lichen	BRCA14	Х			Х	Native	Corvallis	Forest
Lichen	Parmeliaceae	Bryoria pseudofuscescens	horsehair lichen	BRPS60	Х			Х	native	Corvallis	Forest
Lichen	Teloschistaceae	Caloplaca holocarpa	orange lichen	CCAHO19	Х				native	Corvallis	Rock/meadow
Lichen	Cladoniaceae	Cladonia pyxidata	cup lichen	CLPY60	Х	Х	Х		native	USFS/Corvallis	Open/meadow

Life form	Family	Botanical name	Common Name	CODE	CPI Site	Road FS	Road City	New BPA Site	Nativity	Ownership	Habitat
Lichen	Cladoniaceae	Cladonia sp.	cup lichen	CLADO3	Х	Х	Х	Х	native	USFS/Corvallis	Forest/meadow
Lichen	Cladoniaceae	Cladonia transcendens	transcend cup lichen	CLTR60	Х			Х	native	Corvallis	Forest
Lichen	Pannariaceae	Fuscopannaria pacifica			Х	Х		Х	native	USFS/Corvallis	Rock/forest
Lichen	Parmeliaceae	Hypogymnia enteromorpha	tube lichen	HYEN60	Х	Х		Х	native	USFS/Corvallis	Forest
Lichen	Parmeliaceae	Hypogymnia inactiva	inactive tube lichen	HYIN2	Х	Х		Х	native	USFS/Corvallis	Forest
Lichen	Bacidiaceae	Japewia tornoensis	japewia lichen	JATO	Х			Х	native	Corvallis	Forest
Lichen	Lecanoraceae	Lecanora symmicta	rim lichen	LESY	Х			Х	native	Corvallis	Rock/meadow
Lichen	Lecideaceae	<i>Lecidea</i> sp.	crust lichen	LECID2	Х		Х		native	Corvallis	Rock/meadow
Lichen	Lobariaceae	Lobaria oregana	Oregon lung lichen	LOOR60		Х			native	USFS	Forest
Lichen	Lobariaceae	Lobaria pulmonaria	lung lichen	LOPU60		Х			native	USFS	Forest
Lichen	Pertusariaceae	Loxosporopsis corallifera		LOCO15	Х	Х		Х	native	USFS/Corvallis	Forest
Lichen	Parmeliaceae	Menegazzia terebrata	honeycombed lichen	METE7		Х	Х		native	USFS/Corvallis	Forest/hardwood
Lichen	mycoblastaceae	Mycoblastus sanguinarius	blood lichen	MYSA5	Х			Х	native	Corvallis	Forest
Lichen	Nephromataceae	Nephroma parile	kidney lichen	NEPA60		Х			native	USFS	Forest
Lichen	Pertusariaceae	Ochrolechia laevigata	crabseye lichen	OCLA3	Х	Х		Х	native	USFS/Corvallis	Forest
Lichen	Pertusariaceae	Ochrolechia oregonensis	Oregon crabseye lichen	OCOR60	Х	Х		Х	native	USFS/Corvallis	Forest
Lichen	Parmeliaceae	Parmelia hygrophila	shield lichen	PAHY4	Х	Х		Х	native	USFS/Corvallis	Forest
Lichen	Parmeliaceae	Parmelia sulcata	shield lichen	PASU63	Х	Х		Х	native	USFS/Corvallis	Forest
Lichen	Peltigeraceae	Peltigera degenii	Degen's felt lichen	PEDE23		Х			native	USFS	Forest
Lichen	Peltigeraceae	Peltigera praetextata	felt lichen	PEPR60		Х			native	USFS	Forest
Lichen	Pertusariaceae	Pertusaria ophthalmiza	pore lichen	PEOP4	Х	Х		Х	native	Corvallis	Forest
Lichen	Pertusariaceae	Pertusaria sp.	crust lichen	PERTU	Х	Х	Х	Х	native	USFS/Corvallis	Forest
Lichen	Pertusariaceae	Pertusaria subambigens	pore lichen	PESU14	X	Х		Х	native	Corvallis	Forest
Lichen	Stereocaulaceae	Pilophorus acicularis	nail lichen	PIAC60	Х	Х		Х	native	Corvallis	Forest

Life form	Family	Botanical name	Common Name	CODE	CPI Site	Road FS	Road City	New BPA Site	Nativity	Ownership	Habitat
Lichen	Stereocaulaceae	Pilophorus clavatus	nail lichen	PICL3	Х			Х	native	Corvallis	Forest
Lichen	Pertusariaceae	Placopsis gelida	bullseye lichen	PLGE2		Х	Х		native	USFS/Corvallis	Meadow/rock/open
Lichen	Parmeliaceae	Platismatia glauca	ragged lichen	PLGL60		Х			native	USFS	Forest
Lichen	Parmeliaceae	Platismatia herrei	Herre's ragged lichen	PLHE60	Х	Х		Х	native	USFS/Corvallis	Forest
Lichen	Parmeliaceae	Platismatia lacunosa	ragged lichen	PPLLA6	Х	Х		Х	native	USFS/Corvallis	Forest
Lichen	Porpidiaceae	Porpidia sp.	porpidia lichen	PORPI2	Х			Х	native	Corvallis	Forest
Lichen	Lobariaceae	Pseudocyphellaria crocata		PSCR60		Х			native	USFS	Forest
Lichen	Lobariaceae	Pseudocyphellaria anomala		PSAN60		Х			native	USFS	Forest
Lichen	Sphaerophoraceae	Sphaerophorus globosus var. gracilis	globe ball lichen	SPGLG	Х	X		Х	native	USFS/Corvallis	Forest
Lichen	Lobariaceae	Sticta fuliginosa	spotted felt lichen	STFU60		Χ			native	USFS	Forest
Lichen	Bacidiaceae	Tephromela sp.	tephromela lichen	TEPHR2	Х			Х	native	Corvallis	Forest
Lichen	Parmeliaceae	Tuckermannopsis orbata	tuckermannopsis lichen	TUOR60	Х	Х		Х	native	USFS/Corvallis	Forest
Lichen	Parmeliaceae	Usnea filipendula	beard lichen	USFI61	Х	Х		Х	native	USFS/Corvallis	Forest
Lichen	Parmeliaceae	<i>Usnea</i> sp.	beard lichen	USNEA2	Х	Х		Х	native	USFS/Corvallis	Forest