Article

Looking over the builders' work: foreign architects, artisans, and marble at Meninx (Djerba)

Johannes Lipps*

^{*}Johannes Gutenberg-Universität Mainz, Germany

Abstract

Throughout the second century AD, the civic centres of the wealthy coastal cities of Africa Proconsularis underwent deep-rooted changes. Up to this point local stone had been largely employed for their buildings, but from the Hadrianic period onwards there was an increasing use of marbles, which were imported with considerable efforts and at great expense. These marbles came primarily from Italy, Greece, and Asia Minor, and brought with them new architectural concepts, as well as architects and artisans who have been generally identified as 'Italian' and 'Eastern' in past schol-arship. This article will examine a temple, a structure presumed to be a portico, and a basilica from the harbour city of Meninx, located in southern Djerba (Tunisia). The exceptionally good preservation of these buildings' architectural components and the documentation produced during their on-site recording in 2017–18 allow for a detailed understanding of their original building processes. This will show how mobile the building industry of the Roman Empire was during the second century AD, which in turn challenges any attempts of an overly schematic territorial placement of architectural concepts, building traditions, and the provenance of the artisans themselves.

إلقاء نظرة على أعمال البنانين: المهندسين المعماريين والحرفيين الأجانب والرخام في مننكس (جربة) يو هانس ليبس

خلال القرن الثاني الميلادي، خضعت المراكز المدنية للمدن الساحلية الغنية في أفريقيا بروكونسولاريس لتغييرات عميقة الجذور. وحتى تلك اللحظة، كان الحجر المحلي مستخدماً إلى حد كبير في مبانيها، ولكن منذ عصر هادريان وما بعده كان هناك استخدام متزايد للرخام، والذي تم استيراده بجهد وتكلفة كبيرين. جاءت هذه الكتل الرخامية بشكل أساسي من إيطاليا واليونان وأسيا الصغرى، وجلبت معها مفاهيم معمارية جديدة، بالإضافة إلى مهندسين معماريين وحر فيين تم تحديدهم في الدراسات السابقة عموماً على أنهم "إيطاليان و "شرقيون". ستفحص هذه المقالة معبداً، ومعلم يُفترض أنه رواق، و باسيليكا من مدينة المرفى الواقعة في جنوب جربة (تونس). حيث سمح المقائم على المونيات المعماريين و "شرقيون". لهذه المباني والوثائق التي تم إنتجاما أنه رواق، و باسيليكا من مدينة المرفا مننكس الواقعة في جنوب جربة (تونس). حيث سمح الحفظ الاستثنائي الجيد على المكونات المعمارية لهذه المباني والوثائق التي تم إنتاء التوثيق في الموقع في 2017–2018 على فهم تفصيلي لعمليات البناء الأصلية. وتفايد صاد على الموقع في الإمبر المورية. الرومانية متحركة خلال القرن الثاني التوثيق في الموقع في 2017–2018 على فهم تفصيلي لعمليات البناء الأصليم معمارية، وتشاريبي و معلم يؤمن المياني من المعمارية المواق في الموقع في الامينة المعمارية. الرومانية متحركة خلال القرن الثاني الميلادي، و التي مدور ها تتحدى أي محاولات مفرطة لوضع الطر القامي معامي معارية المولي الموليني الم

Keywords: Africa Proconsularis, Meninx, imperial public architecture, marbles, working processes

The city of Meninx in south-eastern Djerba rose to become the main centre of the entire island by the Roman imperial period at the very latest, and it was henceforth counted as one of the largest settlements in Roman North Africa (Hobson 2020, 297–313). According to Pliny the Elder (*Naturalis Historia*, 9.127), the city's wealth was based on its blooming purple dyeing industry. Alongside this, the city benefitted from its fertile hinterland (Pseudo-Scylax, *Periplous*, 110) and its ideal topographic location with a large, well-protected harbour on the edge of the Sahara between Carthage and Lepcis Magna (Fiederling *et al.* 2022).

In contrast to numerous other cities in northern Tunisia or Tripolitania, Meninx was long overlooked in the scholarly debate, which was due to the comparatively poor state of preservation of its ruins. The city's setting directly on the shore and its permanent abandonment from the seventh century AD onwards made the site an ideal target for post-antique stone and marble robbing. Today, apart from a few walls visible beneath the sand, the only evidence preserved above ground level of the former urban centre are countless purple sea snail shells (*murex*), pottery sherds, and some scattered architectural elements.

For these reasons, the ancient site was almost completely ignored in the literature with only a few exceptions (for example, Duval 1942). It was left in a sort of limbo until a first archaeological survey project was undertaken on the entire island of Djerba from 1996 to 2000, led by Ali Drine, Elizabeth Fentress, and Renata Holod, which included geophysical surveying and some limited excavations at the site of Meninx (Fentress et al. 2009). In 2017 and 2018, there followed a new project of large-scale archaeological excavations led by Stefan Ritter and Sami Ben Tahar, which has provided an entirely new basis for our knowledge and understanding of the ancient city. Alongside other forms of investigations (including geophysical and other scientific analyses), the opening of 12 trenches and the recording of their archaeological stratigraphy have cast new light on the city and its surrounding region. Combined with the surviving literary sources (Agus and Zucca 2002; Fentress et al. 2009, 37-43), this has allowed researchers to piece together and sketch out a broad history of the city from the fourth century BC to the seventh century AD (Ritter and Ben Tahar 2022).

Survey of architectural elements (2017-18)

Cite this article: Lipps J (2022). Looking over the builders' work: foreign architects, artisans, and marble at Meninx (Djerba). *Libyan Studies* 53, 117–128. https://doi.org/10.1017/lis.2022.11

Before the second century AD, the architecture of Meninx was characterized by the use of a local, highly calcareous and soft limestone, which was sourced directly on the island (Fentress *et al.* 2009, 201–05;

© The Author(s), 2022. Published by Cambridge University Press on behalf of the British Institute for Libyan & Northern African Studies. This is an Open Access article, distributed under the terms of the Creative Commons Attribution licence (https://creativecommons.org/licenses/by/4.0/), which permits unrestricted re-use, distribution, and reproduction in any medium, provided the original work is properly cited.

Beck 2022) and was easily subject to weathering. Therefore, the surface of these pre-second-century architectural elements is usually completely corroded, and their original form can no longer be recognized. Alongside these, however, an exceptional series of buildings was constructed during the second century AD in the centre of Meninx, for which marble was specifically brought onto the island. The architectural components of these buildings, which today lie scattered across the city area, have proven far more weather-resistant than those produced in the local limestone, and it is still possible to recognize their original function (for example, as a base or capital) and assess their stylistic features.

Some of these components had received particular attention in the work of Naidé Ferchiou (1983; 1986; see also Baratte 1995, 83–94). Yet it was Thomas J. Morton who first undertook a systematic examination of over 100 architectural elements during the late 1990s and early 2000s: the location of these elements in the centre of Meninx suggested the presence of an ancient open square or plaza. In his dissertation, completed in 2003, Morton hypothetically assigned some particularly large elements to four different temples, while other pieces were attributed to a forum portico and a basilica (Morton 2003; see further on this Morton 2008; 2009, 134–53, 155– 57; 2016, 283–87). Since Morton had not excavated them or undertaken an autoptic recording, these architectural components remained of limited use for any further research.

For this reason, an architectural survey was completed in cooperation with the new German-Tunisian project, with the aim of gaining new insights into the above-ground levels of the buildings constructed in the ancient city. This was achieved using both the remains visible at ground level and the newly excavated architectural components from the ancient city area, as well as the unpublished architectural elements that were discovered at Meninx and are currently stored in the Bordj el Ghazi Mustapha Museum at Houmt Souk. Approximately 150 elements were documented using SfM (Structure from Motion) technique; ca. 40 particularly well-preserved architectural components were documented through sketches, and Vilma Ruppiene examined the material of ca. 50 samples from selected objects. All the architectural elements that were lying at, or just below, ground level were unearthed to bring to light their lower portions and were cleaned up. In this way, new pieces that had not been recorded by Morton were discovered, and the original function and form of these and of the other previously recorded architectural components could be assessed with precision for the first time. Moreover, the ornamentation of many pieces that were still lying below ground level was especially well-preserved, which allowed for a more comprehensive stylistic analysis of these objects. At the end of the excavation and on-site examination, the recorded architectural components were reburied to ensure their continued preservation.

The marble city centre

Morton and others before him had already identified the ancient forum thanks to the particular concentration of marble architectural components and the presence of the only monument recognizable at ground level in the area, a Roman basilica discernible from the column bases remaining *in situ* (Morton 2002; 2003, 79–95, 125–48, 201–29; 2009, 138–45; Morton and Aït Kaci 2009). The German-Tunisian excavation was able to add further details to the known history of the square, and it also unearthed




Figure 1. Meninx, map of city centre showing location of architectural elements in the square and surrounding buildings: (1) 'southern temple'; (2) portico; (3) basilica (image T. Bitterer).

the foundations of some of the monuments that developed around it (Figure 1). While domestic dwellings dominated this site during the Punic period (Arndt *et al.* 2022; Lamare 2022), the foundations of the square date to the early imperial period, and besides the somewhat low-lying square itself, these include two shrines referred to as the southern temple (1) (Sheldrick 2022) and northern temple, as well as porticoes (2) (Arndt *et al.* 2022). Alongside these foundations, only a few isolated antefixes and architectural elements of local limestone found around the forum can provide information about the appearance of the architecture of this early period (Lipps 2022, 185 f.; Scheding 2022).

During the second century AD, the foundations reveal a wideranging rebuilding of the entire area of the square. On the basis of numerous architectural components and the remains of sculptures scattered around the area, it seems that this rebuilding activity transformed the forum, which was previously characterized by the use of local limestone, into a square filled with gleaming marble ornamentation (see especially Ritter and Ben Tahar 2022, 45–47 with references). These remaining architectural fragments can be assigned to at least three separate monuments, whose placement within the city can be determined with varying degrees of certainty:

- (1) From the mass of architectural components found at Meninx, there are 13 pieces worked in Pentelic marble that immediately drew attention, as their large size clearly distinguished them from all the other architectural elements in the city area. The fact that they are all worked in the same material, using the same proportions, and displaying a consistent style of ornamentation and traces of similar carving techniques, suggests they were probably part of the same building. Morton had already recognized the unitarity of these components and assigned them correctly to the shrine which he referred to as the southern temple (Morton 2003, 98-101, 230-34; 2009, 145-47). The size of these architectural components is comparable (among other structures) to the Capitolium at Sabratha (Kenrick 1986, 109), the lower order of the Antonine basilica at Carthage (Gros 1985), and the great temple of Thuburbo Maius (Merlin 1922). In the absence of any excavation of the individual components, only three of which were photographically recorded, Morton was not able to identify with precision the entablature blocks and to propose a hypothetical reconstruction of the building. The new excavation allowed for the identification of these pieces (apart from one block) as: an Attic column base; two fragments of Corinthian capitals; four architraves; and five entablature blocks (three from a horizontal geison, and two from a diagonal geison). Apart from the probable monolithic columns and the frieze, all the components of a full column order are present, and despite the absence of the lost paintwork, they can give a fairly complete idea of the original structure. From this, it is possible to reconstruct a richly decorated Corinthian, probably prostyle, temple (Figure 2) (cf. the more comprehensive discussion in Lipps 2022, 187-91). The only information missing is the exact number of frontal columns, and because of this, the overall dimensions of the complete floorplan are still unclear. Judging by their setting, these building elements may well have belonged to the excavated corner foundation of the temple at the southern end of the forum, which was constructed in the early imperial period and was rebuilt during the first half of the second century AD (Figure 1 (1)). The location (see Quinn and Wilson 2013, 150-67) and discovery of a portrait of Antoninus Pius (Gabler 2022), as well as a head of Serapis (Kovacs and Lipps 2022) in the vicinity, would suggest a sacred context - perhaps a Capitolium or a temple of the imperial cult, and/or the worship of other tutelary gods.
- (2) To the north of the proposed 'southern temple', 23 fragments of monolithic columns worked in *cipollino rosso* marble were

found scattered around the forum, and Morton connected these to a forum portico (Morton 2003, 49 f., 75-79, 197-200). On the basis of the associated location where they were found and their identical proportions, these can be probably matched with four composite column bases and seven Corinthian capitals in Pentelic marble, which allows for their hypothetical reconstruction as part of the portico surrounding the square (Figure 3). Morton only saw a selection of the capitals in the immediate vicinity of the basilica, and thus assigned these to the first order of the building (Morton 2003, 51 f., 211 f., no. 98.16.), while he attributed the composite bases to different temple buildings for which there is no further evidence (Morton 2003, 103 f.). In the course of our examination, however, more capitals belonging to the same series were discovered, which were found not only in the vicinity of the basilica, but also rather randomly scattered across the entire forum among the red marble columns and the composite bases. Moreover, the material of the bases and capitals (Pentelic marble) differs from that of the other architectural components that can be assigned with certainty to the basilica, for the latter are worked in Proconnesian marble (Lipps 2022, 186 f.; Stoeßel 2022, 117, note 689). The excavated foundation of the portico in the north-east part of the square (Figure 1(2)) might be related to these architectural elements, yet it is important to note that other sectors of the square may also have been enclosed by porticoes.

(3) Alongside these two buildings, a basilica built with a frontal portico in the south-east sector of the square represents a third significant marble structure, dating from the midimperial period (Figure 1(3)). This appears to have been an entirely new building, without evidence of any previous construction phases, which was erected abutting the forum at this later date. This is also the only monument within the city centre that can be precisely and securely located and whose components can be recognized without any doubt. Only the column bases are preserved in situ; the rest of the architectural elements belonging to this structure are found scattered between these bases (one column is still in the place where it fell down). The bases were first excavated in 1942 by Paul-Marie Duval but were only later recognized as components of the basilica (Duval 1942). In 2018 a part of this building was freed from the surrounding sand, which revealed a rectangular floorplan of a three-aisled basilica. Two rows of 11 columns each stood on the long sides, while four columns were placed along the short, southern side. A slightly elevated floor section in the northern part of the building was perhaps reserved for a tribunal or a similar structure (Stoeßel 2021, 138 f.) (Figure 4). In 2017 and 2018, the archaeologists were able to record 43 architectural components belonging to the basilica within the excavation site, and three more were found at the Borj el Ghadzi Mustapha Museum. In total, these components comprise 27 fragments of cipollino marble columns, eight bases, as well as 11 entablature blocks of Proconnesian marble, which together attest to the presence of a two-storey structure. Furthermore, numerous smaller fragments of Corinthian capitals probably also belonged to the basilica (Figure 5).

Foreign architects, artisans and marble at Meninx

A detailed analysis of the three above-mentioned structures, as well as their individual components, is not only able to provide insights into the actual building processes of the respective monuments, but it may also enrich and articulate the ongoing debate over North African architecture of the mid-imperial period. This architecture is characterized by the novel and extensive use

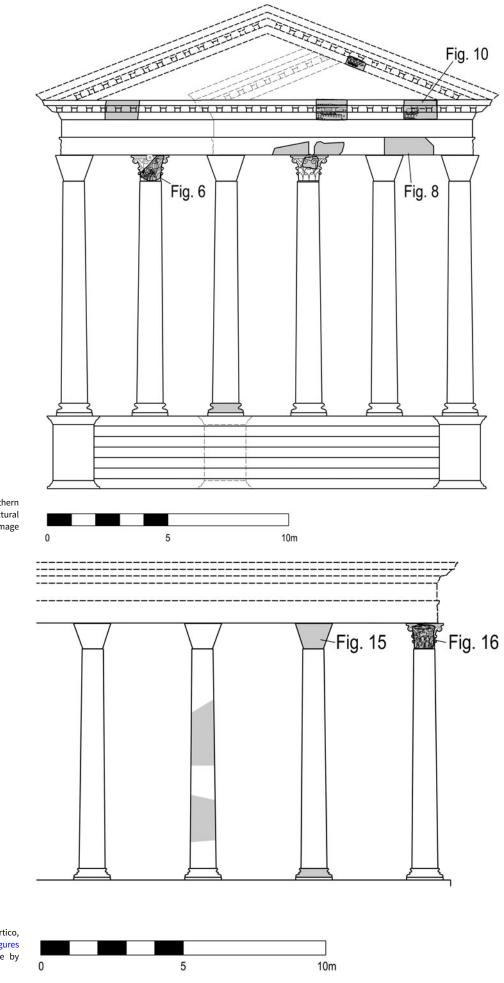


Figure 2. Hypothetical visualization of the 'southern temple', based on selected surviving architectural components shown on Figures 6, 8, 10 (image T. Bitterer, after template by J. Lipps).

Figure 3. Hypothetical visualization of portico, based on the Corinthian capitals shown on Figures 15 and 16 (image T. Bitterer, after template by J. Lipps).

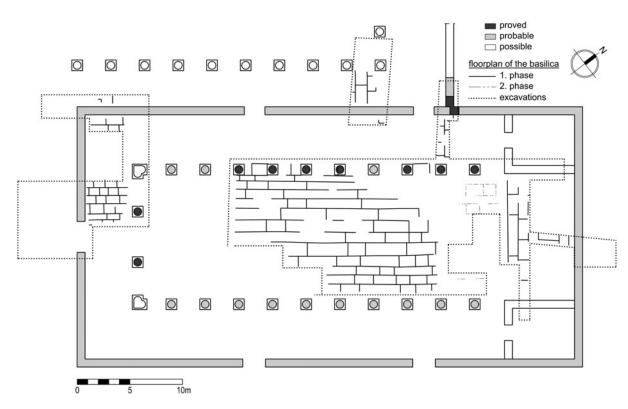


Figure 4. Reconstruction of floor plan of the basilica (image T. Bitterer, after model by L. Stoeßel).

of imported marble and has thus far been considered as a conceptual hybrid of various architectural traditions (see especially Pensabene 1986; 1989; 1991).

At this point, attention should be drawn to the strikingly close similarity of the syntax, motifs, and execution of the ornamentation of the **southern temple** (1) with the pieces from the frigidarium of the Antonine Baths at Carthage. Of the two slightly differing capital types used at Carthage, it is the so-called series 'à structure simplifiée' (Bessière 2006, 687–89; Scheding 2019, 140–43) that displays particular similarities with the pieces from Meninx. This comparability is not limited to the syntax and choice of motifs of the individual elements, but it also extends to the execution of details, as can be observed in the finely carved features such as the preserved central leaf or the cauliculus (Figure 6 and Figure 7). The soffits of the architraves from both Carthage and Meninx are framed by the same type of egg-and-dart motif, with a semi-circular indentation for the fleuron of the capital underneath, showing a very similar decorative pattern on the scrollworks in terms of craftsmanship and execution (Figure 8 and Figure 9). The same can be said for the ornamentation of the remarkably richly decorated *geisa* from both cities. On these pieces, we can observe how four almost identically executed decorative bands lead to the consoles in the upper register, featuring respectively from bottom to top: a leaf-and-dart kymation (*Scherenkymation*) with an accentuated eyelet; a row of rectangular dentils; an astragal decorated with elongated oval

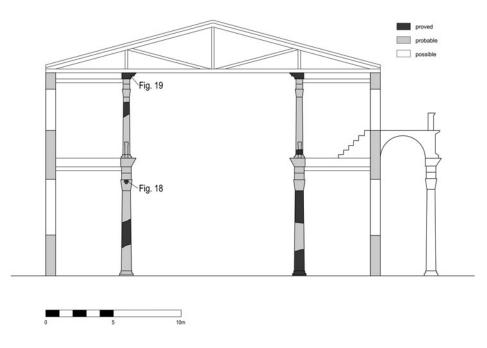


Figure 5. Reconstruction of cross-section of the basilica (image T. Bitterer, after model by L. Stoeßel).



Figure 6. Corinthian capital from the 'southern temple' (photo M. Kovacs, reworked by A. Schurzig).



Figure 7. Corinthian capital from the Antonine Baths at Carthage (photo D. Beck, reworked by A. Schurzig).



Figure 9. Ionic architrave from the Antonine Baths at Carthage, detail of soffit (photo D. Beck, reworked by A. Schurzig).




Figure 10. Console geison from the 'southern temple' (photo J. Lipps, reworked by A. Schurzig).

beads and rhomboid reels; and an egg-and-dart motif with nearly open shells (Figure 10 and Figure 11) (Mattern 2001, 43, type 1c; 51, type 4; 56–58, 64–68, type 6). Furthermore, it is worth drawing attention to the same finely drilled groove used to frame the lower leaf-and-dart kymation in both pieces from Carthage and Meninx. In addition, the techniques and types of tools, as well as the way they were used on the stone blocks, the lifting holes, and clamping techniques, all correspond precisely in their number, placement, size, and execution (cf. Lézine 1968, 37–61; 1969). These analogous technical features suggest that the southern temple of Meninx – to our knowledge one of the earliest



Figure 8. Ionic architrave from the 'southern temple', detail of soffit (photo M. Kovacs, reworked by A. Schurzig).



Figure 11. Console geison from the Antonine Baths at Carthage (photo D. Beck, reworked by A. Schurzig).

marble structures on the island of Djerba - may in fact have been executed by the same groups of stonemasons who were responsible for the Antonine Baths at Carthage. The idea of 'itinerant' stonemasons working along the Tunisian coast, as already proposed by Naidé Ferchiou in 1983, is also suggested by the hair locks of a monumental head of Serapis found at Meninx in 2018. The execution of these locks is so similar to those of an analogous monumental head of the same god from Carthage, that it strongly suggests these were the work of the same sculptor, who was active in both cities (Kovacs and Lipps 2022). Yet there are qualitative differences between the architectural elements from Meninx and those from Carthage, which make us recognize the temple on Djerba as the more elaborate type of building. This becomes clear, among other things, when one looks at the more refined working of the egg-and-dart motif on the soffits (Figure 8 and Figure 9), as well as the more elongated shape and more accurate execution of the dentils on the geison (Figure 10 and Figure 11).

The occurrence of models from Italy, particularly Rome, however, has been pointed out in the literature with regard to the Antonine Baths. In particular, the Flavian structures on the Palatine hill and the buildings of Trajan's Forum, among others, have been mentioned in this connection (Harrazi 1982; Gros 1985, 106; Pensabene 1986, 364-67; Milella 1989, 418; Eingartner 2005, 24; Bessière 2006, 686-89; Scheding 2019, 140). The shape of the leaves on the capitals from Carthage and Meninx resemble (among other examples) those from the Temple of Vesta in the Roman Forum, now dated to the Antonine period, and correspond even more closely to those of an example currently kept in the so-called 'House of Livia' on the Palatine hill (Heilmeyer 1970, 164, plate 59.3-5; Leon 1971, 225; Freyberger 1990, 103 f.; Caprioli 2007, 151-57, 237-44; cf. further on this one capital from Ostia: Pensabene 1972, 65 f., no. 252, 258, plate 24). The architraves of Trajan's Forum display the same division into three *fasciae* increasing progressively in height from lowest to highest, and are decorated at the top with a bead-and-reel motif with elongated oval beads and rhomboid reels, just like at Meninx. The geisa are even more significant: their syntax and type of ornamentation are almost identical on all the pieces from Trajan's Forum, Carthage, and Meninx. The only difference one can point out is that in Rome, the lower leaf-and-dart kymation (Scherenkymation) is replaced by a stirrup-framed leaf-and-dart kymation (Bügelkymation) (Leon 1971, 59-75). The comparison can be extended to the finest typological details of the individual elements of the ornamentation: if the shape of the arrow-head placed between the shells of the egg-and-dart motif can be observed from the later first century AD (Mattern 2001, 50 f., type 4), the accentuated eyelet of the leaf-and-dart kymation from Carthage and Meninx only became common after the construction of Trajan's Forum (Mattern 2001, 58). Similarly, the dentils with a Via-Füllung through the horizontal rows on the geison appear for the first time in Trajan's Forum (Mattern 2001, 65-67). Even the deeply drilled groove we observed, which was used to frame the leaf-and-dart kymation in the background relief, is a typical stylistic feature of Roman reliefs dating from the Hadrianic and early Antonine periods.

Nonetheless, it would be an oversimplification to assume a relatively straightforward scenario on the basis of these syntactic, typological, and technical similarities. It would be too easy to suggest a pattern according to which architectural concepts and production techniques that were common in Rome from the Trajanic period onwards travelled in the form of architects and stonemasons (at least a generation later!) to Tunisia, where these artisans created new employment opportunities for themselves. If one observes more closely the architectural components of the southern temple at Meninx, it is possible to identify details in their



123



Figure 12. Hadrianeum in Rome, inner side of architrave block from the peristasis (photo D-DAI-ROM-2008.2909).

production techniques that would have been exceptional and somewhat unusual in Rome. This applies to the non-elaborated ornaments that occur on the narrow side of the geison (particularly noticeable near the leaf-and-dart kymation) (Figure 10), which display a very effective finishing technique, where the majority of the ornamentation was completed while the piece was lying on the ground, while the narrow sides were left roughed out to be finished once the piece was set into its final position on the building. In this way, the decorative bands could run seamlessly and continuously over the joints between blocks, and the artisans could also execute most of the ornamentation at ground level, which was considerably simpler to accomplish than working such pieces in their final positions. A comparable process can be observed in the Hadrianeum in Rome, where the stone bosses near the joints on the inner side of the architrave blocks of the temple peristasis were not always fully finished (Figure 12) (Lipps 2010-11, 122, 127, Figures 37 f.). One more significant detail suggests an even closer relationship between the architrave of the southern temple at Meninx and that of the Hadrianeum in Rome: one of the well-preserved architrave blocks from Meninx shows a stone boss on the lower surface of the block, which might have been left in place to protect it during construction and was never removed afterwards (Figure 13). In Rome it is only possible to observe a comparable finishing technique on



Figure 13. Ionic architrave (upside down) from the 'southern temple', detail of fasciae (photo J. Lipps, reworked by A. Schurzig).



Figure 14. Hadrianeum in Rome, Ionic architrave from the peristasis (photo D-DAI-ROM-2008.2879).

the lower surface of the architrave in the Hadrianeum (Lipps 2010-11, 117 f.) (Figure 14), while the technique is, in contrast, known in both south and south-west Asia Minor and the Levant (cf. for example, Cormack 2004, 282, Figure 171; Schulz and Winnefeld 1921, plates 127-29). Donald Strong (1953) had already observed a close relationship between the Hadrianeum in Rome and the architecture of Asia Minor based on the shared ornamental syntax. This syntax must have been connected to some kind of knowledge transfer between Asia Minor and Rome, which cannot be more precisely determined, but can also be observed later on in the Temple of Venus and Roma, and in Hadrian's Mausoleum. Similarities between the building decoration of the Traianeum in Pergamon with that of the abovementioned buildings in Rome have also been pointed out among other comparisons (see further on this Strocka 1988; Plattner 2004). Finally, while the syntax, choice of ornaments, and technical details of the southern temple at Meninx can lead us to Rome and Carthage, and further on into Asia Minor, the Pentelic marble used for the ornamentation of the building came from mainland Greece.

The seven Corinthian capitals from the proposed portico at Meninx (2), which are also worked in Pentelic marble, are clearly comparable in terms of their composition, style, and execution to the pieces from the southern temple and the architectural components from the frigidarium of the Antonine Baths at Carthage. Accordingly, they may have been completed by stonemasons working within the same group (Figure 15 and Figure 16). These pieces all display a fundamentally consistent composition: the acanthus leaves on both tiers have five leaflets, with the lower side-leaflet showing four lobes and the top-leaflet having five lobes. On one of the acanthus leaves from the lower tier, it is evident that the upper part (which is not preserved) had already been repaired in antiquity, as indicated by a square hole left where a newly finished bit of stone would have been inserted (Figure 15). The helices curl beneath the lip of the abacus, while the volutes are completely broken off. A calyx with wavy leaves is used as the axial motif here. Regrettably, the shape of the fleuron on the abacus can no longer be determined. The relief of the capital is relatively deeply worked. The acanthus leaves are characterized by a flat surface and are worked using the drill, creating a relatively strong light-and-shadow effect.

Apart from the similarities mentioned above, which bind this group of seven capitals together, there are also differences in the individual execution of the pieces: on certain capitals, the collars of the cauliculi are simply decorated with parallel-running channels (Figure 15), while on other pieces, the collars are arranged into the form of a Lesbian kymation (Figure 16). The eyelets of



Figure 15. Corinthian capital from the proposed portico (series 1) (photo M. Kovacs, reworked by A. Schurzig).

the acanthus leaves also seem more elongated in one group of capitals (Figure 15), and more drop-shaped in the other (Figure 16). Furthermore, the mid-ribs of the leaves are broader in one group (Figure 15) than in the other (Figure 16). In this way, two discernible series emerge. More than 20 years ago, Jens Rohmann (1998, 11-30) observed that in the case of the Traianeum of Pergamon there were two similar series of capitals that only differed in particular details, but nonetheless belonged to the same structure, and he sought to explain the existence of these two series. About a decade later, similar observations were advanced for the Hadrianeum in Rome (Lipps 2010-11, 118-26). According to these findings, large numbers of capitals were produced step-by-step by different stonemasons during construction of the above-mentioned buildings. Some stonemasons sketched out the layout of the basic elements surrounding the kalathos, while others were responsible for the more detailed work involved in finishing the acanthus leaves and the drilling details. This led



Figure 16. Corinthian capital from the proposed portico, held today at Houmt Souk (series 2) (photo M. Kovacs, reworked by A. Schurzig).

to the creation of two series within the same structure that were comparable, but also differentiated by certain details: the coexistence of the two series is confirmed by some 'hybrid' pieces showing elements of both. The same kind of working process should also be envisioned for the capitals of the proposed portico at Meninx. In the end, the variations between the two series of capitals are as marginal as those from Pergamon or Rome. Even if we cannot determine the origin of the artisans and workers, it is reasonable to assert that the proposed portico from Meninx can be quite clearly linked to the examples from Rome and Pergamon in terms of carving techniques. This once again reveals how close-knit the trade and exchange in high-quality marble architecture was across the Mediterranean during the second century AD.

The third monument, the **basilica** (3), differs from the other two structures not only in terms of the material used (Proconnesian marble instead of Pentelic), but also in its design, which shows greater similarities to buildings from the eastern Mediterranean and the region of Tripolitania. Firstly, we can draw attention to the 'heart-shaped double columns' of cipollino marble, which can be observed across the whole of the eastern Mediterranean, from Cyrenaica to Asia Minor, but are uncommon in Italy (Dell'Acqua 2013) (Figure 17). Furthermore, Linda Stoeßel was able to reconstruct the shape of the Corinthian capitals from the basilica on the basis of the numerous small fragments of Proconnesian marble found within the structure. In terms of decorative features, these correspond to the styles common in Asia Minor, such as at Pergamon and Miletus, which are characterized among other things by prickly acanthus leaves with pointed lobes and deep channels (cf. Rohmann 1998, 8-38, tab. 1-20; 37; 39-64, tab. 21-37; 65-88, tab. 38-50; 89-93, tab. 51; Köster 2004, 195, cat. Mi2, tab. 122.4; 195, cat. Mi1, tab. 121.3) (Figure 18). These features distinguish them from contemporary pieces produced in Italy and from the majority of the northern Tunisian capitals. In contrast, they find parallels in the cities of Tripolitania (Stoeßel 2021, 148 f.), where one can also



Figure 17. Heart-shaped double columns of cipollino marble from the basilica (photo J. Lipps, reworked by A. Schurzig).



Figure 18. Fragment of leaf from a Corinthian capital from the basilica (photo L. Stoeßel, reworked by A. Schurzig).

identify examples of the reversed leaf-and-dart kymation (*Bügelkymation*) (Figure 19) (Ward-Perkins 1993, pl. 25.c).

In addition, the floorplan of the basilica allows us to determine further details of the planning and execution of the construction, something that can be postulated, but not proven, in the case of the southern temple and the portico. The reconstructions of the floorplan and elevation of the basilica, as well as its marble architectural components, were all calculated by using the Roman foot (29.6 cm) as a module, while the size of the locally sourced stones used in the foundations corresponds to the Punic foot (51.5 cm). This was clearly a planning and construction process that amalgamated different length units as it brought together local and foreign artisans, a phenomenon that has often been observed in Africa Proconsularis for the mid-imperial period and later (cf. among others Ioppolo 1967; Barresi 1991; Morton 2003, 108–10).

In the three monuments discussed above, we can distinguish a great variety of types of marble, architectural features, and construction methods just by looking at the stone used: only the origin of these raw materials can be clearly assigned to a particular geographic context; in contrast, the design concepts and carving methods provide evidence for a fluid exchange of building traditions within a broad, interregional network. Our picture would no doubt become more detailed and complete, if we had further information on the importation and processing of the other



Figure 19. Geison from the upper order of the basilica (photo J. Lipps, reworked by A. Schurzig).

materials that were necessary for these structures, such as timber, metal, glass, paint, and stucco (cf. for example Russell 2016). The observations by Paul Scheding (2022) point out that some of the early imperial antefixes found at Meninx were imported from Italy, while some pieces were produced on-site using the Italian examples as models.

Meninx and the impact of a melting pot for Roman architectural production

The date of construction of the monumental marble buildings at Meninx, which so far had relied on stratigraphic data and could therefore only be placed broadly within the second century AD, can now be determined with more precision using comparable, securely dated structures. According to a detail in the Historia Augusta (Verus, 3.1), the Hadrianeum was inaugurated in Rome in AD 145. The construction of the baths at Carthage, directly approved by Antoninus Pius himself, appears to have begun immediately after this date, in AD 145 or 146 (CIL VIII, 12513; Horster 2001, 416-18; contra Thébert 2003, 141, 490, no. 22). A second inscription found in the baths (AE 1949, 27) mentions the proconsulship of Voconius and is dated to AD 161/162 (Horster 2001, 417, with note 755; Thébert 2003, 491, no. 23), which is why the architectural elements of the Antonine Baths are most commonly dated to between AD 145 and 162 (Lézine 1968, 37-61; 1969; Pensabene 1986, 364-67; Bessière 2006, 686 f.; Scheding 2019, 140-43). However, this Voconius inscription is found on a frieze block from the frigidarium, which indicates the execution of the building ornamentation in that sector of the baths was undertaken in the years 161/162. It is therefore possible to imagine the presence of artisans who came to Carthage in the 140s and were also actively working on other structures in the city before or perhaps rather after - AD 161/162 (Gros 1985, 102-9; Bessière 2006, 119 f., with cat. nos 89-90; 682-85), as well as in other locations along the African coast. They established a new style of architectural decoration in Africa Proconsularis, which was to be highly influential for future buildings and its use is attested over a long span of time (Scheding 2019, 140-48). However, the activity of the same groups of stonemasons in the construction of the southern temple and the proposed portico at Meninx, as well as in the Antonine Baths at Carthage, suggests almost contemporary building processes and points to a dating of the Meninx buildings towards the third quarter of the second century AD.

This kind of precise dating is not possible for the basilica, however. Yet, particularly in the case of the ornamentation of the *geisa* (Figure 19), we can observe similarities with many monuments from Carthage and other North African cities that were constructed between AD 150 and 175: examples include the Temple of Hercules (Caputo and Ghedini 1984; Aiosa 2013, 33, cat. 50) and the South Temple (Joly and Tomasello 1984, 73, cat. 30) at Sabratha. A simultaneous, or a quickly progressing, construction of the southern temple, the proposed portico, and the basilica at Meninx is therefore also probable.

In this way, a picture emerges of a growing city located between the large cities of Tripolitania and the northern strip of Africa Proconsularis, whose civic centre was transformed into a display of sumptuous, richly coloured marble monuments during the second century AD through the importation of new raw materials and building expertise. The patrons who sponsored this process remain unknown, so we can only advance hypotheses by looking at analogous situations, which suggest that these benefactors were probably members of the local elite who acted in cooperation with the respective city council (cf. Pensabene 2001, especially 101–18). In contrast, the surviving architectural components allow us to observe in detail how raw materials, architects, and artisans from distant areas of the Roman Empire came to Meninx, thus transforming the city into a melting pot of Roman architectural production. The well-known pleas of Pliny the Younger (Epistulae, 10.17 f., 10.37-42), asking Trajan for a suitable architect for his own building projects in Bithynia, show that access to leading architects, artisans, and the necessary raw materials was anything but easy to achieve. However, since the Roman building trade did not usually operate through large, permanent workshops, but rather necessitated the constant gathering of new groups of artisans and workers for each project, large building sites like those at Meninx were probably places for an intensive exchange of both conceptual ideas and production techniques. Such places show how mobile the building trade of the Roman Empire was during the second century AD, thus proving that an overly schematic, territorial placement of architectural concepts, building traditions, and artisans does not really explain the actual processes that took place. Further targeted and detailed inspection of the numerous and well-preserved marble architectural components in North Africa will certainly reveal more information relevant to this topic.

The impact that the newly erected marble buildings had on the respective urban community and the people in the neighbouring towns can hardly be overestimated. Although there are no direct literary references, the effect of these buildings can probably be imagined as similar to that of comparable monuments in Rome and other areas of the Roman Empire, which were described in detail by ancient authors (Scheithauer 2000). Finally, the monuments from Djerba followed similar aesthetic patterns, which became manifest through a refined combination of diverse materials, colours, as well as through the highly advanced building processes that aimed to create shiny surfaces, monumental constructions, and technical masterpieces. At the same time, the urban self-representation as one of the leading cities of the Roman Empire was further strengthened by the international sources of supply of building materials. The resulting heightened urban self-awareness of Meninx was probably even more evident because white marble had previously only been experienced in the form of statues erected here and there, and found no comparison in the neighbouring cities, such as Gightis, even in later periods. Even in the context of a supra-regional comparison with northern Tunisia and Tripolitania, the marble buildings of Meninx belong to a series of comparably high-level complexes of their kind. The temple, which was presumably visible from the sea, and the other buildings around the forum of Meninx probably led to a perceived advancement and increase in prestige of the city and thus to a new self-confidence of its inhabitants. This awareness, of course, only developed through the interaction between the buildings and their use by the local community in the form of various performative acts, including religious, political and economic ones.

Acknowledgements. I would like to thank Sami Ben Tahar most sincerely for permission to carry out and publish the research outlined here, and for the enormous technical and logistic support on site. I would also like to thank Stefan Ritter and the entire excavation team for their kind reception during the 2017–2018 fieldwork seasons. The identification of the marbles presented here was made by Vilma Ruppiene. Plans were drawn by Tobias Bitterer. Furthermore, I would like to thank Marina Milella, Niccolò Mugnai, Paul Pasieka, Linda Stoeßel, and Elisa Schuster for their critical and constructive comments, and Rubymaya Jaeck-Woodgate from *A Second Pen* for initial help with translation of the text. This article was produced under the Thematic Area T3 'Urbane Verdichtung' (Urban Densification) within the profile area 'Challenges' at JGU Mainz, and in line with my work on the sub-project A2 in SFB 1391, 'Andere Ästhetik' (Other Aesthetics).

References

Agus, A. and Zucca, R. 2002. Meninx-Girba e le fonti letterarie ed epigrafiche. In: M. Khanoussi, P. Ruggeri and C. Vismara (eds), L'Africa Romana. Lo spazio marittimo del Mediterraneo occidentale: geografia storica ed economia. Atti del XIV convegno di studio (Sassari, 7–10 dicembre 2000). Carocci, Rome: 1919–54.

- Aiosa, S. 2013. Il tempio di Ercole a Sabratha. Architettura e contesto urbano. 'L'Erma' di Bretschneider, Rome.
- Arndt, R.C., Stoeßel, L. and Gabler, A.M. 2022. Trench 4 early Punic occupation and Roman Forum. In: S. Ritter and S. Ben Tahar (eds), *Studies on* the Urban History of Meninx (Jerba). The Meninx Archaeological Project 2015–2019. Reichert Verlag, Wiesbaden: 93–104.
- Baratte, F. 1995. Un ensemble méconnu: le piliers sculptés de Méninx. *Karthago* 23: 83–94.
- Barresi, P. 1991. Sopravvivenze dell'unità di misura punica e suoi rapporti con il piede romano nell'Africa di età imperiale. In: A. Mastino (ed.), L'Africa Romana. Atti dell'VIII convegno di studio (Cagliari, 14–16 dicembre 1990). Gallizzi, Sassari: 479–502.
- Beck, D. 2022. The quarries. In: S. Ritter and S. Ben Tahar (eds), Studies on the Urban History of Meninx (Jerba). The Meninx Archaeological Project 2015– 2019. Reichert Verlag, Wiesbaden: 197–202.
- Bessière, F. 2006. Les chapiteaux du Musée National de Carthage: contribution à la connaissance du décor d'architecture d'Afrique proconsulaire. Unpublished PhD thesis, Université Charles de Gaulle Lille.
- Caprioli, F. 2007. Vesta Aeterna. L'Aedes Vestae e la sua decorazione architettonica. 'L'Erma' di Bretschneider, Rome.
- Caputo, G. and Ghedini, F. 1984. *Il tempio d'Ercole di Sabratha*. 'L'Erma' di Bretschneider, Rome.
- Cormack, S. 2004. The Space of Death in Roman Asia Minor. Phoibos Verlag, Vienna.
- Dell'Acqua, A. 2013. The use of the heart-shaped pillar in the ancient architecture: examples and circulation. In: L. Bombardieri, A. D'Agostino, G. Guarducci, V. Orsi and S. Valentini (eds), SOMA 2012. Identity and Connectivity. Proceedings of the 16th Symposium on Mediterranean Archaeology (Florence, Italy, 1–3 March 2012). Archaeopress, Oxford: 1139–50.
- Duval, P.-M. 1942. Recherches archéologiques à Méninx (Tunisie), Cherchel et Tipasa (Algérie). Comptes rendus des séances de l'Académie des Inscriptions et Belles-Lettres 86(4): 221–5.
- Eingartner, J. 2005. Templa cum porticibus. Ausstattung und Funktion italischer Tempelbezirke in Nordafrika und ihre Bedeutung für die römische Stadt der Kaiserzeit. M. Leidorf, Rahden.
- Fentress, E., Drine, A. and Holod, R. (eds) 2009. An Island Through Time. Jerba Studies, Vol. 1: The Punic and Roman Periods. Journal of Roman Archaeology, Portsmouth, RI.
- Ferchiou, N. 1983. Un atelier itinérant de marbriers le long de côtes de Proconsulaire. Antiquités Africaines 19: 75-84.
- Ferchiou, N. 1986. Le site d'El Kantara (Meninx?) à Jerba: remarques sur le décor architectonique. Actes du Colloque sur l'histoire de Jerba (April 1982). Institut National d'Archéologie et d'Art, Tunis: 11–17.
- Fiederling, M., Pflederer, T. and Gadhoum, A. 2022. The underwater archaeological investigations (with trenches 10–12). In: S. Ritter and S. Ben Tahar (eds), Studies on the Urban History of Meninx (Jerba). The Meninx Archaeological Project 2015–2019. Reichert Verlag, Wiesbaden: 165–81.
- Freyberger, K.S. 1990. Stadtrömische Kapitelle aus der Zeit von Domitian bis Alexander Severus. Zur Arbeitsweise und Organisation stadtrömischer Werkstätten der Kaiserzeit. Philipp von Zabern, Mainz.
- Gabler, L. 2022. Ein Marmorkopf des Antoninus Pius aus Meninx. In: S. Ritter and S. Ben Tahar (eds), *Studies on the Urban History of Meninx (Jerba). The Meninx Archaeological Project 2015–2019.* Reichert Verlag, Wiesbaden: 261–65.
- Gros, P. 1985. Byrsa III. Rapport sur les campagnes des fouilles de 1977 a 1980: la basilique orientale et ses abords. École française de Rome, Rome.
- Harrazi, N. 1982. Chapiteaux de la grande Mosquée de Kairouan. Institut National d'Archéologie et d'Art, Tunis.
- Heilmeyer, W.D. 1970. Korinthische Normalkapitelle. Studien zur Geschichte der römischen Architekturdekoration. Kerle, Heidelberg.
- Hobson, M. 2020. Roman towns and the settlement hierarchy of ancient North Africa. In: L. De Ligt and J. Bintliff (eds), *Regional Urban Systems in the Roman World*, 150 BCE – 250 CE. Brill, Leiden: 282–323.
- Horster, M. 2001. Bauinschriften römischer Kaiser. Untersuchungen zu Inschriftenpraxis und Bautätigkeit in Städten des westlichen Imperium Romanum in der Zeit des Prinzipats. Franz Steiner Verlag, Stuttgart.
- Ioppolo, G. 1967. La tavola delle unità di misura nel mercato augusteo di Leptis Magna. Quaderni di Archeologia della Libya 5: 89–98.

- Joly, E. and Tomasello, F. 1984. Il tempio a divinità ignota di Sabratha. 'L'Erma' di Bretschneider, Roma.
- Kenrick, P.M. 1986. Excavations at Sabratha 1948–1951. A Report on the Excavations conducted by Dame Kathleen Kenyon and John Ward-Perkins. Society for the Promotion of Roman Studies, London.
- Köster, R. 2004. Die Bauornamentik von Milet, 1. Die Bauformen der frühen und mittleren Kaiserzeit. De Gruyter, Berlin.
- Kovacs, M. and Lipps, J. 2022. Fragmentierte Skulptur: ein monumentaler Kopf des Serapis vom antiken Forum. In: S. Ritter and S. Ben Tahar (eds), Studies on the Urban History of Meninx (Jerba). The Meninx Archaeological Project 2015–2019. Reichert Verlag, Wiesbaden: 266–70.
- Lamare, N. 2022. Secteur 2 une maison punique et son occupation jusqu'à la fin de l'Antiquité. In: S. Ritter and S. Ben Tahar (eds), *Studies on the Urban History of Meninx (Jerba). The Meninx Archaeological Project 2015–2019.* Reichert Verlag, Wiesbaden: 70–78.
- Leon, C.F. 1971. Die Bauornamentik des Trajansforums und ihre Stellung in der früh- und mittelkaiserzeitlichen Architekturdekoration Roms. H. Böhlau, Vienna.
- Lézine, A. 1968. Carthage, Utique: études d'architecture et d'urbanisme. Éditions du CNRS, Paris.
- Lézine, A. 1969. Les thermes d'Antonin à Carthage. Société tunisienne de diffusion, Tunis.
- Lipps, J. 2010–11. Das Hadrianeum auf dem Marsfeld. Einige Beobachtungen zur Architekturdekoration. Bonner Jahrbücher 210/211: 95–130.
- Lipps, J. 2022. Architekturhistorische Untersuchungen in Meninx Die Bauteile im Pavillon. In: S. Ritter and S. Ben Tahar (eds), Studies on the Urban History of Meninx (Jerba). The Meninx Archaeological Project 2015–2019. Reichert Verlag, Wiesbaden: 183–90.
- Mattern, T. 2001. Gesims und Ornament. Zur stadtrömischen Architektur von der Republik bis Septimius Severus. Scriptorium, Münster.
- Merlin, A. 1922. Le Forum de Thuburbo Majus. Vuibert, Paris.
- Milella, M. 1989. La decorazione architettonica di Mactaris. In: A. Mastino (ed.), L'Africa Romana. Atti del VI convegno di studio (Sassari, 16–18 dicembre 1988). Editrice Democratica Sarda, Sassari: 417–29.
- Morton, T.J. 2002. Preliminary remarks about the civil basilica at Meninx (Jerba, Tunisia). In: M. Khanoussi, P. Ruggeri and C. Vismara (eds), L'Africa Romana. Lo spazio marittimo del Mediterraneo occidentale: geografia storica ed economia. Atti del XIV Convegno di studio (Sassari, 7–10 dicembre 2000). Carocci, Rome: 2047–58.
- Morton, T.J. 2003. The Impact of Luxury: The Forum of Meninx. An Architectural Investigation. Unpublished PhD thesis, University of Pennsylvania.
- Morton, T.J. 2008. Meninx: the luxury of the purple dye industry and the richness of architecture. In: J. González, P. Ruggeri, C. Vismara and R. Zucca (eds), L'Africa Romana. Le ricchezze dell'Africa: risorse, produzioni, scambi. Atti del XVII Convegno di studio (Sevilla, 14–17 dicembre 2006). Carocci, Rome: 951–61.
- Morton, T.J. 2009. Meninx the public buildings. In: E. Fentress, A. Drine and R. Holod (eds), An Island Through Time. Jerba Studies, Vol. 1: The Punic and Roman Periods. Journal of Roman Archaeology, Portsmouth, RI: 134–53, 155–57.
- Morton, T.J. 2016. Constructed landscapes: designing urban centers in Roman Africa. In: S. Alcock, M. Egri and J.F.D. Frakes (eds), *Beyond Boundaries: Connecting Visual Cultures in the Provinces of Ancient Rome*. Getty Publications, Los Angeles: 281–93.
- Morton, T.J. and Aït Kaci, A. 2009. Meninx V: the basilica. In: E. Fentress, A. Drine and R. Holod (eds), An Island Through Time. Jerba Studies, Vol. 1: The Punic and Roman Periods. Journal of Roman Archaeology, Portsmouth, RI: 229–32.
- Pensabene, P. 1972. Scavi di Ostia, VII. I capitelli. Istituto poligrafico dello Stato, Rome.
- Pensabene, P. 1986. La decorazione architettonica, l'impiego del marmo e l'importazione di manufatti orientali a Roma, in Italia e in Africa (II–VI d.C.). In: A. Giardina (ed.), Società romana e impero tardoantico, 3. Le merci, gli insediamenti. Laterza, Rome-Bari: 285–429.
- Pensabene, P. 1989. Architettura e decorazione nell'Africa romana: osservazioni. In: A. Mastino (ed.), L'Africa Romana. Atti del VI convegno di studio (Sassari, 16–18 dicembre 1988). Editrice Democratica Sarda, Sassari: 431–58.
- Pensabene, P. 1991. Riflessi sull'architettura dei cambiamenti socio-economici del tardo II e III secolo in Tripolitania e nella Proconsolare. In: A. Mastino (ed.), L'Africa Romana. Atti dell'VIII convegno di studio (Cagliari, 14–16 dicembre 1990). Gallizzi, Sassari: 447–77.

- Pensabene, P. 2001. Pentelico e proconnesio in Tripolitania: coordinamento o concorrenza nella distribuzione? Archeologia Classica 52: 63–127.
- Plattner, G.A. 2004. Transfer von Architekturkonzepten und Ornamentformen zwischen Kleinasien und Rom in der Kaiserzeit. Römische Historische Mitteilungen 46: 17–35.
- Quinn, J.C. and Wilson, A.I. 2013. Capitolia. Journal of Roman Studies 103: 117–73.
- Ritter, S. and Ben Tahar, S. 2022. The urban history of Meninx: a synthesis of our results. In: S. Ritter and S. Ben Tahar (eds), *Studies on the Urban History of Meninx (Jerba). The Meninx Archaeological Project 2015–2019.* Reichert Verlag, Wiesbaden: 29–57.
- Rohmann, J. 1998. Die Kapitellproduktion der römischen Kaiserzeit in Pergamon. De Gruyter, Berlin.
- Russell, B. 2016. Imported building materials in North Africa: brick, stone and the role of return cargoes. In: N. Mugnai, J. Nikolaus and N. Ray (eds), De Africa Romaque: Merging Cultures across North Africa. Proceedings of the International Conference held at the University of Leicester (26–27 October 2013). Society for Libyan Studies, London: 171–81.
- Scheding, P. 2019. Urbaner Ballungsraum im römischen Nordafrika. Zum Einfluss von mikroregionalen Wirtschafts- und Sozialstrukturen auf den Städtebau in der Africa Proconsularis. Reichert Verlag, Wiesbaden.
- Scheding, P. 2022. Le terracotte architettoniche: antefisse italiche e locali dal Foro. In: S. Ritter and S. Ben Tahar (eds), *Studies on the Urban History* of Meninx (Jerba). The Meninx Archaeological Project 2015–2019. Reichert Verlag, Wiesbaden: 321–24.

- Scheithauer, A. 2000. Kaiserliche Bautätigkeit in Rom. Das Echo in der antiken Literatur. Franz Steiner Verlag, Stuttgart.
- Schulz, B. and Winnefeld, H. 1921. Baalbeck. Ergebnisse der Ausgrabungen und Untersuchungen in den Jahren 1898 bis 1905. Vereinigung Wissenschaftlicher Verleger, Berlin/Leipzig.
- Sheldrick, N. 2022. Trenches 7 and 13 a cross-section of Meninx's urban core. In: S. Ritter and S. Ben Tahar (eds), *Studies on the Urban History of Meninx (Jerba). The Meninx Archaeological Project 2015–2019.* Reichert Verlag, Wiesbaden: 127–41.
- Stoeßel, L. 2021. Adaption and autonomy in the architecture of Roman North Africa. The Basilica of Meninx, a case study. In: A. Dell'Acqua and O. Peleg-Barkat (eds), The Basilica in Roman Palestine. Adoption and Adaption Processes, in Light of Comparanda in Italy and North Africa. Quasar, Rome: 135–58.
- Stoeßel, L. 2022. Schnitt 6 Die Forumsbasilika. In: S. Ritter and S. Ben Tahar (eds), Studies on the Urban History of Meninx (Jerba). The Meninx Archaeological Project 2015–2019. Reichert Verlag, Wiesbaden: 116–26.
- Strocka, V.M. 1988. Wechselwirkungen der stadtrömischen und kleinasiatischen Architektur unter Trajan und Hadrian. Istanbuler Mitteilungen 38: 291–307.
- Strong, D.E. 1953. Late Hadrianic architectural ornament in Rome. Papers of the British School at Rome 21: 118–51.
- Thébert, Y. 2003. Thermes romains d'Afrique du Nord et leur contexte méditerranéen: études d'histoire et d'archéologie. École française de Rome, Rome.
- Ward-Perkins, J.B. 1993. The Severan Buildings of Lepcis Magna: An Architectural Survey. Society for Libyan Studies, London.