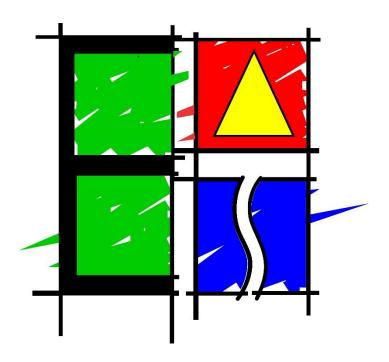
Quantum Foods Eggland: Ecological Assessment Report (Section 24G)



Report Prepared by: Engineering Advice & Services (Pty) Ltd

EAS Project Number: 1752

28 January 2020

Quantum Foods Eggland: Ecological Assessment Report (Section 24G)

Prepared for:

Quantum Foods Pty Ltd

Prepared by:

Engineering Advice & Services (Pty) Ltd

73 Heugh Road, Walmer, Port Elizabeth, 6013 Tel: +27 (0) 41 581 2421 Fax: +27 (0) 86 683 9899

EAS Project Number: 1752

28 January 2020

This Report has been prepared by Engineering Advice and Services, with all reasonable skill, care and diligence within the terms of the contract with the client, incorporating our standard terms and conditions of business and taking into account the resources devoted to it by agreement with the client. EAS disclaims any responsibility to the client and others in respect of any matters outside of the scope of the above.

This report is exclusive to the client and the described project. EAS accepts no responsibility of whatsoever nature to third parties to whom this Report, or any part thereof, is made known. Any such persons or parties rely on the report at their own risk.

Compiled by:

Name	Company	Email			
Mr Jamie Pote (Ecology)	Engineering Advice & Services (Ecology)	jamiep@easpe.co.za			
Mr Kurt Wicht	Engineering Advice & Services (Botany/GIS)	kurtw@easpe.co.za			
EAS Ref: F:\1700-1799\1752\Environmental\Reports\Biophysical Reports\1752 - Eggland- draft S24G Ecological Assessment Report (28 Jan					
2020).docx					

Table of Contents

1	INTROE	DUCTION & BACKGROUND	6
	1.1 B	ackground	6
	1.1.1	Section 24G – Background on the existing facility: Thornhill Eggland & Packhouse	6
	1.3 Lo	ethodology and Approachegislation Frameworkystematic Planning Frameworks and Biodiversity Features	7
	1.4.1 1.4.2 1.4.3 1.4.4 1.4.5 1.4.6	Vegetation of Southern Africa (VEGMAP) National Biodiversity Assessment (NBA) Eastern Cape Biodiversity Conservation Plan (ECBCP) Sub-Tropical Ecosystem Planning (STEP) Garden Route Biodiversity Sector Plan (GRBSP) National Rivers and Wetlands	10 10 10
		nplications of Systematic Planning frameworksystematic Planning Maps	
2	DESCR	IPTION OF THE TERRESTRIAL ENVIRONMENT	16
	2.2 S 2.3 E	ite Localityummary of Terrestrial Environmentcological Processes	16 16
	2.4.1 2.4.2 2.4.3	Pre-existing development	17 18 19
	2.5.1	Permit Requirements	
3		ASSESSMENT	
J		ssessment of the significance of the potential impacts	
		Criteria of assigning significance to potential impacts	21
	3.2 ld	entification of impacts that may have occured	22
	3.2.1 3.2.2 mitigat		to require
	3.2.3	Potential cumulative impacts	
4 5 6	Refer	USIONS ENCES DIX A: SITE PHOTOGRAPHIC RECORD	25
		FLORA AND FAUNA SPECIES	
7	Appen	DIX D: SPECIALIST CV. SACNASP REGISTRATION AND DECLARATION	35

List of Figures

Figure 1: Layout of existing and proposed facility	6
Figure 2: Map indicating locality of the site	11
Figure 3: National Vegetation Type and Conservation Status (2006)	11
Figure 4: Rivers and Wetlands	11
Figure 5: Aerial Map	11
Figure 6: Mapped Vegetation and Sensitivity	17
List of Tables	
Table 1: Flora Species of Special Concern known to occur in the vicinity of the site	18
Table 2: Summary indicating significance of potential impacts (SB = Significance BEFORE M	itigation; SA =
Significance AFTER Mitigation)	23

Abbreviations

CARA Conservation of Agricultural Resources Act 43 of 1983

CBA Critical Biodiversity Area

DEDEAT Department of Economic Development, Environmental Affairs and Tourism

DEMC Desired Ecological Management Class

DWS Department of Water Affairs and Sanitation

DWAF Department of Water Affairs and Forestry (former department name)

EA Environmental Authorisation
ECO Environmental Control Officer
EIA Environmental Impact Assessment
EIR Environmental Impact Report
EMC Ecological Management Class
EMP Environmental Management Plan

EMPr Environmental Management Programme report

ER Environmental Representative

ESS Ecosystem Services

IAP's Interested and Affected Parties

IEM Integrated Environmental Management

LM Local Municipality
masl meters above sea level

NBA National Biodiversity Assessment

NEMA National Environmental Management Act 107 of 1998

NFA National Forests Act

NEMBA National Environmental Management: Biodiversity Act 10 of 2004

NFA National Forest Act 84 of 1998

PEMC Present Ecological Management Class

PES Present Ecological State

PNCO Provincial Nature and Environment Conservation Ordinance (No. 19 of 1974).

RDL Red Data List
RHS Right Hand Side
RoD Record of Decision

SANBI South African National Biodiversity Institute

SDF Spatial Development Framework
SoER State of the Environment Report
SSC Species of Special Concern
TOPS Threatened of Protected Species

ToR Terms of Reference

+ve Positive-ve Negative

Glossary

Corridors: Have important functions as strips of a particular type of landscape differing from adjacent

> land on both sides. Habitat, ecosystems or undeveloped areas that physically connect habitat patches. Smaller, intervening patches of surviving habitat can also serve as "stepping stones" that link fragmented ecosystems by ensuring that certain ecological processes are

maintained within and between groups of habitat fragments.

Degraded Land that has been impacted upon by human activities (including introduction of invasive habitat/land: alien plants, light to moderate overgrazing, accelerated soil erosion, dumping of waste), but

> still retains a degree of its original structure and species composition (although some species loss would have occurred) and where ecological processes still occur (albeit in an altered way). Degraded land is capable of being restored to a near-natural state with appropriate

ecological management.

Ecological Ecological processes typically only function well where natural vegetation remains, and in Processes:

particular where the remaining vegetation is well-connected with other nearby patches of natural vegetation. Loss and fragmentation of natural habitat severely threatens the integrity of ecological processes. Where basic processes are intact, ecosystems are likely to recover more easily from disturbances or inappropriate actions if the actions themselves are not permanent. Conversely, the more interference there has been with basic processes, the greater the severity (and longevity) of effects. Natural processes are complex and interdependent, and it is not possible to predict all the consequences of loss of biodiversity or ecosystem integrity. When a region's natural or historic level of diversity and integrity is maintained, higher levels of system productivity are supported in the long run and the overall

effects of disturbances may be dampened.

Ecosystem status of terrestrial ecosystems is based on the degree of habitat loss that has **Ecosystem status:**

> occurred in each ecosystem, relative to two thresholds: one for maintaining healthy ecosystem functioning, and one for conserving the majority of species associated with the ecosystem. As natural habitat is lost in an ecosystem, its functioning is increasingly compromised, leading eventually to the collapse of the ecosystem and to loss of species

associated with that ecosystem.

Ecosystem: All the organisms of a particular habitat, such as a lake or forest, together with the physical

environment in which they live.

Endangered: Endangered terrestrial ecosystems have lost significant amounts (more than 60 % lost) of

their original natural habitat, so their functioning is compromised.

Endemic: A plant or animal species, or a vegetation type, which is naturally restricted to a particular

defined region. It is often confused with indigenous, which means 'native, occurring naturally

in a defined area'.

Environment: The external circumstances, conditions and objects that affect the existence and

development of an individual, organism or group. These circumstances include biophysical,

social, economic, historical and cultural aspects.

Exotic: Non-indigenous; introduced from elsewhere, may also be a weed or alien invasive species.

Exotic species may be invasive or non-invasive.

Causes land transformation, an important current process in landscapes as more and more Fragmentation

development occurs.

Habitat: The home of a plant or animal species. Generally, those features of an area inhabited by

animal or plant which are essential to its survival.

Native; occurring naturally in a defined area.

(habitat):

Indigenous:

İ۷

Indigenous vegetation

Refers to vegetation consisting of indigenous plant species occurring naturally in an area, regardless of the level of alien infestation and where the topsoil has not been lawfully disturbed during the preceding ten years.

Least threatened terrestrial ecosystems:

These ecosystems have lost only a small proportion (more than 80 % remains) of their original natural habitat, and are largely intact (although they may be degraded to varying degrees, for example by invasive alien species, overgrazing, or overharvesting from the wild).

Riparian:

Pertaining to, situated on or associated with a river bank.

River corridors:

River corridors perform several ecological functions such as modulating stream flow, storing water, removing harmful materials from water, and providing habitat for aquatic and terrestrial plants and animals. These corridors also have vegetation and soil characteristics distinctly different from surrounding uplands and support higher levels of species diversity, species densities, and rates of biological productivity than most other landscape elements. Rivers provide for migration and exchange between inland and coastal biotas.

Transformation:

In ecology, transformation refers to adverse changes to biodiversity, typically habitats or ecosystems, through processes such as cultivation, forestry, drainage of wetlands, urban development or invasion by alien plants or animals. Transformation results in habitat fragmentation – the breaking up of a continuous habitat, ecosystem, or landuse type into smaller fragments.

Transformed Habitat/Land:

Land that has been significantly impacted upon as a result of human interferences/disturbances (such as cultivation, urban development, mining, landscaping, severe overgrazing), and where the original structure, species composition and functioning of ecological processes have been irreversibly altered. Transformed habitats are not capable of being restored to their original states.

Tributary/
Drainage line:
Untransformed

A small stream or river flowing into a larger one.

Untransformed habitat/land:

Land that has not been significantly impacted upon by man's activities. These are ecosystems that are in a near-pristine condition in terms of structure, species composition and functioning of ecological processes.

Vulnerable:

Vulnerable terrestrial ecosystems have lost some (more than 60 % remains) of their original natural habitat and their functioning will be compromised if they continue to lose natural habitat.

Weed:

An indigenous or non-indigenous plant that grows and reproduces aggressively, usually a ruderal pioneer of disturbed areas. Weeds may be unwanted because they are unsightly, or they limit the growth of other plants by blocking light or using up nutrients from the soil. They can also harbour and spread plant pathogens.

Wetlands:

A collective term used to describe lands that are sometimes or always covered by shallow water or have saturated soils, and where plants adapted for life in wet conditions usually grow.

1 Introduction & Background

Engineering Advice and Services were commissioned by Quantum Foods (Pty) Ltd to undertake an Ecological Assessment for Eggland Farm egg laying facilities on Bergsig North Farm (Portion 4 of 431) and Diepkloof Farm (Portion 1 of 429). The purpose of this report is to assess the ecological impact, as well the requirements in terms of the relevant Environmental Legislation of ongoing historical expansion of the lay houses and pack house facility without respective Environmental Authorisations being in place. The farm is situated along the R331 between Thornhill and Loerie (Figure 2).

1.1 Background

1.1.1 Section 24G – Background on the existing facility: Thornhill Eggland & Packhouse

The Thornhill Eggland facility currently consists of eight (8) lay houses. The first four (4) houses were commissioned in 1994/1995 (30 000 hens per house). Two (2) more houses were commissioned in 1996 (40 000 hens each) and the remaining two (2) houses were finished in 2005 (40 000 hens each). The facility was further expanded in 1997/1998 when the Pack House was constructed as part of the integrated operation. Quantum Foods (Pty) Ltd took over the Thornhill Eggland (egg laying & packing) facility from Pioneer Foods (Pty) Ltd in 2014 when Pioneer Foods (Pty) Ltd was unbundled. The ongoing expansion of the facility is deemed irregular and prior Environmental Authorisation was required for expansion of the lay houses as well as the pack facility.

Quantum Foods (Pty) Ltd is undertaking a voluntary Section 24G rectification application process to investigate/assess the activities associated with the development, expansion and operation of the lay houses/packing facility.

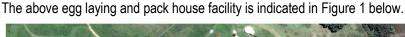




Figure 1: Layout of existing and proposed facility.

The farm has historically been developed as follows:

- 1. Development of four chicken houses in Phase 1 (Green Block) occurred in 1994/1995 before any regulations required the activity to obtain environmental authorisation (~1.75 Ha).
- 2. Development of two more chicken houses (~1 Ha) was then constructed in 1996 and a pack house (~1 Ha) in 1997/1998 as Phase 2 (Turquoise Block). This is was undertaken before regulations required the activity to obtain environmental authorisation.
- 3. Development of two more chicken houses in Phase 3 (Pink Block) was completed in 2005 (~1.1 Ha). No environmental authorisation was undertaken before construction of this phase and hence the activity is deemed to be an illegal activity. This phase of development requires a Section 24G application, for which this Ecological Assessment Report has been compiled.
- 4. Phase 4 (Red Block) which entails the proposed construction of two additional chicken houses to be developed (~0.84 Ha). The listed triggers are mentioned above in Section 1.3 and a separate Basic Assessment Ecological Assessment report will address the proposed phase 4.

1.2 Methodology and Approach

The proposed methodology and approach are outlined below:

- Conduct a comprehensive desktop study and identify potential risks relating to vegetation, flora and fauna of the site and surrounding area. This will include the relevant Regional Planning frameworks,
- Conduct a detailed site visit to assess the following:
 - o Detailed field survey of current vegetation, flora and habitats and record any fauna present, with aim to postulate what the historical context may have been.
 - Compile comprehensive species list, highlighting species that are of special concern, threatened, Red Data species and species requiring permits for destruction/relocation in terms of NEMBA and the Provincial Nature Conservation Ordinance No. 19 of 1974, etc that may have been present.
 - Detailed mapping of the various habitat units and assessment of habitat integrity, ecological sensitivity, levels of degradation and transformation, alien invasion and Species of Conservation Concern, the outcome being a detailed sensitivity map ranked into high, medium or low classes.
- Reporting will be comprised of a preliminary summary, with identification of impacts that may have occurred, a
 draft detailed Assessment Report (for public review and comment) and should any comments be raised these will
 be addressed in a final Assessment Report. This report is for the draft BAR which will go for public consultation
 following which a final BAR will be issued. The draft and final detailed reports will address the following:
 - o Indicate any assumptions made and gaps in available information. Assessment of all the vegetation types and habitat units within the relevant Regional Planning Frameworks;
 - A detailed potential species list highlighting the various Species of Conservation Concern categories (endemic, threatened, Red Data species and other protected species requiring permits for destruction/relocation and invasive/exotic weeds);
 - Description and assessment of the habitat units that may have been present and site sensitivities ranked into high, medium or low classes based on sensitivity and conservation importance. A standard methodology has been developed based on other projects in the specific area;
 - A habitat sensitivity map will be compiled, indicting the sensitivities as described above;
 - A map indicating buffers (if required) in order to accommodate Regional Planning requirements;
 - Assessment of Impacts that may have occurred, as well as specific measure that may be required for alternative development plans;
 - o An assessment of the impact that may have occurred as a result of the unauthorised activity.

1.3 Legislation Framework

The following historical NEMA EIA Regulation listing notices would have had bearing on the unauthorised activities:

A. EIA Regulations promulgated in terms of the ECA, Act No 73 of 1989 - GNR 1182 & 1183: Government Gazette No 18261, Pretoria, 5 September 1997 (01 April 1998 – end of day 09 May 2002)

- Activity 2(d) The change of land use for grazing to any other form of agricultural use
- B. Amendment of the ECA EIA Regulations promulgated in terms of the ECA, Act No 73 of 1989 GNR 670 and GNR 672 of 10 May 2002, Government Gazette No 23401 (10 May 2002 end of day 02 July 2006.)
 - Activity 2(d) The change of land use for grazing to any other form of agricultural use
 - Activity 3 The concentration of livestock, aquatic organisms, poultry and game in a confined structure for the purpose of commercial production, including Aquaculture and Mariculture.

Based on on-site investigations and a detailed desktop study including analysis of available historical aerial imagery the entire site (including phases 1 and 2), it is concluded that, at the time of construction, the affected area was most likely vegetated with pastures (possibly containing indigenous species). The specific age and state of these pastures cannot be confirmed due to lack of aerial imagery, but a conservative assumption would be that they were likely to be very similar to today – i.e. containing indigenous species. This is addressed in this report.

<u>Constitution of Republic of South Africa (1996):</u> Section 24(a) of the Constitution states that everyone has the right 'to an environment that is not harmful to their health or well-being'. Construction activities must comply with South African constitutional law by conducting their activities with due diligence and care for the rights of others.

<u>National Forests Act 84 of 1998 with Amendments:</u> Lists Protected trees, requiring permits for removal Department of Agriculture, Forestry and Fisheries). **It is unlikely that any protected trees were removed**.

Conservation of Agricultural Resources Act 43 of 1993: Lists Alien invasive species requiring removal.

<u>Eastern Cape Nature and Environmental Conservation Ordinance 19 of 1974:</u> Lists Protected species, requiring permits for removal (Department of Economic Development, Environmental Affairs and Tourism). **It is possible but unlikely that any protected species were removed**.

1.4 Systematic Planning Frameworks and Biodiversity Features

At the time of the historical construction of the unauthorised (Phases 1-3) egg laying facilities and pack house (i.e. before 2006), no planning frameworks had yet been developed nor were conservation assessments in place.

For the purposes of assisting with ther description of the site, the applicable planning frameworks from 2006 will be utilised as reference points. The current vegetation units would have been applicable, being *Kouga Grassy Sandstone Fynbos*, possibly with elements of *Loerie Conglomerate Fynbos*.

1.4.1 Vegetation of Southern Africa (VEGMAP)

As indicated in Figure 3 the primary vegetation unit that would have been affected by the development of phases 1 – 3 (Mucina & Rutherford, 2006) *is Kouga Grassy Sandstone Fynbos*. The site and surroundings may have also contained elements of *Loerie Conglomerate Fynbos*. At the time of first publication (2006) both these vegetation units had a Least Threatened conservation status.

Kouga Grassy Sandstone Fynbos

Distribution Western and Eastern Cape Provinces: Between Uniondale and Uitenhage, generally surrounding FFs 27 Kouga Sandstone Fynbos at lower altitudes and often on northerly aspects. Along the lower flanks of the Kouga Mountains in the Langkloof north of Joubertina and the northern and lower slopes of the Suuranysberge to the low mountains and flats north of Humansdorp. Along the lower slopes of the Kouga and Baviaanspoort Mountains in Baviaanspoort as well as the northern slopes of the Baviaanspoort Mountains and the northern and lower slopes of the Groot Winterhoekberge, Elandsberge and Van Stadensberg including the valleys of the upper reaches of the Elands

and Kwa-Zunga Rivers. Also on various ridges embedded in FRs 16 Uniondale Shale Renosterveld south to east of Willowmore including Antoniesberg and Witberg. Altitude 220–1 220 m, mainly 300–900 m (concentrated around 480–560 m).

Vegetation & Landscape Features Low shrubland with sparse, emergent tall shrubs and dominated by grasses in the undergrowth, or grassland with scattered ericoid shrubs. The lower dry slopes, where leaching is less severe and nutrient levels are higher, support a higher grassy cover.

Geology & Soils Acidic lithosol soils derived from sandstones of the Table Mountain Group as well as quartzitic sandstones of the Witteberg Group (Nardouw Subgroup). Glenrosa and Mispah forms prominent. Land types mainly lb and Fa.

Climate MAP 270–800 mm (mean: 540 mm), evenly throughout the year with a slight peak in March and October–November. Mean daily maximum and minimum temperatures 27.0°C and 4.2°C for February and July, respectively. Frost incidence 2–10 days per year.

Important Taxa Small Tree: Protea nitida. Succulent Tree: Aloe ferox. Tall Shrubs: Aspalathus kougaensis, A. nivea, Dodonaea viscosa var. angustifolia. Low Shrubs: Agathosma mucronulata, A. pilifera, A. puberula, A. spinosa, Aspalathus fourcadei, Cliffortia drepanoides, Clutia alaternoides, C. polifolia, Diosma prama, D. rourkei, Disparago ericoides, Erica demissa, E. pectinifolia, E. sparsa, E. thamnoides, Euryops euryopoides, Helichrysum teretifolium, Leucadendron salignum, Leucospermum cuneiforme, Otholobium carneum, Passerina obtusifolia, P. pendula, Phylica axillaris, P. lachneaeoides, Polygala myrtifolia, Protea foliosa, Pteronia incana, Stoebe plumosa, Tephrosia capensis. Herbs: Alepidea capensis, Centella virgata, Gazania krebsiana subsp. krebsiana, Helichrysum felinum, Knowltonia capensis. Geophytic Herbs: Bobartia orientalis subsp. orientalis, Geissorhiza roseoalba, Watsonia meriana. Graminoids: Anthochortus crinalis, Brachiaria serrata, Cannomois scirpoides, C. virgata, Cymbopogon marginatus, Digitaria eriantha, Diheteropogon filifolius, Eragrostis curvula, Heteropogon contortus, Hypodiscus albo-aristatus, H. striatus, H. synchroolepis, Ischyrolepis capensis, I. gaudichaudiana, Mastersiella purpurea, Melinis repens subsp. repens, Merxmuellera papposa, M. stricta, Pentameris distichophylla, Pentaschistis eriostoma, P. pallida, Restio triticeus, Rhodocoma fruticosa, Tetraria capillacea, T. cuspidata, T. fourcadei, T. involucrata, Thamnochortus fruticosus, Themeda triandra, Trachypogon spicatus, Tristachya leucothrix.

Endemic Taxa Tall Shrub: Freylinia crispa. Low Shrubs: Argyrolobium parviflorum, A. trifoliatum, Cullumia cirsioides, Eriocephalus tenuipes, Euchaetis vallis-simiae, Sutera cinerea. Succulent Shrub: Lampranthus lavisii. Herbs: Annesorhiza thunbergii, Aster laevigatus, Centella didymocarpa, Peucedanum dregeanum. Geophytic Herbs: Cyrtanthus flammosus, C. labiatus, C. montanus, Gladiolus uitenhagensis. Succulent Herb: Gasteria glauca. Graminoid: Restio vallis-simius.

Conservation Least threatened. Target 23%. About 20% conserved in wilderness and conservation areas including the Baviaanskloof, Berg Plaatz, Groendal, Guerna, Kouga, Welbedacht State Forest, and in Mierhoopplaat and Stinkhoutsberg Nature Reserves. About 2% in addition enjoy protection in private reserves such as Jumanji Game Farm, Rooi Banke Forest Reserve, Paardekop Game Farm, Thaba Manzi Game Farm, and in Beakosneck, Kouga and Sepree River Private Nature Reserves. Some 9% transformed (cultivation) but in addition much transformed to grassy pasture by too frequent burning. Notable aliens include *Pinus pinaster*, *Acacia cyclops* and *A. mearnsii*. Erosion very low and low, but also high in some areas.

FFt 2 Loerie Conglomerate Fynbos

Distribution Eastern Cape Province: Hankey Valley on both sides of the Gamtoos River, from Andrieskraal to Mondplaas on the southwestern side, and Patensie to Thornhill on the northeastern side. Also found in the lower Kwazunga Valley above Springfield and Rooikrans near Uitenhage. Altitude 80–400 m.

Vegetation & Landscape Features Moderately undulating plains dissected by major rivers. Vegetation low shrubland or grassland with sparse emergent tall shrubs, and rich in succulents and geophytes. Structurally these are graminoid, asteraceous and proteoid fynbos types.

Geology & Soils Acidic, moist clay-loam, Glenrosa and Mispah soils and conglomerates associated with shales and conglomerates of the Karoo Uitenhage sequence. Land types mainly Fc, Fa and Ib.

Climate MAP 360–780 mm (mean: 600 mm), even throughout the year with a slight bimodal peak in March and October–November. Mean daily maximum and minimum temperatures 26.1°C and 6.9°C for February and July, respectively. Frost incidence about 3 days per year.

Important Taxa (TCape thickets) Tall Shrubs: Aspalathus nivea, Azima tetracantha, Cliffortia linearifolia, Diospyros pallens, Dodonaea viscosa var. angustifolia, Euclea undulata, Grewia occidentalis, Gymnosporia capitata, Protea neriifolia, P. repens, Schotia afra var. afraT. Low Shrubs: Anthospermum galioides subsp. galioides, Asparagus subulatus, Barleria pungens, Cliffortia ruscifolia, Clutia polifolia, Elytropappus rhinocerotis, Erica demissa, E. pectinifolia, Felicia muricata subsp. cinerascens, Galenia secunda, Helichrysum anomalum, H. odoratissimum, H. zeyheri, Indigofera denudata, Leucadendron salignum, Leucospermum cuneiforme, Otholobium pictum, Passerina obtusifolia, Pelargonium odoratissimum, Protea foliosa, Senecio linifolius. Succulent Shrubs: Cotyledon orbiculata var. oblonga, Crassula cultrata, C. tetragona, Euphorbia polygona. Woody Climbers: Capparis sepiaria var. citrifolia, Rhoicissus digitata. Woody Succulent Climber: Zygophyllum foetidum. Small Tree: Protea nitida. Herbs: Commelina africana, Hibiscus pusillus, Salvia triangularis. Geophytic Herbs: Babiana patersoniae, Drimia intricata, Geissorhiza bracteata, Gladiolus longicollis, Polyxena ensifolia, Sansevieria hyacinthoides, Spiloxene trifurcillata. Succulent Herbs: Crassula nemorosa, Haworthia cooperi. Herbaceous Climber: Cyphia sylvatica. Herbaceous Succulent Climbers: Ceropegia cancellata, Pelargonium peltatum. Graminoids: Aristida junciformis subsp. galpinii, Brachiaria serrata, Cymbopogon marginatus, Cynodon dactylon, Eragrostis obtusa, Eustachys paspaloides, Ficinia tristachya, Ischyrolepis gaudichaudiana, I. sieberi, Pentaschistis angustifolia, P. colorata, Restio triticeus, Sporobolus africanus, Stipa dregeana, Tetraria cuspidata, Themeda triandra, Trachypogon spicatus.

Endemic Taxon Succulent Shrub: Erepsia aristata.

Conservation Least threatened. Target 23%. Some 11% statutorily conserved in the Groendal Wilderness Area. Small patches are also found in the private Kabeljous River Natural Heritage Site. About 9% transformed (cultivation). Erosion very variable, including significant areas of high and moderate erosion, but also very low in some areas.

Remarks Fire-protected gullies with AT 4 Gamtoos Thicket and a forest (dominated by *Ficus sur*) form an intricate mosaic with the fynbos. The boundary towards adjacent renosterveld is particularly indistinct and very broad, supporting communities of transitional character. The flatter, old African surfaces are dominated by *Cliffortia ruscifolia* and *Dodonaea viscosa var. angustifolia*.

1.4.2 National Biodiversity Assessment (NBA)

No National Biodiversity Assessment was available at the time of these activities

1.4.3 Eastern Cape Biodiversity Conservation Plan (ECBCP)

No Eastern Cape Biodiversity Conservation Plan was available at the time of these activities

1.4.4 Sub-Tropical Ecosystem Planning (STEP)

No Sub-Tropical Ecosystem Planning was available at the time of these activities

1.4.5 Garden Route Biodiversity Sector Plan (GRBSP)

No Garden Route Biodiversity Sector Plan was available at the time of these activities

1.4.6 National Rivers and Wetlands

No perennial or non-perennial rivers and/or natural or artificial wetlands/dams (Figure 4) will be affected by the proposed development.

1.5 Implications of Systematic Planning frameworks

The development of the site would unlikely have compromised any vegetation units or critical ecological processes at a national regional or local level significantly due to the following:

- the condition and sensitivity of the site, which is highly altered from its natural state and lacks any intact/semi intact vegetation.
- the site being located outside of any designated Critical Biodiversity Areas, which are priority conservation areas to meet conservation targets;

Loss of vegetation cover (habitat) and species (flora and fauna) would have been localised to the specific development footprint and have a minimal and negligible impact (including cumulative impact) at a local, regional and national level as the site is largely devoid of conservation worthy vegetation due to historical land use.

The impact of the proposed development of the site for development, within an area already disturbed from historical agricultural use is unlikely to have any significant negative ecological process impacts at a national, regional and local level. The site is furthermore not situated directly within any critical ecological corridors nor will the proposed development result in any ecological corridor fragmentation. The implementation of best practice guidelines and implementation of the recommendations of the EMPr will be effective management to minimise any negative consequences.

1.6 Systematic Planning Maps

Figure 2: Map indicating locality of the site

Figure 3: National Vegetation Type and Conservation Status (2006)

Figure 4: Rivers and Wetlands

Figure 5: Aerial Map

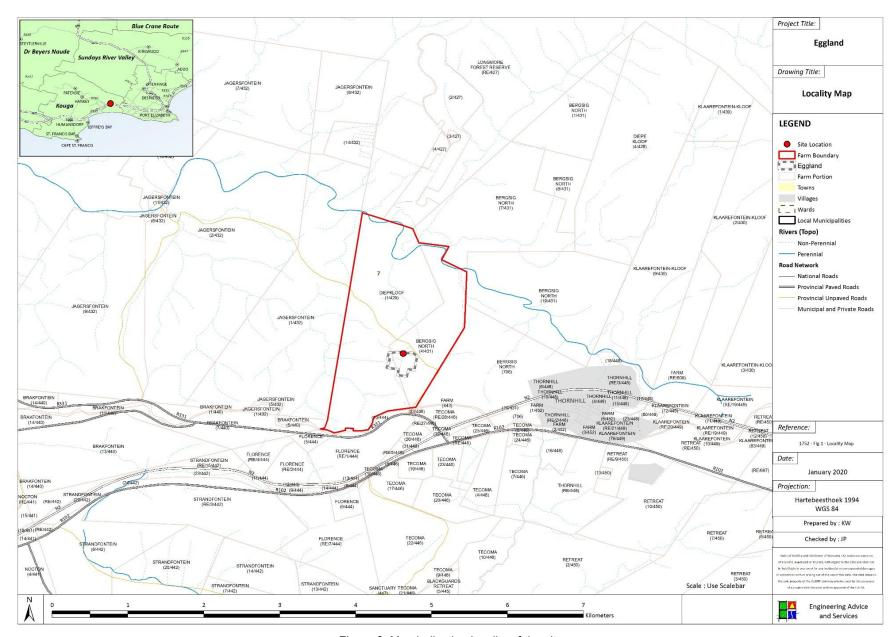


Figure 2: Map indicating locality of the site

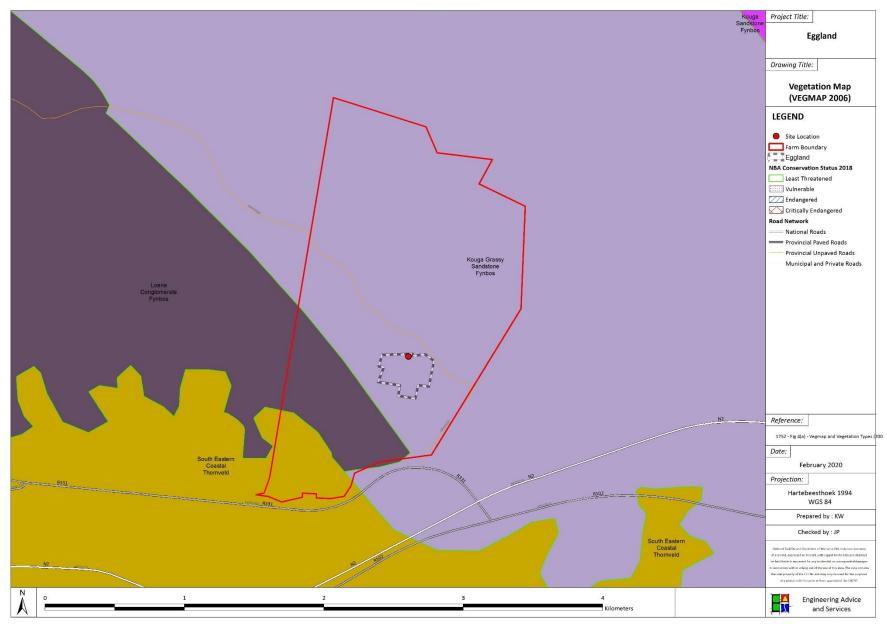


Figure 3: National Vegetation Type and Conservation Status (2006)

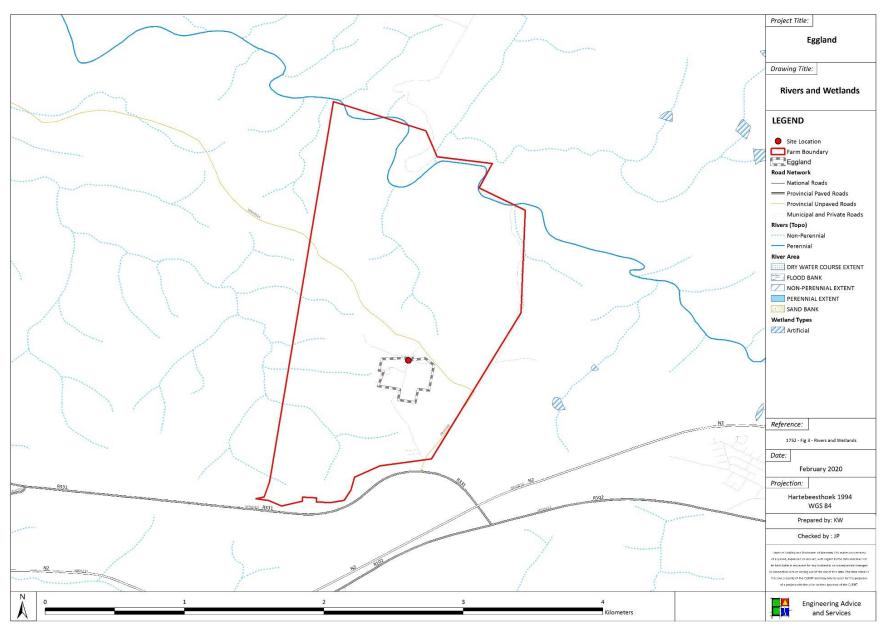


Figure 4: Rivers and Wetlands

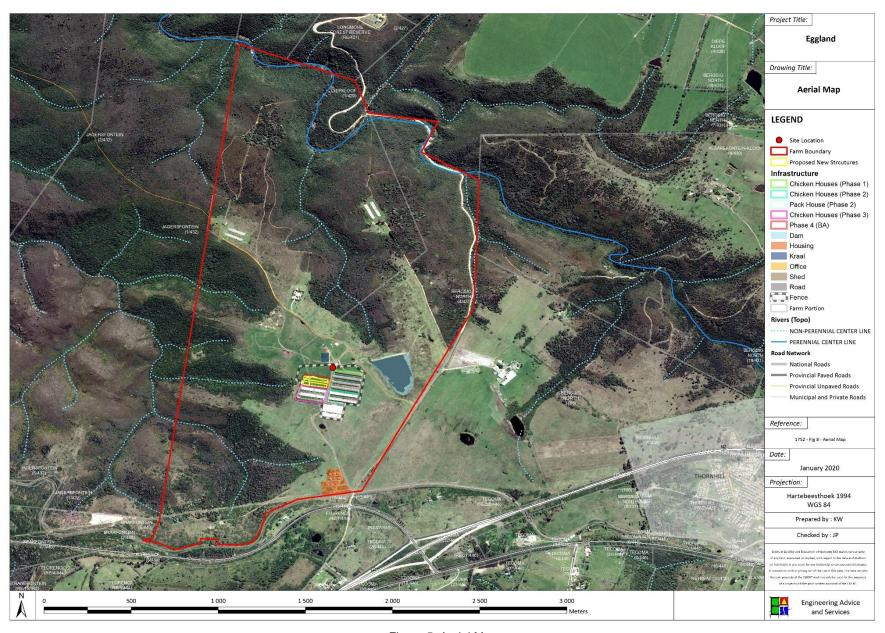


Figure 5: Aerial Map

2 Description of the Terrestrial Environment

2.1 Site Locality

The subject site (Quantum Foods Eggland) is situated on Farm Bergsig North (4/431) and Farm Diepkloof (1/429) along the DR01928, just outside of Thornhill, Eastern Cape. The Egg lying area is fenced off and currently has 8 laying buildings with the intention of constructing two new buildings. The portion of the farm fenced off is approximately 6.61 ha of that 0.4 ha will be developed. The area is currently vacant grass and is mowed regularly.

2.2 Summary of Terrestrial Environment

The table below provides a description of the on-site natural biophysical features:

Feature	Implication
Topography and drainage	
The site is generally flat, sloping slightly to the west. The area drains	
into the non-perennial river to the west.	
Vegetation	
Secondary vegetation, which is predominantly grasses with some	Site would most likely have been deemed suitable for the
shrubs and small ruderal weeds which is regularly mowed.	proposed activity.
Indigenous Flora	
No Species of Special Concern noted to be present	Permits for removal of protected flora and fauna would unlikely to have been required
Forest	
None	N/A
Indigenous and protected trees	
None	N/A
Fauna	
The grassy vegetation on the site may provide transient habitat for a	None of concern were likely to have been affected
wide range of small mammals, birds, reptiles and amphibians but is	significantly. Any fauna on the site would most likely have
highly unlikely.	migrate to surrounding areas during construction.
Alien Invasive Species	
None	N/A
Drainage Lines and Rivers	
Non-perennial river situated approximately 100 m to the west of the	Some local clearing may have taken place, which cannot
site.	be confirmed, but impact would have been negligible at a regional level.
Wetlands	•
Man-made dam is located to the east of the site, no natural wetlands	Artificial wetland (dam) may have been constructed and/or
present. This may act as habitat for various water fowl.	modified.

2.3 Ecological Processes

With reference to the above summary:

- 1. The site was most likely situated within open pastures and possible some existing buildings that were repurposed.
- 2. The site was historically used as agricultural pastures and therefore degraded in nature. The original vegetation was historically *Kouga Grassy Sandstone Fynbos*, usually with rich elements of fynbos species, however these were most likely absent due to pastures and grazing.
- 3. The site was **not** located near any significant rivers or wetlands.
- 4. The site was **not** located within areas identified as Critical Biodiversity Area.
- 5. The vegetation on site was most likely a mosaic of common grasses, shrubs, ruderal weeds.

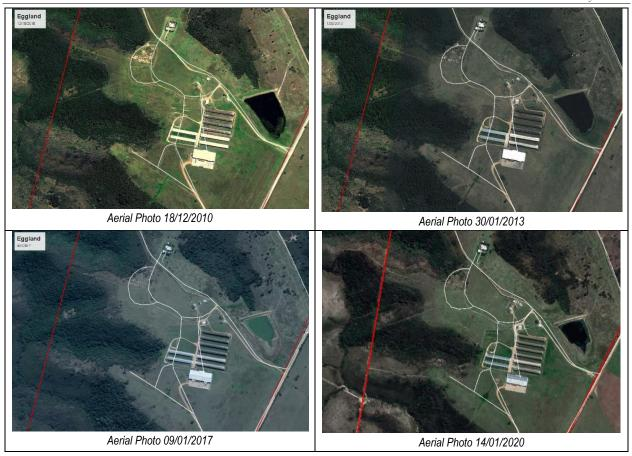
2.4 On-site Vegetation, Flora and Mapped Sensitivity

2.4.1 Pre-existing development

The earliest available aerial photography of the site is dated 2010 and already indicates that the phases 1 – 3 had been completed (refer to aerial photo table below). It is thus not possible to conclusively verify the earlier history of the site, but it would be realistic to conservatively assume that the pre-construction vegetation was pastures with some secondary indigenous elements (i.e. like the current situation in surrounding undeveloped pastures). These pre-existing pastures would most likely have been developed as the chicken houses. It would not be possible to confirm with certainty that this vegetation was 'indigenous' or not in terms of the definition of indigenous vegetation, as per NEMA, 1998 ('vegetation consisting of indigenous plant species occurring naturally in an area, regardless of the level of alien infestation and where the topsoil has not been lawfully disturbed during the preceding ten years'), as aerial photography is not available for the 10 year time period before the chicken houses were constructed. Due to lack of historical predevelopment aerial photography, it thus cannot be confirmed with 100 % certainty if the site, before pastures were cleared, was vegetated with grassy fynbos or thicket elements, but since thicket tends to be restricted to the drainage lines (predominantly to the west of the site), it can be postulated with some certainty that the affected area was most likely historically a grassy fynbos community. From experience with similar situations, and based on the current condition of the vegetation it can however be postulated that it is likely that the pre-development vegetation was comprised of pasture grass species, which were most likely of an indigenous variety.



Figure 6: Mapped Vegetation and Sensitivity.



2.4.2 Species of Special Concern

Based on a desktop Assessment of existing online databases as well as field verification, the potential list of flora species that may have occured near or within the site, is limited. No intact or semi-intact patches of fynbos were noted to be present within the site, which was most likely the historical situation.

Red Data Book, Rare, Endangered, Protected Species

- Within Kouga Grassy Sandstone Fynbos, there are some protected species which characteristically exist in the
 vegetation unit, however after a site investigation, no PNCO species were noted to be present within the affected
 area.
- No plant species listed as Critically Endangered, Endangered or Near Threatened in the National Red List for South African Plants were recorded at the study site.
- No flora species listed under Threatened and Protected Species (T.o.P.S.) were noted to be present during the site assessment.

Table 2 provides a detailed list of species protected in term of the P.N.C.O. and NFA, for which permits may have been required if they were present. No protected trees were likely to have been present. The likelihood of any Critically Endangered or Endangered species being present is Very Low. The species that may have been present (if any) were most likely commonly occurring species with a wide distribution range.

Table 1: Flora Species of Special Concern known to occur in the vicinity of the site

Botanical Name	Family	Status**	Pres	Comment
Agathosma mucronulata	RUTACEAE	PNCO	No	Low Shrubs
Agathosma pilifera	RUTACEAE	PNCO	No	Low Shrubs
Agathosma puberula	RUTACEAE	PNCO	No	Low Shrubs
Agathosma spinosa	RUTACEAE	PNCO	No	Low Shrubs
Aloe ferox	ASPHODELACEAE	PNCO	No	Succulent Tree

Botanical Name	Family	Status**	Pres	Comment
Anthochortus crinalis	RESTIONACEAE	PNCO	No	Graminoids
Bobartia orientalis subsp. orientalis	IRIDACEAE	PNCO	No	Geophytic Herbs
Cannomois scirpoides	RESTIONACEAE	PNCO	No	Graminoids
Cannomois virgata	RESTIONACEAE	PNCO	No	Graminoids
Clutia alaternoides	EUPHORBIACEAE	PNCO	No	Low Shrubs
Clutia polifolia	EUPHORBIACEAE	PNCO	No	Low Shrubs
Cyrtanthus flammosus	AMARYLLIDACEAE	End, PNCO	No	Geophytic Herbs
Cyrtanthus labiatus	AMARYLLIDACEAE	End, PNCO	No	Geophytic Herbs
Cyrtanthus montanus	AMARYLLIDACEAE	End, PNCO	No	Geophytic Herbs
Diosma prama	RUTACEAE	PNCO	No	Low Shrubs
Diosma rourkei	RUTACEAE	PNCO	No	Low Shrubs
Erica demissa	ERICACEAE	PNCO	No	Low Shrubs
Erica pectinifolia	ERICACEAE	PNCO	No	Low Shrubs
Erica sparsa	ERICACEAE	PNCO	No	Low Shrubs
Erica thamnoides	ERICACEAE	PNCO	No	Low Shrubs
Euchaetis vallis-simiae	RUTACEAE	End, PNCO	No	Low Shrubs
Gasteria glauca	ASPHODELACEAE	End, PNCO	No	Succulent Herb
Geissorhiza roseoalba	IRIDACEAE	PNCO	No	Geophytic Herbs
Gladiolus uitenhagensis	IRIDACEAE	End, PNCO	No	Geophytic Herbs
Hypodiscus albo-aristatus	RESTIONACEAE	PNCO	No	Graminoids
Hypodiscus striatus	RESTIONACEAE	PNCO	No	Graminoids
Hypodiscus synchroolepis	RESTIONACEAE	PNCO	No	Graminoids
Ischyrolepis capensis	RESTIONACEAE	PNCO	No	Graminoids
Ischyrolepis gaudichaudiana	RESTIONACEAE	PNCO	No	Graminoids
Leucadendron salignum	PROTEACEAE	PNCO	No	Low Shrubs
Leucospermum cuneiforme	PROTEACEAE	PNCO	No	Low Shrubs
Mastersiella purpurea	RESTIONACEAE	PNCO	No	Graminoids
Protea foliosa	PROTEACEAE	PNCO	No	Low Shrubs
Protea nitida	PROTEACEAE	PNCO	No	Small Tree
Restio triticeus	RESTIONACEAE	PNCO	No	Graminoids
Restio vallis-simius	RESTIONACEAE	End, PNCO	No	Graminoid
Rhodocoma fruticosa	RESTIONACEAE	PNCO	No	Graminoids
Thamnochortus fruticosus	RESTIONACEAE	PNCO	No	Graminoids
Watsonia meriana	IRIDACEAE	PNCO	No	Geophytic Herbs

^{**}PNCO – Provincial Nature Conservation Ordinance (19 of 1974); NFA – National Forests Act, End - Endemic

Permits from the relevant authority (Department of Economic Development, Environmental Affairs and Tourism) are required for the removal, translocation or destruction of all plants listed as protected; and all faunal species, in terms of the Provincial Nature and Conservation Ordinance (No. 19 of 1974). It is not anticipated that s comprehensive flora search and rescue will be required at this stage during construction due to the lack of protected flora species. It is however recommended that the permits are obtained as a precautionary measure and that a qualified botanist oversee a rapid flora search and rescue in order to address any species that may be present but that were not visible during the various site assessments.

2.4.3 Alien Invasive species

No alien invasive species with NEMBA status occurred within the proposed site. Several black wattle trees were noted to be present in surrounding area.

2.5 Fauna

The site under assessment lies within an area that is comprised of secondary vegetation and is likely habitat for several transient faunal species including small mammals, reptiles and birds. Further the piles of rubble from illegal dumping may be home to reptiles.

It is not likely that the development would have had any significant impact on faunal species. Most of the mobile fauna would have vacated the area once activities commenced.

2.5.1 Permit Requirements

It is unlikely that permits, in terms of the Provincial Nature and Environment Conservation Ordinance (No. 19 of 1974) would have been required.

3 **Impact Assessment**

Assessment of the significance of the potential impacts 3.1

Criteria of assigning significance to potential impacts 3.1.1

•	The followin	ng m	ethodology is to be applied in the specialist studies for the assessment of potential impacts.
	Criteria		Explanation
	Nature impact	of	Review the type of effect that a proposed activity will have on the environment and should include "what will be affected and how?"
			Indicate whether the impact will be:
	Extent		(S) local and limited to the immediate area of development (the site);
			(L) limited to within 5 km of the development; or
			(R) whether the impact may be realized regionally, nationally or even internationally. Parison the lifetime of the impact as he is an experiment.
			Review the lifetime of the impact, as being:
			• (V) very short term (0 - 1 years),
	Duration		• (S) short term (1 - 5 years),
			• (M) medium (5 - 15 years),
			• (L) long term (>15 years but where the impacts will cease after the operation of the site), or
			• (P) permanent.
			Establish whether the impact is destructive or innocuous and should be described as either:
			(L) low (where no environmental functions and processes are affected)
	Intensity		• (M) medium (where the environment continues to function but in a modified manner) or
			• (H) high (where environmental functions and processes are altered such that they temporarily or permanently cease).
			Consider the likelihood of the impact occurring and should be described as:
			(I) improbable (low likelihood)
	Probability	,	• (P) probable (distinct possibility)
	1 TODUDINEY		(H) highly probable (most likely) or
			(D) definite (impact will occur regardless of prevention measures).
	Status of t impact	he	Description as to whether the impact will be positive (a benefit), negative (a cost), or neutral.
	Degree confidence	of	The degree of confidence in the predictions, based on the availability of information and specialist knowledge. This should be assessed as high, medium or low.
			(L) Low: Where the impact will not have an influence on the decision or require to be significantly accommodated in the project design
	Significand	ce	• (M) Medium: Where it could have an influence on the environment which will require modification of the project design or alternative mitigation;

Significance Rating 3.1.2

achievable.

	Duration								
		Permanent	Long term	Medium term	Short term	Very short term			
	High Intensity								
	National	High	High	High	High	Medium			
ent	Regional	High	High	High	High	Medium			
Extent	Local	High	High	Medium	Medium	Medium			
	Site specific	Medium	Medium	Medium	Medium	Medium			
			Mediur	n Intensity					
	National	High	High	High	Medium	Medium			
ent	Regional	High	High	High	Medium	Medium			
Extent	Local	Medium	Medium	Medium	Medium	Medium			
	Site specific	Medium	Medium	Medium	Medium	Low			
	Low Intensity								
	National	Medium	Medium	Medium	Medium	Medium			
ent	Regional	Medium	Medium	Medium	Medium	Medium			
Extent	Local	Medium	Medium	Medium	Medium	Low			
	Site specific	Medium	Medium	Medium	Low	Low			

(H) High: Where it could have a 'no-go' implication for the project unless mitigation or re-design is practically

Furthermore, the following must be considered:

- 1) Impacts should be described both before and after the proposed mitigation and management measures have been implemented.
- All impacts should be evaluated for both the construction, operation and decommissioning phases of the project, where relevant.
- 3) The impact evaluation should take into consideration the cumulative effects associated with this and other facilities which are either developed or in the process of being developed in the region, if relevant.
- 4) Management actions: Where negative impacts are identified, specialists must specify practical mitigation objectives (i.e. ways of avoiding or reducing negative impacts). Where no mitigation is feasible, this should be stated and the reasons given. Where positive impacts are identified, management actions to enhance the benefit must also be recommended.

3.2 Identification of impacts that may have occured

3.2.1 Possible impacts on biodiversity during construction and operations

Construction and operations can result in a range of negative impacts on terrestrial, marine and other aquatic ecosystems if not properly managed.

Table 2 describes impacts that may potentially occur in the site (as per DEDEAT guidelines) as well indicating the relevant EMP section. The predicted significance of these are summarised in

Table 2, where **SB** = <u>Significance BEFORE mitigation</u> and **SA** = <u>Significance AFTER mitigation</u>. No significant ancillary linear infrastructure, such as roads, conveyors, power lines, pipelines and railways, which can impact on biodiversity and ecosystem services are expected other than minor access roads.

3.2.2 <u>Summary of actions, activities, or processes that have sufficiently significant impacts to require mitigation</u> The main impacts as a result of the proposed activity include the following:

- 1. <u>Permanent or temporary loss of vegetation cover as a result of site clearing.</u> Site clearing before construction may have resulted in the blanket clearing of vegetation within the affected footprint only.
- 2. <u>Loss of species of special concern during pre-construction site clearing activities.</u> Few species of special concern were likely to have been present within the affected area.
- 3. <u>Susceptibility of some areas to erosion as a result of construction related disturbances.</u> Removal of vegetation cover and soil disturbance may have resulted in some areas being temporarily susceptible to soil erosion.
- 4. <u>Disturbances to ecological processes</u>. Activity may have resulted in limited disturbances to surrounding ecological processes.
- 5. Loss of Faunal Habitat: Activity may have resulted in the limited loss of habitat for faunal species.
- 6. <u>Loss of faunal SSC due to construction activities:</u> Activities associated with bush clearing and site subsequent preparation, killing of perceived dangerous fauna, may have led to increased mortalities among faunal species.

3.2.3 Potential cumulative impacts

No cumulative impacts are expected to have resulted due to the development of the site, due to the limited disturbance area within an already modified landscape.

Table 2: Summary indicating significance of potential impacts (SB = Significance BEFORE Mitigation; SA = Significance AFTER Mitigation)

Impact	Comment	Extent	Duration	Intensity	Probability	SB
Indigenous vegetation cover loss	The permanent or temporary loss of vegetation cover as a result of site clearing is likely to be high during construction, however the species currently present are common grasses and invasive alien species.	Site	Long	Moderate	Definite	Low
Loss of flora species of special concern	Loss of species of special concern during pre-construction site clearing activities	Site	Long	Low	Definite	Low
Loss of faunal habitat	Activity will result in the loss of habitat for faunal species	Site	Long	Moderate	Definite	Low
Loss of faunal species	Activities associated with bush clearing and ploughing, killing of perceived dangerous fauna, may lead to increased mortalities among faunal species	Site	Long	Low	Unlikely	Low
Erosion	Due to the flat nature of the site the risk of erosion resulting from loss of vegetation cover is minimal.	Site	Short	Low	Unlikely	Low
Disturbances to ecological processes	Disturbances to ecological processes	Site	Short	Low	Probable	Low
OVERALL						Low

4 Conclusions

The following conclusions can be made:"

- 1. The site is relatively flat and is suitable for the proposed development concept.
- 2. No noteworthy or conservation worthy vegetation or species are present within the site, or may have been present, which can be regarded as being transformed as a result of pre-chicken farm agricultural activities.
- Vegetation on site is a mixture of secondary grasses and ruderal weeds which is mowed regularly. Historically it
 may have been used for livestock grazing (more than 10 years previously). The original transformation of thew
 land from natural to agricultural use most likely took place a long time before any chicken houses were
 constructed.
- 4. The national vegetation unit is not represented in the species present (or most likely were present) as a result of grazing and mowing over many years.
- 5. The vegetation unit threat status is Least concern and no designated Critical Biodiversity Areas or Ecological Process Areas were affected.
- 6. The site falls just within 5 km of The Loerie Nature Reserve, however due to the transformed nature of the site, development would have had no significant consequences to the nature reserve or ecological processes.
- 7. It appears that some thornveld/thicket/fynbos surrounding the drainage line to the west of the facility may have been cleared but it would have been limited in extent. This vegetation should be allowed to regenerate, allowing an adequate buffer for fire management (~10 meters). Furthermore, some weed management would be recommended in this area.
- 8. The current vegetation on site is secondary (pastures) with some secondary colonisation of common grassy species and weeds from surrounding areas. The situation when the facility was constructed would most likely have been similar and it can be concluded that any significant ecological impacts to the area took place in a time before any chicken egg laying facilities and pack house were constructed.

In conclusion, based on this ecological assessment of the site and bearing in mind the historical context, where the site was most likely historically heavily utilised for grazing and pastures, the unauthorised expansion was unlikely to have had any significant direct ecological impacts to the terrestrial environment

.

5 References

- 1. Acocks, J. P. H. 1988. Veld Types of South Africa. Memoirs of the Botanical Survey of South Africa, No 57. Botanical Research Institute, Department of Agriculture and Water Supply, South Africa.
- 2. Batten, H., and Bokelmann, H. 2001. Eastern Cape: South African Wild Flower Guide 11. The Botanical Society of South Africa. pp 306.
- 3. Berliner D. & Desmet P. 2007. Eastern Cape Biodiversity Conservation Plan: Technical Report. Department of Water Affairs and Forestry Project No 2005-012, Pretoria. 1 August 2007
- 4. Bourquin, O. 1987. The recent geographical range extension of Hemidactylus mabouia mabouia. Lammergeyer 38: 12-14.
- 5. Branch, W. R. and H. Braack, 1987. The reptiles and amphibians of the Addo Elephant National Park. Koedoe 30: 61 112.
- 6. Branch, W.R. (ed.) 1988. South African Red Data Book Reptiles and Amphibians. South African National Science Programme Report 151: i-iv, 242p.
- 7. Branch, W.R., 1998a. Field Guide to the Snakes and other Reptiles of Southern Africa. Rev ed. Struiks Publ., Cape Town, 399 pp, num. maps, 112 col. pls.
- 8. Bromilow, C. 2001. Problem Plants of South Africa. A Guide to the Identification and Control of More than 300 Invasive Plants and Other Weeds. Briza Publications. pp 258
- 9. Bruton, M. N., and Gess, F. W. 1988. Towards and Environmental Plan for the Eastern Cape. Conference proceedings from Rhodes University. Grocott and Sherry, Grahamstown.
- De Villiers C.C., Driver A., Clark B., Euston-Brown D.I.W., Day E.G., Job N., Helme N.A., Holmes P.M., Brownlie S. and Rebelo A.B. 2005. Fynbos Forum Ecosystem Guidelines for Environmental Assessment in the Western Cape. Fynbos Forum and Botanical Society of South Africa, Kirstenbosch, 94p.
- Friedmann, Y. and Daly, B. (eds.) 2004. Red Data Book of the Mammals of South Africa: A Conservation Assessment. CBSG Southern Africa, Conservation Breeding Specialist Group (SSG/IUCN), Endangered Wildlife Trust, South Africa. 722p.
- 12. Fuggle, R. F. and Rabie, M. A. 2003. Environmental Management in South Africa. Juta & Co, Johannesburg.
- 13. Gledhill, E. 1981. Veldblomme van Oos-Kaapland. The Department of Nature and Environmental Conservation of the Cape Province Administration. Galvin and Sales, Cape Town.
- 14. Golding, J. (Ed.) 2002. Southern African Plant Red Data Lists. Southern African Botanical Diversity Network Report No 14.
- 15. Henderson, L. 2001. Alien Weeds and Invasive Plants. Plant Protection Research Institute Handbook No 12. Agricultural Research Council. pp 300.
- 16. Henning, G.A., Terblanche, R.F. and Ball, J.B (eds) 2009. South African Red Data Book: Butterflies. SANBI Biodiversity Series 13. South African National Biodiversity Institute, Pretoria.
- 17. Hilton-Taylor, C. 1996. Red Data List of Southern African Plants. National Botanical Institute...
- 18. Köpke, D. 1988. The Climate of the Eastern Cape. In: Bruton, M. N., and Gess, F. W. (Eds). Towards and Environmental Plan for the Eastern Cape. Conference proceedings from Rhodes University. Grocott and Sherry, Grahamstown.
- 19. Low, A. B., and Rebelo, A. 1988. Vegetation of South Africa, Lesotho and Swaziland. A Companion to the Vegetation Map of South Africa, Lesotho and Swaziland. Department of Environmental Affairs and Tourism,
- Minter, L.R., Burger, M., Harrison, J.A., Braack, H.H., Bishop, P.J & Kloepfer, D. (eds.) 2004. Atlas and Red Data Book of the Frogs of South Africa, Lesotho and Swaziland, SI/MAB Series 9. Smithsonian Institute, Washington D.C., 360p.
- Pienaar, K. 2000. The South African What Flower is That? Struik Publishers (Pty) Ltd. Cape Town.
- Pierce, S. M. 2003. The STEP Handbook. Integrating the natural environment into land use decisions at the municipal level: towards sustainable development. Terrestrial Ecological Research Unit Report No 47. University of Port Elizabeth, South Africa.

- 23. Pierce SM and Mader AD. 2006. The STEP Handbook. Integrating the natural environment into land use decisions at the municipal level: towards sustainable development. Centre for African Conservation Ecology (ACE). Report Number 47 (Second Edition). Nelson Mandela Metropolitan University, South Africa.
- 24. Rouget, M., Reyers, B., Jonas, Z., Desmet, P., Driver, A., Maze, K., Egoh, B. & Cowling, R.M. 2004. South African National Spatial Biodiversity Assessment 2004: Technical Report. Volume 1: Terrestrial Component. Pretoria: South African National Biodiversity Institute. Skead, C.J. 2007. Historical incidence of the larger land mammals in the broader Eastern Cape. 2nd ed. (eds. Boshoff, A.F., Kerley, G.I.H. and Lloyd, P.H.), Port Elizabeth, Centre for African Conservation Ecology, Nelson Mandela Metropolitan University, 570 p.
- Soil Classification Working Group (SCWG), 1991. Soil Classification, A Taxonomic System for South Africa. Memoirs on the Agricultural Natural Resources of South Africa, No 15. Department of Agricultural Development, Pretoria.
- 26. Stirton, C. H. 1987. Plant Invaders: Beautiful, but Dangerous. The Department of Nature and Environmental Conservation of the Cape Province Administration. Galvin and Sales, Cape Town.
- 27. Vlok, J, H, J., Euston-Brown, D.I.W. 2002. The patterns within, and the ecological processes that sustain, the subtropical thicket vegetation in the planning domain for the Subtropical Thicket Ecosystem Planning (STEP) project. TERU Report 40. University of Port Elizabeth.
- 28. Weather Bureau. 1988. Climate of South Africa Climate statistics up to 1984 (WB40). Government Printer, Pretoria.

S Appendix A: Site Photographic Record





Figure 1 Figure 2





Figure 3 Figure 4





Figure 5 Figure 6



Figure 7: Affected site



Figure 8: Affected site





Figure 9: Affected site

Figure 10: Affected site





Figure 11: Affected site

Figure 12: Affected site



Engineering Advice and Services

Figure 13: Surrounding area

Figure 14: Surrounding area



Figure 15: Surrounding area



Figure 16: Surrounding area



Figure 17: Surrounding area

Figure 18: Surrounding area



Epimenius views and Sinbar.

Figure 19: Surrounding area







Figure 21: Surrounding area

Figure 22: Surrounding area





Figure 23: Surrounding area

Figure 24: Surrounding area

Appendix C: Flora and Fauna species

Botanical Name	Family Name	Status**	Present	Growth Form
FLORA				
Agathosma mucronulata	RUTACEAE	PNCO		Low Shrubs
Agathosma pilifera	RUTACEAE	PNCO		Low Shrubs
Agathosma puberula	RUTACEAE	PNCO		Low Shrubs
Agathosma spinosa	RUTACEAE	PNCO		Low Shrubs
Alepidea capensis	APIACEAE			Herbs
Aloe ferox	ASPHODELACEAE	PNCO		Succulent Tree
Annesorhiza thunbergii	APIACEAE	End		Herbs
Anthochortus crinalis	RESTIONACEAE	PNCO		Graminoids
Argyrolobium parviflorum	FABACEAE	End		Low Shrubs
Argyrolobium trifoliatum	FABACEAE	End		Low Shrubs
Aspalathus fourcadei	FABACEAE			Low Shrubs
Aspalathus kougaensis	FABACEAE			Tall Shrubs
Aspalathus nivea	FABACEAE			Tall Shrubs
Aster laevigatus	ASTERACEAE	End		Herbs
Bobartia orientalis subsp. orientalis	IRIDACEAE	PNCO		Geophytic Herbs
Brachiaria serrata	POACEAE			Graminoids
Cannomois scirpoides	RESTIONACEAE	PNCO		Graminoids
Cannomois virgata	RESTIONACEAE	PNCO		Graminoids
Centella didymocarpa	APIACEAE	End		Herbs
Centella virgata	APIACEAE			Herbs
Cliffortia drepanoides	ROSACEAE			Low Shrubs
Clutia alaternoides	EUPHORBIACEAE	PNCO		Low Shrubs
Clutia polifolia	EUPHORBIACEAE	PNCO		Low Shrubs
Cullumia cirsioides	ASTERACEAE	End		Low Shrubs
Cymbopogon marginatus	POACEAE			Graminoids
Cyrtanthus flammosus	AMARYLLIDACEAE	End, PNCO		Geophytic Herbs
Cyrtanthus labiatus	AMARYLLIDACEAE	End, PNCO		Geophytic Herbs
Cyrtanthus montanus	AMARYLLIDACEAE	End, PNCO		Geophytic Herbs
Digitaria eriantha	POACEAE			Graminoids
Diheteropogon filifolius	POACEAE			Graminoids
Diosma prama	RUTACEAE	PNCO		Low Shrubs
Diosma rourkei	RUTACEAE	PNCO		Low Shrubs
Disparago ericoides	ASTERACEAE			Low Shrubs
Dodonaea viscosa var. angustifolia	SAPINDACEAE			Tall Shrubs
Eragrostis curvula	POACEAE			Graminoids
Erica demissa	ERICACEAE	PNCO		Low Shrubs
Erica pectinifolia	ERICACEAE	PNCO		Low Shrubs
Erica sparsa	ERICACEAE	PNCO		Low Shrubs
Erica thamnoides	ERICACEAE	PNCO		Low Shrubs
Eriocephalus tenuipes	ASTERACEAE	End		Low Shrubs
Euchaetis vallis-simiae	RUTACEAE	End, PNCO		Low Shrubs
Euryops euryopoides	ASTERACEAE			Low Shrubs
Freylinia crispa	SCROPHULARIACEAE	End		Tall Shrub
Gasteria glauca	ASPHODELACEAE	End, PNCO		Succulent Herb
Gazania krebsiana subsp. krebsiana	ASTERACEAE			Herbs
Geissorhiza roseoalba	IRIDACEAE	PNCO		Geophytic Herbs
Gladiolus uitenhagensis	IRIDACEAE	End, PNCO		Geophytic Herbs
Helichrysum felinum	ASTERACEAE			Herbs
Helichrysum teretifolium	ASTERACEAE			Low Shrubs

Botanical Name	Family Name	Status**	Present	Growth Form
FLORA	·			
Heteropogon contortus	POACEAE			Graminoids
Hypodiscus albo-aristatus	RESTIONACEAE PNCO			Graminoids
Hypodiscus striatus	RESTIONACEAE	AE PNCO		Graminoids
Hypodiscus synchroolepis	RESTIONACEAE	PNCO		Graminoids
Ischyrolepis capensis	RESTIONACEAE	PNCO		Graminoids
Ischyrolepis gaudichaudiana	RESTIONACEAE	PNCO		Graminoids
Knowltonia capensis	RANUNCULACEAE			Herbs
Lampranthus lavisii	MESEMBRYANTHEMACEAE	End		Succulent Shrub
Leucadendron salignum	PROTEACEAE	PNCO		Low Shrubs
Leucospermum cuneiforme	PROTEACEAE	PNCO		Low Shrubs
Mastersiella purpurea	RESTIONACEAE	PNCO		Graminoids
Melinis repens subsp. repens	POACEAE			Graminoids
Merxmuellera papposa	POACEAE			Graminoids
Merxmuellera stricta	POACEAE			Graminoids
Otholobium carneum	FABACEAE			Low Shrubs
Passerina obtusifolia	THYMELAEACEAE			Low Shrubs
Passerina pendula	THYMELAEACEAE			Low Shrubs
Pentameris distichophylla	POACEAE			Graminoids
Pentaschistis eriostoma	POACEAE			Graminoids
Pentaschistis pallida	POACEAE			Graminoids
Peucedanum dregeanum	APIACEAE	End		Herbs
Phylica axillaris	RHAMNACEAE			Low Shrubs
Phylica lachneaeoides	RHAMNACEAE			Low Shrubs
Polygala myrtifolia	POLYGALACEAE			Low Shrubs
Protea foliosa	PROTEACEAE	PNCO		Low Shrubs
Protea nitida	PROTEACEAE	PNCO		Small Tree
Pteronia incana	ASTERACEAE			Low Shrubs
Restio triticeus	RESTIONACEAE	PNCO		Graminoids
Restio vallis-simius	RESTIONACEAE	End, PNCO		Graminoid
Rhodocoma fruticosa	RESTIONACEAE	PNCO		Graminoids
Stoebe plumosa	ASTERACEAE			Low Shrubs
Sutera cinerea	SCROPHULARIACEAE	End		Low Shrubs
Tephrosia capensis	FABACEAE			Low Shrubs
Tetraria capillacea	CYPERACEAE			Graminoids
Tetraria cuspidata	CYPERACEAE			Graminoids
Tetraria fourcadei	CYPERACEAE			Graminoids
Tetraria involucrata	CYPERACEAE			Graminoids
Thamnochortus fruticosus	RESTIONACEAE	PNCO		Graminoids
Themeda triandra	POACEAE			Graminoids
Trachypogon spicatus	POACEAE			Graminoids
Tristachya leucothrix	POACEAE			Graminoids
Watsonia meriana	IRIDACEAE	PNCO		Geophytic Herbs

Scientific Name	Family	Status	Common Name
FAUNA			
Mammals			
Philantomba monticola	Bovidae	Vulnerable (2016)	Blue Duiker
Tragelaphus scriptus	Bovidae	Least Concern	Bushbuck
Canis mesomelas	Canidae	Least Concern (2016)	Black-backed Jackal

Scientific Name	Family	Status	Common Name
FAUNA	,		
Papio ursinus	Cercopithecidae	Least Concern (2016)	Chacma Baboon
Amblysomus hottentotus	Chrysochloridae	Least Concern (2016)	Hottentot Golden Mole
Caracal caracal	Felidae	Least Concern (2016)	Caracal
Graphiurus (Graphiurus) murinus	Gliridae	Least Concern	Forest African Dormouse
Herpestes pulverulentus	Herpestidae	Least Concern (2016)	Cape Gray Mongoose
Aethomys namaquensis	Muridae	Least Concern	Namaqua Rock Mouse
Grammomys dolichurus	Muridae	Least Concern (2016)	Common Grammomys
Mastomys natalensis	Muridae	Least Concern (2016)	Natal Mastomys
Rattus rattus	Muridae	Least Concern	Roof Rat
Rhabdomys pumilio	Muridae	Least Concern (2016)	Xeric Four-striped Grass Rat
Orycteropus afer	Orycteropodidae	Least Concern (2016)	Aardvark
Reptiles			
Agama atra	Agamidae	Least Concern (SARCA 2014)	Southern Rock Agama
Bradypodion taeniabronchum	Chamaeleonidae	Endangered (SARCA 2014)	Elandsberg Dwarf Chameleon
Bradypodion ventrale	Chamaeleonidae	Least Concern (SARCA 2014)	Eastern Cape Dwarf Chameleon
Crotaphopeltis hotamboeia	Colubridae	Least Concern (SARCA 2014)	Red-lipped Snake
Dasypeltis scabra	Colubridae	Least Concern (SARCA 2014)	Rhombic Egg-eater
Dispholidus typus typus	Colubridae	Least Concern (SARCA 2014)	Boomslang
Chamaesaura anguina anguina	Cordylidae	Least Concern (SARCA 2014)	Cape Grass Lizard
Pseudocordylus microlepidotus	Cordylidae	Least Concern (SARCA 2014)	Cape Crag Lizard
microlepidotus Naja nivea	Floridos	Least Concern (SARCA 2014)	Cone Cohre
Pachydactylus maculatus	Elapidae Gekkonidae	Least Concern (SARCA 2014)	Cape Cobra Spotted Gecko
Tetradactylus seps	Gerrhosauridae	Least Concern (SARCA 2014)	Short-legged Seps
Tropidosaura gularis	Lacertidae	Least Concern (SARCA 2014)	Cape Mountain Lizard
Boaedon capensis	Lamprophiidae	Least Concern (SARCA 2014)	Brown House Snake
Duberria lutrix lutrix	Lamprophiidae	Least Concern (SARCA 2014)	South African Slug-eater
Homoroselaps lacteus	Lamprophiidae	Least Concern (SARCA 2014)	Spotted Harlequin Snake
Lycodonomorphus inornatus	Lamprophiidae	Least Concern (SARCA 2014)	Olive House Snake
Lycodonomorphus rufulus	Lamprophiidae	Least Concern (SARCA 2014)	Brown Water Snake
Lycophidion capense capense	Lamprophiidae	Least Concern (SARCA 2014)	Cape Wolf Snake
Psammophylax rhombeatus	Lamprophiidae	Least Concern (SARCA 2014)	Spotted Grass Snake
Pelomedusa subrufa	Pelomedusidae	Least Concern (SARCA 2014)	Central Marsh Terrapin
Acontias gracilicauda	Scincidae	Least Concern (SARCA 2014)	Thin-tailed Legless Skink
Acontias meleagris	Scincidae	Least Concern (SARCA 2014)	Cape Legless Skink
Acontias orientalis	Scincidae	Least Concern (SARCA 2014)	Eastern Legless Skink
Trachylepis capensis	Scincidae	Least Concern (SARCA 2014)	Cape Skink
Trachylepis homalocephala	Scincidae	Least Concern (SARCA 2014)	Red-sided Skink
Trachylepis varia sensu lato	Scincidae	Least Concern (SARCA 2014)	Common Variable Skink
Chersina angulata	Testudinidae	Least Concern (SARCA 2014)	Complex Angulate Tortoise
Homopus areolatus	Testudinidae	Least Concern (SARCA 2014)	Parrot-beaked Tortoise
Stigmochelys pardalis	Testudinidae	Least Concern (SARCA 2014)	Leopard Tortoise
		,	•
Varanus niloticus	Varanidae	Least Concern (SARCA 2014)	Water Monitor

Scientific Name	Family	Status	Common Name
FAUNA	,		
Bitis arietans arietans	Viperidae	Least Concern (SARCA 2014)	Puff Adder
Causus rhombeatus	Viperidae	Least Concern (SARCA 2014)	Rhombic Night Adder
Amphibians			<u> </u>
Breviceps adspersus	Brevicepitidae	Least Concern	Bushveld Rain Frog
Sclerophrys capensis	Bufonidae	Least Concern	Raucous Toad
Sclerophrys pardalis	Bufonidae	Least Concern	Eastern Leopard Toad
Heleophryne hewitti	Heleophrynidae	Critically Endangered	Hewitt's Ghost Frog
Hyperolius marmoratus	Hyperoliidae	Least Concern (IUCN ver 3.1, 2013)	Painted Reed Frog
Kassina senegalensis	Hyperoliidae	Least Concern	Bubbling Kassina
Semnodactylus wealii	Hyperoliidae	Least Concern	Rattling Frog
Xenopus laevis	Pipidae	Least Concern	Common Platanna
Amietia delalandii	Pyxicephalidae	Least Concern (2017)	Delalande's River Frog
Amietia fuscigula	Pyxicephalidae	Least Concern (2017)	Cape River Frog
Cacosternum boettgeri	Pyxicephalidae	Least Concern (2013)	Common Caco
Cacosternum nanum	Pyxicephalidae	Least Concern (2013)	Bronze Caco
Strongylopus fasciatus	Pyxicephalidae	Least Concern	Striped Stream Frog
Strongylopus grayii	Pyxicephalidae	Least Concern	Clicking Stream Frog
Invertebrates	·		
Scorpions		T.o.P.S.	
Baboon Spiders (All)		T.o.P.S.	
Butterflies			
None of concern			

^{**}PNCO – Provincial Nature Conservation Ordinance (19 of 1974); NFA – National Forests Act; End – EndemicT.o.P.S. Threatened or Protected Species.

7 Appendix D: Specialist CV, SACNASP Registration and Declaration

Name of firmEngineering Advice & Services (Pty) LtdName of staffJAMIE ROBERT CLAUDE POTE

ID Number 740515 5152 089

Profession Registered Ecological Scientist and Environmental Scientist

Years with firm 5 Years Nationality South African

Membership to Professional Societies The South African Council for Natural Scientific Professions (SACNASP): Pr. Sci.

Nat.: 115233

International Association for Impact Assessment South Africa

(IAIAsa Member Number 5045)South Africa (IAIAsa) Member Number 5045

KEY QUALIFICATIONS

Mr Jamie Pote has 15 years extensive professional experience in a wide range of Botanical and Ecological Specialist Assessments in South Africa (Eastern, Western & Northern Cape, Gauteng and Limpopo), Namibia, Mozambique, Democratic Republic of Congo, Republic of Congo and Ghana in the Infrastructure, Mining and Development Sectors. He also has experience in conducting Basic Assessment, Section 24 G, and Mining Permit (Borrow Pit) EMP applications, as well as developing GIS and other tools for Environmental related work.

He has broad ecological experience in a wide range of habitats and ecosystems in Southern, West and Central Africa and has been involved in all stages of project development from inception, through planning and environmental application and authorization (BAR and EMP) to implementation and compliance monitoring (ECO auditing) as an ecologist and as an Environmental Assessment Practitioner. Jamie has a well-deserved reputation for providing quality professional services. His strategy incorporates using proven methodologies with a highly responsive approach to sound environmental management, including developing adaptive methodologies and approaches with available technologies. He is highly capable of working within a team of qualified professionals or in an individual capacity.

EDUCATION

BSc Rhodes University (Botany and Environmental Science) 2001
BSc (Hons) Rhodes University (Botany) 2002

EMPLOYMENT RECORD

2003 – 2014 Self Employed Consultant Specialist Environmental Consultant (Ecology)

2014 (Aug) – present Engineering Advice & Services Environmental Unit Manager

LANGUAGES

SpeakReadWriteEnglishExcellentExcellentExcellentAfrikaansGoodExcellentExcellent

PROJECT EXPERIENCE

BASIC ASSESSMENT APPLICATION PROJECTS (DEDEAT)

Basic Assessment Application for Citrus expansion on farm 960, Patensie (AIN du Preez Boerdery)
 Basic Assessment Application for Citrus expansion on Hitgeheim Farm, Sunland, Eastern Cape
 Basic Assessment Application for Hankey Housing, Kouga District Municipality
 2015

•	Basic Assessment Application for Erf 14 Kabega, NMBM	2017
•	Basic Assessment Application for Hankey Housing, Kouga District Municipality	2017
•	Basic Assessment Application for Fairwest Rental Housing, Nelson Mandela Bay	2017
•	Basic Assessment Application for South-End Precinct Mixed Use Development, Nelson Mandela Ba	y 2018
•	Basic Assessment Application for Nelson Mandela University Access Road, NMB	2019
•	Basic Assessment Application for Erf 599 Walmer Mixed Use Development, Nelson Mandela Bay	2019
•	Basic Assessment Application for Cookhouse Bridge rehabilitation	2019
•	Basic Assessment Application for Parsonsvlei Erf 984 & 1134 Parsonsvlei	2019
MINING	PERMIT/ENVIRONMENTAL MANAGEMENT PROGRAMME APPLICATIONS (DMR)	
	Mining BAR/EMP's for Chris Hani DM Borrow Pits - MR00716 (DRPW)	2014
•	Mining BAR/EMP's for Chris Hani DM Borrow Pits - DR02581 (DRPW)	2014
•	Mining BAR/EMP's for Chris Hani DM Borrow Pits - DR08041, DR08247, DR08248 & DR08504 (DR	RPW)
		2014
•	Mining BAR/EMP's for Chris Hani DM Borrow Pits - DR08599, DR08601 & DR08570 (DRPW)	2014
•	Mining BAR/EMP's for Chris Hani DM Borrow Pits - DR08235, DR08551 & DR08038 (DRPW)	2014
•	Mining BAR/EMP's for Alfred Nzo DM Borrow Pits - DR08092, DR08093 & DR08649 (DRPW)	2014
•	Mining BAR/EMP's for Alfred Nzo DM Borrow Pits - DR08090, DR08412, DR08425, DR08129, DR0	8109,
	DR08106, DR08104 & DR08099 – Matatiele (DRPW)	
•	Mining BAR/EMP's for Chris Hani DM Borrow Pits - MR00716 (Tarkastad) (DRPW)	2015
•	Mining BAR/EMP's for Chris Hani DM Borrow Pits – Intsika Yethu and Emalahleni (DRPW)	2015
•	Mining BAR/EMP's for Joe Gqabi DM Borrow Pits – Senqu (DRPW)	2015
•	Mining BAR/EMP's for Makana/Ndlambe LM Borrow Pits – Sarah Baartman (DRPW)	2015
•	Mining BAR/EMP's for Amahlathi LM Borrow Pits – Amatole (DRPW)	2015
•	Mining BAR/EMP's for Mbashe/Mqume LM Borrow Pits – Amatole (DRPW)	2015
•	Mining BAR/EMP's for Sundays River Valley LM Borrow Pits – Sarah Baartman (DRPW)	2015
•	Mining BAR/EMP's for Kouga LM Borrow Pits – Sarah Baartman (DRPW)	2015
•	Mining BAR/EMP's for Nkonkobe LM Borrow Pits – (SANRAL)	2016
•	Mining BAR/EMP's for Mbhashe LM Borrow Pits – (SANRAL)	2016
•	Mining BAR/EMP's for Mbizana LM Borrow Pits – (SANRAL)	2016
•	Mining BAR/EMP's for Senqu LM Borrow Pits – (SANRAL)	2016
•	Mining BAR/EMP's for Elundini LM Borrow Pits – (SANRAL)	2016
•	Mining BAR/EMP's for Emalahleni LM Borrow Pits – (SANRAL)	2016
•	Mining BAR/EMP's for Emalahleni LM Borrow Pits – (DRPW)	2016
•	Mining BAR/EMP's for Ikwezi/Baviaans LM Borrow Pits – (DRPW)	2016
•	Mining BAR/EMP's for Ingquza Hill LM Borrow Pits – (SANRAL)	2017
•	Mining BAR/EMP's for Baviaans LM Borrow Pits – (DRPW)	2017
•	Mining BAR/EMP's for Senqu LM Borrow Pits – (DRPW)	2017
•	Mining BAR/EMP's for Kouga/Koukamma LM Borrow Pits – (DRPW)	2017
•	Mining BAR/EMP's for Inkwanca (Enoch Mgijima) LM Borrow Pits – (DRPW)	2017
•	Mining BAR/EMP's for Kouga/Koukamma LM Borrow Pits – (DRPW)	2017
•	Mining BAR/EMP's for Sakhisizwe/Engcobo LM Borrow Pits – (DRPW)	2017
•	Mining BAR/EMP's for Raymond Mahlaba LM Borrow Pits – (DRPW)	2017
•	Mining BAR/EMP's for Camdeboo LM Borrow Pits – (DRPW)	2017
•	Mining BAR/EMP's for Elundini LM Borrow Pits – (DRPW)	2017
•	Mining BAR/EMP's for Emalahleni/Intsika Yethu LM Borrow Pits – (DRPW)	2017
•	Mining BAR/EMP's for 24 Borrow Pits in 6 districts within the Eastern Cape— (SANRAL)	2018
•	Mining BAR/EMP's for Blue Crane Route LM Borrow Pits – (DoT)	2019

SECTION 24G APPLICATIONS

•	12 000 ML	Dam constructed	on farm 960, Patens	sie (MGM Tru	st)			2015
-	Illegal clea	aring of 20 Ha of la	nds on Hitgeheim Fa	arm, Sunland,	, Eastern Ca	ре		2015
ENVIRO	NMENTAL	MANAGEMENT, PROJECTS	ENVIRONMENTAL	CONTROL	OFFICER,	AUDITING	AND	MONITORING
		771002070						
•			ermit application for			3		2006
•			or Seaview Garden E					2010
•			f Estate EMP in BCN		•			2009
•			urfacing in NMB (mu	-	,			2011
•			rm wind monitoring r		on in Easter	n Cape		2010
•			eaview Garden Estat	e in NMB				2012
•		ECO for Utopia Es						2013
•		Riversbend Citrus F						2014
•			d resurfacing - DR08		19, DR08092	2, DR08418,	DR084	
			3073 in Eastern Cap					2014
•			Flood Damage Road	•				2014
•			laintenance projects		. ,			2015
•			laintenance projects					2015
•			laintenance projects		=			2015
•			laintenance projects			• •		
•		•	st for the special mai	ntenance of n	ational rout	e R61 Sectio	n 2 troi	
	` ,	to N10 (km 85.0) (,	(NODLO)		- :		2016
•			er (ECO): Construction			Elizabeth Ha	arbour	2016
•			d Maintenance proje					2016
-			d Maintenance proje					2016
-			d Maintenance proje					2016
-			d Maintenance proje	•				2016
-			d Maintenance proje			אבוו ב:גב		2016
•			nagement for closure					2016
•		•	Farm 960, Patensie	•	•	•		2017
•		•	Hitgeheim Farm (Fa	, .	-	•	art Kai	2017
•		nprovement of hat Jurray & Roberts	onal route R67 secti	on 3 hom wi	iilliesea (Kiii	0.00) to Swa	ait Nei	2017
•	,	•	d Maintenance proje	ote in Mhizan	a I M			2017
- •			laintenance projects			1		2017
- -			laintenance projects	•				2018
- •			laintenance projects		· • •	IIIIa) Livi		2010
-			laintenance projects					2019
-			laintenance projects	=		l		2019
-			laintenance projects	•				2019
-			laintenance projects		•	_1V1		2019
-			laintenance projects			hu I M		2019
-			west Village Housing		ii, ii itoina TG			2019
•		Construction of Utop	•	, , , ojoot				2019
			U West End Student	Residences	Phases 1 &	3		2019
						-		_010

FLORA AND FAUNA RELOCATION PLANS, PERMITS AND IMPLEMENTATION

Ecological Assessment for R61 road widening in Eastern Cape

Ecological Assessment for CDC IDZ Mn Terminal, conveyor and railway line

•	Flora Relocation for Disco Poultry Farm in NMB	2010
•	Flora Relocation for Mainstream Windfarm in Eastern Cape	2010
•	Flora Search and Rescue Plan for Red Cap Wind Farm in Eastern Cape	2012
•	Flora and Fauna Search and Rescue for Mainstream Windfarm in Eastern Cape	2013
•	Flora Search and Rescue for Steytlerville Bulk Water Supply in Eastern Cape (Phase 1, 2 & 3)	2013
•	Flora and Fauna Search and Rescue for OTGC Tank Farm, Coega IDZ in NMB	2013
•	Flora and Fauna Search and Rescue for Jeffreys Bay School in Eastern Cape	2013
•	Flora and Fauna Search and Rescue for Riversbend Citrus Farm in NMB	2014
•	Flora Search and Rescue for Steytlerville Bulk Water Supply & WTW in Eastern Cape (Phase 4)	2015
•	Flora Search and Rescue for Steytlerville Bulk Water Supply in Eastern Cape (Phase 5)	2016
•	Flora Search and Rescue for Citrus expansion on Farm 960, Patensie (AIN du Preez Boerdery)	2016
•	Flora Search and Rescue for Citrus expansion on Hitgeheim Farm (Farm 960), Sunland, Eastern Cap	e 2017
•	Flora Search and Rescue for Citrus expansion on Boschkraal Citrus Farm, Sunland, Eastern Cape	2018
•	Flora Search and Rescue for Wanhoop pipeline, Willowmore, Eastern Cape	2018
•	Flora Search and Rescue for Wilgekloof pipeline, Willowmore, Eastern Cape	2019
ΕN	IVIRONMENTAL SCREENING PROJECTS	
	Terrestrial Vegetation Risk Assessment for proposed Skietnek Citrus Farm development (Kirkwood) Preliminary Environmental Risk Assessment: NSRI Slipway Port Elizabeth Environmental Screening Report for Proposed Development of a Dwelling on Erf 899, Theescombe Environmental Screening Report for Proposed Development on Erf 559, Walmer, Port Elizabeth Environmental Screening Report for Proposed Housing Scheme Development of Erf 8709, Wells Estate Environmental Screening Report for Development of Portion 10 of Little Chelsea No 87, NMB Environmental Screening Report for Proposed Fairwest Social Housing project, Fairview, NMB Environmental Screening Report for Development of Little Chelsea No 25, NMB Environmental Screening Report for Proposed Housing Development of Erf 8700, Kabega Park, NMB Environmental Screening Report for Proposed Housing Development of Erf 14, Kabega Park, NMB Environmental Screening Report for Proposed Khayalethu School, Buffalo City Environmental Screening Report for Proposed Life Hospital parking expansion, NMB Environmental Screening Report for Erf 984 & 1134 development, Parsonsvlei, NMB	2015 2015 2015 2015 2015 2016 2016 2017 2017 2018 2019
RC	OAD AND RAILWAY INFRASTRUCTURE PROJECTS	
•	Ecological Assessment for Road Layout for Whiskey Creek- Kenton in Eastern Cape	2006
•	Botanical Assessment for Mn Conveyor Screening Report in NMB	2008
•	Botanical Basic Assessment for Bholani Village Rd, Port St Johns in Eastern Cape	2009
•	Botanical Report, EMP and Rehab Plan for Coega-Colchester N2 Upgrade in NMB	2009
•	Botanical Assessment for Chelsea RD - Walker Drive Ext. in NMB	2010
•	Botanical Assessment for Motherwell - Blue Water Bay Road in NMB	2010
•	Ecological Assessment for Port St John Road in Eastern Cape	2010
•	Ecological Assessment Review for Penhoek Road widening in Eastern Cape	2012

2012

2013

MINING PROJECTS

:	Biophysical Assessment for Humansdorp Quarry in Eastern Cape Botanical Assessment, Rehab Plan & Maps for Quarry-Cathcart & Somerset East in Eastern Cape Botanical Assessment, Rehab Plan & Maps for Quarry - Despatch Quarry in NMB GIS Mapping & Botanical Assessment and Rehab Plan for Quarry - JBay Crushers in Eastern Cape	2006 2006 2006 2006
•	Botanical Assessment, EMP and Rehabilitation Plan for Polokwane Silicon Smelter in Limpopo	2006
•	Application for Mining Permit for Bruce Howarth Quarry in Eastern Cape	2006
•	Botanical Assessment for Scoping Report and Detailed Botanical Assessment and Rehab Plan for Elith Coal Mine in Eastern Cape	2007
	Botanical Assessment, Rehab Plan & Maps for Borrow Pit - Oyster Bay in Eastern Cape	2007
•	Botanical Assessment, Rehab Plan & Maps for Borrow Pit - Bathurst/GHT in Eastern Cape	2007
•	Botanical Assessment, Rehab Plan & Maps for Borrow Pit – Jeffreys Bay in Eastern Cape	2007
•	Botanical Assessment, Rehab Plan & Maps for Borrow Pit - Storms river/Kareedouw in Eastern Cape	2007
•	Botanical Assessment for Zwartenbosch Quarry in Eastern Cape	2008
•	Botanical description & map production for Quarry - Rudman Quarry in Eastern Cape	2008
•	Botanical Basic Assessment, Rehab Plan & Maps for Borrow Pit - Rocklands/Patensie in Eastern Cape	2008
•	Botanical Assessment & Maps for Sandman Sand Gravel Mine in Eastern Cape	2008
•	Botanical Assessment & GIS maps for Shamwari Borrow Pit in Eastern Cape	2008
•	Detailed Botanical Assessment, EMP and Rehab Plan for Kalakundi Copper/Cobalt Mine in Democratic	
	Republic of Congo	2008
•	Botanical Assessment, Rehab Plan & Maps for Borrow Pit Humansdorp/Oyster Bay in Eastern Cape	2008
•	Botanical Assessment, Rehab Plan & Maps for AWRM - Cala in Eastern Cape	2008
•	Botanical Assessment, Rehab Plan & Maps for AWRM - Camdeboo in Eastern Cape	2008
•	Botanical Assessment, Rehab Plan & Maps for AWRM - Somerset East in Eastern Cape	2008
•	Botanical Assessment, Rehab Plan & Maps for AWRM - Nkonkobe in Eastern Cape	2008
•	Botanical Assessment, Rehab Plan & Maps for AWRM - Ndlambe in Eastern Cape	2008
•	Botanical Assessment, Rehab Plan & Maps for AWRM - Blue Crane Route in Eastern Cape	2008
•	Botanical Assessment, EMP and Rehabilitation Plan for AWRM - Cathcart in Eastern Cape	2008
•	Botanical Assessment, GIS maps and Rehab Plan for Mthatha Prospecting in Eastern Cape	2008
•	Regional Botanical Map for mining prospecting permit for Welkom Regional mapping in	2008
•	Ecological Assessment and Mining and Rehabilitation Plan for Baghana Mining in Ghana	2010
•	Ecological Assessment for Bochum Borrow Pits in Limpopo	2013
•	Ecological Assessment and Mining and Rehabilitation Plan for Greater Soutpansberg Mining Project in	2013
_	Limpopo (3 proposed Mines)	2013
•	Ecological Assessment for Thulwe Road Borrow Pits in Limpopo	2013
ENVIRO	DNMENTAL MANAGEMENT PLANS	
•	Floral Survey for Mbotyi Conservation Assessment in Eastern Cape	2005
•	Identifying and Assessment on Aquatic Weeds for Pumba Private Game Reserve in Eastern Cape	2005
•	Biodiversity & Ecological Processes for Bathurst-Commonage in Eastern Cape	2006
•	EMP for Kromensee EMP (Jeffries Bay) in Eastern Cape	2006
•	Baseline Botanical Study, Vegetation mapping and EMP for Local Nature Reserve for Plettenberg Bay	
	Lookout LNA in Western Cape	2009
•	Basic Botanical Assessment for Kromensee EMP (Jeffries Bay) in Eastern Cape	2010
•	Wetland Management Plan for NMB Portnet in NMB	2010

•	Botanical Assessment for PE Airport Extention in NMB	2006
•	Botanical Assessment for Kidd's Beach Desalination Plant in BCM, Eastern Cape	2006
•	Botanical Assessment and GIS mapping for golf course realignment for East London Golf Course in	n BCM,
	Eastern Cape	2007
•	Botanical Assessment for Radar Mast construction for South African Weather Service - BCM and N	MB 2008
•	Botanical Assessment for Jansenville Cemetery in Eastern Cape	2009
•	Botanical Assessment for Kouga Dam wall upgrade in Eastern Cape	2012
•	Botanical Assessment for Zachtevlei Dam (Lady Grey)	2017
•	Botanical Assessment for Gcebula River bridge (Peddie)	2017
•	Ecological Assessment for Amalinda crossing, Buffalo City	2019
POW	ERLINE INFRASTRUCTURE PROJECTS	
•	Botanical Assessment for Steynsburg - Teebus 132 kV powerline in Eastern Cape	2004
•	Botanical Assessment for Eskom132kV Dedisa Grassridge Power line-Coega in NMB	2006
•	Botanical Assessment for Eskom Power line – Tyalara-Wilo in Eastern Cape	2006
•	Species of Special Concern Mapping Transmission Line for San Souci to Nivens Drift 132kV power NMB	line in 2009
•	Botanical Assessment for Eskom Powerline - Albany-Kowie in Eastern Cape	2009
•	Botanical Assessment for Dedisa-Grassridge Powerline in Eastern Cape	2010
•	Ecological Assessment for Grahamstown-Kowie Powerline in Eastern Cape	2010
•	Ecological Assessment for Dieprivier Karreedouw 132kV Powerline in Eastern Cape	2012
•	Flora and Fauna search and Rescue plan for Van Stadens Windfarm Powerline in NMB	2012
•	Rehabilitation Plan and Auditing for Grassridge-Poseidon Powerline Rehab in Eastern Cape	2013
•	Eskom Solar one Ecological Walkdown: Nieuwehoop 400 kV powerline	2015
•	Ecological Assessment: Dieprivier-Karreedouw 132kV Powerline realignment in Kouga LM	2016
•	Eskom Ecological Walkdown: Dieprivier-Karreedouw 132 kV Powerline in Kouga LM	2016
PIPEL	LINE INFRASTRUCTURE PROJECTS	
•	Detailed Botanical Assessment for Port Alfred water pipeline in Eastern Cape	2004
•	Botanical & Floristic Report for Hankey pipeline in Eastern Cape	2006
•	Environmental Risk Assessment for Elands River pipeline in Eastern Cape	2007
•	Detailed Botanical Assessment for Motherwell Pipeline in NMB	2007
•	Detailed Botanical Assessment, GIS maps for Erasmuskloof Pipeline in Eastern Cape	2007
•	Map Production for Russell Rd Stormwater in NMB	2008
•	Basic Botanical Assessment for Albany Pipeline in Eastern Cape	2008
•	Species of Special Concern Mapping for Seaview Pipeline in NMB	2009
•	Species of Special Concern Mapping for Chelsea Bulk Water Pipeline in NMB	2009
•	Basic Botanical Assessment for Wanhoop farm pipeline in Eastern Cape	2010
•	Basic Botanical Assessment for Chatty Sewer in NMB	2010
•	Detailed Ecological Assessment for Suikerbos Pipeline in Gauteng	2012
•	Ecological Assessment for Steytlerville Bulk Water Supply in Eastern Cape (Phase 4)	2013
•	Ecological Assessment for Steytlerville Bulk Water Supply in Eastern Cape (Phase 5)	2013
•	Ecological Assessment for Wanhoop-Willowmore Bulk Water Supply in Eastern Cape	2016
•	Ecological Assessment for Butterworth Emergency Bulk Water Supply Scheme	2017
•	Ecological Assessment for Karringmelkspruit Emergency Bulk Water Supply (Lady Grey)	2017
	Botanical Assessment for Nogamakhwe Regional Water Supply Scheme (Phase 3)	2018

WIND FARM AND PHOTOVOLTAIC INFRASTRUCTURE PROJECTS

•	Botanical Assessment for Electrawinds Windfarm Coega in NMB	2010
	Botanical Assessment and Open Space Management Plan for Mainstream Windfarm Phase 2 in Easte	rn
	Cape	2010
•	Ecological Assessment for Inca Energy Windfarm in Northern Cape	2011
•	Ecological Assessment for Universal Windfarm in NMB	2011
•	Ecological Assessment for Broadlands Photovoltaic Farm in the Eastern Cape	2011
•	Ecological Assessment for Windcurrent Wind Farm in Eastern Cape	2012
SPEC	CIALISED ECOLOGICAL REPORTS	
•	Botanical & Riparian Assessment for Orange River Weirs-Boegoeberg, Douglas Dam and Sendelingson	
	Northern Cape	2006
•	Botanical Assessment for State of the Environment Report for Chris Hani District Municipality SoER in	
	Eastern Cape	2003
•	Forestry Rehabilitation Assessment Report for Amahlathi Forest Rehabilitation in Eastern Cape	2007
•	Botanical Sensitivity Analysis for LSDP, Greenbushes-Hunters Retreat in NMB	2008
•	Representative for landowner group for Seaview burial Park in NMB	2010
•	Mapping of pipeline for Kenton Water Board in Eastern Cape	2010
•	Rehabilitation Plan for N2 Upgrade - Coega to Colchester in NMB	2010
•	Rehabilitation Plan for Nieu Bethesda in Eastern Cape	2011
•	Mapping and Ecological services for Congo Agriculture in Republic of Congo	2013
•	Section 24G Assessment and Rehabilitation Plan for Bingo Farm in Eastern Cape	2014
•	Green Star Rating Ecological Assessment for SANRAL office, Bay West City, NMBM	2015
•	Rehabilitation Plan for Hitgeheim Farm (Farm 960), Sunland, Eastern Cape	2017
AGRI	CULTURAL PROJECTS	
•	Botanical Assessment and Flora Relocation Plan for Wildemans Plaas, in NMB	2006
•	Botanical Assessment and Open Space Management Plan for Kudukloof in NMB	2010
•	Botanical Assessment and Open Space Management Plan for Landros Veeplaats in NMB	2010
•	Ecological Assessment for Tzaneen Chicken Farm in Limpopo	2013
•	Ecological Assessment for Doornkraal Pivot (Hankey) in Eastern Cape	2014
•	Ecological Assessment for Citrus expansion on Farm 960, Patensie	2014
•	Ecological Assessment for Citrus expansion on Hitgeheim Farm, Sunland, Eastern Cape	2015
BUSI	NESS AND INDUSTRIAL DEVELOPMENT PROJECTS	
	Botanical Assessment for Kenton Petrol Station in Eastern Cape	2005
•	Botanical Assessment and RoD amendments for Colchester - Petrol Station in NMB	2005
•	Ecological Assessment for Bay West City	2007
•	Botanical Assessment for Bluewater Bay Erf 805 in NMB	2009
•	Botanical Assessment and Open Space Management Plan for Petro SA Refinery, Coega IDZ in NMB	2010
•	Ecological Assessment for OTGC Tank Farm in NMB	2012
•	Ecological Assessment for Green Star grading for SANRAL in NMB	2014
•	Ecological Assessment for Bay West City ENGEN Service Station	2015

HOUSING DEVELOPMENT PROJECTS

•	Botanical Assessment for Bridgemead – Malabar PE in NMB	2004
•	Botanical Basic Assessment for Trailees Wetland Assessment in Eastern Cape	2005
•	Botanical Assessment and Rehab Plan for Arlington Racecourse - PE in NMB	2005
•	Botanical Assessment for Smart Stone in NMB	2005
•	Botanical Assessment for Peninsular Farm (Port Alfred) in Eastern Cape	2005
•	Botanical Assessment for Mount Pleasant - Bathurst in Eastern Cape	2005
•	Botanical Assessment and RoD amendments for Colchester Erven 1617 & 1618 (Riverside) in NMB	2005
•	Basic Botanical Assessment for Parsonsvlei 3/4 in Eastern Cape	2005
•	Botanical Assessment for Gonubie Portion 809/9 in BCM, Eastern Cape	2006
•	Botanical Assessment for Glengariff Farm 723 in BCM, Eastern Cape	2006
•	Botanical Assessment for Gonubie Portion 809/10 in BCM, Eastern Cape	2006
•	Botanical Assessment for Gonubie Portion 809/4 & 5 in BCM, Eastern Cape	2006
•	Botanical Assessment for Plettenberg bay - Ladywood 438/1&3 in Western Cape	2006
•	Botanical Assessment and Rehab Plan for Winterstrand Desalination Plant in BCM	2006
•	Botanical Assessment for Bosch Hoogte in NMB	2006
•	Botanical Assessment for Plettenberg bay Farm 444/38 in Western Cape	2006
•	Botanical Assessment for Plettenberg Bay - 444/27 in Western Cape	2006
•	Botanical Assessment for Leisure Homes in BCM, Eastern Cape	2006
•	Botanical Assessment for Plettenberg Bay - 438/24 in Western Cape	2007
•	Botanical Assessment for Plettenberg Bay - Olive Hills 438/7 in Western Cape	2007
•	Vegetation Assessment for Kwanokuthula RDP housing project in Western Cape	2008
•	Site screening assessment for Greenbushes Site screening in NMB	2008
•	Botanical Assessment for Fairfax development in Eastern Cape	2008
•	Botanical Assessment for Plettenberg Bay Brakkloof 50&51 in Western Cape	2008
•	Botanical Assessment, GIS mapping for Theescombe Erf 325 in NMB	2008
•	Site Screening for Mount Road in NMB	2008
•	Botanical Assessment for Greenbushes Farm 40 Swinburne 404 in NMB	2008
•	Botanical Assessment for Greenbushes 130 in NMB	2008
•	Botanical Assessment for Greenbushes Kuyga no. 10 in NMB	2008
•	Botanical Assessment for Kouga RDP Housing in Eastern Cape	2009
•	Botanical Assessment for Fairview Erf 1226 (Wonderwonings) in NMB	2009
•	Species List Compilation for Zeeloeirivier Humansdorp in Eastern Cape	2009
•	Botanical Assessment for Woodlands Golf Estate (Farm 858) in BCM, Eastern Cape	2009
•	Botanical Assessment for Plettenberg Bay - 438/4 in Western Cape	2009
•	Botanical Assessment for The Crags 288/03 in Western Cape	2010
•	Revision of Ecological Assessment for Fairview Housing - revision in NMB	2010
•	Botanical Assessment, EMP and Open Space Management Plan for Hornlee Housing Development in	0040
	Western Cape	2010
•	Botanical Assessment for Little Ladywood in Western Cape	2010
•	Botanical Assessment and Open Space Management Plan for Motherwell NU31 in NMB	2010
•	Botanical Assessment and Open Space Management Plan for Plett 443/07 in Western Cape	2010
•	Botanical Assessment for Willow Tree Farm in NMB	2010
•	Flora Search and Rescue Plan for Kwanobuhle Housing in Western Cape	2011
-	Ecological Assessment for Ethembeni Housing in NMB	2012
•	Ecological Assessment for Pelana Housing in Limpopo	2012
•	Ecological Assessment for Lebowakgoma Housing in Limpopo	2013
•	Ecological Assessment for Giyani Development in Limpopo	2013
•	Ecological Assessment for Palmietfontein Development in Limpopo	2013

	28 January	2020
•	Ecological Assessment for Seshego Development in Limpopo	2013
•	Botanical Assessment for Sheerness Road in BCM, Eastern Cape	2013
•	Ecological Assessment for Hankey Housing, Kouga District Municipality	2015
•	Ecological Assessment for erf 14, Kabega, Port Elizabeth	2017
•	Ecological Assessment for Fairwest Rental Housing, Port Elizabeth	2017
•	Ecological Assessment for South-End Precinct Mixed Use Development, Nelson Mandela Bay	2018
GOLF E	STATE AND RESORT DEVELOPMENT PROJECTS	
	Botanical Assessment, EMP and Rehabilitation Plan for Tiffendel Ski Resort in Eastern Cape	2006
	Botanical Assessment for Rockcliff Resort Development in BCM, Eastern Cape	2007
	Botanical Assessment for Rockcliff Golf Course in BCM, Eastern Cape	2008
	Species List& Comments Report for Kidds Beach Golf Course in BCM, Eastern Cape	2009
•	Botanical Assessment for Plettenberg Bay -Farm 288/03 in Western Cape	2009
MIXED (USE DEVELOPMENT PROJECTS	
_	Deterrined Assessment and CIC manning for Madiba Day Laigura Day in NIMD	2007
-	Botanical Assessment and GIS mapping for Madiba Bay Leisure Park in NMB	2007 2007
-	Botanical Assessment and GIS mapping for Madiba Bay Leisure Park in NMB	2007
•	Botanical Basic Assessment for Cuyler Manor (Farm 320), Uitenhage in NMB	
•	Botanical Assessment and GIS maps for Utopia Estate PE in NMB	2008
:	Botanical Assessment, GIS maps, Open Space and Rehab Plans for Fairview Erf 1082 in NMB Botanical Assessment, EMP and Open Space Management Plan for Bay West City in NMB	2009 2010
_	Botalical Assessment, Livir and Open Space Management Flam for day West City in Nivid	2010
ECO-ES	STATE DEVELOPMENT PROJECTS	
•	Botanical Assessment for Rosehill Farm in Eastern Cape	2005
•	Botanical Assessment for Resolution Game Farm in Eastern Cape	2005
•	Botanical Assessment for Gonubie Portion 809/11 in BCM, Eastern Cape	2005
•	Botanical Assessment for Kidd's Beach portion 1075 in BCM, Eastern Cape	2005
•	Botanical Assessment, EMP and Rehabilitation Plan for Seaview Eco-estate in NMB	2006
•	Botanical Assessment for Kidd's Beach portion 1076 in BCM, Eastern Cape	2006
•	Botanical Assessment for Palm Springs, Kidds Beach East London in BCM, Eastern Cape	2006
•	Botanical Assessment for Nahoon Farm 29082 in BCM, Eastern Cape	2006
•	Botanical Assessment for Roydon Game farm, Queenstown in Eastern Cape	2007
•	Botanical Assessment for Winterstrand Estate (Farm 1008) in BCM, Eastern Cape	2007
•	Botanical Assessment for Homeleigh Farm 820 in BCM, Eastern Cape	2007
•	Botanical Basic Assessment, Rehab Plan & Maps for Candlewood, Tsitsikamma in Western Cape	2007
•	Botanical Assessment, EMP and Rehab Plan for Carpe Diem Eco development in Eastern Cape	2007
•	Botanical Assessment - Poultry Farm for Coega Kammaskloof Farm 191 in NMB	2008
•	Botanical Assessment - Housing development for Coega Ridge in NMB	2008
	Botanical Assessment, Rehabilitation Plan, EMP and GIS maps for Amanzi Estate in NMB,	2008
	Detailed Botanical Assessment and Open Space Management Plan for Olive Hills in Western Cape	2010
	Botanical Assessment and EMP for Zwartenbosch Road in Eastern Cape	2010
•	Botanical Re-Assessment of Swanlake Eco Estate in Aston Bay, Eastern Cape	2018
GIS ANI	D IT DEVELOPMENT	
	Development of CIS databases and manning tools for Manifold CIS software	2008
	Development of GIS databases and mapping tools for Manifold GIS software	2008
-	Landsat Image classification and analysis (Congo Agriculture)	2010

Development of iAuditor Environmental Audit templates (DRPW audits)

2014

CONFERENCES AND PUBLICATIONS

- Pote, J., Shackleton, C.M., Cocks, M. & Lubke, R. 2006. Fuelwood harvesting and selection in Valley Thicket, South Africa. <u>Journal of Arid Environments</u>, 67: 270-287.
- Pote, J., Cocks, M., Dold, T., Lubke, R.A. and Shackleton, C. 2004. The homegarden cultivation of indigenous medicinal plants in the Eastern Cape. <u>Indigenous Plant Use Forum</u>, 5 - 8 July 2004, Augsburg Agricultural School, Clanwilliam, Western Cape.
- Pote, J. & Lubke, R.A. 2003. The selection of indigenous species suitable for use as fuelwood and building materials as a replacement of invasive species that are currently used by the under-privileged in the Grahamstown commonage. Working for Water Inaugural Research Symposium 19 21 August 2003, Kirstenbosch. Poster presentation.
- Pote, J. & Lubke, R.A. 2003. The screening of indigenous pioneer species for use as a substitute cover crop for rehabilitation after removal of woody alien species by WfW in the grassy fynbos biome in the Eastern Cape. Working for Water Inaugural Research Symposium 19 21 August 2003, Kirstenbosch, South Africa.

RESEARCH EXPERIENCE

- Resource assessment of bark stripped trees in indigenous forests in Weza/Kokstad area (June 2000; Dr. C. Geldenhuis & Mr. M. Kaplin).
- Working for Water research project for indigenous trees for woodlots (December 2000/January 2001; Prof R.A. Lubke, Rhodes University).
- Project coordinator and leader of the REFYN project A BP conservation gold award: Conservation and Restoration of Grassy-Fynbos. A multidisciplinary project focusing on management, restoration and public awareness/education (2001 – 2002).
- Conservation Project Management Training Workshops: Royal Geographical Society, London 2001 Fieldwork Techniques, Habitat Assessment, Biological Surveys, Project Planning, Public Relations and Communications, Risk Assessment, Conservation Education
- Selection and availability of wood in Crossroads village, Eastern Cape, South Africa. Honours Research Project 2002. Supervisors: Prof. R.A. Lubke & Prof. C. Shackleton.
- Floral Morphology, Pollination and Reproduction in Cyphia (LOBELIACEAE). Honours Research Project 2002.
 Supervisor: Mr. P. Phillipson.
- Forestry resource assessment of bark-stripped species in Amatola District (December 2002; Prof R.A. Lubke).
- Homegarden Cultivation of Medicinal Plants in the Amathole area. Postgraduate Research Project (2003-2005; Prof R.A. Lubke, Prof C.M. Shackleton and Ms C.M., Cocks).



herewith certifies that Jamie Robert Claude Pote

Registration Number: 115233

is a registered scientist

in terms of section 20(3) of the Natural Scientific Professions Act, 2003 (Act 27 of 2003)

in the following fields(s) of practice (Schedule 1 of the Act)

Ecological Science (Professional Natural Scientist)

Effective 20 July 2016

Expires 31 March 2021



Chairperson

Chief Executive Officer

To verify this certificate scan this code