Understanding Essential Fish Habitat (EFH) of Queen and Cardinal Snappers and Associated Fish Communities of the Deep-Water Snapper Fishery: From Fishers' Knowledge to Scientific Language



Jorge R. Garcia-Sais CFMC – 129th Meeting April 20, 2022 Carolina, PR.


Study Objectives

- 1) Document the deep-water snapper fishery with emphasis on the queen and cardinal snappers (*Etelis oculatus, Pristipomoides macrophthalmus*) from on-site surveys with commercial fishermen
- 2) Characterize (via oceanographic instrumentation/video) the benthic habitat and oceanographic features of specific fishing sites
- O 3) Share with fishermen scientific data and knowledge of the water mass and benthic habitat that sustain deep snapper populations at their fishing marks
- 4) Produce an inventory of the fish species associated with this deep-water fishery (200 400m), including non-marketable fish and document depth and habitat information
- 5) Describe the spatial/depth distribution of the commercial fishing grounds and the targeted species.
- 6) Analyze DNA tissue samples of queen snapper to examine genetic connectivity between the PR and USVI populations

Methods

- Sail out with commercial fishermen to obtain oceanographic data and real-time deepsnapper fishery statistics at their fishing grounds
- Obtain catch and fishing effort data, including information on fishing gear, number of gear drops, geographic coordinates, depth, fish species caught, size, weight, gonadal condition, and any food item present aside from bait
- Perform series of CTD deployments to obtain full profiles (water temperature, salinity, density, depth) of the water column at the fishing marks
- Deploy a camera (Go-pro with 1000m proof housing) with programmable lights to survey the benthic habitat at the fishing mark
- Obtain queen snapper tissue samples and otoliths from 10 fish individuals/fishermen x 10 fishermen (goal: 100 fish samples) to run DNA analyses for determination of genetic connectivity between PR and USVI populations





Caribbean Mixed Surface Water (0 – 70m)

20m (11 fa) - 27.5 °C

Subtropical Underwater (70 – 200m)

200m (110 fa) - 22.2 °C

Sargasso Sea Water (200 – 500m) - NACW

430m (236 fa) - 14.1 °C

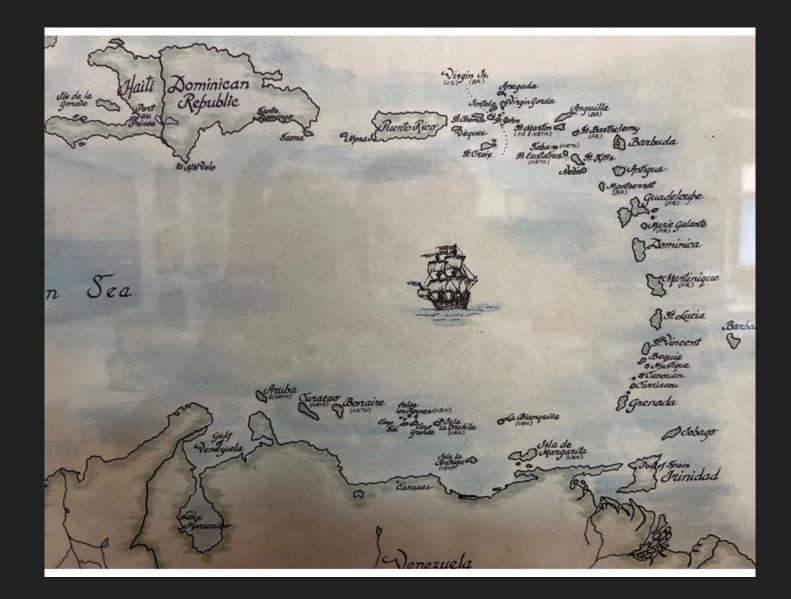
Sub Antarctic Intermediate Water (500 – 1,000m)

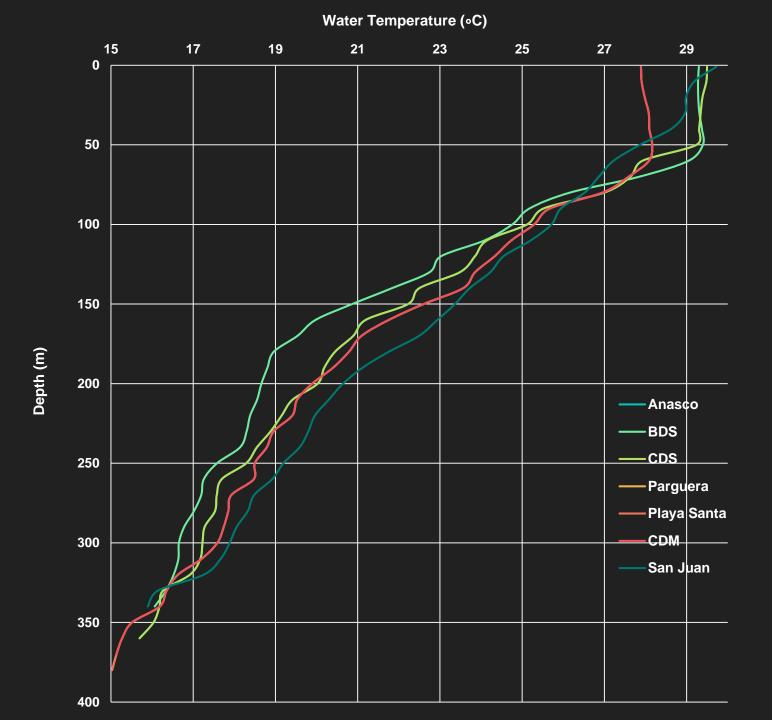
750m (412 fa) - 6.7 °C

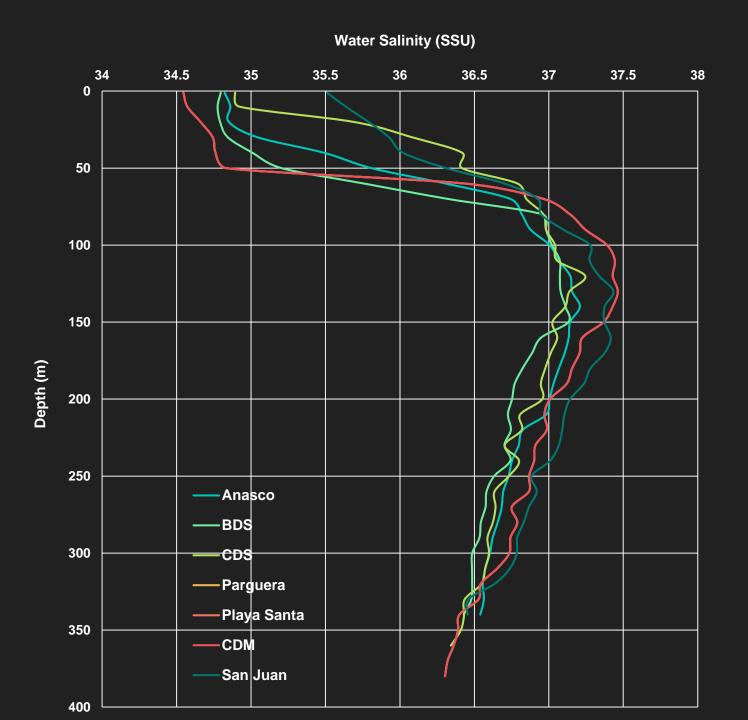
North-Atlantic Deep Water (>1,000m)

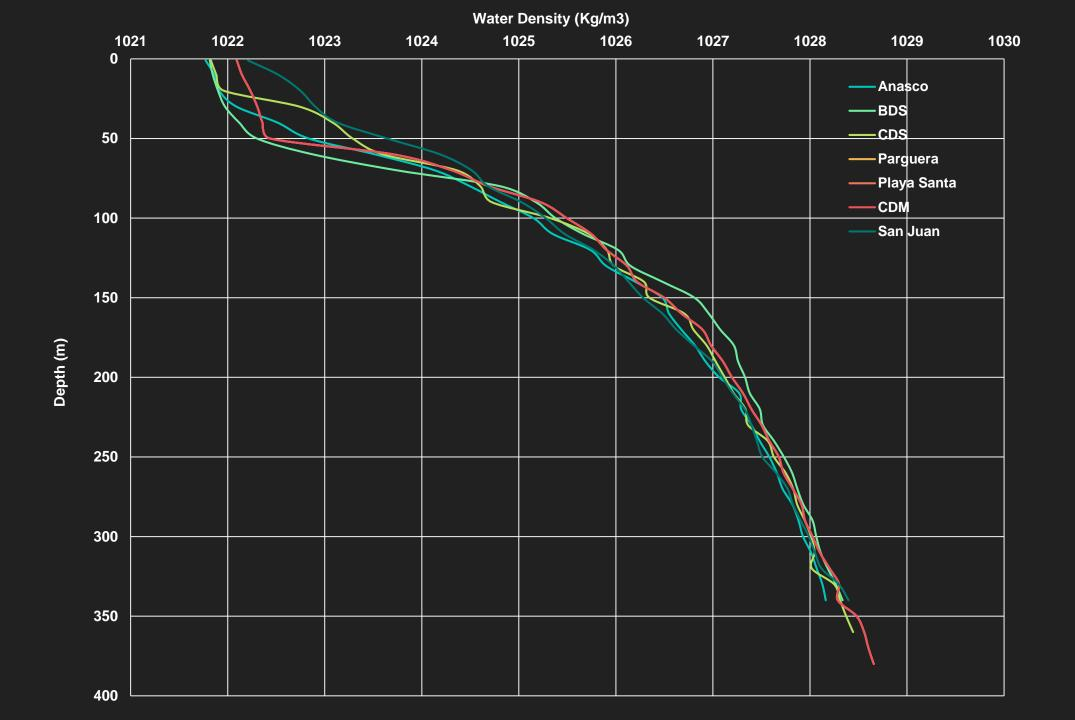
1,080m (594 fa) - 5.0 °C

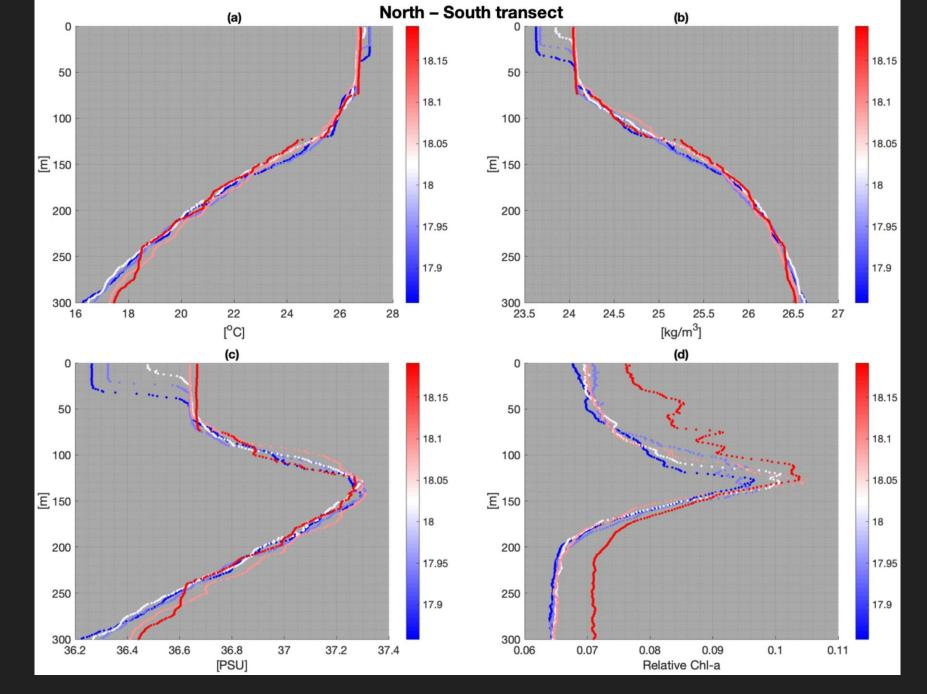
Source: Michael and Foyo (1976)











Source: Seijo-Ellis et al., 2019)

Understanding the physical and biological variability...

Variations of conservative properties (temp/sal) mostly associated with upper 1,200m. Below 2,000m temp/sal are mostly constant.

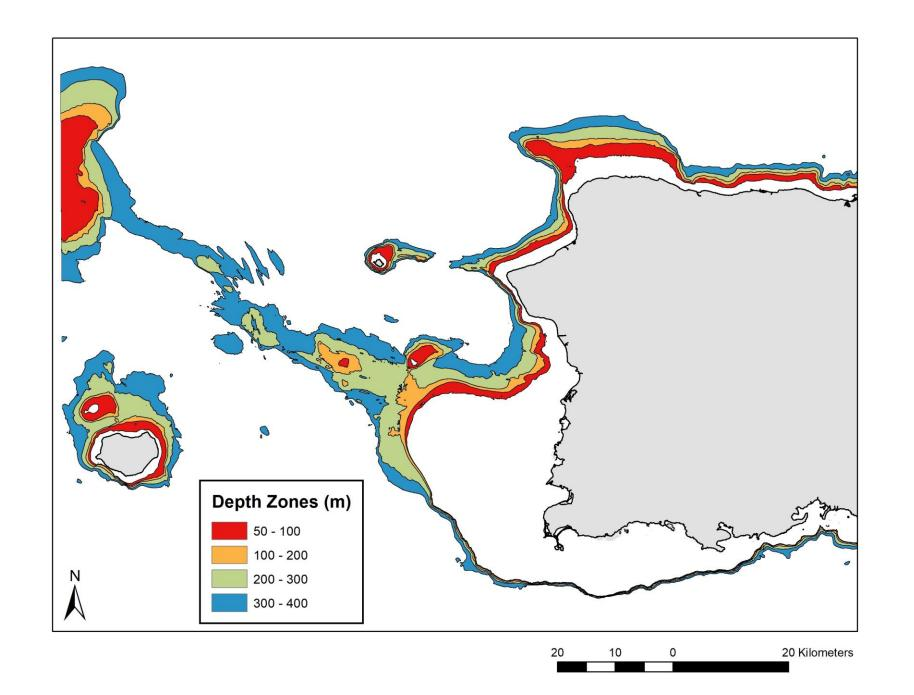
Water temperature variations in the SML associated with seasons.

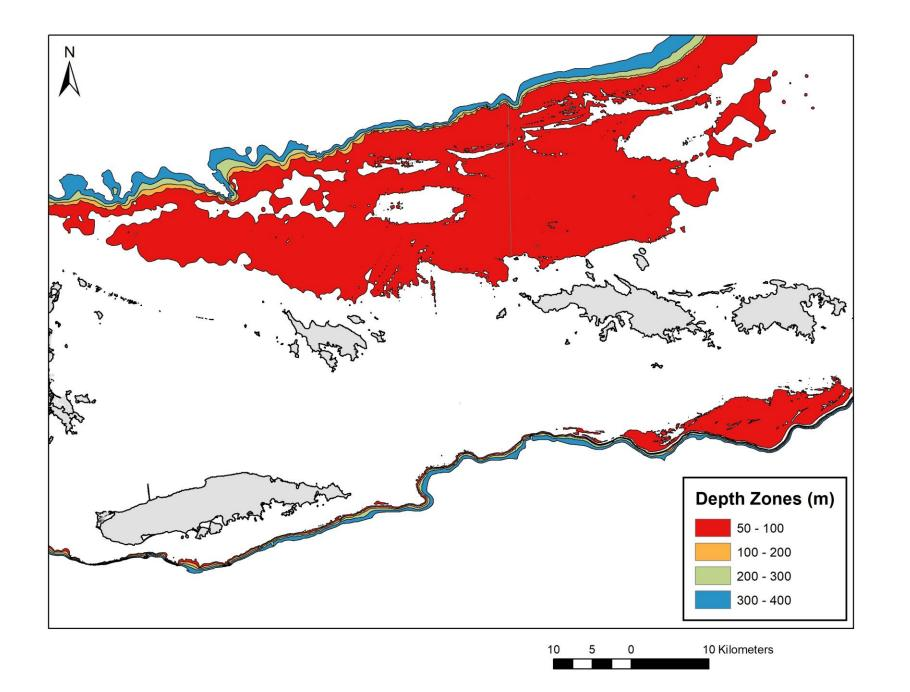
Variability of salinity in the SML influenced by rainfall and water lenses from Amazon and Orinoco River plumes

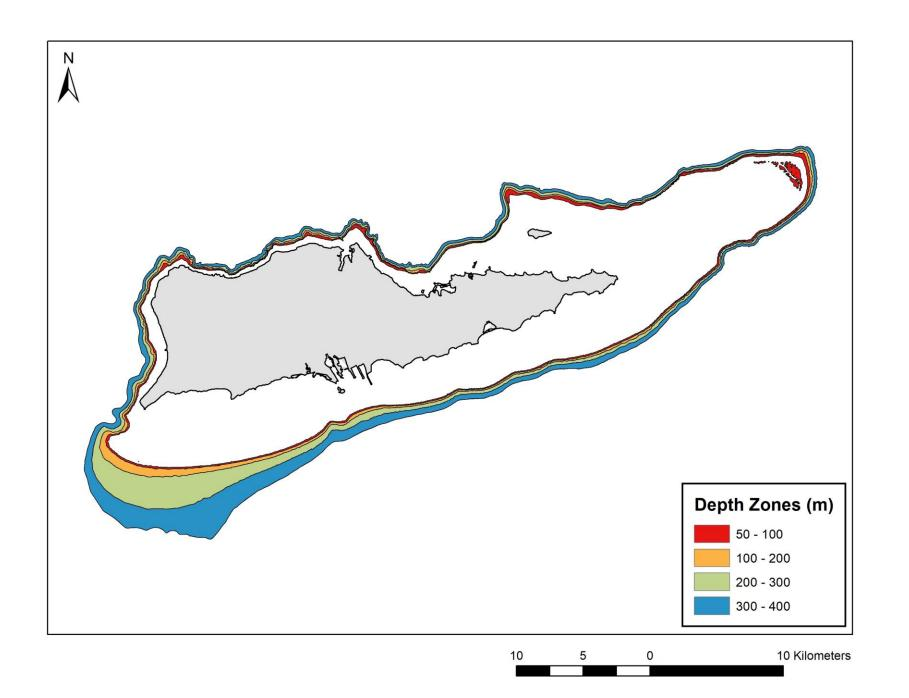
Vertical variability of the salinity/chl-a maximum increase towards the shelf-break

Drivers of physical/biological variability

- Regional seasonal variations of the wind stress
- Distant river plumes moving into the area (Orinoco/Amazonas)
- 3) Interaction of the local currents and tides with the changing bathymetry
- 4) Cyclonic and anticyclonic eddies
- 5) Internal waves
- 6) Plankton vertical migrations and patchiness







Surface area covered by depth contours (0 - 400m depth range) PR and USVI

	Area (m2)					
Depth Zones (m)	PR	USVI				
	Area (m2)	%	Area (m2)	%		
0 - 50	4,665,154,564	60.2	3,750,203,179	73.7		
50 - 100	1,131,066,537	14.6	827,719,747	16.3		
100 - 200	334,535,233	4.3	100,814,836	2.0		
200 - 300*	683,602,000	8.8	137,778,768	2.7		
300 - 400*	938,546,744	12.1	269,943,664	5.3		
Totals	7,752,905,078		5,086,460,195			

Percent annual fish landings by habitat types (means: 2015-2017) - PR and USVI

	Deep-sea	Deep-sea	Coastal	Coastal
Islands	Demersal	Pelagic	Demersal	Pelagic
Puerto Rico	26.4	15.2	46.0	12.4
St. Thomas/St. John	3.5	6.4	76.6	13.5
St. Croix	6.9	35.2	46.0	11.9





Euphasids (krill)



Potential Sources of Productivity sustaining deepwater fish populations in the 200 – 400m depth range 1- Sedimentation of organic matter with microbial loops from SML

2- Advective transport of organic matter and zooplankton and fishes from STU and SSW masses

3- Zooplankton/micronekton vertical migrations to the chl-a max. and back to the SSW mass


4- infaunal/epifaunal benthic invertebrates living off the seafloor organic matter (incl. demersal zooplankton, equinoderms, crustaceans)

5-local zooplankton/ichthyoplankton

Summary of commercial deep-sea catch statistics

Total Effort:	10 days				
	126 drops			Average	Total
Species	Common Name	# fish	Total kg	Pounds	Pounds
Etelis oculatus	queen snapper	117	0.69	1.52	178.0
Pristipomoides macrophthalmus	cardinalfish	45	0.55	1.21	54.6
Squalus acanthias	spiny dogfish	19	n/d		
Lutjanus vivanus	silk snapper	16	0.51	1.12	18.0
Pending id	brilloso	10	0.17	0.37	
Hexanchus vitalus	atlantic six-gill shark	1			
Squalus cubensis	cuban dogfish	1	n/d		
Pending id	conger eel	3	n/d		
Mustelus canis	dusky smooth hound	1	n/d		
Seriola dumerilly	great amberjack	1	6.00	13.23	
Lutjanus buccanella	blackfin snapper	1	0.39	0.86	0.9
Epinephelus mystacinus	misty grouper	1	0.27	0.60	
Pending id	puffer	1	n/d	Total Pounds	251.4
				Average catch/day (lbs)	25.1
				Average catch/drop (lbs)	25.1
Fisherme	en:Luis A. Roman, Jorge Gon	zalez, Rodo	olfo Abrahai	ms	

The fish community at the fishing marks...



Preliminary Conclusions

• 1) Deep-water snapper fishery in the 200-400m depth range associated with SSW mass

- 2) Water column physical/biological properties relatively stable and dominated by strong permanent stratification and oligotrophic conditions
- 3) Productivity appears to be strongly based on a plankton food web, but also with an important benthic component associated with reef biota including corals
- 4) we suggest that zooplankton/micronekton patchiness may be a key factor influencing the productivity, seasonality, and spatial distribution of queen snapper and other top predator populations in the SSW mass (inverted pyramid concept)
- Higher percentages of deep-sea demersal fish landings in PR relative to USVI influenced with larger habitat area in the 200-400m depth range (among other things...)