
APPENDIX C1: ECOLOGICAL IMPACT ASSESSMENT

Ecological Assessment



Vredenburg Windfarm (PTY) Ltd

ECOLOGICAL IMPACT ASSESSMENT



January 2020

REVISIONS TRACKING TABLE

CES Report Revision and Tracking Schedule

Document Title:	Ecological Assessment for the Vredenburg Windfarm Powerline		
Client Name & Address:	Vredenburg Windfarm (Pty) Ltd, 18 Cavendish Street, Claremont, Cape Town, 7708, South Africa		
Status:	Final		
Issue Date:	January 2020		
Lead Author:	Ms Tarryn Martin	CES	
Reviewer:	Dr Greer Hawley (Internal) Ms Leigh-Ann De Wett (External)	CES Independent Specialist	
Study Leader/ Registered Environmental Assessment Practitioner – Approval:	Dr Ted Avis	CES	
Report Distribution	Circulated to	No. of hard copies	No. electronic copies
	DEFF DEADP	2 0	1 1
Report Version: Final Draft Final	<i>Date</i> May 2020 January 2020		

This document has been prepared in accordance with the scope of CES's appointment and contains intellectual property and proprietary information that is protected by copyright in favour of CES. The document may therefore not be reproduced, used or distributed to any third party without the prior written consent of CES. This document is prepared exclusively for use by CES's client. CES accepts no liability for any use of this document other than by its client and only for the purposes for which it was prepared. No person other than the client may copy (in whole or in part) use or rely on the contents of this document, without the prior written permission of CES. The document is subject to all confidentiality, copyright and trade secrets rules, intellectual property law and practices of South Africa.

CES

ENVIRONMENTAL AND SOCIAL ADVISORY SERVICES

Info@cesnet.co.za www.cesnet.co.za

THE AUTHORS AND SPECIALISTS

Ms Tarryn Martin, Principal Environmental Consultant and Botanical Specialist (Pri.Sci.Nat.)

Tarryn holds a BSc (Botany and Zoology), a BSc (Hons) in African Vertebrate Biodiversity and an MSc with distinction in Botany from Rhodes University. Tarryn's Master's thesis examined the impact of fire on the recovery of C₃ and C₄ Panicoid and non-Panicoid grasses within the context of climate change for which she won the Junior Captain Scott-Medal (Plant Science) for producing the top MSc of 2010 from the South African Academy of Science and Art as well as an Award for Outstanding Academic Achievement in Range and Forage Science from the Grassland Society of Southern Africa. Tarryn specialises in conducting vegetation assessments including vegetation and sensitivity mapping to guide developments and thereby minimise their impacts on sensitive vegetation. She has conducted a number of vegetation and impact assessments in South Africa for renewable energy EIAs and assisted with the botanical baseline survey for the Lesotho Highlands Development Authority Polihali Dam. She has also conducted a number of vegetation surveys, to IFC standards, in Mozambique, has also worked on a Critical Habitat Assessment for Sasol in Inhambane Province and has codesigned and implemented the Terrestrial Monitoring Program for Kenmare, MOMA, a heavy minerals mine in Mozambique.

Ms Amber Jackson, Senior Environmental Consultant and Faunal Specialist (Cand.Sci.Nat.)

Amber is a Senior Environmental Consultant and has been employed with EOH CES for the last 7 years. She has an MPhil in Environmental Management and has a background in both Social and Ecological work. Her undergraduate degrees focused on Ecology, Conservation and Environment with particular reference to landscape effects on Herpetofauna, while her masters focused on the environmental management of social and ecological systems. With a dissertation in food security that investigated the complex food system of informal and formal distribution markets. During her time at CES Amber has worked extensively in Mozambique managing a number of Environmental and Social Impact Assessment. Amongst which she has conducted two large scale faunal impact assessments for graphite mines in the north of Mozambique to both MICOA standards and International lenders standards in fulfilment with lender requirements (AfDB, EIB and IFC). As well as assisted Prof Bill Branch on five faunal assessments, four international (Mozambique & Lesotho) and one national during 2013-2015. Her interests include, ecological studies dealing with indigenous fauna and flora, as well as land use and natural resource management.

Dr Greer Hawley, Principal Consultant and Ecological Specialist (Pri.Sci.Nat.)

Dr Greer Hawley has a BSc degree in Botany and Zoology and a BSc Honours in Botany from the University of Cape Town. She completed her PhD thesis (Microbiology) at Rhodes University. Greer has been involved in a number of diverse activities. The core academic focus has been in the field of taxonomy both in the plant and fungal kingdom. Greer's research ranges from fresh water and marine algae, estuarine diatoms, plant species classification in the fynbos and forest vegetation and fungal species identification and ecology. Greer has been involved in environmental and biodiversity impact assessments and environmental and biodiversity management projects both in South Africa and other African countries. Greer has recently completed the Eastern Cape Biodiversity Conservation Plan, the Eastern Cape Biodiversity Strategy and Action Plan and assisted with the generation of the Western Cape State of the Coast Report. She is currently involved with developing the Environmental Management Framework for the King Cetshwayo District Municipality.

LIST OF ACRONYMS

CBA	Critical Biodiversity Area
ECO	Environmental Control Officer
GIS	Geographical Information System
IUCN	International Union for Conservation of Nature
NEMBA	National Environmental Management Biodiversity Act
PNCO	Provincial Nature Conservation Ordinance
QDS	Quarter Degree Square
SA	South Africa
SANBI	South African National Biodiversity Institute
SCC	Species of Conservation Concern
TOPS	Threatened and Protected Species

EXECUTIVE SUMMARY

Introduction

Vredenburg Wind Farm (Pty) Ltd proposes to develop a 132kV above-ground electricity distribution line located within and adjacent to the proposed Boulders Wind Farm, approximately 12km northeast of the commercial centre of Vredenburg in the Saldanha Bay Local Municipality, within the West Coast District Municipality in the Western Cape.

The proposed distribution line will be used to transmit electrical energy generated by the Boulders Wind Farm (up to 140 megawatt (MW)) to the existing Eskom Fransvlei-Aurora 132kV line for distribution via the national electrical grid network.

The WEF and other associated infrastructure has been applied for in a separate Environmental Impact Assessment process.

Methods

The study area and surrounding areas were described using a two-phased approach. Firstly, a desktop assessment of the site was conducted in terms of current vegetation classifications and biodiversity programmes and plans. This included the consideration of:

- » The South African Vegetation Map (Mucina and Rutherford, 2012);
- » The Western Cape Biodiversity Spatial Plan (WCBSP), 2017;
- » Previous ecological studies undertaken for the Boulders Wind Farm by Simon Todd

Further to the above, a site visit was conducted on the 15 May 2019 (the very early wet season) to assess the site-specific ecological state, current land-use, identify potential sensitive ecosystems and identify plant species associated with the proposed project activities. The site visit also served to identify potential impacts of the proposed development and its impact on the surrounding ecological environment.

Information on the general area and plant species was also generated using historical records for the area. This information has been used to supplement the findings of this report.

Vegetation Types

The National Vegetation map describes the vegetation within the project area as Saldanha Granite Strandveld. The powerlines also come in close proximity to Saldanha Flats Strandveld and Langebaan Dune Strandveld.

The ecological assessment conducted for the Boulders Windfarm EIA describes the vegetation found within the proposed windfarm site, of which there is overlap with the study area.

Most of the study area has been transformed to agricultural land which is used for dryland cereal cropping. Very little indigenous vegetation remains in these areas with most vegetation being limited to drainage lines.

Three vegetation types have been described for the site: Degraded Strandveld, Intact Saldanha Granite Strandvel and Drainage Line Vegetation.

Degraded Strandveld

These fragments of vegetation are relatively degraded and occur as fragments within the site, the largest being approximately 20ha and the smallest being less than 2ha. They are therefore considered to be of moderate sensitivity. Only one patch will be affected by option 3 of the powerline.

Intact Saldanha Granite Strandveld

There is a large intact patch of Saldanha Granite Strandveld along the south west boundary of the project site with a few smaller patches south east of this. These patches of vegetation are characterised by low to moderately tall shrubland associated with granite outcrops and are reasonably intact. These patches of remaining vegetation are considered to be important since 70% of this vegetation type has already been transformed and these areas should therefore be considered as areas of very high sensitivity.

Drainage Line Vegetation

There is a fair amount of erosion in a number of the drainage lines within the site. The vegetation associated with these features is mostly degraded and support low diversity. Although degraded, these features are important hydrological features and ecological corridors for the movement of species. Consequently, they are considered to be areas of high sensitivity.

Fauna

The Western Cape Province is home to approximately 153 reptile species, 55 amphibian species, 172 mammal species and 674 bird species.

Of the 153 reptile's species that occur in the WC, 42 species have a distribution which coincides with the Boulders project area. The WC supports 21 threatened or near threatened reptile species and 22 endemic reptile species. The project area intersects six (6) reptile SCC distribution. One SCC (Black Girlded Lizard) has been confirmed in the general project area and one other (Large-Scale Girlded Lizard) could occur in the project area but is unlikely due to a lack of habitat and the remaining four are unlikely to occur due to the lack of habitat.

Of the 60 species of amphibians known to occur in the Western Cape, 10 species have a distribution which coincides with the Boulders project area. In total, 36 amphibian species are endemic to the Western Cape Province, and three of these have a distribution which includes the project area and could occur on site, namely the Cape Caco, Sand Rain Frog (*Breviceps rosei*) and Cape Sand Toad (*Vandijkophrynus angusticeps*). Additionally, the WC supports 15 SCC, one (1) of which may occur within the project area, namely the Cape Caco (*Cacosternum capense*) and is listed as Near Threatened and endemic.

The WC is home to 172 mammal species, 74 of which have a distribution which includes the Boulders Project Area. Three mammal species were sited during the site visit in May 2019, namely, a herd of Springbok, approximately five Grey Rhebok individuals and a Steenbok skull. A Cape Rock Hyrax was also recorded by the Avifaunal specialist.

Four (4) vulnerable species and four (4) Near-Threatened species have a distribution which includes the project area. Of these one was confirmed to occur onsite Grey Rhebok (*Pelea capreolus*) (NT) and the Spectacled Dormouse (NT) (*Graphiurus ocularis*) could occur in the rocky outcrop habitat. The remaining six species are unlikely to occur due to lack of habitat availability.

Site Sensitivity

The 2017 WCBSP was assessed to determine whether the site falls within priority areas. It was determined that the powerlines cross areas designated as Critical Biodiversity Area 1 (CBA1), Ecological Support Area 1 (ESA1) and Ecological Support Area 2 (ESA2) (Figure 4-1). The groundtruthing survey confirmed that the CBA's on site are mostly intact and the ESA's on site are mostly degraded.

The sensitivity map was developed using available spatial planning tools as well as by identifying areas of high, medium and low sensitivity based on the site survey.

The Saldanha Granite Strandveld patches are nearly intact and have a high species diversity. Given that 70% of this vegetation type is transformed and because it is listed as Endangered, it has been assigned a sensitivity of "Very High". These areas should be considered no-go areas and infrastructure must not be placed in these areas.

Although degraded, the drainage lines within the site act as important ecological corridors that link areas of natural vegetation allowing for the movement of faunal species and dispersal of seeds.

The degraded Strandveld still has a relatively high species diversity and provides important refugia for the remaining fauna that occur within the site. This vegetation type has been assigned a moderate sensitivity.

The degraded croplands have been assigned a low sensitivity as these areas have been completely transformed.

Impacts

This ecological study assessed the impacts associated with each of the 5 alternative powerline routes (Table 1). Five main impacts were identified and assessed for each alternative before and after mitigation.

Alternatives 1, 2 and 3 had no impacts of high significance since these routes traverse areas that are mostly transformed. Most of the impacts for these three routes are low.

Alternatives 4 and 5 traverse an intact area of Saldanha Granite Strandveld. Given that this vegetation type is listed as endangered and most of it has already been transformed, impacts within this vegetation type are typically of high and moderate significance and are difficult to mitigate.

Table 1: Summary table of impacts

Impact	Before Mitigation	After Mitigation
Impact 1a: Loss of Degraded Strandveld		
Alternative 1 and 2	LOW NEGATIVE	LOW NEGATIVE
Alternative 3, 4 and 5	NEGLIGIBLE	NEGLIGIBLE
Impact 1b: Loss of Sa	aldanha Granite Strandveld	
Alternative 1, 2 and 3	LOW NEGATIVE	LOW NEGATIVE
Alternative 4 and 5	HIGH NEGATIVE	HIGH NEGATIVE
Impact 1c: Loss of Dr	ainage Line Vegetation	
Alternative 1 and 5	MODERATE NEGATIVE	MODERATE NEGATIVE
Alternative 2, 3 and 4	LOW NEGATIVE	LOW NEGATIVE
Impact 2: Loss of Bio	diversity (Fauna and Flora)	_
Alternative 1, 2 and 3	LOW NEGATIVE	LOW NEGATIVE
Alternative 4 and 5	HIGH NEGATIVE	HIGH NEGATIVE
Impact 3: Loss of Spe	ecies of Conservation Concern	(Flora and Fauna)
Alternative 1, 2 and 3	LOW NEGATIVE	LOW NEGATIVE
Alternative 4 and 5	HIGH NEGATIVE	HIGH NEGATIVE
Impact 4: Habitat Frag	gmentation	
Alternative 1, 2 and 3	LOW NEGATIVE	LOW NEGATIVE
Alternative 4 and 5	HIGH NEGATIVE	HIGH NEGATIVE
Impact 5: Invasion of	mpact 5: Invasion of Alien Plant Species	
Alternative 1, 2 and 3	MODERATE NEGATIVE	LOW NEGATIVE
Alternative 4 and 5	HIGH NEGATIVE	MODERATE NEGATIVE

Alternative 1, 2 and 3 are acceptable from an ecological perspective. For these routes, it is recommended that where feasible the monopoles are positioned outside of the remaining natural vegetation and drainage lines in order to reduce the impact on these areas. These are the three preferred alternatives from an ecological perspective.

Alternatives 4 and 5 should be avoided and if they can't be avoided then should be realigned to avoid locating any infrastructure with the intact patch of Saldanha Granite Strandveld.



It is recommended that the following conditions are included as part of the Environmental Authorisation:

- An invasive alien species plan is implemented and monitored by the appointed ECO.
- No infrastructure or activities must not occur within the intact patch of Saldanha Granite Strandveld
- No powerline infrastructure must be located within drainage lines or within 20 metre buffers either side of the drainage line taken from the highest water level mark.

SPECIALIST CHECKLIST

Section	NEMA 2014 Regs - Appendix 6(1) Requirement	Position in report
1	A specialist report prepared in terms of these Regulations must contain—	
(a)	details of-	
	(i) the specialist who prepared the report; and	The Author and Specialist (page 2)
	(ii) the expertise of that specialist to compile a specialist report including a curriculum vitae;	The Author and Specialist (page 2)
(b)	a declaration that the person is independent in a form as may be specified by the competent authority;	Declaration Form
(c)	an indication of the scope of, and the purpose for which, the report was prepared;	Chapter 1, section 1.1 and 1.2
(d)	the date and season of the site investigation and the relevance of the season to the outcome of the assessment;	Section 2.1
(e)	a description of the methodology adopted in preparing the report or carrying out the specialised process;	Chapter 2
(f)	the specific identified sensitivities of the site related to the activity and its associated structures and infrastructure;	Chapter 4 and Chapter 5
(g)	an identification of any areas to be avoided, including buffers;	Chapter 4 and section 6.1.
(h)	a map superimposing the activity including the associated structures and infrastructure on the environmental sensitive of the site including areas to be avoided, including buffers;	Chapter 4
(i)	a description of any assumptions made and any uncertainties or gaps in knowledge;	Section 1.3
(j)	a description of the findings and potential implications of such findings on the impact of the proposed activity, including identified alternatives on the environment;	Chapter 5 and 6
(k)	any mitigation measures for inclusion in the EMPr;	Chapter 5
(I)	any conditions for inclusion in the environmental authorization;	Chapter 5
(m)	any monitoring requirements for inclusion in the EMPr or environmental authorisation;	Chapter 5
(n)	a reasoned opinion- (i) as to whether the proposed activity or portions thereof should be authorized and (ii) if the opinion is that the proposed activity of portion thereof should be authorised, any avoidance, management and mitigation measures that should be included in the EMPr, and where applicable, the closure plan;	Chapter 6
(0)	a description of any consultation process that was undertaken during the course of preparing the specialist report;	Refer to summary report.
(p)	a summary and copies of any comments received during any consultation process and where applicable all responses thereto; and	None received that are specific to the ecological assessment
(q)	any other information requested by the competent authority.	Not Applicable

EXTERNAL REVIEW

This report was peer reviewed by an external specialist, Ms Leigh-Ann de Wet (Appendix F) in January 2020. Her recommendations and an explanation of how the specialist addressed these, are provided in the table below.

Action	Specialist Response
Provide a methodology for the impact assessment.	This has been added under section 2.6.
Provide a non-technical summary.	This has been included at the start of the report.
Ensure references are used and added to the reference list.	The inconsistencies have been addressed.
An impact table summary should be included in the non-technical summary.	This has been included in the non- technical summary.
Degree of confidence must be included for impact rating.	The degree of confidence for each impact has been included in the cause and comment section under chapter 5.
A summary table/list of management actions should be provided in the conclusions/non-technical summary.	This was already in the report under section 6.1.
If a POSA list was generated for the report as indicated in the methodology, this should be included in the appendices as faunal lists are included.	This list was added under Appendix A

CES Environmental and Social Advisory Services



1	INT	INTRODUCTION AND PROJECT DESCRIPTION1		
	1.1	Project Description and Locality1		
	1.2	objectives and terms of reference3		
	1.3	Limitations and Assumptions		
2	ME	THC	DOLOGY	;
	2.1	The	assessment	;
	2.2	Spe	cies of Conservation Concern5	;
	2.3		nple Site Selection5	
	2.4	Veg	etation Mapping6	;
	2.5	Sen	sitivity Assessment6	;
	2.6	Imp	act Assessment Methodology8	;
3	DE		IPTION OF THE ENVIRONMENT12	
	3.1	Des	cription of the biophysical environment12	2
	3.1.	.1	Climate	>
	3.1.	.2	Topography	>
	3.1.	.3	Geology)
	3.1.	.4	Soils)
	3.2	The	Current Land Use13	;
	3.3	Des	cription of the Vegetation13	;
	3.3.	.1	National Vegetation Map: Expected Vegetation Types	3
	3.3.	.2	Saldanha Granite Strandveld 14	1
	3.3.	.3	Saldanha Flats Strandveld14	1
	3.3.	.4	Langebaan Dune Strandveld	1
	3.3.	.5	Vegetation types recorded on site	5
	3.4	Spe	cies of Conservation Concern19)
	3.5	Alie	en Species)
	3.6	Des	cription of the fauna 20)
	3.6.	.1	Reptiles)
	3.6.	.2	Amphibians	
	3.6.	.3	Mammals	}
4	SE	NSIT	⁻ IVITY)
	4.1	Crit	ical Biodiversity Areas25	;

VREDENBERG POWERLINE

	4.2	Sensitivity Analysis	27
	4.3	Site Sensitivity	27
5	IMF	PACT IDENTIFICATION AND ASSESSMENT	29
	5.1	Construction Phase	29
	5.1.	1 Impact 1: Loss of Vegetation Communities	29
	5.1.	2 Impact 2: Loss of Biodiversity	30
	5.1.	3 Impact 3: Loss of Species of Conservation Concern	31
	5.1.	4 Impact 4: Habitat Fragmentation	32
	5.2	Operation Phase	33
	5.2.	1 Impact 5: Invasion of Alien Plant Species	33
	5.3	Cumulative Impacts	34
~		PACT STATEMENT, CONCLUSION AND RECOMMENDATIONS	35
6		ACT STATEMENT, CONCESSION AND RECOMMENDATIONS	55
-	6.1	Conclusions and Recommendations	
-			35
-	6.1 6.2	Conclusions and Recommendations	35 35
7	6.1 6.2 REI	Conclusions and Recommendations Opinion of the specialist	35 35 36
7 A	6.1 6.2 REI PPEN	Conclusions and Recommendations Opinion of the specialist FERENCES	35 35 36 37
7 A A	6.1 6.2 REI PPEN PPEN	Conclusions and Recommendations Opinion of the specialist FERENCES IDIX A: PLANT SPECIES LIST	35 35 36 37 48
7 A A A	6.1 6.2 REI PPEN PPEN PPEN	Conclusions and Recommendations Opinion of the specialist FERENCES IDIX A: PLANT SPECIES LIST IDIX B: MAMMAL SPECIES LIST	35 35 36 37 48 51
7 A A A A	6.1 6.2 PPEN PPEN PPEN PPEN	Conclusions and Recommendations Opinion of the specialist FERENCES IDIX A: PLANT SPECIES LIST IDIX B: MAMMAL SPECIES LIST IDIX C: AMPHIBIAN SPECIES LIST	35 35 36 37 48 51 52

9



LIST OF TABLES

Table 2-1: Criteria used for the analysis of the sensitivity of the area.	6
Table 2-2: Pre-mitigation Evaluation Criteria	9
Table 2-3: Description of Overall Significance Rating	10
Table 2-4: Post-mitigation Evaluation Criteria	11
Table 3-1: A list of alien species recorded on site.	20
Table 3-2: Reptile SCC	21
Table 3-3: Threatened & Endemic Amphibians species with a distribution that includes the	
site	22
Table 3-4: Threatened Mammal Species with a distribution that includes the site	23
Table 3-5: Endemic and Near-endemics WC Mammals with a distribution that includes the	!
site	24
Table 6-1: Summary of impacts for each powerline alternative pre- and post-mitigation	35

LIST OF FIGURES

Figure 1-1: Locality map showing the location of the project site	. 2
Figure 1-2: Map showing the five alternative powerline routes	. 3
Figure 3-1: Photo illustrating the current land use showing recently tilled fields ready to be	
planted	13
Figure 3-2: National Vegetation Map (SANBI, 2012)	15
Figure 3-3: The vegetation types found on site	19
Figure 3-4: Reptiles Endemic to the Western Cape Province in relation to the project area	
(red circle) (IUCN, 2019)	22
Figure 3-5: Amphibians Endemic to the Western Cape Province in relation to the project	
area (red circle) (IUCN, 2019).	23
Figure 4-1: Map illustrating the Critical Biodiversity Areas and Ecological Support Areas	
within the study area.	26
Figure 4-2: Sensitivity map showing areas of high, moderate and low sensitivity	28

LIST OF PLATES

Plate 3-1: Photograph illustrating the vegetation associated with the drainage line in the
foreground and the Saldanha Granite Strandveld on the slopes
Plate 3-2: Photograph illustrating a patch of Saldanha Granite Strandveld on the left and
croplands on the right18

1 INTRODUCTION AND PROJECT DESCRIPTION

1.1 PROJECT DESCRIPTION AND LOCALITY

Vredenburg Wind Farm (Pty) Ltd proposes to develop a 132kV above-ground electricity distribution line located within and adjacent to the proposed Boulders Wind Farm, approximately 12km northeast of the commercial centre of Vredenburg in the Saldanha Bay Local Municipality, within the West Coast District Municipality in the Western Cape.

The proposed distribution line will be used to transmit electrical energy generated by the Boulders Wind Farm (up to 140 megawatt (MW)) to the existing Eskom Fransvlei-Aurora 132kV line for distribution via the national electrical grid network.

The WEF and other associated infrastructure has been applied for in a separate Environmental Impact Assessment process.

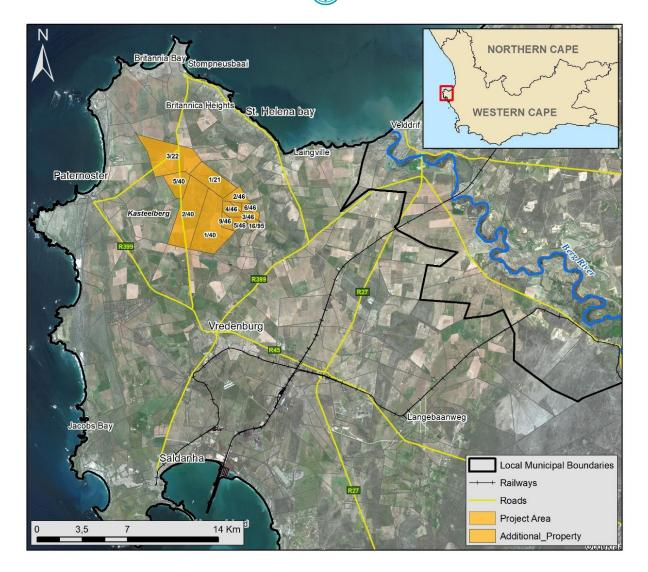


Figure 1-1: Locality map showing the location of the project site

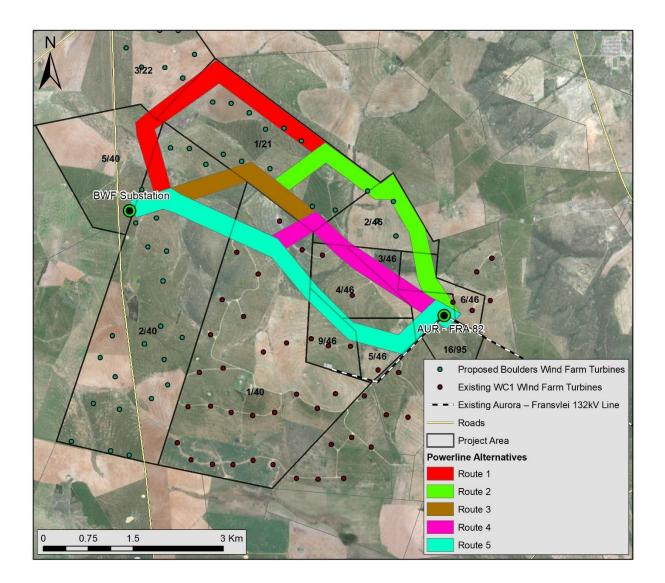


Figure 1-2: Map showing the five alternative powerline routes

1.2 OBJECTIVES AND TERMS OF REFERENCE

This study will provide a map showing areas of high, moderate and low sensitivity which is an indication of where development can and can't occur. A detailed ecological assessment of the site was undertaken for the EIA conducted for the Wind Farm and a sensitivity map provided by the ecologist. As such, detailed sampling was not repeated for this project site but rather a reconnaissance survey to understand the plant communities present and current sensitivities so that the impacts of the powerline on the site could be determined.

The specific terms of reference for the ecological assessment are as follows:

- Describe and map the vegetation types in the study area.
- Describe the biodiversity and ecological state of each vegetation unit.
- Establish and map sensitive vegetation areas showing the suitability for urban development, developable area and no-go areas.

- Identify plant and animal species of conservation concern (Red Data List, PNCO and TOPS lists). This was done using the previous ecological assessment for the site and in the case of the fauna, supplemented with available literature for the site.
- Identify alien plant species, assess the invasive potential and recommend management procedures.
- Identify and assess the impacts of development on the site's natural vegetation and faunal species in terms of habitat loss, fragmentation and degradation of key ecosystems and, where feasible, provide mitigation measures to reduce these impacts

1.3 LIMITATIONS AND ASSUMPTIONS

This report is based on current available information and, as a result, the following limitations and assumptions are implicit:

- The report is based on a project description received from the client.
- A detailed faunal survey was not conducted. The faunal survey was mainly a desktop study, using information from previous ecological surveys conducted in the area and available literature and this was supplemented by recording animal species that were observed during the site survey.
- Species of Conservation Concern (SCC) are difficult to find and difficult to identify, thus species described in this report do not comprise an exhaustive list. It is almost certain that additional SCCs will be found during construction and operation of the development.
- Sampling could only be carried out at one stage in the annual or seasonal cycle. The survey was conducted in late autumn and therefore some plants such as geophytes and herbs were not flowering and could not be identified without a flower. Consequently, some plant species may have gone undetected. However, the time available in the field, and information gathered during previous surveys, was sufficient to provide enough information to make a decision on the status of the affected area.
- The south eastern portion of the site could not be accessed as the neighbouring wind farm (West Coast 1 Wind Farm) denied specialists access to the site and to the ecological studies conducted as part of the EIA. Therefore, assumptions about the ecological state of the site were inferred using aerial imagery and what was recorded in other areas of the site.



2 METHODOLOGY

2.1 THE ASSESSMENT

The study area and surrounding areas were described using a two-phased approach. Firstly, a desktop assessment of the site was conducted in terms of current vegetation classifications and biodiversity programmes and plans. This included the consideration of:

- » The South African Vegetation Map (Mucina and Rutherford, 2012);
- » The Western Cape Biodiversity Spatial Plan (WCBSP), 2017;
- » Previous ecological studies undertaken for the Boulders Wind Farm by Simon Todd

Further to the above, a site visit was conducted on the 15 May 2019 (the very early wet season) to assess the site-specific ecological state, current land-use, identify potential sensitive ecosystems and identify plant species associated with the proposed project activities. The site visit also served to identify potential impacts of the proposed development and its impact on the surrounding ecological environment.

Information on the general area and plant species was also generated using historical records for the area. This information has been used to supplement the findings of this report.

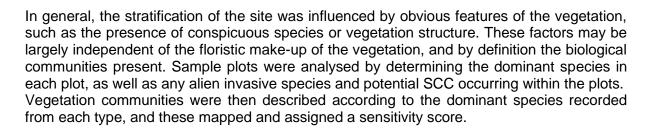
2.2 SPECIES OF CONSERVATION CONCERN

Data on the known distribution and conservation status for each potential species of conservation concern has to be obtained to develop a list of 'Species of Concern'. These species are those that may be impacted significantly by the proposed activity. In general these will be species that are already known to be threatened or at risk, or those that have restricted distributions (endemics) with a portion (at least 50%) of their known range falling within the study area i.e. strict endemic and near endemic species. Species that are afforded special protection, notably those that are protected by NEMBA (No. 10 of 2004), PNCO (1974), the National Forest Act or which occur on the South African Red Data List as species of conservation concern fall within this category.

2.3 SAMPLE SITE SELECTION

A sampling protocol was developed that would enable us to evaluate the existing desktop interpretations of the vegetation of the study area, to improve on them if necessary, and to add detailed information on the plant communities present. The protocol took into account the amount of time available for the study, the accessibility of different parts of the area, and limitations such as the seasonality of the vegetation.

A stratified random sampling approach was adopted, whereby initial assumptions were made about the diversity of vegetation, based on Google Earth, spatial planning tools and available literature and the area stratified into these basic types. In this way the time available was used much more efficiently than in random sampling, but there is a risk of bias and the eventual results may simply 'prove' the assumptions.



2.4 VEGETATION MAPPING

Vegetation is usually mapped from satellite images, and related to data gathered on the ground.

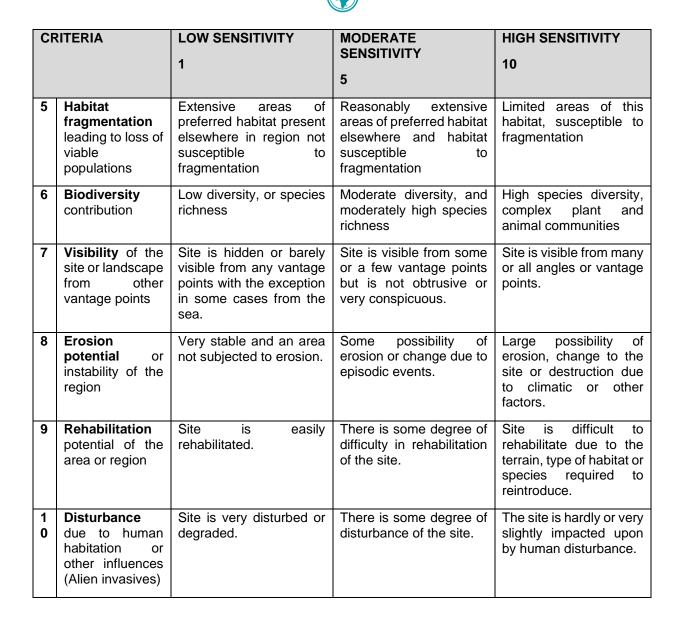
2.5 SENSITIVITY ASSESSMENT

This section of the report explains the approach to determining the ecological sensitivity of the study area on a broad scale. The approach identifies zones of high, medium and low sensitivity according to a system developed by CES and used in numerous proposed development studies. It must be noted that the sensitivity zonings in this study are based solely on ecological (primarily vegetation) characteristics and social and economic factors have not been taken into consideration. The sensitivity analysis described here is based on 10 criteria which are considered to be of importance in determining ecosystem and landscape sensitivity. The method predominantly involves identifying sensitive vegetation or habitat types, topography and land transformation (Table 2-1).

Although very simple, this method of analysis provides a good, yet conservative and precautionary assessment of the ecological sensitivity.

CF	RITERIA	LOW SENSITIVITY	MODERATE SENSITIVITY	HIGH SENSITIVITY
			5	
1	Topography	Level, or even	Undulating; fairly steep slopes	Complex and uneven with steep slopes
2	Vegetation - Extent or habitat type in the region	Extensive	Restricted to a particular region/zone	Restricted to a specific locality / site
3	Conservation status of fauna/ flora or habitats	Wellconservedindependentofconservation value	Not well conserved, moderate conservation value	Not conserved - has a high conservation value
4	Speciesofconservation-concern-Presenceandnumber-	None, although occasional regional endemics	No endangered or vulnerable species, some indeterminate or rare endemics	One or more endangered and vulnerable species, or more than 2 endemics or rare species

Table 2-1: Criteria used for the analysis of the sensitivity of the area.



A Geographical Information System (GIS) map was drawn up and with the aid of a satellite image the sensitive regions and vegetation types could be plotted. The description of the sample plots helped to map the vegetation, and these descriptions as well as sensitivity ratings were illustrated on the resultant maps.



To ensure a balanced and objective approach to assessing the significance of potential impacts, a standardised rating scale was adopted which allows for the direct comparison of specialist studies. This rating scale has been developed in accordance with the requirements outlined in Appendix 1 of the EIA Regulations (2014 and subsequent 2017 amendments).

Impact significance pre-mitigation

This rating scale adopts four key factors to determine the overall significance of the impact prior to mitigation:

- 1. **Temporal Scale**: This scale defines the duration of any given impact over time. This may extend from the short-term (less than 5 years, equivalent to the construction phase) to permanent. Generally, the longer the impact occurs the more significance it is.
- 2. Spatial Scale: This scale defines the spatial extent of any given impact. This may extend from the local area to an impact that crosses international boundaries. The wider the impact extends the more significant it is considered to be.
- 3. Severity/Benefits Scale: This scale defines how severe negative impacts would be, or how beneficial positive impacts would be. This negative/positive scale is critical in determining the overall significance of any impacts.
- 4. Likelihood Scale: This scale defines the risk or chance of any given impact occurring. While many impacts generally do occur, there is considerable uncertainty in terms of others. The scale varies from unlikely to definite, with the overall impact significance increasing as the likelihood increases.

For each impact, these four scales are ranked and assigned a score. These scores are combined and used to determine the overall impact significance prior to mitigation.

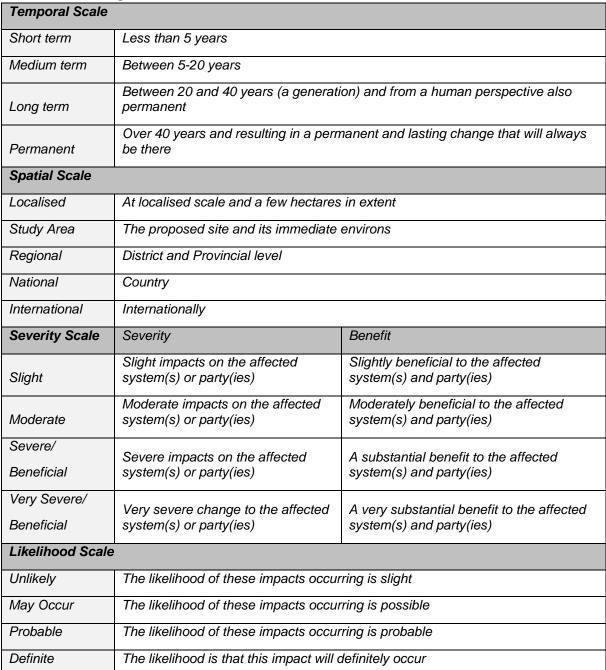


Table 2-2: Pre-mitigation Evaluation Criteria

* In certain cases, it may not be possible to determine the severity of an impact thus it may be determined: Don't know/Can't know.

Significance Description	
Rate	
Low	Impacts of low significance are typically acceptable impacts for which mitigation is desirable but not essential. The impact by itself is insufficient, even in combination with other low impacts, to prevent the development being approved. These impacts will result in negative medium to short term effects on the natural environment or on social systems.
Moderate	Impacts of moderate significance are impacts that require mitigation. The impact is insufficient by itself to prevent the implementation of the project but in conjunction with other impacts may prevent its implementation. These impacts will usually result in a negative medium to long-term effect on the natural environment or on social systems.
High	Impacts that are rated as being high are serious impacts and may prevent the implementation of the project if no mitigation measures are implemented, or the impact is very difficult to mitigate. These impacts would be considered by society as constituting a major and usually long-term change to the environment or social systems and result in severe effects.
Very High	Impacts that are rated as very high are very serious impact which may be sufficient by itself to prevent the implementation of the project. The impact may result in permanent change. Very often these impacts are unmitigable and usually result in very severe effects or very beneficial effects.

Table 2-3: Description of Overall Significance Rating



Impact significance post-mitigation

Once mitigation measures are proposed, the following three factors are then considered to determine the overall significance of the impact after mitigation.

- 1. **Reversibility Scale**: This scale defines the degree to which an environment can be returned to its original/partially original state.
- 2. Irreplaceable loss Scale: This scale defines the degree of loss which an impact may cause.
- **3. Mitigation potential Scale:** This scale defines the degree of difficulty of reversing and/or mitigating the various impacts ranges from very difficult to easily achievable. Both the practical feasibility of the measure, the potential cost and the potential effectiveness is taken into consideration when determining the appropriate degree of difficulty.

Reversibility		
Reversible	The activity will lead to an impact that can be reversed provided appropriate mitigation measures are implemented.	
Irreversible	The activity will lead to an impact that is permanent regardless of the implementation of mitigation measures.	
Irreplaceable loss		
Resource will not be lost	The resource will not be lost/destroyed provided mitigation measures are implemented.	
Resource will be partly lost	The resource will be partially destroyed even though mitigation measures are implemented.	
Resource will be lost	The resource will be lost despite the implementation of mitigation measures.	
Mitigation potential		
Easily achievable	The impact can be easily, effectively and cost effectively mitigated/reversed.	
Achievable	The impact can be effectively mitigated/reversed without much difficulty or cost.	
Difficult	The impact could be mitigated/reversed but there will be some difficultly in ensuring effectiveness and/or implementation, and significant costs.	
Very Difficult	The impact could be mitigated/reversed but it would be very difficult to ensure effectiveness, technically very challenging and financially very costly.	

Table 2-4: Post-mitigation Evaluation Criteria



3.1 DESCRIPTION OF THE BIOPHYSICAL ENVIRONMENT

3.1.1 Climate

The average precipitation in this region of the Western Cape is 408mm per annum, with peak rainfall in the winter months. Vredenburg receives the lowest rainfall (1mm) in the month of February and the highest (45mm) in June. The average midday temperatures for Vredenburg range from 16.5°C in July to 25.6°C in February. The area is the coldest during July with low temperatures of 8°C on average during the night.

3.1.2 Topography

The broader study area is located on land that ranges in elevation from sea level at the coast to approximately 270m above sea level at the top of the hills. The dominant terrain of the project site and the surrounding areas is moderately undulating plains to the west and plains to the east. A number of rolling hills occur within the area, with the Patrysberg, adjacent to the R399 being the largest of these. Other smaller hills include the Klipheuwel and the Kasteelberg.

3.1.3 Geology

The project site is dominated by successions of sandy layers that mantle the underlying granitic Vredenburg Pluton. The study area is characterised by undulating agricultural fields, interspersed with numerous outcrops of the underlying granite in the form of small koppies.

3.1.4 Soils

The entire project site is underlain by very coarse-grained Cape Granites. Due to the resistance to weathering combined with a relatively low rainfall in the area the base rock is not deeply weathered and rocky outcrops are common in the more erodible landscapes. This is very obvious in the sandy colluviated topsoil layer especially on lower slope soils.

The occurrence of red/yellow apedal soils with relict hard plinthite, which usually occurs on pre-weathered granite, is evident on the highest crest and near mid-slope remnants of an older (possibly Tertiary) land surface.

Shallow pans are also common in these landscapes. Some of the steeper mid-slopes have many exposed granite outcrops, illustrating incision since the Tertiary period, thereby creating a younger landscape with shallower soils.

Another very common micro-relief feature throughout almost all areas is the abundant occurrence of mounds or "heuweltjies". These are termite mounds and cover between 20%

CES Environmental and Social Advisory Services

VREDENBERG POWERLINE

and 30% of the land surface. Due to the termite activity the "heuweltjie" soils differ in chemical composition and structure from the surrounding non-"heuweltjie" soils. They are normally calcareous and, especially in the lower parts of the landscape, a hardpan carbonate horizon has developed. In eroded sections, these hardpans are exposed at the surface.

3.2 THE CURRENT LAND USE

The project site is used predominantly to cultivate crops, such as wheat, although livestock grazing was also observed.



Figure 3-1: Photo illustrating the current land use showing recently tilled fields ready to be planted

3.3 DESCRIPTION OF THE VEGETATION

3.3.1 National Vegetation Map: Expected Vegetation Types

The National Vegetation map (Mucina and Rutherford, 2012) describes the vegetation within the project area as Saldanha Granite Strandveld. The powerlines also come in close proximity to Saldanha Flats Strandveld and Langebaan Dune Strandveld (Figure 3-2):

13



This vegetation type occurs in the Western Cape Province as granite domes from Vredenberg to St Helena Bay. It is estimated that 91.89% of this vegetation type occurs in the Saldanha Bay Municipality alone (Maree and Vromans, 2010).

Saldanha Granite Strandveld is characterised by low to medium shrubland containing some succulent elements that alternate with grassy and herb-rich areas that are rich in geophytes. Records indicate that there are 15 endemics associated with this vegetation type.

This vegetation type is listed as **Endangered** with a conservation target of 24%. Almost 10% is conserved in the West Coast National Park, SAS Saldanha Reserves and Columbine Nature Reserves. It is estimated that approximately 70% of the original 23 000ha has been transformed for cultivation or by urban development. It is also threatened by alien invasive species (WCBSP, 2017). The remnant patches of vegetation that remain on site was reminiscent of this vegetation type.

3.3.3 Saldanha Flats Strandveld

This extensive vegetation type also occurs in the Western Cape and stretches from St Helena Bay and the southern banks of the great Berg River near its mouth in the north to Saldanha and Langebaan in the south with the southern most extension near Yzerfontein and Rietduin.

This vegetation type is also listed as **Endangered** with a conservation target of 24% and only 11% conserved in the West Coast National Park and Yzerfontein Nature Reserve. It is estimated that over half has been transformed for cultivation, road building or by urban development. Additionally, the vegetation type is severely affected by extensive alien infestation caused by species such as *Acacia cyclops* and *Acacia saligna*.

3.3.4 Langebaan Dune Strandveld

This vegetation type occurs as three large disconnected patches:

- 1. A narrow coastal strip from Elands Bay to the mouth of the Great Berg River at Velddrif
- 2. Parts of Britannia Bay past Paternoster to Danger Bay near Saldanha Bay
- 3. Langebaan Lagoon down to Silverstroomstrand at Bokbaai

This vegetation type is characterised by closed, evergreen, sclerophyllous shrubland that gets up to 2m tall, with a prominent annual herbaceous layer occurring in the gaps.

This vegetation type is listed as **Vulnerable** with a conservation target of 24%. Almost 30% is statutorily conserved in the West Coast National Park and in Rocherpan, SAS Saldanha, Columbine and Yzerfontein Nature Reserves. Approximately 35% of this vegetation type has been transformed for cultivation and urban sprawl and *Acacia cyclops* and *Acacia salgina* have infested broad stretches.

14

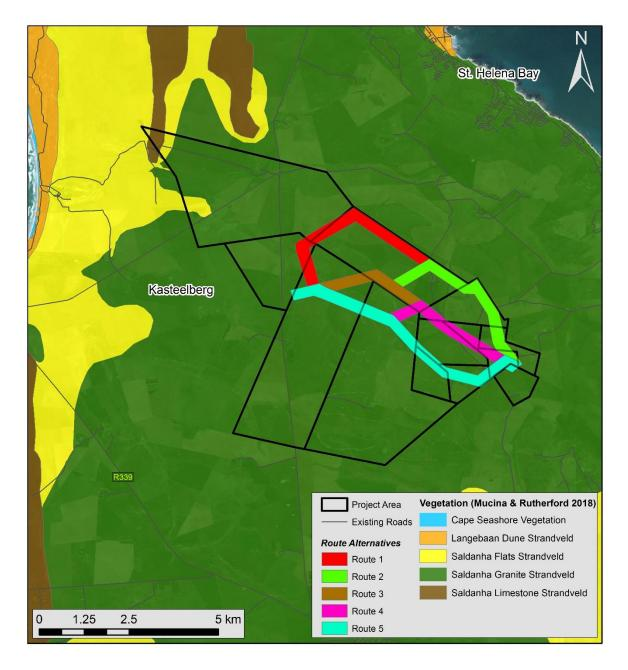


Figure 3-2: National Vegetation Map (SANBI, 2018)

3.3.5 Vegetation types recorded on site

The ecological assessment conducted for the Boulders Windfarm EIA describes the vegetation found within the proposed windfarm site, of which there is overlap with the study area.

Most of the study area has been transformed to agricultural land which is used for dryland cereal cropping. Very little indigenous vegetation remains in these areas with most vegetation being limited to drainage lines.

15

CES Environmental and Social Advisory Services

VREDENBERG POWERLINE

Two vegetation types have been described for the site: Degraded Strandveld and Intact Saldanha Granite Strandveld.

Degraded Strandveld

A few small patches of this vegetation type occur within the study area and only one patch will be affected by option 3 of the powerline.

This vegetation type is characterised by bushclumps interspersed with low growing shrubland. Common species recorded on site include Searsia glauca, Searsia incisa, Asparagus capensis, Trachyandra falcata, Galenia fruticosa Lycium ferocissimum, Solanum guineense, Chenopodium carinatum and Cissempelos capensis. The previous study conducted for the associated wind farm that was carried out by Todd (2018) also recorded Putterlickia pyracantha, Haemanthus coccineus, Oncosiphon suffruticosus, Pteronia divaricata, Seriphium plumosum, Tylecodon wallichii, Aspalathus hispida subsp. hispida, Calobota cytisoides, **Romulea saldanhensis** (EN), Ballota africana, **Adenogramma teretifolia** (VU), Oxalis hirta, **Oxalis suavis** (VU), Oxalis pes-caprae and Oxalis purpurea.

These fragments of vegetation are relatively degraded and occur as fragments within the site, the largest being approximately 20ha and the smallest being less than 2ha. They are therefore considered to be of moderate sensitivity.

Intact Saldanha Granite Strandveld

There is a large intact patch of Saldanha Granite Strandveld along the south west boundary of the project site with a few smaller patches south east of this. These patches of vegetation are characterised by low to moderately tall shrubland associated with granite outcrops and are reasonably intact (Plate 3-1 and 3-2). Common species recorded during the survey include Searsia glauca, Searsia incisa, Ruschia tecta, Passerina filiformis, Roepera morgsana, Nenax hirta subsp. calciphila (NT), Lycium ferocissimum, Aspalathus hispida subsp hispida, Calobota cytisoides, Euclea racemosa subsp. racemosa, Euphorbia burmannii, Pteronia divaricata, Seriphium plumosum, Pterocelastrus tricuspidatus, Putterlickia pyracantha, Olea exasperata, Eriocephalus racemosus var. racemosus, Asparagus declinatus, Asparagus capensis and Asparagus aethiopicus. The previous study conducted for the wind farm that was carried out by Todd (2018) also recorded **Oscularia vredenburgensis** (VU), Gnidia geminiflora, **Muraltia harveyana** (VU), Stipagrostis zeyheri, Tylecodon paniculatus, Maytenus oleoides, Drimia capensis, Asparagus rubicundus and Asparagus asparagoides.

These patches of remaining vegetation are considered to be important since 70% of this vegetation type has already been transformed and these areas should therefore be considered as areas of very high sensitivity.

Drainage Line Vegetation

There is a fair amount of erosion in a number of the drainage lines within the site. The vegetation associated with these features is mostly degraded and support low diversity. Dominant species include *Sarcocornia* spp. *Atriplex cinerea*, *Lycium cinereum*, *Suaeda inflata*, *Limonium equisetinum* and *Sporobolus virginicus (Plate 3-1)* (personal observations and Todd, 2018).

Although degraded, these features are important hydrological features and ecological corridors for the movement of species. Consequently they are considered to be areas of high sensitivity.

CES Environmental and Social Advisory Services

VREDENBERG POWERLINE



Plate 3-1: Photograph illustrating the vegetation associated with the drainage line in the foreground and the Saldanha Granite Strandveld on the slopes.

17



Plate 3-2: Photograph illustrating a patch of Saldanha Granite Strandveld on the left and croplands on the right.

18

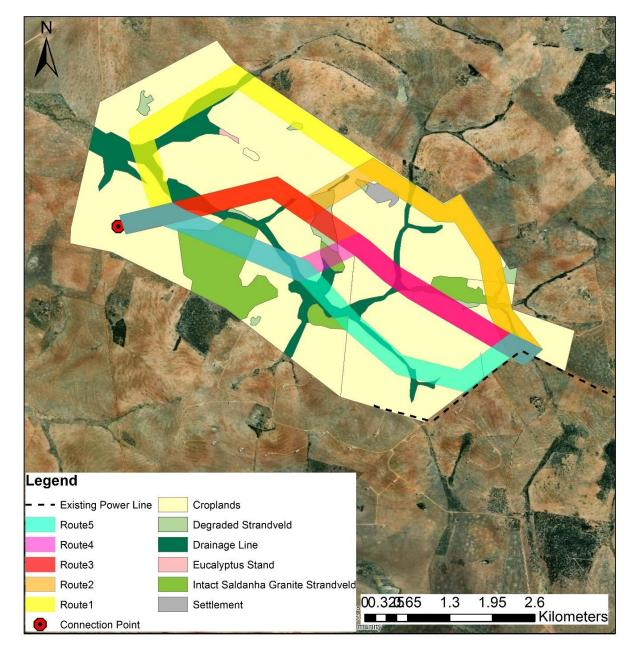


Figure 3-3: The vegetation types found on site.

3.4 SPECIES OF CONSERVATION CONCERN

A species list for the broader project area was generated using the Plants of southern Africa (POSA) database and this was compared to the species recorded on site.

Due to the time of the field survey, early flowering species may have not been detected however, details from the previous study conducted for the Boulders Wind Farm EIA indicate that Oxalis suavis (VU), Romulea saldanhensisis (EN), Oscularia vredenburgensis (VU), Adenogramma teretifolia (VU) and Muraltia harveyana (VU) were observed in near natural and natural fragments in the western part of the Boulders WEF site.



3.5 ALIEN SPECIES

Species listed as invasive alien plants on the National Environmental Management: Biodiversity Act, 2004 (Act No. 10 of 2004): Alien and Invasive Species Lists, 2016 were recorded in the broader study area (Table 3.1). Four species are listed as category 1b species; *Acacia saligna* (Port Jackson), *Acacia cyclops* (Rooikrans) and *Acacia longifolia* (long-leaf wattle) and *Eucalyptus* sp. Although not recorded on site due to the time of year, it is likely that *Echium plantagineum* (Patterson's curse), listed as a category 2 species, is also present.

Species	Common Name	Category	
Acacia saligna	Port Jackson	1b	
Echium plantagineum	Patterson's Curse	2	
Eucalyptus sp.	Eucalyptus	1b	
Acacia longifolia	Long-leaf wattle	1b	
Acacia cyclops	Rooikrans	1b	

Table 3-1: A list of alien species recorded on site.

The law requires that the landowner is responsible for preventing the spread of any species listed as Category 1b and 2. As such, these species must be removed from site.

3.6 DESCRIPTION OF THE FAUNA

South Africa is a diverse country, with approximately 1,663 terrestrial vertebrate faunal species of which 850 species are birds, 343 species are mammals, 350 species are reptiles and 120 species are amphibians spread across seven biomes and 122 million km². The Western Cape Province is home to approximately 153 reptile species, 55 amphibian species, 172 mammal species and 674 bird species (Turner & de Villers, 2017).

3.6.1 Reptiles

Of the 153 reptile's species that occur in the WC, 42 species have a distribution which coincides with the Boulders project area (Turner & de Villers, 2017). Approximately 29 of these have been recorded in QDS 3217DB and 3218CC within which the site is located (ADU, 2019) (Table 3.2).

The WC supports 21 threatened or near threatened reptile species and 22 endemic reptile species (Turner & Villiers, 2017). The project area intersects six (6) reptile SCC distribution (Table 3.2). One SCC has been confirmed and one other could occur in the project area (A-D; Figure 3-4), the remaining four are unlikely to occur due to the lack of habitat.

The Black Girdled Lizard (*Cordylus niger*) (**NT**) does not have a distribution that includes the site, it was however recorded on large granite outcrops dispersed throughout the project site (Todd, 2018).

Although recorded in 60km² of the project area (QDS 3217DB; 3218CC) the Cape Dwarf Chameleon, Gronovi's Dwarf Burrowing Skink and Kasner's Dwarf Burrowing Skink are unlikely to occur in the project area given the lack of habitat availability. The Cape Dwarf Chameleon (*Bradypodion pumilum*) (VU) is likely to be found in lowland and montane fynbos and renosterveld (Tolley, 2014), neither occurs on site and is thus considered unlikely to occur. Gronovi's Dwarf Burrowing Skink (*Scelotes gronovii*) (NT) and the Kasner's Dwarf Burrowing Skink (*Scelotes kasneri*) (NT) are associated with coastal dune habitat which does not occur in the project area. The Large-Scale Girdled Lizard (*Cordylus macropholis*) (NT) is endemic

CES Environmental and Social Advisory Services

to three isolated locations along the west coast was recorded at the Berg River Estuary IBA (BirdLife, 2019) (blue dot Figure 3-4E) and thus could possibly have a distribution that includes the project area, however, they prefer to use *Euphorbia* species and calcrete rocks as shelter (Bates, *et. al.* 2018) given only granite outcrops were recorded on site these are unlikely to occur.

	Common name	Scientific name	Red list category	Endemic
Α.	Cape Dwarf Chameleon	Bradypodion pumilum	Vulnerable	WC
В.	Gronovi's dwarf burrowing skink	Scelotes gronovii	Near Threatened	WC
C.	Kasner's dwarf burrowing skink	Scelotes kasneri	Near Threatened	WC
D	Cape Sand Skink	Psammophis leightoni	Least Concern	WC
E.	Large Scale Girdled Lizard	Cordylus macropholis	Least Concern	West Coast
F.	Black Girdled Lizard	Cordylus niger	Near Threatened	



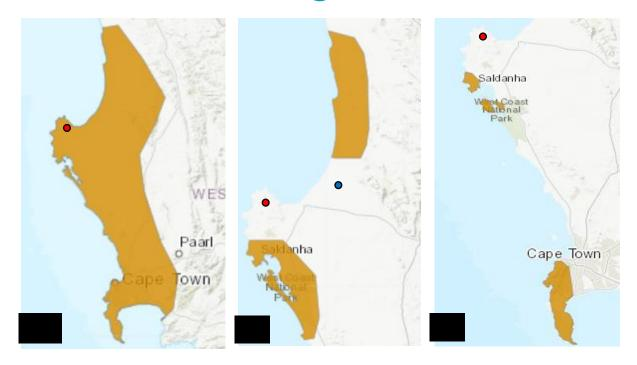


Figure 3-4: Reptiles Endemic to the Western Cape Province in relation to the project area (red circle) (IUCN, 2019).

3.6.2 Amphibians

Of the 60 species of amphibians known to occur in the Western Cape (Turner & de Villiers, 2017), 10 species have a distribution which coincides with the Boulders project area. Approximately 6 of these 10 species have been recorded within a 60km² area (QDS, 3217DB and 3218CC) within which the project area is located (ADU, 2019). The Cape River Frog (*Amietia fuscigula*) was recorded from a rock pool during the ecological study for the windfarm (Todd, 2018).

In total, 36 amphibian species are endemic to the Western Cape Province (Turner & de Villiers, 2017), and three of these have a distribution which includes the project area and could occur on site, namely the Cape Caco, Sand Rain Frog (*Breviceps rosei*) and Cape Sand Toad (*Vandijkophrynus angusticeps*) (Table 3-3).

The WC supports 15 SCC, one (1) of which may occur within the project area, namely the Cape Caco (*Cacosternum capense*) and is listed as Near Threatened and endemic. The ADU (2019) have two confirmed recordings of the Cape Caco within a 30km² radius of the site (QDS 3218CC). The Cape Caco is restricted to low-lying, flat or gently undulating areas with poorly drained clay or loamy soils such as shallow, temporary rain-filled depressions, pans or cultivated land. This habitat type is present on site and is described as Inland Pans vegetation type and can be seen in Plate 3-1 above.

	Common name	Scientific name	Red list category	Endemic
Α.	Cape Caco	Cacosternum capense	Vulnerable	Х
В.	Sand Rain Frog	Breviceps rosei	Least Concern	Х
C.	Cape Sand Toad	Vandijkophrynus angusticeps	Least Concern	Х

Table 3-3: Threatened & Endemic Amphibians species with a distribution that includes the site



Figure 3-5: Amphibians Endemic to the Western Cape Province in relation to the project area (red circle) (IUCN, 2019).

3.6.3 Mammals

The WC is home to 172 mammal species, 74 of which have a distribution which includes the Boulders Project Area. Approximately 48 mammal species have been recorded in QDS 3217DB and 3218CC within which the project area is located (ADU, 2018). Three mammal species were sited during the site visit in May 2019, namely, a herd of Springbok, approximately five Grey Rhebok individuals and a Steenbok skull. A Cape Rock Hyrax was by the Avifaunal specialist (Arcus, 2019).

The Western Cape has 24 threatened mammal species and 13 near threatened species (Birss, 2017). Four (4) vulnerable species and four (4) Near-Threatened species have a distribution which includes the project area (Table 3-4). Of these one was confirmed to occur onsite Grey Rhebok (*Pelea capreolus*) (NT) and the Spectacled Dormouse (NT) (*Graphiurus ocularis*) could occur in the rocky outcrop habitat. The remaining six species are unlikely to occur due to lack of habitat availability.

Common name	Species name	Conservation status (IUCN/CITES)
Leopard	Panther pardus	Vulnerable C1
Bontebok	Damaliscus pygargus pygargus	VU (B2ab(ii)+DI)
Grant's golden mole	Eremitalpa granti	VU (B1ab(iii) + B2ab(iii))
White-tailed rat	Mystromys albicaudatus	VU (C2a(i))
Grey Rhebok	Pelea capreolus	Near threatened A2b
Spectacled Dormouse	Graphiurus ocularis	Near threatened A2bc
Serval	Lontailurus sonval	Near threatened
Servar	Leptailurus serval	B2ab(ii,iii,iv,v) + C2a(i)
African Clawless Otter	Aonyx capensis	Near threatened c2A(i)

Table 3-4: Threatened Mammal S	pecies with a distribution	that includes the site
Table 3-4. The calched Mannhal 0		

Eight (8) mammal species are endemic to the Western Cape and ten (10) are near endemic. Two (2) endemic and four (4) near endemic mammal species have distribution ranges that

23

extent through the project site (Table 3-5), however, only the Cape Golden Mole (*Chrysochloris asiatica*) is expected to occur in the project area.

Table 3-5: Endemic and Near-endemics WC Mammals with a distrib	oution that includes the site
--	-------------------------------

Common name	Species name	Conservation status		
Endemic to Western Cape				
Cape Spiny Mouse	Acomys subspinosus	Least Concern		
Cape Dune Mole Rat	Bathyergus suillus	Least Concern		
Near-endemic to Western Cape				
Cape Golden Mole	Chrysochloris asiatica	Least Concern		
Grant's golden mole	Eremitalpa granti granti	Vulnerable		
Cape Molerat	Georychus capensis	Least Concern		
Verreaux's Mouse	Myomyscus verreauxi	Least Concern		



4.1 CRITICAL BIODIVERSITY AREAS

The Western Cape Biodiversity Spatial Plan (WCBSP) is a spatial tool used to identify biodiversity priority areas in the Western Cape and provide information and land use guidelines that should be used to aid in conserving biodiversity features of the Western Cape.

The 2017 WCBSP was assessed to determine whether the site falls within priority areas. It was determined that the powerlines cross areas designated as Critical Biodiversity Area 1 (CBA1), Ecological Support Area 1 (ESA1) and Ecological Support Area 2 (ESA2) (Figure 4-1).

CBA's are defined as "areas of high biodiversity and ecological value and need to be kept in a natural or near-natural state, with no further loss of habitat or species" (WCBSP Handbook, 2017). The provided map distinguishes between CBA 1 areas, which are those that are likely to be in a natural condition, and CBA 2 areas, which are areas that are potentially degraded or represent secondary vegetation. The ground truthing survey confirmed that the CBA areas are CBA 1 areas as they are mostly intact.

ESA's are "Areas that are not essential for meeting biodiversity targets, but that play an important role in supporting the functioning of PAs or CBAs and are often vital for delivering ecosystem services. They support landscape connectivity, encompass the ecological infrastructure from which ecosystem goods and services flow, and strengthen resilience to climate change." ESA's should be maintained in a functional and natural state although some habitat loss may be acceptable. As with the CBAs, a distinction is made between ESA 1 that are areas in a natural, near natural or moderately degraded condition and ESA 2 which are degraded and need to be restored. The groundtruthing survey confirmed that the majority of the ESA's are ESA 2 areas as they mostly degraded.

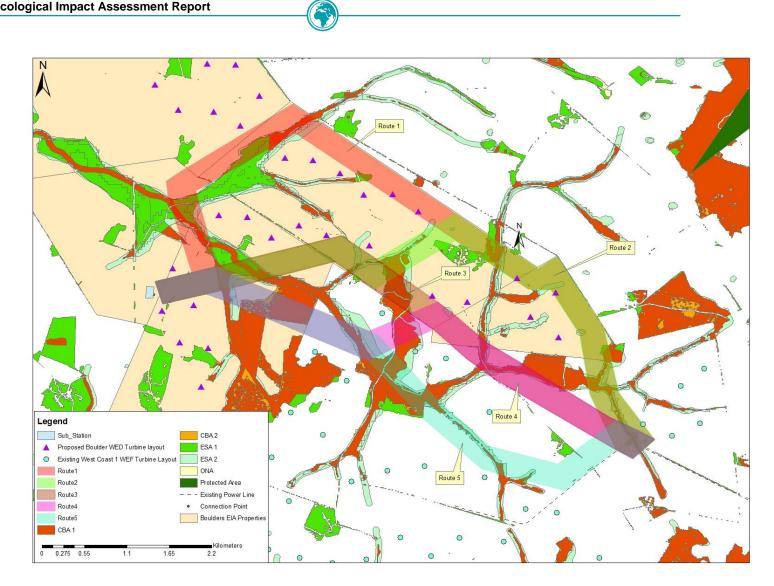


Figure 4-1: Map illustrating the Critical Biodiversity Areas and Ecological Support Areas within the study area.

26

CES Environmental and Social Advisory Services



4.2 SENSITIVITY ANALYSIS

The sensitivity map was developed using available spatial planning tools as well as by identifying areas of high, medium and low sensitivity based on the site survey (Figure 4-1).

Areas of **high sensitivity** include:

- Process areas such as rivers, wetlands and streams that are important for ecosystem functioning, including surface and ground water as well as animal and plant dispersal;
- Areas that have a high species richness;
- Areas that are not significantly impacted, transformed or degraded by current land use; and
- Areas that contain the majority of species of conservation concern found in the area and may contain high numbers of globally important species, or comprise part of a globally important vegetation type.

Areas of **medium sensitivity** include:

- Areas that still provide a valuable contribution to biodiversity and ecosystem functioning despite being degraded;
- Degraded areas that still have a relatively high species richness; and
- Degraded areas that still contain species of conservation concern.

Areas of **low sensitivity** include:

- Areas that are highly impacted by current land use and provide little value to the ecosystem; and
- Highly degraded areas that are unlikely to harbour any species of conservation concern.

4.3 SITE SENSITIVITY

The Saldanha Granite Strandveld patches are nearly intact and have a high species diversity. Given that 70% of this vegetation type is transformed and because it is listed as Endangered, it has been assigned a sensitivity of "Very High". These areas should be considered no-go areas and infrastructure must not be placed in these areas.

Although degraded, the drainage lines within the site act as important ecological corridors that link areas of natural vegetation allowing for the movement of faunal species and dispersal of seeds.

The degraded Strandveld still has a relatively high species diversity and provides important refugia for the remaining fauna that occur within the site. This vegetation type has been assigned a moderate sensitivity.

The degraded croplands have been assigned a low sensitivity as these areas have been completely transformed.

Figure 4-1 illustrates the location of areas with a very high, high, moderate and low sensitivity.

27

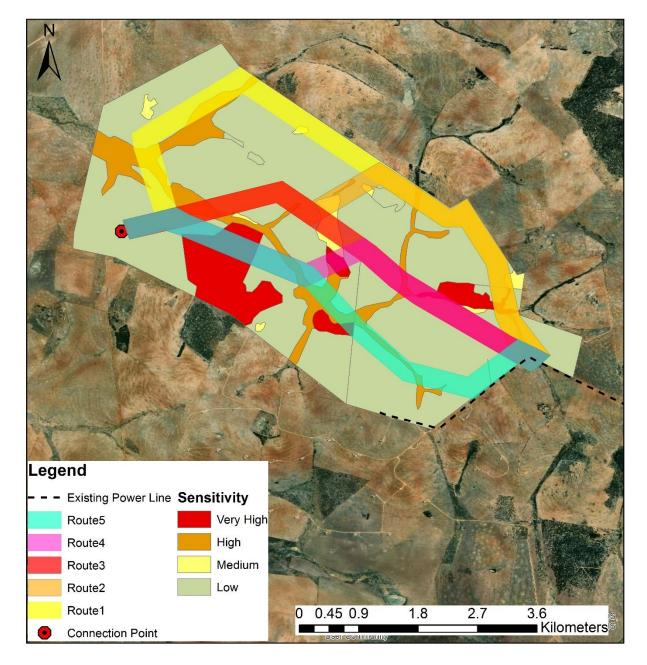


Figure 4-2: Sensitivity map showing areas of high, moderate and low sensitivity.

5 IMPACT IDENTIFICATION AND ASSESSMENT

The study that has been undertaken provides the necessary information to assess the impacts of the project on the ecology of the area at the appropriate spatial and temporal scales. The full impacts table has been included in Appendix E.

5.1 CONSTRUCTION PHASE

This phase assesses the impacts associated with the construction of the 132kv powerline that will link the proposed WEF to the national grid.

5.1.1 Impact 1: Loss of Vegetation Communities

There will be some loss of vegetation along the selected route alternative as a result of clearing for the powerline pylons. However, the impacts will differ for each route and vegetation type and consequently these have been assessed separately.

Cause and comment:

Impact 1a: Loss of Degraded Strandveld

Alternatives 1, and 2 might result in the small loss of this vegetation type in the north east portion of the site, the loss of which will be slight and localised, resulting in an impact of LOW NEGATIVE Significance.

Alternatives 3, 4 and 5 will result in a negligible loss of this vegetation type as these alternatives do not cross this vegetation type.

Impact 1b: Loss of Saldanha Granite Strandveld

Alternatives 1, 2 and 3 may have a very slight impact on small patches of Saldanha Granite Stranveld at a localised level. The overall impact of these lines on this vegetation type will be LOW NEGATIVE.

Alternatives 4 and 5 will traverse through a large patch of intact Saldanha Granite Strandveld which, given its conservation status, will have a severe impact at the scale of the study area. The overall impact of these two alternatives will be HIGH NEGATIVE. Mitigation measures are difficult to achieve for these two routes and the impact will therefore remain HIGH NEGATIVE even after mitigation measures have been implemented.

Impact 1c: Loss of Drainage line vegetation

Alternatives 1 and 5 will have a moderate impact on this vegetation type at a localised scale, as these powerlines will cross a number of drainage lines. The overall significance of this impact will be MODERATE NEGATIVE.

Alternatives 2, 3 and 4 will have a slight impact at a localised scale. The overall significance of this impact will be LOW NEGATIVE.

These impacts have been assessed with a high level of confidence.



Impact	Before Mitigation	After Mitigation		
Impact 1a: Loss of Degraded Strandveld				
Alternative 1 and 2	LOW NEGATIVE	LOW NEGATIVE		
Alternative 3, 4 and 5	NEGLIGIBLE	NEGLIGIBLE		
Impact 1b: Loss of Saldanha Granite Strandveld				
Alternative 1, 2 and 3	LOW NEGATIVE	LOW NEGATIVE		
Alternative 4 and 5	HIGH NEGATIVE	HIGH NEGATIVE		
Impact 1c: Loss of Drainage Line Vegetation				
Alternative 1 and 5	MODERATE NEGATIVE	MODERATE NEGATIVE		
Alternative 2, 3 and 4	LOW NEGATIVE	LOW NEGATIVE		

Mitigation and Management:

Although the loss of vegetation will be permanent, the following recommendations during construction will mitigate further loss:

- For all alternatives, the monopoles must be located outside of the Saldanha Granite Strandveld patches to reduce the impact of the infrastructure on this vegetation type.
- Where feasible, all monopoles must be located outside of natural vegetation.
- Clearing must be kept to a minimum.
- Top soil (20 cm, where possible) must be collected and used elsewhere on the property and for the rehabilitation of lay down areas and construction footprints no longer required during the operational phase.
- Lay down areas must not be located in the Saldanha Granite Strandveld, Drainage Line vegetation or Degraded Strandveld.
- Employees must be prohibited from making fires.
- An alien management plan must be designed and implemented to prevent the spread of alien species.

5.1.2 Impact 2: Loss of Biodiversity

Cause and comment:

Clearing for the construction of the monopoles will result in the loss of biodiversity. The loss of biodiversity will vary for each alternative and these have therefore been assessed separately.

Alternatives 1, 2 and 3 will result in the least loss of biodiversity as these routes traverse mainly croplands and the monopoles can be positioned to avoid areas of indigenous vegetation.

Since alternatives 4 and 5 traverse the patch of intact Saldanha Granite Strandveld, the construction of the monopoles within this vegetation type will result in the direct loss of biodiversity and faunal habitat. This will also cause further fragmentation which will indirectly result in the further loss of biodiversity.



Impact 2: Loss of Biodiversity (Fauna and Flora)			
	Before mitigation	After mitigation	
Alternative 1, 2 and 3	LOW NEGATIVE	LOW NEGATIVE	
Alternative 4 and 5	HIGH NEGATIVE	HIGH NEGATIVE	

- Where feasible, pylons should be located outside of the remaining vegetation fragments, specifically the Saldanha Granite Strandveld.
- Alternatives 4 and 5 should be avoided;
- Prohibit all employees from harvesting plants;
- Prohibit open fires;
- An ECO must be employed to demarcate areas for use during construction, and to ensure that the construction activities remain within the designated area and that no unauthorised activities occur outside of the construction footprint.
- All clearing activities must deploy search and rescue teams in front of clearing machinery to assist in relocating slower moving faunal species e.g. tortoises out of the clearing path and relocating to No-Go zone.
- Speed restrictions for all project vehicles (40km/h is recommended) should be in place to reduce road kills of fauna killed on the project roads.
- Prevent employees from killing snakes through environmental training and awareness.
- Any trenches built must have slopes that allow fauna that fall in to escape and must be backfilled.
- Any contractor employed for development work must ensure that no faunal species are disturbed, trapped, hunted or killed by them and their team during the construction phase. Conservation-orientated clauses should be built into contracts for construction personnel, complete with penalty clauses for non-compliance.

5.1.3 Impact 3: Loss of Species of Conservation Concern

Cause and comment:

Although no SCC were recorded during the site visit, the previous survey which took place during the flowering period, recorded five species of conservation concern. These species are highly likely to occur within the fragments of natural vegetation remaining on the site and probably went undetected due to the time of year this survey was conducted.

For reasons discussed above under impact 2, alternatives 1, 2 and 3 are unlikely to result in the loss of species of conservation concern given that these powerline options cross small fragments of indigenous vegetation and during the design phase, the monopoles can be positioned to avoid these areas. The significance of this impact on these routes is therefore LOW NEGATIVE.

Alternatives 4 and 5 cross through the Saldanha Granite Strandveld and it is probable that this will result in the permanent loss of some SCC within the study area. and as such the significance of the impact is likely to be HIGH NEGATIVE.



Impact 3: Loss of Species of Conservation Concern (Flora and Fauna)			
	Before mitigation	After mitigation	
Alternative 1, 2 and 3	LOW NEGATIVE	LOW NEGATIVE	
Alternative 4 and 5	HIGH NEGATIVE	HIGH NEGATIVE	

Impacts on these species can be avoided by ensuring the that project infrastructure does not occur within any areas of high and very high sensitivity.

Refer to mitigation measures listed under impact 2.

5.1.4 Impact 4: Habitat Fragmentation

Cause and comment:

Fragmentation is one of the most significant impacts on biodiversity as it creates breaks in previously continuous vegetation, causing a reduction in the gene pool and a decrease in species richness and diversity. This impact occurs when more and more areas are cleared for agriculture and development resulting in the isolation of functional ecosystems, which results in reduced biodiversity and reduced movement due to the absence of ecological corridors.

Edge effects may occur along the boundary of development and roads which may further compound the impacts associated with fragmentation and further reduce population numbers to below sustainable thresholds, potentially causing local extinctions.

The proposed development occurs within a highly fragmented system with remnant patches of vegetation scattered throughout the general area. However, although degraded, the drainage lines function as important ecological corridors linking these fragmented patches of vegetation ensuring that seed dispersal and faunal movement between areas is still possible. It is also important to note that although cultivation fields are no longer natural, they still permit and facilitate the movement of faunal and in some cases act as sources of food. The cultivated areas therefore still contribute towards the ecological function of the landscape.

The overall impact significance alternative of routes 1, 2 and 3 will be LOW NEGATIVE as these routes are located mostly through transformed areas. However, the impact associated with alternatives 4 and 5 will be HIGH NEGATIVE before and after mitigation.



Impact 4: Habitat Fragmentation			
	Before mitigation	After mitigation	
Alternative 1, 2 and 3	LOW NEGATIVE	LOW NEGATIVE	
Alternative 4 and 5	HIGH NEGATIVE	HIGH NEGATIVE	

- Connectivity between patches of natural vegetation must be maintained. Project infrastructure such as the monopoles must therefore not be located within any drainage lines.
- It is recommended that a buffer of 20m be placed around the drainage lines and infrastructure be placed outside of these areas.
- Project infrastructure should not cause further fragmentation within the remaining patches of vegetation. Infrastructure must therefore not be located in areas designated as having a very high sensitivity and must avoid areas of high and moderate sensitivity where feasible.

5.2 OPERATION PHASE

5.2.1 Impact 5: Invasion of Alien Plant Species

Cause and comment:

The site is already infested with invasive alien species and other weedy species. Further disruption of the site could exacerbate the infestation of alien species unless these are controlled. Areas that are disturbed during the construction phase are vulnerable to infestations unless rehabilitated to prevent invasive alien plant species from becoming established.

The impact of alien invasive plants on areas traversed by alternatives 1, 2 and 3 will be moderately severe with an overall significance of MODERATE NEGATIVE before mitigation. However, mitigation measures are easily achievable and if implemented this can be reduced to a significance of LOW NEGATIVE.

The impact of alien invasive plants on areas traversed by alternative routes 4 and 5 will be severe and will have an overall significance of HIGH NEGATIVE before mitigation. However, mitigation is easily achievable for this impact and if measures are implemented correctly this can be reduced to MODERATE NEGATIVE.



Impact 5: Invasion of Alien Plant Species			
	Before mitigation	After mitigation	
Alternative 1, 2 and 3	MODERATE NEGATIVE	LOW NEGATIVE	
Alternative 4 and 5	HIGH NEGATIVE	MODERATE NEGATIVE	

• An invasive alien plant management plan must be designed and implemented to remove the alien species within the areas disturbed by construction activities. This plan must designate management units and prescribe the most effective method of removing the species.

5.3 CUMULATIVE IMPACTS

Cumulative impacts are defined as those "that result from the incremental impact, on areas or resources used or directly impacted by the project, from other existing, planned or reasonably defined developments at the time the risks and impact identification process is conducted." (IFC, 2012).

To assess the cumulative impacts the powerline will have on the animal and plant species it is necessary to identify developments that are similar in nature. The following projects and proposed developments have been identified:

- Boulders Wind Energy Facility
- West Coast 1 Wind Farm and associated infrastructure (powerlines, substation etc)

The *unmitigated* cumulative impacts associated with the powerline include the following:

- Loss of vegetation communities (through direct clearing) at a regional scale will be exacerbated;
- Loss of biodiversity and Species of Conservation Concern will be exacerbated to the point where local extinctions in the province could be expected;
- Invasion of alien plant species will be exacerbated.
- Habitat fragmentation will be exacerbated a regional scale.



6.1 CONCLUSIONS AND RECOMMENDATIONS

This ecological study assessed the impacts associated with each of the 5 alternative powerline routes. A summary showing the number of impacts for each alternative has been included in Table 6-1 below.

Alternatives 1, 2 and 3 had no impacts of high significance since these routes traverse areas that are mostly transformed. Most of the impacts for these three routes are low.

Alternatives 4 and 5 traverse an intact area of Saldanha Granite Strandveld. Given that this vegetation type is listed as endangered and most of it has already been transformed, impacts within this vegetation type are typically of high and moderate significance and are difficult to mitigate.

Alternative	No. of High	n Impacts	No. of	Moderate	No. of Low Impacts	
			Impacts			
	Pre	Post	Pre	Post	Pre	Post
Alternative 1	0	0	2	1	5	6
Alternative 2	0	0	1	0	6	7
Alternative 3	0	0	1	0	5	6
Alternative 4	5	4	0	1	1	1
Alternative 5	5	4	1	2	0	0

Table 6-1: Summary of impacts for each powerline alternative pre- and post-mitigation

6.2 OPINION OF THE SPECIALIST

Alternative 1, 2 and 3 are acceptable from an ecological perspective. For these routes, it is recommended that where feasible the monopoles are positioned outside of the remaining natural vegetation and drainage lines in order to reduce the impact on these areas. These are the three preferred alternatives from an ecological perspective.

Alternatives 4 and 5 should be avoided and if they can't be avoided then should be realigned to avoid locating any infrastructure with the intact patch of Saldanha Granite Strandveld.

It is recommended that the following conditions are included as part of the Environmental Authorisation:

- An invasive alien species plan is implemented and monitored by the appointed ECO.
- No infrastructure or activities must not occur within the intact patch of Saldanha Granite Strandveld
- No powerline infrastructure must be located within drainage lines or within 20 metre buffers either side of the drainage line taken from the highest water level mark.

CES Environmental and Social Advisory Services

7 REFERENCES

Arcus Consultancy Services South Africa (PTY) Ltd . 2019. Proposed 132kV Grid Connection for the Boulders Wind Energy Facility: Avifaunal Impact Assessment.

Animal Demography Unit (2018). AmphibianMAP Virtual Museum. Accessed at http://www.adu.org.za/?vm=ReptileMAP

BirdLife International (2019) Important Bird Areas factsheet: Berg River Estuary. Downloaded from <u>http://www.birdlife.org</u> on 10/06/2019.

BirdLife International (2019) Important Bird Areas factsheet: West Coast National Park and Saldanha Bay islands. Downloaded from <u>http://www.birdlife.org</u> on 10/06/2019.

Birss, C. 2017. Mammals. In. Turner, A.A. (ed.) 2017. Western CAPE Province State of Biodiversity 2012. CapeNature Scientific Services, Stellenbosch.

International Finance Corporation. 2019. Good practice Handbook: Cumulative Impact Assessment and Management. Washington DC, USA

Maree, K.S. and Vromans, D.C. 2010. The Biodiversity Sector Plan for the Saldanha Bay, Bergrivier, Cederberg and Matzikama Municipalities:Supporting land-use planning and decision-making in Critical Biodiversity Areas and Ecological Support Areas. Produced by CapeNature as part of the C.A.P.E. Fine-scale Biodiversity Planning Project. Kirstenbosch

Mucina, L. & Rutherford, M.C. (eds) 2006. *The vegetation of South Africa, Lesotho and Swaziland.* Strelitzia 19. South African National Biodiversity Institute, Pretoria.

National Environmental Management: Biodiversity Act No. 10 of 2004. Available at: <u>https://www.environment.gov.za/sites/default/files/legislations/nema_amendment_act10.pdf</u> (Accessed: 6 June 2019)

National Environmental Management: Biodiversity Act No. 10 of 2004 – Alien and Invasive Species Lists, 2016. Available at: <u>https://www.environment.gov.za/sites/default/files/gazetted_notices/nemba10of2004_alienan</u> <u>dinvasive_specieslists2016_0.pdf</u> (Accessed: 6 June 2019)

Nature Conservation Ordinance No. 19 of 1974.

Pool-Stanvliet, R., Duffell-Canham, A., Pence, G. & Smart, R. 2017. The Western Cape Biodiversity Spatial Plan Handbook. Stellenbosch: CapeNature.

Todd, S. 2018. Boulders Wind Farm near Vredenburg: Fauna & Flora Specialist Impact Assessment Report.

Tolley, K. 2017. *Bradypodion pumilum*. The IUCN Red List of Threatened Species 2017: e.T42683517A110305397. <u>http://dx.doi.org/10.2305/IUCN.UK.20171.RLTS.T42683517A110</u> 305397.en. Downloaded on **06 May 2018**.

Turner, A.A. & de Villers, A.L. 2017. Amphibians. In. Turner, A.A. (ed.) 2017. Western CAPE Province State of Biodiversity 2012. CapeNature Scientific Services, Stellenbosch.



Family	Scientific Name	Conservation Status
Aizoaceae	Lampranthus vernalis	NT
Aizoaceae	Mesembryanthemum canaliculatum	
Apocynaceae	Quaqua incarnata	LC
Iridaceae	Moraea calcicola	EN
Scrophulariaceae	Manulea rubra	LC
Brassicaceae	Heliophila sp.	
Asteraceae	Didelta carnosa	LC
Iridaceae	Romulea flava	
Aizoaceae	Ruschia sp.	
Aizoaceae	Apatesia helianthoides	LC
Aizoaceae	Lampranthus scaber	EN
Boraginaceae	Echiostachys spicatus	EN
Apiaceae	Capnophyllum africanum	NT
Aizoaceae	Tetragonia fruticosa	LC
Poaceae	Spartina maritima	LC
Restionaceae	Willdenowia incurvata	LC
Hypoxidaceae	Pauridia longituba	EN
Proteaceae	Serruria decipiens	VU
Fabaceae	Aspalathus ericifolia	LC
Crassulaceae	Crassula dejecta	
Hyacinthaceae	Lachenalia longibracteata	
Crassulaceae	Crassula thunbergiana	
Plumbaginaceae	Limonium acuminatum	VU
Asteraceae	Osteospermum grandiflorum	LC
Aizoaceae	Antimima sp.	
Asteraceae	Arctotheca calendula	LC
Poaceae	Polypogon monspeliensis	NE
Asteraceae	Rhynchopsidium pumilum	LC
Anacardiaceae	Searsia glauca	
Poaceae	Dactylis glomerata	NE
Lamiaceae	Stachys arvensis	
Asteraceae	Cotula pusilla	VU
Primulaceae	Anagallis arvensis	
Asteraceae	Dimorphotheca pluvialis	LC
Iridaceae	Babiana tubulosa	NT
Aizoaceae	Lampranthus stipulaceus	LC
Rutaceae	Diosma aspalathoides	NT
Poaceae	Pennisetum clandestinum	NE
Fabaceae	Aspalathus hispida	
Restionaceae	Thamnochortus spicigerus	LC

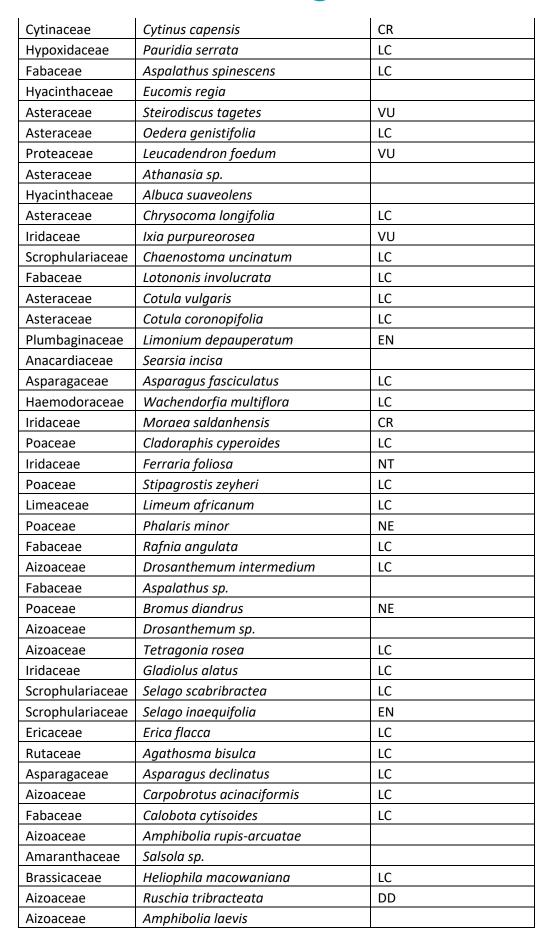




Aizoaceae	Ruschia klipbergensis	DD
Asteraceae	Pseudognaphalium luteoalbum	LC
Asteraceae	Dimorphotheca sinuata	LC
Molluginaceae	Pharnaceum elongatum	LC
Asteraceae	Othonna arborescens	LC
Juncaginaceae	Triglochin buchenaui	
Hyacinthaceae	Lachenalia paucifolia	
Onagraceae	Oenothera rosea	
Aizoaceae	Mesembryanthemum articulatum	
Asphodelaceae	Bulbine praemorsa	LC
Campanulaceae	Wahlenbergia sp.	
Fabaceae	Podalyria sericea	VU
Fabaceae	Lotus corniculatus	
Verbenaceae	Verbena officinalis	
Salicaceae	Populus sp.	
Asteraceae	Arctotis acaulis	LC
Plantaginaceae	Veronica agrestis	NE
Theophrastaceae	Samolus porosus	LC
Rubiaceae	Nenax hirta	NT
Geraniaceae	Pelargonium lobatum	LC
Poaceae	Paspalum sp.	
Oxalidaceae	Oxalis hirta	
Juncaginaceae	Triglochin bulbosa	
Fabaceae	Otholobium bolusii	NT
Amaranthaceae	Sarcocornia perennis	
Aizoaceae	Galenia africana	LC
Aizoaceae	Drosanthemum floribundum	LC
Proteaceae	Leucadendron stellare	CR
Asteraceae	Leucanthemum vulgare	
Asteraceae	Eriocephalus racemosus	LC
Iridaceae	Moraea albiflora	LC
Solanaceae	Physalis peruviana	
Proteaceae	Leucospermum tomentosum	VU
Aizoaceae	Antimima aristulata	VU
Fabaceae	Wiborgia sp.	
Iridaceae	Gladiolus orchidiflorus	LC
Asteraceae	Helichrysum cochleariforme	NT
Santalaceae	Thesium sp.	
Hyacinthaceae	Ornithogalum juncifolium	
Malvaceae	Hermannia sp.	
Hyacinthaceae	Albuca sp.	
Iridaceae	Babiana ringens	LC
Asteraceae	Pteronia divaricata	LC
Scrophulariaceae	Nemesia affinis	LC
Sciopilulailaceae	iveritesia ajjiriis	



Iridaceae	Freesia viridis	NT
Asteraceae	Felicia filifolia	LC
Valerianaceae	Centranthus ruber	
Amaranthaceae	Halopeplis sp.	
Zygophyllaceae	Roepera flexuosa	
Asteraceae	Oedera uniflora	LC
Oxalidaceae	Oxalis multicaulis	LC
Iridaceae	Babiana ambigua	LC
Juncaginaceae	Triglochin sp.	-
Asteraceae	Gnaphalium sp.	
Orchidaceae	Pterygodium catholicum	LC
Amaryllidaceae	Gethyllis afra	LC
Poaceae	Aira cupaniana	NE
Orchidaceae	Satyrium odorum	LC
Molluginaceae	Adenogramma teretifolia	VU
Asteraceae	Bolandia elongata	LC
Melianthaceae	Melianthus elongatus	LC
Campanulaceae	Wahlenbergia adpressa	LC
Campanulaceae	Wahlenbergia androsacea	LC
Anacardiaceae	Searsia undulata	
Hyacinthaceae	Lachenalia pusilla	
Hypoxidaceae	Empodium veratrifolium	EN
Rubiaceae	Galium tomentosum	LC
Scrophulariaceae	Zaluzianskya parviflora	NT
Iridaceae	Watsonia tabularis	LC
Asphodelaceae	Trachyandra scabra	LC
Caryophyllaceae	Silene ornata	
Fabaceae	Indigofera incana	LC
Scrophulariaceae	Oftia revoluta	LC
Aizoaceae	Ruschia tumidula	LC
Asteraceae	Helichrysum bachmannii	VU
Asphodelaceae	Trachyandra muricata	LC
Plumbaginaceae	Limonium peregrinum	LC
Brassicaceae	Barbarea verna	
Asteraceae	Gazania sp.	
Fabaceae	Otholobium sp.	
Crassulaceae	Crassula expansa	
Scrophulariaceae	Pseudoselago spuria	LC
Fabaceae	Calobota lotononoides	NT
Aizoaceae	Mesembryanthemum junceum	
Poaceae	Ehrharta calycina	LC
Apiaceae	Dasispermum suffruticosum	LC
Aizoaceae	Disphyma crassifolium	LC
Poaceae	Tribolium echinatum	LC





Asteraceae	Amellus tenuifolius	LC
Hyacinthaceae	Lachenalia mutabilis	
Crassulaceae	Crassula expansa	
Iridaceae	Babiana nana	EN
Asteraceae	Helichrysum tricostatum	NT
Amaranthaceae	Sarcocornia perennis	LC
Plumbaginaceae	Limonium kraussianum	LC
Salicaceae	Salix mucronata	LC
Asteraceae	Arctotis sp.	
Amaranthaceae	Sarcocornia mossiana	LC
Lamiaceae	Salvia africana	
Gentianaceae	Orphium frutescens	LC
Poaceae	Lolium rigidum	NE
Colchicaceae	Colchicum capense	
Scrophulariaceae	Selago glabrata	LC
Asteraceae	Senecio arenarius	LC
Apiaceae	Annesorhiza grandiflora	LC
Fabaceae	Melolobium candicans	LC
Scrophulariaceae	Hebenstretia dentata	LC
Aizoaceae	Cheiridopsis rostrata	VU
Santalaceae	Thesium elatius	LC
Poaceae	Parapholis incurva	NE
Iridaceae	Romulea elliptica	EN
Thymelaeaceae	Passerina corymbosa	LC
Amaranthaceae	Chenolea diffusa	
Scrophulariaceae	Hebenstretia parviflora	LC
Brassicaceae	Raphanus raphanistrum	
Asteraceae	Leysera gnaphalodes	LC
Anacardiaceae	Searsia dissecta	
Oxalidaceae	Oxalis burtoniae	VU
Fabaceae	Calobota angustifolia	LC
Asparagaceae	Asparagus rubicundus	LC
Santalaceae	Thesium patulum	LC
Iridaceae	Romulea barkerae	EN
Asteraceae	Arctotheca populifolia	LC
Proteaceae	Leucadendron thymifolium	CR
Orchidaceae	Pterygodium orobanchoides	LC
Iridaceae	Moraea macrocarpa	LC
Fabaceae	Melolobium aethiopicum	LC
Scrophulariaceae	Hebenstretia repens	LC
Asteraceae	Cotula sp.	
Poaceae	Bromus pectinatus	LC
Aizoaceae	Mesembryanthemum pallens	-
Asteraceae	Cotula bipinnata	LC





Asphodelaceae	Aloe framesii	NT
Hyacinthaceae	Ornithogalum maculatum	
Boraginaceae	Myosotis discolor	
Fabaceae	Indigofera venusta	LC
Hypoxidaceae	Pauridia alba	VU
Aizoaceae	Ruschia pungens	DD
Malvaceae	Anisodontea biflora	VU
Aizoaceae	Jordaaniella dubia	LC
Plumbaginaceae	Limonium sp.	
Poaceae	Poa annua	NE
Fabaceae	Lessertia frutescens	LC
Caryophyllaceae	Silene rigens	NT
Iridaceae	Gladiolus jonquilliodorus	EN
Aizoaceae	Carpobrotus edulis	
Ranunculaceae	Ranunculus multifidus	LC
Caryophyllaceae	Spergularia media	
Apocynaceae	Orbea variegata	LC
Poaceae	Lophochloa pumila	NE
Aizoaceae	Aizoon rigidum	LC
Asteraceae	Berkheya heterophylla	
Malvaceae	Hermannia pinnata	LC
Iridaceae	Ixia calendulacea	LC
Aizoaceae	Lampranthus variabilis	DD
Aizoaceae	Lampranthus amoenus	EN
Amaryllidaceae	Gethyllis lanuginosa	LC
Fabaceae	Rhynchosia ferulifolia	LC
Aizoaceae	Tetragonia chenopodioides	LC
Iridaceae	Romulea rosea	
Haemodoraceae	Wachendorfia paniculata	LC
Rutaceae	Agathosma sp.	
Iridaceae	Ferraria parva	EN
Poaceae	Holcus lanatus	NE
Poaceae	Phalaris aquatica	NE
Malvaceae	Hermannia scordifolia	LC
Geraniaceae	Pelargonium hirtum	LC
Apiaceae Scrophulariaceae	Cynorhiza typica Nemesia bicornis	LC LC
		NE
Asparagaceae	Asparagus exuvialis	NE
Poaceae	Lolium perenne	
Asparagaceae	Asparagus lignosus	LC
Scrophulariaceae	Diascia diffusa	LC
Orthotrichaceae	Orthotrichum diaphanum	
Fabaceae	Podalyria sp.	
Scrophulariaceae	Oftia africana	LC





Iridaceae	Hesperantha saldanhae	CR
Poaceae	Pentameris barbata	LC
Fabaceae	Wiborgia obcordata	LC
Aizoaceae	Tetragonia spicata	LC
Cyperaceae	Carex sp.	
Juncaceae	Juncus tenuis	
Poaceae	Ehrharta brevifolia	LC
Scrophulariaceae	Manulea thyrsiflora	LC
Asphodelaceae	Trachyandra ciliata	LC
Zygophyllaceae	Roepera morgsana	
Crassulaceae	Crassula decumbens	
Brassicaceae	Heliophila refracta	LC
Polygalaceae	Muraltia sp.	
Lobeliaceae	Lobelia setacea	LC
Euphorbiaceae	Euphorbia peplus	NE
Ericaceae	Erica inaequalis	LC
Poaceae	Agrostis sp.	
Zygophyllaceae	Roepera spinosa	
Poaceae	Bromus catharticus	NE
Thymelaeaceae	Struthiola fasciata	LC
Asteraceae	Helichrysum litorale	LC
Fabaceae	Vicia benghalensis	NE
Asphodelaceae	Kniphofia uvaria	LC
Caryophyllaceae	Sagina procumbens	
Geraniaceae	Pelargonium carnosum	LC
Bruniaceae	Staavia radiata	LC
Asteraceae	Senecio littoreus	LC
Aizoaceae	Cephalophyllum rostellum	EN
Asteraceae		LC
Rhamnaceae	Osteospermum incanum Phylica greyii	
Campanulaceae	Wahlenbergia obovata	LC
Aizoaceae	Mesembryanthemum nodiflorum	LC
Iridaceae	Lapeirousia jacquinii	LC
Amaranthaceae	Dysphania ambrosioides	
Malvaceae	Hermannia trifurca	LC
Fabaceae	Aspalathus hispida	LC
Hyacinthaceae Fabaceae	Lachenalia pallida Pafnia capansis	LC
	Rafnia capensis	
Asteraceae	Gymnodiscus capillaris	LC
Plumbaginaceae	Limonium capense	NT
Malvaceae	Hermannia prismatocarpa	LC
Malvaceae	Hermannia procumbens	EN
Amaranthaceae	Atriplex cinerea	NE
Amaranthaceae	Sarcocornia sp.	



Oxalidaceae	Oxalis hirsuta	DD
Poaceae	Pentameris airoides	LC
Asteraceae	Felicia hyssopifolia	
Fabaceae	Aspalathus ternata	NT
Asteraceae	Arctotis laciniata	
Aizoaceae	Galenia crystallina	
Iridaceae	Gladiolus caeruleus	NT
Iridaceae	Romulea saldanhensis	EN
Convolvulaceae	Cuscuta nitida	LC
Oxalidaceae	Oxalis suavis	VU
Polygalaceae	Muraltia dumosa	LC
Asteraceae	Berkheya rigida	LC
Asteraceae	Helichrysum revolutum	LC
Apiaceae	Capnophyllum leiocarpon	LC
Asteraceae	Felicia merxmuelleri	LC
Polygalaceae	Muraltia spinosa	LC
Poaceae	Schismus barbatus	LC
Scrophulariaceae	Nemesia ligulata	LC
Iridaceae	Hesperantha radiata	LC
Neuradaceae	Grielum humifusum	LC
Aizoaceae	Conicosia pugioniformis	
Scrophulariaceae	Manulea augei	EN
Asteraceae	Oncosiphon suffruticosus	LC
Poaceae	Sporobolus virginicus	LC
Asteraceae	Cotula duckittiae	VU
Aizoaceae	Mesembryanthemum gariusanum	LC
Fabaceae	Vicia eriocarpa	
Poaceae	Briza maxima	NE
Poaceae	Avena fatua	NE
Fabaceae	Argyrolobium sp.	
Fabaceae	Lessertia falciformis	LC
Poaceae	Vulpia bromoides	NE
Aizoaceae	Cephalophyllum sp.	
Asteraceae	Senecio rosmarinifolius	LC
Asphodelaceae	Bulbine sedifolia	LC
Scrophulariaceae	Diascia capensis	LC
Cyperaceae	Schoenoplectus corymbosus	LC
Myrtaceae	Leptospermum laevigatum	
Rutaceae	Diosma acmaeophylla	LC
Plumbaginaceae	Limonium purpuratum	EN
Scrophulariaceae	Hebenstretia cordata	LC
Iridaceae	Freesia viridis	
Amaryllidaceae	Hessea mathewsii	CR
Thymelaeaceae	Passerina filiformis	NT

Asteraceae	Ursinia anthemoides	LC
Thymelaeaceae	Struthiola leptantha	LC
Asteraceae	Helichrysum rosum	LC
Iridaceae	Geissorhiza lewisiae	VU
Fabaceae	Wiborgia fusca	EN
Pteridaceae	Cheilanthes hastata	LC
Hyacinthaceae	Lachenalia mathewsii	
Aizoaceae	Mesembryanthemum dinteri	
Aizoaceae	Drosanthemum calycinum	NT
Amaranthaceae	Sarcocornia pillansii	LC
Rutaceae	Diosma haelkraalensis	EN
Cucurbitaceae	Kedrostis psammophylla	LC
Fabaceae	Indigofera procumbens	LC
Iridaceae	Chasmanthe aethiopica	LC

APPENDIX B: MAMMAL SPECIES LIST

	Scientific Name	Common Name	Threatened status (IUCN)	3217 DB 3218 CC	Confirm ed on and near site	iNatural ist
	Artiodactyla					
1	Alcelaphus buselaphus	Hartebeest	LC			
2	Antidorcas marsupialis	Springbok	LC	1	1	1
3	Cephalophus natalensis	Red Duiker	LC	1		
4	Damaliscus pygargus pygargus	Bontebok	VU (B2ab(ii)+DI)	1		
5	Oreotragus oreotragus	Klipspringer	LC			
6	Raphicerus campestris	Steenbok	LC	1		1
7	Raphicerus melanotis	Cape Grysbok	LC	1		
8	Sylvicapra grimmia	Bush Duiker	LC	1		
9	Tragelaphus oryx	Common Eland	LC	1		
1 0	Pelea capreolus	Grey Rhebok	NT (A2b)		1	
	PRIMATES					
1 1	Papio ursinus	Chacma Baboon	LC			
	Carnivores					

CES Environmental and Social Advisory Services

1 2	Aonyx capensis	African Clawless Otter	NT (C2a(i))	1		
1 3	Atilax paludinosus	Marsh Mongoose	LC	1		
1 4	Canis mesomelas	Black-backed jackal	LC			
1 5	Caracal caracal	Caracal	LC			
1 6	Cynictis penicillata	Yellow Mongoose	LC	1		
1 7	Felis silvestris	Wildcat	LC	1		
1 8	Genetta genetta	Common Genet	LC	1		
1 9	Genetta tigrina	Cape Genet (Cape Large-spotted Genet)	LC	1		
2 0	Herpestes ichneumon	Egyptian Mongoose	LC	1		
2 1	Herpestes pulverulentus	Cape Gray Mongoose	LC	1		1
2 2	Ictonyx striatus	Striped Polecat	LC	1		
2 3	Leptailurus serval	Serval	NT (B2ab(ii,iii,iv,v)+C2 a(i))			
2 4	Mellivora capensis	Honey Badger	LC	1		
2 5	Otocyon megalotis	Bat-eared Fox	LC	1		
2 6	Panthera pardus	Leopard	VU			
2 7	Proteles cristata	Striped Hyena	LC			
2 8	Suricata suricatta	Meerkat	LC			
2 9	Vulpes chama	Cape Fox	LC	1		
	Lagomorpha	Γ			T	
3 0	Lepus capensis	Cape Hare	LC	1		
3 1	Lepus saxatilis	Scrub Hare	LC			1
	Rodentia	I				
3 2	Acomys subspinosus	Cape Spiny Mouse	LC			
3 3	Bathyergus suillus	Cape Dune Mole- rat	LC	1		
3 4	Chrysochloris asiatica	Cape golden mole	LC	1		

CES Environmental and Social Advisory Services

3		Reddish-gray Musk			
5	Crocidura cyanea	Shrew	LC	1	
3	Crocidura	Greater Red Musk	LC		
6	flavescens	Shrew	LC	1	
3	Cryptomys	Southern African	20	-	
7	hottentotus	Mole-rat	LC	1	
, 3	Dendromus	Gray African	20	-	
8	melanotis	Climbing Mouse	LC		
3	Dendromus	Brants's climbing	20		
9	mesomelas	mouse	LC		
4	Desmodillus	Cape short-eared			
0	auricularis	gerbil	LC	1	
4		Grant's golden	VU (B1ab(iii) +		
1	Eremitalpa granti	mole	B2ab(iii))	1	
4	1 0				
2	Georychus capensis	Cape Mole-rat	LC	1	
4	<i>,</i> ,				
3	Gerbilliscus afra	Cape Gerbil	LC	1	
4		Brush-tailed Hairy-			
4	Gerbilliscus vallinus	footed Gerbil	LC	1	
4		Paeba Hairy-footed			
5	Gerbillurus paeba	gerbil	LC	1	
4		Spectacled			
6	Graphiurus ocularis	dormouse	NT A2bc		
4	Hystrix	Cana Darguning			
7	africaeaustralis	Cape Porcupine	LC	1	
4					
8	Malacothrix typica	Gerbil mouse	LC		
4					
9	Micaelamys granti	Grant's rock mouse	LC	1	
5	Micaelamys				
0	namaquensis	Namaqua rock rat	LC	1	
5		Southern African			
1	Mus minutoides	Pygmy Mouse	LC		
5					
2	Mus musculus	House mouse	LC		
5	Myomyscus	Verreaux's Mouse		1	
3	verreauxii		LC		
5		Forest Shrew			
4	Myosorex varius		LC	1	
5	Mystromys				
5	albicaudatus	White-tailed rat	VU (C2a(i))		
5		Southern African		1	
6	Otomys irroratus	Vlei Rat	LC		
5					
7	Otomys karoensis	Saunder's vlei rat	LC		
5	Otomus dia 1	Durah ulul ut		1	
8	Otomys unisulcatus	Bush vlei rat	LC		1
5	Deveters also to "	Brants's whistling		1	
9	Parotomys brantsii	rat	LC		

CES Environmental and Social Advisory Services

6 0	Rattus rattus	Roof Rat	LC	1					
6 1	Rhabdomys pumilio	Xeric Four-striped Grass Rat	LC	1		1			
6 2	Steatomys krebsii	Kreb's African Fat Mouse	LC						
6 3	Suncus varilla	Lesser dwarf shrew	LC	1					
	Tubulidentata								
6 4	Orycteropus afer	Aardvark	LC						
	Hyracoidea								
6 5	Procavia capensis	Cape Rock Hyrax	LC	1					
	Chiroptera								
6 6	Cistugo lesueuri	Lesueur's hairy bat	LC						
6	Eptesicus	Long-tailed house							
7	hottentotus	bat	LC	1					
6 8	Miniopterus natalensis	Natal Long-fingered Bat	LC	1					
6 9	Myotis tricolor	Temminck's Myotis	LC						
7 0	Neoromicia capensis	Cape Serotine	LC	1					
7		Egyptian Slit-faced							
1	Nycteris thebaica	Bat	LC	1					
7	Rhinolophus	Cape Horseshoe							
2	capensis	Bat	LC						
7	Rhinolophus	Geoffroy's							
3	clivosus	horseshoe bat	LC						
7		Egyptian Free-tailed							
4	Tadarida aegyptiaca	Bat	LC	1					
				48	2	6			

APPENDIX C: AMPHIBIAN SPECIES LIST

	Scientific Name	Common Name	Threatened status (IUCN)	3217DB 3218CC	Endemic				
	BUFONIDAE								
1	Vandijkophrynus angusticeps	Cape Sand Toad	LC	1	1				
	BREVICIPITIDAE								
		Namaqua rain							
2	Breviceps namaquensis	frog	LC	1					
3	Breviceps rosei	Sand Rain Frog	LC	1	1				

CES Environmental and Social Advisory Services

PIPIDAE

	PIPIDAE									
		Common								
4	Xenopus laevis	Platanna	LC							
	PYXICEPHALIDAE	PHALIDAE								
		Delalande's								
5	Amietia delalandii	River Frog	LC							
6	Amietia fuscigula	Cape River Frog	LC							
		Poynton's River								
7	Amietia poyntoni	Frog	LC							
8	Cacosternum capense	Cape Dainty Frog	NT	1	1					
		Clicking Stream								
9	Strongylopus grayii	Frog	LC	1						
10	Tomopterna delalandii	Cape Sand Frog	LC	1						
				6	3					

APPENDIX D: REPTILES SPECIES LIST

	Scientific Name	Common name	Threaten ed status (IUCN)	3217D B 3218C C	iNatural ist	Endem ic			
	PSAMMOPHIIDAE								
1	Psammophis crucifer	Cross-marked Grass Snake	LC						
	LEPTOTYPHLOPIDAE								
2	Leptotyphlops nigricans	Black Thread Snake	LC						
	LAMPROPHIIDAE								
3	Psammophis notostictus	Karoo Sand Snake	LC	1					
4	Psammophis leightoni	Cape Sand Snake	LC	1					
5	Homoroselaps lacteus	Spotted Harlequin Snake	LC	1					
6	Lamprophis aurora	Aurora House Snake	LC						
7	Lamprophis guttatus	Spotted House Snake	LC						
8	Psammophylax rhombeatus			1					
9	Pseudaspis cana	Mole Snake	LC	1					
	COLUBRIDAE								
1 0	Dasypeltis scabra	Rhombic Egg-eater	LC	1					
1 1	Dispholidus typus typus	Boomslang		1					
	ELAPIDAE								
1 2	Naja nivea	Cape Cobra		1	1				
	PROSYMNIDAE								

1 3	Prosymna sundevallii	Sundevall's Shovel-snout	LC						
	LACERTIDAE								
1 4	Meroles knoxii	Knox's Desert Lizard	LC	1					
1 5	Pedioplanis lineoocellata pulchella	Common Sand Lizard		1					
	AGAMIDAE								
1 6	Agama hispida	Spiny Ground Agama	LC	1	1				
1 7	Agama atra	Southern Rock Agama	LC						
	CORDYLIDAE			1					
1 8	Karusasaurus polyzonus	Karoo Girdled Lizard	LC	1					
1 9	Cordylus cordylus	Cape Girdled Lizard	LC	1					
	SCINCIDAE	[]		T	I				
2 0	Scelotes gronovii	Gronovi's dwarf burrowing skink	NT	1		Endem ic			
2 1	Acontias grayi	Gray's Dwarf Legless Skink		1					
2 2	Acontias meleagris	Cape Legless Skink	LC	1					
2 3	Scelotes kasneri	Kasner's dwarf burrowing skink	NT	1		Endem ic			
2 4	Scelotes sexlineatus	Striped Dwarf Burrowing Skink	LC						
2 5	Trachylepis capensis	Cape Skink		1					
2 6	Trachylepis homalocephala	Red-sided Skink	LC						
2 7	Trachylepis variegata	Variegated Skink		1					
2 8	Typhlosaurus caecus	Cuvier's Blind Legless Skink	LC	1					
	GERRHOSAURIDAE	[]		T	T				
2 9	Tetradactylus seps	Short legged seps	LC						
	GEKKONIDAE								
3 0	Pachydactylus geitje	Ocellated Gecko	LC	1					
3 1	Pachydactylus austeni	Austen Thick-toed Gecko	LC						
3 2	Chondrodactylus angulifer	Giant Ground gecko	LC						
3 3	Afrogecko porphyreus	Marbled Leaf-toed Gecko	LC	1					



3		Southern Striped Pygmy				
4	Goggia incognita	Gecko	LC	1	1	
3 5	Goggia lineata	LC	1			
	CHAMAELEONIDAE					
3	Bradypodion	Namaqua dwarf				
6	occidentale	chameleon	LC			
3 7	Bradypodion occidentale	Western Dwarf Chameleon	LC	1		
3 8	Bradypodion pumilum	Cape Dwarf Chameleon	VU	1		Endem ic
	Testudinidae					
3 9	Chersina angulata	Angulate Tortoise	LC	1	1	
4 0	Homopus areolatus	Parrot-beaked Tortoise	LC	1		
4 1	Stigmochelys pardalis	Leopard Tortoise	LC	1		
				29	4	3



APPENDIX E: IMPACTS TABLE

CES Environmental and Social Advisory Services

	Nature	Temporal Scale	Spatial Scale	Severity	Probability	Overall Significance before mitigation	Reversibility	Irreplaceable Loss	Mitigation Potential	Overall Significance after mitigation
Impact 1a: Loss	of Degraded	Strandveld			· · · ·	<u> </u>				
Alternative 1	Negative	Permanent	Localised	Slight/ Slightly Beneficial	Probable	LOW NEGATIVE	Irreversible	Resource will be lost	Achievable	LOW
Alternative 2	Negative	Permanent	Localised	Slight/ Slightly Beneficial	Probable	LOW NEGATIVE	Irreversible	Resource will be lost	Achievable	LOW NEGATIVE
Alternative 3	Negative	Permanent	Localised	Slight/ Slightly Beneficial	Probable	LOW NEGATIVE	Irreversible	Resource will be lost	Achievable	LOW NEGATIVE
Alternative 4				t on this vegetation type.		NEGLIGIBLE				NEGLIGIBLE
Alternative 5				e a no impact on this vegetation t	vpe.	NEGLIGIBLE	-			NEGLIGIBLE
	of Saldanha	Granite Strandy			7		1			1
								Resource will be partly		
Alternative 1	Negative	Permanent	Localised	Slight/ Slightly Beneficial	Probable	LOW NEGATIVE	Irreversible	lost	Achievable	LOW NEGATIVE
								Resource will be partly		
Alternative 2	Negative	Permanent	Localised	Slight/ Slightly Beneficial	Probable	LOW NEGATIVE	Irreversible	lost	Achievable	LOW NEGATIVE
								Resource will be partly	Easily	
Alternative 3	Negative	Permanent	Localised	Slight/ Slightly Beneficial	Probable	LOW NEGATIVE	Irreversible	lost	achievable	LOW NEGATIVE
Altornative	Nogotivo	Dormonont	Study area	Source / Deposicial	Definite		Irrovorsible	Resource will be partly	Difficult	
Alternative 4	Negative	Permanent	Study area	Severe/ Beneficial	Definite	HIGH NEGATIVE	Irreversible	lost Resource will be partly	Difficult	HIGH NEGATIVE
Alternative 5	Negative	Permanent	Study area	Severe/ Beneficial	Definite	HIGH NEGATIVE	Irreversible	lost	Difficult	HIGH NEGATIVE
		Line Vegetation	Study area	Severey Benenetar	Dennite	hidinteditive	incversible	1051	Difficult	hidriteo/inve
	UI DI alliage			Moderate / Moderately	1					
Alternative 1	Negative	Permanent	Localised	Beneficial	Probable	MODERATE NEGATIVE	Irreversible	Resource will be lost	Achievable	MODERATE NEGATIVE
								Resource will be partly	Easily	
Alternative 2	Negative	Permanent	Localised	Slight/ Slightly Beneficial	Probable	LOW NEGATIVE	Irreversible	lost	achievable	LOW NEGATIVE
								Resource will be partly	Easily	
Alternative 3	Negative	Permanent	Localised	Slight/ Slightly Beneficial	Probable	LOW NEGATIVE	Irreversible	lost	achievable	LOW NEGATIVE
								Resource will be partly	Easily	
Alternative 4	Negative	Permanent	Localised	Slight/ Slightly Beneficial	Probable	LOW NEGATIVE	Irreversible	lost	achievable	LOW NEGATIVE
	Neesting	Democrat	Lesslined	Moderate / Moderately	Drahahla		luura ann thair	Deserves will be lest	A ala investe la	
Alternative 5	Negative	Permanent	Localised	Beneficial	Probable	MODERATE NEGATIVE	Irreversible	Resource will be lost	Achievable	MODERATE NEGATIVE
		y (Fauna and Flo								
Alternative 1	Negative	Permanent	Localised	Slight/ Slightly Beneficial	Probable	LOW NEGATIVE	Irreversible	Resource will be lost	Achievable	LOW NEGATIVE
Alternative 2	Negative	Permanent	Localised	Slight/ Slightly Beneficial	Probable	LOW NEGATIVE	Irreversible	Resource will be lost	Achievable	LOW NEGATIVE
Alternative 3	Negative	Permanent	Localised	Slight/ Slightly Beneficial	Probable	LOW NEGATIVE	Irreversible	Resource will be lost	Achievable	LOW NEGATIVE
Alternative 4	Negative	Permanent	Municipal	Severe/ Beneficial	Probable	HIGH NEGATIVE	Irreversible	Resource will be lost	Difficult	HIGH NEGATIVE
Alternative 5	Negative	Permanent	Municipal	Severe/ Beneficial	Probable	HIGH NEGATIVE	Irreversible	Resource will be lost	Difficult	HIGH NEGATIVE
Impact 3: Loss o	of Species of	Conservation Co	oncern							
•								Resource will be partly		
Alternative 1	Negative	Long term	Localised	Slight/ Slightly Beneficial	May Occur	LOW NEGATIVE	Reversible	lost	Achievable	LOW NEGATIVE
Alternative 2	Negative	Long term	Localised	Slight/ Slightly Beneficial	May Occur	LOW NEGATIVE	Reversible	Resource will be partly lost	Achievable	LOW NEGATIVE
Alternative 3	Negative	Long term	Localised	Moderate / Moderately Beneficial	Probable	LOW NEGATIVE	Reversible	Resource will be lost	Achievable	LOW NEGATIVE
Alternative 4	Negative	Permanent	Study area	Severe/ Beneficial	Probable	HIGH NEGATIVE	Reversible	Resource will be lost	Achievable	HIGH NEGATIVE

CES Environmental and Social Advisory Services

(56)

Alternative 5	Negative	Permanent	Study area	Severe/ Beneficial	Probable	HIGH NEGATIVE	Reversible	Resource will be lost	Achievable	HIGH NEGATIVE
Impact 4: Habit	Impact 4: Habitat Fragmentation									
									Easily	
Alternative 1	Negative	Permanent	Localised	Slight/ Slightly Beneficial	Unlikely	LOW NEGATIVE	Reversible	Resource will not be lost	achievable	LOW NEGATIVE
								Resource will be partly		
Alternative 2	Negative	Permanent	Localised	Slight/ Slightly Beneficial	Probable	LOW NEGATIVE	Reversible	lost	Achievable	LOW NEGATIVE
								Resource will be partly		
Alternative 3	Negative	Permanent	Localised	Slight/ Slightly Beneficial	Probable	LOW NEGATIVE	Reversible	lost	Achievable	LOW NEGATIVE
								Resource will be partly		
Alternative 4	Negative	Permanent	Study area	Severe/ Beneficial	Probable	HIGH NEGATIVE	Reversible	lost	Difficult	HIGH NEGATIVE
								Resource will be partly		
Alternative 5	Negative	Permanent	Study area	Severe/ Beneficial	Probable	HIGH NEGATIVE	Reversible	lost	Difficult	HIGH NEGATIVE
Impact 5: Invas	ion of Alien P	Plant Species								
				Moderate / Moderately				Resource will be partly	Easily	
Alternative 1	Negative	Permanent	Study area	Beneficial	Probable	MODERATE NEGATIVE	Reversible	lost	achievable	LOW NEGATIVE
				Moderate / Moderately				Resource will be partly	Easily	
Alternative 2	Negative	Permanent	Study area	Beneficial	Probable	MODERATE NEGATIVE	Reversible	lost	achievable	LOW NEGATIVE
				Moderate / Moderately				Resource will be partly	Easily	
Alternative 3	Negative	Permanent	Study area	Beneficial	Probable	MODERATE NEGATIVE	Reversible	lost	achievable	LOW NEGATIVE
								Resource will be partly	Easily	
Alternative 4	Negative	Permanent	Study area	Severe/ Beneficial	Probable	HIGH NEGATIVE	Reversible	lost	achievable	MODERATE NEGATIVE
								Resource will be partly	Easily	
Alternative 5	Negative	Permanent	Study area	Severe/ Beneficial	Probable	HIGH NEGATIVE	Reversible	lost	achievable	MODERATE NEGATIVE

(57)

VREDENBERG POWERLINE



VREDENBERG POWERLINE

Ecological Assessment Peer Review, Vredenburg Windfarm powerline, Western Cape, South Africa.

Prepared by

Leigh-Ann de Wet

(M.Sc., Pri. Sci. Nat)



For



January 2020



Leigh-Ann de Wet

Biodiversity Assessments, Baseline surveys and Impact Assessments and Integrated Biodiversity Management Solutions.

leighann.dewet@gmail.com 083 352 1936

APPOINTMENT OF SPECIALIST

Leigh-Ann de Wet was commissioned by CES to conduct a peer review for the Ecological Impact Assessment for the proposed Vredenburg Windfarm Powerline, Western Cape, South Africa.

EXPERTISE OF THE SPECIALIST

- M.Sc. in Botany from Rhodes University.
- Registered Professional Natural Scientist with the South African Council for Natural Scientific Professionals (Ecological Science).
- Ecological Consultant since 2009.
- Conducted, or have been involved in over 100 Ecological Impact Assessments, Baseline surveys, Biodiversity Action Plans and Offset Plans.
- Published four scientific papers, two popular articles and have three scientific papers in preparation.
- Presented 7 international conference presentations, and at two Botanical Society meetings.
- Lectured methods for specialist assessment for the Rhodes University short course on EIA.

INDEPENDENCE

Leigh-Ann de Wet has no connection with Boulders Wind Farm and is not a subsidiary of any kind of the applicant. The remuneration for services by CES in relation to this report and associated studies is unrelated to approval by decision-making authorities responsible for authorization of any proposed activity.

SCOPE AND PURPOSE OF REPORT

The scope and purpose of the report is described in the section on Terms and Reference within this report.



Contents

1	Inti	roduction	2
	1.1	Project Description	2
	1.2	Terms of Reference	2
	1.3	Assumptions and limitations	3
2	Me	ethodology	4
	2.1	Checklists	4
	2.2	Gap Analysis	4
3	Res	sults	5
	3.1	Checklists	5
	3.1	I.1 NEMA checklist	5
	3.1	I.2 DEADP Checklist	7
	3.2	General comments	12
	3.3	Gap Analysis	12
4	Cor	nclusions and Recommendations	14
5	API	PENDIX 1: Specialist CV	15



1 Introduction

1.1 Project Description

A 132kV above-ground powerline is proposed to be constructed by Vredenburg Wind Farm (Pty) Ltd within and near to the proposed Boulders Wind Farm, which is situated about 12km northeast of Vredenburg in the Saldanha Bay Local Municipality, within the West Coast District Municipality on the Western Cape (Martin 2019).

The Wind Energy Facility and associated infrastructure has been applied for in a separate Environmental Impact Assessment Process (Martin 2019).

NEMA requires that reports are produced "independently". The term "independent" is defined in EIA Regulation 1 to mean: "In relation to an EAP or a person compiling a specialist report, or undertaking a specialised process, or appointed as a member of an appeal panel... - (a) that such EAP or person has no business, financial, personal or other interest in the activity, application or appeal in respect of which the EAP or person is appointed in terms of these Regulations other than fair remuneration for work performed in connection with that activity, application, or appeal; or (b) that there are no circumstances that may compromise the objectivity of that EAP or person in performing such work".

Selected specialist reports for the Proposed Boulders 132 kV sub-transmission line were undertaken in-house by CES. The regulatory authority has requested an external peer review of these specialist reports, including the Ecological Assessment report.

The role of the independent specialist peer reviewer is to evaluate the terms of reference for the specialist study, the appropriateness of the spatial and temporal boundaries, the adequacy of the information used, the adequacy of the process used to asses impacts, and the adequacy of the mitigation measures. The review should also consider the consistency of the conclusions, and identify any ethical issues that my need specific attention.

This report provides the results of a peer review of the ecological impact assessment conducted by Ms Tarryn Martin, submitted in May 2019.

1.2 Terms of Reference

The intention of the review is not to provide a detailed analysis of all work prepared by the specialist, and will therefore not require a site visit. The review must focus on a number of specific components of the work, namely:

- 1. Is the report scientifically accurate, and does it contain the most relevant and recent information, date and literature?
- 2. Was the field work undertaken for the study, or the desktop research, undertaken to an appropriate level of detail to adequately describe the context of the site?
- 3. Does the report provide sufficient scientific information to use as a basis for identifying



and assessing impact significance?

- 4. Were all relevant impacts identified and assessed, and in the opinion of the reviewer was this assessment undertaken objectively and impartially.
- 5. The reviewer is referred to the review criteria presented in section 7 of the "Guidelines for the review of specialist input into the EIA process" produced by the Provincial Government the Western Cape: Department of Environmental Affairs and Development Planning. April 2005.

1.3 Assumptions and limitations

- The review was conducted on the report as provided by CES and it is assumed this is the final report that was submitted to the authorities.
- Reviews are by nature subjective. Every effort has been made to remain objective, however some recommendations may not be included by the author. This is acceptable where reasoned rebuttals to the recommendations are provided.



2 Methodology

The methodology for this review is based on the checklists provided for ecological assessments by NEMA and the Provincial Government of the Western Cape: Department of Environmental Affairs and Development Planning. A general review has also been done to identify any layout, design and general issues. Gaps have been identified and recommendations made to close these gaps.

2.1 Checklists

Two checklists were developed from requirements documents for specialist assessments. The first is derived from the NEMA 2014 regs, Appendix 6(1)¹. The second list is derived from section 7 of the Guidelines for the review of specialist input into the EIA process by the Provincial Government of the Western Cape: Department of Environmental Affairs and Development Planning (April 2015). Both of these requirements documents are relevant to the site at Vredenburg. NEMA requirements can be considered as being legal requirements for such reports and each of the listed items must be included in all specialist reports. As such, two checklists have been developed:

- 1) NEMA checklist for specialist assessments;
- 2) Western Cape DEADP checklist for Biodiversity Assessments

2.2 Gap Analysis

After the development of the checklists and their completion, a gap analysis was conducted. This gap analysis was done to condense absent checklist items into a list of requirements that still need to be completed in order to submit the report to the authorities. The gap analysis also indicates if there are any general comments that need to be looked at prior to report submission. The results of the gap analysis are a list of action items that can be completed.

¹ Derived from the list provided in Appendix 6 of the NEMA, 1998 (Act no. 107 of 1998) Amendments to the Environmental Impact Assessment Regulations, 2014, Government Gazette, 07 April 2017. No. 40772.



3 Results

The results are presented in tabular format, with section 3.1, below showing the outcome of the NEMA and DEADP checklists. This is then followed by general comments on the report and lately, the results of the Gap Analysis.

3.1 Checklists

3.1.1 NEMA checklist

Requirement	Present	Location	Notes
Details of the specialist	Yes	Page iii	
Expertise of the specialist	Yes	Included	
including the CV		with	
		submission	
Declaration of	Yes	Included	
independence		with	
		submission	
Indication of Scope of	Yes	Section 1.2,	
Work		pg 3	
Indication of age and data	Yes	Section 1.3,	
quality		pg 4 and	
		Section 2, pg	
		5	
Description of existing	Yes	Section 5, pg	
impacts, cumulative		18	
impacts and levels of			
acceptable change			
Duration, date and	Yes	Section 2.1,	
season of the site visit		pg 1	
and relevance of this to			
the assessment			
Description of	Yes,	Section 2, pg	No methodology is supplied for
methodology including	inadequate	5	impact rating, it is recommended
equipment and modelling			that this is included.
used			



Requirement	Present	Location	Notes
Details of an assessment of the specific identified sensitivity of the site related to the proposed activity or activities and its associated structures and infrastructure, inclusive of a site plan identifying site alternatives.	Yes	Section 4, pg 16, a map is provided on pg 19	
An identification of any areas to be avoided, including buffers	Yes	Sections 4 (pg 14) and 6	which option would be the least destructive and buffer
A map superimposing the activity including the associated structures and infrastructure on the environmental sensitivities of the site including areas to be avoided, including buffers	Yes	Figure 4-2, pg 19	recommendations are made. Although covered, it would be helpful to have these areas specifically identified in a map for those options that are recommended by the specialist, including recommendations for avoidance of impacts to drainage areas.
A description of any assumptions made and any uncertainties or gaps in knowledge	Yes	Section 1.3, pg 4	
A description of findings and potential implications of such findings on the impact of the proposed activity or activities	Yes	Section 3 (pg 4), 4 (pg 16) and 5 (pg 18)	
Any mitigation measures for inclusion into the EMPr	Yes	Section 5, pg 18	For clarification and ease of transposing mitigation measures into the EMPr, it is recommended that a consolidated table of all of the recommended mitigation measures is included either in the conclusion chapter or included as an appendix.
Any conditions for inclusion in the environmental authorisation	Yes	Section 6.2, pg 25	



Requirement	Present	Location	Notes
Anymonitoringrequirementsforinclusion in the EMPr orenvironmentalauthorisation	Yes	Section 6.2	
A reasoned opinion whether the proposed activity, activities or portions thereof should be authorised	Yes	Section 6.2	
A reasoned opinion regarding the acceptability of the proposed activity or activities	Yes	Section 6.2	
If the opinion is that the proposed activity, activities or portions thereof should be authorised, any avoidance, management and mitigation measures that should be included in the EMPr, and were applicable, the closure plan	Yes	Sections 5 (pg 18) and 6	

3.1.2 DEADP Checklist

Requirement	Present	Location	Notes
Ethics			
The specialist has the necessary expertise and experience to assess competently the significant issues	Yes		CV Included with submission
Has there been unethical behaviour in the way the issues have been treated, or whether an unethical relationship between the specialist and the proponent or funding agency	No unethical behaviour		A declaration form is included with submission



Dequirement	Dresent	Location	Notos
Requirement	Present	Location	Notes
Is there bias or inappropriate	None found, all		It is recommended
emphasis, unwarranted	assumptions clearly		that a methodology
assumptions, and/or	stated, no emotive		for the impact
emotive, irrational or	or irrational ratings		assessment is
unsubstantiated statements	and no		provided in the
in the specialist's work.	unsubstantiated		methodology section.
	statements found.		
Adequacy of information			
The study contains only the	Yes	Section 3 (pg	All information and
information that is required		4) and Section	references are
to inform decisions, and is at		4 (pg 16)	supplied, along with
an adequate level of detail to			field data, allowing
answer the key questions of			for adequate rating of
the study with a high level of			impacts and decision
confidence.			making.
Is the information provided	Yes	Section 3 (pg	Detailed information
sufficient to justify the		4)	is given based on
conclusions drawn for			both desktop
impartial decision-making			research as well as
			field-based data and
			previous field-based
			studies.
Are the assumptions in the	Yes	Section 1.3	Assumptions are
assessment, evaluation and	100	and	clearly laid out and
mitigation valid		throughout	provided not only in
		the report	section 1.3 but
		thereport	throughout the
			report. Each is
			carefully justified and
			related to the
			conclusions drawn.
Clarity of the report	Ne		A
Inclusion of a clearly written,	No		An executive
non-technical summary,			summary must be
which is written in a way that			provided.
assists a stakeholder or			
decision-maker to fully			
understand the findings of			
the report, and which			
enables a decision-maker to			
fully understand the findings			
of the report, and which			
enables a decision-maker to			
make an impartial decision.			



Requirement	Present	Location	Notes
Referencing all sources of	No	The list can be	The list does not
information used in the		found in	match up with the
assessment		Section 7 (pg	text and there are
		26)	referencing
			inconsistencies.
			These should be
			fixed. Sections (such
			as vegetation type
			descriptions, climate
			and geology require
			references).
The inclusion of a summary	Yes, inadequate	A summary is	A brief summary
impact assessment table,		provided in	table should be
where relevant, using a		Appendix B	included in an
defined impact assessment			executive summary.
and significance rating criteria (These criteria need			The methodology of the impact
to be agreed upon with the			assessment must be
EIA practitioner and should			included.
conform to accepted			
standards of professional EIA			
practice).			
Clear and unambiguous	Yes	Section 5,	
indication of the		page 20	
consequences of the			
predicted impacts.			
Clear, unambiguous and	Yes	Section 5,	The report could
practical recommendations		page 20	benefit from a table
for appropriate mitigation			or list of all mitigation
and/or compensation			measures in one
actions to reduce or			place
minimize adverse impacts			
and enhance positive			
impacts			



Requirement	Present	Location	Notes
The provision of a statement		Section 5,	Impacts are carefully
of impact significance for		page 20	described, impact
each issue, which specifies			statements given and
whether or not some			the mitigation
specified level of acceptable			measures given.
(e.g. a threshold limit			
specified in law) change has			
been exceeded, and			
whether or not the impact			
presents a potential fatal			
flaw or not. This statement			
of significance should be			
provided for anticipated			
project impacts before and			
after application of			
mitigatory actions.			
Indication of whether or not	Yes	Section 5,	
impacts are wholly or		page 20	
partially irreversible, or			
result in an irreplaceable loss			
to the ecosystem and/or			
society	Vee	Castion 1.2 mg	
Specification of the key risks and uncertainties that ay	Yes	Section 1.3, pg 4	
influence the validity if the		4	
impact assessment findings,			
or which may reduce the			
degree of confidence that is			
placed on them.			
Clear statement of the likely	Not relevant for an e	L Cological assessm	nent
beneficiaries of the project,			
and those parties that would			
'lose' from the project			
Clear specification of the	No		It is recommended
degree of confidence in the			that this be added to
impact assessment			the cause and
predictions			comment section for
			each impact
The provision of a summary	Yes, inadequate	Section 5, pg	It is recommended
of key management actions		20	that a summary table
that fundamentally affect			or list of mitigation
impact significance			measures is provided
			in the conclusions
			section



Requirement	Present	Location	Notes
The identification of the best practical environmental option (with reasons given)	Yes	Section 6.2	
Alternatives			
Are alternatives assessed	Yes	Throuout the report and specifically considered in Sections 4 (pg 16), 5 (pg 20), and 6 (pg 25).	
Components of the specialist			
A clear description of the project and affected environment	Yes	Section 1.1 (pg 1) and Section 3 (pg 4)	The project description could be more in depth however, it is assumed that this is provided in the EIR and its addition to this report would be unnecessarily repetitive.
A description of the relevant legislation, policies and plans	Yes	These are provided throughout the report and when required	An individual section would be redundant but could be provided.
An evaluation of all the key issues identified during scoping, to inform the impact assessment	Yes	Section 5 (pg 20)	Key issues are discussed and assessed although not specifically related to scoping including this would be unnecessarily bulky.
Assessment and evaluation of potentially significant positive and negative impacts.	Yes	Section 5 (pg 20)	

² Although lists are specified under each of these aspects, these have been considered and not explicitly listed here.



Requirement	Present	Location	Notes
Mitigation options for	Yes	Section 5 (pg	A section describing
negative impacts and		20)	the methodology
enhanced options for			used for impact rating
positive impacts, as well as			must be supplied.
practical recommendations			
for management actions and			
monitoring proposals.			
Highlight risks, uncertainties,	Yes	Throughout	
gaps in information,		the report	
irreversible impacts of			
irreplaceable loss of			
resources, and should give			
the main beneficiaries and			
losers from the proposed			
project.			

3.2 General comments

General comments on the report include the following:

- An executive summary is needed
- A methodology for the impact assessment is required
- If a POSA species list was generated as indicated in the methodology, this should be included as an appendix in the report as are the faunal lists
- Overall the report is excellent and meets all requirements for both NEMA and DEADP

3.3 Gap Analysis

Gap	Action	
Description of methodology including	A methodology for impact assessment must	
equipment and modelling used	be provided	
Presence of a non-technical summary	One should be provided in the report	
Referencing	Inconsistencies and absences of references	
	should be addressed.	
Summary of an impact table	A brief summarised impact table should be	
	provided in the non-technical summary	
Degree of confidence provided for each	This should be included in the cause and	
impact rating	comments section for each of the impacts	
	rated.	



Gap	Action
Summary of management actions	A summary in the form of a list or table of all mitigation measures should be provided in the conclusions section



4 Conclusions and Recommendations

It is required that the following actions be taken prior to the report being submitted to the authorities:

Num	Action
1	Provide a methodology for the impact assessment
2	Provide a non-technical summary
3	Ensure references are used and added to the reference list
4	An impact table summary should be included in the non-technical summary
5	Degree of confidence must be included for impact rating
6	A summary table/list of management actions should be provided in the
	conclusions/non-technical summary

The following recommendations are made but are not requirements for the report:

Num	Action
1	If a POSA list was generated for the report as indicated in the methodology, this
	should be included in the appendices as faunal lists are included.



5 APPENDIX 1: Specialist CV

6 Kinloch Crescent	Leigh-Ann de Wet	leighann.dewet@gmail.com
o kiniden ereseent	MSc Pri. Sci. Nat.	<u>icignann.ucwct@gman.com</u>
Durban North	Biodiversity Specialist	083 352 1936

Profile

A biodiversity specialist with a history in botanical research, biodiversity assessments and associated planning in developing countries. Possesses experience in classification of ecosystems and development of management and monitoring plans for a variety of ecosystems from the spiny thicket of Madagascar to the Rainforests of West and Central Africa. Experience also includes Biodiversity Assessments (comprising classification and mapping of ecosystems and habitats) of ecosystems and vegetation types throughout Southern Africa including grasslands, forests, thicket, bushveld and fynbos with associated conservation and management recommendations.

Key Expertise

- Ecological research methodology development
- Ecological research
- Habitat and vegetation mapping
- Habitat and vegetation classification
- Report and paper writing
- Synthesis of specialist work into integrated assessments
- Ecological statistics
- Environmental Management and Monitoring

Education

2005 - 2007	MSc in Botany – Rhodes University
2005	BSc Honours in Botany (with Distinction) – Rhodes University
2001 - 2004	BSc (Botany and Entomology) – Rhodes University
Courses	
2012	

2013	Wetland Management: Introduction to Law – University of the Free State
2013	Wetland Management: Introduction and Delineation Short Course –
	University of the Free State
2011	Land Degradation Short Course – Rhodes University
2009	EIA Short Course – Rhodes University and Coastal and Environmental
	Services

Membership

- 2012 Present Professional Natural Scientist with SACNASP: Ecological Science (No. 400233/12)
- 2012 2018 High Conservation Value Assessor (plants) with the Round Table of Sustainable Palm Oil.



South African Association of Botanists
Botanical Society of South Africa
Wildlife and Environment Society of South Africa
Grasslands Society of Southern Africa

Professional experience

2014 - Current Owner of LD Biodiversity Consulting – Biodiversity Specialist

Started own company (Sole Proprietor) to focus on Ecological Assessments including baseline assessments (habitat and ecosystem classification) as well as Management and Monitoring for large projects. Responsibilities include:

- Ecological Surveys including Baseline Assessments, Biodiversity Management and Monitoring Plans and Spatial Planning for biodiversity goals to meet international standards
- Offset design
- Strategic Environmental Planning
- Mapping (QGIS)
- Research
- Financial Management

2012 - 2014 Digby Wells Environmental – Unity Manager: Biophysical

Management of the Biophysical Department, specifically Flora and Fauna although included the overseeing and review of both Freshwater Ecology and Wetlands as well. Responsibilities included:

- Conducting and management of Ecological Baseline and Impact Assessments to meet international standards
- Biodiversity Management and Monitoring Plans
- Management of a team of between four and seven colleagues and specialists

2009 – 2012 Coastal and Environmental Services – Senior Environmental Consultant and Ecological Specialist

Ecological specialist responsible for conducting ecological assessments including baseline and impact assessments for Fauna and Flora. Later in this time for overseeing junior ecologists and training. Key responsibilities included:

- Conducting Ecological Baseline and Impact Assessments to international standards
- Strategic environmental planning
- Managing teams of specialists
- Mapping (Arc)
- Research

2007 - 2009 Rhodes University (South Africa) and Sheffield University (England) – NERC Research Assistant

Design and conducting of a large common or garden experiment looking at the effects of global climate change on grassland composition. Key responsibilities included:



- Experimental design
- Experiment implementation
- Data analyses

Awards

2005	Best Young Botanist second prize for a presentation entitled: "Population
	biology and effects of harvesting on <i>Pelargonoium reniforme</i> (Geraniaceae)
	in Grahamstown and surrounding areas" at the SAAB conference. Dean's
	list, Academic Colours, Masters Scholarship.
2004	Putterill Prize for conservation in the Eastern Cape, Dean's list, Academic
	Half Colours, Honours Scholarship.
2001 - 2003	Dean's List

Publications

de Wet, L., Downsborough, L., Reimers, B., and Weah, C. (in prep). Traditional ecological knowledge and social survey as a proxy for large mammal scientific survey in Liberia.

de Wet, L., Downsborough, L., Reimers, B., and Weah, C (in prep). Traditional ecological knowledge and presence of large mammals in Liberia: a case study.

de Wet, L., and Downsborough, L. (in prep). A case for using traditional knowledge for community managed multiple use conservation areas in Liberia.

Taylor, S, Ripley, B, Martin, T, **de Wet, L,** Woodward, I and Osborne, C (2014.) Physiological advantages of C4 grasses in the field: a comparative experiment demonstrating the importance of drought. Global Change Biology – in Press.

Ripley BS, **de Wet**, **L** and Hill MP (2008). Herbivory-induced reduction in photosynthetic productivity of water hyacinth, *Eichhornia crassipes* (Martius) Solms-Laubach (Pontederiaceae), is not directly related to reduction in photosynthetic leaf area. African Entomology 16(1): 140-142.

de Wet LR, Barker NP and Peter CI (2008). The long and the short of gene flow and reproductive isolation: Inter-Simple Sequence Repeat (ISSR) markers support the recognition of two floral forms in *Pelargonium reniforme* (Geraniaceae). Biochemical Systematics and Ecology 36: 684-690.

de Wet L, NP Barker and CI Peter (2006). Beetles and Bobartia: an interesting herbivore-plant relationship. Veld & flora. September: 150 – 151.

de Wet LR and Botha CEJ (2007). Resistance or tolerance: An examination of aphid (*Sitobion yakini*) phloem feeding on Betta and Betta-Dn wheat (*Triticum aestivum* L.). South African Journal of Botany 73(1): 35-39.



de Wet L (2005). Is *Pelargonium reniforme* in danger? The effects of harvesting on *Pelargonium reniforme*. Veld & Flora. December: 182-184.

Presentations

2013	LR de Wet – Biodiversity Actions Plans for existing mines: Making them Work for
	Grassland Conservation - Grassland Society of Southern Africa Congress,
	Limpopo
2011	LR de Wet - Finding Ecological Benefits of Windfarms – Thicket Forum, Grahamstown
2010	Lubke, RA, N Davenport, LR de Wet and C Fordham – The ecology and distribution of endorheic pans in the subtropical thicket vegetation near Port Elizabeth, Eastern Cape, South Africa – International Association for Vegetation Science, 53rd Annual Symposium, Ensenada, Mexico.
2006	LR de Wet, Barker, N and Peter, C – Pollinator-mediated selection in <i>Pelargonium reniforme</i> as described by Inter Simple Sequence Repeat markers. – South African Association of Botanists (SAAB) conference.
2006	LR de Wet , Barker, N and Peter, C– Pollinator-mediated selection of <i>Pelargonium reniforme</i> and two floral morphs described by inter simple sequence repeat markers – Southern African Society for Systematic Biology (SASSB) conference.
2005	LR de Wet and Vetter, S – Population biology and effects of harvesting on <i>Pelargonium reniforme</i> (Geraniaceae) in Grahamstown and surrounding areas, Eastern Cape, South Africa – South African Association of Botanists (SAAB) conference.
2005	LR de Wet and Vetter, S – Harvesting of <i>Pelargonium reniforme</i> in Grahamstown; what are the implications for populations of the plant? – Thicket Forum
2005	LR de Wet – Harvesting of <i>Pelargonium reniforme</i> in Grahamstown; what are the implications for populations of the plant? – Annual general meeting. Botanical Society of South Africa, Albany Branch.
2004	LR de Wet – Population biology of <i>Pelargonium reniforme</i> – Annual general meeting. Botanical Society of South Africa, Albany Branch.



CONTACT DETAILS

Name of Company	CES – Environmental and Social Advisory Services
Designation	Cape Town Branch
Profession	Principal Environmental Consultant, Botanical Specialist and Branch Manager
Years with firm	Seven (7) years
E-mail	t.martin@cesnet.co.za
Office number	+27 (0)21 045 0900
Nationality	South African
Professional Body	 SACNASP: South African Council for Natural Scientific Profession: Professional Natural Scientist (400018/14) SAAB: Member of the South African Association of Botanists IAIASa: Member of the International Association for Impact Assessments South Africa Member of Golden Key International Honour Society
Key areas of expertise	 Biodiversity Surveys and Impact Assessments Environmental Impact Assessments Critical Habitat Assessments Biodiversity Monitoring

PROFILE

Ms Tarryn Martin

Tarryn holds a BSc (Botany and Zoology), a BSc (Hons) in African Vertebrate Biodiversity and an MSc with distinction in Botany from Rhodes University. Tarryn's Master's thesis examined the impact of fire on the recovery of C₃ and C₄ Panicoid and non-Panicoid grasses within the context of climate change for which she won the Junior Captain Scott-Medal (Plant Science) for producing the top MSc of 2010 from the South African Academy of Science and Art as well as an Award for Outstanding Academic Achievement in Range and Forage Science from the Grassland Society of Southern Africa. Tarryn specialises in conducting vegetation assessments in South Africa, Mozambique and other African countries. These assessments are often to IFC standards, specifically Performance Standard 6. Tarryn has also undertaken critical habitat assessments for areas requiring biodiversity offsets. Other botanical related work includes, developing alien management plans as well as implementing a terrestrial monitoring plan, which includes monitoring forest health, at Kenmare Moma Heavy Minerals Mine.



EMPLOYMENT EXPERIENCE	Environmental Consultant and Botanical Specialist, EOH Coastal and Environmental Services May 2012-Present
	 Conducting botanical and ecological assessment for local and international EIAs in Southern Africa
	 Identifying and mapping vegetation communities and sensitive areas
	 Designing and implementing monitoring plans
	 Designing rehabilitation and biodiversity offset plans
	 Designing alien management plans
	Critical Habitat Assessments
	Managing budgets
	Managing the Cape Town branch
	 Coordinating specialists and site visits
	Accounts Manager, Green Route DMC
	October 2011- January 2012
	 Project and staff co-ordination
	Managing large budgets for incentive and conference groups
	travelling to southern Africa
	Creating tailor-made programs for clients
	 Negotiating rates with vendors and assisting with the ground management of inbound groups to ensure client satisfaction.
	Camp Administrator and Project Co-ordinator, Windsor Mountain
	International Summer Camp, USA
	 April 2011 - September 2012 Co-ordinated staff and camper travel arrangements
	 Coordinated stan and camper traveral analgements Coordinated main camp events
	 Assisted with marketing the camp to prospective families.
	Freelance Project Manager, Green Route DMC
	June 2010 - April 2011
	Project and staff co-ordination
	 Managing large budgets for incentive and conference groups
	travelling to southern Africa
	 Creating tailor-made programs for clients
	 Negotiating rates with vendors and assisting with the
	ground management of inbound groups to ensure client satisfaction.
	Satisfaction.
	Camp Counselor, Windsor Mountain Summer Camp, USA
	June 2010 - October 2010
	NERC Research Assistant, Botany Department, Rhodes University, Grahamstown in collaboration with Sheffield University, Sheffield, England
	April 2009 - May 2009
	Set up and maintained experiments within a common
	garden plot experiment
	 collected, collated and entered data

TARRYN MARTIN Curriculum Vitae



	 Assisted with the analysis of the data and writing of journal articles
	Head Demonstrator, Botany Department, Rhodes University March 2007 - October 2008
	Operations Assistant, Green Route DMC September 2005 - February 2007 • Co-ordination
Publications	 Ripley, B.; Visser, V.; Christin, PA.; Archibald, S.; Martin, T and Osborne, C. Fire ecology of C₃ and C₄ grasses depends on evolutionary history and frequency of burning but not photosynthetic type. <i>Ecology</i>. 96 (10): 2679-2691. 2015 Taylor, S.; Ripley, B.S.; Martin, T.; De Wet, L-A.; Woodward, F.I.; Osborne, C.P. Physiological advantages of C₄ grasses in the field: a comparative experiment demonstrating the importance of drought. <i>Global Change Biology</i>. 20 (6): 1992-2003. 2014
	 Ripley, B; Donald, G; Osborne, C; Abraham, T and Martin, T. Experimental investigation of fire ecology in the C3 and C4 subspecies of <i>Alloteropsis semialata</i>. <i>Journal of Ecology</i>. 98 (5): 1196 - 1203. 2010
	 South African Association of Botanists (SAAB) conference, Grahamstown. Title: Responses of C3 and C4 Panicoid and non- Panicoid grasses to fire. January 2010
	 South African Association of Botanists (SAAB) conference, Drakensberg. Title: Photosynthetic and Evolutionary determinants of the response of selected C3 and C4 (NADP-ME) grasses to fire. January 2008
Courses	 Rhodes University and CES, Grahamstown EIA Short Course 2012 Fynbos identification course, Kirstenbosch, 2015. Photography Short Course, Cape Town School of Photography, 2015. Using Organized Reasoning to Improve Environmental Impact Assessment, 2018, International IAIA conference, Durban
CONSULTING EXPERIENCE	 International Projects 2019: Undertook the Kenmare Road and Infrastructure Botanical Baseline Survey and Impact Assessment for an infrastructure corridor that will link the existing mine at Moma to the new proposed mine at Pillivilli in Nampula Province, Mozambique. This assessment was to IFC standards.



- 2. 2012 2019: Kenmare Terrestrial Monitoring Program Project Manager and Specialist Survey, Nampula Province, Mozambique.
- 3. 2018: Conducted a field survey and wrote a botanical report to IFC standards for the proposed Balama Graphite Mine Environmental and Social Impact Assessment (ESIA) in Cabo Delgado Province, Mozambique.
- 4. 2018: Co-authored the critical habitat assessment chapter for the proposed Kenmare Pilivilli Heavy Minerals Mine.
- 5. 2018: Authored the Conservation Efforts chapter for the Kenmare Pilivilli Heavy Minerals Mine.
- 6. 2017-2018: Co-authored and analysed data for the Kenmare Bioregional Survey of *Icuria dunensis* (species trigger for critical habitat) in Nampula Province, Mozambique. This was for a mining project that needed to be IFC compliant.
- 7. 2017: Conducted a field survey and wrote a botanical report to IFC standards for the proposed Ancuabe Graphite Mine Environmental and Social Impact Assessment (ESIA) in Cabo Delgado Province, Mozambique.
- 8. 2017-2018: Managed the Suni Resources Montepuez Graphite Mine Environmental Impact Assessment. This included the management of ten specialists, the co-ordination of their field surveys, regular client liaison and the writing of the Environmental Impact Assessment Report which summarised the specialists findings, assessed the impacts of the proposed mine on the environment and provided mitigation measures to reduce the impact.

I was also the lead botanist for this baseline survey and impact assessment and undertook the required field work and analysed the data and wrote the report.

- 9. 2017: Undertook the botanical baseline survey and impact assessment for the proposed Kenmare Pilivili Heavy Mineral Mine in Nampula Province, Mozambique. This was to IFC Standards.
- 10. 2017: Ecological Survey for the Megaruma Mining Limitada Ruby Mine Exploration License, Cabo Delgado, Mozambique.
- 11. 2016: Undertook the botanical baseline survey and impact assessment, wrote an alien invasive management plan and coauthored the biodeiveristy monitoring plan for this farm. The project was located in Zambezia Province, Mozambique.
- 12. 2015-2016: Conducted the Triton Minerals Nicanda Hills Graphite Mine Botanical Survey and Impact Assessment. Was also the project manager and specialist co-ordinator for this project. The project was located in Cabo Delgado Province, Mozambique.
- 13. 2015: Was part of the team that undertook a Critical Habitat Assessment for the Nhangonzo Coastal Stream site at Inhassora in Mozambique that Sasol intend to establish drill pads at. This project needed to meet the IFC standards.
- 14. 2014: Lurio Green Resources Wood Chip Mill and Medium Density Fibre-board Plant, Project Manager and Ecological Specialist, Nampula Province, Mozambique. 2014-2015.
- 15. 2013-2014: LHDA Botanical Survey, Baseline and Impact assessment, Lesotho.



- 16. 2014: Biotherm Solar Voltaic Ecological Assessment, Zambia.
- 17. 2013-2014: Lurio Green Resources Plantation Botanical Assessment, Vegetation and Sensitivity Mapping, Specialist Co-ordination, Nampula Province, Mozambique.
- 18. 2013: Syrah Resources Botanical Baseline Survey and Ecological Assessment., Cabo Delgado Mozambique.
- 19. 2013-2014: Baobab Mining Ecological Baseline Survey and Impact Assessment, Tete, Mozambique.

South African Projects

- 20. 2019: Undertook the Cape Agulhas Municipality Botanical Assessment for the expansion of industrial zone, Western Cape, South Africa, 2019.
- 21. 2018: Undertook an Ecological Assessment for the construction of a farm dam in Greyton, Western Cape.
- 22. 2018: Conducted the Ecological Survey for a housing development in Noordhoek, Cape Town
- 23. 2018: Conducted the field survey and developed an alien invasive management plan for the Swartland Municipality, Western Cape.
- 24. 2017: Undertook the field survey and co-authored a coastal dune study that assesses the impacts associated with the proposed rezoning and subdivision of Farm Bookram No. 30 to develop a resort.
- 25. 2017: Project managed and co-authored a risk assessment for the use of Marram Grass to stabilise dunes in the City of Cape Town.
- 26. 2015-2016: iGas Saldanha to Ankerlig Biodiversity Assessment Project Manager, Saldanha.
- 27. 2015: Innowind Ukomoleza Wind Energy Facility Alien Invasive Management Plan, Eastern Cape Province, South Africa.
- 28. 2015: Savannah Nxuba Wind Energy Facility Powerline Ecological Assessment, ground truthing and permit applications, Eastern Cape South Africa.
- 29. 2014: Cob Bay botanical groundtruthing assessment, Eastern Cape, South Africa.
- 30. 2013-2016: Dassiesridge Wind Energy Facility Project Manager, Eastern Cape, South Africa.
- 31. 2013: Harvestvale botanical groundtruthing assessment, Eastern Cape, South Africa.
- 32. 2012: Tsitsikamma Wind Energy Facility Community Power Line Ecological Assessment, Eastern Cape, South Africa.
- 33. 2012: Golden Valley Wind Energy Facility Power Line Ecological Assessment, Eastern Cape, South Africa.
- 34. 2012: Middleton Wind Energy Facility Ecological Assessment and Project Management, Eastern Cape, South Africa.
- 35. 2012: Mossel Bay Power Line Ecological Assessment, Western Cape, South Africa.
- 36. 2012: Groundtruthing the turbine sites for the Waainek Wind Energy Facility, Eastern Cape, South Africa.
- 37. 2012: Toliara Mineral Sands Rehabilitation and Offset Strategy Report, Madagascar.



CERTIFICATION

I, the undersigned, certify that to the best of my knowledge and belief, this CV correctly describes me, my qualifications, and my experience. I understand that any wilful misstatement described herein may lead to my disqualification or dismissal, if engaged.

Tarryn Martin

Date: 11 April 2019



environmental affairs

Department: Environmental Affairs REPUBLIC OF SOUTH AFRICA

DETAILS OF THE SPECIALIST, DECLARATION OF INTEREST AND UNDERTAKING UNDER OATH

File Reference Number: NEAS Reference Number: Date Received:

DEA/EIA/

(For official use only)

Application for authorisation in terms of the National Environmental Management Act, Act No. 107 of 1998, as amended and the Environmental Impact Assessment (EIA) Regulations, 2014, as amended (the Regulations)

PROJECT TITLE

Proposed 132 kV sub-transmission line for the proposed Boulders Wind Energy Facility, Western Cape Province, South Africa.

Kindly note the following:

- 1. This form must always be used for applications that must be subjected to Basic Assessment or Scoping & Environmental Impact Reporting where this Department is the Competent Authority.
- This form is current as of 01 September 2018. It is the responsibility of the Applicant / Environmental Assessment Practitioner (EAP) to ascertain whether subsequent versions of the form have been published or produced by the Competent Authority. The latest available Departmental templates are available at https://www.environment.gov.za/documents/forms.
- 3. A copy of this form containing original signatures must be appended to all Draft and Final Reports submitted to the department for consideration.
- 4. All documentation delivered to the physical address contained in this form must be delivered during the official Departmental Officer Hours which is visible on the Departmental gate.
- 5. All EIA related documents (includes application forms, reports or any EIA related submissions) that are faxed; emailed; delivered to Security or placed in the Departmental Tender Box will not be accepted, only hardcopy submissions are accepted.

Departmental Details

Postal address: Department of Environmental Affairs Attention: Chief Director: Integrated Environmental Authorisations Private Bag X447 Pretoria 0001

Physical address: Department of Environmental Affairs Attention: Chief Director: Integrated Environmental Authorisations Environment House 473 Steve Biko Road Arcadia

Queries must be directed to the Directorate: Coordination, Strategic Planning and Support at: Email: EIAAdmin@environment.gov.za

1. SPECIALIST INFORMATION

Specialist Company Name:	Coastal and Envir	unment	al Services	(PTY) (rel
B-BBEE	Contribution level (indicate 1	1	Percentage	
	to 8 or non-compliant)	1	Procurement recognition	135%
Specialist name:	Tarryn Martin			
Specialist Qualifications:	MSc Botany		1	a special of the strend show
Professional				
affiliation/registration:	SACNASP			
Physical address:	Block C, The Esti	yavies,	oxbow Cres	cent,
Postal address:	Century City		2014년 1월 19년 1월 19년 1월 19년 1월 19년	a the concertaint
Postal code:	7441 0	Cell:	0713	32 3994
Telephone:	021-045-0100		0864	10 7822
E-mail:	cesct@cesnet-	CO 29		

2. DECLARATION BY THE SPECIALIST

I,	Taryn	Martin	, declare that -
		6 D26 D30	

- I act as the independent specialist in this application;
- I will perform the work relating to the application in an objective manner, even if this results in views and findings that are not favourable to the applicant;
- I declare that there are no circumstances that may compromise my objectivity in performing such work;
- I have expertise in conducting the specialist report relevant to this application, including knowledge of the Act, Regulations and any guidelines that have relevance to the proposed activity;
- I will comply with the Act, Regulations and all other applicable legislation;
- I have no, and will not engage in, conflicting interests in the undertaking of the activity;
- I undertake to disclose to the applicant and the competent authority all material information in my possession that
 reasonably has or may have the potential of influencing any decision to be taken with respect to the application by
 the competent authority; and the objectivity of any report, plan or document to be prepared by myself for
 submission to the competent authority;
- all the particulars furnished by me in this form are true and correct; and
- I realise that a false declaration is an offence in terms of regulation 48 and is punishable in terms of section 24F of the Act.

Signature of the Specialist

Name of Company:

18 - 11 - 2019

Date

3. UNDERTAKING UNDER OATH/ AFFIRMATION

I, <u>Tarryn Martin</u>, swear under oath / affirm that all the information submitted or to be submitted for the purposes of this application is true and correct.

Signature of the Specialist Environmental Services Coastal Name of Company 2019 21 November Date GHOUWAH EMANDIEN GHOUVAH EIVIANDIEN Commissioner of Oaths <u>HR Professional (HRP)</u> Member number: 11013 SABPPTM Block C the Estuaries, OxBow Lane Century Avenue, Century City Milnerton, 7441 21 Nelember 2019 Signature of the Commissioner of Oaths SA BOARD FOR PEOPLE PRACTICES Yearny HR standards

Date

21-3

· 영화 사람이 이 가지 않는 것 같아요. 이 가지 않는 것이 않는 것이 않는 것이 같아요. 이 가지 않는 것이 않 것이 않는 않 않는 것이 않는 것 것이 않는 것이 않 것이 않는 않는 것이 않는 않이 않는 않는 것이 않는 않는 것이 않는 것이 않는 않는 않는 않는 않는 않는 않는 않는 않는 않이 않이 않는 않는 않는 않이 않이 않는 않는 않는 않이 않는 않이 않는 않는 않이 않이 않. 않이 않는 않는 않이 않이

SOUWAR EMANDIEN



environmental affairs

Department: **Environmental Affairs REPUBLIC OF SOUTH AFRICA**

DETAILS OF THE SPECIALIST, DECLARATION OF INTEREST AND UNDERTAKING UNDER OATH

File Reference Number: NEAS Reference Number: Date Received:

(For official use only)

Application for authorisation in terms of the National Environmental Management Act, Act No. 107 of 1998, as amended and the Environmental Impact Assessment (EIA) Regulations, 2014, as amended (the Regulations)

DEA/EIA/

PROJECT TITLE

Proposed 132 kV sub-transmission line for the proposed Boulders Wind Energy Facility, Western Cape Province, South Africa.

Kindly note the following:

- 1. This form must always be used for applications that must be subjected to Basic Assessment or Scoping & Environmental Impact Reporting where this Department is the Competent Authority.
- 2. This form is current as of 01 September 2018. It is the responsibility of the Applicant / Environmental Assessment Practitioner (EAP) to ascertain whether subsequent versions of the form have been published or produced by the Competent Authority. The latest available Departmental templates are available at https://www.environment.gov.za/documents/forms.
- 3. A copy of this form containing original signatures must be appended to all Draft and Final Reports submitted to the department for consideration.
- 4. All documentation delivered to the physical address contained in this form must be delivered during the official Departmental Officer Hours which is visible on the Departmental gate.
- 5. All EIA related documents (includes application forms, reports or any EIA related submissions) that are faxed; emailed; delivered to Security or placed in the Departmental Tender Box will not be accepted, only hardcopy submissions are accepted.

Departmental Details

Postal address: Department of Environmental Affairs Attention: Chief Director: Integrated Environmental Authorisations Private Bag X447 Pretoria 0001 Physical address: Department of Environmental Affairs Attention: Chief Director: Integrated Environmental Authorisations Environment House 473 Steve Biko Road Arcadia Queries must be directed to the Directorate: Coordination, Strategic Planning and Support at:

Email: EIAAdmin@environment.gov.za

1. SPECIALIST INFORMATION

Specialist Company Name:	LB BIODIVERSITY				
B-BBEE	Contribution level (indicate 1	_	Percentage)	MILIO EN MAPNIC
	to 8 or non-compliant)	5	Procureme	nt	exempted
			recognition		exoverpico
Specialist name:	LEIGH-MNN ROBYNNE DE	WET			
Specialist Qualifications:	MSc				
Professional	RCINC				
affiliation/registration:	hisi nat				
Physical address:	6 KINLOLA (RESCENT, DURBAN NORTH, 405)				
Postal address:	6 KINLOLA CHESLEM D	MRBAN NOR	TM, 405	1	
Postal code:	4051	Cell:		083 3521	936
Telephone:	083 252 1936	Fax:		NA	
E-mail:	leighann, dewet @ gmail	. IOM			

2. DECLARATION BY THE SPECIALIST

I, LEIGH-ANN DE N/ET, declare that -

- I act as the independent specialist in this application;
- I will perform the work relating to the application in an objective manner, even if this results in views and findings that are not favourable to the applicant;
- I declare that there are no circumstances that may compromise my objectivity in performing such work;
- I have expertise in conducting the specialist report relevant to this application, including knowledge of the Act, Regulations and any guidelines that have relevance to the proposed activity;
- I will comply with the Act, Regulations and all other applicable legislation;
- I have no, and will not engage in, conflicting interests in the undertaking of the activity;
- I undertake to disclose to the applicant and the competent authority all material information in my possession that
 reasonably has or may have the potential of influencing any decision to be taken with respect to the application by
 the competent authority; and the objectivity of any report, plan or document to be prepared by myself for
 submission to the competent authority;
- all the particulars furnished by me in this form are true and correct; and
- I realise that a false declaration is an offence in terms of regulation 48 and is punishable in terms of section 24F of the Act.

Signature of the Specialist

IEIGH-ANN DE WET

Name of Company:

72 101 / 2020

Date

3. UNDERTAKING UNDER OATH/ AFFIRMATION

ZANGES MULLANCE	swear under oath / affirm-that all the information submitted or to be
submitted for the purposes of this application is	
C4.	Most
Signature of the Specialist	
LEIGHT-ANN DE WET	
Name of Company	
22/01/ 2020	
Date	COMMISSIONER OF OATHS
(inner)	AWELS J MAKING
Signature of the Commissioner of Oaths	41 NEWPORT DRIVE
22101/2020.	GLEN ASHLEY 4022 DATE: D

Date

5' 41



CONTACT DETAILS

Name of Company	CES – Environmental and Social Advisory Services	
Designation	Cape Town Branch	
Position	Principal Environmental Consultant	
Years with firm	Seven (7) Years	
E-mail	a.jackson@cesnet.co.za	
Office number	+27 (0)21 045 0900	
Nationality	South African	
Professional Body	SACNASP IAIAsa Herpetological Association of Southern Africa	
Key areas of expertise	 Faunal Impact Assessments Environmental, Social and Health Impact Assessments Environmental and Social Risk Management 	

PROFILE

Ms Amber Jackson

Amber holds a Masters in Environmental Management from the University of Cape Town and has a background in both Social and Ecological work. Her undergraduate degrees focused on Ecology, Conservation and Environment with particular reference to landscape effects on Herpetofauna, while her masters focused on the environmental management of social and ecological systems. With a dissertation in food security that investigated the complex food system of informal and formal distribution markets. At CES, Amber has been responsible for the management of projects and specialist teams, the preparation and monitoring of project budgets in excess of \$500 000. She has managed Environmental, Social and Health Impact Assessments for projects in the renewable, housing, agri-forestry and mining sectors in Mozambique and South Africa to national and international lenders standards including the AfDB, EIB and IFC. Amber specializes in faunal assessments and has conducted a number of these in the both South Africa and Mozambique to international standards, the majority were assisted by and to Prof Bill Branch. She has recently concluded an Environmental and Social Rik management course with the IFC held in Johannesburg over 2018.



EMPLOYMENT EXPERIENCE	 Environmental Consultant, CES 2011 – Present Project Management, including budgets, deliverables and timelines. Environmental Impact Assessments and Basic Assessments project Environmental Control Officer Faunal Impact Assessment Public/client/authority liaison Mentoring and training of junior staff
Academic Qualifications	 University of Cape Town, Cape Town M. Phil Environmental Management 2011 University of the Witwatersrand, Johannesburg BSc (Hons) Ecology, Environment and Conservation 2008 University of the Witwatersrand, Johannesburg BSc 'Ecology, Environment and Conservation' and Zoology 2007
COURSES	International Finance Corporation Environmental and Social Risk Management (ESRM) Program January – November 2018 IAIA WC EMP Implementation Workshop 27 February 2018 IAIAsa National Annual Conference Goudini Spa, Rawsonville. August 2017 Biodiversity & Business Indaba, NBBN Theme: Moving Forward Together (Partnerships & Collaborations) April 2017 Snake Awareness, Identification and Handling course, Cape Reptile Institute (CRI) November 2016 Coaching Skills programme, Kim Coach November 2016 Western Cape Biodiversity Information Event, IAIAsa Theme: Biodiversity offsets & the launch of a Biodiversity Information Tool May 2016 Mainstreaming Biodiversity into Business: WHAT, WHY, WHEN and HOW Hosted by Dr Marie Parramon Gurney on behalf of the NBBN at the Rhodes Business School, June 2014 IAIAsa National Annual Conference Thaba'Nchu Sun, Bloemfontein September 2013 St Johns Life first aid course July 2012



CONSULTING EXPERIENCE

Faunal Impact Assessments,

- Boschendal Estate Faunal Opportunities and Constraints, WC, SA.
- Suni Resources Balama Graphite Mine Project (ESIA), Mozambique.
- City of Johannesburg Municipal Reserve Proclamation for Linksfield Ridge and Northcliff Hill, South Africa.
- Battery Minerals Montepuez Graphite Mine Project (ESIA), Mozambique.
- Triton Minerals Nicanda Hills Graphite Mine Project (ESIA), Mozambique.
- Sasol Biodiversity Assessment
- Augrabies falls hydro-electric project Hydro-SA (ESIA)
- Lesotho Highlands Water Project (ESIA), Lesotho.
- Lurio Green Resources Forestry Projects (ESIA), Mozambique.
- Malawi Monazite mine Projects (ESIA) EMP ecological management contribution

Post EIA

 Crooks Brothers Post EIA Work- Environmental and Social EMPr, Policies, Management Plans and Monitoring Programmes

Mining

• Triton Ancuabe Graphite Mine (ESHIA), Mozambique.

Risk Assessment

- Blouberg Development Initiative- E&S Risk Assessment
- Port St Johns Second Beach Coastal Infrastructure Project.

Gap Analysis

 Bankable Feasibility Study of Simandou Infrastructure Project – Port and Railway Summary of critical habitat, biodiversity offset plan and monitoring and evaluation plan.

Coastal Development

- Port St Johns Second Beach Coastal Infrastructure Project (EIA), South Africa.
- PGS Seismic Project (ESIA), Mozambique.
- Woodbridge Island Revetment checklist.

Forestry (Mozambique)

- Lurio Green Resources Forestry Projects, (ESIA Upgrade).
- Niassa Green Resources Forestry Projects (ESIA).
- Green Resources Woodchip and MDF plant (EPDA).

Renewable Energy

- G7 Brandvalley Wind Energy Project (EIA)
- G7 Rietkloof Wind Energy Project (EIA)
- G7 Brandvalley Powerlines (BA)
- G7 Rietkloof Powerlines (BA)
- Boschendal wine estate Hydro-electric schemes (BA, 24G and WULA)
- Mossel Bay Wind Energy Project (EIA)
- Mossel Bay Powerline (BA) 132kV interconnection



- Inyanda Farm Wind Energy (EIA)
- Middleton Wind Energy (EIA)
- Peddie Wind Energy (EIA)
- Cookhouse Wind Energy Project (EIA)
- Haverfontein Wind Energy Project (EIA)
- Plan 8 Wind Energy Project (EIA)
- Brakkefontein Wind Energy Project (EIA)
- Grassridge Wind Energy Project (EIA) (Coega)
- St Lucia Wind Energy Project (EIA)

Estate Projects,

- Belmont Valley Golf Course and Makana Residential Estate (EIA)
- Belton Farm Eco Estate (BA).

Palm Oil Projects

Liberia Palm bay & Butow (ESIA)

Construction audits and Environmental Control Officer (Construction)

- Enel Paleisheuwel Solar farm (Lead ECO)
- NRA Caledon road upgrade ECO
- Solar Capital DeAar Solar farm annual audits
- Eskom Pinotage substation WUL offset compliance

CERTIFICATION

I, the undersigned, certify that to the best of my knowledge and belief, this CV correctly describes me, my qualifications, and my experience. I understand that any wilful misstatement described herein may lead to my disqualification or dismissal, if engaged.

AMBER LEAH JACKSON

10 MAY 2019



environmental affairs

REPUBLIC OF SOUTH AFRICA

DETAILS OF THE SPECIALIST, DECLARATION OF INTEREST AND UNDERTAKING UNDER OATH

File Reference Number: NEAS Reference Number:

Department: Environmental Affairs

(For official use only)

Application for authorisation in terms of the National Environmental Management Act, Act No. 107 of 1998, as amended and the Environmental Impact Assessment (EIA) Regulations, 2014, as amended (the Regulations)

DEA/EIA/

PROJECT TITLE

Date Received:

Proposed 132 kV sub-transmission line for the proposed Boulders Wind Energy Facility, Western Cape Province, South Africa.

Kindly note the following:

- 1. This form must always be used for applications that must be subjected to Basic Assessment or Scoping & Environmental Impact Reporting where this Department is the Competent Authority.
- 2. This form is current as of 01 September 2018. It is the responsibility of the Applicant / Environmental Assessment Practitioner (EAP) to ascertain whether subsequent versions of the form have been published or produced by the Competent Authority. The latest available Departmental templates are available at https://www.environment.gov.za/documents/forms.
- 3. A copy of this form containing original signatures must be appended to all Draft and Final Reports submitted to the department for consideration.
- 4. All documentation delivered to the physical address contained in this form must be delivered during the official Departmental Officer Hours which is visible on the Departmental gate.
- 5. All EIA related documents (includes application forms, reports or any EIA related submissions) that are faxed; emailed; delivered to Security or placed in the Departmental Tender Box will not be accepted, only hardcopy submissions are accepted.

Departmental Details

Postal address: Department of Environmental Affairs Attention: Chief Director: Integrated Environmental Authorisations Private Bag X447 Pretoria 0001

Physical address: Department of Environmental Affairs Attention: Chief Director: Integrated Environmental Authorisations Environment House 473 Steve Biko Road Arcadia

Queries must be directed to the Directorate: Coordination, Strategic Planning and Support at: Email: ElAAdmin@environment.gov.za

Details of Specialist, Declaration and Undertaking Under Oath

Page 1 of 3

1. SPECIALIST INFORMATION

Specialist Company Name:	CES					
B-BBEE	Contribution level (indicate 1		Percentage			
	to 8 or non-compliant)		Procurement recognition			
Specialist name:	AMBER JACKSON	<u> </u>				-
Specialist Qualifications:	MPHIL Environmental Manageme	nt				
Professional	IAIAsa, SACNASP and HAA					129123911
affiliation/registration:						
Physical address:	5 Pepper Tree Sq, 87 Third Ave, Kennelworth					
Postal address:	5 Pepper Tree Sq, 87 Third Ave, Kennelworth					
Postal code:		Cell:	07	8 340 6295	and the	
Telephone:	021 045 0900	Fax:				
E-mail:	a.jackson@cesnet.co.za					

2. DECLARATION BY THE SPECIALIST

I, ___AMBER JACKSON_, declare that -

- I act as the independent specialist in this application;
- I will perform the work relating to the application in an objective manner, even if this results in views and findings that are not favourable to the applicant;
- I declare that there are no circumstances that may compromise my objectivity in performing such work;
- I have expertise in conducting the specialist report relevant to this application, including knowledge of the Act, Regulations and any guidelines that have relevance to the proposed activity;
- I will comply with the Act, Regulations and all other applicable legislation;
- I have no, and will not engage in, conflicting interests in the undertaking of the activity;
- I undertake to disclose to the applicant and the competent authority all material information in my possession that reasonably has or may have the potential of influencing - any decision to be taken with respect to the application by the competent authority; and - the objectivity of any report, plan or document to be prepared by myself for submission to the competent authority;
- all the particulars furnished by me in this form are true and correct; and
- I realise that a false declaration is an offence in terms of regulation 48 and is punishable in terms of section 24F of the Act.

Details of Specialist, Declaration and Undertaking Under Oath

Signature of the Specialist

CES

Name of Company:

10 February 2020

Date

D3447 GEMEENSKAPDIENSSENTRUM
10 FEB 2020
COMMUNITY SERVICE CENTRE MILNERTON
SOUTH AFRICAN POLIC Page 2 of 3 -

3. UNDERTAKING UNDER OATH/ AFFIRMATION

I, _AMBER JACKSON_, swear under oath / affirm that all the information submitted or to be submitted for the purposes of this application is a rule and correct./

Signature of the Specialist l

CES

Name of Company

10 February 2020 Date 7235068-7. CST. Noru.

Signature of the Commissioner of Oaths

Date 10/02/2020

GEMEETWARDIENSSENTRUM 10 FEB 2020 COMMUNITY SURVICE CENTRE MILIVERTON SOUTH AFRICAN POLICE SERVICE

Details of Specialist, Declaration and Undertaking Under Oath