

# VOLUME TWO HERITAGE AND AMENITY

CORK COUNTY DEVELOPMENT PLAN 2022





The Cork County Development Plan 2022 was adopted by the Elected Members of Cork County Council on 25<sup>TH</sup> April 2022.


The Plan came into effect on 6<sup>TH</sup> June 2022.





## Contents

Chapter 1 Record of Protected Structures	9
Chapter 2 Architectural Conservation Areas	151
Chapter 3 Nature Conservation Sites	155
Chapter 4 Habitats and Species Data	215
Chapter 5 Scenic Routes  - Views and Prospects and Scenic Route Profiles	237



# **List of Tables**

Table 2.1.1 Record of Protected Structures	10
Table 2.2.1 Architectural Conservation Areas	152
Table 2.3.1 European Sites within County Cork	156
Table 2.3.2 European Sites within 15km of County Cork	186
Table 2.3.3 Designated Natural Heritage Areas County Cork	194
Table 2.3.4 Proposed Natural Heritage Areas County Cork	194
Table 2.3.5 Areas of Geological Interest in County Cork	209
Table 2.4.1 Habitats of Conservation Importance in County Cork	216
Table 2.4.2 Protected and Rare Plant Species Occurring in Cork and Red Listed Plant Species	219
Table 2.4.3 Protected Animal Species (Other than Birds) Occurring in Cork	221
Table 2.4.4 Bird Species of Conservation Concern and Special Conservation Significance Occurring in Cork	223
Table 2.5.1 Scenic Routes-Views and Prospects and Scenic Route Profiles	234



# CHAPTER 1 RECORD OF PROTECTED STRUCTURES

## **Chapter 1 Record of Protected Structures**

### Introduction

- 1.1.1 The overall planning policy for the protection of historic structures in the County is set out in **Yolume One, Chapter 16 Built and Cultural Heritage**, Section 16.3 and objective HE 16-14 "Record of Protected Structures" of this Plan.
- 1.1.2 Table 2.1.1 outlines the current Record of Protected Structures for the entire County and includes the Record of Protected Structures transferring from the 9 former Town Council Plans. The table gives the name of the structure and the townland or street name and general location.
- 1.1.3 The locations of all the protected structures listed in the Record of Protected Structures (Table 2.1.1) are shown on the County Development Plan Map Browser in <u>Volume Six Maps of the Plan</u> which is accessible through the <u>Corkcoco.ie</u> website.

	Table 2.1.1 Record of Protected Structures			
RPS No	Name of Structure	Townland	Location	
00002	Kilbolane Castle (Tower House)	Kilbolane	South East of Milford	
00003	Scart School	Scart	Milford	
00004	Lodge	Rathgoggan Middle	Charleville	
00005	Charleville Park (Country House)	Rathgoggan North	Charleville	
00006	Newtown Catholic Church	Newtown		
00007	Thatch House	Newtown North		
00008	Thatch House	Kiltoohig	Charleville	
00011	St. Brendan's Church	Crookhaven		
00012	Charleville Library (Former Church of Ireland)	Rathgoggan Middle	Main Street, Charleville	
00013	Charleville Market House - Shop & Courthouse	Rathgoggan Middle	Main Street, Charleville	
00014	Former Georgian School (now "Schoolyard Theatre")	Rathgoggan Middle	Old Limerick Road, Charleville	
00015	Gibbingsgrove House & Lodge	Maine South	East of Milford	
00016	Ardskeagh Church (in ruins)	Ardskeagh	South East of Charleville	
00017	Rockchapel Catholic Church (St. Peter's)	Tooreengrena		
00018	Prohust House	Prohust	North West of Dromina	
00019	Tullylease Church (in ruins)	Tullylease		
00020	Cooliney House	Cooliney	Between Dromina and Ballyhea	
00021	Milltown Castle	Milltown	South West of Charleville	
00022	Dromina Catholic Church	Dromina	Dromina	
00023	Altamira Country House (Late 18th Century)	Altamira	Near Lisscarroll	
00025	Ballinwillan Lodge	Ballinwillin	Mitchelstown	
00026	Labbamolaga Church (in ruins)	Labbamolaga Middle	North West of Mitchelstown	



Table 2.1.1 Record of Protected Structures			
RPS No	Name of Structure	Townland	Location
00027	St. Molaga's Catholic Church	Knockanevin	Near Knockanevin
00028	St. Joseph's Catholic Church	Knockduff Upper	
00029	Thatch House	Kilbarry	
00030	St. Joseph's Catholic Church	Liscarroll	Liscarroll
00031	Liscarroll Castle (in ruins)	Liscarroll	Liscarroll
00032	Cregane House	Creggannacourty	Near Liscarroll
00033	Egmont House	Egmont	South West of Churchtown
00034	Egmont Barn	Egmont	South West of Churchtown
00035	Egmont Lodge	Egmont	South West of Churchtown
00036	Burton Park (Country House & Lodge)	Burton Park	Near Churchtown
00037	Churchtown Catholic Church (St. Nicholas')	Churchtown	Churchtown
00038	Mountcorbitt House & Stables	Mountcorbitt	Near Buttevant
00039	Dunbarry House	Dunbarry	Near Buttevant
00040	Fortwilliam (Country House)	Ballygrady North	Near Kilbrin, North East of Kanturk
00041	Lisgriffen Castle (in ruins)	Lisgriffin	Near Lisgriffin, West of Buttevant
00042	St. Mary's Catholic Church	Lisgriffin	Lisgriffin, West of Buttevant
00043	Velvetstown House (in ruins)	Velvetstown	Near Buttevant
00044	Ballinavonear House (18th Century)	Ballinavonear	
00045	Laurentium (Country House)	Killbrack	
00046	Ballyellis House	Ballyellis	Near Mallow
00047	Buttevant Church of Ireland Church (St. John's Col)	Castleland	Buttevant
00048	Castlepook Castle	Castlepook South	North of Doneraile
00049	Buttevant Corn Mill	Castleland	Buttevant
00050	Franciscan Friary (in ruins)	Buttevant	Buttevant
00051	Castleview House	Buttevant	Buttevant
00052	Former Buttevant Military Barracks (now Industrial Estate)	Creggane	Buttevant
00053	Fever Hospital /Convent of Mercy School	Buttevant	Buttevant
00054	Buttevant Old Bridge	Creggane/ Lackaroe/ Waterhouse	Buttevant
00055	Lombard's Castle (Urban Tower House)	Buttevant	Buttevant



Table 2.1.1 Record of Protected Structures			
RPS No	Name of Structure	Townland	Location
00056	Buttevant Court and Market House	Buttevant	Buttevant
00057	The Abbey Columbarium	Ballybeg West	South of Buttevant
00058	Buttevant Castle	Castleland	Buttevant
00059	Buttevant Catholic Church (Old R. C. Chapel)	Buttevant	Buttevant
00060	Buttevant Ornamental Tower	Buttevant	Buttevant
00061	Springfield House	Ballybeg East	South East of Buttevant
00062	St. Mary's Church of Ireland Church	Horseclose	Doneraile
00063	Quirke's Shop	Doneraile	Doneraile
00064	Doneraile Court Country House	Demesne	Doneraile Park, Doneraile
00065	Old Court Country House	Oldcourt	Near Doneraile
00066	Carker House	Carker	Near Doneraile
00067	Canon Sheehan House	Doneraile	Doneraile
00068	Lissa House	Carkerbeg	North East of Doneraile
00069	Ballinvonear Schoolhouse	Kilcolman Middle	East of Buttevant
00070	Bowen's Court, Lodge, Stables & Glebetto	Farahy	West of Kildorrery
00071	Graig House	Graig	West of Kildorrery
00073	Farahy Bridge	Farahy	West of Kildorrery
00074	St. Colman's Church of Ireland Church	Farahy	West of Kildorrery
00075	St. Bartholomew's Catholic Church	Scart	Kildorrery
00076	Park House	Park South	East of Doneraile
00077	Ballynamona Castle	Ballynamona	West of Shanballymore
00078	Ballynamona Bridge & Toll House	Wallstown	West of Shanballymore
00079	Clogher House	Clogher Demesne	West of Shanballymore
00080	Thatch House	Ballyogaha West	North of Ballincurrig
00081	Shanballymore Catholic Church	Shanballymore	Shanballymore
00082	Old Shanballymore School	Shanballymore	Shanballymore
00083	Rockmills Church of Ireland (in ruins)	Ballyvoddy	Near Rockmills, South East of Kildorrery
00084	Rockmill Lodge	Ballynahalisk	Near Rockmills, South East of Kildorrery
00085	Stanards Grove Country House	Carrigdownane Lower	Near Rockmills, South East of Kildorrery

Table 2.1.1 Record of Protected Structures			
RPS No	Name of Structure	Townland	Location
00086	Stanards Grove Rustic Obelisk	Carrigdownane Lower	Near Rockmills, South East of Kildorrery
00087	Thatch House	Labbacallee	Near Fermoy
00088	Former Church of Ireland Church	Marshalstown	Near Glenahulla, West of Mitchelstown
00089	Marshalstown Bridge	Marshalstown	Near Glenahulla, West of Mitchelstown
00090	Tower of the Church of Mary Conceived without Sin	Brigown	Chapel Hill, Mitchelstown
00092	One Storey Vernacular House (Galvanised)	Brigown	Mulberry Road, Mitchelstown
00093	One Storey Vernacular House (Galvanised)	Brigown	Mulberry Road, Mitchelstown
00094	AIB Bank	Mitchelstown	New Square, Mitchelstown
00095	Dwelling - now solicitor's office	Mitchelstown	Baldwin Street, Mitchelstown
00096	Thatch House	Knockansweeney	Glantane
00097	Former Kingston School/Coolgreen	Mitchelstown	George's Street, Mitchelstown
00098	Mitchelstown Library & Courthouse	Mitchelstown	George's Street, Mitchelstown
00099	Former Courthouse (now Co-op Superstore)	Mitchelstown	Upper Cork St., Mitchelstown
00100	Thatch House	Meenskeha West	Near Derrinagree, North of Mill- street
00101	Ice House	Mitchelstown	Near Mitchelstown
00102	Parochial Hall/Former Catholic church	Mitchelstown	Thomas Street, Mitchelstown
00103	Thatch House	Rossacon	Near Kanturk
00104	Ballinwillin House	Ballinwillin	Mitchelstown
00105	St. George's Church of Ireland Church	Brigown	George's Street, Mitchelstown
00106	Mitchelstown Military Barracks	Stag Park	Mitchelstown
00107	Manor Mill	Mitchelstown	Mitchelstown
00108	The Castle Hotel (Former Bank)	Mitchelstown	Baldwin Street, Mitchelstown
00109	Presentation Convent & Gate Lodge	Mitchelstown	Convent Hill, Mitchelstown
00110	Castleterry Catholic Church of the Immaculate Conception	Castleterry	Ballindangan, South West of Mitchelstown
00111	Thatch House	Meelaherragh	North West of Kanturk
00112	Kingston College (No. 9)	Mitchelstown	King's Square, Mitchelstown



Table 2.1.1 Record of Protected Structures			
RPS No	Name of Structure	Townland	Location
00113	Kingston College (No. 1)	Mitchelstown	King's Square, Mitchelstown
00114	Kingston College (No. 2)	Mitchelstown	King's Square, Mitchelstown
00115	Kingston College (No. 3)	Mitchelstown	King's Square, Mitchelstown
00116	Kingston College (No. 4)	Mitchelstown	King's Square, Mitchelstown
00117	Kingston College (No. 5)	Mitchelstown	King's Square, Mitchelstown
00118	Kingston College (No. 6)	Mitchelstown	King's Square, Mitchelstown
00119	Kingston College (No. 7)	Mitchelstown	King's Square, Mitchelstown
00120	Kingston College (No. 8)	Mitchelstown	King's Square, Mitchelstown
00121	Castlecooke Medieval Castle	Castlecooke	East of Kilworth
00122	Kingston College (No. 10)	Mitchelstown	King's Square, Mitchelstown
00123	Kingston College (No. 11)	Mitchelstown	King's Square, Mitchelstown
00124	Kingston College (No. 12)	Mitchelstown	King's Square, Mitchelstown
00125	Kingston College (No. 13)	Mitchelstown	King's Square, Mitchelstown
00126	Kingston College (No. 14)	Mitchelstown	King's Square, Mitchelstown
00127	Kingston College (No. 15)	Mitchelstown	King's Square, Mitchelstown
00128	Kingston College (No. 16)	Mitchelstown	King's Square, Mitchelstown
00129	Kingston College (No. 17)	Mitchelstown	King's Square, Mitchelstown
00130	Kingston College (No. 18)	Mitchelstown	King's Square, Mitchelstown
00131	Kingston College (No. 19)	Mitchelstown	King's Square, Mitchelstown
00132	Kingston College (No. 20)	Mitchelstown	King's Square, Mitchelstown
00133	Kingston College (No.21)	Mitchelstown	King's Square, Mitchelstown
00134	Kingston College (No. 22)	Mitchelstown	King's Square, Mitchelstown
00135	Kingston College (No. 23)	Mitchelstown	King's Square, Mitchelstown
00136	Kingston College (No. 24)	Mitchelstown	King's Square, Mitchelstown
00137	Kingston College (No. 25)	Mitchelstown	King's Square, Mitchelstown
00138	Kingston College (No. 26)	Mitchestown	King's Square, Mitchelstown
00139	Kingston College (No. 27)	Mitchelstown	King's Square, Mitchelstown
00140	Kingston College (No. 28)	Mitchelstown	King's Square, Mitchelstown
00141	Kingston College (No. 29)	Mitchelstown	King's Square, Mitchelstown
00142	Kingston College (No. 30)	Mitchelstown	King's Square, Mitchelstown
00143	Kingston College (No. 31)	Mitchelstown	King's Square, Mitchelstown
00144	Kingston College Chapel	Mitchelstown	King's Square, Mitchelstown
00145	King's Square (No. 1)	Mitchelstown	King's Square, Mitchelstown



	Table 2.1.1 Record of Protected Structures			
RPS No	Name of Structure	Townland	Location	
00146	King's Square (No. 2) – Gardenhurst	Mitchelstown	King's Square, Mitchelstown	
00147	King's Square (No. 3)	Mitchelstown	King's Square, Mitchelstown	
00148	King's Square (No. 4)	Mitchelstown	King's Square, Mitchelstown	
00149	King's Square (No. 5)	Mitchelstown	King's Square, Mitchelstown	
00150	King's Square (No. 6)	Mitchelstown	King's Square, Mitchelstown	
00151	King's Square (No. 7)	Mitchelstown	King's Square, Mitchelstown	
00152	King's Square (No. 8)	Mitchelstown	King's Square, Mitchelstown	
00153	King's Square (No. 9)	Mitchelstown	King's Square, Mitchelstown	
00154	King's Square (No. 10)	Mitchelstown	King's Square, Mitchelstown	
00155	King's Square (No. 11)	Mitchelstown	King's Square, Mitchelstown	
00156	King's Square (No. 12)	Mitchelstown	King's Square, Mitchelstown	
00157	King's Square (No. 13)	Mitchelstown	King's Square, Mitchelstown	
00158	King's Square (No. 14)	Mitchelstown	King's Square, Mitchelstown	
00160	St. Mary's Catholic Church	Newmarket	Chapel Lane, Newmarket	
00161	Christ Church (Church of Ireland)	Newmarket	Church Street, Newmarket	
00162	Newmarket House (James O' Keeffe Memorial Institute - Former St Joseph's Convent)	Demesne	Newmarket	
00163	Ballyheen Piers	Ballyheen	Near Kanturk	
00164	St. John the Baptist Catholic Church	Knockballymartin	Kilbrin, Near Kanturk	
00165	Brogeen Bridge	Coolacoosane/Paal East	Near Kanturk	
00166	Thatch House	Laharan West	Near Kanturk	
00167	Kanturk Corn Mill	Curragh	Kanturk	
00168	Kanturk Corn Mill (Quarry House Mill)	Curragh	Newmarket Road, Kanturk	
00169	Kanturk Footbridge (Connecting Church St and Egmont Place)	Curragh/Kanturk	Church St/Egmont Place, Kanturk	
00170	Kanturk Bridge (Connecting Main St and William O' Brien St)	Curragh/Kanturk	Main St/William O' Brien St, Kanturk	
00171	Marybrook House	Marybrook	Near Kanturk	
00172	St. Peter's Church of Ireland	Curragh	Freemount Road, Kanturk	
00173	Springville Country House	Springville	East of Kanturk	
00175	Glenlohane House	Glenlohane	East of Kanturk	
00176	Kanturk Court House	Kanturk	Church Street/Greenfield Street, Kanturk	

Table 2.1.1 Record of Protected Structures			
RPS No	Name of Structure	Townland	Location
00177	Greenane Bridge	Curragh/Greenane	Greenane St/William O' Brien St, Kanturk
00178	Kanturk Castle	Paal East	Banteer Road, South of Kanturk
00179	Castle Park House	Paal East	South of Kanturk
00180	Church of the Immaculate Conception	Kanturk	Church Street, Kanturk
00181	Assolas House	Assolas	East of Kanturk
00182	St. Mary's Catholic Church	Lisduggan	Castlemagner, East of Kanturk
00183	Ballyclogh Ornamental Tower	Ballyclogh	Near Ballyclogh, East of Kanturk
00184	Seaview House Hotel	Ballylickey	Ballylickey, Near Bantry
00185	Thatch House	Derrynatubrid	Boherbue, West of Kanturk
00186	Kilmaclenine Castle	Kilmaclenine	Near Lisgriffin, West of Buttevant
00187	Ballygrady School (Former)	Ballygrady South	Near Kilbrin, East of Kanturk
00188	Ballygiblin House (18th Century)	Ballygiblin	Near Cecilstown, North West of Mallow
00189	Former Ballyhass National School	Ballyhass	Ballyhass, East of Kanturk
00190	Ballyclogh Castle	Ballyclogh	Ballyclogh
00191	St. John the Baptist Catholic Church	Ballyclogh	Ballyclogh
00192	Ballyclogh House	Ballyclogh	Ballyclogh
00193	Copsetown Abbey	Copsetown	Near Ballyclogh
00194	Castlemagner Rectory	Castlemagner	Near Castlemagner, East of Kanturk
00195	St. Bridget's Church of Ireland Church	Castlemagner	Near Castlemagner, East of Kanturk
00196	Lohort Castle	Castlelohort Demesne	Near Cecilstown, North West of Mallow
00197	Former Church of Ireland	Ballyclogh	Ballyclogh, North West of Mallow
00198	Castle Kevin Country House	Castle Kevin	Mear Killavullen
00200	St. Mary's Catholic Church	Doneraile	Main Street, Doneraile
00201	Creagh Castle - Tower House	Castlesaffron	East of Doneraile
00202	Creagh Castle - Country House	Castlesaffron	East of Doneraile
00203	Springfort Hall	Ballydaniel East	
00204	Hazelwood House, Lodge & Gates	Twopothouse	Near Twopothouse, South of Buttevant
00206	Clenor Church of Ireland Church	Clenor North	South of Doneraile

Table 2.1.1 Record of Protected Structures			
RPS No	Name of Structure	Townland	Location
00207	Beechfield House & Lodge	Baltydaniel East	Near Twopothouse, South of Buttevant
00208	Thatch House	Killnahulla More	Near Boherboy, West of Kanturk
00209	Castle Curious or Roches Castle	Doonawanly	Near Shanballymore, East of Doneraile
00210	Shanballymore House	Shanballymore Lower	South of Shanballymore, East of Doneraile
00211	Rockvale House & Demesne	Ballydoyle	North of Castletownroche
00212	Ballywalter House & Demesne	Ballywalter Demesne	South of Shanballymore
00213	Glanworth Castle	Boherash	Glanworth
00214	Castletownroche Church of Ireland Church	Sleemana	Castletownroche
00215	Castlewidenham Tower House	Castlewidenham	Castletownroche
00216	Castlewidenham Country House	Castlewidenham	Castletownroche
00218	Thatch House	Knockbrack	North of Doneraile
00219	Ballyadeen Flour Mill	Ballyadeen	Castletownroche
00220	Glanworth Woollen Mills	Glanworth	Glanworth
00221	Ballykenly Bridge	Ballykenly/ Ballynamona	West of Shanballymore
00222	Airhill Country House	Boherash	North of Glanworth
00223	Dunmahon Castle	Dunmahon	East of Glanworth
00224	Rock Abbey	Boherash	Glanworth
00225	Friary	Boherash	Glanworth
00226	Glanworth Medieval Bridge & Weir	Glanworth/ Ballyquane/ Rathdug- gan	Near Glanworth
00227	Church Remains	Glanworth	Glanworth
00228	Ballynacarriga House	Ballynacarriga	
00229	Johnstown House	Johnstown West	South of Glanworth
00230	Thatch House	Derryvillane	Near Rockmills, South East of Kildorrery
00232	Cloghleagh Castle	Moorepark	Near Fermoy
00233	Maryville Country House	Maryville	South West of Kilworth
00234	Immaculate Conception Catholic Church	Crinnaghtane	North East of Kilworth
00235	Elizabeth's Bridge	Billeragh East	North East of Kilworth
00236	Araglin Cottage	Crinnaghtane	North East of Kilworth
00237	Baker's Bridge	Billeragh West	North East of Kilworth



Table 2.1.1 Record of Protected Structures			
RPS No	Name of Structure	Townland	Location
00238	St. Martin's Catholic Church	Kilworth	Kilworth
00239	Kilworth Market House	Kilworth	Kilworth
00240	Former Church of Ireland Church (now theatre)	Kilworth	Kilworth
00241	Kilworth Gatelodge	Kilworth	Kilworth
00242	Georgian House	Kilworth	Kilworth
00243	Former Curate's House	Kilworth	Kilworth
00244	2-Storey Georgian House	Kilworth	Kilworth
00245	Former Moorepark Estate Wall	Kilworth	Kilworth
00246	Former Kilworth Arms Hotel/ Coaching Inn	Kilworth	Kilworth
00247	Georgian House (Former Kilworth Arms Hotel)	Kilworth	Kilworth
00248	Macroney Church (In Ruins)	Macroney	East of Kilworth
00249	Macroney Castle	Macroney	East of Kilworth
00250	Araglin Bridge	Ballyderown	South East of Kilworth
00251	Araglin Mill	Ballyderown	South East of Kilworth
00252	Douglas House	Ballyderown	East of Kilworth
00253	Ballyderown Castle	Ballyderown	East of Fermoy
00254	Kilmurry House	Kilmurry South	East of Fermoy
00255	Knocknagree Fair Green	Knocknagree	Knocknagree
00256	Dromagh Castle (15th Century)	Dromagh	West of Banteer
00257	Dromagh Church of Ireland Church	Dromagh	West of Banteer
00258	Derrinagree Catholic Church	Derrinagree	Derinagree, North of Millstreet
00259	Dromagh Catholic Church of the Annunciation	Dromagh	East of Kanturk
00261	Clonmeen House	Gougane	East of Banteer
00262	Thatch House	Duinch	South of Banteer
00264	Waterloo House & Lodge	Gearanaskeagh	
00266	Longueville House	Longueville	East of Mallow
00267	Firville Country House	Firville West	East of Mallow
00268	Thatch House	Gortmore	East of Banteer
00269	Lombardstown Bridge	Lombardstown	North of Lombardstown
00270	Former St. Senach's Church of Ireland Church	Newberry	West of Mallow
00271	Newberry House & Gates	Newberry	West of Mallow

Table 2.1.1 Record of Protected Structures			
RPS No	Name of Structure	Townland	Location
00272	Dromaneen Castle	Dromaneen	West of Mallow
00273	Former Woodfort House, now part of Mount Alvernia Hospital	Kilvealton East	West of Mallow
00274	Newberry Manor, now Nazereth House	Dromore	East of Drommahane
00275	Carrig House & Lodge	Carrig Demesne	West of Killavullen
00276	Dromrahan House & Stables	Dromrahan	West of Killavullen
00277	Rockforest House	Rockforest East	East of Mallow
00278	Carrig Viaduct	Kilcanway	East of Killavullen
00280	The Garrison Stables	Ballymagooly	East of Mallow
00281	Garrison Church of Ireland Lodge	Ballymagooly	East of Mallow
00283	Quartertown House	Quartertown Lower	Mallow
00284	Quartertown Mills	Quartertown Lower	Mallow
00285	Ballygarrett House	Ballygarrett	East of Mallow
00286	Monanimy Castle	Monanimy	North East of Killavullen
00287	Clifford House	Clifford	East of Killavullen
00288	Convamore Lodge & Farm Buildings	Conva	Ballyhooly
00289	Church of the Nativity of the Blessed Virgin Mary	Ballyhooly	Ballyhooly
00290	Christ Church (In Ruins)	Conva	South of Ballyhooly
00291	Ballymacmoy House	Ballymacmoy	Killavullen
00292	St. Nicholas Catholic Church	Ballymacmoy	Killavullen
00293	Killavullen Bridge	Ballymacmoy	North of Killavullen
00294	Carrigacunna Castle House & Tower (also entrance avenue & drive)	Carrigacunna	East of Killavullen
00295	Ballyhooly Castle House	Conva	South of Ballyhooly
00296	Carrigabrick Viaduct	Carrigabrick	Near Fermoy
00297	Carrigabrick Castle	Carrigabrick	Near Fermoy
00298	Licklash Country House	Licklash	East of Fermoy
00299	Cregg House	Creggolympry North	West of Fermoy
00300	Castle Hyde Country House & Gardens	Castlehyde East	Castle Hyde House, West of Fermoy
00301	Cregg Castle	Cregg North	West of Fermoy
00302	Castlehyde Church of Ireland Church	Castlehyde East	West of Fermoy

Table 2.1.1 Record of Protected Structures			
RPS No	Name of Structure	Townland	Location
00303	Castle Hyde Castle	Castlehyde East	West of Fermoy
00304	Glandalane House	Clondulane North	North of Clondulane
00305	Careysville House	Careysville	North of Clondulane
00306	Clondulane School	Clondulane South	Clondulane
00307	Clondulane Church of Ireland Church (in ruins)	Clondulane South	Clondulane
00308	Clondulane House	Clondulane South	South of Clondulane
00309	Kilmagner School	Killmagner	North East of Coolagown, East of Fermoy
00310	Coole Abbey Country House	Coole Upper	South East of Fermoy, Near Coolagown
00311	Modelligo House	Modelligo	
00312	Castleview Country House & Gates	Castleview	
00313	Rathduane House	Rathduane	Near Ballydaly, West of Millstreet
00314	Our Lady of Lourdes Catholic Church	Ballydaly	Near Ballydaly, West of Millstreet
00315	Flintfield House	Gortageen	North East of Millstreet
00316	Thatch House	Ballinure	Near Bartlemy, South East of Rathcormack
00317	Keale House & Gates	Keale South	North East of Millstreet
00318	Keale Bridge	Keale South	North East of Millstreet
00319	Drishane Castle	Drishane More	North of Millstreet
00320	Drishane Country House & Lodge, Former Convent	Drishane More	North of Millstreet
00321	Drishane Church of Ireland Church & boundary walls	Drishane More	North of Millstreet
00322	St. Patrick's Catholic Church	Coomlogane	Millstreet
00323	Millstreet Railway Station	Liscreagh	North of Millstreet
00324	Mount Leader House	Mount Leader	South of Millstreet
00325	Temple Michael Church of Ireland Church	Ballynamona	
00326	Mourne Abbey Monastic Complex	Mourneabbey	South of Mallow
00327	Castle Barrett	Castlebarrett	South of Mallow
00328	Glenville Church of Ireland Church	Glenville	Glenville
00329	Lisnagar House	Lisnagar Demesne	West of Rathcormack
00330	Christ Church	Rathcormac	Dispensary Lane
00331	Beech Park (The Old Rectory)	Rathcormac	Dispensary Lane

00340 Berry Hill (Barrymore Lodge) Mohera Castlelyons 00341 Kill-Saint-Anne South Church of Ireland Church 00342 Ballymore Castellated Mansion Ruins 00343 Aghern House Aghern West North of Aghern 00344 Aghern Church of Ireland Church Aghern East North of Aghern 00345 Conna Bridge Conna North of Conna 00346 Kilcor Castle Kilcor North South East of Castlelyons 00347 Ballyvolane House Ballyvolane South East of Castlelyons 00348 Conna Castle Conna Conna Conna 00349 Knockmauna Church of Ireland Curraheen 00350 Conna Catholic Church Conna Conna 00351 Mogeely House Lisnabrin Lodge 00352 Lisnabrin Lodge Lisnabrin Lodge 00353 Lisnabrin House Curraglass West South of Curraglass 00354 Kilmacow House East of Curraglass 00355 Knockmourne Parsonage Conna 00356 Mountprospect House Mountprospect 00357 Springdale House Kilmacow East of Curraglass 00358 Giengoura Lower Catholic Church Giengoura Lower 00359 Templevalley House & Offices Templevalley East of Ballynoe 00359 Templevalley House & Offices Templevalley East of Ballynoe 00360 St. John's Church (former Church of Ireland Church) 00360 Ballynoe 00360		Table 2.1.1 Record of Protected Structures			
Church of the immaculate Conception  Bridestown House  Bridestown  Bridestown  Slear Riddinan, North East of Glerwille  South of Rathcormack  South East of Rathcormack  North of Bartlemy, near Rathcormack  Mohera  Castlelyons  Carmelite Friary  Mohera  Castlelyons  Castlelyons  Rathcormack  Mohera  Castlelyons  Castlelyons  Castlelyons  Rathcormack  Rathcormack  Mohera  Castlelyons  Castlelyons  Castlelyons  Castlelyons  Rathcormack  Rathcormack  Mohera  Castlelyons  Castlelyons  Castlelyons  Castlelyons  Castlelyons  Rathcormack  Rathcormack  Rathcormack  Mohera  Castlelyons  Conna  Rathcormack  Rathcormack  Rathcormack  Rathcormack  Rathcormack  Mohera  Castlelyons  Castlelyons  Castlelyons  Castlelyons  Castlelyons  Castlelyons  Conna  North of Aghern  North of Aghern  North of Aghern  North of Conna  North of Conna  Conn	RPS No	Name of Structure	Townland	Location	
00333         ception         Rathcormac         Main Street           00334         Bridestown House         Bridestown         Near Kildinan, North East of Glenville           00335         Kilshannig House         Kilshannig Upper         South of Rathcormack           00336         Ballinterry House         Ballinterry         South East of Rathcormack           00337         Sheelabuynaskeranes (remains of Tower House)         Hollyhill         North of Bartlemy, near Rathcomack           00338         Mohera House         Mohera         Castlelyons           00340         Berry Hill (Barrymore Lodge)         Mohera         Castlelyons           00341         Kill-Saint-Anne South Church of Ireland Church         Kill-Saint-Anne South         Castlelyons           00342         Ballymore Castellated Mansion Ruins         Kill-Saint-Anne South         Castlelyons           00343         Aghern House         Aghern West         North of Aghern           00344         Aghern House         Aghern East         North of Aghern           00345         Conna Bridge         Conna         North of Consellated Con	00332	Gothic Shopfront	Rathcormac	Main Street	
Britestown House   Britestown   Glenville	00333		Rathcormac	Main Street	
Ballinterry House Ballinterry	00334	Bridestown House	Bridestown		
Sheelabuynaskeranes (remains of Tower House)  Mohera  Mohera  Mohera  Mohera  Castlelyons  Mohera  Mohera  Castlelyons  Mohera  Castlelyons  Mohera  Castlelyons  Mohera  Castlelyons  Mohera  Mohera  Castlelyons  Mohera  Mohera  Castlelyons  Mohera  Mohera  Castlelyons  Mohera  Mohera  Mohera  Castlelyons  Mohera  Mohera  Castlelyons  Mohera  Mohera  Mohera  Castlelyons  Mohera  Mohera  Mohera  Castlelyons  Mohera  Mohera  Mohera  Castlelyons  Mohera  Mohera  Mohera  Mohera  Mohera  Castlelyons  Mohera  Mohera  Mohera  Mohera  Mohera  Castlelyons  Mohera  Mohera  Mohera  Mohera  Castlelyons  Mohera  Mohera  Mohera  Mohera  Mohera  Castlelyons  Mohera  Mohera  Mohera  Mohera  Mohera  Castlelyons  Mohera  Mohera  Mohera  Mohera  Mohera  Mohera  Mohera  Mohera  Castlelyons  Mohera  Castlelyons  Mohera  Mo	00335	Kilshannig House	Kilshannig Upper	South of Rathcormack	
Tower House)  Mohera  Mohera  Carmelite Friary  Mohera  Castlelyons  Morth of Aghern  Morth of Conna  Morth of Conna  Morth of Conna  Morth of Conna  Morth of Castlelyons  Mohera  Conna	00336	Ballinterry House	Ballinterry	South East of Rathcormack	
Carmelite Friary  Mohera  Castlelyons  Castlelyons  Castlelyons  Mohera  Castlelyons  Conna  North of Aghern  North of Aghern  North of Conna	00337		Hollyhill		
Mohera   Castlelyons	00338	Mohera House	Mohera		
Kill-Saint-Anne South Church of Ireland Church Aghern Bast North of Aghern O0344 Aghern Church of Ireland Church Aghern East North of Aghern O0345 Conna Bridge Conna North of Conna North of Conna O0346 Kilcor Castle Kilcor North South East of Castlelyons O0347 Ballyvolane House Ballyvolane South East of Castlelyons O0348 Conna Castle Conna Conna Conna Conna O0349 Knockmauna Church of Ireland Curraheen O0350 Conna Catholic Church Conna Conna Conna O0351 Mogeely House Lisnabrin Lower South of Curraglass O0352 Lisnabrin House Curraglass West South of Curraglass O0353 Lisnabrin House Kilmacow East of Curraglass Conna Conna O0355 Knockmourne Parsonage Conna Mountprospect House Mountprospect Springdale House Kilmacow East of Curraglass O0356 Mountprospect House Kilmacow East of Curraglass O0358 Glengoura Lower Catholic Church Glengoura Lower East of Ballynoe East of Ballynoe St. John's Church (former Church Glengoura Lower East of Ballynoe Ballynoe Ballynoe	00339	Carmelite Friary	Mohera	Castlelyons	
Ireland Church  Rill-Saint-Anne South  Castlelyons  Rill-Saint-Anne South  Roth  Rill-Saint-Anne South  Rill-Saint-Anne South  Roth  Rill-Saint-Anne South  Roth  Rill-Saint-Anne South  Roth  Roth  Roth  Rill-Saint-Anne South  Roth  Roth  Roth  Roth  Roth  Rill-Saint-Anne South  Roth  Ro	00340	Berry Hill (Barrymore Lodge)	Mohera	Castlelyons	
Ruins  Nil-Saint-Anne South  Castieryons  Aghern House Aghern West North of Aghern  O344 Aghern Church of Ireland Church Aghern East North of Aghern  O345 Conna Bridge Conna North of Conna  O346 Kilcor Castle Kilcor North South East of Castlelyons  O347 Ballyvolane House Ballyvolane South East of Castlelyons  O348 Conna Castle Conna Conna  O349 Knockmauna Church of Ireland Curraheen  O350 Conna Catholic Church Conna Conna  O351 Mogeely House Lisnabrin Lower South of Curraglass  O352 Lisnabrin House Curraglass West South of Curraglass  Consistency  Conna  Kilmacow House Kilmacow East of Curraglass  Mountprospect House Mountprospect  O356 Mountprospect House Mountprospect  O357 Springdale House Kilmacow East of Curraglass  Glengoura Lower Catholic Church Glengoura Lower East of Ballynoe  St. John's Church (former Church Ballynoe  Ballynoe  Ballynoe	00341		Kill-Saint-Anne South	Castlelyons	
Aghern Church of Ireland Church O0344 Aghern Church of Ireland Church Aghern East O0345 Conna Bridge Conna North of Conna North of Conna O0346 Kilcor Castle Kilcor North South East of Castlelyons O0347 Ballyvolane House Ballyvolane O0348 Conna Castle Conna Conna Conna O0349 Knockmauna Church of Ireland Curraheen O0350 Conna Catholic Church Conna Conna Conna O0351 Mogeely House Lisnabrin Lower South of Curraglass O0352 Lisnabrin Lodge Lisnabrin Lodge O0353 Lisnabrin House Curraglass West South of Curraglass O0354 Kilmacow East of Curraglass O0355 Knockmourne Parsonage Conna O0356 Mountprospect House Mountprospect O0357 Springdale House Kilmacow East of Curraglass O0358 Glengoura Lower Catholic Church Glengoura Lower East of Ballynoe O0359 Templevalley House & Offices Templevalley Ballynoe Ballynoe	00342		Kill-Saint-Anne South	Castlelyons	
Conna Bridge Conna North of Conna  00346 Kilcor Castle Kilcor North South East of Castlelyons  00347 Ballyvolane House Ballyvolane South East of Castlelyons  00348 Conna Castle Conna Conna  00349 Knockmauna Church of Ireland Curraheen  00350 Conna Catholic Church Conna Conna  00351 Mogeely House Lisnabrin Lower South of Curraglass  00352 Lisnabrin House Curraglass West South of Curraglass  00353 Lisnabrin House Kilmacow East of Curraglass  00354 Kilmacow House Kilmacow East of Curraglass  00355 Knockmourne Parsonage Conna  00356 Mountprospect House Mountprospect  00357 Springdale House Kilmacow East of Curraglass  00358 Glengoura Lower Catholic Church Glengoura Lower East of Ballynoe  00359 Templevalley House & Offices Templevalley East of Ballynoe  00360 St. John's Church (former Church of Ireland Church)	00343	Aghern House	Aghern West	North of Aghern	
Milcor Castle  Kilcor North  South East of Castlelyons  South East of Castlelyons  South East of Castlelyons  South East of Castlelyons  Conna  Conna	00344	Aghern Church of Ireland Church	Aghern East	North of Aghern	
Ballyvolane House Ballyvolane South East of Castlelyons Conna Conn	00345	Conna Bridge	Conna	North of Conna	
Conna Castle Conna	00346	Kilcor Castle	Kilcor North	South East of Castlelyons	
Conna Catholic Church Conna Co	00347	Ballyvolane House	Ballyvolane	South East of Castlelyons	
Conna Catholic Church Conna Co	00348	Conna Castle	Conna	Conna	
Mogeely House Lisnabrin Lower South of Curraglass  Lisnabrin Lodge Lisnabrin Lodge  Curraglass West South of Curraglass  Curraglass West South of Curraglass  Kilmacow House Kilmacow East of Curraglass  Conna  Mountprospect House Mountprospect  Springdale House Kilmacow East of Curraglass  Glengoura Lower Catholic Church Glengoura Lower East of Ballynoe  Templevalley House & Offices Templevalley East of Ballynoe  St. John's Church (former Church of Ireland Church)  Ballynoe	00349	Knockmauna Church of Ireland	Curraheen		
Lisnabrin Lodge  Lisnabrin Lodge  Curraglass West  South of Curraglass  Curraglass West  South of Curraglass  Curr	00350	Conna Catholic Church	Conna	Conna	
Lisnabrin House Curraglass West South of Curraglass  Kilmacow House Kilmacow East of Curraglass  Knockmourne Parsonage Conna  Mountprospect House Mountprospect  Springdale House Kilmacow East of Curraglass  Glengoura Lower Catholic Church Glengoura Lower East of Ballynoe  Templevalley House & Offices Templevalley East of Ballynoe  St. John's Church (former Church of Ireland Church)  Ballynoe Ballynoe	00351	Mogeely House	Lisnabrin Lower	South of Curraglass	
Kilmacow House Kilmacow East of Curraglass  Knockmourne Parsonage Conna  Mountprospect House Mountprospect  Springdale House Kilmacow East of Curraglass  Glengoura Lower Catholic Church Glengoura Lower East of Ballynoe  Templevalley House & Offices Templevalley East of Ballynoe  St. John's Church (former Church of Ireland Church)  Ballynoe	00352	Lisnabrin Lodge	Lisnabrin Lodge		
Conna  Mountprospect House  Mountprospect  Springdale House  Kilmacow  East of Curraglass  Glengoura Lower Catholic Church  Glengoura Lower  Templevalley House & Offices  Templevalley  St. John's Church (former Church of Ireland Church)  Ballynoe	00353	Lisnabrin House	Curraglass West	South of Curraglass	
Mountprospect House Mountprospect  Springdale House Kilmacow East of Curraglass  Glengoura Lower Catholic Church Glengoura Lower East of Ballynoe  Templevalley House & Offices Templevalley East of Ballynoe  St. John's Church (former Church of Ireland Church)  Ballynoe Ballynoe	00354	Kilmacow House	Kilmacow	East of Curraglass	
Springdale House  Kilmacow  East of Curraglass  Glengoura Lower Catholic Church  Glengoura Lower  Templevalley House & Offices  Templevalley  St. John's Church (former Church of Ireland Church)  Ballynoe  East of Ballynoe  Ballynoe	00355	Knockmourne Parsonage	Conna		
O0358 Glengoura Lower Catholic Church Glengoura Lower East of Ballynoe  Templevalley House & Offices Templevalley East of Ballynoe  St. John's Church (former Church of Ireland Church)  Ballynoe Ballynoe	00356	Mountprospect House	Mountprospect		
00359 Templevalley House & Offices Templevalley East of Ballynoe  St. John's Church (former Church of Ireland Church)  Ballynoe  Ballynoe	00357	Springdale House	Kilmacow	East of Curraglass	
O0360 St. John's Church (former Church of Ireland Church)  Ballynoe  Ballynoe	00358	Glengoura Lower Catholic Church	Glengoura Lower	East of Ballynoe	
of Ireland Church)	00359	Templevalley House & Offices	Templevalley	East of Ballynoe	
O0361 St. Catherine's Catholic Church Ballynoe Ballynoe	00360		Ballynoe	Ballynoe	
	00361	St. Catherine's Catholic Church	Ballynoe	Ballynoe	



	Table 2.1.1 Record of Protected Structures			
RPS No	Name of Structure	Townland	Location	
00362	Donoughmore Church of Ireland (In Ruins)	Lackabane		
00363	Ballyvaloon House	Grenagh		
00364	Scartbarry Bridge	Scartbarry	West of Bartlemy	
00365	Inch Catholic Church	Barrnaviddane		
00366	Ballyvourney Bridge	Gort na Tiobratan	Baile Bhuirne	
00368	Slievereagh Ornamental Tower	An Sliabh Riabhach	Baile Bhuirne	
00369	Teampeall Gobnaitan Monastic Settlement	An Seantóir	Baile Bhuirne	
00370	Milleeny Bridge	Na Millíní /Cúil Aodha	Cúil Aodha	
00371	St. Gobnet's - Former Church of Ireland Church	Na Cillíní	Baile Bhuirne	
00372	Old Ballyvourney Bridge	Gort na Tiobratan/ Magh Réidh/ An tSeanchluain	Baile Bhuirne	
00373	Carriganimmy Catholic Church	Carriganimmy	Carriganimmy	
00374	St. Abina's Catholic Church	Garranenagappul	Clondrohid	
00375	Hanover Hall	Coolanidane	North of Macroom	
00385	Thatch House	Drominagh South	South West of Kanturk	
00386	Templemichael Bridge	Templemichael/ Coole East	West of Templemichael	
00387	Monard & Coolowen Ironworks/ Spade Mills	Monard	East of Blarney	
00392	Ashton Grove/Murphy's Fort	Ballingohig	West of Knockraha	
00393	Church of the Sacred Heart	Leamlara	Leamlara	
00396	Thatch House	Lisnacon	South West of Kanturk	
00397	Brookville Country House	Brookville	East of Glanmire	
00398	Ballyvisteale House	Ballyvisteale Demesne	East of Glanmire	
00399	Mogeely Catholic Church of the Sacred Heart of Jesus	Mogeely	Mogeely	
00400	Brooklodge House	Brooklodge	Near Glanmire	
00402	St. John the Baptist Catholic Church	Lisgoold East	Lisgoold	
00403	School House (Lisgoold School)	Lisgoold		
00405	Glebe House	Templenacarriga	South East of Lisgoold	
00406	Killeagh Mills	Aghadoe	Killeagh	
00407	St. John & St. Virgilius Catholic Church	Lagile	Killeagh	

	Table 2.1.1 Record of Protected Structures			
RPS No	Name of Structure	Townland	Location	
00408	Dromdihy Country House & Stables	Dromdihy	North of Killeagh	
00409	Killeagh Church of Ireland Church	Killeagh Gardens	South of Killeagh	
00410	Aghanacousta Bridge	Youghal Park	West of Youghal	
00411	Twomile Bridge	Kilnatoora/Curraghboy	West of Youghal	
00412	J. Lyons & Son Hardware	Gully	No. 3 South Main Street, Bandon	
00413	Muckridge House	Muckridge Demesne	Youghal	
00415	Youghal Brick Works	Muckridge Demesne	Youghal	
00417	Inchiquin Castle	Inchiquin	West of Gortaroo	
00418	Reenadisert Court	Reenadisert	Ballylickey	
00419	Reananerree Catholic Church	Ré na nDoirí	Ré na nDoirí	
00420	Limekiln	Garranenagappul	East of Clondroid	
00421	Artillery Fortification	Reenavanny	Whiddy Island	
00422	Carrigaphooca Castle	Carrigaphooca	West of Macroom	
00423	Rockborough Ornamental Tower	Rockborough	West of Macroom	
00424	Rockborough House	Rockborough	West of Macroom	
00425	Dungourney National School	Dungourney	Dungourney	
00426	Raleigh House	Raleigh North	West of Macroom	
00427	Dromkeen House	Dromkeen	South of Macroom	
00428	Reenavanny Castle	Reenavanny	Whiddy Island	
00429	Limekiln	Bealick	East of Macroom	
00430	Church of Ireland Church (In Ruins)	Caum	East of Macroom	
00431	Killinardish House	Killinardrish	Near Carrigadrohid/Killinardrish	
00432	Carrigadrohid Bridge	Carrigadrohid/Killinardrish	Carrigadrohid/Killinardrish	
00433	Carrigadrohid Castle	Carrigadrohid	Carrigadrohid/Killinardrish	
00434	Sleeveen East Bridge	Sleveen East	East of Macroom	
00435	Macloneigh Church (In Ruins)	Farranavarrigane	South of Macroom	
00436	Macloneigh House	Farranavarrigane	South of Macroom	
00437	Dis-used Apple Store	Killinardrish		
00438	Admiral's Folly/Agharria Castle	Aghavrin	North West of Coachford	
00439	Dripsey Woollen Mills	Deeshart	Dripsey (Model Village)	
00440	Dripsey Bridge	Kilgobnet/Agharinagh	Upper Dripsey	
00441	Carrignamuck Castle	Carrignamuck	West of Dripsey (Model Village)	
00442	Dripsey Castle Country House	Carrignamuck	West of Dripsey (Model Village)	

	Table 2.1.1 Record of Protected Structures			
RPS No	Name of Structure	Townland	Location	
00443	Christ Church – Church of Ireland Church	Glebe	Coachford	
00444	Walled Garden of Former Protestant Rectory	Glebe	Coachford	
00445	Carhoo House	Carhoo Lower	South West of Coachford	
00446	Coachford Church of Ireland (In Ruins)	Glebe	Coachford	
00447	Nadrid House	Nadrid	East of Coachford	
00448	St. John's Catholic Church	Nadrid	Coachford	
00449	Dovecote/Pigeon House	Cronodymore	South East of Upper Dripsey	
00450	Dungourney Catholic Church	Dungourney	Dungourney	
00451	Clashanure Corn Mills	Clashanure	South East of Upper Dripsey	
00455	St. Senan's Church of Ireland Church	Carrigyknaveen	South West of Tower	
00460	Thatch House	Ballycotton	Ballycotton	
00462	O' Donovan's - Dwelling	Gully	No. 5 South Main Street, Bandon	
00464	St. John the Baptist Catholic Church	Knockanemore	Killumney/Ovens	
00465	Former St. Mary's Church	Carrigane	Killumney/Ovens	
00487	Thatch House	Ballycotton	Ballycotton	
00488	Elmglyn Country House (Abandoned)	Dunmarklun	West of Kilmurry	
00489	Coppinger's 3-Chimney House	Garrancloyne	North of Carrigtwohill	
00490	Rockgrove House	Ballyhennick	West of Glounthaune	
00491	Wallingstown Tower House	Wallingstown	Little Island	
00492	Father Matthew Tower (Ornamental Tower)	Kilcoolishal	North of Little Island	
00494	Dunsland House	Kilcoolishal	North of Little Island	
00495	Little Island Church (In Ruins)	Wallingstown	Little Island	
00496	St. Mary's Catholic Church	Carrigtwohill	Carrigtwohill	
00497	Barryscourt Castle	Barryscourt	South of Carrigtwohill	
00498	Ashbourne House (Ashbourne House Hotel)	Johnstown	Glounthaune	
00499	Anne Mount House	Johnstown	Glounthaune	
00500	North Esk Lodge	Inchera	Little Island	
00501	Lodge	Wallingstown	Little Island	
00502	Ditchley House	Castleview	Little Island	



Table 2.1.1 Record of Protected Structures			
RPS No	Name of Structure	Townland	Location
00503	Carrigrenan Ornamental Tower	Carrigrenan	Little Island
00504	Fota House	Foaty	East of Little Island
00505	Martello Tower	Belvelly	East of Little Island
00506	Quay	Foaty	East of Little Island
00507	Belvelly Castle	Belvelly	East of Little Island
00510	Rockenham House	Pembroke	North of Passage West
00511	Horsehead - Country House	Pembroke	Passage West
00512	Martello Tower	Rosslague	Great Island
00513	Old St. Colman's CYMS Hall	Townparks (Cloyne)	Church Street, Cloyne
00514	Thatch House	Dromina	Dromina
00516	Ballyannan House (including Remains of Castle)	Ballyannan	South West of Midleton
00517	Ballynacorra Grain Store	Ballynacorra	Midleton
00518	Thatch House	Dromina Village	Dromina
00519	Lakeview Country House	Castleredmond	Midleton
00520	Rosehill House	Ballynacorra	Midleton
00521	Ballick Mills	Castleredmond	Midleton
00522	Ballynacorra House	Ballynacorra	Midleton
00523	Industrial Buildings, Maltings	Ballynacorra West	Midleton
00524	Triple Limekiln	Ballyellane	Great Island
00525	Rathcoursey House	Rathcoursey	West of Saleen
00526	Ardavilling Country House	Sculleen	North of Cloyne
00527	St. Colman's Catholic Church	Farrantrenchard	Ballintotis
00528	Castlemartyr/Imogeely Glebe House	Killamucky	South of Mogeely
00529	Castlemartyr School	Grange	Castlemartyr
00530	St. Anne's Church of Ireland	Castlemartyr	Castlemartyr
00531	Carrignashinny House	Killamucky	South of Mogeely
00532	Bridgefield House	Bridgefield	East of Castlemartyr
00533	Knockane House	Knockane	East of Castlemartyr
00534	St. Theresa's Convent (Former Castlemartyr House)	Castlemartyr	West of Castlemartyr
00535	Castlemartyr Castle	Castlemartyr	West of Castlemartyr
00536	Kilcredan Church of Ireland (In Ruins)	Kilcredan	



	Table 2.1.1 Record of Protected Structures			
RPS No	Name of Structure	Townland	Location	
00537	Barnabrow House	Barnabrow	East of Cloyne	
00538	Garryvoe Pocket Castle	Garryvoe		
00539	Thatch House (Mary Leahy's Cottage)	Knockadoon		
00540	Ballydaniel Catholic Chapel	Ballydaniel		
00541	Thatch House	Killabraher		
00542	Tuck Mill	Kilmore		
00543	Carrignacurra Castle	Carrignacurra		
00544	De La Cour Villa	Duniskey		
00545	Athsellis Bridge	Carrigderry		
00546	Crossmahon House	Crossmahon		
00547	Ardaneneen House	Ardaneneen		
00548	Clodah Castle	Clodah		
00549	Kilmurry Church of Ireland (In Ruins)	Coolduff		
00550	St. Andrews Church of Ireland Church	Cloghmacow		
00551	Bellmount Mills	Bellmount Lower		
00552	Hornhill Bridge	Knocknaneirk		
00553	Rosemount Country House	Currahaly		
00554	Kilcrea Bridge	Kilcrea		
00555	Kilcrea Castle	Kilcrea		
00556	Kilcrea Abbey	Kilcrea		
00557	Rye Court Bridge	Rye Court		
00558	Rye Court House - Lodge & Out-buildings	Rye Court		
00559	St. Joseph's Catholic Church	Coolmucky		
00560	Lodge House	Rathard		
00561	Rathard Church of Ireland Church	Rathard		
00562	Desertmore House	Ballygroman Upper		
00567	Ballea Castle	Ballea		
00568	Old Parochial House	Monkstown		
00569	Monkstown Castle	Monkstown		
00570	Monkstown Castle House	Monkstown		
00571	Monkstown Catholic Church	Monkstown		



	Table 2.1.1 Record of Protected Structures			
RPS No	Name of Structure	Townland	Location	
00572	St. John's Church	Monkstown		
00573	Thorncliffe House	Monkstown		
00574	Thatch House	Lagile	Killeagh	
00575	Martello Tower	Ringaskiddy		
00576	St. Mary's Church of Ireland Church	Carrigaline		
00577	Coolmore House (abandoned)	Coolmore		
00578	Martello Tower	Haulbowline Island		
00579	Warehouse	Carrigaline East		
00580	Thatch House	Knockalohart		
00582	Sacred Heart Catholic Church	Ballymore		
00583	Holy Trinity Church of Ireland Church	Garranekinne-feake		
00584	Jamesbrook Hall	Jamesbrook		
00585	Castle Mary	Castlemary		
00586	Cloyne House	Townpark		
00587	Cloyne Cathedral	Malapardas		
00588	Violet Hill	Carriglusky		
00589	Whitegate School	Mosestown		
00590	Bell Tower of former Catholic Church	Aghada		
00591	Presbyterian Church	Aghada		
00592	Round Tower	Monearaniska		
00593	Whitegate House	Ballincarroonig		
00594	Castlemore Castle	Kilcrea		
00595	Star of the Sea Catholic Church	Ballycotton		
00596	St. Colman's Church	Ballycotton		
00597	St. Michael's and All Angel's Church	Corkbeg		
00598	St. Mary's Catholic Church	Ballinrostig		
00599	St. Colman's Catholic Church (St. Coleman's Mac Luna)	Shanagarry South		
00600	Shanagarry Castle	Shanagarry South		
00601	Shanagarry House	Shanagarry		
00602	Ballymaloe House	Ballymaloe More		
00603	Round Tower	Sleenoge		

	Table 2.1.1 Record of Protected Structures			
RPS No	Name of Structure	Townland	Location	
00604	Newcestown Catholic Church	Coolanagh		
00605	St. Patrick's Church of Ireland	Farranthomas		
00606	St. Joseph's Catholic Church	Castletown		
00607	Togher Castle	Togher		
00608	Killaneer House	Killaneer		
00609	Methodist Church	Scarriff		
00610	Templemartin Church of Ireland	Garranes		
00611	St. Patrick's Catholic Church	Russell Hill		
00612	Tuck Mill	Kilmore		
00613	Dardan Bridge	Brinny		
00614	The Old Rectory	Brinny		
00615	Brinny Corn Mill	Brinny		
00616	Church of Ireland (in ruins)	Brinny		
00617	Upton House	Garryhankard		
00618	School (Former Church of Ireland School)	Brinny		
00619	Carding Mill	Roughgrove East		
00620	Finnis Bridge	Finnis		
00621	Kilbrogan RC Chapel	Kilbrogan		
00622	Crossbarry Bridge	Lisagroom		
00623	Dunkereen House	Dunkereen		
00624	Annaghmore House, Chimney & Forge	Annaghmore		
00625	Coolcullitha House	Coolcullitha		
00626	Old Church of Ireland & Tower (In Ruins)	Farnahoe		
00627	Christ Church (Church of Ireland)	Laherfineen	Main Street, Inishannon	
00628	St. Mary's Catholic Church	Farnahoe		
00629	Georgian Terraced Houses	Laherfineen	Nos. 7 & 8 Main Street, Inishannon	
00630	Inishannon Market House	Farnahoe	Main Street, Inishannon	
00631	Cor Castle	Ardnaclug		
00632	Inishannon Bridge	Ardnaclug		
00633	Kilmeedy Castle	Kilmeedy East		
00634	Kilmoney Abbey	Kilmoney		
00635	Kilmoney House	Kilmoney		



RPS No	Name of Structure		
		Townland	Location
00636	Glinney House & Barn	Glinney	
00637	Waterford Bridge	Corruragh	
00638	Ballymartle Church of Ireland Church	Mill-land	
00639	Thatch House	Ballyadeen	East of Castletownroche
00640	Heathburn Hall & Yard	Slieveroe	
00641	Ballinluig House	Ballinluig West	
00642	Holy Trinity Church of Ireland	Knocknagore	
00643	Knocknagore Catholic Church	Knocknagore	
00644	Crosshaven House	Knocknagore	
00645	Palace-Anne House (in ruins)	Palace-Anne	
00646	The Farm Period Residence	Curravarahane	
00647	Old Cotton Mill	Knocknagarrane	
00648	Milton House	Knocknagarrane	
00649	Mount Prospect Country House	Knocknagarrane	
00650	Crossmahon School	Knocknagarrane	
00651	Castlebernard Tower House	Castlebernard	
00652	Castlebernard Country House	Castlebernard	
00653	Mount Bernard Country House	Carhoon East	
00654	Laragh House	Laragh	
00655	Hoddersfield House	Hoddersfield	
00656	Willowhill House	Willowhill	
00657	Fountainstown House	Gortigrenane	
00658	Gortigrenane House & Farm Buildings	Gortigrenane	
00659	Bandon Medical Hall	Gully	No. 7 Bridge Street, Bandon
00660	Tracton House	Tubbrid	
00661	Minane Bridge	Minane/Laharran	
00662	Knocknamanagh School	Knocknamanagh	
00663	Ringabella House	Ringabella	
00664	Arch	Trabolgan	
00665	Roche's Tower	Trabolgan	
00666	Coastguard Station	Ballintra East	
00667	Coastguard Station	Trabolgan	



	Table 2.1.1 Record of Protected Structures			
RPS No	Name of Structure	Townland	Location	
00668	Kilcatherine Church (in ruins)	Gortgarriff		
00669	Ardgroom Catholic Church	Ardgroom		
00670	Range of Limestone Warehouses & Offices	Haulbowline Island		
00671	Garda Siochana Station	Cappyaughna		
00672	Eccles Hotel	Monteensudder		
00673	Former Trinity Church	Monteensudder		
00674	Quills Woollen Store/Former Poul- gorm Hotel	Monteensudder		
00675	Glenagarriff Castle (Country House)	Dromgarriff		
00676	Coomhola Catholic Church	Cooryleary		
00677	Ardnagashel House	Ardnagashel		
00678	Duckhart Country House	Coole Upper	South East of Fermoy, Near Coolagown	
00679	Kealkill Catholic Church	Kealkill		
00680	Carriganass Castle	Carriganass		
00681	St. Mary's Church of Ireland Church	Dunmanway North	Main Street, Dunmanway	
00682	Carberry House	Dunmanway	Main Street, Dunmanway	
00683	St. Patrick's Catholic Church	Dunamnway North		
00685	Methodist Church	Dunmanway North	Main Street, Dunmanway	
00686	Model School	Dunmanway South	Mary Street, Dunmanway	
00688	Ballinacarriga Castle	Ballinacarriga		
00689	Dromavane House & Mill	Dromavane		
00690	Mawbeg National School	Mawbeg West		
00691	Lakemount House	Dromavane		
00692	Former Church of Ireland Church (St. John's)	Killowen		
00693	St. Mary's Catholic Church Enni- skeane	Derrigra		
00694	Carrigmore House	Dromidclogh West		
00695	St. Paul's Church of Ireland Church	Knockaneady		
00696	Church Hill House	Knockmacool		
00697	Garrivol Church of Ireland Church (St. Mary's)	Knockmacool		
00698	Cashelmore House	Cashelmore		



Table 2.1.1 Record of Protected Structures			
RPS No	Name of Structure	Townland	Location
00699	Former Bandon Garda Siochana Building	Gully	39 South Main Street
00700	Old Shambles	Coolfadda	North Main Street, Bandon
00701	Christ Church - Former Col Church	Gully	North Main Street, Bandon
00702	Shinagh House	Shinagh	
00703	Old Orange Lodge	Coolfadda	Castle Road, Bandon
00704	Oaklands Country House	Gully	
00705	Castle Cottages (No.1)	Gully	Castle Road, Bandon
00706	Castle Cottages (No. 2)	Gully	Castle Road, Bandon
00707	Castle Cottages (No. 3)	Gully	Castle Road, Bandon
00708	Castle Cottages (No. 4)	Gully	Castle Road, Bandon
00709	Castle Cottages (No. 5)	Gully	Castle Road, Bandon
00710	Castle Cottages (No. 6)	Gully	Castle Road, Bandon
00711	Poulnalong Castle	Ship-pool	
00712	Ballinadee Catholic Church	Ballinadee	
00713	Thatch House	Ballinteosig	
00714	Ballinadee Bridge	Ballinadee	
00715	Annesville House	Ballinadee	
00716	Ballinadee Mill	Ballinadee	
00717	White Castle	Ardcloyne	
00718	Ballinadee Church of Ireland Church	Ballinadee	
00719	Glebe House	Ballinadee	
00720	Kilgobbin Castle	Kilgobbin	
00721	Hollyhill House	Hollyhill	
00722	Ballywilliam House	Ballywilliam	
00723	Ringrone Castle	Castlelands	
00724	Hettyville House	Farrangalway	
00725	Belgooly Flour Mill	Lybe	
00726	Michael O' Flaherty House	Ardbrack	
00727	Brown's Mills	Brownsmills	
00728	Former Rincurran Church of Ireland Church	Ardbrack	
00729	Nohoval Church of Ireland Church	Nohoval	
00730	Raffeen - Country House	Scilly	

RPS No Name of St  00731 James Fort  00732 Mountlong  00733 Thatch Hou  00734 Walton Corcorporate of	Castle use urt (Country House &	Townland  Oldfort  Mountlong  Ballinteosig	Location
00732 Mountlong 00733 Thatch Hou 00734 Walton Cou	Castle use urt (Country House &	Mountlong	
00734 Thatch Hou	urt (Country House &	-	
00734 Walton Cou	urt (Country House &	Ballinteosig	
		Kinure	
00735 Signal Towe	er	Britfieldstown	
00736 Castle Done	ovan	Castledonovan	
00737 Fort Richar	d Country House	Killowen	
00738 Killowen M	ill	Killowen	
00739 Man-Engin	e House	Allihies	
00740 Gortaghig I	House	Reentrusk	
00741 Castletown	bere Catholic Church	Knockaneroe	Main Street, Castletwownbere
00742 Foildarrig F	lumpback Bridge	Foildarrig/Derrymihin West	
00743 Curryglass	Catholic Church	Curryglass	
00744 Adrigole Ho	ouse	Adrigole	
00745 Artillery &	Fortifications	Reenavanney, Whiddy Island	Whiddy Island
00746 St. Finbarr'	s Catholic Church	Bantry	
00747 Bantry Hou	se & Gardens	Seafield	
00748 Lisselane H	ouse & Demesne	Lisselane	
00749 Timoleague	e Abbey (Fransiscan)	Timoleague	
00750 Timoleague	e Castle	Timoleague	
00751 St. Mary's Clarke Win	Church with Harry dows	Timoleague	
00753 Gate Piers 1 Rectory	to House North-East of	Waterhouse	Buttevant
00754 Kilbrittain C	Castle	Kilbrittain	
00755 Bateman's	Bridge	Kilbrittain	
00756 Kilmore Na	tional School	Kilmore	
00757 Kilmore Ch	urch of Ireland Church	Kilmore	
00758 Ballinspittle	e Catholic Church	Ballinspittle	
00759 Thatch Hou	ise	Ballymonteen	
00760 Garrettstov	vn House	Garrettstown	
00761 Coastguard	Station	Kinure	
00762 Old Mine N	lanager's House	Cahermeeleboe	
00763 Cahermore	Catholic Church	Kilkinnikin	

	Table 2.1.1	Record of Protected Structures	
RPS No	Name of Structure	Townland	Location
00764	Dunboy Castle Country House	Dunboy	
00765	Ballinakilla National School	Ballynakilla	
00766	Stone Warehouse (Olde World Fireplaces)	Rathgoggan Middle	Smith's Lane
00767	Coolnalong Castle	Gearhameen	
00768	Castle Salem	Barleyhill	
00769	Mahon (Cistercian) Monastery (in ruins)	Abbeymahon	
00770	Thatch House	Killasseragh	
00771	Old Lighthouse	Downmacpatrick	
00772	Signal Tower	Lispatrick Upper	
00773	Thatch House	Glentrasna	
00774	De Courcey Castle	Downmacpatrick	
00775	Dunmanus Castle	Dunmanus West	
00776	Railway Bridge	Ballydehob	
00777	Kilcoe Church (in ruins)	Kilcoe	
00778	Hollybrook Country House	Maulbrack	
00779	Aghadown House & Gazebo	Aghadown	
00780	Thatch House	Derrynanool	West of Mitchelstown
00781	Deelish House	Deelish	
00782	Coronea New Bridge	Coronea	
00783	Church	Listarkin	
00784	Glandore Castle	Aghatubrid	
00785	Kilfinnan Castle	Kilfinnan	
00786	Drishane House	Castletownshend	
00787	The Castle	Castletownshend	
00788	St. Barahane's Church of Ireland Church (Harry Clarke Windows)	Castletownshend	
00789	Curraheen Court House	Curraheen	
00790	Ross Church of Ireland Cathedral	Townlands	
00791	Ardagh School	Townlands	
00792	St. Fachtna's Catholic Church	Ardagh East	
00793	Rosscarbery Convent Buildings	Ardagh East	
00794	Castlefreke	Castlefreke	



	Table 2.1.1	Record of Protected Structures	
RPS No	Name of Structure	Townland	Location
00795	Castlefreke Lodge (No. 1)	Castlefreke	
00796	Castlefreke Church of Ireland (In Ruins)	Castlefreke	
00797	Castlefreke Lodge (No. 2)	Castlefreke	
00798	Rathbarry Castle	Castlefreke	
00799	Coppinger's Court	Ballyvireen	
00800	Castlefreke Catholic Church	Kilkeran	
00801	Ardfield Catholic Chapel	Carhoo	
00802	Thatch House	Lissaniskey	
00803	Galley Lighthouse	Dundeady	
00804	Kilmoe Church (in ruins)	Lissagriffen	
00806	Sherkin Island Abbey (ruined)	Farranacoush	
00807	Black Castle	Castlepoint	
00808	Dunalong Castle	Farranacoush	
00809	Dunashed Castle (ruins)	Baltimore	
00810	Watchtower	Gortacrossig	
00811	Bridgetown Abbey (ruins)	Bridgetown Lower	
00812	Thatch House	Gortmore	
00813	Shop House	Coolfadda	St. Finbarr Place
00814	Handball Court	Shanballymore	Shanballymore
00821	Dromaneen Castle Bawn Walls	Dromaneen	West of Mallow
00822	Mawmore House	Mawmore East	
00823	Mawbeg House	Mawbeg East	
00824	Sara Siddon's Tower	Rostellan	
00825	Pedestal	Rostellan	
00826	Rostellan Battlemented Wall & Stonework Prow of a Ship	Rostellan	
00827	Charle's Fort	Forthill	
00828	Mountrivers Country House	Mountrivers	
00829	Belleview Country House & Viaduct	Ballyvadona	
00830	St. Patrick's Catholic Church (Harry Clarke Windows)	Whitechurch	
00832	Cahermore Country House & Stables & Tower House	Cahermore	
00833	Carrigaphooca Country House	Carrigaphooca	West of Macroom



Table 2.1.1 Record of Protected Structures			
RPS No	Name of Structure	Townland	Location
00834	Macroom Iron Foundry	Bealick	Macroom
00835	Laney Bridge	Bealick	Macroom
00836	Duarrigle Castle - Country House	Duarrigle	
00839	Ballynahow Bridge	Ballindangan	
00840	Ballyenahan House	Ballyenahan South	Near Rockmills, South of Kildorrery
00841	Kilcolman Castle	Kilcolman	
00842	Kilbrack House, Yard & Avenue	Kilbrack	
00843	Castle Harrison Country House (on site of Castle)	Castleharrison	
00844	Ballyhay Church (in ruins)	Ballyhay	
00845	Church (in ruins)	Coole Upper	South East of Fermoy, Near Coolagown
00846	Church (in ruins)	Coole Upper	South East of Fermoy, Near Coolagown
00848	Warehouse, 18th Century	Townparks	
00849	St. Colman's Catholic Church	Townparks	
00850	Dundaniel Castle	Skevanish	
00851	Templekieran (in ruins)	Ballyeiragh North	
00852	Derrylemlary Castle (in ruins)	Castlederry	
00854	Medieval Church of Ireland Tower (in ruins)	Carrigtohill	Carrigtwohill
00855	Cahermone Castle (in ruins)	Cahermone	
00856	Ballyedekin House	Ballyedekin	
00857	Castle Richard Country House	Castlerichard	
00858	Duarrigle Castle	Duarrigle	
00859	Inchicrenagh Castle (in ruins)	Castlerichard	
00860	Kilbonane School	Rathard	
00861	Clonmel Church of Ireland Church (in ruins)	Ballyvoloon	
00862	Ballymaloe Castle	Ballymaloe More	
00863	Walterstown Bawn Walls	Walterstown	
00864	Number 7 Cavendish Quay	Gully	No. 7, Cavendish Quay
00865	Aglish Church (in ruins)	Carker	
00866	Blue/Grey Dwelling – with part of former shopfront (Shop Window)	Dunmanway North	Main Street, Dunmanway
00867	J. Buckley & Co. – Shopfront	Dunmanway North	Main Street, Dunmanway



	Table 2.1.1 Record of Protected Structures		
RPS No	Name of Structure	Townland	Location
00868	Bank of Ireland – façade only	Dunmanway North	Main Street, Dunmanway
00869	Dwelling – immediately east of St. Mary's Church	Dunmanway North	Main Street, Dunmanway
00870	The Manse/Anneville	Dunmanway North	Sackville Street, Dunmanway
00871	Stone Dwelling	Dunmanway North	Main Street, Dunmanway
00872	Fitzpatrick's - Townhouse & Shop- front (Shopfront no longer in use)	Dunmanway North	Main Street, Dunmanway
00873	Shopfront of Blue Dwelling	Dunmanway North	Main Street, Dunmanway
00874	Connolly Shoe Store - Townhouse & Shopfront	Dunmanway North	Main Street, Dunmanway
00875	O' Connell's Shoes - Shopfront	Dunmanway North	Market Place, Dunmanway
00876	The Shamrock Bar - Townhouse & Shopfront	Dunmanway North	Market Place, Dunmanway
00877	An Leabharlann - Townhouse & Shopfront	Dunmanway North	Market Place, Dunmanway
00878	Gallery - Townhouse & Shopfront	Dunmanway North	Market Place, Dunmanway
00879	B&B Townhouse	Dunmanway North	Bridge Street, Dumanway
00880	AIB Bank	Dunmanway South	Bridge Street, Dumanway
00881	D O' Leary & Sons Grocers - Shop- front	Dunmanway South	Mary St./ East Green, Dumanway
00882	Lodge & Gate (of Dunmanway Cottage)	Dunmanway South	Quarry Road
00883	Dunmanway Cottage	Dunmanway South	Quarry Road
00884	Dunmanway Cinema (façade)	Dunmanway South	Mary Street, Dumanway
00885	Brookpark House	Brookpark	Quarry Road
00886	The Black Cat Grocers	Glengarriff	
00887	Townhouse	Laherfineen	Main Street, Inishannon
00888	Townhouse	Laherfineen	Main Street, Inishannon
00889	Townhouse	Laherfineen	Main Street, Inishannon
00890	Townhouse	Laherfineen	Main Street, Inishannon
00891	The Found Out - One Storey Ver- nacular Dwelling	Coolmoreen	
00892	Townhouse - No. 3, Bridge Street	Kilnath-Fineen	No. 3, Bridge Street, Bantry
00893	Former Cinema - O' Sullivans Furniture	Townlots	Wolfe Tone Square, Bantry
00894	Ardeevin House	Beach	
00895	Beach House	Beach	

Table 2.1.1 Record of Protected Structures			
RPS No	Name of Structure	Townland	Location
00896	Lodge (of Bantry House)	Seafield	
00897	Former School	Townlots	Wolfe Tone Square, Bantry
00898	St. Brendan's Church of Ireland Church	Townlots	Wolfe Tone Square, Bantry
00899	Warehouse (Biggs & Co.)	Townlots	Wolfe Tone Square, Bantry
00900	James Lyons & Co. – Townhouse & Shopfront	Kilnath Fineen	Wolfe Tone Square, Bantry
00901	Bantry Court House – now Tourist Information Office	Townlots	Wolfe Tone Square, Bantry
00902	Former Methodist Church (Marino Medical Centre)	Townlots	Wolfe Tone Square, Bantry
00903	Old Railway Bridge	Townlots	Off Wolfe Tone Square, Bantry
00904	Axa Insurance	Townlots	Barrack Street, Bantry
00905	Hurley Bros. Motor Garage – Shopfront	Townlots	Barrack Street, Bantry
00906	McCarthy Sports Shop	Townlots	Main St./ Barrack St., Banty
00907	J. McSweeney – Shopfront	Townlots	Main Street, Banty
00908	Old Market House (Arch)	Townlots	Market Place, Bantry
00909	Number 6, Main Street.	Townlots	No. 6, Main Street, Bantry
00910	Webb Casuals – Shopfront & Townhouse	Townlots	Main Street, Bantry
00911	Murphy Shoe Store – Shopfront	Townlots	Bridge St./ High St., Bantry
00912	Old Bank House	Townlots	Bridge Street, Bantry
00913	Bantry Library	Townlots	Bridge Street, Bantry
00914	Bungalow on Chapel St/ Parade Field	Townlots	Chapel Street/Parade Field, Bantry
00917	Ma Murphy's – Townhouse & Shopfront	Townlots	New Street, Bantry
00918	The Anchor Tavern – Shopfront & Oriel windows at W end	Townlots	New St./William St., Bantry
00921	Blue Townhouse – No. 6, Marino Street	Townlots	No.6 Marino Street, Bantry
00922	Townhouse - No. 2 Marino Street	Townlots	No.2 Marino Street, Bantry
00923	Townhouse - No. 7, Marino Street	Townlots	No.7 Marino Street, Bantry
00924	Townhouse & Shopfront - Corner of Marino Street & Barrack Street	Townlots	Marino Street/Barrack Street, Bantry
00925	Bantry Bay Hotel	Townlots	Wolfe Tone Square, Bantry
00926	Townhouse - adjoining Bantry Bay Hotel	Townlots	Wolfe Tone Square, Bantry

Table 2.1.1 Record of Protected Structures			
RPS No	Name of Structure	Townland	Location
00927	Townhouse - O Mahony Farrelly Solicitors/Property Services	Townlots	Wolfe Tone Square, Bantry
00928	Dwelling - Adjoining O Mahony Farrelly	Townlots	Wolfe Tone Square, Bantry
00929	House of Crafts - Townhouse & Shopfront	Townlots	Wolfe Tone Square, Bantry
00930	Coen's Pharmacy	Townlots	Wolfe Tone Square, Bantry
00931	Spar - Townhouse	Townlots	New Street, Bantry
00932	Gallery - Townhouse & Shopfront	Townlots	New Street, Bantry
00933	Bantry Bookstore - Originally Fish & Ice Store - Townhouse & Shopfront	Townlots	New Street, Bantry
00934	Teddy O' Brien Electrical - Town- house & Shopfront	Townlots	New Street, Bantry
00935	Biggs & Co. Warehouse	Townlots	William Street, Bantry
00936	Swains - Townhouses & Shopfronts	Townlots	William Street, Bantry
00937	An Chistin - Shopfront	Dunmanway North	Main Street, Bantry
00938	M. Collins - Shopfront	Dunmanway North	Main Street, Bantry
00939	Super £1 Shop - Townhouse & Shopfront	Dunmanway North	Market Place, Bantry
00940	Bantry Gate Lodge	Kilnath-Fineen	The Quay, Bantry
00941	St. Patrick's Catholic Church	Gully	
00942	Bandon Town Hall	Coolfadda	North Main Street, Bandon
00943	Bandon Court House	Coolfadda	North Main Street, Bandon
00944	Carberry Rewinds	Gully	South Main Street (Possibly No. 42), Bandon
00945	St. Peter's Church of Ireland Church	Gully	Church Lane, Bandon
00946	Hickey's – Shopfront & Townhouse	Gully	1 Bridge Street, Bandon
00947	Bank of Ireland	Gully	8 South Main Street, Bandon
00948	Downing Outfitter – Shopfront & Townhouse	Gully	79 South Main Street, Bandon
00949	Scannell's Medical Hall	Gully	16 South Main Street, Bandon
00950	The Wool Store (4 Storey Building Adjoining the Alteration Centre)	Gully	New Road, Bandon
00951	Methodist Church	Cloghmacsimon	St. Finbarr Place
00952	Bandon Bridge	Coolfadda/Gully	
00953	Bandon Shopping Centre	Gully	South Main St./Market St., Bandon



	Table 2.1.1 Record of Protected Structures			
RPS No	Name of Structure	Townland	Location	
00954	The Retreat Country House	Coolfadda	Dunmanway Road, Bandon	
00955	Ball Alley (to rear of Bandon Grammer School)	Coolfadda	Off Dunmanway Road, Bandon	
00956	Ballymodan Boys National School	Gully	St. Patrick's Quay, Bandon	
00957	Market Street Bridge	Gully	Market St./St. Patrick's Quay, Bandon	
00958	3 Bay, 3 Storey Townhouse	Gully	St. Patrick's Place, Bandon	
00959	Wall (Surrounding possible Bridewell/Mill)	Gully	Off Church Lane, Bandon	
00960	Bandon Male National School	Gully	Hill Street, Bandon	
00961	3-Storey Townhouse	Gully	No.8, Ballymodan Place, Bandon	
00962	Bandon Grammer School	Coolfadda	Dunmanway Road, Bandon	
00963	St. Matthew's Church of Ireland	Dromdaleague	Drimoleague	
00964	Drimoleague R.C. Church (Former St. Finbarr's Ch.)	Dromdaleague	Chapel Road, Drimoleague	
00965	Gurteenard House	Gurteenard		
00966	New Court House	Reenmurragha		
00967	Templebreedy Rectory	Crosshavenhill		
00968	Castlemartyr Tower House	Castlemartyr		
00969	Holy Trinity Church & Wall	Skull		
00970	Archway on Hill Street	Gully	Hill Street, Bandon	
00971	4, Hill Street	Gully	4 Hill Street, Bandon	
00972	3-Storey Townhouse (adjacent to Keohane's Shop)	Gully		
00973	Keohane's Shop	Gully		
00974	Robert Deane - 5 Bay Townhouse	Gully	21 South Main Street, Bandon	
00975	AIB Bank	Gully	19 - 20 South Main Street, Bandon	
00976	5-Bay, 3-Storey Townhouse and Railings	Gully	North Main Street/New Cork Road, Bandon	
00977	The Paper Shop	Townlots	New Street, Bantry	
00978	Coleman Bros.	Buttevant	Main Street, Buttevant	
00979	St. Mary's Church	Buttevant	Main Street, Buttevant	
00980	Kiely's Curios	Buttevant	Main Street, Buttevant	
00981	Green Shopfront	Buttevant	Main Street, Buttevant	
00982	AIB Bank	Buttevant	Main Street, Buttevant	
00983	Townhouse (Doctor's Surgery)	Buttevent	Main Street, Buttevant	



	Table 2.1.1 Record of Protected Structures			
RPS No	Name of Structure	Townland	Location	
00984	Mick Burke Bar	Buttevant	Main Street, Buttevant	
00985	Townhouse	Buttevant	Main Street	
00986	Shop-house (Dwelling and Shop-front)	Buttevant	Barrack Place/Military Rd.	
00987	Buttevant Barrack Wall	Buttevant		
00988	Farm House - Close to Former Barracks	Creggane	Buttevant	
00989	Methodist Church	Pembroke		
00990	Swift's Tower	Castletownsend		
00991	Tower at Entrance to Church of Ireland	Castletownsend		
00992	Number 6 Cavendish Quay	Gully	6, Cavendish Quay, Bandon	
00993	Adrigole Garda Siochana Station	Cappanaparka		
00994	Patrick O' Shea – Shopfront	Glengarriff		
00995	Bernard Harrington's Bar – Shop- front	Glengarriff		
00997	O' Connell – Shopfront	Glengarriff		
00998	3-Storey 4 Bay House including Archway	Knockaneroe	Main St., Castletownbere	
00999	The Beara Bay Hotel	Knockaneroe	Main St., Castletownbere	
01000	Hanley's – Shopfront	Knockaneroe	The Square, Castletownbere	
01001	BIM Regional Fisheries Centre	Knockaneroe	The Square, Castletownbere	
01002	Brandy Hall Country House	Knockaneroe		
01003	Tina Boutique – Shopfront	Knockaneroe	Main St., Castletownbere	
01004	McCarthy's Grocery/Bar – Shop- front	Knockaneroe	Main St., Castletownbere	
01005	Former Church of Ireland Church	Knockaneroe	Main St., Castletownbere	
01006	Beara Bar – Townhouse & Shop- front	Knockaneroe	Bank Place, Castletownbere	
01007	Castletownbere Garda Siochana Station	Knockaneroe	Main St., Castletownbere	
01008	4 Bay, 3 Storey Dwelling	Knockaneroe	Main St., Castletownbere	
01010	Fort Camden Military Fortification	Knocknagore	Crosshaven	
01011	Passage West Catholic Church	Pembroke		
01012	Terrace of 3 Shop-Houses with Rooflight (No.1)	Knockaneroe	Main St., Castletownbere	
01013	Terrace of 3 Shop-Houses with Rooflight (No. 2)	Knockaneroe	Main St., Castletownbere	



Table 2.1.1 Record of Protected Structures			
RPS No	Name of Structure	Townland	Location
01014	Terrace of 3 Shop-Houses with Rooflight (No. 3)	Knockaneroe	Main St., Castletownbere
01017	Reenydonagan House	Reenydonagan	
01018	Butlerstown House	Butlerstown	
01019	Building adjoining "The Snug"	Rathgoggan Middle	Smith's Lane, Charleville
01020	Inishannon House	Laherfineen	
01021	Lettercollum House	Lettercollum	
01022	Glenview House	Ballynaclashy	
01023	Farran House	Farran	
01024	Capard Lodge	Rathgoggan North	
01025	Brudair's Bakery (Binchy - 19th Century Building)	Rathgoggan Middle	Main Street, Charleville
01026	Bridget's - Shopfront Only	Rathgoggan Middle	Main Street, Charleville
01027	Jussie's Fashions - Shopfront Only	Rathgoggan Middle	Main Street, Charleville
01028	Georgian Dwelling (Former Post Office - one of pair)	Rathgoggan Middle	Old Limerick Road, Charleville
01029	Doctor's Surgery (Plasterwork and Door of Townhouse)	Rathgoggan Middle	New Lane (Off Main Street), Charleville
01030	Dwelling Adjacent to Doctor's Surgery (Plasterwork)	Rathgoggan Middle	New Lane (Off Main Street), Charleville
01031	O' Brien's Cycles	Rathgoggan Middle	Main Street, Charleville
01032	Sister's of Mercy Convent, Char- leville	Rathgoggan Middle	Main Street, Charleville
01033	Charleville Train Station	Ballysallagh	Station Road, Charleville
01034	Fortville House	Rathgoggan North	The Turrets
01035	Tops of the Town - Archway	Rathgoggan Middle	Main Street, Charleville
01036	1 Clancy Terrace	Rathgoggan Middle	1 Clancy Terrace, Charleville
01037	Derelict Shopfront Adjacent to Mulcahy & Son Insurances	Rathgoggan Middle	Main Street, Charleville
01038	Mulcahy & Son Insurances - Shop- front	Rathgoggan Middle	Main Street, Charleville
01039	Shopfront (Between Mulcahy & Son Insurances and Connolly Chemist)	Rathgoggan Middle	Main Street, Charleville
01040	Dick's - Shopfront Only	Rathgoggan Middle	Main Street, Charleville
01042	Fort St. George Plaque	Rathgoggan Middle	The Turrets (Wall of Fortville)
01043	Imperial House	Rathgoggan Middle	Main Street, Charleville
01044	Parochial House	Rathgoggan Middle	Main Street, Charleville



Table 2.1.1 Record of Protected Structures			
RPS No	Name of Structure	Townland	Location
01045	Holy Cross Catholic Church	Rathgoggan Middle	Main Street, Charleville
01046	Bank of Ireland	Rathgoggan Middle	Main Street, Charleville
01047	2 Bay Dwelling with First Floor Bay Window (Adjacent to 01048)	Rathgoggan Middle	Chapel Street, Charleville
01048	Oriel House	Rathgoggan Middle	Chapel Street, Charleville
01049	Charleville Town Hall (1812)	Rathgoggan Middle	Chapel Street, Charleville
01050	Archway at entrance to Royal Bar (Inscription: Funeral Directors – 1860)	Rathgoggan Middle	Main Street, Charleville
01051	J.P. Moran & Co. (Dublin House/ Irish House)	Rathgoggan Middle	Main Street, Charleville
01052	Charleville Credit Union	Rathgoggan Middle	Main Street, Charleville
01053	Cagney – Shopfront & Townhouse	Rathgoggan Middle	Main Street, Charleville
01054	Spar – Shopfront Only	Rathgoggan Middle	Main Street, Charleville
01055	J. R. Noonan – Shopfront Only	Rathgoggan Middle	Main Street, Charleville
01056	Former Pavillion (1942)	Rathgoggan Middle	Clancy Terrace, Charleville
01057	Warehouse & Wall	Rathgoggan Middle	Baker's Lane, Charleville
01058	Murray & Son Ltd. – Shopfront & 3 Shop-houses	Rathgoggan Middle	Main Street, Charleville
01060	Charleville Post Office	Rathgoggan Middle	Main Street, Charleville
01061	AIB Bank	Rathgoggan Middle	Main Street, Charleville
01062	Dwelling (Adjoining Roxy Video & Music – 01063)	Rathgoggan Middle	Main Street, Charleville
01063	Roxy Video & Music	Rathgoggan Middle	Main Street, Charleville
01064	Eamonn O' Sullivan - Veterinary Surgeon	Rathgoggan Middle	Clancy Terrace, Charleville
01065	Number 2 of Terrace of Three Dwellings (Aisling)	Rathgoggan Middle	Clancy Terrace, Charleville
01066	Number 3 of Terrace of Three Dwellings (Avondale)	Rathgoggan Middle	Clancy Terrace, Charleville
01067	Dwelling (Adjacent to 01064)	Rathgoggan Middle	Clancy Terrace, Charleville
01068	Dwelling (Adjacent to 01067)	Rathgoggan Middle	Clancy Terrace, Charleville
01069	Dwelling (Adjacent to 01068)	Rathgoggan Middle	Clancy Terrace, Charleville
01070	Supergrub - Shopfront	Buttevant	Main Street, Buttevant
01071	Roche - Shopfront	Buttevant	Main Street, Buttevant
01072	The Golden Grill - Shopfront	Buttevant	Main Street, Buttevant
01073	Maureen's Bar - Shopfront	Buttevant	Main Street, Buttevant

RPS No Name of Structure  01074 Shopfront (on corner of New Market Square & Upper Cork Street)  01075 Archway  01076 Bank of Ireland  01077 Off the Rails  01078 Gate Piers at entrance to Dairygold (formerly Mitchelstown Castle)  01079 3-storey stone dwelling  01080 Hogan's Shop  01081 Spratt's - Shopfront & Plasterwork  01082 Supermac's - Shopfront  01083 Murphy's Chemist  01084 Hyland's Stationery & Books  Deirdre's Childrenswear - Shop-	Table 2.1.1 Record of Protected Structures			
ket Square & Upper Cork Street)  O1075 Archway  O1076 Bank of Ireland  O1077 Off the Rails  O1078 Gate Piers at entrance to Dairygold (formerly Mitchelstown Castle)  O1079 3-storey stone dwelling  O1080 Hogan's Shop  O1081 Spratt's - Shopfront & Plasterwork  O1082 Supermac's - Shopfront  O1083 Murphy's Chemist  O1084 Hyland's Stationery & Books	Townland	Location		
01076  Bank of Ireland  01077  Off the Rails  01078  Gate Piers at entrance to Dairygold (formerly Mitchelstown Castle)  01079  3-storey stone dwelling  01080  Hogan's Shop  01081  Spratt's - Shopfront & Plasterwork  01082  Supermac's - Shopfront  01083  Murphy's Chemist  01084  Hyland's Stationery & Books	Mitchelstown	New Market Square, Mitchelstown		
01077 Off the Rails  01078 Gate Piers at entrance to Dairygold (formerly Mitchelstown Castle)  01079 3-storey stone dwelling  01080 Hogan's Shop  01081 Spratt's - Shopfront & Plasterwork  01082 Supermac's - Shopfront  01083 Murphy's Chemist  01084 Hyland's Stationery & Books	Mitchelstown	Lower Cork Street, Mitchelstown		
O1078  Gate Piers at entrance to Dairygold (formerly Mitchelstown Castle)  3-storey stone dwelling  Hogan's Shop  Spratt's - Shopfront & Plasterwork  Supermac's - Shopfront  Murphy's Chemist  Hyland's Stationery & Books  Deirdre's Childrenswear - Shop-	Mitchelstown	57 Upper Cork Street, Mitchelstown		
(formerly Mitchelstown Castle)  3-storey stone dwelling  10080 Hogan's Shop  10081 Spratt's - Shopfront & Plasterwork  10082 Supermac's - Shopfront  10083 Murphy's Chemist  10084 Hyland's Stationery & Books  10085 Deirdre's Childrenswear - Shop-	Mitchelstown	64 Lower Cork Street, Mitchelstown		
01080 Hogan's Shop  01081 Spratt's - Shopfront & Plasterwork  01082 Supermac's - Shopfront  01083 Murphy's Chemist  01084 Hyland's Stationery & Books	Mitchelstown	Castlefarm Road, Mitchelstown		
01081 Spratt's - Shopfront & Plasterwork  01082 Supermac's - Shopfront  01083 Murphy's Chemist  01084 Hyland's Stationery & Books	Mitchelstown	James' Street, Mitchelstown		
01082 Supermac's - Shopfront  01083 Murphy's Chemist  01084 Hyland's Stationery & Books  Deirdre's Childrenswear - Shop-	Mitchelstown	3 Upper Cork Street, Mitchelstown		
01083 Murphy's Chemist  01084 Hyland's Stationery & Books  Deirdre's Childrenswear - Shop-	Mitchelstown	45 Lower Cork Street, Mitchelstown		
01084 Hyland's Stationery & Books  Deirdre's Childrenswear - Shop-	Mitchelstown	44 Upper Cork Street, Mitchelstown		
Deirdre's Childrenswear - Shon-	Mitchelstown	15 Lower Cork Street, Mitchelstown		
Deirdre's Childrenswear - Shop-	Mitchelstown	22 Lower Cork Street, Mitchelstown		
01085 front	Mitchelstown	Lower Cork Street (7), Mitchelstown		
01087 Paul Roche (Cycle Agents)	Mitchelstown	Upper Cork Street, Mitchelstown		
01088 W. J. Ryan	Mitchelstown	Lower Cork Street, Mitchelstown		
01089 Dwelling (on corner of New Mar- ket Square & King St.)	Mitchelstown	New Market Square/King St., Mitchelstown		
01090 Number 6, King Street – Dwelling & Shopfront	Mitchelstown	King Street, Mitchelstown		
01091 Brigown Church (in ruins)	Brigown			
01092 The Grapevine	Mitchelstown	24 Lower Cork Street, Mitchelstown		
01093 O' Flaherty	Rathgoggan Middle	Broad Street, Charleville		
01094 Thatch House	Doony	Near Milford		
01095 Thatch House	Shandrum			
01096 Thatch House	Cloonleagh South			
01097 Thatch House				
01099 Thatch House	Cloonleagh South			
01100 Thatch House	Cloonleagh South Curraghcloonabro			
01101 Thatch House	-			
01103 Thatch House	Curraghcloonabro	North East of Newmarket		



Table 2.1.1 Record of Protected Structures			
RPS No	Name of Structure	Townland	Location
01104	Thatch House	Glanycummane Lower	
01105	Thatch House	Ballyhoolahan East	
01106	Thatch House	Derrygalaun	
01107	Thatch House	Derrygalaun	
01108	Thatch House	Killasseragh	
01109	Thatch House	Ballyard	
01110	Thatch House	Kilcounty	
01111	Thatch House	Ballinteosig	
01112	Thatch House	Ballylyre	
01113	Thatch House	Knockmonalea West	
01114	Thatch House	Gurteenbeha	
01116	Thatch House	Ballymacmurragh	
01117	Thatch House	Stumphill	
01118	Thatch House	Ballycrenane	
01119	Thatch House	Ballyskibbole	
01120	Thatch House	Ring	
01121	Thatch House	Glenawilling	
01122	Thatch House	Knockadoon	
01123	Thatch House	Ballymore	
01124	Thatch House	Drominagore	
01125	Thatch House	Clonrobin	
01126	James Lucey & Sons Solicitors	Curragh	Greenane St. Lower/Lunchwell Road, Kanturk
01127	Stone Hall	Aghatubrid More	
01128	Thatch House	Glenarousk	
01129	Thatch House	Dromaneen	
01130	Thatch House	Smithfield	
01131	Thatch House	Clonteens	
01132	Thatch House	Gneeves	
01133	Thatch House	Dromahoe	
01134	Thatch House	Coolclogh	
01135	Thatch House	Kilclogh	
01136	Thatch House	Skagh	
01137	Thatch House	Cloonbannin West	



	Table 2.1.1 Record of Protected Structures			
RPS No	Name of Structure	Townland	Location	
01138	Thatch House	Kilclogh		
01139	Thatch House	Macroney Upper		
01140	Thatch House	Knockaskehane		
01141	Thatch House	Moneen	South West of Glanworth	
01142	Thatch House	Rathnacarton		
01143	Thatch House	Ballyveelick		
01144	Thatch House	Ballywalter	Near Shanballymore	
01145	Thatch House	Kilkee	West of Mitchelstown	
01146	Thatch House	Marshalstown	Near Glenahulla, West of Mitchelstown	
01147	Thatch House	Ballydeloughy		
01148	Thatch House	Ballydeloughy		
01150	Thatch House	Flemingstown	Near Ballindangan, South West of Mitchelstown	
01151	Thatch House	Cloghleafin	Near Glenahulla, West of Mitchelstown	
01152	Thatch House	Farahy		
01153	Thatch House	Meadstown		
01154	Thatch House	Skahardgannon		
01155	Thatch House	Killaclug West		
01156	Thatch House	Curraghgorm	West of Mitchelstown	
01157	Thatch House	Barnaviddane		
01158	Thatch House	Rossacon		
01159	Thatch House	Desert		
01160	Thatch House	Ballyerrin		
01161	Thatch House	Garrygoul		
01163	Thatch House	Loughaderry		
01164	Terrace of Three Dwellings	Derrymihin West		
01165	Dwelling	Inchileigh		
01166	Bank of Ireland	Coomlogane	Main Street, Millstreet	
01167	Former Rectory	Liscahane		
01169	C. Cronin – Shopfront & Interior	Liscahane	Main Street, Millstreet	
01170	Inchileigh Bridge	Inchileigh	Inchileigh Bridge	
01171	Shoes & Leisure – Shopfront Only	Liscahane	Main Street, Millstreet	

Table 2.1.1 Record of Protected Structures			
RPS No	Name of Structure	Townland	Location
01172	Stone Buildings to rear of Laneway 3	Liscahane	Off Main Street, Millstreet
01173	Dwelling adjacent to "Tangney's"	Liscahane	Main Street, Millstreet
01174	Tangney	Liscahane	Main Street, Millstreet
01175	Carnegie Hall	Liscahane	Main Street, Millstreet
01176	Pink & White Cottage (part of terrace)	Liscahane	Off Main Street, Millstreet
01177	Out-houses behind Bank of Ireland	Liscahane	Off Main Street, Millstreet
01178	AIB Bank	Liscahane	Main Street, Millstreet
01179	Sun House (part of terrace)	Liscahane	Church Street, Millstreet
01180	Former Knitting School of Drishane Estate	Drishane More	
01181	Outbuildings at Drishane Estate	Drishane More	
01182	Northern Entrance to Drishane Estate	Drishane More	
01183	Southern Entrance to Drishane Estate	Drishane More	
01184	Chapel at Drishane Estate	Drishane More	
01185	Former School of Housecraft at Drishane Estate	Drishane More	
01186	Wallis' Bridge at Drishane Estate	Drishane More	
01187	J. A. Hickie's	Drishane More	Main Street, Millstreet
01188	Parochial House (Stone Wall & Gateway Only)	Liscahane	Off Main Street, Millstreet
01189	Brandyhall Bridge	Derrymihin West	
01190	Old Bank House (65 South Main St/Neville's)	Gully	65 South Main Street, Bandon
01191	Door only of 66 South Main Street	Gully	66 South Main Street, Bandon
01192	Murray Auctioneers and Valuers	Gully	67 South Main Street, Bandon
01193	Moatville	Rathgoggan Middle	
01194	Old Mill Building	Gully	McSweeney Quay, Bandon
01195	Number 1 of 3-storey Terrace (of 3 - Adjoining Bandon Male National School)	Gully	Chapel Street, Bandon
01196	Number 2 of 3-storey Terrace (of 3 - Adjoining Bandon Male National School)	Gully	Chapel Street, Bandon
01197	Number 3 of 3-storey Terrace (of 3 - Adjoining Bandon Male National School)	Gully	Chapel Street, Bandon

Table 2.1.1 Record of Protected Structures			
RPS No	Name of Structure	Townland	Location
01198	Creagh House	Doneraile	Main Street, Doneraile
01199	Ballylickey House (Ballylickey Manor)	Ballylickey	
01200	Mercy Convent	Curragh	Church Street, Kanturk
01201	James Lucey & Sons Solicitors	Curragh	Lunchwell Rd/Greenane St. Upr, Kanturk
01202	Number 8 Egmont Place	Curragh	8 Egmont Place, Kanturk
01203	Number 6 Egmont Place	Curragh	6 Egmont Place, Kanturk
01204	Number 1 Egmont Place (Burke's)	Curragh	1 Egmont Place, Kanturk
01205	Number 7 Egmont Place	Curragh	7 Egmont Place, Kanturk
01206	Detached House at Egmont Place	Curragh	Egmont Place, Kanturk
01207	Number 12 Greenene Cottages	Curragh	12 Greenane Cottages, Kanturk
01208	Number 11 Greenane Cottages	Curragh	11 Greenane Cottages, Kanturk
01209	5-Bay Stone House	Curragh	North end of Greenane Bridge, Kanturk
01211	Former Newmarket National School (1877) – now video store	Newmarket	
01212	2 Bay 2 Storey Dwelling	Newmarket	High Street, Newmarket
01213	CYMS	Newmarket	Main Street, Newmarket
01214	Former Lodge (Gothic Gate Lodge)	Newmarket	Main Street, Newmarket
01215	Number 1 of pair of Galvanised Dwellings	Newmarket	Island Road
01216	Number 2 of pair of Galvanised Dwellings	Newmarket	Island Road
01218	Shopfront adjacent to Duhallow Phone Shop	Curragh	Main Street, Kanturk
01219	Cast Iron Column outside Duhal- low Phone Shop	Curragh	Main Street/Strand Street, Kanturk
01220	Red Brick and Stone Building	Curragh	Main Street, Kanturk
01221	Kanturk Credit Union (Former Market Building)	Curragh	Strand Street, Kanturk
01222	The Olde Court Inn	Curragh	The Square, Kanturk
01224	2 Storey Gable Fronted Building with "1900" Inscription	Curragh	Strand Street, Kanturk
01225	AIB Bank	Curragh	Main Street/Strand Street, Kanturk
01226	Industrial Buildings/Outhouses	Curragh	Rear of Church Street, Kanturk
01227	Healy's Shop	Curragh	Percival Street, Kanturk
01228	3 Bay, 2 Storey Dwelling	Curragh	Percival Street, Kanturk



Table 2.1.1 Record of Protected Structures			
RPS No	Name of Structure	Townland	Location
01229	2-Storey Galvanised Dwelling	Curragh	Percival Street, Kanturk
01230	Lonehort Battery	Bear Island	
01242	Griffen's Bar & Interior	Skenakilla	
01244	Church of the Mother of God (RC Church, Saleen)	Scartlea Lower	
01245	Belmont (Country House)	Ardnaclug	
01246	St. Barrahanes Chapel (RC)	Fahouragh	
01247	Creagh Church of Ireland	Creagh	
01248	Glandore Church of Ireland	Aghatubrid More	
01249	Lough Hyne House	Ballyisland	
01250	Baltimore Church of Ireland	Baltimore	
01251	Thatch House	Monavarnoge	
01252	Cloghboola National School (1802)	Cloghboola	
01255	Thatch House	Curraghgorm	
01256	Thatch House	Ballyshane	
01257	Thatch House	Glanturkin	
01258	Thatch House	Finure	
01259	Thatch House	Finure	
01260	Castlewarren Stronghouse	Barnahely	
01261	Oldcourt House	Oldcourt	
01262	West View House (Greenstone Hall)	Aghatubrid More	
01263	Thatch House	Curraghgorm	West of Mitchelstown
01264	Thatch House	Ballyshehan	
01265	Millfield House	Burgatia	
01266	Kanturk Trades Union 1881 Plaque	Curragh	Strand Street, Kanturk
01270	Martello Tower	Clonachlinn	
01271	Martello Tower	Ardagh	
01272	Westmoreland Fort (Fort Mitchell)	Spike Island	
01273	Killanully Church	Killanully	
01274	East View (or "The Rectory")	Aghatubrid More	
01275	Tubbrid Church of Ireland Church	Tubbrid	
01276	Ballintober House	Ballintober	
01277	Ightermurragh Castle	Ightermurragh	



	Table 2.1.1 Record of Protected Structures			
RPS No	Name of Structure	Townland	Location	
01278	Point House	Crosshaven	Point Road	
01279	Oratory of St Finbarr's	Derreennacusha		
01280	Glebe House	Killanully		
01281	Ballyglissane House	Ballyglissane		
01283	Blackwater Farm Lodge	Mohereen		
01284	Old Rectory	Ballyhooly South	South of Ballyhooly	
01285	Bridge	Doneraile	Main Street, Doneraile	
01286	Glenville Park	Glenville	Glenville	
01287	Farmhouse	Moher		
01288	House	Glentrasna		
01289	Brideweir	Garryantaggart	Aghern, East of Castlelyons	
01290	Rivendell Cottage	Currabinny		
01294	Castlelyons	Kill St. Anne South	Castlelyons	
01295	Convent of Mercy	Knocknamuack		
01296	Drominarigle National School	Drominarigle		
01298	Thatched Cottage	Glenduff		
01299	Union Workhouse Wall	DerrymihinWest		
01300	Former Church of Ireland	Mitchellsfort		
01304	Ardfield former school house,	Mountain Common		
01306	Glebe House	An Seantóir	Baile Bhuirne	
01307	Carillon Lodge	Courtmacsherry		
01308	Clonteadmore House	Clonteadmore		
01309	Former Railway Bridge	Ballyhooly		
01310	Thatched House	Monabricka		
01311	Ard na Greine	Ballinwillin	Mitchelstown	
01315	Parochial House	Carrigtwohill		
01316	Former Dispensary	Carrigtwohill	Station Road, Carrigtwohill	
01317	Rockville	Carrigtwohill	Station Road, Carrigtwohill	
01319	PA Roches office, former bank	Carrigtwohill	Bank Place, Carrigtwohill	
01320	Farmyard buildings and residences	Mitchelstown		
01321	White Bridge over the Rr. Funcheon, built 1840's	Mitchelstown		
01322	Black bridge over the River Funcheon	Mitchelstown		



Table 2.1.1 Record of Protected Structures			
RPS No	Name of Structure	Townland	Location
01324	18th Century Bridge, Araglin Road	Brigown/ Ballinamona	South of Mitchelstown
01325	Kingston Farmhouse	Kilshanny	
01327	Ballaghderg Bridge, 17th Century (by Golf Club)	Garrane	
01328	Gate lodge	Garrane	
01329	Garrane House (Linen Mill)	Garrane	
01330	RDC House on corner	Brigown	George St/James St, Mitchelstown
01333	Entrance gate to Church	Brigown	Church Hill, Mitchelstown
01334	Entrance gate to Church	Brigown	Convent Hill, Mitchelstown
01335	Thatched Cottage	Curragh More	
01337	18th Century Kingston farmhouse	Coolenave	
01340	Catholic Chapel of ease built 1840's	Ballygiblin	
01341	Chapel of ease to Mitchelstown	Killacluig	
01343	Robinsons farmhouse, 19th Century	Kilshanny	
01345	Former orphanage	Brigown	
01350	John Mandeville Memorial (1906)	Brigown	
01353	Water Fountain	Brigown	King Square, Mitchelstown
01354	Former Kingston Arms Hotel	Brigown	King Square, Mitchelstown
01355	Former Vicarage	Marshalstown	Near Glenahulla, West of Mitchelstown
01356	18th Century Kingston Farmhouse	Marshalstown	Near Glenahulla, West of Mitchelstown
01357	Demesne castle gardens and buildings	Mitchelstown	Mitchelstown
01359	Killee Country House	Killee	West of Mitchelstown
01361	Monkstown Presbytery	Monkstown	
01362	Porridge House	An Seantóir	South of Baile Bhuirne
01363	Kilmacoom House and Gateposts	Kilmacoom	
01364	Templebreedy Fort	Templebreedy	
01365	Pill Box		Killavullen



Table 2.1.1 Record of Protected Structures			
RPS No	Name of Structure	Townland	Location
01366	Manning Tower (Martello Tower)	Belvelly	West of Belvelly
01367	Fastnet Lighthouse	Lissnamona, Clear Island	Offshore, Near Clear Island
01368	Gates/Railings/Walls Christ Church	Coolfadda	Bandon
01369	Pill Box		Halfway
01370	Timber Framed Building, No. 83 North Main Street		No. 83 North Main Street , Bandon
01371	Detached Five-Bay Two Storey Former Stables	Seafield	Bantry House, Bantry
01372	Detached Square-Plan Former Stable Block	Seafield	Bantry House, Bantry
01373	Church Hall/Parish Hall	Townlands	Carbery's Lane, Rosscarbery
01374	Castletownshend Star Shaped Fort	Castletownshend	Castletownshend
01375	Church of the Ascension	Castle Lower	Timoleague
01376	Holy Trinity Rathclaren Church Gates/Walls/Railings Post box	Farranagark	Near Kilbrittain
01377	Kilshannig House Gated entrance to west	Kilshannig Upper	Kilshannig, South of Rathcormac
01378	Kilshannig House 2nd Gated entrance to north	Kilshannig Upper	Kilshannig, South of Rathcormac
01379	Blockhouse	Old-Fort	Kinsale
01380	Gate Lodge (East Lodge)	Castlehyde East	West of Fermoy
01381	Mausoleum	Castlehyde East	West of Fermoy
01382	Former Stables to Castle Hyde House	Castlehyde East	West of Fermoy
01383	Gates/Walls/Railings	Castlehyde East	Castle Hyde House, West of Fermoy
01384	Walled Garden	Castlehyde East	Castle Hyde House, West of Fermoy
01385	Gates/Walls/Railings Former Northern Entrance to Castle Hyde House	Castlehyde East	West of Fermoy
01386	Grotto	Castlehyde East	Castle Hyde House, Near Fermoy
01387	Crosshaven House Eastern Pavil- lion	Knocknagore	Crosshaven
01388	Crosshaven House Western Pavillion	Knocknagore	Crosshaven
01389	Former Farmyard Complex partly used as residential accommodation	Knocknagore	Crosshaven



Table 2.1.1 Record of Protected Structures			
RPS No	Name of Structure	Townland	Location
01390	Templebreedy National School -original school building	Knocknagore	Church Hill, Crosshaven
01391	Exterior of Rathclaren House – for- mer rectory to Holy Trinity Church	Farranagark	Farranagark, near Kilbrittain
01392	Gates/Railings/Walls St. Peter's Church	Gully	Ballymodan Place, Bandon
01393	Gate Lodge	Carrignamuck	Dripsey Castle
01394	Folly	Carrignamuck	Dripsey Castle
01395	Annes' Grove Country House	Annesgrove	Near Mallow
01396	Farmyard Complex and Ice House	Annesgrove	Anne's Grove Country House, Near Mallow
01397	Walled Garden	Annesgrove	Anne's Grove Country House, Near Mallow
01398	Gate Lodge	Annesgrove	Anne's Grove Country House, Near Mallow
01399	Gates/Railings/Walls	Annesgrove	Anne's Grove Country House, Near Mallow
01400	Former Gate Lodge	Annesgrove	Anne's Grove Country House, Near Mallow
01401	Outbuilding, Slate Hung Tower and Walled Garden	Ballymaloe More	Ballymaloe House, Near Shana- garry
01402	Gate Lodge	Ballymaloe More	Ballymaloe House, Near Shana- garry
01403	Shop/Outbuilding	Ballymaloe More	Ballymaloe House, Near Shana- garry
01404	Farmyard Complex	Bridgefield	Bridgefield House, Castlemartyr
01408	Conservatory/Orangery	Foaty	Fota House, Fota
01409	Garden Structure/building	Foaty	Fota House, Fota
01410	Walled Garden	Foaty	Fota House, Fota
01411	Farmyard Complex	Foaty	Fota House, Fota
01412	Gate Lodge	Demesne	Doneraile Park, Doneraile
01414	Gates/Walls/Railings	Demesne	Doneraile Park, Doneraile
01415	Gates/Walls/Railings including Triumphal Arch	Demesne	Doneraile Park, Doneraile
01416	Farmyard Complex	Demesne	Doneraile Court, Doneraile
01417	Kitchen and Game Store	Demesne	Doneraile Court, Doneraile
01418	Ruins of Conservatory	Demesne	Doneraile Court, Doneraile
01419	Triple Arch Bridge, Avenue Bridge	Demesne	Doneraile Park, Doneraile
01420	Double-span timber Foot Bridge	Demesne	Doneraile Park, Doneraile

Table 2.1.1 Record of Protected Structures			
RPS No	Name of Structure	Townland	Location
01421	Double-arch Foot Bridge	Demesne	Doneraile Park, Doneraile
01422	Prison Jail	Spike Island	Westmoreland Fort, Spike Island
01423	Barracks (West)	Spike Island	Westmoreland Fort, Spike Island
01424	Barracks (South)	Spike Island	Westmoreland Fort, Spike Island
01425	Battery/Gun room	Spike Island	Westmoreland Fort, Spike Island
01426	Barracks (East)	Spike Island	Spike Island
01427	Store/Warehouse	Spike Island	Spike Island
01428	Former Barracks including Chapel	Spike Island	Spike Island
01429	Officer's House	Spike Island	Spike Island
01430	Officer's House (West)	Spike Island	Spike Island
01431	Bleak House, Admiral's House	Spike Island	Spike Island
01432	Graveyard/cemetery	Spike Island	Spike Island
01433	Detached three-bay two-storey former officer's House	Crosshaven Hill	Fort Meagher, Crosshaven
01434	Two-stage over basement Battery	Crosshaven Hill	Fort Meagher, Crosshaven
01435	Detached multiple-bay single-sto- rey Officers' Mess	Crosshaven Hill	Fort Meagher, Crosshaven
01436	Detached Gable Fronted three-bay Workshop	Crosshaven Hill	Fort Meagher, Crosshaven
01437	Eight-bay single-storey over basement Barracks	Crosshaven Hill	Fort Meagher, Crosshaven
01438	Detached double-pile three-bay single-storey former recreation block	Crosshaven Hill	Fort Meagher, Crosshaven
01439	Officers' Mess	Crosshaven Hill	Fort Meagher, Crosshaven
01440	Detached seven-bay single-storey office	Crosshaven Hill	Fort Meagher, Crosshaven
01441	Detached sixteen-bay single-storey barracks	Crosshaven Hill	Fort Meagher, Crosshaven
01442	Three-stage gun battery emplacement with bunkers	Crosshaven Hill	Fort Meagher, Crosshaven
01443	Detached eight-bay single-storey married soldiers' quarters	Crosshaven Hill	Fort Meagher, Crosshaven
01444	Underground U-plan four-bay single-storey soldiers' quarters and store	Crosshaven Hill	Fort Meagher, Crosshaven
01445	Pedimented Gateway/Railings/ Walls	Forthill	Charles Fort, Kinsale
01446	Museum/Gallery Former Officer's House	Forthill	Charles Fort, Kinsale



Table 2.1.1 Record of Protected Structures			
RPS No	Name of Structure	Townland	Location
01447	Museum/Gallery Former Gunpow- der Magazine	Forthill	Charles Fort, Kinsale
01448	Office Former Guard House	Forthill	Charles Fort, Kinsale
01449	Former Officer's Stables	Forthill	Charles Fort, Kinsale
01450	Restaurant Former Store/Ware-house	Forthill	Charles Fort, Kinsale
01451	Workshop Former Soldier's Quarters	Forthill	Charles Fort, Kinsale
01452	Gable-fronted Engine House	Forthill	Charles Fort, Kinsale
01453	Detached three-bay two-storey storehouse	Forthill	Charles Fort, Kinsale
01454	Six-bay two-storey over basement Former Officer's House	Forthill	Charles Fort, Kinsale
01455	Lighthouse	Forthill	Charles Fort, Kinsale
01456	Heritage/Interpretative Centre For- mer Lighthouse Keeper's House	Cloghane	Mizen Head
01557	Heritage/Interpretative Centre Former Lighthouse Keeper's House	Cloghane	Mizen Head
01458	Signal Tower	Cloghane	Mizen Head
01459	Heritage/Interpretative Centre Former Engine Room	Cloghane	Mizen Head
01460	Former Wireless Station	Cloghane	Mizen Head
01461	Mizen Bridge	Cloghane	Mizen Head
01462	Ornamental Canal/Lake	Demesne	Doneraile Park, Doneraile
01463	"Sing Sing Prison"	Kilquane	Kilquane Cemetery, Knockraha
01464	"Liberty Hall"	Killacloyne	Killacloyne, Knockraha
01465	Coolkellure House	Coolkellure	Coolkellure, Dunmanway
01466	Coolkellure Gate Lodge	Coolkellure	Coolkellure Dunmanway
01467	St Edmunds Church of Ireland Church	Dromdasdil	Dromdasdil, Dunmanway
01468	The former Baltimore Fishery School site/buildings and slipway	Baltimore	Castle End/Mariners Cove, Baltimore
01469	Water tower	Pembroke,	Main St, Passage West
01470	Railway tunnel	Maulbaun	Beach Road to Glenbrook, Passage West
01471	Buildings, entrance pillars, walls and gates at Mount St Josephs	Pembroke	Fair Hill, Passage West

	Table 2.1.1 Record of Protected Structures			
RPS No	Name of Structure	Townland	Location	
01472	St Marys Church of Ireland Church, including the interior and exterior of the church, grounds, cenotaph to Captain Richard Roberts and Brown Family Tomb	Pembroke	Church Hill, Passage West	
01473	Steam Packet Quay	Marmullane/Pembroke	Passage West	
01474	Roberts Bridge	Ardmore	Passage West	
01475	Stone Bridge	Pembroke	Passage West	
01476	Abbotts Bridge	Pembroke	Passage West	
01477	Historic Plaque on the walls of the Royal Victoria Dockyard offices	Maulbaun	Dock St., Passage West	
01478	Kilmahon House	Shanagarry South	Shanagarry	
01479	Fermoy Aerodrome/Fitzgerald Barracks	Carrignagroghera	Dublin Road, Fermoy	
01480	Victorian Gable fronted dwelling	Cooldubh	Lissarda	
01482	Harrington. Corner-sited end-of-terrace two-bay three-storey house, built c.1820 with dormer addition.		No. 1 Ashe Street, Clonakilty	
01483	Terraced two-bay three-storey house, built c.1820.		No. 2 Ashe Street Clonakilty	
01484	Terraced two-bay three-storey house, built c.1820.		No. 3 Ashe Street, Clonakilty	
01485	Terraced two-bay three-storey house, built c.1820.		No. 4 Ashe Street., Clonakilty	
01486	Terraced two-bay three-storey house, built c.1820.		No. 4 Ashe Street, Clonakilty	
01487	Terraced single-bay three-storey house, built c.1820.		No. 5 Ashe Street, Clonakilty	
01488	Quirky Kitchen. Terraced three-bay three storey house, built c.1820.		No. 6 Ashe Street, Clonakilty	
01489	The Jagged Edge. Terraced three-bay three storey house, built c.1820.		No. 7 Ashe Street, Clonakilty	
01490	Hart. Terraced two-bay three-storey house, built c.1820.		No. 8 Ashe Street, Clonakilty	
01491	The Choc Box. Terraced two-bay three-storey house, built c.1820.		No. 9 Ashe Street, Clonakilty	
01492	McCarthy & Co. Solicitors. Terraced two-bay three-storey house, built c.1820.		No. 10 Ashe Street., Clonakilty	



Table 2.1.1 Record of Protected Structures			
RPS No	Name of Structure	Townland	Location
01493	Thornhill Bros. Terraced two-bay three-storey house, built c.1820.		No. 11 Ashe Street., Clonakilty
01494	Keenan's Italian Restaurant. Terraced two-bay three-storey house, built c.1800.		No. 12 Ashe Street, Clonakilty
01495	Tara's Children's Wear. Terraced single-bay three-storey house, built c.1800.		No. 13 Ashe Street, Clonakilty
01496	Madison. Terraced two-bay three-storey house, built c.1830.		No. 16 Ashe Street, Clonakilty
01497	Rowena's Jewellers. Terraced two-bay three-storey house, built c.1830.		No. 17 Ashe Street, Clonakilty
01498	Kerr's Bookshop. Terraced two-bay three-storey house, built c.1830.		No. 18 Ashe Street, Clonakilty
01499	Terraced two-bay three-storey house, built c.1830.		No. 19 Ashe Street, Clonakilty
01500	Elizabeth's. Terraced two-bay two-storey house with dormer attic, built c.1830.		No. 20 Ashe Street, Clonakilty
01501	John Lowney Jewellers. Terraced three-bay two-storey house with dormer attic, built c.1830.		No. 24 Ashe Street, Clonakilty
01502	Tourist Office. Corner-sited end-of-terrace three-bay three storey house, built c. 1850.		No. 25 Ashe Street, Clonakilty
01503	Corner-sited end-of-terrace five- bay three storey house, built c. 1850.		No. 26-27 Ashe Street, Clonakilty
01504	Tony Hayes. Terraced two-bay three-storey house, built c.1840.		No. 28 Ashe Street, Clonakilty
01505	Gallery. Terraced two-bay three-storey house, built c.1840.		No. 29 Ashe Street, Clonakilty
01506	Malt House Granary Restaurant. Terraced two-bay three-storey house, built c.1840 as a pair with adjoining house to the west.		No. 30 Ashe Street, Clonakilty
01507	Malt House Granary Restaurant. Terraced two-bay three-storey house, built c.1840 as a pair with adjoining house to the east.		No. 31 Ashe Street, Clonakilty

	Table 2.1.1 Record of Protected Structures			
RPS No	Name of Structure	Townland	Location	
01508	MTM Bike Shop. Terraced two-bay three-storey house, built c.1820.		No. 33 Ashe Street, Clonakilty	
01509	Knitwell Wools. Terraced two-bay three-storey house, built c.1820.		No. 34 Ashe Street, Clonakilty	
01510	O'Leary's. Terraced two-bay two-storey house, built c.1750.		No. 35 Ashe Street, Clonakilty	
01511	John F. Kerr. Terraced two-bay two-storey house (with dormer addition), built c.1750.		No. 36 Ashe Street, Clonakilty	
01512	Cobra Restaurant. Terraced two-bay two-storey house, built c.1750.		No. 37 Ashe Street, Clonakilty	
01513	The Kebab House. Terraced two-bay two-storey house, built c.1750.		No. 38 Ashe Street, Clonakilty	
01514	Bargain Store. Terraced two-bay three-storey house, built c.1800.		No. 39 Ashe Street, Clonakilty	
01515	Etain Hickey. Terraced two-bay three-storey house, built c.1800.		No. 40 Ashe Street, Clonakilty	
01516	Key Properties. Terraced two-bay three-storey house, built c.1800.		No. 41 Ashe Street, Clonakilty	
01517	Mrs. Quinn's Charity Shop. Terraced three-bay three-storey house, built c.1800.		No. 42 Ashe Street, Clonakilty	
01518	Goose Berry. Corner-sited end-of terrace three-bay three storey house with chamfered corner to the north- west built c.1800.		No. 43 Ashe Street, Clonakilty	
01519	1798 Memorial.  Monument, c.1900, comprising of stepped plinth, pedestal with inscribed plaques on each side, topped by figure of pikeman.		Astna Square, Clonakilty	
01520	Nuala's Corner. Corner-sited end-of-terrace three- bay three storey houses with curved corner to the north-west, built c.1800.		Astna Square, Rossa Street, Clo- nakilty	
01521	House on South Side. Terraced two-bay three-storey house, built c.1820 with altered and blocked openings to ground floor.		Astna Square, Clonakilty	

	Table 2.1.1 Record of Protected Structures			
RPS No	Name of Structure	Townland	Location	
01522	The Lucky House. Terraced two-bay two-storey house, built c.1800.		Astna Square, Clonakilty	
01523	Post Office.  Detached gable-fronted former Presbyterian church, built 1861, now in use as a post office. Three- stage tower to the south-east corner with ashlar broach spire.		Bridge Street, Clonakilty	
01524	Spiller's Lane. Detached five-bay three storey warehouse with integral carriage arch, built c.1860.		Bridge Street, Clonakilty	
01525	Terraced three-bay two-storey house, built c.1850.		No. 14 Casement Street, Clonakilty	
01526	Warehouse. Detached ten-bay three storey warehouse with loading doors to upper floors, built c.1840.		Clarke Street, Clonakilty	
01527	MIO Restaurant/IFG Mortgages. Former pair of two-and three-bay two-storey houses, built c. 1840.		No. 1-2 Connolly Street, Clonakilty	
01528	Old Linen Hall. Corner-sited end-of-terrace three-bay two-storey former linen hall, built 1817, with chamfered corner to the south-west.		Connolly Street, Clonakilty	
01529	Wheel of Fortune. Cast-iron water pump, c.1890. Comprising of cast-iron wheel set in supports, with cast-iron pumping handle.		Connolly Street, Clonakilty	
01530	Terraced two-bay two-storey house, built c.1860.		No. 13 Connolly Street, Clonakilty	
01531	Clonakilty Courthouse. Detached three-bay single storey courthouse, built 1829.comprising of a double-heigh central block flanked by recessed entrance bays to the north and south.		Connolly Street, Clonakilty	
01532	Terraced two-bay three-storey house, built c.1850.		No. 14 Connolly Street, Clonakilty	
01533	Terraced four-bay three storey house built c.1850, formerly a pair of two-bay houses.		No. 15 Connolly Street, Clonakilty	
01534	Brass Razoo. Corner-sited end-of-terrace two-bay three-storey house, built c.1820.		Connolly Street/Kent Street, Clonakilty	

	Table 2.1.1 Record of Protected Structures			
RPS No	Name of Structure	Townland	Location	
01535	Gate Lodge. Detached single-bay single storey gate lodge, built c.1850.		Convent Road, Clonakilty	
01536	Convent – Sister of Mercy. Detached eleven-bay three-storey convent, completed 1864. Comprising of central five-bay block, flanked by three-bay blocks.		Convent Road, Clonakilty	
01537	Post Box.Wall-mounted cast-iron post box, c.1905, with ER VII monogram.		Convent Road, Clonakilty	
01538	Emmet Hotel. Terraced five-bay two-storey house, built c.1795, now in use as hotel.		No. 2 Emmet Square, Clonakilty	
01539	Terraced four-bay two storey house, built c.1795, now in use as restaurant.		No. 3 Emmet Square, Clonakilty	
01540	Terraced four-bay two storey house, built c.1795.		No. 4 Emmet Square, Clonakilty	
01541	Terraced four-bay two storey house, built c.1795.		No. 5 Emmet Square, Clonakilty	
01542	Corner-sited end-of-terrace three-bay two-storey house, built c.1795.		No. 6 Emmet Square, Clonakilty	
01543	Corner-sited end-of-terrace two-bay three-storey house, built c.1795.		No. 7 Emmet Square, Clonakilty	
01544	Terraced three-bay three-storey house, built c.1795.		No. 8 Emmet Square, Clonakilty	
01545	Terraced three-bay three-storey house, built c.1795.		No. 9 Emmet Square, Clonakilty	
01546	Terraced three-bay three-storey house, built c.1795.		No. 10 Emmet Square, Clonakilty	
01547	Terraced three-bay three-storey house, built c.1795.		No. 11 Emmet Square, Clonakilty	
01548	Terraced three-bay three-storey house, built c.1795.		No. 12 Emmet Square, Clonakilty	
01549	Terraced three-bay three-storey house, built c.1795.		No. 13 Emmet Square, Clonakilty	
01550	Terraced four-bay three-storey house, built c.1795.		No. 14 Emmet Square, Clonakilty	
01551	Terraced three-bay three-storey house, built c.1795.		No. 15 Emmet Square, Clonakilty	
01552	Terraced three-bay three-storey house, built c.1795.		No. 16 Emmet Square, Clonakilty	
01553	End -of-terrace three-bay three-storey house, built c.1795.		No. 17 Emmet Square, Clonakilty	

Table 2.1.1 Record of Protected Structures			
RPS No	Name of Structure	Townland	Location
01554	End -of-terrace three-bay three-storey house, built c.1795.		No. 18 Emmet Square, Clonakilty
01555	End -of-terrace three-bay three-storey house, built c.1795.		No. 19 Emmet Square, Clonakilty
01556	Former Brewery House. Detached four-bay two-storey former brewery manager's house, built c.1810, now in use as private house.		Emmet Square West, Clonakilty
01557	Deasy's Brewery. Remains of former brewery, c.1807, comprising of central cobbled courtyard with a well, sur- rounded by two-storey buildings.		Emmet Square West, Clonakilty
01558	Sisters of Charity Convent.  Detached irregular-plan multiple-bay two-storey convent and nursing home, built c.1950. Flat roofs and red brick chimneystacks.		Emmet Square West, Clonakilty
01559	Cork County Council Offices. Former water mill, built c.1820, comprising of ten-bay three storey block with gable-fronted single-bay two-storey block to the east.		Kent Street, Clonakilty
01560	Terraced three-bay two-storey house, built c.1780 as a pair with the adjoining house to the west.		No. 8 Kent Street, Clonakilty
01561	Terraced three-bay two-storey house, built c.1780 as a pair with the adjoining house to the east.		No. 9 Kent Street, Clonakilty
01562	Clonakilty Methodist Church. Detached gable-fronted church and school, built c.1860, com- prising of three bay church block with two-bay former school block attached to the west.		Kent Street, Clonakilty
01563	Stone Boundary Wall. Roughly dressed stone walls, built c.1850. Built as a boundary wall for the courthouse and gaol remains to the north.		Lamb Street, Clonakilty
01564	The Store. Gable-fronted three-bay three storey former warehouse, built c.1820, with former loading doors to central bays.		Long Quay, Clonakilty
01565	Strand House. Terraced five-bay three-storey house, built c.1800.		Long Quay, Clonakilty

Table 2.1.1 Record of Protected Structures			
RPS No	Name of Structure	Townland	Location
01566	Bluett's Chemist. Corner-sited end-of-terrace three-bay three storey house with chamfered corner to the south- east, built c.1820.		Mc Curtain Hill, Clonakilty
01567	Market House. Four-bay two-storey former market house and town hall, built c.1800.		Mc Curtain Hill, Clonakilty
01568	Terraced six-bay two-storey house with dormer attic and integral carriage arch, built c.1830.		Mc Curtain Hill, Clonakilty
01569	Garda Station.  Detached nine-bay two-storey Garda station, built c.1800, comprising of five recessed central bays with single-storey projecting arcade.		Mc Curtain Hill, Clonakilty
01570	Terraced two bay three-storey house, built c.1800.		No. 46 Mc Curtain Hill, Clonakilty
01571	Mc Ilhattons. Terraced four-bay three-storey house, built c.1830.		No. 53 Mc Curtain Hill, Clonakilty
01572	FBD Insurance. Terraced four-bay three-storey house, built c.1830, now in use as offices.		No. 54 Mc Curtain Hill, Clonakilty
01573	Roman Catholic Church.  Detached gable-fronted church, opened 1880, comprising of three-bay entrance elevation with three stage tower and spire to north-west corner, side aisles and transepts to north and south, and apse to east.		Oliver Plunkett Street Clonakilty
01574	The Oracle. Corner-sited end-of-terrace four-bay three-storey house, built c. 1880.		No.1 Oliver Plunkett Street, Clo- nakilty
01575	Parochial Hall, Church of Ireland. Detached gable-fronted parochial hall with projecting porch, built c.1880. Pitched slate roof.		Oliver Plunkett Street, Clonakilty
01576	Semi-detached two-bay three-sto- rey house, built c.1830, as a pair with adjoining house to the west.		No 4 Oliver Plunkett Street, Clo- nakilty
01577	Detached four-bay two storey house, built c. 1780. Pitched slate roof having rendered chimneystacks.		No 6 Oliver Plunkett Street, Clo- nakilty

Table 2.1.1 Record of Protected Structures			
RPS No	Name of Structure	Townland	Location
01578	Clonakilty Parochial House. Detached eight-bay two-storey parochial house, built c.1780 and remodelled c.1870.		Oliver Plunkett Street, Clonakilty
01579	End-of-terrace four-bay two storey house, built 1820.		Oliver Plunkett Street, Clonakilty
01580	Museum.  Detached three-bay single-storey former school, built c.1887, with gabled projecting porch to east elevation.		Oliver Plunkett Street, Clonakilty
01581	Technical School.  Detached nine-bay two-storey school, built c.1880, comprising of three-bay gabled breakfront, flanked by recessed three-bays to the east and west.		Oliver Plunkett Street, Clonakilty
01582	Wall-mounted cast - iron postbox, c.1890, with VR monogram.		Oliver Plunkett Street, Clonakilty
01583	Detached seven-bay single-storey national school, built 1884, comprising of gable-fronted two-bay block to the east, five-bay block to the west, with gabled porch addition.		Oliver Plunkett Street, Clonakilty
01584	Church of Ireland. Detached Board of First Fruits style church, built 1818, comprising of three-stage tower to the west, with three-bay side elevations to the nave to the east and having transepts to the north and south.		Patrick Street,Clonakilty
01585	Clontackle and Leisure Ltd. Terraced two-bay three-storey house, built c.1820, now in use as retail outlet. Pitched slate roof with rendered chimneystack and wide eaves.		No. 2 Pearse Street, Clonakilty
01586	Noel Walsh Foodmarket. Group of three two-bay three-sto- rey terraced houses, built c.1820.		No. 3-6 Pearse Street, Clonakilty
01587	M. J O'Neill & Sons. Terraced two-bay three-storey house, built c.1820.		No. 7 Pearse Street, Clonakilty
01588	Barry Kirby. Pair of two-bay three-storey terraced houses, built c.1820.		No. 8-9 Pearse Street, Clonakilty
01589	Irish Wheelchair Shop. Terraced two-bay three storey house, built c.1820.		No. 10 Pease Street, Clonakilty

	Table 2.1.1 Record of Protected Structures			
RPS No	Name of Structure	Townland	Location	
01590	Trendy Kids. Terraced two-bay three storey house, built c.1820.		No. 11 Pearse Street, Clonakilty	
01591	Clonakilty Bookshop. Terraced two-bay three storey house, built c.1820.		No. 12 Pearse Street,Clonakilty	
01592	Terraced House. Terraced single-bay three storey house, built c.1820.		No. 13 Pearse Street, Clonakilty	
01593	W Murphy & Sons Insurance Ltd. Terraced two-bay three storey house, built c.1820.		No. 14 Pearse Street, Clonakilty	
01594	Coigir. Terraced single-bay three storey house, built c.1820.		No. 15 Pearse Street, Clonakilty	
01595	Edward Twomey. Terraced two-bay three storey house, built c.1820.		No. 16 Pearse Street, Clonakilty	
01596	Terraced House. Terraced three-bay three storey house, built c.1820.		No. 17 Pearse Street, Clonakilty	
01597	Gearoidin's. Terraced three-bay three storey house, built c.1820.		No. 18 Pearse Street, Clonakilty	
01598	Burke by Design. Terraced two-bay three storey house, built c.1820.		No. 19 Pearse Street, Clonakilty	
01599	China House (Take Away). Terraced two-bay three storey house, built c.1820.		No. 20 Pearse Street, Clonakilty	
01600	Happy Go Lucky. Terraced two-bay three storey house, built c.1820.		No. 21 Pearse Street, Clonakilty	
01601	Lehane's. Group of three two-bay three-sto-rey terraced houses with integral carriage arch, built c.1830.		No. 22, 23, 24 Pearse Street, Clonakilty	
01602	SuSu. Terraced two-bay three storey house, built c.1820.		No. 25 Pearse Street, Clonakilty	
01603	W. Fahey. Terraced three-bay three storey house with integral carriage arch, built c.1840.		No. 26 Pearse Street, Clonakilty	
01604	Michelle Milton. Former pair of two-bay three-sto- rey terraced houses, built c.1840.		No. 27-28 Pearse Street, Clonakilty	
01605	Terraced two-bay three storey house, built c.1840.		No. 29 Pearse Street, Clonakilty	



Table 2.1.1 Record of Protected Structures			
RPS No	Name of Structure	Townland	Location
01606	Claire Ryan. Terraced two-bay three storey house, built c.1840.		No. 30 Pearse Street, Clonakilty
01607	The Phoenix Bar. Terraced three-bay three storey house, built c.1840.		No. 31 Pearse Street, Clonakilty
01608	Clon Business Solutions. Terraced two-bay three storey house, built c.1840.		No. 32 Pearse Street, Clonakilty
01609	Dec's Diner. Terraced two-bay three storey house, built c.1840.		No. 33 Pearse Street, Clonakilty
01610	Oyster. Terraced two-bay three storey house, built c.1840.		No. 34 Pearse Street, Clonakilty
01611	Mick Finn. Corner-sited end-of-terrace two-bay three storey house, built c.1840.		No. 35 Pearse Street, Clonakilty
01612	AIB. Corner-sited end-of-terrace five-bay three storey bank, built c.1900 with chamfered corner to the north-west.		No. 36 Pearse Street, Clonakilty
01613	Terraced two-bay three-storey house, built c.1860.		No. 37 Pearse Street Clonakilty
01614	Bank of Ireland. Detached three-bay three-storey bank, built c.1875, with single-sto- rey bay to the east and single-sto- rey carriage arch to the west.		No. 38 Pearse Street, Clonakilty
01615	Mango Crafts. Pair of two-bay three-storey terraced houses, built c.1870, now in use as retail outlets.		No. 39 Pearse Street Clonakilty
01616	Don's Discount Store. Terraced two-bay three-storey house, built c.1820.		No. 40 Pearse Street Clonakilty
01617	Xtra-Vision. Terraced two-bay three storey house, built c.1820.		No. 41 Pearse Street Clonakilty
01618	Brophy's. Terraced two-bay three storey house, built c.1820.		No. 42 Pearse Street Clonakilty
01619	Meade Newsagents. Terraced two-bay three storey house, built c.1820.		No. 43 Pearse Street Clonakilty
01620	O'Donovan's Hotel. Terraced four-bay three storey hotel, built c.1875.		No. 44 Pearse Street Clonakilty



Table 2.1.1 Record of Protected Structures			
RPS No	Name of Structure	Townland	Location
01621	Next Door. Terraced two-bay three storey house, built c.1820.		No. 48 Pearse Street Clonakilty
01622	Gallweys. Terraced two-bay three storey house, built c.1820.		No. 49 Pearse Street Clonakilty
01623	Collins. Terraced three-bay three storey house, built c.1820.		No. 50 Pearse Street. Clonakilty
01624	iKon Hair. Terraced single-bay three storey house, built c.1820.		No. 51 Pearse Street.Clonakilty
01625	Terraced single-bay three storey house, built c.1820.		No. 52 Pearse Street Clonakilty
01626	Ice Cream Coffee Shop. Terraced single-bay three storey house, built c.1820.		No. 53 Pearse Street.Clonakilty
01627	Dental Practice. Terraced single-bay three storey house, built c.1820.		No. 54 Pearse Street, Clonakilty
01628	De Barra. Terraced two-bay three storey house, built c.1820.		No. 55 Pearse Street, Clonakilty
01629	West Cork Mobiles. Terraced two-bay three storey house, built c.1830.		No. 56 Pearse Street Clonakilty
01630	Bateman's Shoes. Pair of two-bay three-storey ter- raced houses, built c. 1830.		No. 57 Pearse Street Clonakilty
01631	Betty Brosnan. Terraced two-bay three storey house, built c.1830.		No. 58 Pearse Street Clonakilty
01632	Forristal's Pharmacy. Terraced two-bay three-storey house, built c.1830.		No. 59 Pearse Street Clonakilty
01633	Forristal's Pharmacy. Terraced two-bay three-storey house, built c.1830.		No. 60 Pearse Street Clonakilty
01634	Scullys. Terraced two-bay three-storey house, built c.1830.		No. 61 Pearse Street, Clonakilty
01635	J. Mac Carthy. Corner-sited end-of-terrace two-bay three storey house, built c.1820, with curved corner to north-east.		No. 63 Pearse Street Clonakilty
01636	Tom Sheehy. Pair of three-bay three-storey houses, built c.1850.		No. 3-4 Rossa Street, Clonakilty

	Table 2.1.1 Record of Protected Structures			
RPS No	Name of Structure	Townland	Location	
01637	Bernie O'Regan. Terraced two-bay three-storey house, built c.1850.		No. 5 Rossa Street, Clonakilty	
01638	Collins, Brooks & Associates Solicitors. Terraced three-bay three-storey house, built c.1850.		No. 7 Rossa Street Clonakilty	
01639	Timothy Coughlan & Co. Terraced two-bay three-storey house, built c.1850.		No. 9 Rossa Street Clonakilty	
01640	EBS Clonakilty. Terraced two-bay three-storey house, built c.1850.		No. 10 Rossa Street Clonakilty	
01641	Coughlan. Terraced two-bay three-storey house, built c.1850.		No. 11 Rossa Street Clonakilty	
01642	Terraced two-bay three-storey house, built c.1750.		No. 12 Rossa Street Clonakilty	
01643	A Cut Above. Terraced two-bay three-storey house, built c.1750.		No. 13 Rossa Street Clonakilty	
01644	Labels. Terraced two-bay three-storey house, built c.1750.		No. 14 Rossa Street, Clonakilty	
01645	Permanent TSB. Terraced two-bay three-storey house, built c.1840.		No. 20 Rossa Street Clonakilty	
01646	The Organic Shop. Terraced two-bay three-storey house, built c.1840.		No. 21 Rossa Street Clonakilty	
01647	Terraced House. Terraced two-bay three-storey house, built c.1840.		No. 22 Rossa Street Clonakilty	
01648	Cash & Co. Terraced two-bay three-storey house, built c.1840.		No. 23 Rossa Street Clonakilty	
01649	Cash & Co. Terraced two-bay three-storey house, built c.1840.		No. 24-25 Rossa Street Clonakilty	
01650	Wall-mounted cast-iron post box, c.1905 with ER VII monogram.		Rossa Street, Clonakilty	
01651	Building at Fax Bridge. Detached three-bay single-storey retail outlet, built c.1890.		Wolfe Tone Street, Clonakilty	
01652	Animal Health Centre. End-of-terrace three-bay two storey house, built c.1800.		Wolfe Tone Street, Clonakilty	

	Table 2.1.1 Record of Protected Structures			
RPS No	Name of Structure	Townland	Location	
01653	Imperial Hotel. Terraced five-bay two-storey house, built c.1820.		Wolfe Tone Street, Clonakilty	
01654	Imperial Hotel. Former pair of three-bay and two-bay three-storey houses, built c.1800 now in use as hotel.		Wolfe Tone Street, Clonakilty	
01655	Terraced House. Terraced three-bay two-storey house, built c.1820.		No. 35 Wolfe Tone Street, Clonakilty	
01656	An Sugan. Corner-sited end-of-terrace four-bay three-storey house with chamfered corner to the north- east, built c.1800.		No. 41 Wolfe Tone Street, Clonakilty	
01657	Terraced three-bay three-storey house, built c.1800.		No. 42 Wolfe Tone Street Clonak- ilty	
01658	Pauline's B&B. Terraced three-bay two-storey house with dormer attic, built c.1880.		No. 5 Wolfe Tone Street Clonakilty	
01659	Beechgrove Detached four-bay two-storey house, built c.1820.	Tawnies	Clonakilty	
01660	Murrays Menswear. Terraced two-bay three-storey house, built c.1830.		Pearse Street, Clonakilty	
01661	Concrete telephone box, erected c.1950, with moulded concrete cap, glazed panels and glazed door.		Astna Square,Clonakilty	
01662	The Pub. Corner-sited end-of-terrace three-bay three-storey house with chamfered corner to the south- west, built c.1800.		Astna Square,Clonakilty	
01663	Stone Bridge. Triple-arch road bridge over river, built c.1800. Roughly dressed stone walls having dressed stone voussoirs.		Bridge Street, Clonakilty	
01664	St.Mary's Technicial School. Detached three-bay three-storey fever hospital, built c.1850.		Clonakilty	
01665	Pair of Cast Iron former Filling Pump, c.1950.		Clarke Street Clonakilty	
01666	John Atkins. Corner-sited end-of-terrace eight-bay three-storey former warehouse, built c.1840.		Clarke Street Clonakilty	
01667	Wall Mounted cast-iron Post Box, c.1970.		Convent Road Clonakilty	



	Table 2.1.1 Record of Protected Structures			
RPS No	Name of Structure	Townland	Location	
01668	Hospital. Ranges of former workhouse, built c.1850, now in use as a Hospital.		Convent Road Clonakilty	
01669	SWS Property Service. Corner-sited end-of-terrace four-bay three-storey office with chamfered corner to the north- west, built c.1920.		No. 1 Emmet Square Clonakilty	
01670	Fax Bridge. Cast-iron water pump, c.1870, with fluted neck, cap and spout, horizontal bands to shaft, decorative pointed finial, and curved pumping handle.		Clonakilty	
01671	Fax Bridge. Detached House. Detached three-bay two-storey house, built c.1880.		Clonakilty	
01672	Stone Bridge.  Double-arch road bridge over river, built c.1800. Roughly dressed stone walls having dressed stone voussoirs.		Kent Street Clonakilty	
01673	Terraced three-bay three-storey house, built c.1870.		No 11 Kent Street, Clonakilty	
01674	End-of-terrace three-bay two-sto-rey house, built c.1870.		No. 12 Kent Street, Clonakilty	
01675	Cast-iron water pump, c.1870, with fluted neck, cap and spout, horizontal bands to shaft, decorative pointed finial, and curved pumping handle.		Lamb Street Clonakilty	
01676	Former Railway Station, comprising of three-bay two-storey former station master's house, six-bay single-storey former station building, and six-bay single-storey former goods shed, built c.1885.		Mc Curtain Hill Clonakilty	
01677	Pair of two-bay three-storey houses, built c.1890.		No.47 Mc Curtain Hill, Clonakilty	
01678	Terraced two-bay two-storey house with projecting bay windows and integral carriage arch, built c.1880.		No. 6 Mc Curtain Hill Clonakilty	
01679	C. Fitzpatrick. Terraced former pair of two-bay two-storey houses, built c.1820, now in use as four-bay house and public house.		No. 18/19 Oliver Plunkett Street, Clonakilty	

	Table 2.1.1 Record of Protected Structures			
RPS No	Name of Structure	Townland	Location	
01680	O'Neill . Pair of two-bay three-storey houses, built c.1890. Two storey bay to the west.		No.2 Oliver Plunkett Street, Clo- nakilty	
01681	Limestone kerb stones c.1850.		Oliver Plunkett Street Clonakilty	
01682	Sherry, Fitzgerald, O Neill. Corner-sited semi-detached two-bay three-storey house, built c.1830, as a pair with the adjoining house to the east.		No.5 Oliver Plunkett Street Clo- nakilty	
01683	Limestone kerb stones, c.1850.		Oliver Plunkett Street Clonakilty	
01684	Detached three-bay two-storey former teacher's house with gabled central bay, built c.1890.		No.17 Oliver Plunkett Street Clonakilty	
01685	Triple-arch road bridge over river, built c.1800.		Rossa Street Clonakilty	
01686	Corner-sited end-of-terrace four bay three-storey former ware-house, built c.1860, now in use as house and printing premise.		No. 16 Rossa Street Clonakilty	
01687	Terraced two-bay three-storey house, built c.1840.		No. 6 Rossa Street Clonakilty	
01688	Dock Cottages. Cast-iron post box, c. 1950.		Cobh	
01689	Rushbrooke Railway Station. Detached ten-bay single-storey railway station, built c. 1865. Plat- form shelter to railway elevation. Timber sheeted shelter to site.		Cobh	
01690	Rushbrooke Railway Station. Rushbrooke Single-span footbridge over railway tracks, built c. 1865, flights of steps to each side of platform.		Cobh	
01691	Cork Dockyard.  Dry dock, built c. 1860, and remodelled c. 1900 and c. 1950.  Comprising stepped concrete walls with steel ladders and railings.	Ringacoltig	Rushbrooke Cobh	
01692	Cork Dockyard. Steel crane, built c. 1960, set on crane rails.	Ringacoltig	Rushbrooke Cobh	
01693	Cork Dockyard. Steel crane, built c. 1970, set on crane rails.	Ringacoltig	Rushbrooke Cobh	

Table 2.1.1 Record of Protected Structures			
RPS No	Name of Structure	Townland	Location
01694	Cork Dockyard.  Detached three-bay two-storey house over basement and with dormer attic, built c. 1860, with projecting central entrance bay.	Ringacoltig	Rushbrooke Cobh
01695	Semi-detached three-bay two-sto- rey house, built c. 1875.		6 Castleview Terrace, Cobh
01696	Semi-detached three-bay two-sto- rey house, built c. 1875.		5 Castleview Terrace, Cobh
01697	Semi-detached three-bay two-sto- rey house, built c. 1875.		4 Castleview Terrace, Cobh
01698	Semi-detached three-bay two-sto- rey house, built c. 1875.		3 Castleview Terrace, Cobh
01699	Semi-detached three-bay two-sto- rey house, built c. 1875.		2 Castleview Terrace, Cobh
01700	Semi-detached three-bay two-sto- rey house, built c. 1875.		1 Castleview Terrace, Cobh
01701	Detached three-bay two-storey house, built c. 1910.		Riviera Terrace Cobh
01702	Semi-detached three-bay two- storey house with dormer attic, built c. 1885. Coursed rubble stone boundary walls and cast-iron gate to site.		4 Riviera Terrace, Cobh
01703	Semi-detached three-bay two-sto- rey house with dormer attic, built c. 1885, Coursed rubble stone boundary walls and cast-iron gate to site.		3 Riviera Terrace, Cobh
01704	Semi-detached three-bay two- storey house with dormer attic, built c. 1885. Coursed rubble stone boundary walls and cast-iron gate to site.		2 Riviera Terrace, Cobh
01705	Semi-detached three-bay two- storey house with dormer attic, built c. 1885. Coursed rubble stone boundary walls and cast-iron gate to site.		1 Riviera Terrace, Cobh
01706	Semi-detached three-bay two- storey house built c. 1885. Coursed rubble stone boundary walls and cast-iron gate to site.		4 Beausite Terrace, Cobh
01707	Semi-detached three-bay two-sto- rey house, built c. 1885. Coursed rubble stone boundary walls and cast-iron gate to site.		3 Beausite Terrace, Cobh

	Table 2.1.1 Record of Protected Structures			
RPS No	Name of Structure	Townland	Location	
01708	Semi-detached three-bay two- storey house built c. 1885. Coursed rubble stone boundary walls and cast-iron gate to site.		2 Beausite Terrace, Cobh	
01709	Semi-detached three-bay two-sto- rey house , built c. 1885. Coursed rubble stone boundary walls and cast-iron gate to site.		1 Beausite Terrace, Cobh	
01710	Semi-detached three-bay two- storey house with dormer attic, built c. 1885. Coursed rubble stone boundary walls and cast-iron gate to site.		8 Rushbrooke Terrace, Cobh	
01711	Semi-detached three-bay two- storey house with dormer attic, built c. 1885. Coursed rubble stone boundary walls and cast-iron gate to site.		7 Rushbrooke Terrace, Cobh	
01712	Semi-detached three-bay two-sto- rey house with dormer attic, built c. 1885. Coursed rubble stone boundary walls and cast-iron gate to site.		6 Rushbrooke Terrace, Cobh	
01713	Semi-detached three-bay two- storey house with dormer attic, built c. 1885. Coursed rubble stone boundary walls and cast-iron gate to site.		5 Rushbrooke Terrace, Cobh	
01714	Semi-detached three-bay two-sto- rey house with dormer attic, built c. 1885. Coursed rubble stone boundary walls and cast-iron gate to site.		4 Rushbrooke Terrace, Cobh	
01715	Semi-detached three-bay two-sto- rey house with dormer attic, built c. 1885. Coursed rubble stone boundary walls and cast-iron gate to site.		3 Rushbrooke Terrace, Cobh	
01716	Semi-detached three-bay two-sto- rey house with dormer attic, built c. 1885. Coursed rubble stone boundary walls and cast-iron gate to site.		2 Rushbrooke Terrace, Cobh	
01717	Semi-detached three-bay two-sto- rey house with dormer attic, built c. 1885. Coursed rubble stone boundary walls and cast-iron gate to site.		1 Rushbrooke Terrace, Cobh	

Table 2.1.1 Record of Protected Structures			
RPS No	Name of Structure	Townland	Location
01718	Semi-detached three-bay two-sto- rey house, built c. 1885. Coursed rubble stone boundary walls and cast-iron gate to site.		1 Norwood Villas, Cobh
01719	Semi-detached three-bay two-sto- rey house, built c. 1885. Coursed rubble stone boundary walls and cast-iron gate to site.		2 Norwood Villas, Cobh
01720	Semi-detached three-bay two-sto- rey house, built c. 1885. Coursed rubble stone boundary walls and cast-iron gate to site.		3 Norwood Villas, Cobh
01721	Semi-detached three-bay two-sto- rey house, built c. 1885. Coursed rubblestone boundary walls and cast-iron gate to site.		4 Norwood Villas, Cobh
01722	Semi-detached three-bay two-sto- rey house with dormer attic, built c. 1885.		4 Prospect Villas, Cobh
01723	Semi-detached three-bay two-sto- rey house with dormer attic, built c. 1885.		3 Prospect Villas, Cobh
01724	Semi-detached three-bay two-sto- rey house with dormer attic, built c. 1885. Rendered boundary walls with cast iron gate.		2 Prospect Villas, Cobh
01725	Semi-detached three-bay two-sto- rey house with dormer attic, built c. 1885, Rendered boundary walls with cast iron gate.		1 Prospect Villas, Cobh
01726	Wall-mounted cast-iron post box, c. 1915.		Rushbrooke Terrace, Cobh
01727	Detached six-bay single-storey former gate lodge, built c. 1875.		Rushbrooke Terrace Cobh
01728	Knockeven House Detached three-bay two-storey house, built c. 1875.		Cobh
01729	Roseneath Cottage Detached three-bay two-storey house, built c. 1900. Outbuilding to site.	Ringacoltig	Whartons Corner Cobh

	Table 2.1.1 Record of Protected Structures			
RPS No	Name of Structure	Townland	Location	
01730	The Grove Detached three-bay two-storey house, built c. 1870. Rendered boundary walls, pair of wrought- iron gates and derelict gate lodge to site.	Ringmeen	Cobh	
01731	Rushbrooke Convent Detached five-bay single- and two storey gate lodge, built c. 1860. Ashlar limestone gate piers and plinths having cast-iron railings and gates.		Cobh	
01732	Rushbrooke Convent Detached four-bay two-storey former house, built c. 1860.		Cobh	
01733	Rushbrooke Convent Convent chapel, built c. 1880.		Cobh	
01734	Rushbrooke Convent.  Detached eight-bay two-storey former orphanage with dormer attic, built c. 1885.		Cobh	
01735	Single-arch bridge carrying road over railway tracks, built c. 1865.		High Road, Cobh	
01736	Metal and concrete mooring bollard and chain, c. 1960, set on concrete plinth.		Whitepoint Foreshore, Cobh	
01737	Trellis Cottage.  Detached three-bay single-storey house with dormer attic, built c. 1895.  Outbuilding and cast-iron gate to site.		Cobh	
01738	Ringacoltig Cottage. Detached house, built c. 1900.		Cobh	
01739	Travara.  Detached asymmetrical multiple-bay two-storey house with dormer attic, built c. 1885. Cast-iron gates to site.		Cobh	
01740	Coleen. Detached three-bay two-storey house with dormer attic, built c. 1885.		Cobh	
01741	Coolgreena House. Detached five-bay two-storey house, built c. 1820.		Cobh	

	Table 2.1.1 Record of Protected Structures			
RPS No	Name of Structure	Townland	Location	
01742	Coolgreena.  Detached asymmetrical plan house four-bay two-storey house with dormer attic, built c. 1885.		Cobh	
01743	White Point House. Detached two-bay two-storey house, built c. 1820.		Cobh	
01744	Detached two-bay two-storey house, built c. 1910.		White Point Road, Cobh	
01745	Semi-detached three-bay two-sto- rey house with dormer attic, built c. 1885. Rendered boundary walls to site.		High Road, Cobh	
01746	Semi-detached three-bay two-sto- rey house with dormer attic, built c. 1885. Rendered boundary walls to site.		High Road, Cobh	
01747	Semi-detached three-bay two-sto- rey house with dormer attic, built c. 1885. Rendered piers with cast-iron railings and gate to site.		High Road, Cobh	
01748	Semi-detached three-bay two-sto- rey house with dormer attic, built c. 1885. Rendered piers with cast-iron railings and gate to site.		High Road, Cobh	
01749	Detached asymmetrical plan two storey house, built c. 1885.		High Road, Cobh	
01750	Semi-detached two-bay two-storey house with projecting bay window, built c. 1910.		Lake Road, Cobh	
01751	Semi-detached two-bay two-storey house with projecting bay window, built c. 1910.		Lake Road,Cobh	
01752	Semi-detached two-bay two-storey house, builtc. 1910.		Lake Road,Cobh	
01753	Semi-detached two-bay two-storey house, built c. 1910.		Lake Road,Cobh	
01754	Semi-detached two-bay two-storey house, built c. 1910.		Lake Road,Cobh	
01755	Semi-detached two-bay two-storey house, built c. 1910.		Lake Road,Cobh	

Table 2.1.1 Record of Protected Structures			
RPS No	Name of Structure	Townland	Location
01756	Church of Ireland Church. Freestanding cruciform-plan church, built c. 1870. Ashlar limestone piers set in roughly dressed stone boundary walls with cast-iron gates.		Lake Road, Cobh
01757	Robin Hill Detached three-bay two-storey house, built c. 1870.		Lake Road, Cobh
01758	Detached five-bay two-storey house with attic storey, built c. 1870.	Ringmeen	High Road, Cobh
01759	Benmore Semi-detached three-bay two-sto- rey house with dormer attic, built c. 1870. Rubble stone boundary walls to site.		High Road, Cobh
01760	Silverdale Semi-detached three-bay two-sto- rey house with dormer attic, built c. 1870. Rubble stone boundary walls to site.		High Road, Cobh
01761	Semi-detached three-bay two-sto- rey house with dormer attic, built c. 1870. Rubble stone boundary walls with cast-iron gates to site.		1 Aston Villas, High Road, Cobh
01762	Semi-detached three-bay two-sto- rey house with dormer attic, built c. 1870. Rubble stone boundary walls with cast-iron gates to site.		2 Aston Villas, High Road, Cobh
01763	End-of-terrace gable-fronted single bay two-storey house with dormer attic, built c. 1870. Rubble stone boundary walls to site with castiron gates to site.		1 Mount Carmel, High Road, Cobh
01764	Terraced three-bay two-storey house, built c. 1870. Rubble stone boundary walls to site.		2 Mount Carmel, High Road, Cobh
01765	End-of-terrace gable-fronted single bay two-storey house with dormer attic, built c. 1860. Rubble stone boundary walls to site with castiron gates to site.		3 Mount Carmel, High Road, Cobh

Table 2.1.1 Record of Protected Structures			
RPS No	Name of Structure	Townland	Location
01766	Mistleigh Semi-detached three-bay two-sto- rey house with dormer attic, built c. 1870. Rubble stone boundary walls to site with cast-iron gates to site.		High Road, Cobh
01767	Merrion Lodge Semi-detached three-bay two-sto- rey house with dormer attic, built c. 1870. Rubble stone boundary walls to site with cast-iron gates to site.		High Road, Cobh
01768	Beech Wood Semi-detached three-bay two-sto- rey house with dormer attic, built c. 1870. Rubble stone boundary walls to site.		High Road, Cobh
01769	Ardcullen Semi-detached three-bay two-sto- rey house with dormer attic, built c. 1870. Rubble stone boundary walls to site.		High Road, Cobh
01770	Semi-detached two-bay three-sto- rey house over basement and with dormer attic, built c. 1870. Rubble stone boundary walls to site.		High Road, Cobh
01771	Leemount Semi-detached two-bay three-sto- rey house over basement and with dormer attic, built c. 1870. Rubble stone boundary walls to site.		High Road, Cobh
01772	The Gables Semi-detached four-bay two-sto- rey house with dormer attic, built c. 1870.		High Road, Cobh
01773	The Hollies Semi-detached four-bay two-sto- rey house with dormer attic, built c. 1870.		High Road, Cobh
01774	Semi-detached four-bay two-sto- rey house with dormer attic, built c. 1870.		High Road, Cobh
01775	Gortnafleur Semi-detached four-bay two-sto- rey house with dormer attic, built c. 1870.		High Road, Cobh
01776	Rockliffe Semi-detached four-bay two-sto- rey house with dormer attic, built c. 1870.		High Road, Cobh

	Table 2.1.1 Record of Protected Structures			
RPS No	Name of Structure	Townland	Location	
01777	Mount Bernard Semi-detached four-bay two-sto- rey house with dormer attic, built c. 1870.		High Road, Cobh	
01778	Wall-mounted cast-iron post box, c. 1880, with VR insignia and crown motif.		High Road, Cobh	
01779	Single-arch bridge carrying road over railway tracks, built c. 1865.		Lower Road, Cobh	
01780	Elmville Detached four-bay two-storey house over basement, built c. 1870. Rub- ble stone boundary walls with red brick gate piers.		Lower Road, Cobh	
01781	Oakhurst Detached four-bay two-storey house over basement, built c. 1870. Rubble stone boundary walls with red brick gate piers.		Lower Road, Cobh	
01782	Inver Semi-detached three-bay two-sto- rey house with dormer attic, built c. 1870.		Lower Road, Cobh	
01783	Cultra Semi-detached three-bay two-sto- rey house with dormer attic, built c. 1870.		Lower Road, Cobh	
01784	Lynwood Semi-detached three-bay two-sto- rey house with dormer attic, built c. 1870.		Lower Road, Cobh	
01785	Araglin Semi-detached three-bay two-sto- rey house with dormer attic, built c. 1870.		Lower Road, Cobh	
01786	Single-span pedestrian bridge spanning railway tracks, c. 1865.		Lower Road, Cobh	
01787	Fernbank Semi-detached three-bay two-sto- rey house with dormer attic, built c. 1870.		Lower Road, Cobh	
01788	Weston Semi-detached three-bay two-sto- rey house with dormer attic, built c. 1870.		Lower Road, Cobh	
01789	Rosenburg Semi-detached three-bay two-sto- rey house with dormer attic, built c. 1870.		Lower Road, Cobh	



	Table 2.1.1 Record of Protected Structures			
RPS No	Name of Structure	Townland	Location	
01790	Oldenburg Semi-detached three-bay two-sto- rey house with dormer attic, built c. 1870.		Lower Road, Cobh	
01791	Seafield Semi-detached three-bay two-sto- rey house with dormer attic, built c. 1870. Comprising pair of recessed bays and gabled projecting bay with bay windows to sea facing elevation, and gabled projecting entrance bay to gable. Pitched slate roof with rendered chimneystacks and gabled dormers. Rendered walls with crenellations to bay win- dows. Squareheaded and pointed arch openings with timber sash windows.		Lower Road, Cobh	
01792	Eldon. Semi-detached three-bay two-sto- rey house with dormer attic, built c. 1870.		Lower Road, Cobh	
01793	Rathronan. Semi-detached three-bay two-sto- rey house with dormer attic, built c. 1870.		Lower Road, Cobh	
01794	Woodbank. Semi-detached four-bay two-sto- rey house with dormer attic, built c. 1870.		Lower Road, Cobh	
01795	Detached three-bay two-storey former railway worker's house, built c. 1885. Rendered boundary walls to site.		Lower Road, Cobh	
01796	Gable-fronted three-bay single- storey former train shed, built c. 1865.		Lower Road, Cobh	
01797	Single-span pedestrian bridge spanning railway tracks, c. 1865.		Lower Road, Cobh	
01798	Red brick boundary wall with ashlar limestone copings, built c.1865, retaining cast-iron railings to eastern end.		Lower Road, Cobh	
01799	Cobh Railway Station. Multiple-bay single-storey and double-height railway station, built c. 1885.		Lower Road, Cobh	
01800	Remains of limestone kerb stones, c.1875.		Lower Road, Cobh	
01801	Wall-mounted cast-iron post box, c.1890.		Lower Road, Cobh	

Table 2.1.1 Record of Protected Structures			
RPS No	Name of Structure	Townland	Location
01802	Ashlar limestone quay walls, steps, piers and parapets, built c. 1860. Cast-iron bollard between piers.		Lower Road, Cobh
01803	Flight of steps with cast-iron railings, built c. 1865.		Lower Road/ High Road, Cobh
01804	Dunlea House. Detached three-bay two-storey house, built c. 1870.		Lake Road, Cobh
01805	Mayville. Detached two-bay two-storey house with gabled projecting bays, built c. 1885.		Lake Road, Cobh
01806	Great Island House. Detached three-bay two-storey over basement former rectory, built c.1850, approached by flight of limestone steps with cast-iron railings. Carved limestone gate piers, cast-iron gates and rubble stone boundary walls to site.		Lake Road Cobh
01807	End-of-terrace four-bay two-storey house with turret to north end, built c. 1885. Red brick boundary walls with cast-iron railings and gate to site.		1 Park Terrace, Cobh
01808	Terraced two-bay two-storey house built c. 1885. Red brick boundary walls with cast-iron railings and gate to site.		2 Park Terrace, Cobh
01809	Terraced two-bay two-storey house, built c. 1885. Red brick boundary walls with cast-iron railings and gate to site.		3 Park Terrace, Cobh
01810	Terraced gable-fronted two-bay two storey house, built c. 1885. Red brick boundary walls with cast-iron railings and gate to site.		4 Park Terrace, Cobh
01811	Terraced gable-fronted two-bay two storey house, built c. 1885. Red brick boundary walls with cast-iron railings and gate to site.		5 Park Terrace, Cobh
01812	Terraced two-bay two-storey house, built c. 1885. Red brick boundary walls with cast-iron railings and gate to site.		6 Park Terrace, Cobh

Table 2.1.1 Record of Protected Structures			
RPS No	Name of Structure	Townland	Location
01813	Terraced two-bay two-storey house, built c. 1885. Red brick boundary walls with cast-iron railings and gate to site.		7 Park Terrace, Cobh
01814	Corner-sited end-of-terrace four- bay two-storey house, built c. 1885. Red brick boundary walls with cast-iron railings to site.		8 Park Terrace, Cobh
01815	Detached three-bay single-storey former gate lodge, built c. 1850. Ashlar limestone gate piers with cast iron railings set on rubble stone boundary walls with castiron railings to site.		High Road, Cobh
01816	Detached two-bay two-storey house, built c. 1915. Rendered boundary walls to site.		Lower Road, Cobh
01817	Semi-detached three-bay two-sto- rey house, built c. 1875.		Lower Road, Cobh
01818	Semi-detached three-bay two-sto- rey house, built c. 1875.		Lower Road, Cobh
01819	Semi-detached three-bay two-sto- rey house, built c. 1875.		Lower Road, Cobh
01820	Semi-detached three-bay two-sto- rey house, built c. 1875.		Lower Road, Cobh
01821	Detached three-bay two-storey house, built c. 1875.		High Road, Cobh
01822	Semi-detached three-bay two-sto- rey house, built c. 1875.		High Road, Cobh
01823	Semi-detached three-bay two-sto- rey house, built c. 1875.		High Road, Cobh
01824	Detached three-bay two-storey house, built c. 1850.		High Road. Cobh
01825	Scots Church. Detached former church, built 1854. Rendered boundary walls to site.		Spy Hill, Cobh
01826	Semi-detached three-bay two-sto- rey house, built c. 1840.		4 West End Terrace, Spy Hill, Cobh
01827	Semi-detached three-bay two-sto- rey house, built c. 1840.		3 West End Terrace, Spy Hill, Cobh
01828	Semi-detached three-bay two-sto- rey house, built c. 1840.		2 West End Terrace, Spy Hill, Cobh
01829	Semi-detached three-bay two-sto- rey house, built c. 1840.		1 West End Terrace, Spy Hill, Cobh

Table 2.1.1 Record of Protected Structures			
RPS No	Name of Structure	Townland	Location
01830	Semi-detached three-bay two-sto- rey house, built c. 1840. Roughly dressed stone boundary walls.		2 Spy Hill Villa, Spy Hill, Cobh
01831	Semi-detached three-bay two-sto- rey house, built c. 1840. Roughly dressed stone boundary walls.		1 Spy Hill Villa, Spy Hill, Cobh
01832	Semi-detached three-bay two-sto- rey house, built c. 1840. Roughly dressed stone boundary walls with ashlar limestone gate pier.		2 Almorah Villa, Spy Hill, Cobh
01833	Semi-detached three-bay two-sto- rey house, built c. 1840. Roughly dressed stone boundary walls with ashlar limestone gate pier.		1 Almorah Villa. Spy Hill. Cobh
01834	Convent of Mercy. Multiple-bay convent, built c. 1860. Roughly dressed stone walls to site.		Spy Hill, Cobh
01835	Detached two-bay two-storey house, built c. 1870.		Park Villa. Laundry Hill. Cobh
01836	The Brake. Detached irregular-plan three-bay two-storey house, built c. 1910. Carved limestone piers with rubble stone boundary walls and cast-iron gates.		Lake Road, Cobh
01837	Detached three-bay two-storey former outbuilding with integral carriage arch, built c. 1850.		Cobh
01838	Burma Steps. Detached five-bay two-storey house, built c. 1850.		The Glen, Cobh
01839	Carndonagh. Detached two-bay two-storey house, built c. 1870.		Cobh
01840	The Rectory.  Detached four-bay two-storey house, built c. 1910.		Lake Road, Cobh
01841	Wall-mounted cast-iron post box, c. 1880, with VR insignia and crown motif.		Laundry Hill, Cobh
01842	Semi-detached three-bay two- storey house over basement built c. 1850.		1 Upper Park, Laundry Hill, Cobh

	Table 2.1.1	Record of Protected Structures	
RPS No	Name of Structure	Townland	Location
01843	Semi-detached three-bay two- storey house over basement built c. 1850.		2 Upper Park, Laundry Hill, Cobh
01844	Semi-detached three-bay two-sto- rey house with dormer attic, built c. 1850.		3 Upper Park, Laundry Hill, Cobh
01845	Semi-detached three-bay two-sto- rey house with dormer attic, built c. 1850.		4 Upper Park, Laundry Hill. Cobh
01846	End-of-terrace gabled two-bay two storey house with dormer attic, built c. 1840.		1 The Park, Cobh
01847	Terraced three-bay two-storey house with dormer attic, built c. 1840.		2 The Park, Cobh
01848	Terraced three-bay two-storey house with dormer attic, built c. 1840.		3 The Park, Cobh
01849	Terraced three-bay two-storey house with dormer attic, built c. 1840.		4 The Park, Cobh
01850	Terraced three-bay three-storey house, built c. 1840.		5 The Park, Cobh
01851	Terraced three-bay three-storey house, built c. 1840.		6 The Park, Cobh
01852	Terraced three-bay two-storey house with dormer attic, built c. 1840.		7 The Park, Cobh
01853	Terraced three-bay two-storey house with dormer attic, built c. 1840, as part of a terrace of ten. Pitched artificial slate roof with rendered chimneystacks. Rendered walls. Replacement uPVC windows. Timber panelled door with overlight.		8 The Park. Cobh
01854	Terraced three-bay two-storey house with dormer attic, built c. 1840.		9 The Park, Cobh
01855	End-of-terrace gabled two-bay two- storey house with dormer attic, built c. 1840.		10 The Park, Cobh
01856	Key Mortgage. Life and Pension. Terraced three-bay three-sto- rey house with former integral carriage arch, built c.1892, as pair with adjoining house to the north.		6 Midleton Street Cobh

Table 2.1.1 Record of Protected Structures			
RPS No	Name of Structure	Townland	Location
01857	Aherns. Terraced three-bay three-storey house, built c. 1892 as pair with adjoining house to the south.		7 Midleton Street, Cobh
01858	The Roaring Donkey. Terraced four-bay two-storey house, built c. 1850.		Midleton Street Cobh
01859	O' Brien's. Corner-sited end-of-terrace three-bay three-storey house, built c. 1820. Carved timber shopfront, comprising of panelled pilasters with fascia, elaborate consoles, moulded cornice and cast-iron cresting above.		Bishop Street, Cobh
01860	St. Mary's Convent.  Detached twelve-bay two-storey school, built c. 1890. Red brick piers, cast-iron gates and rubble stone boundary walls to site.		Bishop Street, Cobh
01861	St. Josephs National School.  Detached eight-bay two-storey national school with pair of central breakfront bays, built 1903. Stat- ues set on plinth to site.		Bishop Street, Cobh
01862	Terraced three-bay three-storey house, built c. 1840.		14 Midleton Street, Cobh
01863	H. Gibbs Pharmacy. Terraced three-bay three-storey house, built c. 1840.		15 Midleton Street, Cobh
01864	Cast-iron post box, c. 1950.		Midleton Street, Cobh
01865	Ringville. Detached five-bay two-storey house, built c. 1840.		Beechmount Park.Cobh
01866	Beechmount.  Detached three-bay two-storey house, built c. 1860. Outbuildings to site.		Beechmount Park Cobh
01867	Detached five-bay single-storey gate lodge, built c. 1850. Circular-profile carved limestone piers and plinths with cast-iron railings and gates to site.		Spy Hill Cobh

	Table 2.1.1 Record of Protected Structures			
RPS No	Name of Structure	Townland	Location	
01868	Carrig House. Detached three-bay two-storey house, built c. 1850. Roughly dressed stone boundary walls to site, with limestone balustrade to the south.		Spy Hill Cobh	
01869	Pillars Bar.  Detached former Methodist church, built 1873. Limestone plinths with cast-iron railings to site.		Westbourne Place Cobh	
01870	Ard na Laoi. End-of-terrace two-bay four-sto- rey house over basement, built c. 1855. Cast-iron railings set on limestone plinth to site.		15 Westbourne Place, Cobh	
01871	Colman Rasmussen. Terraced breakfront two-bay four storey house over basement, built c. 1855. Cast-iron railings set on limestone plinth to site.		14 Westbourne Place.Cobh	
01872	Terraced two-bay four-storey house over basement, built c. 1855. Limestone plinths with cast-iron railings to site.		13 Westbourne Place, Cobh	
01873	Westbourne House. Terraced two-bay four-storey house over basement, built c. 1855. Limestone steps and plinths with cast-iron railings to site.		12 Westbourne Place, Cobh	
01874	Terraced two-bay four-storey house over basement, built c. 1855, approached by flight of limestone steps. Limestone plinths with cast-iron railings to site.		11 Westbourne Place, Cobh	
01875	Terraced two-bay four-storey house over basement, built c. 1855, approached by flight of limestone steps. Limestone plinths with castiron railings to site.		10 Westbourne Place, Cobh	
01876	Don Ryan & Co. Solicitors. Terraced breakfront two-bay four storey house over basement, built c. 1855.Cast-iron railings set on limestone plinth to site.		09 Westbourne Place, Cobh	
01877	Commodore Hotel. Terraced two-bay five-storey house over basement, built c. 1855, now in use as Hotel.		08 Westbourne Place, Cobh	



Table 2.1.1 Record of Protected Structures			
RPS No	Name of Structure	Townland	Location
01878	Commodore Hotel. Terraced eight-bay four-storey hotel over basement, built c. 1855. Limestone steps and plinths with cast-iron railings to site.		5-7 Westbourne Place, Cobh
01879	Commodore Hotel. Terraced two-bay four-storey house over basement, built c. 1855, Cast- iron railings set on limestone plinth to site.		6 Westbourne Place, Cobh
01880	Commodore Hotel. Terraced breakfront two-bay four storey house over basement, built c. 1855. Cast-iron railings set on limestone plinth to site.		5 Westbourne Place, Cobh
01881	Cove Off Licence. Terraced three-bay four-storey house over basement, built c. 1855.		4 Westbourne Place, Cobh
01882	Terraced two-bay four-storey house over basement, built c. 1855.		3 Westbourne Place, Cobh
01883	The Cellar Bar. Terraced three-bay four-storey house over basement, built c. 1855. Cast-iron railings set on limestone plinth to site. Limestone steps leading to entrance door.		2 Westbourne Place, Cobh
01884	S. Donegan & Co. Terraced breakfront two-bay four storey house over basement, built c. 1855. Cast-iron railings set on limestone plinth to site. Limestone steps leading to entrance door.		1 Westbourne Place, Cobh
01885	Kellys. Terraced three-bay four-storey house with curved facade, built c. 1855.		Westbourne Place Cobh
01886	Bank Of Ireland. Terraced three-bay four-storey house with curved facade, built c. 1855.		16 Casement Square, Cobh
01887	Classic Mortgage Centre. Terraced two-bay four-storey house with curved facade, built c. 1855. Timber shopfront to ground floor.		17 Casement Square, Cobh

	Table 2.1.1 Record of Protected Structures			
RPS No	Name of Structure	Townland	Location	
01888	Terraced three-bay four-storey house, built c. 1855. Timber shopfront to ground floor.		18 Casement Square, Cobh	
01889	J. Geasley. Terraced two-bay four-storey house with curved facade, built c. 1855.		1 Casement Square, Cobh	
01890	Rumbles Bistro. Terraced two-bay four-storey house, built c. 1855. Timber shopfront to ground floor.		2 Casement Square, Cobh	
01891	Garden Basket. Terraced two-bay four-storey house, built c. 1855. Timber shop- front to ground floor.		3 Casement Square.Cobh	
01892	Mimmos. Terraced three-bay four-storey house, built c. 1855. Timber shopfront to ground floor.		4 Casement Square, Cobh	
01893	D. Corcoran. Terraced three-bay four-storey house, built c. 1855. Timber shopfront to ground floor.		5 Casement Square, Cobh	
01894	The Voyager. Terraced two-bay four-storey house, built c. 1855. Timber shopfront to ground floor.		6 Casement Square, Cobh	
01895	The Voyager. End-of-terrace two-bay four-sto- rey house, built c. 1855. Timber shopfront to ground floor.		7 Casement Square, Cobh	
01896	Cobh Town Hall. Detached thirteen-bay two-storey town hall, built c. 1855.		Casement Square Cobh	
01897	Detached four-bay two-storey building with breakfront central bay, built c. 1860.		West View, Cobh	
01898	The Palace. Detached six-bay three-storey H- plan house, built c. 1860.		Spy Hill, Cobh	
01899	End-of-terrace three-bay two- storey double-pile house over basement, built c. 1850. Piers and balustrades to surrounding basement area.		1 The Crescent, Cobh	



Table 2.1.1 Record of Protected Structures			
RPS No	Name of Structure	Townland	Location
01900	Terraced three-bay two-storey double-pile house over basement, built c. 1850. Piers and balustrades to surrounding basement area.		2 The Crescent, Cobh
01901	Terraced three-bay two-storey double-pile house over basement, built c. 1850. Piers and balustrades to surrounding basement area.		3 The Crescent, Cobh
01902	Terraced three-bay two-storey double-pile house over basement, built c. 1850. Piers and balustrades to surrounding basement area.		4 The Crescent, Cobh
01903	Terraced three-bay two-storey double-pile house over basement, built c. 1850. Piers and balustrades to surrounding basement area.		5 The Crescent, Cobh
01904	Terraced four-bay two-storey double-pile house over basement, built c. 1850. Piers and balustrades to surrounding basement area.		6 The Crescent. Cobh
01905	Terraced three-bay two-storey double-pile house over basement, built c. 1850. Piers and balustrades to surrounding basement area.		7 The Crescent, Cobh
01906	Terraced three-bay two-storey double-pile house over basement, built c. 1850. Piers and balustrades to surrounding basement area.		8 The Crescent, Cobh
01907	Terraced three-bay two-storey double-pile house over basement, built c. 1850. Piers and balustrades to surrounding basement area.		9 The Crescent, Cobh
01908	Terraced three-bay two-storey double-pile house over basement, built c. 1850. Piers and balustrades to surrounding basement area.		10 The Crescent, Cobh
01909	Terraced three-bay two-storey double-pile house over basement, built c. 1850. Piers and balustrades to surrounding basement area.		11 The Crescent, Cobh
01910	Terraced three-bay two-storey double-pile house over basement, built c. 1850. Piers and balustrades to surrounding basement area.		12 The Crescent, Cobh
01911	End-of-terrace three-bay two- storey double-pile house over basement, built c. 1850. Piers and balustrades to surrounding basement area.		13 The Crescent, Cobh

	Table 2.1.1 Record of Protected Structures			
RPS No	Name of Structure	Townland	Location	
01912	Flight of limestone steps, built c.1855, with brick walls and limestone parapets.		Casement Square Cobh	
01913	The Welcome Inn. Terraced three-bay three-storey house, built c. 1855, now in use as public house.		1 Rahilly Street, Cobh	
01914	Remains of limestone kerb stones, c. 1840.		Rahilly Street, Cobh	
01915	Cast-iron railings set limestone copings with rubble stone walls and having ashlar limestone piers, built c. 1880.		Cathedral Place, Cobh	
01916	End-of-terrace gable-fronted single bay three-storey house, built c. 1850.		1 Sandymount, Cobh	
01917	Terraced gable-fronted single-bay three-storey house, built c. 1850.		2 Sandymount, Cobh	
01918	Terraced gable-fronted single-bay three-storey house, built c. 1850, as a group of five with the adjoining houses to the north and south. Pitched artificial slate roof having rendered chimneystacks and carved timber bargeboards. Roughcast rendered walls with render plat bands. Square-headed openings having replacement uPVC windows and door. Limestone threshold to front door.		3 Sandymount, Cobh	
01919	Terraced gable-fronted single-bay three-storey house, built c. 1850.		4 Sandymount, Cobh	
01920	End-of-terrace gable-fronted sin- gle-bay three-storey house, built c. 1850.		5 Sandymount, Cobh	
01921	Corner-sited end-of-terrace gable-fronted single-bay three-storey house, built c. 1850.		1 West View, Cobh	
01922	Terraced gable-fronted single-bay three-storey house, built c. 1850.		2 West View, Cobh	
01923	Terraced gable-fronted single-bay three-storey house, built c. 1850.		3 West View, Cobh	
01924	Terraced gable-fronted single-bay three-storey house, built c. 1850.		4 West View, Cobh	
01925	Terraced gable-fronted single-bay three-storey house, built c. 1850.		5 West View, Cobh	
01926	Terraced gable-fronted single-bay three-storey house, built c. 1850.		6 West View, Cobh	

Table 2.1.1 Record of Protected Structures			
RPS No	Name of Structure	Townland	Location
01927	Terraced gable-fronted single-bay three-storey house, built c. 1850.		7 West View, Cobh
01928	Terraced gable-fronted single-bay three-storey house, built c. 1850.		8 West View, Cobh
01929	Terraced gable-fronted single-bay three-storey house, built c. 1850.		9 West View, Cobh
01930	Terraced gable-fronted single-bay three-storey house, built c. 1850, as a group of twenty-three with the adjoining houses to the north and south. Pitched artificial slate roof having rendered chimneystacks and carved timber bargeboards. Rendered walls. Square-headed openings with projecting bay window to first floor, having replacement uPVC fittings. Limestone threshold to front door.		10 West View Cobh
01931	Terraced gable-fronted single-bay three-storey house, built c. 1850.		11 West View, Cobh
01932	Terraced gable-fronted single-bay three-storey house, built c. 1850.		12 West View, Cobh
01933	Terraced gable-fronted single-bay three-storey house, built c. 1850.		13 West View, Cobh
01934	Terraced gable-fronted single-bay three-storey house, built c. 1850.		14 West View, Cobh
01935	Terraced gable-fronted single-bay three-storey house, built c. 1850.		15 West View, Cobh
01936	Terraced gable-fronted single-bay three-storey house, built c. 1850.		16 West View, Cobh
01937	Terraced gable-fronted single-bay three-storey house, built c. 1850.		17 West View, Cobh
01938	Terraced gable-fronted single-bay three-storey house, built c. 1850.		18 West View, Cobh
01939	Terraced gable-fronted single-bay three-storey house, built c. 1850.		19 West View, Cobh
01940	Terraced gable-fronted single-bay three-storey house, built c. 1850.		20 West View, Cobh
01941	Terraced gable-fronted single-bay three-storey house, built c. 1850.		21 West View, Cobh
01942	Terraced gable-fronted single-bay three-storey house, built c. 1850.		22 West View, Cobh
01943	Terraced gable-fronted single-bay three-storey house, built c. 1850.		23 West View, Cobh

	Table 2.1.1 Record of Protected Structures			
RPS No	Name of Structure	Townland	Location	
01944	Sirius Centre.  Detached nine-bay single-storey over basement former yacht club, built 1854, approached by limestone steps.		Westbourne Place, Cobh	
01945	Naval Service Pier. Ashlar limestone pier, built c. 1850, with cast-iron piers and railings and ashlar limestone steps. Limestone mooring bollard to site.		Westbourne Place, Cobh	
01946	The Promenade Pair of cast-iron park structures, c.1885, with limestone plinth.		Westbourne Place, Cobh	
01947	The Promenade. Pair of cast-iron cannon, c. 1900.		Westbourne Place, Cobh	
01948	Cast-iron railings, c. 1870, comprising of barley sugar piers and cast-iron railings with limestone copings set on rubble stone walls.		Westbourne Place, Cobh	
01949	Post Office. Detached seven-bay single-storey building over basement post office built 1870. Rendered walls to north elevation. Limestone piers with castiron railings and gates to site.		Casement Square, Cobh	
01950	Cast-iron post box, c. 1880, with VR insignia.		Casement Square, Cobh	
01951	Projecting T-plan pier with flanking slip ways to combers, built c. 1850. Cast-iron mooring bollard to site.		West Beach, Cobh	
01952	Cove Cabs.  Detached nine-bay single-storey kiosk, built c. 1910.		West Beach, Cobh	
01953	Permanent TSB.  Detached gable-fronted three-bay single-storey former offices, built c.1890.		West Beach, Cobh	
01954	Young Mens Society. Gable-fronted four-bay two-storey hall, built c. 1890.		West Beach, Cobh	
01955	Floral Impressions. Gable-fronted four-bay two-storey building, built c. 1890.		West Beach, Cobh	
01956	Harbour, built c. 1850, compris- ing of stone paved slipways and comber. Limestone mooring bollard to site.		East Beach, Cobh	

Table 2.1.1 Record of Protected Structures			
RPS No	Name of Structure	Townland	Location
01957	Urban District Council. Detached five-bay single-storey office, built c. 1860.		East Beach, Cobh
01958	Lynch's Quay. Cast-iron piers with cast-iron railings and gates, built c. 1860.		Lynch's Quay, Cobh
01959	Pair of cast-iron mooring bollards, c.1860.		Lynch's Quay, Cobh
01960	Customs and Mercantile Marine Office. Detached three-bay two-storey custom house with integral carriage arch, built c. 1900.		Lynch's Quay, Cobh
01961	Free-standing chimneystack, built c.1910, comprising of square-profile base with octagonal shaft.		Lynch's Quay, Cobh
01962	Little India. End-of-terrace two-bay three-sto- rey house with dormer attic, built c. 1860.		Lynch's Quay, Cobh
01963	Detached five-bay two-storey convent, built c. 1910.		Cathedral Place, Cobh
01964	Parish Centre. Detached gable-fronted three-bay single-storey hall, built 1912.		Cathedral Place, Cobh
01965	Hingston Almshouse. Terraced two-bay two-storey house with steep gablet, built 1861. Rendered boundary walls to site.		15 Roche's Terrace, Cobh
01966	Merville. Detached three-bay two-storey house, built c. 1850. Rendered piers and boundary walls to site.		Cobh
01967	Manor House. Detached five-bay two-storey house, built c. 1840, and extended c. 1885.		Cobh
01968	Sea View. Detached three-bay two-storey house over basement, built c. 1880.		Cobh
01969	Springfield. Detached three-bay two-storey house with dormer attic and projecting bay windows to ground floor, built c.1885.		Beechmount Park, Cobh

	Table 2.1.1 Record of Protected Structures			
RPS No	Name of Structure	Townland	Location	
01970	Benedictine Convent. Detached seven-bay four-storey former admiralty house, built 1886.		Beechmount Park, Cobh	
01971	Detached three-bay single-storey gate lodge, built c. 1885. Carved limestone gate piers having wheel guards, cast-iron gates and rubble stone boundary walls.		Beechmount Park, Cobh	
01972	Sandymount.  Detached three-bay two-storey house over basement, built c. 1820.  Limestone steps and plinths with wrought-iron piers and cast-iron railings to site. Detached three-bay two-storey outbuilding to site, now in ruins, with roughly dressed limestone walls having red brick quoins and dressings to openings.		Cobh	
01973	St. Colmans Cathedral.  Detached cruciform-plan multiple-bay cathedral, commenced c. 1870.  Snecked rusticated granite boundary walls having ashlar limestone copings, carved limestone piers, wroughtiron railings, gates and lamp standards.  Inset niches with stations of the cross to site.		Cathedral Place, Cobh	
01974	Wall-mounted cast-iron post box, c. 1880, with VR insignia and crown motif.		Cathedral Place, Cobh	
01975	Hill House. Detached four-bay two-storey house, built c. 1850. Red brick boundary walls having rendered piers, castiron railings and wrought-iron arch over gate.		Cathedral Place, Cobh	
01976	Adoration Chapel. Detached gable-fronted two-bay single-storey chapel, built c. 1920. Ashlar granite boundary walls with ashlar limestone copings and wrought-iron railings to site.		Cathedral Place, Cobh	
01977	Terraced two-bay four-storey house, built c. 1855.		11 Casement Square, Cobh	

Table 2.1.1 Record of Protected Structures			
RPS No	Name of Structure	Townland	Location
01978	Ryan. Terraced two-bay four-storey house, built c. 1855. Timber shopfront to ground floor.		12 Casement Square, Cobh
01979	The Lusitania. Terraced two-bay four-storey house, built c. 1855. Timber shopfront to ground floor.		13 Casement Square.Cobh
01980	The Mauritania. Corner-sited three-bay four-storey house with curved corner to the south-west, built c. 1855. Timber shopfront to ground floor.		14 Casement Square, Cobh
01981	M. English. End-of-terrace two-bay four-storey house, built c. 1855. Carved timber shopfront.		15 Casement Square, Cobh
01982	M. English. Corner-sited end-of-terrace three-bay three-storey house with dormer attic, built c. 1860.		Pearse Square, Cobh
01983	Rob Roy. Terraced three-bay three-storey house with dormer attic, built c. 1860.		2 Pearse Square, Cobh
01984	Rob Roy. Terraced three-bay three-storey house with dormer attic, built c. 1860.		3 Pearse Square, Cobh
01985	D.P. O'Mahony. Terraced three-bay three-storey house with dormer attic, built c. 1860.		4 Pearse Square, Cobh
01986	Terraced three-bay three-storey house with dormer attic and integral laneway, built c. 1860.		5 Pearse Square, Cobh
01987	W. Barry & Sons. Terraced two-bay three-storey house with dormer attic, built c. 1860.		6 Pearse Square, Cobh
01988	The Lusitania Memorial.  Memorial comprising circular-plan stepped limestone plinth with seating to north side.		Casement Square, Cobh
01989	Victoria Murphy. Terraced two-bay three-storey house with dormer attic, built c. 1860.		Pearse Square, Cobh

Table 2.1.1 Record of Protected Structures			
RPS No	Name of Structure	Townland	Location
01990	B.M.C.Newsagent. Terraced four-bay three-storey house with dormer attic, built c. 1860.		2 West Beach, Cobh
01991	AIB. Terraced three-bay three-storey house with dormer attic, built c. 1860.		4 West Beach, Cobh
01992	Maddens Entertainment. Pair of semi-detached two-bay three storeyhouses with dormer attics and pediment, dated 1900. Limestone shopfront.		7 West Beach, Cobh
01993	Atlantic Inn. Terraced three-bay three-storey house with dormer attic, built c. 1860. Timber shopfront to ground floor.		West Beach, Cobh
01994	Discount World. Terraced three-bay three-storey house with dormer attic, built c. 1860. Timber shopfront.		West Beach, Cobh
01995	Porterbellies. Terraced three-bay three-storey house, built c. 1860.		11 West Beach, Cobh
01996	Dave's £1 shop. Terraced two-bay three-storey house with dormer attic, built c. 1860. Timber shopfront.		12 West Beach, Cobh
01997	The Moderne Cobh. Terraced two-bay three-storey house with dormer attic, built c. 1860. Timber shopfront to ground floor.		13 West Beach, Cobh
01998	The River Room. Pair of semi-detached two-bay three storey houses with dormer attic, built c. 1900. Timber shopfronts to ground floor.		14 -15 West Beach, Cobh
01999	Cast-iron post box, c. 1940, with P&T emblem.		West Beach, Cobh
02000	Supervalu. Terraced five-bay three-storey house with dormer attic and former integral carriage-arch, built c. 1860. Timber shopfront.		16 West Beach, Cobh
02001	Terraced three-bay three-storey house, built c. 1860.		17 West Beach, Cobh

Table 2.1.1 Record of Protected Structures			
RPS No	Name of Structure	Townland	Location
02002	T. Wilson. Terraced single-bay four-storey house built c. 1820.Timber shopfront to ground floor.		18 West Beach, Cobh
02003	Cobh Dry Cleaners. Terraced three-bay three-storey house with dormer attic, built c. 1860. Timber shopfront.		19 West Beach, Cobh
02004	Fanatics. Terraced three-bay three-storey house with dormer attic, built c. 1860. Timber shopfront to ground floor.		20 West Beach, Cobh
02005	Jim's Palace. Terraced three-bay three-storey house with dormer attic, built c. 1860. Timber shopfront to ground floor.		21 West Beach, Cobh
02006	The Gift Centre. End-of-terrace four-bay three-sto- rey house, built c. 1860. Timber shopfronts to ground floor.		23-24 West Beach, Cobh
02007	The Keen House. End-of-terrace four-bay three-storey house, built c. 1860. Shopfront comprising of ashlar limestone stall risers with fluted pilasters having moulded consoles, cornice and fascia with gilt lettering above. Fixed windows and timber panelled door with mosaic threshold to shopfront.		25 West Beach, Cobh
02008	Connie Doolan's. End-of-terrace two-bay three-sto- rey house with curved corner to the south-east and integral carriage arch, built c. 1860.		26 West Beach, Cobh
02009	An Poca Fada. End-of-terrace three-bay three- storey house with dormer attic, built c. 1860.		1 East Beach, Cobh
02010	English. Terraced four-bay three-storey house with dormer attic, built c. 1860.		2 East Beach, Cobh
02011	Phelans Pharmacy. Terraced three-bay four-storey house, built c. 1860.		3 East Beach, Cobh

Table 2.1.1 Record of Protected Structures			
RPS No	Name of Structure	Townland	Location
02012	The Seaview. Terraced three-bay four-storey house, built c. 1860. Shopfront to ground floor.		4 East Beach, Cobh
02013	International Sailing. Terraced two-bay three-storey house with dormer attic, built c. 1860.		5 East Beach Cobh
02014	Bistro. Terraced two-bay three-storey house with dormer attic, built c. 1860.		6 East Beach Cobh
02015	Terraced four-bay four-storey house, built c. 1860. Shopfront to ground floor.		7 East Beach Cobh
02016	O'Connell's Pet Shop. Terraced three-bay three-storey house with dormer attic, built c. 1860. Timber shopfront.		9 East Beach Cobh
02017	D. Broderick. Terraced four-bay three-storey house with dormer attic, built c. 1860. Timber shopfront.		13 East Beach Cobh
02018	K. Ryng. Terraced two-bay three-storey house with pair of gablets, built c. 1860.		East Beach Cobh
02019	K. Ryng. Terraced two-bay three-storey house with pair of gablets, built c. 1860.		East Beach Cobh
02020	K. Ryng. Corner-sited end-of-terrace three- bay two-storey building, built c. 1860.		East Beach Cobh
02021	Wall-mounted cast-iron post box, c.1880, with VR insignia and crown motif.		East Beach Cobh
02022	Terraced three-bay two-storey house over basement, built c. 1820.		3 Cuchulainn Place Rahilly Street Cobh
02023	Terraced three-bay two-storey house over basement, built c. 1820. Cast iron railings and gate to site.		2 Cuchulainn Place, Rahilly Street Cobh

Table 2.1.1 Record of Protected Structures			
RPS No	Name of Structure	Townland	Location
02024	End-of-terrace three-bay two-sto- rey house over basement, built c. 1820. Cast-iron railings and gate to site.		1 Cuchulainn Place Rahilly Street Cobh
02025	Remains of limestone kerb stones, c. 1840.		Rahilly Street Cobh
02026	Video Post. Corner-sited end-of-terrace four- bay three-storey house with dormer attic, built c. 1850.	Pearse Square.	Pearse Square Cobh
02027	Rubble stone plinths with limestone copings and cast-iron railings, c. 1850.		Harbour Hill Cobh
02028	Terraced two-bay two-storey house over basement and with dormer attic, built c. 1820. Rendered plinth with wrought-iron railings surrounding basement area. Limestone steps leading to front door.		2 Harbour Hill, Cobh
02029	Terraced two-bay two-storey house over basement and with dormer attic, built c. 1820. Rendered plinth with wrought-iron railings surrounding basement area. Limestone steps leading to front door.		3 Harbour Hill Cobh
02030	Terraced two-bay three-storey house over basement and with dormer attic, built c. 1820. Cast-iron railings set on limestone plinth surrounding basement area. Limestone steps leading to entrance door.		4 Harbour Hill Cobh
02031	Terraced two-bay three-storey house over basement and with dormer attic, built c. 1820. Cast-iron railings set on limestone plinth surrounding basement area. Limestone steps leading to entrance door.		6 Harbour Hill Cobh
02032	Buckley. Terraced three-bay four-storey house with dormer attic, built c.1820.		7 Harbour Hill Cobh
02033	Teach na gCrua Earri. Terraced two-bay three-storey house with dormer attic, built c. 1860.		2 Harbour Row Cobh

Table 2.1.1 Record of Protected Structures			
RPS No	Name of Structure	Townland	Location
02034	Daunt Bar. Terraced two-bay three-storey house with dormer attic, built c. 1860. Moulded render shopfront.		3 Harbour Row Cobh
02035	The Hairdressers. End-of-terrace two-bay three-sto-rey house with dormer attic, built c. 1860. Shopfront comprising fixed tripartite window and pair of timber panelled doors with decorative consoles, fascia and cornice above.		Harbour Row Cobh
02036	Terraced three-bay three-storey house, built c. 1860.		Harbour Row Cobh
02037	Charter House. Terrace three-bay three-storey house with dormer attic, built c. 1860.		34 Harbour Row Cobh
02038	Terraced two-bay two-storey house over basement and with dormer attic, built c. 1820. Cast-iron railings to site.		4 Merview, Cobh
02039	Terraced two-bay two-storey house over basement and with dormer attic, built c. 1820. Cast-iron railings to site.		3 Merview, Cobh
02040	Terraced two-bay two-storey house over basement and with dormer attic, built c. 1820. Cast-iron railings to site.		2 Merview, Cobh
02041	End-of-terrace four-bay two-storey house over basement and with dormer attic, built c. 1820. Castiron railings to site.		1 Merview, Cobh
02042	Wall-mounted cast-iron post box, c.1880, with VR insignia and crown motif.		Bellview Terrace, Cobh
02043	Detached three-bay single-storey house, built c. 1900.		East Hill, Cobh
02044	Fort Lisle. Semi-detached multiple-bay two storey house, built c. 1840.		East Hill, Cobh
02045	Fort Lisle. Semi-detached multiple-bay two storey house, built c. 1840.		East Hill, Cobh

Table 2.1.1 Record of Protected Structures			
RPS No	Name of Structure	Townland	Location
02046	Detached three-bay single-storey former gate lodge with dormer attic, built c. 1840. Carved limestone gate piers with cast-iron railings to site.		Carrignafoy, Cobh
02047	Wall-mounted cast-iron box post, c. 1880, with VR monogram and crown motif.		East Hill, Cobh
02048	Semi-detached three-bay two-sto- rey house, built c. 1890.		Summerhill East Hill, Cobh
02049	Semi-detached three-bay two-sto- rey house, built c. 1890.		Summerhill East Hill, Cobh
02050	East Hill House. Detached three-bay two-storey house with projecting bays windows, built c. 1840.		East Hill, Cobh
02051	Detached four-bay two-storey house, built c. 1840.		Bellmount, Cobh
02052	Wall-mounted cast-iron post box, c. 1950, with P & T emblem.		Mount Eaton, Cobh
02053	Detached three-bay single-storey house, built c. 1860.		Mount Eaton, Cobh
02054	Detached asymmetrical three-bay two-storey house with dormer attic, built c. 1890.		Mount Alto, Cobh
02055	Detached multiple-bay two-sto- rey house, comprising three-bay two-bay block with projecting bay windows to gable, built c. 1885.		Wilmount Ave., Cobh
02056	Detached three-bay two-storey house, built c. 1870.		Wilmount Ave., Cobh
02057	Merton Lodge. Detached three-bay single-storey with dormer attic and projecting bays to gables former gate lodge, built c. 1820. Cast-iron railings and rubble stone boundary wall to site.		Cobh
02058	Detached six-bay two- and threestorey house, comprising three-bay three-storey house, c. 1820.		Mount Eaton, Cobh
02059	Detached three-bay two-storey house with dormer attic, built c. 1875.		French's Walk, Cobh

Table 2.1.1 Record of Protected Structures			
RPS No	Name of Structure	Townland	Location
02060	Cove Fort. Remains of roughly star-shaped fort, built 1743-9, with roughly dressed stone walls.		Cobh
02061	The Retreat. Detached asymmetrical multiplebay two - and three-storey house, built c.1820.		Cobh
02062	Clifton Cottage. Detached three-bay two-storey house, built c. 1820.		Cobh
02063	Detached multiple-bay two-storey house, built c. 1820, with block, c. 1910 attached to east.		Merton, Cobh
02064	Merton Four-bay two-storey outbuilding, built c. 1820, with gabled-fronted outbuilding, c. 1910, attached to the south.		Merton, Cobh
02065	Belmount Military Depot. Former military barracks, commenced c. 1800, with various later additions to site. Rubble stone boundary walls to site, with war department stone to north wall.		Cobh
02066	Harbour Commissioners.  Detached multiple-bay two-storey office, built c. 1960. Sloped roof.		Cobh
02067	Limestone Kerbs.		Ardan Chnuic Mhic Dhonnchadha Fermoy
02068	Weir and Limestone Quay Wall. River Blackwater		Fermoy
02069	Mountford Detached Single-Storey House.		Cork Rd., Fermoy
02070	Innisfallen Semi-Detached Two-Storey House.		Cork Rd., Fermoy
02071	Ravenswood Semi-Detached Two-Storey House.		Cork Rd., Fermoy
02072	Ravenswood Former Gate Lodge.		Cork Rd., Fermoy
02073	1 Briscoe Terrace.		1 Briscoe Terrace, McCurtain Street, Fermoy
02074	Terraced Two-Storey House.		2 Briscoe Place, Fermoy
02075	3 Briscoe Terrace.		McCurtain Street, Fermoy

Table 2.1.1 Record of Protected Structures			
RPS No	Name of Structure	Townland	Location
02076	4 Briscoe Terrace.		McCurtain Street, Fermoy
02077	Farnham.		5 Briscoe Place, Fermoy
02078	Grand Hotel.		Grubb's Quay, Fermoy
02079	Gaelscoil de h-íde.		McCurtain Street, Fermoy
02080	Detached Two-Storey House.		Grubb's Quay, Coolmore, Fermoy
02081	Fermoy Business Services.		56 McCurtain Street, Fermoy
02082	Fermoy Community Resource Centre.		McCurtain Street, Fermoy
02083	2 no. Limestone Plaques.		Clarke Street, McCurtain Street, Fermoy
02084	McHugh.		McCurtain Street, Fermoy
02085	The Barber Shop.		32 McCurtain Street, Fermoy
02086	Abbey House Jim Mc Carthy Auctioneers.		Abbey Street, Fermoy
02087	The Avondhu.		24 McCurtain Street, Abbey Street, Fermoy
02088	Grand Hotel.		Grubb's Quay, Fermoy
02089	O'Reilly's Pharmacy.		No 17 Pearse Square, Fermoy
02090	Collins, O'Meara, Auctioneers.		No 18 Pearse Square, Fermoy
02091	Mason's shop, House		40 McCurtain Street, Fermoy
02092	Cast Iron Post Box.		McCurtain Street, Fermoy
02093	Spillane - Corner House.		Pearse Square/O'Neill Crowley Quay, Fermoy
02094	The Book Shop/the Sanctuary Beauty Saloon		No 2 Pearse Square, Fermoy
02095	Joe Murphy.		No 3/4 Pearse Square, Fermoy
02096	Joe Murphy.		No 3/4 Pearse Square, Fermoy
02097	Boyle Sports Bookmakers.		Pearse Square, Fermoy
02098	AIB.		Pearse Square, Fermoy
02099	AIB - Corner Building.		Pearse Square/ Patrick Street, Fermoy



Table 2.1.1 Record of Protected Structures			
RPS No	Name of Structure	Townland	Location
02100	Lombard Bar & Lounge.		O'Neill Crowley Quay, Fermoy
02101	Lombard / The Corkman.		O'Neill Crowley Quay, Fermoy
02102	Fermoy Garda Station.		O'Neill Crowley Quay, Fermoy
02103	Carlton House.		9 O'Neill Crowley Quay, Fermoy
02104	Former Warehouse. Denis O' Mahony.		O'Neill Crowley Quay, Fermoy
02105	Gift Closet.		3 Patrick Street, Fermoy
02106	Fermoy Photo Centre.		5 Patrick Street, Fermoy
02107	King Wine Merchants.		7 Patrick Street, Fermoy
02108	13 Patrick Street.		13 Patrick Street, Fermoy
02109	Walsh's Pharmacy.		15 Patrick's Street, Fermoy
02110	M. McSweeney.		17 Patrick Street, Fermoy
02111	J Bermingham.		No 9/11 Patrick Street, Fermoy
02112	Keoghs.		37 Patrick Street, Fermoy
02113	O2 Store.		39 Patrick Street, Fermoy
02114	Baker Shoes.		41 Patrick Street, Fermoy
02115	Shaws (Homeware).		43 Patrick Street, Fermoy
02116	45 Patrick Street		45 Patrick Street, Fermoy
02117	Fermoy Post Office.		47 Patrick Street, Fermoy
02118	The Session Bar.		59-61 Patrick Street, Fermoy
02119	Karens Beauty Saloon / Blackwater Physiotherapy & Sports Clinic.		63 Patrick Street, Fermoy
02120	Maura's Hair Saloon.		65 Patrick Street, Fermoy
02121	Kane.		71 Patrick Street, Fermoy
02122	4 Mill Road.		Fermoy
02123	3 Mill Road.		Fermoy
02124	2 Mill Road.		Fermoy
02125	1 Mill Road.		Fermoy
02126	Stone Retaining Wall.		Cork Hill, Fermoy
02127	6 O'Connell Place.		Fermoy

Table 2.1.1 Record of Protected Structures			
RPS No	Name of Structure	Townland	Location
02128	5 O'Connell Place.		Fermoy
02129	4 O'Connell Place.		Fermoy
02130	3 O'Connell Place.		Fermoy
02131	CYMS Hall, Parish Centre.		McCurtain Street, Fermoy
02132	2 O'Connell Place.		Fermoy
02133	1 O'Connell Place – part demolished		Fermoy
02134	Bishop Murphy Memorial Catholic School.		McCurtain Street, Fermoy
02135	Accord - Former Gate Lodge.		Connolly Street, Fermoy
02136	Corner Building.		39 McCurtain Street/Clarke Street, Fermoy
02137	N. O'Donnell.		McCurtain Street, Fermoy
02138	13 McCurtain Street.		Fermoy
02139	Thai Lanna.		McCurtain Street, Fermoy
02140	Fitzgerald Bros. Butchers .		15 Pearse Square. Newmarket Street, Fermoy
02141	Supermacs.		Pearse Square, Fermoy
02142	Mobile Phone Shop / Tattoo Artist / Batavia Furniture.		Pearse Square, Fermoy
02143	Kerin's Bar.		11 Pearse Square, Fermoy
02144	Budget Travel Shop.		Pearse Square, Fermoy
02145	House, Retail - Frankies Shoe Repair /Barkys Suit Hire.		New Market Street, Fermoy
02146	Clock.		Connolly Street, Fermoy
02147	Corner Three-Storey House.		Patrick Street, Fermoy
02148	Barber Jewellers.		6 Patrick Street, Fermoy
02149	M. Bermingham Chemist.		8 Patrick Street, Fermoy
02150	Munster House.		10 Patrick Street, Fermoy
02151	Hickeys.		14/16, Patrick Street, Fermoy
02152	Mellerick.		18-20 Patrick Street, Fermoy
02153	Auctioneers  – Classic Mortgages. Terraced House.		New Market Street, Fermoy
02154			
	Co-op Superstores.		24 Patrick Street, Fermoy



	Table 2.1.1 Record of Protected Structures			
RPS No	Name of Structure	Townland	Location	
02156	James V. Walsh & Sons Solicitors. Three-Storey House.		Patrick Street, Fermoy	
02157	Royal China Chinese Restaurant.		42 Patrick Street, Fermoy	
02158	Barnes, Jewellers.		44 Patrick Street, Fermoy	
02159	O'Crualaoi, Butchers.		46/48 Patrick Street, Fermoy	
02160	Terraced Three-Storey House.		No 56 Patrick Street, Fermoy	
02161	Hennessy Cycles. Attached Three-Storey House.		No 58 Patrick Street, Fermoy	
02162	1 O'Rahilly Row.		1 O'Rahilly Row Fermoy	
02163	2 O'Rahilly Row.		2 O'Rahilly Row Fermoy	
02164	3 O'Rahilly Row.		3 O'Rahilly Row Fermoy	
02165	5 O'Rahilly Row.		5 O'Rahilly Row Fermoy	
02166	9 O'Rahilly Row.		9 O'Rahilly Row Fermoy	
02167	11 O'Rahilly Row.		11 O'Rahilly Row Fermoy	
02168	Avondhu Motor Factors.		O'Rahilly Row, Fermoy	
02169	Attached Two-Storey Former Manse.		O'Rahilly Row, Fermoy	
02170	Monument.		O'Rahilly Row, Fermoy	
02171	Fermoy Court House.		O'Rahilly Row, Fermoy	
02172	Kneller Villas.		O'Rahilly Row, Fermoy	
02173	Kneller Villas.		O'Rahilly Row, Fermoy	
02174	Little Company of Mary.		St Colman's Hill, Fermoy	
02175	Saint Patrick's Roman Catholic Church. Freestanding cruciform-plan gable-fronted Roman Catholic church, built 1811, remodelled c. 1820, enlarged 1842, and remod- elled 1867.		Chapel Square, Fermoy	
02176	Saint Patrick's Roman Catholic Church. Freestanding cruciform-plan gable-fronted Roman Catholic church, built 1811, remodelled c. 1820, enlarged 1842, and remod- elled 1867.		Chapel Square, Fermoy	
02177	21 Emmet Street.		21 Emmet Street Fermoy	
02178	Church House.		St Colman's Hill, Fermoy	

Table 2.1.1 Record of Protected Structures			
RPS No	Name of Structure	Townland	Location
02179	Saint Colman's College.		Emmet Street/ St Colman's Hill, Fermoy
02180	Saint Colman's College – School.		Emmet Street/ St Colman's Hill, Fermoy
02181	End-of-terrace, three-storey house.		Connolly Street, Fermoy
02182	Limestone Kerbing.		Connolly Street, Fermoy
02183	Loreto Convent. Convent Complex.		College Road, Fermoy
02184	Chapel. Loreto Convent.		College Road, Fermoy
02185	Loreto Convent - Former School Building.		College Road, Fermoy
02186	Loreto Convent - Former School Building.		College Road, Fermoy
02187	Youth Reach -Convent Chapel.		College Road, Fermoy
02188	Youth Reach - Convent, School.		College Road, Fermoy
02189	Youth Reach - Convent Chapel School.		College Road, Fermoy
02190	Youth Reach - Cast-Iron Fence.		College Road, Fermoy
02191	Loreto Convent – Oratory, Burial Ground.		College Road, Fermoy
02192	North Cork Adult Education Service. Former School.		College Road, Fermoy
02193	Chapel, Burial Ground		College Road, Fermoy
02194	Coláiste an Chraoibhín - Former School.		College Road, Fermoy
02195	St. Mary's Presentation Convent - Gate Lodge		College Road, Fermoy
02196	St. Mary's Presentation Convent.		College Road, Fermoy
02197	Limestone Retaining Wall.		Richmond Hill, Fermoy
02198	Presentation Convent, Outbuildings.		College Road, Fermoy
02199	Detached Two Storey House.		Richmond Hill, Fermoy
02200	T. Lysaght Plumber.		3 Cork Road, Fermoy
02201	Shot Hall.		Cork Road, Fermoy
02202	Former Presbytery.		Cork Road, Fermoy
02203	Terraced House.		6 Thomas Street, Fermoy
02204	Terraced House		4 Thomas Street, Fermoy



Table 2.1.1 Record of Protected Structures			
RPS No	Name of Structure	Townland	Location
02205	Terraced House		3 Thomas Street, Fermoy
02206	Limestone kerbing.		Colmcille street, Fermoy
02207	Fermoy Library.		Connolly Street, Fermoy
02208	Limestone Steps.		Connolly Street, Fermoy
02209	Charlie Mac's bar.		22 McCuratin Street, Fermoy
02210	Happy Chan Chinese Restaurant.		McCurtain Street, Fermoy
02211	Limestone Kerbs and Liscannor paving.		Sheares Street – Off Oliver Plun- kett Street, Fermoy
02212	Former Warehouse. Conway Engineering		Fitzgerald Place, Fermoy
02213	Limestone Boundary Walls.		Oliver Plunket Street, Fermoy
02214	Former Railway Goods Shed.		St Bernard's Place, Fermoy
02215	Funeral Home - Former Railway Station.		St Bernard's Place, Fermoy
02216	Limestone Wall.		St Bernard's Place, Fermoy
02217	Former Coal Shed.		Oliver Plunkett Hill, Fermoy
02218	Fermoy Soccer Club - Former Barracks Complex.		Bridget Street, Fermoy
02219	Ard Abhainn – Former Military Barracks.		Carrignagroghera, Fermoy
02220	3 no. Terraced Houses.		Carrignagroghera, Fermoy
02221	1 Forglen Terrace.		Church Hill, Fermoy
02222	2 Forglen Terrace.		Off Church Hill, Fermoy
02223	Detached Two-Storey House.		Church Hill, Fermoy
02224	The Old Rectory.		Church Hill, Fermoy
02225	Limestone Wall.		Oliver Plunkett Hill, Fermoy
02226	No 12, Casement Row.		Oliver Plunkett Hill, Fermoy
02227	Former Military Complex. Fermoy GAA Club.		Bachelor's Walk/Mess House Lane, Fermoy
02228	Limestone Kerbing		Bridget's Street, Fermoy
02229	Detached Four-Bay Two-Storey House.		Pike Road, Fermoy
02230	McGrath. Corner Public House.		Oliver Plunkett Hill, Fermoy
02231	Christ Church - Church of Ireland.		Church Place, Fermoy
02232	Former National School.		Oliver Plunkett Hill, Fermoy

Table 2.1.1 Record of Protected Structures			
RPS No	Name of Structure	Townland	Location
02233	Terraced House.		1 Church Place, Fermoy
02234	Terraced House.		2 Church Place, Fermoy
02235	Virginia House.		7 Church Place, Fermoy
02236	Terraced House.		4 Church Place, Fermoy
02237	Semi-detached two-storey house.		Allan's Walk - The Elms, Fermoy
02238	Semi-Detached Two-Storey House.		Allan's Walk, Fermoy
02239	Fermoy Presbyterian Church.		Allan's Walk, Green Hill, Fermoy
02240	Post box .		Emmet Street/Cork Road, Fermoy
02241	1 St James's Place.		1 St James's Place, Fermoy
02242	2 St James's Place.		2 St James's Place, Fermoy
02243	3 St James's Place.		3 St James's Place, Fermoy
02244	4 St James's Place.		4 St James's Place, Fermoy
02245	The Avondhu Bar.		Brian Boru Square, Fermoy
02246	Limestone Kerbing.		Church Hill, Fermoy
02247	Glenavon Entrance Gateway.		Rathealy Road, Fermoy
02248	Glenavon Detached House.		Rathealy Road, Fermoy
02249	Post Box.		Oliver Plunkett Street, Fermoy
02250	End of Terrace Two-Storey House. Rathealy Road - Mill View.		Fermoy
02251	Linden Former Gate Lodge		Rathealy Road, Fermoy
02252	Linden Detached Two-Storey House.		Rathealy Road, Fermoy
02253	Tudor Revival-Style House		Ambercromby Place, Fermoy
02254	Abbeyville House Tudor Revival-Style House		Ambercromby Place, Fermoy
02255	5 Thomas Street.		5 Thomas Street, Fermoy
02256	2 Thomas Street.		2 Thomas Street, Fermoy
02257	1 Thomas Street.		1 Thomas Street, Fermoy
02258	Terraced Three-Storey House		Frances Street, Fermoy
02259	River View Corner End-of-Terrace House.		Frances Street, Fermoy
02260	Attached Three-Storey House.		Frances Street, Fermoy

Table 2.1.1 Record of Protected Structures			
RPS No	Name of Structure	Townland	Location
02261	Terraced Two-Storey House.		Frances Street, Fermoy
02262	Fermoy House Boundary Walls & Gates.		Brian Boru Square, Fermoy
02263	Seven-Arch Limestone Road Bridge.		Fermoy Bridge, Fermoy
02264	Quinn Health Care - Former Water Mill.		Mill Road, Fermoy
02265	Limestone Monument.		Brian Boru Square, Fermoy
02266	Limestone Kerbing & Gutter Surrounds.		Chapel Hill, Fermoy
02267	Limestone Kerbing		Chapel Square, Fermoy
02268	Limestone Kerbs and Johnstownmarble.		Fitzgerald Place, Fermoy
02269	Limestone Kerbs and Johnstownmarble.		Fitzgerald Place, Fermoy
02270	Limestone Gutters, Wheelguard. Forge Lane (Store Street).		Fermoy
02271	House.		68/70 McCurtain Street, Fermoy
02272	Fast Food Outlet, Former Barracks - Humble Kebab & Pizza & Apartments.		4 O' Neill Crowley Quay, Fermoy
02273	Ark Veterinary Clinic. Office, Former Barracks.		O' Neill Crowley Quay, Fermoy
02274	Fermoy Books.		19 Patrick Street, Fermoy
02275	Campari Fashions.		Patrick Street, Fermoy
02276	Remains of Cobbles, Kerbing, etc.		Patrick Street, Fermoy
02277	Limestone Kerbing.		O' Rahilly Row/Patrick Street, Fermoy
02278	Limestone Paving and Kerbs.		Patrick Street/Richmond Hill, Fermoy
02279	Terraced House.		4 O' Rahilly Row/Patrick Street, Fermoy
02280	Office.		6 O' Rahilly Row/Patrick Street, Fermoy
02281	Office.		7 O' Rahilly Row/Patrick Street, Fermoy
02282	Terraced House.		8 O' Rahilly Row/Patrick Street, Fermoy
02283	Terraced House.		10 O' Rahilly Row/Patrick Street, Fermoy
02284	Terraced House.		12 O' Rahilly Row/Patrick Street, Fermoy



	Table 2.1.1 Record of Protected Structures			
RPS No	Name of Structure	Townland	Location	
02285	Cast Iron Post Box.		Pearse Square, Fermoy	
02286	Handball Alley's.		St. Colman's Hill, Fermoy	
02287	Paving.		St Colman's Hill/McCurtain Street, Fermoy	
02288	Barnane Walk, Riverside Wall -		West of Ashe Quay, Fermoy	
02289	Limestone Kerbs.		Thomas Street, Fermoy	
02290	Old Court House. The rere is circa 1600 while the front of 1706 has brick arches, slate hung first floor, narrow windows and small panes and three Dutch gables.		Kinsale	
02291	Patsys Corner. Three bay, three storey house of c. 1800 with original Georgian sash windows in shallow reveals and lime plaster walls. Two windows are curved which is exceptional. Simple shop front and inset door caser with timber fanlight.		Kinsale	
02292	Juno. Single bay three storey, early 19th century house, rendered and painted with wide segmen- tal headed windows and curved corners – very unusual. Simple shop – front.		Kinsale	
02293	Mother Hubbards. Two bay three storey house probably 18th century in date, rendered and painted, shallow reveals through late 19th century sashes, wide eaves and high pitched roof. Early 19th century bow fronted shop front.		Market Street, Kinsale	
02294	Large rubble stone warehouse three storey, eight bays with brick dressing to windows.		Church Street, Kinsale	
02295	Desmond Castle. Late 15th century town tower with house with fine carving on windows and door case.		Cork Street, Kinsale	
02296	Two bay three storey house early 19th century, with rendered and painted walls and wide eaves. Segmental headed windows with Georgian panes in sash windows.		No. 33 Cork Street, Kinsale	

	Table 2.1.1	Record of Protected Structures	
RPS No	Name of Structure	Townland	Location
02297	Three bay, two storey house early 19th century. Built of exceptionally fine quality brick, segmental headed window with original sashes and limestone Doric doorcase.		No. 34 Cork Street, Kinsale
02298	The Dutch House. Small two bay three storey house with asymmetrical fenestration, rendered and painted walls, Georgian panes in sash windows, late 18th century doorcase, curvilinear gable, possibly early 18th century.		Cork Street, Kinsale
02299	Small two storey two bay house rendered walls, high pitched roof, mid 18th century in date.		No. 37 Cork Street, Kinsale
02300	Two bay two storey house with rendered walls and high pitched roof, mid 18th century.		No. 38 Cork Street, Kinsale
02301	One of a pair of two unusual two bay two storey homes with rendered walls, inset, pedimented doorcase, shallow reveals to segmental headed windows, cornice and eaves.		No. 40 Cork Street, Kinsale
02302	One of a pair of two unusual two bay two storey homes.		No. 41 Cork Street, Kinsale
02303	Carmelite Church. Gothic revival façade of limestone ashlar with three pinnacles. Com- menced 1834, completed 1850.		Carmelite Avenue, Kinsale
02304	School. Classical mid 19th century school of two storeys with open bed pedi- ment on the breakfront.		Friar Street, Kinsale
02305	Catholic Church. Early 19th century classical revival church of limestone ashlar, with breakfront and three rounded windows over three doorcases.		Friar Street, Kinsale
02306	Clare Cottage. Three bay two storey house with battered rendered walls.		No. 3 Bandon Road, Kinsale
02307	Three bay two storey house with fine quality rubble stone with brick lintels, timber cornice, two dormers, heavy panelled door, mid 18th century.		Newmans Mall, Kinsale
02308	Five Bay two storey mid 18th century house of coursed rubble stone with brick lintels, Georgian panes, timber cornice and high pitched roof, mid 18th century.		Newmans Mall, Kinsale

	Table 2.1.1 Record of Protected Structures			
RPS No	Name of Structure	Townland	Location	
02309	Two massive arches and caves against cliff.		The Glen, Kinsale	
02310	Harveys Three bay three storey late 18th century house with a fine ionic doorcase and leaded fanlight also wide eaves.		The Glen, Kinsale	
02311	The White House. Three Bay, three storey pair with Harveys dating from the late 18th century with a fine ionic doorcase and leaded fanlight also with wide eaves.		The Glen, Kinsale	
02312	The Blue Haven. Originally Fish Market dated 1794 with a tall wall and curvilinear gable and plaque.		Pearse Street, Kinsale	
02313	Probably a rebuilding though with a very handsome Doric doorcase of circa 1810.		No. 5 Pearse Street, Kinsale	
02314	Three bay, three storey early 19th century house with tall windows on the first floor, channelled plaster on ground floor, rough cast above, wide eaves, Georgian glazing bars, limestone carriage arch.		No. 7 Pearse Street, Kinsale	
02315	Perryville. Late 19th century reconstruction of two houses, channelled rendering, half octagon bow, bizarre doorcase and iron veranda on first floor.		Pearse Street, Kinsale	
02316	A fanciful brick façade of 1905 with wide windows in centre flanked by paired windows, pediment and urn in centre.		Pearse Street, Kinsale	
02317	Maisies. A shallow bowed shop front dating from the early 10th century.		Pearse Street, Kinsale	
02318	Methodist Church. Late 19th century church of coursed rubble with pointed windows and porch.		Short Quay, Kinsale	
02319	Four bay, two storey house with rendered walls, shallow reveals to windows and cornice, mid 18th century.		Short Quay, Kinsale	
02320	Sovereigns. Large Six bay three storey house of brick now rendered and painted late 19th century sashes bracketed shop front.		Main Street, Kinsale	

Table 2.1.1 Record of Protected Structures			
RPS No	Name of Structure	Townland	Location
02321	Janey Mac. Fine late 18th century house with painted and rendered walls segmental windows Georgian panes in sashes, pedimented doorcase with light simple early 19th century shop front.		Main Street, Kinsale
02322	Four bay three storey late 18th century home with fine, original sash windows with Georgian glazing bars, shallow reveals and wide timber frames, heavy cornice, early 20th century bracketed shop front.		No. 45 Main Street, Kinsale
02323	Marian Guest house. Simple two bay, two storey house. Early 19th century shop front with small panes of glass and square headed doorcase.		Main Street, Kinsale
02324	St. Multose Rectory, Built 1832 with a pedimented doorcase and full height bow windows.		Rampart Lane, Kinsale
02325	Former St. Multose School. Coursed rubble walls and wide eaves.		Blind Gate Kinsale
02326	Two bay, three storey late 18th century house with battered walls, rendered and painted, pedimented doorcase and oriel window on first floor, original glazing bars in window.		No.14 Lower O'Connell Street, Kinsale
02327	Fine three bay, three storey early 19th century house of coursed rubble with brick dressings sash windows with Georgian glazing bars, Doric doorcase. Deep bow at rear.		Lower O'Connell St, Kinsale
02328	The Kinsale Yacht Club. A very fine 18th century house of five bays, originally two storeys with third added. And a three bay breakfront. Sash windows with Georgian glazing bars, round headed doorcase with block and start dressings.		Lower O'Connell Street, Kinsale
02329	Five bay, two storey house with rendered and painted walls, shallow reveals, sash windows with Georgian glazing bars, oriel window over the doorcase, cornice and high pitched roof probably mid 18th century. Simple late 19th century shop front.		Lower O'Connell Street, Kinsale

	Table 2.1.1 Record of Protected Structures			
RPS No	Name of Structure	Townland	Location	
02330	Two bay, three storey, early 19th century house with pedimented Doric doorcase slate hung on first and second floors.		No.1 Denis Quay, Kinsale	
02331	Three bay, three storey, early 19th century house with rendered, painted walls, wide, elliptical headed doorcase with sidelights.		No. 2 Denis Quay, Kinsale	
02332	Four bay two storey 19th century house with dormer windows, rendered and painted with Georgian panes in sash windows.		No. 4 Denis Quay, Kinsale	
02333	Three bay two storey house late 18th century with excellent slate over hanging, oriel window over the doorcase, Georgian panes in sash windows.		No. 2 St. Johns Hill, Kinsale	
02334	Municipal Offices. Gothic revival building of four bays and two storeys, coursed, rubble stone, tall, pointed windows with switch track glazing, turrets at either end.		St. Johns Hill, Kinsale	
02335	Dromderrig Circa 1820 house with u plan façade of three bays and two sto- reys, ionic tetrastyle porch, original Georgian sash windows, rendered and painted, wide eaves.		Compass Hill, Kinsale	
02336	A pair of circa 1800 houses of two bays and three storeys each, slate hung, square headed doorcases with fanlights.		Compass Hill, Kinsale	
02337	Kinsale Waterworks 1864. Brick house with plaque commemorating the achievement.		Kinsale	
02338	Small Obelisk commemorating World War I set between a terrace of houses, erected c.1922.		Worlds End, Kinsale	
02339	Murphy's Pharmacy and Gift Shop		North Square, Macroom	
02340	A. Golden's Shop & Bar.		South Square, Macroom	
02341	W. J. Twohig.		South Square, Macroom	
02342	AIB Bank.		Market Square, Macroom	
02343	Town Hall.		Market Square, Macroom	
02344	Row of 3 structures.		South Square, Macroom	
02345	Macroom Bookshop.		South Square, Macroom	
02346	Castleville House.		South Square, Macroom	

Table 2.1.1 Record of Protected Structures			
RPS No	Name of Structure	Townland	Location
02347	McCarthy's Antique Shop and adjacent shop.		Cork Street, Macroom
02348	Gates to Macroom Castle Demesne.		Market Square and Castle Street, Macroom
02349	Limestone Bollards at Castle Gate.		Market Square and Castle Street, Macroom
02350	Ruins of Macroom Castle.  Macroom Castle Demesne.  Freestanding castle, built c.1450, having been altered and extended until c.1900. Comprising five-bay two-storey gate house with central two-stage crow-step gabled breakfront tower to front (west) elevation, having three-stage tower to north-west corner, now ruinous.		Macroom
02351	Row of 3 small stone shops.		Castle Street, Macroom
02352	Limestone kerbs and cobblestones outside Twomey's.		South Square, Macroom
02353	Limestone Monument.		Market Square, Macroom
02354	Bank of Ireland.		North Square / Castle Street, Macroom
02355	McGregor's.		Castle Street, Macroom
02356	Crowley's.		Castle Street, Macroom
02357	Peadar O'Laoire Museum.		Castle Street, Macroom
02358	Church of Ireland Church and setting.		Castle Street, Macroom
02359	Rectory.		Castle Street, Macroom
02360	Stone Bridge.		Castle Street, Macroom
02361	Courthouse.	Masseytown.	Macroom
02362	Masseytown House.	Masseytown.	Macroom
02363	Sunnyside House.	Masseytown.	Macroom
02364	Riverview Terrace (3 structures).	Masseytown.	Riverview Terrace Macroom
02365	Garda Station.	Masseytown.	Macroom
02366	Mount Massey and its Parkland setting.	Masseytown.	Macroom
02367	Bealick Mill (Horgan's Mill).	Coolyhane.	Macroom
02368	Creedon's Mill.	Coolyhane.	Macroom
02369	Iron Foundary & Mill Race.	Coolyhane.	Macroom
02370	Ruined Mill Buildings & Mill Races.	Masseytown.	Macroom
02371	Mary Anne's Pub & Handball Alley.	Masseytown.	Macroom



Table 2.1.1 Record of Protected Structures			
RPS No	Name of Structure	Townland	Location
02372	Memorial Plaque.		Killarney Road, Macroom
02373	Grotto		Killarney Road, Macroom
02374	Catholic Church.		Chapel Street, Macroom
02375	Convent of Mercy.		Chapel Street, Macroom
02376	Stone Plaque.		Cork Street, Macroom
02377	The Gezebo. Macroom Castle Demesne.	Lackaduff	Macroom
02378	Timothy Lucey and Solicitors.		North Square, Macroom
02379	Castle Garage entrance gates.		Castle Street, Macroom
02380	Shop and House.		New Street, Macroom
02381	Post Office box.	Masseytown.	Macroom
02382	Sandy Hill House.	Gurteenroe.	Macroom
02383	Red Pump.	Masseytown.	Macroom
02384	Mount Hedges.	Lackaduff.	Macroom
02385	Duggan's Lane.		Macroom
02386	Murphy's Pub Laneway.		Macroom
02387	Donovan's Lane.		Macroom
02388	Temperance Lane.		Macroom
02389	Holland's Lane.		Macroom
02390	William's Lane 'Arch under Gearagh Bar'		Macroom
02391	Bridewell Lane.		Macroom
02392	The Dogs' Heads.		Spa Walk, Mallow
02393	The Olde Fiddle.		Spa Square, Mallow
02394	Colman Dalton & Company Clock Tower.		Spa Square, Mallow
02395	Cork County Energy Agency Office, Well and Stone Bridge.		Spa Walk, Mallow
02396	Mallow Castle Roofless rectangular-plan three-storey fortified house, built c. 1550, with four-storey polygo- nal-plan towers projecting from north-west and south-west corners of front elevation, and canted-plan towers to centre of front and rear walls.		Castlelands, Mallow
02397	Mallow Castle Garden complex.		Castlelands, Mallow



	Table 2.1.1 Record of Protected Structures			
RPS No	Name of Structure	Townland	Location	
02398	The Castle. Mallow Castle.		Castlelands, Mallow	
02399	Mallow Castle Entrance gates lodge etc		Castlelands, Mallow	
02400	Mallow Castle Outbuilding.		Castlelands, Mallow	
02401	Mallow Castle Complex of outbuildings.		Castlelands, Mallow	
02402	Foley's.		Bridge Street, Mallow	
02403	Murphy's.		Bridge Street, Mallow	
02404	Lane.		Bridge Street, Mallow	
02405	Building with shopfront (off Laneway - back of O'Keefes building).		Davis Street Mallow	
02406	O'Keefes.		Davis Street Mallow	
02407	The Cut / Fitzpatrick, four bay two storey including archway.		Davis Street Mallow	
02408	Perfect Space / Ideas		Davis Street Mallow	
02409	World of Wonder.		Davis Street Mallow	
02410	Mallow Town Council.		Davis Street Mallow	
02411	T. J. Lyons		No 118 Davis Street Mallow	
02412	David J. O'Meara & Boundary Wall.		Davis Street/Saint James' Avenue Mallow	
02414	Mallow Credit Union.		Davis Street Mallow	
02415	Saint Mary's Church.		Davis Street Mallow	
02416	West End Casuals Lily & Cara Fashion Boutique, Mallow Beauty Rooms, Flair Hair Fashions, Bride 2 B, Clibbora O'Flynns & Co. accountants, Dr. Acupture, Well Being & Chinese Herbs.		Bank Place / No.139 Davis Street Mallow	
02417	Mallow Blinds / Town House Interiors.		Bank Place / No.140 Davis Street Mallow	
02418	Moda / The Old Curiosity.		Bank Place / No.143 Davis Street Mallow	
02419	Allied Irish Bank (AIB) including archway.		No 35 Davis Street Mallow	



Table 2.1.1 Record of Protected Structures			
RPS No	Name of Structure	Townland	Location
02420	John O' Connell & Co.		Davis Street Mallow
02421	Mallow Post Office.		Davis Street Mallow
02422	J. J. Joyce including archway.		Davis Street Mallow
02423	J.J. Fitzgerald Monument.		Davis Street/O'Brien Street Mallow
02424	Celtic Bookmaker & Gilbert De Meesler Herbalist.		Davis Street/Carmichael's Lane Mallow
02425	Book Store & Framing Centre. Terraced three-storey house.		No 70 Davis Street Mallow
02426	The Bay Leaf Restaurant & Bar.		No 71 Davis Street Mallow
02427	Vittoria. Detached two storey house.		Navigation Road Mallow
02428	Hawthorn. Detached two storey house.		Navigation Road Mallow
02429	Twigfield House. Detached house.		Navigation Road Mallow
02430	The Garland.		Navigation Road Mallow
02431	Annabella Bridge.		Navigation Road/ West End Mallow
02432	Annabella Cork County Council Offices. William O'Brien Buildings.	Annabella	Mallow
02433	Mallow Railway Station.	Annabella	Mallow
02434	Mallow Railway Station. Signal Box.	Annabella	Mallow
02435	Mallow Railway Station Former engine shed (nine bay).	Annabella	Mallow
02436	Mallow Railway Station. Freestanding Water Tank.	Annabella	Mallow
02437	Mallow Railway Station. Detached four-bay single-storey building.	Annabella	Mallow
02438	Mallow Railway Station Single-arch limestone railway bridge.	Annabella	Mallow
02439	Detached two-pile five-bay two-storey house.		Shortcastle Street Mallow
02440	Annabella House.		Shortcastle Street Mallow

Table 2.1.1 Record of Protected Structures			
RPS No	Name of Structure	Townland	Location
02441	Saint Mary's Sisters of Mercy Convent.		Fair Street Mallow
02442	Single-arch limestone railway bridge.	Kilknockan	Mallow
02443	Annabella Villas.		West End Mallow
02444	Annabella Villas.		West End Mallow
02445	Four-bay two-storey outbuilding.		West End Mallow
02446	Detached three-bay two-storey former manse.		West End Mallow
02447	Maureen's Pub.		William O'Brien Street Mallow
02448	Wall of former Market Place. Pizza Hut / Sasha.		William O'Brien Street Mallow
02449	Mallow Court House.		William O'Brien Street Mallow
02450	Saint Patrick's National School.		Fair Street Mallow
02451	Patrician Academy.		Friar Street Mallow
02452	Saint James' Church, Church of Ireland & Grave Yard.		Saint James' Avenue Mallow
02453	Citizen's Information.		Bank Place/ No 28 Davis Street Mallow
02454	Saint Joseph's Parish Centre.		Bank Place/ No 27 Davis Street Mallow
02455	Marakibo / Cork North Enterprise.		Bank Place/ No 26 Davis Street Mallow
02456	Railings only Mollys & Walsh Pharmacy.		Bank Place/ No 23 Davis Street Mallow
02457	Terrace three storey house. Bank Place/Davis Street.		Mallow
02458	Sullivan Waters and Co.		Bank Place/ No 19 Davis Street Mallow
02459	No 1 Shortcastle Street including archway.		No 1 Shortcastle Street Mallow
02460	No 2 Shortcastle Street		No 2 Shortcastle Street Mallow
02461	No 3 Shortcastle Street		No 3 Shortcastle Street Mallow
02462	The Red House Family Practice.		Shortcastle Street, Mallow

	Table 2.1.1	Record of Protected Structures	
RPS No	Name of Structure	Townland	Location
02463	Mallow Property Management/ Castle Estate.		Shortcastle Street, Mallow
02464	Former National School.		Shortcastle Street, Mallow
02465	Dan Joe Fitzgerald Former Parish Hall.		Shortcastle Street, Mallow
02466	Mallow National School.		Shortcastle Street, Mallow
02467	No 12 West End.		No 12 West End, Mallow
02468	No 11 West End.		No 11 West End, Mallow
02469	No 10 West End.		No 10 West End, Mallow
02470	Health Service Executive (HSE).		No 9 West End, Mallow
02471	No 8 West End including Archway.		No 8 West End, Mallow
02472	No 7 West End including shared Archway.		No 7 West End, Mallow
02473	Dairygold including shared Archway.		No 6 West End, Mallow
02474	No 5 West End.		No 5 West End, Mallow
02475	Nagle McCarthy Solicitors.		West End, Mallow
02476	Four bay three storey house.		No 165 West End, Mallow
02477	Terraced three-bay three-storey house.		No 164 West End, Mallow
02478	Terraced three-bay three-storey house.		No 163 West End, Mallow
02479	Terraced three-bay three-storey house.		No 162 West End, Mallow
02480	Niamh Barrett Computers.		West End, Mallow
02481	Freestanding cast-iron pillar box.		Shortcastle Street/Davis Street, Mallow
02482	Mallow Travel & West Lyn Dental Practice.		No 151 Davis Street, Mallow
02483	Bank of Ireland.		Davis Street, Mallow
02484	Denis F. Nagle.		No 149 Davis Street, Mallow

Table 2.1.1 Record of Protected Structures			
RPS No	Name of Structure	Townland	Location
02485	Limestone Steps.		No 79 Davis Street, Mallow
02486	Old Courthouse & Famine Wall.		St. Josephs Road, Mallow
02487	Wall-mounted cast-iron post box on The Artist Beauty Saloon.		Davis Street/Spa Square, Mallow
02488	Crystal Computers, S & Beauty Clinic, Jenny Bake & Cake, Philips Bookshop & School Supplies and Vodafone – The Phone Centre.		Davis Street, Mallow
02489	J. Lenihan Chemist.		Davis Street, Mallow
02490	Wilton House	Quartertown Lower	Mallow
02491	Saint Mary's Church and Grave Yard (ruin)		Davis Street/Park Road, Mallow
02492	Detached four-bay two-storey house.	Ballydahin	Mallow
02493	Spring Cottage.	Ballydahin	Mallow
02494	Blackrock Viaduct. Freestanding eight-span railway viaduct.	Ballydahin	Mallow
02495	Bellevue House. Detached three-bay two-storey house.	Ballydahin	Mill Street Mallow
02496	Bellevue House. Walled garden.	Ballydahin	Mill Street, Mallow
02497	Bellevue House. Complex of outbuildings.	Ballydahin	Mill Street, Mallow
02498	Bellevue House. Entrance (walls, piers & railings).	Ballydahin	Mill Street, Mallow
02499	Church of the Resurrection of Our Lord.	Ballydahin	Mill Street, Mallow
02500	Mallow Bridge.	Ballydahin	Mallow
02501	Quay wall, cut limestone coping, incorporating single-arch bridge under road.	Bearforest Lower	Mallow
02502	Entrance Gates.	Bearforest Lower	Mallow
02503	Bearforest Country House. Lodge and entrance gates.	Bearforest Lower	Mallow
02504	Bearforest Country House. Detached three-bay two-storey house.	Bearforest Lower	Mallow



RPS NO         Name of Structure         Townland         Location           02505         Bearforest Country House. Complex of outbuildings.         Bearforest Lower         Mallow           02506         Bearforest Country House. Complex of outbuildings.         Bearforest Lower         Mallow           02507         Quarterrown House.         Quartertown Lower         Mallow           02508         Historic Mills Jameson Distillery.         Midleton           02509         Iron Foundry Buildings.         Kennedy Park, Midleton           02510         Redbrick Chimney.         Dickinson's Lane, Midleton           02511         Mill Building.         Drury's Lane, Midleton           02512         Midleton Rallway Station.         Midleton           02513         Southern Health Board Health Centru.         Midleton           02514         Our Lady of Lourdes Hospital.         Midleton           02515         St. John the Bapits National School (the former).         Midleton           02516         St. John the Bapits Church of Ireland & Grand Fert Fruits Frestranding Board of First Fruits Fruits Frestranding Board of First Fruits Fruits House, John School (the former).         Midleton           02516         Midleton College.         Debatched H-plan three-bay have and suit in Septice to the plan three-bay have gain from threestage tower with hexagonal-plan to third stage		Table 2.1.1 Record of Protected Structures			
Complex of outbuildings. Bearforest Lower Mailow  2506 Bearforest Country House. Poly8 onal-plan willed garden.  2507 Quartertown House.  Quartertown Lower Mallow  2508 Historic Mills Jameson Distillery. Midleton  2509 Iron Foundry Buildings. Kennedy Park, Midleton  2510 Redbrick Chimney. Dickinson's Lane, Midleton  2511 Mill Building. Drury's Lane, Midleton  2512 Midleton Railway Station. Midleton  2513 Southern Health Board Health  Centre.  2514 Our Lady of Lourdes Hospital. Midleton  2515 St. John the Baptist Autonal  School (the former).  2516 St. John the Baptist Church of treland & Graveyard. Freestanding Board of First Fruits Church of Ireland & Graveyard. Freestanding Board of First Fruits Church of Ireland church, built 1823, comprising three-bay nave and square-plan three-trage tower with hexagonal-plan to third stage having pinnacles and limestone spire.  2518 Midleton College. Detached H-plan three-bay two-storey over basement school, built 1966, remodelled 1829, having shallow breakfront and projecting end-bays to front (west) and rear (east) elevations.  25210 Community Building next door to Old Dispensary. Building. Youghal Road, Midleton  2520 Community Building next door to Old Dispensary.  25211 Town Hall (former). Main Street, Midleton  2522 Courthouse. Main Street, Midleton  2523 AlB Bank. Mo. 32 Main Street, Midleton  2524 No. 32 Main Street. Midleton  2525 Old Bank House No. 2008.	RPS No	Name of Structure	Townland	Location	
onal-plan walled garden.  Quartertown Lower  Mallow  Midleton  Discrimination  Midleton  Midleton  Readbrick Chimney.  Discrimination  Midleton  Drury's Lane, Midleton  Midleton  Midleton  Drury's Lane, Midleton  Midleton  Drury's Lane, Midleton  Midleton  Midleton  Drury's Lane, Midleton  Midleton  Midleton  Drury's Lane, Midleton  Midleton  Drury's Lane, Midleton  Midleton  Midleton  Drury's Lane, Midleton  Midleton  Midleton  Midleton  Drury's Lane, Midleton  Midleton  Midleton  Midleton  Midleton  Midleton  Midleton  Midleton  Midleton  Drury's Lane, Midleton  Midleton  Midleton  Midleton  Midleton  Drury's Lane, Midleton  Midleton  Midleton  Midleton  Midleton  Drury's Lane, Midleton  Midleton  Midleton  Midleton  Midleton  Midleton  Drury's Lane, Midleton  Midleton  Midleton  Midleton  Midleton  Midleton  Drury's Lane, Midleton  Midleton  Midleton  Midleton  Midleton  Midleton  Midleton  Midleton  Midleton  Drury's Lane, Midleton  Midleto	02505		Bearforest Lower	Mallow	
Quartertown Lower   Mallow	02506		Bearforest Lower	Mallow	
1	02507	Quartertown House.	Quartertown Lower	Mallow	
02510     Redbrick Chimney.     Dickinson's Lane, Midleton       02511     Mill Building.     Drury's Lane, Midleton       02512     Midleton Railway Station.     Midleton       02513     Southern Health Board Health Centre.     Midleton       02514     Our Lady of Lourdes Hospital.     Midleton       02515     St. John the Baptist National School (the former).     Midleton       02516     St. John the Baptist Church of Ireland & Graveyard.     Freestanding Board of First Fruits Church of Ireland church, built 1823, comprising three-bay nave and square-plan three-stage tower with hexaponal-plan to third stage having pinnacles and limestone spire.     Midleton College.       02517     Detached H-plan three-bay two-storey over basement school, built 1596, remodelled 1829, having shallow breakfront and projecting end-bays to front (west) and rear (east) elevations.     Midleton       02518     National Bank (former).     Lewis Bridge, Midleton       02520     Community Building next door to Old Dispensary Building.     Youghal Road, Midleton       02521     Town Hall (former),     Main Street, Midleton       02522     Courthouse.     Main Street, Midleton       02523     AlB Bank.     Main Street, Midleton       02525     Old Bank House     No. 32 Main Street, Midleton	02508	Historic Mills Jameson Distillery.		Midleton	
02511     Mill Building.     Drury's Lane, Midleton       02512     Midleton Railway Station.     Midleton       02513     Southern Health Board Health Centre.     Midleton       02514     Our Lady of Lourdes Hospital.     Midleton       02515     St. John the Baptist National School (the former).     Midleton       02516     St. John the Baptist Church of Ireland & Graveyard. Freestanding Board of First Fruits Church of Ireland church, built 1823, comprising three-bay nave and square-plan three-stage tower with hexagonal-plan to third stage having pinnacles and limestone spire.     Midleton       02517     Midleton College. Detached H-plan three-bay two-storey over basement school, built 1696, remodelled 1829, having shallow breakfront and projecting end-bays to front (west) and rear (east) elevations.     Midleton       02518     National Bank (former).     Lewis Bridge, Midleton       02519     Old Dispensary Building.     Youghal Road, Midleton       02520     Community Building next door to Old Dispensary.     Youghal Road, Midleton       02521     Town Hall (former),     Main Street, Midleton       02522     Courthouse.     Main Street, Midleton       02523     AlB Bank.     Main Street, Midleton       02525     Old Bank House     No. 32 Main Street Midleton	02509	Iron Foundry Buildings.		Kennedy Park, Midleton	
Midleton Railway Station.   Midleton	02510	Redbrick Chimney.		Dickinson's Lane, Midleton	
02513       Southern Health Board Health Centre.       Midleton         02514       Our Lady of Lourdes Hospital.       Midleton         02515       St. John the Baptist National School (the former).       Midleton         02516       St. John the Baptist Church of Ireland & Graveyard. Freestanding Board of First Fruits Church of Ireland church, built 1823, comprising three-bay nave and square-plan three-stage tower with hexagonal-plan to third stage having pinnacles and limestone spire.       Midleton College. Detached H-plan three-bay two-storey over basement school, built 1696, remodelled 1829, having shallow breakfront and projecting end-bays to front (west) and rear (east) elevations.       Midleton         02518       National Bank (former).       Lewis Bridge, Midleton         02519       Old Dispensary Building.       Youghal Road, Midleton         02520       Community Building next door to Old Dispensary.       Youghal Road, Midleton         02521       Town Hall (former).       Main Street, Midleton         02522       Courthouse.       Main Street, Midleton         02523       AlB Bank.       Main Street, Midleton         02524       No. 32 Main Street.       No. 32 Main Street, Midleton	02511	Mill Building.		Drury's Lane, Midleton	
02513     Centre.     Midleton       02514     Our Lady of Lourdes Hospital.     Midleton       02515     St. John the Baptist National School (the former).     Midleton       02516     St. John the Baptist Church of Ireland & Graveyard. Freestanding Board of First Fruits Church of Ireland church, built 1823, comprising three-bay nave and square-plan three-stage tower with hexagonal-plan to third stage having prinacles and limestone spire.     Midleton College. Detached H-plan three-bay two-storey over basement school, built 1696, remodelled 1829, having shallow breakfront and projecting end-bays to front (west) and rear (east) elevations.     Midleton       02518     National Bank (former).     Lewis Bridge, Midleton       02520     Community Building, Youghal Road, Midleton       02521     Town Hall (former),     Main Street, Midleton       02522     Courthouse.     Main Street, Midleton       02523     AlB Bank.     Main Street, Midleton       02524     No. 32 Main Street.     No. 32 Main Street, Midleton       02525     Old Bank House     No. 101, Main Street Midleton	02512	Midleton Railway Station.		Midleton	
St. John the Baptist National School (the former).  St. John the Baptist Church of Ireland & Graveyard. Freestanding Board of First Fruits Church of Ireland & Graveyard. Freestanding Board of First Fruits Church of Ireland church, built 1823, comprising three-bay nave and square-plan three-stage tower with hexagonal-plan to third stage having pinnacles and limestone spire.  Midleton College. Detached H-plan three-bay two-storey over basement school, built 1696, remodelled 1829, having shallow breakfront and projecting end-bays to front (west) and rear (east) elevations.  National Bank (former).  Lewis Bridge, Midleton  Community Building next door to Old Dispensary Building. Youghal Road, Midleton  Community Building next door to Old Dispensary.  Main Street, Midleton  Alb Bank.  Main Street, Midleton  Main Street, Midleton  No. 32 Main Street, Midleton  No. 32 Main Street, Midleton	02513			Midleton	
School (the former).  St. John the Baptist Church of Ireland & Graveyard. Freestanding Board of First Fruits Church of Ireland church, built 1823, comprising three-bay nave and square-plan three-stage tower with hexagonal-plan to third stage having pinnacles and limestone spire.  Midleton College. Detached H-plan three-bay two-storey over basement school, built 1696, remodelled 1829, having shallow breakfront and projecting end-bays to front (west) and rear (east) elevations.  Mational Bank (former).  Lewis Bridge, Midleton  Community Building.  Youghal Road, Midleton  Community Building next door to Old Dispensary.  Town Hall (former),  Main Street, Midleton  Main Street, Midleton  Main Street, Midleton  No. 32 Main Street, Midleton  No. 32 Main Street, Midleton	02514	Our Lady of Lourdes Hospital.		Midleton	
Ireland & Graveyard. Freestanding Board of First Fruits Church of Ireland church, built 1823, comprising three-bay nave and square-plan three-bay nave with hexagonal-plan to third stage having pinnacles and limestone spire.  Midleton College. Detached H-plan three-bay two-storey over basement school, built 1696, remodelled 1829, having shallow breakfront and projecting end-bays to front (west) and rear (east) elevations.  Description of Did Dispensary Building.  Old Dispensary Building next door to Old Dispensary.  Community Building next door to Old Dispensary.  Main Street, Midleton  Description of Main Street, Midleton  Main Street, Midleton  Main Street, Midleton  Description of Main Street, Midleton  Main Street, Midleton  Description of Main Street, Midleton  Main Street, Midleton  Description of Main Street, Midleton  Description of Main Street, Midleton  Main Street, Midleton  Description of Midleton  Description of Midleton  Description of Midleton  Description of Midleton  Midl	02515			Midleton	
Detached H-plan three-bay two-storey over basement school, built 1696, remodelled 1829, having shallow breakfront and projecting end-bays to front (west) and rear (east) elevations.  Detached H-plan three-bay two-storey over basement school, built 1696, remodelled 1829, having shallow breakfront and projecting end-bays to front (west) and rear (east) elevations.  Detached H-plan three-bay two-storey over basement school, built 1696, remodelled 1829, having shallow breakfront and projecting end-bays to front (west) and rear (east) elevations.  Detached H-plan three-bay two-storey over basement school, built 1696, remodelled 1829, having shidleton  Description Midleton  Description Main Street, Midleton  Description Midleton  Description Midleton  Description Midleton  Description Midleton  Description Midleton  Description Midleton  No. 32 Main Street, Midleton  Description Midleton  Description Midleton  No. 101, Main Street Midleton	02516	Ireland & Graveyard. Freestanding Board of First Fruits Church of Ireland church, built 1823, comprising three-bay nave and square-plan three-stage tower with hexagonal-plan to third stage having pinnacles and limestone		Midleton	
Old Dispensary Building.  Community Building next door to Old Dispensary.  Town Hall (former),  Courthouse.  AlB Bank.  No. 32 Main Street, Midleton  No. 101, Main Street Midleton  No. 101, Main Street Midleton	02517	Detached H-plan three-bay two-storey over basement school, built 1696, remodelled 1829, having shallow breakfront and projecting end-bays to front (west)		Midleton	
Community Building next door to Old Dispensary.  Town Hall (former),  Courthouse.  AlB Bank.  No. 32 Main Street, Midleton  No. 32 Main Street, Midleton  O2525  Old Bank House  No. 101, Main Street Midleton	02518	National Bank (former).		Lewis Bridge, Midleton	
Old Dispensary.  Old Dispensary.  Town Hall (former),  Courthouse.  AlB Bank.  Main Street, Midleton  Main Street, Midleton  Main Street, Midleton  Main Street, Midleton  No. 32 Main Street, Midleton  O2524  No. 32 Main Street.  No. 32 Main Street Midleton  No. 101, Main Street Midleton	02519	Old Dispensary Building.		Youghal Road, Midleton	
02522Courthouse.Main Street, Midleton02523AIB Bank.Main Street, Midleton02524No. 32 Main Street.No. 32 Main Street, Midleton02525Old Bank HouseNo. 101, Main Street Midleton	02520			Youghal Road, Midleton	
O2523 AIB Bank. Main Street, Midleton O2524 No. 32 Main Street. No. 32 Main Street, Midleton O2525 Old Bank House No. 101, Main Street Midleton	02521	Town Hall (former),		Main Street, Midleton	
02524 No. 32 Main Street. No. 32 Main Street, Midleton 02525 Old Bank House No. 101, Main Street Midleton	02522	Courthouse.		Main Street, Midleton	
Old Bank House  No. 101, Main Street Midleton	02523	AIB Bank.		Main Street, Midleton	
Old Bank House No. 101, Main Street Midleton	02524	No. 32 Main Street.		No. 32 Main Street, Midleton	
Nos. 32/33 Main Street. Nos. 32/33 Main Street, Midleton	02525	Old Bank House		No. 101, Main Street Midleton	
	02526	Nos. 32/33 Main Street.		Nos. 32/33 Main Street, Midleton	



Table 2.1.1 Record of Protected Structures			
RPS No	Name of Structure	Townland	Location
02527	Nos. 46, Main Street.		Nos. 46, Main Street Midleton
02528	T. Wallis & Sons.		No. 74, Main Street, Midleton
02529	No. 6 Main Street (Hyde).		No. 6 Main Street, Midleton
02530	Door & Fanlight.		No. 99 Main Street, Midleton
02531	Door & Fanlight.		No. 83 Main Street, Midleton
02532	Door & Fanlight.		No. 82 Main Street, Midleton
02533	Laneway.		Between AIB Bank & 103, Main Street, Midleton
02534	Laneway (Vaulted).		Between 103 & 102, Main Street, Midleton
02535	Laneway.		Between 102 & 101, Main Street, Midleton
02536	Laneway.		Between Town Hall & 82, Main Street, Midleton
02537	Laneway.		Between 75 & 76, Main Street, Midleton
02538	Laneway.		Between 73 & 74, Main Street, Midleton
02539	Laneway.		Between 3 & 4, Broderick Street, Midleton
02540	Laneway (Stone Arch).		Between 46 & 47, Main Street, Midleton
02541	Vaulted Open Laneway		Between 49 & 50, Main Street, Midleton
02542	Vaulted Gate.Laneway.		Between 6 & 5, Main Street, Midleton
02543	Arch Way. Laneway.		Between 3 & 4, Main Street Midleton
02544	Post Box.		Corner of Connolly and Main Street, Midleton
02545	Clonmult Monument.		Midleton
02546	Lewis Bridge.		Midleton
02547	Cobbled setts at entrance to mill.		Cuddigan's Yard, Midleton
02548	Plaque at entrance to the Baby's Walk.		Baby's Walk, Midleton
02549	Enclosed space to basement.		No. 81 Main Street, Midleton
02550	McDaid's - Pugin House.		No. 55/56 Main Street, Midleton
02551	Parish Priest's Residence.		Youghal Rd., Midleton

	Table 2.1.1 Record of Protected Structures			
RPS No	Name of Structure	Townland	Location	
02552	Midleton Lodge.		Youghal Rd, Midleton	
02553	Turret house.		No. 35 New Cork Road, Midleton	
02554	Courtenay House.		Off McDermott Street, Midleton	
02555	Residence of the Dean of Cloyne.		Off McDermott Street, Midleton	
02556	Midleton House.		Youghal Rd., Midleton	
02557	Detached house, Motherway's.		Main Street, Midleton	
02558	Restaurant.		3-4 Main Street, Skibbereen	
02559	Sean Murray		5 Main Street, Skibbereen	
02560	Violet House.		7 Main Street, Skibbereen	
02561	Cleary's Pharmacy.		9 Main Street, Skibbereen	
02562	Movieland.		12 Main Street, Skibbereen	
02563	Hibernian Insurance.		13 Main Street, Skibbereen	
02564	Bank.		16 Main Street, Skibbereen	
02565	The Corner House.		17 Main Street, Skibbereen	
02566	C Connelly.		18 Main Street, Skibbereen	
02567	Director's Cut.		23 Main Street, Skibbereen	
02568	Pierce Hickey.		24 Main Street, Skibbereen	
02569	Field's coffee Shop.		25 Main Street, Skibbereen	
02570	World Choice.		28 Main Street, Skibbereen	
02571	O'Brien.		29–30 Main Street, Skibbereen	
02572	Threads.		31 Main Street, Skibbereen	
02573	Designs.		32 Main Street, Skibbereen	
02574	Pharmacy.		33-34 Main Street, Skibbereen	
02575	Cathal O'Donovan.		35 Main Street, Skibbereen	
02576	West Cork Mobiles.		36 Main Street, Skibbereen	
02577	The Palace.		North Street, Skibbereen	
02578	3 North Street.		3 North Street, Skibbereen	
02579	4 North Street.		4 North Street, Skibbereen	
02580	5 North Street.		5 North Street, Skibbereen	
02581	6 & 7 North Street.		6 & 7 North Street, Skibbereen	
02582	8 North Street.		8 North Street, Skibbereen	
02583	9 North Street.		9 North Street, Skibbereen	

	Table 2.1.1	Record of Protected Structures	
RPS No	Name of Structure	Townland	Location
02584	10 North Street.		10 North Street, Skibbereen
02585	11 North Street.		11 North Street, Skibbereen
02586	12 North Street.		12 North Street, Skibbereen
02587	13 North Street.		13 North Street, Skibbereen
02588	The Credit Union.		North Street, Skibbereen
02589	North Street.		North Street, Skibbereen
02590	North Street.		North Street, Skibbereen
02591	Four Seasons.		North Street, Skibbereen
02592	3 in 1 Restaurant.		North Street, Skibbereen
02593	Embellish.		20 North Street, Skibbereen
02594	21 & 22 North Street.		21 & 22 North Street, Skibbereen
02595	23 North Street.		23 North Street, Skibbereen
02596	Carey.		24 North Street, Skibbereen
02597	Discount World.		29 North Street, Skibbereen
02598	Fiona's.		30 North Street, Skibbereen
02599	Jacq & Hari.		31 North Street, Skibbereen
02600	Teddy O'Brien.		32 North Street, Skibbereen
02601	Hall.		33 North Street, Skibbereen
02602	Gooseberry.		34–35 North Street, Skibbereen
02603	Levis & Sweetman.		36 North Street, Skibbereen
02604	Wish.		37 North Street, Skibbereen
02605	Barry Kirby.		38 North Street, Skibbereen
02606	The Town Hall.		North Street, Skibbereen
02607	Tots to Teens.		40 North Street, Skibbereen
02608	Eckocks.		41 North Street, Skibbereen
02609	Folded Edges.		42 North Street, Skibbereen
02610	Tig na Gaeheal.		43 North Street, Skibbereen
02611	Ozies.		44 North Street, Skibbereen
02612	Rasa Sayang Restaurant.		45 North Street, Skibbereen
02613	Rasa Sayang Restaurant.		North Street, Skibbereen
02614	Kalbos Bistro.		48 North Street, Skibbereen
02615	Irish Nationwide.		49 North Street, Skibbereen
02616	Internet Cafe.		50 North Street, Skibbereen



Table 2.1.1 Record of Protected Structures			
RPS No	Name of Structure	Townland	Location
02617	Funeral Home.		51 North Street, Skibbereen
02618	The Chop Shop.		52 North Street, Skibbereen
02619	Kearney's Well.		52-53 North Street, Skibbereen
02620	54 North Street.		54 North Street, Skibbereen
02621	55 North Street.		55 North Street, Skibbereen
02622	56 North Street.		56 North Street, Skibbereen
02623	57 North Street.		57 North Street, Skibbereen
02624	58 North Street.		58 North Street, Skibbereen
02625	59 North Street.		59 North Street, Skibbereen
02626	60 North Street.		60 North Street, Skibbereen
02627	61 North Street.		61 North Street, Skibbereen
02628	62 North Street.		62 North Street, Skibbereen
02629	63 North Street.		63 North Street, Skibbereen
02630	64 North Street.		64 North Street, Skibbereen
02631	Irish Permanent.		North Street, Skibbereen
02632	North Street.		North Street, Skibbereen
02633	North Street.		North Street, Skibbereen
02634	67 North Street.		67 North Street, Skibbereen
02635	68 North Street.		68 North Street, Skibbereen
02636	69 North Street.		69 North Street, Skibbereen
02637	70 North Street.		70 North Street, Skibbereen
02638	(2 no buildings).		North Street, Skibbereen
02639	'Post Box'.		North Street, Skibbereen
02640	The West Cork Arts Centre.		North Street, Skibbereen
02641	St Patrick's Cathedral.		North Street, Skibbereen
02642	The Convent Chapel.		North Street, Skibbereen
02643	Mercy Heights School.		North Street, Skibbereen
02644	Mercy Convent.		North Street, Skibbereen
02645	Court House.		North Street, Skibbereen
02646	Norton House.		North Street, Skibbereen
02647	'1798 Statute'		The Square, Skibbereen
02648	Post Office.		Market Street, Skibbereen
02649	Wolfe Solicitors.		Market Street, Skibbereen



	Table 2.1.1	Record of Protected Structures	
RPS No	Name of Structure	Townland	Location
02650	Young Men's Society.		Market Street, Skibbereen
02651	School.		Market Street, Skibbereen
02652	Jer Buckley.		8 Market Street, Skibbereen
02653	6 Market Street.		6 Market Street, Skibbereen
02654	O'Donovan.		5 Market Street, Skibbereen
02655	Bank of Ireland.		Market Street, Skibbereen
02656	O'Leary.		1 Bridge Street, Skibbereen
02657	Abbey Furniture.		2 Bridge Street, Skibbereen
02658	Thornhill Hardware.		3 Bridge Street, Skibbereen
02659	OTT Clothing.		4 Bridge Street, Skibbereen
02660	T Daly.		5 Bridge Street, Skibbereen
02661	Kikis.		6 Bridge Street, Skibbereen
02662	AIB Bank.		Bridge Street, Skibbereen
02663	Vodafone Shop.		12 Bridge Street, Skibbereen
02664	Health store.		13 Bridge Street, Skibbereen
02665	Jerry McCarthy.		17 Bridge Street, Skibbereen
02666	Trendy Kids.		17A Bridge Street, Skibbereen
02667	Suitables.		18 Bridge Street, Skibbereen
02668	Eldon Hotel.		Bridge Street, Skibbereen
02669	Post Box.		29 Bridge Street, Skibbereen
02670	Hodnett.		30 Bridge Street, Skibbereen
02671	'Kings Palace.		31 Bridge Street, Skibbereen
02672	M.A.Hayes.		33 Bridge Street, Skibbereen
02673	Sheilas Hair Salon.		Bridge Street, Skibbereen
02674	Tully's Bookmakers.		Bridge Street, Skibbereen
02675	P Cronin.		Bridge Street, Skibbereen
02676	Baby Hannahs		Bridge Street, Skibbereen
02677	Baby Hannahs.		Bridge Street, Skibbereen
02678	Art Supplies.		43 Bridge Street, Skibbereen
02679	Bridge Street.		Bridge Street, Skibbereen
02680	45 Bridge Street.		45 Bridge Street, Skibbereen
02681	Over the Moon.		46 Bridge Street, Skibbereen
02682	47 Bridge Street.		47 Bridge Street, Skibbereen



Table 2.1.1 Record of Protected Structures			
RPS No	Name of Structure	Townland	Location
02683	48 Bridge Street.		48 Bridge Street, Skibbereen
02684	Dry Cleaners.		49 Bridge Street, Skibbereen
02685	Skaska.		50 Bridge Street, Skibbereen
02686	Clerke.		51 Bridge Street, Skibbereen
02687	Splash & Giggle.		53 Bridge Street, Skibbereen
02688	Francis Collins.		54 Bridge Street, Skibbereen
02689	55 Bridge Street.		55 Bridge Street, Skibbereen
02690	56 Bridge Street.		56 Bridge Street, Skibbereen
02691	P.J.McCarthy.		57 Bridge Street, Skibbereen
02692	Arch Church of Ireland.		Bridge Street, Skibbereen
02693	Church of Ireland.		Bridge Street, Skibbereen
02694	Fairfield House.		60 Bridge Street, Skibbereen
02695	J D Kennelly Ltd.		61 & 62 Bridge Street, Skibbereen
02696	Methodist Church.		Bridge Street, Skibbereen
02697	Kathleen Collins.		64 Bridge Street, Skibbereen
02698	65 Bridge Street.		65 Bridge Street, Skibbereen
02699	Charles McCarthy.		66 Bridge Street, Skibbereen
02700	Walsh Victuallers		67 Bridge Street, Skibbereen
02701	The Tzar.		68 Bridge Street, Skibbereen
02702	Thornhill Brothers.		69 Bridge Street, Skibbereen
02703	Thornhill Brothers.		70 Townsend Street, Skibbereen
02704	Bridge Street.		Bridge Street, Skibbereen
02705	Red Onion Restaurant.		72 Bridge Street, Skibbereen
02706	Masonic Hall.		Mardyke Street, Skibbereen
02707	Roycrofts Cycles.		Ilen Street, Skibbereen
02708	West Cork Hotel		Ilen Street, Skibbereen
02709	Railway Bridge.		Ilen Street, Skibbereen
02710	Heritage Centre.		Upper Bridge Street, Skibbereen
02711	FBD Insurance.		154 Townsend Street, Skibbereen
02712	Mary Deasy.		Townsend Street, Skibbereen
02713	Horse & Hound.		Townsend Street, Skibbereen
02714	Two Storey House.		Townsend Street, Skibbereen

Table 2.1.1 Record of Protected Structures			
RPS No	Name of Structure	Townland	Location
02715	Two Storey house		Townsend Street, Skibbereen
02716	The Beauty Spot.		Townsend Street, Skibbereen
02717	Two Storey House.		Townsend Street, Skibbereen
02718	O'Neill.		Townsend Street, Skibbereen
02719	Andy O'Sullivan.		Townsend Street, Skibbereen
02720	Hackett's Bookmakers.		Townsend Street, Skibbereen
02721	The Bush. Detached L-plan house, built c. 1800, having seven-bay two-storey block to the south.		Youghal
02722	Mistletoe Castle. Detached two-bay five-storey house, built c. 1770.		Youghal
02723	Limestone borough boundary marker, erected 1900, with carved lettering.		Youghal
02724	Rubble sandstone walls, built c. 1820, having round-headed double arches with rubble stone voussoirs.		Youghal
02725	Rock Lodge. Detached five-bay two-storey for- mer monastery, built c. 1800, now in use as private house.	Youghal-Lands	Youghal
02726	Cast-iron post box, c.1890, with E.R. insignia and crown.	Youghal-Lands	Mill Road, Youghal
02727	End-of-terrace three-bay two-sto- rey house, built c. 1790.	Youghal-Lands	Mill Road, Youghal
02728	Rubble limestone walls, built c. 1845, dividing the slob lands.	Youghal-Lands	Youghal
02729	Bridewell. Freestanding three-bay single-sto- rey former bride well, built c. 1848.	Youghal-Lands	Tallow Street, Youghal
02730	Detached eighteen-bay two-storey former barracks, built c. 1800.	Youghal-Lands	Cork Hill, Youghal
02731	Detached former gable-fronted chapel, built c. 1810.	Youghal-Lands	Cork Hill, Youghal
02732	Detached five-bay two-storey over basement house, built c. 1840.	Youghal-Lands	Cork Hill, Youghal

Table 2.1.1 Record of Protected Structures			
RPS No	Name of Structure	Townland	Location
02733	Wall-mounted cast-iron post box, c.1935, with raised "P&T" initials.	Youghal-Lands	Youghal
02734	Springfield House. Detached three-bay two-storey house, built c. 1800.	Springfield	Youghal
02735	Motherway and Co. End-of-terrace three-bay three-storey house and shop, built c. 1820.	Youghal-Lands	9 Tallow Street, Cork Hill, Youghal
02736	Youghal Friary.  Dominican friary, built 1268.  Remains of west gable and east aisle wall.	Youghal-Lands	Tallow Street, Youghal
02737	Cast-iron post box, c.1890, with V.R. insignia and crown.	Youghal-Lands	North Main Street, Youghal
02738	Coursed rubble sandstone masonry walls, built c. 1270, having buttresses to the east elevation. Round-Tower to the boundary walls of St Mary's Collegiate Church.	Youghal-Lands	Youghal
02739	Terraced three-bay two-storey house, built c. 1830.	Youghal-Lands	Raheen, Youghal
02740	End-of-terrace three-bay single-storey house, built c. 1790.	Youghal-Lands	Raheen, Youghal
02741	Terraced three-bay single-storey house, built c. 1810, now in disuse.	Youghal-Lands	Cork Hill, Youghal
02742	End-of-terrace two-bay single-sto- rey house, built c. 1800.	Youghal-Lands	Cork Hill, Youghal
02743	End-of-terrace three-bay two-sto- rey house, built c. 1800.	Youghal-Lands	Cork Hill, Youghal
02744	Terraced three-bay two-storey house, built c. 1800.	Youghal-Lands	Cork Hill Youghal
02745	Terraced two-bay three-storey house and former shop, built c. 1800.	Youghal-Lands	7 North Main Street, Youghal
02746	Sean Graham. Terraced four-bay three-storey house and shop, built c. 1800.	Youghal-Lands	North Main Street, Youghal
02747	Wm. Neville. Semi-detached three-bay three-storey double pile house and shop	Youghal-Lands	11 Youghal-Lands, Youghal
02748	D. McCarthy Semi-detached three-bay three-storey double pile house and shop, built c.1820.	Youghal-Lands	12 Youghal-Lands, Youghal



Table 2.1.1 Record of Protected Structures			
Name of Structure	Townland	Location	
End-of-terrace two-bay three-sto- rey house, built c. 1810.	Youghal-Lands	Church Street, Youghal	
Terraced four-bay three-storey house, built c. 1810. Returns to rear.	Youghal-Lands	5 Church Street, Youghal	
Terraced three-bay three-storey house, built c. 1810.	Youghal-Lands	Church Street, Youghal	
Terraced two-bay two-storey house, built c. 1850.	Youghal-Lands	Church Street, Youghal	
Terraced two-bay two-storey house, built c. 1850. Pitched slate roof with render chimneystacks.	Youghal-Lands	2 Church Street, Youghal	
End-of-terrace three-bay two-sto- rey house, built c. 1850.	Youghal-Lands	Church Street, Youghal	
Myrtle Grove.  Detached, triple-gabled six-bay three storey house, built c. 1550, having porch-oriel to front and dormer windows to rear. Oriel window to south elevation.	Youghal-Lands	Church Street, Youghal	
St Mary's Collegiate Church. Freestanding cruciform Church of Ireland church, built c. 1200, possibly incorporating fabric of earlier building, and with additions and alterations spanning following centuries.	Youghal-Lands	Emmet Place, Youghal	
New College House. Detached nine-bay three-storey former house, built c. 1781, having round-towers to end – bays, front elevation.	Youghal-Lands	Emmet Place, Youghal	
Detached five-bay two-storey convent, built c. 1850, having pedimented shallow breakfront and porch to front.	Youghal-Lands	Emmet Place, Youghal	
Carnegie Free Library. Detached L-plan two-bay two-sto-rey former meeting house, built c. 1770.	Youghal-Lands	Emmet Place, Youghal	
Saint Mary's. Freestanding Roman Catholic church, built 1776.	Youghal-Lands	Emmet Place, Youghal	
Detached L-plan three-bay three-storey house, built c. 1800.	Youghal-Lands	Emmet Place, Youghal	
Youghal Pharmacy. Detached two-bay, three-storey, gable fronted house and shop, built c. 1880.	Youghal-Lands	North Main Street, Youghal	
	End-of-terrace two-bay three-storey house, built c. 1810.  Terraced four-bay three-storey house, built c. 1810. Returns to rear.  Terraced three-bay three-storey house, built c. 1810.  Terraced two-bay two-storey house, built c. 1850.  Terraced two-bay two-storey house, built c. 1850. Pitched slate roof with render chimneystacks.  End-of-terrace three-bay two-storey house, built c. 1850.  Myrtle Grove. Detached, triple-gabled six-bay three storey house, built c. 1550, having porch-oriel to front and dormer windows to rear. Oriel window to south elevation.  St Mary's Collegiate Church. Freestanding cruciform Church of Ireland church, built c. 1200, possibly incorporating fabric of earlier building, and with additions and alterations spanning following centuries.  New College House. Detached nine-bay three-storey former house, built c. 1781, having round-towers to end — bays, front elevation.  Detached five-bay two-storey convent, built c. 1850, having pedimented shallow breakfront and porch to front.  Carnegie Free Library. Detached L-plan two-bay two-storey former meeting house, built c. 1770.  Saint Mary's. Freestanding Roman Catholic church, built 1776.  Detached L-plan three-bay three-storey, gable fronted house and shop,	End-of-terrace two-bay three-storey house, built c. 1810.  Terraced four-bay three-storey house, built c. 1810. Returns to rear.  Terraced three-bay three-storey house, built c. 1810.  Terraced two-bay two-storey house, built c. 1850.  Myrtle Grove. Detached, triple-gabled six-bay three storey house, built c. 1550, having porch-oriel to front and dormer windows to rear. Oriel window to south elevation.  St Mary's Collegiate Church. Freestanding cruciform Church of Ireland church, built c. 1200, possibly incorporating fabric of earlier building, and with additions and alterations spanning following centuries.  New College House. Detached nine-bay three-storey former house, built c. 1781, having round-towers to end – bays, front elevation.  Detached five-bay two-storey convent, built c. 1850, having pedimented shallow breakfront and porch to front.  Carnegie Free Library. Detached L-plan two-bay two-storey convent, built c. 1850, having pedimented shallow breakfront and porch to front.  Carnegie Free Library. Detached L-plan two-bay two-storey convent, built c. 1850, having pedimented shallow breakfront and porch to front.  Carnegie Free Library. Detached L-plan two-bay two-storey convent, built c. 1850.  Poughal-Lands  Youghal-Lands  Youghal-Lands  Youghal-Lands  Youghal-Lands	

Table 2.1.1 Record of Protected Structures			
RPS No	Name of Structure	Townland	Location
02763	Tynte's Castle. Detached single-bay three-storey fortified house, built c. 1450	Youghal-Lands	North Main Street, Youghal
02764	Tynan. End-of-terrace three-bay three-storey house and shop, built c. 1800.	Youghal-Lands	North Main Street, Youghal
02765	Animal Health Centre. End-of-terrace three-bay four-sto- rey house and shop, built c. 1850.	Youghal-Lands	North Main Street, Youghal
02766	AIB Bank. Terraced three-bay four-storey bank, built c. 1850.	Youghal-Lands	North Main Street, Youghal
02767	Terraced three-bay four-storey house and shop, built c. 1850.	Youghal-Lands	North Main Street, Youghal
02768	Eco Toys. Terraced three-bay three-storey house and shop, built c. 1850.	Youghal-Lands	138 North Main Street, Youghal
02769	W. Clarke. Terraced three-bay two-storey shop and house, built c. 1810.	Youghal-Lands	136 North Main Street, Youghal
02770	John Kennedy. Terraced single-bay three-storey former house and shop, built c. 1820.	Youghal-Lands	135 North Main Street, Youghal
02771	End-of-terrace eight-bay three-sto- rey, L-plan former almshouse, built 1634, now in use as houses.	Youghal-Lands	North Main Street, Youghal
02772	The Red House. Detached seven-bay two-storey over basement house, built 1703, having central three-bay pedi- mented breakfront.	Youghal-Lands	North Main Street, Youghal
02773	Detached three-bay two-storey over basement former bank, built c. 1810.	Youghal-Lands	Emmet Place, Youghal
02774	St Mary's Terrace. End-of-terrace two-bay two-sto- rey over basement house, built c. 1905, having bay window to facade.	Youghal-Lands	Emmet Place, Youghal
02775	St Mary's Terrace. Terraced two-bay two-storey over basement house, built c. 1905, having bay window to facade.	Youghal-Lands	Emmet Place, Youghal
02776	St Mary's Terrace. End-of-terrace two-bay two-sto- rey over basement house, built c. 1905, having bay window to facade.	Youghal-Lands	Emmet Place, Youghal

Table 2.1.1 Record of Protected Structures			
RPS No	Name of Structure	Townland	Location
02777	End-of-terrace three-bay three-storey house, built c. 1810. Pitched slate roof with rendered chimney stacks.	Youghal-Lands	3 Emmet Place, Youghal
02778	Terraced three-bay three-storey house, built c. 1810. Pitched slate roof with rendered chimney stacks.	Youghal-Lands	2 Emmet Place, Youghal
02779	End-of-terrace three-bay three-storey house, built c. 1810. Pitched slate roof with rendered chimney stacks.	Youghal-Lands	1 Emmet Place, Youghal
02780	End-of-terrace two-bay two-storey house, built c. 1780, having curved corner to north elevation.	Youghal-Lands	Emmet Place/ Church Street, Youghal
02781	Shalom House. Detached seven-bay two-storey former Protestant asylum, built 1838.	Youghal-Lands	Church Street, Youghal
02782	Public Library. Detached five-bay two-storey former house, built c. 1820.	Youghal-Lands	Church Street, Youghal
02783	Bank of Ireland. Terraced four-bay three-storey bank, built c. 1850.	Youghal-Lands	North Main Street, Youghal
02784	End-of-terrace three-bay four-sto- rey former house, built c. 1820.	Youghal-Lands	Emmet Place, Youghal
02785	Terraced three-bay four-storey over basement house, built c. 1820.	Youghal-Lands	Emmet Place, Youghal
02786	Terraced three-bay four-storey over basement house, built c. 1820.	Youghal-Lands	Emmet Place, Youghal
02787	Terraced three-bay four-storey over basement house, built c. 1820.	Youghal-Lands	5 Emmet Place, Youghal
02788	End-of-terrace four-bay three-sto- rey over basement former house, built c.1810.	Youghal-Lands	Emmet Place, Youghal
02789	Suil Eile. Terraced two-bay three-storey house and shop, built c. 1800.	Youghal-Lands	125 North Main Street, Youghal
02790	Terraced two-bay three-storey house and shop, built c. 1800.	Youghal-Lands	124 North Main Street, Youghal
02791	J. P. O'Keefe. End-of-terrace two-bay three-sto- rey house and shop, built c. 1800.	Youghal-Lands	122 North Main Street, Youghal
02792	League of the Cross Hall. Terraced six-bay three-storey house, built c. 1880.	Youghal-Lands	Catherine Street, Youghal

Table 2.1.1 Record of Protected Structures			
RPS No	Name of Structure	Townland	Location
02793	Terraced two-bay three-storey house, built c. 1830.	Youghal-Lands	6 Catherine Street, Youghal
02794	Terraced two-bay three-storey house, built c. 1830.	Youghal-Lands	5 Catherine Street, Youghal
02795	Terraced two-bay three-storey house, built c. 1830.	Youghal-Lands	4 Catherine Street, Youghal
02796	Terraced two-bay three-storey house, built c. 1830.	Youghal-Lands	3 Catherine Street, Youghal
02797	Terraced two-bay three-storey house, built c. 1830.	Youghal-Lands	2 Catherine Street, Youghal
02798	End-of-terrace two-bay three-sto- rey house, built c. 1830.	Youghal-Lands	1 Catherine Street, Youghal
02799	Detached four-bay three-storey former granary, built c. 1800, now in use as a house.		Store Street, Youghal
02800	Attached four-bay four-storey for- mer granary, built c. 1800. Pitched slate roof.	Youghal-Lands	Youghal
02801	Paddy Power's Bookmaker. End-of-terrace Gothic Revival two-bay two-storey house and shop, built c.1880, seven-bays deep.	Youghal-Lands	North Main Street/ North Cross Lane, Youghal
02802	Cyber Room Internet Café. Terraced three-bay three-storey house and shop, built c. 1810.	Youghal-Lands	North Main Street, Youghal
02803	Noonans. Terraced two-bay three-storey shop and house, built c. 1820.	Youghal-Lands	North Main Street, Youghal
02804	K.C.H. Beauty Salon. End of terrace single-bay three-storey house and shop, built c. 1810.	Youghal-Lands	46 North Main Street, Youghal
02805	Permanent TSB.  Detached bank, built c. 1910, comprising three-bay block with curved projecting entrance-bay to north end-bay and recessed two- bay block to south.	Youghal-Lands	North Main Street, Youghal
02806	Solo. End-of-terrace three-bay three-storey house and shop, built c. 1800.	Youghal-Lands	North Main Street, Youghal
02807	End-of-terrace two-bay three-sto- rey house and shop, built c. 1800	Youghal-Lands	North Main Street, Youghal
02808	The Priory. Terraced two-bay two-storey gable fronted former Benedictine priory, built.	Youghal-Lands	North Main Street, Youghal

	Table 2.1.1 Record of Protected Structures			
RPS No	Name of Structure	Townland	Location	
02809	X-tra Vision. Terraced four-bay three-storey house and shop, built c. 1800.	Youghal-Lands	63 North Main Street, Youghal	
02810	Office 1. Terraced two-bay three-storey house and shop, built c. 1800.	Youghal-Lands	64 North Main Street, Youghal	
02811	Conn Keogh and Son. Terraced three-bay three-storey house and shop, built c. 1800.	Youghal-Lands	66 North Main Street, Youghal	
02812	Irwins. Terraced four-bay two-storey house and shop, built c. 1820.	Youghal-Lands	69 North Main Street, Youghal	
02813	Humanitarian Aid. Terraced three-bay three-storey house and shop, built c. 1800, now in disuse.	Youghal-Lands	70 North Main Street, Youghal	
02814	Horan's Fruit and Veg. Terraced four-bay three-storey house and shop, built c. 1800.	Youghal-Lands	71 North Main Street, Youghal	
02815	Hot n' Roll Terraced two-bay three-storey house and shop, built c. 1800.	Youghal-Lands	72 North Main Street, Youghal	
02816	Sean Twomey. Terraced two-bay three-storey house and shop, built c. 1840.	Youghal-Lands	73 North Main Street, Youghal	
02817	Team Bailey. Terraced three-bay three-storey house and shop, built c. 1840.	Youghal-Lands	74 North Main Street, Youghal	
02818	John Hickey's Quality Meats. Terraced three-bay three-storey house and shop, built c. 1800.	Youghal-Lands	75 North Main Street, Youghal	
02819	Marie's. Terraced two-bay three-storey house and shop, built c. 1800.	Youghal-Lands	76 North Main Street, Youghal	
02820	The Coffee Pot. Terraced three-bay three-storey house and shop, built c. 1800.	Youghal-Lands	77 North Main Street, Youghal	
02821	Merricks. Terraced twelve-bay three-storey house and shop, built c. 1800, having oriel windows to end-bays.	Youghal-Lands	78-83 North Main Street, Youghal	
02822	Terraced three-bay three-storey house and shop, built c. 1800, now in disuse.	Youghal-Lands	North Main Street, Youghal	
02823	Fitzpatricks. End-of-terrace three-bay three-storey house and shop, built c. 1800, now in disuse.	Youghal-Lands	North Main Street, Youghal	

	Table 2.1.1 Record of Protected Structures			
RPS No	Name of Structure	Townland	Location	
02824	Discount World. Terraced three-bay three-storey house and shop, built c. 1800.	Youghal-Lands	111 North Main Street, Youghal	
02825	S. Adams. Terraced two-bay three-storey for- mer house and shop, built c. 1800.	Youghal-Lands	110 North Main Street, Youghal	
02826	Flavin's Sports. Terraced two-bay three-storey house and shop, built c. 1800.	Youghal-Lands	108 North Main Street, Youghal	
02827	Flavins Footwear. Terraced two-bay three-storey house and shop, built c. 1800.	Youghal-Lands	107 North Main Street, Youghal	
02828	Field Printer Stationer. Terraced two-bay three-storey house and shop, built c. 1800.	Youghal-Lands	106 North Main Street, Youghal	
02829	Detached five-bay three-storey house, built c. 1800. Pitched slate roof with rendered chimneystack.	Youghal-Lands	Grattan Street, Youghal	
02830	Cherish. Terraced three-bay three-storey house and shop, built c. 1800.	Youghal-Lands	94 North Main Street, Youghal	
02831	Hair Design. Terraced three-bay three-storey house and shop, built c. 1800.	Youghal-Lands	91 North Main Street, Youghal	
02832	The Clock Stops. End-of-terrace three-bay three-storey house and shop, built c. 1800.	Youghal-Lands	89 North Main Street, Youghal	
02833	St Raphael's Asylum, built c. 1810, comprising nine-bay three-storey north block.	Youghal-Lands	Youghal	
02834	St Raphael's. Attached two-bay single-storey, triple gable fronted Roman Catholic chapel, built c.1900.	Youghal-Lands	Youghal	
02835	St Raphael's. Detached five-bay two-storey house, built c. 1880, with gabled end-bay and extensions to rear.	Youghal-Lands	Youghal	
02836	Former Quaker graveyard, c. 1750, surrounded by rubble limestone wall.	Youghal-Lands	Youghal	
02837	The Devonshire Arms Hotel. Detached hotel, built c. 1800, comprising five-bay two-storey main block with single-bay single storey flat roofed porch to front elevation.	Youghal-Lands	Pearse Square, Youghal	
02838	Semi-detached three-bay three-storey house, built c. 1800. Half-hipped slate roof.	Youghal-Lands	Pearse Square, Youghal	

	Table 2.1.1 Record of Protected Structures			
RPS No	Name of Structure	Townland	Location	
02839	South Abbey. Semi-detached four-bay two-sto-rey house, built c. 1800, with entrance to south elevation.	Youghal-Lands	Pearse Square, Youghal	
02840	South Abbey National School. Freestanding gable-fronted former church, built c. 1800, now in use as school.	Youghal-Lands	South Abbey, Youghal	
02841	Avonmore House. Detached five-bay two-storey with dormer attic house, built c. 1880.	Youghal-Lands	South Abbey, Youghal	
02842	Detached gable-fronted two-bay two storey house, built c. 1880.	Youghal-Lands	South Abbey, Youghal	
02843	Youghal InternationalCollege. Attached former school, built c. 1880, comprising eight-bay two-storey block.	Youghal-Lands	O'Brien Place, Youghal	
02844	Youghal International Collage. Attached former convent, built c. 1820, comprising ten-bay three-storey block.	Youghal-Lands	O'Brien Place, Youghal	
02845	Youghal International College. Semi-detached gable-fronted chapel, built c. 1820. Freestanding rendered boundary walls, built c. 1860.		O'Brien Place, Youghal	
02846	Walter Raleigh Hotel (or Adelphi Hotel). Detached four-bay three storey, double pile hotel, built c.1820, having twelve-bay four storey additional to south.		O'Brien Place, Poison Bush Lane, Youghal.	
02847	Clock Gate. Freestanding two-bay five-storey gatehouse, built 1777, having round-headed arch to ground floor with road running through and with octagonal cupola addition to roof. Formerly in use as gaol.	Youghal-Lands	South Main Street- North Main Street, Youghal	
02848	Rendezvous. Corner-sited end-of-terrace four-bay three-storey former house, built c.1800.	Youghal-Lands	South Main Street, Youghal	
02849	The Gate. Terraced three-bay three-storey former house, built c. 1800, now in use as pub.	Youghal-Lands	South Main Street, Youghal	
02850	Toymaster. End-of-terrace three-bay three-storey former house, built c. 1800, now in use as shop.	Youghal-Lands	South Main Street, Youghal	

	Table 2.1.1 Record of Protected Structures			
RPS No	Name of Structure	Townland	Location	
02851	The Usual Place. Terraced two-bay three-storey former house, built c. 1800, now in use as pub.	Youghal-Lands	South Main Street, Youghal	
02852	Just Add Water. Terraced three-bay three-storey former house, built c. 1800, now in use as shop.	Youghal-Lands	South Main Street, Youghal	
02853	The Watergate. Attached former gate, built c. 1600, comprising rubble stone walls having crenulations and cru- ciform opening to parapet.	Youghal-Lands	Quay Lane,Youghal	
02854	Youghal Courthouse. Detached three-bay two-storey courthouse, built c. 1845, with slightly advanced end bays.	Youghal-Lands	Market Square, Youghal	
02855	Corner-sited semi-detached four- bay three-storey house, built c. 1800. Market Square.	Youghal-Lands	Quay Lane, Youghal	
02856	End-of-terrace three-bay two-sto- rey with attic storey house, built c. 1900.	Youghal-Lands	O'Briens Place, Youghal	
02857	Terraced single-bay two-storey house, built c. 1900.	Youghal-Lands	O'Briens Place, Youghal	
02858	Terraced single-bay two-storey house, built c. 1900.	Youghal-Lands	O'Briens Place, Youghal	
02859	Terraced single-bay two-storey house, built c. 1900.	Youghal-Lands	O'Briens Place,Youghal	
02860	Terraced two-bay two-storey with attic storey house, built c. 1900.	Youghal-Lands	O'Briens Place,Youghal	
02861	Terraced two-bay two-storey house, built c. 1900.	Youghal-Lands	O'Briens Place,Youghal	
02862	End-of-terrace two-bay two-storey house, built c. 1900.	Youghal-Lands	O'Briens Place,Youghal	
02863	End-of-terrace three-bay three-storey with dormer attic house, dated 1820.	Youghal-Lands	1 South Abbey, Youghal	
02864	Terraced three-bay four-storey house, built c. 1820.	Youghal-Lands	2 South Abbey, Youghal	
02865	Terraced three-bay four-storey house, built c. 1820.	Youghal-Lands	3 South Abbey, Youghal	
02866	Terraced three-bay four-storey house, built c. 1800.	Youghal-Lands	4 South Abbey, Youghal	
02867	Terraced three-bay four-storey house, built c. 1820.	Youghal-Lands	5 South Abbey, Youghal	

	Table 2.1.1	Record of Protected Structures	
RPS No	Name of Structure	Townland	Location
02868	Semi-detached three-bay three-storey house, built c. 1800.	Youghal-Lands	6 South Abbey, Youghal
02869	End-of-terrace four-bay four-storey house, built c. 1800.	Youghal-Lands	7 South Abbey, Youghal
02870	Terraced three-bay three-storey over basement house, built c. 1800.	Youghal-Lands	8 South Abbey, Youghal
02871	End-of-terrace three-bay three-storey with attic storey and basement house built c.1800.	Youghal-Lands	9 South Abbey, Youghal
02872	Attached three-bay four-storey house, built c. 1800, with two-bay single- storey flat roof addition to north elevation.	Youghal-Lands	10 South Abbey, Youghal
02873	Semi-detached two-bay three-sto- rey house, built c. 1800.	Youghal-Lands	1 Strand Street, Youghal
02874	Attached two-bay three-storey house, built c. 1800, forming one of a pair with the structure to the south-east.	Youghal-Lands	2 Strand Street, Youghal
02875	Town Hall / The Mall House. Detached three-bay two-storey town hall, built 1779, historically in use as courthouse.	Youghal-Lands	The Mall, Youghal
02876	Pier Head. U-plan rubble stone built quay and pier with flagstone and concrete paving to top, built c.1800.	Youghal-Lands	Market Dock/ Market Square, Youghal
02877	Visitor Centre.  Detached gable-fronted three-bay double-height former shed, built c. 1800, now in use as visitor centre.	Youghal-Lands	Market Square, Youghal
02878	Bandstand. Freestanding cast-iron bandstand, c.1900, on an octagonal plan.	Youghal-Lands	O'Brien Place/ Green Park, Youghal
02879	Freestanding public fountain, built c.1900. Comprising ornate castiron bowl.	Youghal-Lands	O'Brien Place/ Green Park, Youghal
02880	Freestanding monument, erected c.1920, with life-size marble statue of the Rev. Peter O'Neill, P.P.	Youghal-Lands	O'Brien Place/ Green Park, Youghal
02881	Youghal Lighthouse. Freestanding single-bay two stage lighthouse, built 1810, on a circular plan retaining original aspect with single-bay single-stage domed lantern on a polygonal plan having limestone walls.	Youghal-Lands	Lighthouse Road, Youghal
02882	Paxes Lane House		Youghal

	Table 2.1.1 Record of Protected Structures			
RPS No	Name of Structure	Townland	Location	
02883	Gallery Pot Hall South Abbey.		1 South Abbey, Youghal	
02884	Regal Cinema. Façade of detached three-bay double height cinema, built c. 1940.	Youghal-Lands	Friar Street, Youghal	
02885	Cougane Barra. Corner-sited semi-detached house, built c. 1880, comprising three-bay three-storey block with recessed single-bay three storey block to the north-west.	Youghal-Lands	Friar Street/ Porters Lane, Youghal	
02886	Windmill Lane. Detached three-bay single-storey with attic house, built c. 1700	Youghal-Lands	Windmill Lane, Youghal	
02887	Detached three-bay two-storey house, built c. 1700.	Youghal-Lands	Windmill Lane, Youghal	
02888	Loughnan Antiques. Attached three-bay three-storey former house, built c. 1800, now in use as shop.	Youghal-Lands	South Main Street, Youghal	
02889	Terraced two-bay three-storey house built c. 1800, formerly in use as shop.	Youghal-Lands	South Main Street, Youghal	
02890	Michael T. Murphy. Terraced two-bay three-storey former house, built c. 1800, now in use as shop.	Youghal-Lands	South Main Street, Youghal	
02891	Maggie May's.  Detached seven-bay three-storey pub, built c. 1800, formerly in use as houses.	Youghal-Lands	South Main Street, Youghal	
02892	Semi-detached three-bay two-sto- rey former cinema, built c. 1930.	Youghal-Lands	Friar Street, Youghal	
02893	Michael Ahern Constituency Office. Semi-detached four-bay two-sto- rey house, built c. 1900, also in use as office with double shopfront to ground floor.	Youghal-Lands	Friar Street, Youghal	
02894	Eglington Terrace. End-of-terrace two-bay three-sto- rey house, built c. 1800.	Youghal-Lands	Friar Street, Youghal	
02895	Eglington Terrace. Terraced two-bay three-storey house, built c. 1800. Pitched slate roof with rendered chimneystacks.	Youghal-Lands	Friar Street, Youghal	
02896	Eglington Terrace. End-of-terrace two-bay three-sto- rey house, built c. 1800. Pitched slate roof with rendered chimneystacks.	Youghal-Lands	Friar Street, Youghal	



Table 2.1.1 Record of Protected Structures			
RPS No	Name of Structure	Townland	Location
02897	Methodist Church. Freestanding gable-fronted Methodist church, built c. 1900.	Youghal-Lands	Friar Street, Youghal
02898	Semi-detached three-bay two-sto- rey with attic storey house, built c. 1880.	Youghal-Lands	Friar Street, Youghal
02899	The Moorings. Attached three-bay two-storey with dormer attic house, built c. 1880.	Youghal-Lands	Friar Street, Youghal
02900	Devonview. Semi-detached three-bay two-sto- rey house, built c. 1820.	Youghal-Lands	Friar Street, Youghal
02901	Rosscarrig. Semi-detached two-bay three-sto-rey house, built c. 1800, one of a pair with structure to south-east.	Youghal-Lands	Friar Street, Youghal
02902	Assumpta. Semi-detached two-bay three-sto-rey house, built c. 1800, one of a pair with structure to north-west.	Youghal-Lands	Friar Street, Youghal
02903	Detached double-pile five-bay two storey house with attic storey, built c. 1860.	Youghal-Lands	Strand Street, Youghal
02904	Attached five-bay three-storey house, built c. 1800. Pitched slate roof with rendered chimneystack.	Youghal-Lands	The Mall, Youghal
02905	Ferryview Attached two-bay three-storey with attic storey house, built c. 1800.	Youghal-Lands	The Mall, Youghal
02906	Ferryview Attached two-bay three-storey with attic storey house, built c. 1800, forming one of a pair with the structure to the north-west.	Youghal-Lands	The Mall, Youghal
02907	Freestanding carved bas-relief, erected 1953, depicting the Virgin and Child with fleur-de-lis motifs to background.	Youghal-Lands	South Abbey, Youghal
02908	Loreto Convent.  Detached six-bay two-storey over basement former house, built c. 1880.	Knockaverry	O'Brien Place, Youghal
02909	Loreto Convent.  Detached eleven-bay two-storey former school, built c. 1900.	Knockaverry	The Cliff, Youghal
02910	Semi-detached, L-plan, three-bay, three-storey over basement house, built c.1870.	Youghal-Lands	Lighthouse Road, Youghal

Table 2.1.1 Record of Protected Structures			
RPS No	Name of Structure	Townland	Location
02911	Semi-detached, L-plan, three-bay, three-storey over basement house, built c.1870.	Youghal-Lands	Lighthouse Road, Youghal
02912	Semi-detached two-bay three-sto- rey house, built c. 1870, having canted end-bay.	Youghal-Lands	Lighthouse Road, Youghal
02913	Semi-detached two-bay three-sto- rey house, built c. 1870, having canted end-bay.	Youghal-Lands	Lighthouse Road, Youghal
02914	Semi-detached three-bay three-storey house, built c. 1870.	Youghal-Lands	Lighthouse Road, Youghal
02915	Semi-detached three-bay three-storey house, built c. 1870.	Youghal-Lands	Lighthouse Road, Youghal
02916	Semi-detached three-bay two-sto- rey house, built c. 1860.	Youghal-Lands	Lighthouse Road, Youghal
02917	Semi-detached three-bay two-sto- rey house, built c. 1860.	Youghal-Lands	Lighthouse Road, Youghal
02918	End-of-terrace two-bay three-sto- rey house, built c. 1850.	Youghal-Lands	Gibraltar Terrace 6 Moll Goggin's Corner, Youghal
02919	Terraced two-bay three-storey house, built c. 1850. Pitched slate roof with rendered chimneystacks.	Youghal-Lands	Gibraltar Terrace 5 Moll Goggin's Corner, Youghal
02920	Terraced two-bay three-storey house, built c. 1850. Pitched slate roof with rendered chimneystacks.	Youghal-Lands	Gibraltar Terrace 4 Moll Goggin's Corner, Youghal
02921	Terraced two-bay three-storey house, built c. 1850. Pitched slate roof with rendered chimneystacks.	Youghal-Lands	Gibraltar Terrace 3 Moll Goggin's Corner, Youghal
02922	Terraced two-bay three-storey house, built c. 1850. Pitched slate roof with rendered chimney-stacks	Youghal-Lands	Gibraltar Terrace 2 Moll Goggin's Corner, Youghal
02923	End-of-terrace two-bay three-sto- rey house, built c. 1850. Pitched slate roof with rendered chimney- stacks.	Youghal-Lands	Gibraltar Terrace 1 Moll Goggin's Corner, Youghal
02924	End-of-terrace three-bay two-sto- rey house, built c. 1820. Hipped slate roof with render cornice having bracket course.	Knockaverry	Knockaverry Strand, Youghal
02925	Terraced four-bay three-storey house and shop, built c. 1810. Pitched slate roof with rendered chimneystacks.	Knockaverry	Knockaverry Strand, Youghal
02926	Cast-iron post box, c.1930, with P. & E. insignia set in painted rendered wall.	Knockaverry	Knockaverry Strand, Youghal

	Table 2.1.1 Record of Protected Structures			
RPS No	Name of Structure	Townland	Location	
02927	Semi-detached three-bay two-sto- rey house, built c. 1850 (now one property with 2824).		Merville South, Youghal	
02928	Semi-detached three-bay two-sto- rey house, built c. 1850 (now one property with 2823).		Merville South, Youghal	
02929	End-of-terrace three-bay two-sto- rey house, built c. 1910, having canted end-bays.	Seafield	Knockaverry Strand/ Summer Hill House, Youghal	
02930	Terraced two-bay two-storey house, built c. 1905, having canted east end-bay.	Seafield	Summer Hill Villas/ Knockaverry Strand, Youghal	
02931	Terraced two-bay two-storey house, built c. 1905, having shared porch to front with central glazed pediment.	Youghal-Lands	Summer Hill Villas/ Knockaverry Strand, Youghal	
02932	Terraced two-bay two-storey house, built c. 1905, having shared porch to front with central glazed pediment.	Youghal-Lands	Summer Hill Villas/ Knockaverry Strand, Youghal	
02933	End-of terrace two-bay two-storey house, built c. 1905, having canted end-bay.	Seafield	Summer Hill Villas. 4 Knockaverry Strand, Youghal	
02934	Semi-detached two-bay three-sto- rey house, built c. 1890. Having pedimented canted end-bays and wrought-and-cast-iron balcony to first floor.	Seafield	Knockaverry Strand, Youghal	
02935	Semi-detached two-bay three-sto- rey house, built c. 1910. Having pedimented canted end-bays and wrought-and-cast-iron balcony to first floor.	Seafield	Knockaverry Strand, Youghal	
02936	End-of-terrace two-bay two-storey house, built c. 1920, having canted end-bay.	Seafield	Knockaverry Strand, Youghal	
02937	Semi-detached four-bay two-sto- rey house, built c. 1890. Bay win- dow and recessed entrance block with projecting entrance bay.	Knockaverry	Knockaverry Lodge, Rectory Road, Youghal	
02938	Semi-detached four-bay two-sto- rey house, built c. 1890. Bay win- dow and recessed entrance block with projecting entrance bay.	Knockaverry	Rectory Road, Youghal	
02939	Semi-detached four-bay two-sto- rey house, built c. 1890, with double-height bay window.	Knockaverry	Averleigh, Rectory Road, Youghal	

Table 2.1.1 Record of Protected Structures			
RPS No	Name of Structure	Townland	Location
02940	Semi-detached four-bay two-sto- rey house, built c. 1890. Bay win- dow and recessed entrance block with projecting entrance bay.	Knockaverry	Rectory Road, Youghal
02941	The Rectory.  Detached four-bay two-storey former rectory, built c. 1860, now in use as a private house.	Knockaverry	Rectory Road Youghal
02942	Detached ten-bay three-storey former theatre, built c. 1920, now in use as a restaurant.	Williamstown	Youghal
02943	Detached three-bay two-bay house, built c. 1860, having porch to front, extensions to rear and lean-to to east elevation.	Williamstown	Front Strand, Youghal
02944	Youghal Railway Station. Detached nine-bay single-storey former railway station, built c. 1860, having six-bay, single-storey wings to gable ends.	Williamstown	Front Strand, Youghal
02945	Youghal Railway Station. Detached single-bay single-storey built c. 1860. Pitched slate roof with timber finial and brick chimneystack.	Williamstown	Front Strand, Youghal
02946	End-of-terrace four-bay two-storey house, built c. 1860, having gabled end-bays with canted-bay to front elevation, east end.	Williamstown	Front Strand, Youghal
02947	Terraced four-bay two-storey house, built c. 1860, having gabled endbays.	Williamstown	Front Strand, Youghal
02948	Anchorage. Terraced four-bay two-storey house, built c. 1860, having gabled end-bays.	Williamstown	Front Strand, Youghal
02949	Terraced four-bay two-storey house, built c. 1860, having gabled end-bays.	Williamstown	Front Strand, Youghal
02950	Bay View. End-of-terrace four-bay two-storey house, built c. 1860, having gabled end-bays with canted-bay to front elevation, west-end.	Williamstown	Front Strand, Youghal
02951	Oceanville. Semi-detached four-bay two-sto-rey house, built c. 1870, having gabled, canted end-bay to front elevation, east-end and gable fronted porch to front.	Williamstown	Front Strand, Youghal

Table 2.1.1 Record of Protected Structures			
RPS No	Name of Structure	Townland	Location
02952	Semi-detached four-bay two-sto- rey house, built c. 1870, having gabled, canted end-bay to front elevation, west-end and gable fronted porch to front.	Williamstown	Front Strand, Youghal
02953	Semi-detached four-bay two-sto- rey house, built c. 1870, having gabled, canted end-bay to front elevation, west-end and gable fronted porch to front.	Williamstown	Front Strand, Youghal
02954	Semi-detached four-bay two-sto- rey house, built c. 1870, having gabled, canted end-bay to front elevation, east-end and gable fronted porch to front.	Williamstown	Front Strand, Youghal
02955	The Beaches. Semi-detached two-bay two-storey house, built c. 1890, having gabled and canted end-bay to front elevation, west-end.	Williamstown	Youghal
02956	Semi-detached two-bay two-storey house, built c. 1890, having gabled and canted end-bay to front elevation, east-end.	Williamstown	Front Strand, Youghal
02957	Capel View. Detached four-bay two-storey house, built c. 1870, having gabled and canted end-bay to front eleva- tion, west-end.	Williamstown	Front Strand, Youghal
02958	Maryville. Detached four-bay two-storey house, built c. 1870, having gabled and canted end-bay to front eleva- tion, east-end.	Williamstown	Front Strand, Youghal
02959	Semi-detached five-bay two-sto- rey house, built c. 1870, having gabled end-bay to front elevation, east-end.	Claycastle	Front Strand, Youghal
02960	Barview. Semi-detached five-bay two-sto-rey house, built c. 1870, having gabled end-bay to front elevation, west-end.	Claycastle	Front Strand, Youghal
02961	Semi-detached three-bay two-sto- rey over basement house, built c. 1870, having gabled end-bay with portico to front elevation, north-end.	Claycastle	Front Strand, Youghal
02962	Semi-detached three-bay two-sto- rey over basement house, built c. 1870, having gabled end-bay with portico to front elevation, north-end.	Claycastle	Front Strand, Youghal


Table 2.1.1 Record of Protected Structures				
RPS No	Name of Structure	Townland	Location	
02963	Semi-detached three-bay two-sto- rey over basement house, built c. 1860, having gabled end-bay to front elevation, north-end.	Claycastle	Front Strand, Youghal	
02964	Semi-detached three-bay two-sto- rey over basement house, built c. 1860, having gabled end-bay to front elevation, north-end.	Claycastle	Front Strand, Youghal	
02965	Strand House. Detached four-bay three-storey over basement house, built c. 1860, having double gables and portico to front elevation, and gabled, canted end-bays to south and rear elevations.	Claycastle	Front Strand, Youghal	
02965	Beach House. Detached four-bay two-storey over basement house, built c. 1860, having gabled and canted end-bays to front elevation, east-end.	Claycastle	Front Strand, Youghal	
02966	Detached four-bay two-storey over basement house, built c. 1860, having gabled and canted end-bay to front elevation, west-end.	Claycastle	Front Strand, Youghal	
02967	Detached four-bay two-storey house, built c. 1860, having gabled and canted end-bay to front elevation, east-end.	Claycastle	Front Strand, Youghal	
02968	Detached four-bay two-storey house, built c. 1860, having gabled and canted end-bay to front elevation, east-end.	Claycastle	Front Strand, Youghal	
02969	Seafield House. Detached five-bay two-storey house, built c. 1820. Pitched slate roof with rendered chimneystacks, render ridge capping and copings and red brick eaves course.	Youghal-Lands	Youghal	
02970	Ballycotton Mills. Wall mounted carved bas-relief, erected c. 1950. Depicting woman with basket of cotton, lengths of material and industrial machinery.	Youghal-Lands	Youghal	
02971	Seafield Fabrics. Wall mounted T-Shaped carved limestone relief, erected c.1950, depicting woman working a loom, with spools of thread to either side.	Youghal-Lands	Youghal	
02972	Capstone Bridge Early 18th century bridge constructed of drystone masonary and a unique example of vernacular engineering.	Toormore	Goleen	

Table 2.1.1 Record of Protected Structures			
RPS No	Name of Structure	Townland	Location
02973	Kilnagleary Bridge Early 19th century, single arched masonary bridge.	Kilnagleary	Carrigaline
02974	Bridge near Kilnagleary Early 19th century, single arched masonary bridge.	Kilnagleary	Carrigaline
02975	Ballyrisode House Detached L-plan three-bay two storey house with gables to each bay, built c. 1890, having recessed central bay and balcony.	Ballyrisode	Mizen Head
02976	Rock Island House Detached irregular-plan two storey house, built in several phases. Comprising four-bay two-storey block with later gablet and box window additions, built c. 1800, gable-fronted single-bay single storey terminating block to north, and having L-plan block with gablets and box window, c. 1860, attached to the southwest.	Rock Island	Mizen Head
02977	Leamcon House Detached T-plan three-bay three storey former country house, built c. 1810, with earlier house forming part of return to rear (north-east).	Leamcon	Mizen Head
02978	St. Multose Church Freestanding cruciform-plan Church of Ireland church with crypt, commenced c.1190, with various later additions and alter- ations, including upper-stage of bell tower. Renovated, remod- elled and extended throughout eighteenth, nineteenth and twentieth centuries.	Townplots.	Church Street, Kinsale.
02979	Church of the Most Holy Rosary Catholic Church. Freestanding gable-fronted double-height Roman Catholic church, built 1896.	Townparks	St Mary Road, Midleton.
02980	Post box Wall-mounted cast-iron post box, c.1905, with Edward VII crown and royal insignia. Rectan- gular aperture and display panel. Set in entrance sweep walls.	Knocknamuck	Bantry

Table 2.1.1 Record of Protected Structures				
RPS No	Name of Structure	Townland	Location	
02981	Postbox Cast-iron wall-mounted post box, c.1890, with V.R. insignia and raised crown motif. Rectan- gular aperture and display panel. Set into wall of commercial premises at corner of Barrack Street and Main Street.	Barrack Street, Townlots	Bantry	
02982	Water pump (1) Traditional water pump adjacent to Sheep's Head Pub.	Carrig	Durrus Village	
02983	Water pump (2) Traditional water pump adjacent to Carrigboy National School.	Carrig	Durrus Village	
02984	Water pump (3) Traditional water pump at Wise- man's Green.	Carrig	Durrus Village	
02985	Water pump (4) Traditional water pump at adjoining R591 at entrance to the village.	Carrig	Durrus Village	
02986	Sea Fort House Detached T-plan 5-bay 2 storey former country house built in 1760,	Croagh	Mizen Head	
02987	Lacken Roe Bridge Single arched road bridge over road built in 1811.	Ballynaroon	Glounthaune	
02988	Belvelly Bridge Triple- arch hump-bank road bridge built in 1803 over Belvelly Channel.	Belvelly	Belvelly	
02989	Glounthaune School house Early 20th century school build- ing	Johnstown	Glounthaune	
02990	Abbeyville Veterinary Clinic (for- mer railway warehouse/ station) Former railway warehouse/ sta- tion built in c.1900. Particularly notable for its use of corrugated iron.	Carrigaline Middle	Carrigaline	
02991	Former Fever Hospital	Brigown	Mitchelstown	
02992	Detached former bridewell – Three-bay, 2-storey structure built c.1835	Brigown	Mitchelstown	
02993	Barrett's Forge - Single storey, L-shaped structure	Terrysland	Carrigtwohill	

Table 2.1.1 Record of Protected Structures			
RPS No	Name of Structure	Townland	Location
02994	Waterpump (5)  Traditional Water Pump within open single storey enclosure at Murreagh	Murreagh	Durrus
02995	Baltimore Former Railway Station and Signal Post- Detached eight- bay single and two storey former railway station and free-standing railway signal post; built 1893	Baltimore	Baltimore





# CHAPTER 2 ARCHITECTURAL CONSERVATION AREAS

## **Chapter 2 Architectural Conservation Areas**


## Introduction

- 2.1.1 The overall planning policy for the built environment of the County is set out in **Volume One, Chapter 16 Built and Cultural Heritage** of which the specific policy for Architectural Conservation Areas (ACAs) is set out in Section 16.3, and objectives HE 16-17 "Areas of Special Planning Control" and HE 16-18 "Architectural Conservation Areas".
- 2.1.2 The list of ACAs are set out in Table 2.2.1 and their locations are shown on the CDP Map Browser in <u>Volume Six Maps</u> of this Plan.

Table 2.2.1: Architectural Conservation Areas	
Ballydehob	Ballydehob Conservation Area
Ballyhooly	Ballyhooly Castle Conservation Area
Ballyhooly	Lower Ballyhooly Conservation Area
Ballyhooly	Ballyhooly Castle Conservation Area
Bandon	Barretts Hill Conservation Area
Bandon	Christchurch Conservation Area
Bandon	South Main Street Conservation Area
Bandon	St. Peters Conservation Area
Bandon	Irishtown Conservation Area
Bandon	Knockbrogan East Conservation Area
Bandon	Castlebernard Conservation Area
Bantry	Public and Commercial Centre Conservation Area
Bantry	Battack Street Conservation Area
Bantry	Chapel Conservation Area
Buttevant	Buttevant Conservation Area
Castlelyons	Castlelyons Conservation Area
Castlemartyr	Castlemartyr Conservation Area
Castletownroche	Chapel Road Conservation Area
Castletownroche	Main Street Conservation Area
Castletownroche	Castlewidenham Conservation Area
Castletownsend	Castletownsend Conservation Area
Charleville	Charleville Conservation Area
Churchtown	Churchtown Conservation Area
Churchtown	Burton Park Conservation Area
Clonakilty	Clonakilty Conservation Area
Cloyne	Cloyne Conservation Area
Cobh	Cobh Conservation Areas
Doneraile	Convent View Conservation Area
Doneraile	Doneraile Court Conservation Area



Table 2.2.1: Architectural Conservation Areas		
Fermoy	Fermoy Conservation Area	
Glenville	Glenville Conservation Area	
Haulbowline Island	Haulbowline Conservation Area	
Kanturk	Greenane Conservation Area	
Kanturk	St. Mary's Conservation Area	
Killeagh	Killeagh Conservation Area	
Kinsale	Kinsale Conservation Area	
Ladysbridge	Ladysbridge Conservation Area	
Macroom	Macroom Conservation Area	
Mallow	Main Street Conservation Area	
Mallow	Spa Glen Conservation Area	
Mallow	Bearforest Conservation Area	
Midleton	Midleton Conservation Areas	
Millstreet	Drishane Conservation Area	
Mitchelstown	Mitchelstown Conservation Area	
Monkstown	Upper Monkstown Conservation Area	
Monkstown	Lower Monkstown Conservation Area	
Passage West	Passage West Conservation Area	
Rosscarbery	New Town Conservation Area	
Rosscarbery	Roasscarbery Conservation Area	
Skibbereen	Skibbereen Conservation Area	
Timoleague	Abbeyview Conservation Area	
Youghal	Youghal Conservation Areas	



# CHAPTER 3 NATURE CONSERVATION SITES

## **Chapter 3 Nature Conservation Sites**

## Introduction

3.1.1 The overall planning policies for nature conservation sites in County Cork are set out in <u>Volume One, Chapter 15</u>
<u>Biodiversity and Environment</u>. The lists of designated sites in County Cork are set out below in the following order;
Special Areas of Conservation (SACs), Special Protection Areas (SPAs), Natural Heritage Areas (NHAs), proposed
Natural Heritage Areas (pNHAs), and Geological Sites. The lists of EU sites, pNHAs and NHAs have been compiled from
National Parks and Wildlife Service data. The locations of the SACs, SPAs, NHAs and pNHAs are shown on the CDP Map
Browser in <u>Volume Six Maps</u> of this Plan.

## **European Sites Within County Cork**

	Table 2.3.1: European Sites within County Cork			
Site Code	Site Name	Qualifying Interests	Conservation Objectives	
0077	Ballymacoda (Clon-priest and Pillmore) SAC	<ul> <li>Estuaries [1130]</li> <li>Mudflats and sand-flats not covered by seawater at low tide [1140]</li> <li>Salicornia and other annuals colonising mud and sand [1310]</li> <li>Atlantic salt meadows (Glauco-Puccinellietalia maritimae) [1330]</li> <li>Mediterranean salt meadows (Juncetalia maritimi) [1410] *</li> <li>*listed but not included in Conservation Objectives document.</li> </ul>	To maintain the favourable conservation condition of the following habitats:  • Estuaries; • Mudflats and sandflats not covered by seawater at low tide  • Atlantic salt meadows (Glauco-Puccinellietalia)  and to restore the favourable conservation condition of the following habitat:  • Salicornia and other annuals colonising mud and sand  NPWS Conservation Objectives, Version 2, Feb 2015	



	Table 2.3.1: European Sites within County Cork			
Site Code	Site Name	Qualifying Interests	Conservation Objectives	
		Old sessile oak woods with llex and Blech- num in the British Isles [91A0]	To maintain the favourable conservation condition of the following habitats and species:	
0090	Glengarriff Harbour and Woodland SAC	<ul> <li>Alluvial forests with Alnus glutinosa and Fraxinus excelsior (Alno-Padion, Alnion incanae, Salicion albae) [91E0]</li> <li>Geomalacus mac- ulosus (Kerry Slug) [1024]</li> <li>Rhinolophus hip- posideros (Lesser Horseshoe Bat) [1303]</li> <li>Lutra lutra (Otter)</li> </ul>	<ul> <li>Old sessile oak woods with Ilex and Blechnum in the British Isles [91A0];</li> <li>Alluvial forests with Alnus glutinosa and Fraxinus excelsior (Alno-Padion, Alnion incanae, Salicion albae) [91E0];</li> <li>Geomalacus maculosus (Kerry Slug) [1024];</li> <li>Rhinolophus hipposideros (Lesser Horseshoe Bat) [1303];</li> <li>Lutra lutra (Otter) [1355];</li> <li>Phoca vitulina (Common Seal) [1365]</li> </ul>	
		<ul><li>[1355]</li><li>Phoca vitulina (Common Seal) [1365]</li></ul>	NPWS Conservation Objectives, Version 1, May 2015	

Table 2.3.1: European Sites w			within County Cork
Site Code	Site Name	Qualifying Interests	Conservation Objectives
0091	Clonakilty Bay SAC	<ul> <li>Mudflats and sand-flats not covered by seawater at low tide [1140]</li> <li>Annual vegetation of drift lines [1210]</li> <li>Embryonic shifting dunes [2110]</li> <li>Shifting dunes along the shoreline with Ammophila arenaria (white dunes) [2120]</li> <li>Fixed coastal dunes with herbaceous vegetation (grey dunes) [2130]</li> <li>Atlantic decalcified fixed dunes (Calluno-Ulicetea) [2150]</li> </ul>	To maintain the favourable conservation condition of the following habitats:  • Mudflats and sandflats not covered by seawater at low tide [1140];  • Annual vegetation of drift lines [1210];  • Embryonic shifting dunes [2110];  • Shifting dunes along the shoreline with Ammophila arenaria (white dunes) [2120];  • Atlantic decalcified fixed dunes (Calluno-Ulicetea) [2150];  and to restore the favourable conservation condition of the following habitat:  • Fixed coastal dunes with herbaceous vegetation (grey dunes) [2130]  NPWS Conservation Objectives, Version 1, May 2014

	Table 2.3.1: European Sites within County Cork			
Site Code	Site Name	Qualifying Interests	Conservation Objectives	
0093	Caha Mountains SAC	<ul> <li>Oligotrophic waters containing very few minerals of sandy plains (Littorelletalia uniflorae) [3110]</li> <li>Natural dystrophic lakes and ponds [3160]</li> <li>Northern Atlantic wet heaths with Erica tetralix [4010]</li> <li>European dry heaths [4030]</li> <li>Alpine and Boreal heaths [4060]</li> <li>Species-rich Nardus grasslands, on siliceous substrates in mountain areas (and submountain areas, in Continental Europe) [6230]</li> <li>Blanket bogs (* if active bog) [7130]</li> <li>Siliceous scree of the montane to snow levels (Androsacetalia alpinae and Galeopsietalia ladani) [8110]</li> <li>Calcareous rocky slopes with chasmophytic vegetation [8210]</li> <li>Siliceous rocky slopes with chasmophytic vegetation [8220]</li> <li>Geomalacus maculosus (Kerry Slug) [1024]</li> <li>Trichomanes speciosum (Killarney Fern) [1421]</li> </ul>	To maintain the favourable conservation condition of the following habitats and species:  • Oligotrophic waters containing very few minerals of sandy plains (Littorelletalia uniflorae) [3110]  • Natural dystrophic lakes and ponds [3160]  • Alpine and Boreal heaths [4060]  • Geomalacus maculosus (Kerry Slug) [1024]  • Trichomanes speciosum (Killarney Fern) [1421]  and to restore the favourable conservation condition of the following habitats:  • Northern Atlantic wet heaths with Erica tetralix [4010]  • European dry heaths [4030]  • Species-rich Nardus grasslands, on siliceous substrates in mountain areas (and submountain areas, in Continental Europe) [6230]  • Blanket bogs (* if active bog) [7130]  • Siliceous scree of the montane to snow levels (Androsacetalia alpinae and Galeopsietalia ladani) [8110]  • Calcareous rocky slopes with chasmophytic vegetation [8210]  • Siliceous rocky slopes with chasmophytic vegetation [8220]	

Table 2.3.1: European Sites within County Cork			within County Cork
Site Code	Site Name	Qualifying Interests	Conservation Objectives
0097	Lough Hyne Nature Reserve & Environs SAC	<ul> <li>Large shallow inlets and bays [1160]</li> <li>Reefs [1170]</li> <li>European Dry Heaths {4030}</li> <li>Submerged or partially submerged sea caves [8330]</li> <li>Alluvial forests with Alnus glutinosa and Fraxinus excelsior (Alno-Padion, Alnion incanae, Salicion albae).</li> </ul>	To maintain the favourable conservation condition of the following habitats:  • Large shallow inlets and bays [1160]  • Reefs [1170]  • Submerged or partially submerged sea caves [8330]  NPWS Conservation Objectives Version 1, August 2014
0101	Roaringwater Bay and Islands SAC	<ul> <li>Large shallow inlets and bays [1160]</li> <li>Reefs [1170]</li> <li>Vegetated sea cliffs of the Atlantic and Baltic coasts [1230]</li> <li>European dry heaths [4030]</li> <li>Submerged or partially submerged sea caves [8330]</li> <li>Phocoena phocoena (Harbour Porpoise) [1351]</li> <li>Lutra lutra (Otter) [1355]</li> <li>Halichoerus grypus (Grey Seal) [1364]</li> </ul>	To maintain the favourable conservation condition of the following habitats:  • Large shallow inlets and bays [1160];  • Reefs [1170];  • Vegetated sea cliffs of the Atlantic and Baltic coasts [1230];  • European dry heaths [4030];  • Submerged or partially submerged sea caves [8330];  • Phocoena phocoena (Harbour Porpoise) [1351];  • Halichoerus grypus (Grey Seal) [1364];  and to restore the favourable conservation condition of the following species:  • Lutra lutra (Otter) [1355]  NPWS Conservation Objectives Version 1, July 2011

	Table 2.3.1: European Sites within County Cork			
Site Code	Site Name	Qualifying Interests	Conservation Objectives	
0102	Sheep's Head SAC	<ul> <li>Northern Atlantic wet heaths with Erica tetralix [4010]</li> <li>European dry heaths [4030]</li> <li>Geomalacus maculosus (Kerry Slug) [1024]</li> </ul>	To maintain the favourable conservation condition of the Annex I habitats and Annex II species for which this SAC has been selected:  • Northern Atlantic wet heaths with Erica tetralix [4010]  • European dry heaths [4030]  • Geomalacus maculosus (Kerry Slug) [1024]  NPWS Conservation Objectives Version 1, March 2021	
0106	St. Gobnet's Wood SAC	Old sessile oak woods with llex and Blechnum in the British Isles [91A0]	To restore the favourable conservation condition of the Annex I habitat for which the SAC has been selected:  • Old sessile oak woods with Ilex and Blechnum in the British Isles [91A0]  NPWS Conservation Objectives Version 1, January 2021	
0108	The Gearagh SAC	<ul> <li>Water courses of plain to montane levels with the Ranunculion fluitantis and Callitricho-Batrachion vegetation [3260]</li> <li>Rivers with muddy banks with Chenopodion rubri p.p. and Bidention p.p. vegetation [3270]</li> <li>Old sessile oak woods with Ilex and Blechnum in the British Isles [91A0]</li> <li>Alluvial forests with Alnus glutinosa and Fraxinus excelsior (Alno-Padion, Alnion incanae, Salicion albae) [91E0]</li> <li>Lutra lutra (Otter) [1355]</li> </ul>	<ul> <li>To maintain the favourable conservation condition of the following habitats and species:</li> <li>Water courses of plain to montane levels with the Ranunculion fluitantis and Callitricho-Batrachion vegetation [3260]</li> <li>Rivers with muddy banks with Chenopodion rubri p.p. and Bidention p.p. vegetation [3270]</li> <li>Old sessile oak woods with Ilex and Blechnum in the British Isles [91A0]</li> <li>Alluvial forests with Alnus glutinosa and Fraxinus excelsior (Alno-Padion, Alnion incanae, Salicion albae) [91E0]</li> <li>Lutra lutra (Otter) [1355]</li> <li>NPWS Conservation Objectives Version 1, September 2016</li> </ul>	

	Table 2.3.1: European Sites within County Cork		
Site Code	Site Name	Qualifying Interests	Conservation Objectives
0109	Three Castle Head to Mizen Head SAC	<ul> <li>Vegetated sea cliffs of the Atlantic and Baltic coasts [1230]</li> <li>European dry</li> </ul>	To maintain the favourable conservation condition of the following habitats:  • Vegetated sea cliffs of the Atlantic and Baltic coasts [1230]  • European dry heaths [4030]
		heaths [4030]	NPWS Conservation Objectives Version 1, November 2016

hin County Cork
Conservation Objectives
omaintain the favourable conservation condition of the following abitats and species:  Water courses of plain to montane levels with the Ranunculion fluitantis and Callitricho-Batrachion vegetation [3260]  Juniperus communis formations on heaths or calcareous grasslands [5130]  Calaminarian grasslands of the Violetalia calaminariae [6130]  Geomalacus maculosus (Kerry Slug) [1024]  Petromyzon marinus (Sea Lamprey) [1095]  Lampetra planeri (Brook Lamprey) [1099]  Salmo salar (Salmon) [1106]  Rhinolophus hipposideros (Lesser Horseshoe Bat) [1303]  Lutra lutra (Otter) [1355]  Trichomanes speciosum (Killarney Fern) [1421]  Najas flexilis (Slender Naiad) [1833]  and to restore the favourable conservation condition of the following habitats and species:  Oligotrophic waters containing very few minerals of sandy plains (Littorelletalia uniflorae) [3110]  Oligotrophic to mesotrophic standing waters with vegetation of the Littorelletea uniflorae and/or Isoeto-Nanojuncetea [3130]  Northern Atlantic wet heaths with Erica tetralix [4010]  European dry heaths [4030]  Alpine and Boreal heaths [4060]  Molinia meadows on calcareous, peaty or clayey-silt-laden soils (Molinion caeruleae) [6410]  Blanket bogs (* if active bog) [7130]  Depressions on peat substrates of the Rhynchosporion [7150]  Old sessile oak woods with llex and Blechnum in the British Isles [91A0]  Alluvial forests with Alnus glutinosa and Fraxinus excelsior (Alno-Padion, Alnion incanae, Salicion albae) [91E0]  Taxus baccata woods of the British Isles [91J0]
in ne

	Table 2.3.1: European Sites within County Cork				
Site Code	Site Name	Qualifying Interests	Conservation Objectives		
		Mudflats and sand- flats not covered by seawater at low tide [1140]	To maintain the favourable conservation condition of the following habitats for:		
		<ul> <li>Perennial vegetation of stony banks [1220]</li> </ul>	Mudflats and sandflats not covered by seawater at low tide [1140]		
		<ul> <li>Salicornia and other annuals colonising mud and sand [1310]</li> </ul>	Perennial vegetation of stony banks [1220]		
		Atlantic salt meadows	<ul> <li>Salicornia and other annuals colonising mud and sand [1310]</li> </ul>		
1040		(Glauco-Puccinel- lietalia maritimae) [1330]	• European dry heaths [4030]		
	Barley Cove to Ballyrisode Point SAC	<ul> <li>Mediterranean salt meadows (Juncetalia maritimi) [1410]</li> </ul>	and to restore the favourable conservation condition of the following habitats:		
		<ul> <li>Shifting dunes along the shoreline with Ammophila arenaria (white dunes) [2120]</li> </ul>	Atlantic salt meadows (Glauco-Puccinellietalia maritimae) [1330]		
		Fixed coastal dunes     with herbaceous veg-	<ul> <li>Mediterranean salt meadows (Juncetalia maritimi) [1410]</li> </ul>		
		etation (grey dunes) [2130]	<ul> <li>Shifting dunes along the shoreline with Ammophila arenaria (white dunes) [2120]</li> </ul>		
			• European dry heaths [4030]	<ul> <li>Fixed coastal dunes with herbaceous vegetation (grey dunes) [2130]</li> </ul>	
		<ul> <li>Petalophyllum ralfsii (Petalwort) [1395]*</li> </ul>			
			NPWS Conservation Objectives Version 1 September 2014		
		*not included in conservation objectives			

	Table 2.3.1: European Sites within County Cork			
Site Code	Site Name	Qualifying Interests	Conservation Objectives	
1043	Cleanderry Wood SAC	<ul> <li>Old sessile oak woods with llex and Blech- num in the British Isles [91A0]</li> <li>Trichomanes specio- sum (Killarney Fern) [1421]</li> </ul>	To maintain conservation condition of the Annex I habitat and the Annex II species for which the SAC has been selected:  • Old sessile oak woods with Ilex and Blechnum in the British Isles [91A0]  • Trichomanes speciosum (Killarney Fern) [1421]  NPWS Conservation Objectives Version 1, March 2021	
1058	Great Island Channel SAC	<ul> <li>Mudflats and sand-flats not covered by seawater at low tide [1140]</li> <li>Atlantic salt meadows (Glauco-Puccinellietalia maritimae) [1330]</li> </ul>	To maintain the favourable conservation condition of the following habitat:  • Mudflats and sandflats not covered by seawater at low tide [1140]  and to restore the favourable conservation condition of the following habitat:  • Atlantic salt meadows (Glauco-Puccinellietalia maritimae) [1330]  NPWS Conservation Objectives Version 1 June 2014	

	Table 2.3.1: European Sites within County Cork			
Site Code	Site Name	Qualifying Interests	Conservation Objectives	
1061	Kilkeran Lake and Cas- tlefreke Dunes SAC	<ul> <li>Coastal lagoons [1150] *</li> <li>Embryonic shifting dunes [2110]</li> <li>Shifting dunes along the shoreline with Ammophila arenaria (white dunes) [2120]</li> <li>Fixed coastal dunes with herbaceous veg- etation (grey dunes) [2130]</li> </ul>	To maintain the favourable conservation condition of the following habitats:  • Embryonic shifting dunes [2110]  • Shifting dunes along the shoreline with Ammophila arenaria (white dunes) [2120]  and to restore the favourable conservation condition of the following habitats  • Coastal lagoons [1150] *  • Fixed coastal dunes with herbaceous vegetation (grey dunes) [2130]  NPWS Conservation Objectives Version 1, December 2016	
1070	Myross Wood SAC	• Trichomanes speciosum (Killarney Fern) [1421]	To maintain the favourable conservation condition of the Annex I species for which the SAC has been selected:  • Trichomanes speciosum (Killarney Fern) [1421]  NPWS Conservation Objectives Version 1, December 2020	

	Table 2.3.1: European Sites within County Cork			
Site Code	Site Name	Qualifying Interests	Conservation Objectives	
1230	Courtmacsherry Estuary SAC	<ul> <li>Estuaries [1130]</li> <li>Mudflats and sand-flats not covered by seawater at low tide [1140]</li> <li>Annual vegetation of drift lines [1210]</li> <li>Perennial vegetation of stony banks [1220]</li> <li>Salicornia and other annuals colonising mud and sand [1310]</li> <li>Atlantic salt meadows (Glauco-Puccinellietalia maritimae) [1330]</li> <li>Mediterranean salt meadows (Juncetalia maritimi) [1410]</li> <li>Embryonic shifting dunes [2110]</li> <li>Shifting dunes along the shoreline with Ammophila arenaria (white dunes) [2120]</li> <li>Fixed coastal dunes with herbaceous vegetation (grey dunes) [2130]</li> </ul>	To maintain the favourable conservation condition of the following habitats:  • Estuaries [1130] • Mudflats and sandflats not covered by seawater at low tide [1140] • Annual vegetation of drift lines [1210] • Perennial vegetation of stony banks [1220] • Mediterranean salt meadows (Juncetalia maritimi) [1410] • Embryonic shifting dunes [2110] • Shifting dunes along the shoreline with Ammophila arenaria (white dunes) [2120] • Fixed coastal dunes with herbaceous vegetation (grey dunes) [2130]  and to restore the favourable conservation condition of the following habitats:  • Salicornia and other annuals colonising mud and sand [1310] • Atlantic salt meadows (Glauco-Puccinellietalia maritimae) [1330]  NPWS Conservation Objectives Version 1 July 2014	

	Table 2.3.1: European Sites within County Cork			
Site Code	Site Name	Qualifying Interests	Conservation Objectives	
1547	Castletownshend SAC	• Trichomanes speciosum (Killarney Fern) [1421]	To maintain or restore the favourable conservation condition of the Annex I habitat(s) and/or the Annex II species for which the SAC has been selected:  • Trichomanes speciosum (Killarney Fern) [1421]  NPWS Conservation Objectives Generic Version 7.0, April 2020	
1873	Derryclogher (Knock-boy) Bog SAC	• Blanket bogs (* if active bog) [7130]	To restore the favourable conservation condition of the following habitat:  • Blanket bogs (* if active bog) [7130]  NPWS Conservation Objectives Version, May 2017	

	Table 2.3.1: European Sites within County Cork			
Site Code	Site Name	Qualifying Interests	Conservation Objectives	
1879	Glanmore Bog SAC	<ul> <li>Oligotrophic waters containing very few minerals of sandy plains (Littorelletalia uniflorae) [3110]</li> <li>Water courses of plain to montane levels with the Ranunculion fluitantis and Callitricho-Batrachion vegetation [3260]</li> <li>Northern Atlantic wet heaths with Erica tetralix [4010]</li> <li>Species-rich Nardus grasslands, on siliceous substrates in mountain areas (and submountain areas, in Continental Europe) [6230]</li> <li>Blanket bogs (* if active bog) [7130]</li> <li>Margaritifera margaritifera (Freshwater Pearl Mussel) [1029]</li> <li>Trichomanes speciosum (Killarney Fern) [1421]</li> </ul>	<ul> <li>To maintain the favourable conservation condition of the following habitats and species:</li> <li>Oligotrophic waters containing very few minerals of sandy plains (Littorelletalia uniflorae) [3110]</li> <li>Water courses of plain to montane levels with the Ranunculion fluitantis and Callitricho-Batrachion vegetation [3260]</li> <li>Trichomanes speciosum (Killarney Fern) [1421]</li> <li>and to restore the favourable conservation condition of the following habitats and species:</li> <li>Northern Atlantic wet heaths with Erica tetralix [4010]</li> <li>Species-rich Nardus grasslands, on siliceous substrates in mountain areas (and submountain areas, in Continental Europe) [6230]</li> <li>Blanket bogs (* if active bog) [7130]</li> <li>Margaritifera margaritifera (Freshwater Pearl Mussel) [1029]</li> <li>NPWS Conservation Objectives Ref: Version 1, July 2017</li> </ul>	
1890	Mullaghanish Bog SAC	• Blanket bogs (* if active bog) [7130]	To restore the favourable conservation condition of the following habitat:  • Blanket bogs (* if active bog) [7130]  NPWS Conservation Objectives Version 1, May 2017	



Table 2.3.1: European Sites within County Cork			
Site Code	Site Name	Qualifying Interests	Conservation Objectives
2036	Ballyhoura Mountains SAC	<ul> <li>Northern Atlantic wet heaths with Erica tetralix [4010]</li> <li>European dry heaths [4030]</li> <li>Blanket bogs (* if active bog) [7130]</li> </ul>	To restore the favourable conservation condition of the following habitats:  • Northern Atlantic wet heaths with Erica tetralix [4010]  • European dry heaths [4030]  • Blanket bogs (* if active bog) [7130]  NPWS Conservation Objectives Version 1, August 2016
2037	Carrigeenamronety Hill SAC	<ul> <li>European dry heaths [4030]</li> <li>Trichomanes speciosum (Killarney Fern) [1421]</li> </ul>	To maintain the favourable conservation condition of the Annex I habitat and the Annex II species for which this SAC has been selected:  • European dry heaths [4030]  • Trichomanes speciosum (Killarney Fern) [1421]  NPWS Conservation Objectives Ref: Generic Version 1, Feb 2021

	Table 2.3.1: European Sites within County Cork			
Site Code	Site Name	Qualifying Interests	Conservation Objectives	
2158	Kenmare River SAC	<ul> <li>Large shallow inlets and bays [1160]</li> <li>Reefs [1170]</li> <li>Perennial vegetation of stony banks [1220]</li> <li>Vegetated sea cliffs of the Atlantic and Baltic coasts [1230]</li> <li>Atlantic salt meadows (Glauco-Puccinellietalia maritimae) [1330]</li> <li>Mediterranean salt meadows (Juncetalia maritimi) [1410]</li> <li>Shifting dunes along the shoreline with Ammophila arenaria (white dunes) [2120]</li> <li>Fixed coastal dunes with herbaceous vegetation (grey dunes) [2130]</li> <li>European dry heaths [4030]</li> <li>Juniperus communis formations on heaths or calcareous grasslands [5130] *</li> <li>Calaminarian grasslands of the Violetalia calaminariae [6130]</li> <li>Submerged or partially submerged sea caves [8330]</li> <li>Vertigo angustior (Narrow-mouthed Whorl Snail) [1014]</li> <li>Rhinolophus hipposideros (Lesser Horseshoe Bat) [1303]</li> <li>Lutra lutra (Otter) [1355]</li> <li>Phoca vitulina (Common Seal) [1365]</li> <li>*Not included in conservation objectives</li> </ul>	To maintain the favourable conservation condition of the following habitats and species:  Large shallow inlets and bays [1160]  Reefs [1170]  Perennial vegetation of stony banks [1220]  Vegetated sea cliffs of the Atlantic and Baltic coasts [1230]  Atlantic salt meadows (Glauco-Puccinellietalia maritimae) [1330]  Mediterranean salt meadows (Juncetalia maritimi) [1410]  Shifting dunes along the shoreline with Ammophila arenaria (white dunes) [2120]  Fixed coastal dunes with herbaceous vegetation (grey dunes) [2130]  European dry heaths [4030]  Calaminarian grasslands of the Violetalia calaminariae [6130]  Submerged or partially submerged sea caves [8330]  Vertigo angustior (Narrow-mouthed Whorl Snail) [1014]  Rhinolophus hipposideros (Lesser Horseshoe Bat) [1303]  Phoca vitulina (Common Seal) [1365]  and to restore the favourable conservation condition of the following species:  Lutra lutra (Otter) [1355]  NPWS Conservation Objectives Version, April 2013	

Site Code    Site Name   Qualifying Interests   Conservation Objectives			Table 2.3.1: European Sites	within County Cork
covered by sea water all the time [1110]  Estuaries [1130]  Mudflats and sandflats not covered by seawater at low tide [1140]  Coastal lagoons [1150]  Large shallow inlets and bays [1160]  Reefs [1170]  Perennial vegetation of stony banks [1220]  Vegetated sea cliffs of the Atlantic and Baltic coasts [1230]  Salicornia and other annuals colonising mud and sand [1310]  Atlantic salt meadows (Glauco-Puccinellicials maritime) [1330]  Mediterranean salt meadows (Juncetalial maritimi) [1410]  Mediterranean salt meadows (Juncetalial maritimis and Callitricho-Batrachion vegetation [1520]  Mediterranean salt meadows (Juncetalial maritimis and Callitricho-Batrachion vegetation [1520]  Mediterranean salt meadows on calcareous, peaty or clayey-silt-laden soils (Molinion caeruleae) [6410]  Lampetra fluviatilis (River Lamprey) [1095]  Lampetra fluviatilis (River Lamprey) [1095]  Mediter		Site Name	Qualifying Interests	Conservation Objectives
<ul> <li>Lampetra fluviatilis (River Lamprey) [1099]</li> <li>Salmo salar (Salmon) [1106]</li> <li>Tursiops truncatus (Common Bottlenose Dolphin) [1349]</li> <li>Lutra lutra (Otter) [1355]</li> <li>Alluvial forests with Alnus glutinosa and Fraxinus excelsior (Alno-Padion, Alnion incanae, Salicion albae) [91E0]</li> <li>NPWS Conservation Objectives: Version 1.0, August 2012</li> </ul>	2165		covered by sea water all the time [1110]  Estuaries [1130]  Mudflats and sandflats not covered by seawater at low tide [1140]  Coastal lagoons [1150]  Large shallow inlets and bays [1160]  Reefs [1170]  Perennial vegetation of stony banks [1220]  Vegetated sea cliffs of the Atlantic and Baltic coasts [1230]  Salicornia and other annuals colonising mud and sand [1310]  Atlantic salt meadows (Glauco-Puccinellietalia maritimae) [1330]  Mediterranean salt meadows (Juncetalia maritimi) [1410]  Water courses of plain to montane levels with the Ranunculion fluitantis and Callitricho-Batrachion vegetation [3260]  Molinia meadows on calcareous, peaty or clayey-silt-laden soils (Molinion caeruleae) [6410]  Alluvial forests with Alnus glutinosa and Fraxinus excelsior (Alno-Padion, Alnion incanae, Salicion albae) [91E0]  Margaritifera margaritifera (Freshwater Pearl Mussel) [1029]  Petromyzon marinus (Sea Lamprey) [1095]  Lampetra planeri (Brook Lamprey) [1096]  Lampetra fluviatilis (River Lamprey) [1099]  Salmo salar (Salmon) [1106]  Tursiops truncatus (Common Bottlenose Dolphin) [1349]	lowing habitats and species: Sandbanks which are slightly covered by sea water all the time [1110]  Bestuaries [1130] Mudflats and sandflats not covered by seawater at low tide [1140]  Large shallow inlets and bays [1160]  Reefs [1170]  Perennial vegetation of stony banks [1220]  Vegetated sea cliffs of the Atlantic and Baltic coasts [1230]  Salicornia and other annuals colonising mud and sand [1310]  Water courses of plain to montane levels with the Ranunculion fluitantis and Callitricho-Batrachion vegetation [3260]  Molinia meadows on calcareous, peaty or clayey-silt-laden soils (Molinion caeruleae) [6410]  Lampetra planeri (Brook Lamprey) [1096]  Lampetra fluviatilis (River Lamprey) [1099]  Tursiops truncatus (Common Bottlenose Dolphin) [1349]  and to restore the favourable conservation condition of the following habitats and species:  Margaritifera margaritifera (Freshwater Pearl Mussel) [1029]  Petromyzon marinus (Sea Lamprey) [1095]  Salmo salar (Salmon) [1106]  Coastal lagoons [1150]  Atlantic salt meadows (Glauco-Puccinellietalia maritimae) [1330]  Lutra lutra (Otter) [1355]  Mediterranean salt meadows (Juncetalia maritimi) [1410]  Alluvial forests with Alnus glutinosa and Fraxinus excelsior (Alno-Padion, Alnion incanae, Salicion albae) [91E0]

	Table 2.3.1: European Sites within County Cork		
Site Code	Site Name	Qualifying Interests	Conservation Objectives
2170	Blackwater River (Cork/Waterford) SAC	<ul> <li>Estuaries [1130]</li> <li>Mudflats and sandflats not covered by seawater at low tide [1140]</li> <li>Perennial vegetation of stony banks [1220]</li> <li>Salicornia and other annuals colonising mud and sand [1310]</li> <li>Atlantic salt meadows (Glauco-Puccinellietalia maritimae) [1330]</li> <li>Mediterranean salt meadows (Juncetalia maritimi) [1410]</li> <li>Water courses of plain to montane levels with the Ranunculion fluitantis and Callitricho-Batrachion vegetation [3260]</li> <li>Old sessile oak woods with llex and Blechnum in the British Isles [91A0]</li> <li>Alluvial forests with Alnus glutinosa and Fraxinus excelsior (Alno-Padion, Alnion incanae, Salicion albae) [91E0]</li> <li>Margaritifera margaritifera (Freshwater Pearl Mussel) [1029]</li> <li>Austropotamobius pallipes (White-clawed Crayfish) [1092]</li> <li>Petromyzon marinus (Sea Lamprey) [1095]</li> <li>Lampetra planeri (Brook Lamprey) [1096]</li> <li>Lampetra fluviatilis (River Lamprey) [1099]</li> <li>Alosa fallax fallax (Twaite Shad) [1103]</li> <li>Salmo salar (Salmon) [1106]</li> <li>Lutra lutra (Otter) [1355]</li> <li>Trichomanes speciosum (Killarney Fern) [1421]</li> </ul>	To maintain the favourable conservation condition of the following habitats and species:  Estuaries [1130]  Mudflats and sandflats not covered by seawater at low tide [1140]  Perennial vegetation of stony banks [1220]  Salicornia and other annuals colonising mud and sand [1310]  Mediterranean salt meadows (Juncetalia maritimi) [1410]  Water courses of plain to montane levels with the Ranunculion fluitantis and Callitricho-Batrachion vegetation [3260]  Austropotamobius pallipes (White-clawed Crayfish) [1092]  Lampetra planeri (Brook Lamprey) [1096]  Lampetra fluviatilis (River Lamprey) [1099]  Salmo salar (Salmon) [1106]  Trichomanes speciosum (Killarney Fern) [1421]  and to restore the favourable conservation condition of the following habitats and species:  Atlantic salt meadows (Glauco-Puccinellietalia maritimae) [1330]  Old sessile oak woods with llex and Blechnum in the British Isles [91A0]  Alluvial forests with Alnus glutinosa and Fraxinus excelsior (Alno-Padion, Alnion incanae, Salicion albae) [91E0]  Margaritifera margaritifera (Freshwater Pearl Mussel) [1029]  Petromyzon marinus (Sea Lamprey) [1095]  Alosa fallax fallax (Twaite Shad) [1103]  Lutra lutra (Otter) [1355]  The status of Taxus baccata woods of the British Isles as a qualifying Annex I habitat for the Blackwater River (Cork/Waterford) SAC is currently under review.  NPWS Conservation Objectives Version 1.0, Date: July 2012

	Table 2.3.1: European Sites within County Cork			
Site Code	Site Name	Qualifying Interests	Conservation Objectives	
2171	Bandon River SAC	<ul> <li>Water courses of plain to montane levels with the Ranunculion fluitantis and Callitricho-Batrachion vegetation [3260]</li> <li>Alluvial forests with Alnus glutinosa and Fraxinus excelsior (Alno-Padion, Alnion incanae, Salicion albae) [91E0]</li> <li>Margaritifera margaritifera (Freshwater Pearl Mussel) [1029]</li> <li>Lampetra planeri (Brook Lamprey) [1096]</li> </ul>	To restore the favourable conservation condition of the following Annex I habitat and the Annex II species for which this SAC has been selected:  • Water courses of plain to montane levels with the Ranunculion fluitantis and Callitricho-Batrachion vegetation [3260]  • Alluvial forests with Alnus glutinosa and Fraxinus excelsior (Alno-Padion, Alnion incanae, Salicion albae) [91E0]  • Margaritifera margaritifera (Freshwater Pearl Mussel) [1029]  To maintain the favourable conservation condition of the following Annex II species for which this SAC has been selected:  • Lampetra planeri (Brook Lamprey) [1096]  NPWS Conservation Objectives Version 1, August 2019	
2189	Farranamanagh Lough SAC	Coastal lagoons [1150]     Perennial vegetation     of stony banks [1220]	To maintain the favourable conservation condition of the following habitat:  • Coastal lagoons [1150]  and to restore the favourable conservation condition of the following habitat:  • Perennial vegetation of stony banks [1220]  NPWS Conservation Objectives: Version 1 January 2018	

Table 2.3.1: European Sites within County Cork			
Site Code	Site Name	Qualifying Interests	Conservation Objectives
2280	Dunbeacon Shingle SAC	Perennial vegetation of stony banks [1220]	To maintain the favourable conservation condition of the following habitat:  • Perennial vegetation of stony banks [1220]  NPWS Conservation Objectives Version 1, December 2017
2281	Reen Point Shingle SAC	Perennial vegetation of stony banks [1220]	To maintain the favourable conservation condition of the following habitat:  • Perennial vegetation of stony banks [1220]  NPWS Conservation Objectives Version 1, Date November 2017
4021	Old Head of Kinsale SPA	<ul> <li>Kittiwake (Rissa tridactyla) [A188]</li> <li>Guillemot (Uria aalge) [A199]</li> </ul>	To maintain or restore the favourable conservation condition of bird species listed as Special Conservation Interests for this SPA:  • Kittiwake (Rissa tridactyla) [A188]  • Guillemot (Uria aalge) [A199]  NPWS Conservation Objectives Generic Version 9.0, Jan 2022

Table 2.3.1: European Sites within County Cork			
Site Code	Site Name	Qualifying Interests	Conservation Objectives
4022	Ballycotton Bay SPA	<ul> <li>Teal (Anas crecca) [A052]</li> <li>Ringed Plover (Charadrius hiaticula) [A137]</li> <li>Golden Plover (Pluvialis apricaria) [A140]</li> <li>Grey Plover (Pluvialis squatarola) [A141]</li> <li>Lapwing (Vanellus vanellus) [A142]</li> <li>Black-tailed Godwit (Limosa limosa) [A156]</li> <li>Bar-tailed Godwit (Limosa lapponica) [A157]</li> <li>Curlew (Numenius arquata) [A160]</li> <li>Turnstone (Arenaria interpres) [A169]</li> <li>Common Gull (Larus canus) [A182]</li> <li>Lesser Black-backed Gull (Larus fuscus) [A183]</li> <li>Wetland and Waterbirds [A999]</li> </ul>	To maintain the favourable conservation condition of the following bird species:  • Teal (Anas crecca) [A052]  • Ringed Plover (Charadrius hiaticula) [A137]  • Golden Plover (Pluvialis apricaria) [A140]  • Grey Plover (Pluvialis squatarola) [A141]  • Lapwing (Vanellus vanellus) [A142]  • Black-tailed Godwit (Limosa limosa) [A156]  • Bar-tailed Godwit (Limosa lapponica) [A157]  • Curlew (Numenius arquata) [A160]  • Turnstone (Arenaria interpres) [A169]  • Common Gull (Larus canus) [A182]  • Lesser Black-backed Gull (Larus fuscus) [A183]  and to maintain the favourable conservation condition of the wetland habitat in Ballycotton Bay SPA as a resource for the regularly occurring migratory birds that utilise it.  NPWS Conservation Objectives: Version 1, August 2014

	Table 2.3.1: European Sites within County Cork			
Site Code	Site Name	Qualifying Interests	Conservation Objectives	
4023	Ballymacoda Bay SPA	<ul> <li>Wigeon (Anas penelope) [A050]</li> <li>Teal (Anas crecca) [A052]</li> <li>Ringed Plover (Charadrius hiaticula) [A137]</li> <li>Golden Plover (Pluvialis apricaria) [A140]</li> <li>Grey Plover (Pluvialis squatarola) [A141]</li> <li>Lapwing (Vanellus vanellus) [A142]</li> <li>Sanderling (Calidris alba) [A144]</li> <li>Dunlin (Calidris alpina) [A149]</li> <li>Black-tailed Godwit (Limosa limosa) [A156]</li> <li>Bar-tailed Godwit (Limosa lapponica) [A157]</li> <li>Curlew (Numenius arquata) [A160]</li> <li>Redshank (Tringa totanus) [A162]</li> <li>Turnstone (Arenaria interpres) [A169]</li> <li>Black-headed Gull (Chroicocephalus ridibundus) [A179]</li> <li>Common Gull (Larus canus) [A182]</li> <li>Lesser Black-backed Gull (Larus fuscus) [A183]</li> <li>Wetland and Waterbirds [A999]</li> </ul>	To maintain the favourable conservation condition of the following bird species:  • Wigeon (Anas penelope) [A050]  • Teal (Anas crecca) [A052]  • Ringed Plover (Charadrius hiaticula) [A137]  • Golden Plover (Pluvialis apricaria) [A140]  • Grey Plover (Pluvialis squatarola) [A141]  • Lapwing (Vanellus vanellus) [A142]  • Sanderling (Calidris alba) [A144]  • Dunlin (Calidris alpina) [A149]  • Black-tailed Godwit (Limosa limosa) [A156]  • Bar-tailed Godwit (Limosa lapponica) [A157]  • Curlew (Numenius arquata) [A160]  • Redshank (Tringa totanus) [A162]  • Turnstone (Arenaria interpres) [A169]  • Black-headed Gull (Chroicocephalus ridibundus) [A179]  • Common Gull (Larus canus) [A182]  • Lesser Black-backed Gull (Larus fuscus) [A183]  and  • to maintain the favourable conservation condition of the wetland habitat in Ballymacoda Bay SPA as a resource for the regularly occurring migratory birds that utilise it.	

Table 2.3.1: European Sites within County Cork			
Site Code	Site Name	Qualifying Interests	Conservation Objectives
4028	Blackwater Estuary SPA	<ul> <li>Wigeon (Anas penelope) [A050]</li> <li>Golden Plover (Pluvialis apricaria) [A140]</li> <li>Lapwing (Vanellus vanellus) [A142]</li> <li>Dunlin (Calidris alpina) [A149]</li> <li>Black-tailed Godwit (Limosa limosa) [A156]</li> <li>Bar-tailed Godwit (Limosa lapponica) [A157]</li> <li>Curlew (Numenius arquata) [A160]</li> <li>Redshank (Tringa totanus) [A162]</li> <li>Wetland and Waterbirds [A999]</li> </ul>	To maintain the favourable conservation condition of the following bird species:  • Wigeon (Anas penelope) [A050]  • Golden Plover (Pluvialis apricaria) [A140]  • Lapwing (Vanellus vanellus) [A142]  • Dunlin (Calidris alpina) [A149]  • Black-tailed Godwit (Limosa limosa) [A156]  • Bar-tailed Godwit (Limosa lapponica) [A157]  • Curlew (Numenius arquata) [A160]  • Redshank (Tringa totanus) [A162]  and to maintain the favourable conservation condition of the wetland habitat in the Blackwater Estuary SPA as a resource for the regularly occurring migratory birds that utilise it  NPWS Conservation Objectives Version 1.0, May 2012

Table 2.3.1: European Sites within County Cork			
Site Code Site Name Qualifying Interests Conserv	vation Objectives		
ruficollis] [A004]  Great Crested Grebe (Podiceps cristatus) [A005]  Cormorant (Phalacrocorax carbo) [A017]  Grey Heron (Ardea cinerea) [A028]  Shelduck (Tadorna tadorna) [A048]  Wigeon (Anas penelope) [A050]  Teal (Anas crecca) [A052]  Pintail (Anas acuta) [A054]  Shoveler (Anas clypeata) [A056]  Red-breasted Merganser (Mergus serrator) [A069]  Oystercatcher (Haematopus ostralegus) [A130]  Golden Plover (Pluvialis apricaria) [A140]  Grey Plover (Pluvialis squatarola) [A140]  Lapwing (Vanellus vanellus) [A142]  Dunlin (Calidris alpina) [A149]  Black-tailed Godwit (Limosa limosa) [A156]  Bar-tailed Godwit (Limosa lapponica) [A157]  Curlew (Numenius arquata) [A160]  Redshank (Tringa totanus) [A152]  Common Gull (Larus canus) [A182]  Lesser Black-backed Gull (Larus canus) [A182]  Lesser Black-backed Gull (Larus canus) [A182]  Lesser Black-backed Gull (Larus canus) [A182]  Common Tern (Sterna hirundo)	ain the favourable conservation condition of the fold species in Cork Harbour SPA:  abe (Tachybaptus ruficollis) [A004]  Crested Grebe (Podiceps cristatus) [A005]  arant (Phalacrocorax carbo) [A017]  deron (Ardea cinerea) [A028]  ack (Tadorna tadorna) [A048]  an (Anas penelope) [A050]  anas crecca) [A052]  (Anas acuta) [A054]  der (Anas clypeata) [A056]  areasted Merganser (Mergus serrator) [A069]  areasted Merganser (Mergus serrator) [A069]  areatcher (Haematopus ostralegus) [A130]  an Plover (Pluvialis apricaria) [A140]  alover (Pluvialis squatarola) [A141]  ang (Vanellus vanellus) [A142]  (Calidris alpina) [A149]  tailed Godwit (Limosa lamosa) [A156]  alieled Godwit (Limosa laponica) [A157]  areaded Gull (Chroicocephalus ridibundus) [A179]  and Gull (Larus canus) [A182]  and Gull (Larus canus) [A182]  and Gull (Larus canus) [A193]  aintain the favourable conservation condition of the nabitat in Cork Harbour SPA as a resource for the regularing migratory birds that utilise it conservation Objectives Version 1, December 2014  and as a qualifying interest but is listed in conservation of Section 1, December 2014		

Table 2.3.1: European Sites within County Cork			
Site Code	Site Name	Qualifying Interests	Conservation Objectives
4066	Bull and the Cow Rocks SPA	<ul> <li>Storm Petrel (Hydrobates pelagicus) [A014]</li> <li>Gannet (Morus bassanus) [A016]</li> <li>Puffin (Fratercula arctica) [A204]</li> </ul>	To maintain or restore the favourable conservation condition of bird species listed as Special Conservation Interests for this SPA:  • Storm Petrel (Hydrobates pelagicus) [A014]  • Gannet (Morus bassanus) [A016]  • Puffin (Fratercula arctica) [A204]  NPWS Conservation Objectives, Generic Version 9, Jan 2022
4081	Clonakilty Bay SPA	<ul> <li>Shelduck (Tadorna tadorna) [A048]</li> <li>Dunlin (Calidris alpina) [A149]</li> <li>Black-tailed Godwit (Limosa limosa) [A156]</li> <li>Curlew (Numenius arquata) [A160]</li> <li>Wetland and Waterbirds [A999]</li> </ul>	To maintain the favourable conservation condition of the following bird species:  • Shelduck (Tadorna tadorna) [A048]  • Dunlin (Calidris alpina) [A149]  • Black-tailed Godwit (Limosa limosa) [A156]  • Curlew (Numenius arquata) [A160]  and to maintain the favourable conservation condition of the wetland habitat as a resource for the regularly occurring migratory birds that utilise it.  NPWS Conservation Objectives, Version 1, October 2014

	Table 2.3.1: European Sites within County Cork			
Site Code	Site Name	Qualifying Interests	Conservation Objectives	
4094	Blackwater Callows SPA	<ul> <li>Whooper Swan (Cygnus cygnus) [A038]</li> <li>Wigeon (Anas penelope) [A050]</li> <li>Teal (Anas crecca) [A052]</li> <li>Black-tailed Godwit (Limosa limosa) [A156]</li> <li>Wetland and Waterbirds [A999]</li> </ul>	To maintain or restore the favourable conservation condition of bird species listed as Special Conservation Interests for this SPA:  • Whooper Swan (Cygnus cygnus) [A038]  • Wigeon (Anas penelope) [A050]  • Teal (Anas crecca) [A052]  • Black-tailed Godwit (Limosa limosa) [A156]  and to maintain or restore the favourable condition of the wetland habitat as a resource for the regularly occurring migratory waterbirds that utilise it.  NPWS Conservation Objectives Generic Version 9, Jan 2022	
4095	Kilcolman Bog SPA	<ul> <li>Whooper Swan (Cygnus cygnus) [A038]</li> <li>Teal (Anas crecca) [A052]</li> <li>Shoveler (Anas clypeata) [A056]</li> <li>Wetland and Waterbirds [A999]</li> </ul>	To maintain or restore the favourable conservation condition of bird species listed as Special Conservation Interests for this SPA:  • Whooper Swan (Cygnus cygnus) [A038]  • Teal (Anas crecca) [A052]  • Shoveler (Anas clypeata) [A056]  and to maintain or restore the favourable condition of the wetland habitat at as a resource for the regularly occurring migratory waterbirds that utilise it.  NPWS Conservation Objectives, Generic Version 9, Jan 2022	

	Table 2.3.1: European Sites within County Cork			
Site Code	Site Name	Qualifying Interests	Conservation Objectives	
4109	The Gearagh SPA	<ul> <li>Wigeon (Anas penelope) [A050]</li> <li>Teal (Anas crecca) [A052]</li> <li>Mallard (Anas platyrhynchos) [A053]</li> <li>Coot (Fulica atra) [A125]</li> <li>Wetland and Waterbirds [A999]</li> </ul>	To maintain or restore the favourable conservation condition of bird species listed as Special Conservation Interests for this SPA:  • Wigeon (Anas penelope) [A050]  • Teal (Anas crecca) [A052]  • Mallard (Anas platyrhynchos) [A053]  • Coot (Fulica atra) [A125]  and to maintain or restore the favourable condition of the wetland habitat as a resource for the regularly occurring migratory waterbirds that utilise it.  NPWS Conservation Objectives, Generic Version 9, Jan 2022	
4124	Sovereign Islands SPA	Cormorant (Phalacro- corax carbo) [A017]	To maintain or restore the favourable conservation condition of bird species listed as Special Conservation Interests for this SPA:  • Cormorant (Phalacrocorax carbo) [A017]  NPWS Conservation Objectives, Generic Version 9, Jan 2022	

	Table 2.3.1: European Sites within County Cork			
Site Code	Site Name	Qualifying Interests	Conservation Objectives	
4155	Beara Peninsula SPA	<ul> <li>Fulmar (Fulmarus glacialis) [A009]</li> <li>Chough (Pyrrhocorax pyrrhocorax) [A346]</li> </ul>	To maintain or restore the favourable conservation condition of bird species listed as Special Conservation Interests for this SPA:  • Fulmar (Fulmarus glacialis) [A009]  • Chough (Pyrrhocorax pyrrhocorax) [A346]  NPWS Conservation Objectives, Generic Version 9, Jan 2022	
4156	Sheeps Head to Toe Head SPA	<ul> <li>Peregrine (Falco peregrinus) [A103]</li> <li>Chough (Pyrrhocorax pyrrhocorax) [A346]</li> </ul>	To maintain or restore the favourable conservation condition of bird species listed as Special Conservation Interests for this SPA:  • Peregrine (Falco peregrinus) [A103]  • Chough (Pyrrhocorax pyrrhocorax) [A346]  NPWS Conservation Objectives, Generic Version 9, Jan 2022	
4161	Stacks to Mullagha- reirk Mountains, West Limerick Hills and Mountain Eagle SPA	Hen Harrier (Circus cyaneus) [A082]	To maintain or restore the favourable conservation condition of bird species listed as Special Conservation Interests for this SPA:  • Hen Harrier (Circus cyaneus) [A082]  NPWS Conservation Objectives, Generic Version 9, Jan 2022	

Table 2.3.1: European Sites within County Cork			
Site Code	Site Name	Qualifying Interests	Conservation Objectives
4162	Mullaghanish to Musheramore Moun- tains SPA	• Hen Harrier (Circus cyaneus) [A082]	To maintain or restore the favourable conservation condition of bird species listed as Special Conservation Interests for this SPA:  • Hen Harrier (Circus cyaneus) [A082]  NPWS Conservation Objectives, Generic Version, 9, Jan 2022
4190	Galley Head to Duneen Point SPA	Chough (Pyrrhocorax pyrrhocorax) [A346]	To maintain or restore the favourable conservation condition of bird species listed as Special Conservation Interests for this SPA:  • Chough (Pyrrhocorax pyrrhocorax) [A346]  NPWS Conservation Objectives, Generic Version 9, Jan 2022
4191	Seven Heads SPA	Chough (Pyrrhocorax pyrrhocorax) [A346]	To maintain or restore the favourable conservation condition of bird species listed as Special Conservation Interests for this SPA:  • Chough (Pyrrhocorax pyrrhocorax) [A346]  NPWS Conservation Objectives, Generic Version 9, Jan 2022

	Table 2.3.1: European Sites within County Cork			
Site Code	Site Name	Qualifying Interests	Conservation Objectives	
4219	Courtmacsherry Bay SPA	<ul> <li>Great Northern Diver (Gavia immer) [A003]</li> <li>Shelduck (Tadorna tadorna) [A048]</li> <li>Wigeon (Anas penelope) [A050]</li> <li>Red-breasted Merganser (Mergus serrator) [A069]</li> <li>Golden Plover (Pluvialis apricaria) [A140]</li> <li>Lapwing (Vanellus vanellus) [A142]</li> <li>Dunlin (Calidris alpina) [A149]</li> <li>Black-tailed Godwit (Limosa limosa) [A156]</li> <li>Bar-tailed Godwit (Limosa lapponica) [A157]</li> <li>Curlew (Numenius arquata) [A160]</li> <li>Black-headed Gull (Chroicocephalus ridibundus) [A179]</li> <li>Common Gull (Larus canus) [A182]</li> <li>Wetland and Waterbirds [A999]</li> </ul>	To maintain the favourable conservation condition of the following bird species:  • Great Northern Diver (Gavia immer) [A003]  • Shelduck (Tadorna tadorna) [A048]  • Wigeon (Anas penelope) [A050]  • Red-breasted Merganser (Mergus serrator) [A069]  • Golden Plover (Pluvialis apricaria) [A140]  • Lapwing (Vanellus vanellus) [A142]  • Dunlin (Calidris alpina) [A149]  • Black-tailed Godwit (Limosa limosa) [A156]  • Bar-tailed Godwit (Limosa lapponica) [A157]  • Curlew (Numenius arquata) [A160]  • Black-headed Gull (Chroicocephalus ridibundus) [A179]  • Common Gull (Larus canus) [A182]  and to maintain the favourable conservation condition of the wetland habitat a resource for the regularly occurring migratory birds that utilise it  NPWS Conservation Objectives, Version 1, October 2014	

# **European Sites Within 15km of County Cork**

	Table 2.3.2 European Sites within 15km of County Cork			
Site Code	Site Name	Qualifying Interests	Conservation Objectives	
0353	Old Domestic Buildings, Dro- more SAC	• Rhinolophus hip- posideros (Less- er Horseshoe Bat) [1303]	To maintain the favourable conservation condition of the following species:  • Rhinolophus hipposideros (Lesser Horseshoe Bat) [1303]  NPWS Conservation Objectives, Version 1, September 2018	
0364	Kilgarvan Ice House SAC	• Rhinolophus hip- posideros (Less- er Horseshoe Bat) [1303]	To maintain the favourable conservation condition of the following species:  • Rhinolophus hipposideros (Lesser Horseshoe Bat) [1303]  NPWS Conservation Objectives, Version 1, November 2018	

	Table 2.3.2 European Sites within 15km of County Cork			
Site Code	Site Name	Qualifying Interests	Conservation Objectives	
0646	Galtee Mountains SAC	<ul> <li>Northern Atlantic wet heaths with Erica tetralix [4010]</li> <li>European dry heaths [4030]</li> <li>Alpine and Boreal heaths [4060]</li> <li>Species-rich Nardus grasslands, on siliceous substrates in mountain areas (and submountain areas, in Continental Europe) [6230]</li> <li>Blanket bogs (* if active bog) [7130]</li> <li>Siliceous scree of the montane to snow levels (Androsacetalia alpinae and Galeopsietalia ladani) [8110]</li> <li>Calcareous rocky slopes with chasmophytic vegetation [8210]</li> <li>Siliceous rocky slopes with chasmophytic vegetation [8220]</li> </ul>	To restore the favourable conservation condition of the following habitats:  • Northern Atlantic wet heaths with Erica tetralix [4010]  • European dry heaths [4030]  • Alpine and Boreal heaths [4060]  • Species-rich Nardus grasslands, on siliceous substrates in mountain areas (and submountain areas, in Continental Europe) [6230]  • Blanket bogs (* if active bog) [7130]  • Siliceous scree of the montane to snow levels (Androsacetalia alpinae and Galeopsietalia ladani) [8110]  • Calcareous rocky slopes with chasmophytic vegetation [8210]  • Siliceous rocky slopes with chasmophytic vegetation [8220]	



	Table 2.3.2 European Sites within 15km of County Cork			
Site Code	Site Name	Qualifying Interests	Conservation Objectives	
1342	Cloonee and In- chiquin Loughs, Uragh Wood SAC	<ul> <li>Oligotrophic waters containing very few minerals of sandy plains (Littorelletalia uniflorae) [3110]</li> <li>Northern Atlantic wet heaths with Erica tetralix [4010]</li> <li>European dry heaths [4030]</li> <li>Siliceous rocky slopes with chasmophytic vegetation [8220]</li> <li>Old sessile oak woods with llex and Blechnum in the British Isles [91A0]</li> <li>Geomalacus maculosus (Kerry Slug) [1024]</li> <li>Rhinolophus hipposideros (Lesser Horseshoe Bat) [1303]</li> <li>Trichomanes speciosum (Killarney Fern) [1421]</li> <li>Najas flexilis (Slender Naiad) [1833]</li> </ul>	<ul> <li>To maintain the favourable conservation condition of the following habitats and species:</li> <li>Oligotrophic waters containing very few minerals of sandy plains (Littorelletalia uniflorae) [3110]</li> <li>Northern Atlantic wet heaths with Erica tetralix</li> <li>European dry heaths [4030]</li> <li>Siliceous rocky slopes with chasmophytic vegetation [8220]</li> <li>Geomalacus maculosus (Kerry Slug) [1024]</li> <li>Najas flexilis (Slender Naiad) [1833]</li> <li>Trichomanes speciosum (Killarney Fern) [1421]</li> <li>and to restore the favourable conservation condition of the following habitat and species</li> <li>Old sessile oak woods with llex and Blechnum in the British Isles [91A0]</li> <li>Rhinolophus hipposideros (Lesser Horseshoe Bat) [1303]</li> <li>NPWS Conservation Objectives Version 1, May 2019</li> </ul>	
1881	Maulagowna Bog SAC	Blanket bogs (* if active bog) [7130]	To restore the favourable conservation condition of the following habitat:  • Blanket bogs (* if active bog) [7130]  NPWS Conservation Objectives Version 1, May 2017	



	Table 2.3.2 European Sites within 15km of County Cork			
Site Code	Site Name	Qualifying Interests	Conservation Objectives	
2041	Old Domestic Building, Curra- glass Wood SAC	<ul> <li>Rhinolophus hip- posideros (Less- er Horseshoe Bat) [1303]</li> </ul>	To restore the favourable conservation condition of the following species  • Rhinolophus hipposideros (Lesser Horseshoe Bat) [1303]  NPWS Conservation Objectives Version 1, August 2018	
2098	Old Domestic Building, Askive Woods SAC	• Rhinolophus hip- posideros (Less- er Horseshoe Bat) [1303]	To maintain the favourable conservation condition of the following species:  • Rhinolophus hipposideros (Lesser Horseshoe Bat) [1303]  NPWS Conservation Objectives Version 1, September 2018	
2123	Ardmore Head SAC	<ul> <li>Vegetated sea cliffs of the Atlantic and Baltic coasts [1230]</li> <li>European dry heaths [4030]</li> </ul>	To maintain the favourable conservation condition of the following habitats:  • Vegetated sea cliffs of the Atlantic and Baltic coasts [1230]  • European dry heaths [4030]  NPWS Conservation Objectives Version 1, November 2016	

	Table 2.3.2 European Sites within 15km of County Cork			
Site Code	Site Name	Qualifying Interests	Conservation Objectives	
2137	Lower River Suir SAC	<ul> <li>Atlantic salt meadows (Glauco-Puccinellietalia maritimae) [1330]</li> <li>Mediterranean salt meadows (Juncetalia maritimi) [1410]</li> <li>Water courses of plain to montane levels with the Ranunculion fluitantis and Callitricho-Batrachion vegetation [3260]</li> <li>Hydrophilous tall herb fringe communities of plains and of the montane to alpine levels [6430]</li> <li>Old sessile oak woods with llex and Blechnum in the British Isles [91A0]</li> <li>Alluvial forests with Alnus glutinosa and Fraxinus excelsior (Alno-Padion, Alnion incanae, Salicion albae) [91E0]</li> <li>Taxus baccata woods of the British Isles [91J0]</li> <li>Margaritifera margaritifera (Freshwater Pearl Mussel) [1029]</li> <li>Austropotamobius pallipes (White-clawed Crayfish) [1092]</li> <li>Petromyzon marinus (Sea Lamprey) [1095]</li> <li>Lampetra planeri (Brook Lamprey) [1096]</li> <li>Lampetra fluviatilis (River Lamprey) [1099]</li> <li>Alosa fallax fallax (Twaite Shad) [1103]</li> <li>Salmo salar (Salmon) [1106]</li> <li>Lutra lutra (Otter) [1355]</li> </ul>	To maintain the favourable conservation condition of the following habitats and species:  Water courses of plain to montane levels with the Ranunculion fluitantis and Callitricho-Batrachion vegetation [3260]  Hydrophilous tall herb fringe communities of plains and of the montane to alpine levels [6430]  Austropotamobius pallipes (White-clawed Crayfish) [1092]  Lutra lutra (Otter) [1355]  and to restore the favourable conservation condition of the following habitats and species  Atlantic salt meadows (Glauco-Puccinellietalia maritimae) [1330]  Mediterranean salt meadows (Juncetalia maritimi) [1410]  Old sessile oak woods with llex and Blechnum in the British Isles [91A0]  Alluvial forests with Alnus glutinosa and Fraxinus excelsior (Alno-Padion, Alnion incanae, Salicion albae) [91E0]  Taxus baccata woods of the British Isles [91J0]  Margaritifera margaritifera (Freshwater Pearl Mussel) [1029]  Petromyzon marinus (Sea Lamprey) [1095]  Lampetra planeri (Brook Lamprey) [1096]  Lampetra fluviatilis (River Lamprey) [1099]  Alosa fallax fallax (Twaite Shad) [1103]  Salmo salar (Salmon) [1106]  NPWS Conservation Objectives, Version 1, March 2017	

	Table 2.3.2 European Sites within 15km of County Cork			
Site Code	Site Name	Qualifying Interests	Conservation Objectives	
2173	Blackwater Riv- er (Kerry) SAC	<ul> <li>European dry heaths [4030]</li> <li>Geomalacus maculosus (Kerry Slug) [1024]</li> <li>Margaritifera margaritifera (Freshwater Pearl Mussel) [1029]</li> <li>Salmo salar (Salmon) [1106]</li> <li>Rhinolophus hipposideros (Lesser Horseshoe Bat) [1303]</li> <li>Lutra lutra (Otter) [1355]</li> </ul>	To maintain the favourable conservation condition of the following habitats and species:  • European dry heaths [4030]  • Geomalacus maculosus (Kerry Slug) [1024]  • Rhinolophus hipposideros (Lesser Horseshoe Bat) [1303]  • Lutra lutra (Otter) [1355]  and to restore the favourable conservation condition of the following species  • Margaritifera margaritifera (Freshwater Pearl Mussel) [1029]  • Salmo salar (Salmon) [1106]  NPWS Conservation Objectives, Version 1, September 2019	
2257	Moanour Moun- tain SAC	<ul> <li>Northern Atlantic wet heaths with Erica tetralix [4010]</li> <li>European dry heaths [4030]</li> </ul>	To maintain the favourable conservation condition of the following habitats:  • Northern Atlantic wet heaths with Erica tetralix [4010]  • European dry heaths [4030]  NPWS Conservation Objectives Version 1, April 2019	

	Table 2.3.2 European Sites within 15km of County Cork			
Site Code	Site Name	Qualifying Interests	Conservation Objectives	
2315	Glanlough Woods SAC	• Rhinolophus hip- posideros (Less- er Horseshoe Bat) [1303]	To restore the favourable conservation condition of the following species:  • Rhinolophus hipposideros (Lesser Horseshoe Bat) [1303]  NPWS Conservation Objectives Version 1, September 2018	
4038	Killarney Na- tional Park SPA	<ul> <li>Merlin (Falco columbarius) [A098]</li> <li>Greenland White-fronted Goose (Anser albifrons flavirostris) [A395]</li> </ul>	To maintain or restore the favourable conservation condition of bird species listed as Special Conservation Interests for this SPA  • Merlin (Falco columbarius) [A098]  • Greenland White-fronted Goose (Anser albifrons flavirostris) [A395]  NPWS Conservation Objectives Generic Version 9, Jan 2022	
4154	Iveragh Penin- sula SPA	<ul> <li>Fulmar (Fulmarus glacialis) [A009]</li> <li>Peregrine (Falco peregrinus) [A103]</li> <li>Kittiwake (Rissa tridactyla) [A188]</li> <li>Guillemot (Uria aalge) [A199]</li> <li>Chough (Pyrrhocorax pyrrhocorax) [A346]</li> </ul>	To maintain or restore the favourable conservation condition of bird species listed as Special Conservation Interests for this SPA  • Fulmar (Fulmarus glacialis) [A009]  • Peregrine (Falco peregrinus) [A103]  • Kittiwake (Rissa tridactyla) [A188]  • Guillemot (Uria aalge) [A199]  • Chough (Pyrrhocorax pyrrhocorax) [A346]  NPWS Conservation Objectives Generic Version 9, Jan 2022	

	Table 2.3.2 European Sites within 15km of County Cork				
Site Code	Site Name	Qualifying Interests	Conservation Objectives		
4175	Deenish Island and Scariff Is- land SPA	<ul> <li>Fulmar (Fulmarus glacialis) [A009]</li> <li>Manx Shearwater (Puffinus puffinus) [A013]</li> <li>Storm Petrel (Hydrobates pelagicus) [A014]</li> <li>Lesser Black-backed Gull (Larus fuscus) [A183]</li> <li>Arctic Tern (Sternaparadisaea) [A194]</li> </ul>	To maintain or restore the favourable conservation condition of bird species listed as Special Conservation Interests for this SPA  • Fulmar (Fulmarus glacialis) [A009]  • Manx Shearwater (Puffinus puffinus) [A013]  • Storm Petrel (Hydrobates pelagicus) [A014]  • Lesser Black-backed Gull (Larus fuscus) [A183]  • Arctic Tern (Sterna paradisaea) [A194]  NPWS Conservation Objectives Generic Version 9, January 2022		
4192	Helvick Head to Ballyquin SPA	<ul> <li>Cormorant (Phalacrocorax carbo)         [A017]</li> <li>Peregrine (Falco peregrinus) [A103]</li> <li>Herring Gull (Larus argentatus) [A184]</li> <li>Kittiwake (Rissa tridactyla) [A188]</li> <li>Chough (Pyrrhocorax pyrrhocorax) [A346]</li> </ul>	To maintain or restore the favourable conservation condition of bird species listed as Special Conservation Interests for this SPA   Cormorant (Phalacrocorax carbo) [A017]  Peregrine (Falco peregrinus) [A103]  Herring Gull (Larus argentatus) [A184]  Kittiwake (Rissa tridactyla) [A188]  Chough (Pyrrhocorax pyrrhocorax) [A346]  NPWS Conservation Objectives Generic Version 9, Jan 2022		

# Natural Heritage Areas and proposed Natural Heritage Areas County Cork

Table 2.3.3: Designated Natural Heritage Areas County Cork			
Site Code	NHA Site Name	Qualifying Interests	
1059	Hungry Hill Bog	Peatlands	
2105	Derreennatra Bog	Peatlands	
2371	Trafrask Bog	Peatlands	
2386	Conigar Bog	Peatlands	
2416	Pulleen Harbour Bog	Peatlands	
2417	Leahill Bog	Peatlands	
2447	Boggeragh Mountains	Peatlands	
2449	Mount Eagle Bogs	Peatlands	

Table 2.3.4: Proposed Natural Heritage Areas County Cork		
Site Code	pNHA Site Name	Features of Interest
0012	Ballinvonear Pond	Wetland habitat. Recorded as supporting protected plant - Golden Dock (Rumex maritimus).
0072	Blackwater River and Estuary	The site consists of the freshwater stretches of the River Blackwater from Lismore Co. Waterford and tidal stretches to Youghal Harbour. Important habitats and species include:  Estuaries  Mudflats and sandflats not covered by seawater at low tide  Potential Atlantic salt meadows  Wigeon (Anas penelope)  Golden Plover (Pluvialis apricaria)  Lapwing (Vanellus vanellus)  Dunlin (Calidris alpina)  Black-tailed Godwit (Limosa limosa)  Bar-tailed Godwit (Limosa lapponica)  Curlew (Numenius arquata)  Redshank (Tringa totanus)  Site overlaps Blackwater Estuary SPA (4028) and parts of Blackwater River (Cork/Waterford) SAC (2170)

	Table 2.3.4: Proposed Natural Heritage Areas County Cork			
Site Code	pNHA Site Name	Features of Interest		
0073	Blackwater River Callows	The site includes the river channel and strips of seasonally flooded grassland within the flood plain between Fermoy and Lismore (Co. Waterford). Important wetland habitat for a number of wetland bird species, including:  Whooper Swan (Cygnus cygnus) Wigeon (Anas penelope) Teal (Anas crecca) Black-tailed Godwit (Limosa limosa)		
0074	Awbeg Valley (Below Doneraile)	Freshwater and wooded site. Important river for the White-clawed Crayfish (Austropotamobius pallipes). The site contains semi-natural woodland and the relatively rare Toothwort (Lathraea squamaria), Common Calamint (Calamintha ascendens), Red Campion, Sand Leek (Allium scorodoprasum) and Wood Club-rush (Scirpus sylvaticus)  Other important habitats and species include:  Water courses of plain to montane levels with the Ranunculion fluitantis and Callitricho-Batrachion vegetation  Otter (Lutra lutra)  Kingfisher (Alcedo atthis)  Brook Lamprey (Lampetra planeri)  River Lamprey (Lampetra fluviatilis)		
0075	Awbeg Valley (Above Doneraile)	Freshwater and wooded site. Important river for the White-clawed Crayfish (Austropotamobius pallipes). The site contains semi-natural woodland and wet grasslands and the relatively rare Toothwort (Lathraea squamaria), Common Calamint (Calamintha ascendens), Red Campion, Sand Leek (Allium scorodoprasum) and Wood Club-rush (Scirpus sylvaticus), Tufted Hair-grass (Deschampsia cespitosa)  Other important habitats and species include:  Water courses of plain to montane levels with the Ranunculion fluitantis and Callitricho-Batrachion vegetation  Otter (Lutra lutra)  Kingfisher (Alcedo atthis)  Brook Lamprey (Lampetra planeri)  River Lamprey (Lampetra fluviatilis)		
0076	Ballycotton, Ballynamona And Shanagarry	Estuarine site. Supports wetland habitat and important numbers of wetland birds including:  Teal (Anas crecca) Ringed Plover (Charadrius hiaticula) Golden Plover (Pluvialis apricaria) Grey Plover (Pluvialis squatarola) Lapwing (Vanellus vanellus) Black-tailed Godwit (Limosa limosa) Bar-tailed Godwit (Limosa lapponica) Curlew (Numenius arquata) Turnstone (Arenaria interpres) Common Gull (Larus canus) Lesser Black-backed Gull (Larus fuscus)  Overlaps Ballycotton Bay SPA (4022) in places.		



Table 2.3.4: Proposed Natural Heritage Areas County Cork		
Site Code	pNHA Site Name	Features of Interest
0077	Ballymacoda (Clonpriest And Pillmore)	Estuarine site. Supports wetland and estuarine habitats and species, including:  Estuaries  Mudflats and sandflats not covered by seawater at low tide Salicornia and other annuals colonising mud and sand Atlantic salt meadows (Glauco-Puccinellietalia maritimae) Mediterranean salt meadows (Juncetalia maritimi) Wigeon (Anas penelope) Teal (Anas crecca) Ringed Plover (Charadrius hiaticula) Golden Plover (Pluvialis apricaria) Grey Plover (Pluvialis squatarola) Lapwing (Vanellus vanellus) Sanderling (Calidris alba) Dunlin (Calidris albia) Dunlin (Calidris alpina) Black-tailed Godwit (Limosa limosa) Bar-tailed Godwit (Limosa lapponica) Curlew (Numenius arquata) Redshank (Tringa totanus) Turnstone (Arenaria interpres) Black-headed Gull (Chroicocephalus ridibundus) Common Gull (Larus canus) Lesser Black-backed Gull (Larus fuscus)
0078	Ballyvergan Marsh	Freshwater coastal marsh site. Supports wetland habitats, protected plant species (Wild Clary) and a number of rare bird species including:  Hen Harrier (Circus cyaneus) Reed Warbler (Acrocephalus scirpaceus)
0079	Bride/Bunaglanna Valley	The Bunaglanna River passes down a very steep valley flowing scattered woodland. The woodland has a well-developed epiphyte community.
0080	Bull And Cow Rocks	Offshore island which supports breeding populations of a number of seabird species including:  • Storm Petrel (Hydrobates pelagicus)  • Gannet (Morus bassanus)  • Puffin (Fratercula arctica)  Within Bull and the Cow Rocks SPA (4066)
0083	Capel Island And Knockadoon Head	Offshore island supporting a mosaic of heathland types. Supports breeding populations of a number of seabird species including:  Cormorant (Phalacrocorax carbo) Herring Gull (Larus argentatus) Fulmar (Fulmarus glacialis) Great Black-backed Gull (Larus marinus)
0084	Castletownshend (Gate Lodge)	Supports nursery roost of Leisler's Bat (Nyctalus leisleri)
0085	Glanworth Ponds	Wetland habitat. Recorded as supporting protected plant - Golden Dock (Rumex maritimus)



Table 2.3.4: Proposed Natural Heritage Areas County Cork		
Site Code	pNHA Site Name	Features of Interest
0086	Dursey Island	Off shore island which supports exposed heathland and other maritime vegetation. Also supports breeding colonies of a number of sea birds including:  • Fulmar (Fulmarus glacialis) • Chough (Pyrrhocorax pyrrhocorax) • Herring Gull (Larus argentatus) • Great Black-backed Gull (Larus marinus) • Shag (Phalacrocorax aristotelis
0087	Garrylucas Marsh	Wetland habitat supports wetland bird species.
0088	Glengarriff (Thatched Shooting Lodge in Forest Park)	Site supports nursing roost of Lesser Horseshoe Bats.
0090	Glengarriff Harbour And Woodland	Site consists of an old oak woodland and alluvial forest valley opening out into a sheltered bay with rocky islets. The site is important for the following species:  • Kerry Slug (Geomalacus maculosus) • Lesser Horseshoe Bat (Rhinolophus hipposideros) • Otter (Lutra lutra) • Common (Harbour) Seal (Phoca vitulina)  The site is within Glengarriff Harbour and Woodland SAC (0090)
0091	Clonakilty Bay	Estuarine and Coastal site. The site supports the following habitats and bird species:  Mudflats and sandflats not covered by seawater at low tide Annual vegetation of drift lines Embryonic shifting dunes Shifting dunes along the shoreline with Ammophila arenaria (white dunes) Fixed coastal dunes with herbaceous vegetation (grey dunes) Atlantic decalcified fixed dunes (Calluno-Ulicetea) Shelduck (Tadorna tadorna) Dunlin (Calidris alpina) Black-tailed Godwit (Limosa limosa) Curlew (Numenius arquata)
0092	Kilcolman Bog	Supports wetland habitats. Also supports wetland bird species including:  • Whooper Swan (Cygnus cygnus)  • Teal (Anas crecca  • Shoveler (Anas clypeata)  Within Kilcolman Bog SPA (4095)



Table 2.3.4: Proposed Natural Heritage Areas County Cork			
Site Code	pNHA Site Name	Features of Interest	
0093	Caha Mountains	<ul> <li>Upland site contains a number of important habitats:</li> <li>Oligotrophic waters containing very few minerals of sandy plains (Littorelletalia uniflorae)</li> <li>Natural dystrophic lakes and ponds</li> <li>Northern Atlantic wet heaths with Erica tetralix</li> <li>European dry heaths</li> <li>Alpine and Boreal heaths</li> <li>Species-rich Nardus grasslands, on siliceous substrates in mountain areas (and submountain areas, in Continental Europe)</li> <li>Blanket bogs (* if active bog)</li> <li>Siliceous scree of the montane to snow levels (Androsacetalia alpinae and Galeopsietalia ladani)</li> <li>Calcareous rocky slopes with chasmophytic vegetation</li> <li>Siliceous rocky slopes with chasmophytic vegetation</li> <li>The site also supports the Kerry Slug (Geomalacus maculosus) and the Killarney Fern (Trichomanes speciosum). Both of European importance.</li> <li>The site is within the Caha Mountains SAC</li> </ul>	
0094	Lee Valley	Site supports areas of native woodland, unimproved grassland and wetland habitats and associated species including plants, insects and birds within the riparian corridor of the River Lee.	
0097	Lough Hyne Nature Reserve And Environs	This large coastal site contains the following habitats:  Large shallow inlets and bays Reefs Submerged or partially submerged sea caves  Site occurs within Lough Hyne Nature Reserve And Environs (0097)	
0098	Loughavaul	Acid lake which supports a nice assemblage of aquatic plant species including:  Water Lobelia (Lobelia dortmanna) Shoreweed (Littorella uniflora) White Water-lily (Nymphaea alba) Delicate Stonewort (Chara virgata) Translucent Stonewort (Nitella translucens)	
0099	Ballynaclashy House, North Of Midleton	Site supports a nursery roost of Whiskered Bat (Myotis mystacinus)	
0100	Old Head Of Kinsale	Headland site with sea-cliffs supporting breeding populations of a number of sea bird species including  • Kittiwake (Rissa tridactyla)  • Guillemot (Uria aalge)  Old Head of Kinsale SPA (4021) lies within pNHA boundary	



Table 2.3.4: Proposed Natural Heritage Areas County Cork			
Site Code	pNHA Site Name	Features of Interest	
101	Roaringwater Bay and Islands	This shallow bay contains the following important habitats and species:  Large shallow inlets and bays Reefs Vegetated sea cliffs of the Atlantic and Baltic coasts European dry heaths Submerged or partially submerged sea caves Phocoena phocoena (Harbour Porpoise) Lutra lutra (Otter) Halichoerus grypus (Grey Seal)  The site lies within the Roaringwater Bay and Islands SAC (0101)	
102	Sheep's Head	This heathland peninsula contains the two types of heathland habitat: Wet heath and dry heath. The site also supports a population of Kerry Slug (Geomalacus maculosus).  The site is situated within the Sheep's Head SAC (0102)	
0103	Shournagh Valley	Site supports areas of oak and wet woodland within the riparian corridor of the Shournagh River.	
0106	St. Gobnet's Wood	The site supports Old Oak Woodlands and lies inside the St. Gobnet's SAC (0106)	
0107	Templebreedy National School, Crosshaven	Supports nursery population of Leisler's Bats (Nyctalus leisleri)	
0108	The Gearagh	This freshwater wetland site has the following important habitats and species:  • Floating River Vegetation • Chenopodion rubri p.p. and Bidention p.p. vegetation • Old Oak Woodlands • Alluvial Forests • Otter (Lutra lutra) • Wigeon (Anas penelope) • Teal (Anas crecca) • Mallard (Anas platyrhynchos) • Coot (Fulica atra)  The site overlaps with the Gearagh SAC (0108) and the Gearagh SPA (4019). The Gearagh is a Nature Reserve, a Ramsar Convention site and a Council of Europe Biogenetic Reserve.	
0109	Three Castle Head to Mizen Head	This headland habitat supports the following important habitats and bird species:  • Vegetated Sea Cliffs • Dry Heath • Peregrine (Falco peregrinus) • Chough (Pyrrhocorax pyrrhocorax)  The site overlaps the Sheep's Head to Toe Head SPA and Three Castle Head to Mizen Head SAC.	
0110	Cusroe, Whiddy Island	Offshore island, supports populations of breeding seabirds including:  • Arctic Tern (Sterna paradisaea)  • Cormorant (Phalacrocorax carbo)  • Herring Gull (Larus argentatus)  • Shag (Phalacrocorax aristotelis)	



Table 2.3.4: Proposed Natural Heritage Areas County Cork			
Site Code	pNHA Site Name	Features of Interest	
365	Killarney National Park, Macgillycud- dy's Reeks and Caragh River Catch- ment	<ul> <li>This large site contains a new number of important habitats and species:</li> <li>Oligotrophic waters containing very few minerals of sandy plains (Littorelletalia uniflorae) [3110]</li> <li>Oligotrophic to mesotrophic standing waters with vegetation of the Littorelletea uniflorae and/or Isoeto-Nanojuncetea [3130]</li> <li>Water courses of plain to montane levels with the Ranunculion fluitantis and Callitricho-Batrachion vegetation [3260]</li> <li>Northern Atlantic wet heaths with Erica tetralix [4010]</li> <li>European dry heaths [4030]</li> <li>Alpine and Boreal heaths [4060]</li> <li>Juniperus communis formations on heaths or calcareous grasslands [5130]</li> <li>Blanket bogs (* if active bog) [7130]</li> <li>Depressions on peat substrates of the Rhynchosporion [7150]</li> <li>Lampetra planeri (Brook Lamprey) [1096]</li> <li>Lampetra fluviatilis (River Lamprey) [1099]</li> <li>Salmo salar (Salmon) [1106]</li> <li>Trichomanes speciosum (Killarney Fern) [1421]</li> <li>The site is within the Killarney National Park, Macgillycuddy's Reeks and Caragh River Catchment SAC 0365).</li> </ul>	
0371	Fountainstown Swamp	Site supports wetland habitats including Swamp and Wet Woodland with abundant Hemlock Water-dropwort (Oenanthe crocata). Site also supports a range of wetland bird species including:  Mallard (Anas platyrhynchos) Grey Heron (Ardea cinereal)	
0446	Loughs Aderry And Ballybutler	The site comprises two lowland lakes and associated wetland habitats and species including the rare Orange Foxtail (Alopecurus aequalis) grass and Musk Thistle (Carduus nutans). Site is of importance for wetland bird species including:  Mallard (Anas platyrhynchos) Wigeon (Anas penelope) Teal (Anas crecca) Shoveler (Anas clypeata) Pochard (Aythya ferina) Coot (Fulica atra) Lapwing (Vanellus vanellus) Mute Swan (Cygnus olor)	
0593	Kilcatherine Heath	This site comprises rocky ridges supporting heath habitat just west of Ardgroom. The site supports uncommon species including the nationally rare Kerry Lily (Simethis planifolia).	
0899	Ballindangan Marsh	Wetland habitat. Recorded as supporting orotected plant - Golden Dock (Rumex maritimus).	
1028	Orthon's Island, Adrigole Harbour	Small rocky island which supports a breeding colony of Arctic Tern (Sterna paradisaea). Also supports breeding Black-headed Gull (Chroicocephalus ridibundus) and is a Common Seal (Phoca vitulina) haul out site.	



Table 2.3.4: Proposed Natural Heritage Areas County Cork		
Site Code	pNHA Site Name	Features of Interest
1029	Araglin Valley	The site consists predominantly of the following important habitat:  Old sessile oak woods with llex and Blechnum in the British Isles  The site is within the Blackwater River (Cork/Waterford) SAC contains suitable habitat for the following species:  Brook Lamprey (Lampetra planeri) River Lamprey (Lampetra fluviatilis) Atlantic Salmon (Salmo salar) Otter (Lutra lutra)  The presence of Ivy Broomrape (Orobanche hederae), a local species within Ireland, suggests that the woodland, along with its attendant lvy, is long established.
1034	Bandon Valley West Of Bandon	Site is of interest for its aquatic habitats which have not been modified and for associated old oak woodlands. Site also supports wetland bird species including  - Curlew (Numenius arquata) - Cormorant (Phalacrocorax carbo) - Lapwing (Vanellus vanellus) - Mallard (Anas platyrhynchos) - Teal (Anas crecca) - Grey Heron (Ardea cinereal)  and also has an Otter population.
1035	Bandon Valley South of Dunmanway	This freshwater site supports the following important habitats and species:  • Floating River Vegetation • Alluvial Forests • Freshwater Pearl Mussel (Margaritifera margaritifera) • Brook Lamprey (Lampetra planeri)  The site overlaps the Bandon River SAC.
1036	Banteer Ponds	The site consists of a number of hollows in the sediments of the flood-plain where subsidence and subterranean drainage have created isolated wetlands. The ponds are surrounded by woodland plants like Yellow Pimpernel (Lysimachia nemorum), with locally abundant Common Water-starwort (Callitriche stagnalis) and Marsh Ragwort (Senecio aquaticus), Silver Birch (Betula pendula), Ash (Fraxinus excelsior), Crab Apple (Malus sylvestris) and Pedunculate Oak (Quercus robur).  The site is within the Blackwater River (Cork/Waterford) SAC.



	Table 2.3.4: Proposed Natural Heritage Areas County Cork		
Site Code	pNHA Site Name	Features of Interest	
1037	Bateman's Lough	Small fluctuating lake with aquatic vegetation. Supports a range of wetland bird species including:  Mallard (Anas platyrhynchos) Wigeon (Anas penelope) Teal (Anas crecca) Tufted Duck (Aythya fuligula) Pochard (Aythya ferina) Whooper Swan (Cygnus cygnus) Lapwing (Vanellus vanellus) Cormorant (Phalacrocorax carbo) Golden Plover (Pluvialis apricaria) Curlew (Numenius arquata) Black-tailed Godwit (Limosa limosa)	
1040	Barley Cove To Ballyrisode Point	This coastal site contains the following important habitats:  Tidal Mudflats and Sandflats Perennial Vegetation of Stony Banks Salicornia Mud Atlantic Salt Meadows Mediterranean Salt Meadows Marram Dunes (White Dunes) Fixed Dunes (Grey Dunes) Dry Heath The rare bryophyte Petalwort (Petalophyllum ralfsii) has been recorded in this dune system. The site overlaps with Barley Cove To Ballyrisode Point SAC.	
1042	Carrigshane Hill	This is a limestone hill which supports a rich calcicole flora including the rare plant species Thick-leaved Stonecrop (Sedum dasyphyllum).	
1043	Cleanderry Wood	The coastal woodland is an important site for the Old Oak Woodlands and the Killarney Fern (Trichomanes speciosum).  The site overlaps Cleanderry Woodland SAC.	
1044	Cloonties Lough	This site comprises and upland acid lake with aquatic plant species including Six-stamened Waterwort (Elatine hexandra). The site supports wetaldn bird species including:  Mallard (Anas platyrhynchos) Teal (Anas crecca) Coot (Fulica atra) Mute Swan (Cygnus olor) Golden Plover (Pluvialis apricaria)	
1046	Douglas River Estuary	This site comprises the estuary of the Douglas River in Cork Harbour. It supports a range of wetland habitats and is an important overwintering area for a range of wetland bird species including: Teal, Wigeon, Shelduck, Red-breasted Merganser, Oystercatcher, Lapwing, Golden, Curlew, Black-tailed Godwit, Bar-tailed Godwit Redshank and Dunlin.  The site forms part of Cork Harbour SPA (4030).	
1049	Eagle Lough	This site comprises a fluctuating Turlough-type lake, the only one of its type in Cork. Supports the rare Orange Foxtail (Alopecurus aequalis).	
1050	Eyeries Island	This site lies within the Kenmare River SAC and is an important site for Otters (Lutra lutra) and Common Seal (Phoca vitulina). Breeding pairs Common Terns (Sterna hirundo) and Arctic Terns (Sterna paradisaea) have been recorded at this site.	



	Table 2.3.4: Proposed Natural Heritage Areas County Cork		
Site Code	pNHA Site Name	Features of Interest	
1051	Firkeel Gap	<ul> <li>The site supports breeding populations of</li> <li>Fulmar (Fulmarus glacialis)</li> <li>Chough (Pyrrhocorax pyrrhocorax)</li> </ul> Site overlaps Beara Peninsula SPA (4155).	
1052	Gallanes Lough	This site comprises a small lake with fringing aquatic vegetation. The site supports a range of wetland bird species including:  Mallard (Anas platyrhynchos) Wigeon (Anas penelope) Coot (Fulica atra) Lapwing (Vanellus vanellus) Curlew (Numenius arquata) Mute Swan (Cygnus olor) Whooper Swan (Cygnus cygnus)	
1053	Garrettstown Marsh	The site supports lagoonal marsh and fen habitat which is ov importance and value for wetland bird species including  Mallard (Anas platyrhynchos)  Mute Swan (Cygnus olor)	
1055	Glashgarriff River	Site comprises a small stream and associated wooded valley with diverse humic vegetation communities. Site also supports Otter (Lutra lutra) and Badger (Meles meles).	
1057	Gouganebarra Lake	The site comprises a glacial lake with associated aquatic vegetation including two scarce species Awlwort and Six-stamened Waterwort. Bird species associated with the lake include Grey Wagtail (Motacilla cinerea), Common Sandpiper and Snipe. Pergrine Falcon breed on the surrounding cliffs.	
1058	Great Island Channel	This site, within the Great Island Channel SAC and Cork Harbour SPA, contains two important habitats in mudflats and sandflats not covered by seawater at low tide and Atlantic salt meadows. The site is an important breeding and wintering site for the following bird species: Shelduck, Teal, Wigeon, Dunlin, Black-tailed Godwit, Curlew, Golden Plover, Grey Plover.	
1060	James Fort	This site comprises a coastal promontory which supports heath and species-rich meadow habitats.	
1061	Kilkeran Lake and Castlefreke Dunes	This is a coastal site which has a well developed sand dune system and wetland areas of open water, freshwater marsh and swamp. The site also contains an area of mixed woodland.  This site is also a Special Area of Conservation.	
1062	Killaneer House Glen	This site comprises a steep sided wooded stream valley with Hazel (Corylus avellana)/Ash (Fraxinus excelsior)/Holly (Ilex aquifolium) woodland.	
1064	Leamlara Wood	This site comprises a semi-natural oak woodland dominated by Oak.	
1065	Lough Allua	This site supports an expanded section of the River Lee forming an acidic lake. Species associated with the lake include Freshwater Pearl Mussel and birds including Mallard (Anas platyrhynchos), Lapwing (Vanellus vanellus), Teal (Anas crecca), Tufted Duck (Aythya fuligula), Little Grebe (Tachybaptus ruficollis), Great Crested Grebe (Podiceps cristatus) and Grey Heron (Ardea cinerea).  The site also supports woodland both acid and alluvial woodland types	
		as well as heath habitat.	



Table 2.3.4: Proposed Natural Heritage Areas County Cork			
Site Code	pNHA Site Name	Features of Interest	
1066	Lough Beg (Cork)	As part of the Cork Harbour SPA, Lough Beg plays a part in supporting internationally important numbers of waders (over 20,000) and of two particular species, the Black-tailed Godwit and Redshank. Wildfowl are relatively numerous as compared to other parts of the Harbour and include Wigeon, Teal and Shelduck Golden Plover, Lapwing and Dunlin.	
1067	Lough Gal	This site supports a small lake/fen. The site also supports an extensive area of freshwater marsh and is important for wetland bird species.	
1069	Lough Namaddra And Lough West	This site comprises two small upland lakes. They support a population of Pea Mussel (Pisidium hibernicum).	
1071	Owen's Island	This is a small rocky island situated near the head of Dunmanus Bay. It supports populations of breeding sea birds including Common tern (Sterna hirundo), Arctic Tern (Sterna paradisaea) and Black-headed Gull (Chroicocephalus ridibundus).	
1072	Priory Wood, Lismire	This is a small Oak woodland with various stages of growth.	
1073	Roancarrigbeg and Roancarrigmore	This site comprises two rock islands in Bantry bay. The islands support a breeding colony of Common tern (Sterna hirundo) and Arctic Tern (Sterna paradisaea) with old records of Roseate tern (Sterna dougallii). The islands also support populations of Herring Gull (Larus argentatus) and Lesser black-backed gull (Larus fuscus).	
1074	Rockfarm Quarry, Little Island	This is an old limestone quarry site on Little Island. It supports calcareous grassland habitat and associated species including:  Early-purple Orchid (Orchis mascula) Bee Orchid (Ophrys apifera) Dense-flowered Orchid (Neotinea maculata) Portland Spurge (Euphorbia portlandica).	
1075	Rosscarbery Estuary	This is sea inlet fed by freshwater which is of value for its coastal maritime grassland, heath and wetland habitats and associated bird species including:  Ringed plover (Charadrius hiaticula) Black-tailed godwit (Limosa limosa) Curlew (Numenius arquata) Oystercatcher (Haematopus ostralegus) Greenshank (Tringa nebularia)  The site hosts good diversity of plant species.	
1076	Rostellan Lough, Aghada Shore and Poulnabibe Inlet	This site occupies the north-east corner of Cork Harbour SPA, west of Saleen and Rostellan. Little Grebe, Pochard, and Tufted Duck are frequent species, along with Mallard and Snipe. Mudflats occur westwards to Aghada and these were utilised by many feeding waders, while the sea offshore is used by species such as Scaup, Goldeneye and Great Crested Grebe.	
1077	Seven Heads And Dunworly Bay	This is a coastal headland site. The Seven Heads SPA (4191) lies within pNHA boundary  The site supports a breeding population of Chough (Pyrrhocorax pyrrhocorax).	
1080	Blackwater Valley (Killavullen)	This site, which forms part of the Blackwater River (Cork/Waterford) SAC is situated just downstream (east) of Killavuller Village within an area of limestone. Large prominent outcrops of limestone and caves can be seen along this section. Other habitats included within this site are broad leaved dry woodland and scrub.	



Table 2.3.4: Proposed Natural Heritage Areas County Cork			
Site Code	pNHA Site Name	Features of Interest	
1082	Dunkettle Shore	This site is located at the mouth of Glashaboy River, where it meets the Lee estuary. It is an integral part of Cork Harbour SPA. It supports a range of wetland habitats and is an important overwintering area for a range of wetland bird species including: Teal, Oystercatcher, Ringed Plover, Curlew, Black-tailed Godwit, Bar-tailed Godwit, Redshank, Knot, Dunlin and Lapwing. A Heronry occurs to the east of the site.	
1084	Whitegate Bay	This site forms part of the Cork Harbour Special Protection Area. It comprises open water with extensive mudflats. Species particularly associated with this part of the SPA include Grebes, diving ducks and waders and include Shelduck, Wigeon, Dunlin, Knot, Curlew, Redshank, Bar-tailed Godwit, turnstone, Oystercatcher and Ringed Plover.	
1169	Brown's Farm, Togher Cross Roads	Recorded as supporting protected plant - Golden Dock (Rumex maritimus).	
1183	Clasharinka Pond	This is a large pond which supports the rare plant species Orange Foxtail (Alopecurus aequalis).	
1230	Courtmacsherry Estuary	This site supports intertidal and coastal terrestrial habitats including dune systems. It also supports populations of wetland birds. The site is also designated as a Special Area of Conservation and a Special Protection Area.	
1235	Ballyquirk Pond	This site comprises a small overgrown pond which supports aquatic plant species including the rare Orange Foxtail (Alopecurus aequalis).	
1248	Prohus Wood	Birch/holly/oak woodland.	
1284	Cappul Bridge	This site includes the tidal reaches and the banks of the Owenagappul river. Habitats within the site include rocky outcrops, heath and damp grassland. The site supports an abundant population of the Flora Protection Order species, Betony.	
1408	Carrigacrump Caves	This is a cave system which is located in an area of outcropping lime- stone. The site supports an unusual calcareous flora including locally rare plants:  • Carline Thistle (Carlina vulgaris)	
		Long-stalked Crane's-bill (Geranium columbinum).	
1498	Dirk Bay	This coastal site supports both Sand dunes and Freshwater Marsh habitat. Rare plants and locally unusual plants associated with the site include Dodder (Cuscuta epithymum), Wild Clary (Salvia verbenaca), Autumn Lady's-tresses (Spiranthes spiralis) and Cowslip (Primula veris).	
1515	Bandon Valley Below Inishannon	This site comprises wetland and woodland (Shippool Wood). Habitats. Hairstreak Butterfly has been recorded in the woodlands.	
1537	Rossnashunsoge	The site comprises a wet, grazed, trampled field which supports a population of the rare and protected plant species Irish St. John's-wort (Hypericum canadense). This species only occurs in two areas in Ireland, namely north-east of Glengarriff and around Lough Mask Co. Mayo.	
1547	Castletownshend	Woodland site supports a population of the protected Killarney Fern.	
1561	Awbeg Valley (Castletownroche)	This site incorporates a 3km stretch of the Awbeg River and includes an area of dry broad-leaved woodland with an interesting plant community. The site forms part of the Blackwater River Special Area of Conservation.	



Table 2.3.4: Proposed Natural Heritage Areas County Cork			
Site Code	pNHA Site Name	Features of Interest	
1740	Bandon Valley Above Inishannon	This site is of value for the occurrence of semi-natural woodland. Species associated with the site include: Oak woodland  Otter (Lutra lutra) Cormorant (Phalacrocorax carbo) Grey Heron (Ardea cinerea) Sparrohawk (Accipter nisus) Jay (Garrulus glandarius hibernicus) Woodcock (Scolopax rusticola)	
1793	Blackwater Valley (Ballincurrig Wood)	This is a Willow Alder woodland located 1km east of Killavullen on the Blackwater River. The site supports the rare and protected species Starred Wood-sedge (Carex depauperata).	
1794	Blackwater Valley (Kilcummer)	This pNHA is located along a 2km stretch of the banks of the Blackwater River west of Ballyhooley. The site supports an area of wet woodland (Alder and Willow). It also supports marsh habitat along the edge of the river. The site forms part of the Blackwater River Special Area of Conservation.	
1795	Blackwater Valley (Killathy Wood)	This 1km long site is situated along the north bank of the Blackwater, 1.5km east of Ballyhooly. It is a woodland dominated by Ash (Fraximus excelsior) with some Oak (Quercus petraea) and Scot's pine (Pinus sylvestris). Elm (Ulmus species) were present in the wood but many have been killed by Dutch Elm disease. The site forms part of the Blackwater River Special Area of Conservation.	
1796	Blackwater Valley (Cregg)	This pNHA is situated in the south of the River Blackwater channel, 3km west of Fermoy town, County Cork. It comprises dry deciduous woodland, lowland dry grassland, the river channel, scrub and mixed woodland. The site forms part of the Blackwater River Special Area of Conservation.	
1797	Blackwater Valley (the Beech Wood)	This site is situated in the Castle Hyde Estate, 0.5km west of Fermoy. It comprises both wet and dry deciduous woodland, the dominant species are Oak (Quercus petraea) and Beech (Fagus sylvatica). There is a good ground flora and many woodland birds, the wood also provides cover and seclusion for otters (Lutra lutra) and other mammals. The site forms part of the Blackwater River Special Area of Conservation.	
1826	Currakeal	The site comprises a grazed, poached peaty grassland which supports a population of the rare and protected plant species Irish St. John's-wort (Hypericum canadense). This species only occurs in two areas in Ireland, namely north-east of Glengarriff and around Lough Mask Co. Mayo.	
1829	Ballinaltig Beg Pond	This site comprises a small pond within an area of agricultural grassland. The site has been recorded as supporting protected plant - Golden Dock (Rumex maritimus).	
1854	Boylegrove Wood	This site comprises a small deciduous woodland which is part of an old estate with Sessile Oak (Quercus petraea) and Downy Birch (Betula pubescens).	
1873	Derryclogher (Knockboy) Bog	The main conservation interest of the site is the active mountain blanket bog, an EU Habitats Directive Annex I priority habitat. The bogs occur as a complex mosaic with other upland habitats, namely grassland, heath, stream flushes and exposed rock. The site shares its boundaries with the Derryclogher (Knockboy) Bog SAC.	



	Table 2.3.4: Proposed Natural Heritage Areas County Cork		
Site Code	pNHA Site Name	Features of Interest	
1879	Glanmore Bog	This pNHA is of conservation interest for its active blanket bog, an EU Habitats Directive Annex I priority habitat. One of the most important areas is a small hanging valley bog situated between the meanders of a mountain stream. Wet heath is the dominant habitat at the site and often occurs in association with upland grassland, exposed rock, bog and dry heath. The heath is dominated by Purple Moor-grass (Molinia caerulea), with ericoid species, such as Heather and Cross-leaved Heath (Erica tetralix), being relatively scarce. Glenbeg Lough, an oligotrophic (nutrient-poor) lake, represents another EU Habitats Directive Annex I habitat. Floating river vegetation, a habitat that is listed on Annex I of the EU habitats Directive is found in two rivers in the site. The site is also important for the following species:  • Freshwater Pearl Mussel (Margaritifera margaritifera) • Chough (Pyrrhocorax pyrrhocorax) • Killarney Fern (Trichomanes speciosum)	
1886	Ballagh Bog	Situated on the Cork Kerry border near Guagán Barra, this site supports upland habitats and associated species.	
1890	Mullaghanish Bog	Mullaghanish Bog is a small, good-quality mountain blanket bog, a priority habitat listed on Annex II of the EU Habitats Directive. Mullaghanish Bog Special Area of Conservation is found within this site.	
1966	Minane Bridge Marsh	This site comprises the narrow Ringabella estuary incorporating flooded wet fields supporting marsh vegetation and colonising woodland. The site is important for birds, butterflies and other insects.	
1977	Sheelane Island	This is a small rocky island in Bantry Bay which supports breeding populations of Herring Gull (Larus argentatus) and Cormorant (Phalacrocorax carbo).	
1978	Ballycotton Islands	The primary interest of these islands is the breeding sea bird populations. The islands support populations of  Herring Gull (Larus argentatus) Cormorant (Phalacrocorax carbo) Lesser Black-backed Gull (Larus fuscus) Fulmar (Fulmarus glacialis) Chough (Pyrrhocorax pyrrhocorax) Shelduck (Tadorna tadorna)  Small numbers of Grey Seal (Halichoerus grypus) are regularly seen in the sea surrounding the islands.	
1979	Monkstown Creek	The area is of value because its mudflats provide an important feeding area for waterfowl including: Shelduck, Teal, Redshank and Dunlin. The pNHA also supports a Cormorant roosting site.  The site forms part of Cork Harbour SPA.	
1985	Kilkinnikin	This site comprises an area of heath habitat which supports the rare and protected plant species Betony (Stachys officinalis).	
1986	Garinish Point	<ul> <li>This coastal headland side supports breeding populations of</li> <li>Fulmar (Fulmarus glacialis)</li> <li>Chough (Pyrrhocorax pyrrhocorax)</li> <li>It lies within the Beara Peninsula SPA (4155)</li> </ul>	



Table 2.3.4: Proposed Natural Heritage Areas County Cork			
Site Code	pNHA Site Name	Features of Interest	
1987	Cuskinny Marsh	This is a small brackish lake site located on the Great Island, east of Cobh. The site is of value for its associated wet woodland and wetland habitats and for the associated wetland bird species.	
1990	Owenboy River	This site forms part of Cork Harbour SPA. It supports a range of wetland habitats and is an important overwintering area for a range of wetland bird species including and Dunlin, Redshank and Curlew.	
2036	Ballyhoura Mountains	This site consists of wet heath occurring in mosaic with blanket bog and dry heath. These three habitats are Annex I habitat under the EU Habitats Directive.	
2037	Carrigeenamronety Hill	The site is on eastern edge Ballyhoura mountains which straddles the border of counties Cork and Limerick. It is important site because it contains a good population of the rare and protected Killarney Fern, a species listed on Annex II of the E.U. Habitats Directive.	
2049	Domestic Building Near Glengarriff	This site is used as a hibernation site by lesser horseshoe bats (Rhinolophus hipposideros)	
2050	Cregg Castle	Nursery Roost for Daubenton's Bat (Myotis daubentonii)	
2086	Ballintlea Wood	This site supports a fine example of a deep, wooded ravine with Oak (Quercus spp.), Ash (Fraxinus excelsior), Hazel (Corylus avellana) and Birch (Betula spp.).	
2097	Convamore, Ballyhooly (Near Fermoy)	Nursery roost for Daubenton's Bat (Myotis daubentonii)	
2099	Carriganass Castle, Near Kealkill	Nursery roost for Daubenton's Bat (Myotis daubentonii)	

# Areas of Geological Interest

Table 2.3.5: Areas of Geological Interest County Cork		
Site	Geological Interest	Location
Allihies Dooneen Mine	Economic Geology - unusual minerals through reaction with seawater; Mineralogy - copper secondary minerals	Allihies
Allihies Mountain Mine	Economic geology - vein system mining; Mineralogy - copper secondary minerals	Allihies
Allihies, Ballydonegan Strand	Economic Geology; Coastal Geomorphology - mine waste sand beach and dunes	Ballydonegan
Ardmore	Devonian	Ardmore
Ballinatona, Meelin Spring	Warm spring	Meelin, Newcastle
Ballinglanna	Upper Carboniferous	Ballinglanna
Ballinglanna Cove	Carboniferous foreshore section with rock platform	Ballinglanna, Clonakilty
Ballybeg Quarry	Lower Carboniferous bryozoan reef facies	Buttevant
Ballyclogh Quarry	Lower Carboniferous stratigraphy	Ballyclogh
Ballycotton	Devonian coastal section	Ballycotton
Ballycotton Bay	Quaternary - Glaciomarine mud and sand	Ballycotton
Ballycroneen Bay	Quaternary - Irish Sea Glacier till: type site	Ballycroneen Bay
Ballydesmond Quarry	Quaternary - tundra frost polygons: best example in Ireland	Ballydesmond
Ballygarvan Quarry	Lower Carboniferous	Ballygarvan
Ballygiblin Quarry	Tertiary cave sediments, karst, Carboniferous volcanic	Ballygiblin
Ballyheady	Carboniferous fossil fish	Ballyheady
Ballykenly	Karst spring	Ballykenly
Baltimore Harbour	Coastal Geomorphology	Baltimore Harbour
Baneshane Quarry	Lower Carboniferous - Red Marble	Baneshane
Bantry Drumlins	Quaternary - drumlin swarm (local mountain glaciation)	Bantry
Barley Lake	Quaternary - glacial corrie	Glengarriff
Black Ball Head	Igneous intrusion - unusual megacryst min- eralogy	Carriganeen, Bunnadoon-roe
Blackball Head - Whiteball Head	Lower Carboniferous	Canalough, Loughanebeg


Table 2.3.5: Areas of Geological Interest County Cork		
Site	Geological Interest	Location
Blackball Head to Cahermore	Devonian	Cahermore, Loughane- beg, Canalough
Blackrock diamond quarry	Mineralogy	Ballintemple
Boggeragh Mountains	Fluvial/lacustrine - planation surface	Millstreet
Broadstrand - Seven Heads	Upper Carboniferous	Broadstrand, Seven Heads
Buttevant/Ballybeg Quarry	Lower Carboniferous stratigraphy, fossils: working quarry	Ballybeg West
Carraigcliona (Near Mallow)	Devonian volcanics	Carraigcliona
Castlepook Cave	Karst - maze cave with rich fossil mammal fauna	Castlepook South
Castletownshend, Castlehaven	Devonian	Drishane
Cloyne	Karst - depression; Tertiary - ball clay and lignite	Cloyne
Cloyne Clay Pits	Mid-Jurassic fossil spores in clay depression	Lissanly and Spital
Cod's Head	Devonian	Reentrusk
Cork Harbour	Coastal Geomorphology - structural features, raised beaches; Devonian (ORS),	Cork Harbour
Cork Red Marble:	Economic Geology - Cork Red Marble	Baneshane, Little Island &/or Midleton
Corkbeg Island	Lower Carboniferous	Corkbeg
Courtmacsherry Bay - Old Head of Kinsale	Coastal Geomorphology - raised marine plat- form across Carboniferous sandstones	Courtmacsherry, Old Head of Kinsale
Courtmacsherry Beach - Raised beach	Quaternary -raised beach and till	Ballinspittle
Crookhaven [Cu] + Brow Head	Economic Geology - copper mines, red beds	Crookhaven
Dhurode Mine	Mineralogy - copper and other minerals; Eco- nomic Geology	Dhurode
Dower Spring, Castlemartyr	Karst spring	Castlemartyr
Dunbeacon Castle-Dunma- nus Bay	Lower Carboniferous	Dunbeacon, Bantry
Dunmanus Castle northwards	Devonian	Dunmanus East
East Glengarriff Harbour to Ardnamanna Point	Devonian	Numerous Townlands
East Toe Head	Devonian	Gortacrossig



Table 2.3.5: Areas of Geological Interest County Cork		
Site	Geological Interest	Location
Foilcoagh Bay	Devonian marine fossils in continental succession	Oileán Chléire
Foley Cave	Quaternary/Karst - cave fauna	Bridgetown Upper, Con- naberry
Fountainstown Creek to Ringabella Beach	Lower Carboniferous fossils	Ringabella Tn, Minnane Bridge
Galley Head - Belacoon Cove	Lower Carboniferous	Dundeady, Clonakilty
Glandore (Aughatubrid Mine)	Mineralogy - 'corkite' type locality; unique in Ireland	Glandore
Glandore/Rosscarbery etc	Fluvial/Lacustrine - incisions, drowned valleys	Glandore/Rosscarbery etc
Horse Island [Cu]	Economic Geology - copper mineralisation in old workings	Horse Island
Howe's Strand	Quaternary - subglacial meltwater furrows across marine rock platform; unique to Ireland and GB	Howe's Strand
Killumney Moraine	Quaternary - glacial moraine	Killumney
Kilworth	Victorian pumping station/Springs	Kilworth
Knockadoon Head	Quaternary - glacially striated rock platform	Knockadoon Head
Lady's Well, Mallow	Warm spring	Mallow
Ladyswell/Duneen/Clonakilty [Ba]	Economic Geology - steeply-dipping barite mineral vein.	Duneen
Laharran Quarry, Minane Bridge	Mineralogy - 'wavellite' mineral; Lower Carboniferous stratigraphy	Minane Bridge
Lee and Blackwater Valleys	Quaternary - outwash trains and deltas	Lee and Blackwater Valleys
Little Island	Cork Red Marble fossils	Little Island
Lough Beg Section	Lower Carboniferous coastal section, armour stone	Loughbeg, Curraghbinny
Lough Hyne	Coastal lagoon with solid rock barrier	Lough Hyne
Meenskeha	Quaternary - fossil pingos (ice-lens mounds)	Millstreet
Midleton Distillery Springs	Karst springs	Midleton
Mizen Head - Barley Cove	Coastal Geomorphology	Corran Beg, Corran More, Gannawee, Dough
Modrana	Economic Geology -slate mines	Clonakilty

Table 2.3.5: Areas of Geological Interest County Cork		
Site	Geological Interest	Location
Mount Gabriel [Cu, Ba]	Economic Geology - Bronze Age copper mines, barite veins	Mount Gabriel
Myrtleville to Ram's Head	Devonian section	Numerous Townlands
NE coast of Cléire/Foilcoagh Bay	Devonian coastal section	Firbreaga
Nohaval Cove - Turrets	Lower Carboniferous	Reaniesglen, Dunbogey
Old Head Kinsale (West coast)	Upper Carboniferous	Courtmacsherry, Old Head of Kinsale
Old Head of Kinsale	Devonian and Carboniferous type section for Munster Basin	Ballinspittle, Downmac- patrick, Kinsale
Owentaraglin River	Fluvial meanders	Millstreet
Pass of Keimaneigh	Quaternary - spillway	Derreendonee, Inchi Beg
Pigeonrock Glen in Galtys	Devonian	Knocknascrow, Carrigeen Mtn
Reenydonagan Point	Lower Carboniferous microfauna	Reenydonagan, Bantry
Relane Point	Lower Carboniferous	Relane Point
Ringabella Bay and Point	Quaternary - low drift cliff and striated raised platform	Ringabella
Ringabella Section - Foun- tainstown - Myrtleville - Rams Head	Lower Carboniferous and Devonian stratig- raphy	Ringabella, Kinsale
Ringaskiddy, Golden Rock	Lower Carboniferous	Ringaskiddy
River Blackwater	Fluvial straths	Rathmore, Millstreet
River Sullane	Fluvial - river channel within bog	Baile Mhic Íre, Macroom
Road cuts near Youghal (You- ghal bridge)	Devonian	Youghal
Rock Farm Quarry, Little Island	Lower Carboniferous - type section for Cork Red Marble and younger limestones	Little Island
Rock Forest, Mallow	Mineralogy - 'cotterite' mineral type locality	Mallow
Sandycove to East Toe Head	Devonian	Ballycahane, Scobaun, Farranconnor, Gortacros- sig
Shanballymore	Karst spring	Shanballymore

Table 2.3.5: Areas of Geological Interest County Cork		
Site	Geological Interest	Location
Shot Head	Devonian coastal section	Coosard
Simon's Cove	Quaternary -marine rock platform, subglacial erosion and deposition	Clonakilty Bay
Subulter Quarry	Lower Carboniferous - dolomitised Waulsor- tian Limestone: working quarry	Subulter
The Gearagh, River Lee	Fluvial - anastomosing channel	Gearagh West
Toe Head	Late Devonian plant fossils	Toe Head
Trinity Well	Warm spring	Newmarket
Tubbrid, Millstreet	Karst spring	Tubbrid
Whiddy Island (N west Coast)	Upper Carboniferous (Namurian) coastal section	Whiddy Island
White Bay - Roche's point - Gyleen	Devonian	White Bay - Roche's point - Gyleen
Youghal (under light-house)	Devonian	Youghal
Youghal Bay	Coastal geomorphology - intertidal zone, sand spit, estuary, cliffs, dunes	Youghal Bay
Kanturk coalfield	Economic Geology - coal measures	Dromagh
Gortnabinna	Devonian trace fossils	Gortnabinna



# CHAPTER 4 HABITATS AND SPECIES DATA

## **Chapter 4 Habitats and Species Data**

### Introduction

4.1.1 The overall planning policy for the Habitats and Species Data is set out in **Chapter 15 Biodiversity and Environment** of Volume One, of the Plan, paragraph 15.3.1 to 15.3.10 and objective 15-2 "Protected Sites, Habitats and Species". The following lists are set out below; Habitats of conservation importance, Protected and Rare Plant Species Occurring in Cork and Red Listed Plant Species Protected Animal Species (other than Birds), Bird Species of Conservation Concern and Special Conservation Significance in County Cork. Habitats and species lists have been taken from the Cork County Biodiversity Action Plan 2009-2014.

## Habitats and Species of Conservation Importance in County Cork

Table 2.4.1: Habitats of Conservation Importance in County Cork			
Irish Habitat Classification (Fossitt 2000)	Annex I Habitats	Examples of SACs where habitats are found	
Freshwater Habitats			
Dystrophic lakes FL1	Natural dystrophic lakes and ponds	Caha Mountains.	
Acid oligotrophic lakes FL2	Oligotrophic waters containing very few minerals of sandy plains	Glanmore Bog.	
Acid oligotrophic lakes FL2	Oligotrophic to mesotrophic standing waters	Caha Mountains, Caherbarnagh (part of Killarney National Park).	
Eroding/upland rivers FW1 Depositing/ lowland rivers FW2	Watercourses of plain to montane levels with aquatic vegetation	The Gearagh, Glanmore Bog, Bandon River, River Blackwater.	
Eutrophic lakes FL5			
Reed and large sedge swamps FS1			
Marsh GM1			
Grassland Habitats			
Dry meadows and grassy verges GS2	Lowland hay meadows	Roaringwater Bay & Islands.	
Dry calcareous grassland			
Species-rich wet grassland			
Molinia grassland			
Heath Habitats			
Dry siliceous heath HH1 Dry calcareous heath HH2	European dry heath	Roaringwater Bay & Islands, Sheep's Head, Three Castle Head to Mizen Head, Barley Cove To Ballyrisode Point, Kenmare River, Ballyhoura Mountains, Caherbarnagh (part of Killarney Na- tional Park).	
Wet heath HH3	Northern Atlantic wet heaths with Erica tetralix	Sheep's Head, Caha Mountains, Cleanderry Wood, Glanmore Bog, Ballyhoura Mountains.	
Montane heath HH4	Alpine and boreal heaths	Caha Mountains.	
Woodland Habitats			
Oak-birch-holly woodland WN1	Old sessile oak woods with Ilex and Blechnum in the British Isles	Glengarriff Harbour & woodland, St Gobnet's Wood, The Gearagh, Clean- derry Wood, Blackwater River.	



Table 2.4.1: Habitats of Conservation Importance in County Cork						
Irish Habitat Classification (Fossitt 2000)	Annex I Habitats	Examples of SACs where habitats are found				
Wet pedunculate oak-ash woodland WN4	Alluvial forests with Alnus glutinosa and Fraxinus excelsior	Dunbeacon Shingle, Glengarriff Harbour & woodland, The Gearagh, Bandon River, Blackwater River.				
Oak-ash-hazel woodland WN2						
Yew woodland WN3						
Wet willowalder-ash woodland WN6						
Peatland Habitats						
Upland blanket bog PB2	Blanket bog (*if active bog)	Caha Mountains, Glanmore Bog, Derryclogher Bog, Mullaghanish Bog, Ballyhoura Mountains, Caherbarnagh (part of Killarney National Park).				
Cutover bog PB4						
Lowland blanket bog PB3						
Poor fen and flush PF2						
Transition mire PF3						
Exposed Rock						
Exposed siliceous rock ER1	Siliceous rocky slopes with chasmo- phytic vegetation	Caha Mountains.				
Exposed calcareous rock ER2	Calcareous rocky slopes with chasmo- phytic vegetation	Caha Mountains.				
Siliceous scree and loose rock ER3	Siliceous rocky slopes with chasmo- phytic vegetation	Caha Mountains.				
Calcareous scree and loose rock ER4	Calcareous rocky slopes with chasmo- phytic vegetation	Caha Mountains.				
Coastal Habitats						
Rocky sea cliffs CS1, sea stacks and islets CS2, sedimentary sea cliffs CS3	Vegetated sea cliffs of the Atlantic and Baltic coasts	Roaringwater Bay & Islands, Three Castle Head to Mizen Head, Kenmare River.				
Lagoons and saline lakes CW1	*Coastal lagoons	Kilkeran Lake and Castlefreke Dunes, Farranamanagh Lough.				
Embryonic dunes CD1	Embryonic shifting dunes	Clonakilty Bay, Courtmacsherry Bay, Kilkeran Lake and Castlefreke Dunes.				
Marram dunes CD2	Shifting dunes along the shoreline with Ammophila arenaria ('white dunes')	Clonakilty Bay, Barley Cove To Ballyrisode Point, Courtmacsherry Bay, Kenmare River, Kilkeran Lake and Castlefreke Dunes.				
Fixed dunes CD3	*Fixed coastal dunes with herbaceous vegetation ('grey dunes')	Clonakilty Bay, Barley Cove To Ballyr- isode Point, Kilkeran Lake and Cas- tlefreke Dunes, Courtmacsherry Bay, Kenmare River.				
Fixed dunes CD3	*Atlantic decalcified fixed dunes	Clonakilty Bay.				
Lower saltmarsh CM1	Salicornia and other annuals colonising mud and sand	Ballymacoda, Barley Cove To Bally- risode Point, Courtmacsherry Bay, Blackwater River.				

Table 2.4.1: Habitats of Conservation Importance in County Cork						
Irish Habitat Classification (Fossitt 2000)	Annex I Habitats	Examples of SACs where habitats are found				
Lower saltmarsh CM1	Spartina swards	Great Island Channel.				
Lower saltmarsh CM1	Atlantic salt meadows	Ballymacoda, Barley Cove To Bally- risode Point, Great Island Channel, Courtmacsherry Bay, Kenmare River, Blackwater River.				
Upper salt marsh CM2	Mediterranean salt meadows	Barley Cove To Ballyrisode Point, Courtmacsherry Bay, Kenmare River, Blackwater River.				
Shingle and gravel banks CB1	Spartina swards Atlantic salt meadows Mediterranean salt meadows	Barley Cove To Ballyrisode Point, Courtmacsherry Bay, Kenmare River, Dunbeacon Shingle, Reen Point Shin- gle, Farranamanagh Lough.				
Marine Habitats						
Littoral Rock LR	Reefs	Lough Hyne, Roaringwater Bay & Islands, Kenmare River.				
Sea Caves LR5	Submerged or partially submerged sea caves	Lough Hyne, Roaringwater Bay & Islands, Kenmare River.				
Shingle & gravel shores LS1	Annual vegetation of drift lines	Clonakilty Bay, Courtmacsherry Bay.				
Littoral sediments LS	Mudflats and sandflats not covered by water at low tide	Ballymacoda, Clonakilty Bay, Barley Cove To Ballyrisode Point, Great Island Channel, Courtmacsherry Bay, Black- water River.				
Estuaries MW4	Estuaries	Ballymacoda, Courtmacsherry Bay, Blackwater River.				
Sea inlets and bays MW2	Large shallow inlets & bays	Lough Hyne, Roaringwater Ba+A22:- C46y & Islands, Kenmare River.				

Table 2.	4.2: Protected and Rare P	ant Species Occurring i	n Cork and Red Listed Pl	ant Species
Species	Scientific name	EU Habitats Directive	Flora Protection Order, 2015	Red Book Data
Flowering Plants				
Orange Foxtail	Alopecurus aequalis		✓	
Starved Wood-sedge	Carex depauperata		✓	Rare
Lesser Centaury	Centaurium pulchel- lum		✓	Vulnerable
Slender Cottongrass	Eriophorum gracile		✓	Rare
Small Cudweed	Filago minima			Rare
ittle Robin	Geranium purpureum			Vulnerable
Round-leaved Crane's-bill	Geranium rotundi- folium			Vulnerable
Meadow Barley	Hordeum secalinum		✓	Vulnerable
rish St John's-wort	Hypericum canadense			Rare
Sea Pea	Lathyrus japonicus		✓	Data Deficient
Mudwort	Limosella aquatica		✓	Rare
Hairy Bird's-foot- refoil	Lotus subbiflorus		✓	Rare
Pennyroyal	Mentha pulegium		✓	Vulnerable
Recurved Sandwort	Minuarta recurva		✓	Rare
Veasel's-snout	Misopates orontium			Vulnerable
Green-winged Orchid	Orchis morio			Vulnerable
ird's-foot Trefoil	Ornithopus perpusillus			Rare
Greater Broomrape	Orobanche rapum-genistae			Rare
ufted Salt-marsh Grass	Puccinellia fasciculata		✓	Rare
Golden Dock	Rumex maritimus			Rare
Vild Clary	Salvia verbenaca			Rare
nnual Knawel	Scleranthus annuus		✓	
erry Lily	Simethis planifolia		✓	Vulnerable
ish (Drooping) La- y's Tresses	Spiranthes romanzof-fiana		✓	Rare
Betony	Stachys officinalis		✓	Vulnerable
potted Rock-rose	Tuberaria guttata			Rare

Table 2.4.2: Protected and Rare Plant Species Occurring in Cork and Red Listed Plant Species						
Species	Scientific name	EU Habitats Direc- tive	Flora Protection Order, 2015	Red Book Data		
Pale Dog-violet (Pale Heath-violet)	Viola lactea		✓	Vulnerable		
Ferns and fern allies						
Lanceolate Spleen- wort	Asplenium obovatum		✓	Rare		
Fir Clubmoss	Huperzia selago	Annex V				
Marsh Clubmoss	Lycopodiella inundata	Annex V	✓	Rare		
Killarney Fern	Trichomanes specio- sum	Annex II &IV	✓			
Bryophytes						
	Orthotrichum pallens					
Spruce's Bristle-moss	Orthotrichum sprucei		✓			
	Orthotrichum stramineum*					
	Plagiochila atlantica					
	Tortula wilsonii		✓			
	Sphagnum (Mosses) 22 Sphagnum species recorded within Co Cork	Annex V				

	Table 2.4.3: Protected Animal Species (Other than Birds) Occurring in Cork							
Species	Scientific name	EU Habitats Directive	Wildlife Act	Red Data Book	Bonn Convention	Bern Convention		
Mammals								
Hedgehog	Erinaceus europaeus		✓	<b>✓</b>		Appendix III		
Pygmy Shrew	Sorex minutus		✓	✓		Appendix III		
Irish Hare	Lepus timidus hibernicus	Annex V	✓	<b>✓</b>		Appendix III		
Red Squirrel	Sciurus vul- garis		✓					
Pine Marten	Martes martes	Annex V	✓	✓		Appendix III		
Irish Stoat	Mustela erminea hibernica		✓			Appendix III		
Badger	Meles meles		✓	✓		Appendix III		
Otter	Lutra lutra roensis	Annex II & IV	✓	✓		Appendix II		
Red Deer	Cervus ela- phus		✓					
Sika Deer	Cervus nippon		✓					
Fallow Deer	Dama dama		✓					
Lesser Horse- shoe Bat	Rhinolophus hipposideros	Annex II & IV	✓	<b>✓</b>	Appendix II	Appendix II		
Whiskered Bat	Myotis mystacinus	Annex IV	✓		Appendix II	Appendix II		
Brandt's Bat	Myotis brandti	Annex IV	✓		Appendix II	Appendix II		
Daubenton's Bat	Myotis daubentoni	Annex IV	✓	<b>✓</b>	Appendix II	Appendix II		
Common Pip- istrelle Bat	Pipistrellus pipistrellus	Annex IV	✓	✓	Appendix II	Appendix III		
Soprano Pip- istrelle Bat	Pipistrellus pygmaeus	Annex IV	✓	✓	Appendix II	Appendix II		
Nathusius Pip- istrelle Bat	Pipistrellus nathusii	Annex IV	✓	✓	Appendix II	Appendix II		
Leisler's Bat	Nyctalus leisleri	Annex IV	✓	✓	Appendix II	Appendix II		
Brown Longeared Bat	Plecotus auritus	Annex IV	✓	✓	Appendix II	Appendix II		
Natterer's Bat	Myotis nat- tereri	Annex IV	✓		Appendix II	Appendix II		
Grey Seal	Halichoerus grypus	Annex II & IV	✓					
Common Seal	Phoca vitulina	Annex II & IV	✓					



Table 2.4.3: Protected Animal Species (Other than Birds) Occurring in Cork								
Species	Scientific name	EU Habitats Directive	Wildlife Act	Red Data Book	Bonn Convention	Bern Conven- tion		
Bottlenose Dolphin	Tursiops trun- catus	Annex II & IV	<b>√</b>					
Harbour Por- poise	Phocoena phocoena	Annex II & IV	<b>√</b>					
Reptiles								
Common Lizard	Lacerta vivipara		<b>√</b>					
Amphibians								
Common Frog	Rana tempo- raria	Annex V	✓	✓	Appendix III			
Common Newt	Triturus vul- garis		<b>√</b>					
Crustaceans								
White-clawed Crayfish	Austro- potamobius pallipes	Annex II, IV & V	✓					
Insects								
Marsh Fritillary	Euphydryas aurinia	Annex II						
Molluscs								
Freshwater Pearl Mussel	Margaritifera margaritifera	Annex II, IV & V	<b>√</b>					
Kerry Slug	Geomalacus maculosus	Annex II & IV	<b>√</b>					
Fish								
River Lamprey	Lampetra fluviatilis	Annex II, IV & V		✓				
Brook Lam- prey	Lampetra planeri	Annex II & IV		✓				
Sea Lamprey	Petromyzon marinus	Annex II & IV		✓				
Allis Shad	Alosa alosa	Annex II, IV & V		✓		Appendix III		
Twaite Shad	Alosa fallax	Annex II, IV & V		✓		Appendix III		
Atlantic Salmon	Salmo salar	Annex II, IV & V		✓		Appendix III		
Smelt	Osmerus eperlanus			✓				



Table 2.4.4: Bird Species of Conservation Concern and Special Conservation Significance Occurring in Cork						
Species	Scientific name	Birds Directive	BoCCI (2014- 2019)*	Habitat Notes	SPA sites	
Arctic Tern	Sterna paradi- saea	<b>✓</b>	Amber List	Summer visitor, coastal breeding bird.		
Balearic Shear- water	Puffinus maure- tanicus		Red List			
Bar-tailed Godwit	Limosa lapponica	<b>✓</b>	Amber List	Common winter visitor, Migratory, wintering wader.	Ballycotton Bay SPA, Ballyma- coda Bay SPA, Blackwater Es- tuary SPA, Cork Harbour SPA, Courtmacsherry Bay SPA	
Barn Owl	Tyto alba		Red List	Has undergone major declines; Co. Cork is a stronghold with circa 25 breeding sites.		
Bewick's Swan	Cygnus columbi- anus bewickii	✓	Red List	Winter visitor; e.g. scarce since mid 1990's.		
Black-headed Gull	Larus ridibundus		Red List	Common and widespread.	Ballymacoda Bay SPA, Cork Harbour SPA, Courtmacsherry Bay SPA	
Black-necked Grebe	Podiceps nigri- collis		Red List	Lower Cork Harbour during winter.		
Black-tailed Godwit	Limosa limosa		Amber List	Winter visitor. Estuaries, international important numbers occur at e.g. Cork Harbour, Clonakilty Bay.	Ballycotton Bay SPA, Ballyma- coda Bay SPA, Blackwater Es- tuary SPA, Cork Harbour SPA, Clonakilty Bay SPA, Blackwater Callows SPA, Courtmacsherry Bay SPA	
Black Guillemot	Cepphus grylle		Amber List	Has undergone major declines; Co. Cork is a stronghold with circa 25 breeding sites.		
Brent Goose	Branta bernicla hrota		Amber List	Winter visitor e.g. Ballycotton Bay, Courtmacsherry Bay.		

Table 2.4.4: Bird Species of Conservation Concern and Special Conservation Significance Occurring in Cork						
Species	Scientific name	Birds Directive	BoCCI (2014- 2019)*	Habitat Notes	SPA sites	
Chough	Pyrrhocorax pyrrhocorax	✓	Amber List	Coastal resident, cliffs, headlands and islands. Dis- tribution is west of the country.	Beara Peninsula SPA, Sheep's Head to Toe Head SPA, Galley Head to Duneen Point SPA, Seven Heads SPA	
Commom Gull	Larus canus		Amber List	Common during winter; breeding status unknown.	Ballycotton Bay SPA, Ballymacoda Bay SPA, Cork Harbour SPA, Court- macsherry Bay SPA	
Common Scoter	Melanitta nigra		Red List	Small groups may be seen on passage during autumn. Scarce in winter.		
Common Tern	Sterna hirundo	✓	Amber List	Summer visitor, breed in Cork Harbour.	Cork Harbour SPA	
Coot	Fulica atra		Amber List	Uncommon breeding species.	The Gearagh SPA	
Cormorant	Phalacrocorax phalacrocorax		Amber List	Widespread, rivers, lakes and coastal.	Cork Harbour SPA, Sovereign Islands SPA	
Corncrake	Crex crex	✓	Red List			
Curlew	Numenius arquta		Red List	Common winter visitor. Small breeding numbers.	Ballycotton Bay SPA, Ballymacoda Bay SPA, Black- water Estuary SPA, Cork Harbour SPA, Clonakilty Bay SPA, Courtmacsherry Bay SPA	
Cuckoo	Cuclus canorus		Green List	Summer visitor. Declined in recent years.		
Dunlin	Calidris alpina		Red List	Common winter visitor, estuaries and bays.	Ballymacoda Bay SPA, Blackwater Estuary SPA, Cork Harbour SPA, Clonakilty Bay SPA, Court- macsherry Bay SPA	
Fulmar	Fulmarus glacialis		Green List		Beara Peninsula SPA	

Table 2.4.4: Bird Species of Conservation Concern and Special Conservation Significance Occurring in Cork							
Species	Scientific name	Birds Directive	BoCCI (2014- 2019)*	Habitat Notes	SPA sites		
Gannet	Morus bassanus		Amber List	Coastal waters; breeds on Bull Rock.	The Bull and the Cow Rocks		
Goldcrest	Regulus regulus		Amber List				
Goldeneye	Bucephala clan- gula		Red List	Locally common winter visitor.			
Golden Plover	Pluvialis apricaria	✓	Red List	Common winter visitor e.g. Rosscarbery & Courtmacsherry Bays.	Ballycotton Bay SPA, Ballymacoda Bay SPA, Black- water Estuary SPA, Cork Harbour SPA, Court- macsherry Bay SPA		
Grasshopper Warbler	Locustella naevia		Green List	Uncommon breeding species.			
Great Black- backed Gull	Larus marinus		Amber List				
Great Crested Grebe	Podiceps cristatus		Amber List	Winter visitor e.g. Cork Harbour, uncommon else- where.	Cork Harbour SPA		
Great Northern Diver	Gavia immer	✓	Amber List	Winter visitor, coastal waters. Courtmacsherry Bay.	Courtmacsherry Bay SPA		
Greenfinch	Chloris chloris		Amber List				
Greenland White-fronted Goose	Anser albifrons flavirostris	✓	Amber List	Winter visitor; scarce other than small numbers at kilcolman Bog Nature Reserve & SPA.			
Grey Heron	Ardea cinerea		Green List		Cork Harbour SPA		
Grey Plover	Pluvialis squatarola		Amber List	Common winter visitor. Estuaries and bays.	Ballycotton Bay SPA, Ballymacoda Bay SPA, Cork Harbour SPA		
Grey Wagtail	Motacilla cinerea		Red List				
Guillemot	Uria aalgae		Amber List	Breeding species; Old Head of Kinsale largest colony in county.	Old Head of Kinsale SPA		

Table 2.4.4: Bird Species of Conservation Concern and Special Conservation Significance Occurring in Cork						
Species	Scientific name	Birds Directive	BoCCI (2014- 2019)*	Habitat Notes	SPA sites	
Hen Harrier	Circus cyaneus	<b>√</b>	Amber List	Cork holds approx 20% of national population. e.g. Mullaghareirks, Nagles, Ballyhouras and Boggeraghs. Population stable but possible decline in east.	Stacks to Mullaghareirks, Mount Eagle Bog and West Limerick Hills SPA and Mullaghanish to Musheramore SPA	
Herring Gull	Larus argentatus		Red List			
House Martin	Delichon urbicum		Amber List			
House Sparrow	Passer domes- ticus		Amber List			
Jack Snipe	Lymnocyptes minimus		Amber List	Scarce winter visitor.		
Kestrel	Falco tinnunculus		Amber List			
Kingfisher	Alcedo atthis	<b>√</b>	Amber List	Common & widespread along rivers, streams.		
Kittiwake	Rissa tridactyla		Amber List		Old Head of Kinsale SPA	
Knot	Calidris canutus		Amber List	Common winter visitor. Estuaries and bays.		
Lapwing	Vanellus vanellus		Red List	Common winter visitor. Estuaries, bays and coastal grassland.	Ballycotton Bay SPA, Ballymacoda Bay SPA, Black- water Estuary SPA, Cork Harbour SPA, Court- macsherry Bay SPA	
Lesser Black- backed Gull	Larus fuscus		Amber List		Ballycotton Bay, Ballymacoda Bay SPA, Cork Harbour SPA	
Linnet	Carduelis canna- bina		Amber List			
Little Egret	Egretta garzetta	✓	Green List	Naturalised. Cork Harbour is the stronghold in Co Cork with 4 breeding sites.		
Little Grebe	Tachybaptus ruficollis		Amber List		Cork Harbour SPA	
Mallard	Anas platyrhyn- chos		Green List		The Gearagh SPA	
Meadow Pipit	Anthus pratensis		Red List			

Table 2.4.4: Bird Species of Conservation Concern and Special Conservation Significance Occurring in Cork						
Species	Scientific name	Birds Directive	BoCCI (2014- 2019)*	Habitat Notes	SPA sites	
Merlin	Falco Columbar- ius	✓	Amber List	Difficult to survey and little information. Bird Atlas 2007-2011 may help provide important data. Suitable habitat has declined in recent years.		
Mute Swan	Cygnus olor		Amber List			
Nightjar	Caprimulgus europaeus	✓	Red List	Rare passage migrant.		
Oystercatcher	Haematopus ostralegus		Amber List		Cork Harbour SPA	
Peregrine Falcon	Falco peregrinus	✓	Green List	Widespread. Dra- matic declines in 1950's and 60's but has since re- covered and now increasing.	Sheep's Head to Toe Head SPA	
Pintail	Anas acuta		Red List	Winter visitor; localised - mainly Cork Harbour.	Cork Harbour SPA	
Pochard	Aythya ferina		Red List	Winter visitor. Localised.		
Puffin	Fratercula arctica		Amber List		The Bull and the Cow Rocks	
Razorbill	Alca torda		Amber List	Breeding species; Old Head of Kinsale largest in country.		
Red Grouse	Lagopus lagopus scoticus		Red List	Distribution restricted to North Cork mountains. Rare in Cork.		
Redpoll	Carduelis flam- mea		Green List	Locally common and winter visitor.		
Redshank	Tringa totanus		RedList	Common winter visitor. International important numbers found in e.g. Cork Harbour.	Ballymacoda Bay SPA, Blackwater Estuary SPA, Cork Harbour SPA	
Reed Warbler	Acrocephalus scirpaceus		Amber List	Migratory, sum- mer visitor. Only at Ballyvergan Marsh and Bally- cotton.		
Red-breasted Merganser	Mergus serrator		Green List	Coastal waters, lakes; Cork Harbour, Court- macsherry Bay.	Cork Harbour SPA, Court- macsherry Bay SPA	

Table 2.4.4: Bird Species of Conservation Concern and Special Conservation Significance Occurring in Cork						
Species	Scientific name	Birds Directive	BoCCI (2014- 2019)*	Habitat Notes	SPA sites	
Red-throated Diver	Gavia stellatus	<b>✓</b>	Amber List	Passage mi- grant and winter visitor; coastal waters e.g. Ballycotten Bay, off Knockadoon Head.		
Ring Ouzel	Turdus torquatus		Red List			
Ringed Plover	Charadrius hiat- icula		Green List		Ballycotton Bay SPA, Ballymacoda Bay SPA	
Robin	Erithacus rubec- ula		Amber List			
Sanderling	Calidris alba		Green List		Ballymacoda Bay SPA	
Sand Martin	Riparia riparia		Amber List	Common mi- gratory summer visitor.		
Sandwich Tern	Sterna sandvi- censis	✓	Amber List	Summer visitor; no recent breed- ing records.		
Shag	Phalacrocorax aristotelis		Amber List			
Shelduck	Tadorna tadorna		Amber List	Resident and widespread; breeds in small numbers in many areas.	Cork Harbour SPA, Clonakilty Bay SPA, Court- macsherry Bay SPA	
Short-eared owl	Asio flammeus	✓	Amber List	Winter visitor; coastal farmland and marshes.		
Shovler	Anas clypeata		Red List		Cork Harbour SPA, Kilcolman Bog SPA	
Skylark	Alauda arvensis		Amber List	Uncommon breeding species, most likely declined but Bird Atlas 2007-2011 will provide important data. Lowland and coastal habitats most threatened.		
Snipe	Gallinago gallina- go		Amber List	Widespread; breeding status unknown.		

Table 2.4.4:	Table 2.4.4: Bird Species of Conservation Concern and Special Conservation Significance Occurring in Cork				
Species	Scientific name	Birds Directive	BoCCI (2014- 2019)*	Habitat Notes	SPA sites
Sooty Shearwa- ter	Puffinus griseus		Red List	Common pas- sage migrant late summer - autumn e.g. off Cléire, Galley Head.	
Sparrowhawk	Accipiter nisus		Amber List		
Spotted Fly- catcher	Muscicapa striata		Amber List	Uncommon, woodland habi- tats; has declined significantly.	
Starling	Sturnus vulgaris		Amber List		
Stock Dove	Columba oenas		Amber List	Considered widespread but under-recorded.	
Stonechat	Saxicola torquata		Amber List	Relatively com- mon.	
Storm Petrel	Hydrobates pelagicus	<b>√</b>	Amber List	Summer visitor. Breeding species e.g. Bull and Cow Rocks, Fastnet Rock.	Bull and the Cow Rocks SPA
Swallow	Hirundo rustica		Amber List	Common sum- mer visitor.	
Swift	Apus apus		Amber List		
Teal	Anas crecca		Amber List	Common winter visitor. Not known to breed.	Ballycotton Bay SPA, Ballymacoda Bay SPA, Cork Harbour SPA, Blackwater Callows SPA, Kilcolman Bog SPA, the Gearagh SPA
Tufted Duck	Aythya fuligula		Red List	Winter visitor e.g. Douglas Estuary.	
Turnstone	Arenaria interpres		Green List		Ballycotton Bay SPA, Ballymacoda Bay SPA
Water Rail	Rallus rallus		Green List	Localised breed-ing species.	
White-tailed Sea Eagle	Haliaeetus albi- cilla		Red List		
Whooper Swan	Cygnus cygnus	✓	Amber List	Winter visitor; e.g. Blackwater River and callows.	Blackwater Callows SPA, Kilcolman Bog SPA

Table 2.4.4	Table 2.4.4: Bird Species of Conservation Concern and Special Conservation Significance Occurring in Cork				
Species	Scientific name	Birds Directive	BoCCI (2014- 2019)*	Habitat Notes	SPA sites
Wigeon	Anas penelope		Red List	Common winter visitor. Not known to breed.	Ballymacoda Bay SPA, Blackwater Estuary SPA, Cork Harbour SPA, Blackwater Callows SPA, the Gearagh SPA, Courtmacsherry Bay SPA
Woodcock	Scolopax rusto- cola		Red List	Difficult to survey and probably overlooked.	
Yellowhammer	Emberiza citr- inella		Red List	Locally common. More numerous in south and east of county.	

<sup>\*</sup>Birds of Conservation Concern in Ireland





SCENIC ROUTES
- VIEWS AND
PROSPECTS &
SCENIC ROUTE
PROFILES

## Chapter 5 Scenic Routes - Views and Prospects & Scenic Route Profiles

## Introduction

5.1.1 The overall planning policies relating to landscape in County Cork are set out in **Volume One Chapter 14 Green**Infrastructure and Recreation of the Plan. The specific policies relating to general views and prospects/scenic routes
are set out in Section 14.9 and include objectives GI 14-12 "General Views and Prospects", GI 14-13 "Scenic Routes" GI
14-14 Development along Scenic Route" and GI 14-15 "Development on Approaches to Towns and Villages". The profile
of scenic routes for the county is set out in this chapter.



Table 2.5.1 Scenic Routes – Views and Prospects and Scenic Route Profiles

Rural Char- acter	Not Prevalent	Prevalent
Is There a Sense of Remoteness as you Travel the Route?	o Z	In places along the southern sections of the route
Key Charac- teristics of Land Use	Agriculture, residential & industrial uses	Forestry, grassland agriculture & upland grazing
Structures of Historic or Cultural Importance Visible from Route	No Informa- tion Available	No Informa- tion Available
Description & General Views Being Protected	N8, National Prima- ry Route between Mitchelstown and Kilbehe- ny to County Boundary Views of the Galtee Mountains and pastoral landscape - the gateway to the Golden Vale	Local Roads adjoining Kilworth Mountains Views of the Araglin River Valley, distant views of the Galtee, Kilworth, Knockmeal- down Moun- tain Ranges & Cairn Hill
Main Fea- tures of Land Cover	Pastoral Landscape	Trees, fields, river valley & Knock- meal-down Mountains
Overall Landscape Value	High	High
Landscape Type(s) Route Runs Through	Type 5 Fertile Plain with Moor land Ridge	Type 5 Fertile Plain with Moor land Ridge
Does the Route adjoin a NHA, pNHA, cSAC a SPA or pSPA	o Z	South East- ern section adjoins the Blackwater River SAC
Does Route Run Through or Adjoin High Value Landscape	Yes	≺es
Scenic Route	51	S2

Table 2.5.1 Scenic Routes – Views and Prospects and Scenic Route Profiles

Rural Char- acter	Not Prevalent	Not Prevalent
Is There a Sense of Remoteness as you Travel the Route?	o Z	o Z
Key Charac- teristics of Land Use	Agriculture, & some commercial development	Settlement, grassland agriculture & some trees
Structures of Historic or Cultural Importance Visible from Route	Tower House, Moorepark, Kilworth Camp & Glochamucka Public House	Licklash Country House, St. Martin's Catholic Church & Georgian House at Kilworth, all of which are protected structures & a castle & Carrickabrick Bridge
Description & General Views Being Protected	N8 National Prima- ry Route between Moorepark and Mitch- elstown Views of the Galtee, Na- gle, Kilworth & Knock- mealdown Mountain Ranges	R667 Regional Road, section of local road & R666 Regional Road between Kilworth & Fermoy Views of the Blackwater, Funchion & Argalin River Valleys
Main Fea- tures of Land Cover	Hills, mountains, valleys & pastoral rural landscape	Settlement, residential development, river valley, agriculture & grassland landscape
Overall Landscape Value	High	High
Landscape Type(s) Route Runs Through	Type 5 Fertile Plain with Moor land Ridge	Type 5 Fertile Plain with Moor land Ridge
Does the Route adjoin a NHA, pNHA, cSAC a SPA or pSPA	o Z	Sections of the route adjoin a pNHA Black- water River Callows, SAC Blackwater River and SPA Blackwater Callows
Does Route Run Through or Adjoin High Value Landscape	≺es	Yes
Scenic Route	S3	S 4 5 7 7 7 7 7 7 7 7 7 7 7 7 7 7 7 7 7 7

Table 2.5.1 Scenic Routes – Views and Prospects and Scenic Route Profiles

Rural Char- acter	Prevalent in places	Not Prevalent	Not Prevalent
Is There a Sense of Remoteness as you Travel the Route?	In places	o Z	o Z
Key Charac- teristics of Land Use	Grassland agriculture & forestry	Agriculture & forestry	Agriculture, demesne & village settle- ment
Structures of Historic or Cultural Importance Visible from Route	Glandalane House and Careysville House, both of which are protected structures	No Informa- tion Available	Number of period resi- dences
Description & General Views Being Protected	R666, Regional Road from Coolalisheen Bridge to Ballyalacken Views of the Blackwater River Valley	Local Road to Coolbaun Views of pastoral land- scape & the Bride River Valley	N72 National Secondary Route between Bellvue Cross and Kilbarry overlooking Blackwater valley Views of the Blackwater River Valley & distant Mountain
Main Fea- tures of Land Cover	The Blackwa- ter Valley.	Agriculture, grassland, distant views of the Bride river valley & hills of West Waterford	Blackwa- ter river valley, period residences & substan- tial forestry relating to domains
Overall Landscape Value	High	Medium -High	High
Landscape Type(s) Route Runs Through	Type 5 Fertile Plain with Moor land Ridge	Type 6c Broad Fertile Lowland Valleys also runs slightly into Type 5 to	Type 5 Fertile Plain with Moor land Ridge
Does the Route adjoin a NHA, pNHA, cSAC a SPA or pSPA	pNHA Blackwater Callows, SAC Blackwater River and SPA Blackwater Callows	O <sub>N</sub>	<u>0</u> 2
Does Route Run Through or Adjoin High Value Landscape	Yes	Yes	, kes
Scenic Route	S5	98	25

Table 2.5.1 Scenic Routes – Views and Prospects and Scenic Route Profiles

Rural Character	Not Prevalent
Is There a Sense of Remoteness as you Travel the Route?	<u>0</u> Z
Key Charac- teristics of Land Use	Agriculture
Structures of Historic or Cultural Importance Visible from Route	No Informa- tion Available
Description & General Views Being Protected	Local Road between Glenabo Bridge & Ballynahina Distant views of the Blackwater and Bride River Valleys & local views of wooded valley
Main Fea- tures of Land Cover	Views of trees / forest, golf club, distant agricultural landscape and Corrin Hill
Overall Landscape Value	High - Me- dium
Landscape Type(s) Route Runs Through	Northern section Type 5 & southern section Type 6c
Does the Route adjoin a NHA, pNHA, cSAC a SPA or pSPA	<u>8</u>
Does Route Run Through or Adjoin High Value Landscape	Yes
Scenic Route	80 SV

Table 2.5.1 Scenic Routes – Views and Prospects and Scenic Route Profiles

Rural Char- acter	Not Prevalent	Not prevalent
Is There a Sense of Remoteness as you Travel the Route?	o Z	o Z
Key Charac- teristics of Land Use	Agriculture, forestry, stud farms & demesne lands with elements of one-off housing	Forestry, agriculture & settlement
Structures of Historic or Cultural Importance Visible from Route	Castlehyde Church of Ireland, Cregg House & Castle, all of which are protected structures, Castlehyde Domain & Castlehyde Hotel	Church of the Nativity of the Blessed Virgin & Convamore Lodge & Farm Buildings all of which are protected structures & substantial houses
Description & General Views Being Protected	N72 National Secondary Route between Cregg Castle, Castlehyde & Fermoy. Views of the settlement of Fermoy, the Blackwater Valley, the eastern slopes of the Nagle Mountains & demesne walls, characteristic of the area	N72, National Secondary Route from Renny Lower through village of Ballyhooly Views of the Blackwater Valley & the northern slopes of the Nagle Moun- tains
Main Fea- tures of Land Cover	Agriculture, wooded river valley & mountains. Domain walls & houses.	Settlement, country residences & domain walls, agricultural landscape, Blackwater River Valley, Nagle Mountains & one-off housing
Overall Landscape Value	High	High
Landscape Type(s) Route Runs Through	Type 5 Fertile Plain with Moor land Ridge	Type 5 Fertile Plain with Moor land Ridge
Does the Route adjoin a NHA, pNHA, cSAC a SPA or pSPA	pNHA and SAC	SAC
Does Route Run Through or Adjoin High Value Landscape	, ∀es	≺ S
Scenic Route	6S	S10

Table 2.5.1 Scenic Routes – Views and Prospects and Scenic Route Profiles

Rural Char- acter	Prevalent	Prevalent	Prevalent
Is There a Sense of Remoteness as you Travel the Route?	Yes	Yes	Yes
Key Charac- teristics of Land Use	Forestry & agriculture	Forestry & pastoral grasslands	Commercial
Structures of Historic or Cultural Importance Visible from Route	No Informa- tion Available	Holy well	No Informa- tion Available
Description & General Views Being Protected	Local Road at Carrigacun- na through Nagle Mountains to Ross River Valley to Fid- dane Bridge Views of the Nagle Moun- tains	Local Road between Knuttery and Bottlehill Views of roll- ing landscape	Local Road from Craig Cross Roads to County Boundary Views of the Ballyhoura Mountains & the Awbeg Valley
Main Fea- tures of Land Cover	Agriculture, forestry, upland moor & bog lands & the slopes of the Nagle & Moynass Mountains	Forestry, undulating rural landscape, interspersed grasslands & conifer plantations	Commercial forestry & grassland
Overall Landscape Value	High - Me- dium	Medium	High
Landscape Type(s) Route Runs Through	Type 5 & southern section falls into Type 13b Valleyed Marginal Mid-dle-ground	Type 10b Fissured Fertile Mid- dle-ground	Type 5 Fertile Plain with Moor land Ridge
Does the Route adjoin a NHA, pNHA, cSAC a SPA or pSPA	Small section of the western arm adjoins a SAC	o Z	o Z
Does Route Run Through or Adjoin High Value Landscape	o Z	o Z	Yes
Scenic Route	S11	S12	S13

Table 2.5.1 Scenic Routes – Views and Prospects and Scenic Route Profiles

Rural Char- acter	Not prevalent	Prevalent	Prevalent
Is There a Sense of Remoteness as you Travel the Route?	o Z	Yes	Yes
Key Charac- teristics of Land Use	Industrial, residential, commercial & tillage farming	Commercial forestry, settlement & wind farms	Settlement, one-off housing, subsistence farming & wind turbines
Structures of Historic or Cultural Importance Visible from Route	Period residences & demesne	Settlement of Rockchap- el & St. Pe- ter's Catholic Church at Toorengre- na, which is a protected structure	No Informa- tion Available
Description & General Views Being Protected	N72 National Secondary Route be- tween Mallow and Ros- keen Bridge Views of the Blackwater valley	Local Road northwards from Meelin to Rockchap- el to County Boundary Views of rolling upland landscape & the Feale River Valley	Local Road at Taur Views of rolling upland landscape
Main Fea- tures of Land Cover	Settlement, industrial uses, Mallow Race Course & agriculture	Poor scrub land, some improved grassland, forestry & wind farms	Upland moor land scrub, commercial forestry & some improved grassland
Overall Landscape Value	High	Medium	Medium
Landscape Type(s) Route Runs Through	Type 5 Fertile Plain with Moor land Ridge	Туре 14a & Туре 11	Τγρе 14a & Τγρе 11
Does the Route adjoin a NHA, pNHA, cSAC a SPA or pSPA	SAC	SAC	°Z
Does Route Run Through or Adjoin High Value Landscape	O Z	O N	O Z
Scenic Route	S14	S15	S16

Table 2.5.1 Scenic Routes - Views and Prospects and Scenic Route Profiles

Rural Character	Not prevalent	Prevalent
Is There a Sense of Remoteness as you Travel the Route?	o Z	Yes
Key Charac- teristics of Land Use	Agriculture	Subsistence farming & upland commercial forestry
Structures of Historic or Cultural Importance Visible from Route	No Informa- tion Available	No Informa- tion Available
Description & General Views Being Protected	Local Road West of Newmarket from Anne's Bridge to Blueford Cross Roads. Views of rolling land- scape & the Glenlara & Owenkeel	Local Mountain roads between Seefin, Kilcorney & Nad Views of the Boggeragh Mountains & distant views of the Ca- herbranagh & Derrynasag- gart Mountains
Main Fea- tures of Land Cover	Rough grazing land, improved grassland, settlement &rolling upland	Grass valleys, rough upland grazing, commercial forestry, Boggeragh Mts. & Owenbaun River Valley
Overall Landscape Value	Medium	Medium
Landscape Type(s) Route Runs Through	Type 11 Broad Marginal Mid- dle-ground Valleys	Τype 11 & Type 14b
Does the Route adjoin a NHA, pNHA, cSAC a SPA or pSPA	SAC Black- water River	SAC Black- water River
Does Route Run Through or Adjoin High Value Landscape	o Z	o Z
Scenic Route	S17	S18

Table 2.5.1 Scenic Routes – Views and Prospects and Scenic Route Profiles

Rural Char- acter	Prevalent	Prevalent
Is There a Sense of Remoteness as you Travel the Route?	Yes	Υes
Key Charac- teristics of Land Use	Agriculture	Subsistence farming, commercial forestry, Millstreet Country Park & one-off housing
Structures of Historic or Cultural Importance Visible from Route	Archaeologi- cal remains	Duhallow Way, Kerry- man's Table, Millstreet Country Park & megalithic material
Description & General Views Being Protected	R579 Regional Road from Glenaknockane towards Donou ghmore Views of Boggeragh Mountains & rural uplands	Local Roads at Mushera in the Boggeragh Mountains and roads from Mushera to Ballynagree, Lackdotia and Rylane Cross. Views of and from the Boggeragh Mountains, views of the Knocknagoun Mountains & remote rural landscape
Main Fea- tures of Land Cover	Rural landscape & mountain- ous rugged upland	Mountains, extensive mountain valleys, lowlands, vegetation & settlement
Overall Landscape Value	Medium	Medium (x3) - High
Landscape Type(s) Route Runs Through	Type 14b & Type 10b Fissured Fertile Mid- dle-ground	Type 15b,- Type 11, Type 10b, Type 13a
Does the Route adjoin a NHA, pNHA, cSAC a SPA or pSPA	O Z	SAC Black- water River & pNHA Boggeragh Mountains
Does Route Run Through or Adjoin High Value Landscape	o Z	o Z
Scenic Route	S19	S20

Table 2.5.1 Scenic Routes – Views and Prospects and Scenic Route Profiles

Rural Char- acter	Prevalent	Prevalent
Is There a Sense of Remoteness as you Travel the Route?	o Z	Yes
Key Charac- teristics of Land Use	Subsistence farming	Very poor wetland with steep-ly sloping terrain used for sheep farming & commercial forestry
Structures of Historic or Cultural Importance Visible from Route	Carriganim- my Catholic Church, which is a protected structure & the birth place of Peadar O'Laoire	Megaliths
Description & General Views Being Protected	R582 Regional Road at Carriganima Views of the Musherabeg Mountains & the rural landscape	Local Road to south east of Derrynasagagart Mountains from Caumcarrig to Bohill River Views of Derrynasaggart Mountains, rockscape, river valleys & remote rural landscape
Main Fea- tures of Land Cover	Hills, valleys & settlement of Carrigan- immy	Commercial forestry, bog land, moor land, mountains and distant views of improved farmland
Overall Landscape Value	High - Me- dium	Medium -High
Landscape Type(s) Route Runs Through	Type 13a Valleyed Marginal Mid- dle-ground & Type 15b Ridged & Peaked Up- land	Type 15b Ridged & Peaked Up- land & Type 12a Rolling Marginal Mid- dle-ground
Does the Route adjoin a NHA, pNHA, cSAC a SPA or pSPA	o Z	o Z
Does Route Run Through or Adjoin High Value Landscape	o Z	o Z
Scenic Route	S21	S22

Table 2.5.1 Scenic Routes - Views and Prospects and Scenic Route Profiles

Rural Char- acter	Prevalent	
Is There a Sense of Remoteness as you Travel the Route?	o Z	
Key Charac- teristics of Land Use	Agriculture	
Structures of Historic or Cultural Importance Visible from Route	Baile Bhuirne Bridge, Slievereagh Ornamental Tower, Old Baile Bhuirne Bridge, St. Gobnet's (Former Church of Ire- land Church), Teampeall Gobnaitan Monastic Settlement not visible but located just off the route, all of which are protected structures	
Description & General Views Being Protected	N22, National Primary Route from Macroom to Baile Bhuirne to County Boundary Views of Derrynasaggart Mountains, surrounding hills, the Sullane River Valley & rugged landscape	
Main Fea- tures of Land Cover	Hills, valleys & settlement	
Overall Landscape Value	Medium -High (x2)	
Landscape Type(s) Route Runs Through	Type 15b Ridged & Peaked Up- land & Type 12a Rolling Marginal Middle-ground & Type 13a Valleyed Marginal Middle-ground	
Does the Route adjoin a NHA, pNHA, cSAC a SPA or pSPA	cSAC & pNHA St. Gobnet's Wood	
Does Route Run Through or Adjoin High Value Landscape	o Z	
Scenic Route	S23	

Table 2.5.1 Scenic Routes – Views and Prospects and Scenic Route Profiles

Rural Char- acter	Prevalent	Prevalent	Not Prevalent
Is There a Sense of Remoteness as you Travel the Route?	In places	Yes	o Z
Key Charac- teristics of Land Use	Subsistence farming	Forestry	Subsistence farming, settlement & industry (tim- ber process- ing)
Structures of Historic or Cultural Importance Visible from Route	Coom Public House	No Informa- tion Available	Milleeny Bridge, which is a protected structure & the site of the ambush during the civil war
Description & General Views Being Protected	Local Road between Cúil Aodhaand Coom Views of the foothills of the Derrynasaggart Mountains, surrounding hills & the Sullane River	Section of winding local road joining The Coom & Reananerree Road Views of Foilanumera, M-weelin & Carrigalougha	Local Road between Lis- sacresig and the Mouth of the Glen Views of rugged landscape & valleys
Main Fea- tures of Land Cover	Hills & valleys	Rock out- crops	Hills & valleys
Overall Landscape Value	High - Medi- um - High	High - Me- dium	High (x2) - medium
Landscape Type(s) Route Runs Through	Τype 12a, Τype 15b & Type 16c	Type 16c Glaciated Cradle Valleys & Type 15a Ridged & Peaked Up- land	Type 13a & Type 12a
Does the Route adjoin a NHA, pNHA, cSAC a SPA or pSPA	o Z	o Z	° Z
Does Route Run Through or Adjoin High Value Landscape	o Z	o Z	o Z
Scenic Route	S24	S25	S26

Table 2.5.1 Scenic Routes – Views and Prospects and Scenic Route Profiles

Rural Char- acter	Prevalent	Prevalent
Is There a Sense of Remoteness as you Travel the Route?	Yes	Yes
Key Charac- teristics of Land Use	Subsistence farming	Agriculture & Forestry
Structures of Historic or Cultural Importance Visible from Route	Chapel at Guagán Barra	No Informa- tion Available
Description & General Views Being Protected	Local Road between Guagán Barra and the Mouth of the Glen Views of Coomatag- gart Moun- tain, hills, valleys & Guagán Barra	R584 Regional Road, Scenic road at the Pass of Keimaneig to Guagán Barra Views of the surrounding remote rural landscape & rugged mountains
Main Fea- tures of Land Cover	Hills, valleys & rock out-crops	Woodland, forestry, mountains, hillsides, & pastoral landscape
Overall Landscape Value	Medium - High	High - Me- dium
Landscape Type(s) Route Runs Through	Τype 15a & Type 16a	Type 16a Glaciated Cradle Valleys & Type 15a Ridged & Peaked Up- land
Does the Route adjoin a NHA, pNHA, cSAC a SPA or	pNHA Guagán Barra Lake	° Z
Does Route Run Through or Adjoin High Value Landscape	, S	Yes
Scenic Route	S27	S28

Table 2.5.1 Scenic Routes – Views and Prospects and Scenic Route Profiles

Rural Char- acter	Prevalent	Prevalent
Is There a Sense of Remoteness as you Travel the Route?	Yes	, es
Key Charac- teristics of Land Use	Agriculture & Forestry	Intensive forestry, agriculture & residential
Structures of Historic or Cultural Importance Visible from Route	No Informa- tion Available	No Informa- tion Available
Description & General Views Being Protected	R585 Regional Road to Kealkill via Cousane Gap to Derragh Bridge Views of remote mountainous landscape	Local Roads between Dunmanway and Coolkellure, Castledonovan and Bantry. Views of hills, mountains, the Rivers Clodagh, llen & Owennashingaun, Lough Bofinna & the surrounding rugged remote rural landscape
Main Fea- tures of Land Cover	Trees & pastoral landscape	Forestry, residential development, mountains & lakeside
Overall Landscape Value	Very High - Medium	Very High - Medium - High - Low
Landscape Type(s) Route Runs Through	Type 4 Rug- ged Ridge Peninsula & Type 15a Ridged & Peaked Up- land	Type 4 Rug- ged Ridge Peninsulas, Type 9 Broad Marginal Mid- dle-ground & Lowland Ba- sin, Type 6a & Type 16b
Does the Route adjoin a NHA, pNHA, cSAC a SPA or pSPA	o Z	o Z
Does Route Run Through or Adjoin High Value Landscape	, ≺es	, √es
Scenic Route	S29	S30

Table 2.5.1 Scenic Routes – Views and Prospects and Scenic Route Profiles

Rural Char- acter	Prevalent	Prevalent
Is There a Sense of Remoteness as you Travel the Route?	o Z	Yes
Key Charac- teristics of Land Use	Agriculture & mature woodland	Agriculture
Structures of Historic or Cultural Importance Visible from Route	No Informa- tion Available	No Informa- tion Available
Description & General Views Being Protected	Local Road, R637 & R586 Region- al Roads between Ballineen and Ball- incarriga to Dunmanway Views of mature woodland, rolling hills & remote rural landscape	Local Roads from South Lake Road Inchigeela and Béal Átha an Ghaort- haidh, via Curraheen to Tullagh Views of Lough Allua & the surrounding
Main Fea- tures of Land Cover	Rolling hillsides, agri- cultural lands & woodland	Mature trees, pastoral land- scape with hills in the distance
Overall Landscape Value	High	Medium
Landscape Type(s) Route Runs Through	Type 6a Broad Fertile Lowland Valleys	Type 15a Ridged & Peaked Up- land & Type 12b Rolling Marginal Mid- dle-ground
Does the Route adjoin a NHA, pNHA, cSAC a SPA or	o Z	pNHA Lough Allua
Does Route Run Through or Adjoin High Value Landscape	o Z	o Z
Scenic Route	531	S32

Table 2.5.1 Scenic Routes – Views and Prospects and Scenic Route Profiles

Rural Char- acter	Prevalent	In places
Is There a Sense of Remoteness as you Travel the Route?	Yes	In places
Key Charac- teristics of Land Use	Agriculture & forestry	Subsistence farming
Structures of Historic or Cultural Importance Visible from Route	No Informa- tion Available	Tuck Mill which is a protected structure & the settle- ments of Béal Átha an Ghaorthaidh & Inchi- geelagh
Description & General Views Being Protected	Local Road between Béal Átha an Ghaorthaidh - branch off S. Lake Road and Kealvaugh Views of Lough Allua, surrounding lakes, hills & remote rural	R584 Regional Road between Inchigeela & Béal Átha an Ghaorthaidh to Keimaneigh Views of Lough Allua, Lee River Valley, Shehy Mountains, hills & surrounding rugged landscape
Main Fea- tures of Land Cover	Trees, agri- cultural land & mountains	Hills, mature trees, forest- ry, pastoral landscape & Lough Allua
Overall Landscape Value	Medium	Medium
Landscape Type(s) Route Runs Through	Type 15a Ridged & Peaked Up- land	Type 15a Ridged & Peaked
Does the Route adjoin a NHA, pNHA, cSAC a SPA or	pNHA Lough Alllua	pNHA Lough Allua
Does Route Run Through or Adjoin High Value Landscape	o Z	≺es
Scenic Route	533	534

Table 2.5.1 Scenic Routes – Views and Prospects and Scenic Route Profiles

Rural Char- acter	Not Prevalent	Prevalent
Is There a Sense of Remoteness as you Travel the Route?	o Z	Yes
Key Charac- teristics of Land Use	Agriculture - subsistence farming	Subsistence farming & forestry
Structures of Historic or Cultural Importance Visible from Route	Dromcarra Castle	Archaeologi- cal features
Description & General Views Being Protected	Local Road Between Drom- carra and Rossmore Views of roll- ing hills, open countryside, valley, the River Lee & distant mountain views	Local Roads adjoining Teerelton to the east Views of val- leys & rugged mountainous landscape
Main Fea- tures of Land Cover	Minor hills & valleys	Mountains, valleys, grasslands & trees
Overall Landscape Value	Medium - High	Low
Landscape Type(s) Route Runs Through	Type 15a Ridged & Peaked Up- land & Type 13a Valleyed Marginal Mid- dle-ground	Type 10a Fissured Fertile Mid- dle-ground
Does the Route adjoin a NHA, pNHA, cSAC a SPA or pSPA	<u>0</u>	O Z
Does Route Run Through or Adjoin High Value Landscape	o Z	o Z
Scenic Route	S 3 5	536

Table 2.5.1 Scenic Routes – Views and Prospects and Scenic Route Profiles

Rural Character	Prevalent in places	Prevalent
Is There a Sense of Remoteness as you Travel the Route?	o Z	Yes
Key Charac- teristics of Land Use	Agriculture, forestry & residential	Agriculture, forestry, settlement, quarrying, amenity & recreation
Structures of Historic or Cultural Importance Visible from Route	St. Senan's Church of Ireland, Dripsey Bridge, St. John's Catholic Church, Coachford Church of Ireland, Carrigadro- hid Castle & Bridge, & Sleeveen East Bridge, all of which are protected structures	No Informa- tion Available
Description & General Views Being Protected	Local Road & R618 Regional Road approaching Macroom via Coachford Views of the Lee Valley & reservoir, rural landscape & the Sullane River	Local Road & R619 Regional Road between Curraghbeg & Coachford Views of the Lee Valley, the reservoir, surrounding hillsides & Farran wood
Main Fea- tures of Land Cover	Settlement, hills, wooded area, valley & reservoir.	Valley, lake, river, distant hill views & settlement
Overall Landscape Value	Very High - High (x2)	High (x2)
Landscape Type(s) Route Runs Through	Type 6a Broad Fertile Lowland Val- leys, & Type 8 Hilly River & Reservoir Valleys	Type 8 Hilly River and Reservoir Valleys & Type 6a Broad Fertile Lowland Valleys
Does the Route adjoin a NHA, pNHA, cSAC a SPA or	pNHA Lee Valley	o Z
Does Route Run Through or Adjoin High Value Landscape	≺es	Yes
Scenic Route	537	S38

Table 2.5.1 Scenic Routes – Views and Prospects and Scenic Route Profiles

Rural Char- acter	Prevalent	Not Prevalent	Prevalent
Is There a Sense of Remoteness as you Travel the Route?	o Z	o Z	o Z
Key Charac- teristics of Land Use	Settlement, residential and agricul- tural	Industry, residential, agriculture & urban area	Residential & agriculture
Structures of Historic or Cultural Importance Visible from Route	St. Mary's Catholic Church, a protected structure		No Informa- tion Available
Description & General Views Being Protected	Section of Local Road from Waterloo to Grenagh Views of wooded banks of the River Martin	Local Road approaching Caherlag and Glounthane; Views of the Estuary & Harbour, wooded land- scape, open countryside & hillsides	Local Road at Forest-town, N.W. Car- rigtwohill and Westwards to Caherlag Views of the Harbour, open coun- tryside & tree lined hillsides
Main Fea- tures of Land Cover	River Martin, agricultural fields and trees	Estuary, intermittent distant views of the harbour, & Little Island, residential, trees & vegetation	Extensive vegetation & tree cover, one-off housing, residential estates and the harbour
Overall Landscape Value	Medium	Very High	Very High
Landscape Type(s) Route Runs Through	Type 10b Fissured Fertile Mid- dle-ground	Type 1 City Harbour & Estuary	Type 1 City Harbour & Estuary
Does the Route adjoin a NHA, pNHA, cSAC a SPA or pSPA		pNHA Great Island Chan- nel & SAC Great Island Channel	<u>0</u> Z
Does Route Run Through or Adjoin High Value Landscape	O Z	Υes	, √es
Scenic Route	S40	S41	S42

Table 2.5.1 Scenic Routes – Views and Prospects and Scenic Route Profiles

Rural Char- acter	Prevalent	Prevalent
Is There a Sense of Remoteness as you Travel the Route?	o Z	Yes
Key Charac- teristics of Land Use	Urban area, settlement, one-off housing, agriculture & residential development	Agriculture & forestry
Structures of Historic or Cultural Importance Visible from Route	No Informa- tion Available	No Informa- tion Available
Description & General Views Being Protected	R626 Re- gional Road between Lisgoold and Carrigogna Views of wooded landscape & intermittent views of open countryside Local Road between Monaleen Bridge, Ardlass & Gurteen Cross Roads Views of hills & rural land- scape	
Main Fea- tures of Land Cover	Trees, steep wooded valley, settle-ment, hedge-rows & open countryside scape & forestry	
Overall Landscape Value	Very High - medium	Medium
Landscape Type(s) Route Runs Through	Type 1 City Harbour & Estuary & Type 10b Fissured Fertile Mid- dle-ground	Type 10b Fissured Fertile Mid- dle-ground
Does the Route adjoin a NHA, pNHA, cSAC a SPA or pSPA	o Z	o Z
Does Route Run Through or Adjoin High Value Landscape	Yes	o Z
Scenic Route	S43	S44

Table 2.5.1 Scenic Routes – Views and Prospects and Scenic Route Profiles

Rural Char- acter	Prevalent	Prevalent
Is There a Sense of Remoteness as you Travel the Route?	Yes	o Z
Key Charac- teristics of Land Use	Forestry & agriculture	Agriculture
Structures of Historic or Cultural Importance Visible from Route	No Informa- tion Available	No Informa- tion Available
Description & General Views Being Protected	Section of the R634 regional road between Youghal and Tallow leading to the County Bounds Distant mountain views & rural	N25 National Primary Route between Coolaha & the County Bounds Intermitant views of Youghal Bay, distant mountain views & views of the Tourig & Blackwater Rivers
Main Fea- tures of Land Cover	Rural land- scape, dis- tant moun- tain views, hedgerows & forestry	Coastal & agricultural landscape with distant mountains
Overall Landscape Value	Medium	Very High - Medium
Landscape Type(s) Route Runs Through	Type 10b Fissured Fertile Mid- dle-ground	Type 2 Broad Bay Coast & Type 10b Fissured Fertile Mid- dle-ground
Does the Route adjoin a NHA, pNHA, cSAC a SPA or pSPA	o Z	cSAC Black- water River & pNHA Black- water River & Estuary
Does Route Run Through or Adjoin High Value Landscape	o Z	, √es
Scenic Route	S45	S 4 6

Table 2.5.1 Scenic Routes – Views and Prospects and Scenic Route Profiles

Rural Char- acter	Prevalent	Prevalent
Is There a Sense of Remoteness as you Travel the Route?	Yes	Yes
Key Charac- teristics of Land Use	Agriculture, settlement & residential	Settlement, fishing, boating & agriculture
Structures of Historic or Cultural Importance Visible from Route	Thatch house at Ballys- kibbole, a protected structure & a castle	St. Coleman's Church, two thatch hous- es, Star of the Sea Catholic Church, all of which are protected structures & the set- tlement of Ballycotton
Description & General Views Being Protected	Local Road between Garryvoe and Knockadoon Views of Youghal & Ballycotton Bay, Knock- adoon Head, Capel Island & coastline	R629 & Local Road between Ballycotton & Kilmacahill Sea views
Main Fea- tures of Land Cover	Coastline, agricultural landscape, hedgerow, settlement scape, Ballycotton Bay, hedgerow & vegetation	
Overall Landscape Value	Very High	
Landscape Type(s) Route Runs Through	Type 2 Broad Bay Coastal Type 2 Broad Bay Coast	
Does the Route adjoin a NHA, pNHA, cSAC a SPA or pSPA	pNHA Capel Island & Knocka-doon Head Head bNHA Bally- cotton, Bal- lynamona, Shanagarry, pNHA Bal- lycotton Islands, SPA	
Does Route Run Through or Adjoin High Value Landscape	Yes	
Scenic Route	S47 S48	

Table 2.5.1 Scenic Routes – Views and Prospects and Scenic Route Profiles

Rural Char- acter	Prevalent	Prevalent
Is There a Sense of Remoteness as you Travel the Route?	Yes	Yes
Key Charac- teristics of Land Use	Agriculture & urban area	Agriculture & residential
Structures of Historic or Cultural Importance Visible from Route	St. Coleman's Church, & thatch houses, all of which are protected structures, church at Inch & the settlement of Ballycotton	Inch Church
Description & General Views Being Protected	Local Road between Inch and Ballycotton via Bally- branagan & Churchtown Views of the sea & the rural coastal	Local Road between Inch and Ballyrookery Views of the sea & the rural coastal environment
Main Fea- tures of Land Cover	Rural land- scape & settlement	Rural landscape, settlement & one-off housing
Overall Landscape Value	Very High	Very High - Medium
Landscape Type(s) Route Runs Through	Type 2 Broad Bay Coast	Type 2 Broad Bay Coast & Type 6b Broad Fertile Lowland Valleys
Does the Route adjoin a NHA, pNHA, cSAC a SPA or pSPA	<u>0</u>	o Z
Does Route Run Through or Adjoin High Value Landscape	Υes	Yes
Scenic Route	S49	S50

Table 2.5.1 Scenic Routes – Views and Prospects and Scenic Route Profiles

Rural Character	Prevalent	Prevalent	Not Prevalent
Is There a Sense of Remoteness as you Travel the Route?	o Z	Yes	o Z
Key Charac- teristics of Land Use	Agriculture & residential	Agriculture	Settlement, residential & associated harbour uses
Structures of Historic or Cultural Importance Visible from Route	Coastguard Station, St. Micheal's & All Angel's Church, Whitegate House, Church of the Mother of God & the Holy Trinity Church, all of which are protected	Triple Lime- kiln & Mar- tello Tower, both of which are protected structures & a castle	Haulbowline Island & Cobh Cathedral
Description & General Views Being Protected	R630 Regional Road & Local Road from Ballynacorra via East Ferry to Whitegate and Roche's Point Views of the Estuary & Harbour, Roche's Point & the rural coastal environment	Local Road at N.E. Great Island Views of Great Island Channel & rural coastal	R624 Regional Road, between Cobh and Belvelly Views of the Upper Harbour and coastal environment.
Main Fea- tures of Land Cover	Rural landscape, settlement, wooded area & estuary	Rural landscape, Great Island Channel & vegetation	Settlement, vegetation, estuary & one-off housing
Overall Landscape Value	Very High	Very High	Very High
Landscape Type(s) Route Runs Through	Type 1 City Harbour & Estuary & Type 6b Broad Fertile Lowland Valleys	Type 1 City Harbour & Estuary	Type 1 City Harbour & Estuary
Does the Route adjoin a NHA, pNHA, cSAC a SPA or	SPA Cork Harbour & PNHA White- gate Bay, pNHA Ros- tellan Lough, Aghada Shore & Poul- nabibe Inlet, pNHA & SAC Great Island Channel	pNHA Great Island Channel, SPA & SAC Cork Harbour	pNHA & SAC Great Island Channel
Does Route Run Through or Adjoin High Value Landscape	Yes	Yes	s \
Scenic Route	S51	S52	S 53

Table 2.5.1 Scenic Routes – Views and Prospects and Scenic Route Profiles

Rural Char- acter	Not Prevalent	Not prevalent
Is There a Sense of Remoteness as you Travel the Route?	o Z	°Z
Key Charac- teristics of Land Use	Industry, residential, amenity, maritime, commercial & agriculture	Agriculture & residential
Structures of Historic or Cultural Importance Visible from Route	St. Coleman's Cathedral, Martello Tow- er & Naval Base	Ballea Castle, a protected structure
Description & General Views Being Protected	R610 Regional Road, Local Road & N28 National Primary Route between Passage West and Ringaskiddy Views of the Harbour al Road by Ballea Woods & the river, Carrigaline Views of open countryside, sheltered wooded	
Main Fea- tures of Land Cover	Cork harbour & Great Island Pastoral fields & settlement	
Overall Landscape Value	Very High High - Very High	
Landscape Type(s) Route Runs Through	Type 1 City Harbour & Estuary	Type 6a Broad Fertile Lowland Val- leys & Type 3 Indented Estuarine Coast
Does the Route adjoin a NHA, pNHA, cSAC a SPA or pSPA	pNHA Mons- town Creek	o Z
Does Route Run Through or Adjoin High Value Landscape	Yes	o Z
Scenic Route	S54	S57

Table 2.5.1 Scenic Routes – Views and Prospects and Scenic Route Profiles

Rural Char- acter	Not Prevalent	Not Prevalent
Is There a Sense of Remoteness as you Travel the Route?	o Z	o Z
Key Charac- teristics of Land Use	Residential, industrial, amenity & recreation, boating, agriculture & pharmaceutical industry	Tourism, recreation, amenity & associated harbour uses - industry
Structures of Historic or Cultural Importance Visible from Route	Drake's Pool (associations with Sir Fran- cis Drake), number of country houses & the village of Crosshaven	Knocknagore Catholic Church, Holy Trinity Church of Ireland & Crosshaven House, all of which are protected structures, views of Roches Point & Martello Tower
Description & General Views Being Protected	R612 Regional Road from-Carrigaline to Crosshaven, Views of the Owenboy River, the Harbour & coastal landscape	R612 Regional Road & Local Roads between Crosshaven and Myrtleville, Church Bay, Camden, Weavers Point and Fountainstown Views of the sea & coastal landscape
Main Fea- tures of Land Cover	Estuary of the Owenboy River & pas- torallands	Harbour
Overall Landscape Value	Very High	Very High (x2)
Landscape Type(s) Route Runs Through	Type 3 Indented Estuarine Coast	Type 3 Indented Es- tuarine Coast & Type 1 City Harbour & Estuary
Does the Route adjoin a NHA, pNHA, cSAC a SPA or pSPA	pNHA Owen- boy River	pNHA Foun- tains -town Swamp
Does Route Run Through or Adjoin High Value Landscape	Yes	≺es
Scenic Route	S 58	85 85

Table 2.5.1 Scenic Routes – Views and Prospects and Scenic Route Profiles

Rural Char- acter	Not Prevalent	Not Prevalent
Is There a Sense of Remoteness as you Travel the Route?	o Z	o Z
Key Charac- teristics of Land Use	Agriculture, mari-culture, recreation, leisure & tourism	Associated harbour uses, recreation, leisure & tourism
Structures of Historic or Cultural Importance Visible from Route	Walton Court (Country House & Corporate Centre) & Coastguard Station both of which are protected structures & a number of other country houses, e.g. Ardfield House	Raffeen Country House, Mi- cheal O'Fla- herty House, the former Rincurran Church of Ireland & Charles Fort, all of which are protected structures & the historic area of Scilly
Description & General Views Being Protected	R600 Regional Road & Local Road from Kinsale to Ringville and to Ballinaclashet and Oysterhaven Views of the sea, Kinsale Harbour, Oysterhaven Creek & woodlands	Local Road between Kinsale and Clonleigh via Summercove Views of the Harbour, Kinsale & wooded area
Main Fea- tures of Land Cover	Small settle- ments	Settlement, harbour & James Fort
Overall Landscape Value	Very High - Medium	Very High
Landscape Type(s) Route Runs Through	Type 3 Indented Estuarine Coast & Type 7b Rolling Patchwork Farmland	Type 3 Indented Estuarine Coast
Does the Route adjoin a NHA, pNHA, cSAC a SPA or	o Z	o Z
Does Route Run Through or Adjoin High Value Landscape	Yes	Yes
Scenic Route	98 8	S61

Table 2.5.1 Scenic Routes – Views and Prospects and Scenic Route Profiles

Rural Character	Not Prevalent	
Is There a Sense of Remoteness as you Travel the Route?	<u>o</u>	
Key Charac- teristics of Land Use	Tourism & agriculture	
Structures of Historic or Cultural Importance Visible from Route	White Castle (remains), protected structure	
Description & General Views Being Protected	R606 & R600 Region- al Roads between Kinsale and Ballythomas (Coast Road). Views of the Bandon River, Whitecas- tle Creek & James Fort	
Main Fea- tures of Land Cover	River valley	
Overall Landscape Value	Medium - Very High	
Landscape Type(s) Route Runs Through	Type 7bRolling Patchwork Farmland & Type 3 Indented Estuarine Coast	
Does the Route adjoin a NHA, pNHA, cSAC a SPA or pSPA	o Z	
Does Route Run Through or Adjoin High Value Landscape	Yes	
Scenic Route	S62	

Table 2.5.1 Scenic Routes – Views and Prospects and Scenic Route Profiles

Rural Char- acter	Not Prevalent		
Is There a Sense of Remoteness as you Travel the Route?	o Z		
Key Charac- teristics of Land Use	Agriculture, tourism & some indus- try.		
Structures of Historic or Cultural Importance Visible from Route	Poulnalong Castle, The Found Out - vernacular dwelling & Innishannon House/hotel, all of which are protected structures & the Battle of Kinsale Me- morial Chair, Dunderrow graveyard, period residence at Shipool & a vintage cottage		
Description & General Views Being Protected	R605 Re- gional Road & Local Road between Innishannon and Kinsale via Shippool Views of woodland & the Bandon River Valley		
Main Fea- tures of Land Cover	Valley & trees		
Overall Landscape Value	Medium - High - Very High		
Landscape Type(s) Route Runs Through	Type 7b Rolling Patch- work Farm- land, Type 6a Broad Fertile Lowland Val- leys & Type 3		
Does the Route adjoin a NHA, pNHA, cSAC a SPA or pSPA	pNHA Ban- don Valley Below Innis- hann-on		
Does Route Run Through or Adjoin High Value Landscape	Yes		
Scenic Route	S63		

Table 2.5.1 Scenic Routes – Views and Prospects and Scenic Route Profiles

Rural Char- acter	Not Prevalent	Not Prevalent
Is There a Sense of Remoteness as you Travel the Route?	o Z	0 Z
Key Charac- teristics of Land Use	Agriculture & tourism	Agriculture, tourism & gravel works
Structures of Historic or Cultural Importance Visible from Route	Section of the old railway, Dundaniel Castle ruins, and views of Cork Castle, Innishannon Bridge & sculpture at the bridge	Ballinadee Catholic Church, Ballinadee Bridge, Annesville House, Ballinadee Church of Ireland & the Glebe House, all of which are protected structures & the boatyard at Kilmacsim- on, and large residence at
Description & General Views Being Protected	N71 National Second- ary Road between Bandon and Inishannon Views of the Bandon River & woodland	Local Roads from Innis- hannon to Ballinadee to Barrel Cross Roads to Kilnacloona Views of open coun- tryside, hills, woodland & the Bandon River
Main Fea- tures of Land Cover	Trees, wood- land & the Bandon River	Trees, & the Bandon & Ballinadee Rivers
Overall Landscape Value	High	Very High - Medium - High
Landscape Type(s) Route Runs Through	Type 6a Broad Fertile Lowland Valleys	Type 3 Indented Estuarine Coast, Type 7a Rolling Patchwork Farmland, Type 6a Broad Fertile Lowland
Does the Route adjoin a NHA, pNHA, cSAC a SPA or pSPA	pNHA Ban- don Valley Above Innis- hann-on	pNHA Ban- don Valley Below Innis- hann-on
Does Route Run Through or Adjoin High Value Landscape	O N	, √es
Scenic Route	S64	S 6 5

Table 2.5.1 Scenic Routes – Views and Prospects and Scenic Route Profiles

Rural Char- acter	Not Prevalent	Not prevalent
Is There a Sense of Remoteness as you Travel the Route?	o Z	o Z
Key Charac- teristics of Land Use	Agriculture & tourism	Agriculture & tourism
Structures of Historic or Cultural Importance Visible from Route	De Corcey Castle, the signal tower at Lispat- rick Upper & the old lighthouse at Downpatrick, all of which are protected structures	Signal tower at Lispatrick Upper & Timoleague Abbey, both of which are protected structures & the ruins of Garretts- town House & some large residences
Description & General Views Being Protected	R604 Regional Road & Local Road between Barrel Cross Roads & the Old Head of Kinsale Views of Bullen's Bay, Holeopen Bay & the sea	R604 & R600 Regional Roads & Local Roads from the Old Head of Kinsale to Timoleague via Garretts- town & Cool- maine Bay. Views of the sea, woodlands, Coolmaine Bay & Court- macsherry Bay & the settlements of Court- macsherry Ray & the settlements of Court- macsherry
Main Fea- tures of Land Cover	Coastal & agricultural landscape	Coastal landscape, settlement, trees & the tourist area of Garretts-town
Overall Landscape Value	Very High	Very High
Landscape Type(s) Route Runs Through	Type 3 Indented Estuarine Coast	Type 3 Indented Estuarine Coast
Does the Route adjoin a NHA, pNHA, cSAC a SPA or	° Z	pNHA & SAC Court- macsherry Estuary
Does Route Run Through or Adjoin High Value Landscape	Yes	, √es
Scenic Route	99S	295

Table 2.5.1 Scenic Routes – Views and Prospects and Scenic Route Profiles

Rural Character	Not prevalent	Prevalent	
Is There a Sense of Remoteness as you Travel the Route?	o Z	o Z	
Key Charac- teristics of Land Use	Agriculture, woodland $\&$ steep gorge	Settlement, agriculture, water based activities in the Bay area & residential	
Structures of Historic or Cultural Importance Visible from Route	Kilbrittain Castle & Bateman's Bridge both of which are protected structures & the causeway	Timoleague Abbey & Mahon Cistercian Monastery, both of which are protected structures, & the settle- ments of Timoleague & Court- macsherry	
Description & General Views Being Protected	R603 Regional Road from Kilbrittain to the junction with Ballinspittle road. Views of Coolmain Bay & surrounding hills	R601 Regional Road between Timoleague and Courtmacsherry Views of Coolmain Bay & Courtmacsherry Bay, the settlements of Courtmacsherry & Timoleague & coastal landscape	
Main Fea- tures of Land Cover	Trees & Tidal Estuary	Rolling hillsides, the bay, urban areas of Courtmacsherry & Timoleague, pastoral landscape and some trees	
Overall Landscape Value	Medium - Very High	Very High	
Landscape Type(s) Route Runs Through	Type 7a Rolling Patch- work Farm- land & Type 3 Indented Estuarine Coast	Type 3 Indented Estuarine Coast	
Does the Route adjoin a NHA, pNHA, cSAC a SPA or pSPA	pNHA&SAC Court-macsherry Estuary	pNHA&SAC Court-macsherry Estuary	
Does Route Run Through or Adjoin High Value Landscape	Yes	s ×	
Scenic Route	S 8 8 8 8 8 8 8 8 8 8 8 8 8 8 8 8 8 8 8	898	

Table 2.5.1 Scenic Routes – Views and Prospects and Scenic Route Profiles

Rural Char- acter	Prevalent	Prevalent
Is There a Sense of Remoteness as you Travel the Route?	o Z	o Z
Key Charac- teristics of Land Use	Agriculture, recreation & residential	Agriculture, recreation & residential
Structures of Historic or Cultural Importance Visible from Route	No Informa- tion Available	Terrace of houses at Butlerstown
Description & General Views Being Protected	Local Roads S.E. of Courtmacsherry, Melmane to Coolbaun Views of Broadstrand Bay, Courtmacsherry Bay & remote rural land- scape	Local Roads S. of Court- macsherry, Lackarour to Bally's Cross Roads via Carri- geen and Butlerstown Views of Seven Heads Bay, Court- macsherry Bay, Dunwor- ly Bay, But- lerstown & remote rural
Main Fea- tures of Land Cover	Pastoral landscape & residential development	Coastal & pastoral landscape & settlement
Overall Landscape Value	Very High	Very High
Landscape Type(s) Route Runs Through	Type 3 Indented Estuarine Coast	Type 3 Indented Estuarine Coast
Does the Route adjoin a NHA, pNHA, cSAC a SPA or	SAC Court-macsherry Estuary	o Z
Does Route Run Through or Adjoin High Value Landscape	Yes	, √es
Scenic Route	S70	S71

Table 2.5.1 Scenic Routes – Views and Prospects and Scenic Route Profiles

Rural Char- acter	Prevalent	Prevalent
Is There a Sense of Remoteness as you Travel the Route?	Yes	o Z
Key Charac- teristics of Land Use	Urban area, agriculture, residential & fishing	Urban area, agriculture, tourism & residential
Structures of Historic or Cultural Importance Visible from Route	Inchydoney Island & the settlement of Clonakilty	St. Mary's Church & Lettercollum House, both protected structures
Description & General Views Being Protected	Local Roads between Clonakilty & Dunworly via Ballinglanna & Liscrimeen Views of Dunworly Bay, Clo- nakilty Bay & Harbour, Inchydoney Island & rural	R600 Regional Road & N71 National Secondary Road between Timoleague and Clonakilty Views of surrounding hillsides, rural landscape & the settlement of Clonakilty
Main Fea- tures of Land Cover	Agriculture, settlement & hills	Hills, valleys, pastoral landscape & settlement
Overall Landscape Value	Very High	Very High - Medium
Landscape Type(s) Route Runs Through	Type 3 Indented Estuarine Coast	Type 3 Indented Estuarine Coast & Type 7a Rolling Patchwork Farmland
Does the Route adjoin a NHA, pNHA, cSAC a SPA or pSPA	pNHA Seven Heads & Dunworly Bay & pNHA, SAC & SPA Clo- nakilty Bay	o Z
Does Route Run Through or Adjoin High Value Landscape	Yes	≺es
Scenic Route	S72	S73

Table 2.5.1 Scenic Routes – Views and Prospects and Scenic Route Profiles

Prevalent	Prevalent
o Z	o Z
Urban area, residential & tourism related activ- ities	Agriculture & recreation
Inchydoney	No Informa- tion Available
Local Coastal Road from Clonakilty to Inchydoney and Ardfield Views of Inchydoney Island, Clonakilty Bay, Muck- russ Head, Duneen Bay & rural coast- al landscape	Local Road at Dirk Bay Views of Dirk Bay & surrounding elevated landscape
Clonakilty Bay, Muck- russ Strand, Inchydoney Island, hills & coastline	Sea, hills & the bay area
Very High	Very High
Type 3 Indented Estuarine Coast	Type 3 Indented Estuarine Coast
pNHA, SPA & SAC Clonak-iity Bay	pNHA Dirk Bay
≺es	Yes
S74	S75
	Yes       Type 3       Clonakilty to Inchydoney and Ardfield SAC Clonak       Very High Inchydoney Island, hills & Coast       Very High Coast       Very Head, hills & Clonakilty Island       No related activities         Type 3       SAC Clonak       Very High Inchydoney Island, hills & Clonakilty       Inchydoney Island       & tourism No related activities         Iity Bay       Coast       Coast       Coast       Coast       Louneen Bay       Ities         Extural Coast       Extural Coast       Extural Coast       Extural Coast       Extural Coast       Ities

Table 2.5.1 Scenic Routes – Views and Prospects and Scenic Route Profiles

Rural Char- acter	Prevalent	Prevalent
Is There a Sense of Remoteness as you Travel the Route?	Generally not a sense of remoteness bar southern extremity	Yes
Key Charac- teristics of Land Use	Tourism, agriculture & residential	Agriculture
Structures of Historic or Cultural Importance Visible from Route	Galley lighthouse, a protected structure, castle & Promon- tory Fort & a standing stone	Number of archaeological features with directional sign posts along the route indicating their location
Description & General Views Being Protected	Local Road at Galley Head Views of Dirk Bay, Galley Head & Ross- carbery Bay & remote rural landscape	Portion of Local Road between Rosscarbery and Ree- nascreena Views of remote rural landscape & rolling hillsides
Main Fea- tures of Land Cover	Hills & valleys	Agricultural grazing land
Overall Landscape Value Very High		Medium
Landscape Type(s) Route Runs Through	Type 3 Indented Estuarine Coast	Type 7a Rolling Patchwork Farmland
Does the Route adjoin a NHA, pNHA, cSAC a SPA or pSPA	o Z	o Z
Does Route Run Through or Adjoin High Value Landscape	Yes	o Z
Scenic Route	S76	S77

Table 2.5.1 Scenic Routes – Views and Prospects and Scenic Route Profiles

Rural Char- acter	Prevalent	Prevalent
Is There a Sense of Remoteness as you Travel the Route?	o Z	Yes
Key Charac- teristics of Land Use	Settlement, agriculture, residential & water related activities including fishing	Agriculture
Structures of Historic or Cultural Importance Visible from Route	Rosscarbery Convent buildings, which are protected structures, the causeway & distant views of cas- tle at eastern extremity	Number of archaeologi- cal features
Description & General Views Being Protected	Local Roads, N71 National Secondary Road & R598 Regional Road on both sides of Rosscar- bery Bay Views of the settlement of Rosscarbery, Rosscarbery, Rosscarbery, Rosscarbery settlement of seconstalland- scape	Local Road between Mine Cross Roads and Kilbeg Views of hills & remote ru- ral landscape
Main Fea- tures of Land Cover	Settlement, hills, water, trees & val- leys	Agricultural grazing land, trees & hills
Overall Landscape Value	Very High	Medium
Landscape Type(s) Route Runs Through	Type 3 Indented Estuarine Coast	Type 7a Rolling Patchwork Farmland
Does the Route adjoin a NHA, pNHA, cSAC a SPA or pSPA	pNHA Rosscar-bery Estuary	o Z
Does Route Run Through or Adjoin High Value Landscape	Yes	o Z
Scenic Route	878	879

Table 2.5.1 Scenic Routes – Views and Prospects and Scenic Route Profiles

Rural Character	Prevalent	Prevalent	
Is There a Sense of Remoteness as you Travel the Route?	Yes	Yes	
Key Charac- teristics of Land Use	Agricultural	Agriculture & forestry	
Structures of Historic or Cultural Importance Visible from Route	No informa- tion available	Number of archaeological features with directional sign posts along the route indicating their location	
Description & General Views Being Protected	Local Roads from Kilfin- nan to Cregg to Drombeg Views of Tralong Bay, Glandore Harbour & sloping hill- sides	R597 Regional Road between Rosscarbery and Leap via Glandore Views of the settlements of Glandore & Unionhall, Glandore Harbour & surrounding mountainous landscape	
Main Fea- tures of Land Cover	Agricultural land, trees & some resi- dential	Grasslands, trees & mountains	
Overall Landscape Value	Very High - Medium	Very High - Medium	
Landscape Type(s) Route Runs Through	Type 3 Indented Estuarine Coast & Type 7a Rolling Patchwork Farmland	Type 3 Indented Estuarine Coast & Type 7a Rolling Patchwork Farmland	
Does the Route adjoin a NHA, pNHA, cSAC a SPA or pSPA	O <sub>N</sub>	<u>0</u>	
Does Route Run Through or Adjoin High Value Landscape	Yes	≺es	
Scenic Route	S80 S	S81	

Table 2.5.1 Scenic Routes – Views and Prospects and Scenic Route Profiles

Rural Char- acter	Prevalent	Prevalent
Is There a Sense of Remoteness as you Travel the Route?	<u>8</u>	<u>8</u>
Key Charac- teristics of Land Use	Agriculture & forestry	Agriculture & port activi- ties
Structures of Historic or Cultural Importance Visible from Route	No Informa- tion Available	No Informa- tion Available
Description & General Views Being Protected	N71 National Second- ary Route between Leap and Skibbereen Views of rugged hill- sides, Aghills & Shreelane lakes & Doo Lough	R596 Regional Road & Local Road between Castletownsend and Rineen to Union Hall Views of rural landscape, mature woodlands, Castlehaven Inlet & The Narrows
Main Fea- tures of Land Cover	Agricultural grazing land, forestry, fringes of settlement, lakes, mountains & woodlands	Mature trees & residential
Overall Landscape Value	Very High - Medium	Very High - Medium
Landscape Type(s) Route Runs Through	Type 3 Indented Estuarine Coast & Type 9 Broad Marginal Mid- dle-ground & Lowland Basin	Type 3 Indented Estuarine Coast & Type 9 Broad Marginal Middle-ground & Lowland Basin
Does the Route adjoin a NHA, pNHA, cSAC a SPA or pSPA	o Z	o Z
Does Route Run Through or Adjoin High Value Landscape	Yes	Yes
Scenic Route	S82	283

Table 2.5.1 Scenic Routes – Views and Prospects and Scenic Route Profiles

Rural Char- acter	Prevalent	Prevalent
Is There a Sense of Remoteness as you Travel the Route?	o Z	Yes
Key Charac- teristics of Land Use	Agriculture	Agriculture & Forestry
Structures of Historic or Cultural Importance Visible from Route	No Informa- tion Available	Lough Hyne & Tragumna Bay
Description & General Views Being Protected	Local Roads between Union Hall and Reen Views of Blind Harbour, Castlehaven Inlet, Lough Cluhir & slop- ing hillsides	Local Road between Castlehaven and Tragum-na to Lough Hyne to Baltimore Views of Sandy Cove, Toehead Bay, Tragumna Bay, Lough Hyne & surrounding mountainous landscape
Main Fea- tures of Land Cover	Grassland with mature woodland growth & residential	Grassland & hills
Overall Landscape Value	Very High	Very High
Landscape Type(s) Route Runs Through	Type 3 Indented Estuarine Coast	Type 3 Indented Es- tuarine Coast & Type 4 Rugged Ridge Peninsulas
Does the Route adjoin a NHA, pNHA, cSAC a SPA or pSPA	o Z	pNHA & SAC Lough Hyne Nature Reserve & Environs
Does Route Run Through or Adjoin High Value Landscape	Yes	Yes
Scenic Route	S84	S8 55

Table 2.5.1 Scenic Routes – Views and Prospects and Scenic Route Profiles

Rural Char- acter	Prevalent	Prevalent	Prevalent
Is There a Sense of Remoteness as you Travel the Route?	Yes	o Z	o Z
Key Charac- teristics of Land Use	Agriculture & water based leisure activities	Agriculture, residential development - a number of holiday homes, & intensive port activities	Agriculture, residential development & water based activities including the rowing club & boat yard
Structures of Historic or Cultural Importance Visible from Route	No Informa- tion Available	Village of Baltimore	Creagh Church of Ireland, Oldcourt House, Deel- ish House & Coronea New Bridge, all protected structures & Ringarogy & Inishbeg Islands
Description & General Views Being Protected	Local Road between Pookeen and Rathmore Views of remote rural landscape & sea views	Local Roads at Baltimore Views of Bal- timore Har- bour, Sherkin Island, the coastline & sea	R595 Regional Road & Local Road between Baltimore via Old Court and Skibbereen Views of Baltimore Harbour, Church Strand Bay, Ringarogy & Inishbeg Islands & the River Ilen
Main Fea- tures of Land Cover	Pastoral landscape & forestry	Tress & residential development	Settlement, trees, islands & Baltimore Bay
Overall Landscape Value	Very High	Very High	Very High - Medium
Landscape Type(s) Route Runs Through	Type 3 Indented Estuarine Coast & Type 4 Rugged Ridge Peninsulas	Type 4 Rug- ged Ridge Peninsula	Type 4 Rug- ged Ridge Peninsulas & Type 9
Does the Route adjoin a NHA, pNHA, cSAC a SPA or pSPA	o Z	o Z	SAC Roar- ing-water Bay & Islands
Does Route Run Through or Adjoin High Value Landscape	Yes	Yes	Yes
Scenic Route	988 8	S87	88 88

Table 2.5.1 Scenic Routes – Views and Prospects and Scenic Route Profiles

Rural Char- acter	Prevalent	Prevalent
Is There a Sense of Remoteness as you Travel the Route?	Yes	°Z
Key Charac- teristics of Land Use	Agriculture & fishing	Agriculture
Structures of Historic or Cultural Importance Visible from Route	Kilcoe Castle	Coronea New Bridge, a protected structure, Abbeystrow- ry Famine Cemetery & a number of attractive churches
Description & General Views Being Protected	Local Road between Aghad- own and Turk Head Views of Roaring- water Bay, surrounding islands, Tur- khead & the River Ilen	N71 National Secondary Route be- tween Skib- bereen and Ballydehob Views of the River llen, Roaringwater Bay & distant mountain views
Main Fea- tures of Land Cover	Small clusters of housing & coastal landscape Vegetation & Roaringwater Bay	
Overall Landscape Value	Very High Medium - Very High	
Landscape Type(s) Route Runs Through	Type 4 Rug- ged Ridge Peninsulas Type 9 Broad Marginal Mid- dle-ground & Lowland Ba- sin & Type 4 Rugged Ridge Peninsulas	
Does the Route adjoin a NHA, pNHA, cSAC a SPA or pSPA	pNHA & SAC Roaring-wa- ter Bay & Islands	o Z
Does Route Run Through or Adjoin High Value Landscape	Yes	Yes
Scenic Route	68S	06S

Table 2.5.1 Scenic Routes – Views and Prospects and Scenic Route Profiles

Rural Char- acter	Prevalent	Prevalent
Is There a Sense of Remoteness as you Travel the Route?	≺es	Yes
Key Charac- teristics of Land Use	Agriculture & residential development	Forestry, agriculture & residential development
Structures of Historic or Cultural Importance Visible from Route	Kilcoe Church, a protected structure & Kilcoe Castle	Sheep's Head Walk
Description & General Views Being Protected	Local Roads at Kilcoe, Bealaclarea Bridge & Skeaghanore Views of Roaringwater & Ballydehob Bays, Kilcoe Castle & the surrounding coastline	Local Roads between Derreen- greanagh & Aghadown via Ballybane Views of Mount Kid, Coom- naggragh & Knock- naveagh Mountains, Sprat Hill & surrounding remote rural
Main Fea- tures of Land Cover	Grasslands & hills	Forestry & pastoral landscape
Overall Landscape Value	Very High	Very High
Landscape Type(s) Route Runs Through	Type 4 Rug- ged Ridge Peninsulas	Type 4 Rug- ged Ridge Peninsulas
Does the Route adjoin a NHA, pNHA, cSAC a SPA or pSPA	pNHA & SAC Roaring-wa- ter Bay & Islands	o Z
Does Route Run Through or Adjoin High Value Landscape	≺es	, kes
Scenic Route	S91	892

Table 2.5.1 Scenic Routes – Views and Prospects and Scenic Route Profiles

Rural Char- acter	Prevalent	Prevalent
Is There a Sense of Remoteness as you Travel the Route?	o Z	Yes
Key Charac- teristics of Land Use	Agriculture & forestry	Agriculture, forestry & some resi- dential
Structures of Historic or Cultural Importance Visible from Route	No Informa- tion Available	No informa- tion available
Description & General Views Being Protected	N71 National Secondary Route between Ballydehob and Parkana Views of Bawnaknockane & Durrus Rivers, Mount Kid, Coomnaggragh Mountain & hills	Local Road between Gurteennak- illa and Cool- coulaghta Views of Dunmanus Bay, Mount Corrin & surrounding hills
Main Fea- tures of Land Cover	Hills, forestry & valleys	Hills, agri- culture & forestry
Overall Landscape Value	Very High	Very High
Landscape Type(s) Route Runs Through	Type 4 Rug- ged Ridge Peninsulas	Type 4 Rug- ged Ridge Peninsulas
Does the Route adjoin a NHA, pNHA, cSAC a SPA or pSPA	o Z	o Z
Does Route Run Through or Adjoin High Value Landscape	Yes	Yes
Scenic Route	S93	S94

Table 2.5.1 Scenic Routes – Views and Prospects and Scenic Route Profiles

Prevalent	Prevalent
≺es	Yes
Agriculture	Agriculture & residential
No Informa- tion Available	No Informa- tion Available
Local Road between Ballydehob and Drish- ane Bridge Views of Roaringwater, Ballydehob & Dunmanus Bays & Mount Gabriel &	Local Road between Schull & Laharan, E. of Mount Gabriel. Views of Schull Har- bour, Mount Gabriel & rugged rural
Vegetation & hills	Vegetation
Very High	Very High
Type 4 Rug- ged Ridge Peninsulas	Type 4 Rug- ged Ridge Peninsulas
o Z	<u>0</u>
, Kes	Yes
S 9 5 5	96S
	Local Road between Ballydehob and Drish- ane Bridge Ged Ridge Yery High Peninsulas Peninsulas Ballydehob & Dunmanus Ballydehob & Dunmanus Bays & Mount Corrin Mount Corrin

Table 2.5.1 Scenic Routes – Views and Prospects and Scenic Route Profiles

Rural Char- acter	Prevalent	Prevalent	Prevalent
Is There a Sense of Remoteness as you Travel the Route?	o Z	In parts	In parts
Key Charac- teristics of Land Use	Agriculture, forestry & landfill	Agriculture & residential	Agriculture & residential
Structures of Historic or Cultural Importance Visible from Route	No Informa- tion Available	No informa- tion available	No informa- tion available
Description & General Views Being Protected	R592 Regional Road between Ballydehob and Schull Views of Schull Harbour, Ballydehob Bay & upland views of Mount Gabriel	Local Roads at Rossbrin Views of Roaringwater Bay & Islands	Local Roads at Der- eenatra Views of Long Island, Castle Island & Horse Island Chan- nels & Islands & Schull Harbour
Main Fea- tures of Land Cover	Vegetation & forestry	Trees & hills	Trees & hills
Overall Landscape Value	Very High	Very High	Very High
Landscape Type(s) Route Runs Through	Type 4 Rug- ged Ridge Peninsulas	Type 4 Rug- ged Ridge Peninsulas	Type 4 Rug- ged Ridge Peninsulas
Does the Route adjoin a NHA, pNHA, cSAC a SPA or	pNHA & SAC Roaring-wa- ter Bay & Islands	pNHA & SAC Roaring-wa- ter Bay & Islands	pNHA & SAC Roaring-wa- ter Bay & Islands
Does Route Run Through or Adjoin High Value Landscape	Yes	Yes	Yes
Scenic Route	297	898	66S

Table 2.5.1 Scenic Routes – Views and Prospects and Scenic Route Profiles

Rural Char- acter	Prevalent in parts	Prevalent
Is There a Sense of Remoteness as you Travel the Route?	o Z	Yes
Key Charac- teristics of Land Use	Residential, tourism, agriculture, fishing & ma- rine related activities	Agriculture
Structures of Historic or Cultural Importance Visible from Route	Holy Trinity Church & wall at Schull, both of which are protected structures & Fastnet	No Informa- tion Available
Description & General Views Being Protected	Local Road between Schull and Colla Views of Schull Har- bour, Long Island & Castle Island & Channels & Coney Island	R592 Regional Road between Schull & Garranes Views of Toormore Bay, Schull Harbour & sea views
Main Fea- tures of Land Cover	Rock & vege- tation	Rock & vege- tation
Overall Landscape Value	Very High	Very High
Landscape Type(s) Route Runs Through	Type 4 Rug- ged Ridge Peninsulas	Type 4 Rug- ged Ridge Peninsulas
Does the Route adjoin a NHA, pNHA, cSAC a SPA or pSPA	pNHA & SAC Roaring-wa- ter Bay & Islands	°Z
Does Route Run Through or Adjoin High Value Landscape	Yes	Yes
Scenic Route	S100	5101

Table 2.5.1 Scenic Routes – Views and Prospects and Scenic Route Profiles

Rural Char- acter	Prevalent	Prevalent
Is There a Sense of Remoteness as you Travel the Route?	Yes	≺es
Key Charac- teristics of Land Use	Agriculture & tourism	Agriculture & tourism
Structures of Historic or Cultural Importance Visible from Route	St. Brendan's Church, Crookhaven & archae- ological features, e.g. megalithic tombs	No Informa- tion Available
Description & General Views Being Protected	R592 & R591 Regional Roads & Local Roads from Schull via Derryleary to Toormore Goleen and Crookhaven Views of Toormore Bay, settle- ments of Goleen & Goleen & Goleen & Surrounding Islands	Local Road & R591 Regional Road from Lissagriffin by Barleycove, to Brow Head Views of Crookhaven, Barley & Galley Coves, Brow Head, White Strand, surrounding beaches & hills
Main Fea- tures of Land Cover	Rock & vege- tation	Rock & vege- tation
Overall Landscape Value	Very High	Very High
Landscape Type(s) Route Runs Through	Type 4 Rug- ged Ridge Peninsulas	Type 4 Rug- ged Ridge Peninsulas
Does the Route adjoin a NHA, pNHA, cSAC a SPA or	pNHA & SAC Barley Cove to Ballyrisode Point	pNHA & SAC Barley Cove to Ballyrisode Point
Does Route Run Through or Adjoin High Value Landscape	Yes	Yes
Scenic Route	S102	S103

Table 2.5.1 Scenic Routes – Views and Prospects and Scenic Route Profiles

Rural Char- acter	Prevalent	Prevalent
Is There a Sense of Remoteness as you Travel the Route?	Yes	Yes
Key Charac- teristics of Land Use	Agriculture & tourism	Agriculture
Structures of Historic or Cultural Importance Visible from Route	Fastnet, Mizen Interpretative Centre & Kilmoe Church, which is a protected structure	No Informa- tion Available
Description & General Views Being Protected	Local Roads between Lissagriffin & Mizen Head Views of Bar- ley Cove, the sea, Mizen Head, sur- rounding hills & Fastnet	Local Road between Carrigmanus & Three Castle Head Views of Dunlough Bay, coast- line, sea & surrounding hills
Main Fea- tures of Land Cover	Rock & vege- tation	Trees, pasto- rallandscape & residential development
Overall Landscape Value	Very High	Very High
Landscape Type(s) Route Runs Through	Type 4 Rug- ged Ridge Peninsulas	Type 4 Rug- ged Ridge Peninsulas
Does the Route adjoin a NHA, pNHA, cSAC a SPA or pSPA	pNHA & SAC Three Castle Head to Mizen Head & pNHA & SAC Barley Cove to Ballyrisode Point	pNHA & SAC Three Castle Head to Miz- en Head
Does Route Run Through or Adjoin High Value Landscape	Yes	Yes
Scenic Route	S104	S105

Table 2.5.1 Scenic Routes – Views and Prospects and Scenic Route Profiles

Rural Character	Prevalent	Prevalent
Is There a Sense of Remoteness as you Travel the Route?	Yes	Yes
Key Charac- teristics of Land Use	Agriculture, rugged mountain- ous / hillside landscape	Agriculture
Structures of Historic or Cultural Importance Visible from Route	Dunmanus Castle	Dunbeacon Castle
Description & General Views Being Protected	Local Road between Dunmanus and Lis- agriffin Views of Dunmanus Bay, Sheep's Head, Knock- amaddree & Knockaphuca Mountains & surrounding	R591 Regional Road between Toormore and Durrus Views of Dunmanus & Toormore Bays, Sheep's Head, Knockaughna Mount Corrin & surrounding hills
Main Fea- tures of Land Cover	Rock & vege- tation	Rock, rugged landscape & vegetation
Overall Landscape Value	Very High	Very High
Landscape Type(s) Route Runs Through	Type 4 Rug- ged Ridge Peninsulas	Type 4 Rug- ged Ridge Peninsulas
Does the Route adjoin a NHA, pNHA, cSAC a SPA or pSPA	pNHA & SAC Barley Cove to Ballyrisode Point	SAC Dunbea- con Shingle
Does Route Run Through or Adjoin High Value Landscape	Yes	Yes
Scenic Route	S106	S107

Table 2.5.1 Scenic Routes – Views and Prospects and Scenic Route Profiles

Rural Char- acter	Prevalent	
Is There a Sense of Remoteness as you Travel the Route?	Yes	
Key Charac- teristics of Land Use	Agriculture & settlement	
Structures of Historic or Cultural Importance Visible from Route	Tower at Kilcrohane & views of old warehouses	
Description & General Views Being Protected	N71 National Secondary Route, R591 Regional Route & Local Road from Bantry via Durrus and Ahakista to Kilcrohane Views of Dunmanus Bay & Islands, the Mizen Peninsula, & the Cahir, Seefin, Rosskerrig & Knock- boolteenagh Mountains	
Main Fea- tures of Land Cover	Rock & vege- tation	
Overall Landscape Value	Very High	
Landscape Type(s) Route Runs Through	Type 4 Rug- ged Ridge Peninsulas	
Does the Route adjoin a NHA, pNHA, cSAC a SPA or pSPA	SAC Reen Point Shingle	
Does Route Run Through or Adjoin High Value Landscape	Yes	
Scenic Route	S108	

Table 2.5.1 Scenic Routes – Views and Prospects and Scenic Route Profiles

Rural Character	Prevalent	
Is There a Sense of Remoteness as you Travel the Route?	, es	
Key Charac- teristics of Land Use	Agriculture & settlement	
Structures of Historic or Cultural Importance Visible from Route	No Informa- tion Available	
Description & General Views Being Protected	Local Roads around Caher Mountain & to Sheep's Head Views of Dunmanus Bay, Bantry Bay, Atlan- tic Ocean, Sheep's Head, Bear Island & Bal- Iyroon, Caher & Seefin Mountains	
Main Fea- tures of Land Cover	Rock & vege- tation	
Overall Landscape Value	Very High	
Landscape Type(s) Route Runs Through	Type 4 Rug- ged Ridge Peninsulas	
Does the Route adjoin a NHA, pNHA, cSAC a SPA or pSPA	pNHA & SAC Sheep's Head	
Does Route Run Through or Adjoin High Value Landscape	Yes	
Scenic Route	S109	

Table 2.5.1 Scenic Routes – Views and Prospects and Scenic Route Profiles

Rural Char- acter	Prevalent	
Is There a Sense of Remoteness as you Travel the Route?	Yes	
Key Charac- teristics of Land Use	Agriculture	
Structures of Historic or Cultural Importance Visible from Route	Beach House, a protected structure	
Description & General Views Being Protected	Local Roads from Bantry to Kilcrohane, Ahakista & Clashadoo Views of Dunmanus Bay & Bantry Bay, Whid- dy Island, Caher, Seefin, Gouladane, Knock- boolteenagh, Adrigole, Glenlough & Sugarloaf Mountains, Hungry Hill, Bear Island & the Beara Peninsula	
Main Fea- tures of Land Cover	Rock & vege- tation	
Overall Landscape Value	Very High	
Landscape Type(s) Route Runs Through	Type 4 Rug- ged Ridge Peninsulas	
Does the Route adjoin a NHA, pNHA, cSAC a SPA or pSPA	o Z	
Does Route Run Through or Adjoin High Value Landscape	Yes	
Scenic Route	S110	

Table 2.5.1 Scenic Routes – Views and Prospects and Scenic Route Profiles

Rural Char- acter	Prevalent	Prevalent
Is There a Sense of Remoteness as you Travel the Route?	o Z	Yes
Key Charac- teristics of Land Use	Residential, water based activity & agriculture	Agriculture & forestry
Structures of Historic or Cultural Importance Visible from Route	Reenadisert Court, a protected structure & a number of other protected structures which are situated off the route	No informa- tion available
Description & General Views Being Protected	N71 National Secondary Road from Bantry to Ballylickey & Glengariff Views of Bantry Bay, Whid- dy Island, Glengarriff Harbour & Mullaghme- sha, Sheehy, Coomhola & Cobduff Mountains	N71 National Secondary Road from Glengarriff to Kenmare (County Bounds). Views of Glengarriff Harbour & Barraboy, Esk & Caha Mountains
Main Fea- tures of Land Cover	Rugged mountains, mature woodland, settlement & Bantry Bay	Forestry, woodlands & agricultural land
Overall Landscape Value	Very High	Very High
Landscape Type(s) Route Runs Through	Type 4 Rug- ged Ridge Peninsulas	Type 4 Rug- ged Ridge Peninsulas
Does the Route adjoin a NHA, pNHA, cSAC a SPA or	pNHA & SAC Glengarriff Harbour & Woodland	pNHA & SAC Caha Mountains & pNHA & SAC Glengariff Harbour & Woodland
Does Route Run Through or Adjoin High Value Landscape	Yes	, ≺es
Scenic Route	S1111	S112

Table 2.5.1 Scenic Routes – Views and Prospects and Scenic Route Profiles

Rural Char- acter	Prevalent	
Is There a Sense of Remoteness as you Travel the Route?	Yes	
Key Charac- teristics of Land Use	Agriculture, residential & port related activities.	
Structures of Historic or Cultural Importance Visible from Route	Curryglass Catholic Church, Adrigole House & Adrigole Garda Siochana Station, all protected structures & views of Bear & Whiddy Islands.	
Description & General Views Being Protected	R572 Regional Road between Glengariff, Trafresk, Ardrigole and Castletownbere Views of Glengarriff Harbour, Bantry Bay, Whiddy & Bear Islands, Arhe Gowlbeg, Sugarloaf, Caha, Adrigole & Sileve Miskish Mountains	
Main Fea- tures of Land Cover	Mountain- ous rock landscape, grazing lands & mature woodlands.	
Overall Landscape Value	Very High	
Landscape Type(s) Route Runs Through	Type 4 Rug- ged Ridge Peninsulas	
Does the Route adjoin a NHA, pNHA, cSAC a SPA or	pNHAs Trafrask Bog, Leahill Bog & Glengarriff Harbour & Woodland & SAC Glengar- riff Harbour &	
Does Route Run Through or Adjoin High Value Landscape	Yes	
Scenic Route	S113	

Table 2.5.1 Scenic Routes – Views and Prospects and Scenic Route Profiles

Rural Char- acter	Prevalent	Prevalent
Is There a Sense of Remoteness as you Travel the Route?	Yes	√es
Key Charac- teristics of Land Use	Agriculture	Agriculture, residential & leisure activity
Structures of Historic or Cultural Importance Visible from Route	Bear Island	e C N
Description & General Views Being Protected	R574 Regional Road from Ardrigole to Healy Pass Views of Adrigole Harbour & Adrigole, Glenlough & Caha Mountains & Hungry Hill	R571 Re- gional Road between Castletown- bere, Eyeries & Ardgroom to County Bounds Views of Slieve Misk- ish, Maulin & Tooreen- namna Mountains, Coulagh Bay, Ken- mare River & Ardgroom Harbour
Main Fea- tures of Land Cover	Rugged mountains	Rugged mountains
Overall Landscape Value	Very High	Very High
Landscape Type(s) Route Runs Through	Type 4 Rug- ged Ridge Peninsulas	Type 4 Rug- ged Ridge Peninsulas
Does the Route adjoin a NHA, pNHA, cSAC a SPA or pSPA	pNHA & SAC Caha Moun- tains	pNHA & SAC Glanmore Bog
Does Route Run Through or Adjoin High Value Landscape	Yes	, es
Scenic Route	S114	\$115

Table 2.5.1 Scenic Routes – Views and Prospects and Scenic Route Profiles

Rural Char- acter	Prevalent	Prevalent
Is There a Sense of Remoteness as you Travel the Route?	Yes	, es
Key Charac- teristics of Land Use	Port related activities, fishing & subsistence farming	Agriculture & residential
Structures of Historic or Cultural Importance Visible from Route	Kilcatherine Church & Ardgroom Catholic Church both of which are protected structures	Gortaghig House, which is a protected structure
Description & General Views Being Protected	Local Road between Eyeries, Kilcatherine & Ardgroom Views of Coulagh Bay & Islands, Derryvegal Lough, Ken- mare River, Cleanderry & Ardgroom Harbour & surrounding	R575 Regional Road between Bealbarnish Gap, Allinies & Eyeries Views of Coulagh Bay & Islands, Atlantic Ocean, Ballydonegan Bay, Sileve Miskish & Knocknagallaun Mountains
Main Fea- tures of Land Cover	Rugged mountainous landscape & woodland	Rugged mountainous landscape, rock &Beara Peninsula
Overall Landscape Value	Very High	Very High
Landscape Type(s) Route Runs Through	Type 4 Rug- ged Ridge Peninsulas	Type 4 Rug- ged Ridge Peninsulas
Does the Route adjoin a NHA, pNHA, cSAC a SPA or pSPA	SAC Ken- mare River & pNHA & SAC Cleanderry Wood & Gan- more Bog	SAC Ken- mare River
Does Route Run Through or Adjoin High Value Landscape	, √es	s >-
Scenic Route	S116	S117

Table 2.5.1 Scenic Routes – Views and Prospects and Scenic Route Profiles

GO TO CONTENTS

Rural Char- acter	Prevalent
Is There a Sense of Remoteness as you Travel the Route?	Yes
Key Charac- teristics of Land Use	Agriculture, forestry, port activities & recreational uses
Structures of Historic or Cultural Importance Visible from Route	Cahermore Catholic Church, protected structure
Description & General Views Being Protected	R572 Regional Road from Castletown-bere via Cahermore to Garnish Views of Bear Haven, Bear Island, Firkeel Bay, Dursey Sound & Island, the sea, Slieve Miskish Mountains & surrounding hills
Main Fea- tures of Land Cover	Mountains & woodland
Overall Landscape Value	Very High
Landscape Type(s) Route Runs Through	Type 4 Rug- ged Ridge Peninsulas
Does the Route adjoin a NHA, pNHA, cSAC a SPA or pSPA	pNHA Gar- nish Point & SAC Ken- mare River
Does Route Run Through or Adjoin High Value Landscape	Yes
Scenic Route	S118





