


ENVIRONMENTAL RESOURCE INVENTORY





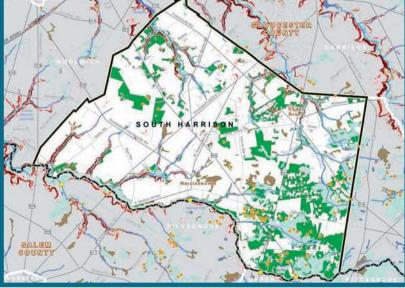


pregared by:



Delaware Valley Regional Planning Commission

The Environmental Commission of South Harrison Township





The Delaware Valley Regional Planning Commission is dedicated to uniting the region's elected officials, planning professionals and the public with a common vision of making a great region even greater. Shaping the way we live, work and play, DVRPC builds consensus on improving transportation, promoting smart growth, protecting the environment and enhancing the economy. We serve a diverse region of nine counties: Bucks, Chester, Delaware, Montgomery, and Philadelphia in Pennsylvania; and Burlington, Camden, Gloucester, and Mercer in New Jersey. DVRPC is the federally designated

Metropolitan Planning Organization for the Greater Philadelphia Region – leading the way to a better future.

Our logo is adapted from the official DVRPC seal, and is designed as a stylized image of the Delaware Valley. The outer ring symbolizes the region as a whole, while the diagonal bar signifies the Delaware River. The two adjoining crescents represent the Commonwealth of Pennsylvania and the State of New Jersey

DVRPC fully complies with Title VI of the Civil Rights Act of 1964 and related statutes and regulations in all programs and activities. DVRPC'S WEBSITE MAY BE TRANSLATED INTO Spanish, Russian, and Traditional Chinese online by visiting www.dvrpc.org. Publication and other public documents can be made available in alternative languages or formats, if requested. For more information, please call (215) 238-2871.

This report was funded by the Association of New Jersey Environmental Commissions (ANJEC) Smart Growth Assistance Grant Program, supported by the Geraldine R. Dodge Foundation, by DVRPC, and by the Township of South Harrison. The authors are solely responsible for the report's findings and conclusions, which may not represent the official views or policies of the non-township funding agencies.

Cover Photo: DVRPC

South Harrison ERI December 2008

TABLE OF CONTENTS

ACKNOWLEDGEMENTS	V
INTRODUCTION	1
BRIEF TOWNSHIP HISTORY	3
LOCATION, SIZE, AND LAND USE	5
NATURAL RESOURCES	11
PHYSIOGRAPHY	11
TOPOGRAPHY AND SURFACE LANDSCAPES	12
Steep Slopes	
Soils	
Soil Quality Classification	14
Hydric Soils	17
Soil Series	18
CLIMATE	24
Precipitation and Storm Events	
Growing Seasons	
Air Quality	
SURFACE WATER RESOURCES	28
Watersheds	
Streams	30
Lakes and Ponds	33
Wetlands	
Vernal Pools	
Floodplains	39
SURFACE WATER QUALITY	41
New Jersey's Integrated Water Quality Monitoring and Assessment Report	42
Water Quality Monitoring Networks	
Total Maximum Daily Loads	
Causes of Water Quality Impairments	48
GROUNDWATER	53
Aquifers	53
Groundwater Recharge	56
Water Supply Wells	59
BIOLOGICAL RESOURCES	63
NATURAL VEGETATION	63
Wetlands	
Upland Forests	
Grasslands and Agricultural Lands	68

LANDSCAPE PROJECT PRIORITY HABITATS	
Landscape Project Data on Wetland Habitat	
Landscape Project Data on Upland Forest Habitat	
Landscape Project Data on Grassland Habitat	
ANIMAL COMMUNITIES	
Invertebrates	
Vertebrates	73
NATURAL HERITAGE DATABASE & NATURAL HERITAGE PRIORITY SITES	77
ΓHE BUILT ENVIRONMENT	79
POPULATION	79
TRANSPORTATION	79
HISTORIC RESOURCES	80
UTILITIES AND SERVICES	
Drinking Water & Sewer Service	81
Trash and Recycling	81
Education	
Parks and Recreation	82
ENVIRONMENTAL ISSUES	87
KNOWN CONTAMINATED SITES	87
RADON	89
HISTORIC PESTICIDES	89
SOURCES OF INFORMATION	90
APPENDIX A: POSSIBLE VERNAL POOLS IN SOUTH HARRISON TOWNSHIP	97
APPENDIX B: PRIVATE WELL TESTING ACT	99
APPENDIX C: VERTEBRATE ANIMALS KNOWN OR PROBABLE IN THE TOWNSHIP OF SOUTH HARRISON	101
APPENDIX D: NEW JERSEY ENDANGERED AND THREATENED SPECIES	107
APPENDIX E: RARE PLANT AND ANIMAL SPECIES AND NATURAL COMMUNITIES PRESENTLY RECORDED IN THE NJ NATURAL HERITAGE	
DATABASE FOR SOUTH HARRISON TOWNSHIP	109

TABLES

Table 1: South Harrison Township General Land Cover Classes (2002)	5
Table 2: South Harrison Township Detailed Land Cover (2002)	9
Table 3: Agricultural Values for South Harrison Soils	17
Table 4: South Harrison Township Soils	20
Table 5: Soil Limitations for Development	22
Table 6: Watersheds in South Harrison Township	28
Table 7: South Harrison Township Streams	30
Table 8: Flood Hazard Area Acreage	40
Table 9: Water Quality Classifications of Streams in South Harrison	41
Table 10: New Jersey Integrated Water Quality Monitoring and Assessment Report, 2008	44
Table 11: New Jersey's 303(d) List of Impaired Waters with Priority Ranking, 2008	45
Table 12: New Jersey AMNET Sampling Locations for South Harrison Waterways	47
Table 13: South Harrison NJPDES Permits	52
Table 14: Public Water Supply Wells	59
Table 15: Public Non-Community Wells	60
Table 16: South Harrison Township Natural Vegetation	64
Table 17 Landscape Project Habitat Rankings – Acreage in South Harrison	70
Table 18: Known Contaminated Sites in Harrison Township & Region	88

FIGURES

Figure 1: South Harrison Township's Location	5
Figure 2: The Physiographic Regions of New Jersey	11
Figure 3: Raccoon Creek Watershed	29
Figure 4: Oldmans Creek Watershed	30
Figure 5: Wetlands	34
Figure 6: Parts of a Flood Hazard Area	39
Figure 7: Stormwater Management Basic Requirements	51
Figure 8: Aquifers of Southern New Jersey	53
Figure 9: Water Supply Critical Area No.2	54
MAPS	
Map 1: South Harrison Township	6
Map 2: South Harrison Township Aerial Photo (2005)	7
Map 3: South Harrison Township NJDEP Land Use / Land Cover (2002)	8
Map 4: Steep Slopes	13
Map 5: Soils	15
Map 6: Agricultural Quality of Soils	16
Map 7: Watersheds	31
Map 8: Surface Water, Wetlands & Vernal Pools	32
Map 9: Flood Hazard Areas	37
Map 10: Water QualityNon-Tidal Waters	38
Map 11: Geologic Outcrops	55
Map 12: Groundwater Recharge	58
Map 13: Public Water Supply Wells	61
Map 14: Natural Vegetation	65
Map 15: Landscape Project Priority Habitat (2004)	65
Map 16: Existing Open Space	85
Map 17: Known Contaminated Sites	86

ACKNOWLEDGEMENTS

Many thanks are due to the organizations that provided funding for this *Environmental Resource Inventory for South Harrison Township*.

They are:

- The Association of New Jersey Environmental Commissions (ANJEC) Smart Growth Assistance Grant Program, funded by the Geraldine R. Dodge Foundation;
- The Township of South Harrison; and
- The Delaware Valley Regional Planning Commission's Open Space and Greenways Program.

Township Committee, Township of South Harrison

Charles Tyson, Mayor Bob Campbell, Deputy Mayor James McCall Neil McIntyre Gary Spinner

The impetus for the creation of this document, and its guidance and review, came from the South Harrison Township Environmental Commission.

The South Harrison Township Environmental Commission

Mitchell Brodkin, Chair Joseph Maccherone, Jr. William McCall Patrick Mulligan Marc Nagtegaal Jonathan Roth

Special Thanks to Celeste Keen (South Harrison Township), Leah Furey (Bach Associates), and Christina Arlt (DVRPC intern) for their assistance and coordination during this project.



Source: DVRPC
A view of Algonkin Lake reflects the natural beauty found across the landscape of
South Harrison Township.

INTRODUCTION

The purpose of an Environmental Resource Inventory is to identify and describe the natural resources of a community. A community's natural resources – its soil, water, air, forests, fields, and waterways – are fundamental to its character. They are the foundation for its economic success and its quality of life. The protection and wise use of those resources is essential to the public health, safety, and welfare of current and future residents.

The Environmental Resource Inventory provides the basis for the development of methods and steps to preserve, conserve, and utilize those resources, although it does not include specific recommendations to those ends. It is, instead, a compendium of all the existing information that can be found about a township's natural resources, presented in a form that is useful to a broad audience. The inventory reflects a particular moment in time, and it is assumed that it will be updated as new data becomes available.

South Harrison's wetlands, upland forests, and grasslands, which provide significant habitat for endangered and threatened plants and animals, will be vital to the continued health of the community and the enjoyment of its citizenry. Similarly, surface waters and groundwater resources across the township will become increasingly important to its population and to that of neighboring communities as the character of Southern New Jersey continues to change and develop. Knowledge of the environmental resources of the township will allow its citizens to make informed decisions as they decide South Harrison's future path and forge its emerging identity.

Several documents and reports were utilized in preparing the *Environmental Resource Inventory* for South Harrison Township, including the South Harrison Township Natural Resources Inventory completed in 1991 and the Township's *Master Plan* which was recently revised, along with a number of reference works and online sources. These are listed at the end of this document.





Source: DVRPC

Images of South Harrison Township reflect the diverse and changing landscape. Left: aged farm buildings, Right: new home construction

The maps and data relating to South Harrison Township's natural resources are derived principally from the New Jersey Department of Environmental Protection's (NJDEP's) Geographic Information System mapping, the *Landscape Project* produced by the Endangered and Nongame Species Program of the New Jersey Division of Fish and Wildlife, reports by the US Geologic Survey and New Jersey Geologic Survey, and mapping data compiled and prepared by the Delaware Valley Regional Planning Commission (DVRPC). Information from these sources that is specific to South Harrison Township has been included whenever it was available. Information from other reports about specific sites has also been incorporated, along with data provided by township and county staffs and consultants. The Environmental Resource Inventory has been reviewed and corrected by members of the Environmental Commission and other township officials.

Somewhat lengthy introductions to some topics, especially surface water monitoring and groundwater, have been included in the ERI to give readers background on these complex topics. Hopefully, that will also assist the Environmental Commission and other township officials to obtain additional data from state sources in the future and to determine the types of investigations that still need to be conducted.



Source: DVRPC
Farms like the one shown here are common sights throughout the landscape of
South Harrison Township.

BRIEF TOWNSHIP HISTORY

Today, South Harrison Township is an established, productive farm area with many of its remaining historic buildings characteristic of the colonial and pre-Revolutionary eras. The Township was first incorporated on March 2, 1883, from Harrison Township. Prior to its incorporation, South Harrison Township was originally within Greenwich Township, one of the four incorporated jurisdictions in what is now Gloucester County. Since the creation of the Township, Harrisonville has served as the seat of the community and is still a center of commercial and community activity.

Most pre-European settlements were associated with stream corridors. Indian villages are known to have existed beside both the Raccoon and Oldmans Creeks. The Narraticons lived in the vicinity of the Raccoon. Their name, which is a version of the Indian word for "raccoon," survives in the names of the creek and the main lake in neighboring Woolwich Township—Narraticon Lake. The Kagkakaini Sakins, a sub-tribe of the Lenape Indians, were the original inhabitants along the Mosackas Creek, now called Oldmans Creek. The name "Oldsmans Creek" is a variation on the name "Aldermans Creek," given to the waterway by the Dutch.

In 1638, Swedish settlement came to the Delaware Valley and a colony was established on the east side of the Delaware River that was referred to as "New Stockholm" (also "New Sweden"). This began to grow when the land was purchased by the Swedes from the Indians in 1641. The first settlement was located on the banks of Raccoon Creek and was called "Raccoon" until 1765 when the name was changed to "Swedesborough." Swedish and Finnish inhabitants moved into the area and created homesteads. It was them who gave shelter to the passengers of the first English ship to arrive in 1677, which docked at the Raccoon Creek.

Early settlers raised grain, fruit and vegetables, and tended stock. Peter Kalm, a Finnish botanist and one of the most famous recorders of botany in the colonies, traveled in the region between 1748 and 1751. He began his stay in nearby Swedesboro and in his important account, *Travels in North America*, reported on all kinds of fruit growing on local farms and "peaches so thick on the ground that one could hardly miss stepping on them." Throughout its history, the dominant activity of South Harrison Township has been agricultural in nature, with milk production being the primary agriculture activity until recently.

Waterways were important to South Harrison from the earliest days. Farm products, as well as timber from the rich forests, were conveyed to markets along the wide tidal Raccoon and Oldmans Creeks. Along with other vessels, an early steamboat plied the Raccoon Creek from the wharves at Swedesboro to Philadelphia, carrying produce to the Dock Creek Farmers Market in Philadelphia. Early mills, in the area, that ground flour and sawed lumber relied on the tributaries to these streams to provide their power. Several mills were established along Oldmans and Raccoon Creeks. Dams erected on Oldmans Creek created Harrisonville and Algonkin Lakes.

Travel on roads was nearly impossible during the 18th and early 19th centuries. Road quality was exceedingly poor and bridges were frequently in disrepair or nonexistent. However, the first

highway to cross both Camden and Gloucester Counties, Kings Highway (also called Salem Road or the Great Road), was completed in 1702 and provided an alternative to water travel.

Railroads became an important means of travel and transport of goods, especially farm produce, in the latter half of the 19th century. One of the earliest lines in the southern part of Gloucester County was the Swedesboro Railroad, established in 1854, and subsequently operated by the West Jersey Railroad Company and then the Pennsylvania–Reading Seashore Line. With the advent of the rail line at the western tip of the Township, other industrial activities flourished in the Township, primarily related to the mining of the clays underlying the southern reaches of the Township. The rail line also carried passengers until 1933. It continues to operate today as a freight line.

Highways and trucking began to replace railroad transport of both goods and people after World War II. Automobile transportation corridors provide the framework for land uses today. Many residents commute throughout the tri-state region for employment and for other basic services. This is beginning to make the township something of a bedroom community for the more urbanized portions of southern New Jersey. Although there have been several housing subdivisions in recent years, the township still retains an agriculturally based primary land use, and is still served by and connected to the historic town center of Harrisonville. Characteristics of the landscape include vast areas of fields, woodlots, and wet forests that provide habitat for an array of plant and animal species.



Source: DVRPC

Fruit orchards were once one of the most common crops in South Harrison; but many have been developed.

LOCATION, SIZE, AND LAND USE

South Harrison, an incorporated township located along the southern border of Gloucester County, New Jersey, is bounded by five municipalities: Woolwich Township to the west, Harrison Township to the north, Elk Township to the east, and the Salem County communities of Pilesgrove Township and Upper Pittsgrove Township to the south. Oldmans Creek forms the border between South Harrison and Salem County, with picturesque Harrisonville Lake as a focal point.

South Harrison Township occupies approximately 10,202 acres or 15.9 square miles on the coastal plain of New Jersey. The Township's land use reflects its natural setting, its long agricultural past, and an increase in suburban residential development since the end of World War II. Small commercial areas are scattered throughout the community, with a slight concentration adjacent to Route 45 and in Harrisonville.



Figure 1: South Harrison Township's location

Between 1990 and 2000, South Harrison Township lost over 500 acres of agricultural

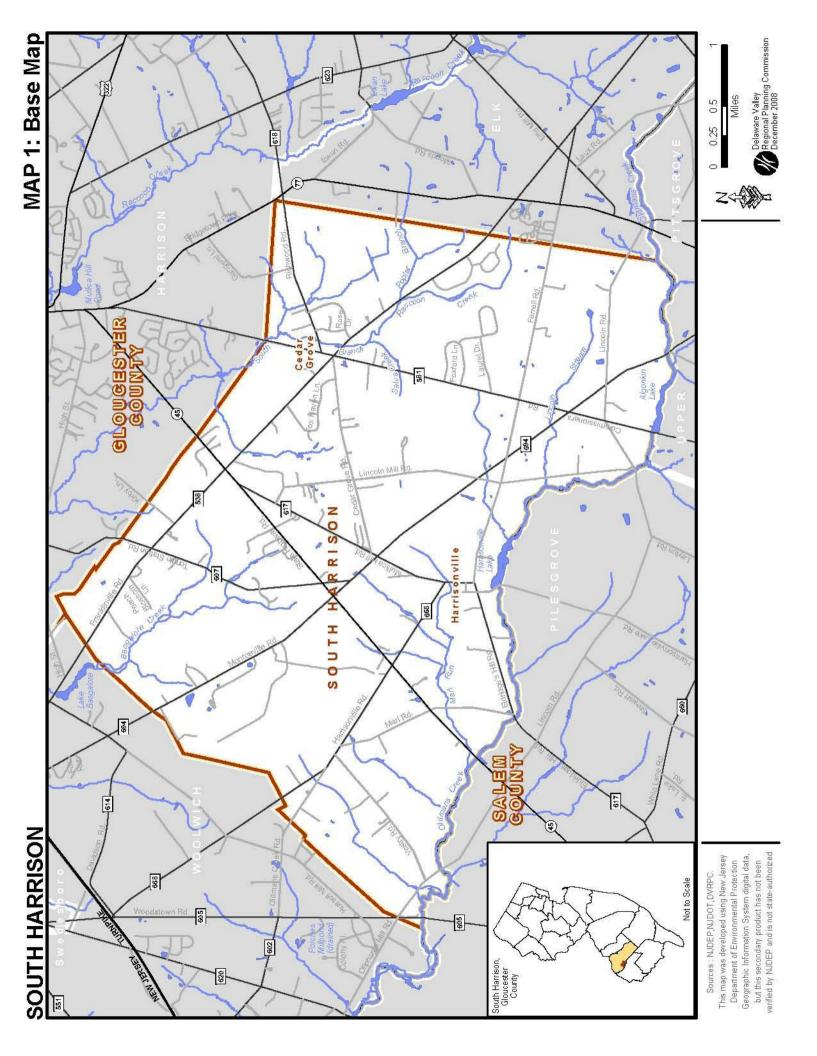
land to other uses. Despite that loss, nearly 51 percent of South Harrison Township remains classified as agriculture. As sawmills have historically contributed to the economy of South Harrison, it is not surprising that nearly 20 percent of the township is forested. Water and wetlands constitute 14 percent of the township land.

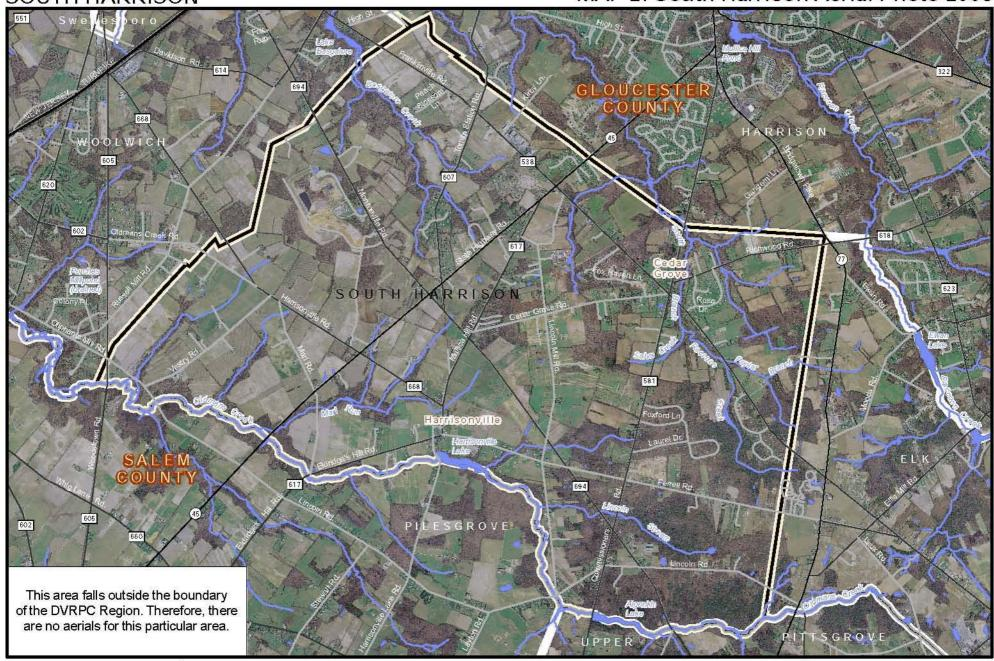
South Harrison's land use/land cover is shown in **Table 1**, grouped into general categories. The categories are based on data provided by the New Jersey Department of Environmental Protection's (NJDEP) and based on its 2002 color infrared digital imagery.

Table 1: South Harrison Township General Land Cover Classes (2002)

General Land Classes	Acres	Percent
Agriculture	5,187.4	50.85
Barren Land	254.9	2.50
Urban	1,339.0	13.12
Forest	1,988.6	19.49
Water	43.1	0.42
Wetlands	1,389.1	13.62
Total	10,202.1	100.00

Source: NJDEP, DVRPC





Sources: NJDEP,NJDOT,DVRPC.
This map was developed using New Jersey
Department of Environmental Protection
Geographic Information System digital data,
but this secondary product has not been
verified by NJDEP and is not state-authorized.



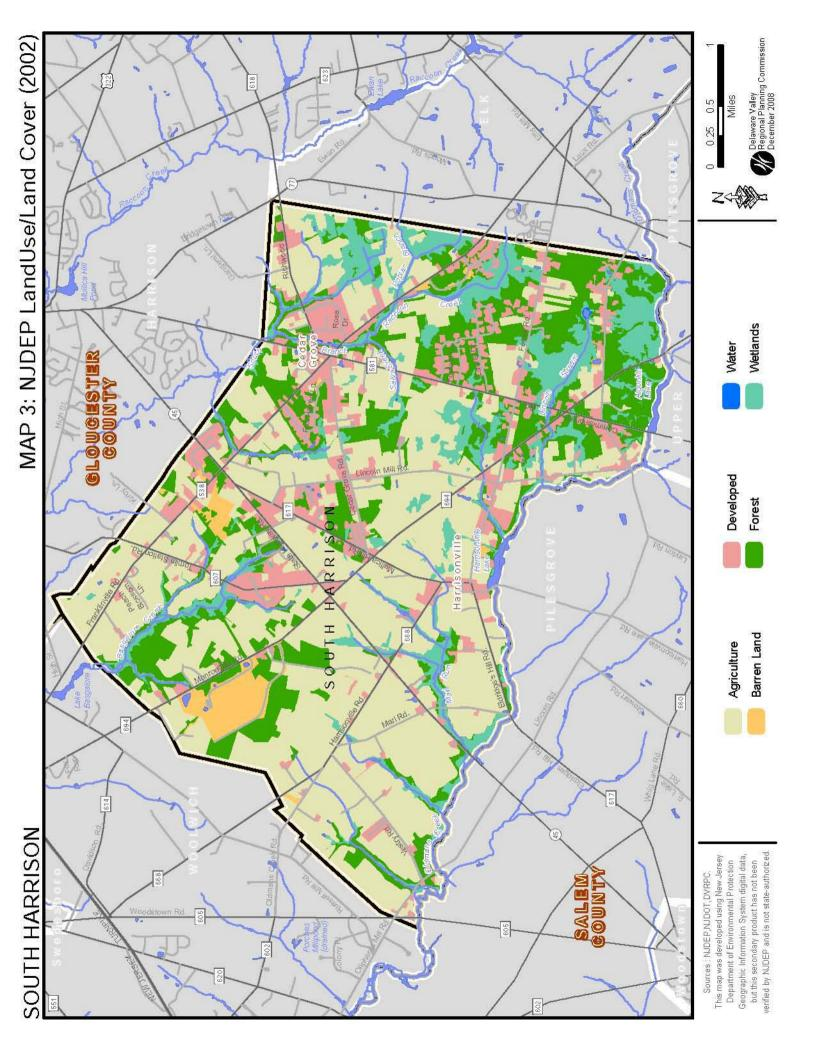


Table 2 breaks down the 2002 general land use/land cover categories into detailed land cover categories. See also **Map 3: South Harrison NJDEP Land Use/Land Cover (2002).**

Table 2: South Harrison Township Detailed Land Cover (2002)

Land Use Categories	Acres	Percent
Agriculture - Cropland and pastureland	4,006.53	39.27
Forest - deciduous	1,488.51	14.59
Residential, rural, single unit	1,126.14	11.04
Wetlands - wooded (deciduous)	892.51	8.75
Agriculture - Orchards, vineyards, nurseries, horticultural areas	815.34	7.99
Agriculture - Other	365.50	3.58
Altered lands	175.79	1.72
Brush/shrubland - mixed	161.07	1.58
Wetlands - agricultural (modified)	145.86	1.43
Mixed wooded wetlands (coniferous dominated)	136.23	1.34
Brush/shrubland - old field (brush covered)	107.17	1.05
Wetlands - wooded - mixed (deciduous dominated)	97.26	0.95
Forest - mixed (deciduous dominated)	88.17	0.86
Transitional areas	76.04	0.75
Residential, single unit, low density	71.10	0.70
Forest - mixed (coniferous dominated)	47.92	0.47
Wetlands - scrub/shrub (deciduous)	44.53	0.44
Brush/shrubland - deciduous	40.55	0.40
Artificial lakes	40.24	0.39
Forest - coniferous	38.65	0.38
Other urban or built-up land	34.28	0.34
Commercial/Services	18.51	0.18
Residential, single unit, medium density	18.16	0.18
Wetlands - disturbed wetlands (modified)	17.47	0.17
Industrial	16.86	0.17
Wetlands - herbaceous	16.65	0.16
Brush/shrubland - coniferous	16.56	0.16
Wetlands - former agricultural (becoming shrubby, not built-up)	13.88	0.14
Recreational land	13.25	0.13
Residential, high density, multiple dwelling	13.22	0.13
Transportation/Communications/Utilities	12.07	0.12
Wetlands - wooded (coniferous)	11.04	0.11
Stormwater basin	9.05	0.09
Mixed scrub/shrub wetlands (coniferous dominated)	7.43	0.07
Athletic fields (schools)	5.26	0.05
Wetlands - scrub/shrub - mixed (deciduous dominated)	3.99	0.04
Extractive mining	3.07	0.03
Natural lakes	2.88	0.03

Land Use Categories	Acres	Percent
Wetlands - managed in maintained greenspace (modified)	1.53	0.02
Cemetary	1.08	0.01
Phragmites dominate interior wetlands	0.73	0.01
Bridge over water	0.02	0.00
Total Land Cover	10,202.09	100.00

Source: NJDEP Bureau of Geographic Information System



Source: DVRPC

Cropland and pastureland constitute 39% of the land in South Harrison Township.

NATURAL RESOURCES

PHYSIOGRAPHY

Physiography is the study of a location in relation to its underlying geology. New Jersey is characterized by four physiographic provinces. The rocky terrain of the Appalachian Province is at one extreme, and the sands of the coast are at the other. South Harrison

Township is located in the Coastal Plain, the southernmost of these four provinces in New Jersey.

The Atlantic Coastal Plain landscape extends from Massachusetts to Texas, and is divided into Inner and Outer sections. In New Jersey, the Inner Coastal Plain is made up of interbedded sand and clay. Deposits originating in the breakdown of Appalachian and Catskill sedimentary, metamorphic, and igneous rocks are interbedded with layers formed by oceanic (marine) deposition, which occurred as the ocean shoreline advanced and receded over geologic time. The Inner Plain layers date from the Cretaceous Period, 135 to 65 million years ago. Generally, soils of the Inner Coastal Plain are quite fertile.

The Outer Coastal Plain was formed more recently than the Inner Coastal Plain. It was laid down by the ocean and developed during the mid-to-late part of the Cenozoic Period, 65 million years ago to the present. Outer Coastal Plain soils are sandier and less fertile than those of the Inner Plain and do not hold water as well.



Figure 2: The Physiographic Regions of New Jersey

In the general vicinity of the dividing line between the two segments of the Coastal Plain is a belt of low hills, which runs northeast and southwest through the southern half of New Jersey. These hills are the youngest of the Cretaceous formations and are largely made up of sand and marl formations. The hills taper to fairly low elevations in Gloucester County but can be identified in the township. The Inner Coastal Plain lies to the west of this band of hilly formations and the Outer Coastal Plain lies to the east.

South Harrison Township is nearly bisected by the boundary between the Inner and Outer coastal plains, with rocks dating from both the Cretaceous and Cenozoic periods outcropping in the township. Although portions of South Harrison are in the Outer Coastal Plain, most of the township's soils are generally regarded as agriculturally productive. This is because the drop in soil fertility between the Inner and Outer coastal plains is not immediate, but changes gradually moving west to east across the Outer Coastal Plain. While most of South Harrison has good agricultural soils, a few miles to the east the soils become considerably sandier as the landscape begins to transition into the Pine Barrens.

TOPOGRAPHY AND SURFACE LANDSCAPES

South Harrison Township's position in central Gloucester County has given it a largely upland character with abundant high-quality agricultural soils. The Township varies in topography. The westernmost portion of Oldmans Creek is the lowest point in the township, at 15 feet above sea level. The Gloucester County landfill, also in the western portion of the township, contains the township's highest point (235 feet). However, the highest natural point is a residential area located in the vicinity of St. Johns Lane and Laurel Drive (North of the intersection of Farrell Road and Commissioners Drive), which is 155 feet above sea level.

The upland area is characterized by rich soils that once supported extensive beech-oak forests. Today, South Harrison's upland forests are dominated by beech, oak, maple, and birch trees. Freshwater wetlands and wet forests of sweet gum and red maple occur along the river valleys. The streams are relatively flat, as in all of southern New Jersey, with mostly muddy and/or sandy bottoms, although the bottoms of some stream segments are lined with small rounded rocks and pebbles. The community also exhibits significant wetland forests along its waterways and in the southeastern corner of the Township.

Steep Slopes

Only a small portion of South Harrison Township has slopes over 10 percent (the percent of vertical rise to horizontal distance). However, the steepest slopes are very steep indeed – over 35 percent in some areas along Marl Run. Steep slopes are found almost entirely along the waterways of the township, including a variety of the smaller streams, and especially the south sides of Basgalore Creek and Marl Run and the two unnamed tributaries to Oldmans Creek located in the southwest corner of the township.

In general, development of steep slope areas is inadvisable because it can result in soil instability, erosion, sedimentation of the stream below, increased stormwater runoff, and flooding. This causes habitat destruction, and potential damage to property. Erosion on steep slopes is especially prevalent where excessive tree removal has taken place.

South Harrison's steep slopes are depicted on Map 4: Steep Slopes.

Soils

Soil is the foundation for all land uses. A region's soil defines what vegetation is possible, influencing agricultural uses. It also determines how land can be developed for other purposes. Soil is also a natural resource that cannot be replenished on the human time scale.

South Harrison Township soils consist of 24 series types and 33 variations within those series (excluding water) as identified by the US Department of Agriculture's Natural Resources Conservation Service. These are listed in **Table 4: South Harrison Township Soils** and shown on **Map 5: Soils**.

MAP 4: Steep Slopes **SOUTH HARRISON** SOUTH HARRISON Harrisonville SALEM 6 Lincoln Rd. Sources: NJDEP,NJDOT,DVRPC. 0.25 0.5 This map was developed using New Jersey

SLOPE Department of Environmental Protection Geographic Information System digital data, 9.99% or Less 10% - 14.99% 15% - 19.99% 20% or Greater Delaware Valley Regional Planning Commission December 2008 but this secondary product has not been verified by NJDEP and is not state-authorized.

Soil Quality Classification

State and national agricultural agencies classify farmland soils into several categories. South Harrison contains Prime Farmland soils, Soils of Statewide Importance, and Unique Farmland soils. The majority of South Harrison's land, 85.3 percent, is rich, arable, and valuable soil. Each category of farmland is explained on the following pages. See **Table 3: Agricultural Values for South Harrison Soils** for the acreage in each category and **Map 6: Agricultural Quality of Soils**.

Prime Farmland Soils

About 51 percent (5,222 acres) of South Harrison's soils are considered Prime Farmland (P-1) soils. Prime Farmlands are lands that have the best combination of physical and chemical characteristics for producing food, feed, forage, fiber, and oilseed crops. They can sustain high yields of crops when managed with correct farming methods. Prime Farmlands are not excessively erodible or saturated with water for long periods of time and do not flood frequently.

The USDA outlines specific criteria for Prime Farmland classification. For example, according to Prime and Unique Farmlands federal regulations (7 Code of Federal Regulations Part 657), soil horizons within a depth of 40 inches (or within the root zone if the root zone is less than 40 inches) must have a pH between 4.5 and 8.4. The soils must have a mean average temperature above 32 degrees Fahrenheit at a depth of 20 inches. The USDA outlines additional Prime Farmland requirements for mean summer soiltemperature, erodibility factor, water table depth, permeability rate, and more. When identifying qualifying prime soil mapping units within a state, state conservationists are allowed to deviate from the permeability standard or to adopt more stringent criteria for the other requirements.

Land classified as Prime Farmland does not have to be farmed but does have to be available for such use. Thus, water or urban or built-up land does not qualify as Prime Farmland.

Soils of Statewide Importance

Just over 34 percent (3,476 acres) of South Harrison's soils are classified as Soils of Statewide Importance (S-1). These soils are close in quality to Prime Farmland and can sustain high

Capability Units

- **I** Soils have few limitations that restrict their use.
- II Soils have moderate limitations that reduce the choice of plants, or that require moderate conservation practices.
- **III** Soils have severe limitations that reduce the choice of plants, require very careful management, or both.
- **IV** Soils have very severe limitations that reduce the choice of plants, require very careful management, or both.
- V Soils are not likely to erode but have other limitations, impractical to remove, that limit their use largely to pasture, woodland, or wildlife habitat.
- **VI** Soils have severe limitations that make them generally unsuited to cultivation and limit their use largely to pasture, woodland, or wildlife habitat.
- VII Soils have very severe limitations that make them unsuited to cultivation and that restrict their use largely to pasture, woodland, or wildlife habitat.
- VIII Soils and landforms have limitations that preclude their use for commercial plants and restrict their use to recreation, wildlife, water supply, or to aesthetic purposes.

Source: USDA (NRCS), 2008

yields of crops when correctly managed under favorable conditions. Under such favorable conditions, these yields may be as high as Prime Farmland yields.

MAP 5: Soils **SOUTH HARRISON** AucB Aura loamy sand, 0 to 5 percent slopes AugA Aura sandy loam, 0 to 2 percent slopes AugB Aura sandy loam, 2 to 5 percent slopes Mullica Hit Aura-Sassafras Ioamy sands, 0 to 5 percent slopes GLOUCESTER Aura-Sassafras sandy Joams, 2 to 5 percent slopes Aura-Sassafras sandy loams, 5 to 10 percent slopes AVUB Aura-Urban land complex, 0 to 5 percent slopes Berryland and Mullica soils, 0 to 2 percent slopes, occasionally flooded BEXAS BumA Buddtown-Deptford complex 0 to 2 percent slopes ChsAt Chicone sitt loam, 0 to 1 percent slopes, frequently flooded CoeAs Colemantown loam, 0 to 2 percent slopes, occasionally flooded CogB Collington loarny sand, 0 to 5 percent slopes CokA Collington sandy loam, 0 to 2 percent slopes Colts Neck sandy loam, 2 to 5 percent slopes Downer loarny sand, 0 to 5 percent slopes lowner sandy loam, 0 to 2 percent slopes allsington sandy Ioam, 0 to 2 percent slopes llsington loam, 0 to 2 percent slopes uvaquents, loamy, 0 to 3 percent slopes, frequently flooded eehold loarny sand, 0 to 5 percent slopes eehold loarny sand, 5 to 10 percent slopes eehold sandy loam, 0 to 2 percent slopes FrkB eehold sandy loam, 2 to 5 percent slopes Porches FrkC reehold sandy loam, 5 to 10 percent slopes Milloond reehold sandy loam, 10 to 15 percent slopes FrkD (drained eehold sandy loam, 10 to 15 percent slopes, eroded FrkD2 FrkE reehold sandy loam, 15 to 25 percent slopes Colony PL eehold sandy loam, 25 to 40 percent slopes Hammonton loamy sand, 0 to 5 percent slopes lade Run fine sandy Ioam, 0 to 2 percent slopes Key port sandy loam, 2 to 5 percent slopes Keyport sandy loam, 5 to 10 percent slopes, eroded Keyport loam, 0 to 2 percent slopes LenA Lenni Ioam, 0 to 2 percent slopes Manahaw kin muck, 0 to 2 percent slopes, frequently flooded Martton sandy Ioam, 2 to 5 percent slopes Martton sandy Ioam, 5 to 10 percent slopes MaoC MaoC2 Marlton sandy loam, 5 to 10 percent slopes, eroded MaoD2 Martton sandy loam, 10 to 15 percent slopes, eroded PEEAR Pedricktown, Askecksy, and Mullica soils, 0 to 2 percent slopes, rarely floode PHG Pits, sand and gravel assafras loarny sand, 0 to 5 percent slopes SabB ssafras loamy sand, 5 to 10 percent slopes assafras loarny sand, 15 to 40 percent slopes Lake assafras sandy loam, 2 to 5 percent slopes assafras sandy loam, 5 to 10 percent slopes WATER WeeB Mestphalia fine sandy loam, 2 to 5 percent slopes Nestphalia fine sandy Ioam, 5 to 10 percent slopes SALEM WeeD Nestphalia fine sandy Ioam, 10 to 15 percent slopes Nestphalia fine sandy Ioam, 10 to 15 percent slopes, eroded COUNTY Mestphalia fine sandy Ioam, 15 to 40 percent slopes WoeA Woodstown sandy loam, 0 to 2 percent slopes Moodstown-Glassboro complex, 0 to 2 percent slopes

Sources: USDA(NRCS),NJDOT,DVRPC.
This map was developed using New Jersey
Department of Environmental Protection
Geographic Information System digital data,
but this secondary product has not been
verified by NJDEP and is not state-authorized.

Whig Lane Rd



Criteria for establishing Soils of Statewide Importance are determined by state agencies. In New Jersey, soils with a capacity class of II or III, that do not meet prime farmland criteria, are rated as Soils of Statewide Importance.

Unique Farmland Soils

South Harrison has less than one percent (5.95 acres) of soils ranked as Unique Farmland (U-1) soils. Certain soil qualities, locations, growing seasons, and moisture supplies allow Unique Farmland to support specific specialized crops when properly managed. The USDA outlines specific Unique Farmland criteria: Unique Farmland exhibits specific conditions, including temperature, humidity, air drainage, elevation, aspect, or nearness to market, that support a particular food or fiber crop. In order for lands to be classified as Unique Farmland, the land must also be used for a specific high-value food or fiber crop and have an adequate moisture supply for that crop.

Soils Not Rated

Some of the soils that are present in South Harrison have not been rated for agricultural use by the Natural Resource Conservation Service (NRCS) and are labeled "NR." These unrated soils make up over 14 percent of the soil in the Township. These soils may be best suited for uses other than agricultural crops or they may simply not yet have been assessed for quality by NRCS. NRCS created all the Soil Quality Classifications in 1990 but in 2005, the agency created several new subtypes of soils, which are not yet rated for agricultural use. Soils that are not rated are not necessarily limited. Each soil's land capability class and subclass describe how the soil is limited with respect to different uses, and for what reasons the soil is limited. (See inset box on page 14.)

Table 3: Agricultural Values for South Harrison Soils

Designation	Туре	Acres	Percent
P-1	Prime Farmland	5,222.01	51.2%
S-1	Statewide Importance	3,476.08	34.1%
U-1	Unique Farmland	5.95	0.1%
NR	Soils not classified for farmland use: wet soils, pits, steep slopes, made land, etc.	1,471.11	14.4%
Water	Water	26.95	0.3%
Totals		10,202.09	100.0%

Source: NJ Important Farmlands Inventory, USDA Natural Resources Conservation Service

Hydric Soils

More than 68 percent of South Harrison's soils are considered hydric soils. Hydric soils, as defined by the National Technical Committee of Hydric Soils, are soils that formed under conditions of saturation, flooding, or ponding long enough during the growing season to develop anaerobic conditions in their subsurface, and they support the development of hydrophytic

vegetation only. Hydrophytic plants grow either entirely or partially surrounded by water. Hydric soils have unique soil properties, and they are an important element to wetland areas. If a soil is classified as "hydric," land use may be restricted due to the relationship of hydric soils to the definition of wetlands and laws regarding wetland preservation. More detailed descriptions of South Harrison's wetland areas are found in the *Surface Water Resources* section, under "Wetlands" and "Agricultural Wetlands" and the *Biological Resources* section, under "Wetlands."

Typically hydric soils are not considered to be Prime Farmland (P-1) because of their excessive water saturation. However, several soils in South Harrison are classified by the Natural Resource Conservation Service (NRCS) as both Prime Farmland (P-1) and Hydric soils. This indicates that the soil meets the Prime Farmland (P-1) standards but is also a very wet soil. Thus, the only way that this soil can perform at its full potential is if the site is drained, reducing the effect of its hydric characteristics. See Agricultural Wetlands (p.34) for more information on soil drainage.

Soil Series

Several soil series appear more frequently in South Harrison Township than others, and are briefly described as follows according to the NRCS soil database:

Sassafras Series

The most abundant soil series in South Harrison Township is the Sassafras series. About 20 percent (2,047 acres) of South Harrison is made up of Sassafras soils, which are usually found on sandy flats although slopes can range from nearly level to very steep. These soils can support vegetation consisting of mixed oaks and scattered pines. They are considered Prime soils and Farmland of Statewide Importance depending on slope. Sassafras soils are easy to work, have a low natural fertility, and respond to fertilization. (Capability Units I, II, and III, depending on variation)

Westphalia Series

Thirteen percent of South Harrison soils (1,313 acres) are a variation of the Westphalia series. Westphalia soils were formed from a marine deposit of fine sand, and thus, are well-drained and gently sloping. These soils once supported a native forest of mixed oaks, beech, yellow poplar, and holly. These soils are found largely in the northern half of the township closely associated with Marlton and Freehold soils, but have less clay content. Westphalia soils are friable (easy to crumble) and have low natural fertility but respond to fertilization. If cultivated, Westphalia soils may suffer from wind and water erosion, but on level terrain, Westphalia soils are considered Prime soils. (Capability Units II, III, IV, VII depending on slope)

Freehold Series

The third most common soils, making up 12 percent (1,262 acres) of the soils in South Harrison Township, are of the Freehold series. These soils, formed from sandy marine deposits, are mostly gently sloping and well-drained. Around streambeds, these soils may be steeply sloping. Freehold soils occur in close association with Collington, Colts Neck, Marlton, Westphalia, and Woodstown soils. Freehold dominates the southwestern part of the township. Freehold soils are

easily worked for agricultural production and have low to moderate natural fertility. Different variations of these soils will support upland forests of oaks and poplar, which provide high quality wildlife habitat. These soils are well suited to various seasonal crops because variations of Freehold soils warm at different times of the year. Freehold sandy loams are classed as Prime soils. (Capability Units I, II, and IV depending on slope)

Keyport Series

Dominant in the southeastern portion of South Harrison Township, these soils consist of very deep silty and clayey deposits. Due to the high clay content, permeability is very slow, therefore the agricultural uses of these soils are limited to general crops and pasture. Nearly 11 percent (1,107 acres) of the township is made up of soils in the Keyport series. They are typically found on uplands and, during rainy seasons, standing water forms in slight depressions. (Capability Unit IV)

Lenni Series

Close to 11 percent (1,090 acres) of South Harrison Township consists of soils from the Lenni series. Found on lowlands, depressions, and floodplains, Lenni soils consist of very deep poorly drained soil. They are not suitable for cultivated crops, but if properly drained can be considered a farmland of statewide importance. (Capability Unit IV)

Aura Series

About 7 percent (751 acres) of South Harrison soils are part of the Aura series. Aura soils are well-drained and usually occupy the highest elevations in Gloucester County. In South Harrison, Aura soils are most common in the center and western portion of the township. Aura soils occur in association with Sassafras, Downer, and Woodstown soils. Aura soils are moderately permeable in the subsurface layer, but runoff is rapid and erosion can be a problem. Plants with deep roots do not flourish on these soils because their roots cannot penetrate the firm lower layers. The pebbly topsoil impedes the growth of seedlings. Although these soils are low in fertility, they are well suited to growing fruit, flowers, and most types of vegetables. Special care and maintenance is needed to maintain organic matter and soil structure so that water can be absorbed. On level land and gentle slopes, Aura soils are considered Prime. (Capability Unit II, III, IV depending on slope)

Woodstown Series

Woodstown soils occupy 6 percent (566 acres) of South Harrison land and have historically supported oak, beech, poplar, and pitch pine forests. This series encompasses Woodstown and Woodstown-Glassboro variations and is closely associated with Aura, Downer, Freehold and other soils. Woodstown soils are not well-drained. These soils occur on terraces along large streams and in beds of gravel. These are considered prime soils or soils of statewide importance, but cultivation can be hampered by wetness. (Capability Unit II)

Downer Series

Common in the eastern half of the township, Downer soils comprise 5 percent (512 acres) of South Harrison soils. These soils, which are considered to be soils typical of New Jersey agriculture and are listed as Prime Farmland and Farmland of Statewide Importance, are

moderately permeable, have a low available water capacity, are warm early in the calendar year, and are easily worked. While natural fertility is low and added fertilizers leach too easily, Downer soils can support high value crops with proper management and irrigation. (Capability Units II and III depending on variation)

Table 4: South Harrison Township Soils

Soil Code	Soil Description	Acres	Percentage of all Acres	Designation	Hydric Soil*
AhpB	Alloway loam, 2 to 5 percent slopes	0.4	0.0%	P-1	No
AhpC	Alloway loam, 5 to 10 percent slopes	0.5	0.0%	NR	No
AucB	Aura loamy sand, 0 to 5 percent slopes	134.8	1.3%	P-1	No
AugA	Aura sandy loam, 0 to 2 percent slopes	6.2	0.1%	P-1	Yes
AugB	Aura sandy loam, 2 to 5 percent slopes	67.0	0.7%	P-1	No
AvsB	Aura-Sassafras loamy sands, 0 to 5 percent slopes	133.2	1.3%	P-1	No
AvsC	Aura-Sassafras loamy sands, 5 to 10 percent	108.0	1.1%	S-1	No
AvtB	Aura-Sassafras sandy loams, 2 to 5 percent slopes	135.4	1.3%	P-1	No
AvtC	Aura-Sassafras sandy loams, 5 to 10 percent	12.8	0.1%	S-1	No
AvuB	Aura-Urban land complex, 0 to 5 percent slopes	153.8	1.5%	NR	No
BEXAS	Berryland and Mullica soils, 0 to 2 percent slopes,	4.1	0.0%	U-1	Yes
BumA	Buddtown-Deptford complex, 0 to 2 percent	349.5	3.4%	P-1	Yes
ChsAt	Chicone silt loam, 0 to 1 percent slopes, frequently	145.2	1.4%	NR	Yes
CoeAs	Colemantown loam, 0 to 2 percent slopes,	58.3	0.6%	NR	Yes
CogB	Collington loamy sand, 0 to 5 percent slopes	5.1	0.1%	P-1	No
CokA	Collington sandy loam, 0 to 2 percent slopes	6.1	0.1%	P-1	No
CosB	Colts Neck sandy loam, 2 to 5 percent slopes	10.8	0.1%	P-1	No
CosC	Colts Neck sandy loam, 5 to 10 percent slopes	2.4	0.0%	S-1	No
DocB	Downer loamy sand, 0 to 5 percent slopes	499.7	4.9%	S-1	Yes
DoeA	Downer sandy loam, 0 to 2 percent slopes	12.8	0.1%	P-1	Yes
FamA	Fallsington sandy loam, 0 to 2 percent slopes	59.1	0.6%	S-1	Yes
FapA	Fallsington loam, 0 to 2 percent slopes	139.5	1.4%	S-1	Yes
FmhAt	Fluvaquents, loamy, 0 to 3 percent slopes,	417.8	4.1%	NR	Yes
FrfB	Freehold loamy sand, 0 to 5 percent slopes	388.9	3.8%	P-1	Yes
FrfC	Freehold loamy sand, 5 to 10 percent slopes	91.3	0.9%	S-1	No
FrkA	Freehold sandy loam, 0 to 2 percent slopes	269.3	2.6%	P-1	No
FrkB	Freehold sandy loam, 2 to 5 percent slopes	355.3	3.5%	P-1	Yes
FrkC	Freehold sandy loam, 5 to 10 percent slopes	48.4	0.5%	S-1	No
FrkD	Freehold sandy loam, 10 to 15 percent slopes	13.7	0.1%	NR	No
FrkD2	Freehold sandy loam, 10 to 15 percent slopes,	15.4	0.2%	NR	No
FrkE	Freehold sandy loam, 15 to 25 percent slopes	73.2	0.7%	NR	No
FrkF	Freehold sandy loam, 25 to 40 percent slopes	6.6	0.1%	NR	No
HbmB	Hammonton loamy sand, 0 to 5 percent slopes	12.3	0.1%	S-1	Yes
JdrA	Jade Run fine sandy loam, 0 to 2 percent slopes	97.7	1.0%	S-1	Yes
KemB	Keyport sandy loam, 2 to 5 percent slopes	987.0	9.7%	P-1	Yes
KemC2	Keyport sandy loam, 5 to 10 percent slopes, eroded	17.2	0.2%	S-1	No
KeoA	Keyport loam, 0 to 2 percent slopes	101.3	1.0%	P-1	Yes
KeoC	Keyport loam, 5 to 10 percent slopes	1.8	0.0%	S-1	No

Soil Code	Soil Description	Acres	Percentage of all Acres	Designation	Hydric Soil*
LenA	Lenni loam, 0 to 2 percent slopes	1090.1	10.7%	S-1	Yes
	Manahawkin muck, 0 to 2 percent slopes,				
MakAt	frequently flooded	1.9	0.0%	U-1	Yes
MaoB	Marlton sandy loam, 2 to 5 percent slopes	125.6	1.2%	P-1	Yes
MaoC	Marlton sandy loam, 5 to 10 percent slopes	55.8	0.5%	S-1	No
MaoC2	Marlton sandy loam, 5 to 10 percent slopes, eroded	10.8	0.1%	S-1	No
MaoD2	Marlton sandy loam, 10 to 15 percent slopes, eroded	3.8	0.0%	NR	No
PHG	Pits, sand, and gravel	19.7	0.2%	NR	No
SabB	Sassafras loamy sand, 0 to 5 percent slopes	338.1	3.3%	S-1	No
SabC	Sassafras loamy sand, 5 to 10 percent slopes	587.5	5.8%	S-1	No
SabD	Sassafras loamy sand, 10 to 15 percent slopes	361.1	3.5%	NR	No
SabF	Sassafras loamy sand, 15 to 40 percent slopes	34.0	0.3%	NR	No
SacA	Sassafras sandy loam, 0 to 2 percent slopes	396.4	3.9%	P-1	Yes
SacB	Sassafras sandy loam, 2 to 5 percent slopes	279.8	2.7%	P-1	Yes
SacC	Sassafras sandy loam, 5 to 10 percent slopes	50.0	0.5%	S-1	No
WATER	Water	26.9	0.3%	WATER	No
WeeB	Westphalia fine sandy loam, 2 to 5 percent slopes	891.0	8.7%	P-1	Yes
WeeC	Westphalia fine sandy loam, 5 to 10 percent slopes	253.5	2.5%	S-1	No
WeeD	Westphalia fine sandy loam, 10 to 15 percent slopes	75.9	0.7%	NR	No
WeeD2	Westphalia fine sandy loam, 10 to 15 percent slopes, eroded	40.9	0.4%	NR	No
WeeF	Westphalia fine sandy loam, 15 to 40 percent slopes	51.3	0.5%	NR	No
WoeA	Woodstown sandy loam, 0 to 2 percent slopes	26.8	0.3%	P-1	Yes
WokA	Woodstown-Glassboro complex, 0 to 2 percent	539.4	5.3%	P-1	Yes
	Total	10,202	100.0%		
	Total Farmland Acres	8,698.1	85.3%		
	Total Non-Farmland Acres	1,504.0	14.7%		

Source: USDA-Natural Resources Conservation Service 2006

Explanation of Designations

P-1	Prime Farmland
S-1	Statewide Importance
U-1	Unique Farmland
NR	Land not appropriate for farming, e.g. eroded, very steep slopes, pits, permanently wet soils, water, etc.

Soil characteristics can severely restrict the use of sites for construction and development. **Table 5: Soil Limitations for Development** records the soils and their possible limitations for building foundations. This table is a summary of a report on building suitability available from the NRCS

^{*} Soils listed as both P-1 and Hydric may have limitations, such as a high water table or flooding that, when overcome by measures like drainage or flood control, can qualify them as prime (P-1) soils.

2006 database for Gloucester County soils. It is included here as a general guide and is not intended to eliminate the need for site analysis.

Another primary concern associated with development is a soil's ability to maintain a septic system disposal field. These fields require soils that have a low water table (over five feet below the surface) and high permeability to allow for proper drainage of wastewater. Soils with high water tables (five feet or less from the surface) create a potential for erosion, wet basements, and low permeability, often allowing wastewater to collect near the surface. South Harrison's soils generally rate low for septic drainage field suitability. Because the suitability of a soil for a septic disposal field is very site-specific and relies on many factors, including but not limited to the soil type, there is not an accurate source of soil information on this subject. The best way to determine soil suitability for a septic system is to request a site survey by a professional.

Table 5: Soil Limitations for Development

Soil Description	Soil Code	Acres	Building without Basement	Building with Basement
Alloway loam, 2 to 5 percent slopes	AhpB	0.4	В	C
Alloway loam, 5 to 10 percent slopes	AhpC	0.5	В	C
Aura loamy sand, 0 to 5 percent slopes	AucB	134.8	A	A
Aura sandy loam, 0 to 2 percent slopes	AugA	6.2	A	A
Aura sandy loam, 2 to 5 percent slopes	AugB	67.0	A	A
Aura-Sassafras loamy sands, 0 to 5 percent slopes	AvsB	133.2	A	A
Aura-Sassafras loamy sands, 5 to 10 percent slopes	AvsC	108.0	A	A
Aura-Sassafras sandy loams, 2 to 5 percent slopes	AvtB	135.4	A	A
Aura-Sassafras sandy loams, 5 to 10 percent slopes	AvtC	12.8	A	A
Aura-Urban land complex, 0 to 5 percent slopes	AvuB	153.8	NR	NR
Berryland and Mullica soils, 0 to 2 percent slopes, occasionally flooded	BEXAS	4.1	С	С
Buddtown-Deptford complex, 0 to 2 percent slopes	BumA	349.5	С	С
Chicone silt loam, 0 to 1 percent slopes, frequently flooded	ChsAt	145.2	С	С
Colemantown loam, 0 to 2 percent slopes, occasionally flooded	CoeAs	58.3	С	С
Collington loamy sand, 0 to 5 percent slopes	CogB	5.1	В	A
Collington sandy loam, 0 to 2 percent slopes	CokA	6.1	В	A
Colts Neck sandy loam, 2 to 5 percent slopes	CosB	10.8	A	A
Colts Neck sandy loam, 5 to 10 percent slopes	CosC	2.4	A	A
Downer loamy sand, 0 to 5 percent slopes	DocB	499.7	A	A
Downer sandy loam, 0 to 2 percent slopes	DoeA	12.8	A	A
Fallsington sandy loam, 0 to 2 percent slopes	FamA	59.1	С	С
Fallsington loam, 0 to 2 percent slopes	FapA	139.5	С	С
Fluvaquents, loamy, 0 to 3 percent slopes, frequently flooded	FmhAt	417.8	С	С
Freehold loamy sand, 0 to 5 percent slopes	FrfB	388.9	A	A
Freehold loamy sand, 5 to 10 percent slopes	FrfC	91.3	A	A
Freehold sandy loam, 0 to 2 percent slopes	FrkA	269.3	A	A
Freehold sandy loam, 2 to 5 percent slopes	FrkB	355.3	A	A

Soil Description	Soil Code	Acres	Building without Basement	Building with Basement
Freehold sandy loam, 5 to 10 percent slopes	FrkC	48.4	A	A
Freehold sandy loam, 10 to 15 percent slopes	FrkD	13.7	В	В
Freehold sandy loam, 10 to 15 percent slopes, eroded	FrkD2	15.4	В	В
Freehold sandy loam, 15 to 25 percent slopes	FrkE	73.2	С	C
Freehold sandy loam, 25 to 40 percent slopes	FrkF	6.6	С	C
Hammonton loamy sand, 0 to 5 percent slopes	HbmB	12.3	В	C
Jade Run fine sandy loam, 0 to 2 percent slopes	JdrA	97.7	С	C
Keyport sandy loam, 2 to 5 percent slopes	KemB	987.0	В	С
Keyport sandy loam, 5 to 10 percent slopes, eroded	KemC2	17.2	В	С
Keyport loam, 0 to 2 percent slopes	KeoA	101.3	В	С
Keyport loam, 5 to 10 percent slopes	KeoC	1.8	В	В
Lenni loam, 0 to 2 percent slopes	LenA	1090.1	С	C
Manahawkin muck, 0 to 2 percent slopes, frequently flooded	MakAt	1.9	С	C
Marlton sandy loam, 2 to 5 percent slopes	MaoB	125.6	В	С
Marlton sandy loam, 5 to 10 percent slopes	MaoC	55.8	В	С
Marlton sandy loam, 5 to 10 percent slopes, eroded	MaoC2	10.8	В	C
Marlton sandy loam, 10 to 15 percent slopes, eroded	MaoD2	3.8	В	C
Pits, sand, and gravel	PHG	19.7	A	A
Sassafras loamy sand, 0 to 5 percent slopes	SabB	338.1	A	A
Sassafras loamy sand, 5 to 10 percent slopes	SabC	587.5	A	A
Sassafras loamy sand, 10 to 15 percent slopes	SabD	361.1	В	В
Sassafras loamy sand, 15 to 40 percent slopes	SabF	34.0	С	С
Sassafras sandy loam, 0 to 2 percent slopes	SacA	396.4	A	A
Sassafras sandy loam, 2 to 5 percent slopes	SacB	279.8	A	A
Sassafras sandy loam, 5 to 10 percent slopes	SacC	50.0	A	A
Water	WATER	26.9	NR	NR
Westphalia fine sandy loam, 2 to 5 percent slopes	WeeB	891.0	A	A
Westphalia fine sandy loam, 5 to 10 percent slopes	WeeC	253.5	A	A
Westphalia fine sandy loam, 10 to 15 percent slopes	WeeD	75.9	В	В
Westphalia fine sandy loam, 10 to 15 percent slopes, eroded	WeeD2	40.9	В	В
Westphalia fine sandy loam, 15 to 40 percent slopes	WeeF	51.3	С	С
Woodstown sandy loam, 0 to 2 percent slopes	WoeA	26.8	В	С
Woodstown-Glassboro complex, 0 to 2 percent slopes	WokA	539.4	В	С

Source: Soil Survey of Gloucester County, NJ Natural Resource Conversation Service, and Cook College of Rutgers University

Key to Land Use Implications				
A = Not Limited	Little or no limitation(s) or easily corrected by use of normal equipment and design techniques.			
B = Somewhat Limited	Presence of some limitation, which normally can be overcome by careful design and management at somewhat greater cost.			
C = Very Limited	Limitations that, normally, cannot be overcome without exceptional, complex, or costly measures.			
N/R = Not Rated	Limitations are not rated.			

CLIMATE

Situated midway between the North Pole and Equator, New Jersey is influenced by hot, cold, dry, and humid airstreams that create highly changeable local weather. From May through September, New Jersey is dominated by moist, tropical air, originating in the Gulf of Mexico and carried by prevailing winds from the southwest. In winter, winds generally prevail from the west and northwest bringing cold, polar air masses from subarctic Canada. In March and April, the South Harrison area experiences the highest average wind speeds of the year, about 11 miles per hour.

The climate in New Jersey varies within five regions: North, Central, Southwest, Pine Barrens, and Coastal. South Harrison is in the Southwest zone, a region that registers some of the highest average daily and evening temperatures. The moderating effect of the nearby Delaware Bay is responsible in part for these higher temperatures. In addition, the area's soils retain the day's warmth into the night while Pine Barrens soils are sandy and exhibit a strong radiational cooling after sunset. Evening temperatures can be as much as 20 degrees lower in the Pine Barrens than in neighboring climate zones. In contrast, the Coastal Zone is generally warmer in the autumn and winter, and cooler in the spring and summer (coinciding with ocean water temperatures) than South Harrison.

Detailed weather data from stations in nearby Woodstown is available from the Office of the New Jersey State Climatologist. The South Harrison area experiences a normal maximum temperature of 88.1°F in July and a normal minimum temperature in January of 24.3°F. The extreme temperatures recorded at the nearby Woodstown station are a low of -13°F on January 22, 1984, and a high of 103°F on July 3, 1966.

The region's annual mean temperature is 55.2°F. This compares with a statewide mean temperature of 52.3°F. Of 36 stations located throughout the state, only one – the Atlantic City Marina (55.3°F) – has a higher annual average mean temperature. The mean temperature in the South Harrison area for July is 76.9°F, surpassed only by Newark (77.2°F), an area which experiences the urban heat island effect. The monthly mean temperature for January is 32.9°F, exceeded only by three southern, coastal stations – Atlantic City Marina (35.2°F), Cape May Point (34.3°F), and Belleplain (33.2°F).

Precipitation and Storm Events

The Southwest climate zone, where South Harrison is located, receives less precipitation than the North, Central, and Coastal regions. The normal average annual precipitation for the area (1971 through 2000) was 45.76 inches compared to a statewide normal annual precipitation of 47.87 inches. The region's lack of orthographic features and greater distance from the Great Lakes-St. Lawrence storm track may explain lower precipitation. South Harrison's location, approximately 60 miles inland, is also less susceptible to heavy rains associated with coastal storms. The South Harrison area receives the most precipitation in July, normally 4.41 inches, and the least precipitation in February, normally 2.89 inches.

Snowfall typically occurs in New Jersey when moist air from the south converges with cold air from the north. In South Harrison, snowfall may occur from mid-October to mid-April, but is most likely to occur from December to March. Snow is on the ground an average of 17 days each year.

Severe storm events, including thunderstorms, tropical storms, blizzards, ice storms, hail storms, and tornadoes, occur in Gloucester County. Tornadoes are infrequent; about five, generally weak, occur in New Jersey each year. Thunderstorms occur in the South Harrison area about 30 days each year, mainly in June, July, and August. In modern history, only hurricanes passing offshore of New Jersey or the remnants of hurricanes have impacted the state. Nevertheless, some of these have been severe. For example, on September 16, 1999, Hurricane Floyd was downgraded to a tropical storm as it passed east of Atlantic City. Floyd caused torrential rains, high winds, and flooding across New Jersey. While not climate-related, earthquakes are another natural hazard that warrants a mention. Although Gloucester County has never experienced an earthquake epicentered in the County, according to NJ DEP data, adjacent Salem County has experienced five earthquakes and Camden County has been the epicenter of three earthquakes.

Growing Seasons

South Harrison is within U.S. Department of Agriculture (USDA) Plant Hardiness Zone 7, where annual minimum temperatures are typically between 0°F and 5°F. In New Jersey, almost all of Gloucester County, adjacent portions of Salem County, and areas along the Atlantic coastline are designated as Zone 7, the warmest USDA Plant Hardiness Zone in New Jersey. The easternmost corner of Gloucester County, as well as neighboring portions of Camden and Atlantic Counties, are considered to be in Zone 6, a slightly cooler climate.

South Harrison's agricultural growing season is approximately six months, or 180 days, from mid-April to mid-October. This is the period between the last spring frost and first autumn frost. However, harvesting of grain crops typically continues throughout November, and winter crops such as broccoli, cauliflower, and cabbage are grown until the first hard freeze, usually in early January. The frost-free growing season in South Harrison is about 60 days longer than in northern New Jersey, where frosts generally end in May and begin in October.

Air Quality

Air quality is one of the most difficult environmental indicators to measure because its sources are diffuse and regional in nature. Air pollutants caused by industry, cars and buses, fires, and dust, can travel extremely far from their point sources. For example, the burning of coal in Ohio, Michigan, and Western Pennsylvania to generate electricity sends pollutants such as sulfur, nitrogen, and particulate matter all the way to the East Coast. Locally-produced sources of air pollution are caused daily by traffic and industrial complexes in the Delaware Valley.

In 1970, the Environmental Protection Agency (EPA) was formed to enforce the Clean Air Act (CAA). The CAA identified six *criteria* pollutants – ozone, particulate matter, sulfur dioxide,

nitrogen oxides, carbon monoxide, and lead – that are destructive to human health, and the built and natural environment. The EPA sets National Ambient Air Quality Standards (NAAQS) for these pollutants based on human health effects, as well as environmental and property damage.

In New Jersey, The NJDEP Bureau of Air Monitoring maintains a network of 43 stations across the state that continually monitors some or all of the following seven parameters: carbon monoxide, nitrogen oxides, ozone, sulfur dioxide, smoke shade, particulate matter, and meteorological data. The monitoring station closest to South Harrison Township is located in Clarksboro, Gloucester County, and measures ozone and sulfur dioxide concentrations. It is an urban scale station, which means that the location is ideal for monitoring pollutants over an area of 10-100 kilometers

Under the CAA, the EPA limits the amount of other air pollutants and toxins that are emitted by point sources, such as chemical plants, industrial factories, power plants, and steel mills. The NJDEP Air Quality Permitting Program issues permits for stationary sources of air pollution, such as power plants, oil refineries, dry cleaners, food processing centers, and manufacturing plants, and regulates and monitors their emissions. There is only one active air quality permit (as of December 2007) in South Harrison Township—the Gloucester County Solid Waste Complex (PI#55923).

CRITERIA POLLUTANTS

Ground level ozone is formed when volatile organic compounds (VOC) and **nitrogen oxides** react with sunlight and heat. It is produced more in the summer months, and is the primary constituent of smog. Even in low levels, ground level ozone can be dangerous to sensitive populations such as people with asthma or emphysema, and the elderly. It can also affect plant growth and is responsible for hundreds of millions of dollars in lost crop production.

Particulate matter (PM), or particle pollution, is made up of dust, ash, smoke, and other small particles formed from the burning or crushing of materials such as wood, rocks, or oil. When ingested, particulate matter can lodge deep in the lungs and can contribute to serious respiratory illnesses such as asthma or lung disease. Particulate matter also creates haze, reduces visibility, and covers buildings in dirty soot.

Carbon monoxide (CO₂) is a colorless, odorless gas that is formed when carbon fuel is not burned completely. It is a component of motor vehicle exhaust; therefore higher levels of CO₂ generally occur in areas with heavy traffic congestion. The highest levels of CO₂ typically occur during the colder months when air pollution becomes trapped near the ground beneath a layer of rising warm air.

Nitrogen oxides are a group of highly reactive gases which contain nitrogen and oxygen in varying amounts. Motor vehicles, electric utilities, and homes and businesses that burn fuels emit nitrogen oxides; they can also be found naturally. Nitrogen oxides are primary components in ground-level ozone (smog), acid precipitation, and other toxic chemicals. Acid precipitation can cause lung ailments in humans, property damage, harm to aquatic life, and other environmental and human health problems.

Sulfur dioxide (SO₂) is released into the atmosphere when fuel containing sulfur, such as coal and oil, is burned, and when gasoline is refined from oil. SO₂ dissolves in water vapor to form acid precipitation.

Lead is a pollutant that was historically released by cars and trucks burning leaded fuel, but metals processing plants and trash incinerators are the major source of emissions today. Lead tends to be a localized air pollutant, found in urban or high traffic areas, and is deposited in soil and water, harming fish and wildlife.

Source: DVRPC, 2008

Air Quality Index

EPA created the Air Quality Index (AQI) to indicate a metropolitan region's air quality by measuring levels of five of the six criteria pollutants (excluding lead). The AQI is focused on the potential human health hazards experienced by breathing unhealthy air. Scores for the AQI range from 0 to 500 and are divided into six color-coded categories:

Air Quality Index (AQI) Values	Levels of Health Concern	Colors
When the AQI is in this range:	air quality conditions are:	as symbolized by this color:
0 to 50	Good	Green
51 to 100	Moderate	Yellow
101 to 150	Unhealthy for Sensitive Groups	Orange
151 to 200	Unhealthy	Red
201 to 300	Very Unhealthy	Purple
301 to 500	Hazardous	Maroon

Source: AIRNow

The daily score is based on whatever the highest individual pollutant score is. The index is used to measure overall air quality by counting the number of days per year when the AQI of each metropolitan region exceeds 100, a score equivalent to the NAAQS. Across all metropolitan regions (with populations over 500,000), the number of days per year with an AQI of over 100 has steadily decreased between 1988 and 2001. In 2005, the closest metropolitan region to South Harrison Township, Philadelphia, had 28 days when the AQI exceeded 100.

New Jersey is subdivided into nine regions that each report the AQI. Gloucester County is in Region 8: Southern Delaware Valley. In 2005, this area reported 219 good (green) and 130 moderate (yellow) days, 16 days which were unhealthy for sensitive groups (orange), and 0 unhealthy (red) days.

SURFACE WATER RESOURCES

South Harrison Township lies completely within the Delaware River Basin. The southern half of the land surface drains by way of Oldmans Creek. It also forms the township's border with Salem County and eventually flows directly into the Delaware River. The northern portion of the township drains to the south branch of the Raccoon Creek or to Basgalore Creek – a tributary to the Raccoon Creek main channel.

Watersheds

A watershed is all the land that drains to a particular waterway such as a river, stream, lake, or wetland. The boundaries of a watershed are defined by the high points in the terrain, such as hills and ridges. Large watersheds are made up of a succession of smaller ones, and smaller ones are made up of the smallest area – the catchment area of a local site. For example, the Delaware River watershed is made up of many smaller watersheds, such as the Raccoon Creek watershed. The Raccoon Creek watershed, in turn, is formed of several subwatersheds, consisting of the land that drains to a major tributary or branch of the creek, such as the Raccoon South Branch subwatershed. These subwatersheds can be further subdivided into smaller ones, each surrounding smaller tributaries that flow to the larger channel, and so on down to the catchment level. Watersheds are natural ecological units, where soil, water, air, plants, and animals interact in a complex relationship. South Harrison Township is within two HUC 11 watersheds – the Raccoon Creek and the Oldmans Creek watersheds. See Map 7: Watersheds and Map 8: Surface Water, Wetlands, and Vernal Pools. The percentage of South Harrison Township land that is within each of these watersheds is listed in the following table.

Table 6: Watersheds in South Harrison Township

Watershed	USGS Watershed Code (HUC 11 Number)	Stream Classification	Acreage within South Harrison	% of South Harrison land	Subwatersheds (HUC 14 Numbers) within SouthHarrison
Raccoon Creek	02040202 150	FW2-NT	4,858	47.61%	02040202150050 02040202150040 02040202150030
Oldmans Creek	02040202 160	FW2-NT/SE1 FW2-NT (C1)*	5,344	52.39%	02040202160030 02040202160020 02040202160010

Source: NJDEP

^{*}Portion within Harrisonville Lake Wildlife Management Area only

¹ "HUC" stands for Hydrological Unit Code, which is a numerical identification number given to every drainage system in the United States by the U.S. Geological Survey. HUC-11 codes are the 11-digit numbers applied to a part of a drainage area that is approximately 40 square miles in size. In the case of the Raccoon and Oldmans watersheds, the entire watershed is the HUC-11 area. HUC-11 areas are further subdivided into HUC-14 subwatersheds, which are about 7 square miles in size and which have an identification number of 14 digits.

Raccoon Creek Watershed

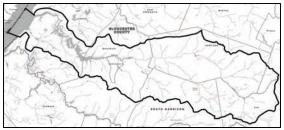


Figure 3: Raccoon Creek Watershed

The Raccoon Creek watershed contains approximately 40 square miles, of which 7 square miles is in South Harrison Township. The main channel, or the North Branch, of the creek is 19 miles in total length and flows from Glassboro and Elk townships across Harrison, and through Woolwich and Logan townships to the Delaware River. While there are several tributaries to the creek, the main one is the South Branch Raccoon

Creek, which starts close to the western edge of the border between Elk and South Harrison townships. It flows northwestward across South Harrison and into Harrison Township where it joins the main channel just east of Tomlin Station Road. Less than a mile beyond the juncture of the North and South branches, Raccoon Creek leaves Harrison Township and travels across the centers of Woolwich and Logan where it widens into extensive tidal wetland areas.

Raccoon Creek is navigable from the Delaware River up to Kings Highway in Woolwich. It is also tidal up to a point three-quarters-of-a-mile east of the New Jersey Turnpike in Woolwich. During the 18th and 19th centuries the creek was a transportation corridor for small boats between Mullica Hill and the larger downstream community of Swedesboro, which had wharves and piers from which bigger vessels carried cargo to Philadelphia and other ports.

The largest tributary to the main (north) branch Raccoon Creek within South Harrison is Basgalore Creek. Basgalore Creek begins in South Harrison and travels northwest, forming Lake Basgalore in Woolwich Township before meeting the main channel of the Raccoon Creek near the New Jersey Turnpike. There are also many small, unnamed tributaries to the Raccoon Creek within South Harrison Township.

The South Branch Raccoon Creek is shorter than the main (north) branch. It begins in Elk and the north east portion of South Harrison townships. One contributor to this Creek in South Harrison is the Poplar Branch which begins in Elk Township and travels west.



Source: DVRPC Raccoon Creek from Tomlin Station Road

Oldmans Creek Watershed

The Oldmans Creek watershed drains approximately 44 square miles and is 20 miles long. Eight square miles of the watershed is in South Harrison Township. The creek forms the boundary between Gloucester and Salem Counties in this area, and flows through seven municipalities to empty into the Delaware River on the north side of Oldmans Township, Salem County. The Creek is tidal up to a point in Woolwich Township (at its confluence with Porches Creek).



Figure 4: Oldmans Creek Watershed

Pedricktown Marsh, a large tidal marsh located between Logan Township in Gloucester County and Oldmans Township in Salem County, is one of the premier bird areas in the state of New Jersey, an important stopover site for migratory waterfowl, and an ecotourist attraction for many bird watchers from throughout the region. The water quality of Oldmans Creek was very high until about ten years ago when it began to deteriorate as development in the watershed increased. This is a major concern

because of the potential effects on the tidal marsh and on the very important habitat it provides.

Oldmans Creek has one main channel with several tributaries but no significant branching. Lincoln Stream and Marl Run are the two named tributaries to Oldmans Creek in South Harrison Township, and there are three unnamed tributaries that traverse the township. In addition, Harrisonville and Algonkin Lakes are also located in this watershed.

Streams

There are a total of 32 stream miles flowing across South Harrison Township, over 29 miles of which are first or second order (headwater) streams. That is, they are the initial sections of stream channels with no contributing tributaries (first order streams), or they are stream channels formed from only one branching section of tributaries above them (second order streams). The headwaters are where a stream is "born," and actually begins to flow.

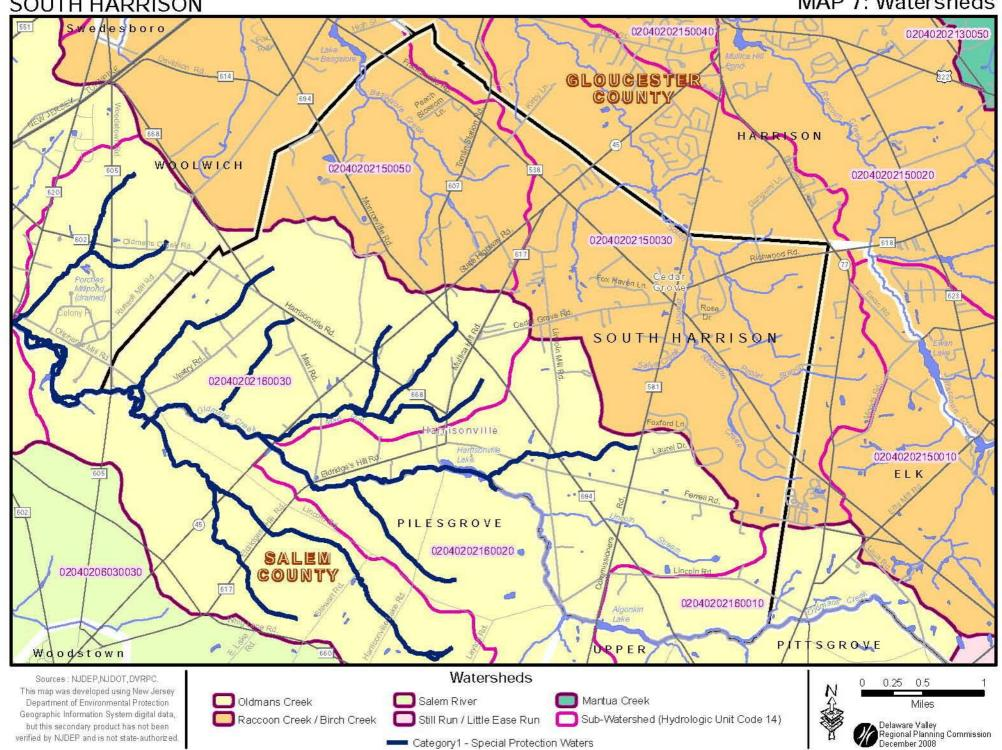
Table 7: South Harrison Township Streams

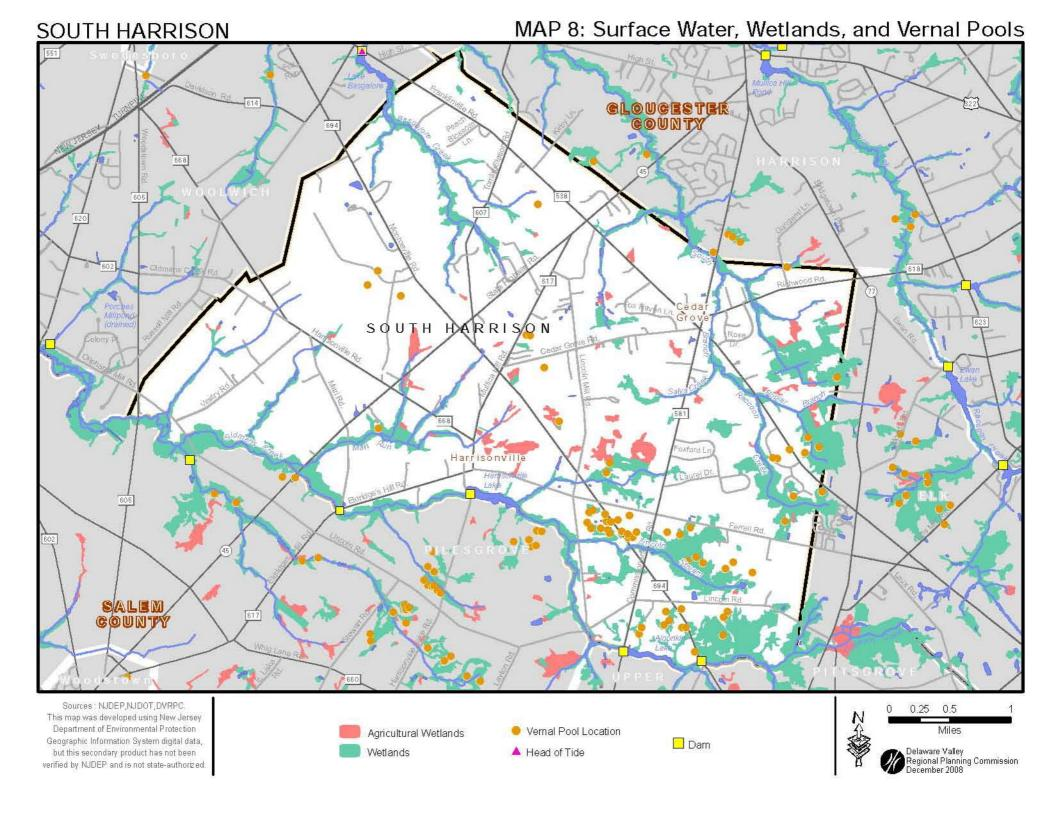
Stream Order	Miles
First Order streams (smallest)	18.7
Second Order streams	10.6
Third Order streams	2.2
Total	31.5

Source: NJDEP, Bureau of Geographic Information Systems

Headwaters are of particular importance because they tend to contain a diversity of aquatic species and their condition affects downstream water quality. Because of their small size, they are highly susceptible to impairment by human activities on the land. First and second order streams are narrow and often shallow, and are characterized by relatively small base flows. This makes them subject to greater temperature fluctuations, especially when forested buffers on their banks are removed. They are also easily over-silted by sediment-laden runoff and their water quality can be rapidly degraded. In addition, first order streams are greatly affected by changes in the local water table because they are fed by groundwater sources. Headwaters are important sites for the aquatic life that is at the base of the food chain, and often serve as spawning or nursery areas for fish. See Map 8: Surface Water, Wetlands, and Vernal Pools.

MAP 7: Watersheds **SOUTH HARRISON**





Lakes and Ponds

Naturally occurring lakes and ponds do not exist in southern New Jersey. Artificial lakes and ponds are man-made impoundments of water that are one acre or larger, formed by damming. They are often used for irrigation and flood control. Artificial ponds and lakes may also be the result of an active extractive operation.

In South Harrison, lakes occupy a total of approximately 42 acres (less than one percent of all land area). There are numerous small ponds and water impoundments and two named lakes in the Township: Harrisonville Lake and Algonkin Lake. These lakes are the two largest lakes in South Harrison Township at eleven acres (Harrisonville Lake) and nearly seven acres (Algonkin Lake), respectively. Both lakes are located along Oldmans Creek and create a natural border between Gloucester and Salem Counties. See Map 8: Surface Water, Wetlands, and Vernal Ponds.



Source: DVRPC

Harrisonville Lake is an attraction for residents of South Harrison Township and neighboring communities.

As is traditional for artificial lakes, Harrisonville and Algonkin Lakes were created by damming Oldmans Creek. Harrisonville Lake initially provided hydropower to operate both a nearby grist mill and a lumber mill while Algonkin Lake was the primary power source for another local grist mill. Both lakes also served as an ice source for refrigeration for agricultural products. Today these lakes are not utilized to drive the local economy, but they are important recreational assets to residents of South Harrison and adjoining municipalities.

The State of New Jersey is in the process of repairing the dam that creates Harrisonville Lake, due to a void under the dam structure of over 20 feet, which was found during a recent routine inspection. The extent of the project includes improvements to the dam, bridge, parking lot area, embankments on both sides of the roadway, and road reconstruction on both sides of the dam. The project will begin in Spring 2008, and should be completed within three months. The Division of Fish and Wildlife began preparations for this dam reconstruction work recently by lowering the water level of Harrisonville Lake and removing its fish. Upon completion of repairs to the dam, the lake will be refilled and stocked with a variety of fish species.

Wetlands

Wetlands support unique communities that serve as natural water filters and as incubators for many beneficial species. The term "wetland" is applied to areas where water meets the soil surface and supports a particular biological community. The source of water for a wetland can be an estuary, river, stream, lake edge, or groundwater that rises close to the land surface. Under

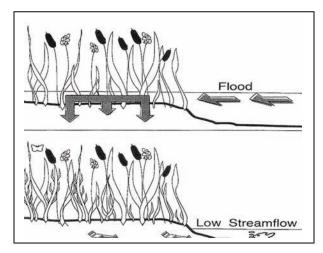
normal circumstances, wetlands are those areas that support a prevalence of defined wetland plants on a wetland soil. The U.S. Fish & Wildlife Service designates all large vascular plants as wetland (hydric), non-wetland (non-hydric), or in-between (facultative). Wetland soils, also known as hydric soils, are areas where the land is saturated for at least seven consecutive days during the growing season.

New Jersey protects freshwater (interior) wetlands under the New Jersey Freshwater Wetlands Protection Act Rules: N.J.A.C. A 7:7A. The law also protects transition areas or "buffers" around freshwater wetlands. The New Jersey freshwater wetlands maps provide guidance on where wetlands are found in New Jersey, but they are not the final word. Only an official determination from DEP, called a "letter of interpretation," can determine for sure if there are freshwater wetlands on a property. An LOI verifies the presence, absence, and boundaries of freshwater wetlands and transition areas on a site. Activities permitted to occur within wetlands are very limited and permits are required for most of them. Additional information on wetlands rules and permits is available through NJDEP and on its web site under "landuse." For a good general introduction to this topic, the Association of New Jersey Environmental Commission's (ANJEC) publication *Freshwater Wetlands Protection in New Jersey*, listed in the **Sources of Information** section, is recommended.

All of South Harrison's wetlands are freshwater. Natural wetlands of all types total 1,388 acres within the township (13.6 percent of total land area), of which 1,133 acres are forested wetlands, and 76 acres are low-growing emergent, scrub/shrub or herbaceous wetlands.

See Map 8: Surface Water, Wetlands, and Vernal Ponds.

South Harrison also includes 177 acres of wetland areas that have been altered by human activities and no longer support typical wetland vegetation, or are not vegetated at all. These modified wetland areas do, however, show obvious signs of soil saturation and exist in areas shown to have hydric soils on US Soil Conservation Service soil surveys. Modified wetlands fall into categories defined by the *Anderson Land Use Classification* system, as follows: there are 146 acres of former agricultural wetlands; 18 acres of disturbed wetlands; and 14 acres of former agricultural wetlands that are now becoming shrubby but are not built-up.



Source: The Streams of Washington Township, with permission.

Figure 5: Wetlands: Wetlands vegetation traps and holds flood waters, allowing it to percolate into the ground.

Agricultural Wetlands

Agricultural wetlands occupy 146 acres (just over one percent of total land area) of South Harrison Township. These "quasi-wetlands" are found scattered as small sites primarily in the northeast portion of the Township and also north of Harrisonville. Agricultural wetlands are low-lying areas that once were wet but which have been converted to agricultural use through drainage. These areas still exhibit evidence of soil saturation in aerial infrared photo surveys, but they do not support natural wetland vegetation. See **Map 8: Surface Water, Wetlands, and Vernal Ponds**.

Draining fields for agriculture used to be done using perforated tile pipes that were buried below plow depth and linked together into a network designed to drain excess surface and shallow subsurface water. Called "tile drainage," these systems lowered the water table and introduced more oxygen into the root zone, which resulted in better crop yields. In addition to draining wetlands and areas of hydric soils, field tiles were also commonly used to drain upland areas including ridges and hilltops. While tile drains have allowed more land to become farmable, they also tend to convey nitrogen from the fields into local streams more efficiently than is desired, which can have negative effects on stream health.







Historical photos (left to right) from Concrete Tile for Land Drainage (Portland Cement Association, 1920); "Voice of the Farm" (Firestone, 1938); and Drain the Wet Land (International Harvester, 1921).

Drainage systems can be quite long-lived and require only the periodic maintenance of drainage ditches and outlets. Because little mapping exists identifying the location of tile lines, municipal, county and state boards rarely address their existence as part of development approval processes. Yet, tile systems can pose health concerns when land is developed into residential (or commercial) uses, especially where septic systems are constructed. If a septic system leach field is installed near an unknown existing tile, discharge may seep into the tile line and directly into the local waterway. Lawn chemicals carried through field drains are also a threat to water quality, and wildlife and habitat.

As long as agricultural wetland areas remain in agricultural use, they are exempt from New Jersey's Freshwater Wetlands Rules *N.J.A.C.* 7:7A. However, if an agricultural area is removed from agricultural production for more than five years, any wetlands located within that area lose their exempt status. Also, according to *N.J.A.C.* 7:7A-2.8(b)2, "the exemptions apply only as long as the area is used for the exempted activity." Therefore, if the area is used for anything other than farming, the exemption no longer applies.

In addition, if hydric soils are present, certain activities on drained farmland may be regulated by the state of New Jersey. While the Freshwater Wetlands Protection Rules set forth several specific farming, ranching, and silviculture exemptions, those exemptions are subject to another limitation:

If an area with hydric soils has been drained for farming purposes through the use of drainage structures such as tiles or ditches, the Department shall presume that the area has wetlands hydrology for the purpose of identifying a freshwater wetland under N.J.A.C. 7:7A-2.3. To rebut this presumption of wetlands hydrology, all drainage structures shall be removed or completely disabled and the area shall be left undisturbed for at least one normal rainfall year, after which the presence or absence of wetlands hydrology shall be determined through use of technical criteria, field indicators, and other information, in accordance with the 1989 Federal manual. [7:7A-2.8(b)5]

The Natural Resources Conservation Service sponsors the Wetlands Reserve Program (www.nrcs.usda.gov/programs/wrp), a voluntary program that offers landowners an opportunity to receive payments for restoring and protecting wetlands on their property, including agricultural wetlands. Restoring agricultural wetlands requires removing them from agricultural use and restoring them to their natural state. This program provides technical and financial assistance to eligible landowners who can enroll eligible lands through permanent easements, 30-year easements, or restoration cost-share agreements.

Vernal Pools

Vernal pools are bodies of water that appear following snowmelt and during spring rains, but that disappear or are dry during the rest of the year. They are highly important sites for certain rare species of frogs and salamanders, called obligate breeders. Obligate breeders will only breed in vernal pools, because the pool's impermanence prevents residence by predators who would consume the eggs and young. Vernal pools also provide habitat for amphibians and reptiles that may breed in them but not exclusively (facultative breeders), or may use the pools at some point in their life cycles.

Vernal pools are so intermittent that their existence as wetlands has frequently not been recognized. Consequently, many of them have disappeared from the landscape, or have been substantially damaged. This, in turn, is a principal cause of the decline of their obligate amphibian species.

The New Jersey Division of Fish and Wildlife has been conducting a Vernal Pool Survey project since 2001, to identify, map, and certify vernal ponds throughout the state. Once a vernal pond is certified, regulations require that a 75-foot buffer be maintained around the pond. NJDEP's Division of Land Use Regulation oversees this designation and restricts development around vernal ponds by denying construction permits. Local municipalities can provide additional protection by instituting restrictive zoning or negotiating conservation easements on the land surrounding the pond.

MAP 9: Flood Hazard Areas (1996) **SOUTH HARRISON** GLOUCESTER SOUTH HARRISON exford Li Harrisonville FILESGROVE SALEM Lincoln Rd. COUNTY 617 Algonkir Lake

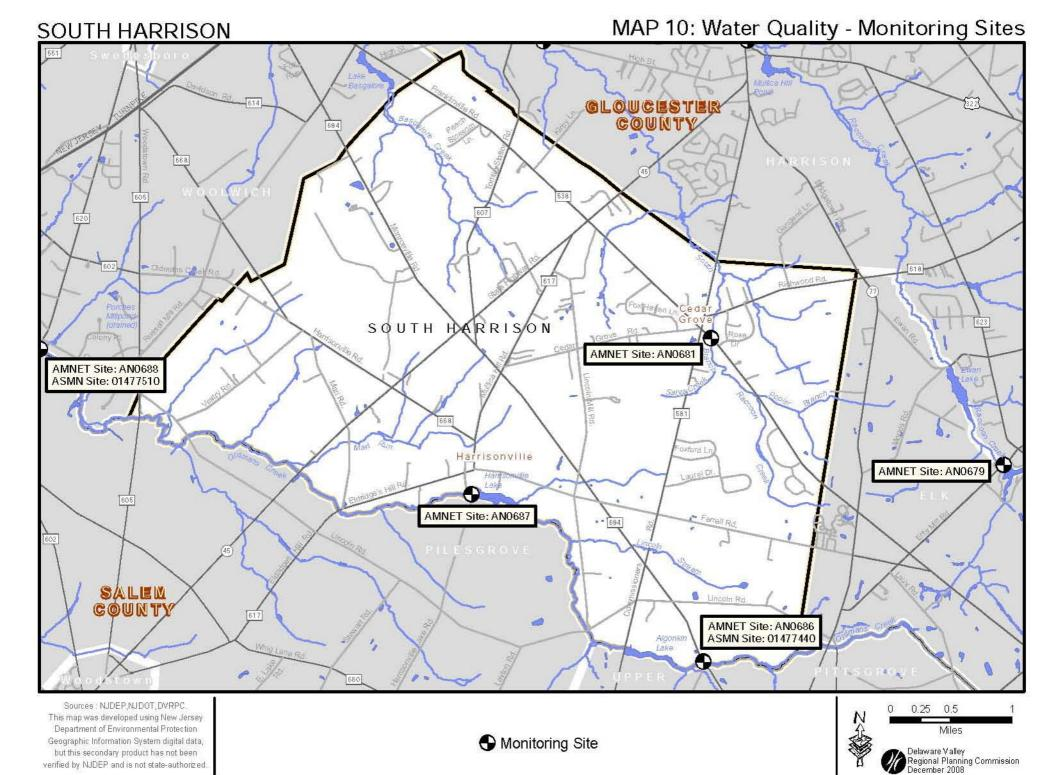
Sources: NJDEP,FEMA,NJDOT,DVRPC.
This map was developed using New Jersey
Department of Environmental Protection
Geographic Information System digital data,
but this secondary product has not been
verified by NJDEP and is not state-authorized.

Flood Zone

100-Year Floodplain

500-Year Floodplain



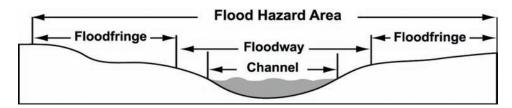


The state has identified 57 possible vernal pools within South Harrison Township. These pools are concentrated mainly in the southeast portion of the township. Surveys of each pool are planned in order to determine what species are present and, indeed, if the pool is still in existence as a natural habitat. A certified vernal pool is defined as one that occurs in a confined basin without a permanently flowing outlet, has habitat documented for one obligate or two facultative herptile species, maintains ponded water for at least two continuous months between March and September, and is free of fish populations throughout the year. Of the 57 listed pools, two have been visited and confirmed as vernal, although they have not been surveyed to determine if they qualify for certification. See Map 8: Surface Water, Wetlands, and Vernal Pools and Appendix A: Possible Vernal Pools in South Harrison Township, Gloucester County where pools are listed, along with their Geographic Positioning System coordinates.

Floodplains

Areas naturally subject to flooding are called floodplains, or flood hazard areas. Floodplains encompass a floodway, which is the portion of a floodplain subject to high velocities of moving water, and the adjacent flood fringe, which helps to hold and carry excess water during overflow of the normal stream channel. The 100-year floodplain is defined as the land area that will be inundated by the overflow of water resulting from a 100-year flood (a flood that has a one percent chance of occurring in any given year).

Although the terms "flood hazard area" and "100-year floodplain" denote similar concepts, NJDEP defines them in slightly different ways. New Jersey's regulations define the flood hazard area as the area inundated by a flood resulting from the 100-year discharge increased by 25 percent. This type of flood is called the "flood hazard area design flood" and it is the flood regulated by NJDEP.



Source: The Streams of Washington Township, with permission

Figure 6: Parts of a Flood Hazard Area

Floodplains require protection in order to prevent loss to residents, especially within the boundaries of the floodway. Equally important is the preservation of the environmentally sensitive aquatic communities that exist in floodplains. These communities are often the first link in the food chain of the aquatic ecosystem. In addition, floodplains serve the function of removing and mitigating various pollutants, through the uptake by their vegetation of excess chemical loads in the water and by the filtering of sediments generally. All efforts to keep development out of floodplains will help to preserve the flood-carrying capacity of streams and their water quality.

In New Jersey and throughout the country, building in areas subject to flooding is regulated to protect lives, property, and the environment. New Jersey regulates construction in the flood hazard area under the Flood Hazard Area Control Act, N.J.S.A. 58:16A-50 et seq., and its implementing rules at N.J.A.C. 7:13. Activities that are proposed to occur in a flood hazard area will require issuance of a stream encroachment permit or a letter of non-applicability from the NJDEP. Additional information on floodplain activities is available from NJDEP and from its web site under "Landuse."

New Jersey's flood hazard area maps are not available in digital form. Consequently, it is only possible to approximate the spatial extent of the flood hazard area in South Harrison by using the Federal Emergency Management Agency's (FEMA's) 100–year floodplain maps. FEMA's maps show that approximately 485 acres or 5% of South Harrison Township's land is within 100 year flood hazard areas, with an additional 16 acres in the 500 year floodplain. Nearly all of South Harrison's floodplain areas are located along the main branch of Oldmans Creek, Raccoon Creek South Branch, and Basgalore Creek. Smaller streams may periodically flood, but the Federal Emergency Management Agency and NJDEP have not delineated these floodplains because the risk to property and human health is usually minor. See Map 9: Flood Hazard Areas.

Table 8: Flood Hazard Area Acreage

Category	Acres
100-year floodplain	485
500-year floodplain	16

Source: Federal Emergency Management Agency (FEMA)

SURFACE WATER QUALITY

Water quality standards are established by federal and state governments to ensure that water is suitable for its intended use. The Federal Clean Water Act (P.L. 95-217) requires that wherever possible water-quality standards provide water suitable for fish, shellfish, and wildlife to thrive and reproduce, and for people to swim and boat.

All waterbodies in New Jersey are classified by NJDEP as either freshwater (FW), pinelands water (PL), saline estuarine water (SE) or saline coastal water (SC). Freshwater is further broken down into freshwater that originates and is wholly within federal or state parks, forests, or fish and wildlife lands (FW1) and all other freshwater (FW2). The water quality for each of these groups must be able to support designated uses that are assigned to each waterbody classification (see *Surface Water Quality Standards N.J.A.C. 7:9B-1.12*). In addition to being classified as FW1 and FW2, fresh waterbodies are classified as trout-producing (TP), trout maintaining (TM), or nontrout waters (NT). Each of these classifications may also be subject to different water quality standards.

Table 9: Water Quality Classifications of Streams in South Harrison

Streams	Classification
Oldmans Creek	FW 2 – NT/SE1
Oldmans Creek and its tributaries from Porches Run (Woolwich Township) to Harrisonville Lake WMA	FW 2 – NT(C1)
Raccoon Creek (South Branch)	FW 2 – NT/SE2

Source: NJDEP, Surface Water Quality Standards, N.J.A.C. 7:9b;

The South Branch of Raccoon Creek is one of two major streams in South Harrison Township. This waterbody is classified as FW2–NT/SE2, which means that it is both a freshwater stream and an estuarine stream (below head-of-tide in Woolwich Township). Additionally, it is not trout producing or trout maintaining. The bulk of Oldmans Creek, the other major waterbody in South Harrison, is also classified as FW 2 – NT/SE1. The portion of the creek extending from the Porches Run tributary in neighboring Woolwich Township (head of tide) to just beyond Harrisonville Lake, is classified as FW 2 – NT(C1), which means that it is a Category One stream. All tributaries to Oldmans Creek in this area are also classified as FW 2 – NT(C1). Another term for Category One streams is "Special Protection Waters."

Category One waters are considered to be pristine waters or waters of higher ecological significance, and fall under the second highest tier of antidegradation protection. They are protected from measurable changes in water quality due to their unique characteristics. Beginning in 2002, NJDEP upgraded the antidegradation designation of several waterbodies to Category One, including Harrisonville Lake and small portions of Oldmans Creek above the lake and below it, all of which are within the Harrisonville Lake Wildlife Management Area (WMA). In May 2007, NJDEP proposed the establishment of new definitions to identify waterbodies that qualify for an upgrade to Category One status, based upon a finding of exceptional ecological significance. The section of the stream from Harrisonville Lake downstream to head-of-tide (in Woolwich Township) plus all the tributaries to this segment were proposed for C-1 status. That

status was approved as of June 2008. This segment of the creek serves as habitat for federally threatened and state endangered bog turtle populations as well as for the state threatened triangle floater mussel.

Tributary streams that are not explicitly classified by the NJDEP take the classification of the river into which they flow. For example, the Basgalore Creek is classed as FW2-NT because it flows into the Raccoon Creek main channel, which is an FW2-NT waterway. According to NJDEP rules, FW2-NT waters must provide for (1) the maintenance, migration, and propagation of the natural and established biota; (2) primary and secondary contact recreation (i.e., swimming and fishing/boating); (3) industrial and agricultural water supply; (4) public potable water supply after conventional filtration and disinfection; and (5) any other reasonable uses.

The determination of whether or not water quality is sufficient to meet a waterbody's designated use(s) is based on measurement of numerous surface water quality parameters. Some examples of surface water quality parameters include fecal coliform, dissolved oxygen, pH, phosphorous, and toxic substances. NJDEP also evaluates water quality by examining the health of aquatic life in a stream.

New Jersey's Integrated Water Quality Monitoring and Assessment Report

The Federal Clean Water Act (Act) mandates that states submit biennial reports to the U.S. Environmental Protection Agency (USEPA) describing the quality of their waters. States must submit two reports: the *Water Quality Inventory Report* or "305(b) Report," documenting the status of principal waters in terms of overall water quality and support of designated uses, and a list of waterbodies that are not attaining water quality standards – the "303(d) List." States must also prioritize 303(d)-listed waterbodies for Total Maximum Daily Load (TMDL) analyses and identify those high priority waterbodies for which they anticipate establishing TMDLs in the next two years. A TMDL is an analysis of the target "load" of a pollutant that a water body can assimilate. It thus defines the water quality goals for the waterway. See page 47 for a more comprehensive discussion of TMDLs.

In 2002, 2004, 2006, and again in 2008, NJDEP integrated the 303(d) List and the 305(b) Report into a single report according to USEPA's guidance. The draft 2008 *Integrated Water Quality Monitoring and Assessment Report*, released in mid 2008, places the state's waters on one of five "sublists." (See http://www.state.nj.us/dep/wms/bwqsa/draft_2008_integrated_report.pdf.) Sublists 1 and 2 contain waters that are attaining standards. Sublist 3 contains waters for which there is insufficient data to determine their status. Sublist 4 contains waters that do not attain water quality standards, but that meet one of the following three conditions: (1) a TMDL has been completed for the pollutant causing non-attainment; (2) other enforceable pollution control requirements are reasonably expected to result in conformance with the applicable water quality standards; or (3) non-attainment is caused by something other than a pollutant. Sublist 5 contains waters that do not attain their designated use and for which a TMDL is required. Sublist 5 is equivalent to the 303(d) List.

In the 2002 and 2004 Integrated Reports, NJDEP placed each of the state's water quality monitoring stations on a sublist. Stations that tested for more than one water quality parameter, i.e., pH, phosphorous, fecal coliform, dissolved oxygen, temperature, etc., could be placed on different sublists for different parameters. For example, a station could be on Sublist 5 (non-attaining) for phosphorous and Sublist 1 (attaining) for temperature. Individual stream segments (also referred to as waterbodies) were then associated with water quality sampling stations using a methodology established by NJDEP. However, the ability of a waterbody to meet its designated uses was not explicitly stated in the 2002 and 2004 Integrated Reports.

Beginning in 2006, NJDEP revised its methodology so as to report on a subwatershed basis the attainment of water quality standards required for achieving designated uses. Rather than placing water quality monitoring stations and their associated stream segments on a sublist for an individual parameter, NJDEP identified the designated uses applicable to each HUC-14 watershed (assessment unit) and assessed the status of attainment for each applicable designated use. Designated uses include:

- Aquatic life (general)
- Aquatic life (trout)
- Primary contact recreation
- Secondary contact recreation
- Drinking water supply
- Industrial water supply
- Agricultural water supply
- Shellfish harvesting
- Fish consumption

The assessment unit (the subwatershed) was then placed on the appropriate sublist for each use. (Note: not all designated uses are applicable for all HUC-14 watersheds).

NJDEP based the assessment of entire HUC-14 watersheds on the results of one or more monitoring site(s) within the watershed. The results from monitoring site(s) located within the HUC-14 subwatershed were extrapolated to represent all the waters within the entire HUC boundary. In practice, the HUC-14 approach provides a more conservative assessment since any impairment of any waterbody (stream, river, etc.) in a given HUC-14 watershed will result in that entire subwatershed being listed as impaired for that use/parameter. In addition, where a HUC-14 subwatershed contains waters of different classification, the more stringent classification was used to assess impairment; and that impairment was then applied to the entire watershed. Because of the extent of extrapolation required for this approach, NJDEP will perform more detailed testing to determine the actual cause, source, and extent of impairment in the HUC-14 watershed before developing a TMDL or taking other regulatory action to address the impairment.

See Table 10: New Jersey Integrated Water Quality Monitoring and Assessment Report, 2008, for the status of each of South Harrison's HUC-14 subwatersheds.

Table 10: New Jersey Integrated Water Quality Monitoring and Assessment Report, 2008

Assessment Unit D (HUC-14 subwatersheds)	Assessment Unit Name	Aquatic Life General	Recreation	Drinking Water Supply	Agricultural Water Supply	Industrial Water Supply	Fish Consumption
		Sublist	Sublist	Sublist	Sublist	Sublist	Sublist
02040202150030-01	Raccoon Creek SB	5	4A	3	3	3	3
	Raccoon Creek	Sublist	Sublist	Sublist	Sublist	Sublist	Sublist
02040202150040-01	(Russell Mill Rd to Rt 45)	5	4A	5	2	2	5
	Raccoon Creek	Sublist	Sublist	Sublist	Sublist	Sublist	Sublist
02040202150050-01	(Swedesboro Rd-Russell Mill Rd)	5	3	3	3	3	3
	Oldmans Creek	Sublist	Sublist	Sublist	Sublist	Sublist	Sublist
02040202160010-01	(above Commissioners Rd)	2	4A	2	2	2	3
	Oldmans Creek	Sublist	Sublist	Sublist	Sublist	Sublist	Sublist
02040202160020-01	(Rt 45 to Commissioners Rd)	4A	4A	2	2	2	5
	Oldmans Creek	Sublist	Sublist	Sublist	Sublist	Sublist	Sublist
02040202160030-01	(Kings Hwy to Rt 45)	4A	4A	2	2	2	3

Source: NJDEP, 2008

Note: The designated uses, "Aquatic Life (trout)" and "Shellfish Harvesting," are not applicable for any of the HUC-14 subwatersheds/assessment units in South Harrison Township, and are therefore not included in the above table.

Key to Integrated Report Sublists

Sublist	Placement Conditions
Sublist 1	The designated use is assessed and attained AND all other designated uses in the assessment unit area assessed and attained. (Fish consumption use is not factored into this determination based on EPA guidance)
Sublist 2	The designated use is assessed and attained BUT one or more designated uses in the assessment unit are not attained and/or there is insufficient data to make a determination.
Sublist 3	Insufficient data is available to determine if the designated use is attained.
Sublist 4	The designated use is not attained or is threatened; however, development of a TMDL is not required for one of the following reasons: A. A TMDL has been completed for the pollutant causing non-attainment B. Other enforceable pollution control requirements are reasonably expected to result in the conformance with the applicable water quality standard(s) in the near future and the designated use will be attained through these means C. Non-attainment is caused by something other than a pollutant
Sublist 5	The designated use is not attained or is threatened by a pollutant or pollutants and a TMDL is required.

As shown in **Table 10** above, an assessment unit may be listed on one or more sublists depending on the results of the assessment (i.e., on Sublist 2 for drinking water, Sublist 3 for aquatic life, etc.). If one or more designated uses are assessed as "non-attainment" (Sublist 5) the pollutant(s) causing the non-attainment status is identified on the "303(d) List of Impaired Waters with Priority Ranking." The ranking refers to the priority given a specific assessment unit when determining the schedule for a TMDL. **Table 11: New Jersey's 303(d) List of Impaired Waters with Priority Ranking**, lists the non-attaining assessment units and their pollutants in South Harrison Township.

Table 11: New Jersey's 303(d) List of Impaired Waters with Priority Ranking, 2008

Assessment Unit ID	Assessment Unit Name	Parameter	Ranking
02040202150030-01	Raccoon Creek SB	Pollutant Unknown	Low
02040202150040-01		Arsenic	Medium
		Chlordane	Medium
		DDD /DDE / DDT	Medium
	Raccoon Creek	Mercury	Medium
	(Russell Mill Rd to Rt 45)	PCBs	Low
		Phosphorous	Medium
		Silver	Medium
		Turbidity	Low

Source: NJDEP, 2008

Water Quality Monitoring Networks

The determination of whether or not water quality is sufficient to meet an assessment unit's designated use(s) is based on testing results from various water quality monitoring networks. Across the state, NJDEP primarily relies on two water quality monitoring networks: the *Ambient Stream Monitoring Network (ASMN)* and the *Ambient Biomonitoring Network (AMNET)*. NJDEP runs the ASMN network in cooperation with the U.S. Geological Survey (USGS). This network contains 115 stations that monitor for nutrients (i.e., phosphorous and nitrogen), bacteria, dissolved oxygen, metals, sediments, chemical, and other parameters. AMNET, which is administered solely by NJDEP, evaluates the health of aquatic life as a biological indicator of water quality. This network includes 820 monitoring stations located throughout the state. Each station is sampled once every five years. The first round of sampling for all stations took place between 1992 and 1996, and a second round occurred between 1997 and 2001. A third round of sampling took place between 2002 and 2006.

Ambient Surface Water Monitoring (ASWM) Network

The USGS/NJDEP Ambient Surface Water Monitoring (ASWM) network operates sites at which chemical monitoring is conducted near South Harrison on Oldmans Creek at Porches Mill and Jessups Mill (Salem County). Water quality is also monitored along Raccoon Creek in Mullica Hill and Swedesboro. Sites in Swedesboro also monitor the water quality of Basgalore Creek. These sites are tested for a range of elements, including dissolved oxygen, pH, ammonia, nitrogen, and phosphorous. The station locations are depicted on **Map 10: Water Quality – Nontidal Waters.**

Ambient Biomonitoring Network (AMNET)

There are three AMNET sites that assess aquatic life within South Harrison — two along Oldmans Creek and one on the south branch of Raccoon Creek. Two additional sites are located upstream of the township, one each on Oldmans and Raccoon Creeks.

NJDEP first sampled all three of the AMNET sites in South Harrison in August of 1995. Five years later the three sites were sampled again. Each AMNET site was tested for one water

quality parameter — the diversity of the aquatic communities at that site. Specifically, the benthic (bottom-dwelling) macroinvertebrates (insects, worms, mollusks, and crustaceans that are large enough to be seen by the naked eye) are collected. The numbers and types of species present are directly related to water quality. More sensitive species disappear first, as the pollution level increases, followed by moderately sensitive species. As these species "drop out," the diversity of the community drops as well.



Source: DVRPC
Oldmans Creek in South Harrison Township

In the 1995 (first round) sampling: All three of the sites in South Harrison were ranked as "moderately impaired."

In the 2000 (second round) sampling: All three of the sites in South Harrison were ranked as "moderately impaired." The site at Harrison Lake Road, part of the Harrisonville WMA, was the only site to improve between the two testing periods. The site scored at the level of moderate impairment but moved closer to a non-impairment ranking. Diversity assessed at the two other sites in South Harrison decreased slightly but remained in the "moderately impaired" range.

No further sampling since the 2000 – 2001 round has occurred in the South Harrison Township area.

These three AMNET sites are listed in **Table 12: New Jersey AMNET Sampling Locations for South Harrison Waterways** and are also depicted on **Map 10: Water Quality – Nontidal Waters**.

Knowing the actual condition of streams and steam banks, and planning for their improvement, requires more extensive surveys and more frequent monitoring than the state can provide. The state primarily monitors main channels in nontidal areas and only does biological assessments on a five-year cycle. Stream surveys by local organizations are much needed, along with regular monitoring of water quality on all of a community's waterways.

Table 12: New Jersey AMNET Sampling Locations for South Harrison Waterways

Site ID	Waterbody / Station Name	Municipality	Parameters Tested	1995 NJ Impairment Score	2000 NJ Impairment Score	2006 NJ Impairment Score
AN0679	Raccoon Creek at Ellis Mill Rd	Elk	Benthic Macroinvertebrates	9	6	10
AN0681	Raccoon Creek at Swedesboro Rd	South Harrison	Benthic Macroinvertebrates	21	18	22
AN0686	Oldmans Creek at Swedesboro-Monroeville Rd	South Harrison	Benthic Macroinvertebrates	18	12	28
AN0687	Oldmans Creek at Harrisonville Lake Rd	South Harrison	Benthic Macroinvertebrates	18	21	12
AN0688	Oldmans Creek at Kings Hwy	Woolwich	Benthic Macroinvertebrates	18	12	4

Source: NJDEP, Bureau of Freshwater and Biological Monitoring

Key to Impairment Scores

NJ Impairment Score	Biological Assessment
0-6	Severely Impaired
9-21	Moderately Impaired
24-30	Non-impaired

Total Maximum Daily Loads

For impaired waters (waters on Sublist 5), the state is required by the U.S. Environmental Protection Agency to establish a Total Maximum Daily Load (TMDL). A TMDL quantifies the amount of a pollutant a waterbody can assimilate (its loading capacity) without violating water quality standards. A TMDL's purpose is to initiate a management approach or restoration plan based on identifying the sources of a pollutant and determining the percent reductions of the pollutant that must be achieved by each source. These sources can be point sources, such as sewage treatment plants, or non-point sources, such as runoff from various types of residential, commercial or agricultural lands.

A TMDL goes through four stages; it is "proposed" in a report by NJDEP; "established" when NJDEP finalizes their report; "approved" by EPA Region 2; and "adopted" when NJDEP adopts it as an amendment to a water quality management plan. In general, implementation of a TMDL relies on actions mandated by the Municipal Stormwater Management program, including the ordinances that municipalities are required to adopt under that permit. It also depends on voluntary improvements in land and runoff management of agricultural areas.

A TMDL determines the percentage of reduction needed in order for a stream segment to meet the water quality standard. For fecal coliform impairments, nonpoint and stormwater point sources are the largest contributors because runoff from various lands uses transports fecal coliform from sources such as wild geese populations, farms, and domestic pets during rain events into waterbodies. Nonpoint sources also include inputs from "illicit" sources such as failing sewage conveyance systems, sanitary sewer overflows, and failing or inappropriately located septic systems.

Reductions in fecal coliform are first determined by calculating a "load" that the stream segment can accommodate and still be below the concentration of the standard, given the range of flows at the monitoring station. TMDLs for fecal coliform were approved in September 2003, for 27 stream segments in the Lower Delaware Water Region.

Within HUC 11# 02040202150, Raccoon Creek, and HUC 11# 02040202160, Oldmans Creek, there are three stream segments with the following TMDL requirements for fecal coliform:

- Raccoon Creek near Swedesboro (site 01477120) requires an 88% reduction
- Oldmans Creek at Jessups Mill (site 01477440) requires a 95% reduction
- Oldmans Creek at Porches Mill (site 01477510) requires a 95% reduction

Reductions in phosphorous are first determined by calculating a "load" that the stream segment can accommodate and still be below the concentration of the standard, given the range of flows at the monitoring station. In September 2005, TMDLs for phosphorus were approved for the following stream segments in South Harrison Township within HUC 11# 02040202160, Oldmans Creek:

- Oldmans Creek at Porches Mill (site 01477510) requires a 67.3% reduction
- Harrisonville Lake requires an 85% reduction*
 *Note: Because the lake drains a large watershed, the overall load reduction necessary to achieve the target conditions is quite substantial.

To meet this reduction, NJDEP identified the general sources of phosphorous, assigned a reasonable "load" to each source (a "load allocation"), and established the reduction needed from each source. Within this subwatershed, there are no regulated point sources. Nonpoint sources consist of both natural sources (forests, wetlands, water, and barren land) and stormwater sources. Load allocations were formulated based on the type of land uses within the subwatershed.

Causes of Water Quality Impairments

Inadequate Stream Buffers

The stream buffer is the region immediately beyond the banks of a stream that serves to limit the entrance of sediment, pollutants, and nutrients into the stream itself. Stream buffers are quite effective at filtering substances washing off the land. The vegetation of the buffer traps sediment and can actually utilize (uptake) a percentage of the nutrients flowing from lawns and farm fields.



Source: Brian Marsh
An example of a good wooded buffer along the water's edge.

When forested, a stream buffer promotes bank stability and serves as a major control of water temperature. The buffer region also serves as a green corridor- a greenway, for wildlife to move between larger forested habitat areas. Residents can utilize these greenways for recreation with the addition of trails, bikeways, and access points to water for fishing and canoe/kayak launching.

The importance of a healthy, intact buffer zone (also referred to as a "riparian corridor") has been well documented scientifically over the past 20 years, especially for headwater streams. There is less agreement and much continuing research on the appropriate minimum width of a buffer. In literature on this issue, a recommended minimum buffer width of 100 feet is most common, with differing activities permitted in each of three zones within the buffer. Buffers of up to 300 feet are recommended for wildlife corridors and potential passive recreational use, such as walking trails.

Buffers along Special Protection Waters (Category One waterways) are mandated by law at 300 feet on each side. This requirement applies to the stretch of Oldmans Creek from Harrisonville Lake Wildlife Management Area in South Harrison to head-of-tide near Porches Mill in Woolwich Township and to all the tributaries to that segment of the stream.

The New Jersey Freshwater Wetlands Protection Act also incorporates buffer requirements into its wetland protection regulations. The width of the "transition zone" extending beyond a wetland is determined by the value of the wetland, based on its current use and on the documented presence/absence of threatened or endangered species. Municipalities may not establish buffers on wetlands that exceed those required by the state statute. However, the municipality can make certain that those limits are accurate through its review of the wetlands delineation process, and it can also monitor use of the land within the transition area and take action against encroachments.

There is no requirement to restore buffers that do not already exist. However, restoration of stream buffers on agricultural lands is supported by various programs of the US Department of Agriculture and the New Jersey Department of Agriculture, such as the Conservation Reserve



Source: Nicholas Culver Cows in a farm pond

Program (CRP), administered by the USDA's Farm Service Agency (FSA), and the New Jersey version of this program which is labeled as CREP. This program is designed to help farmers reduce impairments from agricultural water runoff sources in an effort to improve water quality. The program compensates farming landowners for the loss of land being converted to a buffer or other habitat. It also funds or directly creates new buffers where they are absent. Programs such as the Environmental Quality Incentive Program (EQIP), administered by the Natural Resources Conservation Service (NRCS) of USDA, encourage the "due care" management of agricultural lands, involving the proper levels of fertilizer and pesticide applications to farmland. It funds up to 75 percent of the costs of eligible

conservation practices. These are all programs in which individual landowners volunteer to take part.

Stormwater Runoff

Stormwater runoff and other nonpoint source pollution (pollution coming from a wide variety of sources rather than from a single point such as a discharge pipe) have the largest effect on the water quality and channel health of streams in South Harrison. These sources are also the most difficult to identify and remediate because they are diffuse, widespread, and cumulative in their effect. Most nonpoint source pollution in the Raccoon Creek and Oldmans Creek watersheds is known to derive from stormwater drainage off paved surfaces such as streets, commercial/industrial areas, and residential sites (with and without detention basins), and from agricultural fields that lack adequate vegetative buffers or that circumvent the buffers through drainage pipes directly to the stream. Some of this runoff comes to the water- ways from similar sources in upstream townships, including runoff from agricultural land uses and from animal husbandry practices. Some of it derives from South Harrison land uses. Specifically, the agricultural land uses in South Harrison may contribute significant silt-laden runoff to the area's streams.

In March 2003, the NJDEP issued a new Stormwater Management Rule, as required by the US Environmental Protection Agency's Phase II Stormwater Management Program for Municipal Separate Stormwater Sewer Systems (MS4). The rule lays out guidance and requirements for management of and education about stormwater at the local level. It applies to all towns in New Jersey, all county road departments, and all public institutional facilities on large sites (such as hospitals and colleges). Beginning in 2004, every municipality was required to obtain a New Jersey Pollution Discharge Elimination System (NJPDES) general permit for the stormwater system and its discharges within municipal borders, and to comply over a five-year period.

Stormwater Management Statewide Basic Requirements Tier B* Towns (South Harrison)

- 1. Control post-construction stormwater management in new development and redevelopment through:
 - Adoption of a stormwater management plan in accordance with N.J.A.C. 7:8.
 - Adoption and implementation of a stormwater control ordinance in accordance with N.J.A.C. 7:8.
 This ordinance requires retention on site of 100% of preconstruction recharge, and use of low-impact design in stormwater facilities, among other features.
 - Ensuring compliance with Residential Site Improvement Standards for stormwater management. The RSIS has been revised to incorporate the low-impact design and other requirements of the stormwater control ordinance.
 - Ensuring long-term operation and maintenance of Best Management Practices on municipal property.
 - Requiring that new storm drain inlets meet new design standards.

2. Conduct local public education:

- Distribute educational information (about stormwater requirements, nonpoint source pollution, and stewardship) annually to residents and businesses, and conduct a yearly "event" (such as a booth with these messages at a community day).
- Have all municipal storm drain inlets labeled with some type of "don't dump" message.
- Distribute information annually regarding fertilizer/pesticide application, storage, disposal, and landscaping alternatives and regarding proper identification, handling, and disposal of wastes including pet waste and litter
- Adopt specific ordinances to control waste disposal and other nonpoint sources.
- * Tier B municipalities are communities with lower population levels and densities. They have fewer stormwater requirements imposed on them. See the NJDEP Stormwater website www.njstormwater.org for more information.

Source: NJDEP

Figure 7: Stormwater Management Basic Requirements

Impervious Coverage

The volume of runoff that is carried to a stream also impacts stream channel condition. Increased volume usually results from increased impervious surface within a subwatershed. Although impervious surface coverage in South Harrison is currently minimal, township development will cause an increased level of impervious surfaces. As an area becomes developed, more stormwater is directed to the streams from neighborhood storm drains, residential and commercial stormwater facilities, and road drainage. In general, scientists have found that levels of impervious cover of 10 percent or more within a HUC-14 subwatershed are directly linked to increased stormwater runoff, enlargement of stream channels, increased stream bank erosion, lower dry weather flows, higher stream temperatures, lower water quality, and declines in aquatic wildlife diversity. When impervious cover reaches 25 percent to 30 percent, streams can become severely degraded.

Point Sources of Pollution

Point sources of pollution, which come from a single source or "point" such as an industrial pipe discharge, are regulated by NJDEP through the New Jersey Pollution Discharge Elimination System (NJPDES). New Jersey created NJPDES in response to the Federal Clean Water Act of 1972, which mandated that each state develop water quality standards and regulate the amount of pollution entering water bodies. The Act classified all water pollution into one of two categories:

"point source" pollution and "nonpoint source" pollution (coming from many diffuse sources, such as through stormwater), but only required states to regulate point sources until recently.

NJDEP, through the Division of Water Quality and the Bureau of Point Source Permitting, administers the NJPDES program (*N.J.A.C.* 7:14A). Under NJPDES, any facility discharging domestic or industrial wastewater directly into surface water or discharging over 2,000 gallons per day to groundwater (usually through a septic system) must apply for and obtain a permit for discharging. Rather than creating individually tailored permits for every facility, the Division of Water Quality uses scientific standards to create and issue general permits for different categories of dischargers. NJDEP enforces the terms of NJPDES permits by visiting discharging facilities and requiring facilities to conduct water quality, biological, and toxicological analyses; and thermal impact and cooling water assessments periodically.

Under the Open Public Records Act (OPRA) of 2002, a list of active NJPDES permits is available. As of November 7, 2007, two NJPDES permits were issued to two individual facilities in South Harrison. These are shown in **Table 13: South Harrison NJPDES Permits.** Since the adoption of the federal Clean Water Act in 1972, and the implementation of NJPDES in subsequent years, water pollution from point sources has decreased drastically. At the same time, as development has continued to spread throughout New Jersey, nonpoint source pollution has increased substantially. NJDEP's new Stormwater Management Rules, described previously, focus on reducing and controlling nonpoint sources of water pollution.

Table 13: South Harrison NJPDES Permits

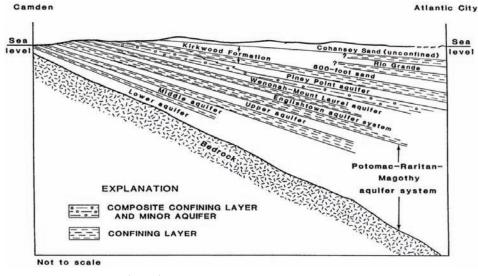
NJPDES Permit #	Facility Name	Effective Start Date	Expiration Date	Discharge Category	Street Address
NJG0083526	Harrisonville Mobile	06/01/03	05/31/08	Sanitary Subsurface	904 Mullica Hill Road
NJG0083320	Home Park			Disposal (GP)	904 Mullica filli Koau
NJG0105848	South Harrison	06/01/03	05/31/08	Sanitary Subsurface	Mullica Hill Road
NJG0103646	Elementary School			Disposal (GP)	Mullica Hill Road
NJG0152226	South Harrison Township	09/01/05	02/28/09	Stormwater Discharge	664 Harrisonville Road

Source: NJDEP, NJ OPRA, Active Permit List

GROUNDWATER

The geology of the New Jersey Coastal Plain can be visualized as a tilted layer cake, with its "layers" or strata formed of gravels, sands, silts, and clays. The saturated gravel and sand layers, with their large pore spaces, are the aquifers from which water is drawn. The silt and clay layers, which impede the movement of water, are called confining beds.

A cross section across southern New Jersey from west to east would show that the layers are not horizontal but tilt downward toward the southeast, getting deeper as they cross the state toward the Atlantic Ocean. Because of this tilting, each layer formation emerges on the land surface in a sequential manner. The deepest formations emerge on the surface near the Delaware River. Where a formation emerges is its "outcrop" area. The Potomac-Raritan-Magothy (PRM) formation, the deepest and most abundant aquifer, is a major water source for Inner Coastal Plain communities. Other smaller aquifers on top of the PRM are the Englishtown, the Wenonah-Mount Laurel, and the Kirkwood-Cohansey. The Kirkwood-Cohansey is a formation composed of two thick layers, the Kirkwood (lower) and the Cohansey (upper) that overlie the older formations. It begins generally east of the inner/outer coastal plain divide. South Harrison Township contains a large area of the Cohansey aquifer outcrop area, but is largely covered by the Kirkwood outcrop formation. The Wenonah-Mount Laurel and Vincentown aquifer systems also outcrop in the township.



Source: US Geological Survey Figure 8: Aquifers of Southern New Jersey along a line from Camden to Atlantic City

Aquifers

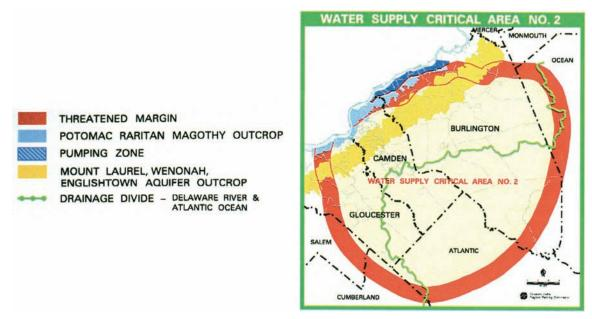
Several aquifers underlie parts of South Harrison Township. Three major aquifers – the Potomac-Raritan-Magothy (PRM), the Wenonah-Mount Laurel, and the Vincentown – provide public and private drinking water for South Harrison residents.

Potomac-Raritan-Magothy Aquifer System (PRM)

The Potomac-Raritan-Magothy (PRM) is the primary source of drinking water for South Harrison residents and businesses. This multiple aquifer system is actually a large series of formations that have been combined and described as a single unit because the individual formations – the Potomac group and the Raritan and Magothy formations – are lithologically indistinguishable from one another over large areas of the Coastal Plain. That is, they are composed of materials laid down by both an advancing and retreating sea across southern New Jersey, and by deposits of material that came from the breakdown and erosion of the Appalachian and Catskill Mountains beginning in the Cretaceous Period (60 to 150 million years ago).

In southern New Jersey, three aquifers have been distinguished within the PRM system — designated as lower, middle, and upper, divided by two confining units or layers between the three water-bearing strata. The aquifers themselves are largely made up of sands and gravels, locally interbedded with silt and clay. The lower aquifer sits on the bedrock surface. Confining beds between the aquifers are composed primarily of very fine-grained silt and clay sediments that are less permeable, and thus reduce the movement of water between the aquifers. They also help to slow the entry of any contaminants on the surface down into the groundwater.

The PRM is the primary source of drinking water to New Jersey residents from Burlington to Salem counties, as well as to communities in Delaware. Because of such high usage, PRM aquifer water levels have declined. The water level drop became so serious that the New Jersey Department of Environmental Protection established Water Supply Critical Area #2 in 1986, which includes South Harrison Township. All water supply companies within Critical Area #2 were given annual limits on water withdrawals in the PRM. Usage from the PRM was cut back by over 20 percent and no increases in pumping were allowed. Piping of treated Delaware River water filled the gap in much of the region.



Source: DVRPC

Figure 9: Water Supply Critical Area No.2

There is increased concern that additional pumping from the aquifer in the borderline areas will necessitate the expansion of the Critical Area boundaries. Thus, water supply companies in Gloucester and Salem counties have and will continue to have difficulty getting approvals from the New Jersey Department of Environmental Protection for any additional water allocations from the PRM.

In Gloucester and Salem counties, use of the lower PRM aquifer for drinking water is limited due to high chloride concentrations (salt water intrusion). This is thought to be very ancient seawater within the lower aquifer, resulting from movement from the southeastern side, which is in contact with ocean water. Whatever the cause, most of the lower aquifer is not usable as a drinking supply. There are also problems with salinity levels in the upper and middle PRM aquifers, especially for wells closest to the Delaware River where pumpage has increased the amount of slightly saline water from the river to be drawn into the aquifers.

The PRM does not outcrop in South Harrison Township; rather it outcrops under and immediately beside the Delaware River in New Jersey and Pennsylvania. River water actually enters and recharges the lower and middle PRM aquifers. Because an outcrop is the area where the aquifer emerges on the land surface, preventing contamination of the land in outcrop areas is extremely important in order to maintain a safe drinking water supply. See **Map 11: Geologic Outcrops** for a depiction of these land areas.

Wenonah-Mount Laurel Aquifer System

The Wenonah-Mount Laurel aquifer is the main source for domestic water wells in the Township. This system is typically found at depths of approximately 100 feet. The Wenonah-Mount Laurel aquifer is composed of the Wenonah Formation and the Mount Laurel Sand Formation, both of late Cretaceous age. It is thickest in Burlington, Camden, Gloucester, and Salem counties, reaching 100 to 120 feet in width from upper to lower elevation. The aquifer outcrops in the northwest and southwest corners of South Harrison.

The Wenonah-Mount Laurel aquifer is affected by withdrawals from the Englishtown aquifer, which lies below the Wenonah-Mount Laurel. As a result of Englishtown withdrawals, more Wenonah-Mount Laurel water leaks through the confining layer to the Englishtown aquifer. Reductions in the Potomac-Raritan-Magothy Aquifer System

also negatively affect water levels in the Wenonah-Mount Laurel aquifer.

PRIVATE DRINKING WELLS

Private wells, supplying potable water, are not routinely monitored like public community water systems (public water) and public non-community wells. Beginning in 2002, the State of New Jersey, under the Private Well Testing Act, required that well water be tested for contaminants when properties are sold or leased. Prior to 2002, each county health department mandated what parameters were to be tested for real estate transactions.

See Appendix B for more details.

Hornerstown and Navesink Composite Confining Units

Overlying the Wenonah-Mount Laurel aquifer and subjacent to the Kirkwood-Cohansey aquifer system lies a complex series of geologic units ranging in age from late Cretaceous to Miocene (23 to 150 million years ago) known as the Hornerstown and Navesink composite confining bed. The confining bed consists of the Navesink formation and, depending on location within the coastal plain, can include other geological units. These geologic formations are dominated by

silty and clayey glauconitic quartz sands, with some formations being permeable enough to function as an aquifer in some locales. In South Harrison Township, Hornerstown sand outcrops alongside the Navesink formation. These layers were formed by the advancing and retreating of the sea across southern New Jersey, and thus are high in glauconite. The confining units have low to moderate permeabilities, and are generally described together. This composite confining unit becomes thicker as it travels eastward.

Kirkwood-Cohansey Aquifer System

The Kirkwood-Cohansey aquifer system is considered one of the largest sources of groundwater in New Jersey. The Kirkwood Formation, along coastal areas, appears as thick clay beds, with interbedded zones of sand and gravel. The Cohansey Sand, also of Miocene age, is coarser grained than the underlying Kirkwood Formation. It contains minor amounts of pebbly sand and interbedded clay. Some local clay beds within the Cohansey Sand are relatively thick.

Although not a major drinking water source for South Harrison residents, the Kirkwood-Cohansey is a primary source for those living in communities to the east and southeast. The surficial nature of the Kirkwood-Cohansey makes it vulnerable to contamination from various land uses. The Kirkwood-Cohansey has a large outcrop area covering most of South Harrison. Industrial chemicals, agricultural chemicals used for crop production and residential landscaping, pesticides, and products of septic tank effluent have all been found in water from the aquifer in various areas in southern New Jersey. Where possible, care must be taken to prevent contamination on the land surface because it can so easily enter the groundwater of this unconfined aquifer (lacking protective clay layers above it). In addition, it is important to site wells to avoid proximity to deleterious land use and contamination.

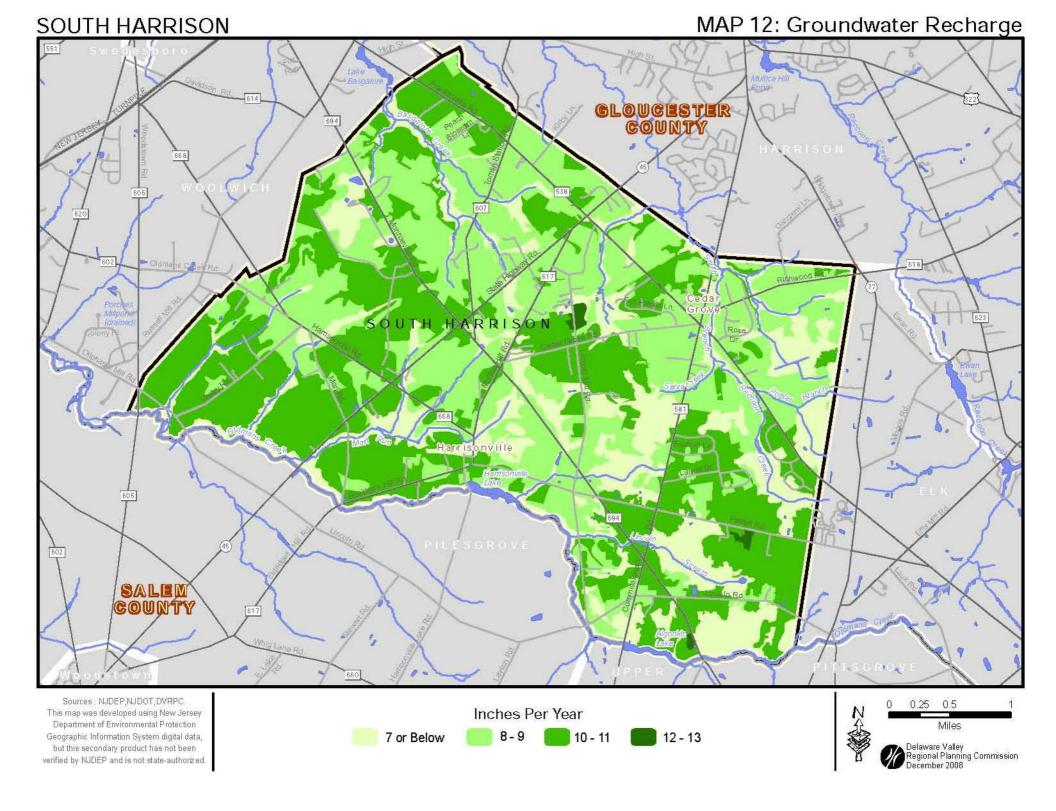
There is no comprehensive inventory of private wells – their depth or condition – available to municipalities. Well permits are held by the county health department, but there are many gaps in the records due to various factors, including well age. The recently enacted (2002) Private Well Testing Act requires state-certified laboratory water sampling and testing in order to sell a residential property. This will not identify what aquifers are being drawn upon by private wells, but it will eventually provide better documentation of the quality of drinking water from private wells in an area. See **Appendix B: Private Well Testing Act** for more information.

Groundwater Recharge

Recharge of groundwater is an important issue in southern New Jersey because of the dependence on aquifers for drinking water supply and agricultural use. The amount of rainwater that actually enters an aquifer and reaches the saturated zone to become groundwater is a function of many factors, including the nature and structure of the aquifer itself, climatic conditions, the nature of the soil, and the vegetation of an area.

The New Jersey Geological Survey has developed a methodology for evaluating land areas for their ability to transmit water to the subsurface, using precipitation records, soil surveys, and land use/land cover data. NJDEP has used this methodology to map and rank land areas

MAP 11: Geologic Outcrops **SOUTH HARRISON GLOUGESTER GOUNTY** HARRISON Oldmans Chak Rd. Richwood Rd. SOUTH HARRISON Rose Harrisonville ELK PHESCROVE SALEM PITTSGROVE Sources: NJDEP, NJDOT, DVRPC. **Outcrop Formation** 0.25 0.5 This map was developed using New Jersey Department of Environmental Protection Navesink Kirkwood Cohansey Geographic Information System digital data, Delaware Valley Regional Planning Commission December 2008 but this secondary product has not been Mt. Laurel Hornerstown Vincentown verified by NJDEP and is not state-authorized.



throughout the state as to groundwater recharge potential. Recharge is measured as the amount of precipitation that will reach the water table in one year.

In South Harrison, lands with recharge greater than or equal to 13 inches per acre per year, the highest in the township, are found mainly in the central portion of the Township, north of Cedar Grove Road. Sixty-five percent of lands (6,641 acres) recharge 9 to 12 inches per year. Nearly thirty-five percent (3,540 acres) of South Harrison's land recharges 8 inches or less of groundwater a year. These moderate recharge areas comprise the majority of South Harrison and are scattered throughout the township with a particular concentration in the western half of the municipality. See **Map 12: Groundwater Recharge**.

In general, on high recharge lands, large amounts of paving and high impervious cover will have the most detrimental impact, although they are also usually the places that are most suitable for building because they are on well-drained soils. Conversely, these are also regions where the dilution of substances from septic systems, such as nitrates, may require a larger land area because the soils are usually more "porous." For example, minimum average lot sizes of two to four acres are often needed for proper nitrate dilution from septic systems in areas having ten or more inches per year of groundwater recharge. Some townships that depend entirely on well water and septic tanks require nitrate dilution analysis for every subdivision, no matter how small, to make sure that septic systems do not contaminate groundwater. Nitrate dilution analysis determines the minimum lot size needed for proper dilution of the nitrates generated by a typical septic system. The dilution is by rainfall through the soil and its effectiveness varies by soil type. South Harrison Township does not require nitrate dilution analysis for developments considering that their recently adopted zoning ordinance requires a minimum lot size of 3 acres, which falls within the average lot size required for proper nitrate dilution.

Water Supply Wells

There is one source of public community water supply in South Harrison. Two wells located at the Harrisonville Mobile Home Park serve approximately 100 residents of South Harrison and draw water from the Wenonah-Mount Laurel aquifer. Public water supply wells are listed in **Table 14: Public Water Supply Wells**. Both of the wells pump water from the Wenonah-Mount Laurel aquifer. These public wells are shown on **Map 13: Public Water Supply Wells**.

Table 14: Public Water Supply Wells

Well ID#	Original Owner	Aquifer	Depth to Top of Well (feet)	Depth to Bottom of Well (feet)
3006748	Harrisonville Mobile Home Park	Wenonah- Mount Laurel	141	151
3110357	Harrisonville Mobile Home Park	Wenonah- Mount Laurel	237	244

Source: NJDEP, Bureau of Geographic Information System

Public non-community wells are another part of a public water system. There are two types of non-community water systems, transient and non-transient, referring to the types of populations

who utilize them. A non-transient water system serves at least 25 of the same people daily at a minimum of six months per year, at places like schools, factories, and office parks. A transient non-community water system serves at least 25 people each day, but the population changes each day. These systems are at such places as rest stops, gas stations, and restaurants.

See Table 15: Public Non-Community Wells below.

Table 15: Public Non-Community Wells

Well ID #	Original Owner	Well Depth (feet)	Well Type
0816300	Harrisonville School	110	Non-transient
0816303	South Harrison Municipal Building	Not Available	Non-transient
0816304	Stewart Memorial Park	Not Available	Non-transient
0816350	Better Beef (Mullica Hill Cold Storage)	Not Available	Non-transient

Source: NJDEP, Bureau of Geographic Information System

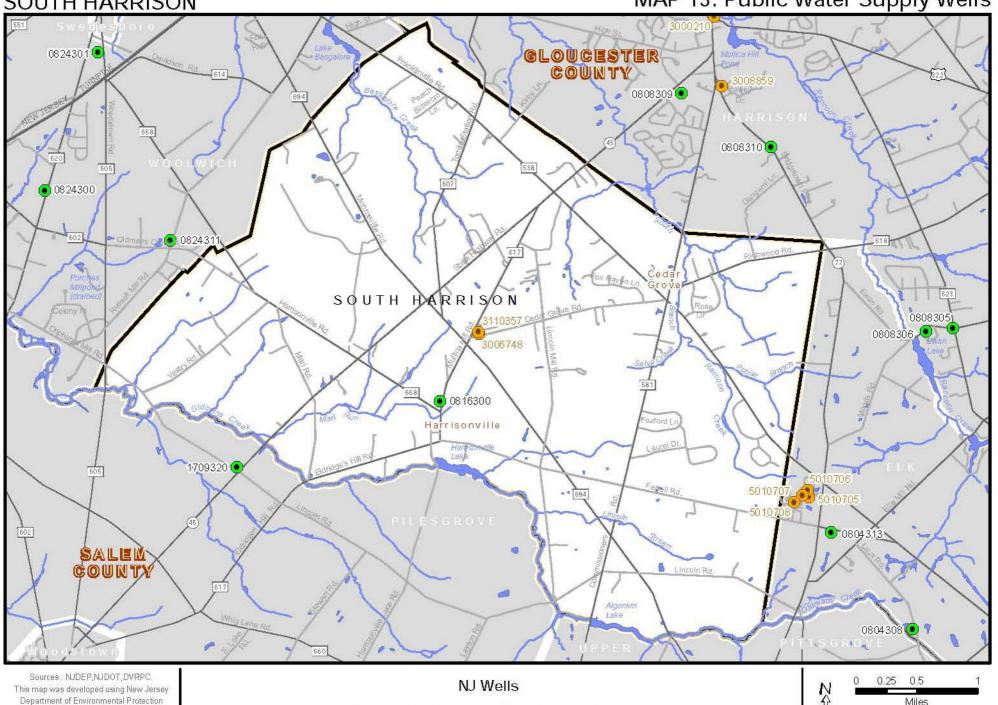




Source: DVRPC
Both the South Harrison Municipal Building and
Mullica Hill Cold Storage have public
non-community wells.

SOUTH HARRISON

MAP 13: Public Water Supply Wells



Geographic Information System digital data, but this secondary product has not been verified by NJDEP and is not state-authorized.

Public Non-Community Water Supply Well (2004) Public Community Water Supply Well (2006)



This page left blank intentionally.

BIOLOGICAL RESOURCES

When a community protects wildlife and habitat, it is also protecting biodiversity, which is important for the health and productivity of the ecosystem and its inhabitants, including humans. Biodiversity refers to the variety of genetic material within a species population, the variety of species (plants, animals, microorganisms) within a community, and the variety of natural communities within a given region. Biodiversity facilitates adaptation and evolution, improving a species' chance of survival as the environment changes. A diversity of plant and animal species is also necessary to maintain healthy human environments, working landscapes, and productive ecosystems. Lower organisms, many not well known, contribute to nutrient cycling, decomposition of organic matter, soil rehabilitation, pest and disease regulation, pollination, and water filtering. Once biodiversity declines, it is extremely hard for an ecosystem to recover or replace species.

South Harrison contains numerous types of habitats, all of which are important for maintaining biodiversity. As of 2002, forested lands, the most abundant type of natural habitat in South Harrison, occurred where land was dry and undeveloped. Forested wetlands were the second most common ecosystem type in South Harrison. These wetlands typically occur along South Harrison's stream corridors and lakeshores and support plants that require persistent standing water. The following sections will identify and describe in more detail the plant and animal communities that inhabit these unique ecosystems within South Harrison Township.

NATURAL VEGETATION

A region's vegetation is dependent on many factors, the most important of which are climate and soils. South Harrison's climate is cool and temperate with rainfall averaging 42 to 44 inches per year. For a detailed description of South Harrison's soils see the *Soils* section.

South Harrison's natural vegetation types, along with human-influenced types of land cover, have been tabulated and mapped by NJDEP's 2002 land cover analysis. This data, based on infrared aerial photography, is the most recent available. The designation of a particular land cover as a vegetation type is based on definitions provided by the Anderson Land Use Classification System, created by the U.S. Geologic Survey. The natural vegetation types found in South Harrison Township are shown on Map 14: Natural Vegetation (2002) and in Table 16: South Harrison Township Natural Vegetation.



Source: DVRPC
Deciduous Forests are the most prevalent
type of natural vegetation in
South Harrison Township.

Table 16: South Harrison Township Natural Vegetation

Type of Vegetation	Acres	% of Total Land Area
Deciduous Forest	1,488.51	14.59
Coniferous Forest	38.65	0.38
Mixed Forest (> 50% deciduous)	88.17	0.86
Mixed Forest (> 50% coniferous)	47.92	0.47
Brush/Shrubland - deciduous	40.55	0.40
Brush/Shrubland - coniferous	16.56	0.16
Brush/Shrubland – mixed	161.07	1.58
Old Field (< 25% brush covered)	107.17	1.05
Wetlands (herbaceous)	16.65	0.16
Wetlands (deciduous wooded)	892.51	8.75
Wetlands (coniferous wooded)	11.04	0.11
Wetlands (deciduous scrub/shrub)	44.53	0.44
Wetlands (mixed scrub/shrub, deciduous dominated)	3.99	0.04
Wetlands (mixed scrub/shrub, coniferous dominated)	7.43	0.07
Wetlands (phragmites dominate interior)	0.73	0.01
Wetlands (mixed wooded, coniferous dominated)	1.53	0.02
Wetlands (mixed wooded, deciduous dominated)	145.86	1.43
Modified Wetlands (managed in maintained lawn greenspace)	1.53	0.02
Modified Wetlands (agricultural)	145.86	1.43
Modified Wetlands (former agricultural)	13.88	0.14
Modified Wetlands (disturbed wetlands)	17.47	0.17
Artificial Lakes	40.26	0.39
Natural Lakes	2.88	0.03
Total Natural Vegetation Land Cover	3,334.75	32.69

Source: NJDEP (2002 Land Cover)

Wetlands

Wetlands are a critical ecological resource, supporting both terrestrial and aquatic animals and boasting biological productivities far greater than those found on dry land. Wetlands play a vital role in maintaining water quality by cleaning surface and ground waters. The ecological importance of wetlands, however, has not always been appreciated. For over three centuries people drained, dredged, filled, and leveled wetlands to make room for development and agriculture. Although the pace of wetland destruction has slowed markedly in the past three decades, human activities have destroyed approximately 115 million of the original 221 million acres of wetlands in the United States since the beginning of European settlement.

Nearly all wetlands in South Harrison Township are found in association with major streams and their tributaries. Wetlands are dominant along the township's major waterways: Basgalore Creek, Raccoon Creek's South Branch, and Oldmans Creek and its tributaries. Wetlands provide high-quality animal and plant habitats, purify the township's surface and ground waters,

MAP 14: Natural Vegetation **SOUTH HARRISON** Basgalor GLOUCESTER COUNTY Richwood I Porches Willpond SOUTH HARRISON (drained) Harrisonville Harrisonville Lake SALEM COUNTY Vegetation Sources NJDEP, NJDOT, DVRPC. 0.25 0.5 This map was developed using New Jersey Upland Forest - Deciduous Brush/Shrubland Wetlands - Herbaceous Wetlands - Wooded Mixed (Conif. Dominated) Department of Environmental Protection Miles Brush/Shrubland - Oldfield Upland Forest - Mixed (Decid. dom.) Wetlands - Phragmites Dominated Geographic Information System digital data, Wetlands - Wooded Mixed (Decid. Dominated) Wetlands - Modified Upland Forest - Coniferous Wetlands - Wooded - Decid. Delaware Valley but this secondary product has not been All Other Land Cover Regional Planning Commission Upland Forest - Mixed (Conif. dom.) Wetlands - Scrub/Shrub Wetlands - Wooded - Conif. verified by NJDEP and is not state-authorized. December 2008

and create picturesque landscapes that add immeasurably to the quality of life for township residents. According to the Anderson Land Use Classification System, South Harrison Township has three major types of wetlands: (1) wooded wetlands dominated by deciduous trees, (2) scrub/shrub wetlands dominated by deciduous woody plants, and (3) agriculture wetlands.



Source: DVRPC
Wooded wetlands are common throughout South
Harrison, and result in a unique landscape.

Common throughout South Harrison Township are deciduous wooded wetlands (sometimes referred to as forested wetlands). Deciduous wooded wetlands occupy about 892 acres (8.8 percent) of South Harrison's total land area and support mixed hardwoods that flourish in lowlands.

Closely associated with deciduous wooded wetlands are scrub/shrub wetlands, occupying less than 1 percent, about 45 acres, of South Harrison. These wetlands are generally composed of young, medium-height, primarily deciduous woody plants. Large swaths of deciduous wooded and scrub/shrub wetlands, surrounded by protective upland forest, survive

between residential developments along the streams within the Township, including Basgalore Creek, Oldmans Creek, and Raccoon Creek's south branch.

In South Harrison, herbaceous wetlands are rare, occupying only 17 acres and less than 1 percent of the township's land area. Herbaceous wetlands generally occur along lake edges, open floodplains, and former agricultural wetland fields. Two types of herbaceous wetlands exist. In South Harrison, herbaceous wetlands are found in close proximity to wooded wetlands along the southeast reaches of Raccoon Creek's south branch and along the westernmost portion of Oldmans Creek. Herbaceous wetland plants include rice cutgrass, reed canary grass, pond lily, tearthumb, arrow-leafed tearthumb, broadleaf cattail, and the common reed (*Phragmites*). The second type of herbaceous wetland is *Phragmites*-dominated wetlands, covering almost 1 acre in South Harrison. This plant, also called the common reed, colonizes easily and pushes into wetland areas from adjoining dryer land, growing through underground shoots that make it difficult to eradicate. As it spreads, it tends to trap silt and gradually to raise the land level, converting the habitat to one that is dryer. This conversion, plus its manner of growth, enables *Phagmites* to push out other wetland species of plants. *Phragmites* is found in patches along small tributaries in the township.

Modified wetlands are areas that have been altered by human activities and do not support natural wetland vegetation. However they do show signs of soil saturation on aerial infrared surveys. Agricultural wetlands occupy 146 acres of land that is now under cultivation. This figure may be larger because not all modified agricultural wetlands show well on aerial infrared photos. Other modified wetlands encompass former agricultural wetlands, disturbed wetlands and wetlands that occur in maintained greenspaces such as open lawns, golf courses, and storm water swales. In total, modified wetlands occupy 179 acres or 1.8 percent of South Harrison's land area.

Gloucester County is a world stronghold of Swamp Pink, *Helonias bullata*, which is a wetland plant that produces a beautiful pink flowering cluster at the top of its 12-inch stalk. Swamp pink



Source: Michael Hogan Swamp Pink in bloom

is found in shady, forested wetland areas where the water table is at or near the surface. This plant once inhabited wetlands from New York to Georgia, but is now only found along the Atlantic Coastal Plain. The Swamp Pink population is easily damaged or destroyed, especially by changes in water levels and canopy cover within its wetland habitat. Such disturbances include water withdrawal for irrigation, discharge from sewage treatment plants, siltation from agriculture or construction, and increased nutrients or chemicals in the water. In 1988, Swamp Pink was listed as an endangered plant on the New Jersey Endangered and Threatened Species list. In New Jersey, Swamp Pink populations are found in the headwater wetland areas of the Big Timber River, the Mantua, Raccoon, and Oldmans Creeks, and in Pineland areas. Swamp Pink is found at a number of locations in South Harrison Township.

Upland Forests

Upland areas are those locations without water at or near the soil surface. More than 16 percent of South Harrison were composed of upland forests as of 2002. Most of the area's original upland forests have been cleared and converted to farms. The remaining upland forests are primarily located near stream corridors although some are scattered amongst residential areas. Deciduous upland forests are especially concentrated in the southeast section of the township.

Upland forests are the second most abundant land cover type in South Harrison, behind cropland and pastureland. Approximately 1,663 acres of South Harrison is upland forest, of which the vast majority is deciduous forest. Coniferous trees occur on about 87 acres of South Harrison.

Grasslands and Agricultural Lands

NJDEP defines grassland habitat as brushland, shrubland, or old fields that were cleared or disturbed at one time and then abandoned. Following abandonment, old fields are



Source: DVRPC
Typical grassland along the road in
South Harrison Township

overgrown by perennial herbs and grasses. These pioneer plants remain the dominant species for 3 to 20 years time. Later, woody plants take over. This habitat is visible especially along wood

edges, roadsides, and in landscapes where mowing is infrequent and where woody plants are not yet the dominant vegetation.

According to 2002 NJDEP land cover data, over 3 percent (325 acres) of South Harrison's land cover consists of brushland, shrubland, or old fields. Old fields are sections of South Harrison's farmland that have become idle and have transitioned to land suitable for grassland and brushland species habitat. About 107 acres of South Harrison, scattered in patches throughout the township, is old agricultural field transitioning to brushland. In South Harrison, brushland is generally found adjacent to residential, commercial, and industrial development, while old fields occur more often near agricultural or wetland areas. Brushland and shrubland is scattered across the township with a particular concentration beyond the wetlands surrounding the south branch of Raccoon Creek and the southern reaches of Basgalore Creek.

In addition to brushland and old fields, active agricultural cropland and pastureland is considered suitable "grassland" habitat for wildlife. Agricultural cropland and pastureland is the single most abundant type of vegetative land cover in South Harrison Township, covering about 39 percent, or 4,006 acres, of the township's land area in 2002.

LANDSCAPE PROJECT PRIORITY HABITATS

The Landscape Project, developed by the Endangered and Nongame Species Program of the NJDEP Division of Fish & Wildlife, documents the value of various types of habitats within New Jersey. It categorizes these habitats into one of five groups according to their importance



Source: DVRPC
Each habitat sustains unique species that are important to protect.

(five being the highest). Categories three through five include habitats throughout the state that possess two exceptional conditions: (1) a documented occurrence of one or more species on either the federal or the state threatened and endangered species lists, and (2) a sufficient amount of habitat type to sustain these species. These habitats are collectively known as "critical habitat." Categories one and two include habitats that either have a documented occurrence of a species of special concern in New Jersey or are habitat deemed suitable for species that are included on the state or federal threatened and endangered species lists but for which there are no documented occurrences or sightings. These habitats are labeled "suitable habitats."

The Landscape Project identifies both critical and suitable habitat in South Harrison Township. It is important to preserve both levels of habitat in order to maintain the diversity of species that still exists in the township. See **Table 17 Landscape Project Habitat Rankings** – **Acreage in South Harrison** and **Map 15: Landscape Project Priority Habitat**.

Table 17 Landscape Project Habitat Rankings – Acreage in South Harrison

Category	Rank	ACRES	% of Total Habitat	% of All Harrison Land
Emergent Wetlands	Critical Habitat (5)	18.92	0.21%	0.19%
8	Suitable Habitat (1,2)	169.20	1.90%	1.66%
	Critical Habitat (5)	170.70	1.91%	1.67%
Forested Wetlands	Critical Habitat (4)	461.29	5.17%	4.52%
	Suitable Habitat (1,2)	559.61	6.27%	5.49%
Upland Forest	Critical Habitat (4)	1,715.73	19.24%	16.82%
Opiana Potest	Suitable Habitat (1,2)	1,298.92	14.56%	12.73%
Grassland	Critical Habitat (4)	1,805.51	20.24%	17.70%
Grassianu	Suitable Habitat (1)	2,719.42	30.49%	26.66%
Total Habitat		8,919.3	100.00%	87.43%
Total Harrison		10,202	87.43%	100.00%

Source: NJDEP, May 2008

Landscape Project Data on Wetland Habitat

The Landscape Project divides wetland habitats into two types – emergent and forested wetlands. Emergent wetlands are marshy areas characterized by low-growing shrubs and herbaceous (nonwoody) plants in standing water. About 19 acres in South Harrison are identified as priority emergent wetlands habitat and are ranked at the "critical" level. In South Harrison, 169 acres are ranked at the "suitable" level. Emergent wetland habitat is found throughout the township,



Source: Courier Post, Doug Bovitt
Turtles like this one live in stream corridors and
wetlands across the Township.

mainly along waterways. Portions of Oldmans Creek and Marl Run are considered to be critical habitats. Animal species that can be found in these wetland habitats include endangered turtles like the bog turtle, great blue herons, rare fish, mollusks, crustaceans, and insects. Emergent wetlands are also important habitats for migratory waterfowl and passerines (smaller perching birds) such as migrating flycatchers and thrushes.

The Landscape Project designates South Harrison's forested wetlands as occupying 1,192 acres, of which 632 acres are ranked as critical. "Critical" forested wetland habitat in South Harrison is located primarily along Oldmans Creek and the south branch of Raccoon

Creek. Another patch of critical forested wetland habitat is located in the southeastern section of the township. "Suitable" forested wetland habitat supports wildlife along many of the

township's streams. Forested wetlands support species such as migratory and nesting warblers, many of which are species of special concern. They can also be home to various rare amphibians (frogs and salamanders). In South Harrison, forested wetland areas are primary habitats for the red-shouldered hawk, great blue heron, and bog turtle.

Landscape Project Data on Upland Forest Habitat

The Landscape Project ranks 30 percent (3,015 acres) of South Harrison's total land cover as suitable or critical upland forest habitat. Nearly 1,716 acres (17 percent of total land area) are ranked as critical upland habitat and found associated with the south branch of Raccoon Creek and tributaries to Oldmans Creek. An especially large concentration of critical upland forest habitat is found in the southeastern part of the township. Suitable upland forest habitat can also be found along Basgalore Creek and portions of Oldmans Creek. This habitat is important for red-shouldered hawk nesting and hunting, and is home to rare species such as the bald eagle and great blue heron.

Landscape Project Data on Grassland Habitat

The Landscape Project designates nearly half of the township as suitable or critical grassland habitat. Approximately 1,806 acres of farmland (18 percent of total land area) are ranked as critical grassland-species habitat. These areas are found in the center of the township between Woodstown-Mullica Hill Road and Commissioners Road. Grassland-dependent species are the most threatened group of species in New Jersey, primarily because the most common form of



Source: DVRPC
Farmland, both active and inactive, is also frequently habitat for migrating birds, some of which are threatened or endangered species.

grassland habitat, agricultural fields, is the most threatened habitat in the State due to development pressure and rising land values. Unfortunately, some of the critical grassland habitat in South Harrison has been displaced by residential development, although a large portion of this habitat is still intact.

Nearly all of South Harrison's agricultural land is designated as critical or suitable grassland habitat because of some of the following reasons: (1) migrating birds cannot visually distinguish cropland from grassland; (2) cropland turns into grassland when it is fallow for one year or more; (3) some crops, like alfalfa and soybeans provide suitable nesting habitat for some birds, especially for sparrows;

and (4) all or most Endangered and Threatened birds are area-sensitive, requiring large ranges that include agricultural "grasslands." The Landscape Project includes this land in its assessment because agricultural lands provide important disturbance buffers between the rare and

endangered wildlife species and humans, and between rare species and widespread predatory animals, such as domestic cats.

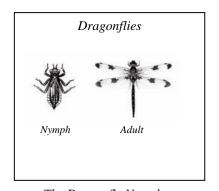
Examples of grassland-dependent species that use grassland habitat for nesting or feeding include the grasshopper sparrow, vesper sparrow, and some species of butterflies and moths. South Harrison's designated grasslands provide habitat for these species and others such as the threatened upland sandpiper, eastern meadowlark, and the bobolink that rely on agricultural lands, as well as for bog turtles that breed in wet areas found in agricultural fields.

ANIMAL COMMUNITIES

Although no comprehensive inventory of the different animal species within New Jersey, Gloucester County, or South Harrison Township exists, there are records of sightings, biological studies of range, and assessments of endangered and threatened status. Using Federal, State, and other scientific sources, it is possible to identify and describe known and possible animal communities of South Harrison Township.

Invertebrates

Invertebrates are the basis of a healthy environment and are part of every food chain – either as food for amphibians and fish, or as a part of nutrient cycling systems that create and maintain fertile soils. Invertebrates consist of insects (beetles, butterflies, moths, dragonflies, ants, termites, bees, wasps, flies, and others), arachnids (spiders, ticks, and mites), crustaceans (crayfish, microscopic copepods), mollusks (mussels, clams, snails, and slugs), and worms.



The Dragonfly Nymph – a common macroinvertebrate found in southern New Jersey's waterways

Macroinvertebrates are invertebrates that are visible to the naked eye but smaller than 50 millimeters. Benthic (bottom dwelling) macroinvertebrate communities provide a basis for ecological monitoring and are relatively simple to collect from shallow stream bottoms. These communities consist largely of the juvenile stages of many insects, such as dragonflies and mayflies, as well as mollusks, crustaceans, and worms. Monitoring for diverse assemblages of macroinvertebrates reveals the effect of pollutants over a long period of time. The Ambient Biomonitoring Network (AMNET) surveys streams for macroinvertebrate communities, which indicate certain levels of water quality, as was discussed in the Surface Water Quality section of this document (page 41).

There are nine endangered invertebrate species (two beetle species, four butterfly species, and three mussel species), and eight threatened invertebrate species (three butterfly species and five mussel species) in the State of New Jersey. Of particular interest are freshwater mussels. At one time freshwater mussels were abundant in the streams of the area and were a major food source for native peoples. Parts of Oldmans and Raccoon Creeks provided suitable mussel habitat. Unfortunately, due to destruction of suitable aquatic habitats by dams and pollution, the native

mussel population has sharply declined, although they are still present in both creeks. Of those species on the New Jersey Endangered and Threatened list, one, the triangle floater, a freshwater mussel, is listed as threatened and has been identified as present in Oldmans Creek.

Vertebrates

Vertebrates are less numerous than invertebrates but their larger size makes them much more visible, and thus better studied and recorded. Fish species are fairly well documented, as are mammals. Birds that nest in the township are known, but migrants that depend on South Harrison's wet forests as stopover sites in which to rest and feed are not as thoroughly inventoried.

Mammals

Mammals appear to be abundant because they tend to be larger and live in habitats also ideal for human development. There are over 500 mammal species in New Jersey, of which only nine are listed as endangered and none are listed as threatened by the state. Some common mammals found in South Harrison Township include cottontail rabbits, eastern gray squirrels, skunks, little brown bats, raccoons, and white-tailed deer.

Management of white-tailed deer is an issue in New Jersey. While many residents prize the presence of mammalian life, deer often come into conflict with humans in suburban and agricultural areas. According to the US Department of Agriculture, deer cause more damage to agricultural crops than any other vertebrate wildlife species. Farmers in densely human-populated areas appear to be the most affected. Additionally, deer can devastate the understory of forests through overgrazing, destroying the growth of seedlings and young trees. Finally, as most motorists are aware, collisions between deer and automobiles frequently result in serious damage.

Controlling deer numbers has become increasingly difficult in New Jersey, primarily because suburban landscaping provides year-round food, which supports population growth, and because the principal method of culling the population – hunting – is not feasible in suburban environments.

To minimize human-deer conflicts, the New Jersey Agricultural Experiment Station recommends both lethal and non-lethal deer management options for community-based deer management programs. For example, municipalities can extend the hunting season, issue depredation permits to private landowners, engage in sharp shooting, and employ traps and euthanasia to reduce deer numbers. Alternatively, communities and private landowners can choose to apply non-lethal,



Source: Scott VanEtten
Hummingbirds can be found in
South Harrison Township

although more costly, deer management strategies such as installing reflectors and reducing

speed limits on rural roads to decrease deer-vehicle collisions, modifying habitat by planting bad tasting plants on commercial and residential properties, using taste-based and odor-based repellents, and employing traps and translocation techniques.

Birds

There are between 350 and 500 species of birds in New Jersey, which is an exceptional number given the state's small size. New Jersey is an important location for migratory birds heading south for the winter. Not only is the state an important "rest stop" for birds migrating to warmer climates in Central and South America, but also the New Jersey Atlantic Coast and the Delaware Bay are major parts of the Eastern Flyway (established migratory air route) in North America.

Common birds in South Harrison Township and Gloucester County are geese, ducks, vultures, woodpeckers, doves, swallows, crows, grackles, jays, robins, starlings, wrens, cardinals, finches, sparrows, and some hawks. The red-shouldered hawk, an endangered bird species; the Cooper's hawk, a threatened bird species; and other rare and endangered species have been sighted in the township. According to the Landscape Project, South Harrison contains suitable habitat for a variety of predatory birds including hawks, falcons, and eagles.



Source: DVRPC
Canada Geese are common in the State of New
Jersey as well as in South Harrison Township.

Another common bird is the Canada goose. The State of New Jersey has a "resident" Canada goose population of approximately 100,000 birds that no longer migrate to more southern locales, and may double in the next 5 to 10 years. While geese are a valuable component of the urban/suburban environment, providing enjoyable wildlife opportunities for the public, they can also cause property and environmental damage. However, removing geese or preventing them from residing in park areas is a difficult task. Because geese move freely, the most effective management solutions are best conducted at the community level. Canada geese are protected by the Migratory Bird Treaty Act. Therefore a

management program may require the US Department of Agriculture's approval and permits. Management techniques include planting shrubby vegetation around streams, lakes, and ponds to block waterfowl access, discouraging humans from feeding geese, and removing geese eggs and replacing with decoys.

Common Reptiles and Amphibians

Reptiles can be quite elusive when surveys attempt to document them. Some species, such as the Eastern box turtle, a species of special concern, have been well documented in South Harrison. Amphibians of some types are abundant, such as bullfrogs. Other species are rare because they depend on vernal ponds, as was discussed in the Surface Waters – Vernal Pools section of this document (page 36). The bog turtle, which is an endangered species, has been documented in South Harrison. Suitable habitats for this species are dwindling due to the loss of agricultural lands with wetlands and to pollution.

Fishes

When European settlers arrived in present-day Gloucester County, they encountered Native Americans who regularly fished along the inland streams and gathered shellfish in the Delaware River. Due to the unintended consequences of urban development, industrial advancement, and mechanized agriculture, the amount and diversity of aquatic life has decreased dramatically throughout most of New Jersey.

The New Jersey Division of Fish and Wildlife, under the Bureau of Freshwater Fisheries, monitors and actively aids the propagation, protection, and management of the state's freshwater fisheries. The bureau raises several million fish for stocking in suitable waterbodies, and conducts research and management surveys. Based on survey data supplied by the bureau, South Harrison's freshwater streams have been documented as containing the following fish: sunfish, blue gill, pickerel, pumpkinseed, Eastern mudminnow, common shiner, largemouth bass, perch, darter, and the American eel.

An additional 20 fish species are documented for South Harrison in the "Annotated Checklist and Distribution of New Jersey Freshwater Fishes..." by Rudolf G. Arndt (see Sources of Information). Both sets of records are included in the list of fish in **Appendix C: Vertebrate Animals Known or Probable in South Harrison Township.**

There are no known instances of recent fish sampling or fish advisories for the waterways in South Harrison Township, or for Algonkin and Harrisonville Lakes.

Endangered Vertebrates

According to the Natural Heritage Database and the Landscape Project, a significant number of rare wildlife species have been sighted in Harrison Township over the course of the past 100 years. Brief descriptions of a few such species and their preferred habitat, provided by the New Jersey Fish and Wildlife Service, follow.

The red-shouldered hawk (*Bueto lineatus*) is a soaring hawk about as big as a crow. The hawk requires mature wet woods such as riparian forests for breeding and mixed woodlands near old growth forests containing standing water for nesting. Red-shouldered hawks prefer a closed canopy of tall trees with an open sub-canopy and variable amounts of understory shrubs and seedlings. In southern

FEDERAL ENDANGERED SPECIES ACT*

An "Endangered" species is in danger of extinction throughout all or a significant portion of its range

A "Threatened" species is one that is likely to become endangered in the near future

NEW JERSEY ENDANGERED SPECIES ACT**

An "Endangered" species is in danger of immediate extinction within the state due to one of several factors: loss or degradation of habitat, over-exploitation, predation, competition, disease, or environmental pollution.

A "Threatened" species is one that may become endangered if environment conditions continue to deteriorate. It is vulnerable due to one of several factors: small population size, restricted range, narrow habitat affinities, or significant population decline.

A species of "Special Concern" is one that warrants special attention because of the evidence of population decline, environmental deterioration, or habitat modification that would result in becoming Threatened. Special Concern status also extends to species whose population size is unknown or unstudied.

* Definitions adapted from U.S. Fish and Wildlife Service,
"Listing a Species and Threatened or Endangered: Section 4 of the
Endangered Species Act." Washington, DC: February 2001.

** Definitions adapted from N.J. Division of Fish, Game, and
Wildlife, Endangered and Non-game Species Program, "Status
Definition." Trenton, NJ: April 2002.

New Jersey, these hawks are found in vast and contiguous freshwater wetlands, especially

hardwood or mixed wood/cedar swamps containing maple, black gum, sassafras, magnolia, and Atlantic white cedar. In South Harrison, agricultural fields or low-density residential tracts usually surround these areas. The red-shouldered hawk avoids nesting near residences, roads, and development. Habitat loss and declines in population in the Northeast have resulted in the listing of this species as endangered in New Jersey.

The bog turtle (*Clemmys muhlenbergii*) is an endangered species in many eastern states, including New Jersey, and is listed as threatened on the federal list. It is the smallest native turtle in the United States. Bog turtles lay their eggs in stream banks and cover them with vegetation for protection. These turtles are one of the most difficult animals to find, as they are rare, elusive, and often dwell on swamp bottoms where they bury themselves in several inches of mud to escape predators. Suitable habitats are dwindling as wetlands are destroyed for human settlement or by pollution. The greatest numbers of bog turtles in the nation are found in the wetland areas of agricultural lands in northwestern and southwestern New Jersey.

The upland sandpiper (*Bartramia longicauda*) is an endangered species in many eastern states, including New Jersey, New Hampshire, Massachusetts, Connecticut and Maryland. Upland sandpipers migrate in winter to warmer climates in South America and thus use New Jersey's fallow farm fields for stopovers en route. The bird species prefers grasslands, fallow agricultural fields, and pastureland that contain a mix of tall and short grasses and provide foraging habitat. The upland sandpiper population boomed in the 1800s, as agriculture was the dominant land use, but declined to the verge of extinction in the early 1900s, nearly wiped out by commercial hunters. Despite recovery in the 20th Century, since the 1950s upland sandpiper populations have declined again due to habitat loss, as agricultural land is replaced by suburban development. Despite federal protection under the Migratory Nongame Species Act, state listing as endangered, and national and local environmental groups' research interest, the upland sandpiper shows no signs of population recovery in the eastern United States although it is stable in other parts of the world.

See **Appendix C** for a list of *Vertebrate Animals Known or Probable in South Harrison Township*.

See **Appendix D** for a list of *State Endangered and Threatened Species*.

See **Appendix E** for a list of Rare Plant and Animal Species and Natural Communities Presently Recorded in the NJ Natural Heritage Database for South Harrison Township.

NATURAL HERITAGE DATABASE & NATURAL HERITAGE PRIORITY SITES

Natural Heritage Priority (NHP) Sites are areas designated by the New Jersey Division of Parks and Forestry's Office of Natural Lands Management as exemplary natural communities within the state that are critically important habitats for rare species. Preserving these areas is a top priority for efforts to conserve biological diversity in New Jersey.

Designation as a Natural Heritage Priority Site does not carry any specific requirements or restrictions on the land. Rather, the designation is made because of a site's high biological diversity value. Owners of NHP Sites are encouraged to become informed stewards of the property and to consider working with the local community or nonprofit groups to preserve the land permanently.



Source: DVRPC
Development on former farmland is reducing the availability of critical habitat for diverse plant and animal species, especially bird populations that nest and forage in grassland areas.

NHP designations are based on the records of the Natural Heritage Database, which lists documented sightings of endangered and threatened species. Information on particular sites may also be provided by the Nature Conservancy or by the NJDEP Endangered and Nongame Species Program, and especially through the latter agency's Landscape Project. With the creation of the Landscape Project, which identifies critical habitats for endangered and/or threatened animal species, the

designation of NHP Sites has changed. Previously, NHP Sites were designated because of the presence of endangered or threatened plant or animal species. Presently, this designation occurs only in areas that exhibit rare or threatened plant species and/or ecologic biodiversity. The Landscape Project is now the primary data source for identification of priority areas for animal species protection.

South Harrison Township borders one of only 410 NHP sites in New Jersey, the **Pancoasts Woods NHP Site**. This **NHP Site** is a wooded ravine located along a small stretch of Raccoon Creek's South Branch. The site contains the headwaters of Shivers Run and is all woodlands within the ravine. The surrounding agricultural fields limit this site's boundaries. The site contains a state-listed endangered plant species and is the historical location for several other state endangered and special concern plant species. It has a biodiversity rating of B4, meaning the area is of moderate significance either because it is a possible site of a globally rare species or a state imperiled species was documented on the site.

The Natural Heritage Database also lists for South Harrison several species of threatened and endangered plants and animals, or rare natural communities that have been found in the township. The sighting records for the plants (only) are shown on topographic maps. These indicate where the sightings occurred, although the map information is deliberately nonspecific. The principal locations with the rarest plant or community records are wide areas along Raccoon Creek's south branch and land area around Oldmans Creek and north to Harrisonville Road. The Natural Heritage Database's individual records of animals have been incorporated into the Landscape Project, but plant listings are not a basis for the modeling.

It is important to note that the Natural Heritage Database lists primarily those sightings that have been submitted to it, along with some ecological community data. It incorporates both historically and recently documented sightings. Areas without sightings may never have been surveyed. Conversely, land use in areas with sightings may have changed considerably over recent years, and the species once found there may be gone. Protection of threatened and endangered species could be improved by engaging in local surveys to update the database and regularly consulting records before any development is approved.

See Map 15: Landscape Project Habitat Priorities for the location of the NHP sites.



Source: DVRPC

Stream corridors, such as the portion of Oldmans Creek shown above, frequently provide habitat to myriad plant and animal species, making the protection of this resource very important.

THE BUILT ENVIRONMENT

POPULATION

The 1990 U.S. Census lists a population of 1,919 residents for South Harrison Township. By the 2000 Census, South Harrison's population had increased by 26 percent to 2,417 residents. DVRPC projections forecast 2,859 residents for South Harrison Township by 2005, and 3,161 by 2010. The largest population increase between 1990 and 2000 was a 59 percent increase in the number of people living in group quarters. The number of South Harrison residents aged 70 years old and older increased 78 percent within the decade, which could contribute to the significant growth of residents living in group quarters. During the same time period, the household population of the township increased by 487 persons, or 25 percent of the 1990 population.

According to 2000 U.S. Census data, the majority (93 percent) of South Harrison's housing units are single-family, owner-occupied homes. The southwest portion of the township is dominated by agricultural uses and very few residences. A large segment of residences are located in the area where CR 581 and CR 538 converge. Another concentration occurs along Woodstown Mullica Hill Road, north of Monroeville Road, and in the area of Ferrell Road in the southeast reaches of the township. Many of these homes are grouped in subdivision developments. With more housing units being approved each year, it is important that South Harrison officials carefully consider the location of these proposed developments and the impact they may have on the bucolic natural landscape characteristic of South Harrison.

According to the 2000 Census, 676 residents are under the age of 18, which is 28 percent of South Harrison's total population. Of those residents, 528 are children between the ages of 5 and 18. This age group represents those residents who are most physically active in the community and most likely to use public recreational facilities.

TRANSPORTATION

South Harrison Township is relatively accessible compared to other parts of rural southern New Jersey. U.S. Route 322 (Swedesboro Road/Mullica Hill Road), to the north of South Harrison, serves as a major east / west transportation route between Pennsylvania and the Atlantic City area. It has dramatically increased accessibility to other parts of the region from southern New Jersey. After Pennsylvania's I-476 extension was completed in the mid-1990s, traffic tripled on Route 322 as Pennsylvania residents utilized this linkage to Route 55 and shore towns on the southern New Jersey coast, while New Jersey residents now have access to Philadelphia's western suburbs and their commercial and office centers via the Commodore Barry Bridge. Throughout the last century, government agencies explored the possibility of expanding U.S. Route 322 into a freeway or turnpike spur, or building such a connector across land to the south of Route 322, such as in South Harrison Township. Each time, plans were abandoned because of the local community's protest.

The NJ Turnpike also serves as a significant transportation artery for the entire region. Exit 2 northwest of South Harrison in Woolwich provides access to and from South Harrison via Route 322 and Route 45 (Woodstown Road).

N.J. Route 45 is the main thoroughfare in South Harrison Township. It connects to U.S. 322 north of the township in Mullica Hill, and passes through South Harrison Township and Woodstown before intersecting with Kings Highway and terminating shortly thereafter in Salem County. County roads within the township include routes 538 (Franklinville Road), 581 (Commissioners Road), 605 (Woodstown Road), 607 (Tomlin Station Road), 617 (Mullica Hill Road), 668 (Swedesboro-Harrisonville Road) and 694 (Monroeville Road). These roads provide access and connections within the township and county and are remnants of past land uses that connected farming centers of activity. In many cases, these formerly rural routes struggle to handle the increasing volumes of traffic associated with the township's suburban growth. Smaller roads in the township are a mixture of old rural lanes and newer subdivision thoroughfares. There is no public transit in the township. However, buses run through neighboring municipalities.

HISTORIC RESOURCES

Although South Harrison Township does not have any properties on National and State Registers of Historic Places, protection and preservation of historic structures, lands, and views are of high importance to local residents.

The National Park Service and the New Jersey SHPO jointly administer the Certified Local Governments (CLG) program, which provides technical assistance and funding for community-based preservation efforts. Currently, neighboring Harrison Township is the only municipality in Gloucester County designated as a CLG. To participate, a municipality must maintain a historic preservation commission, survey local historic properties, provide opportunities for public participation in preservation activities, and develop and enforce local preservation laws. If a community becomes a CLG, it is eligible to draw on an exclusive pool of matching federal and state funds for program implementation, and rehabilitation work consistent with historic preservation standards.

Source: DVRPC
Historic homes are located throughout the Township, and line both sides of the street in Harrisonville.





There are also federal incentives for individuals, organizations, or firms who own historic properties and are interested in historic preservation. Interested parties can take advantage of the Rehabilitation Investment Tax Credit, a federal tax incentive to encourage the preservation and reuse of older income-producing properties, including offices, apartment buildings, and retail stores.

Investing in historic preservation efforts can provide municipalities with important and impressive returns. Private and public efforts to preserve and rehabilitate historic districts create attractive places to live, work, and play, and stimulate new investment in older residential and commercial centers. A historic district can become a regional draw for tourists and boutique customers. Furthermore, historic preservation maintains a municipality's character, distinctly separating it from other rural and suburban communities, for both new and established residents.

UTILITIES AND SERVICES

Drinking Water & Sewer Service

Most residences in South Harrison Township are supplied with drinking water by private wells. The only public drinking water wells in the township supply water to the Harrisonville Mobile Home Park. The public drinking-water wells that serve South Harrison residents are listed in **Table 14: Public Water Supply Wells** on page 59. An explanation of non-community wells is also found there, along with **Table 15: Public Non-Community Wells**. **Map 13: Public Water Supply Wells** shows their locations.

All residences and institutions in South Harrison utilize private sewer systems. There is no approved sewer service area in South Harrison Township.

Trash and Recycling



Source : GCIA website

A view from the roadway of the sanitary landfill located in South Harrison. It is owned and operated by Gloucester County Improvement Authority.

Municipal pickup service for trash and recycling is available in South Harrison. Trash is picked up weekly and recyclable items are collected with the trash on a biweekly basis. Bulk items or household appliances are picked up by South Harrison's Public Works Department by appointment. Residents drop off hazardous waste at the Gloucester County Solid Waste Center in South Harrison during household hazardous waste collection days.

South Harrrison Township is also host to the Gloucester County Solid Waste Complex, situated on a 540 acre tract of land located

along Monroeville Road (CR 694). This sanitary landfill is owned and operated by the Gloucester County Improvement Authority and accepts trash primarily from neighboring states and the counties in northern New Jersey, with Gloucester County contributing ash to this landfill location. Currently the active landfill and supporting structures utilize 20 percent (just over 100 acres) of the available area. The remainder of the site is undeveloped with parts of it serving as a grassland bird habitat, for stormwater management, and as a visual buffer. Discussions are currently underway to design an expansion of the landfill that will allow it to stay open at full capacity until 2031.

Education

South Harrison has its own elementary school, located at the intersection of Harrisonville Road and Woodstown Mullica Hill Road. South Harrison Elementary School educates over 300 students each year, providing education from the kindergarten level through the sixth grade. The school also has a gifted and talented program and an after-school program.

After completing sixth grade at the South Harrison Township School, children attend Middle School and High School at facilities in Woolwich, as part of the Kingsway Regional School District. This district serves South Harrison, East Greenwich, Logan, Swedesboro, and Woolwich Townships with enrollment in the 2006-2007 school year near 600 students at the Middle School, and close to 1,500 students at the High School.



Source: DVRPC
South Harrison Elementary School serves children in grades K-6.

Students may also attend Gloucester

County Vocational School District or one of the many private schools in Gloucester County. The New Jersey Regional Day School in Mannington provides special education for students from Cumberland, Gloucester and Salem counties. The school serves students ages 5 through 21. In the 2004-2005 school year², the school enrolled 52 students.

Parks and Recreation

Harrisonville Lake is the main recreation attraction for residents and visitors of South Harrison Township. Located on Harrisonville Lake Road, just south of Mullica Hill Road (CR 617), the water body stretches for 30 acres along the border of Gloucester and Salem counties and provides both recreation and wildlife habitat.

² The most recent data available from the NJ Department of Education for this school is for the 2004-2005 school year.

Stewart Park is situated at the eastern edge of Harrisonville Lake, and is the only public park in South Harrison Township. Residents also use the school grounds at the South Harrison Township School for recreation opportunities.

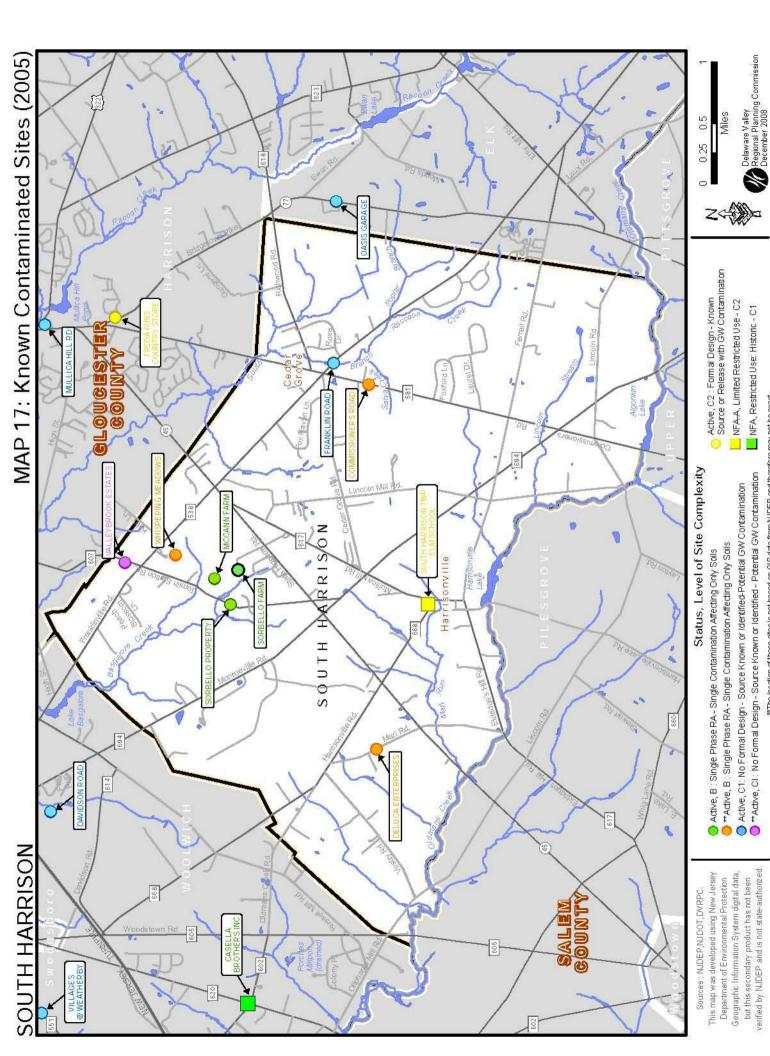
Map 16: Existing Open Space shows the location of vacant and preserved lands as well as parcels that are already developed and those properties owned by government entities.



Source: DVRPC
Stewart Park includes numerous recreation
amenities such as tennis courts and several
baseball fields.

This page left blank intentionally.

MAP 16: Existing Open Space (2008) **SOUTH HARRISON GLOUCESTER COUNTY** SOUTH HARRISON oxford Ln SALEM COUNTY PILESGROVE 6 Lincold P Sources: NJDEP, NJDOT, DVRPC and Bach Preserved Farmland Vacant Land County Farm - Assessed Associates. This map was developed using New Nonprofit Preserved Residential Jersey Department of Environmental Protection Municipality Approved Development Geographic Information System digital data, Public School Property Farmland Preservation (8years) Delaware Valley Regional Planning Commission December 2008 but this secondary product has not been State Harrisonville Fire Co. Church and Nonprofit Property Pending Preservation verified by NJDEP and is not state-authorized.



**The location of these sites is not based on GIS data from NJDEP and therefore may not be exact.

ENVIRONMENTAL ISSUES

KNOWN CONTAMINATED SITES

NJDEP's 2008 inventory of Known Contaminated Sites reported 448 contaminated sites in Gloucester County. Seven of these sites are located in South Harrison. See **Table 18: Known Contaminated Sites in South Harrison Township & Region.** See also **Map 17: Known Contaminated Sites (2005)**³.

The New Jersey *Known Contaminated Sites List* includes former factory sites, landfills, locations of current or former leaking underground storage tanks, sites where chemicals or wastes were once routinely discharged, and places where accidents have resulted in spills and pollution. Contamination may have affected soil, groundwater, surface water, or a combination of site conditions. The most dangerous sites, from a human health standpoint, can be listed as Superfund sites, which make them eligible for federal cleanup funds. Other sites are handled by state or individual programs, or through private funds.

Twenty-nine hazardous waste sites in Gloucester County have been nominated for the National Priority List. Eight of these sites are currently on the National Priority List, meaning they pose a major human health hazard and are in need of federal funds for cleanup. These sites are more commonly referred to as Superfund sites. None of these sites are in South Harrison Township. To learn more about a contaminated site, contact one of the lead agencies overseeing the case or visit the web site: http://www.state.nj.us/dep/srp/. Site Remediation and Waste Management, formerly known as the Site Remediation Program, is a program unit within NJDEP that provides financial aid and technical guidance in cleaning up the state's more serious contaminated sites that pose a danger to human health and the environment. SRWM maintains an inventory of 38,000 sites, of which 25,000 require no further remediation action. The bureaus within SRWM are listed below for easy reference:

Bureau	Acronym	Telephone No.	Bureau	Acronym	Telephone No.
Case Management	ВСМ	(609) 633-1455	Field Operation - Case Assignment Section	BFO-CA	(609) 292-2943
Construction	ВС	(609) 984-2991	Field Operations - Initial Notice	BFO-IN	(609) 633-0708
Emergency Response Region I	BER-I	(973) 669-3955	Field Operations - Northern Field Office	BFO-N	(973) 669-3960
Emergency Response Region II	BER-II	(609) 584-4130	Field Operations - Southern Field Office	BFO-S	(609) 584-4150
Environmental Evaluation, Cleanup, and Responsibility Assessment	BEECRA	(609) 777-0899	Fund Management, Compliance and Recovery	BFMCR	(609) 633-0719
Environmental Measurements and Site Assessment	EMSA	(609) 584-4280	Site Management	BSM	(609) 984-2990
Underground Storage Tanks	BUST	(609) 292-8761			

³ Due to the limited address information available at this time, not all known contaminated sites listed in Table 18 are shown in Map 17.

_

Table 18: Known Contaminated Sites in Harrison Township & Region

Site ID	Name	Address	Town	Status	Lead Agency*	Remedial Level*
	Private Property on					
291227	Commissioners Rd	Commissioners Rd	South Harrison	Active	BFO-S	В
283266	Deluca Enterprises	Marl Rd	South Harrison	Active	BFO-S	В
243288	McCann Farm	Tomlin Station Rd	South Harrison	Active	BFO-S	В
236421	Sorbello Property	Peppergrass Dr	South Harrison	Active	BFO-S	В
021679	South Harrison Twp Elem School	Mullica Hill Rd	South Harrison	Active	BOMM	C1 & C2
250707	Valleybrook Estates	E11' '11- D.1	C. d. H	A	DEO G	C1
259796	(Sorbello Farm)	Franklinville Rd	South Harrison	Active	BFO-S	C1
270104	Whispering Meadows	Franklinville Rd	South Harrison	Active	BFO-S	В
		RT 77				
030068	Oasis Garage	(Bridgeton Pk)	Harrison	Active	BSCM	C1
		RT 77	Harrison			
022936	Freda Ivins Country Store	(Bridgeton Pk)		Active	BSCM	C2
G000061924	Mullica Hill Rd	Mullica Hill Rd	Harrison	Active	BFO-S	C1
		Auburn Rd &				
245587	Villages @ Weatherby	Center Square Rd	Swedesboro	Active	BFO-S	C1
				NFA-E (Restricted		
168587	Casella Brothers Inc	Kings Hwy	Woolwich	Use)	BFO-S	В
243511	Davidson Rd	Davidson Rd	Woolwich	Active	BFO-S	C1

Source: NJDEP

Explanation of Codes

Code	Status	Lead Agencies
NFA-E	No further action for the entire site	
BFO-S		Bur. of Field Operations – Southern
BOMM		Bur. of Operation, Maintenance, and Monitoring
BSCM		Bureau of Southern Case Management (formerly BUST)

Explanation of Remedial Levels

Remedial Level	Explanation of Site Complexity
	A single-phase remedial action in emergency response; simple removal activities of contaminants; usually no impact to soil or groundwater.
C1	A remedial action with simple sites; one or two contaminants localized to soil and the immediate spill or discharge area.
C2	A remedial action with more complicated contaminant discharges; multiple site spills and discharges; more than one contaminant, with both soil and groundwater impacted or threatened.

^{*} See table below for explanations of Status, Lead Agencies, and Remedial Level

RADON

Radon is a radioactive gas that comes from the natural decay of uranium found in nearly all soils. It is invisible, odorless, and tasteless. It moves up through the ground to the air above, and into all types of homes through cracks and other holes in foundations. A build-up of radon-contaminated air (internal alpha particle exposure hazard) within a home can pose a long-term health hazard to residents, specifically for lung cancer. The only method of detection is to conduct a test for alpha particles in the air within a home. Fortunately, radon testing is inexpensive. All radon test results conducted in the state are reported to DEP by certified companies, which perform the tests or manufacture the test kits. This data is used to classify municipalities into a three-tier system, which identifies the potential for homes with indoor radiation problems.

NJDEP classifies municipalities into three categories – high (Tier 1), moderate (Tier 2), or low (Tier 3) – as to the risk of having high radon levels. South Harrison is listed as a Tier 2 municipality with moderate potential of having high radon levels in homes.

The criteria for a Tier 2 municipality designation is that 5 to 25 percent, of 25 or more homes tested, have radon concentrations greater than or equal to 4.0 picocuries per liter in air. The level at which homeowners should take immediate action is 4.0 picocuries per liter in air. If radon levels are high in a home, NJDEP suggests that the homeowner take the following actions: (1) prevent radon from entering the house by repairing cracks and insulation and (2) dilute radon concentrations currently in the house by installing a radon extraction system and/or frequently ventilating indoor air. NJDEP maintains www.njradon.org as an information source for concerned citizens. Free information packets are available upon request. All companies conducting radon testing and mitigations are certified by NJDEP and listed on their website.

HISTORIC PESTICIDES

New Jersey is one of the first states in the nation to address issues relating to toxic pesticide residuals, such as dichloro-diphenyl-trichloroethane (better known as DDT), arsenic, and lead that remain in the soil from past agricultural operations. In 1996, NJDEP convened a task force to study the extent of the historic pesticide problem in New Jersey and to develop strategies for protecting human health. The task force's findings were issued in an April 1999 report (see *Sources*). While the task force examined only 18 agricultural sites throughout New Jersey (one in East Greenwich, Gloucester County), it is estimated that 5 percent of the state's land area is impacted by residues from agricultural pesticides. The primary human health concern of residual contamination is the ingestion of contaminated soil. Therefore, small children who may ingest soil are at the greatest health risk. This issue may affect residents of homes and subdivisions built on former cropland and orchards. Homeowners can take precautions such as maintaining grass coverage and washing hands and toys after playing in exposed soil. Currently testing for historic pesticides is not required in South Harrison Township, although some developers may be willing to address this problem by voluntarily testing and removing the existing topsoil and bringing in clean topsoil before construction commences.

SOURCES OF INFORMATION

SECTION 1: INTRODUCTION

The New Jersey State Development and Redevelopment Plan. New Jersey State Planning Commission. Adopted March 1, 2001.

SECTION 2: HISTORY

Cammarota, Ann Marie T. Pavements in the garden: the suburbanization of southern New Jersey, adjacent to the city of Philadelphia, 1769 - to the present. Madison: FDU Press, 2001.

Chard, Ida M., Township of South Harrison: Centennial Anniversary, 1983.

Everts & Steward. Combination Atlas Map of Salem & Gloucester Counties New Jersey. Compiled, drawn and published from personal examination and surveys by Everts & Steward. Philadelphia, PA, 1876.

McMahon, William. South Jersey Towns. New Brunswick, NJ: Rutgers University Press, 1973.

Simpson, Hazel B. *Under Four Flags: Old Gloucester County 1686 – 1964: A History of Gloucester County New Jersey.*Woodbury, NJ, Board of Chosen Freeholders, Gloucester County, New Jersey, 1965.

Widmer, Kemble. *The New Jersey Historical Series, Vol. 19: The Geology and Geography of New Jersey.* Princeton, NJ: D. Van Nostrand Company, 1964.

SECTION 3: SOUTH HARRISON TOWNSHIP LOCATION, SIZE, AND LAND USE

Association of New Jersey Environmental Commissions (ANJEC) (www.anjec.org).

- Acting Locally: Municipal Tools for Environmental Protection. Mendham, NJ: ANJEC, 2002.
- The Environmental Manual for Municipal Officials. Mendham, NJ: ANJEC, 1998.

Delaware Valley Regional Planning Commission.

- Horizons: The Year 2025 Land Use and Transportation Plan for the Delaware Valley. Delaware Valley Regional Planning Commission. http://www.dvrpc.org/LongRangePlan/2025.htm
- Locally Funded Open Space Programs. http://www.dvrpc.org/planning/environmental/openspace/local.htm>
- A Teacher's Guide to the Watersheds of Gloucester County, Delaware Valley Regional Planning Commission, September 2004.
- Environmental Resource Inventory for the Township of Harrison, Delaware Valley Regional Planning Commission, April 2005.
- Environmental Resource Inventory for the Township of Mannington, Delaware Valley Regional Planning Commission, 2007.

Honachefsky, William B. *Ecologically Based Municipal Land Use Planning*. Boca Raton, FL: Lewis Publishers (CRC Press), 2000.

SECTION 4: NATURAL RESOURCES

Lewis, Jean C., Joseph J. Hochreiter Jr., Gary J. Barton, Jane Kozinski, and Frederick J. Spitz. *Hydrogeology of, and Ground Water Quality in, the Potomac–Raritan–Magothy Aquifer System in the Logan Township Region, Gloucester and Salem Counties, New Jersey.*

Mapping New Jersey's Vernal Ponds. Grant F. Walton Center for Remote Sensing and Spatial Analysis at Rutgers University. 5 August 2004 http://www.dbcrssa.rutgers.edu/ims/vernal/

Navoy, Anthony S. "Gloucester County Ground-Water Resources and Issues." *Watershed News Early Spring* 2001, The Newsletter of the Federation of Gloucester County Watersheds and the South Jersey Land Trust, Gloucester Co., April 2001. www.sjwatersheds.org.

New Jersey Department of Environmental Protection (NJDEP):

- Ambient Lake Monitoring Project. Bureau of Freshwater and Biological Monitoring. New Jersey Department of Environmental Protection. Division of Water Monitoring and Standards. http://www.state.nj.us/dep/wmm/bfbm/lakes.html.
- <www.state.nj.us/dep/gis> For Geographic Information System maps and table data.
- <www.state.nj.us/dep/landuse> For information on wetlands and flood hazard area regulations and permits.
- <www.dbcrssa.rutgers.edu/ims/vernal> For mapping and data on Vernal Pools.
- <www.state.nj.us/dep/dwq> To reach the Division of Water Quality.
- The Clean Water Book: Lifestyle Choices for Water Resource Protection, Trenton, NJ, 1997.
- A Homeowner's Manual for Septic Systems, Division of Water Quality, Bureau of Nonpoint Pollution Control. Trenton, NJ, 1999.

New Jersey Natural Resources Conservation Service. "New Jersey Soils of Statewide Importance," September 24, 1990, available online at www.nj.nrcs.usda.gov/technical/soils/njfarmindex.html

Rangelands West. *Overview of the Clean Water Act.* 27 Aug. 2004 http://ag.arizona.edu/agnic/policy/cwahome.html

South Harrison Township. *Natural Resources Inventory*, prepared by Associated Environmental Applications, Inc, 1991.

Tedrow, J.C.F. "Greensand and Greensand Soils of New Jersey: A Review." Rutgers Cooperative Extension, 2002.

U.S. Department of Agriculture.

- *Environmental Quality Incentives Program.* Natural Resources Conservation Service, <www.nrcs.usda.gov/programs/eqip/>
- *Environmental Quality Incentives Program.* Natural Resources Conservation Service, <www.nrcs.usda.gov/programs/crp/>
- *Soil Survey of Gloucester County, New Jersey*. Soil Conservation Service, in cooperation with N.J. Agricultural Experiment Station, Cook College, Rutgers, the State University, June 1962.
- Soil Survey Staff, Natural Resources Conservation Service. "Hydric Soils." Available online: http://soils.usda.gov/use/hydric/ (Accessed July 3, 2008).
- Soil Survey Staff, Natural Resources Conservation Service. "Soil Data Mart." Available online: http://soildatamart.nrcs.usda.gov/State.aspx (Accessed July 3, 2008).
- Soil Survey Staff, Natural Resources Conservation Service. "Soil Series Name Search." Available online: http://soils.usda.gov/technical/classification/osd/index.html (Accessed July 3, 2008).

United States Geological Society (USGS).

- Water Resources. Site Information for the Nation. http://waterdata.usgs.gov/nwis/si
- Water-Resources Investigations Report 90-4142. West Trenton, NJ, 1991.
- Watt, Martha K. *A Hydrologic Primer for New Jersey Watershed Management*. West Trenton, NJ: US Geological Survey, Water-Resources Investigation Report 00-4140. Available at http://nj.usgs.gov/publications/WRIR/00-4140.pdf
- Winter, Thomas, et al. Ground Water and Surface Water: A Single Resource. Denver, CO: US Geological Survey,
- Zapecza, Otto S. *Hydrogeologic Framework of the New Jersey Coastal Plain*. US Geological Survey Professional Paper 1404-B. Washington D.C: United States Government Printing Office, 1989.

South Harrison ERI 91 December 2008

SECTION 5: BIOLOGICAL RESOURCES

- Arndt, Rudolf G. "Annotated checklist and Distribution of new Jersey Freshwater Fishes, with comments on Abundance." *The Bulletin [of the] New Jersey Academy of Science*, V. 49, No. 1, Spring, 2004.
- Britton, Nathaniel, and Addison Brown. *An Illustrated Flora of the Northern United States and Canada*. New York: Dover, 1970.
- Brown, Lauren. Grasses: An Identification Guide. New York: Houghton Mifflin, 1979.
- Burton, Dr. Maurice, and Robert Burton, eds. *The International Wildlife Encyclopedia: Vol. 5.* New York: Marshall Cavendish. 1969.
- Caduto, Michael. *Pond and Brook: A Guide to Nature in Freshwater Environments*. Hanover: University Press of New England, 1990.
- Collins, Beryl Robichaud, and Karl H. Anderson. *Plant Communities of New Jersey: A Study in Landscape Diversity*. New Brunswick, NJ: Rutgers University Press, 1994.
- Commonwealth of Australia. Department of the Environment, Sport and Territories. *Biodiversity Series Paper No. 1: Biodiversity and its Value.* 1993.
- Dahl, T.E. Status and Trends of Wetlands in the Conterminous United States 1986 to 1997. Washington D.C.: US Department of the Interior, US Fish and Wildlife Service, 1991.
- Food and Agricultural Organization of the United States. *Biological Diversity in Food and Agriculture*. 22 July 2004 http://www.fao.org/biodiversity/index.asp
- Lane, Alexander. "The Birds Have Flown." Star-Ledger [Newark], 4 July 2004.
- Martin, Alexander, Herbert Zim, and Arnold Nelson. American Wildlife and Plants. New York: Dover, 1951.
- Martine, Christopher T. *Trees of New Jersey and the Mid-Atlantic States*. Jackson, NJ: NJ Department of Environmental Protection, Division of Parks and Forestry, New Jersey Forest Service, 2003.
- Maryland Department of Natural Resources, Wildlife and Heritage Services. *Swamp Pink*. By Johanna Thomas. 16 July 2004 <www.dnr.state.md.us/wildlife/swamppink.html>
- New Jersey Department of Environmental Protection, Division of Fish, Game, and Wildlife. *Governors Report on Deer Management in New Jersey*. NJDEP, October 2004.
- Niles, L. J., M. Valent, J. Tash, and J. Myers. *New Jersey's The Landscape Project: Wildlife Habitat Mapping for Community Land–Use Planning and Endangered species Conservation*. Project report. Endangered and Nongame Species Program, New Jersey Division of Fish & Wildlife, NJ Department of Environmental Protection, 2001.
- Nutty Birdwatcher. *Eastern Forests: Pine Barrens and Pinelands*. 30 Aug. 2004 http://www.birdnature.com/pines.html>
- Rutgers and New Jersey Agricultural Experiment Station. *Deer and People in New Jersey*. 14 October 2004 http://www.deer.rutgers.edu/
- State of Connecticut. Department of Environmental Protection. *Learn About CT's Wildlife*. 15 Aug. 2004 http://dep.state.ct.us/burnatr/wildlife/learn.htm

South Harrison ERI 92 December 2008

- Stokes, Donald, and Lillian Stokes. *Stokes Nature Guides: A Guide to Bird Behavior Vol. III.* New York: Little, Brown and Company, 1989.
- Stokes, Donald and Lillian Stokes. *Stokes Nature Guides: Animal Tracking and Behavior*. New York: Little, Brown and Company, 1986.
- Tyning, Thomas F. *Stokes Nature Guides: A Guide to Amphibians and Reptiles*. Boston, MA: Little, Brown, and Company, 1990.
- Union of Concerned Scientists. *Backgrounder: The Science of Biodiversity.* 26 July 2004 http://www.ucsusa.org/global_environment/archive/page.cfm?pageID=392>

U.S. Department of Agriculture.

- Important Trees of the Eastern Forest. Atlanta, GA: USDA, 1968.
- *A Community Based Approach to Dealing with Canada Goose Damage*. Animal Plant Health Inspection Service, September 1999.
- Controlling Canada Goose Damage. Animal Plant Health Inspection Service, September 1999.
- *New Jersey Annual Precipitation*. Natural Resources Conservation Service, Apr. 1998. 5 Aug. 2004 ftp://ftp.ftw.nrcs.usda.gov/pub/ams/prism/maps/nj.pdf

Wernert, Susan, et.al., eds. Reader's Digest: North American Wildlife. Pleasantville, NY: Reader's Digest, 1982.

The Xerces Society. *Why are Invertebrates Important?* 30 Aug. 2004 http://xerces.org/why_conserve_inverts.htm

Zim, Herbert and Alexander Martin. *Trees: A Guide to Familiar American Trees*. New York: Simon and Schuster, 1956.

SECTION 6: THE BUILT ENVIRONMENT

U.S. Census Bureau. *Your Gateway to Census 2000*. < http://www.census.gov/main/www/cen2000.html>

Philly Roads (and NYC Roads). *New Jersey Turnpike (I-95): Historic Overview*. 21 October 2004 ttp://www.nycroads.com/roads/nj-turnpike/

US 322 Freeway (New Jersey, unbuilt): Historic Overview. 21 October 2004. http://www.phillyroads.com/roads/US-322_NJ/

SECTION 7: ENVIRONMENTAL ISSUES

United States Environmental Protection Agency. Superfund http://www.epa.gov/superfund/. Accessed on 8/24/04.

New Jersey Department of Environmental Protection.

- Known Contaminated Sites. 10 August 2004 www.state.nj.us/dep/srp/kcs-nj/

CITATIONS

P.L. 93-205. Federal Endangered Species Act of 1973 (ESA).

P.L. 95-217. Federal Clean Water Act.

P.L. 96-510. Federal Comprehensive, Environmental Response, Compensations and Liability Act of 1980 (CERCLA).

P.L. 105-312. Federal Migratory Bird Treaty Act of 1918.

N.J.S.A. 13:1B-15.151 et seq. New Jersey Endangered Plant Species Act.

N.J.S.A. 23:2A et seq. New Jersey Endangered and Nongame Species Conservation Act of 1973.

N.J.S.A. 58:10A-1 et seq. New Jersey Water Pollution Control Act.

N.J.S.A 58:16A-50 et seq. New Jersey Flood Hazard Area Control Act.

N.J.A.C. 7:7A et seq. New Jersey Freshwater Wetlands Protection Act Rules.

N.J.A.C 7:8 et seq. Stormwater Management Rules

N.J.A.C. 7:9B-1.12. New Jersey Surface Water Quality Standards.

N.J.A.C. 7:9E. Private Well Testing Act

N.J.A.C. 7:13 et seq. New Jersey Flood Hazard Area Control.

N.J.A.C. 7:14A-2 et seq. New Jersey Pollution Discharge Elimination System – General Program Requirements.

N.J.A.C 7:15 et seq. Water Quality Management Planning Rule

N.J.A.C. 10:1B. Open Public Records Act of 2002

APPENDICES

- A: Possible Vernal Pools in South Harrison Township
- B: Private Well Testing Act
- C: Vertebrate Animals Known or Probable in the Township of South Harrison
- D: New Jersey State Endangered and Threatened Species
- E: Rare Plant and Animal Species and Natural Communities Presently Recorded in the NJ

Natural Heritage Database for South Harrison Township

This page left blank intentionally.

APPENDIX A: POSSIBLE VERNAL POOLS IN SOUTH HARRISON TOWNSHIP

ID Number	X (UTM)	Y (UTM)	Vernal?			
Coordinates						
12375ocp	477874	4394627	Certified			
12376ocp	477924	4394615	Certified			
2653ocp	478114	4394189	Not surveyed			
2654ocp	475771	4395283	Not surveyed			
2655ocp	478029	4396349	Not surveyed			
2656оср	479237	4392238	Not surveyed			
2657оср	479084	4392179	Not surveyed			
2658ocp	478930	4392158	Not surveyed			
2659оср	478989	4392156	Not surveyed			
2660оср	478947	4392046	Not surveyed			
2661ocp	479139	4392030	Not surveyed			
2662ocp	478912	4392251	Not surveyed			
2663оср	480003	4391634	Not surveyed			
2664ocp	480122	4391684	Not surveyed			
2665ocp	480209	4391614	Not surveyed			
2666оср	480608	4391620	Not surveyed			
2667оср	480511	4391537	Not surveyed			
2668оср	481409	4392495	Not surveyed			
2669оср	481599	4393267	Not surveyed			
2671ocp	480867	4391483	Not surveyed			
2672ocp	476213	4395145	Not surveyed			
2681ocp	478304	4393479	Not surveyed			
2682ocp	479217	4391940	Not surveyed			
2683оср	479280	4391950	Not surveyed			
2684оср	479211	4391991	Not surveyed			
2685ocp	479331	4392014	Not surveyed			
2686оср	479740	4392015	Not surveyed			
2687оср	479909	4391986	Not surveyed			
2688оср	480045	4392075	Not surveyed			

ID Number	X (UTM)	Y (UTM)	Vernal?				
Coordinates							
2695оср	480530	4390969	Not surveyed				
2696оср	480484	4390893	Not surveyed				
2697оср	480471	4390657	Not surveyed				
2698оср	480098	4390437	Not surveyed				
2699оср	479924	4391004	Not surveyed				
2700оср	479718	4390967	Not surveyed				
2701ocp	479691	4390791	Not surveyed				
2702ocp	479767	4390848	Not surveyed				
2703оср	479935	4390754	Not surveyed				
2704оср	479986	4390752	Not surveyed				
2705оср	479366	4390668	Not surveyed				
2706оср	479395	4390760	Not surveyed				
2707оср	481192	4392988	Not surveyed				
2708оср	481133	4392998	Not surveyed				
2745ocp	475916	4393390	Not surveyed				
2769оср	475913	4395469	Not surveyed				
4415ocp	478975	4392934	Not surveyed				
4416ocp	478931	4392801	Not surveyed				
4417ocp	478679	4392147	Not surveyed				
4418ocp	478731	4392065	Not surveyed				
4419ocp	478860	4392069	Not surveyed				
4420ocp	478971	4392000	Not surveyed				
4421ocp	478757	4392302	Not surveyed				
4422ocp	478703	4392282	Not surveyed				
4425ocp	481355	4393107	Not surveyed				
4426ocp	481558	4393068	Not surveyed				
4427ocp	481296	4392162	Not surveyed				
4438ocp	481319	4395525	Not surveyed				

Source: Rutgers University Center for Remote and Spatial Sensing Analysis

This page left blank intentionally.

APPENDIX B: PRIVATE WELL TESTING ACT

The Private Well Testing Act (N.J.S.A. 58:12A-26 et seq.), passed in 2002, and administered by NJDEP, requires that well water be tested for contaminants when properties served by certain types of drinking water wells are sold or leased. The law does not prohibit the sale of property if the water fails one or more drinking water test standards. Rather, the fundamental goal of the PWTA is to ensure that purchasers and lessees of properties served by private potable wells are fully aware of the quality of the untreated drinking water sources prior to sale or lease. The state law allows the buyer and seller to determine which party will pay for the test, as well as what actions, if any, need to be taken if test results indicate a contaminant is present in the water above an applicable standard. However, individual county health rules may mandate that certain actions are required in order for a real estate transaction to be finalized.

The PWTA program requires that water be tested for primary contaminants (health-based) and secondary parameters (aesthetic characteristics). Primary contaminants are contaminants that may cause a potential health risk if consumed on a regular basis above the established maximum contaminant level (MCL). New Jersey regulates 18 primary contaminants, five more than federal EPA requirements. Primary contaminants include bacteriological (fecal coliform and E.

coli); Volatile Organic Compounds (VOCs); inorganics (arsenic, lead, mercury, and nitrates); and Radiological (radium decay) substances. A certified laboratory must collect a water sample at a point before the water goes through any treatment. This sample represents the condition of the ground water in the aquifer, which may be different from water out of a kitchen faucet. Property owners may choose to also have the tap water tested to assure that filters or treatments are working effectively.

The PWTA program requires tests for three naturally occurring secondary parameters: pH, iron, and manganese. Secondary drinking water standards address aesthetics such as corrosivity, taste, and color, and testing for these parameters determines if water is suitable for laundering, plumbing, and showering. For example, due to the nature of soils and geology in southern New Jersey, the ground waters tend to be acidic (pH below 7), while ground waters in the northern part are neutral (pH=7) to basic (pH above 7). If the pH is too low (less than 6.5) water has a bitter metallic taste, and causes corrosion of pipes and fixtures. If the pH is too high (greater than 8.5) the water has a slippery feel, it tastes like soda, and deposits can form on plumbing fixtures.

Test results are reported by the lab to the person who requested the testing, to NJDEP, and to the local health

Volatile Organic Compounds regulated by NJDEP

- Benzene
- Carbon Tetrachloride
- meta-Dichlorobenzene
- ortho-Dichlorobenzene
- para-Dichlorobenzene
- 1, 1-Dichloroethane
- 1, 2-Dichloroethane
- 1, 1-Dichloroethylene
- *cis* 1, 2-Dichloroethylene
- *trans* 1, 2-Dichloroethylene
- 1, 2-Dichloropropane
- Ethylbenzene
- Methyl tertiary butyl ether
- Methylene Chloride
- Monochlorobenzene
- Naphthalene
- Styrene
- 1, 1, 2, 2-Tetrachloroethane
- Tetrachloroethylene
- Toluene
- 1. 2. 4-Trichlorobenzene
- 1, 1, 1-Trichloroethane
- 1, 2, 2-Trichloroethane
- Trichloroethylene
- Vinyl Chloride
- Xylenes (Total)

authority. Suspicious or unexpected results are neither confirmed nor verified by NJDEP. Local health authorities will investigate suspect results, if necessary.

In February 2004, NJDEP released an online report summarizing the initial well test results reported to the agency during the PWTA program's first six months (September 2002 to March 2003). Results for 5,179 wells are included, which represent approximately 1 percent of private wells used as potable water supplies in New Jersey. The compilation of water test results is organized by county and municipality but does not include the names of specific property owners, their addresses, or well locations, because releasing that information is prohibited by law. About 92 percent of the 5,179 wells passed all the required (health-based) standards, with the exception of lead. Of the 8 percent (417 wells) of wells sampled that exceeded the maximum contaminant level for primary contaminants, the most common reason for failure statewide was nitrate (inorganics), followed by fecal coliform (bacteriological), and VOCs. Nitrates are found in groundwater due to a number of factors, including natural deposits, runoff from fertilizer, leaching from septic tanks, and from sewage pipes.

More wells in northern New Jersey were found to have fecal coliform or E. coli bacteria than in southern New Jersey. The northern/southern difference is probably due to the different geology in these regions. Northern New Jersey is characterized by limestone subject to solution cavities, fractured bedrock, or gravel water-bearing zones, while the southern part of the state is composed mainly of coastal plain sand and gravel, which appears to provide better protection of groundwater from fecal contaminants.

For those wells in the counties where mercury testing is required, 14 wells failed for mercury. Nine southern counties, including Burlington, Camden, Gloucester, and Salem, are required to test for mercury, which has been linked to neurological problems. The test results for Gloucester County, South Harrison are summarized in the table below.

Summary of PWTA Test Results for Gloucester County (September 2002 – March 2003)							
Municipality	# Wells	Total # Wells over the MCL*	Fecal coliform/ E. coli	Nitrate	Mercury	Any VOC** over the MCL	
South Harrison Township	14	0	0	0	0	0	
Gloucester County Totals	288	22	2	11	3	37	

^{*} MCL – Maximum Contaminant Level, set as the limit of a particular substance allowable to achieve a water quality standard

Source: NJDEP, Division of Science, Research, and Technology (DSRT)

^{**} VOC – Volatile Organic Compound.

APPENDIX C: VERTEBRATE ANIMALS KNOWN OR PROBABLE IN THE TOWNSHIP OF SOUTH HARRISON

Animal	Habitat	Location
Mammals	Habitat	Location
	All Habitats	Throughout
Opossum Short-tailed Shrew	Woodlands	Throughout
Eastern Mole	Uplands	ě
Star-nosed Mole	*	Throughout Cossional
Little Brown Bat	Uplands	Throughout; Occasional
	Uplands	Throughout
Eastern Pipistrel	Uplands	Throughout
Eastern Cottontail	All Habitats	Throughout; Common
Eastern Chipmunk	Woodlands	Throughout
Woodchuck	Woodlands and Fields	Throughout
Gray Squirrel	Woodlands	Throughout; Common
White-footed Mouse	Woodlands	Throughout
Jumping Mouse	Fields	Throughout
Meadow Vole	Open Fields	Throughout
Red-backed Vole	Woodlands	Throughout
Muskrat	Wetlands	Throughout
Brown Rat	Wetlands, Homes, Farms	Throughout
House Mouse	Homes and residential areas	Throughout
Red Fox	All Habitats	Throughout
Raccoon	All Habitats	Throughout; Common
Long-tailed Weasel	Wetlands	Throughout
Striped Skunk	Uplands	Throughout; Common
White-tailed Deer	All Habitats	Throughout; Common
Mink	Wetlands	Throughout
Coyote	Woodlands and Fields	Throughout
Birds		
Great Blue Heron	Open Marsh, Lake Edges	Throughout
Great Egret	Open Marsh, Lake Edges	Throughout
Snowy Egret	Open Marsh, Lake Edges	Throughout
Green-backed Heron	Open Marsh, Lake Edges	Throughout
Mute Swan	Open Water	Large Lakes
Snow Goose	Winter Migrant in Fields	Open farms
Canada Goose	Open Water, Fields	Throughout
Wood Duck	Forested Wetlands	Throughout
Green-winged Teal	Wetlands	Winter Migrant
Black Duck	Marsh, Lakes	Throughout
Mallard	Wetlands	Throughout
Gadwall	Open Water	Winter Migrant
Blue-winged Teal	Wetlands	Winter Migrant
Northern Shoveler Duck	Open Water	Winter Migrant
Ring-necked Duck	Open Water	Winter Migrant Winter Migrant
Greater & Lesser Scaup	Open Water	Winter Migrant Winter Migrant
Bufflehead	Open Water	Winter Migrant Winter Migrant
Darricheau	Open water	vv inter iviigialit

Animal	Habitat	Location
Hooded Merganser	Open Water	Winter Migrant
Ruddy Duck	Open Water	Winter Migrant
Black Vulture	Open fields	Throughout
Turkey Vulture	All Habitats	Throughout
Osprey	Open Water	Lakes and ponds
Northern Harrier	Open Fields	Throughout
Sharp-shinned Hawk	Woodlands	Throughout
Cooper's Hawk	Woodlands	Throughout
Red-shouldered Hawk	Wetland Forests	Throughout; Endangered
Broad-winged Hawk	Woodlands	Throughout
Red-tailed Hawk	All Habitats	Throughout
American Kestrel	Open Fields	Throughout
Ringed-neck Pheasant	Old Fields, Farms	Released; Throughout
Wild Turkey	Woodlands	Throughout
Bobwhite	Old Field, Woodlands	Throughout
Killdeer	Bare Ground, Lake Edges	Throughout
Lesser Yellowlegs	Lake Edges	Throughout
Solitary Sandpiper	Lake Edges	Throughout
Spotted Sandpiper	Lake Edges	Throughout
American Woodcock	Wetland Forests	Throughout
Laughing Gull	Open Water, Parking Lots	Summer Visitor
Ring-billed Gull	Open Water, Parking Lots	Throughout
Herring Gull	Open Water, Dumps	Winter Visitor
Rock Dove	Houses and Bridges	Residential areas
Mourning Dove	Woodlands	Throughout; Common
Black-billed Cuckoo	Woodlands	Occasional
Yellow-billed Cuckoo	Woodlands	Throughout
Barn Owl	Farmland	Throughout
Eastern Screech Owl	Woodlands	Throughout
Great Horned Owl	Woodlands	Throughout
Barred Owl	Wetland Forests	Wooded Wetlands
Saw-whet Owl	Wetland Forests	Wooded Wetlands
Common Nighthawk	Upland Woodlands	Summer Night Sky
Chimney Swift	Bridges, House Chimneys	Residential areas
Ruby-throated		
Hummingbird	Woodlands and Fields	Throughout
Belted Kingfisher	Wetlands	Throughout
Red-headed Woodpecker	Upland Forest	Raccoon Creek forests
Red-bellied Woodpecker	Woodlands	Throughout
Yellow-bellied Sapsucker	Woodlands	Fall Migrant
Downy Woodpecker	Woodlands	Throughout
Hairy Woodpecker	Woodlands	Throughout
Northern Flicker	Woodlands	Throughout; Common
Wood Pee-wee	Woodlands	Upland Woods
Eastern Phoebe	Woodlands	Throughout
Great Crested Flycatcher	Woodlands	Upland Woods
Eastern Kingbird	Fields, Farmland	Throughout

Animal	Habitat	Location
Purple Martin	Open Fields, Wetlands	Agricultural areas
Tree Swallow	Wetlands	Throughout
Barn Swallow	Buildings, Bridges	Throughout
Blue Jay	Woodland	Throughout; Common
American Crow	All Habitats	Throughout; Common
Carolina Chickadee	Woodlands	Throughout; Common
Eastern Tufted Titmouse	Woodlands	Throughout; Common
White Breasted Nuthatch	Woodlands	Throughout
Brown Creeper	Woodlands	Throughout
Carolina Wren	Edge of Woodlands	Edges; Yards
House Wren	Edge of Woodlands	Throughout
Golden and Ruby crowned		
Kinglets	Woodlands	Winter Migrant
Eastern Bluebird	Edge of Woodlands	Throughout
Wood Thrush	Woodlands	Throughout
American Robin	All Habitats	Throughout; Common
Catbird	Edge of Woodlands	Throughout
Mockingbird	Edge of Woodlands	Throughout; Common
Brown Thrasher	Woodlands	Throughout
Cedar Waxwing	Old Fields, Young Woodlands	Throughout
Starling	All Habitats	Residential areas; Pest
White Eyed Vireo	Woodlands	Throughout
Philadelphia Vireo	Woodlands	Migrant
Red-eyed Vireo	Woodlands	Wetland Forests
Yellow Warbler	Upland Forest	Throughout
Chestnut-sided Warbler	Woodlands	Migrant
Black-throated Blue		
Warbler	Woodlands	Migrant
Yellow-rumped Warbler	Woodlands	Throughout
Pine Warbler	Woodlands	Throughout
Prairie Warbler	Shrubby Areas	Throughout
Palm Warbler	Pine Woodlands	Throughout
Black and White Warbler	Pine Woodlands	Migrant
American Redstart	Rich Woodlands	Throughout
Ovenbird	Woodlands	Throughout
Yellowthroat	Shrubby Areas	Throughout
Scarlet Tanager	Woodlands	Throughout
Cardinal	Edge of Woodlands	Throughout; Common
Indigo Bunting	Edges of Old Fields	Throughout
Chipping Sparrow	Woodlands	Throughout
Field Sparrow	Old Fields	Throughout
Song Sparrow	Old Fields	Throughout
White-throated Sparrow	Woodlands	Winter Migrant
Dark-eyed Junco	Woodlands	Winter Migrant
Common Grackle	All Habitats	Throughout; Common
Brown-headed Cowbird	Open Areas	Throughout; Pest
Orioles: Orchard and	Woodlands	Throughout

Animal Habitat		Location	
Baltimore			
House Finch	Open Areas	Throughout	
Pine Siskin	Woodlands	Winter Migrant	
American Goldfinch	Open Areas, Old Fields	Throughout	
House Sparrow	Old Fields	Residential areas; Common	
Reptiles			
Bog Turtle	Muddy Agricultural Fields/Wetlands	Endangered	
Common Snapping Turtle	Ponds and Lakes	Throughout	
Stinkpot Turtle	Wetlands	Throughout	
Spotted Turtle	Freshwater Wetlands and Ponds	Throughout	
Eastern Box Turtle	Uplands	Throughout	
Red-bellied Turtle	Lakes and Ponds	Throughout	
Eastern Painted Turtle	Lakes and Ponds	Throughout	
Northern Fence Lizard	Uplands	Throughout	
Northern Water Snake	Wetlands	Throughout	
Garter Snake	All Habitats	Throughout	
Eastern Ribbon Snake	Wetlands	Throughout	
Southern Ring neck Snake	Woodlands	Throughout	
Northern Black Racer	Edge of Woodlands	Throughout	
Rough Green Snake	Woodlands	Throughout	
Black Rat Snake	All Habitats	Throughout	
Amphibians			
Red-backed Salamander	Woodlands	Throughout	
Fowlers Toad	Uplands	Throughout	
Spring Peeper	Wetlands	Throughout	
Bull Frog	Lakes and Ponds	Throughout	
Green Frogs	Wetlands	Throughout	
Wood Frog	Woodlands	Throughout	
Southern Leopard Frog	Wetlands	Throughout	
Fishes			
American Brook Lamprey	Streams	Throughout	
Sea Lamprey	Rivers and Streams	Possible	
American Eel	All Waters	Throughout	
Alewife	Rivers and Streams	Possible	
Goldfish	Streams and Lakes	Throughout	
Golden Shiner	Streams and Ponds	Throughout	
Satinfin Shiner	Streams	Throughout	
Common Shiner	Streams	Throughout	
Comely Shiner	Streams	Probable	
Bridle Shiner	Rivers and Streams	Rare	
Spottail Shiner	Rivers and Streams	Throughout	
Common Carp	Rivers, Streams, and Lakes	Throughout	
Eastern Silvery Minnow	Rivers and Streams	Throughout	
Fallfish	Streams	Possible	
White Sucker	Streams	Throughout	
Creek Chub-sucker	Streams	Throughout	
Brown Bullhead	River, Lakes and Streams	Throughout	

Animal Habitat		Location
Yellow Bullhead	River, Lakes, and Streams	Possible
Tadpole Madtom	Lakes and Streams	Throughout
Redfin Pickerel	Streams, Lakes, and Ponds	Throughout
Chain Pickerel	Lakes and Streams	Throughout
Eastern Mudminnow	Streams	Throughout
Pirate Perch	Streams	Throughout
Banded Killifish	Streams and Ponds	Probable
White Perch	Rivers, Streams, Lakes, and Ponds	Throughout
Mud Sunfish	Streams and Swamps	Probable
Bluespotted Sunfish	Streams and Ponds	Throughout
Redbreast Sunfish	Lakes and Streams	Probable
Bluegill	All Waters	Throughout
Pumpkinseed	All Waters	Throughout
Large mouth Bass	Lakes, ponds	Throughout
Black Crappie	Lakes, ponds	Throughout
Tessellated (Johnny)		
Darter	Streams	Probable
Swamp Darter	Swamps	Probable
Yellow Perch	Streams	Probable

Source: Modified version of Table 11 of the *Environmental Resource Inventory for Franklin Township, Gloucester County New Jersey*. Fish data obtained from NJ Division of Fish & Wildlife, Bureau of Fisheries and from Arndt, Rudolf G. "Annotated Checklist and Distribution of New Jersey Freshwater Fishes..." See Biological Resources in Sources of Information.

This page left blank intentionally.

APPENDIX D: NEW JERSEY ENDANGERED AND THREATENED SPECIES

Birds					
End	angered	Threatened			
American Bittern	Botaurus lentiginosos	Bobolink	Dolichonyx oryzivorus BR		
Eagle, bald	Haliaeetus leucocephalus BI **	R Eagle, bald	Haliaeetus leucocephalus NB **		
Falcon, peregrine	Falco peregrinus	Hawk, Cooper's	Accipiter cooperii		
Goshawk, northern	Accipiter gentilis BR	Hawk, red-shouldered	Buteo lineatus NB		
Grebe, pied-billed	Podilymbus podiceps*	Night-heron, black-crowned	Nycticorax nycticorax br		
Harrier, northern	Circus cyaneus BR	Night-heron, yellow-crowned	Nyctanassa violaceus		
Hawk, red-shouldered	Buteo lineatus BR	Knot, red	Calidris canutus BR		
Owl, short-eared	Asio flammeus BR	Osprey	Pandion haliaetus BR		
Plover, piping	Charadrius melodus**	Owl, barred	Strix varia		
Sandpiper, upland	Batramia longicauda	Owl, long-eared	Asio otus		
Shrike, loggerhead	Lanius ludovicianus	Rail, black	Laterallus jamaicensis		
Skimmer, black	Rynchops niger BR	Skimmer, black	Rynchops niger NB		
Sparrow, Henslow's	Ammodramus henslowii	Sparrow, grasshopper	Ammodramus savannarum BR		
Sparrow, vesper	Pooecetes gramineus BR	Sparrow, Savannah	Passerculus sandwichensis BR		
Tern, least	Sterna antillarum	Sparrow, vesper	Pooecetes gramineus NB		
Tern, roseate	Sterna dougallii**	Woodpecker, red-headed	Melanerpes erythrocephalus		
Wren, sedge	Cistothorus platensis				
	Re	ptiles			
End	angered	Threatened			
Rattlesnake, timber	Crotalus h. horridus	Snake, northern pine	Pituophis m. melanoleucus		
Snake, corn	Elaphe g. guttata	Turtle, Atlantic green	Chelonia mydas**		
Snake, queen	Regina septemvittata	Turtle, wood	Clemmys insculpta		
Turtle, bog	Clemmys muhlenbergii**				
Atlantic hawksbill	Eretmochelys imbricata**				
Atlantic leatherback	Dermochelys coriacea**				
Atlantic loggerhead	Caretta caretta**				
Atlantic Ridley	Lepidochelys kempi**				
,	<u> </u>	hibians			
End	angered	Threatened			
Salamander, blue-spotted	Ambystoma laterale	Salamander, eastern mud	Pseudotriton montanus		
Salamander, eastern tiger	Ambystoma tigrinum	Salamander, long-tailed	Eurycea longicauda		
Treefrog, southern gray	Hyla chrysocelis	Treefrog, pine barrens	Hyla andersonii		

Mammals					
Enda	ngered	Threate	ned		
Bat, Indiana	Myotis sodalis**	N/A			
Bobcat	Lynx rufus				
Whale, black right	Balaena glacialis**				
Whale, blue	Balaenoptera musculus**				
Whale, fin	Balaenoptera physalus**				
Whale, humpback	Megaptera novaeangliae**				
Whale, sei	Balaenoptera borealis**				
Whale, sperm	Physeter macrocephalus**				
Woodrat, Allegheny	Neotoma floridana magister				
Fishes					
Enda	ngered	Threatened			
Sturgeon, shortnose	Acipenser brevirostrum**	N/A			
	Invert	ebrates			
Enda	ngered	Threatened			
Beetle, American burying	Nicrophorus mericanus**	Elfin, frosted (butterfly)	Callophrys irus		
Beetle, northeastern beach tiger	Cincindela d. dorsalis**	Floater, triangle (mussel)	Alasmidonta undulata		
		Fritillary, silver-bordered			
Copper, bronze	Lycaena hyllus	(butterfly)	Bolaria selene myrina		
Floater, brook (mussel)	Alasmidonta varicosa	Lampmussel, eastern (mussel)	Lampsilis radiata		
Floater, green (mussel)	Lasmigona subviridis	Lampmussel, yellow (mussel)	Lampsilis cariosa		
Satyr, Mitchell's (butterfly)	Neonympha m. mitchellii**	Mucket, tidewater (mussel)	Leptodea ochracea		
Skipper, arogos (butterfly)	Atrytone arogos arogos	Pondmussel, eastern (mussel)	Ligumia nasuta		
Skipper, Appalachian grizzled (butterfly)	Pyrgus wyandot	White, checkered (butterfly)	Pontia protodice		
Wedgemussel, dwarf	Alasmidonta heterodon**				

^{**} Also on the federal Endangered and Threatened list

APPENDIX E: RARE PLANT AND ANIMAL SPECIES AND NATURAL COMMUNITIES PRESENTLY RECORDED IN THE NJ NATURAL HERITAGE DATABASE FOR SOUTH HARRISON TOWNSHIP

Scientific name	Common Name	Federal Status*	NJ Status*	State Rank**
	Vascular Plants			
Carex frankii	Frank's Sedge			S3
Carex prairea	Prairie Sedge			S2
Croton willdenowii	Elliptical Rushfoil			S2
Helonias bullata	Swamp-pink	LT	Е	S3
Phlox maculata var maculata	Spotted phlox			S3
Polygonum hydropiperoides var. opelousanum	Opelousas Water-pepper			S2
Rhynchospora scirpoides	Long-beak Bald-rush			S2
Sphenonpholis pensylvanica	Swamp oats			S2
Vernonica glauca	Broad-leaf ironweed		Е	S1
Vertebrates				
Bartramia longicauda	Upland Sandpiper		Е	S1B
Buteo lineatus	Red-shouldered hawk		Е	S1, S2
Clemmys muhlenbergii	Bog turtle	LT	Е	S2

* Key to Federal and State Status Codes

LT	Formally listed as threatened
E	Endangered species – one whose prospects for survival within the state are in immediate
	danger due to one or many factors.

** Key to State Element Rank

S1	Critically imperiled in NJ because of extreme rarity (5 or fewer occurrences or very few		
	remaining individuals or acres).		
S2	Imperiled in NJ because of rarity (6 to 20 occurrences).		
S3	Rare in state with 21 to 50 occurrences. Includes elements which are widely distributed		
	but with small populations/acreage, or with restricted distribution but locally abundant.		
В	Refers to the breeding population in the state		
В	Refers to the breeding population in the state		

CAUTIONS AND RESTRICTIONS ON NATURAL HERITAGE DATA

The quantity and quality of data collected by the Natural Heritage Program is dependent on the research and observations of many individuals and organizations. Not all of this information is the result of comprehensive or site-specific field surveys. Some natural areas in New Jersey have never been thoroughly surveyed. As a result, new locations for plant and animal species are continuously added to the database. Since data acquisition is a dynamic, ongoing process, the Natural Heritage Program cannot provide a definitive statement on the presence, absence, or condition of biological elements in any part of New Jersey. Information supplied by the Natural Heritage Program summarizes existing data known to the program at the time of the request regarding the biological elements or locations in question. They should never be regarded as final statements on the elements or areas being considered, nor should they be substituted for on-site surveys required for environmental assessments. The attached data is provided as one source of information to assist others in the preservation of natural diversity.

This office cannot provide a letter of interpretation or a statement addressing the classification of wetlands as defined by the Freshwater Wetlands Act. Requests for such determination should be sent to the DEP Land Use Regulation Program, P.O. Box 401, Trenton, NJ 08625-0401.

The Landscape Project was developed by the Division of Fish & Wildlife, Endangered and Nongame Species Program to map critical habitat for rare animal species. Some of the rare species data in the Landscape Project is in the Natural Heritage Database, while other records were obtained from other sources. Natural Heritage Database response letters will list all species (if any) found during a search of the Landscape Project. However, any reports that are included with the response letter will only reference specific records if they are in the Natural Heritage Database. This office cannot answer any inquiries about the Landscape Project. All questions should be directed to the DEP Division of Fish and Wildlife, Endangered and Nongame Species Program, P.O. Box 400, Trenton, NJ 08625-0400.

This cautions and restrictions notice must be included whenever information provided by the Natural Heritage Database is published.



SOUTH HARRISON TOWNSHIP PLANNING/ZONING BOARD

RESOLUTION NO: R-08- 24

RESOLUTION ADOPTING THE ENVIRONMENTAL RESOURCE INVENTORY AS A COMPONENT OF THE 2008 MASTER PLAN

WHEREAS, pursuant to N.J.S.A. 40:55D-28, the South Harrison Township Planning/Zoning Board, hereinafter the "Board" has jurisdiction to prepare, and after public hearing, to adopt an Environmental Resource Inventory as a component of the 2008 Master Plan to guide the use of lands within South Harrison Township; and

WHEREAS, an Environmental Resource Inventory was prepared by the Delaware Valley Regional Planning Commission with input from the Board and public; and

WHEREAS, a notice of a hearing on adoption of the Environmental Resource Inventory as a component of the 2008 Master Plan was published in the Gloucester County Times; was given to the Clerk of each adjoining municipality by certified mail; and was given to the Gloucester County Planning Board by personal service or by certified mail not less than ten (10) days prior to the public hearing; and

WHEREAS, a copy of the Environmental Resource Inventory was on file and available for public inspection at least ten (10) days before the public hearing during normal business hours in the Municipal Building; and

WHEREAS, a public hearing was held on July 28, 2008, which hearing was continued to and concluded on August 11, 2008; and

WHEREAS, the Board made the following findings and conclusions based thereon:

Findings

- The Environmental Resource Inventory will guide the use of lands within South Harrison
 Township in a manner which promotes the general welfare.
 - 2. The Environmental Resource Inventory is an important component of the 2008 Master Plan. Conclusions
- The Environmental Resource Inventory should be adopted by the Board as a component of the 2008 Master Plan.

NOW, THEREFORE, BE IT RESOLVED by the South Harrison Township Planning/Zoning Board that the Environmental Resource Inventory attached hereto be and hereby is adopted by the South Harrison Township Planning/Zoning Board as a component of the 2008 Master Plan.

BE IT FURTHER RESOLVED by the South Harrison Township Planning/Zoning Board that a notice advising of the adoption of the Environmental Resource Inventory as a component of the 2008 Master Plan shall be published in the Gloucester County Times.

BE IT FURTHER RESOLVED by the South Harrison Township Planning/Zoning Board that a copy of the Environmental Resource Inventory shall be provided to the Gloucester County Planning Board together with written notice of the adoption of the Environmental Resource Inventory as a component of the 2008 Master Plan together with a copy of the within resolution.

BE IT FURTHER RESOLVED by the South Harrison Township Planning/Zoning Board that written notice of the adoption of the Environmental Resource Inventory as a component of the 2008 Master Plan together with a copy of the within resolution shall be sent to the municipal clerk of each adjoining municipality who may on behalf of the governing body of each such municipality request a copy of the Environmental Resource Inventory.

ADOPTED by the South Harrison Township Planning/Zoning Board at a meeting held on September 8, 2008 as a memorialization of the motion adopted by the South Harrison Township Planning/Zoning Board

to adopt the Environmental Resource Inventory as a component of the 2008 Master Plan on August 11, 2008.

ATTEST:

SOUTH HARRISON TOWNSHIP PLANNING/ZONING BOARD

By: Mew Maytegack

Celeste Keen, Secretary

By: Marc Nagtegaal, Chairperson

On the motion to memorialize the adoption of the Environmental Resource Inventory as a component of the 2008 Master Plan, _____ members voted yes; ____ members voted no and ____ members abstained.

DELAWARE VALLEY REGIONAL PLANNING COMMISSION

Publication Abstract

Title: Environmental Resource Inventory for the Township of South Harrison, Gloucester County, New Jersey Date Published: Publication No.

December 2008

08035

Geographic Area Covered: South Harrison Township, Gloucester County, New Jersey

Key Words: Conservation, conservation planning, endangered species, environment, environmental resource inventory, environmental commission, Gloucester County, master planning, natural resources, South Harrison Township, threatened species, wildlife.

ABSTRACT

This publication documents the natural and community resources of South Harrison Township, Gloucester County, New Jersey. The natural resource information includes descriptions, tables and maps of land use; soils; steep slopes; drinking water aquifers and wells; surface waters including watersheds, streams, lakes, wetlands, and floodplains; impacts on water resources; groundwater; vegetation including forests and grasslands; animal communities; threatened and endangered species; NJ Landscape Project, Natural Heritage Priority Sites; and known contaminated sites. Community resources that are briefly described include population, transportation, township utilities and services, historic resources, and protected open space and farmland. A short history of the community is also included.

For More Information Contact:

Delaware Valley Regional Planning Commission 190 North Independence West Philadelphia, PA 19106-1572

Phone: 215-592-1800 Fax: 215-592-9125 Internet: www.dvrpc.org

Staff Contacts:

Stan Contacts.	Direct i fiorie.	Lilian
Kelly Rossiter, Project Manager	215-238-2890	krossiter@dvrpc.org
Suzanne McCarthy, Manager, Environmental Planning	215-238-2934	smccarthy@dvrpc.org
Guinevere Pascale, GIS Analyst	215-238-2932	gpascale@dvrpc.org

Direct Phone:

Email





Delaware Valley Regional Planning Commission 190 N. Independence Mall West 8th Floor Philadelphia, PA 19106-1520 215.592.1800 www.dvrpc.org