Emma Project Wildlife and Habitat Impact Assessment

Prepared for:

FREEPORT-MCMORAN в

Freeport-McMoRan Tyrone Inc. PO Box 571 - Tyrone, New Mexico 88065

Prepared by: WestLand Engineering & Environmental Services, Inc. 1750 S. Woodlands Village Boulevard - Flagstaff, Arizona 86001 +1 928-225-2218

WestLand Project Number: 0269.22

October 22, 2021



Table of Contents

1.	INTRODUCTION AND BACKGROUND1
2.	PROJECT DESCRIPTION
3.	ENVIRONMENTAL SETTING
	3.1. Geography2
	3.2. Climate
	3.3. Soils
	3.4. Vegetation Communities
	3.5. Special or Unique Habitat Features
	3.6. Land Use
4.	WILDLIFE SPECIES
	4.1. Anticipated and Observed Species
	4.1.1. Birds
	4.1.2. Mammals9
	4.1.3. Reptiles and Amphibians9
	4.2. Threatened and Endangered Species
5.	ANTICIPATED IMPACTS
	5.1. Construction and Operations
	5.2. Reclamation
6.	REFERENCES

Tables

Table 1.	Observed Plant Species and Their Relative Abundance in the Assessment Area (Table	2 (
	from GSA 2021)	. 5
Table 2.	Species Observed in the Vicinity of the Assessment Area	10

Figures

(follow text)

- FIGURE 1. VICINITY MAP
- FIGURE 2. AERIAL OVERVIEW
- FIGURE 3. EMMA PROJECT COMPONENTS

Attachments

ATTACHMENT A. BIOLOGICAL EVALUATION FOR THE EMMA-OAK GROVE PROJECT

1. INTRODUCTION AND BACKGROUND

Freeport-McMoRan Tyrone Inc. (Tyrone) has proposed the Emma Expansion Project (the Project) on privately held lands south of and adjacent to the existing Tyrone Operations (**Figure 1**). The Project includes the development of a several components typical of an open-pit copper mine including waste rock stockpiles, haul road infrastructure, power and water distribution infrastructure, and stormwater management facilities, in addition to the open pit itself. The Project will require a permit revision to the existing Tyrone Operations under Tyrone Mining Act Permit Number GR010RE. This wildlife and habitat impact assessment is being completed to conform to New Mexico Mining Act (NMMA) and New Mexico Administrative Code (NMAC) requirements for permit modifications at existing mining operations.

Numerous studies of the geographical area surrounding the existing Tyrone Operations have been conducted as part of previous environmental reviews of the mining operations. Many of these studies include portions of the area of the proposed Emma Expansion Project. The information presented in this assessment draws upon and summarizes many of these previous studies and incorporates new data from studies and surveys conducted specifically to support the Project. Information on the actions proposed under the Project are taken from the permit application for GR010RE submitted to the Mining and Minerals Division (MMD), as well as preliminary review of the Emma Expansion Project Closure/Closeout Plan (CCP, to be submitted at a later date) developed by Golder Associates Inc. (Golder; Golder 2021b), and are used to assess potential Project impacts on wildlife and wildlife habitat. In keeping with the NMMA and NMAC requirements for new units at existing mining operations, this assessment includes a description of wildlife and wildlife habitat at and surrounding the proposed Project and an analysis of the impact of the mining operation on that wildlife and wildlife habitat.

2. PROJECT DESCRIPTION

The Emma Expansion Project is located south of and immediately adjacent to the southern portions of the existing Tyrone Operations in Grant County, New Mexico. The footprint of the proposed Project includes approximately 422 acres (the Project Area). The Project would modify the existing Tyrone Mine Permit and Design Limit Boundary to include an additional 336 acres (the Assessment Area; **Figure 2)** for the construction of the Emma Pit, EMW Waste Stockpile, Southern Emma Haul Road, and other supporting infrastructure. Although the Project includes some additional components, such as the 6HW Waste stockpile, these components are located within the previous disturbance footprint of the existing Tyrone Operations and, as such, will have no additional impacts to wildlife or wildlife habitat not previously considered under the current Tyrone Mining Act Permit.

The proposed permit revision for the Project specifically includes the following actions and components:

- Construction, operation, and reclamation of the new Emma Pit
- Construction, operation, and reclamation of the new EMW Waste stockpile
- Construction, operation, and reclamation of the new Southern Emma Haul Roads
- Installation of instrumentation, utilities and access for various operational, monitoring, closure and post-closure uses, including but not limited to, geotechnical instrumentation and monitoring facilities; power distribution; Emma Pit dewatering; communications; and access to facilities and components.

The general configuration of these components and other associated facilities are shown on **Figure 3**. The effects of the construction, operation, and reclamation of these components on wildlife and wildlife habitat within and adjacent to the Project Area is described in the sections below.

3. ENVIRONMENTAL SETTING

The information presented in this assessment draws upon and summarizes many of the studies conducted as part of previous environmental reviews of the existing Tyrone mining operations. Many of these studies, including those conducted for National Environmental Policy Act (NEPA) review by federal land management agencies, include portions of the current Assessment Area. This assessment also incorporates new data from studies and surveys conducted specifically to support the Project, such as the rare plant survey conducted by Geosystems Analysis, Inc. (GSA; GSA 2021) and the Biological Evaluation completed by WestLand Engineering & Environmental Services, Inc. (WestLand; WestLand 2021). Both of these documents are included in **Attachment 1** of this report. The summary of the environmental setting sourced from these documents generally follows the format and nomenclature provided in the CCP (Golder 2021b), with additional supporting information added as appropriate.

3.1. Geography

The Assessment Area includes portions of Sections 25, 26, 35, and 36 of Township 19 South, Range 15 West of the New Mexico Meridian (**Figure 1**). The Project is located in the Burro Mountains, within the Basin and Range province (USGS 2009), approximately 1,000 feet (ft) south of the Continental Divide. The site is located at an elevation ranging from about 6,000 ft to 6,300 ft, and is dissected by a few ephemeral drainages, including Oak Grove Wash, which trend generally southwest to northeast across the Assessment Area.

3.2. Climate

Temperature data are available from the National Oceanic and Atmospheric Administration (NOAA) Cooperative Station in Silver City, NM (WRCC 2020). Climatic conditions are characterized by warm summers (87.5° F average temperature in July, the hottest month), mild winters (50.8° F average temperature in January, the coldest month) and low precipitation. The average annual precipitation in Silver City is approximately 16 inches (WRCC 2020), falling primarily as rain during the monsoon season from July through October. Snow may fall between November and March.

3.3. Soils

General data for soils within the Assessment Area were obtained from the Natural Resources Conservation Service (NRCS) digital soil survey data (NRCS 2020). As reported in the CCP (Golder 2021b), Daniel B. Stephens and Associates, Inc. (DBS&A) conducted site-specific soil surveys at Tyrone in 1997 (DBS&A 1997) and found soils generally in keeping with the NRSC designations. GSA included a summary characterization of the soils within the Assessment Area as part of the rare plant survey (GSA 2021) conducted for the Assessment Area. Golder (2021a) recently completed a detailed soil survey that verified the soil conditions described below.

As reported by NRCS and summarized by GSA (2021), soils within the Assessment Area are predominantly rock outcrop associations (84% of the total area), including: Santana-Rock outcrop complex, 15 to 35% slopes (34.2% of the site); Santa Fe-Rock outcrop complex, 20 to 45% slopes (33.9% of the site); Gaddes-Santa Fe outcrop complex, 15 to 45% slopes (12.2% of the site); and Santana-Rock outcrop complex, 1 to 25% slopes (3.2% of the site). These soil types comprise alluvial fans, hillslopes, terraces, mountain slopes and ridges and all are derived of mixed alluvium and/or colluvium derived from igneous, metamorphic, and sedimentary rock. Soils described for the Assessment Area align with observed field conditions and the mapped terrain, which is a variable mix of steep hillslopes, terraces and ridges with most slopes ranging 15 to 45%, and few slopes less than 15%.

The remaining soils are loam types (16% of the site by area), including: Lonti gravelly loam, 15 to 35% slopes (9.7% of the site), Lonti gravelly clay loam, 0 to 8% slopes (2.6% of the site); Manzano loam, 1 to 3 % slopes (3.9% of the site). Manzano loam comprises drainageways, intermittent streams, and valley floors, and is found in the bottom tiers of Oak Grove Creek. The loams in this type are derived from mixed alluvium and/or residuum from weathered sandstone and shale. Lonti loam types comprise pediments and hillslopes, and like the outcrop types described above, are derived from alluvium and/or colluvium derived from igneous, metamorphic, and sedimentary rock. These soil types are present on the eastern edge of the Assessment Area, as slopes begin to level out and grade into the adjacent desert grassland.

3.4. Vegetation Communities

Several paradigms exist for the description and classification of vegetation communities, and previous environmental evaluations of the Assessment Area have utilized different paradigms. The 1994 Mining Operations Site Assessment (Dames & Moore 1994) for the Tyrone Mine described the vegetation in the northern end of the current Assessment Area using classifications mapped by Brown and Lowe (1977) and data from a draft Biological Assessment prepared by Dames & Moore (1996). Based on these data, the Dames & Moore described vegetation between the existing Tyrone Operations and Oak Grove Creek within the current Assessment Area as being an ecotone of Pinon-Juniper Woodland and Chaparral (Dames & Moore 1994).

GSA (2021) described the vegetation communities in the Assessment Area using both Environmental Protection Agency (EPA) Eco-Regions delineations (EPA 2021) and vegetation communities as defined by Brown (1994). The EPA Eco-Regions delineations identify the Assessment Area as falling within a band of Madrean Lower Montane Woodlands that serves as a transition zone between the Chihuahuan Desert and Montane Coniferous Forest Eco-Regions (USEPA 2021). Similarly, Brown (1994), characterizes the site as Madrean Evergreen Woodland, dominated by alligator juniper (*Juniperus deppeana*), piñon pine (*Pinus edulis*) and oak (*Quercus spp.*), with elements of Interior Chapparal as indicated by a scattering of manzanita (*Arctostaphylos pungens*), sotol (*Dasylirion wheeleri*), and Wright's silktassel (*Garrya wrighti*). Plant species and characteristics observed during the GSA site visit in the Assessment Area support the ecoregion designation. The most common tree species documented include gray oak (*Quercus grisea*), Emory oak (*Q. emoryi*), piñon pine, and alligator juniper. Common understory species included broom snakeweed (*Gutierriezia sarothrae*), mountain mahogany (*Cercocarpus montanus*), Wright's silktassel, Wright's buckwheat (*Eriogonum wrightii*), shrub live oak (*Quercus turbinella*), three-leaf sumac (*Rhus trilobata*), catclaw mimosa (*Mimosa biuncifera*), Carruth's sagebrush (*Artemisia carruthii*), and black grama (*Bouteloua eriopoda*).

In describing the vegetation in the Assessment Area, the CCP (Golder 2021b) cites vegetation designations as described by DBS&A (1997) from surveys conducted for Tyrone in 1997 as part of previous closure/closeout studies. These designations include alluvial grasslands, piedmont scrub savannas, and mountain slope mixed evergreen woodlands (Golder 2021b) that mirror the other descriptions of the Assessment Area vegetation as being a transitional community between desert grasslands and evergreen woodlands. The soil-vegetation associations following these designations for the Assessment Area and other lands surrounding the Tyrone Operations are shown in *Figure 2-8* of the CCP (Golder 2021b).

There are no plants listed or proposed for listing as threatened or endangered under the Endangered Species Act (ESA) that have any potential to occur in the Assessment Area (GSA 2021, WestLand 2021). Survey of the Assessment Area by GSA did not identify any plant species designated as rare by the New Mexico Rare Plant Technical Council (NMRPTC), which includes plants identified as endangered by the

State of New Mexico. The GSA survey report is included as *Appendix C* of **Attachment 1**. GSA (2021) developed a list of the 114 plant species encountered during survey of the Assessment Area and their relative abundance. This list is presented in **Table 1** below.

Scientific Name	Common Name	Relative Abundance
Relative Abunda	ince: A=Abundant; C=Common; U=U	ncommon; S=Sparse
	Trees	
Juglans major	Arizona walnut	S
Juniperus deppeana	alligator juniper	С
Pinus edulis	piñon pine	С
Prunus serotina	chokecherry	S
Quercus emoryi	Emory oak	С
Quercus grisea	gray oak	А
	Shrubs	
Agave parryi	Parry's agave	S
Ageratina herbacea	fragrant snakeroot	U
Arctostaphylos pungens	manzanita	U
Atriplex canescens	fourwing saltbush	U
Baccharis pteronioides	yerba de pasmo	С
Brickellia californica	California brickellbush	С
Coryphantha vivipara	Arizona spiny star	S
Cylindropuntia spinosior	cane cholla	U
Dasylerion wheeleri	sotol	U
Ericameria laricifolia	turpentine bush	S
Ericameria nauseosa	rubber rabbitbrush	С
Cercocarpus montanus	Mountain mahogany	С
Fallugia paradoxa	Apache plume	С
Eriogonum wrightii	Wright's buckwheat	С
Garrya wrightii	Wright's silktassel	С
Gutierriezia sarothrae	broom snakeweed	А
Isocoma tennuisecta	burroweed	U
Lonicera albiflora	western white honeysuckle	S
Lycium pallidum	pale wolfberry	S
Mimosa biuncifera	catclaw mimosa	А
Nolina microcarpa	beargrass	U
Opuntia chlorotica	pancake pricklypear	U
Quercus turbinella	shrub live oak	С
Rhus trilobata	three-leaf sumac	С
Yucca bacata	banana yucca	U
Yucca elata	soaptree yucca	U
	Forbs	•
Acmispon (syn.= Lotus) wrighti	i Wright's deervetch	U

Table 1. Observed Plant Species and Their Relative Abundance in the Assessment Area (Table 2 from GSA 2021).

Scientific Name	Common Name	Relative Abundance
Ambrosia acanthicarpa	flat-spine burr-ragweed	U
Argemone pleiacantha	Southwestern pricklypoppy	U
Artemisia carruthii	Carruth's sagebrush	A
Artemisia dracunculus	tarragon	U
Artemisia ludoviciana	silver sagewort	U
Astragalus mollossimus	woolly locoweed	U
Bahia absinthifolia	hairyseed bahia	S
Baileya multiradiata	desert marigold	S
Cirsium neomexicanum	New Mexico thistle	U
Comandra umbellata	bastard toadflax	S
Croton texensis	doveweed	S
Cryptantha cinerea	James' cryptantha	S
Cucurbita foetidissima	buffalo gourd	S
Dalea sp.	prairie clover	S
Datura wrightii	sacred datura	S
Dieteria asteroides	fall tansy-aster	С
Dyssodia papposa	fetid marigold	U
Bouchera sp.	rockcress	U
Brickellia eupatorioides	false boneset	U
Brickellia floribunda	Chihuahuan brickellbush	U
Brickellia lemmonii	Lemmon's brickellbush	U
Chaetopappa ericoides	rose heath	U
Erigeron neomexicanus	New Mexico fleabane	S
Eriogonum alatum	winged buckwheat	S
Eriogonum jamesii	James' buckwheat	U
Eriogonum polycladon	sorrel buckwheat	S
Euphorbia albomarginata	whitemargin spurge	S
Euphorbia revoluta	threadstem spurge	S
Euphorbia serpillifolia	thyme-leaf sandmat	S
Evolvulus sericeus	silver dwarf morningglory	S
Glandularia bipinnatifida	Dakota mock vervain	U
Grindelia arizonica	Arizona gumweed	U
Heliomerus longifolia	longleaf false goldeneye	U
Heterotheca subaxillaris	camphorweed	U
Hymenopappus filifolius	fineleaf hymenopappus	U
Hymenothrix wrightii	Wright's thimblehead	U
Hymenoxys richardsonii	pingue	U
Lactuca serriola	prickly lettuce	U
Lappula occidentalis	flatspine stickseed	U
Lepidium sp.	pepperweed	S
Machaeranthera tanacetifolia	tanseyleaf tansyaster	U
Marrubium vulgare	horehound	S

Scientific Name	Common Name	Relative Abundance
Mentzelia multiflora	Adonis blazingstar	S
Mentzelia pumila	dwarf mentzelia	S
Noccaea fendleri	alpine pennycress	U
Packera neomexicana	New Mexico groundsel	U
Pectis angustifolia	lemonscent	S
Pectis filipes	five-bract chinchweed	S
Penellia micrantha	mountain cross	S
Penstemon barbatus	beardlip penstemon	S
Penstemon linarioides	toadflax beardtongue	S
Physaria sp.	bladderpod	S
Plantago patagonica	woolly plantain	S
Salsola tragus	Russian thistle	U
Senecio flaccidus	threadleaf groundsel	S
Solanum elaeagnifolium	silverleaf nightshade	S
Sonchus asper	spiny-leaf sow-thistle	S
Sphaeralcea digitata	juniper globemallow	S
Sphaeralcea fendleri	Fendler's globemallow	S
Sphaeralcea laxa	caliche globemallow	S
Stephanomeria pauciflora	brownplume wirelettuce	S
Verbascum thapsus	common mullein	U
Verbesina encelioides	golden crownbeard	S
Xanthisma gracile	grass-leaf sleepy daisy	U
Xanthisma spinulosum	lacy sleepy daisy	S
Zinnia grandiflora	Rocky Mountain zinnia	U
-	Graminoids	
Aristida purpurea	purple threeawn	С
Bothriochloa barbinodis	cane bluestem	U
Bouteloua curtipendula	sideoats grama	С
Bouteloua eriopoda	black grama	Α
Bouteloua gracilis	blue grama	С
Bouteloua hirsuta	hairy grama	U
Carex sp.	sedge	S
Festuca arizonica	Arizona fescue	U
Muhlenbergia emersleyi	bullgrass	С
Muhlenbergia longiligula	long-tongue muhly	U
Muhlenbergia torreyi	ring muhly	S
Piptochaetium fimbriatum	piñon ricegrass	S
Schizachyrium scoparium	little bluestem	S
Scleropgoon brevifolius	burro grass	S
Sporobolus cryptandrus	sand dropseed	С
Relative Abunda	ance: A=Abundant; C=Common; U=I	Uncommon: S=Sparse

3.5. Special or Unique Habitat Features

There are no known natural special or unique habitat features within the Assessment Area, including intermittent or perennial streams, wetlands, springs, or other aquatic sites. There is one manmade unique habitat feature within the Assessment Area: a historic mining shaft. This shaft measures approximately 20 ft tall by 15 ft wide by 10 ft deep and has some potential to serve as roosting habitat for bat species.

WestLand biologists visited the Assessment Area on June 2, 2021, to assess the suitability of this abandoned mine feature as bat habitat. During the assessment, WestLand did not find any evidence of current use by bats, but the feature may be suitable as a temporary roost for some bat species. The shaft is located to the southeast of the proposed Emma Pit and is not located within the footprint of any mine operations as currently proposed in the CCP (Golder 2021b). As the shaft is a historic mine feature, the shaft location may be protected under state or federal cultural resource laws regarding public distribution of cultural resource information. The location of the shaft is included as Isolated Manifestation (IM) 6 on *Figure 4* of the Class III cultural resources inventory (Chamorro 2021) for the Assessment Area, previously provided to the Mining and Minerals Division (MMD).

3.6. Land Use

The land comprising the Assessment Area, all privately held, has historically been and is currently used for livestock grazing, mining, timber and fuel wood harvesting, recreation, and wildlife habitat, with grazing as the predominant use. Current surrounding land uses include private residences, grazing, mining, and recreation (Golder 2021b).

4. WILDLIFE SPECIES

4.1. Anticipated and Observed Species

Information on anticipated and observed wildlife species is based on previous surveys undertaken at the Tyrone Operations in general and studies conducted specifically to support the Project. Wildlife species in the vicinity of the Tyrone Operation are representative of those biotic communities found in southwestern New Mexico and described in Section 3.4 above. Wildlife anticipated to occur in the vicinity of the Assessment Area includes large and small mammals, diverse species of birds (both on a seasonal and residential basis), reptiles, and amphibians. There are no perennial streams or rivers, wetlands, or springs located within the Assessment Area and, as such, no organisms requiring the sustained presence of water, including fish, have any potential to occur within the Assessment Area. A complete list of the observed species is presented in **Table 2**.

4.1.1. Birds

Surveys conducted to support previous assessments of the Tyrone Mine documented the presence of more than 60 bird species in the vicinity of the Tyrone Mine (DBS&A 1997; Metric Corporation 1993, 1996; Dames & Moore 1994). These avian species included Gambel's quail (*Callipepla gambelii*), acorn woodpecker (*Melanerpes formicivorus*), bridled titmouse (*Baeolophus wollweberi*), juniper titmouse (*Baeolophus ridgwayi*), spotted towhee (*Pipilo maculatus*), and Steller's jay (*Cyanocitta stelleri*). In general, birds likely to be in the vicinity of the Assessment Area are representative of most North American orders of birds with the exception of marine and aquatic species (Dames & Moore 1994). Larger birds may include several species of hawks and owls that may forage in habitats surrounding the Assessment Area.

4.1.2. Mammals

Mammals identified in the project record that have been observed in the Assessment Area or vicinity include smaller species such as chipmunk (*Eutamias* spp.), Townsend's big-eared bat (*Corynorhinus townsendii*), white-throated woodrat (*Neotoma albigula*), rock squirrel (*Otospermophilus variegatus grammurus*), and desert cottontail (*Sylvilagus audubonii*). Larger species that have been reported or observed include coyote (*Canis latrans*), gray fox (*Urocyon cinereoargenteus*), mountain lion (*Felis concolor*), black bear (*Ursus americanus*), black-tailed jack rabbit (*Lepus californicus*), javelina (*Pecari tajacu*), mule deer (*Odocoileus hemionus*), and white-tailed deer (*Odocoileus virginianus couesi*).

4.1.3. Reptiles and Amphibians

The herpetofauna of the Assessment Area vicinity may include small species of lizards, small to mediumsized snakes, and toads (Dames & Morre 1994). As water sources are extremely limited within the Assessment Area, there is little to no potential for amphibians to occur. Surveys of seeps, springs, ponds, tanks, and other surface water features conducted in 2010 to support environmental review for the Tyrone Mine did encounter bullfrogs (*Rana catesbeiana*) and crevice spiny lizard (*Sceloporus poinsettii*) in the vicinity of the Assessment Area (Tierra EC 2010).

Scientific Name	Common Name
Mar	nmals
Canis latrans	coyote
Corynorhinus townsendii	Townsend's big-eared bat
Eutamias spp.	chipmunk
Geomys sp.	pocket gopher
Lepus californicus	black-tailed jackrabbit
Neotamias dorsalis	cliff chipmunk
Neotoma albigula	white-throated woodrat
Odocoileus hemionus	mule deer
Odocoileus virginianus couesi	Coues' white-tailed deer
Otospermophilus variegatus grammurus	rock squirrel
Pecari tajacu	javelina
Puma concolor	mountain lion
Sylvilagus audubonii	desert cottontail rabbit
Urocyon cinereoargenteus	common gray fox
Ursus americanus	black bear
В	irds
Accipiter cooperii	Cooper's hawk
Antrostomus vociferus	Eastern whip-poor-will
Aphelocoma woodhouseii	Woodhouse's scrub jay
Archilochus alexandri	black-chinned hummingbird
Baeolophus ridgwayi	juniper titmouse
Baeolophus wollweberi	bridled titmouse
Bubo virginianus	great horned owl
Buteo jamaicensis	red-tailed hawk
Callipepla gambelii	Gambel's quail
Cardellina pusilla	Wilson's warbler
Cathartes aura	turkey vulture
Catherpes mexicanus	canyon wren
Chondestes grammacus	lark sparrow
Chordeiles acutipennis	lesser nighthawk
Chordeiles minor	common nighthawk
Contopus pertinax	greater pewee
Corvus corax	common raven
Cyanocitta stelleri	Steller's jay
Dryobates scalaris	ladder-backed woodpecker
Empidonax sp.	Hammond's or dusky flycatcher
Falco sparverius	American kestrel
Geococcyx californianus	greater roadrunner
Geothlypis tolmiei	Macgillivray's warbler
Haemorhous mexicanus	house finch

Table 2. Species Observed in the Vicinity of the Assessment Area

Scientific Name	Common Name
Icterus cucullatus	hooded oriole
Junco hyemalis	dark-eyed junco
Lanius Iudovicianus	loggerhead shrike
Megascops kennicottii	Western screech-owl
Melanerpes formicivorus	acorn woodpecker
Melozone fusca	canyon towhee
Mimus polyglottos	Northern mockingbird
Molothrus ater	brown-headed cowbird
Myiarchus cinerascens	ash-throated flycatcher
Parkesia noveboracensis	Northern waterthrush
Patagioenas fasciata	band-tailed pigeon
Phalaenoptilus nuttalli	common poorwill
Pheucticus melanocephalus	black-headed grosbeak
Pipilo maculatus	spotted towhee
Polioptila caerulea	blue-gray gnatcatcher
Psaltriparus minimus	bushtit
Regulus calendula	ruby-crowned kinglet
Salpinctes obsoletus	rock wren
Setophaga coronata	yellow-rumped warbler
Setophaga nigrescens	black-throated gray warbler
Setophaga occidentalis	hermit warbler
Setophaga townsendi	Townsend's warbler
Sialia mexicana	Western bluebird
Sitta carolinensis	white-breasted nuthatch
Sitta pygmaea	pygmy nuthatch
Sphyrapicus nuchalis	red-naped sapsucker
Spinus psaltria	lesser goldfinch
Spizella atrogularis	black-chinned sparrow
Spizella passerina	chipping sparrow
Thryomanes bewickii	Bewick's wren
Toxostoma crissale	crissal thrasher
Troglodytes aedon	house wren
Tyto alba	barn owl
Vireo huttoni	Hutton's vireo
Vireo solitarius	blue-headed vireo
Vireo vicinior	gray vireo
Zenaida macroura	mourning dove
Reptiles and	Amphibians
Rana catesbeiana	bullfrog
Sceloporus poinsettii	crevice spiny lizard

4.2. Threatened and Endangered Species

There are only three animal species listed or proposed for listing as threatened or endangered under the ESA that have any potential to occur in the Assessment Area: the western Distinct Population Segment (DPS) of yellow-billed cuckoo (*Coccyzus americanus*), the Mexican spotted owl (*Strix occidentalis lucida*), and the Mexican wolf (*Canis lupus baileyi*) (WestLand 2021). All are considered unlikely to occur in the Assessment Area. No designated or proposed critical habitat for these species occurs within or in the vicinity of the Assessment Area.

WestLand also reviewed the potential for New Mexico state species listed as either threatened or endangered by the New Mexico Department of Game and Fish (NMDGF) to occur within the Assessment Area (WestLand 2021). For the purposes of that review, the Biota Information System of New Mexico (BISON-M) online review tool was used to generate a list of species listed as either threatened or endangered by the NMDGF within Grant County, and WestLand biologists evaluated the potential for those species to occur within the Assessment Area. Of the 39 state-listed species, none are considered present, four are possible, 13 are considered unlikely, and 22 are not expected to occur in the Assessment Area. One of the species considered to possibily occur, only the gray vireo (*Vireo vicinor*), was previously noted in the vicinity of the Assessment Area by Dames & Moore (1994). The potential for occurrence of these NMDGF-listed species is summarized below.

Possible:

- American peregrine falcon (Falco peregrinus anatum)
- Yellow-eyed junco (Junco phaeonotus)
- Spotted bat (*Euderma maculatum*)
- Gray vireo (Vireo vicinor)

Unlikely:

- Abert's towhee (Melozone aberti)
- Bald eagle (*Haliaeetus leucocephalus*)
- Broad-billed hummingbird (Cynanthus latirostris)
- Common black hawk (Buteogallus anthracinus)
- Common ground dove (*Columbina passerine*)
- Costa's hummingbird (*Calypte costae*)
- Elegant trogon (Trogon elegans)
- Gila woodpecker (*Melanerpes uropygialis*)
- Lucifer hummingbird (*Calothorax lucifer*)
- White-eared hummingbird (Hylocharis leucotis)
- Varied bunting (*Passerina versicolor*)
- Exp. population; Mexican gray wolf (*Canis lupus baileyi*)

• Gila monster (Heloderma suspectum)

None:

- Lowland leopard frog (Lithobates yavapaiensis)
- Baird's sparrow (Centronyx bairdii)
- Bell's vireo (*Vireo bellii*)
- Buff-collared nightjar (Antrostomus ridgwayi)
- Brown pelican (Anaxyrus microscaphus)
- Neotropic cormorant (Phalacrocorax brasilianus)
- Northern aplomado falcon (Falco femoralis septentrionalis)
- Northern beardless tyrannulet (*Camptostoma imberbe*)
- Southwestern willow flycatcher (Empidonax traillii extimus)
- Thick-billed kingbird (Tyrannus crassirostris)
- Chihuahua chub (*Gila nigrescens*)
- Gila chub (Gila intermedia)
- Gila topminnow (*Poeciliopsis occidentalis occidentalis*)
- Gila trout (Oncorhynchus gilae)
- Loach minnow (*Rhinichthys cobitis*)
- Roundtail chub (Gila robusta)
- Spikedace (Meda fulgida)
- Lesser long-nosed bat (Leptonycteris curasoae yerbabuenae)
- Narrow-headed gartersnake (Thamnophis rufipunctatus)
- Northern Mexican gartersnake (Thamnophis eques megalops)
- Gila springsnail (Pyrgulopsis gilae)
- New Mexico springsnail (*Pyrgulopsis thermalis*)

5. ANTICIPATED IMPACTS

Information on the construction, operation, and reclamation actions proposed under the Project are taken from the CCP (Golder 2021b). The general configuration of these components is shown on **Figure 3**. The effects of the construction, operation, and reclamation of these components on wildlife and wildlife habitat within and adjacent to the Assessment Area is described in the sections below. The evaluation of potential impacts to terrestrial wildlife and habitat as a result of development of the Project can be classified as short-term and long-term, direct and indirect. Short-term impacts are associated with habitat removal and disturbance as well as mining-related activities. Short-term impacts would cease following mine closure and completion of successful reclamation according to the CCP. Direct impacts include wildlife mortality, habitat loss and alteration, habitat fragmentation, and displacement. Indirect impacts include increased noise, light, and human presence. Long-term impacts include changes to, or loss of, habitats and the wildlife populations

that depend on those habitats that continue beyond completion of successful reclamation and may become permanent.

Construction and operation of the Emma Pit, EMW Waste Stockpile, Southern Emma Haul Road, and other supporting infrastructure will result in long-term and short-term habitat loss and alteration, and also would result in direct losses of individual wildlife species. It is anticipated that the larger species displaced from the disturbance areas to surrounding habitats during construction and operation would return following reclamation. The disturbed areas of Project components in the Assessment Area will be reclaimed to achieve the post-mining land uses discussed in the CCP. As described above, the one manmade unique habitat feature within the Assessment Area, the historic mining shaft, is located to the southeast of the proposed Emma Pit and is not within the footprint of any mine operations as currently proposed in the CCP (Golder 2021b).

5.1. Construction and Operations

Direct impacts to all wildlife and habitat as a result of surface disturbance during construction and operations activities within the Assessment Area include the temporary and permanent loss or alteration of habitat within the footprint of construction. The loss of some native vegetation would be long-term, most likely more than 20 years after final reclamation of disturbed areas. Herbaceous species and grasses may become established within 3 to 5 years. In most locations, suitable habitat adjacent to construction and operations disturbance areas would be available until grasses, shrubs, and woody vegetation is reestablished. The predominant vegetation communities that would be affected by construction and operations disturbance is the mountain slope mixed evergreen woodlands shown in *Figure 2-8* of the CCP (Golder 2021b). They would be replaced by native grasses and herbaceous plants during initial reclamation, which would attract species that utilize grasslands and herbaceous feed and cover.

Terrestrial wildlife habitat would be affected by increased habitat fragmentation caused by the installation of the new haul roads, open pit, and stockpiles. The construction of these features will dissect the landscape and may alter wildlife movements within the Assessment Area, such as travel routes for game species. The locations of theses proposed components, however, represent a small incremental increase to the existing area of Tyrone Operations and will not represent significant new disturbance to the area.

Direct impacts to some less mobile or burrowing species (e.g., small mammals, nesting birds, and reptiles) include habitat disruption caused by human disturbance that may result in nest or burrow abandonment, loss of eggs or young, and/or direct mortality of as a result of crushing from vehicles and construction equipment. If surface-disturbing activities occur near nesting or breeding sites during the breeding season, these impacts could result in nest or territory abandonment and possibly the loss of eggs or young, resulting in the loss of productivity for that breeding season. The degree of these impacts depends on a number of variables including the location of the nesting or breeding site, the species' relative sensitivity to

disturbance, and the breeding cycle. Potential impacts to nesting birds that may be present will be lessened through conducting active nest surveys for any soil or vegetation disturbance that occurs during the breeding season, generally March 1 through September 1.

Direct impacts to more mobile species (e.g., medium-sized mammals, big game, adult birds) include the increased potential wildlife mortalities resulting from vehicle collisions due to increased traffic and displacement as a result of surface disturbance activities. Direct impacts to many wildlife species from the operation and maintenance activities associated with the Project will include the incremental long-term habitat loss or alteration of potential breeding or foraging habitats until native vegetation has become reestablished and mortalities resulting from vehicle and facility collisions. The habitats adjacent to the proposed Project disturbance areas may support some displaced animals, depending on current carrying capacity. Due to the lack of surface water sources for wildlife to use them as new watering sources, which could be detrimental. As detailed in the CCP, livestock and wildlife that may be present in the Assessment Area during operations will be excluded from the non-stormwater impoundments through the installation of measures including but not limited to fencing and/or bird balls. New activities within the Assessment Area will occur in proximity to existing portions of the Tyrone Operations and, therefore, some species may already be deterred from the Assessment Area due to human activity, which may minimize potential Project impact.

Indirect impacts to wildlife species would result from the increase in habitat disruption from human presence, including increased vehicle traffic, noise, and artificial lighting during construction, operations, and maintenance activities in the Assessment Area. The most common wildlife responses to noise and human presence are avoidance or accommodation. Avoidance would result in displacement of animals from an area larger than the actual disturbance area. Larger species would likely decrease their use of areas surrounding surface disturbance activities. Indirect impacts also would include the temporary displacement of small game from the construction areas as a result of increased noise and human activities.

After initial avoidance of human activity and noise, certain wildlife species acclimate to the activity and reoccupy areas formerly avoided. The extent of displacement would be located adjacent to actively used areas along the haul roads, pit, and stockpile areas; and in areas where construction activities would continue incrementally throughout the life of the mine within the Assessment Area. Wildlife are commonly observed around the adjacent Tyrone Operations. Undisturbed land is available beyond the Assessment Area, including large expanses of wildlife habitat of the same or similar type as that within the Assessment Area. The loss of the habitat within the Assessment Area during operations is not anticipated to produce significant impacts on wildlife following reclamation activities.

Artificial light at night introduced to areas currently without lighting could temporarily adversely impact wildlife behaviors including mating, foraging, sleeping, and migratory behaviors. The Assessment Area is located in an area with existing light sources from adjacent mine areas.

5.2. Reclamation

Impacts to wildlife during reclamation activities are anticipated to be similar to, but of a much lesser extent than, those during construction and operating activities. A relative increase in noise levels and human presence during reclamation as compared to the operational period may again cause avoidance of the Assessment Area by wildlife that had become accustomed to operational activities. Post-mining, reclamation and revegetation of the disturbed areas would restore wildlife habitat, in accordance with the CCP (Golder 2021b). Reclamation and revegetation will restore some habitat productivity and connectivity. As described above, the loss of some native vegetation would be long-term, most likely more than 20 years after final reclamation of disturbed areas. Herbaceous species and grasses may become established within 3 to 5 years. In most locations, suitable habitat adjacent to the Assessment Area is available while grasses, shrubs, and woody vegetation are reestablished.

As described in the CCP, the primary performance objectives for closure and closeout of the Tyrone Mine include re-establishment of a self-sustaining ecosystem, stabilization of the reclaimed areas, and the control of process and storm water. Drainage and erosion control for the reclaimed features will be achieved with storm water conveyance channels, stable outslopes, suitable cover material, and revegetation. The reclamation will provide for the establishment of a self-sustaining ecosystem consistent with the designated post-mining land use (PMLU) of wildlife habitat (Golder 2021b). Revegetation will include seeding with a variety of native and adapted grasses, shrubs, and forbs in accordance with MMD Permit GR010RE and applicable permit revisions (Golder 2021b). This seed mix was selected to provide a long-term sustainable ground cover, erosion control, and diversity in growth forms and the selected species have been successfully used in mine reclamation and range improvement projects in many parts of New Mexico, including the Tyrone Mine (Golder 2021b).

The proposed wildlife habitat PMLU area for the Project is shown on *Figure 7-1* of the CCP (Golder 2021b). Successful implementation of the proposed reclamation plan will result in the development of an early-stage grass/shrub community within a larger plant community that is dominated by a mixed-evergreen woodland community (Golder 2021b). The vegetation will provide forage, seeds, and cover for reptiles, small mammals, and birds, which will benefit from the increased insect populations that are likely to accompany revegetation of the site. The shrubs, grasses, and forbs selected for use in the Assessment Area will also provide forage and browse for large mammals. Currently, only those areas within the deepest central portion of the pit, an approximate 65 acres, and the pit walls are not anticipated to be reclaimed to their current pre-mining wildlife use. The areas of cliffs and talus associated with the pit walls, however, will

provide features that are consistent with the steeper local topography surrounding Tyrone Operations and may present desirable nesting and perching sites for birds, as well as insects such as bees and wasps.

As described in the CCP, a final construction quality assurance (CQA) plan for reclamation and closure will be prepared for approval by the State of New Mexico and will provide a detailed description of the work proposed to be performed to close the site (Golder 2021b). The reclaimed areas will be monitored in accordance with the MMD Permit after the initial establishment of vegetation on the reclaimed lands. Tyrone will conduct vegetation monitoring of both volunteer revegetation and re-seeded areas in accordance with MMD permit conditions. Wildlife monitoring will occur according to the post-closure wildlife monitoring plan approved by MMD and NMDGF in 2005 (Golder 2021b). Monitoring and maintenance activities will follow primary reclamation and will continue for approximately thirty years as described in the CCP (Golder 2021b).

6. REFERENCES

- Brown, D.E. and C.H. Lowe. 1977. Biotic communities of the southwest. Map 1:100,000. USDA Forest Service General Technical Report RM-41. Fort Collins, Colorado.
- Brown, D.E. (ed.) 1994. Biotic communities: Southwestern United States and northwestern Mexico. Salt Lake City, UT: University of Utah Press.
- Chamorro, Sebastian. 2021. A Class III Pedestrian Survey of 421 Acres for the Emma Project Area for Freeport-McMoRan Tyrone Operations, Grant County, New Mexico. WestLand Report No. 2021-43. June 2021.
- Dames & Moore. 1994. Mining Operations Site Assessment, Little Rock Mine, Phelphs Dodge Corporation. June 28, 1994.
- _____. 1996. Draft Biological Assessment for the Little Rock Mine Project, Grant County, New Mexico. July 1996.
- Daniel B. Stephens and Associates, Inc. (DBS&A). 1997. Closure/ Closeout Plan. Prepared for Phelps Dodge Tyrone, Inc., Tyrone, New Mexico. December 19, 1997.
- Environmental Protection Agency (EPA). 2021. "Ecoregions Research." Accessed February 2021. Available at: https://www.epa.gov/eco-research/ecoregions.

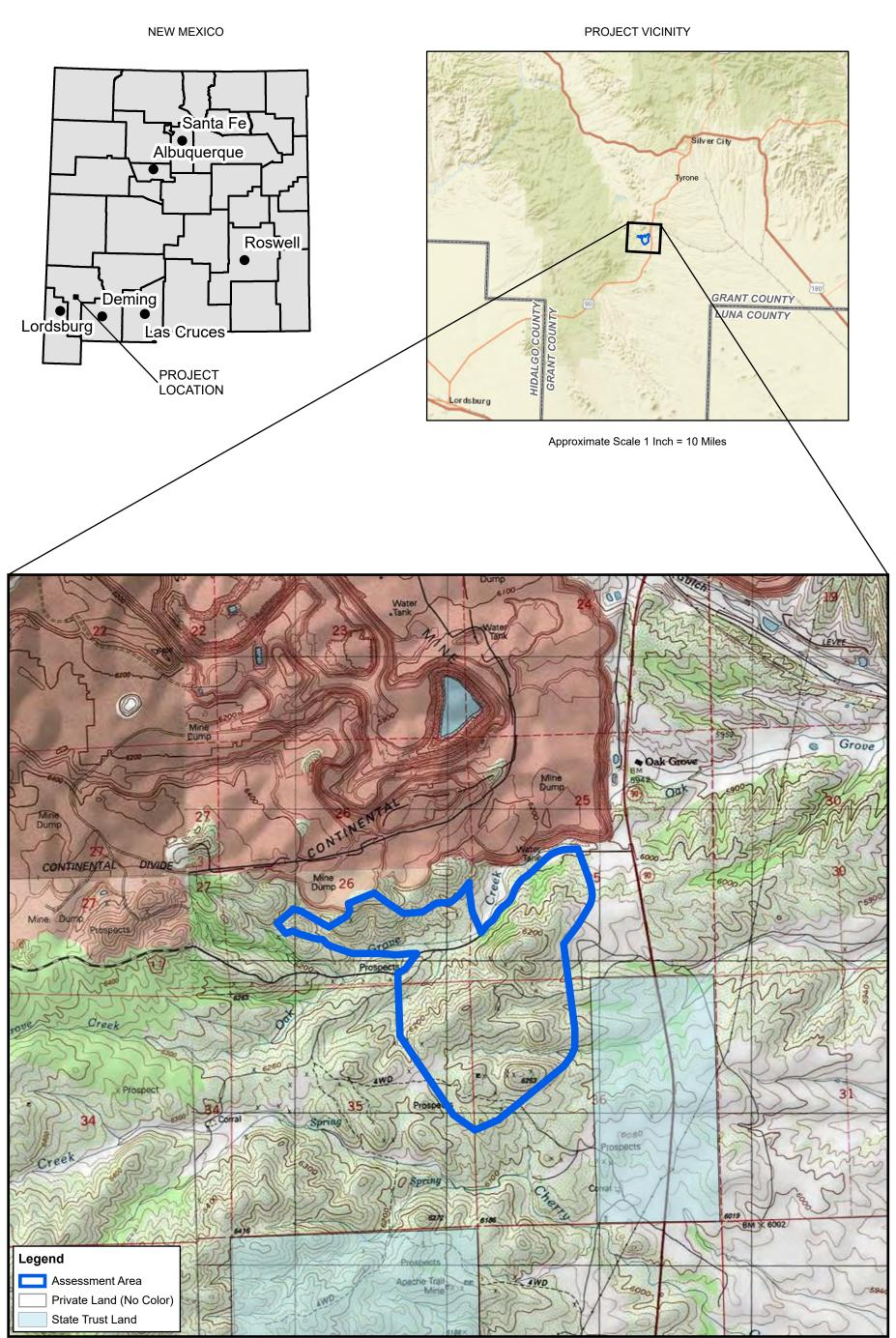
GeoSystems Analysis, Inc. (GSA). 2021. Emma-Oak Grove Rare Plant Survey. February 8, 2021.

- Golder Associates Inc. (Golder). 2021a. Characterization of Suitable Soils and Overburden and Soil Salvage Plan for the Emma Expansion Project, Freeport McMoRan Tyrone Inc. September 20.
- _____. 2021b. EMMA Expansion Project Closure/Closeout Plan, Freeport-McMoRan Tyrone Inc. September 2021.
- Metric Corporation. 1993. A Threatened and Endangered Floral and Wildlife Survey of 280 Acres and 2.5 Miles of Proposed Haul Road, Grant County, New Mexico. Submitted to Phelps Dodge Corporation, Tyrone, New Mexico.

- _____. 1996. A Threatened and Endangered Floral and Wildlife Survey of 300 Acres and 2.5 Miles of Proposed Haul Road, Grant County, New Mexico. Phelps Dodge Corporation, Tyrone, New Mexico.
- Natural Resources Conservation Service (NRCS). 2020. Web Soil Survey. Accessed October 2020. Available at: https://websoilsurvey.sc.egov.usda.gov/App/HomePage.htm
- Tierra EC. 2010. Little Rock Mine Determination of NEPA Adequacy Analysis. Tempe, AZ: Tierra Environmental Consultants on behalf of Freeport McMoRan Tyrone Inc.
- U.S. Geological Survey (USGS). 2009. A Tapestry of Time and Terrain: The Union of Two Maps Geology and Topography. U.S. Department of the Interior.
- Western Regional Climate Center (WRCC). 2020. "Cooperative Climatological Data Summaries." https://wrcc.dri.edu/cgi-bin/cliMAIN.pl?nm8324.
- WestLand Resources, Inc. (WestLand). 2021. Biological Evaluation for Emma-Oak Grove Proposed Development. October 2021.

FIGURES





T19S, R15W, Portions of Sections 25, 26, 35 and 36, Grant County, New Mexico Tyrone and White Signal USGS 7.5' Quadrangles Image Source: ArcGIS Online USA Topo and World Street Map


FREEPORT-MCMORAN TYRONE INC.

Emma Project Wildlife and Habitat Impact Assessment

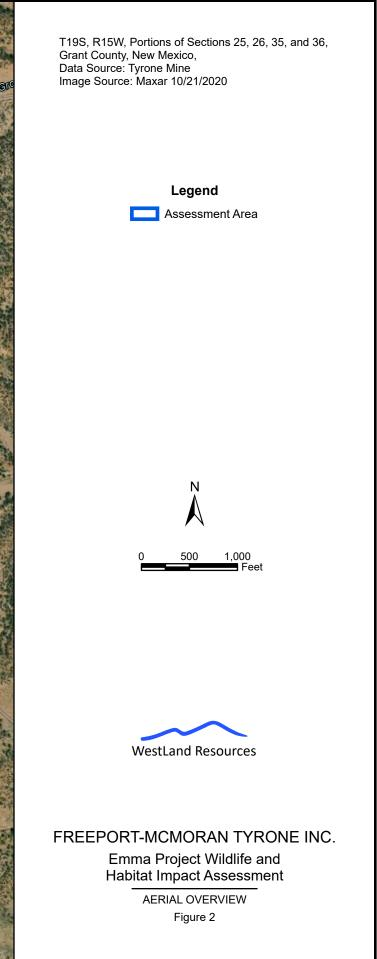
VICINITY MAP

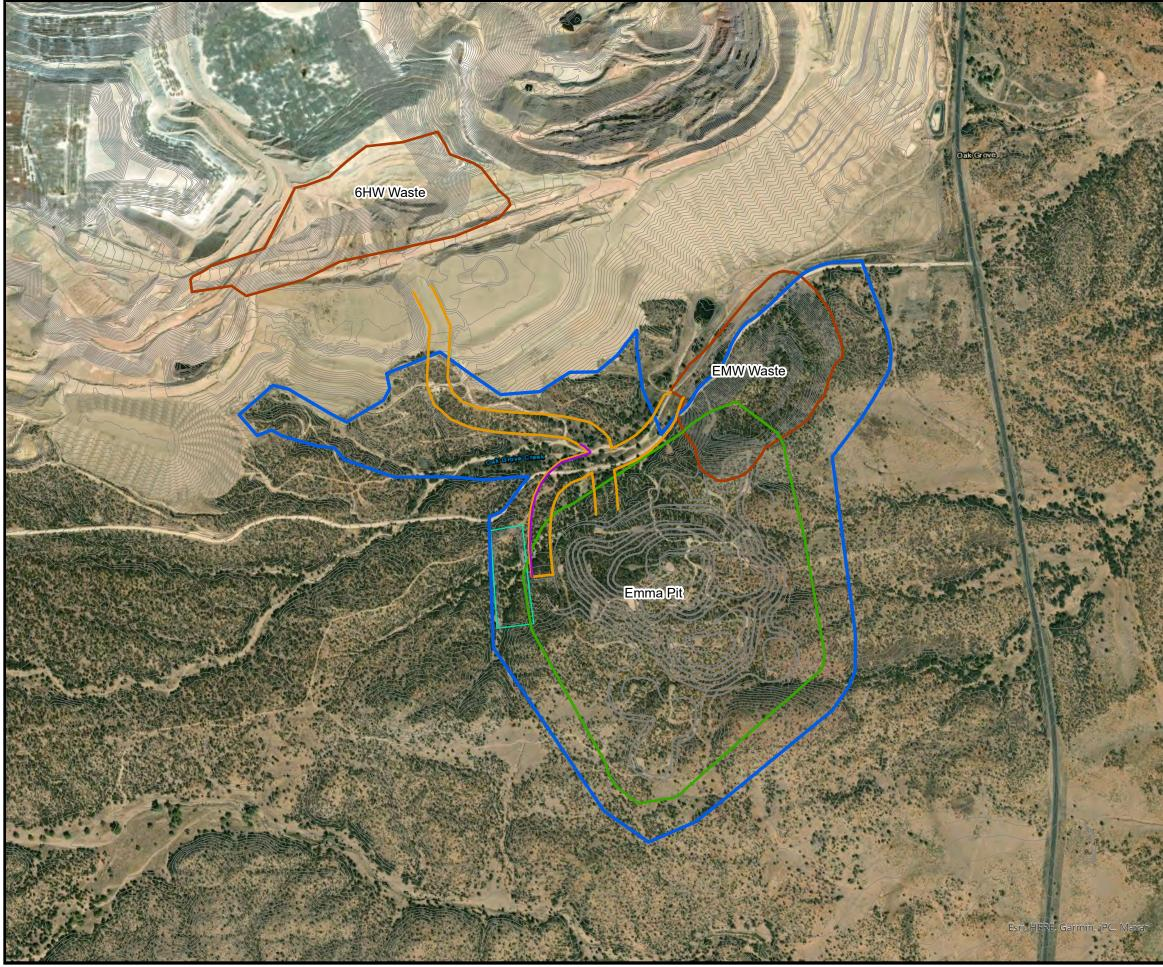
Figure 1







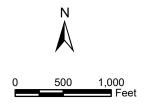




T19S, R15W, Portions of Sections 25, 26, 35, and 36, Grant County, New Mexico, Image Source: Maxar 10/21/2020

Legend

- —— 10' Contour
- Haul Road
- ----- Utility Corridor
- Assessment Area
- Dpen Pit
- Topsoil Stockpile
- Waste Stockpile





FREEPORT-MCMORAN TYRONE INC. Emma Project Wildlife and Habitat Impact Assessment

EMMA PROJECT COMPONENTS Figure 3

ATTACHMENT A

BIOLOGICAL EVALUATION FOR THE EMMA-OAK GROVE PROJECT

BIOLOGICAL EVALUATION FOR THE EMMA-OAK GROVE PROJECT Freeport-McMoRan Tyrone Inc.





Freeport-McMoRan Tyrone Inc. Hwy 90 South, Tyrone, NM 88065

> Project Number 269.19 October 22, 2021 (rev)





WestLand Resources, Inc. • 4001 E. Paradise Falls Drive • Tucson, Arizona 85712 • 520•206•9585

TABLE OF CONTENTS

1.	INTRODUCTION	1
2.	PROJECT AREA	1
	2.1. Physiographic	
	2.2. Climactic	2
	2.3. Surface Water	2
	2.4. Soil	2
	2.5. Vegetation	3
3.	METHODS	
	3.1. Special-status Species Identification	3
	3.2. Special-status Species Screening	
4.	POTENTIAL FOR SPECIAL-STATUS SPECIES TO OCCUR	4
	4.1. ESA-Listed Species	5
	4.2. BGEPA-Listed Species	5
	4.3. New Mexico State-Listed Species	
5.	REFERENCES CITED	52

TABLES

Table 1.	ESA-Listed Species evaluated for potential to occur in the Project Area
Table 2.	BGEPA Listed Species evaluated for potential to occur in the Project Area21
Table 3.	NMDGF-Listed Species evaluated for potential to occur in the Project Area23

FIGURES

(follow text)

- Figure 1. Vicinity Map
- Figure 2. Project Area

APPENDICES

- Appendix A. U.S. Fish and Wildlife Service Information for Planning and Consultation (IPaC) Query Results
- Appendix B. Biota Information System of New Mexico (BISON-M) Results for Grant County
- Appendix C. Emma-Oak Grove Rare Plant Survey

I. INTRODUCTION

Freeport-McMoRan Tyrone Inc. (Tyrone) retained WestLand Resources, Inc. (WestLand) to prepare a Biological Evaluation (BE) for the Emma-Oak Grove Project Site in Grant County, NM (**Figure 1**). The Emma-Oak Grove Site is proposed for Tyrone Mine expansion (Project), totaling an area of about 421 acres of private property (Project Area; **Figure 2**). GeoSystems Analysis, Inc. (GSA) conducted a rare plant survey under sub-contract with WestLand in the Project Area to identify any rare plant species present.

This BE provides a screening analysis to determine the potential to occur of special-status species, designated or proposed critical habitat in the Project Area, and analyzes effects of the Project to such species and/or their habitats. For the purposes of this report, special-status species include:

- Species listed, or proposed or candidate for listing, under the Endangered Species Act (ESA) by the U.S. Fish and Wildlife Service (USFWS) that have the potential to occur within the Project Area as identified by the USFWS Information, Planning and Consultation (IPaC) tool (Appendix A);
- 2) Species protected under the Bald and Golden Eagle Protection Act (BGEPA); and
- 3) Species designated as state threatened or endangered by the New Mexico Department of Game and Fish (NMDGF) as identified by the Biota Information System of New Mexico (BISON-M) for Grant County (**Appendix B**).

The following sections describe the Project Area location and environmental setting (**Section 2**), the methods (**Section 3**), potential to occur of special-status species screening results (**Section 4**), and list the references cited (**Section 5**). List of species occurrences for Grant County provided in the BISON-M query are included in **Appendix B** and the results of field surveys conducted for rare plants in the Project Area in October 2020 in **Appendix C**.

2. PROJECT AREA

The Project Area is a proposed area for expansion for the existing Tyrone Mine in Grant County, New Mexico (latitude: 32° 36'50.56" N/longitude: 108° 21'13.89" W), approximately 17 miles southeast of the Gila River and adjacent to the Burro Mountain Region of the Gila National Forest. The Project Area lies within portions of Section 25, 26, 35, and 36 of Township 19 South, Range 15 West of the New Mexico Meridian (**Figures 1** and **2**). The northernmost extent of the Project Area lies just 1,000 feet (ft) south of the Continental Divide. The Project Area is intersected by Oak Grove Wash, an ephemeral wash that likely flows only in direct response to precipitation.

2.1. PHYSIOGRAPHIC

The Project is located in the Burro Mountains, within the Basin and Range province (USGS 2009), within a couple of thousand feet of the Continental Divide. The site is located at an elevation ranging from about 5,600 ft to 6,300 ft.

2.2. CLIMACTIC

Temperature data are available from the National Oceanic and Atmospheric Administration (NOAA) Cooperative Station in Silver City, NM (WRCC 2020). Climatic conditions are characterized by warm summers (87.5° F average temperature in July, the hottest month), mild winters (50.8° F average temperature in January, the coldest month), and low precipitation. The average annual precipitation in Silver City is approximately 16 inches (WRCC 2020), falling primarily as rain during the monsoon season from July through October. Snow may fall between November and March.

2.3. SURFACE WATER

The Project Area is located within the Upper Gila-Mangas Subbasin (Hydrologic Unit Code (HUC8) 15040002) and is intersected by Oak Grove Wash (**Figure 2**). The National Wetland Inventory (NWI) has characterized Oak Grove Wash as an intermittent riverine feature (USFWS 2021d). However, based on aerial imagery, vegetation characteristics and depth to groundwater, this drainage is better characterized as ephemeral, only flowing in direct response to precipitation. The NWI surface water mapping suffers from a lack of ground-truthing of water features, such that ephemeral and intermittent features are seldom distinguished.

2.4. SOIL

GSA conducted a rare plant survey and characterized the soils within the Project Area (**Appendix A**). Soils within the project site are predominantly rock outcrop associations (84% of the total area), including: Santana-Rock outcrop complex, 15 to 35% slopes (34.2% of the site); Santa Fe-Rock outcrop complex, 20 to 45% slopes (33.9% of the site); Gaddes-Santa Fe outcrop complex, 15 to 45% slopes (12.2% of the site); and Santana-Rock outcrop complex, 1 to 25% slopes (3.2% of the site). These soil types comprise alluvial fans, hillslopes, terraces, mountain slopes and ridges and all are derived of mixed alluvium and/or colluvium derived from igneous, metamorphic, and sedimentary rock. Soils described for the site align with observed field conditions and the mapped terrain, which is a variable mix of steep hillslopes, terraces and ridges with most slopes ranging 15 to 45%, and few slopes less than 15%.

The remaining soils are loam types (16% of the site by area), including: Lonti gravelly loam, 15 to 35% slopes (9.7% of the site), Lonti gravelly clay loam, 0 to 8% slopes (2.6% of the site); Manzano loam, 1 to 3% slopes (3.9% of the site). Manzano loam comprises drainageways, intermittent streams and valley floors, and is found in the bottom tiers of Oak Grove Wash. The loams in this type are derived from

mixed alluvium and/or residuum from weathered sandstone and shale. Lonti loam types comprise pediments and hillslopes, and like the outcrop types described above, are derived from alluvium and/or colluvium derived from igneous, metamorphic, and sedimentary rock. These soil types are present on the eastern edge of the Project Area, as slopes begin to level out and grade into the adjacent desert grassland.

2.5. VEGETATION

According to Environmental Protection Agency Eco-Regions delineations, the Project Area falls within a band of Madrean Lower Montane Woodlands that serves as a transition zone between the Chihuahuan Desert and Montane Coniferous Forest Eco-Regions (USEPA 2021). Similarly, Brown (1994), characterizes the site as Madrean Evergreen Woodland, dominated by alligator juniper (*Juniperus deppeana*), piñon pine (*Pinus edulis*) and oak (*Quercus* spp.), with elements of Interior Chapparal as indicated by a scattering of manzanita (*Arctostaphylos pungens*), sotol (*Dasylirion wheeleri*), and Wright's silktassel (*Garrya wrightii*). Plant species and characteristics observed during site visit in the Project Area support the ecoregion designation (**Appendix C**). The most common tree species documented include gray oak (*Quercus grisea*), Emory oak (*Q. emoryi*), piñon pine, and alligator juniper. Common understory species included broom snakeweed (*Gutierriezia sarothrae*), mountain mahogany (*Cercocarpus montanus*), Wright's silktassel, Wright's buckwheat (*Eriogonum wrightii*), shrub live oak (*Quercus turbinella*), three-leaf sumac (*Rbus trilobata*), catclaw mimosa (*Mimosa biuncifera*), Carruth's sagebrush (*Artemisia carruthii*), and black grama (*Bouteloua eriopoda*).

3. METHODS

This section describes what categories of special-status species were identified for analysis, how these species were screened for their potential to occur (including data sources), and the Potential to Occur categories.

3.1. SPECIAL-STATUS SPECIES IDENTIFICATION

A screening analysis was completed to evaluate the potential for special-status species or their critical habitat to occur within the Project Area. As stated in **Section 1**, special-status species in this BE are defined as:

- 1) Species designated by the USFWS as Endangered, Threatened, Proposed for listing, or Candidate for listing under the ESA as identified by the USFWS IPaC tool (**Appendix A**);
- 2) Species protected under the BGEPA; and
- 3) Species listed as state threatened or endangered by NMDGF as identified by BISON-M for Grant County (**Appendix B**).

3.2. SPECIAL-STATUS SPECIES SCREENING

Based on the special-status species list generated from the above sources, a screening analysis was performed to evaluate the potential for these species to occur within the Project Area and to determine the presence or absence of designated or proposed critical habitat within the Project Area. These determinations were based on review of:

- The natural history and known geographical and elevational ranges of the species.
- Results of the Biota Information System of New Mexico (BISON-M) species occurrences for Grant County, included as **Appendix B**.
- Other occurrence records in published or grey literature, including citizen science data (including eBird records).
- Data provided by the USFWS Critical Habitat Portal online mapping tool.
- Rare plant survey data collected by GSA for the Project Area in October 2020 (Appendix C).

The criteria used to determine the potential of occurrence of each species included in this screening analysis are defined as follows:

Present: The species has been observed to occur within the Project Area, the Project Area is within the known range and distribution of the species, and habitat characteristics required by the species are present.

Possible: There are no known records of the species within the Project Area, but the known, current distribution of the species includes the Project Area and the required habitat characteristics of the species appear to be present in the Project Area. Given the uncertainty associated with species identification and accuracy of the location of observations from eBird and other citizen science databases, observations associated with citizen science databases are evidence that a species is possible within the Project Area.

Unlikely: The known, current distribution of the species does not include the Project Area, but the distribution of the species is close enough such that the Project Area may be within the dispersal or foraging distance of the species, and they may show up as transients. The habitat characteristics required by the species may be present in the Project Area.

None: The Project Area is outside of the known distribution of the species or the habitat characteristics required by the species are not present.

4. POTENTIAL FOR SPECIAL-STATUS SPECIES TO OCCUR

Of the 57 special-status species evaluated, 35 species have no potential to occur, five are possible, 17 species are unlikely, and no special-status species are known to be present in the Project Area (see

below). The species evaluated include 16 ESA-listed species identified by the USFWS IPaC tool (**Appendix A**), two BGEPA species, and 39 NMDGF-listed species. There is no designated or proposed critical habitat present in the Project Area. No special-status or rare plants were observed during pedestrian surveys of the Project Area (**Appendix C**).

4.1. ESA-LISTED SPECIES

The potential for the sixteen special-status ESA species to occur within the Project Area are summarized below. The basis for determination of each of the ESA-listed species' potential to occur within the Project Area are provided in **Table 1**.

Amphibian:

• None - threatened; Chiricahua leopard frog [CLF] (Rana chiricahuensis)

Birds:

- Unlikely threatened; western Distinct Population Segment (DPS) of yellow-billed cuckoo (*Coccyzus americanus*)
- None experimental population; northern Aplomado falcon (Falco femoralis septentrionalis)
- None endangered; southwestern willow flycatcher (Empidonax traillii extimus)
- Unlikely threatened; Mexican spotted owl (*Strix occidentalis lucida*)

Fish:

- None threatened; beautiful shiner (Cyprinella formosa)
- None threatened; Chihuahua chub (Gila nigrescens)
- None endangered; Gila chub (*Gila chub*)
- None endangered; spikedace (Meda fulgida)
- None endangered; loach minnow (*Tiaroga cobitis*)
- None threatened; Gila topminnow (incl. Yaqui) (Poeciliopsis occidentalis)
- None threatened; Gila trout (Oncorhynchus gilae)

Mammals:

- Unlikely experimental population; Mexican wolf (*Canis lupus baileyi*)
- None endangered; Mexican long-nosed bat (Leptonycteris nivalis)

Reptiles:

- None threatened; northern Mexican gartersnake (Thamnophis eques megalops)
- None threatened; narrow-headed gartersnake (*Thamnophis rufipunctatus*),

While gray wolf appeared on the IPaC screening, in addition to the Mexican gray wolf, the gray wolf has been recently delisted and as such does not have protections under the ESA (USFWS 2020a).

4.2. **BGEPA-LISTED SPECIES**

Results of the screening analysis of the two BGEPA-listed species are summarized below. The basis for determination of each of the BGEPA-listed species' potential to occur within the Project Area are provided in **Table 2**.

- Possible Golden eagle (*Aquila chrysaetos*)
- Unlikely Bald eagle (Haliaeetus leucocephalus)

4.3. New Mexico State-Listed Species

The BISON-M online review tool was used to generate a list of New Mexico state species listed as either threatened or endangered by the NMDGF within Grant County (**Appendix B**). Of the 39 state-listed species, none were present, four are possible, 13 are considered unlikely, and 22 are not expected to occur in the Project Area. The basis for determination of each of the NMDGF-listed species' potential to occur within the Project Area are provided in **Table 3**.

Amphibian:

• None – Lowland leopard frog (*Lithobates yavapaiensis*)

Birds:

- Unlikely Abert's towhee (Melozone aberti)
- Unlikely Bald eagle (Haliaeetus leucocephalus)
- None Baird's sparrow (*Centronyx bairdii*)
- None Bell's vireo (Vireo bellii)
- Unlikely Broad-billed hummingbird (Cynanthus latirostris)
- None Buff-collared nightjar (Antrostomus ridgwayi)
- Unlikely Common black hawk (Buteogallus anthracinus)
- Unlikely Common ground dove (Columbina passerine)
- Unlikely Costa's hummingbird (Calypte costae)
- Unlikely Elegant trogon (*Trogon elegans*)
- Unlikely Gila woodpecker (Melanerpes uropygialis)
- Possible Gray vireo (Vireo vicinor)
- Unlikely Lucifer hummingbird (Calothorax lucifer)
- None Brown pelican (Anaxyrus microscaphus)
- None Neotropic cormorant (*Phalacrocorax brasilianus*)
- None Northern aplomado falcon (*Falco femoralis septentrionalis*)
- None Northern beardless tyrannulet (*Camptostoma imberbe*)
- Possible American peregrine falcon (Falco peregrinus anatum)
- None Southwestern willow flycatcher (*Empidonax traillii extimus*)
- None Thick-billed kingbird (Tyrannus crassirostris)
- Unlikely White-eared hummingbird (Hylocharis leucotis)
- Unlikely Varied bunting (Passerina versicolor)
- Possible Yellow-eyed junco (*Junco phaeonotus*)

Fish:

- None Chihuahua chub (*Gila nigrescens*)
- None Gila chub (*Gila intermedia*)
- None Gila topminnow (Poeciliopsis occidentalis occidentalis)
- None Gila trout (Oncorhynchus gilae)
- None Loach minnow (Rhinichthys cobitis)
- None Roundtail chub (*Gila robusta*)
- None Spikedace (*Meda fulgida*)

Mammals:

- Possible Spotted bat (*Euderma maculatum*)
- Unlikely Exp. population; Mexican gray wolf (*Canis lupus baileyi*)
- None Lesser long-nosed bat (*Leptonycteris curasoae yerbabuenae*) Reptiles:
 - None Narrow-headed gartersnake (Thamnophis rufipunctatus)
 - None Northern Mexican gartersnake (*Thamnophis eques megalops*)
 - Unlikely Gila monster (Heloderma suspectum)

Molluscs:

- None Gila springsnail (Pyrgulopsis gilae)
- None New Mexico springsnail (*Pyrgulopsis thermalis*)

Species Name	Federal Status	Known Suitable Habitat	Total Range	Distribution in New Mexico	Potential to Occur
AMPHIBIANS					
Lithobates chiricahuensis Chiricahua leopard frog	Threatened (USFWS 2002a, USFWS 2012b); designated critical habitat (USFWS 2012b).	Breeds in perennial to semi- permanent montane aquatic environments including cattle tanks, creeks, cienegas, pools, rivers, springs, lakes and reservoirs (USFWS 2011). Larvae are obligate on aquatic habitats whereas adults are primarily aquatic but also utilize terrestrial habitats (USFWS 2012b). May disperse from occupied habitat one mile overland, three miles along intermittent drainages, and five miles along permanent water courses, or some combination thereof (USFWS 2012b). Elevation: 3,200–8,890 ft (USFWS 2012b).	Occurs in Arizona and New Mexico, U.S. and Sonora, Chihuahua and Durango, Mexico (USFWS 2012b).	In New Mexico, this species is found in west-central and southwestern New Mexico where suitable habitat can be found (Natural Heritage New Mexico 2021). This species is known to occur in suitable habitat in the Animas, Black Range, Guadalupe, Mogollon, and Peloncillo mountains, coinciding with the Rio Grande and Pecos Basins, Elephant Butte Reservoir, Caballo, Playas Lake, Mimbres, Rio Grande, Tularosa Valley, Lower Colorado River Basin, Upper Little Colorado, Upper Gila, Animas Valley, San Francisco, San Simon, San Bernandino Valley, and Cloverdale watersheds (BISON-M 2017d).	None. There is no suitable habitat in the Project Area. Previous surveys adjacent to the Little Rock site, on the east side of the mine and several miles from the Project Area, did not detect this species, nor were there any water features within five-mile radius that could support leopard frogs (BLM 2010). Given that the nearest suitable habitats (Mimbres or Gila River) are beyond the dispersal capabilities of this species (i.e., greater than three miles away), and surface flow in the Project Area is intermittent in Oak Grove Wash, the Project Area would not contribute to CLF dispersal, nor provide year- round suitable habitat for populations or metapopulations of CLF. There is no designated critical habitat in the Project Area.

Table I. ESA-Listed Species evaluated for potential to occur in the Project Area

Species Name	Federal Status	Known Suitable Habitat	Total Range	Distribution in New Mexico	Potential to Occur
BIRDS		·	•		
Coccyzus americanus (western Distinct Population Segment) Yellow-billed cuckoo	Threatened (USFWS 2014a); designated critical habitat (USFWS 2021b).	In Arizona, most commonly found in lowland riparian woodlands where Fremont cottonwood, willow, velvet ash, Arizona walnut, mesquite, and tamarisk are dominant (USFWS 2013c). Also utilizes drier woodlands including mesquite bosques, drainages in desert scrub and desert grassland with a tree component, and Madrean evergreen woodlands in perennial, intermittent or ephemeral drainages (USFWS 2020c). This species typically occurs at elevations less than 6,600 ft (AGFD 2011c). Western yellow-billed cuckoos may migrate along riparian corridors and surrounding upland vegetation (Hughes 2020). Elevation: Typically below 6,600 ft (AGFD 2011c).	This species is a long-distance neotropical migrant (Hughes 2020). At the species level, breeds throughout temperate North America south to Mexico and the Greater Antilles (Hughes 2020). The western DPS breeds west of the Continental Divide and the watershed boundary between the Rio Grande and Pecos River and the Chihuahuan Desert. The USFWS considers the historical breeding range to include southern British Columbia, Canada and in Washington, Idaho, Nevada, Oregon, Utah, western Colorado, southwestern Wyoming, California, Arizona, western New Mexico, and Texas, U.S. Breeding range extends into the Cape Region of Baja California Sur, Sonora, Sinaloa, western Durango, Mexico (USFWS 2014a). Winters in South America, east of the Andes and typically south of the Amazon Basin in southern Brazil, Paraguay, Uruguay, eastern Bolivia and northern Argentina (USFWS 2014a).	Occurs throughout the state where suitable habitat exists and is considered rare to fairly common. Breeding areas include the San Juan, Dry Cimarron, Rio Grande, Pecos, Mora, Canadian, San Francisco, and Gila valleys (BISON-M 2018k, accessed January 2021). This species is most common in the south and along major drainages (eBird 2021).	Unlikely. There is no preferred riparian habitat in the Project Area. However, this species uses ephemeral drainages in the southwest, thus the Project Area has some marginally suitable habitat. In addition, there have been citizen scientists detections of YBC in the vicinity of the Project Area (eBird 2021). Given that the habitat in the Project Area is marginal, and constitutes a minor portion of the available habitat for cuckoo in New Mexico, it is unlikely for this species to occur in the Project Area, although it is possible that cuckoo may traverse the site while foraging or migrating. There is no designated critical habitat in the Project Area.

Species Name	Federal Status	Known Suitable Habitat	Total Range	Distribution in New Mexico	Potential to Occur
Species Name <i>Falco femoralis</i> <i>septentrionalis</i> Northern aplomado falcon	Federal Status Endangered (USFWS 1986); no critical habitat; non- essential experimental population (USFWS 2006a).	Known Suitable Habitat Within the U.S., this species uses coastal prairies, desert grasslands, oak woodlands and riparian gallery forest (Keddy- Hector, Pyle, and Pattern 2017). This species has historically occurred in relatively flat and open habitats (USFWS 2014c). Builds nests in large trees, cliffs, utility poles, artificial platforms or on the ground when elevated nest sites are not available (Keddy-Hector, Pyle, and Pattern 2017). This species is expected to use similar habitat year-round (Keddy-Hector, Pyle, and Pattern 2017).	This species is mostly non- migratory, although local nomadic movement may occur (Keddy-Hector, Pyle, and Pattern 2017). The <i>septentrionalis</i> subspecies occurs in New Mexico and Texas, U.S. and the Mexican states of Chihuahua, northwestern Chiapas, western Campeche, Oaxaca, San Luis Potosi, Tabasco, and Vera Cruz (USFWS 2014c). Before reintroductions in Texas, the last known breeding of this species in the U.S. occurred in New Mexico in 1952.	Distribution in New Mexico Occasional in the southern portion of the state; rare and local, mainly in grassland- shrubland areas at lower elevations (BISON-M 2017a).	Potential to Occur None. The Project Area contains oak woodlands and thus may have marginal suitability for this species. However, this species is considered very rare in New Mexico, the nearest sighting of this species is 40 miles away (and this detection occurred over 20 years ago) (eBird 2021). Moreover, the Project Area constitutes a small percentage of the overall marginal habitat available for this species in New Mexico. Thus, the probability of their use of marginal habitats is very low.
		Elevation: In southwestern US, most common from 3,300– 4,900 ft (AGFD 2001c).	Current populations are primarily in Mexico, with isolated populations in southern Texas and from northern Chihuahua to southern New Mexico.		inarginar naorats is very low.

Species Name	Federal Status	Known Suitable Habitat	Total Range	Distribution in New Mexico	Potential to Occur
extimus	Endangered (USFWS 1995); designated critical habitat (USFWS 2013a).	Breeds in successional stands of dense riparian vegetation composed of trees and shrubs along rivers or lakes (AGFD 2002c, USFWS 2013a). Migrates along riparian habitats, including those with shorter or more sparse vegetation or smaller patches than would be suitable for nesting (USFWS 2013a). This species is a long-distance neotropical migrant and winters in habitats outside of the U.S. (Sedgwick 2020). Elevation: In Arizona, 75–9,180 ft (AGFD 2002c).	This species is a long-distance neotropical migrant (Sedgwick 2020). Breeds in Arizona, California, Colorado, New Mexico, Nevada, Texas and Utah, U.S. Winters in southern Mexico and south to northern South America (Sedgwick 2020, USFWS 2013a).	In New Mexico, populations of this species occur along the Rio Grande and Gila river drainages, with much smaller populations at isolated locales in the San Juan, upper Canadian, Zuni, San Francisco, Mimbres, and Pecos river drainages (NMDGF 2018). Historical breeding records are also known from the Canadian, Chama, San Francisco, San Juan, and Zuni river drainages. Species occurs widely throughout the state during migration. (BISON-M 2018j).	None. There is no suitable riparian habitat with dense riparian vegetation in the Project Area, there are no detections of this species in New Mexico by citizen scientists (eBird 2021), and this species is limited to perennial waterways with tracts of riparian vegetation. There is no designated critical habitat in the Project Area.

Species Name	Federal Status	Known Suitable Habitat	Total Range	Distribution in New Mexico	Potential to Occur
Strix occidentalis lucida Mexican spotted owl	Threatened (USFWS 1993a); designated critical habitat (USFWS 2004).	Prefers old-growth mixed conifer or pine-oak forests, or such forests with complex structure. Also uses narrow canyons with cliffs and conifer or riparian woodlands (Gutiérrez, Franklin, and Lahaye 2020). In Arizona, canyon habitats typically contain Madrean evergreen oak or Madrean pine-oak woodlands (Wise-Gervais 2005). In forested areas, nests in large trees. In canyon habitats, will nest in trees, caves or on rocky ledges (USFWS 2012c). Primarily forages for rodents in range of forest or woodland habitats, but diet also includes lagomorphs, bats, birds, reptiles and arthropods (AGFD 2005, Gutiérrez, Franklin, and Lahaye 2020, USFWS 2012c) . Species has large home ranges, with single owls in Arizona utilizing an average of 1,600 acres and pairs an average of 2,000 acres (AGFD 2005). Migration variable within areas and among years (AGFD 2005, Gutiérrez, Franklin, and Lahaye 2020). When winter movements do occur, this species may move locally, primarily to lower elevations and more open sites with pinyon pine-juniper woodlands, open mountain shrub habitat, conifer forests or deciduous riparian trees (AGFD 2005, Gutiérrez, Franklin, and Lahaye 2020). Elevation: 2,720–10,000 ft (AGFD 2005).	border southward along the Sierra Madre Occidental and Oriental to Michoacán (Gutiérrez, Franklin, and Lahaye 2020, USFWS 2012c).	In New Mexico, this species occurs in summer and winter throughout the state, except for in the eastern plains. They are more abundant in the south. Some of the larger populations are found in the Gila National Forest and Sacramento Mountains (Ganey et al. 2014, New Mexico Avian Conservation Partners 2017).	Unlikely. The Project Area is within the known distribution of this species and there is marginally suitable habitat in the Project Area. However, given the lack of mature forest habitat and the on-going levels of disturbance, it is unlikely that a spotted owl would remain in this area for an extended period. Despite this, it is possible that this species may forage or pass through the Project Area The closest area of designated critical habitat is 20 miles north near Silver City. There is no designated critical habitat in the Project Area.

Species Name	Federal Status	Known Suitable Habitat	Total Range	Distribution in New Mexico	Potential to Occur
FISH					
<i>Cyprinella formosa</i> Beautiful shiner	Threatened (USFWS 1984); designated critical habitat (USFWS 1984).	Riffles of small to medium streams with sand, gravel, and rock bottoms (BISON-M 2018b). Elevation: less than 4,500 ft (BISON-M 2018b).	Extirpated from the U.S. in 1968, but still found in much of its historical range in Mexico. Breeding stock were collected from Mexico in 1989 and placed at Dexter National Fish Hatchery in New Mexico. In 1990, several individuals were taken from the hatchery and were reintroduced on San Bernardino National Wildlife Refuge in southeastern Arizona (Cochise County) (USFWS 1994). Historically occurred throughout the Rio Yaqui Basin in USA and Mexico and the Mimbres River in New Mexico, primarily in Cochise County in Arizona, and Grant and Luna Counties in New Mexico (Cobble 1995b).	Historically found in Rio Yaqui drainage and the Mimbres River (USFWS 1994), although it is now considered to be extirpated in New Mexico (NatureServe 2021a, Sublette et al. 1990).	None. There is no suitable aquatic habitat in the Project Area and this species is presumed extirpated in New Mexico. There is no designated critical habitat in the Project Area.

Species Name	Federal Status	Known Suitable Habitat	Total Range	Distribution in New Mexico	Potential to Occur
Gila nigrescens	Threatened (USFWS 1983); no critical	This species requires perennial water and prefers habitat with	Chihuahua chub is native to the Mimbres River drainage in	Historically, Chihuahua chub probably occupied all warmwater	None . There is no suitable aquatic
Chihuahua chub	habitat.	pools and undercut bank habitat (USFWS 1983). In streams, Chihuahua chub are found mainly in lateral-scour pools where flow is against or along undercut banks and pools around channel obstructions such as boulders and root wads (Propst and Stefferud, 1994). Elevation: There are few records from New Mexico, but elevations range between approximately 6900-7,100 ft. Across the range (including Mexico), elevations range between 4,500-7,100 ft (Propst and Stefferud 1994).	New Mexico and the Guzmán and Laguna Bustillos basins in Chihuahua (Propst 1999).	reaches in the Mimbres River	habitat in the Project Area.
Gila intermedia	Endangered	The species typically occurs in	Endemic to the Gila River	In New Mexico, all historically	None.
Gila chub	(USFWS 2005); designated critical habitat (USFWS 2005). [Note: USFWS (2017) determined that <i>G.</i> <i>nigra</i> and <i>G. intermedia</i> should be subsumed into <i>G. robusta</i> and intends to review the status of Gila chub.]	(USFWS 2015c).	Basin in Arizona and New Mexico, U.S. and Sonora, Mexico (USFWS 2015c).	documented populations have been extirpated except in Turkey Creek, in northwestern Grant County (USFWS 2005).	There is no suitable aquatic habitat in the Project Area and it is outside the known distribution of this species. There is no designated critical habitat in the Project Area.

Species Name	Federal Status	Known Suitable Habitat	Total Range	Distribution in New Mexico	Potential to Occur
Meda fulgida	Endangered	Inhabits shallow riffles with	Endemic to the Gila River	In New Mexico, this species is	None.
Spikedace	(USFWS 2012a); designated critical habitat (USFWS	sand, gravel, and rubble substrates of moderate to large perennial streams (USFWS	Basin in Arizona and New Mexico, U.S. (USFWS 2012a).	found in the mainstem Gila River, as well as in the lower end of the West, Middle, and East forks of	There is no suitable aquatic habitat in the Project Area.
	2012a).	2012a). Elevation: 1,620–4,500 ft		the Gila River, and Mangas Creek within Hidalgo, Grant, and Catron counties (BISON-M 2017k).	There is no designated critical habitat in the Project Area.
		(AGFD 2013c).			X T
Rhinichthys	Endangered	Typically inhabits swift, small to	Endemic to the Gila River	In New Mexico, the species is	None.
[=Tiaroga] cobitis	(USFWS 2012a); designated critical	large perennial streams where it uses interstitial spaces or lee	Basin in Arizona and New Mexico, U.S. (USFWS 2012a).	found in the Gila River and its tributaries including the West,	There is no suitable aquatic habitat in the Project Area.
Loach minnow	habitat (USFWS	areas of primarily cobble		Middle, and East forks of the	,
	2012a).	substrates for resting and		Gila River (Paroz and Propst	There is no designated critical
		spawning (USFWS 2012a). However, slow, silty streams are		2007); the San Francisco and Tularosa Rivers and their	habitat in the Project Area.
		occasionally used (Minckley and		tributaries in Catron County	
		Marsh 2009, , p. 174). Adults are		(Propst et al. 2009); Blue River	
		often found in areas with coarse,		and its tributaries, including Dry	
		filamentous algae (Minckley and		Blue, Campbell Blue, Pace, and	
		Marsh 2009, p. 174, USFWS		Frieborn Creeks (Catron County)	
		2012a).		and Dry Blue Creek. and Blue	
				Rivers and some of their	
		Elevation: Below 8,000 ft		tributaries (Carter 2008, Clarkson	
		(USFWS 2012a).		et al. 2008, USFWS 2012a).	

Species Name	Federal Status	Known Suitable Habitat	Total Range	Distribution in New Mexico	Potential to Occur
Poeciliopsis occidentalis Gila topminnow (including Yaqui)	Endangered (USFWS 1967); no critical habitat.	Occurs in springs, cienegas, permanent and intermittent streams and the margins of large rivers. Prefers warm, shallow and slow-moving water but can occur in lentic habitats or lotic habitats with moderate current. Additionally, favors areas with algal mats or debris along stream margins (USFWS 1998b). Elevation: Historical records from 1,320–7,510 ft, with most records occurring below 5,000 ft (AGFD 2001a).		In New Mexico, this species has historically been found in the Gila River at Frisco Hot Springs (Sheffer et al. 1997) and San Francisco River drainage, although this species may be extirpated in New Mexico (Paroz et al. 2006). In 1989, the Gila topminnow was stocked in a pond on the NMDGF Red Rock Wildlife Management Area (NMDGF 1996); however, the effort was unsuccessful.	None. There is no suitable aquatic habitat in the Project Area.
<i>Oncorhynchus</i> <i>gilae</i> Gila trout	Threatened (USFWS 1967, USFWS 2006b); no critical habitat.	Inhabits perennial montane streams in coniferous and mixed woodland, montane coniferous forest, and subalpine forests (USFWS 2003). These streams area characterized by high flow variability but with low turbidity and high dissolved oxygen. Spawns in areas with flow over substrates of coarse sand or gravel. Juveniles likely use areas with slow current such as stream margins, side channels or shallow bars. Subadults favor riffle habitats whereas adults prefer pool habitats (USFWS 2003). Elevation: 5,400–9,200 ft (USFWS 2003).	Arizona and New Mexico, U.S. (USFWS 2003).	In New Mexico, this species historically occurred in the headwater streams of the Gila and San Francisco rivers. As of 2001, there were documented populations in Grant, Catron, and Sierra counties, New Mexico (USFWS 2002b). Three streams within Grant County were known to contain populations of the Gila trout (McKnight Creek, Sheep Corral Canyon, and Black Canyon). Gila trout were introduced into McKnight Creek (USFWS 1993b).	None. There is no suitable aquatic habitat in the Project Area.

Species Name	Federal Status	Known Suitable Habitat	Total Range	Distribution in New Mexico	Potential to Occur
MAMMALS					
<i>Canis lupus baileyi</i> Mexican gray wolf	Endangered (USFWS 1975, USFWS 2015a); non-essential experimental population (USFWS 2015a); non-essential experimental population remanded but remains in place until a new rule is finalized (Ctr. for Biological Diversity v. Jewell 2018).	Occurs in sparsely to densely forested mountainous terrain or adjacent grasslands where prey is abundant. Prey species include cervids, peccaries, lagomorphs and rodents (USFWS 2015a). Elevation: 3,000–12,000 ft (AGFD 2001b).	The <i>baileyi</i> subspecies occurs in Arizona and New Mexico, U.S. and Sonora, Mexico (USFWS 2015a).	This species has been translocated into the Gila National Forest in New Mexico. The non-essential experimental population boundaries are south of I-40 and is divided into management zones. Zone 1: Initial releases and translocations can occur into Apache-Sitgreaves National Forests, and the Tonto Basin Ranger District of Tonto National Forest. Zone 2: Areas outside of Zone 1, south of I-40 and east of Hwy 60/89 and 93, I-10 and I-19 allows for natural dispersal and occupancy. Initial releases allowed on private and tribal land with approved management agreements. Translocations and release of pups less than 5-months old allowed on Federal lands. Zone 3: Areas south of I-40 and west of Hwy 60/89 and 93, I-10 and I-19. Within Zone 3 no releases or translocations are allowed but can be occupied by naturally dispersing individuals (USFWS 2015a).	Unlikely. While the Project Area occurs within the secondary recovery zone of the Blue Range Recovery Area, and suitable habitat for the wolf exists in areas surrounding the site, no wolves have been documented on this site Currently, there are no packs within 45 miles of the Project Area according to the USFWS Mexican wolf tracking (USFWS 2021c). However, due to the high mobility of this species, it is possible that an occasional wolf could disperse through the area. Given that the size of the Project Area is negligible relative to the available habitat for this species, the sensitivity of gray wolves to disturbance (USFWS 1998a), it is highly unlikely that this species will occur in the Project Area.

Species Name	Federal Status	Known Suitable Habitat	Total Range	Distribution in New Mexico	Potential to Occur
Leptonycteris nivalis Mexican long-nosed bat	Endangered (USFWS 1988), no critical habitat.	A colonial cave dweller that usually inhabits deep caverns, but also can be found in mines, culverts, hollow trees, and unoccupied (USFSW 1988). This bat occupies a variety of habitats from high- elevation pine oak woodlands to sparsely vegetated deserts. Foraging habitat includes columnar cacti and succulents such as saguaro cactus and paniculate agaves (century plants) (USFWS 1988). Elevation: 3,700-7,800 ft (USFWS 1988)	The Mexican long-nosed bat has been found in extreme southwestern New Mexico, the Big Bend area of Texas, the Chinati Mountains of Presidio County, Texas and southward to central Mexico (USFWS 1988).	This species has been documented in the "bootheel" mountain ranges of southwestern New Mexico in Hidalgo County. There are known roosts for these species in the Animas Mountains, with another potential population in the Big Hatchet Mountains (Bogan, Cryan, and Weise 2006).	None. Although there is a known roost site in the Bootheel mountain ranges of southwestern New Mexico region (Bogan, Cryan, and Weise 2006), the Project Area is outside the reported geographic range for this species. Furthermore, the Project Area does not contain suitable foraging habitat for this species. An internal survey of a decline shaft in the Project vicinity in 2014 by Bat Conservation International (BCI) concluded that this species does not occur (BCI 2014). This species is not expected to occur in the Project Area.

Species Name	Federal Status	Known Suitable Habitat	Total Range	Distribution in New Mexico	Potential to Occur
REPTILES		•		• •	
<i>Thamnophis eques</i> <i>megalops</i> Northern Mexican gartersnake	Threatened (USFWS 2014b); designated critical habitat (USFWS 2021a).	This species is strongly associated with water due to its primarily aquatic prey base and is heavily dependent on fish species. Occurs near or in ponds, cienegas, lowland river riparian forests and woodlands, and upland stream gallery forests. Avoids steep mountain canyons. Most abundant in densely vegetated habitat. Associated with a variety of biotic communities including Sonoran Desertscrub, Semidesert Grasslands, Interior Chaparral, Madrean Evergreen Woodland and into the lower reaches of Petran Montane Conifer Forest (AGFD 2012, USFWS 2013b). Northern Mexican gartersnakes may be found up to one mile (or more) away from water, using terrestrial habitat for brumation, digestion, or for thermoregulatory needs such as developing young (Jeff Servoss, USFWS pers. comm. to D. Cerasale, April 18, 2016). Elevation: 130–8,497 ft (USFWS 2014b) but is most common below 5,000 ft (AGFD 2012).	Occurs in Arizona and New Mexico, U.S. (USFWS 2014b). Although it is poorly known, the range extends into Mexico and is thought to include Sonora, Chihuahua, Durango, Coahuila, Zacatecas, Guanajuato, Nayarit, Hidalgo, Jalisco, San Luis Potosí, Aguascalientes, Tlaxcala, Puebla, México, Michoacán, Oaxaca, Veracruz, and Querétaro (AGFD 2012).	The status of this species in New Mexico is uncertain, although it is possible that this species may occur in Mule Creek (USFWS 2014d), and there is proposed critical habitat for this species in Gila River and Duck Creek, although portions of these areas are being considered for exclusion (USFWS 2020b); however, it is likely extirpated.	None. There is no suitable aquatic habitat in the Project Area and the nearest suitable habitat is well outside of the dispersal capability of this species. There is no designated critical habitat in the Project Area.

Species Name	Federal Status	Known Suitable Habitat	Total Range	Distribution in New Mexico	Potential to Occur
Thamnophis rufipunctatus Narrow-headed gartersnake	Threatened (USFWS 2014b); proposed critical habitat (USFWS 2020b).	This species is strongly associated with pool and riffle habitats in clear, rocky streams habitats in Petran Montane Conifer Forest, Great Basin Conifer Woodland, Interior Chaparral and the Arizona Upland subdivision of Sonoran Desertscrub. Occasionally utilizes lake shoreline habitats (USFWS 2014b). The narrow- headed gartersnake primarily preys on fish species (USFWS 2014b). Bank-line vegetation is an important habitat component and this species favors areas with shrub- and sapling-sized plants for thermoregulation (USFWS 2014b). This species has been documented using site up to 656 ft away from the floodplain for hibernation (USFWS 2014b). This species is typically surface active between March and November with air temperatures of 52° to 89° F (USFWS 2014b). Elevation: 2,300–8,000 ft (USFWS 2014b).	Occurs in Arizona and New Mexico, U.S. (USFWS 2014b).	In New Mexico, this species is confined to the Catron, Grant, and Hidalgo counties where it reaches the easternmost edge of its distribution, where it uses suitable rocky rivers and streams of the San Francisco and Gila River drainages. This species is expected to exist within the San Francisco River drainage at low densities. Individuals have been recently detected in Saliz Creek, Whitewater Creek, Diamond Creek, and Dry Blue Creek near the Arizona border in Catron County (NMDGF 2020).	None. There is no suitable aquatic habitat in the Project Area and there is no suitable prey base (fish) for this species. The nearest suitable aquatic habitat is outside of the dispersal capabilities of this species; thus, this species is not expected to occur. There is no critical habitat in the Project Area.

Species Name	Federal Status	Known Suitable Habitat	Total Range	Distribution in New Mexico	Potential to Occur
Aquila chrysaetos Golden eagle	Bald and Golden Eagle Protection Act (16 U.S.C. 668-668c).	Range-wide, breeds in a wide variety of open habitats, with nests typically on cliffs, and avoids heavily forested areas (Katzner et al. 2020). In Arizona, prefers pinyon-juniper woodlands and Sonoran desertscrub (Driscoll 2005). Constructs large nests on cliff ledges, rock outcrops, tall trees or, rarely, transmission towers (Driscoll 2005). Golden eagles are known to forage within 4.4 miles of the nest (Tesky 1994), generally in open habitats where prey is available (Katzner et al. 2020). Primarily feeds on small mammals (greater than 80% of prey items) but also consumes birds, reptiles and fish (Katzner et al. 2020). In the western U.S. average territory size ranges from 22 to 55 square miles (AGFD 2002b). Elevation: In Arizona, typically breeds between 1,300–9,000 ft (Driscoll 2005).	This species is a short to medium-distance partial migrant with a Holarctic distribution (Katzner et al. 2020). In North America, primarily breeds in western portion of the continent from Alaska to central Mexico. Northern most populations are typically migratory. Year- round and non-breeding populations occur from central Saskatchewan to British Columbia, Canada and south throughout its range and sparsely in the eastern U.S. (Katzner et al. 2020).	In New Mexico, Golden Eagles breed locally in suitable habitat throughout the state (Katzner et al. 2020, Parmeter, Neville, and Emkalns 2002).	Possible. Golden eagles have been detected within 3 miles of the Project Area (eBird 2021, accessed 1/5/2021) and the site contains marginally suitable foraging habitat. There are no cliffs within the Project Area that could serve as suitable nesting habitat, although there are some ponderosa pines are present. Given the nearby sightings of golden eagles and marginally suitable habitat present, it is possible that golden eagles may occur within or in the vicinity of the Project Area.

Table 2. BGEPA Listed Species evaluated for potential to occur in the Project Area

Species Name	Federal Status	Known Suitable Habitat	Total Range	Distribution in New Mexico	Potential to Occur
Haliaeetus leucocephalus Bald eagle	Bald and Golden Eagle Protection Act (16 U.S.C. 668-668c).	Breeding is concentrated in coastal areas, along rivers, lakes or reservoirs. Typically breeds in forested areas with edge habitat within 1.3 miles of aquatic habitats suitable for foraging. Prefers areas of shallow water and shorelines for fishing and hunting wide variety of waterfowl, and small aquatic and terrestrial mammals. Fish are preferred prey, but carrion is used extensively whenever encountered. Nests away from human disturbance in large trees and rarely on cliff ledges or on the ground when trees are absent. Winters primarily in coastal areas or along major river systems with adequate prey availability and large trees for perching (Buehler 2020). Elevation: In Arizona, 460– 7,930 ft (AGFD 2011a).	south of the tundra throughout Canada and the U.S., excluding Hawaii. Additionally, small breeding populations occur in Baja California, Sonora and	In New Mexico, bald eagles are present casually to occasionally in summer, but they migrate and winter almost statewide, although there is limited breeding in New Mexico (Buehler 2020).	Unlikely. The Project Area within the range of this species and there are citizen scientists' sightings of bald eagles within ten miles of the site (eBird 2021, accessed 1/5/2021). However, the Project Area does not contain large bodies of water associated with this species. While it is possible that a bald eagle may fly over the Project Area when foraging, given the absence of preferred habitat, it is unlikely that this species will occur.

Species Name	Known Suitable Habitat	Total Range	Distribution in New Mexico	Potential to Occur		
AMPHIBIANS						
<i>Lithobates</i> <i>yavapaiensis</i> Lowland leopard frog	Occur in a variety of perennial to near perennial waters in desert grasslands to pinyon juniper biotic communities (AGFD 2006). Inhabits large rivers, streams, canals, cienegas, cattle tanks or other aquatic features (Rorabaugh 2008). Can survive in semi- permanent aquatic systems by retreating into deep mud cracks, mammal burrows, or rock fissures, but large pools are required for adult survival and reproductive efforts (Bureau of Reclamation 2016). Elevation: In Arizona, from 480–6,200 ft (AGFD 2006).	Historic range included Arizona, California, Nevada, New Mexico, U.S. and extreme northeastern Baja California, northern Sonora, and possibly northwestern Chihuahua, Mexico (AGFD 2006, Bureau of Reclamation 2016). Current range is restricted to southern Arizona and adjacent portions of Sonora (Bureau of Reclamation 2016).	Is thought to be extremely rare and likely extirpated in the state. A 1995 survey of 72 potential locations in the state, including six historical sites that had not been surveyed in the past 10 years, resulted in no observations. Populations are now believed to be extirpated or occurring in very low numbers (BISON-M 2019c).	None. There is no suitable aquatic habitat in the Project Area, and this species is likely extirpated from the state.		

Table 3. NMDGF-Listed Species evaluated for potential to occur in the Project Area

Species Name	Known Suitable Habitat	Total Range	Distribution in New Mexico	Potential to Occur
BIRDS		-	-	-
Melozone aberti	Occupies riparian areas with cottonwood-willow woodlands, mesquite bosque, marshes and mixed		Found along portions of the Gila River from the Arizona border to	Unlikely.
Abert's towhee	exotic-native vegetation within the lower Sonoran life zone. Prefers a dense understory (Tweit and Finch 1994). Most abundant in low-elevation riparian vegetation with cottonwood, willows and mesquite or dry washes with dense thickets. Additionally, utilizes areas with dense stands of tamarisk, patches of dense shrubs along irrigation ditches or run-off retention ponds in agricultural areas and densely vegetated suburban areas (Corman 2005a). Occurs in the same habitat year-round (Tweit and Finch 1994). In its New Mexico range, this species uses thickets of seepwillow and other riparian habitats. Elevation: In Arizona and neighboring states, generally below 4,300 ft (Corman 2005a).	also extends into adjacent portions of southeastern California, southwestern New Mexico, southeastern Nevada, and extreme southwestern Utah, U.S. Additionally, there are populations just south of the international border in Baja California and Sonora, Mexico (Corman 2005a, Tweit and Finch 1994).	Mogollon Creek in Grant County, and at the San Simon Cienega in Hidalgo County where suitable habitat exists (BISON-M 2018a, Tweit and Finch 2020).	There are citizen scientist sightings of this species in nearby Tyrone (eBird 2021). However, the species is rarely detected in the general vicinity and the Project Area does not contain suitable riparian habitat. This species may occur as a vagrant.

Species Name	Known Suitable Habitat	Total Range	Distribution in New Mexico	Potential to Occur
<i>Haliaeetus</i> <i>leucocephalus</i> Bald eagle	Breeding is concentrated in coastal areas, along rivers, lakes or reservoirs. Typically breeds in forested areas with edge habitat within 1.3 miles of aquatic habitats suitable for foraging. Prefers areas of shallow water and shorelines for fishing and hunting wide variety of waterfowl, and small aquatic and terrestrial mammals. Fish are preferred prey, but carrion is used extensively whenever encountered. Nests away from human disturbance in large trees and rarely on cliff ledges or on the ground when trees are absent. Winters primarily in coastal areas or along major river systems with adequate prey availability and large trees for perching (Buehler 2020). Elevation: In Arizona, 460–7,930 ft (AGFD 2011a).	Migratory behavior varies among populations and age groups (Buehler 2020). Breeds south of the tundra throughout Canada and the U.S., excluding Hawaii. Additionally, small breeding populations occur in Baja California, Sonora and Chihuahua, Mexico (Buehler 2020). Winter range appears to be expanding as populations increase in size. Most populations are year- round residents with only the northern most populations in Alaska, U.S. and Canada withdrawing southward or to coastal areas (Fink et al. 2018).	Are present casually to occasionally in summer, but they migrate and winter almost statewide, although there is limited breeding in the state (Buehler 2020).	Unlikely. The Project Area is within the range of this species and there are citizen scientists' sightings of bald eagles within ten miles of the site (eBird 2021). However, the site does not contain large bodies of water associated with this species. While it is possible that a bald eagle may fly over the site while foraging, given the absence of preferred habitat, it is unlikely that this species will occur.
Centronyx bairdii [recently changed from Ammodramus bairdii] Baird's sparrow	Utilizes prairie habitats. Winters in areas of dense and expansive grasslands, with only a minor shrub component (Green et al. 2020). In southern New Mexico, this species prefers areas with denser grass cover than surrounding areas (BISON-M 2019a). Elevation: 3,900-6,570 ft (BISON-M 2019a).	Nests in the Dakotas, Montana, and Minnesota, as well as the Canadian provinces of Alberta, Manitoba, and Saskatchewan. Winters primarily in northern Mexico, although some may be found in southern Texas, New Mexico, and Arizona (BISON-M 2019a, Green et al. 2020).	Species migrates in the eastern and extreme southern areas of the state, where it is considered rare to uncommon (BISON-M 2019a, Green et al. 2020).	None. The Project Area lack of suitable habitat, this species is considered rare to uncommon in the state, and has only been detected irregularly in southwestern New Mexico (eBird 2021).

Species Name	Known Suitable Habitat	Total Range	Distribution in New Mexico	Potential to Occur
Vireo bellii	Breeds in a wide variety of dense shrubby habitats,	A neotropical migrant (Kus	Considered a common and	None.
	often near water, particularly in arid environments,	et al. 2020). Breeds	widespread summer resident in	Lack of suitable foraging or
Bell's vireo	including riparian scrub along drainages, successional	throughout the central and	southern parts of the state (Bailey	nesting habitat within the
	riparian vegetation, brushy fields, mesquite	southwestern U.S. including	1928, Hubbard 1978). They are	Project Area, and the Project
	brushlands, chaparral and young forests and	Arizona, Arkansas,	known populations in the lower	Area is above the elevation
	woodlands (Kus et al. 2020). In New Mexico, they	California, Colorado,	Gila Box, San Simon Cienega, and	preferred by this species.
	characteristically occurs near riparian habitat and	Illinois, Indiana, Kentucky,	Guadalupe Canyon.	There are no citizen scientist
	dense shrubland or woodland along lowland stream	Louisiana, Michigan,		records of this species from
	courses (Kus et al. 2020). In the southeast and southwest parts of the state, most nests occur in	Missouri, Nebraska, Nevada, New Mexico,		the vicinity of the Project Area
	willow, seepwillow, or hackberry (Kus et al. 2020)	North Dakota, Ohio,		(eBird 2021).
	winow, seepwinow, or mackberry (Rus et al. 2020)	Oklahoma, South Dakota,		
	Elevation: In Arizona, breeds 120-5,120 ft (Averill-	Texas, Utah, Wisconsin, and		
	Murray and Corman 2005).	Wyoming. Additionally,		
		breeds in northern Mexico		
		in Baja California, Baja		
		California Sur, Chihuahua,		
		Coahuila, Durango, Nuevo		
		Leon, San Luis Potosi,		
		Sinaloa, Sonora, Tamaulipas,		
		and Zacatecas. The		
		wintering range is less well		
		known but includes Baja		
		California Sur and south		
		along the Pacific Slope from		
		Sonora through Oaxaca, El Salvador, Honduras and		
		Nicaragua (Kus et al. 2020).		
		There are scattered winter		
		records throughout the		
		southern U.S. portion of the		
		breeding range and in		
		Florida (Kus et al. 2020).		

Species Name	Known Suitable Habitat	Total Range	Distribution in New Mexico	Potential to Occur
Cynanthus	Utilizes a wide variety of habitats across its range	A partial migrant, with the	Dependent on riparian habitat in	Unlikely.
latirostris	including riparian forest, thorn forest, tropical	northern most populations	extreme southwest portion of the	The Project Area does not
	deciduous forest, pine-oak forest and successional or	withdrawing southward	state in the Peloncillo and	contain the suitable forested
Broad-billed	disturbed habitats (Powers and Wethington 2020). In	(Powers and Wethington	Guadeloupe Mountains in	habitat and is outside of the
hummingbird	New Mexico, occurs along drainages with riparian	1999). Breeds in	Hidalgo County (Powers and	known breeding distribution.
	habitat (Powers and Wethington 2020). Additionally,	southeastern Arizona,	Wethington 1999). Have also	However, has been detected in
	uses densely vegetated washes with mesquite, netleaf	extreme southwestern New	been vagrant sightings of this	the vicinity of the Project
	hackberry, juniper or oaks, parks and residential areas	Mexico and rarely in	species in Hidalgo, Doña Ana,	Area, although very rarely
	(Corman 2005b). There is no information on habitat	southwestern Texas, U.S.	and Sierra counties (BISON-M	(eBird 2021).
	use during migration. Winters in habitats outside of the		2020a).	(CDird 2021).
	U.S. (Powers and Wethington 1999).	into Mexico in eastern		
		Sonora, western Chihuahua,		
	Elevation: Range-wide 490–9,840 ft (Powers and	Sinaloa, extreme western		
	Wethington 2020). In Guadeloupe Canyon, New	Durango, Nayarit, west		
	Mexico, breeds at approximately 4,480 ft (Powers and	Zacatecas, Aguascalientes,		
	Wethington 2020).	Jalisco, Guanajuato,		
		Querétaro, Hidalgo, Colima,		
		Michoacán, México D. F.,		
		northern Guerrero,		
		northern Puebla, extreme		
		western Vera Cruz, Oaxaca,		
		extreme southwestern		
		Chiapas, San Luis Potosí,		
		extreme western		
		Tamaulipas, and extreme		
		southern Nuevo León		
		(Powers and Wethington		
		1999). During the winter,		
		most individuals leave the		
		U.S., northern Sonora and		
		Nuevo León (Corman		
		2005b, Powers and		
		Wethington 1999).		

Species Name	Known Suitable Habitat	Total Range	Distribution in New Mexico	Potential to Occur
Antrostomus [=Caprimulgus] ridgwayi Buff-collared nightjar	Prefers arid and densely vegetated areas and is often found in ravines, washes or rocky canyons (Bowers and Dunning 1997). Buff-collared nightjars do not build nests and instead lay eggs directly on the ground (Bowers and Dunning 1997). There is no information about habitat use during migration and this species winters in habitats outside of the U.S. (Bowers and Dunning 1997). Elevation: Across range, has been detected from sea- level to 7,870 ft (Bowers and Dunning 2020).	Migratory behavior of this species is poorly understood, but it is a suspected partial migrant with the northern most populations likely migratory (Bowers and Dunning 1997). Breeding range includes southeastern Arizona and extreme southwestern New Mexico, U.S. Breeding range extends southward into Mexico through eastern Sonora, western Chihuahua, Sinaloa, western Durango, south on the Pacific Slope to Oaxaca, northern Guerrero, Morelos, central Chiapas, and central Vera Cruz. Additional breeding populations occur in central Guatemala, west-central Honduras, and possibly central Nicaragua. Winter range is similar to the breeding range except the northern most populations withdraw from the US, north and central Sonora, Chihuahua and Durango (Bowers and Dunning 1997).	Detected in extreme southwestern portion of the state in of Hidalgo and Doña Ana counties (BISON- M 2017c).	None. The Project Area is outside of the known distribution of this species and there have been no citizen scientist records of this species in the vicinity (eBird 2021).

Species Name	Known Suitable Habitat	Total Range	Distribution in New Mexico	Potential to Occur
Buteogallus anthracinus Common black hawk	Is associated with swamps, marshes, flooded forests, coastal plains, mangroves, and riparian areas with perennial water. In the southwestern U.S. they are an obligate riparian species (Schnell 2020). In Arizona, this species occurs along perennial and intermittent streams with perennial pools in drainages with sycamores, Arizona alder, Fremont cottonwood, Arizona cypress, Arizona walnut, Goodding's willow, velvet ash, velvet mesquite or tamarisk. Hunts for arthropods and small vertebrates including fish, frogs, snakes, and lizards from streamside perches. High branches, rock ledges, sandbars or streamside rocks are used as foraging perches (Schnell 2020). U.S. populations are migratory and winter in Mexico or further south (Schnell 2020). Migratory habitat is insufficiently known, but this species is generally believed to follow riparian corridors (Sadoti 2010). Elevation: In Arizona, 1,800–7,000 ft (Corman and Wise-Gervais 2005).	A partial migrant. Migratory breeding populations in extreme southern Utah and Nevada, Arizona, New Mexico and western Texas in the U.S. and eastern Sonora, western Chihuahua, western Durango, and eastern Nayarit. Resident from Sinaloa and Tamaulipas and south, primarily along the coasts to Ecuador, Columbia, and Venezuela in northern South America. Occasional individuals have been reported overwintering in southern Arizona (Schnell 2020).	Found along the Gila, San Francisco, and Mimbres rivers in the southwest quadrant of the state, as well as along the Rio Hondo in the southeast. It occasionally nests along the Rio Grande as far north as Albuquerque, and in the Canadian River and Upper Pecos drainages. (AGFD 2013a, Corman and Wise- Gervais 2005).	Unlikely. While there is no suitable habitat in the Project Area, there have been citizen scientist detections of this species within 10 miles of the Project Area (eBird 2021). As there are ephemeral water features in the Project Area, it is possible that this species may fly over the site while foraging or migrating, although this is very unlikely.
Columbina passetine Common ground dove	Inhabit arid, open woodlands in the early stages of forest development, including pine woods, hammocks, lake shores, forest edges, coastal dunes, mesquite flats, river bottom woodlands, deserts, desert scrublands, oak scrublands, and savannas (Bowman 2020). Also found in human landscapes, especially irrigated farm fields and residential neighborhoods. Elevation: 1,000 to 6,000 ft in New Mexico (BISON-M 2017e).	California to southern Florida, with populations occurring through Central	Formerly was most regularly found in the southern part of the state at Las Cruces in the Rio Grande drainage and near Carlsbad (BISON-M 2017e).	Unlikely. There is potentially suitable habitat in the Project Area but there are no eBird records in the vicinity (eBird 2021).

Species Name	Known Suitable Habitat	Total Range	Distribution in New Mexico	Potential to Occur
Costa's hummingbird	Breeds in Sonoran and Mojave desertscrub, coastal scrub, chaparral and tropical deciduous forest (Baltosser and Scott 1996). In Arizona, this hummingbird occurs in upland desertscrub, desert washes and in riparian vegetation associated with springs or intermittent streams (Corman 2005c). During migration, this species uses xeric habitats but also is known to travel along drainages, which may be more mesic than habitats used during breeding (Baltosser and Scott 1996). Arizona populations may travel westward to summer in chaparral and costal scrub of California and Baja California (Baltosser and Scott 1996). Elevation: In Arizona, typically 100–4,700 ft, but occasionally up to 7,800 ft (Corman 2005c).	A partial migrant (Baltosser and Scott 1996). Migratory breeding populations occur in east-central California, southern Nevada, Arizona and extreme southwestern New Mexico and Sonora, Mexico. Resident breeding populations occur in southern California, southwestern Arizona and in Baja California, Baja California Sur and northwestern Sonora, Mexico. Wintering populations occur in southern Sonora, Sinaloa and Nayarit (Baltosser and Scott 1996).	Uncommon and sporadic breeder in the southwest and south-central mountains, and is most commonly found in Guadalupe Canyon and in side canyons along the lower Gila River from Cliff south (BISON- M 2017f).	Unlikely. There is marginally suitable habitat of ephemeral washed in the Project Area, and there have been citizen scientist detections of this species within 10 miles of the site (eBird 2021). It is possible that this species may fly over the site while foraging or migrating.

Species Name	Known Suitable Habitat	Total Range	Distribution in New Mexico	Potential to Occur
Trogon elegans	Most common tropical deciduous forest (Williams	A partial migrant, with only	Scattered records in Guadalupe	Unlikely.
	2011) but uses a wide variety of habitats including	the northern most	Canyon and is also described as	The Project Area is outside of
Elegant trogon	semi-arid pine-oak woodland, xeroriparian areas in	populations withdrawing	rare in the Peloncillo and Animas	the known current distribution
	thornscrub, thorn forest, pine and pine-oak forests,	southward (Kunzmann,	mountains (BISON-M 2017g,	of this species, although there
	riparian woodlands, montane rainforest and plantations		Kunzmann et al. 2020).	is one historical record of this
	(Kunzmann, Hall, and Johnson 1998). Habitat use in	Williams 2011). Breeds from		species from 1986 in the Big
	New Mexico is poorly known, but in Arizona, this	southeastern Arizona and		Burro Mountains (eBird 2021).
	species breeds in canyons with large sycamores and	southwestern New Mexico,		Given the rarity of this species
	Madrean pine-oak woodlands and, less frequently, in	U.S. south through Mexico		in the state, it is unlikely this
	lower elevation canyons with sycamores and adjacent	from Sonora and Chihuahua		species will occur in the site.
	slopes with scattered oaks, pinyon pine or juniper	along the Pacific Slope and		species will been in the site.
	(Corman 2005d). There is no information on migration			
	habitat (Kunzmann, Hall, and Johnson 1998, Williams	Nuevo León to southern		
	2011).	Oaxaca. Additionally, occurs		
	Elevation: Range not well known in New Mexico. In E	in southeastern Guatemala,		
		El Salvador, western		
	Arizona, typically 3,400–6,800 ft (AGFD 2014) but	Honduras, Nicaragua and		
	have been observed above 7,000 ft (Corman 2005d).	northwestern Costa Rica		
		(Kunzmann, Hall, and		
	J	Johnson 1998). During the		
		winter, U.S. and northern		
		Sonora populations		
		withdraw southwards		
		(Williams 2011).		

Species Name	Known Suitable Habitat	Total Range	Distribution in New Mexico	Potential to Occur
<i>Melanerpes</i> <i>uropygialis</i> Gila woodpecker	Occurs in desert areas with large cacti or trees, dry subtropical forests, riparian woodlands and residential areas (Edwards and Schnell 2000). In Arizona, this species is most common in upland areas of Sonoran Desert with abundant saguaros, paloverde, mesquite, and ironwood. Is present, but less common in low desert areas and washes where there are few to no saguaros. Commonly nests in riparian woodlands with Fremont cottonwood, Goodding's willow, mesquite, or sycamores. Generally tolerant of some types of human activities and utilizes residential and rural areas (Bradley 2005). They utilize similar habitat throughout the year (Edwards and Schnell 2000). Elevation: In Arizona, 150–4,800 ft (Bradley 2005). In New Mexico, 3,000-5,000 ft (BISON-M 2018e).	California, Baja California	Present only in extreme southwest part of the state, in Grant and west Hidalgo counties (Edwards and Schnell 2000). Primarily found in the lower Gila Valley in both Grant and Hidalgo counties, Guadalupe Canyon, San Simon Cienega, drainages of the Animas and Peloncillo Mountains, and Bitter Creek in western Grant County (BISON-M 2018e, Edwards and Schnell 2000).	Unlikely. The Project Area is within the known geographic range, and there are eBird records in the vicinity near Silver City (eBird 2021). However, there is no suitable desert habitat in the site.

Species Name	Known Suitable Habitat	Total Range	Distribution in New Mexico	Potential to Occur
<i>Viteo vicinior</i> Gray vireo	Preferred breeding habitat includes pinyon pine-juniper woodlands, oak scrub and chaparral in arid mountain ranges and high plains (Barlow, Leckie, and Baril 2020). In Arizona and New Mexico, occurs in chaparral- juniper and dwarf conifer forests, as well as sites with Graves oak (<i>Quercus gravesii</i>), mixed piñon, and madrone (<i>Arbutus</i> spp.; (Barlow, Leckie, and Baril 2020). Occasionally occurs in chaparral dominated slopes and Madrean evergreen oak woodlands with only scattered pinyon pine or junipers (Corman 2005e). Habitat used during migration is likely similar to the breeding and wintering habitats. In Arizona, wintering habitat includes lowland Sonoran desertscrub and rocky canyons in desert mountains. Elsewhere in the wintering range this species uses Chihuahuan desertscrub and lowland riparian areas with willow and cottonwood near springs or intermittent streams (Barlow, Leckie, and Baril 2020). Elevation: Typically breeds 3,500–6,800 ft (Corman 2005e), winters much lower (Barlow, Leckie, and Baril 2020).	A short-distance migrant (Barlow, Leckie, and Baril 2020). Breeds from central and southern Utah and western Colorado, south to southern Nevada, Arizona, and New Mexico, U.S. Isolated populations also breed in southern California, Baja California, western Texas, U.S. and in Mexico in northwestern Coahuila and possibly north-central Durango. Wintering range is poorly known, but this species has been reported from south- central Arizona, western Sonora, Baja California Sur and western Texas (Barlow, Leckie, and Baril 2020).	Rare summer residents of the Gila National Forest and only in the state during the warmer months. Has been recorded in central and western counties east to Pecos, western San Miguel County, and Gran Quivara National Monument, eastern Socorro County, the Silver City area, the foothills of the Magdalena, Manzanita, and Sandia mountains and in the southeast in the Guadalupe Mountains and in eastern Otero County (BISON-M 2017i).	Unlikely. The Project Area is within the known distribution of this species, has potentially suitable woodland habitat, and there are eBird records within the immediate vicinity (eBird 2021). However, this species is rarely detected in New Mexico, and thus it is unlikely to occur in the Project Area.

Species Name	Known Suitable Habitat	Total Range	Distribution in New Mexico	Potential to Occur
Calothorax lucifer	Range-wide, this species primarily occurs in arid	Migratory behavior is poorly	A rare breeder and sparse visitor	Unlikely.
	habitats including desertscrub, densely vegetated dry	understood, but this species	to the mountain ranges in the	2
Lucifer	washes, lava fields, volcanic hills, rocky slopes but	is likely primarily migratory	southwestern portion of the state	While the Project Area may
hummingbird	occasionally uses deciduous riparian woodland (Scott	(Scott 1994). There are	including Post Office Canyon in	contain some marginally
nummigona	1994). Little is known about habitat use in New	sparse breeding populations	the Peloncillo Mountains. Has	suitable woodland habitat, it is
	Mexico. There is no information on migratory habitat	in southeastern Arizona,	also been recorded in the	a rare vagrant to New Mexico,
	and this species winters outside of the U.S. (Scott	extreme southwestern New	Peloncillos at Clanton Canyon	and has only been detected in
	1994). However, individuals have been reported from	Mexico and the Big Bend	and Skeleton Canyon (BISON-M	the vicinity of the Project Area
	feeding stations in drainages dominated by sycamores,	region of Texas, U.S. The	2018f).	twice in the past 35 years, both
	Madrean evergreen oak woodlands or pine-oak forest	breeding range extends		times in Silver City (eBird
	during the presumably post-breeding period (Corman	along the Sierra Madre		2021). Given the rarity of this
	2005f).	Occidental and Oriental in		species in New Mexico, it is
		northeastern Sonora,		unlikely to occur in the site.
	Elevation: Range-wide 2,625–7,220 ft (Scott 1994).	Chihuahua, Durango,		
		Coahuila and Nuevo Leon		
		to the Central Plateau and		
		possibly as far south as		
		Puebla (Scott 1994). Winters		
		in central and southwestern		
		Mexico in Jalisco,		
		Guanajuato, Querétaro,		
		Guerrero, Oaxaca, Colima,		
		Michoacán and Morelos		
		(Scott 1994).		

Species Name	Known Suitable Habitat	Total Range	Distribution in New Mexico	Potential to Occur
Anaxyrus	Primarily warm coastal marine and estuarine	Pacific coast from southern	Rare post-breeding vagrant to	None.
microscaphus	environments year-round. Generally rare inland, but	California south to central	water bodies across the state	
1	regular post-breeding visitor to inland waters in the	Mexico (including Gulf of	(BISON-M 2017b).	There is no suitable inland
Duoma naliaan	southwestern U.S. (Shields 2020) Very little is known	California), Honduras,		water habitat in the Project
Brown pelican	about the habitat use of this species in New Mexico.	Costa Rica, Panama,		Area.
		Galápagos Islands,		
	Elevation: Unknown for New Mexico.	Colombia, and southern		
		Ecuador. On the Atlantic,		
		this species is found in the		
		Gulf of Mexico, and		
		Caribbean coasts from		
		Maryland south around		
		Florida and west to		
		southern Texas; from		
		southern Veracruz, Mexico,		
		east to northern Honduras.		
		Also found in the Bahamas,		
		Greater and Lesser Antilles,		
		Trinidad and Tobago,		
		Venezuela, and Colombia.		
		Also inland at Lake		
		Okeechobee, Florida and		
		Salton Sea, California		
		(Shields 2020)		

Species Name	Known Suitable Habitat	Total Range	Distribution in New Mexico	Potential to Occur
Phalacrocorax	Inhabits a wide variety of wetlands in fresh, brackish,	Breeding resident	Found throughout the state in	None.
brasilianus	or saltwater. In coastal areas, this species remains	throughout lowland South	areas with suitably large bodies of	
	close to the shore in sheltered bays, inlets, estuaries,	America and Aruba. Largely	water (BISON-M 2018g).	The Project Area does not
Neotropic	lagoons, rock outcrops, and islands. Inland, occupies	resident in Central America		contain suitable foraging or
cormorant	broad slow-flowing rivers, mountain streams, lakes,	to northwestern Mexico,		breeding habitat of large water
	marshes, swamps, and reservoirs. Habitat	and north to Gulf Coast of		bodies.
	requirements include water deep enough for diving	United States from Texas to		
	and elevated perches in trees and shrubs (Telfair II	Louisiana, with inland		
	and Morrison 2020)	breeding colonies		
		established in Louisiana,		
	Elevation: across range, found from sea-level to 16,400	Mississippi Delta, southern		
	ft in the Andes (Telfair II and Morrison 2020).	Florida, southwestern		
		Arkansas, southeastern and		
		north-central Oklahoma,		
		central Kansas, eastern		
		South Dakota, southern		
		New Mexico, south-central		
		Arizona, and southern,		
		eastern, north-central, and		
		western Texas (Telfair II		
		and Morrison 2020).		
		Nonbreeding range is		
		similar to breeding range		
		(Telfair II and Morrison		
		2020)		

Species Name	Known Suitable Habitat	Total Range	Distribution in New Mexico	Potential to Occur
Species Name Falco femoralis septentrionalis Northern aplomado falcon	Known Suitable Habitat Within the U.S., this species uses coastal prairies, desert grasslands, oak woodlands and riparian gallery forest (Keddy-Hector, Pyle, and Pattern 2017). Historically occurred in relatively flat and open habitats (USFWS 2014c). Builds nests in large trees, cliffs, utility poles, artificial platforms or on the ground when elevated nest sites are not available (Keddy-Hector, Pyle, and Pattern 2017). Is expected to use similar habitat year- round (Keddy-Hector, Pyle, and Pattern 2017). Elevation: In southwestern U.S., most common from 3,300–4,900 ft (AGFD 2001c).	Mostly non-migratory, although local nomadic movement may occur (Keddy-Hector, Pyle, and Pattern 2017). The <i>septentrionalis</i> subspecies occurs in New Mexico and Texas, U.S. and the Mexican states of Chihuahua, northwestern Chiapas, western Campeche, Oaxaca, San Luis Potosi, Tabasco, and Vera Cruz (USFWS 2014c). Before reintroductions in Texas, the last known breeding of this species in the U.S. occurred in New Mexico in	Distribution in New Mexico Occasional in the southern portion of the state; rare and local, mainly in grassland-shrubland areas at lower elevations (BISON- M 2017a).	None.
		southern New Mexico.		

Species Name	Known Suitable Habitat	Total Range	Distribution in New Mexico	Potential to Occur
Camptostoma	Occurs in arid to semi-humid brushy areas, thickets	A partial migrant, with	Breeds irregularly in Guadalupe	None.
imberbe	and forest edges, commonly along streams and dry	northern-most populations	Canyon in extreme southwest	
	washes (Tenney 2000). In New Mexico, irregular and	being short-distance	Hidalgo County. Occasionally	The Project Area is outside of
NT	uncommon in lowland riparian woodland and adjacent	migrants (Tenney 2000).	may occur in the Animas	the known geographic range
Northern beardless	scrub (Tenney 2000). Also uses mesquite bosque and	Breeds locally in	Mountains and north into	and is an irregular and rare
tyrannulet	intermittent foothill drainages or dry washes with	southcentral and	southern Grant County (BISON-	visitor to the state.
	mesquite and netleaf hackberry (Corman 2005g).	southeastern Arizona,	M 2017j)	
	Migration habitat use is poorly known but has been	extreme southwestern New		
	reported in areas with desertscrub. Wintering habitat is	Mexico and in south Texas		
	similar to breeding habitat and includes lowland	along the Rio Grande		
	riparian woodland and adjacent habitats, chaparral and	Valley. Range extends		
	mesquite (Tenney 2000).	southward from U.S.		
		populations through Mexico		
	Elevation: Poorly known for New Mexico. In Arizona,	to Guatemala, although is		
	breeds 1,920–4,600 ft (Corman 2005g).	absent from western		
		Sonora, northwestern		
		Sinaloa, the north Central		
		Plateau, and the highlands		
		of southeastern Chiapas.		
		Also occurs in El Salvador,		
		Honduras, Nicaragua and		
		Costa Rica (Tenney 2000).		
		Winter range is the same as		
		the breeding range with only		
		a portion of the populations		
		in the northern-most extent		
		of the range withdrawing		
		(Tenney 2000).		

Species Name	Known Suitable Habitat	Total Range	Distribution in New Mexico	Potential to Occur
<i>Falco peregrinus</i> <i>anatum</i> American peregrine falcon	Breeds in a wide range of open habitats (White et al. 2002). Prefer steep cliffs that overlook woodlands and riparian areas. Habitat selection is mainly driven by the abundance of prey (birds and occasionally bats). They dive from cliffs to ambush prey. Usually forages within 9 miles of the nest site, but foraging distances of 15 miles are common (Luensmann 2010). Can be found in less optimal habitats, such as small, broken cliffs or cliffs in xeric areas, when preferred habitat is not available. Will roost on tall buildings when prey is abundant (AGFD 2002a). In Arizona, this species is most often found in forested regions from pinyon pine-juniper and evergreen oaks to ponderosa pine and mixed conifer, to cold-temperate desertscrub and Sonoran desertscrub (AGFD 2002a, Burger 2005). Migratory and overwintering habitats are diverse and include similar habitats to those used during breeding and areas devoid of cliffs (White et al. 2002).	<i>F. peregrinus</i> occurs on every continent expect Antarctica (White et al. 2002). The <i>anatum</i> subspecies is a partial migrant and breeds throughout North America south of the tundra, excluding coastal Pacific Northwest, to northern Mexico (White et al. 2002). Winter range includes portions of the breeding range where prey is abundant year-round and extends south through Central America and South America through Chile (AGFD 2002a, White et al. 2002).	They pPass through the state during migration from March- May and there are isolated breeding records throughout the state (White et al. 2002).	Possible . While there is no the cliff habitat for nesting on the site, there are recent detections of peregrine falcons from in the vicinity of the Project Area (eBird 2021). It is possible that this species could pass through the site while foraging.
Empidonax	Breeds in successional stands of dense riparian	They are a long-distance	Populations occur along the Rio	None.
traillii extimus Southwestern willow flycatcher	vegetation composed of trees and shrubs along rivers or lakes (AGFD 2002c, USFWS 2013a). Migrates along riparian habitats, including those with shorter or more sparse vegetation or smaller patches than would be suitable for nesting (USFWS 2013a). They are a long-distance neotropical migrant and winters in habitats outside of the U.S. (Sedgwick 2020). Elevation: In Arizona, 75–9,180 ft (AGFD 2002c).	neotropical migrant (Sedgwick 2020). Breeds in Arizona, California, Colorado, New Mexico, Nevada, Texas and Utah, U.S. Winters in southern Mexico and south to northern South America (Sedgwick 2020, USFWS 2013a).	Grande and Gila River drainages, with much smaller populations at isolated locales in the San Juan, upper Canadian, Zuni, San Francisco, Mimbres, and Pecos river drainages (NMDGF 2018). Historical breeding records are also known from the Canadian, Chama, San Francisco, San Juan, and Zuni River drainages. Species occurs widely throughout the state during migration (BISON-M 2018j).	There is no suitable riparian habitat with dense riparian vegetation in the Project Area and there are no eBird detection records are limited to perennial waterways with tracts of riparian vegetation in New Mexico (eBird 2021). There is no designated critical habitat in the Project Area.

Species Name	Known Suitable Habitat	Total Range	Distribution in New Mexico	Potential to Occur
Tyrannus	Prefers low elevation gallery forest and edge habitats in	A partial migrant with only	Occurs in Hidalgo County in	None.
crassirostris	tropical deciduous forest. The gallery forest may be	the northernmost	extreme southwestern New	
	surrounded by subtropical thorn scrub, desertscrub or	populations withdrawing	Mexico, including Antelope Wells	There is no suitable tropical
Thick-billed	oak woodland (Lowther, Pyle, and Patten 2020).	southward (Lowther, Pyle,	and the foothills of the Animas	forest habitat in the Project
kingbird	Habitat use in New Mexico is poorly understood, but	and Patten 2020). Breeds	Mountains (BISON-M 2017m,	Area and this species an
8	in Arizona, breeds in broad drainages at the edges of	from southeastern Arizona	Lowther, Pyle, and Patten 2020).	uncommon visitor to the state.
	riparian woodland with large sycamores or	and extreme southwestern		
	cottonwoods. Also uses areas with tall cottonwoods	New Mexico, U.S. and		
	around manmade ponds. Frequently forages in	south along the Pacific		
	adjacent brushy areas (Corman 2005h) including oak-	Slope of Mexico from		
	pine woodland or mesquite grassland (AGFD	eastern Sonora and western		
	2010).Winters in habitats outside of the U.S. Migratory	Chihuahua to Guerrero,		
	habitat is unknown but is expected to be similar to that	México D.F., Morelos,		
	used for breeding (Lowther, Pyle, and Patten 2020).	southern Puebla, and central		
		Oaxaca. Winters from		
	Elevation: Range-wide, occurs below 6,070 ft	southeastern Sonora,		
	(Lowther, Pyle, and Patten 2020).	through the remainder of		
	(150 wither, 1 yie, and 1 attein 2020).	the breeding range to		
		southwestern Chiapas.		
		Rarely found as far south as		
		Guatemala (Lowther, Pyle,		
		and Patten 2020).		

Species Name	Known Suitable Habitat	Total Range	Distribution in New Mexico	Potential to Occur
<i>Hylocharis</i> <i>leucotis</i> White-eared hummingbird	 Breeds in pine, pine-oak and mixed conifer forests particularly in edge habitats or clearings (Arizmendi et al. 2015). In Arizona, this species occurs in forested mountain canyons and in shrubby, previously burned or otherwise disturbed areas. These habitats may include broadleaf or coniferous trees such as Arizona sycamore, bigtooth maple, Gambel's or Madrean evergreen oak, pines, Douglas Fir or locust (Corman 2005j). Arizona populations winter in habitats outside of the U.S. (Arizmendi et al. 2015). Elevation: In Arizona, 4,900–8,400 ft (Corman 2005j). In New Mexico, 5,000-7,000 ft (BISON-M 2020b). 	Is a partial migrant, with the northern most populations withdrawing southward (Arizmendi et al. 2015). Breeds from southeastern Arizona, U.S. and southward through highlands of Mexico, Guatemala, El Salvador, Honduras and Nicaragua (Arizmendi et al. 2015, Corman 2005j). May also breed in portions of New Mexico and Texas (Arizmendi et al. 2015). During the winter, this species withdraws from the U.S. and Sonora, Chihuahua and Nuevo León, Mexico (Arizmendi et al. 2015).	Verified only as migrants in the state and was found summering in the Animas Mountains in the mid- 1970s. Subsequently, it was reported from two sites in the Peloncillo Mountains. In 1993, at least four individuals were at two sites in the Piños Altos Mountains, and individuals were reported from two sites in the Sangre de Cristo Mountains (BISON-M 2020b, eBird 2021).	Unlikely. There is some potentially suitable forested habitat in the Project Area, it was detected in the Piños Altos Mountains. However, these detections occurred in the early 1990's (eBird 2021). Given the rarity in the state, it is highly unlikely to occur in the site.

Species Name	Known Suitable Habitat	Total Range	Distribution in New Mexico	Potential to Occur
Passerina	Range-wide, they breed in densely vegetated areas with	Is a partial migrant	Occurs in southern part of the state	Unlikely.
versicolor	desertscrub, thornscrub, scrubby woodlands, forest edges,	(Groschupf and Thompson	near the Carlsbad Caverns in	
	and overgrown clearings (Groschupf and Thompson	2020). Breeding range	Hidalgo County and the Guadalupe	The Project Area is outside of
	2020). Habitat use in New Mexico is poorly described.	includes south-central and	Mountains. Vagrants have also been	the known geographic range,
Varied bunting	However, in Arizona, most breeding records are from arid		detected in west-central portions of	the site may contain marginally
	slopes adjacent to drainages with mesquite and netleaf	southern New Mexico and	the state (BISON-M 2017n,	suitable woodland habitat.
	hackberry and from areas with dense Sonoran desertscrub	southern Texas, U.S. The	Groschupf and Thompson 2020).	However, there are some
	(Corman 2005i). During migration habitat use is similar to			eBird records in the vicinity
	that used for breeding (Groschupf and Thompson 2020).	northern Michoacán, Mexico		(eBird 2021) and there is
	They winter in habitats outside of the U.S. (Groschupf	and locally in Guatemala.		evidence that the species is
	and Thompson 2020).	During the winter, northern		expanding its range northward.
		populations withdraw		
	Elevation: In Arizona, breeds between 1,350–5,100 ft	southward and this species		
	(Corman 2005i). In New Mexico, 3,000-5,000 ft (BISON-	can be found in Mexico from		
	M 2017n).	southern Sonora on the		
		Pacific Slope, Guanajuato in		
		the interior and northern		
		Tamaulipas and eastern		
		Nuevo León on the Atlantic		
		Slope and southward through		
		the breeding range		
		(Groschupf and Thompson		
		2020). There is some		
		evidence that they may be		
		expanding northward into		
		Arizona and New Mexico		
		(Groschupf and Thompson		
		2020).		

Species Name	Known Suitable Habitat	Total Range	Distribution in New Mexico	Potential to Occur
Junco phaeonotus	Utilizes open conifer forest, ponderosa pine forest, pine-oak forests, scrubby or brushy areas, pastures or	Typically non-migratory (Sullivan 2018). The range	Fairly common in southwestern part of the state in the Animas	Possible.
phaeonolus	other fields During the winter, may move to lower	extends from southeastern	Mountains of Hidalgo County	The Project Area has suitable
Yellow-eyed junco	elevations sites with oak-pine woodland, oak-woodland or chaparral (Corman 2005k).	Arizona and extreme southwestern New Mexico, U.S. and southward into	(Sullivan 2018). There have also been some detections of this species in the Big Hatchet	forest habitat and there are eBird records in the vicinity (eBird 2021).
	Elevation: Range-wide, occurs between 3,940–11,480 ft (Sullivan 2018).	Mexico. In Mexico, this species in a two-pronged distribution from northeastern Sonora and	Mountains of Hidalgo County and the Piños Altos Mountains in Grant County (BISON-M 2018l, Sullivan 2018).	
		western Chihuahua, and western Nuevo León and southwestern Tamaulipas,		
		south to central Oaxaca. Also found in Chiapas, and		
		adjacent southwestern Guatemala (Sullivan 2018).		
FISH				
Gila nigrescens	Requires perennial water and prefers habitat with pools		Historically, occupied all	None.
	and undercut bank habitat (USFWS 1983). In streams,	River drainage in New	warmwater reaches in the	
Chihuahua chub	they are found mainly in lateral-scour pools where flow		Mimbres River drainage, but they	There is no suitable aquatic
	is against or along undercut banks and pools around channel obstructions such as boulders and root wads	and Laguna Bustillos basins in Chihuahua, Mexico	now are found regularly only in Moreno Spring, in about 9 mile	habitat in the Project Area.
	(Propst and Stefferud, 1994).	(Propst 1999).	reach of the Mimbres River from	
	(110pst and stellerud, 1774).	(110)30 1999).	the confluence of Allie Canyon	
	Elevation: There are few records from New Mexico,		downstream to the New Mexico	
	but elevations range from approximately 6,900-7,100		Department of Game and Fish	
	ft. Across the range (including Mexico), range from		Mimbres Property south of	
	4,500-7,100 ft (Propst and Stefferud 1994).		Mimbres (Propst 1999).	
Gila intermedia	Occurs in pools of small streams or cienegas.	Endemic to the Gila River	Historically documented	None.
	However, can also be found in larger streams. It is often found near undercut banks, overhanging	Basin in Arizona and New Mexico, U.S. and Sonora,	populations have been extirpated except in Turkey Creek, in	711
Gila chub	vegetation, and various types of cover within the aquatic habitat (USFWS 2015c).	Mexico (USFWS 2015c).	northwestern Grant County (USFWS 2005).	There is no suitable aquatic habitat in the Project Area.
	Elevation: 2,000–5,500 ft (USFWS 2015c).			There is no designated critical habitat in the Project Area.

Species Name	Known Suitable Habitat	Total Range	Distribution in New Mexico	Potential to Occur
Poeciliopsis occidentalis occidentalis [Note: There are no currently recognized subspecies of P. occidentalis (Integrated Taxonomic Information System 2019, Accessed April 8, 2019)].	Occurs in springs, cienegas, permanent and intermittent streams and the margins of large rivers. Prefers warm, shallow, and slow-moving water but can occur in lentic habitats or lotic habitats with moderate current. Additionally, favors areas with algal mats or debris along stream margins (USFWS 1998b). Elevation: Historical records from 1,320–7,510 ft, with most records occurring below 5,000 ft (AGFD 2001a).	In the U.S., occurs in the Gila River Basin of Arizona and New Mexico. In Mexico, occurs in the Rio Sonora, Santa Cruz River and Rio de la Concepción basins in Sonora (USFWS 1998b).	Historically found in the Gila River at Frisco Hot Springs (Sheffer et al. 1997) and San Francisco River drainage, although this species may be extirpated in the state (Paroz et al. 2006). In 1989, the Gila topminnow was stocked in a pond on the NMDGF Red Rock Wildlife Management Area (BISON-M 2018c, NMDGF 2018) however, the effort was unsuccessful.	None. There is no suitable aquatic habitat in the Proposed Action Area.
Gila topminnow				
Oncorhynchus	Inhabits perennial montane streams in coniferous and	Found in Arizona and New	Historically occurred in the	None.
<i>gilae</i> Gila trout	mixed woodland, montane coniferous forest, and subalpine forests (USFWS 2003). These streams area characterized by high flow variability but with low turbidity and high dissolved oxygen. Spawns in areas with flow over substrates of coarse sand or gravel. Juveniles likely use areas with slow current such as stream margins, side channels or shallow bars. Subadults favor riffle habitats whereas adults prefer pool habitats (USFWS 2003). Elevation: 5,400–9,200 ft (USFWS 2003).	Mexico, U.S. (USFWS 2003).	headwater streams of the Gila and San Francisco rivers. As of 2001, there were documented populations in Grant, Catron, and Sierra counties (BISON-M 2018d, USFWS 2002b). Three streams within Grant County were known to contain populations of the Gila trout (McKnight Creek, Sheep Corral Canyon, and Black Canyon). Gila trout were introduced into McKnight Creek (BISON-M 2018d, USFWS 1993b).	There is no suitable aquatic habitat in the Project Area.

Species Name	Known Suitable Habitat	Total Range	Distribution in New Mexico	Potential to Occur
Rhinichthys	Typically inhabits swift, small to large perennial streams	Endemic to the Gila River	Found in the Gila River and its	None.
[=Tiaroga]	where it uses interstitial spaces or lee areas of primarily	Basin in Arizona and New	tributaries including the West,	
<i>cobitis</i> Loach minnow	cobble substrates for resting and spawning (USFWS 2012a). However, slow, silty streams are occasionally used (Minckley and Marsh 2009, p. 174). Adults are often found in areas with coarse, filamentous algae (Minckley and Marsh 2009, p. 174, USFWS 2012a). Elevation: Below 8,000 ft (USFWS 2012a).	Mexico, U.S. (USFWS 2012a). In Arizona, only found in Aravaipa, Campbell Blue Creeks, and White, San Francisco, and Blue Rivers in Arizona (USFWS 1991).	Middle, and East forks of the Gila River (BISON-M 2019b, Paroz and Propst 2007); the San Francisco and Tularosa Rivers and their tributaries in Catron County (Propst et al. 2009); Blue River and its tributaries, including Dry Blue, Campbell Blue, Pace, and Frieborn Creeks (Catron County) and Dry Blue Creek. and Blue Rivers and some of their tributaries (BISON-M 2019b, Carter 2008, Clarkson et al. 2008, USFWS 2012a).	There is no suitable aquatic habitat in the Project Area. There is no designated critical habitat in the Project Area.

Species Name	Known Suitable Habitat	Total Range	Distribution in New Mexico	Potential to Occur
<i>Gila tobusta</i> ¹ Roundtail chub	Inhabits cool to warm water streams and rivers (USFWS 2015b). Typically found in largest and deepest pools of middle to large streams and is considered to be less associated with dense cover than other chub species (AGFD 2015, Minckley and Marsh 2009). Young-of-the-year favor slow, shallow water associated with vegetated shorelines (USFWS 2015b). Elevation: 1,210–7,220 ft, most common between 2,000–5,000 ft (AGFD 2015, Minckley and Marsh 2009).	USFWS description of the proposed DPS and not the current understanding of the species complex. Historically from The Bill Williams, Gila, Little Colorado, Salt and Verde river drainages in Arizona and New Mexico. At the full species level: In the U.S.: the Colorado River basin in Arizona, Colorado, New Mexico, Utah and Wyoming (USFWS 2015b). In Mexico: Rio Yaqui and Piaxtla in Sonora (AGFD 2015).		None . There is no suitable aquatic habitat for this species in the Project Area.
Meda fulgida Spikedace	Inhabits shallow riffles with sand, gravel, and rubble substrates of moderate to large perennial streams (USFWS 2012a). Elevation: 1,620–4,500 ft (AGFD 2013c).	Endemic to the Gila River Basin in Arizona and New Mexico, U.S. (USFWS 2012a).	as well as in the lower end of the West, Middle, and East forks of the Gila River, and Mangas Creek within Hidalgo, Grant, and Catron	None . There is no suitable aquatic habitat in the Project Area.
			counties (BISON-M 2017k).	There is no designated critical habitat in the Project Area.

¹ Proposed threatened status withdrawn because the it did not meet the definition of a species under the Act (USFWS 2017). USFWS determined that *G. nigra* and *G. intermedia* should be subsumed into *G. robusta*.

Species Name	Known Suitable Habitat	Total Range	Distribution in New Mexico	Potential to Occur
MAMMALS	•	5	5	
Leptonycteris	Occurs in thornscrub or Sonoran desertscrub and	In the U.S.: southern	Southwestern portions of the state	None.
curasoae	through semi-desert grasslands and into oak	Arizona and extreme	in the Animas and Peloncillo	
yerbabuenae	woodlands or deciduous forest where columnar cacti	southwestern New Mexico.	mountains of Hidalgo County	The Project Area is outside of
	and agaves are present (AGFD 2011b, Medellín 2016).	Outside the U.S.: south		the known range, distribution,
[Note: This taxa	Roosts in caves, abandoned mines, vegetation and	from the U.S. border	Richardson 2007, USFWS 2016).	and lacks suitable roosting and
has been elevated	occasionally old buildings (AGFD 2011b, USFWS	through Mexico (including		foraging habitat. They were
to full species	2018b). Forages at night on nectar and pollen of	Baja), Guatemala, El		not observed during bat
status as L.	columnar cacti and agaves (AGFD 2011b, USFWS	Salvador, and Honduras		surveys of abandoned mine
yerbabuenae (ITIS	2018b). In some portions of its range, fruits of cacti are	(NatureServe 2021b,		features in the site.
2019, accessed	commonly consumed. Additionally, this species readily	accessed October 21, 2021).		
December 2,	finds and utilizes hummingbird feeders. Sometimes	Note that USFWS (2018b)		None were observed during
2019)]. ²	bypass foraging areas close to roost sites in favor of	indicates that the range		surveys of abandoned mine
	distant areas and have been documented travelling	outside of the U.S. only		features in the site but they
Lesser long-nosed	greater than 40 miles from known roosts.	extends as far south as		have some potential to forage
bat		southern Mexico.		in the area.
	Elevation: Range-wide, reported as high as 8,530 ft but			
	is typically found below 5,905 ft (Medellín 2016).			

² Delisted due to recovery (USFWS 2018a).

Species Name	Known Suitable Habitat	Total Range	Distribution in New Mexico	Potential to Occur
Canis lupus baileyi Mexican gray wolf	Occurs in sparsely to densely forested mountainous terrain or adjacent grasslands where prey is abundant. Prey species include cervids, peccaries, lagomorphs and rodents (USFWS 2015a). Are sensitive to disturbance Elevation: 3,000–12,000 ft (AGFD 2001b). In New Mexico, 4,000-9,000 ft (BISON-M 2021).	The <i>baileyi</i> subspecies occurs in Arizona and New Mexico, U.S. and Sonora, Mexico (USFWS 2015a).	They has been translocated into the Gila National Forest (Mexican Wolf Interagency Field Team 2020). The non-essential experimental population boundaries are south of I-40 and is divided into management zones. Zone 1: Initial releases and translocations can occur into Apache-Sitgreaves National Forests, and the Tonto Basin Ranger District of Tonto National Forest. Zone 2: Areas outside of Zone 1, south of I-40 and east of Hwy 60/89 and 93, I-10 and I-19 allows for natural dispersal and occupancy. Initial releases allowed on private and tribal land with approved management agreements. Translocations and release of pups less than 5-months old allowed on Federal lands. Zone 3: Areas south of I-40 and west of Hwy 60/89 and 93, I-10 and I-19. Within Zone 3 no releases or translocations are allowed but can be occupied by naturally dispersing individuals (BISON-M 2021, USFWS 2015a).	Unlikely. While the Project Area occurs within the secondary recovery zone of the Blue Range Recovery Area, and suitable habitat for the wolf exists in areas surrounding the site, no wolves have been documented in the Project Area. Currently, there are no packs within 45 miles of the Project Area (USFWS 2021c). However, due to the high mobility of this species, it is possible that an occasional wolf could disperse through the area, although unlikely due to human disturbance in the vicinity.

Species Name	Known Suitable Habitat	Total Range	Distribution in New Mexico	Potential to Occur
<i>Euderma</i> <i>maculatum</i> Spotted bat	Occurs in a wide-range of vegetation types including desertscrub, pinyon-juniper woodlands, ponderosa pine forests, mixed conifer forest, canyon bottoms, riparian areas, fields, pastures, and sub-alpine meadows. Roost in cracks and crevices of rock cliffs and in caves. They are generally solitary but may roost or hibernate in small groups. Foraging ranges may be large and up to 25 miles from their roost sites. Primarily consume moths. Are rarely caught in nets, potentially due to rarity, high flight patterns or sensitivity to light and sound. In Arizona, this species is most commonly captured near water or along canyon rims. It is unknown if this species is migratory. In Arizona, they appear active year-round (Luce, Chambers, and Herder 2005).	Occurs in British Columbia, Canada and the U.S. states of Arizona, California, Colorado, Idaho, Montana, Nevada, New Mexico, Oregon, Texas, Washington, and Wyoming. Range extends south from U.S. populations to Durango and Queretaro, Mexico (AGFD 2003, Hammerson 2015).	Documented from Bernalillo, Catron, Cibola, Doña Ana, Eddy, Grant, Lincoln, Los Alamos, Otero, Rio Arriba, Sandoval, San Juan, Santa Fe, Valencia, and Socorro counties. In 2006, this species was observed in Grant County at the following locations: near the Gila River at Lichty Farm, near Buckhorn, Big Burro Mountains, and near Santa Fe at Black Canyon Campground (BISON-M 2017l).	Possible . The Project Area contains potentially suitable woodland habitat and is within the known range of this species because they have been observed in the Big Burro Mountains in vicinity of the site. None were observed during surveys of abandoned mine features in the site but they have some potential to forage in the area.
REPTILES	Elevation: In Arizona, 110–8,670 ft (AGFD 2003).			
Thamnophis	Are strongly associated with pool and riffle habitats in	Occurs in Arizona and New	Confined to the Catron, Grant,	None.
<i>rufipunctatus</i> Narrow-headed gartersnake	clear, rocky streams habitats in Petran Montane Conifer Forest, Great Basin Conifer Woodland, Interior Chaparral and the Arizona Upland subdivision of Sonoran Desertscrub. Occasionally utilizes lake shoreline habitats (USFWS 2014b). They primarily preys on fish species (USFWS 2014b). Bank-line vegetation is an important habitat component and this species favors areas with shrub- and sapling-sized plants for thermoregulation (USFWS 2014b). Been documented using site up to 656 ft away from the floodplain for hibernation (USFWS 2014b). Typically surface active between March and November with air temperatures of 52° to 89° F (USFWS 2014b). Elevation: 2,300-8,000 ft (USFWS 2014b).	Mexico (USFWS 2014b).	and Hidalgo counties where it reaches the easternmost edge of its distribution, where it uses suitable rocky rivers and streams of the San Francisco and Gila River drainages. Expected to exist within the San Francisco River drainage at low densities. Individuals have been recently detected in Saliz Creek, Whitewater Creek, Diamond Creek, and Dry Blue Creek near the Arizona border in Catron County (NMDGF 2020).	There is no suitable aquatic habitat in the Project Area, and as there are no fish species present thus there is no suitable prey base. The nearest suitable aquatic habitat is outside of the dispersal capabilities of this species. There is no proposed critical habitat in the Project Area.

Species Name	Known Suitable Habitat	Total Range	Distribution in New Mexico	Potential to Occur
Thamnophis eques megalops Northern Mexican gartersnake	Strongly associated with water due to its primarily aquatic prey base and is heavily dependent on fish species. Occurs near or in ponds, cienegas, lowland river riparian forests and woodlands, and upland stream gallery forests. Avoids steep mountain canyons. Most abundant in densely vegetated habitat. Associated with a variety of biotic communities including Sonoran Desertscrub, Semidesert Grasslands, Interior Chaparral, Madrean Evergreen Woodland and into the lower reaches of Petran Montane Conifer Forest (AGFD 2012, USFWS 2013b). May be found up to one mile (or more) away from water, using terrestrial habitat for brumation, digestion, or for thermoregulatory needs such as developing young (Jeff Servoss, USFWS pers. comm. to D. Cerasale, April 18, 2016). Elevation: 130-8,497 ft (USFWS 2014b) but is most common below 5,000 ft (AGFD 2012).	Occurs in Arizona and New Mexico, U.S. (USFWS 2014b). Although it is poorly known, the range extends into Mexico and is	The status in the state is uncertain, although it is possible that this species may occur in Mule Creek (USFWS 2014d), and there is proposed critical habitat for this species in Gila River and Duck Creek, although portions of these areas are being considered for exclusion (USFWS 2020b); however, it is likely extirpated.	None. There is no suitable aquatic habitat in the Project Area and the distance from the nearest suitable habitat is well outside of the dispersal capability of this species. There is no designated critical habitat in the Project Area.
<i>Heloderma</i> <i>suspectum</i> Gila monster	Inhabit desert and mesquite-grassland, but also pine- oak forest, tropical deciduous forest, and thorn forest. It is usually found in rocky foothill regions and avoids open flats. It typically inhabits the lower slopes of mountains and nearby outwash plains, especially in canyons and arroyos where water is at least periodically present (Beck 2009). In some areas, they also frequent irrigated farmlands that adjoin those habitat types. Cover in such areas often includes boulders, rock crevices, downed vegetation, and litter (AGFD 2013b). Elevation: 3,800-6,400 ft (Beck 2009).	Occupies the southern areas of Utah, Nevada, California, and New Mexico. The most southern population lives in the Sonoran desert of Mexico near the towns of Alamos Guayamas and Ortiz (AGFD 2013b, Beck 2009).	Peripheral in the state, reaching the eastern edge of its range in the southwest, where it is known from Hidalgo, Grant, Luna and perhaps Doña Ana counties (BISON-M 2018h). Most common at the Redrock Wildlife Area on the Gila River west of the Big Burro Mountains (BISON-M 2018h).	Unlikely . The Project Area contains suitable habitat but is near the eastern limit of its known geographic range.

Species Name	Known Suitable Habitat	Total Range	Distribution in New Mexico	Potential to Occur
MOLLUSCS		-		<u>.</u>
<i>Pyrgulopsis gilae</i> Gila springsnail	Inhabits cool springs and brooks, but a few have also been found in a nearby thermal spring. Occurs in mud, debris, and vegetation. Typical habitat is a rivulet about 3 ft wide and grown up with watercress (<i>Nasturtium</i> <i>officinale</i>) (BISON-M 2017h). Elevation: Unknown.		Limited to a series of thermal springs along the Gila River in Grant County in the East and West Forks. Has also been observed along Beaver Creek, Mimbres District and in the Black Range District (BISON-M 2017h).	None. Project Area is outside of the highly restricted geographic range.
Pyrgulopsis thermalis New Mexico springsnail	Inhabits waters as warm as 38°C but is more common where temperatures are 33-35°C. Occupies substrates in areas of steep or even vertical rock, covered with thin sheets of water. Also found in minor spring flows on algal film and crusts of lime-depositing algae. Likely also occurs in dense grasses and sedges bordering the springs (BISON-M 2019d). Elevation: Unknown.	Endemic to New Mexico (BISON-M 2019d).	Restricted to a series of thermal springs along the Gila River in Grant County (BISON-M 2019d).	None. Project Area is outside of the highly restricted geographic range.

5. REFERENCES CITED

- Arizmendi, M. D. C., C. I. Rodríguez-Flores, C. A. Soberanes-Gonzáles, and T. S. Schulenberg. 2015.
 "White-Eared Hummingbird (Hylocharis leucotis), version 1.0." In *Neotropical Birds Online*, edited by T. S. Schulenberg. Ithaca, New York: Cornell Lab of Ornithology.
- Arizona Game and Fish Department. 2001a. Gila Topminnow (Poeciliopsis occidentalis occidentalis). Unpublished abstract compiled and edited by the Heritage Data Management System. Phoenix, Arizona: Arizona Game and Fish Department. 7 pp.
 - ____. 2001b. Mexican Gray Wolf (*Canis lupus baileyi*) Draft. Unpublished abstract compiled and edited by the Heritage Data Management System. Phoenix, Arizona: Arizona Game and Fish Department. March 6, 2001. 7 pp.
 - _____. 2001c. Northern Aplomado Falcon (Falco femoralis septentrionalis) Draft. Unpublished abstract compiled and edited by the Heritage Data Management System. Phoenix, Arizona: Arizona Game and Fish Department. 6 pp.
 - . 2002a. American Peregrine Falcon (*Falco peregrinus anatum*). Unpublished abstract compiled and edited by the Heritage Data Management System. Phoenix, Arizona: Arizona Game and Fish Department. December 3, 2002. 6 pp.
 - _____. 2002b. Golden Eagle (*Aquila chrysaetos*). Unpublished abstract compiled and edited by the Heritage Data Management System. Phoenix, Arizona: Arizona Game and Fish Department. July 27, 2002. 5 pp.
 - ____. 2002c. Southwestern Willow Flycatcher (*Empidonax traillii extimus*) Draft. Unpublished abstract compiled and edited by the Heritage Data Management System. Phoenix, Arizona: Arizona Game and Fish Department. November 11, 2002. 7 pp.
 - _____. 2003. Spotted Bat (Euderma maculatum). Unpublished abstract compiled and edited by the Heritage Data Management System. Phoenix, Arizona: Arizona Game and Fish Department. January 19, 2003. 9 pp.
 - ____. 2005. Mexican Spotted Owl (*Strix occidentalis lucida*). Unpublished abstract compiled and edited by the Heritage Data Management System. Phoenix, Arizona: Arizona Game and Fish Department. April 26, 2005. 12 pp.
 - ___. 2006. Lowland Leopard Frog (Lithobates yavapaiensis). Unpublished abstract compiled and edited by the Heritage Data Management System. Phoenix, Arizona: Arizona Game and Fish Department. October 26, 2006. 10 pp.
 - . 2010. Thick-billed Kingbird (*Tyrannus crassirostris*) Draft. Unpublished abstract compiled and edited by the Heritage Data Management System. Phoenix, Arizona: Arizona Game and Fish Department. 4 pp.

- ____. 2011a. Bald Eagle (*Haliaeetus leucocephalus*). Unpublished abstract compiled and edited by the Heritage Data Management System. Phoenix, Arizona: Arizona Game and Fish Department. September 2, 2011. 9 pp.
- . 2011b. Lesser Long-nosed Bat (Leptonycteris curasoae yerbabuenae). Unpublished abstract compiled and edited by the Heritage Data Management System. Phoenix, Arizona: Arizona Game and Fish Department. 9 pp.
- . 2011c. Yellow-billed Cuckoo (*Coccyzus americanus*). Unpublished abstract compiled and edited by the Heritage Data Management System. Phoenix, Arizona: Arizona Game and Fish Department. October 31, 2011. 6 pp.
- . 2012. Northern Mexican Gartersnake (*Thamnophis eques megalops*). Unpublished abstract compiled and edited by the Heritage Data Management System. Phoenix, Arizona: Arizona Game and Fish Department. July 20, 2012. 8 pp.
- _____. 2013a. Common Black-hawk (Buteogallus anthracinus). Unpublished abstract compiled and edited by the Heritage Data Management System. Phoenix, Arizona: Arizona Game and Fish Department. 7 pp.
- . 2013b. Gila Monster (Heloderma suspectum). Unpublished abstract compiled and edited by the Heritage Data Management System. Phoenix, Arizona: Arizona Game and Fish Department. 4 pp.

_____. 2013c. Spikedace (Meda fulgida). Unpublished abstract compiled and edited by the Heritage Data Management System. Phoenix, Arizona: Arizona Game and Fish Department. 6 pp.

- ____. 2014. Elegant Trogon (*Trogon elegans*) Draft. Unpublished abstract compiled and edited by the Heritage Data Management System. Phoenix, Arizona: Arizona Game and Fish Department. 7 pp.
- _____. 2015. Roundtail Chub (*Gila robusta*). Unpublished abstract compiled and edited by the Heritage Data Management System. Phoenix, Arizona: Arizona Game and Fish Department. October 7, 2015. 7 pp.
- Averill-Murray, Annalaura, and Troy E. Corman. 2005. "Bell's Vireo (Vireo bellii)." In Arizona Breeding Bird Atlas, edited by Troy E. Corman and Cathryn Wise-Gervais, p. 338-339. Albuquerque, New Mexico: University of New Mexico Press.
- Bailey, F.M. 1928. Birds of New Mexico. Santa Fe, New Mexico: New Mexico Dept. Game and Fish.
- Baltosser, W. H., and P. E. Scott. 1996. "Costa's Hummingbird (Calypte costae), version 2.0." In The Birds of North America, edited by A. F. Poole and F. B. Gill. Ithaca, New York: Cornell Lab of Ornithology.
- Barlow, Jon C., Sheridan N. Leckie, and Colette T. Baril. 2020. "Gray Vireo (*Vireo vicinior*)." In *Birds of the World*, edited by A.F. Poole and F.B. Gill. Ithaca, New York: Cornell Lab of Ornithology.

- Bat Consevation International. 2014. "An Internal Survey Report of Abandoned Mine Conducted on the Property of Freeport-McMoRan Tyrone."
- Beck, Daniel D. 2009. *Biology of Gila Monsters and Beaded Lizards*. First edition ed. Berkeley, California: University of California Press.
- BISON-M. 2017a. Aplomado Falcon (*Falco Femoralis*). Santa Fe, New Mexico: Biota Information System of New Mexico [BISON-M].
 - _____. 2017b. Brown Pelican (*Pelecanus occidentalis*). Santa Fe, New Mexico: Biota Information System of New Mexico [BISON-M].
 - _____. 2017c. Buff-collared Nightjar (*Antrostomus ridgwayi*). Santa Fe, New Mexico: Biota Information System of New Mexico [BISON-M].
 - _____. 2017d. Chiricahua Leopard Frog (*Lithobates chiricahuensis*). Santa Fe, New Mexico: Biota Information System of New Mexico [BISON-M].
 - _____. 2017e. Common Ground-dove (Columbina passerina). Santa Fe, New Mexico: Biota Information System of New Mexico [BISON-M].
 - _____. 2017f. Costa's Hummingbird *(Calypte costae)*. Santa Fe, New Mexico: Biota Information System of New Mexico [BISON-M].
 - _____. 2017g. Elegant Trogon (*Trogon elegans*). Santa Fe, New Mexico: Biota Information System of New Mexico [BISON-M].
 - _____. 2017h. Gila Springsnail (*Pyrgulopsis gilae*). Santa Fe, New Mexico: Biota Information System of New Mexico. February 14, 2017.
 - _____. 2017i. Gray Vireo (Vireo vicinior). Santa Fe, New Mexico: Biota Information System of New Mexico [BISON-M].
 - _____. 2017j. Northern Beardless-Tyrannulet (*Camptostoma imberbe*). Santa Fe, New Mexico: Biota Information System of New Mexico [BISON-M].
 - _____. 2017k. Spikedace (*Meda fulgida*). Santa Fe, New Mexico: Biota Information System of New Mexico [BISON-M].
 - . 2017l. Spotted Bat (*Euderma maculatum*). Santa Fe, New Mexico: Biota Information System of New Mexico [BISON-M].
- _____. 2017m. Thick-billed Kingbird (*Tyrannus crassirostris*). Santa Fe, New Mexico: Biota Information System of New Mexico [BISON-M].
- . 2017n. Varied Bunting (*Passerina versicolor*). Santa Fe, New Mexico: Biota Information System of New Mexico [BISON-M].

- _____. 2018a. Abert's Towhee (*Melozone aberti*). Santa Fe, New Mexico: Biota Information System of New Mexico [BISON-M].
 - _____. 2018b. Beautiful Shiner (*Cyprinella formosa*). Santa Fe, New Mexico: Biota Information System of New Mexico [BISON-M].
 - _____. 2018c. Gila Topminnow (*Poeciliopsis occidentalis*). Santa Fe, New Mexico: Biota Information System of New Mexico [BISON-M].
 - ____. 2018d. Gila Trout (Oncorhynchus gilae). Santa Fe, New Mexico: Biota Information System of New Mexico [BISON-M].
- _____. 2018e. Gila Woodpecker (*Melanerpes uropygialis*). Santa Fe, New Mexico: Biota Information System of New Mexico [BISON-M].
- _____. 2018f. Lucifer Hummingbird (*Calothorax lucifer*). Santa Fe, New Mexico: Biota Information System of New Mexico [BISON-M].
- _____. 2018g. Neotropic Cormorant (*Phalacrocorax brasilianus*). Santa Fe, New Mexico: Biota Information System of New Mexico [BISON-M].
- . 2018h. Reticulate Gila Monster (*Heloderma suspectum suspectum*). Santa Fe, New Mexico: Biotic Information System of New Mexico [BISON-M]. March 30, 2018.
- _____. 2018i. Rio Grande Sucker (*Catostomus plebeius*). Santa Fe, New Mexico: Biota Information System of New Mexico [BISON-M].
 - ____. 2018j. Southwestern Willow Flycatcher (*Empidonax traillii extimus*). Santa Fe, New Mexico: Biota Information System of New Mexico [BISON-M].
- . 2018k. Yellow-billed Cuckoo (western pop; *Coccyzus americanus*). Santa Fe, New Mexico: Biota Information System of New Mexico [BISON-M].
- . 2018l. Yellow-eyed Junco (*Junco phaeonotus*). Santa Fe, New Mexico: Biota Information System of New Mexico [BISON-M].
- _____. 2019a. Baird's Sparrow (*Centronyx bairdii*). Santa Fe, New Mexico: Biota Information System of New Mexico [BISON-M].
- _____. 2019b. Loach Minnow (Rhinichthys cobitis). Santa Fe, New Mexico: Biota Information System of New Mexico [BISON-M].
 - ____. 2019c. Lowland Leopard Frog (*Lithobates yavapaiensis*). Santa Fe, New Mexico: Biota Information System of New Mexico [BISON-M].

- _____. 2019d. New Mexico Hot Springsnail (*Pyrgulopsis thermalis*). Santa Fe, New Mexico: Biota Information System of New Mexico. April 5, 2019.
- . 2019e. Roundtail Chub (*Gila robusta*). Santa Fe, New Mexico: Biota Information System of New Mexico [BISON-M].
- _____. 2020a. Broad-billed Hummingbird (*Cyanthus latirostris*). Santa Fe, New Mexico: Biota Information System of New Mexico [BISON-M].
- _____. 2020b. White-eared Hummingbird (*Basilinna leucotis*). Santa Fe, New Mexico: Biota Information System of New Mexico [BISON-M].
- . 2021. Mexican Gray Wolf (*Canis lupus*). Santa Fe, New Mexico: Biota Information System of New Mexico [BISON-M].
- Bogan, Michael A., Paul M. Cryan, and Christa D. Weise. 2006. Roosts and Nocturnal Movements of Long-Nosed Bats (*Leptonycteris curasoae* and *L. nivalis*) in Southwestern New Mexico. Albuquerque, New Mexico: U.S. Geological Survey and University of New Mexico. August 18, 2006.
- Bowers, R. K. Jr., and J. B. Jr. Dunning. 1997. "Buff-collared Nightjar (*Antrostomus ridgwayi*), version 2.0." In *The Birds of North America [online]*, edited by A. F. Poole and F. B. Gill. Ithaca, New York: Cornell Lab of Ornithology.
- _____. 2020. "Buff-collared Nighjar (*Antrostomus ridgwayi*) Version 1.0." In *Birds of the World*, edited by S.M. Billerman. Ithaca, New York.
- Bowman, R. 2020. "Common Ground Dove (Columbina passerina) Version 1.0." In *Birds of the World*, edited by A. Poole and F. B. Gill. Ithaca, New York.
- Bradley, Robert. 2005. "Gila Woodpecker (*Melanerpes uropygialis*)." In *Arizona Breeding Bird Atlas*, edited by Troy E. Corman and Cathryn Wise-Gervais, p. 275-275. Albuquerque, New Mexico: University of New Mexico.
- Brown, David E. 1994. *Biotic Communities Southwestern United States and Northwestern Mexico*. Salt Lake City, Utah: University of Utah Press.
- Buehler, David A. 2020. "Bald Eagle (Haliaeetus leucocephalus), version 1.0." The Cornell Lab of Ornithology. https://doi.org/10.2173/bow.baleag.01.
- Bureau of Land Management. 2010. Little Rock Mine Plan of Operations Determination of NEPA Adequacy. Las Cruces, New Mexico: U.S. Department of Interior, Bureau of Land Management.
- Bureau of Reclamation. 2016. Species Accounts for the Lower Colorado River Multi-Species Conservation Program. Boulder City, Nevada: Lower Colorado River Multi-Species Conservation Program. June, 2016.

- Burger, Bill. 2005. "Peregrine Falcon (*Falco peregrinus*)." In Arizona Breeding Bird Atlas, edited by Troy E. Corman and Cathryn Wise-Gervais, p. 156-157. Albuquerque, New Mexico: University of New Mexico.
- Carter, C. 2008. email transmission from Codey D. Carter, Arizona Game and Fish Department, to K. McMillan, U.S. Forest Service re: Blue River loach minnow collection. March 28, 2008.
- Clarkson, R.W., P.C. Marsh, J.A. Stefferud, and B.R. Kesner. 2008. Fishery survey of lower Blue River, Greenlee County, Arizona, May 19-22, 2008. Unpublished report.: Bureau of Reclamation, Phoenix, AZ, and Marsh & Associates, Chandler, AZ. 5.
- Cobble, Kevin S. 1995a. Yaqui Fishes Recovery Plan. Albuquerque, New Mexico: U.S. Fish and Wildlife Service. April 29, 1995. 48 pp.

_____. 1995b. Yaqui Fishes Recovery Plan. Douglas, Arizona U.S. Fish and Wildlife Service San Bernardino National Wildlife Refuge. 03/29/1995.

- Cole, F. Russell, and Don E. Wilson. 2006. "Leptonycteris yerbabuenae." Mammalian Species 797:1-7.
- Corman, Troy E. 2005a. "Abert's Towhee (*Pipilo aberti*)." In *Arizona Breeding Bird Atlas*, edited by Troy E. Corman and Cathryn Wise-Gervais, p. 500-501. Albuquerque, New Mexico: University of New Mexico Press.
 - . 2005b. "Broad-Billed Hummingbird (*Cynathus latirostris*)." In *Arizona Breeding Bird Atlas*, edited by Troy E. Corman and Cathryn Wise-Gervais, p. 242-243. Albuquerque, New Mexico: University of New Mexico Press.
 - . 2005c. "Costa's Hummingbird (*Calypte costae*)." In *Arizona Breeding Bird Atlas*, edited by Troy E. Corman and Cathryn Wise-Gervais, p. 260-261. Albuquerque, New Mexico: University of New Mexico.
 - _____. 2005d. "Elegant Trogon (*Trogon elegans*)." In *Arizona Breeding Bird Atlas*, edited by Troy E. Corman and Cathryn Wise-Gervais, p. 264-265. Albuquerque, New Mexico: University of New Mexico.
 - _____. 2005e. "Gray Vireo (*Vireo vicinior*)." In *Arizona Breeding Bird Atlas*, edited by Troy E. Corman and Cathryn Wise-Gervais, p. 340-341. Albuquerque, New Mexico: University of New Mexico.
 - _. 2005f. "Lucifer Hummingbird (*Calothorax lucifer*)." In *Arizona Breeding Bird Atlas*, edited by Troy E. Corman and Cathryn Wise-Gervais, p. 254-255. Albuquerque, New Mexico: University of New Mexico Press.
 - _____. 2005g. "Northern Beardless-Tyrannulet (*Camptostoma imberbe*)." In *Arizona Breeding Bird Atlas*, edited by Troy E. Corman and Cathryn Wise-Gervais, p. 294-295. Albuquerque, New Mexico: University of New Mexico.

- ___. 2005h. "Thick-Billed Kingbird (*Tyrannus crassirostris*)." In *Arizona Breeding Bird Atlas*, edited by Troy E. Corman and Cathryn Wise-Gervais, p. 330-331. Albuquerque, New Mexico: University of New Mexico.
- ____. 2005i. "Varied Bunting (*Passerina versicolor*)." In *Arizona Breeding Bird Atlas*, edited by Troy E. Corman and Cathryn Wise-Gervais, p. 550-551. Albuquerque, New Mexico: University of New Mexico.
- ____. 2005j. "White-Eared Hummingbird (*Hylocharis leucotis*)." In *Arizona Breeding Bird Atlas*, edited by Troy E. Corman and Cathryn Wise-Gervais, p. 244-245. Albuquerque, New Mexico: University of New Mexico Press.
- . 2005k. "Yellow-Eyed Junco (*Junco phaeonotus*)." In *Arizona Breeding Bird Atlas*, edited by Troy E. Corman and Cathryn Wise-Gervais, p. 536-537. Albuquerque, New Mexico: University of New Mexico.
- Corman, T.E. and C. Wise-Gervais (eds). 2005. Arizona Breeding Bird Atlas. Albuquerque, New Mexico: University of New Mexico.
- Driscoll, James T. 2005. "Golden Eagle (*Aquila chrysaetos*)." In *Arizona Breeding Bird Atlas*, edited by Troy E. Corman and Cathryn Wise-Gervais, p. 150-151. Albuquerque, New Mexico: University of New Mexico.
- eBird. 2021. eBird: An Online Database of Bird Distribution and Abundance. *eBird Website*. Ithaca, New York: Cornell Lab of Ornithology.
- Edwards, Holly H., and Gary D. Schnell. 2000. Gila Woodpecker (*Melanerpes uropygialis*), version 2.0. *The Birds of North America Online*, edited by P.G. Rodewald. Ithaca, New York: Cornell Lab of Ornithology.
- Fink, D., T. Auer, A. Johnston, M. Strimas-Mackey, M. Iliff, and S. Kelling. 2018. eBird Status and Trends. *Version: November 2018*. Ithaca, New York: Cornell Lab of Ornithology. November 2018.
- Ganey, Joseph L, Gary C. White, James P. Ward Jr, Sean C. Kyle, Darrell L. Apprill, Todd A. Rawlinson, and Ryan S. Jonnes. 2014. "Demography of Mexican Spotted Owls in the Sacramento Mountains, New Mexico." *The Journal of Wildlife Management* 78 (1):42-49.
- Green, M. T., P. E. Lowther, S. L. Jones, S. K. Davis, and B. C. Dale. 2020. "Baird's Sparrow (*Centronyx bairdii*), version 1.0." In *Birds of the World*, edited by A. F. Poole and F. B. Gill. Ithaca, New York: Cornell Lab of Ornithology.
- Groschupf, K. D., and C. W. Thompson. 2020. "Varied Bunting (*Passerina versicolor*), version 1.0." In *Birds of the World*, edited by A. F. Poole and F. B. Gill. Ithaca, New York: The Cornell Lab of Ornithology.

- Gutiérrez, R J, A B Franklin, and W S Lahaye. 2020. "Spotted Owl (*Strix occidentalis*), version 1.0." In *Birds of the World*, edited by A. F. Poole and F. B. Gill. Ithaca, New York: Cornell Lab of Ornithology.
- Hammerson, G. 2015. "Spotted Bat (*Euderma maculatum*)." Last Modified April 27, 2015. https://explorer.natureserve.org/.
- Hubbard, J. P. 1978. Revised check-list of the birds of New Mexico. N. Mexico Ornithol. Soc. Publ. 6.
- Hughes, Janice M. 2020. "Yellow-billed Cuckoo (*Coccyzus americanus*), version 1.0." In *The Birds of the World [online*], edited by P.G. Rodewald. Ithaca, New York: Cornell Lab of Ornithology.
- Katzner, T. E., M. N. Kochert, K. Steenhof, C. L. Mcintyre, and E. H. Craig. 2020. "Golden Eagle (*Aquila chrysaetos*), version 2.0." In *Birds of the World*, edited by P. G. Rodewald and B. K. Keeney. Ithaca, New York: Cornell Lab of Ornithology.
- Keddy-Hector, D.P., P. Pyle, and M.A. Pattern. 2017. "Aplomado Falcon (*Falco femoralis*), Version 3.0. In the Birds of North America." Cornell Lab of Ornithology. <u>https://doi.org/10.2173/bna.aplfal.03</u>.
- Kunzmann, M. R., L. S. Hall, R. R Johnson, and N. R. Williams. 2020. *Elegant Trogon (Trogon elegans)* Version 1.0. Ithaca, New York.
- Kunzmann, M. R., L. S. Hall, and R. R. Johnson. 1998. "Elegant Trogon (*Trogon elegans*), version 2.0." In *The Birds of North America [online]*, edited by A. F. Poole and F. B. Gill. Ithaca, New York: Cornell Lab of Ornithology.
- Kus, Barbara, Steven L. Hopp, R. Roy Johnson, and Bryan T. Brown. 2020. "Bell's Vireo (*Vireo bellii*), version 1.0." In *Birds of the World*, edited by A. F. Poole. Ithaca, New York: Cornell Lab of Ornithology.
- Lowther, P. E., P. Pyle, and M. A. Patten. 2020. "Thick-Billed Kingbird (*Tyrannus crassirostris*), version 1.0." In *Birds of the World*, edited by P.G. Rodewlad. Ithaca, New York: Cornell Lab of Ornithology.
- Luce, B., C. Chambers, and M. Herder. 2005. "Western Bat Species *Euderma maculatum* (Spotted Bat)." Western Bat Working Group. <u>http://wbwg.org/western-bat-species/</u>
- Luensmann, Peggy. 2010. "Falco peregrinus. In: Fire Effects Information System, [Online]." U.S. Department of Agriculture, Forest Service, Rocky Mountain Research Station, Fire Sciences Laboratory. https://www.fs.fed.us/database/feis/animals/bird/fape/all.html.
- Medellín, R. 2016. "Leptonycteris yerbabuenae (Lesser Long-nosed Bat)." The IUCN Red List of Threatened Species:e.T136659A21988965.

- Mexican Wolf Interagency Field Team. 2020. Mexican Wolf Recovery Program Monthly Update January 1 31, 2020. U.S. Fish and Wildlife Service.
- Minckley, W. L., and P.C. Marsh. 2009. Inland Fishes of the Greater Southwest Chronicle of a Vanishing Biota. Tucson, Arizona: University of Arizona Press.
- Natural Heritage New Mexico. 2021. "More Species Information for Chiricahua Leopard Frog." <u>https://nhnm.unm.edu/bcd/species/389323</u>.
- NatureServe. 2021a. "Cyprinella formosa Beautiful Shiner." Last Modified 01/08/2021. https://explorer.natureserve.org/Taxon/ELEMENT_GLOBAL.2.105433/Cyprinella_form osa.
- . 2021b. "Leptonycteris yerbabuenae Lesser Long-nosed Bat" Last Modified 10/02/21. https://explorer.natureserve.org/Taxon/ELEMENT_GLOBAL.2.106286/Leptonycteris_y erbabuenae

New Mexico Avian Conservation Partners. 2017. Mexican Spotted Owl (Strix occidentalis lucida)

- New Mexico Department of Game and Fish. 1996. Threatened and Endangered Species of New Mexico 1996 Biennial Review and Recommendations Authority: Wildlife Conservation Act (17-2-37 through 17-2-46 NMSA 1978).
- . 2018. Threatened and Endangered Species of New Mexico 2018 Biennial Review. Santa Fe, New Mexico: Wildlife Management and Fisheries Management Divisions. October 5, 2018.
- _____. 2020. Threatened and Endangered Species of New Mexico 20 Biennial Review: Draft. July 30.
- Parmeter, John, Bruce Neville, and Douglas Emkalns. 2002. New Mexico Bird Finding Guide. *Third Edition*: New Mexico Ornithological Society.
- Paroz, Yvette M., and David L. Propst. 2007. Distribution of Spikedace, Loach Minnow, and Cub Species in the Gila River Basin, New Mexico 1908-2007. *Prepared for the U.S. Fish and Wildlife Service and U.S. Bureau of Reclamation*: New Mexico Department of Game and Fish Conservation Services Division. July 2007.
- Paroz, Yvette M., David L. Propst, and Jerome A. Stefferud. 2006. Long-Term Monitoring of Fish Assemblages in the Gila River Drainage, New Mexico 1988-2005. Submitted to U.S. Fish and Wildlife Service and U.S. Bureau of Reclamation: Conservation Services Division New Mexico Department of Game and Fish. April 24, 2006.
- Powers, D. R., and S. M. Wethington. 1999. "Broad-billed Hummingbird (*Cynanthus latirostris*), version 2.0." In *The Birds of North America [online]*, edited by A. F. Poole and F. B. Gill. Ithaca, New York: Cornell Lab of Ornithology.

__. 2020. "Broad-billed Hummingbird (*Cyanthus latirostris*)." In *Birds of the World*, edited by A. Poole and F. B. Gill. Ithaca, New York: Cornell Lab of Ornithology.

- Propst, David L. 1999. Threatened and endangered fishes of New Mexico. *Tech. Rpt. No. 1.* Santa Fe, NM: New Mexico Department of Game and Fish. 84.
- . 2007. Systematic investigations of warmwater fish communities. Performance Report FW-17-R-34, 1 July 2006 – 30 June 2007. Santa Fe, New Mexico: New Mexico Department of Game and Fish.
- Propst, David L., and Jerome A. Stefferud. 1994. "Distribution and Status of the Chihuahua Chub (Teleostei: Cyprinidae: *Gila nigrescens*), with Notes on Its Ecology and Associated Species." *The Southwestern Naturalist* 39 (3): 224-234; Sep. 1994.
- Propst, David L., Yvette M. Paroz, Stephanie M. Carman, and Nikolas D. Zymonas. 2009. Systematic Investigations of Warmwater fish Communities FW-17-R-36 Performance Report 1 July 2008-30 June 2009. Santa Fe, New Mexico: New Mexico Department of Game and Fish. August 14, 2009.
- Richardson, Scott. 2007. Final 5-Year Review Summary and Evaluation for the Lesser Long-Nosed Bat. Phoenix, Arizona: U.S. Fish and Wildlife Service Arizona Ecological Services Field Office. 43 pp.
- Rorabaugh, Jim. 2008. "Tarahumara Frog *Lithobates tarahumarae*." Online Field Guide to the Reptiles and Amphibians of Arizona. T.C. Brennan. <u>http://www.reptilesofaz.org/Turtle-Amphibs-Subpages/h-l-tarahumarae.html</u>.
- Sadoti, Giancarlo. 2010. "Common Black-Hawk (Buteogallus anthracinus)." In Raptors of New Mexcio, edited by Jean-Luc E. Cartron, 213-225. Albuquerque, New Mexico: University of New Mexico Press.
- Schnell, J. H. 2020. "Common Black Hawk (*Buteogallus anthracinus*), version 1.0." In *Birds of the World*, edited by A. F. Poole and F. B. Gill. Ithaca, New York: Cornell Lab of Ornithology.
- Scott, P. E. 1994. "Lucifer Hummingbird (*Calothorax lucifer*), version 2.0." In *The Birds of North America* [online], edited by A. F. Poole and F. B. Gill. Ithaca, New York: Cornell Lab of Ornithology.
- Sedgwick, James A. 2020. "Willow Flycatcher (*Empidonax traillii*), version 1.0." In *The Birds of the World* [online], edited by A. F. Poole and F. B. Gill. Ithaca, New York: Cornell Lab of Ornithology.
- Sheffer, Ruby J., Phillip W. Hedrick, W.L. Minckley, and Anthony L. Velasco. 1997. "Fitness in the Endangered Gila Topminnow." *Conservation Biology* 11 (1):162-171.
- Shields, M. 2020. "Brown Pelican (*Pelecanus occidentalis*), version 1.0." In *Birds of the World*, edited by A. F. Poole. Ithaca, New York: Cornell Lab of Ornithology.

- Sublette, James E., Michael D. Hatch, and Mary Sublette. 1990. "The Fishes of New Mexico." In, 89-91. Albuquerque: University of New Mexico Press.
- Sullivan, K. A. 2018. "Yellow-eyed Junco (Junco phaeonotus), version 1.1." In The Birds of North America [online], edited by P. G. Rodewald. Ithaca, New York: Cornell Lab of Ornithology.
- Telfair II, R.C., and M.L. Morrison. 2020. "Neotropic Cormorant (*Phalacrocorax brasilianus*), version 2.0." In *Birds of the World*, edited by P.E. Rodewald and B.K. Keeney. Ithaca, New York: Cornell Lab of Ornithology.
- Tenney, Chris R. 2000. "Northern Beardless-Tyrannulet (*Camptostoma imberbe*), version 2.0." In *The Birds of North America [online]*, edited by A.F. Poole and F. B. Gill. Ithaca, New York: Cornell Lab of Ornithology.
- Tesky, Julie L. 1994. *Aquila chrysaetos. Fire Effects Information System [online]*. Rocky Mountain Research Station: U.S. Department of Agriculture, U.S. Forest Service.
- Tweit, R. C., and D. M. Finch. 1994. "Abert's Towhee (Melozone aberti), version 2.0." In The Birds of North America [online], edited by A. F. Poole and F. B. Gill. Ithaca, New York: Cornell Lab of Ornithology.

___. 2020. Abert's Towhee (Melozone aberti) Version 1.0, Birds of the World. Ithaca, New York: Cornell Lab of Ornithology.

- U.S. District Court for the District of Arizona. 2018. Center for Biological Diversity v. Jewell. No. CV-15-00019-TUC-JGZ (l). March 30, 2018.
- U.S. Environmental Protection Agency. 2021. "Ecoregions Research." <u>https://www.epa.gov/eco-research/ecoregions</u>.
- U.S. Fish and Wildlife Service. 1967. Native Fish and Wildlife; Endangered Species. *Federal Register*. U.S. Fish and Wildlife Service. March 11, 1967. 4001.

_____. 1975. Endangered and Threatened Wildlife; Lists of Endangered and Threatened Fauna. *Federal Register*. 17590-17591.

- _____. 1983. Endangered and Threatened Wildlife and Plants; Threatened Status for Gila Nigrescens (Chihuahua Chub). *Federal Register*. 46053-46057.
 - ____. 1984. Endangered and Threatened Wildlife and Plants; Final Rule To Determine the Yaqui Chub to be an Endangered Species with Critical Habitat, and to Determine the Beautiful Shiner and the Yaqui Catfish to be Threatened Species with Critical Habitat. *Federal Register*. August 31, 1984. 34490-34497.
- _____. 1986. Endangered and Threatened Wildlife and Plants; Determination of the Northern Aplomado Falcon to be an Endangered Species. *Federal Register*: Department of Interior. February 25, 1986. 6686-6690.

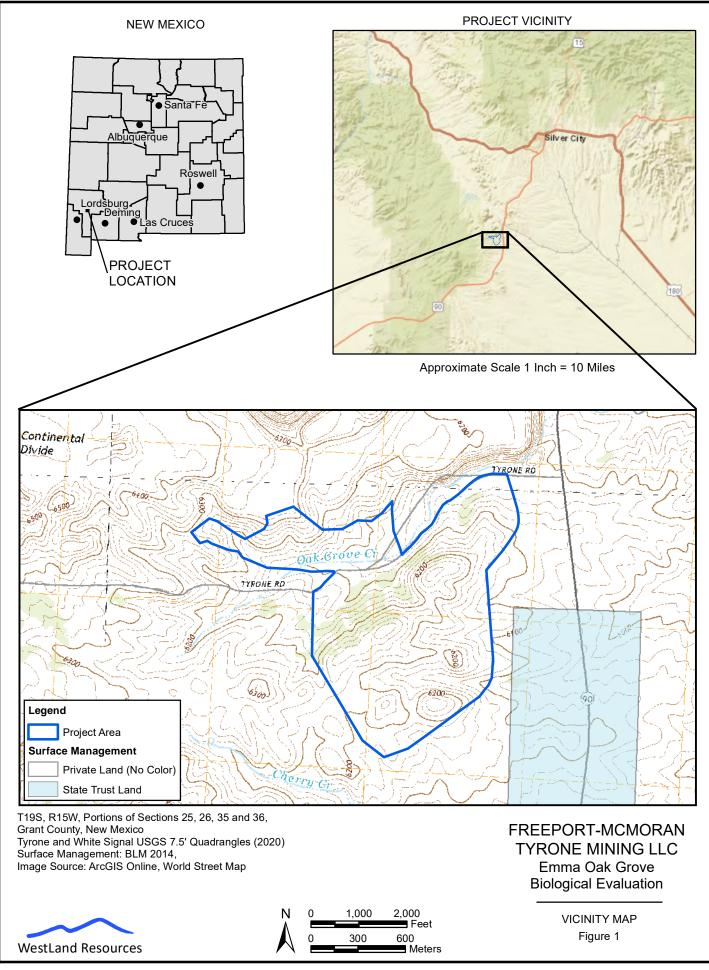
- _____. 1988. Endangered and Threatened Wildlife and Plants; Determination of Endangered Status for Two Long-Nosed Bats. Final Rule. *Federal Register*, edited by U.S. Fish and Wildlife Service: Federal Register. September 30. 5.
- _____. 1991. Loach Minnow *Tiaroga cobitis* Recovery Plan. September 30, 1991. 1-45.
 - _____. 1993a. Endangered and Threatened Wildlife and Plants; Final Rule to List the Mexican Spotted Owl as a Threatened Species. *Federal Register*: U.S. Department of the Interior. March 16, 1993. 14248-14271.
- _____. 1993b. Gila Trout (Oncorhynchus gilae) Recovery Plan (Second Revision). Albuquerque, New Mexico.
- _____. 1994. Draft Recovery Plan for the Endangered and Threatened Fishes of the Rio Yaqui. Douglas, Arizona.
- _____. 1995. Final Rule Determining Endangered Status for the Southwestern Willow Flycatcher. *Federal Register*. February 27, 1995. 10694-10715.
- _____. 1998a. Endangered and Threatened Wildlife and Plants; Establishment of a Nonessential Experimental Population of the Mexican Gray Wolf in Arizona and New Mexico. *Federal Regiser*: U.S. Fish and Wildlife Service. January 12, 1998. 1752-1772.
 - ___. 1998b. Gila Topminnow, *Poeciliopsis occidentalis occidentalis*, Revised Recovery Plan. Albuquerque, New Mexico: U.S. Fish and Wildlife Services.
 - ____. 2002a. Endangered and Threatened Wildlife and Plants; Listing of the Chiricahua Leopard Frog (Rana chiricahuensis); Final Rule. Federal Register. 40790-40811.
- _____. 2002b. Gila Trout (Oncorhynchus gilae) Recovery Plan (Third Revision). Albuquerque, New Mexico. Technical Review Draft, April 2002.
- _____. 2003. Gila Trout (*Oncorhynchus gilae*) Recovery Plan (Third Revision). Albuquerque, New Mexico: U.S. Fish and Wildlife Service, i-vii + 78 pp.
- _____. 2004. Endangered and Threatened Wildlife and Plants; Final Designation of Critical Habitat for the Mexican Spotted Owl; Final Rule. *Federal Register*. August 31, 2004. 53182-53230.
- _____. 2005. Endangered and Threatened Wildlife and Plants; Listing Gila Chub as Endangered with Critical Habitat; Final Rule. *Federal Register*. November 2, 2005. 66664-66721.
 - _. 2006a. Endangered and Threatened Wildlife and Plants; Establishment of a Nonessential Experimental Population of Northern Aplomado Falcons in New Mexico and Arizona. Final Rule. *Federal Register*: U.S. Department of the Interior. July 26, 2006. 42298-42315.
- ____. 2006b. Endangered and Threatened Wildlife and Plants; Reclassification of the Gila Trout (*Oncorhynchus gilae*) from Endangered to Threatened; Special Rule for Gila Trout in New Mexico and Arizona. *Federal Register*. 40657-40674.

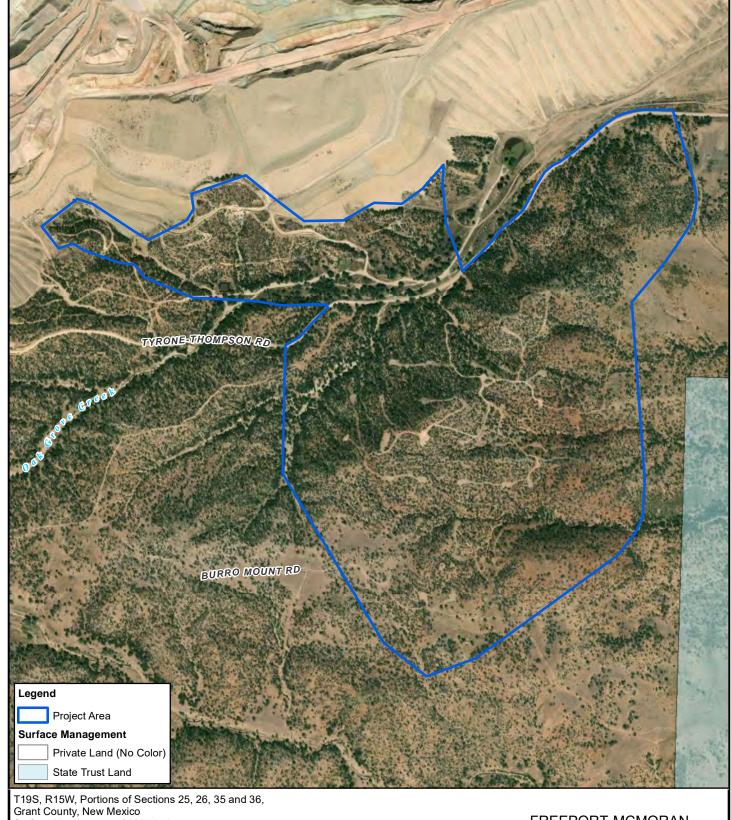
- . 2011. Chiricahua Leopard Frog (*Lithobates* [=Rana] chiricahuensis) 5-year Review: Summary and Evaluation. Phoenix, Arizona: Arizona Ecological Services Office. January 28, 2011.
- _____. 2012a. Endangered and Threatened Wildlife and Plants; Endangered Status and Designations of Critical Habitat for Spikedace and Loach Minnow. *Federal Register*: U.S. Fish and Wildlife Service. February 23, 2012. 10810-10934.
- _____. 2012b. Endangered and Threatened Wildlife and Plants; Listing and Designation of Critical Habitat for the Chiricahua Leopard Frog Final Rule. *Federal Register*: U.S. Department of the Interior. March 20, 2012. 16324–16424.
 - ____. 2012c. Final Recovery Plan for the Mexican Spotted Owl (*Strix occidentalis lucida*), First Revision. *Southwest Region*. Albuquerque, New Mexico: U.S. Fish and Wildlife Service. September 2012.
- . 2013a. Endangered and Threatened Wildlife and Plants, Designation of Critical Habitat for Southwestern Willow Flycatcher, Final Rule. *Federal Register*. January 3, 2013. 344-534.
- . 2013b. Endangered and Threatened Wildlife and Plants; Designation of Critical Habitat for the Northern Mexican Gartersnake and Narrow-headed Gartersnake; Proposed Rule. *Federal Register*: U.S. Department of the Interior. July 10, 2013. 41550-41608.
 - . 2013c. Endangered and Threatened Wildlife and Plants; Proposed Threatened Status for the Western Distinct Population Segment of the Yellow-billed Cuckoo (*Cocyzus americanus*); Proposed Rule. *Federal Register*. Washington, D.C.: U.S. Department of Interior. October 3, 2013. 61622-61666.
 - _____. 2014a. Endangered and Threatened Wildlife and Plants; Determination of Threatened Status for the Western Distinct Population Segment of the Yellow-billed Cuckoo (*Coccyzus americanus*); Final Rule. *Federal Register*. Washington, D.C.: U.S. Department of Interior. October 3, 2014. 59992-60038.
 - _____. 2014b. Endangered and Threatened Wildlife and Plants; Threatened Status for the Northern Mexican Gartersnake and Narrow-Headed Gartersnake; Final Rule. *Federal Register*. U.S. Department of the Interior. July 8, 2014. 38678-38746.
 - _____. 2014c. Northern Aplomado Falcon (*Falco femoralis septentrionalis*) 5-Year Review: Summary and Evaluation. edited by New Mexico Ecological Services Field Office. Albuquerque, New Mexico: U.S. Fish and Wildlife Service. August 26, 2014.
- _____. 2014d. Northern Mexican Gartersnake (Thamnophis eques megalops). July 2014.
 - _____. 2015a. Endangered and Threatened Wildlife and Plants; Endangered Status for the Mexican Wolf; Final Rule. *Federal Register*. January 16, 2015. 2488-2512.
 - _____. 2015b. Endangered and Threatened Wildlife and Plants; Threatened Species Status for the Headwater Chub and a Distinct Population Segment of the Roundtail Chub; Proposed Rule. *Federal Register*. U.S. Department of the Interior. 60754-60783.

- _. 2015c. Gila Chub (*Gila intermedia*) Draft Recovery Plan. Albuquerque, New Mexico: U.S. Fish and Wildlife Service, Southwest Region. 118 + Appendices A-C.
- _____. 2016. Species Status Assessment for the Lesser Long-Nosed Bat (*Leptonycteris yerbabuenae*). Phoenix, Arizona: Arizona Ecological Services Office. December, 2016. 96 pp.
 - ____. 2017. Endangered and Threatened Wildlife and Plants; Threatened Species Status for the Headwater Chub and Roundtail Chub Distinct Population Segment: Proposed Rule; Withdrawal. *Federal Register*: U.S. Department of the Interior. 16981-16988.
 - ____. 2018a. Endangered and Threatened Wildlife and Plants; Removal of the Lesser Long-nosed Bat from the Federal List of Endangered and Threatened Wildlife; Final Rule. *Federal Register*. U.S. Fish and Wildlife Service. April 18, 2018. 17093 - 17110.
- _____. 2018b. Species Status Assessment for the Lesser Long-Nosed Bat (*Leptonycteris yerbabuenae*). Phoenix, Arizona: Arizona Ecological Services Office. April 2018.
 - _____. 2020a. Endangered and Threatened Wildlife and Plants: Removing the Gray Wolf (*Canis lupus*) From the List of Endangered Department of the Interior. November 3, 2020. 69778-69895.
 - ____. 2020b. Endangered and Threatened Wildlife and Plants; Designation of Critical Habitat for the Northern Mexican Gartersnake and Narrow-Headed; Revised Proposed Rule. *Federal Register*: U.S. Department of the Interior. April 28, 2020. 23608-23668.
 - . 2020c. Endangered and Threatened Wildlife and Plants; Revised Designation of Critical Habitat for the Western Distinct Population Segment of the Yellow-Billed Cuckoo; Proposed Rule. *Federal Register*. Washington, D.C.: U.S. Department of Interior. February 27, 2020. 11458-11594.
 - ____. 2021a. Endangered and Threatened Wildlife and Plants; Designation of Critical Habitat for the Northern Mexican Gartersnake; Final Rule. *Federal Register*: U.S. Department of the Interior. April 28, 2021. 22518-22580.
- . 2021b. Endangered and Threatened Wildlife and Plants; Designation of Critical Habitat for the Western Distinct Population Segment of the Yellow-Billed Cuckoo; Final Rule. *Federal Register*. U.S. Department of the Interior. April 21, 2021. 20798-20810.
- . 2021c. "Mexican Wolf Occupied Range." Mexican Wolf Recovery Program, Published in Web AppBuilder for ArcGIS. <u>https://fws.maps.arcgis.com/apps/webappviewer/index.html?id=e87092240501466abd460</u> <u>6dcdb50ce98</u>.
 - ____. 2021d. "Wetlands Mapper National Wetlands Inventory." <u>https://www.fws.gov/wetlands/data/Mapper.html</u>.

- U.S. Geological Survey. 2009. A Tapestry of Time and Terrain: The Union of Two Maps Geology and Topography. U.S. Department of the Interior.
- Western Regional Climate Center. 2020. "Cooperative Climatological Data Summaries." https://wrcc.dri.edu/cgi-bin/cliMAIN.pl?nm8324.
- White, Clayton M., Nancy J. Clum, Tom J. Cade, and W. Grainger Hunt. 2002. "Peregrine Falcon (*Falco peregrinus*), version 2.0." In *The Birds of North America [online]*, edited by A. F. Poole and F. B. Gill. Ithaca, New York: Cornell Lab of Ornithology.
- Williams, N. R. 2011. "Elegant Trogon (*Trogon elegans*), version 1.0." In *Neotropical Birds Online*, edited by T. S. Schulenberg. Ithaca, New York: Cornell Lab of Ornithology.
- Wise-Gervais, Cathryn. 2005. "Spotted Owl (*Strix occidentalis*)." In *Arizona Breeding Bird Atlas*, edited by Troy E. Corman and Cathryn Wise-Gervais, p. 224-225. Albuquerque, New Mexico: University of New Mexico.

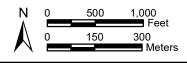
FIGURES





Surface Management: BLM 2014, Image Source: ArcGIS Online, World Imagery 10/25/2019





FREEPORT-MCMORAN **TYRONE MINING LLC** Emma Oak Grove **Biological Evaluation**

> PROJECT AREA Figure 2

APPENDIX A

IPaC Query Results

IPaC resource list

This report is an automatically generated list of species and other resources such as critical habitat (collectively referred to as *trust resources*) under the U.S. Fish and Wildlife Service's (USFWS) jurisdiction that are known or expected to be on or near the project area referenced below. The list may also include trust resources that occur outside of the project area, but that could potentially be directly or indirectly affected by activities in the project area. However, determining the likelihood and extent of effects a project may have on trust resources typically requires gathering additional site-specific (e.g., vegetation/species surveys) and project-specific (e.g., magnitude and timing of proposed activities) information.

Below is a summary of the project information you provided and contact information for the USFWS office(s) with jurisdiction in the defined project area. Please read the introduction to each section that follows (Endangered Species, Migratory Birds, USFWS Facilities, and NWI Wetlands) for additional information applicable to the trust resources addressed in that section. NSUL

Location

Grant County, New Mexico



Local office

New Mexico Ecological Services Field Office

\$ (505) 346-2525 (505) 346-2542

2105 Osuna Road Ne Albuquerque, NM 87113-1001

http://www.fws.gov/southwest/es/NewMexico/ http://www.fws.gov/southwest/es/ES Lists Main2.html

Endangered species

This resource list is for informational purposes only and does not constitute an analysis of project level impacts.

The primary information used to generate this list is the known or expected range of each species. Additional areas of influence (AOI) for species are also considered. An AOI includes areas outside of the species range if the species could be indirectly affected by activities in that area (e.g., placing a dam upstream of a fish population even if that fish does not occur at the dam site, may indirectly impact the species by reducing or eliminating water flow downstream). Because species can move, and site conditions can change, the species on this list are not guaranteed to be found on or near the project area. To fully determine any potential effects to species, additional site-specific and project-specific information is often required.

Section 7 of the Endangered Species Act **requires** Federal agencies to "request of the Secretary information whether any species which is listed or proposed to be listed may be present in the area of such proposed action" for any project that is conducted, permitted, funded, or licensed by any Federal agency. A letter from the local office and a species list which fulfills this requirement can **only** be obtained by requesting an official species list from either the Regulatory Review section in IPaC (see directions below) or from the local field office directly.

For project evaluations that require USFWS concurrence/review, please return to the IPaC website and request an official species list by doing the following:

- 1. Draw the project location and click CONTINUE.
- 2. Click DEFINE PROJECT.
- 3. Log in (if directed to do so).
- 4. Provide a name and description for your project.
- 5. Click REQUEST SPECIES LIST.

Listed species¹ and their critical habitats are managed by the <u>Ecological Services Program</u> of the U.S. Fish and Wildlife Service (USFWS) and the fisheries division of the National Oceanic and Atmospheric Administration (NOAA Fisheries²).

Species and critical habitats under the sole responsibility of NOAA Fisheries are **not** shown on this list. Please contact <u>NOAA Fisheries</u> for <u>species under their jurisdiction</u>.

- Species listed under the <u>Endangered Species Act</u> are threatened or endangered; IPaC also shows species that are candidates, or proposed, for listing. See the <u>listing status page</u> for more information. IPaC only shows species that are regulated by USFWS (see FAQ).
- 2. <u>NOAA Fisheries</u>, also known as the National Marine Fisheries Service (NMFS), is an office of the National Oceanic and Atmospheric Administration within the Department of Commerce.

The following species are potentially affected by activities in this location:

Mammals

NAME

STATUS

Gray Wolf Canis lupus No critical habitat has been designated for this species.	Proposed Endangered
Mexican Long-nosed Bat Leptonycteris nivalis Wherever found No critical habitat has been designated for this species. <u>https://ecos.fws.gov/ecp/species/8203</u>	Endangered
Mexican Wolf Canis lupus baileyi No critical habitat has been designated for this species. <u>https://ecos.fws.gov/ecp/species/3916</u>	EXPN
Birds	-
NAME	STATUS
Mexican Spotted Owl Strix occidentalis lucida Wherever found There is final critical habitat for this species. The location of the critical habitat is not available. <u>https://ecos.fws.gov/ecp/species/8196</u>	Threatened
Northern Aplomado Falcon Falco femoralis septentrionalis No critical habitat has been designated for this species. <u>https://ecos.fws.gov/ecp/species/1923</u>	EXPN
Southwestern Willow Flycatcher Empidonax traillii extimus Wherever found There is final critical habitat for this species. The location of the critical habitat is not available. https://ecos.fws.gov/ecp/species/6749	Endangered
Yellow-billed Cuckoo Coccyzus americanus There is proposed critical habitat for this species. The location of the critical habitat is not available. <u>https://ecos.fws.gov/ecp/species/3911</u>	Threatened
Reptiles	
NAME	STATUS
Narrow-headed Gartersnake Thamnophis rufipunctatus Wherever found There is proposed critical habitat for this species. The location of the critical habitat is not available.	Threatened

https://ecos.fws.gov/ecp/species/2204

1/2021	IPaC: Explore Location resou	urces
Northern Mexican Gartersnake Wherever found There is proposed critical habitat critical habitat is not available. <u>https://ecos.fws.gov/ecp/species/</u>	for this species. The location of the	Threatened
Amphibians		
NAME		STATUS
Chiricahua Leopard Frog Rana c Wherever found There is final critical habitat for th critical habitat is not available. https://ecos.fws.gov/ecp/species/	nis species. The location of the	Threatened
		10
Fishes NAME		STATUS
Beautiful Shiner Cyprinella formo Wherever found There is final critical habitat for th critical habitat is not available. https://ecos.fws.gov/ecp/species/	nis species. The location of the	Threatened
Chihuahua Chub Gila nigrescens Wherever found There is proposed critical habitat critical habitat is not available. https://ecos.fws.gov/ecp/species/	for this species. The location of the	Threatened
Gila Chub Gila intermedia Wherever found There is final critical habitat for th critical habitat is not available. https://ecos.fws.gov/ecp/species/		Endangered
Gila Topminnow (incl. Yaqui) Poe Wherever found No critical habitat has been design https://ecos.fws.gov/ecp/species/	nated for this species.	Endangered

Gila Trout Oncorhynchus gilae Threatened Wherever found No critical habitat has been designated for this species. https://ecos.fws.gov/ecp/species/781

Loach Minnow Tiaroga cobitis Wherever found There is final critical habitat for this species. The location of the critical habitat is not available. <u>https://ecos.fws.gov/ecp/species/6922</u>

Endangered

3012

Endangered

Spikedace Meda fulgida Wherever found There is final critical habitat for this species. The location of the critical habitat is not available. <u>https://ecos.fws.gov/ecp/species/6493</u>

Critical habitats

Potential effects to critical habitat(s) in this location must be analyzed along with the endangered species themselves.

THERE ARE NO CRITICAL HABITATS AT THIS LOCATION.

Migratory birds

Certain birds are protected under the Migratory Bird Treaty Act¹ and the Bald and Golden Eagle Protection Act².

Any person or organization who plans or conducts activities that may result in impacts to migratory birds, eagles, and their habitats should follow appropriate regulations and consider implementing appropriate conservation measures, as described <u>below</u>.

- 1. The Migratory Birds Treaty Act of 1918.
- 2. The <u>Bald and Golden Eagle Protection Act</u> of 1940.

Additional information can be found using the following links:

- Birds of Conservation Concern <u>http://www.fws.gov/birds/management/managed-species/</u> <u>birds-of-conservation-concern.php</u>
- Measures for avoiding and minimizing impacts to birds <u>http://www.fws.gov/birds/management/project-assessment-tools-and-guidance/</u> <u>conservation-measures.php</u>
- Nationwide conservation measures for birds <u>http://www.fws.gov/migratorybirds/pdf/management/nationwidestandardconservationmeasures.pdf</u>

The birds listed below are birds of particular concern either because they occur on the <u>USFWS Birds</u> <u>of Conservation Concern</u> (BCC) list or warrant special attention in your project location. To learn more about the levels of concern for birds on your list and how this list is generated, see the FAQ <u>below</u>. This is not a list of every bird you may find in this location, nor a guarantee that every bird on

IPaC: Explore Location resources

this list will be found in your project area. To see exact locations of where birders and the general public have sighted birds in and around your project area, visit the <u>E-bird data mapping tool</u> (Tip: enter your location, desired date range and a species on your list). For projects that occur off the Atlantic Coast, additional maps and models detailing the relative occurrence and abundance of bird species on your list are available. Links to additional information about Atlantic Coast birds, and other important information about your migratory bird list, including how to properly interpret and use your migratory bird report, can be found <u>below</u>.

For guidance on when to schedule activities or implement avoidance and minimization measures to reduce impacts to migratory birds on your list, click on the PROBABILITY OF PRESENCE SUMMARY at the top of your list to see when these birds are most likely to be present and breeding in your project area.

ON

NAME

BREEDING SEASON (IF A BREEDING SEASON IS INDICATED FOR A BIRD ON YOUR LIST, THE BIRD MAY BREED IN YOUR PROJECT AREA SOMETIME WITHIN THE TIMEFRAME SPECIFIED, WHICH IS A VERY LIBERAL ESTIMATE OF THE DATES INSIDE WHICH THE BIRD BREEDS ACROSS ITS ENTIRE RANGE. "BREEDS ELSEWHERE" INDICATES THAT THE BIRD DOES NOT LIKELY BREED IN YOUR PROJECT AREA.)

Grace's Warbler Dendroica graciae This is a Bird of Conservation Concern (BCC) only in particular Bird Conservation Regions (BCRs) in the continental USA

Red-faced WarblerCardellina rubrifronsBreeds May 10 to Jul 15This is a Bird of Conservation Concern (BCC) only in particular BirdConservation Regions (BCRs) in the continental USA

Rufous Hummingbird selasphorus rufus This is a Bird of Conservation Concern (BCC) throughout its range in the continental USA and Alaska. <u>https://ecos.fws.gov/ecp/species/8002</u> Breeds elsewhere

Breeds May 20 to Jul 20

Probability of Presence Summary

The graphs below provide our best understanding of when birds of concern are most likely to be present in your project area. This information can be used to tailor and schedule your project activities to avoid or minimize impacts to birds. Please make sure you read and understand the FAQ "Proper Interpretation and Use of Your Migratory Bird Report" before using or attempting to interpret this report.

Probability of Presence (

IPaC: Explore Location resources

Each green bar represents the bird's relative probability of presence in the 10km grid cell(s) your project overlaps during a particular week of the year. (A year is represented as 12 4-week months.) A taller bar indicates a higher probability of species presence. The survey effort (see below) can be used to establish a level of confidence in the presence score. One can have higher confidence in the presence score if the corresponding survey effort is also high.

How is the probability of presence score calculated? The calculation is done in three steps:

- 1. The probability of presence for each week is calculated as the number of survey events in the week where the species was detected divided by the total number of survey events for that week. For example, if in week 12 there were 20 survey events and the Spotted Towhee was found in 5 of them, the probability of presence of the Spotted Towhee in week 12 is 0.25.
- 2. To properly present the pattern of presence across the year, the relative probability of presence is calculated. This is the probability of presence divided by the maximum probability of presence across all weeks. For example, imagine the probability of presence in week 20 for the Spotted Towhee is 0.05, and that the probability of presence at week 12 (0.25) is the maximum of any week of the year. The relative probability of presence on week 12 is 0.25/0.25 = 1; at week 20 it is 0.05/0.25 = 0.2.
- 3. The relative probability of presence calculated in the previous step undergoes a statistical conversion so that all possible values fall between 0 and 10, inclusive. This is the probability of presence score.

To see a bar's probability of presence score, simply hover your mouse cursor over the bar.

Breeding Season (=)

Yellow bars denote a very liberal estimate of the time-frame inside which the bird breeds across its entire range. If there are no yellow bars shown for a bird, it does not breed in your project area.

Survey Effort ()

Vertical black lines superimposed on probability of presence bars indicate the number of surveys performed for that species in the 10km grid cell(s) your project area overlaps. The number of surveys is expressed as a range, for example, 33 to 64 surveys.

To see a bar's survey effort range, simply hover your mouse cursor over the bar.

No Data (–)

A week is marked as having no data if there were no survey events for that week.

Survey Timeframe

Surveys from only the last 10 years are used in order to ensure delivery of currently relevant information. The exception to this is areas off the Atlantic coast, where bird returns are based on all years of available data, since data in these areas is currently much more sparse.

Tell me more about conservation measures I can implement to avoid or minimize impacts to migratory birds.

<u>Nationwide Conservation Measures</u> describes measures that can help avoid and minimize impacts to all birds at any location year round. Implementation of these measures is particularly important when birds are most likely to occur in the project area. When birds may be breeding in the area, identifying the locations of any active nests and avoiding their destruction is a very helpful impact minimization measure. To see when birds are most likely to occur and be breeding in your project area, view the Probability of Presence Summary. <u>Additional measures</u> or <u>permits</u> may be advisable depending on the type of activity you are conducting and the type of infrastructure or bird species present on your project site.

What does IPaC use to generate the migratory birds potentially occurring in my specified location?

The Migratory Bird Resource List is comprised of USFWS <u>Birds of Conservation Concern (BCC)</u> and other species that may warrant special attention in your project location.

The migratory bird list generated for your project is derived from data provided by the <u>Avian Knowledge Network</u> (<u>AKN</u>). The AKN data is based on a growing collection of <u>survey</u>, <u>banding</u>, <u>and citizen science datasets</u> and is queried and filtered to return a list of those birds reported as occurring in the 10km grid cell(s) which your project intersects, and that have been identified as warranting special attention because they are a BCC species in that area, an eagle (<u>Eagle Act</u> requirements may apply), or a species that has a particular vulnerability to offshore activities or development.

Again, the Migratory Bird Resource list includes only a subset of birds that may occur in your project area. It is not representative of all birds that may occur in your project area. To get a list of all birds potentially present in your project area, please visit the <u>AKN Phenology Tool</u>.

What does IPaC use to generate the probability of presence graphs for the migratory birds potentially occurring in my specified location?

The probability of presence graphs associated with your migratory bird list are based on data provided by the <u>Avian Knowledge Network (AKN)</u>. This data is derived from a growing collection of <u>survey, banding, and citizen</u> <u>science datasets</u>.

Probability of presence data is continuously being updated as new and better information becomes available. To learn more about how the probability of presence graphs are produced and how to interpret them, go the Probability of Presence Summary and then click on the "Tell me about these graphs" link.

How do I know if a bird is breeding, wintering, migrating or present year-round in my project area?

To see what part of a particular bird's range your project area falls within (i.e. breeding, wintering, migrating or year-round), you may refer to the following resources: <u>The Cornell Lab of Ornithology All About Birds Bird Guide</u>, or (if you are unsuccessful in locating the bird of interest there), the <u>Cornell Lab of Ornithology Neotropical Birds</u> <u>guide</u>. If a bird on your migratory bird species list has a breeding season associated with it, if that bird does occur in your project area, there may be nests present at some point within the timeframe specified. If "Breeds elsewhere" is indicated, then the bird likely does not breed in your project area.

What are the levels of concern for migratory birds?

Migratory birds delivered through IPaC fall into the following distinct categories of concern:

- 1. "BCC Rangewide" birds are <u>Birds of Conservation Concern</u> (BCC) that are of concern throughout their range anywhere within the USA (including Hawaii, the Pacific Islands, Puerto Rico, and the Virgin Islands);
- 2. "BCC BCR" birds are BCCs that are of concern only in particular Bird Conservation Regions (BCRs) in the continental USA; and
- 3. "Non-BCC Vulnerable" birds are not BCC species in your project area, but appear on your list either because of the <u>Eagle Act</u> requirements (for eagles) or (for non-eagles) potential susceptibilities in offshore areas from certain types of development or activities (e.g. offshore energy development or longline fishing).

Although it is important to try to avoid and minimize impacts to all birds, efforts should be made, in particular, to avoid and minimize impacts to the birds on this list, especially eagles and BCC species of rangewide concern. For more information on conservation measures you can implement to help avoid and minimize migratory bird impacts and requirements for eagles, please see the FAQs for these topics.

Details about birds that are potentially affected by offshore projects

IPaC: Explore Location resources

For additional details about the relative occurrence and abundance of both individual bird species and groups of bird species within your project area off the Atlantic Coast, please visit the <u>Northeast Ocean Data Portal</u>. The Portal also offers data and information about other taxa besides birds that may be helpful to you in your project review. Alternately, you may download the bird model results files underlying the portal maps through the <u>NOAA NCCOS</u> <u>Integrative Statistical Modeling and Predictive Mapping of Marine Bird Distributions and Abundance on the Atlantic Outer Continental Shelf</u> project webpage.

Bird tracking data can also provide additional details about occurrence and habitat use throughout the year, including migration. Models relying on survey data may not include this information. For additional information on marine bird tracking data, see the <u>Diving Bird Study</u> and the <u>nanotag studies</u> or contact <u>Caleb Spiegel</u> or <u>Pam</u> <u>Loring</u>.

What if I have eagles on my list?

If your project has the potential to disturb or kill eagles, you may need to <u>obtain a permit</u> to avoid violating the Eagle Act should such impacts occur.

Proper Interpretation and Use of Your Migratory Bird Report

The migratory bird list generated is not a list of all birds in your project area, only a subset of birds of priority concern. To learn more about how your list is generated, and see options for identifying what other birds may be in your project area, please see the FAQ "What does IPaC use to generate the migratory birds potentially occurring in my specified location". Please be aware this report provides the "probability of presence" of birds within the 10 km grid cell(s) that overlap your project; not your exact project footprint. On the graphs provided, please also look carefully at the survey effort (indicated by the black vertical bar) and for the existence of the "no data" indicator (a red horizontal bar). A high survey effort is the key component. If the survey effort bar or no data bar means a lack of data and, therefore, a lack of certainty about presence of the species. This list is not perfect; it is simply a starting point for identifying what birds of concern have the potential to be in your project area, when they might be there, and if they might be breeding (which means nests might be present). The list helps you know what to look for to confirm presence, and helps guide you in knowing when to implement conservation measures to avoid or minimize potential impacts from your project activities, should presence be confirmed. To learn more about conservation measures, visit the FAQ "Tell me about conservation measures I can implement to avoid or minimize impacts to migratory birds" at the bottom of your migratory bird trust resources page.

Facilities

National Wildlife Refuge lands

Any activity proposed on lands managed by the <u>National Wildlife Refuge</u> system must undergo a 'Compatibility Determination' conducted by the Refuge. Please contact the individual Refuges to discuss any questions or concerns.

THERE ARE NO REFUGE LANDS AT THIS LOCATION.

Fish hatcheries

THERE ARE NO FISH HATCHERIES AT THIS LOCATION.

Wetlands in the National Wetlands Inventory

Impacts to <u>NWI wetlands</u> and other aquatic habitats may be subject to regulation under Section 404 of the Clean Water Act, or other State/Federal statutes.

For more information please contact the Regulatory Program of the local <u>U.S. Army Corps of</u> <u>Engineers District</u>.

Please note that the NWI data being shown may be out of date. We are currently working to update our NWI data set. We recommend you verify these results with a site visit to determine the actual extent of wetlands on site.

This location overlaps the following wetlands:

RIVERINE

<u>R4SBC</u>

A full description for each wetland code can be found at the National Wetlands Inventory website

Data limitations

The Service's objective of mapping wetlands and deepwater habitats is to produce reconnaissance level information on the location, type and size of these resources. The maps are prepared from the analysis of high altitude imagery. Wetlands are identified based on vegetation, visible hydrology and geography. A margin of error is inherent in the use of imagery; thus, detailed on-the-ground inspection of any particular site may result in revision of the wetland boundaries or classification established through image analysis.

The accuracy of image interpretation depends on the quality of the imagery, the experience of the image analysts, the amount and quality of the collateral data and the amount of ground truth verification work conducted. Metadata should be consulted to determine the date of the source imagery used and any mapping problems.

Wetlands or other mapped features may have changed since the date of the imagery or field work. There may be occasional differences in polygon boundaries or classifications between the information depicted on the map and the actual conditions on site.

Data exclusions

Certain wetland habitats are excluded from the National mapping program because of the limitations of aerial imagery as the primary data source used to detect wetlands. These habitats include seagrasses or submerged aquatic vegetation that are found in the intertidal and subtidal zones of estuaries and nearshore coastal waters. Some deepwater reef communities (coral or tuberficid worm reefs) have also been excluded from the inventory. These habitats, because of their depth, go undetected by aerial imagery.

Data precautions

Federal, state, and local regulatory agencies with jurisdiction over wetlands may define and describe wetlands in a different manner than that used in this inventory. There is no attempt, in either the design or products of this inventory, to define the limits of proprietary jurisdiction of any Federal, state, or local government or to establish the geographical scope of the regulatory programs of government agencies. Persons intending to engage in activities involving modifications within or adjacent to wetland areas should seek the advice of appropriate federal,

1/21/2021

state, or local agencies concerning specified agency regulatory programs and proprietary jurisdictions that may affect such activities.

NOTFORCONSULTATION

https://ecos.fws.gov/ipac/location/TOXF56U36VE2XGZUYNG56BTIAA/resources

APPENDIX B

BISON-M Results for Grant County





<u>Taxonomic Group</u>	<u># Species</u>	<u>Taxonomic Group</u>	<u># Species</u>
Amphibians	15	Birds	325
Coleoptera; beetles	16	Crustaceans	3
Ephemeroptera; mayfiles	39	Fish	32
Hymenoptera; ants, bees, wasps	4	Lepidoptera; moths and butterflies	187
Mammals	97	Misc. Arachnids	4
Molluscs	49	Odonata; dragonflies	67
Orthoptera; grasshoppers & crickets	55	Plecoptera; stoneflies	1
Reptiles	63	Spiders	22
Tricoptera; caddisflies	4		

TOTAL SPECIES: 983

Common Name	Scientific Name	<u>NMGF</u>	<u>USFWS</u>	Oritical <u>Habitat</u>	<u>SGON</u>	<u>Photo</u>
Black-tailed Jackrabbit	Lepus californicus					<u>View</u>
Desert Cottontail Rabbit	Sylvilagus audubonii					<u>View</u>
Eastern Cottontail Rabbit	Sylvilagus floridanus holzneri					No Photo
Crawford's Desert Shrew	Notiosorex crawfordi					<u>View</u>
Big Free-tailed Bat	Nyctinomops macrotis					No Photo
Brazilian Free-tailed Bat	Tadarida brasiliensis					<u>View</u>
Lesser Long-nosed Bat	Leptonycteris yerbabuenae	Т			Y	<u>View</u>
<u>Hoary Bat</u>	Aeorestes cinereus					No Photo
Pallid Bat	Antrozous pallidus					<u>View</u>
Pale Townsend's Big-eared Bat	Corynorhinus townsendii				Y	<u>View</u>
<u>Big Brown Bat</u>	Eptesicus fuscus					No Photo
Spotted Bat	Euderma maculatum	Т			Y	<u>View</u>
Allen's Big-eared Bat	Idionycteris phyllotis					<u>View</u>
<u>Silver-haired Bat</u>	Lasionycteris noctivagans					No Photo
Western Red Bat	Lasiurus blossevillii					<u>View</u>
Eastern Red Bat	Lasiurus borealis					No Photo
Southwestern Myotis	Myotis auriculus					No Photo
<u>California Myotis</u>	Myotis californicus					No Photo
Western Small-footed Myotis	Myotis ciliolabrum					<u>View</u>
Long-eared Myotis	Myotis evotis					No Photo

<u>Common Name</u>	Scientific Name	<u>NMGF</u>	USFWS	Oritical <u>Habitat</u>	SGON	<u>Photo</u>
Southwestern Little Brown Myotis	Myotis occultus					No Photo
Fringed Myotis	Myotis thysanodes					No Photo
<u>Cave Myotis</u>	Myotis velifer					No Photo
Long-legged Myotis	Myotis volans					<u>View</u>
<u>Yuma Myotis</u>	Myotis yumanensis					<u>View</u>
Evening Bat	Nycticeius humeralis					No Photo
Canyon Bat	Parastrellus hesperus					<u>View</u>
<u>Coyote</u>	Canislatrans					<u>View</u>
Mexican Gray Wolf	Canis lupus baileyi	E	E		Y	<u>View</u>
Common Gray Fox	Urocyon cinereoargenteus					<u>View</u>
<u>Kit Fox</u>	Vulpes macrotis					<u>View</u>
<u>Bobcat</u>	Lynx rufus					<u>View</u>
Mountain Lion	Puma concolor					<u>View</u>
Common Hog-nosed Skunk	Conepatus leuconotus					<u>View</u>
Hooded Skunk	Mephitis macroura					<u>View</u>
<u>Striped Skunk</u>	Mephitismephitis					<u>View</u>
Western Spotted Skunk	Spilogale gracilis					<u>View</u>
Long-tailed Weasel	Mustela frenata					<u>View</u>
American Badger	Taxidea taxus					<u>View</u>
<u>Ringtail</u>	Bassariscus astutus					<u>View</u>
White-nosed Coati	Nasua narica					<u>View</u>
Common Raccoon	Procyon lotor					<u>View</u>
Black Bear	Ursus americanus					<u>View</u>
Chihuahuan Pronghorn	Antilocapra americana mexicana					No Photo
Rocky Mtn. Bighorn Sheep	Ovis canadensis canadensis					<u>View</u>
<u>Desert Bighorn Sheep (delisted pops)</u>	Ovis canadensis mexicana					<u>View</u>
<u>Elk</u>	Cervus canadensis nelsoni					<u>View</u>
Mule Deer	Odocoileus hemionus					<u>View</u>
Coues' White-tailed Deer	Odocoileus virginianus couesi					<u>View</u>
Collared Peccary	Peccari tajacu sonoriensis; angulatus					<u>View</u>

<u>Common Name</u>	<u>Scientific Name</u>	<u>NIMGF</u>	<u>USFWS</u>	Oritical <u>Habitat</u>	<u>SGON</u>	<u>Photo</u>
American Beaver	Castor canadensis					<u>View</u>
Northern Pygmy Mouse	Baiomys taylori					No Photo
Long-tailed Vole	Microtus longicaudus longicaudus; alticola; baileyi; mordax					No Photo
Mogollon Vole	Microtus mogollonensis guadalupensis; mogollonensis					No Photo
White-throated Woodrat	Neotoma albigula					<u>View</u>
<u>Mexican Woodrat</u>	Neotoma mexicana mexicana; inopinata; pinetorum; scopulorum					No Photo
Southern Plains Woodrat	Neotoma micropus canescens					No Photo
Stephen's Woodrat	Neotoma stephensi					No Photo
Chihuahua Grasshopper Mouse	Onychomys arenicola arenicola					No Photo
Northern Grasshopper Mouse	Onychomys leucogaster					No Photo
Southern Grasshopper Mouse	Onychomys torridus					No Photo
Brush Mouse	Peromyscus boylii					No Photo
Cactus Mouse	Peromyscus eremicus anthonyi; eremicus					<u>View</u>
<u>Osgood's Mouse</u>	Peromyscus gratus					No Photo
White-footed Mouse	Peromyscus leucopus					<u>View</u>
Deer Mouse	Peromyscus maniculatus					No Photo
Northern Rock Mouse	Peromyscus nasutus					No Photo
Pinyon Mouse	Peromyscus truei					No Photo
Tawny-bellied Cotton Rat	Sigmodon fulviventer minimus					No Photo
<u>Hispid Cotton Rat</u>	Sigmodon hispidus berlandieri; confinis; texianus					<u>View</u>
Yellow-nosed Cotton Rat	Sigmodon ochrognathus					No Photo
<u>Western Harvest Mouse</u>	Reithrodontomys megalotis megalotis; aztecus					No Photo
Plains Harvest Mouse	Reithrodontomys montanus					No Photo
Common Porcupine	Erethizon dorsatum					<u>View</u>

Common Name	ScientificName	<u>NIVIGF</u>	<u>USFWS</u>	Oritical <u>Habitat</u>	SGON	<u>Photo</u>
<u>Botta's Pocket Gopher</u>	Thomomys bottae actuosus; alienus; aureus; collis; connectens; cultellus; fulvus; guadalupensis; lachuguilla; mearnsi; morulus; opulentus; paguatae; pectoralis; peramplus; pervagus; planorum; rufidulus; ruidosae; tol					No Photo
Bailey's Pocket Mouse	Chaetodipus baileyi					No Photo
Chihuahuan Pocket Mouse	Chaetodipus eremicus					No Photo
Hispid Pocket Mouse	Chaetodipus hispidus					No Photo
Rock Pocket Mouse	Chaetodipus intermedius intermedius; crititus; phasma; umbrosus					No Photo
Desert Pocket Mouse	Chaetodipus penicillatus					No Photo
Merriam's Kangaroo Rat	Dipodomys merriami					<u>View</u>
<u>Ord's Kangaroo Rat</u>	Dipodomys ordii					No Photo
Banner-tailed Kangaroo Rat	Dipodomys spectabilis baileyi; darencei; spectabilis					No Photo
<u>Arizona Banner-tailed Kangaroo Rat</u>	Dipodomys spectabilis perblandus; spectabilis					No Photo
<u>Silky Pocket Mouse</u>	Perognathus flavus flavus; hopiensis					No Photo
House Mouse	Musmusculus					<u>View</u>
Harris' Antelope Squirrel	Ammospermophilus harrisii					No Photo
Golden-mantled Ground Squirrel	Callospermophilus lateralis					<u>View</u>
Black-tailed Prairie Dog	Cynomys ludovicianus ludovicianus	5			Y	<u>View</u>
Rock Squirrel	Otospermophilus variegatus grammurus					<u>View</u>
<u>Abert's Squirrel</u>	Sciurus aberti aberti; chuscensis; ferreus					<u>View</u>
Arizona Gray Squirrel	Sciurus arizonensis arizonensis					<u>View</u>
Gray-collared Chipmunk	Neotamias cinereicollis cinereicollis	5				No Photo
<u>Cliff Chipmunk</u>	Neotamias dorsalis					<u>View</u>
Red Squirrel	Tamiasciurus fremonti					No Photo
<u>Red Squirrel</u>	Tamiasciurus hudsonicus lychnuchus; mogollonensis					<u>View</u>
Spotted Ground Squirrel	Xerospermophilus spilosoma					No Photo

<u>Common Name</u>	Scientific Name	<u>NMGF</u>	<u>USFWS</u>	Oritical <u>Habitat</u>	<u>SGON</u>	<u>Photo</u>
Black-bellied Whistling Duck	Dendrocygna autumnalis					<u>Vievv</u>
Snow Goose	Anser caerulescens					<u>Vievv</u>
<u>Canada Goose</u>	Branta canadensis					<u>Vievv</u>
Wood Duck	Aix sponsa					<u>Vievv</u>
Northern Shoveler Duck	Spatula dypeata					<u>View</u>
Cinnamon Teal Duck	Spatula cyanoptera					<u>View</u>
Blue-winged Teal Duck	Spatula discors					<u>View</u>
American Wigeon Duck	Mareca americana					<u>View</u>
Gadwall Duck	Mareca strepera					<u>View</u>
Mallard Duck	Anas platyrhynchos					<u>Vievv</u>
<u>Mexican Duck</u>	Anas diazi					No Photo
Northern Pintail	Anas acuta					<u>View</u>
Green-winged Teal Duck	Anas crecca					<u>View</u>
Canvasback Duck	Aythya valisineria					<u>View</u>
Ring-necked Duck	Aythya collaris					<u>View</u>
Bufflehead Duck	Bucephala albeola					<u>View</u>
Common Goldeneye Duck	Bucephala dangula					<u>View</u>
Hooded Merganser Duck	Lophodytes cucullatus					<u>View</u>
Common Merganser Duck	Mergus merganser					<u>View</u>
Scaled Quail	Callipepla squamata					<u>View</u>
<u>Gambel's Quail</u>	Callipepla gambelii					<u>View</u>
Montezuma Quail	Cyrtonyx montezumae					<u>View</u>
<u>Wild Turkey</u>	Meleagris gallopavo merriami; intermedia; silvestris					<u>View</u>
Dusky Grouse	Dendragapus obscurus					<u>View</u>
Ring-necked Pheasant	Phasianus colchicus					<u>View</u>
Pied-billed Grebe	Podilymbus podiceps					<u>View</u>
Horned Grebe	Podiceps auritus					No Photo
Eared Grebe	Podiceps nigricollis				Y	<u>View</u>
Western Grebe	Aechmophorus occidentalis					<u>View</u>
Band-tailed Pigeon	Patagioenas fasciata					<u>View</u>

<u>Common Name</u>	<u>Scientific Name</u>	<u>NMGF</u>	<u>USFWS</u>	Oritical <u>Habitat</u>	<u>SGON</u>	<u>Photo</u>
Eurasian Collared-Dove	Streptopelia decaocto					<u>View</u>
Inca Dove	Columbina inca					<u>View</u>
Common Ground Dove	Columbina passerina	Е			Y	<u>View</u>
White-winged Dove	Zenaida asiatica					<u>Vievv</u>
Mourning Dove	Zenaida macroura					<u>Vievv</u>
Greater Roadrunner	Geococcyx californianus					<u>Vievv</u>
Yellow-billed Cuckoo (western pop)	Coccyzus americanus occidentalis		Т		Y	<u>Vievv</u>
Lesser Nighthawk	Chordeiles acutipennis					<u>Vievv</u>
Common Nighthawk	Chordeiles minor				Y	<u>Vievv</u>
Common Poorwill	Phalaenoptilus nuttalli					No Photo
Buff-collared Nightjar	Antrostomus ridgwayi	E				No Photo
Eastern Whip-poor-will	Antrostomus vociferus					No Photo
Mexican Whip-poor-will	Antrostomus arizonae				Y	<u>View</u>
Black Swift	Cypseloides niger				Y	<u>View</u>
<u>Chimney Swift</u>	Chaetura pelagica					No Photo
White-throated Swift	Aeronautes saxatalis					<u>View</u>
<u>Rivoli's Hummingbird</u>	Eugenes fulgens					<u>View</u>
Blue-throated Mountain-gem	Lampornis demenciae					<u>View</u>
Lucifer Hummingbird	Calothorax lucifer	Т			Y	<u>View</u>
Black-chinned Hummingbird	Archilochus alexandri					<u>View</u>
Anna's Hummingbird	Calypte anna					<u>View</u>
Costa's Hummingbird	Calypte costae	Т			Y	<u>View</u>
Calliope Hummingbird	Selasphorus calliope					<u>Vievv</u>
Rufous Hummingbird	Selasphorus rufus					<u>Vievv</u>
Allen's Hummingbird	Selasphorus sasin					<u>Vievv</u>
Broad-tailed Hummingbird	Selasphorus platycercus					<u>View</u>
Broad-billed Hummingbird	Cynanthus latirostris	Т			Y	<u>View</u>
White-eared Hummingbird	Basilinna leucotis	Т				<u>View</u>
<u>Virginia Rail</u>	Rallus limicola					<u>View</u>
<u>Sora</u>	Porzana carolina					<u>Vievv</u>
Common Gallinule	Gallinula galeata					<u>View</u>

<u>Common Name</u>	<u>Scientific Name</u>	<u>NMGF</u>	<u>USFWS</u>	Oritical <u>Habitat</u>	<u>SGON</u>	<u>Photo</u>
American Coot	Fulica americana					View
Sandhill Crane	Antigone canadensis					View
American Avocet	Recurvirostra americana					<u>View</u>
<u>Killdeer</u>	Charadrius vociferus					<u>View</u>
Mountain Plover	Charadrius montanus				Y	<u>View</u>
Long-billed Curlew	Numenius americanus				Y	<u>View</u>
Baird's Sandpiper	Calidris bairdii					<u>View</u>
Western Sandpiper	Calidris mauri					<u>View</u>
Short-billed Dowitcher	Limnodromus griseus					<u>View</u>
<u>Wilson's Snipe</u>	Gallinago delicata					<u>View</u>
Spotted Sandpiper	Actitis macularius					<u>View</u>
Solitary Sandpiper	Tringa solitaria					<u>View</u>
<u>Willet</u>	Tringa semipalmata					<u>View</u>
Greater Yellowlegs	Tringa melanoleuca					<u>View</u>
<u>Wilson's Phalarope</u>	Phalaropus tricolor					<u>View</u>
Red-necked Phalarope	Phalaropus lobatus					No Photo
Mew Gull	Larus canus					No Photo
Neotropic Cormorant	Phalacrocorax brasilianus	Т			Y	<u>View</u>
Double-crested Cormorant	Phalacrocorax auritus					<u>View</u>
American White Pelican	Pelecanus erythrorhynchos					<u>View</u>
Brown Pelican	Pelecanus occidentalis	E				<u>View</u>
American Bittern	Botaurus lentiginosus				Y	<u>View</u>
<u>Great Blue Heron</u>	Ardea herodias					<u>View</u>
<u>Great Egret</u>	Ardea alba					<u>View</u>
<u>Snowy Egret</u>	Egretta thula					<u>View</u>
<u>Cattle Egret</u>	Bubulcusibis					<u>View</u>
<u>Green Heron</u>	Butorides virescens					<u>View</u>
Black-crowned Night-Heron	Nycticorax nycticorax					<u>View</u>
White-faced Ibis	Plegadis chihi					<u>View</u>
Turkey Vulture	Cathartes aura					<u>View</u>
<u>Osprey</u>	Pandion haliaetus					<u>View</u>

Common Name	Scientific Name	<u>NMGF</u>	<u>USFWS</u>	Oritical <u>Habitat</u>	<u>SGON</u>	<u>Photo</u>
Golden Eagle	Aquila chrysaetos					<u>View</u>
Northern Harrier	Circus hudsonius					<u>View</u>
Sharp-shinned Hawk	Accipiter striatus					<u>View</u>
<u>Cooper's Hawk</u>	Accipiter cooperii					<u>View</u>
Northern Goshawk	Accipiter gentilis					<u>View</u>
Bald Eagle	Haliaeetus leucocephalus	Т			Y	<u>View</u>
<u>Mississippi Kite</u>	Ictinia mississippiensis					<u>View</u>
Common Black Hawk	Buteogallus anthracinus	Т			Y	<u>View</u>
Harris's Hawk	Parabuteo unicinctus					<u>View</u>
<u>Gray Hawk</u>	Buteo plagiatus					<u>View</u>
Broad-winged Hawk	Buteo platypterus					<u>View</u>
Swainson's Hawk	Buteo swainsoni					<u>View</u>
Zone-tailed Hawk	Buteo albonotatus					<u>View</u>
Red-tailed Hawk	Buteo jamaicensis					<u>View</u>
Ferruginous Hawk	Buteo regalis					<u>View</u>
Barn Owl	Tyto alba					<u>View</u>
Flammulated Owl	Psiloscops flammeolus				Y	<u>View</u>
Western Screech-Owl	Megascops kennicottii					<u>View</u>
<u>Great Horned Owl</u>	Bubo virginianus					<u>View</u>
Northern Pygmy Owl	Glaucidium gnoma					<u>View</u>
ElfOwl	Micrathene whitneyi				Y	<u>View</u>
Burrowing Owl	Athene cunicularia				Y	<u>View</u>
Mexican Spotted Owl	Strix occidentalis lucida		Т	Y	Y	<u>View</u>
Long-eared Owl	Asio otus					<u>View</u>
Short-eared Owl	Asio flammeus					<u>View</u>
Northern Saw-whet Ow	Aegolius acadicus					<u>View</u>
Elegant Trogon	Trogon elegans	E			Y	<u>View</u>
Belted Kingfisher	Megaceryle alcyon					<u>View</u>
<u>Green Kingfisher</u>	Chloroceryle americana					<u>View</u>
Lewis's Woodpecker	Melanerpeslewis				Y	<u>View</u>
Acorn Woodpecker	Melanerpes formicivorus					<u>View</u>

Common Name	Scientific Name	NMGF	USFWS	Oritical Habitat	SGON	Photo
<u>Gila Woodpecker</u>	Melanerpes uropygialis	T	031103	<u>i kabitat</u>	<u>зост</u> ү	View
Williamson's Sapsucker	Sphyrapicus thyroideus				Y	<u>View</u>
Yellow-bellied Sapsucker	Sphyrapicus varius					<u>View</u>
Red-naped Sapsucker	Sphyrapicus nuchalis					<u>View</u>
American Three-toed Woodpecker	Picoides dorsalis					No Photo
Downy Woodpecker	Dryobates pubescens					View
Ladder-backed Woodpecker	Dryobates scalaris					<u>View</u>
Hairy Woodpecker	Dryobates villosus					<u>View</u>
Northern Flicker	Colaptes auratus					<u>View</u>
American Kestrel	Falco sparverius					<u>View</u>
Merlin	Falco columbarius					<u>View</u>
Aplomado Falcon	Falco femoralis	E	E		Y	<u>View</u>
Peregrine Falcon	Falco peregrinus	Т			Y	<u>View</u>
Arctic Peregrine Falcon	Falco peregrinus tundrius					No Photo
Prairie Falcon	Falco mexicanus					<u>View</u>
Northern Beardless-Tyrannulet	Camptostoma imberbe	E			Y	<u>View</u>
Dusky-capped Flycatcher	Myiarchus tuberculifer					<u>View</u>
Ash-throated Flycatcher	Myiarchus cinerascens					<u>View</u>
Brown-crested Flycatcher	Myiarchus tyrannulus					<u>View</u>
<u>Cassin's Kingbird</u>	Tyrannus vociferans					<u>View</u>
Thick-billed Kingbird	Tyrannus crassirostris	E			Y	<u>View</u>
Western Kingbird	Tyrannus verticalis					<u>View</u>
Scissor-tailed Flycatcher	Tyrannus forficatus					<u>View</u>
Olive-sided Flycatcher	Contopus cooperi				Y	<u>View</u>
Greater Pewee	Contopus pertinax					<u>View</u>
Western Wood Pewee	Contopus sordidulus					<u>View</u>
<u>Willow Flycatcher</u>	Empidonax traillii brewsteri; adastus					<u>View</u>
Southwestern Willow Flycatcher	Empidonax traillii extimus	E	E	Y	Y	<u>View</u>
Hammond's Flycatcher	Empidonax hammondii					<u>View</u>
Gray Flycatcher	Empidonax wrightii					<u>View</u>

<u>Common Name</u>	Scientific Name	<u>NIVIGF</u>	<u>USFWS</u>	Oritical <u>Habitat</u>	<u>SGON</u>	<u>Photo</u>
Dusky Flycatcher	Empidonax oberholseri					<u>View</u>
Cordilleran Flycatcher	Empidonax occidentalis					<u>View</u>
Buff-breasted Flycatcher	Empidonax fulvifrons					<u>View</u>
<u>Black Phoebe</u>	Sayornis nigricans					<u>View</u>
Eastern Phoebe	Sayornis phoebe					<u>View</u>
Say's Phoebe	Sayornis saya					<u>View</u>
Vermilion Flycatcher	Pyrocephalus rubinus					<u>View</u>
Loggerhead Shrike	Lanius Iudovicianus				Y	<u>Vievv</u>
White-eyed Vireo	Vireo griseus					<u>Vievv</u>
Bell's Vireo	Vireo bellii	Т			Y	<u>View</u>
<u>Gray Vireo</u>	Vireo vicinior	Т			Y	<u>View</u>
Hutton's Vireo	Vireo huttoni					<u>View</u>
Yellow-throated Vireo	Vireo flavifrons					<u>View</u>
<u>Cassin's Vireo</u>	Vireo cassinii					<u>View</u>
Blue-headed Vireo	Vireo solitarius					<u>View</u>
<u>Plumbeous Vireo</u>	Vireo plumbeus					<u>View</u>
Warbling Vireo	Vireo gilvus					<u>Vievv</u>
Red-eyed Vireo	Vireo olivaceus					<u>View</u>
Pinyon Jay	Gymnorhinus cyanocephalus				Y	<u>View</u>
<u>Steller's Jay</u>	Cyanocitta stelleri					<u>View</u>
<u>Blue Jay</u>	Cyanocitta cristata					<u>Vievv</u>
Woodhouse's Scrub Jay	Aphelocoma woodhouseii					<u>Vievv</u>
<u>Mexican Jay</u>	Aphelocoma woolweberi					<u>Vievv</u>
American Crow	Corvus brachyrhynchos					<u>Vievv</u>
<u>Chihuahuan Raven</u>	Corvus cryptoleucus					<u>View</u>
Common Raven	Corvus corax					<u>View</u>
Bank Swallow	Riparia riparia				Y	<u>View</u>
Tree Swallow	Tachycineta bicolor					<u>View</u>
Violet-green Swallow	Tachycineta thalassina					<u>View</u>
Northern Rough-winged Swallow	Stelgidopteryx serripennis					<u>View</u>
Purple Martin	Progne subis					<u>View</u>

<u>Common Name</u>	Scientific Name	<u>NMGF</u>	<u>USFWS</u>	Critical <u>Habitat</u>	<u>SGON</u>	<u>Photo</u>
Barn Swallow	Hirundo rustica					View
<u>Cliff Swallow</u>	Petrochelidon pyrrhonota					<u>View</u>
Mountain Chickadee	Poecile gambeli					View
Bridled Titmouse	Baeolophus wollweberi					<u>View</u>
Juniper Titmouse	Baeolophus ridgwayi				Y	<u>View</u>
<u>Verdin</u>	Auriparus flaviœps					<u>View</u>
<u>Bushtit</u>	Psaltriparus minimus					<u>View</u>
Red-breasted Nuthatch	Sitta canadensis					<u>View</u>
White-breasted Nuthatch	Sitta carolinensis					<u>View</u>
Pygmy Nuthatch	Sitta pygmaea				Y	<u>View</u>
Brown Creeper	Certhia americana					<u>View</u>
Rock Wren	Salpinctes obsoletus					<u>View</u>
Canyon Wren	Catherpes mexicanus					<u>View</u>
House Wren	Troglodytes aedon					<u>View</u>
<u>Winter Wren</u>	Troglodytes hemialis					No Photo
Marsh Wren	Cistothorus palustris					<u>View</u>
<u>Carolina Wren</u>	Thryothorus Iudovicianus					<u>View</u>
Bewick's Wren	Thryomanes bewickii					<u>View</u>
<u>Cactus Wren</u>	Campylorhynchus brunneicapillus					<u>View</u>
Blue-gray Gnatcatcher	Polioptila caerulea					<u>View</u>
Black-tailed Gnatcatcher	Polioptila melanura					<u>View</u>
Ruby-crowned Kinglet	Regulus calendula					<u>View</u>
Eastern Bluebird	Sialia sialis					<u>View</u>
Western Bluebird	Sialia mexicana				Y	<u>View</u>
Mountain Bluebird	Sialia currucoides				Y	<u>View</u>
Townsend's Solitaire	Myadestes townsendi					View
<u>Swainson's Thrush</u>	Catharus ustulatus					<u>View</u>
<u>Hermit Thrush</u>	Catharus guttatus					<u>View</u>
American Robin	Turdus migratorius					<u>View</u>
Gray Catbird	Dumetella carolinensis					<u>View</u>
Curve-billed Thrasher	Toxostoma curvirostre					<u>View</u>

Common Name	<u>Scientific Name</u>	<u>NMGF</u>	<u>USFWS</u>	Oritical <u>Habitat</u>	<u>SGON</u>	<u>Photo</u>
Brown Thrasher	Toxostoma rufum					<u>View</u>
Bendire's Thrasher	Toxostoma bendirei				Y	<u>View</u>
Crissal Thrasher	Toxostoma crissale					<u>View</u>
Sage Thrasher	Oreoscoptes montanus					<u>View</u>
Northern Mockingbird	Mimus polyglottos					<u>View</u>
European Starling	Sturnus vulgaris					<u>View</u>
Cedar Waxwing	Bombycilla cedrorum					<u>View</u>
Phainopepla	Phainopepla nitens					<u>View</u>
Olive Warbler	Peucedramus taeniatus					<u>View</u>
House Sparrow	Passer domesticus					<u>View</u>
American Pipit	Anthus rubescens					<u>View</u>
<u>Sprague's Pipit</u>	Anthus spragueii				Y	<u>View</u>
Evening Grosbeak	Coccothraustes vespertinus				Y	<u>View</u>
House Finch	Haemorhous mexicanus					<u>View</u>
Cassin's Finch	Haemorhous cassinii				Y	<u>View</u>
Red Crossbill	Loxia curvirostra					<u>View</u>
<u>Pine Siskin</u>	Spinus pinus					<u>View</u>
Lesser Goldfinch	Spinus psaltria					<u>View</u>
Lawrence's Goldfinch	Spinus lawrencei					<u>View</u>
American Goldfinch	Spinus tristis					<u>View</u>
Chestnut-collared Longspur	Calcarius ornatus				Y	<u>View</u>
Botteri's Sparrow	Peucaea botterii				Y	<u>View</u>
Cassin's Sparrow	Peucaea cassinii				Y	<u>View</u>
Grasshopper Sparrow	Ammodramus savannarum perpallidus					<u>View</u>
Black-throated Sparrow	Amphispiza bilineata					<u>View</u>
Lark Sparrow	Chondestes grammacus					<u>View</u>
Lark Bunting	Calamospiza melanocorys					<u>View</u>
Chipping Sparrow	Spizella passerina					<u>View</u>
Clay-colored Sparrow	Spizella pallida					<u>View</u>
Black-chinned Sparrow	Spizella atrogularis				Y	<u>View</u>

<u>Common Name</u>	Scientific Name	<u>NMGF</u>	<u>USFWS</u>	Oritical <u>Habitat</u>	<u>SGON</u>	<u>Photo</u>
Brewer's Sparrow	Spizella breweri					<u>View</u>
Worthen's Sparrow	Spizella wortheni					No Photo
Fox Sparrow	Passerella iliaca					<u>View</u>
Dark-eyed Junco	Junco hyemalis					<u>View</u>
Yellow-eyed Junco	Junco phaeonotus	Т			Y	<u>View</u>
White-crowned Sparrow	Zonotrichia leucophrys					<u>View</u>
Golden-crowned Sparrow	Zonotrichia atricapilla					<u>View</u>
Harris's Sparrow	Zonotrichia querula					<u>View</u>
White-throated Sparrow	Zonotrichia albicollis					<u>View</u>
Sagebrush Sparrow	Artemisiospiza nevadensis				Y	<u>View</u>
Vesper Sparrow	Pooecetes gramineus				Y	<u>View</u>
Baird's Sparrow	Centronyx bairdii	Т			Y	<u>View</u>
<u>Savannah Sparrow</u>	Passerculus sandwichensis nevadensis; anthinus					<u>View</u>
Song Sparrow	Melospiza melodia					<u>View</u>
Lincoln's Sparrow	Melospiza lincolnii					<u>View</u>
Swamp Sparrow	Melospiza georgiana					<u>View</u>
Canyon Towhee	Melozone fusca					<u>View</u>
Abert's Towhee	Melozone aberti	Т			Y	<u>View</u>
Rufous-crowned Sparrow	Aimophila ruficeps					<u>View</u>
Green-tailed Towhee	Pipilo chlorurus					<u>View</u>
Spotted Towhee	Pipilo maculatus					<u>View</u>
Yellow-breasted Chat	Icteria virens					<u>View</u>
Yellow-headed Blackbird	Xanthocephalus xanthocephalus					<u>View</u>
<u>Bobolink</u>	Dolichonyx oryzivorus					No Photo
Eastern Meadowlark	Sturnella magna					<u>View</u>
Western Meadowlark	Sturnella neglecta					<u>View</u>
Orchard Oriole	Icterus spurius					<u>View</u>
Hooded Oriole	Icterus cucullatus					<u>View</u>
Bullock's Oriole	lcterus bullockii					<u>View</u>
Baltimore Oriole	Icterus galbula					<u>View</u>

Common Name	Scientific Name	NMGF	<u>USFWS</u>	Oritical <u>Habitat</u>	SGON	<u>Photo</u>
<u>Scott's Oriole</u>	Icterus parisorum					View
Red-winged Blackbird	Agelaius phoeniceus					<u>Vievv</u>
Bronzed Cowbird	Molothrus aeneus					<u>View</u>
Brown-headed Cowbird	Molothrusater					View
Brewer's Blackbird	Euphagus cyanocephalus					<u>View</u>
Common Grackle	Quiscalus quiscula					<u>View</u>
Great-tailed Grackle	Quiscalus mexicanus					<u>View</u>
<u>Ovenbird</u>	Seiurus aurocapilla					No Photo
Northern Waterthrush	Parkesia noveboracensis					<u>View</u>
Black-and-white Warbler	Mniotilta varia					<u>View</u>
Prothonotary Warbler	Protonotaria citrea					No Photo
Tennessee Warbler	Leiothlypisperegrina					No Photo
Orange-crowned Warbler	Leiothlypis celata					<u>View</u>
Lucy's Warbler	Leiothlypisluciae				Y	<u>View</u>
Nashville Warbler	Leiothlypisruficapilla					<u>View</u>
<u>Virginia's Warbler</u>	Leiothlypisvirginiae				Y	<u>View</u>
Macgillivray's Warbler	Geothlypis tolmiei					<u>View</u>
Common Yellowthroat	Geothlypis trichas					<u>View</u>
Hooded Warbler	Setophaga citrina					<u>View</u>
American Redstart	Setophaga ruticilla					<u>View</u>
Northern Parula	Setophaga americana					No Photo
Magnolia Warbler	Setophaga magnolia					<u>Vievv</u>
Bay-breasted Warbler	Setophaga castanea					No Photo
Yellow Warbler	Setophaga petechia					<u>View</u>
Chestnut-sided Warbler	Setophaga pensylvanica					No Photo
Blackpoll Warbler	Setophaga striata					No Photo
Black-throated Blue Warbler	Setophaga caerulescens					<u>View</u>
Palm Warbler	Setophaga palmarum					<u>Vievv</u>
Yellow-rumped Warbler	Setophaga coronata					<u>View</u>
<u>Grace's Warbler</u>	Setophaga graciae				Y	<u>Vievv</u>
Black-throated Gray Warbler	Setophaga nigrescens				Y	<u>View</u>

<u>Common Name</u>	<u>Scientific Name</u>	<u>NMGF</u>	<u>USFWS</u>	Oritical <u>Habitat</u>	<u>SGON</u>	<u>Photo</u>
Townsend's Warbler	Setophaga townsendi					<u>Vievv</u>
Hermit Warbler	Setophaga occidentalis					<u>Vievv</u>
Black-throated Green Warbler	Setophaga virens					<u>Vievv</u>
Wilson's Warbler	Cardellina pusilla					<u>Vievv</u>
Red-faced Warbler	Cardellina rubrifrons				Y	<u>Vievv</u>
Painted Redstart	Myioborus pictus				Y	<u>Vievv</u>
<u>Hepatic Tanager</u>	Piranga flava					<u>Vievv</u>
Summer Tanager	Piranga rubra					<u>Vievv</u>
Western Tanager	Piranga Iudoviciana					<u>View</u>
Northern Cardinal	Cardinalis cardinalis					<u>View</u>
Pyrrhuloxia	Cardinalis sinuatus					<u>View</u>
Rose-breasted Grosbeak	Pheucticus Iudovicianus					<u>View</u>
Black-headed Grosbeak	Pheucticus melanocephalus					<u>View</u>
Blue Grosbeak	Passerina caerulea					<u>View</u>
Lazuli Bunting	Passerina amoena					<u>Vievv</u>
Indigo Bunting	Passerina cyanea					<u>Vievv</u>
Varied Bunting	Passerina versicolor	Т			Y	<u>Vievv</u>
Painted Bunting	Passerina ciris					<u>Vievv</u>
<u>Dickcissel</u>	Spiza americana					<u>Vievv</u>
Ornate Box Turtle	Terrapene ornata					<u>Vievv</u>
Sonoran Mud Turtle	Kinosternon sonoriense sonoriense	è.			Y	<u>View</u>
Spiny Softshell Turtle	Apalone spinifera					<u>View</u>
Eastern Collared Lizard	Crotaphytus collaris					<u>View</u>
Long-nosed Leopard Lizard	Gambelia wislizenii					<u>View</u>
Common Lesser Earless Lizard	Holbrookia maculata maculata; bunkeri; ruthveni					<u>View</u>
Texas Horned Lizard	Phrynosoma cornutum					<u>View</u>
Hernandez's Short-horned Lizard	Phrynosoma hernandesi					<u>View</u>
Round-tailed Horned Lizard	Phrynosoma modestum					<u>Vievv</u>
Twin-spotted Spiny Lizard	Sceloporus bimaculosus					<u>View</u>
<u>Clark's Spiny Lizard</u>	Sœloporus clarkii					<u>View</u>

Common Name	Scientific Name	<u>NIMGF</u>	<u>USFWS</u>	Oritical <u>Habitat</u>	<u>SGON</u>	<u>Photo</u>
Greater Earless Lizard	Cophosaurus texanus					<u>View</u>
Southwestern Fence Lizard	Sceloporus cowlesi					<u>View</u>
Yarrow's Spiny Lizard	Sceloporus jarrovii					<u>View</u>
Crevice Spiny Lizard	Sceloporus poinsettii					<u>View</u>
Northern Tree Lizard	Urosaurus ornatus					<u>View</u>
Common Side-blotched Lizard	Uta stansburiana					View
Western Banded Gecko	Coleonyx variegatus					<u>View</u>
Chihuahuan Spotted Whiptail	Aspidoscelis exsanguis					<u>View</u>
Plains Striped Whiptail	Aspidoscelis inornata llanuras					<u>View</u>
Marbled Whiptail	Aspidoscelis marmorata					<u>View</u>
New Mexico Whiptail	Aspidoscelis neomexicana					<u>View</u>
Sonoran Spotted Whiptail	Aspidoscelis sonorae					<u>View</u>
Desert Grassland Whiptail	Aspidoscelis uniparens					No Photo
Plateau Striped Whiptail	Aspidoscelis velox					<u>View</u>
Many-lined Skink	Plestiodon multivirgatus					<u>View</u>
<u>Great Plains Skink</u>	Plestiodon obsoletus					<u>View</u>
Madrean Alligator Lizard	Elgaria kingii					<u>View</u>
Reticulate Gila Monster	Heloderma suspectum suspectum	Е			Y	<u>View</u>
Texas Blind Snake	Rena dissecta					<u>View</u>
Western Blind Snake	Rena humilis					<u>View</u>
<u>Glossy Snake</u>	Arizona elegans					<u>View</u>
<u>Coachwhip</u>	Coluber flagellum					<u>View</u>
Desert Striped Whipsnake	Coluber taeniatus					<u>View</u>
Ringneck Snake	Diadophis punctatus					<u>View</u>
Western Hooknose Snake	Gyalopion canum					<u>View</u>
Mexican Hog-nosed Snake	Heterodon kennerlyi					No Photo
<u>Chihuahuan Nightsnake</u>	Hypsiglena jani					<u>View</u>
Milk Snake	Lampropeltis gentilis					<u>View</u>
<u>Pyro Mountain Kingsnake</u>	Lampropeltis pyromelana					<u>View</u>
<u>Desert Kingsnake</u>	Lampropel tis splendida					<u>View</u>
<u>Smooth Greensnake</u>	Opheodrys vernalis					View

Common Name	ScientificName	NMGF	USFWS	Oritical <u>Habitat</u>	SGON	Photo
Gophersnake	Pituophis catenifer					View
Texas Long-nosed Snake	Rhinocheilus lecontei					<u>View</u>
Mountain Patchnose Snake	Salvadora grahamiae					<u>View</u>
Big Bend Patchnose Snake	Salvadora hexalepis deserticola					<u>View</u>
Ground Snake	Sonora semiannulata					<u>View</u>
Plains Black-headed Snake	Tantilla nigriceps					<u>View</u>
Smith's Black-headed Snake	Tantilla hobartsmithi					<u>View</u>
Black-necked Gartersnake	Thamnophis cyrtopsis					<u>View</u>
Wandering Gartersnake	Thamnophis elegans					<u>View</u>
Mexican Gartersnake	Thamnophis eques	E	Т		Y	<u>View</u>
Marcy's Checkered Gartersnake	Thamnophis marcianus					<u>View</u>
Narrow-headed Gartersnake	Thamnophis rufipunctatus	Т	Т		Y	<u>View</u>
Sonoran Lyresnake	Trimorphodon lambda					<u>View</u>
Texas Lyresnake	Trimorphodon vilkinsonii					No Photo
Western Coral Snake	Micruroides euryxanthus					<u>View</u>
Western Diamond-backed Rattlesnake	Crotalus atrox					<u>View</u>
Arizona Black Rattlesnake	Crotalus cerberus				Y	<u>View</u>
Banded Rock Rattlesnake	Crotalus lepidus klauberi				Y	<u>View</u>
Western Black-tailed Rattlesnake	Crotalus molossus					<u>View</u>
Eastern Black-tailed Rattlesnake	Crotalus ornatus					No Photo
Prairie Rattlesnake	Crotalus viridis					<u>View</u>
<u>Tiger Salamander</u>	Ambystoma mavortium mavortium; nebulosum					<u>View</u>
Plains Spadefoot	Spea bombifrons					<u>View</u>
New Mexico Spadefoot	Spea multiplicata					<u>View</u>
Great Plains Toad	Anaxyrus cognatus					<u>View</u>
Western Green Toad	Anaxyrus debilis					<u>View</u>
Arizona Toad	Anaxyrus microscaphus				Y	<u>View</u>
Red-spotted Toad	Anaxyrus punctatus					<u>View</u>
Woodhouse's Toad	Anaxyrus woodhousii					<u>View</u>
Canyon Treefrog	Hyla arenicolor					<u>View</u>

Common Name	ScientificName	NMGF	USFWS	Oritical Habitat	SGON	Photo
Arizona Treefrog	Hyla wrightorum				Y	View
Boreal Chorus Frog	Pseudacris maculata				Y	<u>View</u>
<u>Bullfrog</u>	Lithobates catesbeianus					<u>View</u>
Chiricahua Leopard Frog	Lithobates chiricahuensis		Т	Y	Y	<u>View</u>
Lowland Leopard Frog	Lithobates yavapaiensis	E			Y	<u>View</u>
Couch's Spadefoot	Scaphiopus couchii					<u>View</u>
Longfin Dace	Agosia chrysogaster					No Photo
Grass Carp	Ctenopharyngodon idella					No Photo
Red Shiner	Cyprinella lutrensis					<u>View</u>
Common Carp	Cyprinus carpio					<u>View</u>
Gila Chub	Gila intermedia	E	E	Y	Y	<u>View</u>
Headwater Chub	Gila nigra				Y	No Photo
<u>Chihuahua Chub</u>	Gilanigrescens	E	Т		Y	No Photo
Roundtail Chub (lower Colorado River populations)	Gila robusta	E			Y	<u>View</u>
<u>Spikedace</u>	Meda fulgida	E	E	Y	Y	No Photo
Fathead Minnow	Pimephales promelas					<u>View</u>
Loach Minnow	Rhinichthys cobitis	Е	E	Y	Y	No Photo
Speckled Dace (Gila pop.)	Rhinichthys osculus					No Photo
Speckled Dace (Non-Gila pop.)	Rhinichthys osculus					No Photo
<u>Desert Sucker</u>	Catostomus darkii				Y	No Photo
Sonora Sucker	Catostomus insignis				Y	<u>View</u>
Rio Grande Sucker	Catostomus plebeius				Y	<u>View</u>
Black Bullhead	Ameiurus melas					<u>View</u>
Yellow Bullhead	Ameiurus natalis					<u>View</u>
Channel Catfish	Ictalurus punctatus					<u>View</u>
Flathead Catfish	Pylodictis olivaris					<u>View</u>
<u>Gila Trout</u>	Oncorhynchus gilae	Т	Т		Y	<u>View</u>
Rainbow Trout	Oncorhynchus mykiss					<u>View</u>
Kokanee Salmon	Oncorhynchus nerka					<u>View</u>
Brown Trout	Salmo trutta					<u>View</u>

<u>Common Name</u>	Scientific Name	<u>NMGF</u>	<u>USFWS</u>	Critical <u>Habitat</u>	<u>SGON</u>	Photo
Western mosquitofish	Gambusia affinis	_	_			No Photo
<u>Gila Topminnow</u>	Poeciliopsis occidentalis occidentalis	Т	E		Y	<u>View</u>
<u>Green Sunfish</u>	Lepomis cyanellus					<u>View</u>
<u>Bluegill</u>	Lepomis macrochirus					<u>View</u>
Longear Sunfish	Lepomis megalotis					View
Smallmouth Bass	Micropterus dolomieui					<u>View</u>
Largemouth Bass	Micropterus salmoides					View
White Crappie	Pomoxis annularis					<u>View</u>
Decollate Snail	Rumina decollata					<u>View</u>
Forest Disc Snail	Discus whitneyi					No Photo
Mexican Coil Snail	Helicodiscus eigenmani					No Photo
Smooth Coil Snail	Helicodiscus singleyanus					No Photo
Bearded Mountainsnail	Oreohelix barbata					No Photo
Pinos Altos Mountainsnail	Oreohelix confragosa					No Photo
Black Range Mountainsnail	Oreohelix metcalfei concentrica					No Photo
Black Range Mountainsnail	Oreohelix metcalfei radiata					No Photo
Socorro Mountainsnail	Oreohelix neomexicana					No Photo
Subalpine Mountainsnail	Oreohelix subrudis					No Photo
Morgan Creek Mountainsnail	Oreohelix swopei					No Photo
Metcalf Holospira Snail	Holospira metcalfi				Y	No Photo
Blunt Ambersnail	Oxyloma retusum					No Photo
Whitewashed Rabdotus Snail	Rabdotus durangoanus					No Photo
Sluice Snaggletooth Snail	Gastrocopta ashmuni					No Photo
Crested Snaggletooth Snail	Gastrocopta cristata					No Photo
Slim Snaggletooth Snail	Gastrocopta pellucida					No Photo
Montane Snaggletooth Snail	Gastrocopta pilsbryana					No Photo
Sonoran Snaggletooth Snail	Gastrocopta prototypus					No Photo
Cross Snaggletooth Snail	Gastrocopta quadridens					No Photo
White-lipped Dagger Snail	Pupoides albilabris					No Photo
Rocky Mtn. Column Snail	Pupilla blandi					No Photo

Common Name	<u>Scientific Name</u>	NMGF	USFWS	Oritical Habitat	SGON	Photo
Vertigo Snail	Vertigo arizonensis					No Photo
<u>Vertigo Snail</u>	Vertigo concinnula					No Photo
<u>Glossy Pillar Snail</u>	Cionella lubrica					No Photo
<u>Silky Vallonia Snail</u>	Vallonia cyclophorella					No Photo
Multirib Vallonia Snail	Vallonia gracilicosta					No Photo
Thin-lipped Vallonia Snail	Vallonia perspectiva					No Photo
Lovely Vallonia Snail	Vallonia pulchella					No Photo
False Marsh Slug	Deroceras heterura				Y	No Photo
Yellow Gardenslug Snail	Limax flavus					No Photo
Western Glass Snail	Vitrina pellucida					No Photo
Carved Glyph Snail	Glyphyalina indentata					No Photo
Minute Gem Snail	Hawaiia minuscula					No Photo
Median Striate Snail	Striatura meridionalis					No Photo
<u>Quick Gloss Snail</u>	Zonitoides arboreus					No Photo
Brown Hive Snail	Euconulus fulvus					No Photo
Brown Gardensnail	Helix aspersa					<u>View</u>
Silver Creek Woodlandsnail	Ashmunella binneyi				Y	No Photo
Black Range Woodlandsnail	Ashmunella cockerelli argenticola					No Photo
Black Range Woodlandsnail	Ashmunella cockerelli cockerelli					No Photo
Black Range Woodlandsnail	Ashmunella cockerelli perobtusa					No Photo
Iron Creek Woodlandsnail	Ashmunella mendax					No Photo
Mogollon Woodlandsnail	Ashmunella mogollonensis					No Photo
<u>Spruce Snail</u>	Microphysula ingersolli					No Photo
Southwestern Fringed-snail	Thysanophora hornii					No Photo
Pewter Physa Snail	Physa acuta					No Photo
<u>Gila Springsnail</u>	Pyrgulopsis gilae	Т			Y	No Photo
New Mexico Hot Springsnail	Pyrgulopsis thermalis	Т			Y	No Photo
Beavertail Fairy Shrimp	Thamnocephalus platyurus				Y	<u>View</u>
Tiger Beetle	Cicindela debilis					No Photo
<u>Tiger Beetle</u>	Cicindela hemorrhagica					No Photo
Tiger Beetle	Cicindela hornii					No Photo

<u>Common Name</u>	Scientific Name	<u>NMGF</u>	<u>USFWS</u>	Oritical <u>Habitat</u>	<u>SGON</u>	<u>Photo</u>
Tiger Beetle	Cicindela lemniscata					No Photo
Tiger Beetle	Cicindela marutha					No Photo
<u>Tiger Beetle</u>	Cicindela nigrocoerula					No Photo
<u>Tiger Beetle</u>	Cicindela obsoleta obsoleta; santaclarae					No Photo
<u>Tiger Beetle</u>	Cicindela ocelleta					No Photo
<u>Tiger Beetle</u>	Cicindela oregona					No Photo
Tiger Beetle	Cicindela pulchra					No Photo
Tiger Beetle	Cicindela punctulata					No Photo
<u>Tiger Beetle</u>	Cicindela sedecimpunctata					No Photo
Tiger Beetle	Cicindela sperata					No Photo
Tiger Beetle	Cicindela tenuisignata					No Photo
Tiger Beetle	Tetracha carolina					No Photo
<u>Beetle</u>	Calitys scabra					No Photo
Andrenid Bee	Andrena mimbresensis					No Photo
Andrenid Bee	Andrena neffi					No Photo
Andrenid Bee	Arena vogleri					No Photo
American Bumble Bee	Bombus pensylvanicus					No Photo
Moth	Syssphinx hubbardi					No Photo
<u>Moth</u>	Automeris cecrops					No Photo
Moth	Coloradia doris					No Photo
<u>Moth</u>	Coloradia luski					<u>View</u>
Pandora Moth	Coloradia pandora					<u>View</u>
<u>Moth</u>	Hemileuca tricolor					No Photo
Polyphemus Moth	Antheraea polyphemus					<u>View</u>
<u>Columbia Silkmoth</u>	Hyalophora columbia					<u>View</u>
Moth	Manduca florestan					No Photo
Five Spotted Hawk Moth	Manduca quinquemaculata					<u>View</u>
Moth	Pachysphinx occidentalis					<u>View</u>
Small-eyed Sphinx Moth	Paonias myops					No Photo
Moth	Sagenosoma elsa					No Photo

<u>Common Name</u>	<u>Scientific Name</u>	<u>NMGF</u>	<u>USFWS</u>	Oritical <u>Habitat</u>	<u>SGCN</u>	<u>Photo</u>
<u>One-eyed Sphinx Moth</u>	Smerinthus cerisyi					<u>View</u>
Moth	Sphinx asella					No Photo
<u>Great Ash Moth</u>	Sphinx chersis					<u>View</u>
Moth	Sphinx dollii					<u>View</u>
Moth	Sphinx istar					No Photo
Moth	Sphinx separata					No Photo
Alope Sphinx Moth	Erinnyis alope					No Photo
Achemon Sphinx Moth	Eumorpha achemon					No Photo
Snowberry Clearwing Moth	Hemaris diffinis					No Photo
White-lined Sphinx Moth	Hyles lineata					<u>View</u>
<u>Juanita Sphinx Moth</u>	Proserpinus juanita					No Photo
Dull Firetip Skipper	Pyrrhopyge araxes					No Photo
Carolina Sphinx Moth	Mandura sexta					No Photo
Golden-Banded Skipper	Autochton cellus					No Photo
Common Streaky Skipper	Celotes nessus					No Photo
<u>Caicus Skipper</u>	Cogia caicus					No Photo
Arizona Silver-Spotted Skipper	Epargyreus darus huachuca					No Photo
Afranius Duskywing Skipper	Erynnis afranius					No Photo
Sleepy Duskywing Skipper	Erynnis brizo					<u>View</u>
Funereal Duskywing Skipper	Erynnis funeralis					<u>View</u>
Dreamy Duskywing Skipper	Erynnis icelus					<u>View</u>
Meridian Duskywing Skipper	Erynnis meridianus					No Photo
Pacuvius Duskywing Skipper	Erynnis pacuvius					No Photo
Persius Duskywing Skipper	Erynnis persius					No Photo
Rocky Mtn Duskywing Skipper	Erynnis telemachus					<u>View</u>
Mournful Duskywing Skipper	Erynnis tristis					No Photo
Saltbush Sootywing Skipper	Hesperopsis alpheus					No Photo
Common Sootywing Skipper	Pholisora catullus					<u>View</u>
White Checkered Skipper	Pyrgus albescens					<u>View</u>
Common Checkered Skipper	Pyrgus communis					<u>View</u>
Golden-headed Scallopwing Skipper	Staphylus ceos					No Photo

<u>Common Name</u>	<u>Scientific Name</u>	<u>NMGF</u>	<u>USFWS</u>	Oritical <u>Habitat</u>	<u>SGON</u>	<u>Photo</u>
Arizona Powdered Skipper	Systasea zampa					No Photo
Mexican Cloudwing Skipper	Thorybes mexicanus					No Photo
Northern Cloudywing Skipper	Thorybes pylades					<u>View</u>
Short-Tailed Skipper	Zestusa dorus					No Photo
Russet Skipperling Skipper	Piruna pirus					<u>View</u>
Four-potted Skipperling Skipper	Piruna polingii					No Photo
Bronze Roadside Skipper	Amblyscirtes aenus					No Photo
Cassus Roadside Skipper	Amblyscirtes cassus					No Photo
Dotted Roadside Skipper	Amblyscirtes eos					No Photo
Large Roadside Skipper	Amblyscirtes exoteria					No Photo
Slaty Roadside Skipper	Amblyscirtes nereus					No Photo
<u>Oslar's Roadside Skipper</u>	Amblyscirtes oslari					No Photo
Orange-headed Roadside Skipper	Amblyscirtes phylace					No Photo
Simius Roadside Skipper	Amblyscirtes simius					No Photo
Texas Roadside Skipper	Amblyscirtes texanae					No Photo
Tropical Least Skipper	Ancyloxypha arene					No Photo
Sachem Skipper	Atalopedes campestris					<u>View</u>
<u>Deva Skipper</u>	Atrytonopsis deva					No Photo
Moon-marked Skipper	Atrytonopsis lunus					No Photo
White-barred Skipper	Atrytonopsis pittacus					No Photo
Python Skipper	Atrytonopsis python					No Photo
<u>Viereck's Skipper</u>	Atrytonopsis vierecki					No Photo
Orange Skipperling Skipper	Copaeodes aurantiacus					<u>View</u>
<u>Kiowa Dun Skipper</u>	Euphyes vestris					<u>View</u>
<u>Susan's Skipper</u>	Hesperia comma susanae					No Photo
Pahaska Skipper	Hesperia pahaska pahaska					No Photo
Lasus Skipper	Hesperia uncas lasus					No Photo
<u>Uncas Skipper</u>	Hesperia uncas uncas					No Photo
<u>Green Skipper</u>	Hesperia viridis					<u>View</u>
Apache Skipper	Hesperia woodgatei					No Photo
Fiery Skipper	Hylephila phlyeus					<u>View</u>

<u>Common Name</u>	<u>Scientific Name</u>	<u>NMGF</u>	<u>USFWS</u>	Oritical <u>Habitat</u>	<u>SGON</u>	<u>Photo</u>
Edwards' Skipperling Skipper	Oarisma edwardsii					No Photo
Garita Skipperling Skipper	Oarisma garita					<u>View</u>
Snow's Skipper	Paratrytone snowi					No Photo
Taxiles Skipper	Poanes taxiles					<u>View</u>
Morrison's Skipper	Stinga morrisoni					No Photo
Arizona Giant Skipper	Agathymus aryxna					No Photo
<u>Orange Giant Skipper</u>	Agathymus neumoegeni neumoegeni					No Photo
Navajo Yucca Borer Skipper	Megathymus coloradensis navajo					No Photo
<u>Rhesus Skipper</u>	Yvretta rhesus					No Photo
Pipevine Swallowtail Butterfly	Battus philenor					<u>View</u>
<u>Carus Skipper</u>	Yvretta carus					No Photo
Baird's Swallowtail Butterfly	Papilio bairdii					No Photo
Black Swallowtail Butterfly	Papilio polyxenes asterius					<u>View</u>
Giant Swallowtail Butterfly	Heradides cresphontes					View
Pima Orangetip Butterfly	Anthocharis pima					No Photo
Ingham's Orangetip Butterfly	Anthocharis sara					<u>View</u>
Arizona Tiger Swallowtail Butterfly	Pterourus rutulus arizonensis					No Photo
Two-Tailed Swallowtail Butterfly	Pterourus multicaudatus					<u>View</u>
Southern Marble Butterfly	Euchloe hyantis					No Photo
Pine White Butterfly	Neophasia menapia					<u>View</u>
Cabbage White Butterfly	Pieris rapae					<u>View</u>
Checkered White Butterfly	Pontia protodice					<u>View</u>
Spring White Butterfly	Pontia sisymbrii elivata					No Photo
Apache Sulphur Butterfly	Colias alexandra apache					No Photo
Orange Sulphur Butterfly	Colias eurytheme					<u>View</u>
Western Common Sulphur Butterfly	Colias philodice					View
Mexican Yellow Butterfly	Eurema mexicanum					No Photo
Sleepy Orange Butterfly	Eurema nicippe					<u>View</u>
Tailed Orange Butterfly	Eurema proterpia					No Photo
Dainty Sulphur Butterfly	Nathalisiole					<u>View</u>

<u>Common Name</u>	<u>Scientific Name</u>	<u>NMGF</u>	<u>USFWS</u>	Oritical <u>Habitat</u>	<u>SGON</u>	<u>Photo</u>
Cloudless Sulphur Butterfly	Phoebis sennae					<u>View</u>
Southern Dogface Butterfly	Zerene cesonia					<u>View</u>
Colorado Hairstreak Butterfly	Hypaurotis crysalus					<u>View</u>
Great Purple Hairstreak Butterfly	Atlides halesus					<u>View</u>
<u>Apama Hairstreak Butterfly</u>	Callophrys affinis apama					No Photo
Arizona Hairstreak Butterfly	Erora quaderna					No Photo
Annette's Elfin Butterfly	Incisalia augustinus annetteae					No Photo
Western Pine Elfin Butterfly	Incisalia eryphon					No Photo
Juniper Hairstreak Butterfly	Mitoura siva					<u>View</u>
Thicket Hairstreak Butterfly	Mitoura spinetorum					No Photo
<u>Oslar's Hairstreak Butterfly</u>	Phaeostrymon alcestis oslari					No Photo
Frank's Common Hairstreak Butterfly	Strymon melinus					<u>View</u>
Xami Hairstreak Butterfly	Xamia xami					No Photo
Arizona Blue Butterfly	Celastrina ladon cinerea					No Photo
Spring Azure Butterfly	Celastrina ladon gozora					<u>View</u>
Square-spotted Blue Butterfly	Euphilotes battoides centralis					<u>View</u>
<u>Rita Blue Butterfly</u>	Euphilotes rita rita					<u>View</u>
Western Tailed Blue Butterfly	Everes amyntula					<u>View</u>
Eastern Tailed Blue Butterfly	Everes comyntas					<u>View</u>
Arizona Silvery Blue Butterfly	Glaucopsyche lygdamus arizonensis					No Photo
<u>Ceraunus Blue Butterfly</u>	Hemiargus ceraunus					No Photo
Reakirt's Blue Butterfly	Hemiargus isola					<u>View</u>
Marine Blue Butterfly	Leptotes marina					<u>View</u>
Melissa Blue Butterfly	Lycaeides melissa					<u>View</u>
Texas Blue Butterfly	Plebejus acmon					<u>View</u>
Buchholz's Blue Butterfly	Plebejus icarioides buchholzi					No Photo
Lycea Blue Butterfly	Plebejus icarioides lycea					<u>View</u>
Mexican Metalmark Butterfly	Apodemia mormo mejicana					No Photo
Nais Metalmark Butterfly	Apodemia nais					No Photo
Leda Hairstreak Butterfly	Ministrymon leda					No Photo

<u>Common Name</u>	<u>Scientific Name</u>	<u>NMGF</u>	<u>USFWS</u>	Oritical <u>Habitat</u>	<u>SGON</u>	<u>Photo</u>
Palmer's Metalmark Butterfly	Apodemia palmerii					No Photo
<u>Ilavia Hairstreak Butterfly</u>	Fixsenia ilavia					No Photo
Western Pygmy Blue Butterfly	Brephidum exile					<u>View</u>
Fatal Metalmark Butterfly	Calephelis nemesis					<u>View</u>
Southern Snout Butterfly	Libytheana bachmanii					No Photo
Milbert's Tortoise Shell Butterfly	Aglais milberti					<u>View</u>
Buckeye Butterfly	Junonia coenia					<u>View</u>
Dark Buckeye Butterfly	Junonia nigrosuffusa					<u>View</u>
Mourning Cloak Butterfly	Nymphalisantiopa					<u>View</u>
California Tortoise Shell Butterfly	Nymphalis californica					<u>View</u>
Hoary Comma Butterfly	Polygonia gracilis					<u>View</u>
Question Mark Butterfly	Polygonia interrogationis					<u>View</u>
Satyr Anglewing Butterfly	Polygonia satyrus					No Photo
West Coast Lady Butterfly	Vanessa annabella					<u>View</u>
Red Admiral Butterfly	Vanessa atalanta					<u>View</u>
Painted Lady Butterfly	Vanessa cardui					<u>View</u>
American Lady Butterfly	Vanessa virginiensis					<u>View</u>
Variegated Fritillary Butterfly	Euptoieta daudia					<u>View</u>
Nausicaa Fritillary Butterfly	Speyeria hesperis nausicaa					No Photo
Mtn Silverspot Butterfly	Speyeria nokomis nitocris					No Photo
Crocale Patch Butterfly	Chlosyne lacinia					<u>View</u>
Dymas Checkerspot Butterfly	Dymasia dymas					No Photo
Mylitta Crescent Butterfly	Phyciodes mylitta					<u>View</u>
Painted Crescent Butterfly	Phyciodes pictus					<u>View</u>
Camillus Crescent Butterfly	Phyciodes pulchella					<u>View</u>
Pearl Crescent Butterfly	Phyciodes tharos Type A					<u>View</u>
Vesta Crescent Butterfly	Phyciodes vesta					<u>View</u>
<u>Montane Penstemon Checkerspot</u> <u>Butterfly</u>	Poladryas minuta arachne					No Photo
Perse Checkerspot Butterfly	Texola elada perse					No Photo
Fulvia Checkerspot Butterfly	Thessalia fulvia					<u>View</u>

<u>Common Name</u>	<u>Scientific Name</u>	<u>NMGF</u>	<u>USFWS</u>	Oritical <u>Habitat</u>	<u>SGON</u>	<u>Photo</u>
Thekla Checkerspot Butterfly	Thessalia theona thekla					No Photo
Arizona Sister Butterfly	Adelpha bredowii					<u>View</u>
Hackberry Butterfly	Asterocampa celtis montis					No Photo
Texan Emperor Butterfly	Asterocampa dyton					No Photo
Chermock's Satyr Butterfly	Cercyonis meadii mexicana					No Photo
Common Wood-Nymph Butterfly	Cercyonis pegala					<u>View</u>
Canyonland Satyr Butterfly	Cyllopsis pertepida dorothea					No Photo
Arizona Blackamoor Butterfly	Gyrocheilus patrobas					No Photo
Arizona Red Satyr Butterfly	Megisto rubricata cheneyorum					No Photo
Striated Queen Butterfly	Danaus gilippus					<u>View</u>
Monarch Butterfly	Danaus plexippus					<u>View</u>
Gulf Fritillary Butterfly	Agraulis vanillae					<u>View</u>
Notodontid Moth	Eyparpax rosea					No Photo
Notodontid Moth	Oligocentria ddelicata					No Photo
<u>Tiger Moth</u>	Alexides aaspersa					No Photo
SW Pearly Checkerspot Butterfly	Charidryas acastus sabina					No Photo
Texan Crescent Butterfly	Anthanassa texana					<u>View</u>
Hermosa Checkerspot Butterfly	Occidryas anicia hermosa					No Photo
Arizona Admiral Butterfly	Limenitis arthemis					<u>View</u>
Obsolete Viceroy Butterfly	Limenitis archippus obsoleta					No Photo
Narrow-banded Admiral Butterfly	Limenitis weidemeyerii angustifasica					No Photo
Arizona Viceroy	Limenitis archippus obsoleta					No Photo
Great Spreadwing	Archilestes grandis					<u>View</u>
Plateau Spreadwing	Lestes alacer					View
American Rubyspot	Hetaerina americana					<u>View</u>
Canyon Rubyspot	Hetaerina vulnerata					View
<u>Violet Danœr</u>	Argia fumipennis					View
Lavender Dancer	Argia hinei					No Photo
Sooty Dancer	Argia lugens					<u>View</u>
Powdered Dancer	Argia moesta					<u>View</u>

<u>Common Name</u>	Scientific Name	<u>NMGF</u>	<u>USFWS</u>	Oritical <u>Habitat</u>	<u>SGON</u>	<u>Photo</u>
<u>Apache Dancer</u>	Argia munda					No Photo
Aztec Dancer	Argia nahuana					<u>View</u>
Amethyst Dancer	Argia pallens					<u>View</u>
Springwater Dancer	Argia plana					<u>View</u>
Blue-ringed Dancer	Argia sedula					<u>View</u>
<u>Tezpi Dancer</u>	Argia tezpi					No Photo
<u>Tonto Dancer</u>	Argia tonto					No Photo
Dusky Dancer	Argia translata					No Photo
<u>Vivid Dancer</u>	Argia vivida					<u>View</u>
Northern Bluet	Enallagma annexum					<u>View</u>
Double-striped Bluet	Enallagma basidens					No Photo
Boreal Bluet	Enallagma boreale					No Photo
<u>Tule Bluet</u>	Enallagma carunculatum					<u>View</u>
Familiar Bluet	Enallagma civile					<u>View</u>
<u>Arroyo Bluet</u>	Enallagma praevarum					No Photo
Painted Damsel	Hesperagrion heterodoxum					<u>View</u>
Desert Forktail	Ischnura barberi					No Photo
Pacific Forktail	Ischnura cervula					<u>View</u>
Plains Forktail	Ischnura damula					<u>View</u>
<u>Mexican Forktail</u>	Ischnura demorsa					<u>View</u>
Black-fronted Forktail	Ischnura denticollis					No Photo
Desert Firetail	Telebasis salva					<u>View</u>
Persephone's Darner	Aeshna persephone					No Photo
Common Green Darner	Anax junius					<u>View</u>
<u>Giant Darner</u>	Anax walsinghami					No Photo
<u>Riffle Darner</u>	Oplonaeschna armata					No Photo
Arroyo Darner	Rhionaeschna dugesi					No Photo
Blue-eyed Darner	Rhionaeschna multicolor					<u>View</u>
White-belted Ringtail	Erpetogomphus compositus					<u>View</u>
Dashed Ringtail	Erpetogomphus heterodon					<u>View</u>
Serpent Ringtail	Erpetogomphuslampropeltis					<u>View</u>

Common Name	Scientific Name	NMGF	USFWS	Oritical Habitat	SGON	Photo
<u>Columbia Clubtail</u>	Gomphurus lynnae					No Photo
Arizona Snaketail	Ophiogomphus aarizonicus					No Photo
Five-striped Leaftail	Phyllogomphoides albrighti					No Photo
<u>Gray Sanddragon</u>	Progomphus borealis					View
Russet-tipped Clubtail	Stylurus plagiatus					No Photo
Apache Spiketail	Cordulegaster diadema					No Photo
Pale-faced Clubskimmer	Brechmorhoga mendax					<u>View</u>
Checkered Setwing	Dythemis fugax					<u>View</u>
Western Pondhawk	Erythemis collocata					No Photo
<u>Great Pondhawk</u>	Erythemis vesiculosa					No Photo
<u>Plateau Dragonlet</u>	Erythrodiplax basifusca					<u>View</u>
<u>Widow skimmer</u>	Libellula luctuosa					<u>View</u>
Hoary Skimmer	Libellula nodisticta					No Photo
<u>Flame Skimmer</u>	Libellula saturata					<u>View</u>
Roseate Skimmer	Orthemis ferruginea					<u>View</u>
Blue Dasher	Pachydiplax longipennis					<u>View</u>
Red Rock Skimmer	Paltothemislineatipes					No Photo
Wandering Glider	Pantala flavescens					<u>View</u>
Spot-winged Glider	Pantala hymenaea					<u>View</u>
Mexican Amberwing	Perithemis intensa					<u>View</u>
Eastern Amberwing	Perithemis tenera					<u>View</u>
Common Whitetail	Plathemislydia					<u>View</u>
Desert Whitetail	Plathemis subornata					<u>View</u>
<u>Filigree Skimmer</u>	Pseudoleon superbus					No Photo
Variegated meadowhawk	Sympetrum corruptum					<u>View</u>
Cardinal Meadowhawk	Sympetrum illotum					No Photo
Black Saddlebags	Tramea lacerata					<u>View</u>
Red Saddlebags	Tramea onusta					<u>View</u>
Lubber Grasshopper	Brachystola magna					<u>View</u>
Chihuahua Toad Hopper Grasshopper	Phrynotettix tsivavensis					No Photo
Horse Lubber Grasshopper	Taeniopoda eques					<u>View</u>

<u>Common Name</u>	<u>Scientific Name</u>	<u>NMGF</u>	<u>USFWS</u>	Oritical <u>Habitat</u>	<u>SGON</u>	<u>Photo</u>
Green Fool Grasshopper	Acrolophitus hirtipes					No Photo
White Whiskers Grasshopper	Ageneotettix deorum					No Photo
Striped Slant-Faced Grasshopper	Amphitornus coloradus					No Photo
Elliott Grasshopper	Aulocara elliotti					No Photo
White Cross Grasshopper	Aulocara femoratum					No Photo
Cream Grasshopper	Cibolacris parviceps					No Photo
Spotted Wing Grasshopper	Cordillacris occipitalis					No Photo
Velvet-Striped Grasshopper	Eritettix simplex					No Photo
Rufous Grasshopper	Heliaula rufa					No Photo
Pecos Clicker Grasshopper	Ligurotettix planum					No Photo
Obscure Grasshopper	Opeia obscura					No Photo
Wyoming Toothpick Grasshopper	Paropomala wyomingensis					No Photo
Brown Spotted Range Grasshopper	Psoloessa delicatula					No Photo
Grasshopper	Psoloessa texana					No Photo
Slant-Faced Grasshopper	Syrbula montezuma					No Photo
Speckled Rangeland Grasshopper	Arphia conspera					No Photo
Red-Winged Grasshopper	Arphia pseudonietana					No Photo
Ridged Grasshopper	Conozoa carinata					No Photo
Grasshopper	Derotmema laticinctum					No Photo
Carolina Grasshopper	Dissosteira carolina					No Photo
Three-Banded Range Grasshopper	Hadrotettix trifasciatus					No Photo
Arroyo Grasshopper	Heliastus benjamini					No Photo
<u>Grasshopper</u>	Hippopedon capito					No Photo
Blue-Winged Grasshopper	Leprus intermedius					No Photo
Mottled Sand Grasshopper	Spharagemon collare					No Photo
Finned Grasshopper	Trachyrhachys aspera					No Photo
Crowned Grasshopper	Trachyrhachys coronata					No Photo
Blue-Winged Grasshopper	Trimerotropis cyaneipennis					No Photo
Black-Winged Grasshopper	Trimerotropis melanoptera					No Photo
Grasshopper	Trimerotropis modesta					No Photo
Pallid-Winged Grasshopper	Trimerotropis pallidipennis					<u>View</u>


Common Namo	Scientific Name	NMGF	USFWS	Oritical Habitat	SC (N)	Photo
Common Name Barren Land Grasshopper	<u>Sue func Name</u> Trimerotropis pristrinaria		<u>U3FVV3</u>	naorat	<u>SGON</u>	No Photo
Great Crested Grasshopper	Tropidolophus formosus					No Photo
Red Shanks Grasshopper	Xanthippus corallipes					No Photo
Green Bird Grasshopper	Schistocerca alutacea shoshone					No Photo
Fuzzy Olive-Green Grasshopper	Campylacantha olivacea					No Photo
Painted Grasshopper	Dactylotum bicolor					No Photo
Green Streak Grasshopper	Hesperotettix viridis					No Photo
Arid Land's Spur-Throat Grasshopper	Melanoplus aridis					No Photo
Two-Striped Grasshopper	Melanoplus bivittatus					No Photo
Differential Grasshopper	Melanoplus differentialis					No Photo
Red-Legged Grasshopper	Melanoplus femurrubrum					No Photo
Yellow Spur-Throat Grasshopper	Melanoplus flavidus					No Photo
<u>Grasshopper</u>	Melanoplus franciscanus					No Photo
Gladston's Spur-Throat Grasshopper	Melanoplus gladstoni					No Photo
<u>Grasshopper</u>	Melanoplus lakinus					No Photo
Flabellate Grasshopper	Melanoplus occidentalis					No Photo
Packard's Grasshopper	Melanoplus packardi					No Photo
Lesser Migratory Grasshopper	Melanoplus sanguinipes					No Photo
Large-Headed Grasshopper	Phoetaliotes nebrascensis					No Photo
Huachuca Grasshopper	Conalcea huachucana					No Photo
Platte Range Grasshopper	Mestobregna plattei					No Photo
<u>Stonefly</u>	Taenionema jacobii					No Photo
<u>A Caddisfly</u>	Hydroptila arctia					No Photo
<u>A Caddisfly</u>	Hydroptila denza					No Photo
<u>A Caddisfly</u>	Ochrotrichia stylata					No Photo
<u>A Caddisfly</u>	Zumatrichia notosa					No Photo
Mayfly	Ameletus doddsianus					No Photo
Mayfly	Acentrella insignificans					No Photo
Mayfly	Baetis celestis					No Photo
Mayfly	Baetis magnus					No Photo
<u>Mayfly</u>	Baetis notos					No Photo

<u>Common Name</u>	<u>Scientific Name</u>	<u>NIMGF</u>	<u>USFWS</u>	Oritical <u>Habitat</u>	<u>SGON</u>	<u>Photo</u>
Mayfly	Baetis tricaudatus					No Photo
Mayfly	Baetodes deficiens					No Photo
Mayfly	Baetodes edmundsi					No Photo
Mayfly	Callibaetis pictus					No Photo
Mayfly	Camelobaetidius musseri					No Photo
Mayfly	Camelobaetidius warreni					No Photo
Mayfly	Cloeodes macrolamellus					No Photo
Mayfly	Fallceon quilleri					No Photo
Mayfly	Epeorus margarita					No Photo
Mayfly	Heptagenia solitaria					No Photo
Mayfly	Leucrocuta petersi					No Photo
Mayfly	Nixe criddlei					No Photo
Mayfly	Nixe simplicioides					No Photo
Mayfly	Rhithrogena plana					No Photo
Mayfly	Rhithrogena robusta					No Photo
Mayfly	Rhithrogena undulata					No Photo
Mayfly	Isonychia intermedia					No Photo
Mayfly	Choroterpes inornata					No Photo
Mayfly	Neochoroterpes kossi					No Photo
Mayfly	Paraleptophlebia debilis					No Photo
Mayfly	Thraulodes brunneus					No Photo
Mayfly	Thraulodes gonzalesi					No Photo
Mayfly	Thraulodes speciosus					No Photo
Mayfly	Traverella albertana					No Photo
Mayfly	Lachlania dencyannae					No Photo
Mayfly	Siphlonurus occidentalis					No Photo
Mayfly	Caenis bajaensis					No Photo
Mayfly	Ephemerella altana					No Photo
Mayfly	Ephemerella inermis					No Photo
Mayfly	Serratella micheneri					No Photo
Mayfly	Leptohyphes apache					No Photo

a b				Critical		.
<u>Common Name</u> <u>Mayfly</u>	Scientific Name Tricorythodes condylus	<u>NMGF</u>	<u>USFWS</u>	<u>Habitat</u>	<u>SGON</u>	<u>Photo</u> No Photo
<u>Mayfly</u>	Tricorythodes dimorphus					No Photo
<u>Mayfly</u>	Tricorythodes explicatus					No Photo
Tarantula	Aphonopelma marxi					View
<u>Spider</u>	Oecobius putus					No Photo
<u>Spider</u>	Physocyclus enaulus					No Photo
<u>Spider</u>	Psilochorus imitatus					No Photo
<u>Comb-Footed Spider</u>	Theridion neomexicanum					No Photo
<u>Spider</u>	Eperigone eschatilogica					No Photo
	Eridantes sp.					No Photo
<u>Spider</u>	·					
<u>Spider</u>	Islandiana mimbres					No Photo
<u>Spider</u>	Meioneta sp. 4					No Photo
<u>Spider</u>	Spirembolus pallidus					No Photo
<u>Spider</u>	Tennesseellum formicun					No Photo
<u>Spider</u>	Cochlembolus sp.					No Photo
<u>Spider</u>	Erigone sp. 1					No Photo
<u>Spider</u>	Allocosa mokiensis					No Photo
<u>Spider</u>	Allocosa morelosiana					No Photo
<u>Spider</u>	Alopecosa kochi					No Photo
Burrowing Wolf Spider	Geolycosa raphealana					No Photo
<u>Spider</u>	Hesperocosa unica					No Photo
<u>Spider</u>	Hogna coloradensis					No Photo
Thin-legged Wolf Spider	Pardosa sternalis					No Photo
<u>Spider</u>	Varacosa gosiuta					No Photo
<u>Vinegaroon</u>	Mastigoproctus giganteus					<u>View</u>
Pseudoscorpion	Hysterochelifer proprius					No Photo
Pseudoscorpion	Levichelifer fulvopalpus					No Photo
Pseudoscorpion	Lustrochernes grossus					No Photo
<u>Pirate Spider</u>	Mimetus hesperus					No Photo
<u>Scud</u>	Hyalella azteca					No Photo
Northern Crayfish	Orconectes virilis					<u>View</u>

APPENDIX C

Emma-Oak Grove Rare Plant Survey





<u>Emma-Oak Grove Rare Plant</u> <u>Survey</u>

Prepared for: WestLand Resources Prepared by: GeoSystems Analysis Albuquerque, NM <u>www.gsanalysis.com</u>

Table of Contents

Introduction	2
Methods	4
Results	7
Conclusions	12
References	

List of Figures

Figure 1. Project area map	. 3
Figure 2. Map showing locations with habitat potential for various rare plant species	. 8

List of Tables

Table 1. Rare plant species known to occur in Grant County, NM (NMRPTC)
Table 2. Plant species observed at the site sorted by lifeform. Relative abundance as follows,
A=abundant, C=Common, U=Uncommon, S=Sparce



INTRODUCTION

GeoSystems Analysis, Inc. (GSA) conducted a rare plant survey on and around Freeport McMoRan Tyrone Inc. (Tyrone) property in Grant County, NM. The survey was conducted within the Emma-Oak Grove Site (or "site" in this report) proposed for Tyrone Mine expansion with a total area of approximately 421-acres. Tyrone Mine lies approximately 12 miles southwest of Silver City, New Mexico (NM); a map showing the location of the site is provided as Figure 1. The northernmost extent of Emma-Oak Grove lies just 1,000 feet south of the Continental Divide and is bisected by Oak Grove Creek, an intermittent wash that likely flows during summer monsoonal storm events. Fieldwork was completed during early October 2020 and no rare plant species were encountered.

According to Environmental Protection Agency Eco-Regions delineations, the survey location falls within a band of Madrean Lower Montane Woodlands that serves as a transition zone between the Chihuahuan Desert and Montane Coniferous Forest Eco-Regions. Similarly, Brown (1994), characterizes the site as Madrean Evergreen Woodland, dominated by alligator juniper (*Juniperus deppeana*), piñon pine (*Pinus edulis*) and oak (*Quercus spp.*), with elements of Interior Chapparal as indicated by a scattering of manzanita (*Arctostaphylos pungens*), sotol (*Dasylirion wheeleri*), and Wright's silktassel (*Garrya wrightii*).

Elevations within the site range from approximately 6,000 to 6,300 feet. Per the Natural Resources Conservation Service (NRCS) digital soil survey data (SSURGO), soils within the project site are predominantly rock outcrop associations (84% of the total area), including: Santana-Rock outcrop complex, 15 to 35% slopes (34.2% of the site); Santa Fe-Rock outcrop complex, 20 to 45% slopes (33.9% of the site); Gaddes-Santa Fe outcrop complex, 15 to 45% slopes (12.2% of the site); and Santana-Rock outcrop complex, 1 to 25% slopes (3.2% of the site). These soil types comprise alluvial fans, hillslopes, terraces, mountain slopes and ridges and all are derived of mixed alluvium and/or colluvium derived from igneous, metamorphic, and sedimentary rock. Soils described for the site align with observed field conditions and the mapped terrain, which is a variable mix of steep hillslopes, terraces and ridges with most slopes ranging 15 to 45%, and few slopes less than 15%.

Also per the NRCS, remaining soils are loam types (16% of the site by area), including: Lonti gravelly loam, 15 to 35% slopes (9.7% of the site), Lonti gravelly clay loam, 0 to 8% slopes (2.6% of the site); Manzano loam, 1 to 3 % slopes (3.9% of the site). Manzano loam comprises drainageways, intermittent streams and valley floors, and is found in the bottom tiers of Oak Grove Creek. The loams in this type are derived from mixed alluvium and/or residuum from weathered sandstone and shale. Lonti loam types comprise pediments and hillslopes, and like the outcrop types described above, are derived from alluvium and/or colluvium derived from igneous, metamorphic, and sedimentary rock. These soil types are present on the eastern edge of the Emma site, as slopes begin to level out and grade into the adjacent desert grassland.



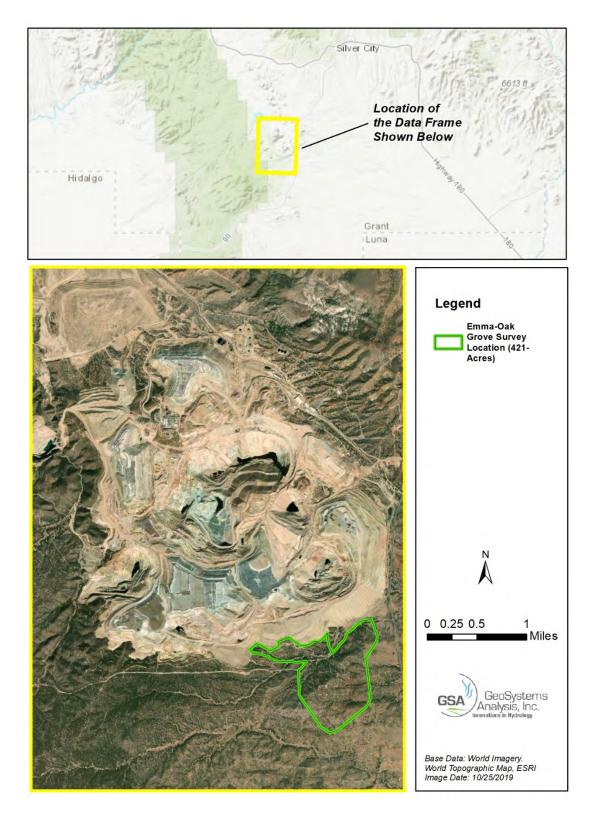


FIGURE 1. PROJECT AREA MAP



METHODS

The Emma-Oak Grove site was surveyed on October 7, 8 and 9, 2020. The survey was completed within a predetermined boundary provided to GeoSystems Analysis. Prior to fieldwork, evenly spaced transect lines were plotted across the site in ArcGIS Desktop to serve as a transect orientation guide during the field survey. The electronic map was exported into a position enabled .pdf file, so the field botanists could plot their location in relation to the evenly spaced transects while onsite. As previously noted, the pre-plotted transects were only meant to serve as an "orientation guide" with recognition that the actual survey intensity would be adjusted during implementation based on the distribution of suitable habitat, surveyor safety, and assurance that the survey needed to be completed within the time allocated. Due to rugged, uneven, and often steep terrain, slippage concerns, and subsequent reductions in survey efficiency, it was not possible to traverse the site along each of the pace transects. Survey transects were traversed in a roughly east-west orientation, with a spacing ranging from 30- to 100-meters depending on habitat potential and navigability. Transect spacing increased slightly more at Oak Grove (to approximately 100-m apart), due to much steeper terrain. A representative photo of most survey transects was taken and Global Positioning System (GPS) tracks were logged to confirm and document sufficient survey coverage.

Species lists developed and managed by the New Mexico Rare Plant Technical Council (https://nmrareplants.unm.edu/) provide a well-organized, expertly vetted, and regularly updated list of "rare" species known to occur within a particular county in NM. The NMRPTC lists taxa that are either narrowly endemic to a specific geographic feature (e.g., mountain range; geologic outcrop) or subset area of a phytogeographic region (e.g., southern Rocky Mountains, northern Chihuahuan desert); NMRPTC listed species can be locally abundant within a narrow range or more widespread but numerically rare. NMRPTC designates a species as "rare" when a particular epithet meets the following criteria (per NMRPTC; https://nmrareplants.unm.edu/about):

- Species lists developed and managed by the New Mexico Rare Plant Technical Council (https://nmrareplants.unm.edu/) provide a well-organized, expertly vetted, and regularly updated list of "rare" species known to occur within a particular county in NM. More specifically, NMRPTC designates a species as "rare" when a particular epithet meets the following criteria: Critically Imperiled Species are those ranked G1 globally and/or S1 statewide by Natural Heritage New Mexico and NatureServe.
- Imperiled Species are those ranked G2 globally and/or S2 statewide by Natural Heritage New Mexico and NatureServe.
- Vulnerable Species are those ranked G3 globally, and/or S3 statewide by Natural Heritage New Mexico and NatureServe.
- Threatened or Endangered Species are those that are federally listed and protected under the U.S. Endangered Species Act (ESA) by the U.S. Fish and Wildlife Service.
- State Endangered Plants are those listed as Endangered by the State of New Mexico and are protected under state law.
- Navajo Nation Endangered Species are those listed by the Navajo Nation as threatened, endangered or candidates for listing and are protected by the Navajo Nation Endangered Species Act.
- Sensitive Species or Species of Concern are not necessarily included on the above lists, but may be included on lists of Sensitive Species by the U.S. Fish & Wildlife Service, the Division, the Navajo Nation, the U.S. Forest Service (USFS), the Bureau of Land Management (BLM), and other tribes and pueblos. Only the BLM and the USFS provide some protective measures for sensitive species and species of concern, including policies and guidelines.
- Endemic Species are those whose entire distribution is restricted to a relatively small geographic region. These species occur nowhere else in the world and are often, but not necessarily, vulnerable to extinction.



• Rare Species typically have small numbers of individuals worldwide, narrow geographic ranges, and/or few localized populations, making them more vulnerable to extinction than common species. These include all plants reviewed and listed by the New Mexico Rare Plant Technical Council.

According to NMRPTC, there are a total of 22 rare plant species known to occur in Grant County. The species have varying sensitivity status as indicated on Table 1. As indicated in the Results section of this report, no rare plant species were detected during the survey. If a rare plant species would have been suspected or confirmed, the observation location would have been marked as a point or area with the GPS, depending on the number of individual plants within the population. Additionally, phenology, vigor, soil type, landform, slope, and aspect would have also been recorded as supplemental site attributes associated with the observed rare plant species. However, as presented in the results section of this report, no rare plant species were encountered during the survey. As transects were traversed, a list of all species encountered was logged, and general abundance noted in a field book. Thus, presence of noxious and/or other invasive, non-native plant species was also ancillary recorded and noted (if observed), along with a comprehensive plant species list for all plant species observed during the survey. If an unknown species was encountered that appeared to be in the same genus as a rare plant, the plant was collected and identified to species to determine the specific epithet.

The primary field data collection elements included:

- Logged GPS tracks of coarse survey grid
- o Digital photographs representative photos of transect grids
- List of species encountered during the survey
- Location of rare plant species, if encountered:
 - Population details, number, extent, vigor, phenology
 - Assessment of potentially suitable habitat for rare species
 - Observer name
 - Notes of threats and/or disturbance
 - Aspect, elevation and landform
 - Soil type and associated plants
 - Representative digital photographs of each found population

TABLE 1. RARE PLANT SPECIES KNOWN TO OCCUR IN GRANT COUNTY, NM (NMRPTC) NOTE: R = RARE ACCORDING TO NMRPTC "RARITY CRITERIA", S1 AND G1 = CRITICALLY IMPERILED, S2 AND G2 = IMPERILED, S3 AND G3 = VULNERABLE, T = INTRASPECIFIC TAXA, ? = QUESTIONABLE TAXONOMY, SNR = STATE RANK NOT YET ASSESSED, SH = POSSIBLY EXTIRPATED (HISTORICAL)

Scientific			State			Navajo		Global
Name	NMRPTC	FWS	of NM	USFS	BLM	Nation	State Rank	Rank
Agastache								
cana	R						S3	G3
Agastache								
mearnsii	D						S2	G3
Asclepias								G3G4T2T
uncialis	D			SEN				3
Brickellia								
chenopodina	R						SNR	GHQ



Scientific			State			Navajo		Global
Name	NMRPTC	FWS	of NM	USFS	BLM	Nation	State Rank	Rank
Carex								
amplifolia							S1	G4
Crataegus								
wootoniana	R			SEN			S2	G2
Cymopterus								
davidsonii	R						S2	G2
Cypripedium								
parviflorum								
var.								
pubescens	D		E	SEN		GP 4	S2?	G5T5
Desmodium								
metcalfei	R			SEN			S1	G3?
Draba								
mogollonica	R						S3	G3
Euphorbia								
rayturneri	R						S1	G1
Grindelia								
arizonica var.								
neomexicana	R						SNR	G4T3?
Grindelia								
decumbens								
var. subincisa							S3?	G4T3?
Peniocereus								
greggii	R		E		SEN		S3	G3G4T3
Penstemon								
linarioides								
ssp. maguirei	R			SEN			SH	G5T1
Peritoma								
multicaulis	R		E				SH	G2G3
Phemeranthu								
s humilis	R		ļ	SEN			S2	G2
Puccinellia								
parishii	R		E	SEN	SEN	GP 4	S1	G2G3
Scrophularia								
macrantha	R			SEN	SEN		S2	G2
Silene thurberi	R						S3?	G4
Silene wrightii	R		1			1	S2	G2
Stellaria								
porsildii	R			SEN			S1	G1



RESULTS

No rare plant species were encountered during the survey; however, potential suitable habitat was present for six species, habitats for these species are listed below and specific areas with potential habitat within the site are shown on Figure 2.

- 1. Mogollon whitlowgrass (*Draba mogollonica*) grows in cool, moist northern slopes of mountains, ravines and canyons on volcanic rocks and soil in montane forests at elevations ranging from 5,000 to 9,000 ft. (NMRPTC 1999).
- 2. Grayish-white giant hyssop (*Agastache cana*) grows in crevices and bases of granite cliffs and in canyons with small-leaved oaks in the upper edge of desert and lower edge of piñon-juniper at 4,600 to 5,900-ft. (NMRPTC 1999).
- 3. Davidson's cliff carrot (*Cymopterus davidsonii*) grows in cool, rocky places in piñon-juniper woodland and lower montane coniferous forest at 6,500 to 8,000 ft. (NMRPTC 1999). Note that elevations at this site rise to approximately 6,300 ft.
- 4. Mimbres figwort (*Scrophularia macrantha*) grows in steep and rocky, usually north-facing, igneous cliffs and talus slopes, and occasionally in canyon bottoms in piñon-juniper woodland and lower montane coniferous forest at 6,500 to 8,200 ft. (NMRPTC 1999). Note that elevations at this site rise to approximately 6,300 ft.
- 5. Wright's campion (*Silene wrightii*) grows in cliffs and rocky outcrops in montane and subalpine conifer forest at 6,800 to 8,000 ft. (NMRPTC 1999). Note that elevations at this site rise to approximately 6,300 ft.
- 6. Pinos altos fame flower (Pheramanthus huhmilis) grows in shallow, gravelly clay soil over rhyolite on rocky benches in sloping terrain. It occurs in Madrean grassland, oak woodland and pinon-juniper woodland, often associated with beargrass (Nolina macrocarpa), and Parry's agave (Agave parryii) (NMRPTC 1999).

There is an east-west running drainage in the southeast portion of Emma, which eventually drains into Oak Grove Creek (Figure 2) that contains potential habitat for these five species but as stated previously in this report, no rare plant species were detected. Just one closely related species (shared genera) was identified - Bill Williams Mountain giant hyssop (*Agastache pallidiflora*) occurred within the project site. A. *pallidiflora* is differentiated from the rare *A*. *cana* by having flowers less than 20 mm long which are less than twice the length of the calyx. No other species within any of these genera were present in the survey area.



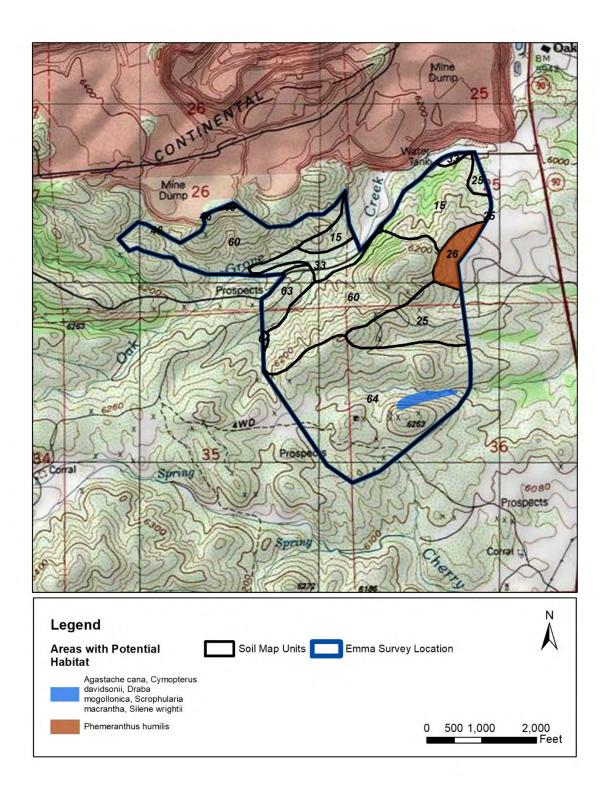


FIGURE 2. MAP SHOWING LOCATIONS WITH HABITAT POTENTIAL FOR VARIOUS RARE PLANT SPECIES



Emma-Oak Grove Rare Plant Survey

Additionally, potentially suitable habitat for Pinos altos fame flower (Pheramanthus huhmilis) was present at the site (as described above), these conditions were found on the small ridge above along the east edge of the site. Maguire's beardtongue (*Penstemon linaroides* subsp. *maguirei*) grows on limestone cliffs in pinon-juniper woodland at elevations between 6,000 and 6,500 ft. It has only been collected once in New Mexico in canyons near the Gila River in 1880 (NMRPTC, 1999). This type of habitat was not present in the project area. Penstemon specimens present at the site had linear leaves, and not oblanceolate leaves, and were determined to be the more common toadflax beardtongue (*Penstemon linaroides* subsp. *linaroides*).

A total of 114 species were encountered at the site (Table 2). The site is dominated by gray oak (*Quercus grisea*), Emory oak (*Quercus emoryi*), alligator juniper (*Juniperus deppeana*) in the overstory; shrub live oak (*Quercus turbinella*), beargrass (*Nolina microcarpa*), broom snakeweed (*Gutierrezia sarothrae*), Wright's silktassel (*Garrya wrightii*), three-leaf sumac (*Rhus trilobata*), manzanita (*Arctostaphylos pungens*) and younger oaks are the dominant species in the shrub layer. Black grama (*Bouteloua eriopoda*), blue grama (*B. gracilis*) sideoats grama (*B. curtipendula*), sand dropseed (*Sporobolus cryptandrus*), purple threeawn (*Aristida purpurea*) and Carruth's sagewort (*Artemisia carruthii*) dominate the herbaceous layers.

No state or federally listed noxious weeds were detected during the survey.

TABLE 2. PLANT SPECIES OBSERVED AT THE SITE SORTED BY LIFEFORM. RELATIVE ABUNDANCE AS FOLLOWS,
A=ABUNDANT, C=COMMON, U=UNCOMMON, S=SPARCE

Scientific Name	Common Name	Relative Abundance		
Trees				
Juglans major	Arizona walnut	S		
Juniperus deppeana	alligator juniper	С		
Pinus edulis	piñon pine	С		
Prunus serotina	chokecherry	S		
Quercus emoryi	Emory oak	С		
Quercus grisea	gray oak	A		
	Shrubs			
Agave parryi	Parry's agave	S		
Ageratina herbacea	fragrant snakeroot	U		
Arctostaphylos pungens	manzanita	U		
Atriplex canescens	fourwing saltbush	U		
Baccharis pteronioides	yerba de pasmo	С		
Brickellia californica	California brickell bush	С		
Coryphantha vivipara	Arizona spiny star	S		
Cylindropuntia spinosior	cane cholla	U		
Dasylerion wheeleri	sotol	U		
Ericameria laricifolia	turpentine bush	S		
Ericameria nauseosa	rubber rabbitbrush	С		
Cercocarpus montanus	Mountain mahogany	С		
Fallugia paradoxa	Apache plume	С		
Eriogonum wrightii	Wright's buckwheat	C		



Scientific Name	Common Name	Relative Abundance
Garrya wrightii	Wright's silktassel	С
Gutierriezia sarothrae	broom snakeweed	A
Isocoma tennuisecta	burroweed	U
Lonicera albiflora	western white honeysuckle	S
Lycium pallidum	pale wolfberry	S
Mimosa biuncifera	catclaw mimosa	A
Nolina microcarpa	beargrass	U
Opuntia chlorotica	pancacke pricklypear	U
Quercus turbinella	shrub live oak	С
Rhus trilobata	three-leaf sumac	С
Yucca bacata	banana yucca	U
Yucca elata	soaptree yucca	U
	Forbs	·
Acmispon (syn.= Lotus) wrightii	Wright's deervetch	U
Ambrosia acanthicarpa	flat-spine burr-ragweed	U
Argemone pleiacantha	southwestrn pricklypoppy	U
Artemisia carruthii	Carruth's sagebrush	A
Artemisia dracunculus	tarragon	U
Artemisia ludoviciana	silver sagewort	U
Astragalus mollossimus	woolly locoweed	U
Bahia absinthifolia	hairyseed bahia	S
Baileya multiradiata	desert marigold	S
Cirsium neomexicanum	New Mexico thistle	U
Comandra umbellata	bastard toadflax	S
Croton texensis	doveweed	S
Cryptantha cinerea	James' cryptantha	S
Cucurbita foetidissima	buffalo gourd	S
Dalea sp.	prairie clover	S
Datura wrightii	sacred datura	S
Dieteria asteroides	fall tansy-aster	С
Dyssodia papposa	fetid marigold	U
Bouchera sp.	rockcress	U
Brickellia eupatorioides	false boneset	U
Brickellia floribunda	Chihuahuan brickellbush	U
Brickellia lemmonii	Lemmon's brickellbush	U
Chaetopappa ericoides	rose heath	U
Erigeron neomexicanus	New Mexico fleabane	S
Eriogonum alatum	winged buckwheat	S
Eriogonum jamesii	James' buckwheat	U



Scientific Name	Common Name	Relative Abundance
Eriogonum polycladon	sorrel buckwheat	S
Euphorbia albomarginata	whitemargin spurge	S
Euphorbia revoluta	threadstem spurge	S
Euphorbia serpillifolia	thyme-leaf sandmat	S
Evolvulus sericeus	silver dwarf morningglory	S
Glandularia bipinnatifida	Dakota mock vervain	U
Grindelia arizonica	Arizona gumweed	U
Heliomerus longifolia	longleaf false goldeneye	U
Heterotheca subaxillaris	camphorweed	U
Hymenopappus filifolius	fineleaf hymenopappus	U
Hymenothrix wrightii	Wright's thimblehead	U
Hymenoxys richardsonii	pingue	U
Lactuca serriola	prickly lettuce	U
Lappula occidentalis	flatspine stickseed	U
Lepidium sp.	pepperweed	S
Machaeranthera tanacetifolia	tanseyleaf tansyaster	U
Marrubium vulgare	horehound	S
Mentzelia multiflora	Adonis blazingstar	S
Mentzelia pumila	dwarf mentzelia	S
Noccaea fendleri	alpine pennycress	U
Packera neomexicana	New Mexico groundsel	U
Pectis angustifolia	lemonscent	S
Pectis filipes	five-bract chinchweed	S
Penellia micrantha	mountain cross	S
Penstemon barbatus	beardlip penstemon	S
Penstemon linarioides	toadflax beardtongue	S
Physaria sp.	bladderpod	S
Plantago patagonica	woolly plantain	S
Salsola tragus	Russian thistle	U
Senecio flaccidus	threadleaf groundsel	S
Solanum elaeagnifolium	silverleaf nightshade	S
Sonchus asper	spiny-leaf sow-thistle	S
Sphaeralcea digitata	juniper globemallow	S
Sphaeralcea fendleri	Fendler's globemallow	S
Sphaeralcea laxa	caliche globemallow	S
Stephanomeria pauciflora	brownplume wirelettuce	S
Verbascum thapsus	common mullein	U
Verbesina encelioides	golden crownbeard	S
Xanthisma gracile	grass-leaf sleepy daisy	U



Scientific Name	Common Name	Relative Abundance
Xanthisma spinulosum	lacy sleepy daisy	S
Zinnia grandiflora	Rocky Mountain zinnia	U
Gr	aminoids (grasses and grass-like pla	nts)
Aristida purpurea	purple threeawn	С
Bothriochloa barbinodis	cane bluestem	U
Bouteloua curtipendula	sideoats grama	С
Bouteloua eriopoda	black grama	А
Bouteloua gracilis	blue grama	С
Bouteloua hirsuta	hairy grama	U
Carex sp.	sedge	S
Festuca arizonica	Arizona fescue	U
Muhlenbergia emersleyi	bullgrass	С
Muhlenbergia longiligula	long-tongue muhly	U
Muhlenbergia torreyi	ring muhly	S
Piptochaetium fimbriatum	piñon ricegrass	S
Schizachyrium scoparium	little bluestem	S
Scleropgoon brevifolius	burro grass	S
Sporobolus cryptandrus	sand dropseed	С
Relative Abundan	ce: A=Abundant; C=Common; U=Un	common; S=Sparse

CONCLUSIONS

A total of 114 plant species were observed during an early October 2020 survey at the Emma-Oak Grove site. No rare plants were detected during the survey; however, potential suitable habitat was observed for six species: *Agastache cana, Cymopterus davidsonii, Draba mogollonica, Scrophularia macrantha*, and *Silene Wrightii*. All potential suitable habitat was surveyed, and we did not detect any rare species. However, precipitation during the spring and summer of 2020 (including monsoons) was substantially below average near the site and throughout the Southwestern U.S. Plant diversity and abundance was also below average.

REFERENCES

- Brown, David E. 1994. Biotic Communities: Southwestern United States and Northwestern Mexico. University of Utah Press. Salt Lake City, Utah
- New Mexico Rare Plant Technical Council (NMRPTC). 1999. New Mexico Rare Plants. Albuquerque, NM: New Mexico Rare Plants Home Page. <u>https://nmrareplants.unm.edu</u> (Latest update: 13 Nov 2020)

