

Zieria involucrata R.Br. ex Benth Recovery Plan



January 2006



Department of **Environment and Conservation (NSW)**

Published by the Department of Environment and Conservation (NSW) 2006

© Department of Environment and Conservation (NSW), 2006. 43 Bridge Street (PO Box 1967) Hurstville NSW 2220 www.nationalparks.nsw.gov.au

This work is copyright, however material presented in this plan may be copied for personal use or published for educational purposes, providing that any extracts are fully acknowledged. Apart from this and any other use as permitted under the *Copyright Act 1968*, no part may be reproduced without prior written permission from DEC.

Requests for information or comments regarding the recovery program for *Zieria involucrata* should be directed to:

The Director-General, Department of Environment and Conservation

c/-

Biodiversity Conservation Section
Metropolitan Branch
Environment Protection and Regulation Division
Department of Environment and Conservation
PO Box 1967
Hypertyille, NISW 2220

Hurstville, NSW 2220 Telephone: (02) 9585 6678

Cover illustration: Zieria involucrata

Photographer: Doug Beckers © Department of Environment and Conservation (NSW)

This recovery plan should be cited as:

Department of Environment and Conservation (NSW) (2006) Zieria involucrata Recovery Plan. Department o Environment and Conservation (NSW), Hurstville, NSW.

Public comments submitted during the public exhibition of this document may contain information that is defined as "personal information" under the NSW *Privacy and Personal Information Protection Act 1998* and which identifies individuals. If you do not want your personal details to become public, please indicate on the form (Appendix 4) accompanying your submission that you want your details to remain "confidential." The submissions will ultimately be stored in the DEC records system.

ISBN 1741377471

Zieria involucrata Recovery Plan

Executive Summary

This document constitutes the formal Commonwealth and New South Wales State Recovery Plan for *Zieria involucrata*, and as such considers the conservation requirements of the species across its known range. It identifies the future actions to be taken to ensure the long-term viability in nature of *Z. involucrata* and the parties who will carry out these actions.

Zieria involucrata is listed as endangered on Schedule 1 of the NSW Threatened Species Conservation Act 1995 and as vulnerable under the Commonwealth Environment Protection and Biodiversity Conservation Act 1999. It is a small shrub in the family Rutaceae that is endemic to a restricted area of approximately 200 km², from Yengo National Park to Katoomba to Canoelands, to the north and west of Sydney. Only 23 populations are known—many of these comprise small numbers of plants and many, especially the single Blue Mountains population, are separated by long distances from other populations. These factors leave populations vulnerable to local extinction. The species appears to have become extinct in at least two localities in the Blue Mountains.

While the majority of extant *Zieria involucrata* populations occur in conservation reserves, a large proportion (10 of the 23) occur on private property or other public land tenures which are not managed primarily for nature conservation. The key threat, which may lead to extinction of populations, is frequent fire. This endangers populations on all types of land tenure, even those within national parks or state conservation areas. Another major threat to the species is clearing or other habitat modification on private property and Crown land. The impacts of these and several additional threats are discussed in the plan.

This recovery plan for *Zieria involucrata* was prepared by the Biodiversity Conservation Section of the Environment Protection and Regulation Division's Metropolitan Branch in accordance with the requirements of the *Threatened Species Conservation Act* 1995 (TSC Act), and the Commonwealth *Environment Protection and Biodiversity Protection* Act 1999. The plan was prepared in consultation with a reference group consisting of stakeholders responsible for the management of public lands that support *Zieria involucrata* and specialists in the biology and ecology of the species.

The overall objective of this recovery plan is to ensure the long-term survival of *Zieria involucrata* in the wild by promoting the *in-situ* conservation of the species across its natural range. Specific recovery objectives include:

- to conserve Zieria involucrata using land-use and conservation planning mechanisms;
- to identify and minimise the operation of threats at sites where Zieria involucrata occurs;
- to develop and implement a survey and monitoring program that will provide information on the extent and viability of *Zieria involucrata*;
- to provide the community with information that assists in conserving Zieria involucrata;
- to raise awareness of the species and involve the community in the recovery program; and
- to conduct research that will assist future management decisions.

It is intended that this recovery plan will be implemented over a five-year period. The cost to implement the plan over that period is estimated to be approximately \$118,000 plus as yet undetermined costs for planning and implementing on-site management.

Lisa Corbyn

Director-General

lisa Corbyn

Bob Debus MP

Minister for the Environment

Acknowledgments

Many people, intentionally or unknowingly, have contributed to the development of this recovery plan. The following persons and their respective agencies/organisations are thanked for their assistance in its preparation:

- Kylie Maryott-Brown who prepared an earlier ANCA-funded recovery plan for *Zieria involucrata* under previous Commonwealth legislation
- Deborah Stevenson, Martin Bremner, Tricia Hogbin, Robert Humphries, Sarah Burke and other staff of the Metropolitan Biodiversity Conservation Section, DEC
- Tony Auld, Maria Matthes, Doug Beckers, Richard Colbourne and Tegan Burton (DEC), Steve Douglas, Roger Lembit and Ross Doig for providing additional location information, knowledge or advice
- Gillian Towler and Louisa Murray of the Royal Botanic Gardens, Sydney, DEC. The RBG Sydney also gave permission for the reproduction of illustrations and photos from their website, the *Flora of NSW* and scientific journal *Telopea*.
- Peter Cuneo and Tracey Armstrong (Botanic Gardens Trust, DEC)
- Peter Meloy and Kelly Saunderson (Baulkham Hills Shire Council), Nicole Spies and Toni Johnson (Hawkesbury City Council), Jamie Slaven and Diane Campbell (Hornsby Shire Council) for providing property and other data
- The Department of the Environment and Heritage (previously Environment Australia) Natural Heritage Trust Program for funding the preparation of this recovery plan.
- Hawkesbury City Council, Hornsby Shire Council, Darug Tribal Aboriginal Corporation, Sydney North Region (DEC), Scientific Committee and Robyn Woods for submitting comments on the draft plan.

Table of Contents

1	Introduction1									
2	Legislative context									
	2.1	Legal status	1							
	2.2	Recovery plan preparation								
	2.3	International obligations.								
	2.4	Recovery plan implementation								
	2.5	Relationship to other legislation								
	2.6	Key threatening processes								
	2.7	Critical habitat								
3	Conse	ervation status	3							
4	Descr	ription3								
5	Distri	Distribution and abundance								
	5.1	Definitions: populations and subpopulations	3							
	5.2	Current and historical distribution.								
	5.3	Population size and structure								
6	Land	Land tenure, management and zoning								
	6.1	Private freehold land								
	6.2	Crown land								
	6.3									
	6.4	Council-managed land								
7	Habit	at								
	7.1	Landform, geology and soil	8							
	7.2	Climate and altitude	9							
	7.3	Associated vegetation	9							
8	Biology and ecology									
	8.1	Habit	10							
	8.2	Longevity								
	8.3	Reproductive biology								
	8.4	Response to fire and other disturbance								
9	Provid	ous recovery actions								
,		·								
	9.1	Preparation and implementation of a recovery plan								
	9.2	Survey, research and monitoring								
	9.3	Threatened species data collation and audit								
	9.4	Profile and environmental impact assessment guidelines								
	9.5	Establishment of a recovery team								
	9.6	Community awareness initiatives								
	9.7	In situ protection								
	9.8	Ex situ protection								
	9.9	Lower North East Regional Forest Agreement	13							
10	Management issues									
	10.1	Threatening processes								
	10.2	Limits to current knowledge								
	10.3	Community awareness								
	10.4	Translocation and ex-situ conservation								
	10.5	Roles and interests of indigenous people								
	10.6	Ability to recover								
	10.7	Social and economic consequences and cultural issues								
	10.8	Biodiversity benefits	21							

11	Proposed recovery objectives, actions and performance criteria21									
	11.1 Recovery objective 1: Conserve Z. involucrata using land-use and conservation pl mechanisms									
	11.2	Recovery objective 2: Implement a survey and monitoring program								
	11.3 Recovery objective 3: Identify and minimise the threats operating at sites voccurs									
	11.4	Recovery objective 4: Provide public authorities and the community with information that assists in conserving the species								
	11.5	Recovery objective 5: Raise awareness of the species and involve the community in the recovery program								
	11.6	Recovery objective 6: Promote investigations into the ecology and biology of the species in order to provide information to assist future management decisions25								
12	Imple	ementation26								
13	Prepa	nration details26								
14	Revie	ew date26								
15	References2									
		ndix 1: Zieria involucrata location details and population-specific information31								
	Appendix 2: Zieria involucrata species profile and environmental impact assessment guidelines3									
		Appendix 3: Threatened plant population description and site management statement forms								
List	of tab	les								
Table	e 1: Pop	ulation size estimates of Z. involucrata5								
		ure, land manager and zoning for all known Zieria involucrata sites								
Table	e 3. Dist	ribution of the known extant subpopulations of Zieria involucrata by soil landscape unit8								
Table		imated costs, funding source and responsible parties for implementing the actions identified in the ria involucrata recovery plan								
List	of fig	ures								
Figu	re 1:	Zieria involucrata habit inflorescence, flower and fruit details								
Figu		Geographic distribution of Zieria involucrata								
App	endic	e s								
Appe	endix 1	Zieria involucrata location details and population-specific information								
		Zieria involucrata species profile and environmental impact assessment guidelines								
Appe	endix 3:	Threatened plant population description and site management statement forms								

1 Introduction

Zieria involucrata is a small shrub belonging to the Rutaceae family. The species is endemic to the hills and mountains north and west of Sydney where it has a disjunct distribution. It is currently known from 23 populations across a range of little over 80 km. A number of threatening processes have been recorded operating or potentially occurring at Z. involucrata sites. The main threat to the survival of Z. involucrata is considered to be inappropriate fire regimes.

This document constitutes the formal NSW and national recovery plan for *Z. involucrata* and as such considers the requirements of the species across its known range. The recovery plan describes the current conservation status and summarises current biological and ecological knowledge of the species, documents past and current management actions undertaken, and details a program for the next five years to promote the recovery of the species.

2 Legislative context

2.1 Legal status

Zieria involucrata is listed as an endangered species on Schedule 1 of the NSW Threatened Species Conservation Act 1995 (TSC Act) and as a vulnerable species under the Commonwealth's Environment Protection and Biodiversity Conservation Act 1999 (EPBC Act).

The consequences of listing a species under the TSC Act and the EPBC Act include that:

- consideration must be given to the species when assessing the impacts of developments and activities, with the aim of minimising adverse impacts;
- other actions that are likely to result in the harming or picking of that species or damage to its habitat must be licensed; and
- a recovery plan must be prepared.

2.2 Recovery plan preparation

The TSC Act provides a legislative framework to protect and promote the recovery of threatened species, endangered populations and endangered ecological communities in NSW. Under this legislation the Director-General of the NSW Department of Environment and Conservation (DEC) has a responsibility to prepare recovery plans for all species, populations and ecological communities listed as endangered or vulnerable on the TSC Act schedules. Similarly, the EPBC Act requires the Commonwealth Minister for the Environment to ensure the preparation of a

recovery plan for nationally listed species and communities or adopt plans prepared by others including those developed by State agencies. Both Acts include specific requirements for the matters to be addressed by recovery plans and the administrative process for preparing recovery plans.

This recovery plan has been prepared to satisfy the requirements of both the TSC Act and the EPBC Act and therefore will be the only recovery plan in operation for the species. It is the intention of the Director-General of DEC to forward the final version of this recovery plan to the Commonwealth Minister of the Environment for adoption, once it has been approved by the NSW Minister for the Environment.

The TSC Act requires that, when preparing a recovery plan, consideration must be given to any species knowledge or interests that indigenous people may have in the species and the measures to be contained in the plan. The EPBC Act requires that in the preparation of a recovery plan regard must be had to the role and interests of indigenous people in the conservation of Australia's biodiversity. The indigenous community groups in the area affected by this recovery plan include the Deerubbin and Metropolitan Local Aboriginal Land Councils, and in the area of interest to the Darug Tribal Aboriginal Corporation, Darug Custodian Aboriginal Corporation, Gundungurra Corporation and Council Aboriginal Mountains Aboriginal Cultural Resource Centre. Most of these groups were contacted as part of the preparation of this recovery plan, and the information they provided was taken into consideration in the preparation of this plan (see also section 10.7.3).

2.3 International obligations

In making a Commonwealth recovery plan, regard must be had to assisting in the cooperative implementation of Australian's international environmental responsibilities and meeting Australia's obligations under relevant international agreements, which include the:

- Convention on International Trade in Endangered Species of Wild Fauna and Flora (CITES).
- Convention on Biological Diversity, ratified by Australia in 1993
- Global Strategy for Plant Conservation.

The actions proposed within this plan are consistent with Australia's obligations under these international agreements.

2.4 Recovery plan implementation

The TSC Act requires that a public authority must take appropriate measures to implement the actions

in a recovery plan for which they have agreed to be responsible. Public authorities identified as responsible for the implementation of recovery plan actions are required by the TSC Act to report on measures taken to implement those actions. In addition, the Act specifies that public authorities must not make decisions that are inconsistent with the provisions of the plan.

The public authorities relevant to this plan are:

- the NSW Department of Environment and Conservation (DEC)
- the NSW Department of Infrastructure Planning and Natural Resources (DIPNR)
- the NSW Department of Lands
- the NSW Rural Fire Service (RFS)
- the Hawkesbury/Nepean Catchment
 Management Authority established under the
 Catchment Management Authorities Act 2003
- Baulkham Hills Shire Council
- Blue Mountains City Council
- Hawkesbury City Council, and
- Hornsby Shire Council.

Consequently, the actions outlined for each of these public authorities must be implemented as described in this plan and public authorities that manage land that supports *Z. involucrata* must, as the responsible land manager, manage the site in accordance with the plan.

The EPBC Act specifies that a Commonwealth agency must not undertake any action that contravenes a recovery plan and states that the Commonwealth must implement a recovery plan on Commonwealth lands. Presently, no occurrences of *Z. involucrata* are known to be on Commonwealth lands.

2.5 Relationship to other legislation

The TSC Act and the EPBC Act interact with other NSW and Commonwealth legislation and planning instruments in a number of ways. Legislation which is also relevant to threatened species protection, management and recovery in NSW includes the

- Environmental Planning and Assessment Act
- National Parks and Wildlife Act 1974
- Native Vegetation Act 2003
- Rural Fires Act 1997 and
- Local Government Act 1993.

2.6 Key threatening processes

The EPBC Act and the TSC Act provide for the identification and listing of key threatening processes. A key threatening process (KTP) is a

process that threatens, or has the capability to threaten, the survival or evolutionary development of species, populations or endangered ecological communities. Several key threatening processes, as well as a number of other factors or activities which are identified in section 10.1, are recognised as threatening the survival of *Z. involucrata*.

The key threatening processes listed under the TSC Act which are likely to, or potentially, threaten *Z. involucrata*, as discussed in section 10.1, are:

- 'High frequency fire resulting in the disruption of life cycle process in plants and animals and loss of vegetation structure and composition', which is likely to threaten the viability of Z. involucrata populations
- *'Clearing of native vegetation'*, as defined by NSW Scientific Committee (2001), which has drastically reduced and fragmented the habitat of *Z. involucrata*
- 'Bushrock removal'
- 'Infection of native plants by Phytophthora cinnamomi'.
- 'Anthropogenic climate change' and
- 'Alteration to the natural flow regimes of rivers, streams, floodplains & wetlands'

Three key threatening processes listed under the EPBC Act are likely to or potentially *Z. involucrata*. These KTPs, essentially the same as some of those listed under the TSC Act, are:

- 'land clearance'
- 'loss of climatic habitat caused by anthropogenic emissions of greenhouse gases'
- 'dieback caused by the root-rot fungus (Phytophthora cinnamomi)'.

2.7 Critical habitat

The TSC Act makes provision for the identification and declaration of critical habitat. Under the TSC Act, critical habitat may be identified for any endangered species, population or ecological community occurring on NSW lands. Once declared, it becomes an offence to damage critical habitat (unless the action is exempted under the provisions of the TSC Act) and a species impact statement is mandatory for all developments and activities proposed within declared critical habitat, unless the impact is deemed trivial or negligible by the Director General of the DEC.

To date, critical habitat has not been declared for *Z. involucrata* under the TSC Act. However, this recovery plan identifies (in sections 5, 6 and 7 and Appendix 1) the habitat features and locations that would contain habitat that is critical to the survival of the species, as required by the EPBC Act. It is

not currently considered a high priority to nominate critical habitat for *Z. involucrata*, as no demonstrable conservation outcome would accompany its identification and declaration. Action 1.5 of this Recovery Plan provides a mechanism for reconsidering the need for critical habitat nomination by the fifth year of implementation of the plan.

3 Conservation status

Zieria involucrata has been listed as vulnerable at national level since the commencement of the Commonwealth Environment Protection and Biodiversity Conservation Act 1999.

At state level Z. involucrata was initially listed as vulnerable at the commencement of the NSW Threatened Species Conservation Act 1995. However, a review of the conservation status of the species (Hogbin 2002) recommended that the species warranted listing endangered. as Consequently, the NSW Scientific Committee (2002c) determined that Z. involucrata should be listed under the TSC Act as endangered because the species was considered to be at risk of extinction in NSW as a consequence of the following circumstances:

- the knowledge of fewer than 20 extant populations;
- an estimated total population size of only 3000 individuals;
- restricted area of occurrence;
- only six populations within conservation reserves; and
- threats to its survival from inappropriate fire regimes, weed invasion and clearing for urban development.

4 Description

Zieria involucrata (fig.1) is a small, sparse, erect shrub, growing to 1-2 metres in height. The branches and leaves are densely covered with hairs, which form a soft, velvety tomentum. The hairs are predominantly stellate, though simple and bifurcate hairs are also present. Its opposite leaves consist of either a single leaflet or three leaflets, with both 1-foliolate and 3-foliolate leaves being present on the same branch (unifoliolate leaves only are rarely present on a branch). Leaflets are dark green above, light grey-green below, more or less oblong, 30 to 55 mm long and 6 to 15 mm wide.

The flower clusters, consisting of 3 to 21 flowers, are shorter than the leaves and enclosed in numerous small, leaf-like bracts, which are 7-12 mm long. These bracts are also covered in dense, white hairs and often persist on the plant throughout flowering (hence the species epithet

'involucrata'). The flowers are 3.5 to 5 mm long, white with pink tinges, and slightly hairy. (Armstrong 2002, Armstrong and Harden 2002, Maryott-Brown and Wilks 1993). A full botanical description can be found in Armstrong (2002).

Z. involucrata may be confused with the similar *Z. fraseri* ssp. B (previously known as *Z. compacta* or *Z. fraseri* ssp. *compacta*) which has an overlapping distribution. *Z. fraseri* ssp. B. is distinctive from *Z. involucrata* by its glabrous fruits, glabrous upper leaf surfaces and smaller leaves (6-35 mm long and 1-8 mm wide) (Armstrong and Harden 2002).

5 Distribution and abundance

5.1 Definitions: populations and subpopulations

In this recovery plan discrete groups of *Zieria involucrata* plants that are not separated from other discrete groups by more than one kilometre are considered together as a single **population**¹. Using this definition, 26 populations of *Z. involucrata* have been recognised. Each population has been identified uniquely by using the prefix 'Zi' followed by a unique number (e.g 'Zi_01', 'Zi_02', etc.).

A **subpopulation** is defined as a discrete group of *Z. involucrata* plants that is separated from other groups within the same population by an arbitrary distance of 200 metres or more. A total of 35 extant and historical subpopulations has thus been defined for *Z. involucrata* (see Appendix 1). Where a population consists of multiple sites, each subpopulation has been identified uniquely by an alphabetic suffix -'a', 'b', 'c', etc. - to the population identifier (e.g 'Zi_01a', 'Zi_01b', etc.).

¹ Following Keith et al. (1997), and consistent with Australian usage, this plan uses the terms 'total population' and 'population' instead of the terms 'population' and 'subpopulation', respectively, adopted by the International Union for the Conservation of Nature and Natural Resources (IUCN 1994). Hence, in this plan 'total population' defines the total population of a species across its extent of occurrence and 'populations' are defined as "geographically or otherwise distinct groups in the total population between which there is little [genetic] exchange, typically less than one migrant per year". A migration in the case of plant species is considered to be the movement of seed propagules or pollen between populations, though it is suggested that the dispersal of propagules is more important to the viability of plant populations, because pollen does not usually contribute to rescue or recolonisation events. Since in the case of Z. involucrata there is inadequate information on a species with which to assess the extent to which genetic material is exchanged, a 'population' is defined, using the rule of thumb suggested by Keith et al. (1997), as a "geographic discontinuity" of more than one kilometre.

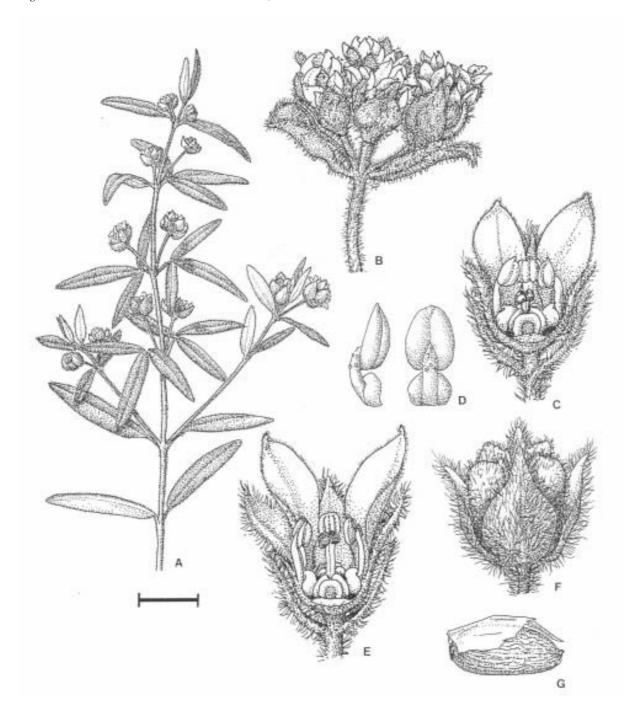


Figure 1: Zieria involucrata habit inflorescence, flower and fruit details.

(A) Habit (scale bar = 25.7 mm), (B) inflorescence (scale bar = 2.7 mm), (C) flower, male phase, side view (scale bar = 2.4 mm), (d) stamens (scale bar = 0.6 mm), (E) flower, female phase, side view (scale bar = 2.3 mm), (F) fruit (scale bar = 1.4 mm) and (G) seed (scale bar = 1.1 mm).

Reproduced from Armstrong, (2002), *Australian Systematic Botany* 15 (3), with permission of CSIRO Publishing. © CSIRO.

5.2 Current and historical distribution

Zieria involucrata has a disjunct distribution north and west of Sydney. Recent (post 1975) records for the species come from 23 populations (32 subpopulations). These occur in the catchments of the Macdonald, Colo, Grose and Hawkesbury Rivers - from Melon Creek and Mogo Creek in the north to Little Cattai Creek in the south, and to Govetts Creek in the Blue Mountains to the west (Figure 2).

Historical records (prior to 1976), probably from at least three separate populations or subpopulations, have been made at or around Springwood and Valley Heights on the eastern side of the Blue Mountains Plateau, and at Kurrajong, but these lack precise locational details. The most recent of these was a 1975 record of a single plant south of Valley Heights. It is unknown whether any of these historically known populations are still extant.

The species distribution is primarily in the Central Coast botanical subdivision of NSW, except for the Blue Mountains populations which are within the Central Tablelands subdivision (after Harden 1990).

The species current known distribution equates to a linear range of 81 km and an extent of occurrence of approximately 200 km². While it is highly likely that further populations occur within this area, given that the majority of populations are small in number and isolated, the species has a small total area of occupancy.

Z. involucrata occurs in the local government areas of Hawkesbury, Baulkham Hills, Hornsby and Blue Mountains. All populations are within the area of responsibility of the Hawkesbury/Nepean Catchment Management Authority.

Appendix 1 lists and summarises attributes of the recently recorded (post 1976) and historically known populations. References to subpopulation identifiers throughout this plan correspond to those in Appendix 1. Given concerns that the publication of specific locational details for populations of *Z. involucrata* may compromise its conservation, detailed location descriptions and grid references will not be made publicly available. Public authorities, land managers or others with valid reasons for requiring the data may request such information from the DEC contact on the front cover of this plan.

5.3 Population size and structure

The population size of a species is considered to be the total number of mature individuals (IUCN 1994). However, most estimates made of population sizes of *Zieria involucrata* fail to distinguish between mature and immature individuals, so the total number of mature plants across all known extant sub-populations remains unknown.

Furthermore, even the total number of individuals mature and immature plants together - in most populations of the species is unknown, since few populations have been systematically surveyed or comprehensively censused and many sites have not been revisited for some time – several not within the past decade. There are also a few populations whose existence is uncertain, having not been recorded for many decades. Hence, there may have been significant changes in plant numbers since the last estimates were made. It is known, for example that several populations are in areas where severe wildfires have occurred in recent years (1997-1998, 2001-2002, 2002-2003), so the numbers of individuals in and the age structures of these populations are known, or likely, to have been radically altered as a result.

The number of *Zieria involucrata* individuals across all 26 recognised extant or historical populations is therefore unknown, but was estimated in June 2004 to be between 5000 and 8000. This estimate includes an unknown, but large, number of plants which were less than three years old since regenerating from fires and had not reached reproductive maturity. Population size varies from only a single individual to thousands of plants, although more than half (13 of 23) of the known extant populations comprise 100 or fewer plants (Table 1). Only three populations consist of more than 500 plants. In addition, the majority of populations occupy only small areas.

Table 1: Population size estimates of Z. involucrata

Size class [#]	Number of populations	Population identifier and total number estimate [#]
≤ 10	6	Zi_04 (≤10), Zi_05 (3), Zi_14 (8), Zi_18 (1), Zi_19 (3), Zi_23 (6)
≥ 10 ≤ 50	7	Zi_01 (>20), Zi_06 (50), Zi_07 (50), Zi_09 (25), Zi_11 (≤20?), Zi_17 (≤20), Zi_21
≥ 50 ≤ 100	2	Zi_02 (≤73), Zi_08(100)
≥ 101 ≤ 500	4	Zi_10 (248), Zi_12 (300), Zi_16 (280), Zi_22 (200)
≥ 501 ≤ 1000	2	Zi_03 (1000), Zi_13 (1389)
≥ 1001 ≤ 5000	1	Zi_15 (3068)
Unknown	4	Zi_20, Zi_24, Zi_25, Zi_26

[#] estimates include number of mature and immature individuals

6 Land tenure, management and zoning

Table 2 shows the distribution of *Z. involucrata* subpopulations by tenure, land manager and local government zoning. Where a subpopulation extends across two (or more) different tenures, it has been recorded as two (or more) separate sites. While the majority of known populations occur on public lands of various types (national park, state conservation area, Crown land), all or part of 10 of the 23 extant populations occur on private freehold lands.

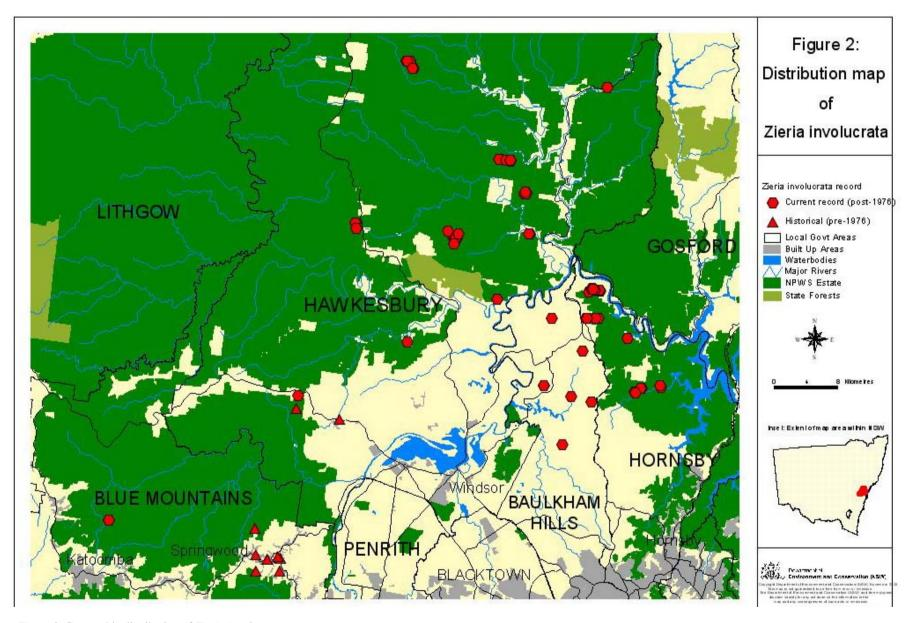


Figure 2. Geographic distribution of Zieria involucrata.

6.1 Private freehold land

Four Z. *involucrata* populations (Zi_05, Zi_19, Zi_21, Zi_22) occur on rural properties in areas zoned '1(b) Rural', primarily for agriculture, under the Baulkham Hills Local Environmental Plan 1991.

A further two populations (Zi_08, Zi_10b) occur on private property zoned for 'Environmental Protection B (River Catchment)' under the Hornsby Shire Local Environmental Plan 1994. This zoning does not preclude certain types of development or activities, including agriculture (see section 10.1.2).

Another three populations (Zi_11, Zi_18, Zi_23), and possibly a fourth (Zi_20 on Mogo Ck Rd), are on rural properties in areas zoned '7(d) Environmental Protection (Scenic)' under the Hawkesbury Local Environmental Plan 1989. This zoning does not preclude certain types of development or activities, including intensive agriculture (see section 10.1.2).

A number of these populations occur on land that was previously Crown land which is in the process of being transferred as freehold title to either the Metropolitan or Deerubbin Local Aboriginal Land Councils, under the NSW *Aboriginal Land Rights Act* 1983. These areas are also subject to native title claims under Commonwealth legislation.

6.2 Crown land

One population (Zi_09) is within unreserved Crown land currently under Aboriginal land claim, as yet undetermined, by Deerubbin Aboriginal Land Council. It is also within an area under native title claim. Though the Department of Lands manages this land, until the Aboriginal land claim is determined it cannot carry out any activities to do with this land without the concurrence of the Aboriginal Land Council that lodged the claim (M. Sewell, Dept. of Lands, Parramatta). This land is zoned '1(b) Rural', primarily for the purpose of agriculture, under the Baulkham Hills Local Environmental Plan 1991.

Another population (Zi_04) occurs on Crown reserve 88000, reserved for public recreation. The control of this reserve automatically devolves onto the local council (Baulkham Hills shire) under the *Local Government Act*. There is a permissive occupancy for the purpose of a pipeline running through this reserve. This land is also under native title claim. While this land is zoned '1(b) Rural', primarily for the purpose of agriculture, under the Baulkham Hills Local Environmental Plan 1991, the Department of Lands advises that the management of the reserve must be consistent with the reserve purpose of public recreation. Baulkham Hills Shire Council controls and manages this Crown reserve.

Table 2: Tenure, land manager and zoning for all known Zieria involucrata sites.

Tenure - Land manager	No. sites*	Subpopulation identifier
	INO. SILES	Subpopulation identifier
Zoning § – primary purpose		
Private property – Baulkham Hills LGA		
1(b) Rural – agriculture ^a	4	Zi_05, Zi_19, Zi_21, Zi_22
Private property – Hornsby LGA		
Environmental Protection B (River Catchment) – environmental protection ^b	2	Zi_08, Zi_10b [†] ,
Private property – Hawkesbury LGA		
7(d) Environmental Protection (Scenic) ^c	3	Zi_11, Zi_18, Zi_23
Crown land – Department of Lands		
Unreserved Crown land [‡] – 1(b) Rural – agriculture ^a	11	Zi_09
Crown land – Baulkham Hills Shire Council		
Crown reserve – 1(b) Rural ^a – public recreation	1	Zi_04
Crown land – Hornsby Shire Council		
Public road reserve	2?	Zi_10a [†] ?, Zi_10b [†] ?
Dept of Environment and Conservation estate		
National park	14	Zi_01, Zi_02a, Zi_02b, Zi_03, Zi_06, Zi_07, Zi_10a [†] , Zi_14 [†] , Zi_15a, Zi_15c [†] , Zi_16a, Zi_16b, Zi_17a, Zi_17b
State conservation area	8	Zi_12, Zi_13a, Zi_13b, Zi_13c, Zi_13d, Zi_14†, Zi_15b, Zi_15c†
Unknown [#]	4	Zi_20, Zi_24, Zi_25, Zi_26

^{*} where a subpopulation extends across two different tenures or zoning it has been recorded as two separate sites

[†] subpopulation occurs across more than one tenure or zoning

as identified in the:

^a Baulkham Hills Shire Local Environmental Plan 1991

^b Hornsby Shire Local Environmental Plan 1994

^c Hawkesbury Local Environmental Plan 1989

The meaning of the zoning primary purpose and the allowable developments or activities within the zone differs between local government areas even where the zone name is the same.

[‡] Crown land subject to Aboriginal land claim and also to native title claim

^{*} Precise location unknown and/or existence not confirmed

6.3 Council-managed land

Two subpopulations (Zi_10a and Zi_10b) may extend onto the Crown road reserve for Laughtondale Gully Rd managed by Hornsby Shire Council.

Baulkham Hills Shire Council controls and manages the Crown reserve 88000 referred to in section 6.2.

6.4 Conservation reserves

Twenty of the 32 known extant subpopulations occur on land gazetted as conservation reserves. Fourteen subpopulations occur wholly or partly in national parks: one in Blue Mountains NP, six in Marramarra NP, five in Yengo NP and two in Wollemi NP. At least two of the sites in Yengo NP extend across the Womerah Track into Parr State Conservation Area. There are also a further six subpopulations wholly within Parr SCA.

7 Habitat

7.1 Landform, geology and soil

Zieria involucrata is mainly found on mid- to lower slopes of rolling to very steep terrain formed from dissected Hawkesbury sandstone, in the Macdonald Ranges, Hornsby Plateau, Blue Mountains Plateau and Hawkesbury Valley physiographic regions. In all but three cases it is associated with the Hawkesbury sandstone geology and occurs on the Hawkesbury or Gymea erosional soil landscapes, as mapped by Chapman *et al.* (1989), Hazelton *et al.* (1989), King (1994), McInnes (1997a) and Murphy and Tille (1993) (Table 3).

Several of the records for these populations are in areas mapped as the Watagan soil landscape which is derived from the Narrabeen Group sandstones. However, as the Narrabeen Group often outcrops as sideslopes below Hawkesbury sandstone, it is often overlain with colluvium derived from the latter and thus soil formation and plant communities are influenced by it. Douglas² (pers. comm.) considers that the presence of Z. involucrata in these situations may be related to the interface between the younger Hawkesbury and older Narrabeen sandstone geologies, so that it is often found below the final terrace of Hawkesbury sandstone on colluvium over upper Narrabeen Group sediments, sometimes extending onto the alluvial terraces of creeks or gullies.

In a few other locations Z. involucrata appears to occur on geological substrates not influenced by

² S. Douglas, principal, ESP Ecological Surveys & Planning

Hawkesbury sandstone. Two populations are in areas mapped as Narrabeen Group sandstone where Hawkesbury sandstone does not overly or influence it. While the precise location of population Zi_20 is unknown, it most likely is associated with the Narrabeen sandstone-derived Watagan colluvial soil landscape (as mapped by Murphy and Tille 1993) along Mogo Creek. The occurrence in the upper Blue Mountains north of Katoomba (Zi_01) also occurs on slopes formed from Narrabeen sandstone and the mapped soil landscape is the Warragamba colluvial soil landscape (King 1994). A third population (Zi_11) occurs on Quaternary alluvium of the Wisemans Ferry soil landscape (as mapped by McInnes 1997a).

While the precise locations of the historical records from the Springwood – Valley Heights area of the upper Blue Mountains are unknown, location descriptions with these records indicate that these populations would most likely have occurred on the Hawkesbury or Gymea soil landscapes derived from Hawkesbury sandstone.

Z. involucrata is usually found in neutral to slightly acid, shallow, sandy soils (Maryott-Brown and Wilks 1993) derived from the Hawkesbury and Narrabeen sandstones, often amongst sandstone outcrops and boulders.

Table 3. Distribution of the known extant subpopulations of Zieria involucrata by soil landscape unit

Geology		No. sub				
	Soil landscape unit*	populations				
Qa Quaternary Alluvium						
	Wisemans Ferry (wf)					
Rh Hawkesbury Sandstone						
	Hawkesbury (ha or haa)	14				
	Hawkesbury (ha)/Gymea (gy)	3				
	Hawkesbury (ha)/Warragamba (wb)	1				
	Hawkesbury (ha)/Watagan (wn)	4				
	Gymea (gy)	3				
	Gymea (gy)/Warragamba (wb)	1				
	Watagan (wn)/Gymea (gy)	1				
	Watagan (wn)/Hawkesbury (ha)	1				
	Watagan (wn)/Oxford Falls (of)? [‡]	1				
Rn Narrabeen Sandstone						
	Warragamba (wb)	1				
	Watagan (wn) ? #	1				

^{*} as mapped by Chapman *et al.* 1989, Hazelton *et al.* 1989, King 1994, McInnes 1997a and Murphy and Tille 1993. A slash means that the subpopulations occur near or extend across a mapped soil landscape boundary.

While surveyed sites cover a range of aspects (Maryott-Brown 1994a), most populations of *Z. involucrata* occur in sheltered sites, e.g. in or on lower slopes above creeks that support sclerophyll

[‡] Oxford Falls soils landscape possibly mapped incorrectly (Corkish, pers. obs.)

^{*} Precise location unknown

forest. However, some populations extend further upslope. In the Marramarra – Maroota area, for example, the species can also occur below the first sandstone bench on upper slopes as long as soil moisture and/or shelter from hot, drying winds is sufficient. The presence of shale lenses or shale-influenced colluvium may be important factors in creating suitable conditions, especially on less sheltered aspects (ESP 1998). *Z. involucrata* is also known from at least two atypical ridgetop locations (subpopulations Zi_15a, Zi_18).

7.2 Climate³ and altitude

The altitudinal range of *Z. involucrata* is 50 to 850 metres above sea level, although the vast majority of sites exist below 300 m. The occurrence in the upper Blue Mountains north of Katoomba (Zi_01) is atypical in that it occurs at much greater elevation (850 m a.s.l.).

7.2.1 Macdonald Ranges, Hornsby Plateau and Hawkesbury Valley physiographic regions

These regions have a warm temperate climate. Rainfall is highest over summer and lowest during winter. Average annual rainfall ranges from 823 mm at Wisemans Ferry on the Hawkesbury River to an estimated 665 mm at Colo Heights. It may even be less at the northernmost *Z. involucrata* sites at Melon Creek in Yengo National Park due to further distance from the coast. At Wisemans Ferry the average number of rain days per month is highest from January to March at seven, and lowest in July at four. Soil moisture availability tends to remain high throughout the year, being highest in winter when the lower rainfall is compensated for by lower evaporation rates (Edwards 1979).

Summers are warm to hot and winters are cool to cold. ESOCLIM estimates that the hottest month is January, with mean maximum temperatures of 28.5°C at Maroota and 30.6°C at Colo Heights. July is estimated to be the coldest month with mean minimum temperatures of 4.2°C at Maroota and 2.7°C at Colo Heights.

7.2.2 Blue Mountains Plateau physiographic region

Due to orographic effects the Blue Mountains Plateau physiographic region receives considerably more rainfall and has a narrower average temperature range than the ranges and valleys to the east. Rainfall is highest over summer and lowest during winter to early spring. Average annual rainfall ranges from 1402 mm at Katoomba to an estimated 1317 mm at Bilpin. The average number of rain days at Katoomba is 131 per year, and per month is highest from January to February at 13, and lowest from July to September at nine. At Bilpin the average number of rain days is highest from January to March at 11 days, and lowest in May, June, July, August and September at seven days each.

Frosts occur about 45 days per year and snowfall occurs on average three times per year at Katoomba. Fogs are common with annual averages of 55 days for Katoomba.

Summers are warm and winters are cool to cold. Temperatures at Katoomba are highest in January with a mean maximum of 23.1°C. July is the coldest month at Katoomba with a mean maximum temperature of 9.2°C and a mean minimum temperature of 2.5°C. ESOCLIM estimates that the hottest month at Mountain Lagoon on the eastern side of the Plateau is January, with a mean maximum temperature of 29.3°C. July is estimated to be the coldest month with a mean minimum temperature of 2.9°C at Mountain Lagoon.

Soil moisture availability tends to remain high throughout the year, but low temperatures from April to October may restrict plant growth (Edwards 1979).

7.3 Associated vegetation

While surveyed sites cover a range of aspects (Maryott-Brown 1994a), most occurrences of Zieria involucrata are in sheltered sites, e.g. in or adjacent to gullies which support sheltered forest, although some populations extend upslope into drier vegetation. The canopy typically includes Syncarpia glomulifera subsp. glomulifera (turpentine), Eucalyptus agglomerata (blue-leaved stringybark), Allocasuarina torulosa (forest oak) and Angophora costata (smooth-barked apple) (Maryott-Brown 1994a). The presence of the first three species has been considered to indicate potential habitat (ESP 1998).

A dense shrub layer is often present, commonly including Ceratopetalum gummiferum, Backhousia myrtifolia, Acacia linifolia, A. teminalis, Persoonia linearis, P. levis, Grevillea buxifolia, G. speciosa, Banksia spinulosa var. collina, Hibbertia bracteata, H. scandens, Leptospermum trinervia, Elaeocarpus reticulatus, Monotoca scoparia, Pultenaea flexilis and Bossiaea obcordata (Maryott-Brown 1994a).

A medium to dense lower shrub and ground layer includes *Entolasia stricta*, *Patersonia sericea*, *Hybanthus monopetalus*, *Dracophyllum secundum*, *Phyllanthus hirtellus*, *Gompholobium latifolium*, *Xanthosia pilosa*, *Lepidosperma laterale*,

³ Climatic data for Katoomba are Bureau of Meteorology data at October 2003. Other climatic data are taken from McInnes (1997b) and King (1994b) and are derived from Bureau of Meteorology stations at Wisemans Ferry and Bilpin or generated using a climatic interpolation program ESOCLIM

Xylomelum pyriforme, Lomatia silaifolia, Pandorea pandorana, Smilax australis, Astrotricha floccosa, Gonocarpus teucrioides, Leucopogon muticus, Pteridium esculentum, Dianella caerulea, Lomandra longifolia, Hardenbergia violacea, Lomandra filiformis subsp. coriacea, Viola hederacea, Blechnum cartilagineum and Lindsaea microphylla (Maryott-Brown 1994a).

A number of vegetation surveys have been conducted across the species' range. When the known locations of the species are compared to the vegetation communities as mapped in these reports, the locations of the species overlap with the following communities:

- in the mapping undertaken by the Royal Botanic Gardens (Benson and Howell 1994), the species occurs in open forest-woodland and closed forest sub-units of Sydney Sandstone Gully Forest (map unit 10ag).
- in the mapping undertaken by Smith and Smith (1990a,b) within Hornsby Shire, the species occurs in vegetation community A (*E. piperita Angophora costata* open forest) and on the edge of vegetation community O (Warm temperate rainforest).
- in the mapping undertaken by ESP (1998) the species is most strongly associated with a community not identified by the above mapping projects, namely a *E. agglomerata* open-forest associated with the interface between the lower Hawkesbury and upper Narrabeen Group strata.
- in the mapping of Yengo National Park undertaken by Bell et al. (1993), sites of the species occur in Sheltered Dry Hawkesbury Woodland.
- in the mapping of Marramarra National Park undertaken by Lembit (2002), sites of the species occur in Sheltered Gully Forest or Sydney Sandstone Gully Forest.
- in the mapping undertaken as part of the P5MA mapping by Tindall *et al.* (2005), sites of the species occur in community WSF102: Lower Blue Mountains Wet Forest and DSF142: Hinterland Sandstone Gully Forest.
- The species is also reported to be associated with or found adjacent to the endangered ecological communities River-flat Eucalypt Forest on Coastal Floodplains and Western Sydney Dry Rainforest (S. Douglas pers. comm.).

8 Biology and ecology

The limited available biological and ecological information regarding *Zieria involucrata* is largely based on research by Tony Auld and Maria Matthes, including that published in Auld *et al.*

(2000), Auld (2001), and unpublished work cited in Maryott-Brown (1994a).

8.1 Habit

Zieria involucrata is a sparse, erect shrub, growing to 1-2 metres in height.

8.2 Longevity

The life span of this species is not known. It is considered to be in the vicinity of 10-15 years (Maryott-Brown 1994a), however quantitative data to support this are lacking. Only a few plants in one population (Zi_14, Womerah Range) which germinated following fire in 1991 could be found in 2003 (N. Corkish, pers. obs.). The species may not be long-lived once the dominant forest structural components overtop it.

The longevity and viability of *Z. involucrata* seed in the soil was examined by Auld *et al.* (2000) who estimated a half-life of the dormant, viable seed fraction to be 4.9 years and considered that the species could persist for 1-2 decades as seed in the soil after adults have died.

8.3 Reproductive biology

8.3.1 Reproductive strategy

Auld *et al.* (2000) classed the species as fire sensitive, but capable of limited resprouting. *Z. involucrata* plants have been observed to appear to be coppicing from rootstock after fire (Auld, unpubl., Armstrong 2002). However, most observations to date are that plants are usually killed by fire (Maryott-Brown 1994a, D. Beckers, pers. obs.). The response of plants to mechanical damage is unknown. For the purposes of management and conservation, in the absence of evidence to the contrary, the species is probably best considered as a predominantly obligate seeder that relies on seed germination after disturbance to maintain populations.

8.3.2 Reproductive maturity

The age at which *Z. involucrata* is capable of flowering and producing seed is estimated to be 3-5 years after germination, but when conditions are good some plants will flower and set seed as early as 2 years (Maryott-Brown 1994a). However, the plants are quite small when first fruiting occurs, and the maximum production levels probably do not occur until 6-10 years of age (T. Auld, pers. comm.).

8.3.3 Phenology

Flower buds begin to form during April, while flowering generally occurs from August to October. Fruits take 6-8 weeks to mature, with seed set

occurring from November to January. Seed is released from late November to early January (Maryott-Brown and Wilks 1993, Maryott-Brown 1994a). It is not known whether individuals flower regularly or sporadically. Maryott-Brown and Wilks (1993) observed moderate to high flowering on all sites visited during their surveys in a single year (1993).

8.3.4 Breeding system

Zieria flowers are morphologically hermaphrodite, having both male and female organs present in each flower. The condition of dichogamy (ie the maturation of the stigma and anthers at different times) is prevalent in the genus and is frequently coupled with herkogomy (ie the spatial separation of anthers and stigma) (Armstrong 2002). These conditions act to reduce the chances of self-fertilisation and enhance cross-pollination. However, Z. involucrata, is genetically self-compatible and is capable of setting fruit following self-pollination (Armstrong 2002).

8.3.5 Pollination

Zieria flowers are insect-pollinated. Nectar- and pollen-seeking flies and pollen-seeking-beetles have been observed to be the most frequent vectors of Zieria pollen, while more rarely bees and nectar-seeking Nymphalidae butterflies have been seen visiting the flowers of Zieria taxa (Armstrong 2002). However, the particular pollinators of Z. involucrata are unknown. The open floral structure of Zieria indicates that pollination by a generalist pollinator is likely (Robinson 1999), although it is possible that Z. involucrata has specialist pollinators.

Z. involucrata is known to possess functional pollen, although pollen viability was less than 65% in the material sampled by Armstrong (2002).

8.3.6 Seed biology and ecology

Seed dispersal in *Zieria* spp. is by forcible ejection from the mature coccus (fruit) (Armstrong 2002). The presence of an elaiosome (an ant-attracting appendage to the seed) (Armstrong 2002) indicates that secondary dispersal by ants (termed myrmecochory) may also occur. At present there is little knowledge of the nature of ant interactions with *Z. involucrata* or other Rutaceae species, nor is the fate of moved seeds known. Even with such a mechanism, seed dispersal distance is likely to be small, of the order of one to a few metres (Auld 2001).

Zieria involucrata has both dormant and non-dormant seed at the time of release. Auld *et al.* (2000) observed a moderate level (40% of the viable seed) of seed dormancy at seed release. While the non-dormant seed fraction underwent

rapid decay over time, dormant seeds showed no significant decay over a 2-year period, suggesting that long-lived persistent soil seedbanks may be established in this species. Auld *et al.* (2000) estimated a half-life of the dormant, viable seed fraction to be 4.9 years and considered that the species could last 1-2 decades as seed in the soil after adults have died.

Post-fire seedlings have been observed in several populations (Auld, unpubl., Maryott-Brown 1994b, D. Beckers, pers. obs.). A positive germination response to heat has also been reported by Keith (pers. comm., cited in Armstrong 2002). Either heat or smoke or a combination of these factors may play a role in breaking seed dormancy (T. Auld, unpubl. & pers. obs., B. Kenny, unpubl.) Both the amount of smoke and the level of heating could influence germination success. A certain level of heat is optimal for breaking seed dormancy (less heat will result in seeds staying dormant, more heat will result in seeds being killed) (see section 8.4).

8.4 Response to fire and other disturbance

The response of adult plants of the species to fire is uncertain. Auld et al. (2000) classed the species as fire sensitive but with limited resprouting capability. Z. involucrata plants have been observed to appear to be coppicing from rootstock after fire (Auld, unpubl., Armstrong 2002). However, most observations to date are that plants are usually killed by fire (Maryott-Brown 1994a, D. Beckers, pers. obs.). If plants are capable of coppicing it is unknown at what age plants may be capable of this. The response of the species across its distribution may be variable depending on a number of factors, including the amount of heat experienced during a fire by the resprouting organ, the size of the organ, its genetic variation, and variation in particular site characteristics (Auld 2001).

The response of plants to other physical disturbance, such as grazing and slashing, has not been recorded.

Seed dormancy in *Z. involucrata* appears to be broken by heat shock (see section 8.3.6), with temperatures above 110°C killing the seeds and temperatures below 80°C not breaking the seed dormancy. This may occur during the passage of a fire, but not all fire will produce optimal soil heating. Such temperatures are only reached in the top 4 cm of soil under fires that consume a large amount of fine ground fuel (Bradstock and Auld 1995). This usually occurs in fires of moderate to high fire intensity or fires of low intensity that move slowly and fully combust fuels. Fires with different characteristics may cause population decline.

Considerable levels of seedling recruitment have been observed at a number of sites following fire disturbance (Maryott-Brown 1994b), but there is currently little data on survivorship following such disturbances. Furthermore, there have been no systematic observations of the effects of fire frequency, intensity or seasonality on *Z. involucrata* or its soil seed bank. Continued research into the fire response of the species is considered to be a critical aspect of the species biology requiring further investigation.

The non-dormant seed fraction provides a source of germinants over time between fire events. It is likely that "natural" disturbances (resulting from storm damage, animal scratchings and possibly cooler fires) provide recruitment opportunities for the species in a healthy ecosystem.

It can be reasonably assumed that frequent disturbances (as a consequence of grazing, slashing, fire or other activities that destroy the aboveground parts of the plant and prevent seed production) may lead to local extinctions of the species in the long term. This will occur if the disturbances are of a frequency that prevents the plants that germinate in response to an initial disturbance from reaching sexual maturity and/or coppicing in response to a subsequent disturbance.

Conversely, long-term absence of disturbance may also be detrimental to population persistence. If the interval between fires is long, adult plants may die due to competitive exclusion and seed in the soil deteriorate and become inviable before conditions suitable for successful germination and survival occur. Auld *et al.* (2000) estimated that the species could last 1-2 decades as seed in the soil after adults have died. So given that plants may not be long-lived, fire-free intervals more than 1-2 decades longer than the mean life span of plants may result in local extinction.

9 Previous recovery actions

9.1 Preparation and implementation of a recovery plan

A conservation research statement (Maryott-Brown 1994a, 1994b) and a recovery plan (Maryott-Brown 1994b) were prepared for the Australian Nature Conservation Agency⁴ Endangered Species Program by the NSW National Parks and Wildlife Service in 1994 prior to the commencement of the TSC Act. Actions proposed in that recovery plan were to:

- inform other management organisations of the presence of this species and its management requirements;
- 2) survey for more locations in suitable habitats;
- negotiate a conservation agreement for off-park land at Laughtondale Gully Road (subpopulation Zi_10b);
- carry out continual monitoring of populations, taking note of recruitment, death, flowering and seed production, followed by modelling of population demography;
- 5) monitor fire response of populations burnt in January 1994 and develop a fire plan of management for sites; and
- collect and use material from the larger populations for seed storage and some cultivation.

With respect to proposed action 4, monitoring of two of the populations was being carried out at the time of preparation of the recovery plan, but was not continued (T. Auld, pers. comm.). Auld *et al.* (2000) and Auld (2001) incorporated some of the results from this work in published papers.

With respect to proposed action 5, a reserve fire management plan has been developed for Yengo National Park and Parr State Conservation Area reserves. However, these plans do not address fire management requirements specifically for *Z. involucrata*.

It appears that lack of ongoing funding precluded the implementation of any of the other actions proposed in the 1994 recovery plan.

9.2 Survey, research and monitoring

Little targeted survey for *Zieria involucrata* is known to have occurred since that carried out during the preparation of the conservation research statement and previous recovery plan (Maryott-Brown 1994a). S. Douglas carried out targeted surveys for threatened plant species, including *Z. involucrata* in the Hornsby local government area in the late 1990s.

Monitoring of seedling recruitment, survival and growth in burnt and unburnt replicates has been initiated by DEC's Parks and Wildlife Division Central Coast Hunter Range Region for subpopulations Zi_15c, Zi_21 and Zi_13c (D. Beckers, pers. comm.).

9.3 Threatened species data collation and audit

The Department of Environment and Conservation Metropolitan Biodiversity Conservation Section has conducted a literature review, and an audit of RBG NSW Herbarium, NSW NPWS Atlas of Wildlife,

⁴ ANCA, now part of the Commonwealth Department of Environment and Heritage

State Forests and other records prior to the preparation of this recovery plan.

9.4 Profile and environmental impact assessment guidelines

A species profile and environmental impact assessment guidelines have been prepared for *Z. involucrata* (Appendix 2). The aim of these documents is to assist the assessment of potential impacts on the species during the preparation and review of assessments under Parts 4 and 5 of the EP&A Act and Part 6 of the TSC Act.

9.5 Establishment of a recovery team

A recovery team has not been established for Zieria involucrata. However, consultation has occurred with members of a recovery plan reference group, comprising representatives of relevant public authorities that will be responsible for the planning and/or management of this species and scientists who have special knowledge of the species.

9.6 Community awareness initiatives

There has been limited public relations work, comprising an article about the monitoring program (section 9.2) in each of the Rural Fire Service magazine and *Napawi*, the staff newsletter of the DEC Parks and Wildlife Division (NPWS).

9.7 In situ protection

Currently, there are no formalised *in situ* conservation measures in place for *Zieria involucrata*. However, the location of several populations of the species in a state conservation area and several national parks affords some constraints on threatening processes affecting this species, e.g. no grazing of domestic stock, some control of feral animal grazing (although feral goats have been known to exist in the Laughtondale Gully Road area), control of plant collection and limitation on disturbance by humans.

9.8 Ex situ protection

Numerous cuttings of *Z. involucrata* were collected in February 1991 from a single wild population (Zi_10, Laughtondale Gully Road), propagated and planted at Mt. Annan Botanic Gardens. At June 1993 five of the seven accessions were reported to be growing well, with two having been planted in the Gardens (G. Fensom, pers. comm., cited in Maryott-Brown 1994b). Cuttings were also taken in July 1975 from south of Valley Heights in the Blue Mountains (RBG Herbarium record NSW366425), but the success of any propagation, if any, is not recorded. Currently, there are no surviving propagated plants in the Gardens (T. Armstrong, pers. comm.).

Seed was collected in November 2002 by Mt Annan Botanic Gardens staff from the subpopulation Zi_10b (Laughtondale Gully Road) as part of the Seedquest NSW project. Seed has also been collected in the past from one or more populations in the Blue Mountains, but it is unrecorded whether propagation or storage, if any, was successful.

The species belongs to a family, Rutaceae, about which little is known regarding seed biology and ecology; generally it is thought that germination is difficult (Auld *et al.* 2000). The genus is a target group for research on seed viability and the requirements for successful conservation storage, and in this context *Z. involucrata* is a candidate, subject to funding, for the Seedquest NSW program being carried by RBG in partnership with the "Millennium Seedbank" program of the United Kingdom's Royal Botanic Gardens at Kew (P. Cuneo⁵, pers. comm.).

At this stage the Botanic Gardens Trust does not have, nor does it intend to collect, cutting or seed material to cover the range of geographical, morphological or genetic variability across the total population of the species (P. Cuneo, pers. comm.).

9.9 Lower North East Regional Forest Agreement

The Lower North East Regional Forest Agreement resulted in the issue of a Threatened Species Licence (TSL) to State Forests of NSW (SFNSW) as part of the Integrated Forestry Operations Approvals. Under that licence, SFNSW must meet a number of conditions that relate to surveying for or protecting *Zieria involucrata* before or during harvesting or other specified forestry activities on State forest or other Crown timber lands.

10 Management issues

The management and conservation of *Zieria involucrata* requires the development of a recovery program which considers

- (i) the factors that threaten the survival of the species;
- (ii) limits to current knowledge;
- (iii) the social, political and organisational parameters that may affect the success or otherwise of the program;
- (iv) any special knowledge or interests that indigenous people may have in the species or the measures in the plan; and
- (v) the economic factors which may influence the plan's implementation.

_

⁵ P. Cuneo, Manager - Natural Heritage, Botanic Gardens Trust, Sydney

This section discusses these issues as well as community awareness of the species; consideration of a translocation and *ex-situ* conservation program; and the ability of the species to 'recover'.

10.1 Threatening processes

The main threat to the survival of *Zieria involucrata* is inappropriate fire regimes. Other threats or potential threats include habitat loss and fragmentation due to clearing and other disturbances resulting from roadside maintenance activities, bush rock removal, weed invasion; grazing, climate change and alteration of stream hydrology.

10.1.1 Inappropriate fire regimes

"High frequency fire" is recognised as a key threatening process for many threatened plant species, populations and ecological communities under the NSW *Threatened Species Conservation Act 1995* (TSC Act). For further information about this key threatening process see the NSW Scientific Committee Determination Advice 00/06 (NSW Scientific Committee 2000b).

Several populations have probably been burnt by wildfire at least twice since the beginning of 1994. Furthermore, these wildfires have promoted community and political pressure for more frequent hazard reduction; as well, arson in such bush-urban interface areas and increased numbers of visitors to nearby conservation reserves (NSW NPWS 2001) increases the likelihood of more frequent fire impacting on populations of *Z. involucrata*.

Current knowledge about the response of Z. involucrata to fire is outlined in section 8.4. While there is considerable uncertainty about the effects of fire frequency (as well as fire intensity and seasonality) on Z. involucrata and its soil seed bank, the available evidence suggests that frequent fires will adversely impact the species. It can be reasonably assumed that frequent fire (or other) disturbances that destroy the aboveground parts of the plant and prevent seed production may lead to local extinctions of the species in the long term. This will occur if the disturbances are of a frequency that prevents the plants that germinate in response to an initial disturbance from developing to a stage where they are capable of producing seed and/or coppicing in response to a subsequent disturbance.

While the critical fire frequencies for the long-term survival of *Z. involucrata* have not yet been determined, the life-span (10-15 years), time to maximum seed production (6-10 years) and soil-seed longevity (1-2 decades) estimates (Maryott-Brown 1994a, Auld, pers. comm. and Auld *et al.* 2000, respectively) suggest that fire frequency should probably be in the range of 10-30 years.

While the lower threshold of this range is consistent with the fire interval guidelines developed by the NSW National Parks and Wildlife Service (NSW NPWS 2002) for the broad vegetation types in which Z. involucrata occurs or is likely to occur, the upper threshold is considerably lower. NSW NPWS (2002) also recommends that a period of three reproductive years should be added to the minimum fire interval for all vegetation types to allow for seed production and building of seedbank reserves. Therefore, the recommended minimum fire-free interval for Z. involucrata populations is 10 years plus an additional 3 years in each of which seed production occurs. Recurrent burning at or below the minimum threshold (i.e. several successive short intervals) is likely to lead to a critical decline if the species is sensitive to frequent disturbance; conversely repetition of long intervals may have the same effect if it is sensitive to infrequent fire (NSW NPWS 2002).

Z. involucrata is listed on the Threatened Species Hazard Reduction List (TSHRL) of the NSW Rural Fire Service's Bush Fire Environmental Assessment Code for Asset Protection and Strategic Fire Advantage Zones. Consequently, if a particular site is identified as the location of the species, or if an issuing or certifying authority (under the Rural Fires Act) determines that the species is likely to be present at a site, the mitigative actions identified in the list for the species must be incorporated as a condition of any approved bush fire hazard reduction works carried out according to the code. To ensure that these conditions are applied to Z. involucrata it is essential that the Atlas of NSW Wildlife (the source of TSHRL records) contains precise locations (better than or equal to 100 metres) for all populations of the species.

Currently, the TSHRL requires that no fire more than once every 12 years occurs in *Z. involucrata* locations. This legal requirement is inconsistent with the previous recommendation (of 10 plus 3 productive years), so it is considered that the adequacy of the mitigative conditions required to be applied to bush fire hazard reduction works under the *Bush Fire Environmental Assessment Code* should be reassessed in light of the current data and any that becomes available in the future.

Other elements of a fire regime (i.e. intensity and season) have not been considered in deriving the recommended fire interval threshold range, as sufficient data is lacking. However, some management considerations are prompted by the available knowledge.

The influence of fire intensity is two-fold, affecting mortality of the standing vegetation and post-fire germination of the seedbank. Many species, including—as discussed in sections 8.3 and 8.4— *Z. involucrata* and other Rutaceae species, require a

heat-cue for germination and show minimal recruitment after low-intensity fires (Auld *et al.* 2000). Repetition of low-intensity fires leaves these species at risk of decline and local extinction (e.g. Auld & O'Connell 1991). Fires of moderate to high fire intensity or fires of low intensity that move slowly and fully combust a high proportion of ground fuels are probably required to generate a level of heat to break seed dormancy (Maryott-Brown 1994b) and should be planned for *Z. involucrata* at appropriate intervals.

Seasonal impacts are related to pre- and post-fire climatic conditions (importantly rainfall and temperature) as well as coincidence of fire with breeding cycles. As with fire frequency, it is important that variation exists in the intensity and seasonal occurrence of fires.

The objective of promoting the persistence of *Z. involucrata*, or any other single species, must also be weighed against that of maintaining species diversity. NPWS (2002) cautions that to maintain species diversity the actual inter-fire intervals experienced at a site should be variable. Intervals constantly in the mid-range of the domain can lead to dominance of particular species at the expense of others (Keith *et al.* 2002). Greatest species diversity is maintained by ensuring variation in the length of inter-fire intervals (Morrison *et al.* 1995).

Public authorities which approve bush fire hazard reduction activities should use the biological and ecological information summarised in this recovery plan, as well as any new data that becomes available in the future, to consider the immediate and cumulative impact of such activities on *Z. involucrata*.

10.1.2 Clearing for residential or rural purposes

"Clearing of native vegetation" is listed as a key threatening process for many threatened species, populations and ecological communities under both the NSW Threatened Species Conservation Act 1995 (TSC Act) and the Commonwealth Environment Protection and **Biodiversity** Conservation Act 1999 (EPBC Act). For further information about this key threatening process see the NSW Scientific Committee Determination Advice 01/17 and the relevant Commonwealth Threatened Species Scientific Committee listing advice⁶. Clearing means not only removal or destruction of vegetation, but also encompasses the alteration of habitat causing changes to its structure and floristic composition, which may occur through road/track construction, mechanical fuel hazard Clearing of native vegetation is considered to be a threat to the survival of *Z. involucrata*. In its area of occurrence clearing has occurred over many years and continues to occur, particularly for agricultural and rural-residential development. Population growth on the northern outskirts of the Sydney metropolitan area is likely to place *Z. involucrata* in these areas under increasing pressure from such development.

Clearing may also be resulting in the fragmentation of Z. involucrata habitat, with populations and subpopulations of the species separated by severely modified or totally cleared areas. Fragmentation impacts may include the creation of small isolated populations with limited gene flow between them. leading to inbreeding depression and reduced potential to adapt to environmental change. In addition, small isolated populations may be subject to local extinction from stochastic (random) events. Fragmentation may also lead to the loss or severe modification of the interactions between Z. involucrata and other species, including those interactions - such as with pollinators - that are important for the survival of the species. The hostility of the surrounding cleared or modified environment is a major factor in limiting movement of organisms between patches. Furthermore, the physical environment within remnant patches may be altered as a result of creation of edges and associated anthropogenic influences.

All or parts of 10 populations are known to occur on private freehold property (see Table 2). Four of these populations are on properties within Baulkham Hills local government area zoned for rural uses, primarily agriculture. Populations of *Z. involucrata* on these properties are potentially threatened by clearing for agriculture or other reasons, or from other activities such as grazing.

The other six populations occur in Hornsby or Hawkesbury LGAs on private property in zones identified for some level of "environmental protection". However, even within these zones protection against destruction or disturbance of these populations is not guaranteed, as a number of different types of developments may be carried out, either with or without the consent of council. Activities or development permissible without consent include agriculture (excluding intensive agriculture, in both LGAs), utility installations (in Hawkesbury) and dwellings (in Hornsby LGA), while those which require consent include intensive agriculture, forestry, communications facilities, roads, dams and other constructions.

Clearing could also be carried on the Crown reserve (for public recreation) on which population Zi_04

reduction activities, or slashing and herbicide spraying along road verges.

⁶ see DEH website <u>www.deh.gov.au/biodiversity/threatened/ktp/clearing.html</u>

occurs and the unreserved Crown land on which population Zi_09 occurs.

Councils should consider options for rezoning such sites to afford more secure environmental protection for these populations. In addition, to mitigate both direct and indirect impacts on the species, councils should consider features which could be incorporated into the design and implementation of developments that are to be constructed upslope of, or proximate to, *Z. involucrata* sites. Vegetated buffers should be retained around *Z. involucrata* sites to maintain the integrity and health of its habitat.

Liaison with the owners of these properties is required to prevent inadvertent clearing or detrimental modification of habitat for the species. In potential habitat where *Z. involucrata* is currently unrecorded, it is important that consent and determining authorities are aware of the need for targeted survey for the species when assessing the impacts of a development. As *Z. involucrata* may only be present in very small numbers or even only in the form of soil-stored seed, the species could easily be missed during flora surveys conducted as part of the development assessment process.

In addition to directly impacting upon *Z. involucrata* through habitat loss and fragmentation, such development and associated increases in human activity can directly and indirectly affect the species by otherwise contributing to habitat degradation and modifying the environmental conditions experienced at those sites. Such impacts can result from factors including:

- increased pedestrian and vehicular access to sites, resulting in greater likelihood of trampling, rubbish and garden waste dumping, weed infestations, bush rock removal and transmission of the root-rot fungus (Phytophthora cinnamomi);
- more frequent fire because of bushfire hazard reduction works and arson;
- altered overland flows (and associated problems with sedimentation and erosion); and
- changed soil pH and nutrient levels.

These management issues are discussed in more detail in the following sections. On-going active management (including bush regeneration, fencing and liaison with residents to prevent dumping and other inappropriate activities) may be required to mitigate the indirect impacts of these threats on the species.

10.1.3 Road and utility construction and maintenance and mechanical methods of bushfire fuel hazard reduction

Some sites may be affected by mechanical methods for vegetation management or bushfire fuel hazard reduction where populations are proximate to roads, utilities and other assets.

At least two *Z. involucrata* subpopulations (Zi_10a, Zi_10b) probably occur, at least partially, on road verges managed by Hornsby Shire Council. A number of other populations (Zi_12, Zi_14, Zi_15a, Zi_15b, Zi_15c) occur on or proximate to the edges of roads or trails within several conservation areas managed by the Department of Environment and Conservation. Repeated disturbance through road maintenance activities, including grading and slashing, potentially threatens these populations (D. Beckers and S. Douglas, pers. comm.).

One population (Zi_18), possibly comprising only a single plant, occurs very close to a Telstra communications tower on a leased area of private property which may be subject to underscrubbing, slashing or other such activities that may directly or indirectly impact on the species. Another population (Zi_07) on Coopers Creek, Marramarra National Park is partially under high voltage electricity transmission lines managed by Transgrid, but it is understood that any maintenance associated with this facility does not affect the population (T. Burton⁷, pers. comm.). However, this remains to be confirmed.

It is possible that *Z. involucrata* may tolerate infrequent disturbances of this nature, but the species is unlikely to be able to survive repeated mechanical damage from mowing, slashing or grading, as discussed in section 8.4. Until further information regarding the response of the species to multiple disturbances is gained, it is important that mowing, slashing and grading are excluded from *Z. involucrata* sites and that council and utility staff and contractors responsible for planning or implementing such activities are made aware of the occurrence of the species.

The mitigative actions for *Z. involucrata* identified in the Threatened Species Hazard Reduction List (TSHRL) must be incorporated as a condition of any approved bush fire hazard reduction works carried out according to the Rural Fire Service's *Bush Fire Environmental Assessment Code for Asset Protection and Strategic Fire Advantage Zones*. Currently, the TSHRL requires that no slashing, trittering or tree removal for bush fire hazard reduction work occurs in *Z. involucrata* locations. To ensure that this condition is applied to

_

⁷ T. Burton, Ranger, Marramarra NP

Z. involucrata it is essential that the Atlas of NSW Wildlife (the source of TSHRL records) contains precise locations (better than or equal to 100 metres) for all populations of the species.

10.1.4 Grazing and other farming activities

All 10 known *Z. involucrata* populations that occur on private freehold property are in areas where the zoning allows agriculture to be carried out without the consent of council. Grazing of livestock and other non-intensive agricultural activities may also be permissible under Crown licence, or be occurring illegally, on unreserved or reserved Crown land in the vicinity of some *Z. involucrata* populations.

Grazing may impact directly on the species through grazing, or lead to degradation of vegetation structure and floristics through trampling, erosion and the spread of weeds. Land-holders may be unaware of the presence of *Z. involucrata* on their properties and any potential impacts that their activities may be having on it. Liaison with these land-holders is required to raise their awareness of the species and the potential impact of intense grazing, and to facilitate the implementation of protection measures, such as fencing to exclude livestock and machinery.

Additionally, feral goats, which were known to exist in the Laughtondale Gully Road area and northern part of Marramarra National Park (Maryott-Brown 1994b, ESP 1998), may present a threat to some populations both within and outside conservation reserves. Their management may require cooperation between the managers of Marramarra National Park, adjoining private property owners and Hornsby Council.

10.1.5 Bush rock removal

"Bush rock removal" is recognised as a key threatening process for several threatened plant species under the NSW Threatened Species Conservation Act 1995 (TSC Act). For further information about this key threatening process see the NSW Scientific Committee Determination Advice 99/25 (NSW Scientific Committee 1999) and the NPWS fact sheet 'Bushrock removal: a key threatening process' (NSW NPWS 1999). As Z. involucrata often occurs in areas where Hawkesbury sandstone outcrops or occurs as colluvium, removal of bush rock is considered to be one of the threats to the survival of Z. involucrata. Legal or illegal bush rock removal in such areas may destroy plants and degrade the habitat of the species.

Bush rock removal is prohibited from National Parks and Wildlife Service estate and requires 'lawful authority' on public land (under the *Crown*

Lands Act 1989). The Hawkesbury Local Environmental Plan prohibits bush rock removal and the Blue Mountains LEP has provisions which specifically regulate the activity.

The impact of this threat could be minimised through land-holder, neighbour and community education. Baulkham Hills and Hornsby councils could also consider including provisions regulating bush rock collection in local environmental plans.

10.1.6 Weed invasion

Weed invasion is a symptom of habitat degradation. Weeds can take the place of native species in the habitat (particularly in the understorey) and eventually change the composition and ecological function of that habitat to the detriment of native species that occur there. Weed invasion is considered to be a threatening process at several Z. involucrata sites (Zi_10a and Zi_10b along Laughtondale Gully Road; Zi 11) and in some areas of potential habitat for the species (e.g. along Marramarra Creek) (Maryott-Brown 1994b, ESP 1998, S. Douglas, pers. comm. 2004). Current levels of weed infestation are unknown, nor is it known whether they warrant remedial action. However, weeds may become an increasingly important threat to populations in catchments where rural-residential and agricultural development along ridgetops is a vector for weed species and promotes their spread through increased nutrient levels in run-off.

The management of weeds at *Z. involucrata* sites will require targeted bush regeneration efforts. These efforts should aim to restore, maintain and expand suitable habitat for the species. It is important that land managers are aware that weed control measures have the potential to impact negatively on *Z. involucrata*. Caution should be applied when using herbicides to control environmental weeds within or near the habitat *Z. involucrata*, as its tolerance to herbicides is unknown. Manual weed management methods may be more appropriate.

10.1.7 Infection by *Phytophthora cinnamomi*

"Infection of native plants by Phytophthora cinnamomi" is listed as a key threatening process for many threatened species, populations and ecological communities under both the NSW Threatened Species Conservation Act 1995 (TSC Act) and the Commonwealth Environment Protection and Biodiversity Conservation Act 1999 (EPBC Act). For further information about this key threatening process see the NSW Scientific Committee Determination Advice 02/27 (NSW Scientific Committee 2002b) and Commonwealth Threat abatement plan for dieback caused by the root-rot fungus. However, there is no

published evidence regarding the susceptibility of *Z. involucrata* to *P. cinnamomi* dieback. Nor is the distribution of *P. cinnamomi* in the area of occurrence of *Z. involucrata* known. However, it can be considered a potential threat to *Z. involucrata* due to the growing potential for spread of the pathogen because of increasing human activities on the northern outskirts of the Sydney metropolitan area.

10.1.8 Climate change

"Human-induced climate change" is listed as a key threatening process for many threatened species and ecological communities under both the NSW Threatened Species Conservation Act 1995 (TSC Act) and the Commonwealth Environment Protection and Biodiversity Conservation Act 1999 (EPBC Act). For further information about this key threatening process see the NSW Scientific Committee Determination Advice 00/24 (NSW Sceintific Committee 2000a) and the relevant Commonwealth Threatened Species Scientific Committee listing advice⁸. There is evidence that modification of the environment by humans may result in future climate change, which includes changes to the frequency of occurrence of extreme events such as droughts and fires. The apparent requirement of Z involucrata for sheltered and/or high soil moisture conditions may make this species susceptible to population decline as a result of more frequent or long-term drought, which may reduce the extent and connectivity of suitable habitat.

10.1.9 Hydrological change

Alteration to the natural flow regimes of rivers and streams is recognised as a key threatening process for several threatened plant species, populations and ecological communities under the NSW *Threatened Species Conservation Act 1995* (TSC Act). For further information about this key threatening process see the NSW Scientific Committee Determination Advice 02/12 (NSW Scientific Committee 2002a). The alteration of the water regime patterns and water quality due to agricultural and rural-residential development may facilitate establishment and spread of semi-terrestrial weed species that may impact at several sites as discussed in section 10.1.6.

10.2 Limits to current knowledge

Our ability to manage a threatened species is dependent on our knowledge of the biological and ecological requirements of that species and the circumstances that threaten population persistence. As outlined in section 8, we currently have little understanding of the reproductive biology and population ecology of *Zieria involucrata*. Greater understanding of a number of aspects will assist in the effective management of this threatened species, particularly if we are to conserve the species in the long-term. In addition, increased understanding will assist consent and determining authorities in making informed judgements as to its conservation requirements.

Systematic survey targeted in areas of likely habitat – sheltered aspects and lower slopes, for example – within the potential habitat of the species is required to obtain further information on its distribution and conservation status and better understanding of its habitat characteristics. While many of the ridgelines in the Marramarra – Maroota area have been surveyed for rare or threatened plants, survey effort has been largely absent from lower slopes and gullies of the rugged sandstone terrain (S. Douglas, pers. comm.). Such survey should occur on both national park estate and other tenures.

Future investigations should target aspects, as outlined as follows, which are relevant to the practical and long-term management of the species and its habitat. Further research for the species could include investigation of:

Demography and reproductive ecology

- the survivorship and growth patterns of seedlings and adults;
- the age at which *Z. involucrata* is capable of flowering and producing seed, the factors (e.g. plant size, plant age, time since fire) which influence flowering and fruiting, and the magnitude and variation in seed production in relation to those factors;

Seed biology and ecology

- determination of the period that the soil seed bank remains viable;
- seed dormancy and germination mechanisms, including the interactive effects of heat and smoke on breaking seed dormancy;
- dispersal mechanisms;

Disturbance ecology

- a systematic and quantitative assessment of the response of the soil seed bank to different fire regimes (frequency, intensity, seasonality);
- investigation of resprouting ability and how this might affect reproductive capability;

Genetic investigation

• genetic investigations into the degree of variability across the total range of *Z. involucrata* would improve our understanding of the relative significance of sites and the

⁸ see DEH website <u>www.deh.gov.au/biodiversity/threatened/ktp/greenhouse.html</u>

species' population structure and consequently, could inform impact assessment and recovery planning decisions.

10.3 Community awareness

An increased awareness of *Z. involucrata* is required to ensure that the species is appropriately considered in statutory environmental planning and impact assessment processes, and to facilitate the implementation of threat abatement works. The target groups for awareness raising initiatives are:

- public authorities;
- affected private landowners; and
- the general community.

Public authorities with consent, determining or environmental planning responsibilities under the EP&A Act require an understanding of the species, particularly its known locations, habitat requirements and sensitivity to impacts. Initiatives to assist these authorities in meeting their statutory obligations regarding the conservation of *Z. involucrata* habitat include:

- preparation and distribution of a species profile and environmental impact assessment guidelines; and
- inclusion of all known site locations on the DEC Atlas of NSW Wildlife.

The informed support of the private landowners whose land contains *Z. involucrata* is essential to the success of the recovery program. Liaison with affected landowners will be implemented through this recovery plan to facilitate such support.

The third target audience for awareness raising initiatives is the general community. These initiatives aim to enhance the social benefits of the recovery program and include:

- preparation of press releases to highlight the implementation of key recovery actions; and
- involvement of community members in the implementation of recovery actions.

10.4 Translocation and ex-situ conservation

10.4.1 Translocation

Translocation is defined as the deliberate transfer of plants or regenerative plant material, from an *exsitu* collection or natural population, to a location in the wild, including existing or new sites or those where the taxon is now locally extinct. It is often raised as a possible method of conserving threatened flora. The process, benefits and costs of translocation have recently been reviewed by Vallee *et al.* (2004).

Translocation requires long-term commitment, is expensive and often prone to failure. Many previous attempts at translocating threatened flora have failed for reasons which include the unsuitability of recipient sites, poor information in relation to the species biology, ecology, and genetic variation, and a lack of ongoing commitment to site maintenance and monitoring. Given the high cost and risk associated with the technique, translocation should only be considered as a last resort when all management options are inappropriate or have failed. Vallee et al. (2004) argue that resources will be more effective when directed towards conserving existing populations in-situ through habitat protection and/or habitat rehabilitation measures and through the control of threatening processes.

Translocation is not currently considered necessary for the survival of *Zieria involucrata* as the *in-situ* conservation measures proposed in this recovery plan are expected to meet the conservation needs of the species. Furthermore, primarily due to the uncertainty of success and the risks associated with translocation, the technique should not be considered by consent/determining authorities to be an appropriate means of ameliorating the impact of a development proposal on the species (Vallee *et al.* 2004). In addition, the use of translocation should not be considered as a mitigative measure when determining the potential impact of a development (i.e. translocation does not decrease the significance of an impact) (Vallee *et al.* 2004).

10.4.2 Ex-situ collection

As indicated in section 9.8, the Botanic Gardens Trust does not have, nor does it intend to collect, cutting or seed material to cover the range of geographical, morphological or genetic variability across the total population of the species.

10.5 Roles and interests of indigenous people

Zieria involucrata occurs in the areas of the Deerubbin and Metropolitan Local Aboriginal Land Councils, and in the area of interest to the Darug Tribal Aboriginal Corporation, Darug Custodian Aboriginal Corporation, Gundungurra Tribal Council Aboriginal Corporation and Blue Mountains Aboriginal Cultural Resource Centre. Most of these groups were contacted as part of the preparation of this recovery plan, and the information provided was taken into consideration in the preparation of this plan (see section 10.7.3). Implementation of recovery actions under this plan will include consideration of the role and interests of indigenous communities in the region (see section 11.5).

10.6 Ability to recover

10.6.1 Rarity

It is not known whether *Z. involucrata* is naturally uncommon or whether it has suffered minor or substantial declines in population size. At the time the species was listed as endangered under the TSC Act, not more than 15 extant populations of the species were known. However, a further eight populations have subsequently been discovered. The rugged and isolated nature of much of its range makes survey difficult and costly, but it is highly likely that further populations are present within its known area of occurrence.

10.6.2 Viability

The viability of a species can be broadly defined as the ability of that species to be self-replacing in nature. There is currently little information as to the viability of the *Z. involucrata* populations identified in this recovery plan. In the absence of a detailed assessment demonstrating otherwise (and including consideration of the potential *Z. involucrata* soil seedbank), all *Z. involucrata* populations and sites should be assumed to be viable.

10.6.3 Likelihood of recovery

"Recovery" of *Z. involucrata* is defined in the TSC Act as "to promote the species to a position of viability in nature", by ensuring its continued and long-term survival in the wild. The explicit performance goal of this plan is to at least maintain, and if possible improve, the current conservation status of *Z. involucrata* (as endangered) and prevent its decline to a less desirable one (i.e. presumed extinct). The actions in this recovery plan are focused on protecting and maintaining known populations *in situ* across the species' natural range. The likelihood of achieving this recovery objective is high provided these actions are implemented, reviewed and amended as required.

10.7 Social and economic consequences and cultural issues

10.7.1 Social consequences

Negative social impacts are not envisaged as the implementation of the recovery plan is not expected to affect public land usage to any great extent, and modification of private land management patterns will occur at the land manager's discretion. Continued liaison with the local community, affected land-holders and public authorities will address and minimise any unforeseen negative social impacts arising from the implementation of this plan.

Indeed, it is expected that the implementation of this recovery plan will have positive social impacts on the local communities involved and, in particular, on the owners and managers of *Z. involucrata* habitat. The implementation of recovery actions (including site monitoring and surveys) will provide benefits to the environment and/or enhance the general well being of the community and individuals involved.

Increased awareness regarding the conservation of threatened species in a rural setting will encourage recognition amongst land-holders of the value of remnant vegetation and their responsibility for habitat management. Personal and regular contact with land-holders and local community groups is a key strategy to achieving this.

10.7.2 Economic consequences

The economic consequences of this recovery plan comprise costs that are associated with its implementation. This includes the costs associated with on-ground habitat management, conducting biological research and monitoring, community education and participation, and on-going coordination of the reference group. These costs can be off-set and minimised by:

- implementing a long-term strategic framework for managing the species and its habitat;
- maintaining accurate information on the distribution and status of sites;
- adopting a cooperative approach to management by involving the relevant land managers and the local community; and
- seeking funds from external sources.

The improved environmental impact assessment resulting from mechanisms established in this recovery plan will assist consent and determining authorities to meet their statutory responsibilities. The production of this recovery plan will decrease the costs associated with collating available information on *Z. involucrata* when undertaking impact assessment.

Substantial economic consequences may result where the species' conservation requirements prevent or restrict the use of land that is currently identified for mineral extraction, agriculture or urban development. These consequences will be identified and addressed by statutory environmental impact assessment processes.

10.7.3 Cultural Issues

Plants of the species were used in bush medicine by indigenous people, though more detail on how the plants were used is not available (Des Dyer, Darug Tribal Aboriginal Corporation, pers. comm.). However, medicinal use of the plant is likely to have included the use of aromatic oils in the

foliage, given the importance of such oils in Aboriginal medicine (Low 1990).

10.8 Biodiversity benefits

The conservation and study of *Zieria involucrata* will benefit other threatened species that share the same habitat, particularly *Asterolasia elegans*, a species listed as endangered at state and national levels, and other rare or threatened plant species such as *Boronia fraseri* and *Platysace clelandii*, and the threatened fauna *Pseudophryne australis* (red-crowned toadlet) and *Heleioporus australiacus* (giant burrowing frog) which have been found at some *Z. involucrata* sites (ESP 1998).

Increased awareness of *Z. involucrata* resulting from the implementation of this recovery plan will raise the profile in the community of all threatened species. This in turn will lead to greater opportunities for the conservation of threatened species and increased protection of biodiversity.

11 Proposed recovery objectives, actions and performance criteria

This plan includes six recovery objectives that will each contribute to achieving the overall goal of maintaining or improving the current conservation status of *Z. involucrata*. These objectives are to:

- conserve Z. *involucrata* using land-use and conservation planning mechanisms;
- implement a survey and monitoring program that will provide information on the extent, viability and habitat of *Z. involucrata*;
- identify and minimise the operation of threats at sites where *Z. involucrata* occurs;
- provide public authorities and the community with information that assists in conserving the species;
- raise awareness of the species and involve the community in the recovery program; and
- promote research that will assist future management decisions.

Specific recovery actions and performance criteria follow.

11.1 Recovery objective 1: Conserve Z. involucrata using landuse and conservation planning mechanisms

A high proportion of *Z. involucrata* sites occur on freehold land or public land that is not managed primarily for conservation purposes. This objective aims to increase the legislative protection afforded to these sites through the following mechanisms:

 conservation agreements and covenants under the NPW Act and Conveyancing Act 1919;

- joint management agreements and property management plans under the *Threatened Species Conservation Act*,
- property vegetation plans under the *Native Vegetation Act* and catchment action plans under the *Catchment Management Authorities Act* 2003;
- environmental planning instruments under Part 3 of the EP&A Act and development standards;
- classification of land as community land under the Local Government Act and subsequent consideration of the species in plans of management for such land;
- environmental impact assessment under the EP&A Act; and
- consideration of a critical habitat declaration under the TSC Act.

Action 1.1a: The DEC Environment Protection and Regulation Division (DEC EPRD) or Parks and Wildlife Division (PWD) will advise private land-holders of the presence of Z. involucrata on their land and of the opportunities and advantages of entering into conservation agreements or other covenants.

Action 1.1b: The DEC Environment Protection and Regulation Division (DEC EPRD) or DEC Parks and Wildlife Division (PWD) will advise relevant public authorities and public utilities (e.g. Telstra) of the presence of Z. involucrata on lands under their control or management and provide advice on modifications that may need to be made to maintenance procedures to ensure sites of the species are not adversely affected by maintenance activities.

Performance Criterion 1.1: Within six months of the implementation of this recovery plan, all land owners and managers of land supporting Z. involucrata will be notified by DEC EPRD or PWD, of the presence of the species, and private land-holders will be advised of the advantages of entering into a conservation agreement or covenant.

Action 1.2: The Department of Infrastructure Planning and Natural Resources (DIPNR) will refer to this recovery plan and its objectives and any future advice from DEC regarding the distribution, habitat, biology and ecology of and threats to the species, when preparing any new relevant EPIs or reviewing any existing EPIs.

Performance Criterion 1.2: Each relevant environmental planning instrument by DIPNR is prepared or reviewed in accordance with this action.

Action 1.3: Councils will refer to this recovery plan and its objectives and any future advice from the DEC regarding the distribution, habitat,

biology and ecology of and threats to the species, when preparing any new relevant local environment plans (LEPs) and development control plans (DCPs), or reviewing any existing LEPs or DCPs.

Councils should consider the options for rezoning such sites to afford more secure environmental protection for these populations. In particular, Baulkham Hills Shire Council should consider revising the zoning of Crown reserve 88000, also known (by Council) as Reserve No.561.

In addition, to mitigate both direct and indirect impacts on the species, councils should consider features which could be incorporated as development controls into the design and implementation of developments that are to be constructed upslope of, proximate to, or between *Z. involucrata* sites. Sufficient vegetated buffers should be retained around and between *Z. involucrata* sites to maintain the integrity and connectivity of its habitat.

This action should also include consideration by councils of the inclusion in local environmental plans of provisions regulating bush rock collection.

Performance Criterion 1.3: Each relevant local environment plan and development control plan is prepared or reviewed in accordance with this action.

Action 1.4: DEC Environment Protection and Regulation Division (EPRD) will liaise with the Department of Lands regarding reviews of the status of Crown lands on which populations of Z. involucrata occur, with a view to reserving them primarily for environmental protection.

Relevant Crown land on which *Z. involucrata* is currently known to occur is:

- Unreserved Crown land (no proper title description) in the former Maroota State Forest (population Zi_09). This area is under the control of the Department of Lands, but is currently subject to an Aboriginal land claim by the Deerubbin LALC.
- Crown reserve 88000 for public recreation, on Wisemans Ferry Road, South Maroota (population Zi_04). This area of Crown land is under the control of Baulkham Hills Shire Council.

Such reviews should include a land assessment in accordance with Part 3 of the *Crown Lands Act 1989* and consideration of the preparation of a plan of management for the reserve. This action could be carried out in conjunction with Action 3.5.

Performance Criterion 1.4: The Department of Lands reviews the current reservations of Crown lands supporting Z. involucrata populations, with

a view to reserving it primarily for environmental protection, within 3 years of adoption of this recovery plan.

Action 1.5: DEC will consider the need for declaration of critical habitat by the fifth year of implementation of this recovery plan.

Performance Criterion 1.5: **DEC** will consider the need for and prepare a submission to the Minister regarding declaration of critical habitat by the fifth year of implementation of this recovery plan.

11.2 Recovery objective 2: Implement a survey and monitoring program

Action 2.1: DEC Environment Protection and Regulation Division (EPRD) will coordinate surveys to assess the size, characteristics and conservation status of and threats to known Z. involucrata populations and habitats.

Performance Criterion 2.1: Surveys of all known Z. involucrata populations carried out and documented within three years, subject to landholder approval.

Action 2.2: DEC Environment Protection and Regulation Division (EPRD) and DEC Parks and Wildlife Division (PWD) to conduct surveys of potential habitat on public or private lands.

Performance Criterion 2.2: At least one survey within potential habitat to be conducted annually for Z. involucrata.

Action 2.3: DEC Environment Protection and Regulation Division (EPRD) will design and facilitate a monitoring program that will enable long-term monitoring of the population dynamics and viability of selected Z. involucrata populations.

Performance Criterion 2.3: A long-term monitoring program to be designed by year three and implemented by year five, following adoption of this recovery plan.

11.3 Recovery objective 3: Identify and minimise the threats operating at sites where the species occurs

Actions under this objective aim to identify and manage these threats through the implementation of appropriate *in situ* threat abatement measures in accordance with management plans and site management statements.

Action 3.1: DEC Parks and Wildlife Division (PWD) and Environment Protection and Regulation Division (EPRD) will prepare site management statements for each known Z. involucrata population located on DEC estate or

on land that becomes subject to a conservation agreement.

The DEC Parks and Wildlife Division (PWD) and Environment Protection and Regulation Division (EPRD) will assess the condition and document the fire and management history of all sites that are located on DEC estate or on land that becomes subject to a conservation agreement. For each site DEC will subsequently prepare a site management statement (based on the guide in Appendix 3) that details the specific threat abatement measures required and a timetable to implement these measures.

Performance Criterion 3.1: DEC PWD and EPRD will prepare site management statements for all sites located on DEC estate or on land that becomes subject to a conservation agreement within three years of the adoption of this recovery plan.

Action 3.2: DEC PWD will consider and incorporate Z. involucrata recovery objectives into reserve fire management strategies and district bush fire management plans. DEC PWD will also consider and incorporate Z. involucrata recovery objectives into the asset management system for sites where Z. involucrata occurs along trails on DEC estate.

Performance Criterion 3.2: **DEC PWD considers** and incorporates **Z. recovery** objectives into each relevant reserve fire management strategy, district bush fire management plan and the asset management system.

Action 3.3: DEC Environment Protection and Regulation Division (EPRD), in consultation with land-holders, will prepare site management statements for Z. involucrata sites located on freehold land.

DEC Environment Protection and Regulation Division (EPRD), in consultation with land-holders, will assess the condition of sites located on freehold land and prepare site management statements that detail the specific threat abatement measures required at those sites.

Performance Criterion 3.3: Site management statement prepared, subject to land-holder approval, for each site on freehold land, within three years of the adoption of this recovery plan.

Action 3.4: DEC Environment Protection and Regulation Division (EPRD) will encourage and assist land-holders to seek funding for and carry out threat abatement measures for Z. involucrata on private property in accordance with the site management statements prepared under Action 3.3.

Performance Criterion 3.4: Funding secured and threat abatement measures for relevant sites

implemented in accordance with site management statements within five years, subject to land-holder approval.

Action 3.5: DEC Environment Protection and Regulation Division (EPRD) will liaise with the Department of Lands, the Deerubbin Local Aboriginal Land Council and relevant Councils regarding the preparation and implementation of site-specific protection measures for each Z. involucrata population on Crown land.

Relevant Crown land on which *Z. involucrata* is currently known to occur is:

- Unreserved Crown land (no proper title description) in the former Maroota State Forest (population Zi_09). This area is under the control of the Department of Lands, but is currently subject to an Aboriginal land claim by the Deerubbin LALC.
- Crown reserve 88000 for public recreation, on Wisemans Ferry Road, South Maroota (population Zi_04). This area of Crown land is under the control of Baulkham Hills Shire Council.
- possibly two locations on Crown road reserve along Laughtondale Gully Road in Hornsby LGA (subpopulations Zi_10a and Zi_10b). This Crown road reserve is under the control of Hornsby Shire Council.

However, the species may be found at other sites in the future.

Planning and implementation of such measures should occur with reference to this recovery plan and any future advice provided by DEC regarding the biology and ecology of and threats to the species. Site-specific information to be incorporated into these plans should be guided by that outlined in Appendix 3 and should include:

- population numbers, condition and location details;
- an assessment of existing and potential threats to *Z. involucrata* at the site;
- measures to be implemented to address these threats;
- description of procedures that ensures that construction, maintenance and other staff and contractors are made aware of the location of *Z. involucrata* plants and the measures to be taken to manage them;
- measures to manage habitat for the species;
- a program to monitor and evaluate the effectiveness of the proposed identification, protection and regeneration measures.

Performance Criterion 3.5: Preparation of sitespecific protection measures for each currently known Z. involucrata population on Crown land within three years of the adoption of this recovery plan. Site-specific protection measures for populations subsequently found on Crown land to be prepared and implemented within three years from notification of the presence of the population.

Action 3.6: Councils, the Department of Infrastructure Planning and Natural Resources (DIPNR) and other consent or determining authorities will assess developments and activities with reference to this recovery plan, environmental impact assessment guidelines and any future advice from DEC regarding the distribution, habitat, biology and ecology of and threats to the species.

Environmental impact assessment guidelines, provided in Appendix 2, will be updated periodically. There may be a need for targeted survey for the species when assessing the impact of a development, including survey within potential habitat of Z. involucrata where the species is currently unrecorded. Features to mitigate both direct and indirect impacts on the species could be incorporated into the design and control of developments that are to be constructed upslope of, or proximate to, Z. involucrata sites. Sufficient vegetated buffers should be retained around sites containing Z. involucrata sites to maintain the integrity of its habitat. The extent and design of the buffers required to achieve this will be site-specific, depending on factors such as aspect and slope, drainage patterns and adjacent land uses.

Performance Criterion 3.6: Each relevant development or activity is assessed with reference to this recovery plan, the environmental impact assessment guidelines and any future advice from DEC regarding the distribution, habitat, biology and ecology of and threats to the species.

11.4 Recovery objective 4: Provide public authorities and the community with information that assists in conserving the species

The prompt and effective distribution of information on *Z. involucrata* and its habitat is an important component of ensuring that the conservation requirements of the species are appropriately considered in land-use planning decisions. Actions under this objective use the following mechanisms to aid the dissemination of information about the species:

- verification and distribution of accurate location records to relevant parties
- preparation of potential habitat model, species profiles and environmental impact assessment guidelines.

Action 4.1: DEC Environment Protection and Regulation Division (EPRD) will update the Atlas

of NSW Wildlife dataset and ensure that verified Z. involucrata records are entered with precise georeferences (better than or equal to 100 metres).

Performance Criterion 4.1: Precise location records from the Atlas of NSW Wildlife are made available to relevant authorities within four months of verification or discovery.

Action 4.2: Approval and certifying authorities (including authorities that issue or certify bush fire hazard reduction certificates) will incorporate updated Atlas of NSW Wildlife data into relevant datasets (including the Threatened Species Hazard Reduction List of the Bush Fire Environmental Assessment Code) and distribute it to appropriate officers.

Performance Criterion 4.2: Updated Atlas of NSW Wildlife data is incorporated and used by approval and certifying authorities in decision making.

Action 4.3: DEC Environment Protection and Regulation Division (EPRD) will model potential habitat using the most recent dataset of Z. involucrata records.

Modelled habitat will improve targeting of new surveys for the species to appropriate habitats.

Performance Criterion 4.3: Z. involucrata potential habitat is re-modelled and mapped.

Action 4.4: DEC EPRD will update the species profile and environmental impact assessment guidelines for the species to incorporate information acquired during the implementation of this recovery plan

Performance Criterion 4.4: Species profile and environmental impact assessment guidelines for the species updated as required and made publicly available.

Action 4.5: DEC Environment Protection and Regulation Division (EPRD) and the NSW Rural Fire Service will review the mitigative conditions for Z. involucrata in the Threatened Species Hazard Reduction List of the Bush Fire Environmental Assessment Code.

DEC and RFS will use available biological and ecological information to reassess the immediate and cumulative impact of bush fire hazard reduction works on *Z. involucrata* and the adequacy of the mitigative conditions in the Threatened Species Hazard Reduction List.

Performance Criterion 4.5: The mitigative conditions for Z. involucrata on the Threatened Species Hazard Reduction List TSHRL reviewed in year 4 or 5 of the implementation of this recovery plan.

Action 4.6: Public authorities will inform the DEC EPRD of decisions that may affect Z. involucrata or its habitat.

Public authorities will inform DEC EPRD if planning or development decisions are made that may affect *Z. involucrata* or its habitat. This includes information on decisions that protect habitat, as well as those that lead to a reduction in habitat and/or individuals. For the purposes of this action public authorities are taken to include the following:

- the NSW Department of Infrastructure, Planning and Natural Resources
- Blue Mountains City Council
- Baulkham Hills Shire Council
- Hawkesbury City Council
- Hornsby Shire Council
- the NSW Department of Lands
- the NSW Rural Fire Service.

The Rural Fire Service will implement this action, with respect to bush fire hazard reduction, by ensuring that there is adequate access by DEC EPRD to temporal and spatial data from the Bushfire Risk Information Management System (BRIMS).

Performance Criterion 4.6: **DEC EPRD informed** of all decisions that affect the species or its habitat.

11.5 Recovery objective 5:

Raise awareness of the species and involve the community in the recovery program

In order to enhance the social benefits of the recovery program for *Z. involucrata* and assist in its implementation, actions under this objective aim to raise awareness of the recovery plan and involve the community in its implementation.

Action 5.1: DEC Environment Protection and Regulation Division (EPRD) or DEC Parks and Wildlife Division (PWD) will consult with the Deerubbin and Metropolitan Local Aboriginal Land Councils, the Darug Tribal Aboriginal Corporation, Darug Custodian Aboriginal Corporation, Gundungurra Tribal Council Aboriginal Corporation and Blue Mountains Aboriginal Cultural Resource Centre, and, if identified, other interested Aboriginal groups or individuals to seek special knowledge about Z. involucrata and to consider of the roles and interests of indigenous communities in the region.

Performance Criterion 5.1 DEC EPRD or PWD will consult with these parties within the first year of implementation of this recovery plan.

Action 5.2: DEC Environment Protection and Regulation Division (EPRD), DEC Parks and Wildlife Division (PWD) and councils that manage land that supports Z. involucrata will raise awareness of, and encourage community involvement in, the recovery program.

Under this action, the DEC EPRD, DEC PWD, Baulkham Hills Shire and Hornsby Shire councils will raise awareness of the recovery program among the community, and will encourage involvement in the implementation of recovery actions, including survey, monitoring and bush regeneration. One way this action may be facilitated by councils is through the formation of "friends" groups for relevant council-managed reserves. DEC will also distribute information about the Z. involucrata recovery program to affected land-holders, public authorities, community groups and interested individuals.

Performance Criterion 5.2: Active community involvement in the implementation of recovery actions occurs at least once a year.

Action 5.3: The DEC Environment Protection and Regulation Division (EPRD) and DEC Parks and Wildlife Division (PWD) will assist community groups and local government in preparing funding applications to undertake recovery for Z. involucrata.

Community groups, if provided adequate funding and appropriate support, would be able to assist in the implementation of threat abatement works (Recovery objective 3).

Performance Criterion 5.3: At least one funding application prepared annually by community group and/or local government to undertake threat abatement works within the habitat of Z. involucrata.

11.6 Recovery objective 6: Promote investigations into the

Promote investigations into the ecology and biology of the species in order to provide information to assist future management decisions

As outlined in section 10.2, there are a number of potential research questions that could assist in the management of *Z. involucrata*. However, given the absence of funds to conduct this research, this plan advocates the promotion of potential research questions rather than funding the research in itself.

Action 6.1: DEC Environment Protection and Regulation Division (EPRD) to promote potential research projects as identified in this recovery plan.

The EPRD will liaise with tertiary and other research institutions to encourage and facilitate research into the species consistent with the priorities outlined in section 10.2.

Performance Criterion 6.1: All universities and other research institutions within the Newcastle,

Central Coast and Sydney areas contacted regarding potential research areas by the end of the second year following implementation of this recovery plan.

Action 6.2: DEC Botanic Gardens Trust will consider Z. involucrata as a candidate, as part of the SeedQuest NSW program, for research on seed viability and the requirements for successful conservation storage.

Performance Criterion 6.2: Z. involucrata formally considered by Mt Annan Botanic Gardens for research in the SeedQuest NSW program.

12 Implementation

The cost to implement the plan is approximately \$118,000 over five years, plus as yet undetermined costs for planning and implementing on-site management on private and Crown lands as these costs are yet to be determined. Of this total, approximately \$82,000 is expected to be provided as in-kind contributions by the Department of Environment and Conservation with an additional \$36,000 required to implement actions that are currently unfunded. Additional funds will be sought from sources including the Natural Heritage Trust, Environment Trust, industry sponsors, the NSW State Biodiversity Program, Threatened Species Network, Threatened Species Appeal and DEC annual provisions for implementation of threatened species programs.

Table 4 details the costs and identifies the parties responsible for the implementation of specific recovery actions.

13 Preparation details

This recovery plan was prepared by Nick Corkish and finalised by Sarah Burke of the Department of Environment and Conservation (NSW), Metropolitan Branch, Biodiversity Conservation Section, with the advice and assistance of those acknowledged at the front of this plan. This plan supersedes a recovery plan prepared by Kylie Maryott-Brown (1994b) under the Commonwealth Endangered Species Protection Act 1992.

14 Review date

This Recovery Plan is to be formally reviewed and updated by the Department of Environment and Conservation (NSW) five years from the date of its publication.

Table 4: Estimated costs, funding source and responsible parties for implementing the actions identified in the Zieria involucrata recovery plan

Action	Action description	Priority	Responsible party	DEC fund source	Cost estimate (\$/year)					Total Cost (\$)
					Yr 1 2004-05	Yr 2 2005-06	Yr 3 2006-07	Yr 4 2007-08	Yr 5 2008-09	
1.1	Notification of land-holders	1	DEC (EPRD), DEC (PWD)	DEC in-kind	1400	-	-	-	-	1400
1.2	Preparation/review of EPIs	1	DIPNR	-	#	#	#	#	#	-
1.3	Preparation/review of LEPs and DCPs	1	BHSC, BMCC, HCC, HSC	-	#	#	#	#	#	-
1.4	Liaison re review of Crown land reservations	2	DEC (EPRD) with Lands	DEC in-kind	√ (Action 3.5)	√ (Action 3.5)	√ (Action 3.5)	-	-	*
1.5	Critical habitat consideration	2	DEC (EPRD)	DEC in-kind	-	-	-	-	1100	1100
2.1	Surveys of known populations	1	DEC (EPRD)	Unsecured	6000	6000	6000	-	-	18000
2.2	Targeted survey within potential habitat	1	DEC (EPRD), DEC (PWD)	Unsecured	2100	2100	2100	2100	2100	10500
2.3	Design and implement monitoring program	1	DEC (PWD) & DEC (EPRD)	DEC in-kind	5000	5000	4000	4000	4000	22000
3.1	Site management statements for DEC estate	1	DEC (PWD) & DEC (EPRD)	DEC in-kind	5000	5000	5000			15000
3.2	Consideration in reserve fire management strategies & district bush fire management plans		DEC (PWD)	DEC in-kind	#	#	#	#	#	-
3.3	Site management statements for private property	1	DEC (EPRD)	Unsecured	1800	1800	1800	-	-	5400
3.4	Threat abatement funding assistance for private property sites	1	DEC (EPRD)	Unsecured	*	*	*	*	*	*
3.5	Liaison re site-specific protection measures for populations on Crown land	1	DEC (EPRD) with Lands, BHSC, BMCC, HCC, HSC & Deerubbin LALC	DEC in-kind -	1400	1400	1400	*	*	4200 *
3.6	Environmental impact assessment	1	BHSC, BMCC, HCC, HSC, DIPNR, Lands	-	#	#	#	#	#	-
4.1	Verify, update & distribute location records	1	DEC (EPRD)	DEC in-kind	1800	700	700	700	700	4600
4.2	Obtain & distribute updated location records	1	BHSC, BMCC, HCC, HSC, Lands & RFS	-	#	#	#	#	#	-
4.3	Model potential habitat	1	DEC (EPRD)	Unsecured	2100	1	-	-		2100
4.4	Update species profiles and EIA guidelines	1	DEC (EPRD)	DEC in-kind	-	-	-	1100	-	1100
4.5	Review Threatened Species Hazard Reduction List conditions	2	DEC (EPRD)	DEC in-kind	-	-	-	-	1100	1100
4.6	DEC informed of planning decisions	2	BHSC, BMCC, HCC, HSC, DIPNR, Lands & RFS	-	#	#	#	#	#	-
5.1	Consultation with Aboriginal interests	1	DEC (EPRD), DEC (PWD)	Unsecured	2100	2100	2100	2100	2100	10500
5.2, 5.3	Community awareness & involvement	2	DEC (EPRD), DEC (PWD), BHSC, BMCC, HCC, HSC	DEC in-kind	3500	3500 *	3500 *	3500	3500	17500 *
6.1	Promote research	2	DEC (EPRD)	DEC in-kind	700	700	700	700	700	3500
6.2	Consider as subject for SeedQuest program	2	DEC (BGT)	DEC in-kind	#	#	#	#	#	-
Total costs	<u> </u>			Unsecured	12000	9900	9900	2100	2100	36000
				DEC in-kind	20900	18400	18500	12100	13200	82000
				TOTAL	32900	28300	28400	14200	15300	118000

Key to abbreviations, terms and symbols in costing table:

BGT – DEC Botanic Gardens Trust, **BHSC** – Baulkham Hills Shire Council; **BMCC** – Blue Mountains City Council, **DEC** – Department of Environment and Conservation (NSW), **DIPNR** – Department of Infrastructure Planning and Natural Resources, **EPRD** – DEC Environment Protection & Regulation Division, **HCC** – Hawkesbury City Council, **HSC** – Hornsby Shire Council, **Lands** – Department of Lands (NSW), **PWD** – DEC Parks & Wildlife Division, **RFS** –Rural Fire Service NSW, **SFNSW** – State Forests of NSW.

Priority rankings: 1 - Action critical to meeting plan objectives, 2 - Action contributing to meeting plan objectives, 3 - Desirable but not essential action.

DEC in-kind funds represent the salary component of permanent DEC staff and recurrent resources. Salary for in-kind contributions is calculated at \$350 per day, which includes officer salary and oncosts, provision of office space, vehicles, administration support and staff management. **Unsecured** funds will be sought from sources including DEC annual operational provisions for the implementation of threatened species programs, the Natural Heritage Trust, Environmental Trust, industry sponsors, the NSW State Biodiversity Program, Threatened Species Network, Threatened Species Appeal and DEC annual provisions for implementation of threatened species programs.

- Cost of action is negligible or action is a statutory responsibility of the responsible party; $\sqrt{\ }$ - No additional costs (included in the cost of other actions); * - Amount to be determined by the responsible party.

15 References

- Armstrong J.A. (2002) The genus <u>Zieria</u> (Rutaceae): a systematic and evolutionary study. *Australian Systematic Botany* 15(3): 277–463.
- Armstrong J.A. & Harden, G.J. (2002) 'Zieria'. *In* Flora of New South Wales, Vol 2, Revised edition, ed. G.J.Harden. NSW University Press, Sydney.
- Auld, T.K. (2001) The ecology of the Rutaceae in the Sydney region of south-eastern Australia: poorly known ecology of a neglected family. *Cunninghamia* 7: 213-239.
- Auld, T. D. and O'Connell, M. A. (1991) Predicting patterns of post-fire germination in 35 eastern Australian Fabaceae. Australian Journal of Ecology 16: 53-70.
- Auld, T.K., Keith, D.A. and Bradstock, R.A. (2000) Patterns in longevity of soil seedbanks in fire-prone communities of south-eastern Australia. *Australian Journal of Botany* 48: 539-548.
- Bell, S., Vollmer, J. & Gellie, N. (1993). Yengo National Park and Parr State Recreation Area: for use in fire management. Unpublished report for the NSW National Parks and Wildlife Service.
- Benson, D. & Howell, J. (1994). The natural vegetation of the Sydney 1:100 000 map sheet. *Cunninghamia* 3(4): 677-787.
- Bentham, G. (1863). Flora Australiensis: a description of the plants of the australian territory, by George Bentham, assisted by Ferdinand Mueller, Vol. 1. Lovell Reece & Co.: London.
- Bradstock R.A. & Auld T.D. (1995) Soil temperatures during bushfires in relation to fire intensity: consequences for legume germination and fire-management in south-eastern Australia. *Journal of Applied Ecology* 32: 76-84.
- Briggs, J.D. & Leigh, J.H. (1996). *Rare or threatened Australian plants*. 1995 revised edition. CSIRO Publishing, Collingwood.
- Chapman, G.A., Murphy, C.L., Tille, P.J., Atkinson, G. & Morse, R.J. (1989) *Soil landscapes of the Sydney 1:100 000 sheet.* Map. Soil Conservation Service of NSW, Sydney.
- Edwards, K. (1979) Rainfall in New South Wales with special reference to soil conservation, Technical Handbook No. 3. Soil Conservation Service of NSW, Sydney.
- ESP Ecological Surveys & Planning Pty Ltd (1998) Hornsby Shire Threatened Biota Management Plan. Unpublished report for Hornsby Shire Council.

- Harden, G.J. (ed.) (1990) Flora of New South Wales, Vol 1. NSW University Press, Sydney.
- Hazelton, P.A., Bannerman, S.M. & Tille, P.J.(1989) Soil landscapes of the Penrith 1:100 000 sheet. Report. Soil Conservation Service of NSW, Sydney.
- Hogbin, P. (2002) Review of the Threatened Species Conservation Act flora schedules: recommendations to the scientific committee. Final summary report December 2002. Unpublished.
- IUCN (1994). *IUCN Red List Categories*. IUCN Species Survival Commission, Kew.
- Keith, D.A., Chalson, J.M. & Auld, T.D. (1997) Assessing the status of threatened plants: a new methodology and an application to the vascular flora of New South Wales. Final Report to Environment Australia, Endangered Species Program Project No. 450.
- Keith, D. A., Williams, J. E. & Woinarski, J. C. Z. (2002) "Fire management and biodiversity conservation: key approaches and principles", pp. 401-428 in Bradstock, R.A., Williams, J.E. & Gill, A.M. (eds) *Flammable Australia. The Fire Regimes and Biodiversity of a Continent*, Cambridge University Press, Cambride.
- King, D.P. (1994) *Soil landscapes of the Katoomba* 1:100 000 sheet. Map. Department of Conservation and Land Management, Sydney.
- Lembit, R.S. (2002). Vegetation Survey of Marramarra National Park, Muogamarra Nature Reserve and Maroota Historic Site. Report for Sydney North Region. NSW National Parks and Wildlife Service, Mt Colah.
- Low, T. (1990). Bush medicine: a pharmacopoeia of natural remedies. Angus and Robertson, North Ryde, NSW.
- McInnes, S.K. (1997a) Soil landscapes of the St Albans 1:100 000 sheet. Map. Department of Conservation and Land Management, NSW.
- McInnes, S.K. (1997b) *Soil landscapes of the St Albans 1:100 000 sheet.* Report. Department of Conservation and Land Management, NSW.
- Maryott-Brown, K. (1994a) Conservation research statement for Zieria involucrata. Australian Nature Conservation Agency Endangered Species Program Project No. 371/7.
- Maryott-Brown, K. (1994b) Recovery plan for Zieria involucrata. Australian Nature Conservation Agency Endangered Species Program Project No. 371/7.
- Maryott-Brown, K. and Wilks, D. (1993). Rare and endangered plants of Yengo National Park and adjacent areas. Unpublished report for the NSW National Parks and Wildlife Service.

- Morley, B.D. & Toelken, H.R. (1983). *Flowering Plants in Australia*. Rigby, NSW.
- Morrison, D. A. Cary, G. J. Pengelly, S. M. Ross,
 D. G. Mullins, B. J. Thomas, C. R. & Anderson,
 T. S. (1995) Effects of fire frequency on plant species composition of sandstone communities in the Sydney region: inter-fire interval and time-since-fire. *Australian Journal of Ecology* 20: 239-247.
- Murphy, C.L. & Tille, P.J. (1993) Soil landscapes of the Gosford Lake Macquarie 1:100 000 sheet. Map. Department of Conservation and Land Management, NSW.
- NSW NPWS (1999) Bushrock removal: a key threatening process. NPWS Fact Sheet.
- NSW NPWS (2001) Yengo National Park and Parr State Recreation Area draft plan of management. NSW National Parks & Wildlife Service.
- NSW NPWS (2002) Fire interval guidelines for broad vegetation types. Unpublished report prepared by the NSW National Parks & Wildlife Service.
- NSW Scientific Committee (1999) Final determination to list 'Bushrock removal' on Schedule 3 of the TSC Act.
- NSW Scientific Committee (2000a) Final determination to list 'Anthropogenic climate change' on Schedule 3 of the TSC Act.
- NSW Scientific Committee (2000b) Final determination to list 'High frequency fire resulting in the disruption of life cycle process in plants and animals and loss of vegetation structure and composition' on Schedule 3 of the TSC Act.
- NSW Scientific Committee (2001) Final determination to list 'Clearing of native vegetation as a key threatening process' on Schedule 3 of the TSC Act.
- NSW Scientific Committee (2002a) Final determination to list 'Alteration to the natural flow regimes of rivers and streams and their floodplains and wetlands' on Schedule 3 of the TSC Act.
- NSW Scientific Committee (2002b) Final determination to list 'Infection of native plants by Phytophthora cinnamomi' on Schedule 3 of the TSC Act.
- NSW Scientific Committee (2002c) "Final determination to list *Zieria involucrata* as an Endangered species" in *NSW Sceintific Committee Determination Advice* 02/27, 13 Dec 2002.
- Robinson, M. V. (1999) Section 5A Assessment of the Endangered *Zieria granulata* at the

- proposed North Kiama By-pass. Unpublished report prepared for the NSW Roads and Traffic Authority Southern Region.
- Smith P. and Smith J. (1990a). *Hornsby Shire Bushland Survey*. Report for Hornsby Shire Council. P & J Smith Ecological Consultants, Blaxland.
- Smith P. and Smith J. (1990b). Vegetation and fauna of Berowra Valley Bushland Park. Report for Hornsby Shire Council. P & J Smith Ecological Consultants, Blaxland.
- Tindall, D., Pennay, C., Tozer, M.G., Turner, K. & Keith, D.A. (2005). Native vegetation map report series. No. 4. Araluen, Batemans Bay, Braidwood, Burragorang, Goulburn, Jervis Bay, Katoomba, Kiama, Moss Vale, Penrith, Port Hacking, Sydney, Taralga, Ulladulla, Wollongong. NSW Department of Environment and Conservation and NSW Department of Infrastructure, Planning and Natural Resources, Sydney.
- Vallee, L. Hogbin, T., Monks, L., Makinson, B., Matthes, M. and Rosetto, M. (2004). Guidelines for the translocation of threatened plants in Australia. Second Edition. Australian Network for Plant Conservation, Canberra.

Appendix 1: Zieria involucrata location details and population-specific information

This table does not include exact location details for populations of Zieria involucrata, given concerns that this may compromise its conservation. Public authorities, land managers, or others with reasonable need for the data may request this information from the Biodiversity Conservation Section or may obtain the information via the DEC Atlas of NSW Wildlife.

Sub- population	LGA	Location	Total number estimate [#]	Date of last visit/ estimate	Tenure	Owner(s) / Manager(s)	Development zone§	Council land category (Community or operational)	
Zi_01	Blue Mountains	Blue Mountains – off Mt Hay Road, S side of creek tributary of Govetts Ck	> 20	Aug 1991	National Park	DEC Parks & Wildlife Division	National Parks and Nature Reserves		Observer reported area severely burnt in Blackheath Glen widlfire late Dec 2002.
Zi_02b	Hornsby	Marramarra NP - S of junction of Marramarra Creek & Fiddletown Creek	≤3	Apr 2002	National Park	DEC Parks & Wildlife Division	National Parks and Nature Reserves		Population probably burnt in December 2002 (Joanne Edney, DEC, pers. comm.) (i.e. after the date of last estimate).
Zi_02a	Hornsby	Marramarra NP - on N side of valley above Marramarra Creek	70	Nov 1993	National Park	DEC Parks & Wildlife Division	National Parks and Nature Reserves		Population probably burnt in December 2002 (Joanne Edney, DEC, pers. comm.) (i.e. after the date of last estimate).
Zi_03	Hornsby	Marramarra NP – near Blake Trig	1000	Sep 1998	National Park	DEC Parks & Wildlife Division	National Parks and Nature Reserves		Population probably burnt in December 2002 (Joanne Edney, DEC, pers. comm.); occurs with several other ROTAPs; no threats other than fire issues (ESP 1998)
Zi_04	Baulkham Hills	South Maroota - Recreation reserve on Wisemans Ferry Rd	≤ 10	Aug 1995	Crown Reserve 88000	Council	1(b) Rural ^a	?	Crown Reserve 88000 for public recreation, under control of BHSC as Reserve No.561. Management of the reserve must be consistent with the reserve purpose. Close to Permissive Occupancy 1958/6 Windsor for the purpose of easement for a pipeline which runs through reserve. Land subject to undetermined Native Title Claim NC 97/8. Relatively small population; no known threats other than fire issues (S. Douglas, pers. comm.).
Zi_05	Baulkham Hills	Maroota - upper Little Cattai Creek	3	Aug 1995	Private property	Deerubbin Local Aboriginal Land Council	1(b) Rural ^a	***************************************	Former Maroota State Forest and unsurveyed and unreserved Crown land granted to Deerubbin Aboriginal Land Council. Land subject to undetermined Native Title Claim NC 97/8.
Zi_06	Hornsby	Marramarra NP – western side of Laybury's Creek	50	Nov 1993	National Park	DEC Parks & Wildlife Division	National Parks and Nature Reserves		Population probably burnt in December 2002 (Joanne Edney, DEC, pers. comm.) (i.e. after the date of last estimate).
Zi_07	Hornsby	Marramarra NP – northern side of Coopers Creek	50	Nov 1993	National Park	DEC Parks & Wildlife Division	National Parks and Nature Reserves		Population probably burnt in December 2002 (Joanne Edney, DEC, pers. comm.) (i.e. after the date of last estimate).
Zi_08	Hornsby	Maroota – upper Coopers Creek off Old Northern Road	100	Jun 2004	Private property	Private	Environmental Protection B (River Catchment) Zone ^b	***************************************	Population burnt by wildfire January 2003; exists as small seedlings July 2004. Owner has no plans to develop that part of property, but effects of sandmining and vegetation clearing upslope could impact on population. Population possibly also burnt January 1994.
Zi_09	Baulkham Hills	NW of Maroota (former Maroota State Forest)	25	May 1995	Other Crown	Dept of Lands	1(b) Rural ^a		Within unsurveyed and unreserved Crown land currently under Aboriginal land claim 3441 by Deerubbin Aboriginal Land Council. Land also subject to undetermined Native Title Claim NC 97/8. Department of Lands cannot carry out any activities/actions to do with this land, until the Aboriginal land claim is determined, without the concurrence of the ALC who lodged the claim. Site within 200m of permissive occupancy/licence 87620 for grazing. Medium-sized population, relatively high up on the slope; no known threats other than fire (S Douglas, pers. comm.).
Zi_10a	Hornsby	Marramarra NP - southern side of Laughtondale Gully Road	30	Oct 1993	National Park	DEC Parks & Wildlife Division	National Parks and Nature Reserves	?	Possibly also extends on to Crown road reserve (managed by council). Population probably burnt December 2002 (i.e. after the date of last estimate) (Maryott-Brown 1994a). Possible threats: roadside maintenance; weeds; goats.
Zi_10b	Hornsby	Northern side of Laughtondale Gully Road	>200	Jun 2004	Private property; possibly part on Crown road reserve		Environmental Protection B (River Catchment) Zone ^b ; part possibly for road	?	Formerly Crown land granted to Metropolitan Aboriginal Land Council under Aboriginal land claim 3415. Land also subject to undetermined Native Title Claim NC 97/8. Population probably also extends on to Crown road reserve (managed by council). Population burnt January 1994 (Maryott-Brown 1994a). Possible threats: roadside maintenance; weeds; goats.
Zi_11	Hawkesbury	North of Lower Portland	?	Aug 1995	Private property	Private	7(d) Environmental Protection (Scenic) ^c		On private property. Occurs very close to boundary with and may extend on to Crown Reserve 88289 for public recreation, under control of Hawkesbury City Council. Threatened by clearing, grazing, weeds, fire; possibly was a small population of low density, consisting of juveniles to sub-adults, possibly regen from fires around 93-94; in/near River-flat Eucalypt Forest on Coastal Floodplains (an EEC) (S Douglas, pers. comm.)
Zi_12	Hawkesbury	Parr SCA - Webbs Creek Fire Trail	300	Jan 2004	State conservation area	DEC Parks & Wildlife Division	8(a) National Parks and Nature Reserves		Plants on N side of trail are regenerating seedlings burnt Limit Hill wildfire ~1 Jan 2002; unburnt mature plants on S side of trail (D. Beckers, pers. comm.). 5 monitoring plots set up Jan 2004.

[#] estimates of number of mature and immature individuals in June 2004

^{*} assessment made from adjoining property

[‡] subpopulation occurs across more than one tenure or zoning

[§] as identified in the:

^a Baulkham Hills Shire Local Environmental Plan 1991; ^b Hornsby Shire Local Environmental Plan 1994; ^c Hawkesbury Local Environmental Plan 1989 The meaning of the zoning primary purpose and the allowable developments or activities within the zone differs between local government areas even where the zone name is the same.

Sub- population	LGA	Location	Total number estimate [#]	Date of last visit/ estimate	Tenure	Manager	Development zone§	Council land category (Community or operational)	Comments	
Zi_13a	Hawkesbury	Parr SCA – valley to the south of Wonga Mountain Road	500	Nov 2003	State conservation area	DEC Parks & Wildlife Division	8(a) National Parks and Nature Reserves	***************************************	Burnt in 1984 (Maryott-Brown 1994a). Hundreds of small plants, apparently seedlings regenerating following Limit Hill wildfire ~1 Jan 2002 (Corkish, pers. obs.)	
Zi_13b	Hawkesbury	Parr SCA – valley to the south of Wonga Mountain Road	489	Oct 1993	State conservation area	DEC Parks & Wildlife Division	8(a) National Parks and Nature Reserves		Burnt in 1984 (Maryott-Brown 1994a), probably burnt in Limit Hill wildfire ~ 1 Jan 2002 (Corkish, pers. comm.)	
Zi_13c	Hawkesbury	Parr SCA – valley to the south of Wonga Mountain Road	250	Oct 1993	State conservation area	DEC Parks & Wildlife Division	8(a) National Parks and Nature Reserves		Burnt in 1984 (Maryott-Brown 1994a), probably burnt in Limit Hill wildfire ~ 1 Jan 2002 (Corkish, pers. comm.)	
Zi_13d	Hawkesbury	Parr SCA – valley to the north of Wonga Mountain Road in headwaters of The Left Arm Ck	150	Oct 1993	State conservation area	DEC Parks & Wildlife Division	8(a) National Parks and Nature Reserves		Burnt in 1984 (Maryott-Brown 1994a), probably burnt in Limit Hill wildfire ~ 1 Jan 2002 (Corkish, pers. comm.)	
Zi_14	Hawkesbury	Yengo NP & Parr SCA – on Womerah Track	8	Nov 2003	National Park & state conservation area	DEC Parks & Wildlife Division	8(a) National Parks and Nature Reserves		Burnt in 1984 (Maryott-Brown 1994a). Population previously across both sides of Womerah Track (Maryott Brown 1994a), but at last visit plants found only on S side (Parr SRA) (Corkish, pers. obs.).	
Zi_15a	Hawkesbury	Yengo NP – on Womerah Track, W of Heartbreak Hill	2	Jul 2003	National Park	DEC Parks & Wildlife Division	8(a) National Parks and Nature Reserves		Atypical ridge habitat (S. Douglas, pers. comm.). Threats: fire; roadside maintenance	
Zi_15b	Hawkesbury	Parr SCA – Heartbreak Hill, SE side of Womerah Track	64	Jan 2004	State conservation area	DEC Parks & Wildlife Division	8(a) National Parks and Nature Reserves		Threats: fire; roadside maintenance?	
Zi_15c	Hawkesbury	Yengo NP & Parr SCA – on Womerah Track at Heartbreak Hill	3000	Jul 2003	National Park & state conservation area	DEC Parks & Wildlife Division	8(a) National Parks and Nature Reserves		Population across both sides of Womerah Track: N side (Yengo NP) burnt 3 Sept 2003 in prescribed HRB (14 monitoring plots established pre Sept 03); S side (Parr SRA) unburnt since 1997 (14 monitoring plots established pre Sept 03). NPWS fire history records do not indicate the last time the HR-burnt area (N side) was burnt prior to the current hazard reduction, however, field observations indicate the area had not been burnt for at least 10 years. The fire history records indicate the control plots (unburnt S side) were last burnt in 1997. Visited by Beckers 8 Jan 2004 at which time no seedlings apparent in HRB area. Threats: fire; roadside maintenance	
Zi_16a	Hawkesbury	Yengo NP – small valley above Melon Creek off Ivory Trail	200	Jan 2004	National park	DEC Parks & Wildlife Division	8(a) National Parks and Nature Reserves		Population totally burnt January 1994 (Maryott-Brown 1994a) and burnt severe wildfire 2002-2003 (D. Beckers, pers. comm.).	
Zi_16b	Hawkesbury	Yengo NP – small valley above Melon Creek off Ivory Trail	80	Apr 1993	National Park	DEC Parks & Wildlife Division	8(a) National Parks and Nature Reserves		Population totally burnt January 1994 (Maryott-Brown 1994a) and probably burnt severe wildfire 2002-2003 (D. Beckers, pers. comm.).	
Zi_17a	Hawkesbury	Wollemi NP – NW of Colo Heights near tributary of Hungryway Ck	≤ 10	Sep 1989	National Park	DEC Parks & Wildlife Division	8(a) National Parks and Nature Reserves			
Zi_17b	Hawkesbury	Wollemi NP – NW of Colo Heights near tributary of Hungryway Ck	≤ 10	Sep 1989	National Park	DEC Parks & Wildlife Division	8(a) National Parks and Nature Reserves			
Zi_18	Hawkesbury	SW of Colo – near Wheeney Ck	1	Aug 1997	Private property	Private	7(d) Environmental Protection (Scenic) ^c		Growing on ridgetop. On or adjacent to area leased by Telstra for communications facility. Close to boundary with Wollemi NP.	
Zi_19	Baulkham Hills	N of Forest Glen	3	Jul 2002	Private property	Deerubbin Local Aboriginal Land Council	1(b) Rural ^a		Former Maroota State Forest and unsurveyed and unreserved Crown land granted under Aboriginal land claim 3438 to Deerubbin Aboriginal Land Council. Land subject to undetermined Native Title Claim NC 97/8. Possibly burnt in Jan 2003 wildfire.	
Zi_20	Hawkesbury	Mogo Creek	?	Aug 1991	?	?	?		Possibly occurs on freehold or/and Council (public) road	
Zi_21	Baulkham Hills	NW of Forest Glen - on the E side of Little Cattai Creek	< 50	Jan 1993	Private property	Deerubbin Local Aboriginal Land Council	1(b) Rural ^a			
Zi_22	Baulkham Hills	Hillside - along upper reaches of Fern Creek	0	Feb 2003	Private property	Deerubbin Local Aboriginal Land Council; possibly other owners	1(b) Rural ^a		Former Crown Reserve 90074 (for future public requirements) granted under Aboriginal land claims 2622 & 2623 to Deerubbin Aboriginal Land Council. May also extend downstream and upstream on to adjoining private property. At least 200 plants, including many seedlings possibly resulting from HR? burn ~1999 and some 1-m high plants, found Oct 2002; burnt in Jan 2003 wildfire and none found subsequently Feb 2002 (R. Doig, pers. comm.).	
Zi_23	Hawkesbury	Kurrajong Heights	6	Jun 2005	Private property	Private	7(d) Environmental Protection (Scenic) °		Threatened by proposed commercial bore proposal, impacts from nearby track, possibly introduction of pathogens as appears to be below dripline below cliff.	
Zi_24	Blue Mountains	Valley Heights - in a valley S of railway station	?	Jul 1975	?	?	?		Precise location and population status unknown – possibly extinct	
Zi_25	Blue Mountains	Springwood - Sassafras Gully	?	Sep 1947	?	?	?		Precise location and population status unknown – possibly extinct	
Zi_26	Hawkesbury	Kurrajong - on way to Burralow Swamp	?	May 1959	?	?	?	?	Precise location and population status unknown – possibly extinct	

Appendix 2: Zieria involucrata species profile and environmental impact assessment guidelines

The information provided in the species profile and the environmental impact assessment guidelines is the best available at the time of publication of this recovery plan. They will be updated periodically as new information becomes available. Consent and determining authorities, developers and EIA consultants should ensure that they obtain the most recent information by contacting the Biodiversity Conservation Section of the relevant region of the Department of Environment and Conservation.

THREATENED SPECIES INFORMATION

Zieria involucrata

R.Br ex Benth.

Common name: none

Family: Rutaceae

Conservation status

Zieria involucrata is listed as an **endangered species** on Schedule 1 of the NSW *Threatened Species Conservation Act* 1995 (TSC Act) and as a **vulnerable species** under the Commonwealth *Environment Protection and Biodiversity Conservation Act* 1999 (EPBC Act).



Photo: D. Beckers

Description

Zieria involucrata (family Rutaceae) is a small, erect, sparse shrub, growing to 1-2 metres in height. The branches and leaves are densely covered with hairs, which form a soft, velvety



covering (tomentum). The hairs predominantly star-shaped, though simple and two-forked hairs are also present. Its opposite leaves consist of either a single leaflet (1foliolate leaves) or three leaflets (3-foliolate leaves), with both forms usually being present on the same branch (rarely unifoliolate leaves only are present on a branch). Leaflets are dark green above, light grey-green below, more or less oblong, 3 to 6 cm long and 6 to 15 mm wide. The flower clusters, consisting of 3 to 21 flowers, are shorter than the leaves and enclosed in numerous small, leaf-like bracts, which are 7-12 mm long. These bracts are also covered in dense, white hairs and often persist on the plant throughout the flowering. The flowers are 3.5 to 5 mm long, white with pink tinges, and slightly hairy. (Armstrong 2002, Armstrong and Harden 2002, Maryott-Brown and Wilks 1993).

Distribution

Zieria involucrata has a disjunct distribution north and west of Sydney. Recent records for the species come from 23 populations in the catchments of the Macdonald, Colo, Grose and Hawkesbury Rivers—between Melon Creek and Mogo Creek in the north to Little Cattai Creek (Hillside) and Marramarra Creek (Canoelands) in the south, and to Govetts Creek in the Blue Mountains in the west (DEC 2006). In addition, historical records exist for three other localities in the eastern Blue Mountains, at Kurrajong and in the Springwood and Valley Heights areas. The recent records span a range of more than 80 km and it is highly likely that further populations occur within this range.

Z. involucrata occurs in the local government areas of Baulkham Hills, Blue Mountains, Hawkesbury and Hornsby.



Recorded occurrences in conservation reserves

Zieria involucrata has been recorded from Blue Mountains, Marramarra, Wollemi and Yengo National Parks and Parr State Conservation Area (DEC 2004). Nearly half of the extant populations occur on private property or on other types of Crown land.

Habitat

Zieria involucrata is found in sheltered forests on steep to gentle, mid- to lower slopes and valleys formed primarily on Hawkesbury sandstone. It is usually found in neutral to slightly acid, shallow, sandy soils derived from this substrate (Maryott-Brown and Wilks 1993). In a few locations Z. involucrata appears to occur on geological substrates not influenced by Hawkesbury sandstone. Two populations are in areas mapped as Narrabeen Group sandstone where Hawkesbury sandstone does not overly it and a third one occurs on Quaternary alluvium. It has been recorded at altitudes ranging from 50-850 metres above sea level.

While surveyed sites cover a range of aspects, most occur in sheltered sites, e.g. in or adjacent to gullies which support sheltered forest, although some populations extend upslope into drier vegetation. *Z. involucrata* is also known from at least two atypical ridgetop locations. The canopy typically includes *Syncarpia glomulifera* subsp. *glomulifera* (turpentine), *Angophora costata* (smooth-barked apple), *Eucalyptus agglomerata* (blue-leaved stringybark), and *Allocasuarina torulosa* (forest oak).

A dense shrub layer is often present, commonly Ceratopetalum including gummiferum, Backhousia myrtifolia, Acacia linifolia, A. teminalis, Persoonia linearis, P. levis, Grevillia buxifolia, G. speciosa, Banksia spinulosa var. collina, Hibbertia bracteata, H. scandens, Leptospermum trinervia, Elaeocapus reticulatus, Monotoca scoparia, Pultenaea flexilis and Bossiaea obcordata. A medium to dense lower shrub and ground layer can include Entolasia stricta, Patersonia sericea, Hybanthus secundum. monopetalus, Dracophyllum Phyllanthus hirtellus, Gompholobium latifolium, Xanthosia pilosa, Lepidosperma laterale, *Xylomelum* pyriforme, Lomatia silaifolia,

Pandorea pandorana, Smilax australis, Astrotricha floccosa, Gonocarpus teucriodes, Leucopogon muticus, Pteridium esculentum, Dianella caerulea, Lomandra longifolia, Hardenbergia violacea, Lomandra filiformis subsp. coriacea, Viola hederacea, Blechnum cartilagineum and Lindsaea microphylla. (Maryott-Brown 1994).

Ecology

The limited ecological information known about Zieria involucrata is largely based on unpublished research by T. Auld and M. Matthes. The life span of Z. involucrata is not known, but is expected to be in the vicinity of 10-15 years. Plants usually first flower and set seed 3-5 years after germination, but when conditions are good some will do so within 2 years. Flower buds begin to form in early April, with flowering taking place in spring. Fruits take 6-8 weeks to mature, with seed set occurring from November to January. The species is genetically self-compatible and is capable of self-pollination and of setting fruit following self-pollination (Armstrong 2002). Pollen vectors are currently unknown.



Photo: D. Beckers

Seed dispersal in *Zieria* spp. is by forcible ejection from the mature coccus (fruit). The presence of an elaiosome (an ant-attracting appendage to the seed) indicates that secondary dispersal by ants (termed myrmecochory) may also occur (Armstrong 2002).

Auld *et al.* (2000) observed a moderate level (40% of the viable seed) of seed dormancy at seed release for *Zieria involucrata*. While the non-dormant seed fraction underwent rapid decay over time, dormant seeds showed no significant decay over a 2-year period, suggesting that long-lived persistent soil seedbanks may be established in this species. Auld *et al.* (2000) estimated a half-life of the dormant, viable seed fraction to be 4.9 years and considered that the species could last 1-2 decades as seed in the soil after adults have died.

The response of adult plants of the species to fire is uncertain. Auld *et al.* (2000) classed the species as fire sensitive but with limited resprouting capability. *Z. involucrata* plants have been observed to appear to be coppicing from rootstock after fire (Auld, unpubl., Armstrong 2002), but observations to date indicate that plants are usually killed by fire (Maryott-Brown 1994a, N. Corkish, pers. obs.). Hence, the species is probably best considered as a predominantly obligate seeder that relies on seed germination after disturbance to maintain populations. If plants are capable of coppicing it is unknown at what age plants may be capable of this or what factors influence it.

Post-fire seedlings have been observed in several populations (Auld, unpubl., Maryott-Brown 1994, D. Beckers, pers. obs.). Either fire or smoke or a combination of them may play a role in breaking seed dormancy (T. Auld, pers. comm.) A positive germination response to heat has been reported (D. Keith, pers. comm. cited in Armstrong 2002) but there is currently little survivorship data following disturbances. Maryott-Brown (1994) estimated a 'half-life' (the time over which half the individuals in a population would die) of 2.3 years for the species, but this was based on data from only four monitored populations.

The response of the species to other physical disturbance, such as grazing and slashing, has not been recorded.

Threats

Key Threatening Processes currently listed under the Commonwealth EPBC Act or in Schedule 3 of the NSW TSC Act (NSW) that are relevant to *Zieria involucrata* are:

• "High frequency fire resulting in the disruption of lifecycle processes in plants and animals and loss of vegetation structure and composition" (TSC Act)

Most known populations of the species are located within conservation reserves, so given that the persistence of a population is likely to be dependent on regeneration from seed, the main threat to the species is likely to be the impact of an unsuitable fire regime. If the fire interval is shorter than the period between germination and seed production, recruitment to the soil-stored seedbank will be limited or not occur at all and post-fire regeneration will deplete the existing seedbank. Three or more fires in close succession may therefore result in population decline or extinction.

Sustained high frequency can also lead to a reduction in vegetation structure and subsequent changes in microclimate, affecting the suitability of the habitat for species like *Z. involucrata* which appear to require moister, sheltered aspects. For further information about this key threatening process see the NSW Scientific Committee Determination Advice 00/06.

Conversely, if the interval between fires is long, adult plants may die out due to competitive exclusion and seed in the soil is likely to deteriorate and become inviable before the occurrence of conditions suitable for successful germination and survival, resulting in population decline or extinction. Fire-free intervals more than 1-2 decades longer than the mean life span of established plants may result in their local extinction (Auld *et al.* 2000).

• "Clearing of native vegetation" (TSC Act) or "Land clearance" (EPBC Act)

Fragmentation and probably direct loss of *Zieria involucrata* habitat has occurred as a result of vegetation clearing or modification for semirural and urban expansion and agricultural development within in the range of the species. Vegetation loss, fragmentation and modification may directly or indirectly impact on populations of *Z. involucrata* in a number of ways (see the NSW Scientific Committee Determination 01/17 and the Commonwealth Threatened Species Scientific Committee Listing Advice for further

information about this key threatening process). In particular, vegetation clearing and slashing for track maintenance and fire trail construction may threaten some *Z. involucrata* populations in both national parks and other areas.

• "Bushrock removal" (TSC Act)

As Zieria involucrata often occurs in areas where Hawkesbury sandstone outcrops, legal or illegal bush rock removal in such areas may destroy plants and degrade the habitat of the species. For further information about this key threatening process see the NSW Scientific Committee Determination Advice 99/25.

 "Anthropogenic climate change" (TSC Act) or "Loss of climatic habitat caused by anthropogenic emissions of greenhouse gasses" (EPBC Act).

Zieria involucrata may be adversely affected by changes to habitat or fire regimes caused by climate changes resulting from or accelerated by human activities (see the NSW Scientific Committee Determination 00/24 for further information about this key threatening process). Species such as Z. involucrata, with restricted distributions and fragmented populations, may

be especially susceptible to reductions in the bioclimatic range caused by climate change.

Management

Management of *Zieria involucrata* should attempt to:

- prevent frequent fires from impacting on the populations.
- at appropriate intervals, plan and implement fires of suitable intensity to generate a level of heat to break seed dormancy.
- minimise habitat loss, fragmentation or disturbance by retaining native vegetation containing the species and maintaining connectivity between populations.
- ensure that road and track maintenance and construction and weed control activities are planned and implemented to take account of the presence of the species and avoid damaging individual plants as well as habitat for the species.

Recovery plans

A recovery plan has been prepared for Zieria involucrata.

For further information contact

Biodiversity Conservation Section, Metropolitan Branch, Environment Protection and Regulation Division,

Department of Environment and Conservation, PO Box 1967, Hurstville NSW 2220.

Telephone: 02 9585 6678. Internet: www.nationalparks.nsw.gov.au

References

Armstrong J.A. (2002) The genus *Zieria* (Rutaceae): a systematic and evolutionary study. *Australian Systematic Botany* Vol. 15 (3): 277–463.

Auld, T.K., Keith, D.A. and Bradstock, R.A. (2000) Patterns in longevity of soil seedbanks in fire-prone communities of south-eastern Australia. *Australian Journal of Botany* 48: 539-548.

Auld, T.K. (2001) The ecology of the Rutaceae in the Sydney region of south-eastern Australia: poorly known ecology of a neglected family. *Cunninghamia* 7: 213-239.

Armstrong J.A. & Harden, G.J. (2002) 'Zieria'. *In* Flora of New South Wales, Vol 2, Revised edition, ed. G.J.Harden. NSW University Press, Sydney.

DEC (2006) Zieria involucrata *Recovery Plan*. Department of Environment and Conservation (NSW), Hurstville NSW.

Maryott-Brown, K. and Wilks, D. (1993). *Rare and endangered plants of Yengo National Park and adjacent areas.* Unpublished report for the NSW National Parks and Wildlife Service.

Maryott-Brown, K. (1994) *Conservation research statement for* Zieria involucrata. Australian Nature Conservation Agency Endangered Species Program Project No. 371/7.

IMPORTANT DISCLAIMER

The Department of Environment and Conservation (NSW) and the editor expressly disclaim all liability and responsibility to any person, whether a purchaser or reader of this document or not, in respect of anything done or omitted to be done by any person in reliance upon the contents of this document although every effort has been made to ensure that the information presented in this document is accurate and up to date.

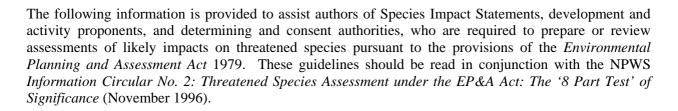
ENVIRONMENTAL IMPACT ASSESSMENT GUIDELINES

Zieria involucrata

R.Br ex Benth.

Common name: none

Family: Rutaceae



Survey

Survey for *Zieria involucrata* may be undertaken at any time of the year. A combination of leaf and stem characteristics as well as habit should enable the species to be identified in the absence of flowers. However, the species is most readily observed during its flowering season between September to October when plants are covered in a dense mass of white flowers.

Survey should not necessarily be confined to areas of intact remnant vegetation because *Z. involucrata* plants have also been recorded growing in disturbed environments.

Z. involucrata is found on steep to gentle, midto lower slopes and valleys, usually on Hawkesbury sandstone. Surveyed sites cover a range of aspects, but most occur in or adjacent to gullies which support sheltered forest, although some populations extend upslope into drier The canopy typically includes vegetation. Syncarpia glomulifera subsp. glomulifera (turpentine), Angophora costata (smooth-barked apple), Eucalyptus agglomerata (blue-leaved stringybark), and Allocasuarina torulosa (forest oak). A dense shrub layer is often present. In Hornsby Shire, the species is most strongly associated with E. agglomerata open-forest at the interface between the lower Hawkesbury and upper Narrabeen Group strata (Ecological Surveys & Planning 1998).

Where new sites are located, site details including plant numbers, habitat and location should be recorded and forwarded to the DEC.

Life cycle of the species

The ecology of *Z. involucrata* is described in the recovery plan (DEC 2006) and summarised in the species profile.

Proposals that are likely to impact upon the life cycle of the species include those that contribute to the following:

Loss of individuals

The significance of a particular activity that physically destroys individual plants will require an examination of the number of plants to be destroyed in relation to the size of the population and a discussion of how recruitment, gene flow and the overall health of the population will be affected. Translocation should not be considered as an appropriate means of compensating for the loss of individuals due to the uncertainty associated with the long-term survival of translocated plants.



• Loss and fragmentation of habitat

As the breeding system of *Z. involucrata* is not well understood, the effects of loss and fragmentation of its habitat are not known. Destruction of habitat may place a local population at risk of extinction.

• Altered fire regimes

The response of adult plants of the species to fire is uncertain. Auld *et al.* (2000) have classed the species as fire sensitive, but with limited resprouting capability. Most observations to date are that plants are usually killed by fire (Maryott-Brown 1994). Proposals that result in the frequent burning (ie successive fires <10 years apart) of sites are considered likely to impact upon recruitment of the species. Recommended fire frequencies for the species are provided in the recovery plan (DEC 2006).

Modification of habitat

Development in close proximity to Z. involucrata sites is likely to cause modification habitat through altered hydrological conditions, soil pH and nutrient levels, weed invasion, potential introduction of plant pathogens and altered fire frequency. Subsequent increases in pedestrian and/or vehicular traffic through sites may result in trampling, soil compaction, soil erosion and rubbish dumping. Other proposals that result in grazing, slashing, spraying or burning of Z. involucrata habitat are also likely to result in the modification of that habitat.

• Damage to the soil seedbank

Disturbances that will destroy or prevent germination of *Z. involucrata* seed include rubbish dumping, the removal of leaf litter and topsoil, weed invasion and spraying with residual herbicides that are capable of killing seeds in the soil. Frequent disturbances (from slashing, grazing, herbicide spraying or burning for example) may prevent the soil seed bank from being replenished.

Threatening processes

There are six key threatening processes listed in Schedule 3 of the NSW *Threatened Species Conservation Act* 1995 (TSC Act) that are potentially relevant to *Z. involucrata*. These are:

- High frequency fire resulting in the disruption of life cycle processes in plants and animals and the loss of vegetation structure and composition;
- Clearing of native vegetation;
- Bushrock removal;
- Alteration to the natural flow regimes of rivers, streams, floodplains and wetlands;
- Infection of native plants by Phytophthora cinnamomi; and
- Anthropogenic climate change.

Other threatening processes relevant to this species include slashing and herbicide spraying to maintain road verges, grazing and trampling by livestock, weed invasion, rubbish dumping (including green waste, household rubbish and construction materials) and the other disturbances associated with adjacent urban development.

Viable local population of the species

The viable population size for *Z. involucrata* is unknown. In the absence of a detailed assessment demonstrating otherwise, all populations should be assumed to be viable.

A significant area of habitat

Assessment of habitat significance for *Z. involucrata* requires consideration of the following:

- number of *Z. involucrata* plants present (including consideration of the soil seed bank);
- proportion of the local population present;
- location in relation to the current distributional limits of the species;
- size, condition and connective importance of the habitat;
- uniqueness of habitat; and
- management potential including the likelihood of ameliorating any existing threatening processes.

The DEC considers that all viable populations of *Z involucrata* occupy significant area of habitat until such time as adequate and representative examples are conserved across its range.

Isolation/fragmentation

The distance between populations that will create genetic isolation is unknown because the pollen vectors for *Z. involucrata* are unknown. Seed dispersal is likely to be localised, despite the possibility of secondary dispersal by ants, so interaction via this mechanism is unlikely.

The clearing of interconnected or proximate areas of habitat for the species (or its pollen/seed vectors) is clearly undesirable as this may expose populations to an increased risk of genetic isolation and subsequent decline.

Regional distribution of the habitat

The known distribution of *Z. involucrata* is confined to the Sydney Basin Bioregion as defined in the Interim Biogeographic Regionalisation of Australia (Thackway & Cresswell 1995).

Limit of known distribution

Z. involucrata has a disjunct distribution north and west of Sydney from Melon and Mogo Creeks in Yengo National Park in the north to Hillside in the south. The western limit of its known distribution occurs on the Blue Mountains Plateau north of Katoomba (DEC 2006).

Adequacy of representation in conservation reserves or other similar protected areas

Z. *involucrata* is not considered to be adequately represented in conservation reserves across its range.

Critical habitat

Critical habitat has not been declared for *Z. involucrata*.

For further information contact

Biodiversity Conservation Section, Metropolitan Branch, Environment Protection and Regulation Division,

Department of Environment and Conservation, PO Box 1967, Hurstville NSW 2220.

Telephone: 02 9585 6678. Internet: www.nationalparks.nsw.gov.au

References

Auld, T.K., Keith, D.A. and Bradstock, R.A. (2000) Patterns in longevity of soil seedbanks in fire-prone communities of south-eastern Australia. *Australian Journal of Botany* 48: 539-548.

The Department of Environment and Conservation (NSW) (2006) <u>Zieria involucrata</u> Recovery Plan. DEC (NSW), Hurstville.

Ecological Surveys & Planning Pty Ltd (1998) *Hornsby Shire Threatened Biota Management Plan.* Unpublished report for Hornsby Shire Council.

Maryott-Brown, K. (1994) *Recovery plan for <u>Zieria involucrata.</u>*. Australian Nature Conservation Agency Endangered Species Program Project No. 371/7.

Thackway, R. & Cresswell, I.D. (1995). An Interim Biogeographic Regionalisation for Australia: A Framework for Setting Priorities in the National Reserves System Cooperative Program. Version 4.0. Australian Nature Conservation Agency, Canberra.

IMPORTANT DISCLAIMER

The NSW Department of Environment and Conservation and the editor expressly disclaim all liability and responsibility to any person, whether a purchaser or reader of this document or not, in respect of anything done or omitted to be done by any person in reliance upon the contents of this document although every effort has been made to ensure that the information presented in this document is accurate and up to date.

Appendix 3: Th	reatened plant	population •	description and	d site management	statement
for	ms				

Project: THREATENED PLANT POPULATION DESCRIPTION	Department of Environment and Conservation n(NSVV) Metropolitan Branch, EPR Division Po Box 1967 Hurstville 2220 Tel: (02) 9585 6676 Fax: (02) 9685 6442
RECORDER DATE	POPULATION ID
SPECIES	CAPS CODE
SIGNIFICANCE RATINGS: NSW/TSC Act	BC Adt ROTAP Other
LOCALITY	
MAP CODE: MAP NAME	
GEOREFERENCE (at centre of plot) ZONE EASTING No	ORTHING
From GPS	
From 1:25,000 topo. map	
Map datum used: AGD66 AGD84 GDA94	GPS EPE No. of satellites
POPULATION BIOLOGICAL DETAILS	G ROWTH FORM
Population Area: Mea:	(see back sheet for codes) sure the area occupied by the population of the target species.
POPULATION AREA (ha) Traverse area to estab	lish population coverage.
POPULATION SIZE parallel line search. If	nt total number of individuals/clumps/stems in the population using a population is too large to count, count individuals in two 20x 50m plots total estimate using the total area of the population as a multiplier.
	C = Count, S = sound sampling, E = estimate
BREEDING: Vegetative % Bud % Flow	ers 6 % Fresh Fruit 6 % Old Fruit 6 %
<u>Breeding</u> : Count (&calculate %) individuals in plot that are in vegetative sta	ate only, in bud, anthesis, fresh (new) fruit or old fruit.
AGE STRUCTURE: Seedlings % Immature %	Mature % Senescent %
Age Structure: Count (& calculate %) individuals in plot that are	seedlings, immature, reproductive, mature or senescent.
FIRE REGENERATION RESPONSE LA	AND CONSERVATION STATUS
(see back sheet for codes) [[[(see back sheet for codes)
THREATS	
(see back for codes)	
NOTES:	
**	
TAINAW NIA COOM SVN 7CR Mamfarmad latest amfarmal ThreetenedD lentD.	opulation.ppt, adapted from form developed by CRA Unit, Northern Zone

Site Management Statement	
Prepared by:	
Date:	
Site details:	
Site Name:	
Site Code:	
Location:	
AMC 7 Parties Naveline	
AMG Zone: Easting: Northing:	
Land owner/Land manager contact details	
Name:	
Phone number(s):	
Postal address:	
Parcel details: Portion/Parish or Lot/DP no.: Tenure:	
Street address:	
LGA: Zoning:	
Current land use:	
Population details:	
No. adults: Count: [] Estimate: [] Lowest estimate =	
No. seedlings: Count: [] Estimate: [] Lowest estimate =	
Area of Occupancy:	
Reproduction: Buds: [] Flowers: [] Fruit: []	
Detailed site map attached: Yes / No Photographs taken:	

Hanifat.	
11abitat.	
•••••	
Dominant associated sp	pecies:
	on; inappropriate fire regimes; inappropriate access; rubbish dumping. Attach map ats if practical.
showing spatial extent of threa	
showing spatial extent of threa	ats if practical.
showing spatial extent of threa	ats if practical.
showing spatial extent of threa	ats if practical.
showing spatial extent of threa	ats if practical.
showing spatial extent of threa	ats if practical.
showing spatial extent of threa	ats if practical.
showing spatial extent of threa	ats if practical.
showing spatial extent of threa	ats if practical.
showing spatial extent of threa	ats if practical.
showing spatial extent of threa	ats if practical.
showing spatial extent of threa	ats if practical.
showing spatial extent of threa	ats if practical.
showing spatial extent of threa	ats if practical.
showing spatial extent of threa	ats if practical.

. Tevious manag	gement actions (describe apparent success):
Threat abateme	ent actions required:
Recommended	monitoring and evaluation program:
	monitoring and evaluation program: mplementation of actions and monitoring:

Appendix 4: Summary of advice from NSW Scientific Committee

Under Section 66A of the TSC Act (1995), recovery plans must include a summary of any advice given by the NSW Scientific Committee, details of any amendments made to the plan to take account of that advice and a statement of reasons for any departure from that advice. The Scientific Committee's comments on the draft *Zieria involucrata* Recovery Plan and details of the amendments made are tabled below.

Section	Advice	Response
10.1.3	A specific action needs to be developed regarding education of public authorities who carry out maintenance activities such as slashing.	Amended
10.2	The specific questions of interest in regard to genetic investigations requires clarification.	Amended
11.6	States DEC will liaise with various institutions to encourage research. A website should be set up with potential research projects that research institutions can access.	This will occur with the establishment of the Priority Action Statement website.



Department of Environment and Conservation (NSW)

43 Bridge Street Hurstville 2220 www.npws.nsw.gov.au