


A Vegetation and Flora Survey of the Brockman Syncline 4 Project Area, near Tom Price



Prepared for

Hamersley Iron Pty Ltd

Prepared by

Biota Environmental Sciences Pty Ltd

July 2005

© Biota Environmental Sciences Pty Ltd 2005 ABN 49 092 687 119 14 View Street

North Perth Western Australia 6006

Ph: (08) 9328 1900 Fax: (08) 9328 6138

Project No.: 271

Prepared by: Michi Maier

Checked by: Garth Humphreys

This document has been prepared to the requirements of the client identified on the cover page and no representation is made to any third party. It may be cited for the purposes of scientific research or other fair use, but it may not be reproduced or distributed to any third party by any physical or electronic means without the express permission of the client for whom it was prepared or Biota Environmental Sciences Pty Ltd.

A Vegetation and Flora Survey of the Brockman Syncline 4 Project Area, near Tom Price

Contents

1.0	Sumr	nary	6
	1.1	Background	6
	1.2	Vegetation	6
	1.3	Flora	7
	1.4	Management Recommendations	7
2.0	Intro	duction	9
	2.1	Background to the BS4 Project and Location of the Project Area	9
	2.2	Scope and Objectives of this Study	9
	2.3	Purpose of this Report	12
	2.4	Existing Environment	12
3.0	Meth	odology	18
	3.1	Desktop Review	18
	3.2	Botanical Survey Team and Field Survey Timing	18
	3.3	Rare Flora Searches	19
	3.4	Assessment of Floristic Quadrats	19
	3.5	Vegetation Description	20
	3.6	Vegetation Mapping	22
	3.7	Specimen Identification, Nomenclature and Data Entry	22
	3.8	PATN Analysis of the BS4 Floristic Data	22
	3.9	Limitations of this Study	23
4.0	Vege	tation	25
	4.1	Overview of Vegetation Types	25
	4.2	Descriptions of Vegetation Types	25
	4.3	Results of the PATN Floristic Analysis	31
	4.4	Conservation Significance of the Vegetation Types	32
5.0	Flora		37
	5.1	Overview of the Flora of the BS4 Project Area	37
	5.2	Flora of Conservation Significance	38
	5.3	Introduced Flora (Weeds)	46
6.0	Gene	ric Impacts of the BS4 Project and Recommendations for Management	48
	6.1	Probable Impacts of the Proposed BS4 Project on Flora and Vegetation	48
	6.2	Management Recommendations	52
7.0	Ackn	owledgements	53
8.0	Refer	rences	54

Appendix 1

Vegetation Types, Priority Flora Locations and Weed Locations within the BS4 Project Area

Appendix 2

Summary of Results of the PATN Floristic Analysis

Appendix 3

List of Vascular Flora Recorded from the BS4 Project Area

Appendix 4

Site Data from Quadrats and Relevés Assessed within the BS4 Project Area

Tables

Table 2.1:	Land Systems in the BS4 Project area (data from Payne et al. 1988, Department of Agriculture 2002).	14
Table 2.2:	Distribution of Land Systems within the BS4 Project area and wider Pilbara region (data from Payne et al. 1988 and Department of Agriculture 2002).	15
Table 4.1:	Summary of vegetation* and broad habitat types for the floristic groups defined at the 20-group level of the PATN analysis that contained sites within the BS4 Project area (*based on vegetation descriptions for the component sites).	31
Table 4.2:	Association between Land Systems mapped within the BS4 Project area and vegetation types identified for this study.	33
Table 4.3:	Correspondence of vegetation units defined for the BS4 Project area (this study) and for the nearby Nammuldi and Silvergrass study areas (Halpern Glick Maunsell 1999).	34
Table 5.1:	Plant families with the highest number of native species within the area.	37
Table 5.2:	Plant genera with the highest number of native species within the area.	37
Table 5.3:	Categories of conservation significance for flora species (Atkins 2005).	38
Table 5.4:	Number of records of Priority flora within the BS4 Project area and additional records in the vicinity.	39
Table 5.5:	Locations of <i>Ptilotus</i> sp. Brockman records in the BS4 Project area and additional records in the vicinity.	41
Table 5.6:	Locations of Abutilon trudgenii ms. records in the BS4 Project area and additional records in the vicinity.	43
Table 5.7:	Location of Phyllanthus aridus record in the BS4 Project area.	44
Table 5.8:	Locations of <i>Sida</i> sp. Wittenoom (W.R. Barker 1962) records in the BS4 Project area and additional records in the vicinity.	45
Table 5.9:	Locations of Eremophila magnifica subsp. magnifica records in the BS4 Project area.	45
Table 5.10:	Location of <i>Goodenia stellata</i> record in the vicinity of the BS4 Project area.	45
Table 5.11:	Number of records of each weed species recorded within the BS4 Project area.	46
Table 5.12:	Locations of *Argemone ochroleuca subsp. ochroleuca records west of the BS4 Project area.	47
Table 6.1:	Indicative area of each vegetation type that would be cleared for the proposed development.	49

Figures

i igui co		
Figure 2.1:	Location of the BS4 Project area, in relation to other existing or proposed mining areas near Tom Price.	10
Figure 2.2:	Preliminary layout of the BS4 Project.	11
Figure 2.3:	Land Systems of the region including the BS4 Project area.	16
Figure 3.1:	Monthly rainfall for Tom Price from November 2002 to October 2004 and timing of the flora surveys (data supplied by Bureau of Meteorology). Survey codes: a, b, c, d = rare flora searches in early March, April, May and June of 2003 respectively; e = vegetation and flora survey in October 2004.	19
Figure 3.2:	Rare flora survey effort within the BS4 Project area. Grey areas have been systematically searched for rare flora; other areas have been spot-sampled only.	21
Figure 5.1:	Distribution of <i>Ptilotus</i> sp. Brockman in the vicinity of the BS4 Project area.	42
Plates		
Plate 5.1:	Ptilotus sp. Brockman: (a) habit (shown next to a spinifex hummock); and (b) flowering branchlets.	40
Plate 5.2:	Abutilon trudgenii ms.: young plant, leaf, and fruit (note pendant pedicels).	43
Plate 5.3:	Sida sp. Wittenoom (W.R. Barker 1962): habit and fruit (note spiny carpels and concave calyx lobes).	44
Plate 6.1:	Typical Mulga vegetation on plains of the BS4 Project area. This vegetation does not take the form of grove / intergrove Mulga, which is particularly susceptible to disruption to surface sheet flow.	50
Plate 6.2:	Access track through the valley containing the population of <i>Ptilotus</i> sp. Brockman (note lowering of track surface compared to surrounding soil level).	51

1.0 Summary

1.1 Background

Hamersley Iron Pty Ltd (HI) is proposing to develop the Brockman Syncline 4 (BS4) Project, situated approximately 25 km south-west of the existing Brockman No. 2 Mine, and approximately 58 km west of Tom Price in the Pilbara Region of Western Australia.

To provide input to the environmental assessment process, Biota Environmental Sciences (Biota) was commissioned to conduct a vegetation and flora survey of the BS4 Project area. This comprised an area of ~16 km by 5.5 km surrounding the range of hills that includes the BS4 deposits, together with a ~35 km by 500 m transport corridor extending north from BS4 to existing operations at Brockman 2.

The main elements of the study were:

- description and mapping of vegetation types, based on 49 standard 50 x 50m floristic survey quadrats and additional relevés; and
- identification of flora within the BS4 Project area, particularly with respect to rare and/or restricted species; this included review of results of extensive rare flora searches done previously in the area by HI.

1.2 Vegetation

Fifty-three (53) broad vegetation types were defined for the BS4 Project area. These included hummock grasslands of *Triodia* species (mainly *T. wiseana*) with a variable shrub overstorey on low stony hills; tall shrublands of mixed species, usually with an overstorey of *Eucalyptus* or *Corymbia*, in creeklines; open woodlands of Coolibah *Eucalyptus victrix* over herblands in the gravelly bed of Boolgeeda Creek; and Mulga *Acacia "aneura"* and Snakewood *A. xiphophylla* tall shrublands over spinifex on plains.

One vegetation type is considered to be of high conservation significance:

P11 (Acacia synchronicia scattered shrubs over Triodia angusta hummock grassland); this
vegetation type contained a large population of the Priority 1 species Ptilotus sp.
Brockman, and is unlikely to be well represented in the Hamersley subregion.

Thirteen vegetation types were considered to be of moderate conservation significance:

- H11, H12, H13 and H16 (mixed shrublands over hummock grasslands dominated by suites of species preferring rocky habitats); these vegetation types of narrow gorges, gullies and breakaways support species restricted to such rocky habitats, including an apparently undescribed species of Sida; in addition these habitats, while widespread within the Hamersley subregion, comprise a small proportion of the total area;
- P1 (Acacia aff. aneura (narrow fine veined; site 1259), A. ayersiana, A. tetragonophylla tall shrubland over Eremophila forrestii, Acacia bivenosa shrubland over Triodia epactia middense hummock grassland); this vegetation type was restricted within the BS4 Project area to a single broad drainage area within a valley, and may be poorly represented in the locality;
- P9 and P10 (*Triodia wiseana / T. angusta* hummock grasslands with variable overstoreys occurring on stony calcrete plains); calcrete areas are not well represented in the Hamersley subregion and these vegetation types may have a restricted distribution;
- C1, C2, C3 and C18 (vegetation of the largest creeklines within the BS4 Project area); these vegetation types occur in habitats that are of value as surface drainage features (particularly Boolgeeda Creek) and support numerous species restricted to such habitat (including the Priority 3 flora *Phyllanthus aridus*); C1 and C18 also contain Coolibahs *Eucalyptus victrix*, which may behave as a phreatophyte and thus be influenced by groundwater drawdown; and

 C17 and C20 (creekline vegetation dominated by Mulga); these vegetation types are likely to be restricted in terms of area of extent in the Hamersley subregion, and would also be particularly susceptible to degradation through fire.

The only vegetation types within the BS4 Project area that are considered to have no particular conservation significance are those creeklines degraded by dense infestations of Buffel Grass *Cenchrus ciliaris (ie. vegetation type C4), although these would still have some value as surface drainage features.

The remainder of the vegetation types identified are considered to be of low conservation significance, representing units that are likely to be widely distributed and relatively well represented in the Hamersley Range subregion.

1.3 Flora

A total of 367 taxa of native vascular flora from 149 genera belonging to 52 families was recorded from the BS4 Project area. In addition, six introduced flora species were recorded (Ruby Dock *Acetosa vesicaria, Buffel Grass *Cenchrus ciliaris, Birdwood Grass *C. setigerus, Whorled Pigeon Grass *Setaria verticillata, Beggars Ticks *Bidens bipinnata and Spiked Malvastrum *Malvastrum americanum).

The BS4 Project area has a moderate species richness, which is neither atypically high nor low given the location of the area, its size and the variety of habitats encompassed. The families and genera with the greatest number of species were those that are typically predominant in the vegetation of the central Pilbara, and usually have most representatives on flora lists from this region.

No Declared Rare Flora have been recorded from the BS4 Project area, and none would be expected to occur.

Five Priority flora species have been recorded within the BS4 Project area;

- the Priority 1 species, Ptilotus sp. Brockman (E. Thoma & A. Joder ET & AJ 145);
- three Priority 3 species, Abutilon trudgenii ms., Phyllanthus aridus and Sida sp. Wittenoom (W.R. Barker 1962); and
- one Priority 4 species, Eremophila magnifica subsp. magnifica.

An additional Priority 4 species, Goodenia stellata, was recorded outside the BS4 Project area and could occur within in similar habitat.

Management Recommendations 1.4

Generic impacts that will or may arise from the proposed development include:

- · vegetation clearing;
- disturbance to surface drainage systems;
- groundwater drawdown;
- introduction / spread of weeds;
- fire:
- erosion; and
- dust.

The following management measures are proposed to minimise impact to the flora and vegetation of the BS4 Project area:

- The transport route and any infrastructure areas that have not been systematically searched for rare flora should be surveyed prior to construction.
- The population of the Priority 1 Ptilotus sp. Brockman within the BS4 Project area south of the central mine pit should not be disturbed. The access track through this area should be closed to prevent further erosion, and all staff and contractors should be made aware of the significance of this area as part of the on-site induction programme.
- The locations of the other Priority flora should be considered as part of the mine planning process and avoided if possible.
- Wherever possible, avoid disturbance to surface drainage features through sensitive mine planning. Where disturbance is unavoidable, install sufficient culverting to maintain surface water flows.
- Undertake an assessment of the likely impacts of groundwater drawdown on vegetation of the BS4 Project area once hydrological studies are complete, potentially including a stable isotope study to determine the source of water sustaining Mulga within vegetation type P1.
- Review the assessment of vegetation conservation significance following completion of an additional PATN floristic analysis, to be conducted once further data from the locality becomes available.
- Vegetation clearing should be kept to the minimum necessary for safe construction and operation of the BS4 Project, particularly in areas adjacent to vegetation of higher conservation significance.
- Weed control measures should be developed and implemented to prevent the introduction or spread of weeds in the BS4 Project area. A Weed Hygiene and Management Plan should be prepared in consultation with CALM prior to construction commencing.
- Prepare and implement a Fire Management Plan to minimise the risk of unplanned fires in the BS4 Project area.
- A Topsoil Management and Rehabilitation Plan should be prepared for all non-permanent cleared areas, in liaison with CALM, the Department of Environment and Department of Industry and Resources prior to the commencement of construction activities. This plan should include use of provenance collected native seed, characterisation and management of topsoil, and the respreading of cleared vegetative material. Recovery monitoring should also be carried out, with any rehabilitation failure subject to additional treatment to a suitable standard.
- Standard dust suppression measures should be implemented across the BS4 Project area during construction and operation to minimise effects on surrounding vegetation.
- Hamersley Iron should consider providing funding towards further scientific research. Appropriate topics could include the distribution, ecology and/or genetics of *Ptilotus* sp. Brockman.

2.0 Introduction

Background to the BS4 Project and Location of the 2.1 **Project Area**

Hamersley Iron Pty Ltd (HI) is proposing to develop the Brockman Syncline 4 (BS4) Project. The BS4 Project is situated approximately 25 km south-west of the existing Brockman 2 Mine (B2), and approximately 58 km west of Tom Price in the Pilbara Region of Western Australia (Figure 2.1).

The major components of the BS4 Project are:

- three new mine pits (eastern, western and central);
- associated mine infrastructure (waste dumps, haul roads);
- an extension of the existing B2 rail spur to BS4 (approximately 35 km in length); and
- other associated infrastructure (a new camp, mine offices, a new airstrip, bore fields, power transmission lines, bulk fuel storage, vehicle workshops, waste water treatment plant, etc).

While the final locations for these components have not yet been determined, indicative locations are shown in Figure 2.2.

The BS4 Project was referred to the EPA on 22 October 2004 and the level of assessment set as Public Environmental Review (PER) with a four-week public review period. No appeals were made against the level of assessment.

To provide input to the environmental assessment process, Biota Environmental Sciences was commissioned to conduct biological surveys of the BS4 Project area.

Scope and Objectives of this Study 2.2

This report documents the results of the vegetation and flora study done for the BS4 Project. The surveyed Project area comprised an area of approximately 16 km by 5.5 km surrounding the range of hills that includes the BS4 deposits, together with a transport corridor of approximately 32 km by 500 m extending north from BS4 to existing operations at Brockman 2.

The vegetation and flora survey was planned and implemented as far as practicable according to the Environmental Protection Authority (EPA) Position Statement No. 3 "Terrestrial Biological Surveys as an Element of Biodiversity Protection" (EPA 2002) and Guidance Statement No. 51 "Terrestrial Flora and Vegetation Surveys for Environmental Impact Assessment in Western Australia" (EPA 2004).

As such, this study aimed to:

- provide detailed baseline information regarding vegetation and flora values of the BS4 Project area (this incorporated a desktop review of available information, together with a field study, utilising techniques generally accepted as standard for the region, which addressed: description and mapping of vegetation types occurring in the BS4 Project area; identification of any vegetation types of particular conservation significance; cataloguing of the flora present within the Project area; and collation of information regarding any rare flora or other flora of conservation interest);
- place the information from the BS4 Project area in regional context by comparison with available data from other localities;
- provide management recommendations to minimise impact to vegetation types and flora species of particular conservation significance within the BS4 Project area.

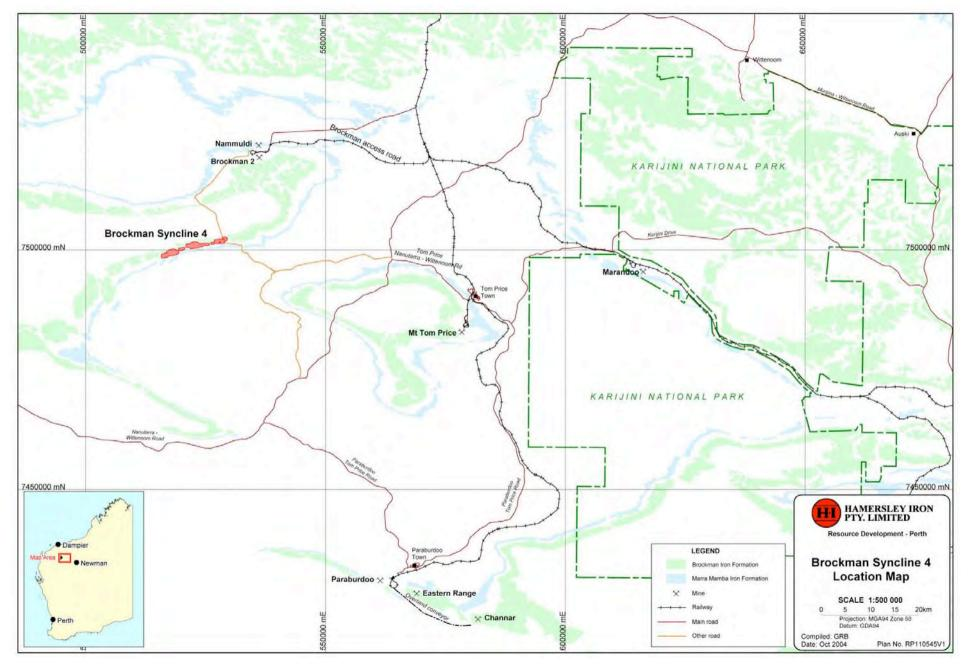
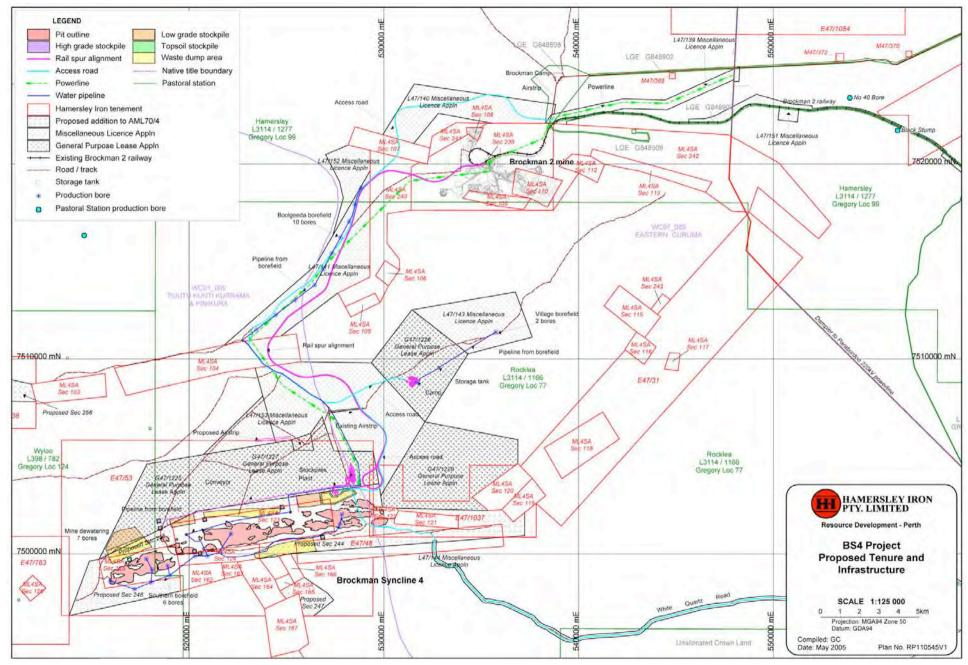


Figure 2.1: Location of the BS4 Project area, in relation to other existing or proposed mining areas near Tom Price.



Proposed layout of the BS4 Project. Figure 2.2:

2.3 Purpose of this Report

This report describes the methodology employed for the vegetation and flora survey of the BS4 Project area, documents the findings of the survey, and presents management recommendations to minimise impacts of the Project. It is intended for use as a supporting document to the Public Environmental Review (PER) for the BS4 Project, to be assessed as part of the Environmental Impact Assessment process. The survey itself and this document are subject to certain limitations, outlined in Section 3.9).

2.4 Existing Environment

2.4.1 Geology of the BS4 Project Area

The BS4 Project area includes a variety of geological types. On the Geological Survey of Western Australia 1:500,000 scale map sheets (Thorne and Trendall 2001), these are:

- AFm (Maddina Formation: massive to amygdaloidal basaltic flows and breccia, andesite, dacite and rhyolite; local thin beds of sandstone and dolomite: metamorphosed),
- AFj (Jeerinah Formation: Carbonaceous mudstone and siltstone, thin-bedded sandstone, chert, felsic volcaniclastic rock, basalt, and dolomite: metamorphosed), and
- AHm (Marra Mamba Iron Formation: chert, banded iron-formation, mudstone, and siltstone; metamorphosed); all dominating the low hills of the BS4 Project area;
- Qx (Undivided Quaternary Deposits: includes colluvium, reworked alluvium, eolian sand, and clay) dominating the broad valley in the north of the main Project area; and
- PHb (Brockman Iron Formation: banded iron-formation, chert, mudstone and siltstone; metamorphosed) around the margins of the broad valley.

2.4.2 Major Physiographic Units

Beard (1975) identified four major physiographic units within the Fortescue District:

- Abydos Plain extending from Cape Preston east to Pardoo Creek, and south to the Chichester Range; including alluvial plains, low stony hills and granite outcrops; comprising largely granitic soils, with alluvial sands on the coastal portion;
- Chichester Plateau a plateau of mainly basalts, with included siltstone, mudstone, shale, dolomite and jaspilite; forming a watershed between numerous rivers flowing north through the Abydos Plain to the coast, and the Fortescue drainage on the southern side of the range;
- Fortescue Valley occupying a trough between the Chichester and Hamersley Plateaux;
 the eastern portion drains into the Fortescue Marshes; and
- Hamersley Plateau rounded hills and ranges, mainly of jaspilite and dolomite with some shale, siltstone and volcanics.

The BS4 Project area lies towards the western end of the Hamersley Plateau.

2.4.3 IBRA Bioregion

The Interim Biogeographic Regionalisation for Australia (IBRA) recognises 85 bioregions (Environment Australia 2000). The BS4 Project area lies within the Pilbara bioregion, which is divided into four subregions: Roebourne Plains, Chichester, Fortescue Plains and Hamersley. These subregions are largely equivalent to the physiographic regions of Beard (1975) (see Section 2.4.2), although the coastal portion of Beard's Abydos Plain unit comprises the Roebourne Plains subregion, while the inland portion is included under the Chichester subregion. The BS4 Project is located at the western end of the Hamersley subregion.

With increasing survey work in the Pilbara, it is becoming apparent that this region is one of the centres of biodiversity in the State. This appears to be related to the diversity of geological, altitudinal and climatic elements in the region, as well as a function of its location. The Pilbara is located in a transitional zone between the floras of the Bassian (southwest), Eyrean (central desert) and southern Torresian (tropical) bioclimatic regions, and contains elements of all of these floras (see for example van Leeuwen and Bromilow (2002) for a detailed discussion of the significance of the Hamersley Range). In recognition of this high species diversity and the high levels of endemism in the region, the Pilbara has been nominated as one of 15 national biodiversity "hotspots" by the Minister for the Environment and Heritage (go to www.deh.gov.au/minister/env/2003/mr03oct03.html).

2.4.4 **Conservation Reserves in the Locality**

The main conservation reserve in the locality is Karijini National Park, some 90 km to the east of the BS4 Project area.

The Pilbara bioregion is listed as a medium priority for funding for land purchase under the National Reserves System Co-operative Program due to the limited representation of the area in conservation reserves. Portions of various pastoral leases in the region have been nominated for exclusion for public purposes in 2015, when the leases come up for renewal. Many of the submissions are from the Department of Conservation and Land Management, with the intention of adding these areas to the existing conservation estate in order to provide a comprehensive, adequate and representative reserve system. None of these proposed exclusions are located in the vicinity of the BS4 Project.

2.4.5 **Land Systems of the BS4 Project Area**

Land System (Rangelands) mapping covering the BS4 Project area has been prepared by the Western Australian Department of Agriculture (Payne et al. 1988, Department of Agriculture 2002) (see Figure 2.3). These are broad units that each consist of a series of "land units" that occur on characteristic physiographic types within the Land System.

One hundred and seven (107) Land Systems occur in the Pilbara bioregion (see Section 2.4.3). [This information was obtained by merging the Ashburton Land System mapping (Payne et al. 1988) and Pilbara Land System mapping (Department of Agriculture 2002) and intersecting this with the Pilbara bioregion (Environment Australia 2000) in ArcView 3.2.]

The Project area includes areas of the Land System units listed in Table 2.1. (Note that the areas of calcrete in the northwestern corner of the main BS4 Project area that were mapped by Payne et al. (1988) as Robe Land System have been reclassified by us as Table Land System, as the latter is believed to be a more accurate representation.)

With the exception of the Table Land System, all of the Land Systems in the BS4 Project area are relatively extensive in terms of their area within the Pilbara bioregion. When the resultant Land System areas are ranked from 1 (smallest area within the Pilbara bioregion) to 107 (greatest area), Rocklea ranked 107th, Newman 106th, Boolgeeda 103rd, River 101st, Platform 92nd and Robe 76th. The Table Land System ranked 31st, with a total area of 20,645 ha or approximately 0.1% of the total area of the Pilbara bioregion.

The area of each Land System within the BS4 Project area is less than 1% of the total mapped for the Pilbara with the exception of the area of Table Land System, which is 1.5% of the total (Table 2.2).

Most of the Land Systems occurring in the BS4 Project area are widespread through at least the Hamersley subregion, whilst the River, Newman and Rocklea Land Systems are widespread through the entire Pilbara bioregion (see Table 2.2). The Table Land System has scattered occurrences within the Pilbara bioregion, but is relatively widespread in the northern Gascoyne region (the extent of the Ashburton Land System mapping).

All of the Land Systems occurring within the BS4 Project area are also represented within the Karijini National Park, some 90 km to the east.

Land Systems in the BS4 Project area (data from Payne et al. 1988, Department of Table 2.1: Agriculture 2002).

Land System	Description	
Boolgeeda	Stony lower slopes and plains found below hill systems supporting hard and soft	
	spinifex grasslands and mulga shrublands; occupies the north-eastern section of the	
	main BS4 Project area as well as the majority of the transport corridor.	
Newman	Rugged jaspilite plateaux, ridges and mountains supporting hard spinifex grasslands;	
	coincides with the orebodies and a small section of the transport corridor.	
Platform	Dissected slopes and raised plains supporting hard spinifex grasslands; occurs as small	
	areas within the centre and on the eastern edge of the main BS4 Project area and	
	within the transport corridor.	
River	Active flood plains and major rivers supporting grassy eucalypt woodlands, tussock	
	grasslands and soft spinifex grasslands; common throughout the Pilbara in major river	
	systems such as the Yule, de Grey and Fortescue Rivers, and Weeli Wolli Creek; only	
	one occurrence mapped, along the northern edge of the main BS4 Project area	
	within Boolgeeda Creek.	
Robe*	Low limonite mesas and buttes supporting soft spinifex (and occasionally hard	
	spinifex) grasslands; occurs as narrow areas along the southern boundary of the main	
	BS4 Project area.	
Rocklea	Basalt hills, plateaux, lower slopes and minor stony plains supporting hard spinifex	
	(and occasionally soft spinifex) grasslands; small occurrences along the southern	
	edge of the main BS4 Project area.	
Table*	Low calcrete plateaux; occurs as two areas in the north-western section of the main	
	BS4 Project area.	

Based on our ground-truthing of the BS4 Project area, two polygons ascribed to the Robe Land System by Payne et al. (1988) actually represent the Table Land System, as characterized by the presence of calcrete outcroppings. Both of these polygons are in the north-western portion of the main Project area.

Distribution of Land Systems within the BS4 Project area and wider Pilbara region (data from Payne et al. 1988 and Department of Agriculture 2002). Table 2.2:

Land	Total Area in the	Number of	General Distribution through the Pilbara Bioregion	Area within BS4 Project	
System	Pilbara Bioregion	Mapping		A	rea
	(Rank†)	Polygons in the Pilbara Bioregion		Hectares	% of total in Pilbara
D 1 1	0(4 (041 (400ml)	F00		F 400 0F	bioregion
Boolgeeda	961,634 ha (103 rd)	588	Widespread with a large number of occurrences, particularly through the Hamersley Range subregion.	5409.05	0.6%
Newman	1,993,741 ha (106 th)	321	Relatively widespread through the Hamersley Range, also occurring as a band along the Chichester Range to the north of the Fortescue Marsh; numerous occurrences.	4,518.07	0.2%
Platform	236,335 ha (92 nd)	169	Occurs predominantly in the Hamersley Range with small occurrences also in the Chichester Range.	518.18	0.2%
River	482,175 ha (101st)	126	Widespread in major river systems.	697.96	0.1%
Robe*	128,859 ha (76 th)	251	Occurs within the central and western region of the Hamersley subregion, with a few occurrences in the Chichester subregion.	100.76	0.1%
Rocklea	2,881,199 ha (107 th)	385	Widespread through both the Hamersley and Chichester Ranges.	247.65	<0.1%
Table*	20,645 ha (31st)	47	Scattered occurrences in the south of the Pilbara bioregion and also within the Gascoyne bioregion.	304.09	1.5%
Pilbara Total	17,800,478 ha	5636			

Ranking of Land System in terms of area out of the 107 Land Systems in the Pilbara bioregion; ranked from least abundant in terms of area (1) to most abundant (107).

Based on our ground-truthing of the BS4 Project area, two polygons ascribed to the Robe Land System by Payne et al. (1988) actually represent the Table Land System, as characterized by the presence of calcrete outcroppings. Both of these polygons are in the north-western portion of the main Project area.

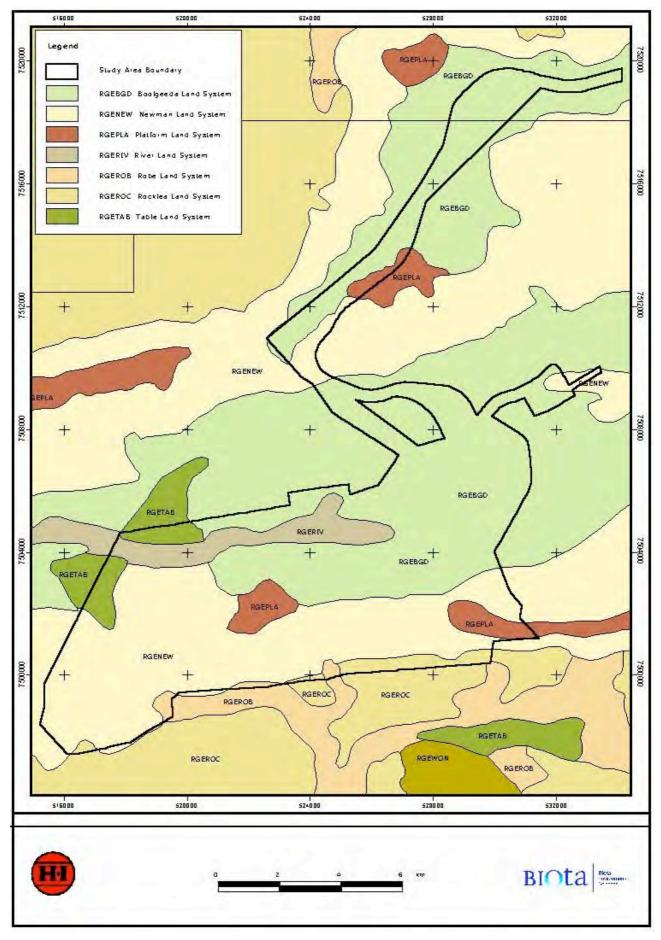


Figure 2.3: Land Systems of the region including the BS4 Project area.

2.4.6 **Previous Botanical Studies in the Area**

Beard's Vegetation Mapping

Beard (1975) mapped the vegetation of the Pilbara at a scale of 1:1,000,000. The BS4 Project area lies entirely within the Fortescue Botanical District of the Eremaean Botanical Province as defined by Beard. The vegetation of this province is typically open, and frequently dominated by spinifex, wattles and occasional Eucalypts.

The BS4 Project area contains two of Beard's broad mapping units:

- Snappy Gum Eucalyptus leucophloia scattered trees over Triodia wiseana hummock grassland on the hills of the BS4 range and the stony undulating plains of the transport corridor; and
- An area of Mulga Acacia aneura continuous low woodland on the broad stony plain to the north of the BS4 range.

Given the coarse scale of Beard's mapping, these mapping units show only a broad correspondence with the vegetation types identified by the current study (see Section 4.2).

Other Botanical Studies

Like much of the Pilbara region, the area surrounding and including the BS4 Project area is relatively poorly known. There are no published studies relating specifically to the area.

We are aware of only two botanical studies that have been done in the Brockman area, both of which are unpublished:

- A flora and vegetation survey of the Brockman 2 detritals and transport corridor (Mattiske and Associates 1990); and
- A flora and vegetation survey of the Nammuldi and Silvergrass areas, near Brockman 2 (Halpern Glick Maunsell 1999).

As mentioned previously, the Department of Agriculture (2002) has carried out a broadscale survey of parts of the Pilbara. This will result in brief descriptions of the vegetation of the Land Systems (Rangelands), however these are not yet available. CALM has also sampled flora of numerous hilltops in the Hamersley Range (van Leeuwen and Bromilow 2002).

3.0 Methodology

Desktop Review 3.1

Information reviewed for this study included:

- internal reports by Hamersley Iron Pty Ltd describing rare flora searches of the BS4 Project area;
- a search of the CALM and Western Australian Herbarium databases for Declared Rare Flora (DRF) and Priority Flora recorded in the vicinity of Brockman; and
- review of information provided by the documents described in Section 2.4.6.

The search of the CALM and WA Herbarium databases was done in January 2005 for DRF and Priority Flora recorded within a ~150 km2 area centred on the BS4 Project area. The search area was bounded by the following coordinates:

NW: 116° 30′ E, 22° S;

118° E. 22° S: NE:

SE: 118° E, 23° 30′ S; and

116° 30' E, 23° 30' S. SW:

The search yielded 88 records of 37 Priority species (no Declared Rare Flora records were returned for this area). The locations of these records were investigated in ArcView to indicate populations in the vicinity of the BS4 Project area.

3.2 **Botanical Survey Team and Field Survey Timing**

Rare flora searches of the BS4 Project core area were carried out by Emil Thoma and Anna Joder (botanists with Hamersley Iron) from the 27th of February to the 7th of March, the 10th to 15th of April, the 26th to 29th of May, and the 4th to 11th of June 2003. Michi Maier and Kelli McCreery (botanists with Biota) also participated in the searches from the 4th to 7th of March 2003. Additional rare flora searches were done along some proposed hydrological drill lines immediately west of the BS4 Project area between 4th and 9th of May and on June 3rd by Emil Thoma and Anna Joder.

The vegetation survey and the overall flora survey were carried out by Michi Maier, Raimond Orifici and Hana Eynon (botanists with Biota) between the 6th and 16th of October 2004.

There were no particularly heavy rainfall events over the summer of 2003, however rainfall was sustained and relatively consistent (see Figure 3.1). Numerous annual species were recorded during the rare flora searches done in 2003, and it is believed that ephemeral rare flora (and other cryptophytes such as the Priority 4 Goodenia stellata, which dies back to a perennial rootstock on a seasonal basis) would have been observed if present. Conditions during the vegetation and flora survey in 2004 were dry and many ephemeral flora were dead, however most species were still recognisable. It is estimated that greater than 90% of the flora present within the BS4 Project area would have been recorded through the survey work conducted in the area to date.

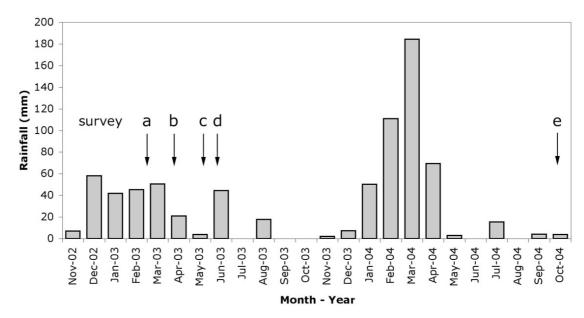


Figure 3.1: Monthly rainfall for Tom Price from November 2002 to October 2004 and timing of the flora surveys (data supplied by Bureau of Meteorology). Survey codes: a, b, c, d = rare flora searches in early March, April, May and June of 2003 respectively; e = vegetation and flora survey in October 2004.

3.3 **Rare Flora Searches**

A total of 66 person days was spent searching the BS4 Project core area for rare flora between February and June 2003 (see Section 3.2). The BS4 range and sections of the flats surrounding it were traversed systematically on foot, with observers spaced between 50-80 m apart depending on the terrain and density of vegetation (see Figure 3.2). The transport corridor has not been surveyed for rare flora, however the final transport route and any other infrastructure areas not yet searched will be surveyed prior to construction.

The locations of any Priority flora or other flora of interest were recorded using a hand-held GPS in WGS84 datum, Zone 50 (equivalent to GDA94 datum). Estimates were made of population size, and other details such as habitat and associated flora species were also noted. Voucher specimens were also collected for lodgement with the Western Australian Herbarium. Rare Flora Report forms will be completed and lodged with CALM by Hamersley Iron.

3.4 Assessment of Floristic Quadrats

The locations of the detailed flora recording quadrats were chosen to represent the range of vegetation types occurring within the BS4 Project area.

Quadrats were typically 50 m x 50 m, as this size gives a good sample of flora presence in the Pilbara. It also gives a good indication of the shrub and grass layer vegetation structure for most vegetation types in the Pilbara that occur in 'uniform' habitats (eg. plains and hillslopes, where vegetation stands are typically greater than this quadrat size). Quadrat shape and/or size were adjusted as necessary to fit smaller or oddly shaped habitats (eg. flowlines).

Quadrats were permanently marked using a steel fence dropper at one corner of the quadrat (usually the NW corner). Quadrats were uniquely numbered from BRO01 to BRO50 (note that "BRO48" was not used). Relevés were assigned a unique code using the BRO prefix, followed by the initial of the recording botanist, followed by sequential letters (eg. BRO-MF).

The following parameters were recorded for each quadrat:

- 1. Location: AMG coordinates recorded in WGS84 datum (within 1-2 m of GDA94) using a hand-held Global Positioning System (GPS), to an accuracy usually within 5 m; readings usually taken for all four corners of the quadrat;
- 2. Vegetation Description: Broad description based on the height and estimated cover of dominant species after Aplin's (1979) modification of the vegetation classification system of Specht (1970) (see Appendix 4);
- 3. Habitat: Description of landform and habitat;
- 4. Soil: Broad description of soil type and stony surface mantle;
- 5. Disturbance Details: Evidence of grazing, mining exploration activities, weed invasion, frequent fires etc. Note that fire effects are only considered as a negative impact if they are caused by repeated burning (such as that done for pastoral purposes). Fire is a natural and frequent process in the Pilbara to which the vegetation has adapted, and to class areas as being in poor condition simply because they have been recently burnt is misleading; and
- 6. Percentage Foliar Cover: Cover was estimated visually for each species. Estimates were made to the nearest percent where possible, or a range (eg. 5-10%) was used. '+' was used where only occasional individuals were present, with a cover of less than 1%.

Colour photographs of the vegetation at each site were taken using a digital camera.

Opportunistic flora collections were also made to supplement the list of species recorded from the flora survey sites. Particular attention was paid to searching habitats likely to support flora species with sporadic distributions (eg. creeklines and gorges).

3.5 **Vegetation Description**

In the current study, vegetation descriptions were based on the height and estimated cover of dominant species using Aplin's (1979) modification of the vegetation classification of Specht (1970) to include a hummock grassland category (see Appendix 4). Descriptions were made at each of the 49 quadrats (see Section 3.4), and at numerous relevés (unbounded flora survey sites).

The vegetation descriptions were grouped to arrive at vegetation units that were defined on the basis of a shared suite of perennial species with a similar range of cover values. These have been listed under the main landform/habitat type in which they were found to occur. Alternative approaches could utilise another framework, such as Land System mapping or geology.

An arbitrary coding system was used for the vegetation types, which incorporated:

- a letter designating the habitat / vegetation type: stony hills and ridges (including gorges)
 (H); creeks and floodplains (C); plains (P); and
- a number to further separate vegetation types within each group.

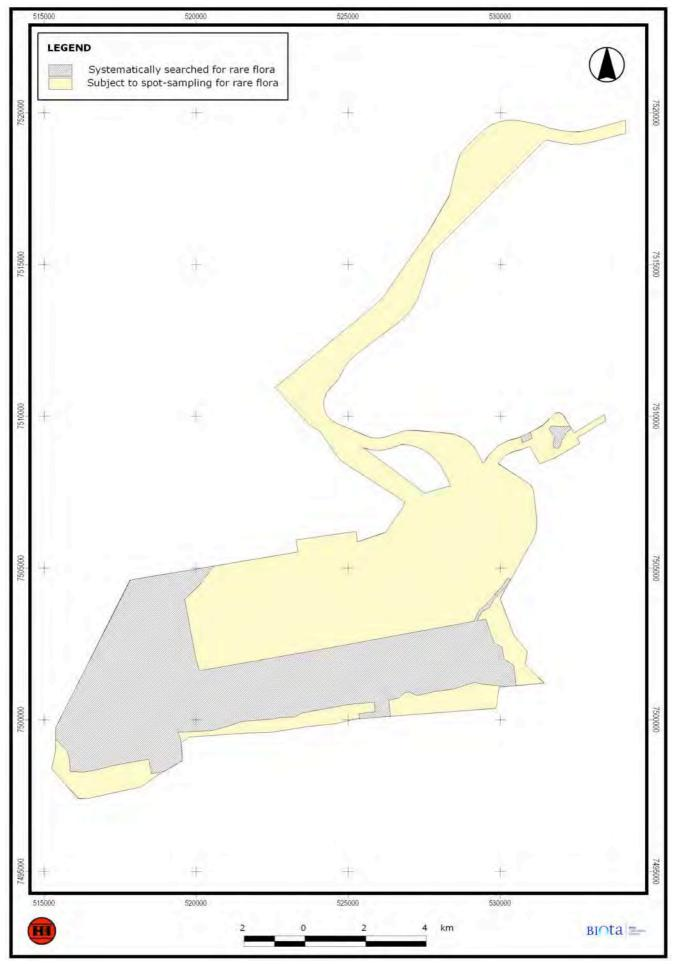


Figure 3.2: Rare flora survey effort within the BS4 Project area. Grey areas have been systematically searched for rare flora; other areas have been spot-sampled only.

3.6 Vegetation Mapping

To gather the spatial information, the quadrat and relevé vegetation descriptions were used together with the other mapping notes gathered in the field to prepare a draft map of vegetation, using rectified 1:20,000 scale colour digital photography as the background. Some of the vegetation units (mainly small flowlines) were frequently too small to show at the scale of mapping; only large occurrences of these were individually mapped.

The vegetation boundaries were subsequently digitised on-screen using the ArcView 3.2 package. The resulting shapefiles were "tagged" to provide each polygon with the vegetation unit code. Other point source datasets, such as locations of quadrats, weeds and priority flora, were generated into spatial data using MapInfo. These datasets were subsequently saved as separate MapInfo shapefiles.

These datasets, in conjunction with other data supplied from other organisations, were used in the production of the vegetation maps (Appendix 1) contained this report. All maps were produced using the MapInfo package.

3.7 Specimen Identification, Nomenclature and Data Entry

Common species that were well known to the survey botanists were identified in the field. Voucher specimens of all other species were collected and assigned a unique number to facilitate tracking of data. These were pressed in the field, and dried in a drying oven.

These vouchers were then identified by keying out, reference to appropriate publications, use of a reference collection held by ME Trudgen and Associates, and comparison to the collections held at the Western Australian Herbarium. Most specimens were identified by Michi Maier and Raimond Orifici of Biota, with assistance from Mr Malcolm Trudgen of M.E. Trudgen and Associates for various problematic groups (see Section 7.0). Specimens will be lodged with the Western Australian Herbarium and Karratha Regional Herbarium for all taxa for which suitable material is available.

Nomenclature was checked against the current listing of scientific names recognised by the Western Australian Herbarium and updated as necessary. The only outdated nomenclature retained was that relating to *Cassia*. This genus is currently recognised as *Senna* (see Randell 1989), however the older *Cassia* classification (Symon 1966) was perceived to be a more realistic level of separation of the taxa (eg. with taxa such as 'glutinosa' and 'pruinosa' recognised at specific rather than subspecific level). A more detailed discussion is contained in Trudgen and Casson (1998), while a comparison of the nomenclature under the two classifications is presented in Appendix 3.

All raw site data was entered into an Access database structure developed by Malcolm Trudgen and Ted Griffin (private consultant) held at Biota, with species names entered following identification of the specimens.

3.8 PATN Analysis of the BS4 Floristic Data

To provide an understanding of the vegetation of the survey area in relation to the surrounding region, a floristic analysis was carried out using the PATN software package (Belbin 1987). This analysis compared the floristic composition of the 50 by 50m quadrats (and some relevés) recorded in the BS4 Project area with quadrats and relevés recorded in a series of survey areas from both nearby and some distance away in the Hamersley and Chichester Ranges. The PATN analysis was run by Mr Ted Griffin (private consultant), with assistance from Mr Malcolm Trudgen (ME Trudgen and Associates) to ensure that datasets were rationalised.

The analysis was run on presence/absence data for some 789 sites (standard 50m by 50m floristic survey quadrats, or well-recorded relevés). The combined dataset included 66 sites from the current study of the BS4 Project area, together with 723 sites from nine other survey areas in the Pilbara:

- 119 sites from Cape Preston, west of Dampier (Biota and Trudgen 2001); ~220 km northwest of BS4;
- 55 sites from Mesa A and Mesa G, near Pannawonica (Biota 2005c); ~150 km northwest of BS4;
- 12 sites from the Mesa J Extension, near Pannawonica (Biota 2003); ~150 km northwest of BS4:
- 102 sites from the West Angelas Millstream Rail Segment, extending from the Fortescue Slopes study area along the lower slopes of the Chichester Range parallel to the existing Hamersley Iron rail line, then to Barowanna Hill; ~120 km north of BS4;
- 46 sites from a rail corridor in the Four Corners Bore area on Hamersley Station (Trudgen and Casson 1998); ~60 km east of BS4;
- 2 sites from near Eight Mile Well on Hamersley Station (Trudgen and Casson 1998); ~60 km east of BS4;
- 305 sites from the core area surveyed for Robe River Iron Associates' West Angelas mine (Trudgen and Casson 1998); ~175 km east-southeast of BS4;
- 45 sites from Hamersley Iron's Yandi Expansion area (Biota 2004d); ~210 km east of BS4; and
- 37 sites from the Mindy Mindy area (Biota 2004c); ~225 km east of BS4.

Incompletely recorded floristic survey quadrats were excluded from the analysis, and relevés (unbounded floristic survey sites) were included where the list of species recorded was believed to be a good sample of the available flora.

The combined species list from the 10 projects was reviewed for errors and inconsistencies in nomenclature. Where there were multiple taxa that were considered likely to represent the same species, these were all referred to a single taxon identification code and thus treated as a single entity in the analysis (eg. records of *Convolvulus "angustissimus"* and *C. "clementii"* were treated as belonging to the same taxon, as were records of *Triodia epactia* and *Triodia pungens*). Where a taxon name could potentially refer to more than one entity across different projects (eg. *Euphorbia* sp., *Tephrosia* sp.), it was excluded from the analysis.

3.9 Limitations of this Study

A number of limitations of the field survey and subsequent conservation assessments are discussed in the following section. These are factors that must be considered when reviewing and applying the results of this study. Despite these limitations, the field study and the subsequent analyses are believed to give a reasonable representation of the flora and vegetation values of the BS4 Project area.

The main limitations of this study are as follows:

- Some areas of the BS4 Project area have not yet been searched for rare flora (particularly the transport corridor), however this is planned to be done prior to construction.
- Fungi and nonvascular flora (eg. algae, mosses and liverworts) were not specifically sampled.
- Although the field work was done at an appropriate time for detecting most ephemeral
 flora, some species (eg. annual daisies that would germinate mostly after late winter rains)
 would not have been present or identifiable at the time of survey.
- As the sites were only sampled once, additional species would probably be recorded if the sites were revisited. The species lists should therefore be taken as indicative rather than exhaustive.
- As the study sampled only a portion of the BS4 Project area, not all of the variation in vegetation, nor all the flora species, would have been identified.
- The vegetation units for this study were defined based on interpretation of aerial photography signatures combined with the site data and field mapping notes recorded

during the field survey. As it was not possible to map areas outside the BS4 Project area in this way, the distribution of these units outside the Project area can only be inferred by their correlation with the Land Systems mapping prepared by the Department of Agriculture. This means that there is a level of uncertainty regarding the assessment of distribution of these vegetation types outside the current Project area.

- The PATN floristic analysis is limited by a lack of comparable sites in the Brockman / Tom Price area. Sites from the two closest survey areas (Four Corners Bore and Eight Mile Well, both ~60 km from BS4) were mainly located on plains and lower slopes with substantial amounts of Mulga; only a small number of sites from Four Corners Bore were located in similar physiographic units to those occurring in the BS4 Project area (eg. Triodia wiseana hummock grasslands on low stony spurs).
- There would be some level of error associated with the species identifications contained in the combined dataset utilised for the PATN floristic analysis. Although most of the species identifications were done using comparison with a single reference set, some of the data comes from field identifications. The degree of such errors in this dataset is not believed to be of an order that would affect the outcomes. In addition, the various projects were done over a substantial timeframe (several years), and some taxa that were differentiated relatively recently (eg. Triodia epactia) would not have been distinguished in earlier surveys. The latter issue was dealt with by treating suspect taxa as a single entity (see above).
- The combined dataset used for the floristic analysis includes relevé as well as quadrat data. Some of the relevés in the datasets would have been less well sampled than others due to time / access restrictions. Any noted to be incomplete (or to sample mixed habitats) were excluded from the analysis, however some incomplete sites or sites representing mosaics may have been left in the dataset. As such sites would not be likely to group with well recorded sites, this was not considered to be a significant problem in the analysis, which was intended to see if variation in the BS4 Project area was replicated in the other survey areas.

4.0 **Vegetation**

Overview of Vegetation Types 4.1

Fifty-three (53) broad vegetation types were defined for the BS4 Project area. These included:

- hummock grasslands of *Triodia* species (mainly *T. wiseana*) with a variable shrub overstorey on low stony hills;
- tall shrublands of mixed species, usually with an overstorey of Eucalyptus or Corymbia, in
- open woodlands of Coolibah Eucalyptus victrix over herblands in the gravelly bed of Boolgeeda Creek; and
- Mulga Acacia "aneura" and Snakewood A. xiphophylla tall shrublands over spinifex on plains.

4.1.1 **Level of the Vegetation Types**

The vegetation types defined for the study would each incorporate a range of structural and floristic variants. The units described are considered to range from at, to somewhat higher than, the vegetation association level, although they are not strictly defined as vegetation associations. The structural and floristic variation they include undoubtedly covers a large number of vegetation communities. The broad nature of the units defined needs to be taken into account when using them for assessing conservation value of the vegetation.

Descriptions of Vegetation Types 4.2

A description of each vegetation type is given below, grouped under the main habitat type in which each was found to occur. Maps of the distribution of the vegetation types are presented in Appendix 1, together with representative photographs. The raw data from the individual detailed flora survey sites is contained in Appendix 4.

Note that an asterisk (*) preceding a scientific name denotes that the species is introduced (not native). Note also that Cassia has been retained in preference to Senna in this document (see Section 3.7).

4.2.1 **Vegetation of Stony Hills**

H1 Corymbia hamersleyana scattered trees over Cassia pruinosa open shrubland over Triodia wiseana hummock grassland

This vegetation type was recorded from low stony hills within the transport corridor. Other associated species: Acacia exilis, A. inaequilatera, Amphipogon sericeus, Aristida contorta, Eriachne aristidea and Hibiscus sturtii var. aff. platychlamys. Site BRO35.

Eucalyptus leucophloia scattered low trees over Acacia atkinsiana open shrubland over Triodia wiseana mid-dense hummock grassland

This vegetation type was widespread on the tall stony hills of the BS4 range. Other associated species: Acacia aneura, Cassia glutinosa, Hakea chordophylla, Paraneurachne muelleri, Paspalidium clementii, Ptilotus calostachyus var. calostachyus and Solanum lasiophyllum. Relevés BRO-HA, BRO-MB, BRO-RA.

H3 Eucalyptus leucophloia scattered low trees over Acacia maitlandii shrubland to open heath over Triodia wiseana mid-dense hummock grassland

This vegetation type was recorded from the crests and upper slopes of tall stony hills in the southern section of the BS4 Project area. Scattered tall shrubs of Hakea chordophylla were also typically present. Other associated species: Acacia atkinsiana, A. hamersleyensis, Dampiera candicans, Eriachne mucronata, Indigofera monophylla, Keraudrenia nephrosperma and Triodia epactia. Sites BRO16, BRO29 and relevés BRO-MA, BRO-MF.

- H4 Acacia hamersleyensis tall open shrubland over Triodia wiseana closed hummock grassland This vegetation type was recorded from the slopes of the BS4 range. Other associated species: Acacia maitlandii, Cassia pruinosa, Eriachne mucronata, Eucalyptus leucophloia subsp. leucophloia, Goodenia stobbsiana and Hakea chordophylla. Site BRO18.
- Eucalyptus leucophloia scattered low trees over Acacia exilis (A. bivenosa) open shrubland over Triodia wiseana mid-dense hummock grassland

This vegetation type was recorded from low stony hills northeast of the airstrip. Other associated species: Cassia luerssenii, C. pruinosa, Ptilotus exaltatus var. exaltatus and P. rotundifolius. Site BRO39.

Acacia pruinocarpa tall open shrubland over Acacia stowardii open shrubland over Acacia exilis low shrubland over Triodia wiseana mid-dense hummock grassland

This vegetation type was recorded from a single low stony hillcrest in the western section of the BS4 Project area. Other associated species: Acacia aff. aneura (scythe-shaped; MET 15,743), A. marramamba and Grevillea berryana. Relevé BRO-ML.

Acacia stowardii low open woodland over Eremophila exilifolia scattered shrubs over Triodia epactia mid-dense hummock grassland

This vegetation type occurred on low stony ridges southwest of the existing BS4 camp. Other associated species: Acacia ancistrocarpa, A. aneura, A. atkinsiana and A. bivenosa. Site BRO47.

Acacia ancistrocarpa open heath to tall open shrubland over Triodia wiseana mid-dense to closed hummock grassland

This vegetation type was recorded from areas of low stony hillslopes in the western and southern sections of the BS4 Project area. Other associated species: Acacia bivenosa, A. marramamba, A. pruinocarpa, A. synchronicia, Cassia pruinosa, Indigofera monophylla and Ptilotus calostachyus var. calostachyus. Site BRO20 and relevé BRO-RB.

Eucalyptus leucophloia scattered low trees over Acacia inaequilatera tall shrubland over Triodia wiseana mid-dense hummock grassland

This vegetation was recorded along footslopes on the southern side of the BS4 range and on low hills in the transport corridor. A low shrubland of Gompholobium karijini ms. was present in places. Other associated species: Acacia maitlandii, Amphipogon sericeus, Fimbristylis simulans, Goodenia stobbsiana, Indigofera monophylla, Paraneurachne muelleri and Ptilotus calostachyus var. calostachyus. Sites BRO07, BRO24.

H10 Eucalyptus leucophloia low open woodland over Acacia bivenosa open shrubland over Triodia brizoides, T. epactia hummock grassland and Themeda sp. Mt. Barricade, Cymbopogon ambiguus open tussock grassland

This vegetation type was recorded from broad gorges in the BS4 range. Other associated species: Acacia pyrifolia, Eriachne tenuiculmis, Gossypium robinsonii, Indigofera monophylla, Petalostylis labicheoides and Triodia wiseana. Site BRO26 and relevé BRO-MM.

- H11 Eucalyptus leucophloia scattered low trees over Gossypium robinsonii, Dodonaea pachyneura (Acacia maitlandii) open shrubland over Triodia epactia mid-dense hummock grassland This vegetation type was recorded from narrow gorges in the BS4 range and occasionally in the transport corridor. Other associated species: Acacia monticola, A. pyrifolia, Cassia glutinosa, Corymbia ferriticola subsp. ferriticola, Cymbopogon ambiguus, Eriachne mucronata, Indigofera monophylla, Jasminum didymum subsp. lineare, Themeda sp. Mt. Barricade and T. triandra. Site BRO14 and relevé BRO-MH.
- H12 Eucalyptus leucophloia low open woodland over Acacia hamersleyensis open shrubland over Triodia brizoides, T. epactia mid-dense hummock grassland and Themeda triandra, Eriachne mucronata open tussock grassland

This vegetation type was recorded from gorges in the BS4 range. Eucalyptus pilbarensis was also sometimes present. Other associated species: Cymbopogon ambiguus and Themeda sp. Mt. Barricade. Site BRO17 and relevé BRO-MC.

H13 Corymbia ferriticola, Eucalyptus leucophloia scattered low trees over Acacia hamersleyensis scattered tall shrubs over Dodonaea pachyneura open shrubland over Eriachne mucronata, E. tenuiculmis, Cymbopogon ambiguus open tussock grassland and Triodia epactia open hummock

This vegetation was recorded from a narrow rocky gully in the BS4 range. Other associated species: Petalostylis labicheoides and Themeda sp. Mt. Barricade. Relevé BRO-ME.

H14 Eucalyptus leucophloia scattered low trees over Triodia wiseana mid-dense hummock grassland This vegetation was recorded from the crests of low stony hills in the BS4 core area and also occasionally in the transport corridor. Apart from the dominant flora, other species occurred at very low densities. Other associated species: Acacia pruinocarpa, Hakea chordophylla and Solanum lasiophyllum. Site BRO44.

H15 Eucalyptus leucophloia scattered low trees over Triodia epactia mid-dense hummock grassland This vegetation was recorded from the lower slopes of hills in the BS4 core area and also occasionally in the transport corridor. As for vegetation type H14, species other than the dominant flora occurred as only scattered individuals. Other associated species: Acacia pruinocarpa, Goodenia stobbsiana, Indigofera monophylla and Ptilotus calostachyus var. calostachyus. No sites from this study.

H16 Eucalyptus leucophloia scattered low trees to low open woodland over Astrotricha hamptonii, Ficus brachypoda scattered tall shrubs over Themeda sp. Mt Barricade, Eriachne mucronata open tussock grassland and Triodia brizoides, T. epactia open hummock grassland

This vegetation was recorded from the small breakaways that occur on the southern side of hills within the BS4 range. Pockets of Mulga were often present. Other associated species: Cassia glutinosa, Dodonaea pachyneura and Harnieria kempeana subsp. muelleri. No sites from this study.

4.2.2 **Vegetation of Plains**

Acacia aff. aneura (narrow fine veined; site 1259), A. ayersiana, A. tetragonophylla tall shrubland over Eremophila forrestii, Acacia bivenosa shrubland over Triodia epactia mid-dense hummock grassland

This vegetation type was recorded only in the western section of the BS4 Project area, from the broad drainage area through the valley south of the BS4 range. Other associated species: Acacia synchronicia, Corymbia hamersleyana and Petalostylis labicheoides. Relevé BRO-MD.

Acacia ayersiana low open forest/woodland over Eremophila forrestii open shrubland over Triodia epactia, T. wiseana hummock grassland

This vegetation was recorded from plains at the head of a drainage system in the eastern section of the BS4 Project area. Other associated species: Acacia atkinsiana, Eriachne pulchella subsp. dominii, Streptoglossa bubakii and Trichodesma zeylanicum var. zeylanicum. Site BRO04.

- Eucalyptus leucophloia scattered low trees over Acacia aneura (various forms), A. ayersiana tall open shrubland over Triodia epactia, T. wiseana mid-dense hummock grassland This vegetation was recorded from plains surrounding the BS4 range. Three forms of Mulga (Acacia aneura) were present as dominants in the overstorey strata: Acacia aff. aneura (narrow fine veined; site 1259), A. aff. aneura (scythe-shaped; MET 15,743), and A. aneura var. longicarpa. The hummock grassland was dominated by varying amounts of Triodia epactia and/or T. wiseana. Other associated species: Acacia bivenosa, A. stowardii, A. synchronicia, Ptilotus exaltatus var. exaltatus and P. polystachyus var. polystachyus. Sites BRO01, BRO05, BRO28.
- Acacia xiphophylla, A. aneura (flat curved; MET 15,548) low woodland to tall open shrubland over Eremophila cuneifolia, Rhagodia eremaea low open shrubland over Triodia wiseana open to middense hummock grassland

This vegetation type was recorded from stony plains surrounding the BS4 range. The hummock grassland was very occasionally dominated by Triodia epactia. Other associated species: Acacia bivenosa, A. synchronicia, Cassia oligophylla, C. "stricta", Enchylaena tomentosa, Maireana georgei, Ptilotus obovatus var. obovatus, Salsola tragus and Solanum lasiophyllum. Sites BRO19, BRO23.

Acacia xiphophylla, A. aff. aneura (narrow fine veined; site 1259) tall shrubland over Triodia brizoides, T. epactia open hummock grassland

This vegetation type occurred in patches on the stony plain in the valley at the southernmost edge of the BS4 Project area. Other associated species: Acacia synchronicia, Cassia "stricta", Eucalyptus leucophloia subsp. leucophloia, Ptilotus schwartzii var. schwartzii and Triodia longiceps. Site BRO43 and relevé BRO-MI.

Corymbia deserticola scattered low trees over Acacia atkinsiana, A. exilis tall open shrubland over Triodia wiseana closed hummock grassland

This vegetation type occurred on stony undulating plains surrounding the BS4 range and in the transport corridor. The shrub overstorey was dominated by varying amounts of Acacia atkinsiana and A. exilis, sometimes with other species such as A. inaequilatera. Other associated species: Acacia ancistrocarpa, A. bivenosa, A. stowardii, Cassia pruinosa, Goodenia stobbsiana, Haloragis gossei, Ptilotus rotundifolius and Stackhousia intermedia. Sites BRO02, BRO03, BRO15, BRO30, BRO37.

Corymbia deserticola low open woodland over Acacia atkinsiana shrubland to tall shrubland over Triodia epactia, T. wiseana mid-dense hummock grassland

This vegetation type was recorded from areas of the stony undulating plains that were extensively dissected by minor flowlines. The vegetation was similar to vegetation type P6 but had a more dense shrub overstorey and included Triodia epactia in the hummock grassland understorey. Other associated species: Acacia ancistrocarpa, A. aneura var. longicarpa, A. exilis, A. tenuissima, Amphipogon sericeus, Codonocarpus cotinifolius, Eucalyptus gamophylla, Hakea Iorea subsp. Iorea, Paraneurachne muelleri and Ptilotus helipteroides var. helipteroides. Sites BRO08, BRO33, BRO36.

Eucalyptus xerothermica low open woodland over Eremophila fraseri scattered shrubs over Triodia wiseana mid-dense hummock grassland

This vegetation type was recorded only from areas of stony undulating plain north of the existing BS4 camp. Other associated species: Acacia exilis, Cassia luerssenii, Solanum lasiophyllum and Triodia epactia. Site BRO50.

- Eucalyptus socialis low open woodland over Triodia wiseana open hummock grassland This vegetation type was recorded from small patches of calcrete in the transport corridor. Other associated species: Goodenia microptera, Haloragis gossei, Paraneurachne muelleri, Ptilotus exaltatus var. exaltatus, P. clementii, Salsola tragus and Templetonia egena. Site BRO34.
- P10 Eucalyptus leucophloia, E. xerothermica scattered low trees over Acacia bivenosa, A. exilis open shrubland to tall open shrubland over Triodia wiseana, T. angusta mid-dense hummock grassland This vegetation type was recorded from areas of stony calcrete plain in the western and southern sections of the BS4 Project area. The shrub layer was dominated by Acacia bivenosa and/or A. exilis. Other associated species: Acacia bivenosa (wispy/weeping form), A. synchronicia, Cassia luerssenii, C. oligophylla, Corymbia hamersleyana, Gossypium australe (Burrup Peninsula form), Solanum lasiophyllum and Triodia epactia. Site BRO21 and relevés BRO-MJ, BRO-MK.
- P11 Acacia synchronicia scattered shrubs over Triodia angusta mid-dense hummock grassland This vegetation type was recorded only from the very fine depositional substrates within the valley immediately south of the BS4 range. This was the main area from which the Priority 1 shrub Ptilotus sp. Brockman was collected (see Section 5.2.4). Other associated species: Acacia bivenosa, Eucalyptus socialis, Maireana georgei, Pluchea dentex, Triodia brizoides and T. longiceps. Site BRO13.
- P12 Acacia synchronicia, A. bivenosa, Cassia pruinosa, C. luerssenii mixed shrubland over Triodia brizoides closed hummock grassland

This vegetation type was recorded from the broad stony plain in the valley at the southernmost edge of the BS4 Project area. Other associated species: Acacia exilis, Cassia? oligophylla x, Solanum lasiophyllum, Triodia epactia and T. longiceps. Site BRO42.

P13 Acacia ancistrocarpa, A. bivenosa, A. synchronicia open shrubland over Triodia epactia middense hummock grassland

This vegetation type occurred on stony plains, mainly at the western edge of the BS4 Project area. Other associated species: Acacia pruinocarpa. No sites from this study.

P14 Acacia inaequilatera, A. exilis, A. bivenosa open shrubland over Triodia epactia mid-dense hummock grassland

This vegetation type occurred on a broad plain surrounding a minor creekline northeast of the BS4 airstrip. No sites from this study.

P15 Acacia bivenosa, A. exilis, A. ancistrocarpa open shrubland over Triodia wiseana mid-dense hummock grassland

This vegetation type was recorded from stony plains through the western end of the BS4 Project area. Other associated species: Petalostylis labicheoides. No sites from this study.

P16 Triodia angusta, T. longiceps mid-dense hummock grassland

This vegetation type was recorded from stony plains within a valley at the eastern end of the BS4 Project area. No sites from this study.

4.2.3 **Vegetation of Drainage Areas**

C1 Eucalyptus victrix scattered low trees to open woodland over Goodenia lamprosperma, Pluchea dentex very open herbland

This vegetation occurred in the broad gravelly, cobbly bed of Boolgeeda Creek, in the channel of a moderate-sized creekline running north-south through the most western part of the BS4 Project area, and in a creekline in the transport corridor. Other associated species: Ammannia multiflora, Bergia trimera, Digitaria brownii, Gomphrena cunninghamii and Stemodia grossa. Sites BRO09, BRO49.

Acacia pyrifolia, A. ancistrocarpa, Petalostylis labicheoides shrubland over Bonamia rosea, Tephrosia rosea var. glabrior low open shrubland over Triodia epactia hummock grassland and Themeda triandra very open tussock grassland

This vegetation type occurred on the broad, cobbly banks of Boolgeeda Creek, and also on low islands within it. Other associated species: Acacia citrinoviridis, Corchorus Iasiocarpus, Cullen Iachnostachys, Eragrostis eriopoda, Eriachne mucronata, Indigofera monophylla, Jasminum didymum subsp. lineare, Ptilotus helipteroides var. helipteroides, P. obovatus var. obovatus, Scaevola spinescens (broad form) and Trichodesma zeylanicum var. zeylanicum. Sites BRO10, BRO46.

C3 Eucalyptus xerothermica scattered low trees over Acacia citrinoviridis, Stylobasium spathulatum tall shrubland over Ptilotus obovatus var. obovatus scattered shrubs over Themeda triandra, Chrysopogon fallax very open tussock grassland

This vegetation type was recorded only from the floodplain of the moderate-sized creekline running north-south through the most western part of the BS4 Project area. Other associated species: Acacia bivenosa, Amaranthus pallidiflorus, *Cenchrus ciliaris, Cleome viscosa and Digitaria brownii. Site BRO22.

- C4 Acacia citrinoviridis tall closed scrub over *Cenchrus ciliaris closed tussock grassland This vegetation type was recorded from northern sections of the floodplain of the moderate-sized creekline running north-south through the most western part of the BS4 Project area. No sites from this study.
- C5 Eucalyptus xerothermica, Corymbia hamersleyana scattered low trees over Acacia bivenosa, A. cowleana, A. elachantha, A. exilis tall shrubland over Triodia epactia hummock grassland and Eulalia aurea open tussock grassland

This vegetation type occurred in a moderate-sized creekline towards the northern end of the transport corridor. Other associated species: Acacia ancistrocarpa, A. pyrifolia, Alternanthera nana, Bonamia rosea, Cassia oligophylla, Chrysopogon fallax, Digitaria brownii, Eremophila longifolia, Paraneurachne muelleri, Ptilotus obovatus var. obovatus, Solanum sturtianum, Themeda triandra and Triodia wiseana. Site BRO32.

C6 Eucalyptus xerothermica scattered low trees over Gastrolobium grandiflorum open heath over Chrysopogon fallax, Eulalia aurea tussock grassland

This vegetation type occurred in patches along the centre of the moderate-sized creekline towards the northern end of the transport corridor. Other associated species: Acacia pyrifolia, Alternanthera nana, Jasminum didymum subsp. lineare, Ptilotus obovatus var. obovatus and Themeda triandra. Relevé BRO-

C7 Corymbia hamersleyana, Eucalyptus xerothermica scattered trees over Acacia bivenosa open heath over Triodia angusta open hummock grassland and Themeda triandra very open tussock

This vegetation type was recorded from a single drainage through the calcareous stony plain west of the existing BS4 camp. Other associated species: Goodenia forrestii, Indigofera monophylla, Petalostylis labicheoides, Rulingia luteiflora and Santalum lanceolatum. Site BRO45.

- Corymbia hamersleyana low open woodland over Triodia epactia hummock grassland and Eriachne tenuiculmis, E. mucronata, Themeda sp. Mt. Barricade open tussock grassland This vegetation type was recorded from moderate-sized creeklines northeast of the BS4 airstrip and near the existing BS4 camp. Other associated species: Digitaria brownii, Gossypium robinsonii, Grevillea wickhamii subsp. aprica and Rulingia luteiflora. Site BRO38.
- Corymbia hamersleyana, Eucalyptus leucophloia low woodland over Grevillea wickhamii tall shrubland over Gossypium robinsonii open shrubland over Themeda sp. Mt. Barricade, Eulalia aurea and Paraneurachne muelleri open tussock grassland and Triodia epactia open hummock grassland

This vegetation type was recorded from moderate-sized creeklines northeast of the BS4 airstrip and in the transport corridor. Other associated species: Acacia bivenosa, A. exilis, A. monticola, A. pyrifolia, Eriachne tenuiculmis, Gastrolobium grandiflorum and Jasminum didymum subsp. lineare. Site BRO40.

C10 Eucalyptus leucophloia, Corymbia deserticola scattered low trees over Acacia tumida var. pilbarensis tall open scrub over Triodia epactia, T. wiseana open hummock grassland This vegetation type occurred in minor flowlines through the stony undulating plain of the transport corridor. Other associated species: Acacia atkinsiana, A. bivenosa, Corymbia hamersleyana, Digitaria brownii, Eulalia aurea and Themeda triandra. Site BRO31.

C11 Acacia citrinoviridis, A. ancistrocarpa tall open shrubland to tall closed scrub over Triodia epactia mid-dense hummock grassland

This vegetation was recorded from drainage areas in the southern section of the BS4 Project area. Other associated species: Acacia bivenosa, A. maitlandii, A. synchronicia, *Bidens bipinnata, Cassia oligophylla, Eriachne tenuiculmis, Ptilotus obovatus var. obovatus and Scaevola spinescens (broad form). Site BRO27 and relevé BRO-MG.

C12 Acacia monticola, A. maitlandii, A. atkinsiana tall open shrubland over Triodia epactia, T. wiseana mid-dense to open hummock grassland

This vegetation type was recorded from minor drainage lines through the BS4 range. Other associated species: Acacia bivenosa, A. citrinoviridis, Gossypium robinsonii, Grevillea wickhamii subsp. hispidula, Petalostylis labicheoides, Porana commixta, Rulingia luteiflora and Themeda triandra. Sites BRO06, BRO11.

C13 Corymbia hamersleyana, Eucalyptus gamophylla low open woodland over Acacia monticola, A. ancistrocarpa, A. bivenosa, Rulingia luteiflora tall closed scrub over Triodia epactia hummock grassland

This vegetation type was recorded from a flowline through the stony plain in the eastern section of the BS4 Project area. Other associated species: Acacia atkinsiana, A. exilis, Aristida contorta, Dysphania rhadinostachya subsp. rhadinostachya, Goodenia microptera and Pterocaulon sphaeranthoides. Site BRO41.

- C14 Eucalyptus leucophloia low woodland over Acacia citrinoviridis, Acacia monticola, Dodonaea pachyneura tall shrubland over Triodia epactia mid-dense hummock grassland This vegetation type was recorded from a single rocky creekline in the southern section of the BS4 Project area. Other associated species: Acacia maitlandii, A. pruinocarpa, Capparis Iasiantha, Cassia glutinosa, Cymbopogon ambiguus, Eriachne tenuiculmis, Grevillea berryana and Solanum diversiflorum. Site BRO12.
- C15 Stylobasium spathulatum shrubland over Triodia epactia hummock grassland This vegetation type was recorded from a creekline in the base of a gully in the western section of the BS4 Project area. Other associated species: Indigofera monophylla (BRO-46.12). No sites from this study.
- C16 Corymbia hamersleyana scattered low trees over Acacia bivenosa, Petalostylis labicheoides shrubland over Triodia epactia hummock grassland

This vegetation type was recorded from a broad creekline through stony plains in the southern section of the BS4 Project area. Other associated species: Acacia tetragonophylla, Amaranthus pallidiflorus, Eriachne mucronata, E. tenuiculmis, Rhagodia eremaea and Santalum lanceolatum. Site BRO25.

C17 Acacia aneura low woodland to low open forest over Chrysopogon fallax, Triodia epactia open tussock / hummock grassland

This vegetation type was recorded from a small number of creeklines with clayey substrates in the northwestern section of the main BS4 Project area and from a single creekline in the transport corridor. Other associated species: Alternanthera nana, Digitaria brownii, Goodenia heterochila, Ptilotus macrocephalus. No sites from this study.

- C18 Eucalyptus victrix, E. xerothermica low open woodland over Acacia citrinoviridis tall open shrubland over Themeda triandra, Chrysopogon fallax tussock grassland
- This vegetation type was recorded from a small number of creeklines with clayey substrates in the northwestern section of the BS4 Project area. Other associated species: Acacia aneura, *Cenchrus ciliaris. No sites from this study.
- C19 Corymbia hamersleyana scattered low trees over Acacia atkinsiana tall shrubland over Triodia epactia hummock grassland

This vegetation type was recorded from minor drainages through stony plains in the north-eastern section of the BS4 Project area. Other associated species: Acacia kempeana. No sites from this study.

C20 Acacia aff. aneura (narrow fine veined; site 1259) low open forest over Acacia citrinoviridis tall open shrubland over Triodia epactia open hummock grassland

This vegetation type was recorded from some creeklines through the low stony hills in the south-eastern section of the BS4 Project area. No sites from this study.

C21 Petalostylis labicheoides shrubland over Triodia epactia mid-dense hummock grassland This vegetation type occurred in some minor flowlines through the stony hills in the southern section of the BS4 Project area. No sites from this study.

4.3 **Results of the PATN Floristic Analysis**

The primary output of the PATN analysis was a dendrogram indicating relationships between sites on the basis of floristic composition, with sites with similar species clustering out together. Given the size of the dataset analysed, the entire dendrogram has not been reproduced here, however it is available for inspection if required.

Following generation of the dendrogram by PATN, arbitrary cut-off points were selected to generate three levels of grouping within the resultant site clusters; a 20-group level (ie. the level dividing the 789 sites into 20 groups, based on floristic composition), a 50-group level (the level dividing the 789 sites into 50 groups) and a 100-group level (the level dividing the 789 sites into 100 groups). These groups, and the vegetation types and sites from the BS4 Project area within each group, are indicated in the table in Appendix 2.

A summary of the groups at the 20-group level that contained sites from the BS4 Project area is presented in Table 4.1. None of these groups was restricted to the Project area.

Summary of vegetation* and broad habitat types for the floristic groups defined at the 20-Table 4.1: group level of the PATN analysis that contained sites within the BS4 Project area (*based on vegetation descriptions for the component sites).

20-group	Description of dominant vegetation types and habitats
Group 2	Predominantly <i>Triodia wiseana</i> hummock grasslands on stony hills and plains, usually with a sparse to open shrub overstorey of <i>Acacia bivenosa</i> and/or <i>A. pyrifolia</i> , sometimes with <i>A. xiphophylla</i> or <i>A. synchronicia</i> ; also some creekline vegetation; groups 9-20 at the 100-group level.
Group 3	Riverine vegetation (River Red Gum Eucalyptus camaldulensis and Coolibah Eucalyptus victrix woodlands) and vegetation of smaller creeks and floodplains (particularly including Eucalyptus xerothermica, Acacia pyrifolia, Triodia epactia and perennial tussock grasses); groups 21-29 at the 100-group level.
Group 15	Mainly stony hills with <i>Triodia wiseana</i> (some <i>Triodia aff. basedowii</i>) hummock grasslands with open shrublands of <i>Grevillea wickhamii</i> or <i>Acacia atkinsiana</i> and <i>A. exilis</i> ; also some Mulga shrublands on alluvial clayey plains; groups 68-70 at the 100-group level.
Group 17	Mainly Mulga and other mixed Acacia shrublands of rocky gullies and gorges; groups 77-82 at the 100-group level.
Group 19	Mainly Triodia aff. basedowii / T. "pungens" (some T. wiseana) hummock grasslands on stony hills, usually with an overstorey including Eucalyptus leucophloia, Corymbia hamersleyana, Acacia bivenosa, A. maitlandii and/or A. pruinocarpa; groups 91-93 at the 100-group level.

In contrast, one of the groups at the 50-group level contains only sites from the BS4 Project area:

group 36 contains most of the Triodia wiseana hummock grassland sites from the stony hills habitats, which typically had a shrubland overstorey including Acacia inaequilatera, A. atkinsiana and A. exilis. Acacia exilis has a relatively narrow distribution in the Hamersley Range compared to the other dominant species, and within the dataset used for the PATN analysis, was only present in the quadrats and relevés assessed at BS4. The most similar floristic cluster (group 35) contained numerous sites in similar habitats further east in the Hamersley Range, particularly at Yandi and Mindy Mindy. It appears that group 36 is largely separated on the presence of Acacia exilis and the absence of some other species more common in the eastern Hamersley Range (eg. Acacia hilliana and Triodia aff. basedowii).

At the 100-group level, six groups contain only sites from the BS4 Project area:

group 16 comprised sites on stony plains, often with calcareous soils, supporting variable shrublands (particularly including Acacia bivenosa) above hummock grasslands of Triodia wiseana, T. angusta and/or T. brizoides. Similar habitats occur along the Hope Downs and Fortescue Metals Group rail corridors between Port Hedland and Newman, and most of the vegetation types included within this group would not be expected to be restricted to this area.

- group 26 comprised sites in the creekline and floodplain vegetation types C2, C3, C5, C7, C8, C9 and C11. The reason for these sites clustering out separately from other creekline sites in this 50-group (ie. groups 28 and 29) is unclear, as the species present are not uncommon, however this cluster may be influenced by the absence of certain species such as Acacia dictyophleba that were relatively common in the latter groups. These creekline vegetation types would appear to be restricted to the vicinity of the BS4 Project area, however they are likely to be common in this locality.
- group 27 contained a single relevé (BRO-RC) that sampled an unusual vegetation type (C6: Eucalyptus xerothermica scattered low trees over Gastrolobium grandiflorum open heath over Chrysopogon fallax, Eulalia aurea tussock grassland). This vegetation type represents an unusual floristic combination that would not be expected to be common in the region.
- group 70 comprised the vegetation types of the stony hills and plains that were dominated by Acacia atkinsiana, A. exilis and/or A. inaequilatera over Triodia wiseana (H1-H6, H9, H14 and P6). As mentioned above, it is quite probable that the presence of A. exilis at these sites influenced the separation of this floristic cluster. While the vegetation types within this group are floristically dissimilar from the other survey areas included in the PATN analysis, they would be expected to be common in the Brockman locality.
- group 69 comprised vegetation types that also contained Acacia atkinsiana and/or A. exilis but occurred in more mesic areas and included species such as Triodia epactia (eg. the stony plain vegetation types P6 and P7 and minor flowlines C10, C12, C13 and C14). It also included some Mulga vegetation types of clayey alluvial plains (P2 and P3). Similar to group 70, most of these vegetation types (with the exception of the Mulga types P2 and P3), would be expected to be common in the Brockman locality, however there is currently no data to indicate that they are more widespread in the region.
- group 81 comprised vegetation types H10, H11, H12 and H13, all of which occurred in rocky gullies and gorges. (H16 would also be expected to occur within this floristic group, however no sites were assessed within this vegetation type.) This group clustered out in the same 50-group division with another group of gorge sites from the West Angelas area (group 82), however there are obviously floristic differences between the two areas. The isolated habitats provided by gorges would be expected to support different suites of species in different areas, hence it is not surprising that the current analysis, which lacks additional directly comparable sites from the Brockman - Tom Price area outside of BS4, indicates that these vegetation types are floristically distinct. In the absence of additional data, these gorge vegetation types should be considered restricted to the Brockman locality.

Conservation Significance of the Vegetation Types 4.4

The following discussion has been prepared using Land Systems mapping for the Pilbara bioregion (Payne et al. 1988, Department of Agriculture 2002), review of vegetation types defined for the Nammuldi / Silvergrass study areas (Halpern Glick Maunsell 1999), and review of the results of the PATN floristic analysis to assist in the identification of uncommon vegetation types.

4.4.1 **Vegetation Condition**

As discussed in Section 3.4, the Pilbara is subject to natural wildfires, arising mainly from summer lightning strikes. Sections of the BS4 Project area had been burnt at varying times within the last five years, however as none of the area appeared degraded as a result of frequent fires arising from pastoral or other human activities, this issue is not considered further.

The vegetation types of the low stony hills habitats were generally in very good to excellent condition. These areas are not preferred grazing habitat for stock, and the stony, relatively dry substrates also tend to discourage germination and growth of weed species. The main disturbance noted in such areas was clearing of a substantial network of access tracks for mining exploration on the BS4 range.

Several creeklines in the western section of the main BS4 Project area were substantially degraded by invasion from Buffel Grass *Cenchrus ciliaris, and were also subject to grazing and trampling by cattle. These were considered to be in poor condition. These mesic environments have loose substrates that are favourable for germination and growth of weed species, which may also be spread by stock movement and/or encouraged by grazing. Weed invasion through the remainder of the Project area was very low.

The vegetation of the BS4 Project area was therefore generally considered to be in good (or better) condition, apart from some localised areas within creeklines that were substantially degraded by weeds and considered to be in poor condition.

4.4.2 Probable Distribution of the BS4 Project Vegetation Types based on their **Correspondence with Land Systems**

The main vegetation types identified by this study as occurring within each Land System are indicated in Table 4.2. Given the different scales of the two mapping exercises, an element of discretion has been used to generate the association between vegetation type and Land System to avoid spurious associations. For example, the vegetation types C1 and C2 defined by this study within Boolgeeda Creek are clearly associated with the River Land System, however the mapping of this Land System does not extend over the entirety of this major creek system. Without some interpretation of the two mapping schemes, these two vegetation types could be wrongly associated with other Land Systems.

The hummock grassland vegetation types occurring on low stony hills and plains (most of the H- and P- prefixed vegetation types) occurred through most of the Land Systems (see Table 4.2). Some vegetation types were associated with more than one Land System (eg. although vegetation type P3 occurred mainly within the Boolgeeda Land System, there were also numerous small patches within the Newman Land System).

Vegetation types C1 and C2 were strongly linked to the River Land System, which would correspond to the extent of Boolgeeda Creek. Vegetation type P10 occurred in the northwestern corner of the BS4 Project area, which corresponds to the Table Land System (see Section 2.4.5). Mulga Acacia "aneura" and Snakewood Acacia xiphophylla dominated vegetation types were most prominent within the Boolgeeda Land System, and to a lesser extent within the Newman Land System, but also occurred sporadically in the Platform and Rocklea Land Systems.

With the exception of the Table Land System, all of the Land Systems are widespread in the Pilbara and relatively abundant (see Section 2.4.5). On the basis of the Land Systems mapping, none of the vegetation types occurring within the BS4 Project area would be expected to be restricted to the Project area, however vegetation type P10 of the Table Land System may be poorly represented in the region.

Table 4.2: Association between Land Systems mapped within the BS4 Project area and vegetation types identified for this study.

Land System	Main Associated Vegetation Types of this Study Colour-coded for the following values: Mulga/Snakewood dominated (including Mulga creeks); other creeklines; vegetation occurring on calcrete; stony plains and hills; gorges and breakaways
Boolgeeda	H1, H7, H9; P3, P6, P7, P8, P9, P14; C5, C6, C8, C9, C10, C13, C17, C18, C19
Newman	H2, H3, H4, H5, H6, H8, H9, H10, H11, H12, H13, H14, H15, H16; P1, P3, P4, P7, P11, P13, P15, P16; C3, C4, C11, C12, C14, C15, C16, C21
Platform	H14, H15; C20; P2, P6
River	C1, C2
Robe*	H8; C7
Rocklea	P5, P12; C16
Table*	P10

Based on our ground-truthing of the BS4 Project, two polygons ascribed to the Robe Land System by Payne et al. (1988) actually represent the Table Land System, as characterized by the presence of calcrete outcroppings. Both of these polygons are in the north-western portion of the main Project area.

4.4.3 Occurrence of the BS4 Project Vegetation Types in Nearby Areas

On the basis of the only other recent botanical survey done in the area (the survey of the Nammuldi and Silvergrass study areas, near Brockman 2; Halpern Glick Maunsell 1999), most of the vegetation types occur in similar habitats outside the BS4 Project area (see Table 4.3).

Thirteen of the vegetation types defined for the BS4 Project area could not be correlated with the broader vegetation units defined for the Nammuldi and Silvergrass project areas (Table 4.3; Halpern Glick Maunsell 1999). These comprised three of the stony hills vegetation types, five of the plains vegetation types and five of the creekline vegetation types. Some of these vegetation types (eq. units H4, H7, H8, P8, P12, P16, C7 and C16) are likely to occur in the Nammuldi and/or Silvergrass study areas as similar habitats are present and the species are relatively common, however they cannot be matched with the vegetation descriptions given in Halpern Glick Maunsell (1999) (probably partly because they are defined at a finer level). Other vegetation types that occur on habitats with a relatively small representation in the area (eq. units P9, P11), or that include relatively uncommon species or uncommon combinations of species as dominants (eg. units C6, C15 and C20) are more likely to be genuinely absent from either the Nammuldi or Silvergrass areas (although some are known to occur elsewhere in the vicinity).

Table 4.3: Correspondence of vegetation units defined for the BS4 Project area (this study) and for the nearby Nammuldi and Silvergrass study areas (Halpern Glick Maunsell 1999).

Vegetation types of this study	Corresponding vegetation type at Nammuldi (Halpern Glick Maunsell 1999)	Corresponding vegetation type at Silvergrass (Halpern Glick Maunsell 1999)
H1, H9, H14	A2	A2
H2, H5, H6	A5	-
H3	A1	A1
H4	-	-
H7	-	-
H8	-	-
H10, H12	A4	-
H11, H13, H16	A3	A3
H15	A6	A6
P1, P2, P3	B2, B3	B2, B5
P4, P5	A7	-
P6, P7, P15	A5	-
P8	-	-
P9	-	-
P10	A8	-
P11	-	-
P12	-	-
P13, P14	A6	A6
P16	-	-
C1, C3, C4, C11, C18	B1	B1
C2, C5, B8	B4	B4
C6	-	-
C7	-	-
C9, C10, C14, C19, C21	В7	-
C12, C13	В6	В6
C15	-	-
C16	-	-
C17	B2	B2
C20	-	-

4.4.4 Assessment at the Level of the Vegetation Types Defined by this Study

None of the vegetation types occurring within the BS4 Project area are listed as Threatened Ecological Communities by CALM, however "valley floor mulga" (which may correspond to vegetation type P1) and "all major ephemeral water courses" (which may correspond to vegetation types C1 and C2 of Boolgeeda Creek) are considered to be ecosystems at risk,

principally from grazing and trampling by stock, weed invasion and large fires (see Kendrick 2001).

While the PATN analysis run for the current study indicates that a number of floristic groups have only been recorded from the BS4 Project area (see Section 4.3), it is unlikely that all of these vegetation types are genuinely restricted in the Pilbara region. The current analysis was limited by a lack of additional sites in comparable habitats in the Brockman - Tom Price locality outside of the immediate BS4 Project area. It is hoped that a second PATN analysis planned for later in 2005 will further clarify the floristic groups identified by the current exercise. This will include additional sites from the Brockman area (as data from further sampling becomes available), as well as all sites from the Hope Downs and Fortescue Metals Group surveys.

On the basis of interpretation of the current PATN analysis along with the results of the field study, one vegetation type from the BS4 Project area was considered to be of high conservation significance:

P11 (Acacia synchronicia scattered shrubs over Triodia angusta hummock grassland); this did not belong to a restricted floristic group, but was the main associated vegetation type for the Priority 1 species Ptilotus sp. Brockman (see Section 5.2.4). This vegetation type occurs extensively outside the Project area on similar substrates along the White Quartz Road (Michi Maier, Biota, pers. obs.), but is unlikely to be well represented in the Hamersley subregion.

Eighteen vegetation types were considered to be of moderate conservation significance:

- H10, H11, H12, H13 and H16 (mixed shrublands over hummock grasslands dominated by suites of species preferring rocky habitats); these vegetation types of narrow gorges, gullies and breakaways belong to a floristic group apparently restricted in the region, and support species restricted to such rocky habitats, including an apparently undescribed species of Sida (see Section 5.2.5); in addition these habitats, while widespread within the Hamersley subregion, comprise a small proportion of the total area;
- P1 (Acacia aff. aneura (narrow fine veined; site 1259), A. ayersiana, A. tetragonophylla tall shrubland over Eremophila forrestii, Acacia bivenosa shrubland over Triodia epactia middense hummock grassland); this vegetation type was restricted within the Project area to a single broad drainage area within a valley and may be poorly represented in the locality; while it does not belong to a restricted floristic group, floristically similar Mulga woodlands in drainage habitats appear to be uncommon in the region;
- P2, P3, P8, P9 and P10 (Triodia wiseana / T. angusta hummock grasslands with variable overstoreys occurring on stony plains); these vegetation types belong to floristic groups that are apparently not widespread in the region; calcrete areas in particular are not well represented in the Hamersley subregion and these vegetation types (P9 and P10) may have a restricted distribution;
- C1, C2, C3 and C18 (vegetation of the largest creeklines within the BS4 Project area); these vegetation types occur in habitats that are of value as surface drainage features (particularly Boolgeeda Creek) and support numerous species restricted to such habitat (including the Priority 3 flora Phyllanthus aridus); C2 and C3 occur within a floristic group that does not appear to be widespread in the region; C1 and C18 contain Coolibahs Eucalyptus victrix, which may behave as a phreatophyte and thus be influenced by groundwater drawdown (see Section 6.1.3);
- C6 (Gastrolobium grandiflorum open heath in a flowline); this vegetation type has an unusual floristic composition that is likely to have a restricted distribution in the region; and
- C17 and C20 (creekline vegetation dominated by Mulga); these vegetation types are likely to be restricted in terms of area of extent in the Hamersley subregion, and would also be particularly susceptible to degradation through fire.

The only vegetation types within the BS4 Project area that are considered to have no particular conservation significance are those creeklines degraded by dense infestations of Buffel Grass *Cenchrus ciliaris (ie. vegetation type C4), although these would still have some value as surface drainage features.

The remainder of the vegetation types identified are considered to be of low conservation significance, representing units that are likely to be widely distributed and relatively well represented in the Hamersley Range subregion. Note that this should not be interpreted as meaning that they are of no importance, merely that they are less significant than the other vegetation types within the Project area; as their condition is typically good to excellent, these vegetation types still have conservation value.

The BS4 Project area thus has moderate conservation value for overall vegetation.

Flora 5.0

Overview of the Flora of the BS4 Project Area 5.1

5.1.1 **Species Richness**

A total of 367 taxa of native vascular flora from 149 genera belonging to 52 families was recorded from the BS4 Project area (see Appendix 3). In addition, six introduced flora species were recorded (see Section 5.3).

As a comparison, 358 species (including 5 weed species) from 161 genera and 56 families were recorded from the combined study areas at Nammuldi and Silvergrass, near the existing Brockman 2 mining operation to the north of the BS4 Project area (Halpern Glick Maunsell 1999). The BS4 Project area thus has a moderate species richness, which is neither atypically high nor low given the location of the Project area, its size and the variety of habitats encompassed.

5.1.2 **Dominant Species**

The families and genera with the greatest number of species are shown in Table 5.1 and Table 5.2. These families and genera are typically predominant in the vegetation of the central Pilbara, and usually have most representatives on flora lists from this region, due to their prominence in the Eremaean flora. Some of the families (eg. the Amaranthaceae, Malvaceae and Poaceae) are more species rich in the Northern flora and poorer in the Southern flora, while others (such as the Mimosaceae) are abundant in all three.

Table 5.1: Plant families with the highest number of native species within the area.

Family	No. of Native Taxa
Poaceae (grass family)	46
Malvaceae (hibiscus family)	37
Mimosaceae (acacia family)	31
Amaranthaceae (mulla-mulla family)	25
Caesalpiniaceae (cassia family)	22
Asteraceae (daisy family)	20
Papilionaceae (pea family)	20
Chenopodiaceae (saltbush, bluebush family)	14
Goodeniaceae (leschenaultia family)	13
Myrtaceae (eucalypt/myrtle family)	12
Euphorbiaceae (spurge family)	11

Table 5.2: Plant genera with the highest number of native species within the area.

Genus	No. of Native Taxa
Acacia (wattle family)	30
Cassia (cassia family)	21
Ptilotus (mulla-mulla family)	16
Sida (hibiscus family)	16
Hibiscus (hibiscus family)	11
Goodenia (leschenaultia family)	8
Abutilon (hibiscus family)	7
Eremophila (myoporum family)	7

The most frequently encountered species through the area included: Acacia atkinsiana, A. bivenosa, A. exilis, A. maitlandii, A. synchronicia, Amphipogon sericeus, Aristida contorta, A. holathera var. holathera, Bulbostylis barbata, Cassia glutinosa, C. luerssenii, C. oligophylla, C. pruinosa, Codonocarpus cotinifolius, Corchorus lasiocarpus, Cymbopogon ambiguus, Dysphania rhadinostachya subsp. rhadinostachya, Eriachne mucronata, Eucalyptus leucophloia subsp. leucophloia, Goodenia microptera, G. stobbsiana, Jasminum didymum subsp. lineare, Paraneurachne muelleri, Paspalidium clementii, Polycarpaea holtzei, Porana

commixta, Ptilotus calostachyus var. calostachyus, P. exaltatus var. exaltatus, P. helipteroides var. helipteroides, P. obovatus var. obovatus, Solanum lasiophyllum, Trachymene oleracea subsp. oleracea, Trichodesma zeylanicum var. zeylanicum, Triodia epactia and T. wiseana.

Some of these species were common dominant species in the area (eg. the spinifex Triodia spp.) or frequently contributed to vegetation structure (eq. the wattles Acacia bivenosa, A. exilis and A. atkinsiana and the eucalypt Eucalyptus leucophloia subsp. leucophloia). Others were species with wide environmental tolerance, but usually with low abundance (eg. Eriachne pulchella subsp. dominii and Trichodesma zeylanicum var. zeylanicum).

Flora of Conservation Significance 5.2

5.2.1 **Legislative and Administrative Levels of Flora Protection**

While all native flora are protected under the Western Australian Wildlife Conservation Act 1950-1979, a number of plant species are assigned an additional level of conservation significance based on the limited number of known populations and the perceived threats to these populations (Table 5.3). Species of the highest conservation significance are designated Declared Rare Flora (DRF), either extant or presumed extinct. Species that appear to be rare or threatened, but for which there is insufficient information to properly evaluate their conservation significance, are assigned to one of four Priority flora categories by CALM. This is an administrative (rather than legislated) level of protection.

In addition, the presence of some flora species means that it may be necessary to refer proposals to the Federal Minister for the Environment under the Federal Environment Protection and Biodiversity Conservation (EPBC) Act 1999. In the Pilbara, only the two Declared Rare Flora species (Lepidium catapycnon and Thryptomene wittweri) are currently listed under the EPBC Act 1999.

Table 5.3: Categories of conservation significance for flora species (Atkins 2005).

Declared Rare Flora - Extant Taxa. Taxa that have been adequately searched for and are deemed to be in the wild either rare, in danger of extinction or otherwise in need of special protection.

Declared Rare Flora - Presumed Extinct. Taxa which have not been collected, or otherwise verified, over the past 50 years despite thorough searching, or of which all known wild populations have been destroyed more recently.

Priority 1 - Poorly Known Taxa. Taxa which are known from one or a few (generally <5) populations which are under threat.

Priority 2 - Poorly Known Taxa. Taxa which are known from one or a few (generally <5) populations, at least some of which are not believed to be under threat.

Priority 3 - Poorly Known Taxa. Taxa which are known from several populations, at least some of which are not believed to be under threat.

Priority 4 - Rare Taxa. Taxa which are considered to have been adequately surveyed and which whilst being rare, are not currently threatened by any identifiable factors.

5.2.2 Flora of Conservation Significance Previously Recorded in the Vicinity of **Brockman**

The search of the CALM and WA Herbarium rare flora databases (see Section 3.1) yielded 88 records of 37 Priority species. The search was of a relatively large area, and only seven of these records (of four species) occur in the vicinity of the BS4 Project area (ie. within 10 km).

A single record was within the BS4 Project area. This was a location for the Priority 1 Ptilotus sp. Brockman (E. Thoma & A. Joder ET & AJ 145), which was submitted by Emil Thoma and Anna Joder of Hamersley Iron after the discovery of this species in the valley south of the BS4 range (see Section 5.2.4).

Specimens of three other Priority flora have been lodged from the vicinity of the BS4 Project area:

- Tephrosia sp. Cathedral Gorge (F.H.Mollemans 2420) (Priority 3): two records from ~9 km ENE and ~10.5 km NNW of the northern end of the transport corridor;
- Triumfetta leptacantha (Priority 3): two records from ~1.5 km N and ~6 km E of the northern end of the transport corridor; and
- Goodenia stellata (Priority 4): two records from ~7 km ENE and ~8.5 km N of the northern end of the transport corridor.

5.2.3 Probability of Declared Rare Flora Occurring in the BS4 Project Area

There are currently only two Declared Rare Flora (DRF) in the Pilbara; Mountain Thryptomene Thryptomene wittweri and Hamersley Lepidium Lepidium catapycnon. Neither species has been recorded from the BS4 Project area, nor from the vicinity (see Section 5.2.2).

T. wittweri is much less common than L. catapycnon. Within the Pilbara bioregion, it occurs only on high-altitude hilltops further east in the Hamersley subregion. There are also records from the Gascoyne and Great Victoria Desert bioregions. As there is no suitable habitat for T. wittweri in the BS4 Project area, this species would not be expected to occur.

L. catapycnon occurs in hummock grasslands on low stony hills and occasionally stony plains in the Hamersley subregion. This relatively short-lived low shrub species is often recorded from areas that have recently been disturbed, apparently persisting for only a few years. While suitable habitat for L. catapycnon is present throughout the BS4 Project area, searches of the main area by botanists with extensive familiarity of this species have not located any populations. Although unlikely, it is still a possibility that this species may occur in the transport corridor, and the proposed alignment of the transport route should be searched for rare flora prior to construction.

There are thus no listed Threatened Flora Species under the EPBC Act 1999 within the BS4 Project area.

5.2.4 **Priority Flora Occurring in the BS4 Project Area**

Five Priority flora species were recorded from the BS4 Project area during the surveys in 2003 and 2004, comprising one Priority 1, three Priority 3 and one Priority 4 species (Table 5.4). An additional Priority 4 species was recorded outside the Project area and could occur within in similar habitat (Table 5.4). Each species is discussed individually below, and the locations of all Priority flora recorded are shown on the vegetation mapping in Appendix 1.

Table 5.4: Number of records of Priority flora within the BS4 Project area and additional records in the vicinity.

Species	Number of Records within the BS4 Project
	Area (Number in Vicinity)
Priority 1	
Ptilotus sp. Brockman (E. Thoma & A. Joder ET & AJ 145)	31 (13)
Priority 3	
Abutilon trudgenii ms.	8 (9)
Phyllanthus aridus	1 (0)
Sida sp. Wittenoom (W.R. Barker 1962)	8 (12)
Priority 4	
Eremophila magnifica subsp. magnifica	25 (0)
Goodenia stellata	0 (1)

• Ptilotus sp. Brockman (E. Thoma & A. Joder ET & AJ 145) Priority 1 The first collection of this undescribed flora species was from the BS4 Project area, by Emil Thoma and Anna Joder of Hamersley Iron. This low shrub species is very distinctive in appearance, both in habit and floral characters (see Plate 5.1).





Ptilotus sp. Brockman: (a) habit (shown next to a spinifex hummock); and (b) flowering Plate 5.1: branchlets.

According to Rob Davis of the WA Herbarium, who specialises in this genus, Ptilotus sp. Brockman has a particular floral character (an elongated staminal cup) that is shared by only one other species in this genus, although it is common within the closely related genus Gomphrena. The majority of Ptilotus species produce nectar and are largely insect pollinated, although this has not been recorded in the literature to date (Rob Davis, WA Herbarium, pers. comm. 2005). Rob Davis considers that the presence of the elongated staminal cup suggests that this species may have a specific pollinator.

Within the BS4 Project area, a large population of Ptilotus sp. Brockman occurs within the depositional valley between the BS4 range and the range of hills along the southern edge of the Project area (see Appendix 1). Thirty-one separate records of this species were made in this area, however the population is essentially continuous (see Table 5.5).

Outside the Project area, recent recordings made by Hamersley Iron personnel include:

- three records from the calcareous stony plain immediately west of the BS4 Project area;
- two records immediately south of the BS4 Project area, in the area referred to by Hamersley Iron as the "Beasley River area"; and
- eight records to the east of the BS4 Project area along the White Quartz Road (the access road between BS4 and Tom Price), extending over some 19 km (see Table 5.5 and Figure 5.1).

The populations along the White Quartz Road in particular are very large, estimated at 2-3000 individuals (Emil Thoma, Hamersley Iron, pers. comm.). It is not known whether the three areas from which this species has been recorded support genetically distinct populations.

The distribution of Ptilotus sp. Brockman could not be correlated with any particular Land System as it has been recorded from the Robe, Newman and Rocklea Land Systems. However, at a finer scale, it is typically associated with fine silt / clay substrate and Triodia angusta and/or T. longiceps hummock grasslands.

Hamersley Iron offered to provide funding for the taxonomic description of this species, however the WA Herbarium was unable to resolve the manner in which it could be accepted. Rob Davis has proceeded with the description nonetheless, and this is believed to be nearing completion.

Locations of *Ptilotus* sp. Brockman records in the BS4 Project area and additional records in the vicinity. Table 5.5:

_	1
Easting	Northing
(WGS84, Zone 50)	(WGS84, Zone 50)
Records in the	e Project area
521918	7500023
521948	7500099
522053	7500095
522093	7500072
522279	7500031
522313	7500138
522313	7499990
522335	7500035
522359	7500200
522378	7500019
522398	7500178
522421	7499988
522487	7500133
522519	7500014
522522	7500177
522538	7500095
522584	7500173
522760	7500226
522834	7500076
522856	7500208
522859	7500175
522886	7500107

Easting	Northing
(WGS84, Zone 50)	(WGS84, Zone 50)
523021	7500090
523091	7500117
523108	7500219
523111	7500253
523129	7500158
523425	7500320
523555	7500352
523749	7500333
523758	7500262
Records in the vicinity	
516693	7503424
516987	7503788
517063	7503309
519675	7498952
519742	7498255
534138	7498634
534324	7498305
535812	7497429
540338	7495729
541301	7495826
544896	7496854
548418	7495738
553061	7497850

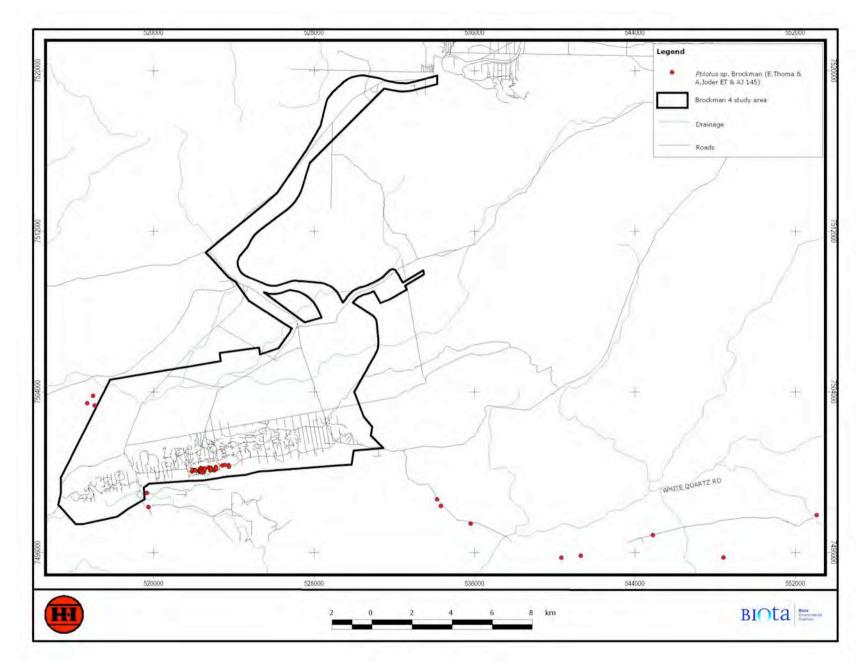


Figure 5.1: Distribution of Ptilotus sp. Brockman in the vicinity of the BS4 Project area.

· Abutilon trudgenii ms.

Priority 3

This low shrub species has a relatively straggly habit (see Plate 5.2) and tends to occur in recently burnt areas. Both factors probably contribute to the fact that it was poorly collected in the past, however it is now recorded routinely on surveys in the Hamersley Range.







Plate 5.2: Abutilon trudgenii ms.: young plant, leaf, and fruit (note pendant pedicels).

Specimens of A. trudgenii are lodged at the WA Herbarium from Cane River, Hillside Station, Goldsworthy and Tom Price. However, according to the Priority Species List this species is known from other locations including Warralong, Woodstock, Point Sampson, Karratha and Pannawonica (Atkins 2005). It has also been recorded from Yanrey Station on the eastern side of the Exmouth Gulf (M. Maier, pers. obs.), west of Dampier (Halpern Glick Maunsell 2000), and south-southeast of Port Hedland (Trudgen et al. 2002). Further inland in the vicinity of Newman, A. trudgenii was recorded 23 times by Trudgen and Casson (1998) during the West Angelas surveys, seven times during the initial survey of the Hope Downs rail corridor (Biota and Trudgen 2002), once during the Hamersley Range Extension to the Hope Downs rail corridor (Biota 2004a), three times during the survey of the FMG Stage A rail corridor between Port Hedland and Mindy Mindy (Biota 2004b), and four times from the FMG Stage B rail corridor and tenements (Biota 2004c). This species has been recorded recently from areas around Pannawonica, including the Mesa J Extension (1 record; Biota 2005a), Mesa L Minor (7 records; Biota 2005b), and Mesa A and Mesa G (46 records; see Biota 2005c). This species is thus poorly vouchered rather than genuinely rare, and is considered to warrant removal from the Priority flora listing.

There were several records of Abutilon trudgenii from the BS4 Project area, mainly from the broad clayey plains on the northern side of the BS4 range, and a similar number of records were also made outside the Project area (Table 5.6).

Table 5.6: Locations of Abutilon trudgenii ms. records in the BS4 Project area and additional records in the vicinity.

Easting	Northing
(WGS84, Zone 50)	(WGS84, Zone 50)
Records in the	e Project area
515800	7498833
519561	7503678
520072	7504577
529963	7504256
530098	7504395
530841	7509396
523750	7504401
527494	7515582

Easting	Northing
(WGS84, Zone 50)	(WGS84, Zone 50)
Records in	the vicinity
526725	7513879
513584	7503962
514812	7503929
515275	7504117
515622	7504268
516042	7504527
516419	7504674
516730	7504886
517199	7504818

Phyllanthus aridus

Priority 3

This annual herb is infrequently recorded in the Pilbara, typically from creeklines but also occasionally from rocky outcrops. It is likely to be poorly collected due to its inconspicuous habit.

Three individuals of P. aridus were recorded from the broad gravelly bed of Boolgeeda Creek (Table 5.7). This species may well occur more widely in this habitat.

Table 5.7: Location of Phyllanthus aridus record in the BS4 Project area.

Easting	Northing	
(WGS84, Zone 50)	(WGS84, Zone 50)	
Records in the Project area		
524422	7504838	

• Sida sp. Wittenoom (W.R. Barker 1962)

Priority 3

This low to medium-height shrub is similar in appearance to the more common Sida echinocarpa, but differs in some key features, including having fewer carpels to its spiny fruit, and calyx lobes that are depressed or concave in the centers (Plate 5.3).





Plate 5.3: Sida sp. Wittenoom (W.R. Barker 1962): habit and fruit (note spiny carpels and concave calyx lobes).

Similar to Abutilon trudgenii, Sida sp. Wittenoom has been poorly collected in the past but is now recorded frequently during surveys in the Hamersley Range. This species is widespread through the Pilbara bioregion, occurring in both the Hamersley and Chichester subregions. Specific records include two locations in the Hope Downs rail corridor (Biota 2004a), nine locations in the FMG Stage A rail corridor (Biota 2004b), two locations in the FMG Stage B rail corridor (Biota 2004c), 5 locations in the Mesa J Extension (Biota 2005a), 1 location at Mesa L Minor (Biota 2005b), 24 locations at Mesa A and Mesa G (Biota 2005c) and 95 locations at Bungaroo Creek (Biota 2005d).

This species was recorded eight times from the BS4 Project area and 12 times in the vicinity (Table 5.8). It tended to occur as scattered individuals, often together with Abutilon trudgenii, and was most frequently recorded on the clayey plains north of the BS4 range.

Table 5.8: Locations of Sida sp. Wittenoom (W.R. Barker 1962) records in the BS4 Project area and additional records in the vicinity.

Easting	Northing
(WGS84, Zone 50)	(WGS84, Zone 50)
Records in the	e Project area
519963	7504861
520063	7504788
521072	7500422
523750	7504401
524920	7504642
524956	7504864
525959	7506007
527494	7515582

Easting	Northing
(WGS84, Zone 50)	(WGS84, Zone 50)
Records in	the vicinity
515502	7498038
513584	7503962
514812	7503929
515275	7504117
515521	7500666
515622	7504268
516042	7504527
516419	7504674
516730	7504886
517199	7504818
523520	7505742
526754	7513872

• Eremophila magnifica subsp. magnifica

Priority 4

This moderate-height shrub was recorded 25 times from the BS4 Project area (Table 5.9). All records were from the stony hillslopes associated with Mt West (the tall hill in the western section of the Project area), which is typical habitat for this species. Eremophila magnifica subsp. magnifica is distributed through the central-eastern Hamersley Ranges, and there are a number of records from Tom Price.

Table 5.9: Locations of Eremophila magnifica subsp. magnifica records in the BS4 Project area.

Northing
(WGS84, Zone 50)
e Project area
7499557
7499590
7499548
7499544
7499637
7499033
7498921
7499109
7499402
7499437
7499192
7498977

Easting	Northing
(WGS84, Zone 50)	(WGS84, Zone 50)
516862	7499262
516868	7499240
516906	7499184
516927	7499213
516934	7498786
517033	7499286
517040	7499045
517041	7499480
517044	7499369
517054	7499103
517107	7499069
517159	7498967
517180	7498930

Goodenia stellata

Priority 4

This small perennial herb is known from numerous populations in the Hamersley subregion, where it typically occurs within relatively dense hummock and tussock grasslands on clayey substrates in drainage areas.

G. stellata was recorded from a single creekline west of the BS4 Project area (Table 5.10), where it was associated with Acacia citrinoviridis, Chrysopogon fallax and Corymbia hamersleyana. It is possible that it may occur within the Acacia citrinoviridis creeklines in the western section of the Project area, however targeted searches have not recorded it to date.

Table 5.10: Location of Goodenia stellata record in the vicinity of the BS4 Project area.

Easting	Northing	
(WGS84, Zone 50)	(WGS84, Zone 50)	
Records in the vicinity of the Project area		
514913	7503586	

5.2.5 Other Flora of Conservation Interest in the BS4 Project Area

· Indigofera monophylla

The species complex Indigofera "monophylla" in the Pilbara contains a number of undescribed taxa which differ in leaf and floral characters and also in habit. While the typical forms are low to moderate height shrubs, there are occasional taller forms (up to 2 m in height).

Of note within the BS4 Project area is the taxon Indigofera monophylla (BRO46-12), a tall shrub (to 1.5 m in height) that was associated with creeklines. This taxon was recorded from five locations associated with Boolgeeda Creek (sites BRO08, BRO09, BRO10, BRO46 and BRO49), and one location in the moderate-sized creek at the western end of the Project area (515480 mE, 7499517 mN).

Malvaceae family

The Malvaceae family in the Pilbara contains numerous undescribed taxa, many of which are poorly collected. Undescribed taxa within the genera Abutilon, Hibiscus and Sida are regularly recorded. The taxon Sida sp. (BROMH-1), which was recorded from a single gully (vegetation type H11; relevé BROMH) in the southern half of the transport corridor, appears to be a new entity that has not been previously collected.

5.3 **Introduced Flora (Weeds)**

Six introduced flora species were recorded from the BS4 Project area (Table 5.11), all of which are common and widespread weeds of the Pilbara region. An additional species, Mexican Poppy *Argemone ochroleuca subsp. ochroleuca, was recorded to the west of the Project area and may well occur within it.

None of these species are Declared Plants for the Pilbara under the Agriculture and Related Resources Protection Act 1976, although Mexican Poppy is Declared for other regions. Ruby Dock, Buffel Grass and Birdwood Grass are all considered to be serious environmental weeds by CALM.

Table 5.11: Number of records of each weed species recorded within the BS4 Project	arda

Family / Species	Number of Records	Locations (WGS84, Zone 50)			
Polygonaceae					
*Acetosa vesicaria (Ruby Dock)	1	516244 mE, 7500874 mN			
Poaceae					
*Cenchrus ciliaris (Buffel Grass)	12	515480 mE, 7499517 mN; 515668 mE, 7498792 mN;			
		515772 mE, 7498756 mN; 517965 mE, 7500800 mN;			
		519484 mE, 7503477 mN; 519561 mE, 7503678 mN;			
		520994 mE, 7500162 mN; 521495 mE, 7504719 mN;			
		524422 mE, 7504838 mN; 524694 mE, 7504835 mN;			
		527494 mE, 7515582 mN; 530841 mE, 7509396 mN			
*Cenchrus setigerus	1	521495 mE, 7504719 mN			
(Birdwood Grass)					
*Setaria verticillata	4	515772 mE, 7498756 mN; 519257 mE, 7499238 mN;			
(Whorled Pigeon Grass)		521086 mE, 7500696 mN; 530841 mE, 7509396 mN			
Asteraceae					
*Bidens bipinnata	6	515772 mE, 7498756 mN; 516264 mE, 7498816 mN;			
(Beggars Ticks)		518683 mE, 7498768 mN; 520994 mE, 7500162 mN;			
		521086 mE, 7500696 mN; 531929 mE, 7509535 mN			
Malvaceae					
*Malvastrum americanum	6	515772 mE, 7498756 mN; 519257 mE, 7499238 mE;			
(Spiked Malvastrum)		520994 mE, 7500162 mN; 521086 mE, 7500696 mN;			
		527494 mE, 7515582 mN; 530841 mE, 7509396 mN			

A brief discussion of each species follows:

- Ruby Dock *Acetosa vesicaria was recorded from a single location at the western edge of the Project area. This perennial herb was initially introduced to the Pilbara for minesite rehabilitation, and has since spread to surrounding areas. It is an aggressive weed that spreads by vegetative material as well as seed.
- Buffel Grass *Cenchrus ciliaris and the less common Birdwood Grass *C. setigerus were introduced by pastoralists as fodder species. Buffel Grass has demonstrated allelopathic capacities, whereby it releases chemicals that inhibit the growth of other plants, and both species are aggressive and effective competitors with native flora. These perennial grasses form dense tussock grasslands, particularly along creeklines, floodplains and in sandy coastal areas. Infestations of these species are common throughout the Hamersley Range, particularly in major creeklines. Buffel Grass was recorded from 12 locations within the BS4 Project area, and Birdwood Grass was recorded once; virtually all records were from creeklines.
- Whorled Pigeon Grass *Setaria verticillata is a common weed of creeklines and Mulga vegetation in the Pilbara, but rarely occurs in large numbers. There were four records of this species within the BS4 Project area; three were from creeklines while one was from a Snakewood Acacia xiphophylla shrubland.
- Beggars Ticks *Bidens bipinnata is a common weed of Mulga vegetation and creeklines of the Pilbara. This annual daisy may occur in very high densities within suitable habitat and given appropriate conditions, but on its own does not appear to cause exclusion of native flora species. Beggars Ticks was recorded from six locations in the BS4 Project area, all of which were associated with drainage areas.
- Spiked Malvastrum *Malvastrum americanum is a common weed of Mulga vegetation and creeklines. This low shrub species was recorded from six locations in the BS4 Project area; five records were from creeklines, while one was from a Snakewood shrubland.
- Mexican Poppy *Argemone ochroleuca subsp. ochroleuca is a relatively common weed of major creeks in the Hamersley Range, where it typically occurs in the open, gravelly creekbeds. This species is difficult to control as it produces very large quantities of seed, and flooding of its preferred habitat can spread this seed for large distances. This annual herb was recorded from three locations in Boolgeeda Creek west of the Project area (Table 5.12). It is quite likely that this species also occurs in this habitat within the BS4 Project area.

Table 5.12: Locations of *Argemone ochroleuca subsp. ochroleuca records west of the BS4 Project area.

Easting	Northing	
(WGS84, Zone 50))) (WGS84, Zone 50)	
Records in the vicinity of the Project area		
516816	7504472	
515628	28 7504509	
513584	7503962	

6.0 Generic Impacts of the BS4 Project and **Recommendations for Management**

6.1 **Probable Impacts of the Proposed BS4 Project on** Flora and Vegetation

6.1.1 **Clearing of Vegetation**

Clearing of vegetation will be required within the pit areas, along the transport route, and for establishment of infrastructure such as an airstrip, borrow pits, laydown areas, water bores and access tracks. Some cut and fill will be required where the proposed transport route traverses low hills and shallow valleys, which would extend the limit of clearing beyond the immediate vicinity of the transport route itself.

Additional impacts on vegetation may result from other project-related activities including off-road driving and fire (see below). Spinifex (Triodia spp.) is particularly susceptible to physical damage from vehicle movements and may take extended periods to recover.

Indicative areas of disturbance are presented in Table 6.1 based on the most current mine layout. These were calculated by intersecting the combined areas of the mine pits and associated infrastructure with the vegetation mapping in MapInfo.

More than 30% of the area mapped within the BS4 Project area would be cleared for 13 of the vegetation types identified: C15 (100% cleared), H2/H16 (75% cleared), P5 (67% cleared), H4 (63% cleared), P2 (62% cleared), H12 (62% cleared), C21 (54% cleared), H2 (48% cleared), C14 (46% cleared), P12 (33% cleared), H9 (31% cleared), H16 (31% cleared) and C11 (30% cleared). Most of these vegetation types are known to occur outside the BS4 Project area, or would be expected to occur outside given that the habitats and the dominant species are relatively common. Two units (the gorge vegetation types H12 and H16) were identified as being of moderate conservation significance (Section 4.4.4).

Indicative area of each vegetation type that would be cleared for the proposed Table 6.1: development.

Vegetation Code	Total area mapped within Project area (ha)	Indicative area to be impacted (ha)	% of area within Project area to be impacted
C1	184.82	1.30	0.70
C1/C10	14.03	1.82	13.00
C2	561.96	3.31	0.59
C3	16.90	0.39	2.32
C4	12.30	2.38	19.34
C5	113.25	5.15	4.55
C6	1.30	0.01	0.60
C7	8.41	0.00	0.00
C8	60.46	0.00	0.00
C9	34.88	1.88	5.40
C10	20.25	3.47	17.16
C11	13.95	4.21	30.17
C12	84.28	14.80	17.56
C13	6.86	0.42	6.19
C14	4.43	2.02	45.63
C15	0.96	0.96	100.00
C16	27.68	2.32	8.39
C17	18.88	0.06	0.31
C18	42.91	0.00	0.00
C19	55.08	3.75	6.81
C20	13.26	2.45	18.48
C21	3.92	2.13	54.34
H1	24.11	2.09	8.68
H2	1174.19	564.41	48.07
H2/H16	42.75	32.01	74.89
H3	364.32	100.62	27.62
H4	29.37	18.60	63.31
H5	36.90	0.57	1.55
H6	4.23	0.30	7.10
H7	171.37	0.00	0.00
Н8	234.94	29.04	12.36
H9	125.28	39.24	31.32
H10	138.22	24.25	17.54
H11	4.81	1.12	23.29
H12	14.29	8.87	62.07
H13	0.57	0.14	25.17
H14	739.38	165.15	22.34
H15	347.30	44.67	12.86
H16	6.90	2.11	30.59
P1	46.39	0.84	1.82
P2	15.81	9.82	62.08
P3	449.26	41.53	9.24
P3/P6	798.32	145.95	18.28
P4	198.73	51.13	25.73
P5	5.02	3.35	66.83
P6	3176.42	591.82	18.63
P7	1343.02	88.59	6.60
P8	16.63	0.00	0.00
P9	73.38	3.41	4.65
P10	292.14	35.17	12.04
P11	80.13	0.00	0.00
P12	107.59	35.74	33.22
P13	61.32	6.09	9.94
P14	89.69	2.73	3.05
P15	271.48	54.74	20.17
P16	0.98	0.00	0.00

6.1.2 **Disturbance to Surface Drainage Systems**

The proposed transport route crosses a number of moderate-sized creeklines and the very broad drainage system of the Boolgeeda Creek. Disturbance to surface drainage flow has the potential to negatively impact downstream vegetation in such creeklines.

Some areas of vegetation containing Mulga (Acacia "aneura") are present towards the southern end of the transport corridor (see Plate 6.1). These are not of the grove / intergrove form that is typically associated with surface sheet flow across areas of very low topography. (Construction of linear infrastructure through such areas of surface sheet flow can result in Mulga mortality through upstream ponding and downstream drainage shadow effects.)





Plate 6.1: Typical Mulga vegetation on plains of the BS4 Project area. This vegetation does not take the form of grove / intergrove Mulga, which is particularly susceptible to disruption to surface sheet

6.1.3 **Groundwater Drawdown**

Drawdown of water levels in underground aquifers may arise from mine pit dewatering, where the ore body extends below the water table, or from extraction of process water from borefields. The extent of groundwater drawdown potentially associated with the BS4 Project is not known, however hydrological studies are underway.

Groundwater drawdown can potentially lower water levels beyond the reach of dependent species (termed "phreatophytes"). The majority of vegetation within the BS4 Project area is not phreatophytic. Vegetation types that could be impacted by groundwater drawdown comprise C1 (Coolibah Eucalyptus victrix woodlands of creeklines; mainly along Boolgeeda Creek) and possibly P1 (the Mulga woodlands in the broad drainage area within the valley south of Mt West). Current studies indicate that Mulga in the Pilbara utilises either deep soil water, or predominantly groundwater with some soil water (Dr Pauline Grierson, University of Western Australia, pers. comm. 2004). In the event that any groundwater drawdown associated with the BS4 Project is shown to extend below the Mulga vegetation type P1, a stable isotope study should be undertaken to determine the source of water utilised by these trees, and hence the likelihood of impact to this vegetation type.

6.1.4 **Introduction / Spread of Weeds**

Six introduced flora species were recorded from the BS4 Project area, and a further weed species is likely. Physical disturbance and additional movement of vehicles within the Project area may result in the introduction of additional weed species and/or the spread of the existing weed populations (particularly with respect to the Buffel Grass infestations along creeks in the western section of the Project area). Control of most of the weed species recorded would be extremely difficult, however the single population of Ruby Dock *Acetosa vesicaria should be able to be eradicated. Management measures for the remaining species are aimed at limiting their spread.

6.1.5 Fire

Construction and operation of the proposed BS4 Project has the potential to increase the frequency of fires in the area. The hummock grassland vegetation types that dominate the BS4 Project area are typically very flammable, but are also adapted to fire and recover relatively quickly. Increased frequency of fires can, however, lead to changes in floristic composition and a prevalence of early seral stages of the vegetation (the climax vegetation is prevented from developing; Biota and Trudgen 2002). Mulga communities may be killed by hot fires; the Mulga woodlands and tall shrublands within the Project area would be particularly susceptible to damage.

6.1.6 **Erosion**

Clearing of vegetation has the potential to lead to increased rates of erosion, and the extremely fine-textured soils of the valley containing the Priority 1 Ptilotus sp. Brockman would be particularly susceptible to this. This valley has been designated an "Environmentally Sensitive Area" by Hamersley Iron, with signposting at either end of the single access track through this area. Measures have been put in place by Hamersley Iron to prevent more than one vehicle travelling on this access track at one time, so that passing is not required and the track does not become wider than necessary. However, the track is already showing signs of erosion, and this is likely to increase over time (see Plate 6.2).



Access track through the valley containing the population Plate 6.2: of Ptilotus sp. Brockman (note lowering of track surface compared to surrounding soil level).

6.1.7 Dust

Dust generated during the construction and operation of the BS4 Project has the potential to negatively affect surrounding vegetation, but this is considered likely to be a minor impact provided standard dust suppression measures are implemented.

Management Recommendations 6.2

The following management measures are proposed to minimise impact to the flora and vegetation of the BS4 Project area:

- The transport route and any infrastructure areas that have not been systematically searched for rare flora should be surveyed prior to construction.
- The population of the Priority 1 Ptilotus sp. Brockman within the BS4 Project area south of the central mine pit should not be disturbed. The access track through this area should be closed to prevent further erosion, and all staff and contractors should be made aware of the significance of this area as part of the on-site induction programme.
- The locations of the other Priority flora should be considered as part of the mine planning process and avoided if possible.
- Wherever possible, avoid disturbance to surface drainage features through sensitive mine planning. Where disturbance is unavoidable, install sufficient culverting to maintain surface water flows.
- Undertake an assessment of the likely impacts of groundwater drawdown on vegetation of the BS4 Project area once hydrological studies are complete, potentially including a stable isotope study to determine the source of water sustaining Mulga within vegetation type P1.
- Review the assessment of vegetation conservation significance following completion of an additional PATN floristic analysis, to be conducted once further data from the locality becomes available.
- Vegetation clearing should be kept to the minimum necessary for safe construction and operation of the BS4 Project, particularly in areas adjacent to vegetation of higher conservation significance.
- Weed control measures should be developed and implemented to prevent the introduction or spread of weeds in the BS4 Project area. A Weed Hygiene and Management Plan should be prepared in consultation with CALM prior to construction commencing.
- Prepare and implement a Fire Management Plan to minimise the risk of unplanned fires in the BS4 Project area.
- A Topsoil Management and Rehabilitation Plan should be prepared for all non-permanent cleared areas, in liaison with CALM, the Department of Environment and Department of Industry and Resources prior to the commencement of construction activities. This plan should include use of provenance collected native seed, characterisation and management of topsoil, and the respreading of cleared vegetative material. Recovery monitoring should also be carried out, with any rehabilitation failure subject to additional treatment to a suitable standard.
- Standard dust suppression measures should be implemented across the BS4 Project area during construction and operation to minimise effects on surrounding vegetation.
- Hamersley Iron should consider providing funding towards further scientific research. Appropriate topics could include the distribution, ecology and/or genetics of Ptilotus sp. Brockman.

7.0 Acknowledgements

The following persons are gratefully acknowledged for their assistance with this study:

- Mr Emil Thoma and Ms Anna Joder (Hamersley Iron) provided information regarding the targeted rare flora searches at BS4;
- Mr Malcolm Trudgen (ME Trudgen and Associates) identified the Mulga Acacia aneura specimens and made available his reference set of Pilbara flora;
- Mr Rob Davis (WA Herbarium) provided information regarding Ptilotus sp. Brockman.

8.0 References

- Aplin T.E.H. (1979). The Flora. Chapter 3 In O'Brien, B.J. (ed.) (1979). Environment and Science. University of Western Australia Press.
- Atkins K.J. (2005). Declared Rare and Priority Flora List for Western Australia. Prepared by the Department of Conservation and Land Management, 2005.
- Beard J.S. (1975). Vegetation Survey of Western Australia. 1:100,000 Vegetation Series Map Sheet 5 - Pilbara.
- Belbin L. (1987). PATN Reference Manual (313p), Users Guide (79p), Command Manual (47p), and Example Manual (108p). CSIRO Division of Wildlife and Ecology, Lynham, ACT.
- Biota Environmental Sciences (2003). Mesa J Extension Vegetation, Flora and Fauna Assessment. Unpublished report prepared for Robe River Iron Associates, December 2003.
- Biota Environmental Sciences (2004a). Hope Downs Rail Corridor, Hamersley Range Extension - Vegetation and Flora Survey. Unpublished report for Hope Downs Management Services, January 2004.
- Biota Environmental Sciences (2004b). Vegetation and Flora Survey of the Proposed FMG Stage A Rail Corridor. Unpublished report for Fortescue Metals Group, August 2004.
- Biota Environmental Sciences (2004c). Fortescue Metals Group Stage B Rail Corridor, Christmas Creek, Mt Lewin, Mt Nicholas and Mindy Mindy Mine Areas Vegetation and Flora Survey. Unpublished report prepared for Fortescue Metals Group, December 2004.
- Biota Environmental Sciences (2004d). Yandi Expansion Vegetation and Flora Survey. Unpublished report prepared for Hamersley Iron Pty Ltd, December 2004.
- Biota Environmental Sciences (2005a). Mesa J Extension Rare Flora Searches. Correspondence to Ms Fiona Bell, Pilbara Iron, 20th May 2005.
- Biota Environmental Sciences (2005b). Mesa L and Mesa L Minor Rare Flora Searches. Correspondence to Ms Fiona Bell, Pilbara Iron, 20th May 2005.
- Biota Environmental Sciences (2005c). Vegetation and Flora Survey of Mesa A and Mesa G, near Pannawonica. Unpublished draft report prepared for Robe River Iron Associates, April 2005.
- Biota Environmental Sciences (2005d). Bungaroo Trial Pit and Transport Corridor to Mesa J, near Pannawonica - Vegetation and Flora. Unpublished draft report prepared for Robe River Iron Associates, May 2005.
- Biota Environmental Sciences and M.E. Trudgen (2001). Austeel Biological Survey Phase I. Unpublished report no. ES974691A100. prepared for Austeel Pty Ltd, February 2001.
- Biota Environmental Sciences and ME Trudgen (2002). Hope Downs Rail Corridor, Port Hedland to Weeli Wolli Creek - Vegetation and Flora Survey. Unpublished report prepared for Hope Downs Management Services, February 2002.
- Department of Agriculture, Western Australia (authors unknown) (2002). Land Systems Mapping of the Pilbara region, WA. Draft mapping.
- Environment Australia (2000). Revision of the Interim Biogeographic Regionalisation for Australia (IBRA) and Development of Version 5.1, Summary Report. Environment Australia, November 2000.
- Environmental Protection Authority (2002). Position Statement No. 3: Terrestrial Biological Surveys as an Element of Biodiversity Protection. Environmental Protection Authority, March 2002.
- Environmental Protection Authority (2004). Guidance Statement No. 51: Terrestrial Flora and Vegetation Surveys for Environmental Impact Assessment in Western Australia. Environmental Protection Authority, June 2004.

- Halpern Glick Maunsell (1999). Nammuldi / Silvergrass Soils, Vegetation and Flora Survey. Report No. ES995117A, February 1999. Unpublished report prepared for Hamersley Iron Pty Ltd.
- Halpern Glick Maunsell (2000). Austeel Pty Ltd Iron Ore Mine and Downstream Processing, Cape Preston, Western Australia: Public Environmental Review. December 2000.
- Kendrick P. (2001). Pilbara 3 (PIL3 Hamersley subregion). In May J.E. and N.L. McKenzie (2004). A Biodiversity Audit of Western Australia's Biogeographical Subregions in 2002. Department of Conservation and Land Management, Perth WA.
- Mattiske E.M. and Associates (1990). Flora and fauna survey Brockman 2 Detritals and Proposed Transport Corridor. Unpublished report prepared for Hamersley Iron Pty Ltd.
- Payne et al. (1988). Land Systems Mapping of the Ashburton region, WA. Mapping prepared by the Western Australian Department of Agriculture.
- Randell B.R. (1989). Revision of the Cassiinae in Australia. 2. Senna Miller Sect. Psilorhegma (J. Vogel) Irwin and Barneby. J. Adelaide Bot. Gard. 12(2): 165-272.
- Specht R.L. (1970). Vegetation. In The Australian Environment. 4th edn (Ed. G.W. Leeper). Melbourne. Cited in Aplin, T.E.H. (1979). The Flora. Chapter 3 In O'Brien, B.J. (ed.) (1979). Environment and Science. University of Western Australia Press.
- Symon D.E. (1966). A revision of the genus Cassia L. Caesalpiniaceae in Australia. Trans. Roy. Soc. S. Australia 90: 73-146.
- Thorne A.M. and A.F. Trendall (2001). Geology of the Fortescue Group, Pilbara Craton, Western Australia. Geological Survey of Western Australia, Bulletin 144.
- Trudgen M.E. and N. Casson (1998). Flora and vegetation surveys of Orebody A and Orebody B in the West Angela Hill area, an area surrounding them, and of rail route options considered to link them to the existing Robe River Iron Associates rail line. Unpublished report prepared for Robe River Iron Associates
- Trudgen M.E., B.R. Morgan and E.A. Griffin (2002). A flora and vegetation survey of the proposed mine areas and access road for the Panorama project. Volumes 1-3. Unpublished report prepared for Astron Environmental by M.E. Trudgen and Associates.
- Van Leeuwen S. and B. Bromilow (2002). Botanical Survey of Hamersley Range Uplands. National Reserve System Project N709 Final Report - May 2002. Unpublished report prepared by the Department of Conservation and Land Management, Science Division.

Appendix 1

Vegetation Types, Priority Flora Locations and Weed Locations within the BS4 Project Area

Vegetation of Stony Hills H1 Corymbia hamersleyana scattered trees over Cassia pruinosa open shrubland over Triodia Wiseana hummock grassland Eucalyptus leucophloiascattered low trees over Acacia atkinsiana open shrubland over Triodia wiseana mid-dense hummock grassland Eucalyptus leucophloia scattered low trees over Acacia maitlandii shrubland to open heath over Triodia wiseana mid-dense hummock grassland Acacia hamersleyensis tall open shrubland over Triodia wiseana closed hummock grassland Eucalyptus leucophlola scattered low trees over Acacla exilis (A. bivenosa) open shrubland over Triodia Wiseana mld-dense flummock grassland Acacia prumocarpa tall open shrubland over Acacia stowardii open shrubland over Acacia exilus low shrubland over Triodia wiseana mid-dense hummock Acacia stowardii low open woodland over Eremophila exilifolia scattered shrubs over Triodia epactia mid-dense hummock grassland Acacia ancistrocarpa open heath to tall open shrubland overTriodia wiseana mid-dense to closed hummock grassland Eucalyptus leucophiolascattered trees over Acacia inaequilatera tall shrubland over Triodia wiseana mid-dense hummock grassland H10 Eucalyptus leucophiola low open woodland over Acacia bivenosa open shrubland over Triodia brizoides. T. epactia hummock grassland and Themeda sp. Mount Barricade, Cymbopogon ambiguusopen tussock grassland H11 Eucalyptus leucophiolascattered low trees over Gossypium robinsonii, Dodonaea pachyneura (Acacia maitlandidpen shrubland over Triodia epactia mid-dense hummock grassland H12 Eucalyptus leucophloia low open woodland overAcacia hamersleyensis open shrubland over Triodia brizoides, T. epactia mid-dense hummock grassland and Themeda triandra, Eriachne mucronatappen tussock grassland H13 Corymbia ferriticola, Eucalyptus leucophiolascattered low trees over Acacia hamersleyensis scattered tall shrubs over Dodonaea pachyneura open shrubland over Eriachne mucronata. E. tenuiculmis, Cymbopogon ambiguus open tussock grassland and Triodia epactia open hummock grassland H14 Eucalyptus leucophloiascattered low trees over Triodia wiseana mid-dense hummock grassland H15 Eucalyptus leucophiolascattered low trees over Triodia epactia mid-dense hummock grassland H16 Eucalyptus leucophiolascattered low trees to low open woodland over Astrotricha hamptonii, Ficus brachypoda scattered tall shrubs over Themeda sp. Mount Barricade, Eriachne mucionata open tussock grassland and Triodia brizoldes, T. epactia open hummock grassland Vegetation of Plains Acacia aff. aneura (narrow fine veined; site 1259) A. ayersiana, A. tetragonophylla tall shrubland over Eremophila forrestil, Acacia bivenosa shrubland over*Triodia epactia* mld-dense hummock grassland P2 Acacia ayersiana low open forest/woodland overEremophila forrestii open shrubland over Triodia epactia mid-dense hummock grassland Eucalyptus leucophloia scattered low trees over Acacia aneura (various forms), A. ayersiana tall open shrubland over Triodia epactia, T. wiseana mid-dense hummock grassland Acacia xiphophylla, A. aneura(flat curved; MET 15,548)low woodland to tall open shrubland over Eremophila cuneifolia. Rhagodia eremaealow open shrubland over Triodia Wiseana open to mid-dense hummock grassland Acacia xiphophylla, A. aff., aneura (narrow fine veined; site 1259)tall shrubland over Triodia brizoides, T. epactia open hummock grassland Corymbia deserticola scattered low trees over Acacia atkinsiana, A. exilistall open shrubland over Triodia wiseana closed hummock grassland Corymbia deserticola low open woodland over Acacia atkinsiana shrubland to tall shrubland over Triodia epactia, T. wiseanagrassland mid-dense hummock Eucalyptus xerothermica low open woodland over Eremophila fraseri scattered shrubs over Triodia wiseana mid-dense hummock grassland Eucalyptus socialis low open woodland over Triodia wiseana open hummock grassland P10 Eucalyptus leucophiola, E. Kerothermica scattered low trees over Acacia bivenosa, A. exilisopen shrubland to tall open shrubland over Triodia iviseana. Triodia angusta mid-dense hummock grassland P11 Acacia synchronicia scattered shrubs over Triodia angusta mid-dense hummock grassland P12 Acacia synchronicia, A. bivenosa, Cassia pruinosa, Cassia luersseniimixed shrubland over Triodia brizoides closed hummock grassland P13 Acacia ancistrocarpa, A. bivenosa, A synchroniciaopen shrubland over Triodia epactia mid-dense hummock grassland P14 Acacia inaequilatera, A. exilis, A. bivenosaopen shrubland over Triodia epactia mid-dense hummock grassland P15 Acacia bivenosa, A. exilis, A. ancistrocarpa open shrubland over Triodia wiseana mid-dense hummock grassland P16 Triodia angusta, T. longiceps mid-dense hummock grassland



Vegetation Types in the Brockman Syncline 4 Study Area Legend Sheet 1 of 3



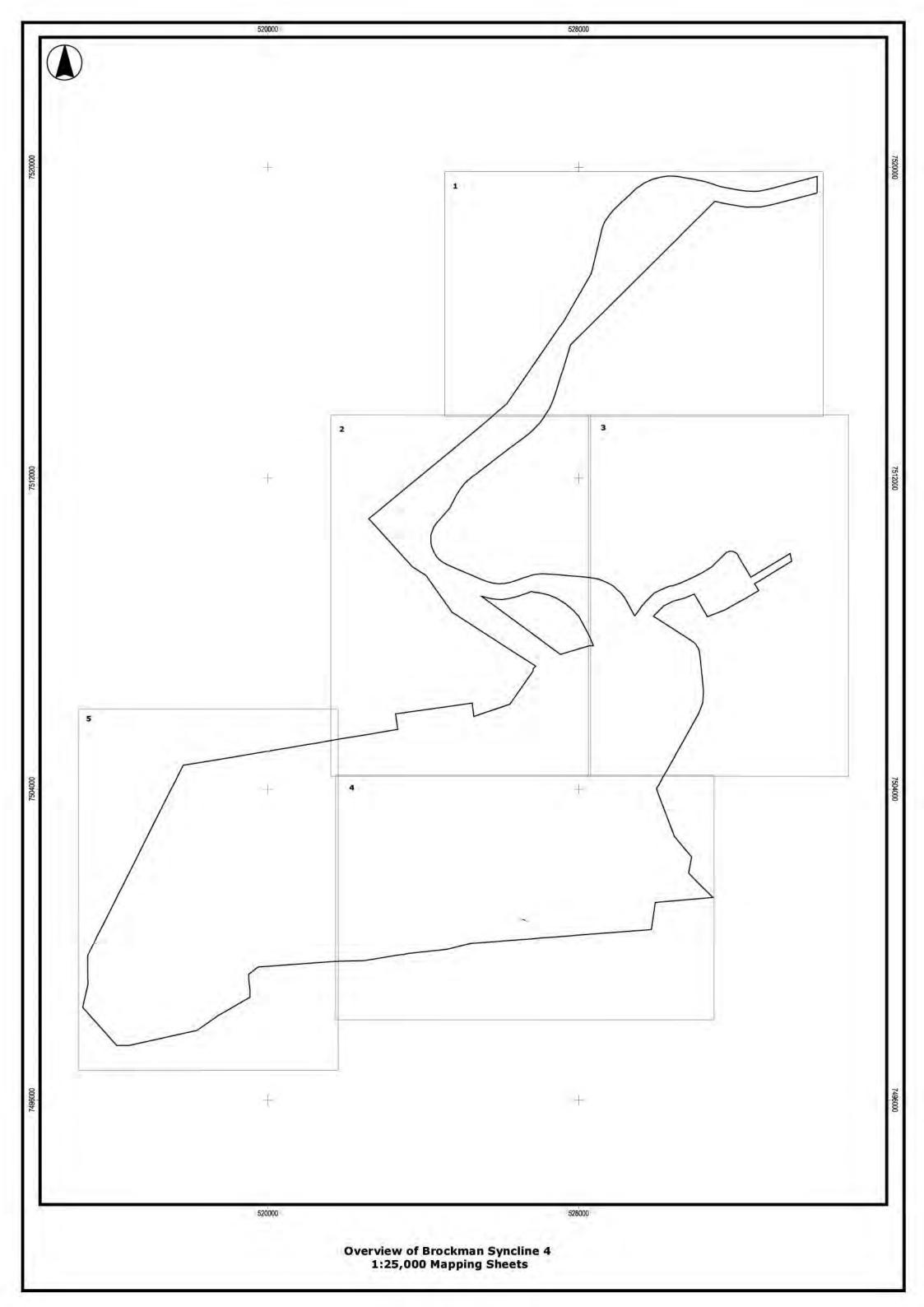
Vegetation of Drainage Areas C1 Eucalyptus victrix scattered low trees to open woodland over Goodenia lamprosperma. Pluchea dentex very open herbland Acacia pyrifolia, A. ancistrocarpa, Petalostylis labicheoides shrubland over Bonamia rosea, Tephrosia roseavar, glabrior low open shrubland over Triodia epactia hummock grassland and Themeda triandra very open tussock grassland Eucalyptus xerothermica scattered low trees over Acacia citrinoviridis, Stylobasium spathulatum tall shrubland over Ptilotus obovatus var. obovatus scattered shrubs over Themeda triandra, Chrysopogon fallax very open tussock grassland Acadia citrinoviridus tall closed scrub over "Cenchrus ciliaris closed tussock grassland Eucalyptus xerothermica, Corymbia hamersleyana scattered low trees over Acacia bivenosa, A. covileana, A. elachantha, A. exilis tall shrubland over Triodia epactia hummock grassland and Eulalia aurea open tussock grassland C6 Eucalyptus xerothermica scattered low trees over Gastrolobium grandiflorum open heath over Chrysopogon fallax. Eulalia aurea tussock grassland Corymbia hamersleyana, Eucalyptus xerothermica scattered trees over Acacia bivenosa open heath over Triodia angusta open hummock grassland and C7 Themeda triandra very open tussock grassland CB Corymbia hamersleyana low open woodland over Triodia epactia hummock grassland and Eriachne tenuiculmis, E. mucronata, Themedasp, Mount Barricade open tussock grassland Corymbia hamersleyana, Eucalyptus leucophioia low woodland over Grevillea wickhamii tall shrubland over Gossypium robinsonii open shrubland over Themeda sp. Mount Barricade, Eulalia aurea and Paraneurachne muelleri open tussock grassland and Triodia epactia open hummock grassland C10 Eucalyptus leucophiola, Corymbia deserticola scattered low trees over Acacia tumida var. pilibarensis tall open scrub over Triodia epactia, T. Wiseana open hummock grassland C11 Acadia citrinoviridis, A. andistrocarpa tall open shrubland to tall closed scrub over Triodia epactia mid-dense hummock grassland C12 Acacia monticola, A. maitlandii, A. atkinsiana tall open shrubland over Triodia epactia, T. wiseana mid-dense to open hummock grassland C13 Corymbia hamersleyana, Eucalyptus gamophyllä low open woodland over Acacia monticola, A. ancistrocarpa, A. bivenosa, Rulingia lutifloratali closed scrub over Triodia epactia hummock grassland C14 Eucalyptus leucophiola low woodland over Acacia citrinoviridis, Acacia monticola, Dodonaea pachyneura tall open shrubland over Triodia epactia mild-dense. hummock grassland C15 Stylobasium spathulatum shrubland over Triodia epactia hummock grassland C16 Corymbia hamersleyana scattered low trees over Acacia bivenosa, Petalostylis labicheoidesshrubland over Triodia epactia hummock grassland C17 Acacia aneura low woodland to low open forest over Chrysopogon fallax, Thodia epactia open tussock/hummock grassland C18 Eucalyptus victrix, E. xerothermica low open woodland over Acacia citrinoviridis tall open shrubland over Themeda triandra, Chrysopogon fallaxtussock grassland C19 Corymbia hamersleyana scattered low trees over Acacia atkinsiana tall shrubland over Triodia epactia hummock grassland C20 Acacia aneura low open forest over Acacia citrinoviridis tall open shrubland over Triodia epactia hummock grassland C21 Peralostylis labicheoides shrubland over Triodia epactia mid-dense hummock grassland



Vegetation Types in the **Brockman Syncline 4 Study Area** Legend Sheet 2 of 3

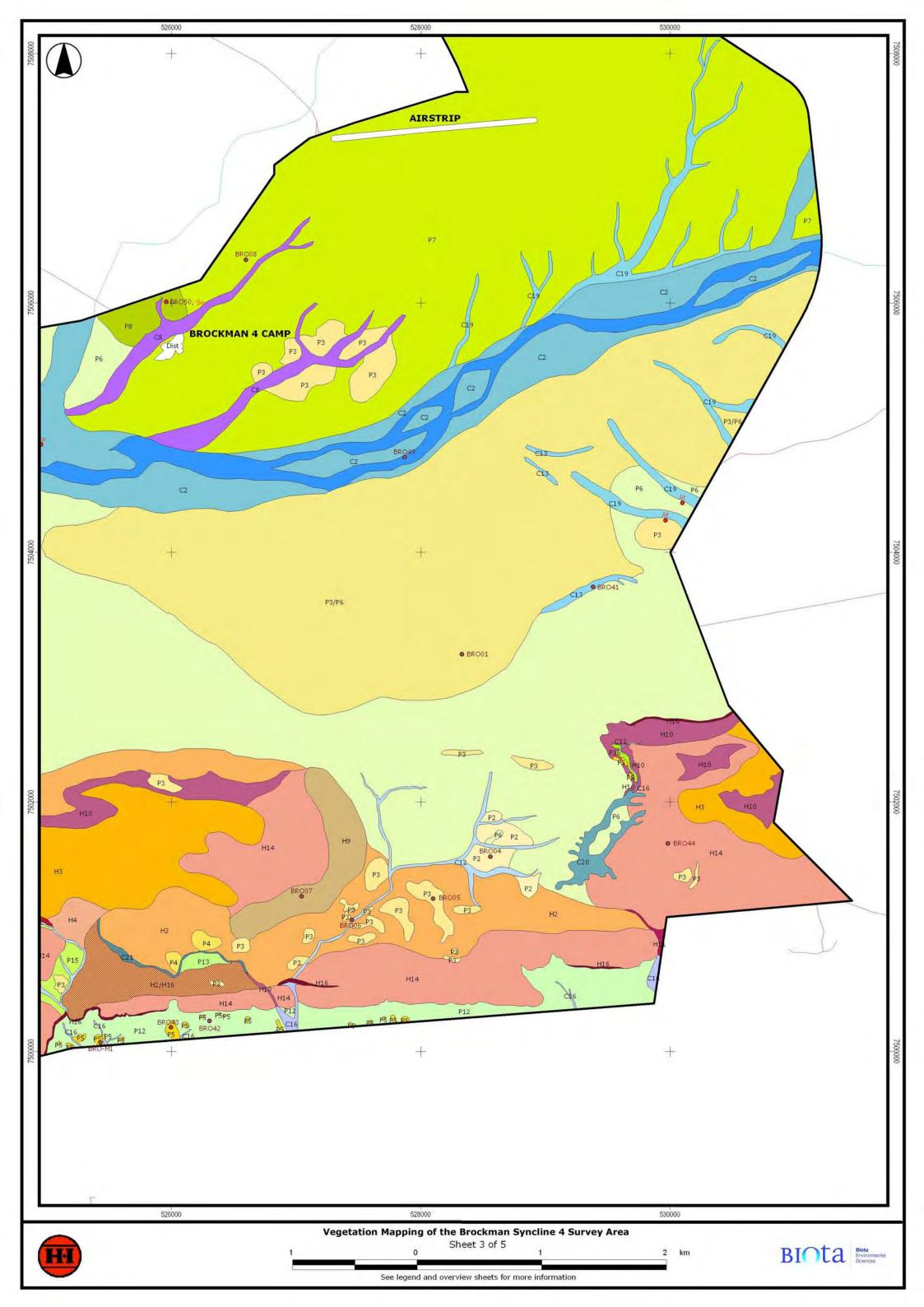


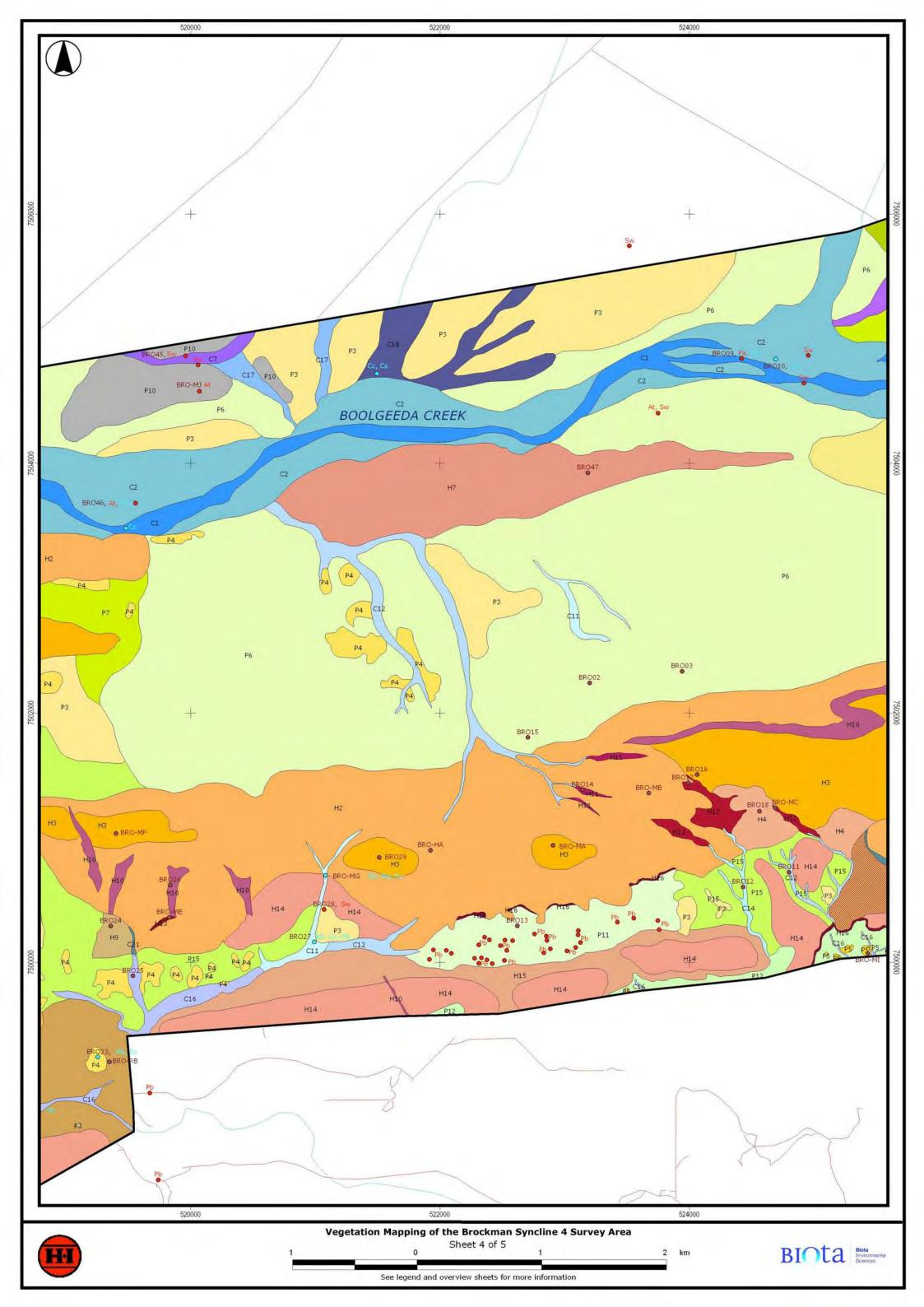
Miscellaneous Vegetation / Flora Sites BRO20: Site Identification number, indicated by a brown point if no Priority Flora or Weeds Sw: Species code(s) for Priority Flora, indicated by a red point so the second comment for a house over if you broading from-Priority Flora Species Codes Ptilotus sp. Brockman (E. Thoma & A. Joder ET & AJ 145) Abutilon trudgeniims. Phyllanthus aridus Sida sp. Wittenoom (W.R.Barker 1962) Eremophila magnifica subsp. magnifica Goodenia stellata **Weed Species Codes** Acetosa vesicaria Bidens bipinnata Cenchrus ciliaris Cenchrus setigerus Malvastrum americanum Setaria verticillata Argemone ochroleuca subsp. ochroleuca Study Area Rail Roads Creeks Vegetation Types in the **Brockman Syncline 4 Study Area** Legend Sheet 3 of 3

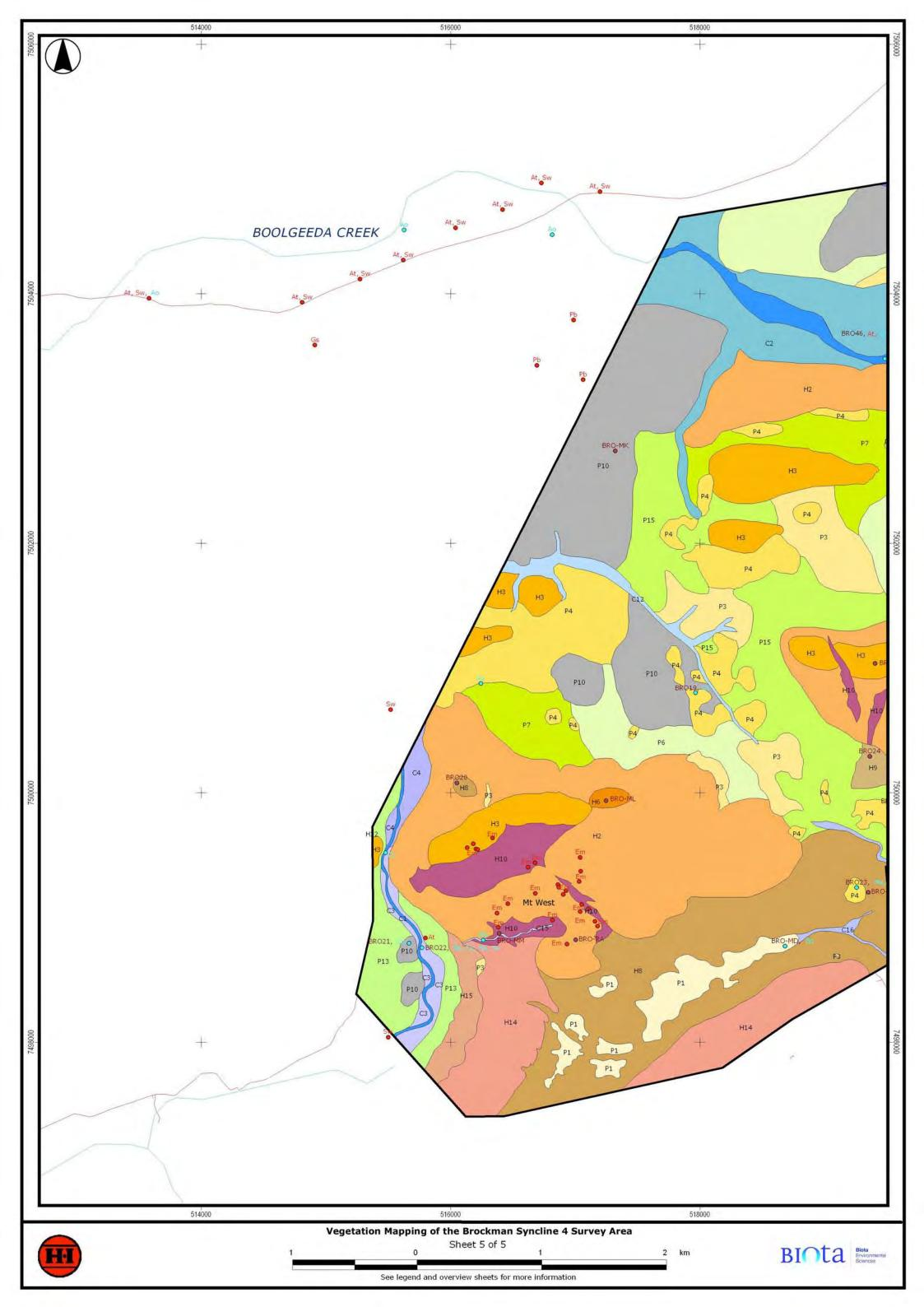












Representative photographs of vegetation types in the BS4 Project area.



H1: Corymbia hamersleyana scattered trees over Cassia pruinosa open shrubland over Triodia wiseana hummock grassland



H2: Eucalyptus leucophloia scattered low trees over Acacia atkinsiana open shrubland over Triodia wiseana mid-dense hummock grassland



H3: Eucalyptus leucophloia scattered low trees over Acacia maitlandii shrubland to open heath over Triodia wiseana mid-dense hummock grassland



H4: Acacia hamersleyensis tall open shrubland over Triodia wiseana closed hummock grassland



H5: Eucalyptus leucophloia scattered low trees over Acacia exilis (A. bivenosa) open shrubland over Triodia wiseana mid-dense hummock grassland



H7: Acacia stowardii low open woodland over Eremophila exilifolia scattered shrubs over Triodia epactia mid-dense hummock grassland



H8: Acacia ancistrocarpa open heath to tall open shrubland over Triodia wiseana mid-dense to closed hummock grassland



H9: Acacia inaequilatera tall shrubland over Triodia wiseana mid-dense hummock grassland



H10: Eucalyptus leucophloia low open woodland over Acacia bivenosa open shrubland over Triodia brizoides, T. epactia hummock grassland and Themeda sp. Mt. Barricade, Cymbopogon ambiguus open tussock grassland



H11: Eucalyptus leucophloia scattered low trees over Gossypium robinsonii, Dodonaea pachyneura (Acacia maitlandii) open shrubland over Triodia epactia middense hummock grassland



H12: Eucalyptus leucophloia low open woodland over Acacia hamersleyensis open shrubland over Triodia brizoides, T. epactia mid-dense hummock grassland and Themeda triandra, Eriachne mucronata open tussock grassland



H14: Eucalyptus leucophloia scattered low trees over Triodia wiseana mid-dense hummock grassland



P2: Acacia ayersiana low open forest/woodland over Eremophila forrestii open shrubland over Triodia epactia, T. wiseana hummock grassland



P3: Eucalyptus leucophloia subsp. leucophloia scattered low trees over Acacia aneura (various forms), A. ayersiana tall open shrubland over Triodia epactia, T. wiseana mid-dense hummock grassland



P4: Acacia xiphophylla, A. aneura (flat curved; MET 15,548) low woodland to tall open shrubland over Eremophila cuneifolia, Rhagodia eremaea low open shrubland over Triodia wiseana open to mid-dense hummock grassland



P5: Acacia xiphophylla, A. aff. aneura (narrow fine veined; site 1259) tall shrubland over Triodia brizoides, T. epactia open hummock grassland



P6: Corymbia deserticola scattered low trees over Acacia atkinsiana, A. exilis tall open shrubland over Triodia wiseana closed hummock grassland



P7: Corymbia deserticola low open woodland over Acacia atkinsiana shrubland to tall shrubland over Triodia epactia, T. wiseana mid-dense hummock grassland



P8: Eucalyptus xerothermica low open woodland over Eremophila fraseri scattered shrubs over Triodia wiseana mid-dense hummock grassland



P9: Eucalyptus socialis low open woodland over Triodia wiseana open hummock grassland



P10: Eucalyptus leucophloia, E. xerothermica scattered low trees over Acacia bivenosa, A. exilis open shrubland to tall open shrubland over Triodia wiseana, T. angusta mid-dense hummock grassland



P11: Acacia synchronicia scattered shrubs over Triodia angusta mid-dense hummock grassland



P12: Acacia synchronicia, A. bivenosa, Cassia pruinosa, C. luerssenii mixed shrubland over Triodia brizoides closed hummock grassland



C1: Eucalyptus victrix scattered low trees to open woodland over Goodenia lamprosperma, Pluchea dentex very open herbland



C2: Acacia pyrifolia, A. ancistrocarpa, Petalostylis labicheoides shrubland over Bonamia rosea, Tephrosia rosea var. glabrior low open shrubland over Triodia epactia hummock grassland and Themeda triandra very open tussock grassland



C3: Eucalyptus xerothermica scattered low trees over Acacia citrinoviridis, Stylobasium spathulatum tall shrubland over Ptilotus obovatus var. obovatus scattered shrubs over Themeda triandra, Chrysopogon fallax very open tussock grassland



C5: Eucalyptus xerothermica, Corymbia hamersleyana scattered low trees over Acacia bivenosa, A. cowleana, A. elachantha, A. exilis tall shrubland over Triodia epactia hummock grassland and Eulalia aurea open tussock grassland



C6: Eucalyptus xerothermica scattered low trees over Gastrolobium grandiflorum open heath over Chrysopogon fallax, Eulalia aurea tussock grassland



C7: Corymbia hamersleyana, Eucalyptus xerothermica scattered trees over Acacia bivenosa open heath over Triodia angusta open hummock grassland and Themeda triandra very open tussock grassland



C8: Corymbia hamersleyana low open woodland over Triodia epactia hummock grassland and Eriachne tenuiculmis, E. mucronata, Themeda sp. Mt. Barricade open tussock grassland



C9: Corymbia hamersleyana, Eucalyptus leucophloia low woodland over Grevillea wickhamii tall shrubland over Gossypium robinsonii open shrubland over Themeda sp. Mt. Barricade, Eulalia aurea and Paraneurachne muelleri open tussock grassland and Triodia epactia open hummock grassland



C10: Eucalyptus leucophloia, Corymbia deserticola scattered low trees over Acacia tumida var. pilbarensis tall open scrub over Triodia epactia, T. wiseana open hummock grassland



C11: Acacia citrinoviridis, A. ancistrocarpa tall open shrubland to tall closed scrub over Triodia epactia middense hummock grassland



C12: Acacia monticola, A. maitlandii, A. atkinsiana tall open shrubland over Triodia epactia, T. wiseana middense to open hummock grassland



C13: Corymbia hamersleyana, Eucalyptus gamophylla low open woodland over Acacia monticola, A. ancistrocarpa, A. bivenosa, Rulingia luteiflora tall closed scrub over Triodia epactia hummock grassland



C14: Eucalyptus leucophloia low woodland over Acacia citrinoviridis, A. monticola, Dodonaea pachyneura tall shrubland over Triodia epactia mid-dense hummock grassland



C16: Corymbia hamersleyana scattered low trees over Acacia bivenosa, Petalostylis labicheoides shrubland over Triodia epactia hummock grassland

Appendix 2

Summary of Results of the PATN Floristic Analysis

Summary table showing the 20-group, 50-group and 100-group levels defined for the current PATN analysis, and the vegetation types and sites from the BS4 Project area within each group. Biota Vegetation Mapping Types (and Associated Sites / Releves) from the BS4 Study (see Section 4.2 for explanation of vegetation codes) WAFCBOR WAEIMIWE WASA Yandi Expansion Mindy Mindy Mesa J Extension Brockman group 100 5 (BRO43, BRO-MI), P11 (BRO13) ²3 (BRO28), P4 (BRO19), P8 (BRO50), P9 (BRO34), P10 (BRO21, BRO-MJ, BRO-MK), P12 (BRO42) P1 (BRO-MD), P4 (BRO23), **C16 (BRO25)** C1 (BRO09, BRO49) C2 (BRO10, BRO46), C3 (BRO22), C5 (BRO32), C7 (BRO45), C8 (BRO38), C9 (BRO40), C11 (BRO27, IRO-MG) C6 (BRO-RC) 52 7 (BRO47), P2 (BRO04), P3 (BRO01, BRO05), P6 (BRO37), P7 (BRO08, BRO33, BRO36), C10 (BRO31), :12 (BRO11), C13 (BRO41), C14 (BRO12) 11 (BRO35), H2 (BRO-HA, BRO-MB, BRO-RA), H3 (BRO16, BRO29, BRO-MA, BRO-MF), H4 (BRO18), H5 3RO39), H6 (BRO-ML), H9 (BRO07, BRO24), H14 (BRO44), P6 (BRO02, BRO03, BRO15, BRO30) C12 (BRO06) 110 (BRO26, BRO-MM), H11 (BRO14, BRO-MH), H12 (BRO17, BRO-MC), H13 (BRO-ME colour-coding as follows: stony hills; stony plains; gorges; Mulga/Snakewood vegetation; creekling EXPLANATION OF PROJECT CODES Cape Preston mine area, west of Dampier (Biota and Trudgen 1998) Cape Preston Mesa A/ Mesa G Mesa A and Mesa G mine areas (Biota 2005c) Mesa J Extension mine area (Biota 2003) Лesa J Extension MILL West Angelas Millstream Rail Segment (Trudgen) Brockman Brockman 4 survey area (this study) West Angelas Eight Mile Well survey (Trudgen and Casson 1998) WAEIMIWE BIOta WAFCBOR West Angelas Four Corners Bore rail corridor (Trudgen and Casson 1998) WASA West Angelas mine area (Trudgen and Casson 1998) 'andi Expansion Hamersley Iron Yandi Expansion area (Biota 2004d) Mindy Mindy Mindy Mindy mine area surveyed as part of FMG Stage B rail corridor and mines survey (Biota 2004c)

Appendix 3

List of Vascular Flora Recorded from the BS4 Project Area

NB. * denotes introduced species (weeds).

Correspondence of Cassia / Senna nomenclature:

Cassia artemisioides Senna artemisioides subsp. x artemisioides

Cassia ferraria Senna ferraria Cassia glaucifolia Senna glaucifolia

Senna glutinosa subsp. glutinosa Cassia glutinosa Cassia helmsii Senna artemisioides subsp. helmsii Cassia luerssenii Senna glutinosa subsp. x luerssenii

Cassia notabilis Senna notabilis

Cassia oligophylla Senna artemisioides subsp. oligophylla Senna glutinosa subsp. pruinosa Cassia pruinosa

Cassia 'stricta' Senna stricta

Cassia sturtii Senna artemisioides subsp. x sturtii

Cassia venusta Senna venusta

ACANTHACEAE (325) Dicladanthera forrestii

Dipteracanthus australasicus subsp. australasicus

Harnieria kempeana subsp. muelleri

ADIANTACEAE (7) Cheilanthes brownii

Cheilanthes sieberi subsp. sieberi

AMARANTHACEAE (106) Alternanthera nana Alternanthera nodiflora Amaranthus mitchellii Amaranthus pallidiflorus

Amaranthus sp.

Gomphrena canescens subsp. canescens

Gomphrena cunninghamii

Gomphrena kanisii

Gomphrena leptoclada subsp. leptoclada

Ptilotus aervoides

Ptilotus astrolasius var. astrolasius

Ptilotus auriculifolius

Ptilotus calostachyus var. calostachyus

Ptilotus carinatus Ptilotus clementii

Ptilotus exaltatus var. exaltatus Ptilotus fusiformis var. fusiformis

Ptilotus gomphrenoides var. gomphrenoides Ptilotus helipteroides var. helipteroides

Ptilotus macrocephalus

Ptilotus obovatus var. obovatus

Ptilotus polystachyus var. polystachyus

Ptilotus rotundifolius

Ptilotus schwartzii var. schwartzii

Ptilotus sp. Brockman (E.Thoma & A.Joder ET & AJ

145)

APIACEAE (281)

Trachymene oleracea subsp. oleracea

ARALIACEAE (280) Astrotricha hamptonii ASCLEPIADACEAE (305) Rhyncharrhena linearis

Sarcostemma viminale subsp. australe

ASTERACEAE (345) *Bidens bipinnata

Calocephalus knappii Calotis plumulifera Centipeda minima

Chrysocephalum apiculatum Chrysocephalum pterochaetum

Flaveria australasica Olearia stuartii

Pentalepis trichodesmoides

Pluchea dentex

Pterocaulon sphaeranthoides

Rhodanthe floribunda Rhodanthe margarethae Rutidosis helichrysoides Streptoglossa bubakii Streptoglossa decurrens Streptoglossa tenuiflora

Streptoglossa sp. Vittadinia arida Vittadinia virgata **BORAGINACEAE (310)** Ehretia saligna var. saligna Heliotropium chrysocarpum Heliotropium cunninghamii Heliotropium inexplicitum

Trichodesma zeylanicum var. zeylanicum

BRASSICACEAE (138) Lepidium pedicellosum Lepidium pholidogynum Lepidium platypetalum CAESALPINIACEAE (164) Cassia artemisioides Cassia ferraria

Cassia glaucifolia

Cassia glaucifolia x ? (site 626)

Cassia glutinosa

Cassia glutinosa x luerssenii

Cassia helmsii Cassia luerssenii

Cassia luerssenii x 'stricta'

Cassia notabilis Cassia oligophylla

Cassia aff. oligophylla (thinly sericeous)

Cassia? oligophylla x

Cassia ?oligophylla x glaucifolia (HD13-14)

Cassia oligophylla x helmsii

Cassia pruinosa

Cassia pruinosa x ?glutinosa Cassia pruinosa x luerssenii

Cassia 'stricta' Cassia sturtii Cassia venusta

Petalostylis labicheoides CAMPANULACEAE (339) Wahlenbergia tumidifructa CAPPARACEAE (137A) Capparis lasiantha Capparis umbonata Cleome viscosa

CARYOPHYLLACEAE (113)

Polycarpaea corymbosa var. corymbosa

Polycarpaea holtzei Polycarpaea longiflora CHENOPODIACEAE (105) Chenopodium melanocarpum

Dysphania kalpari

Dysphania rhadinostachya subsp. rhadinostachya

Dysphania sphaerosperma Enchylaena tomentosa Maireana georgei Maireana melanocoma Maireana planifolia Maireana tomentosa Maireana triptera Maireana villosa Rhagodia eremaea Salsola tragus

Sclerolaena cornishiana COMMELINACEAE (47) Commelina ensifolia **CONVOLVULACEAE (307)** Bonamia media var. villosa

Bonamia rosea

Convolvulus angustissimus subsp. angustissimus

Evolvulus alsinoides var. decumbens Evolvulus alsinoides var. villosicalyx

Operculina aequisepala

Polymeria sp. Porana commixta **CUCURBITACEAE (337)** Mukia maderaspatana

Mukia sp.D Flora of Australia (A.A.Mitchell PRP 1121)

CYPERACEAE (32) Bulbostylis barbata Bulbostylis turbinata

Cyperus cunninghamii subsp. cunninghamii

Cyperus iria

Cyperus squarrosus Fimbristylis dichotoma Fimbristylis simulans

Lipocarpha microcephala

ELATINACEAE (235) Bergia pedicellaris Bergia trimera

EUPHORBIACEAE (185)

Euphorbia biconvexa Euphorbia boophthona

Euphorbia aff. boophthona (large seed form)

Euphorbia coghlanii

Euphorbia tannensis subsp. eremophila

(Hamersley form) Euphorbia sp.

Flueggea virosa subsp. melanthesoides Leptopus decaisnei var. decaisnei

Phyllanthus aridus Phyllanthus erwinii

Phyllanthus maderaspatensis **GOODENIACEAE (341)**

Dampiera candicans Goodenia cusackiana Goodenia forrestii Goodenia heterochila Goodenia lamprosperma Goodenia microptera Goodenia muelleriana Goodenia stobbsiana Goodenia triodiophila

Scaevola amblyanthera

Scaevola parvifolia subsp. pilbarae Scaevola spinescens (broad form)

Velleia connata

GYROSTEMONACEAE (108) Codonocarpus cotinifolius HALORAGACEAE (276) Haloragis gossei LAMIACEAE (313)

Clerodendrum floribundum var. angustifolium Clerodendrum tomentosum var. lanceolatum

Prostanthera albiflora LOBELIACEAE (340) Lobelia heterophylla LORANTHACEAE (97) Amyema fitzgeraldii Amyema miquelii

Amyema sp. Fortescue (M.E.Trudgen 5358)

Diplatia grandibractea Lysiana casuarinae LYTHRACEAE (265) Ammannia multiflora MALVACEAE (221) Abutilon cunninghamii Abutilon lepidum

Abutilon aff. lepidum (1) (MET 15 352)

Abutilon otocarpum

Abutilon oxycarpum subsp. prostratum

Abutilon trudgenii Abutilon sp.

Gossypium australe (Burrup Peninsula form)

Gossypium robinsonii Gossypium sturtianum Hibiscus brachychlaenus

Hibiscus burtonii Hibiscus coatesii Hibiscus aff. coatesii

Hibiscus aff. coatesii (MET 16,542) Hibiscus aff. coatesii (site 664)

Hibiscus goldsworthii Hibiscus platychlamys

Hibiscus sturtii var. aff. platychlamys

Hibiscus aff. sturtii Hibiscus sp.

*Malvastrum americanum

Sida arenicola Sida atrovirens Sida cardiophylla Sida aff. cardiophylla

Sida aff. cardiophylla (site 1215)

Sida echinocarpa Sida excedentifolia Sida aff fibulifera

Sida aff. fibulifera (oblong; MET 15 220)

Sida rohlenae subsp. rohlenae

Sida sp. (BRO MH-1)

Sida sp. Shovelanna Hill (S.van Leeuwen 3842) Sida sp. spiciform panicles (E.Leyland s.n.14/8/90)

Sida sp. Wittenoom(W.R.Barker 1962)

Sida sp. 'rugose'

Sida sp.

MENISPERMACEAE (122) Tinospora smilacina MIMOSACEAE (163) Acacia ancistrocarpa

Acacia aneura var. longicarpa

Acacia aneura (flat curved; MET 15 548) Acacia aff. aneura (grey flat recurved tips;

MET 15,828

Acacia aff. aneura (narrow fine veined; site 1259) Acacia aff. aneura (scythe-shaped; MET 15,743)

Acacia atkinsiana Acacia ayersiana Acacia bivenosa

Acacia bivenosa (wispy/weeping form)

Acacia citrinoviridis Acacia colei var. colei Acacia cowleana Acacia elachantha

Acacia exilis Acacia farnesiana Acacia hamersleyensis Acacia inaequilatera Acacia kempeana Acacia maitlandii Acacia marramamba Acacia monticola Acacia pruinocarpa

Acacia rhodophloia Acacia stowardii Acacia synchronicia

Acacia tenuissima

Acacia pyrifolia

Acacia tetragonophylla Acacia tumida var. pilbarensis

Acacia xiphophylla Neptunia dimorphantha **MOLLUGINACEAE (110A)**

Mollugo molluginis MORACEAE (87)

Ficus brachypoda

Ficus virens

MYOPORACEAE (326) Eremophila cuneifolia Eremophila exilifolia

Eremophila forrestii subsp. forrestii Eremophila fraseri subsp. fraseri Eremophila latrobei subsp. glabra

Eremophila longifolia

Eremophila magnifica subsp. magnifica

MYRTACEAE (273) Corymbia deserticola

Corymbia ferriticola subsp. ferriticola

Corymbia hamersleyana Corymbia zygophylla Eucalyptus gamophylla

Eucalyptus pilbarensis

Eucalyptus leucophloia subsp. leucophloia

Eucalyptus socialis Eucalyptus victrix Eucalyptus xerothermica Melaleuca eleuterostachya Melaleuca glomerata **NYCTAGINACEAE (107)** Boerhavia coccinea

Jasminum didymum subsp. lineare

PAPILIONACEAE (165) Crotalaria medicaginea Cullen lachnostachys

Cullen martinii

OLEACEAE (301)

Cullen pogonocarpum Gastrolobium grandiflorum Glycine canescens

Gompholobium karijini ms. Indigofera colutea

Indigofera monophylla Indigofera monophylla (BRO 46-12)

Isotropis atropurpurea

Rhynchosia minima var. australis Swainsona maccullochiana

Templetonia egena Tephrosia arenicola

Tephrosia aff. clementii (11)

Tephrosia densa

Tephrosia rosea var. glabrior

Tephrosia sp. Bungaroo Creek (M.E.Trudgen

Tephrosia sp. Pilbara Ranges (S.van Leeuwen

4246) POACEAE (31) Amphipogon sericeus Aristida contorta

Aristida holathera var. holathera

Aristida inaequiqlumis Aristida latifolia

Aristida sp.

Brachyachne convergens

*Cenchrus ciliaris *Cenchrus setigerus Chrysopogon fallax

Cymbopogon ambiguus Cymbopogon bombycinus Cymbopogon obtectus

Dichanthium sericeum subsp. humilius

Digitaria brownii

Enneapogon caerulescens var. caerulescens

Enneapogon clelandii Enneapogon lindleyanus Enneapogon polyphyllus Enteropogon acicularis Eragrostis cumingii Eragrostis eriopoda Eragrostis leptocarpa Eragrostis pergracilis Eragrostis tenellula Eriachne aristidea Eriachne ciliata Eriachne mucronata

Eriachne mucronata (arid form) (MET 12 736)

Eriachne pulchella subsp. dominii

Eriachne tenuiculmis

Eulalia aurea

Iseilema vaginiflorum Panicum decompositum Paraneurachne muelleri Paspalidium clementii Schizachyrium fragile

Setaria dielsii

*Setaria verticillata Sporobolus australasicus

Themeda sp. Mt Barricade (M.E. Trudgen 2471)

Themeda triandra Tragus australianus Triodia angusta Triodia brizoides Triodia epactia Triodia longiceps Triodia wiseana

Yakirra australiensis var. australiensis

POLYGALACEAE (183) Polygala aff. isingii POLYGONACEAE (103) *Acetosa vesicaria PORTULACACEAE (111) Calandrinia ptychosperma

PROTEACEAE (90) Grevillea berryana Grevillea pyramidalis

Grevillea wickhamii subsp. aprica Grevillea wickhamii subsp. hispidula

Grevillea wickhamii (sterile; subsp. not determined)

Hakea chordophylla Hakea lorea subsp. lorea

RUBIACEAE (331)

Oldenlandia crouchiana Psydrax suaveolens

Synaptantha tillaeacea var. tillaeacea

SANTALACEAE (92) Santalum lanceolatum SAPINDACEAE (207) Dodonaea coriacea

Dodonaea lanceolata var. lanceolata

Dodonaea pachyneura SCROPHULARIACEAE (316)

Peplidium muelleri Stemodia grossa Striga curviflora SOLANACEAE (315) Nicotiana benthamiana Nicotiana cavicola

Nicotiana sp. Solanum diversiflorum Solanum horridum Solanum lasiophyllum Solanum phlomoides Solanum sturtianum STACKHOUSIACEAE (202) Stackhousia intermedia

STERCULIACEAE (223)

Keraudrenia nephrosperma Melhania sp. Turee Creek (MJ1-35)

Rulingia luteiflora Waltheria indica SURIANACEAE (160) Stylobasium spathulatum

TILIACEAE (220)

Corchorus crozophorifolius Corchorus Iasiocarpus

Corchorus sidoides subsp. sidoides

Corchorus tridens

Triumfetta maconochieana

VIOLACEAE (243) Hybanthus aurantiacus ZYGOPHYLLACEAE (173) Tribulus astrocarpus Tribulus hirsutus

Tribulus aff. hirsutus (site 500)

Tribulus macrocarpus Tribulus suberosus Tribulus terrestris

Zygophyllum iodocarpum

Appendix 4

Site Data from Quadrats and Relevés Assessed within the BS4 Project Area

Vegetation Structural Classes* used for this Survey

Stratum			Canopy Cover (%)		
	70-100%	30-70%	10-30%	2-10%	<2%
Trees over 30 m	Tall closed forest	Tall open forest	Tall woodland	Tall open woodland	Scattered tall trees
Trees 10-30 m	Closed forest	Open forest	Woodland	Open woodland	Scattered trees
Trees under 10 m	Low closed forest	Low open forest	Low woodland	Low open woodland	Scattered low trees
Shrubs over 2 m	Tall closed scrub	Tall open scrub	Tall shrubland	Tall open shrubland	Scattered tall shrubs
Shrubs 1-2 m	Closed heath	Open heath	Shrubland	Open shrubland	Scattered shrubs
Shrubs under 1 m	Low closed heath	Low open heath	Low shrubland	Low open shrubland	Scattered low shrubs
Hummock grasses	Closed hummock grassland	Mid-dense hummock grassland	Hummock grassland	Open hummock grassland	Scattered hummock grasses
Grasses, Sedges, Herbs	Closed tussock grassland / sedgeland / herbland	Tussock grassland / sedgeland / herbland	Open tussock grassland / sedgeland / herbland	Very open tussock grassland / sedgeland / herbland	Scattered tussock grasses / sedges / herbs

Based on (Muir 1977), and Aplin's (1979) modification of the vegetation classification system of Specht (1970): Aplin T.E.H. (1979). The Flora. Chapter 3 In O'Brien, B.J. (ed.) (1979). Environment and Science. University of Western Australia Press; Muir B.G. (1977). Biological Survey of the Western Australian Wheatbelt. Part II: Vegetation and habitat of Bendering Reserve. Records of the Western Australian Museum, Suppl. No. 3; Specht R.L. (1970). Vegetation. In The Australian Environment. 4th edn (Ed. G.W. Leeper). Melbourne.

Vegetation Condition Scale* used for this Survey

E = Excellent (=Pristine of BushForever)

Pristine or nearly so; no obvious signs of damage caused by the activities of European man.

VG = Very Good (= Excellent of BushForever)

Some relatively slight signs of damage caused by the activities of European man. For example, some signs of damage to tree trunks caused by repeated fire, the presence of some relatively non-aggressive weeds such as *Ursinia anthemoides or *Briza spp., or occasional vehicle tracks.

G = Good (= Very Good of BushForever)

More obvious signs of damage caused by the activities of European man, including some obvious impact on the vegetation structure such as that caused by low levels of grazing or by selective logging. Weeds as above, possibly plus some more aggressive ones such as *Ehrharta spp.

P = Poor (= Good of BushForever)

Still retains basic vegetation structure or ability to regenerate to it after very obvious impacts of activities of European man, such as grazing, partial clearing (chaining) or frequent fires. Weeds as above, probably plus some more aggressive ones such as *Ehrharta spp.

VP = Very Poor (= Degraded of BushForever)

Severely impacted by grazing, very frequent fires, clearing or a combination of these activities. Scope for some regeneration but not to a state approaching good condition without intensive management. Usually with a number of weed species including very aggressive species.

D = Completely Degraded (= Completely Degraded of BushForever)

Areas that are completely or almost completely without native species in the structure of their vegetation; ie. areas that are cleared or 'parkland cleared' with their flora comprising weed or crop species with isolated native trees or shrubs.

Based on Trudgen M.E. (1988). A Report on the Flora and Vegetation of the Port Kennedy Area. Unpublished report prepared for Bowman Bishaw and Associates, West Perth.

Described by Raimond Orifici Quadrat size 35 x 70m

Date 6/10/2004

528330mE, 7503181mN 528370mE, 7503190mN AMG Zone

528376mE, 7503118mN 528341mE, 7503113mN

Habitat Stony alluvial clay plain

Red clay with ironstone pebbles Soil

Rock Type Ironstone

Vegetation Acacia aff. aneura (narrow fine veined; site 1259) tall open shrubland over Acacia bivenosa

scattered shrubs over Triodia epactia mid-dense hummock grassland

Veg. Condition Excellent

Fire Patchily burnt in the last 1-2 years

BS4 Site BRO02

Raimond Orifici Described by Quadrat size 50x50 m

Date 7/10/2004

AMG Zone 523202mE, 7502239mN 50 523251mE, 7502245mN 523258mE, 7502196mN 523209mE, 7502194mN

Habitat Mild colluvial footslope

Soil Red colluvial clay loam with lots of ironstone pebbles on surface

Rock Type Ironstone

Acacia inaequilatera, A. atkinsiana scattered tall shrubs over Triodia wiseana closed hummock Vegetation

grassland

Veg. Condition Excellent

Fire Not burnt in the last 3-5 years

Some parts of the surrounding area have been patchily burnt Notes

BS4 Site BRO03

Described by Michi Maier Quadrat size 50 x 50 m

Date 7/10/2004

AMG Zone 50 523943mE, 7502331mN 523986mE, 7502353mN

> 524011mE, 7502307mN 523964mE, 7502287mN

Habitat Stony colluvial lower slope

Red clay loam with small ironstone pebbles Soil

Rock Type

Vegetation Acacia exilis tall open shrubland over Triodia wiseana mid-dense hummock grassland

Veg. Condition Excellent

Fire No sign of recent fire

BS4 Site BRO04

Described by Raimond Orifici Quadrat size 50 x 50m

Date 7/10/2004

AMG Zone 528559mE, 7501560mN 528604mE, 7501583mN

528628mE, 7501539mN 528586mE, 7501514mN

Habitat Alluvial clayey plain Red alluvial clay loam

Rock Type

Acacia ayersiana low open forest over Eremophila forrestii subsp. forrestii open shrubland over Vegetation

Triodia epactia, T. wiseana open hummock grassland

Veg. Condition

Fire No evidence of fire in the last 5+ years

BS4 Site BRO05

Habitat

Described by Michi Maier Quadrat size 50 x 50m

Date 7/10/2004

AMG Zone 528101mE, 7501223mN 528147mE, 7501228mN 528158mE, 7501180mN 528106mE, 7501172mN

Colluvial stony undulating plain (very gentle westerly slope)

Soil Red clay loam with ironstone pebbles

Rock Type Ironstone

Vegetation Eucalyptus leucophloia subsp. leucophloia low open woodland over Acacia ayersiana, A. aff.

aneura (scythe-shaped; MET 15743), A. aff. aneura (narrow fine veined; site 1259), A. aneura var.

longicarpa low woodland over Triodia epactia, T. wiseana hummock grassland

Veg. Condition Excellent

No evidence of recent fire Fire

Described by Raimond Orifici Quadrat size 100 x 15-25 m

Date 7/10/2004

AMG Zone 527449mE, 7501054mN 527459mE, 7501046mN 527408mE, 7500963mN 527391mE, 7500974mN

Habitat Minor drainage line

Red alluvial sand, fine ironstone gravel and clay-loam Soil

Rock Type Ironstone

Petalostylis labicheoides, Grevillea wickhamii subsp. hispidula tall open shrubland over Acacia Vegetation

monticola, A. maitlandii, A. bivenosa, Rulingia luteiflora open shrubland over Triodia epactia mid-

dense hummock grassland

Veg. Condition Excellent

Fire Possibly burnt in the last 3-5 years.

Note At South end, quadrat is 25 m wide; at North end 15 m wide;

BS4 Site BRO07

Quadrat size Described by Michi Maier 50 x 50m

Date 7/10/2004

AMG Zone 50 527045mE, 7501242mN 527080mE, 7501207mN 527045mE, 7501175mN 527010mE, 7501209mN

Habitat Colluvial hillslope (southerly aspect, moderate gradient)

Red clay loam with continuous surface layer of ironstone gravel and pebbles Soil

Rock Type Ironstone

Vegetation Acacia inaequilatera scattered shrubs to open shrubland over Triodia wiseana mid-dense

hummock grassland

Veg. Condition Excellent

Burnt ~3 years ago Fire

BS4 Site BRO08

Described by Raimond Orifici Quadrat size 50 x 50m

Date 7/10/2004

AMG Zone 50 526600mE, 7506345mN 526646mE, 7506368mN 526667mE, 7506324mN 526622mE, 7506300mN

Habitat Stony alluvial clay flat

Soil Red alluvial clay loam with ironstone pebbles on soil surface

Rock Type

Vegetation Acacia atkinsiana tall open shrubland over Triodia wiseana (T. epactia) mid-dense hummock

grassland

Veg. Condition Excellent

Not burnt in the last 5 years (or more) Fire

BS4 Site BRO09

Described by Michi Maier Quadrat size 25 x 100 m

8/10/2004 Date

AMG 7one 524422mE, 7504838mN 524520mE, 7504821mN 524520mE, 7504799mN 524421mE, 7504812mN

Broad cobbly bed of major creek Habitat

Red-brown cobbly, pebbly and gravelly sand Soil

Vegetation Eucalyptus victrix scattered low trees over Pluchea dentex, Goodenia lamprosperma very open

herbland

Veg. Condition Very Good; very occasional individuals of Buffel grass and presence of cattle

No evidence of recent fire in creekbed Fire Note Surrounds burnt approx. 3 years ago

BS4 Site BRO10

Raimond Orifici Described by Quadrat size 50 x 50m

8/10/2004 Date

AMG Zone 524694mE, 7504835mN 524729mE, 7504802mN 524700mE, 7504766mN 524659mE, 7504800mN

Habitat Floodplain / broad bank of major creekline Red fine sandy clay-loam (alluvial deposited) Soil

Rock Type Ironstone

Vegetation Acacia pyrifolia shrubland over Bonamia rosea low open shrubland over Triodia epactia closed

hummock grassland

Veg. Condition Very Good; Buffel grass on road edge, and occasional one in quadrat

Fire Burnt in the last 2-3 years

Described by Raimond Orifici Quadrat size 20 x 125 m

Date 8/10/2004

524800mE, 7500722mN 524821mE, 7500722mN AMG Zone 524801mE, 7500617mN 524786mE, 7500613mN

Habitat Minor drainage line

Soil Red clay-loam (alluvial deposition)

Rock Type Ironstone

Vegetation Acacia atkinsiana, A. monticola, A. maitlandii tall open shrubland over Triodia wiseana, T. epactia

open hummock grassland

Veg. Condition Excellent

Fire Not burnt in the last 4-5 years (approx.)

BS4 Site BRO12

Described by Michi Maier Quadrat size 20 x 120 m

Date 8/10/2004

AMG Zone 50 524432mE, 7500603mN 524445mE, 7500598mN 524456mE, 7500491mN 524447mE, 7500598mN

Habitat Rocky creekline

Red gravelly loam with rock outcropping throughout Soil

Outcropping ironstone throughout Rock Type

Eucalyptus leucophloia subsp. leucophloia low woodland over Acacia citrinoviridis (A. monticola, Vegetation

Dodonaea pachyneura) tall shrubland over Triodia epactia mid-dense hummock grassland

Veg. Condition Excellent

Fire No evidence of recent fire

Quadrat shape adjusted to fit creekline Note

BS4 Site BRO13

Described by Raimond Orifici Quadrat size 50 x 50 m

Date 8/10/2004

AMG Zone 50 522622mE, 7500292mN 522668mE, 7500283mN

> 522661mE, 7500234mN 522611mE, 7500244mN

Habitat Colluvial hillslope Red colluvial clay-loam Soil Rock Type Ironstone with agate

Vegetation Acacia synchronicia scattered shrubs over Triodia angusta mid-dense hummock grassland

Veg. Condition Excellent

Fire No evidence of fire in the last 5+ years

BS4 Site BRO14

Raimond Orifici Quadrat size Described by 2004-25 x 100 m

9/10/2004 Date

AMG Zone 50 523144mE, 7501383mN 523234mE, 7501360mN 523224mE, 7501343mN 523130mE, 7501365mN

Habitat Rocky gorge

Soil Skeletal red clay soil over outcropping ironstone rock

Rock Type Outcropping ironstone rock

Vegetation Eucalyptus leucophloia subsp. leucophloia scattered low trees over Gossypium robinsonii, A.

maitlandii open shrubland over Triodia epactia mid-dense hummock grassland

Veg. Condition

Fire Possibly burnt in the last 3-5 years.

BS4 Site BRO15

Quadrat size Described by Michi Maier 100 x 25 m

Date 9/10/2004

522707mE, 7501802mN AMG Zone 522777mE, 7501736mN 522759mE, 7501711mN 522686mE, 7501780mN

Crest of low stony hill Habitat

Red-brown fine clay-loam with continuous surface layer of ironstone gravel and stones Soil

Rock Type

Vegetation Eucalyptus leucophloia subsp. leucophloia, Corymbia deserticola scattered low trees over Acacia

atkinsiana scattered tall shrubs over Triodia wiseana mid-dense hummock grassland

Veg. Condition Excellent

Fire Occasional area burnt ~2 years ago

Note Quadrat to fit spur.

Described by Raimond Orifici Quadrat size 100 x 25 m

Date 9/10/2004

524063mE, 7501504mN 524076mE, 7501524mN AMG Zone 524160mE, 7501464mN 524144mE, 7501446mN

Habitat Rocky hillslope (near crest of hill)

Red clay-loam with lots of ironstone pebbles on soil surface Soil

Rock Type Ironstone

Eucalyptus leucophloia subsp. leucophloia scattered low trees over Acacia maitlandii, Hakea Vegetation

chordophylla tall open scrub over Triodia wiseana mid-dense hummock grassland

Veg. Condition Excellent

Fire Not burnt in the last ~5 years

BS4 Site BRO17

Described by Michi Maier Quadrat size 50 x 50 m

Date 9/10/2004

AMG Zone 523993mE, 7501438mN 50

> 524037mE, 7501383mN 523994mE, 7501395mN

Habitat Rocky head of broad gully

Soil Skeletal red-brown fine sandy clay loam

Rock Type Ironstone

Eucalyptus leucophloia subsp. leucophloia low open woodland over Acacia hamersleyensis tall Vegetation

shrubland over Triodia epactia, T. brizoides hummock grassland and Eriachne mucronata scattered

Veg. Condition Excellent

No evidence of fire for at least 5 years Fire

BS4 Site BRO18

Described by Raimond Orifici Quadrat size 25-45 x 50m

9/10/2004 Date

AMG Zone 50 524564mE, 7501210mN 524613mE, 7501200mN

> 524604mE, 7501175mN 524552mE, 7501169mN

Habitat Crest of stony hill

Soil Skeletal red clay-loam on ironstone with lots of ironstone pebbles on soil surface

Rock Type

Vegetation Acacia hamersleyensis tall open shrubland over Triodia wiseana mid-dense to closed hummock

grassland

Veg. Condition Excellent

Fire No evidence of recent fire.

BS4 Site BRO19

Raimond Orifici Quadrat size Described by 50 x 50 m

10/10/2004 Date

AMG Zone 517965mE, 7500800mN 518013mE, 7500806mN

> 518019mE, 7500758mN 517971mE, 7500750mN

Habitat Stony alluvial clayey plain (gentle slope, at base of hill) Red clay loam with lots of ironstone pebbles on soil surface Soil

Rock Type Ironstone

Acacia xiphophylla tall shrubland / low woodland over Eremophila cuneifolia low open shrubland Vegetation

over Triodia wiseana mid-dense hummock grassland

Veg. Condition Very Good; very occasional weed species present (only in ripped area of quadrat)

Unburnt for >5 years Fire

BS4 Site BRO20

Described by Michi Maier Quadrat size 50 x 50 m

10/10/2004 Date

516051mE, 7500077mN AMG Zone 516094mE, 7500104mN

516118mE, 7500068mN 516080mE, 7500041mN

Habitat Rocky colluvial hillslope

Soil Red clay loam with continuous surface layer of angular ironstone pebbles and rocks

Rock Type Some ironstone outcropping

Vegetation Acacia ancistrocarpa open heath over Triodia wiseana closed hummock grassland

Veg. Condition Excellent

Fire Last fire >5-7 years ago

Described by Raimond Orifici Quadrat size 50 x 50 m

Date 10/10/2004

515668mE, 7498792mN 515690mE, 7498762mN AMG Zone 515637mE, 7498722mN 5 15614mE, 7498749mN

Habitat Stony undulating plain

Red clay-loam (alluvial deposited?) Soil Rock Type Ironstone, quartzitic rock and calcrete

Eucalyptus leucophloia subsp. leucophloia, E. xerothermica scattered low trees over Acacia Vegetation

bivenosa open shrubland over Triodia wiseana mid-dense hummock grassland

Very good; very occasional weed individuals present Veg. Condition

Fire Possibly burnt in the last 3-5 years

BS4 Site BRO22

Quadrat size Described by Michi Maier 50 x 50 m

Date 10/10/2004

AMG Zone 515772mE, 7498756mN 50 515822mE, 7498753mN 515821mE, 7498706mN 515772mE, 7498706mN

Habitat Floodplain

Soil Red-brown clay-loam; mainly bare clay with scattered pebbles on surface

Rock Type Ironstone

Vegetation Eucalyptus xerothermica scattered low trees over Acacia citrinoviridis, Stylobasium spathulatum tall

shrubland over Ptilotus obovatus var. obovatus scattered low shrubs over Themeda triandra,

Chrysopogon fallax very open tussock grassland

Good; signs of cattle and a number of weed species (though not much cover overall) Veg. Condition

Burnt in the last 3-4 years Fire

BS4 Site BRO23

Described by Raimond Orifici Quadrat size 50 x 50 m

Date 10/10/2004

AMG Zone 50 519257mE, 7499238mN 519304mE, 7499233mN

> 519297mE, 7499185mN 519249mE, 7499194mN

Habitat Stony alluvial clay plain

Soil Red colluvial / alluvial clay-loam

Rock Type Ironstone

Vegetation Acacia xiphophylla, A. synchronicia tall open shrubland over Rhagodia eremaea low shrubland

over Triodia wiseana open hummock grassland

Veg. Condition Very good; occasional weeds

Fire Unburnt for > 5 years

BS4 Site BRO24

Raimond Orifici Described by Quadrat size 50 x 50 m

11/10/2004 Date

AMG Zone 519362mE, 7500290mN 519408mE, 7500309mN

> 519421mE, 7500259mN 519379mE, 7500245mN

Habitat Rocky hillslope (medium to steep slope)

Red clayey loam with lots of angular and small pisolitic ironstone pebbles Soil

Rock Type Ironstone

Acacia inaequilatera tall shrubland over Gompholobium karijini low shrubland over Triodia wiseana Vegetation

mid-dense hummock grassland

Veg. Condition Excellent

Possibly burnt 4-5 years ago. Fire

BS4 Site BRO25

Described by Hana Eynon Quadrat size 50 x 50 m

11/10/2004 Date

519490mE, 7499889mN AMG Zone 519540mE, 7499890mN

> 519544mE, 7499843mN 519493mE, 7499836mN

Habitat Broad drainage area

Soil Red-brown gravelly clay loam

Rock Type Ironstone

Vegetation Acacia bivenosa open heath over Triodia epactia mid-dense hummock grassland

Veg. Condition Excellent

Fire Burnt ~2-3 years ago

Described by Raimond Orifici Quadrat size 50 x 50 m

Date 11/10/2004

AMG Zone 519837mE, 7500619mN Habitat Incised rocky gorge through hill

Skeletal red clay-loam over large ironstone plate boulders and outcropping areas Soil

Rock Type Outcropping ironstone

Vegetation Eucalyptus leucophloia subsp. leucophloia low open woodland over Acacia bivenosa, A.

hamersleyensis open shrubland over Triodia brizoides, T. epactia hummock grassland and Themeda

sp. Mt Barricade, Cymbopogon ambiguus open tussock grassland

Veg. Condition Excellent

Unburnt in the last 5+ years Fire

BS4 Site BRO27

Described by Raimond Orifici Quadrat size 50 x 50 m

Date 11/10/2004

AMG Zone 50 520994mE, 7500162mN 521046mE, 7500162mN 520996mE, 7500112mN 521046mE, 7500112mN

Habitat Seasonally wet drainage line at base of hills

Soil Red alluvial clay with small amount of loam and a small amount of ironstone pebbles on the soil

surface

Rock Type Ironstone

Eucalyptus xerothermica scattered low trees over Acacia citrinoviridis, A. ancistrocarpa tall open Vegetation

shrubland over Acacia bivenosa shrubland over Scaevola spinescens low open shrubland over

Triodia epactia mid-dense hummock grassland

Veg. Condition Very good; very occasional weeds

Fire No evidence of fire in the last 3 years (or more)

BS4 Site BRO28

Described by Hana Eynon Quadrat size 50 x 50 m

Date 11/10/2004

AMG Zone 521072mE, 7500422mN 521123mE, 7500416mN

521120mE, 7500365mN 521068mE, 7500371mN

Habitat Broad alluvial plain

Soil Red gravelly clay-loam with continuous surface layer of angular ironstone pebbles

Rock Type

Vegetation Acacia aff. aneura (narrow fine veined; site 1259) low open woodland over Acacia stowardii, A.

bivenosa open shrubland over Triodia wiseana, T. epactia mid-dense hummock grassland

Veg. Condition Excellent

Fire Largely unburnt for 5+ years

Note Some areas patchily burnt ¬3 years ago

BS4 Site BRO29

Described by Raimond Orifici Quadrat size 35 x 70 m

Date 11/10/2004

AMG Zone 521515mE, 7500839mN 521551mE, 7500845mN

> 521565mE, 7500778mN 521530mE, 7500772mN

Habitat Rocky upper hillslope (mild slope)

Red clay-loam; skeletal with lots of ironstone pebbles on the soil surface Soil

Rock Type

Vegetation Eucalyptus leucophloia subsp. leucophloia scattered low trees over Hakea chordophylla scattered

tall shrubs over Acacia maitlandii shrubland over Triodia wiseana mid-dense hummock grassland

Veg. Condition Excellent

Fire Not burnt in the last 5+ years

BS4 Site BRO30

Described by Raimond Orifici Quadrat size 50 x 50 m

Date 12/10/2004

AMG Zone 529298mE, 7518746mN 529330mE, 7518709mN

> 529294mE, 7518677mN 529261mE, 7518713mN

Habitat Rocky undulating plain

Soil Red alluvial clay-loam with ironstone pebbles on soil surface

Rock Type

Vegetation Acacia atkinsiana, A. exilis tall open shrubland over Triodia wiseana closed hummock grassland

Veg. Condition Excellent

No evidence of fire in the last 5+ years Fire

Described by Michi Maier Quadrat size 20 x 120 m

12/10/2004 Date

532873mE, 7519438mN AMG Zone 532852mE, 7519436mN 532863mE, 7519315mN 532841mE, 7519314mN

Habitat Shallow drainage line in broad undulating stony plain

Red gravelly clay-loam with patchy surface layer of ironstone pebbles Soil

Rock Type

Eucalyptus leucophloia subsp. leucophloia, Corymbia deserticola scattered low trees over Acacia Vegetation

tumida var. pilbarensis (A. atkinsiana) tall open scrub over Triodia epactia, T. wiseana open

hummock grassland

Veg. Condition Excellent

Fire Surrounding area burnt 3-4 years ago

Note Quadrat shape adjusted to follow drainage line

BS4 Site BRO32

25 x 100 m Described by Raimond Orifici Quadrat size

12/10/2004 Date

AMG Zone 50 527494mE, 7515582mN 527521mE, 7515587mN 527498mE, 7515472mN 527472mE, 7515485mN

Moderate-sized creekline (floodbanks) Habitat

Red alluvial clay loam with ironstone pebbles and fine ironstone gravel on soil surface Soil

Vegetation Eucalyptus xerothermica scattered low trees over Acacia cowleana tall open shrubland over

> Acacia ancistrocarpa, A. bivenosa, A. elachantha, A. exilis, A. pyrifolia, Cassia oligophylla, Eremophila longifolia open shrubland over Triodia epactia hummock grassland and Digitaria

brownii, Chrysopogon fallax, Eulalia aurea open tussock grassland

Very Good; very few weeds present Veg. Condition

Burnt in the last 2-3 years Fire

BS4 Site BRO33

Described by Michi Maier Quadrat size 50 x 50 m

Date 12/10/2004

AMG Zone 527061mE, 7513924mN 527113mE, 7513924mN

527112mE, 7513874mN 527061mE, 7513874mN

Habitat Gentle slope of stony undulating plain (W aspect)

Red clay loam with continuous surface layer of ironstone pebbles and stones Soil

Rock Type

Corymbia deserticola, Eucalyptus gamophylla low open woodland over Acacia atkinsiana tall Vegetation

shrubland over Triodia epactia, T. wiseana mid-dense hummock grassland

Veg. Condition Excellent

Burnt >5-7 years ago. Fire

BS4 Site BRO34

Described by Raimond Orifici Quadrat size 50 x 50 m

Date 12/10/2004

AMG Zone 524546mE, 7511926mN 524586mE, 7511946mN

> 524607mE, 7511900mN 524562mE, 7511880mN

Habitat Valley at base of hills

Soil Grey-brown clay loam with lots of calcrete and ironstone pebbles on the soil surface

Rock Type Ironstone and calcrete

Vegetation Eucalyptus socialis low open woodland over Triodia wiseana open hummock grassland

Veg. Condition Very good; very occasional weeds

Fire Burnt in the last 1-2 years.

BS4 Site BRO35

Described by Raimond Orifici Quadrat size 50 x 50 m

Date 12/10/2004

AMG Zone 524946mE, 7509482mN 524991mE, 7509460mN 524972mE, 7509414mN 524924mE, 7509438mN

Habitat Spur of a low hillslope (S facing)

Red alluvial / colluvial clay-loam with lots of ironstone pebbles on soil surface Soil

Rock Type Ironstone

Corymbia hamersleyana scattered low trees over Cassia pruinosa open shrubland over Triodia Vegetation

wiseana hummock grassland

Veg. Condition

Fire Possibly burnt in the last 3-4 years

Described by Raimond Orifici Quadrat size 50 x 50 m

Date 13/10/2004

AMG Zone 529475mE, 7508219mN 529508mE, 7508252mN 529542mE, 7508215mN 529505mE, 7508178mN

Habitat Plain

Red clay-loam with ironstone pebbles and fine ironstone particles (1-2 mm size) on soil Soil

Rock Type Ironstone

Vegetation Eucalyptus gamophylla, Codonocarpus cotinifolius scattered low trees over Acacia atkinsiana, A.

exilis tall open shrubland over Triodia epactia, T. wiseana mid-dense hummock grassland

Veg. Condition Excellent

Unburnt for ~5-7 years. Fire

Note Area surrounding quadrat patchily burnt 2-3 years ago

BS4 Site BRO37

Described by Hana Eynon Quadrat size $50 \times 50 \text{ m}$

13/10/2004 Date

530887mE, 7509188mN AMG Zone 50 530933mE, 7509201mN

530949mE, 7509154mN 530901mE, 7509141mN

Habitat Very gently undulating stony plain

Soil Red clay loam with continuous surface layer of ironstone pebbles

Rock Type Ironstone

Acacia exilis tall open shrubland over Triodia wiseana mid-dense hummock grassland Vegetation

Veg. Condition Excellent

Fire Unburnt for at least 5 years

BS4 Site BRO38

Described by Michi Maier Quadrat size 30 x 80 m

Date 13/10/2004

AMG Zone 530841mE, 7509400mN 530863mE, 7509380mN 50

530815mE, 7509305mN 530786mE, 7509318mN

Habitat Broad creekline

Soil Red-brown fine silty loam with cobbles

Rock Type

Vegetation Corymbia hamersleyana low open woodland over Acacia bivenosa, A. pyrifolia, Gossypium

robinsonii, Rulingia luteiflora scattered shrubs over Themeda sp. Mt Barricade, Eriachne tenuiculmis,

E. mucronata tussock grassland

Veg. Condition Very good; scattered weeds

Fire Burnt ~2-3 years ago

Note Quadrat shape adjusted to fit drainage line

BS4 Site BRO39

Described by Hana Eynon Quadrat size 50 x 50 m

13/10/2004 Date

AMG Zone 532145mE, 7509548mN 532193mE, 7509530mN 532173mE, 7509483mN 532129mE, 7509497mN

Habitat Crest and slope of low stony hill (NW aspect)

Soil Brown clay loam with continuous surface layer of angular ironstone pebbles and cobbles

Rock Type Some areas of ?ironstone outcropping

Vegetation Acacia exilis, A. bivenosa open shrubland over Triodia wiseana mid-dense hummock grassland

Veg. Condition Excellent; very old track present in part of the quadrat

Fire Burnt 2-3 years ago

BS4 Site BRO40

Raimond Orifici Quadrat size 25 x 100 m Described by

13/10/2004 Date

AMG Zone 531929mE, 7509535mN 531950mE, 7509522mN

531903mE, 7509447mN 531878mE, 7509448mN

Habitat Drainage line

Soil Red alluvial clay loam with some sand and lots of fine ironstone particles; many ironstone pebbles

and cobbles

Rock Type Ironstone pebbles and cobbles

Vegetation Corymbia hamersleyana low woodland over Grevillea wickhamii subsp. hispidula, Gossypium

robinsonii tall shrubland over Triodia epactia open hummock grassland and Themeda sp. Mt

Barricade, Eulalia aurea, Paraneurachne muelleri open tussock grassland

Veg. Condition Very good; very occasional weed

Fire Unburnt for 3-4 years or more Note Quadrat shape adjusted to fit creekline

BS4 Site BRO41

Raimond Orifici Described by Quadrat size 125 x 20 m

13/10/2004 Date

AMG Zone 529383mE, 7503722mN 529486mE, 7503795mN 529495mE, 7503776mN 529394mE, 7503704mN

Habitat Seasonally wet minor drainage line

Red gravelly clay-loam with surface layer of scattered angular pebbles Soil

Rock Type

Vegetation Corymbia hamersleyana, Eucalyptus gamophylla low open woodland over Acacia monticola (A.

ancistrocarpa, A. bivenosa, Rulingia luteiflora) tall closed scrub over Triodia epactia hummock

grassland

Veg. Condition Excellent; some minor disturbance in the form of an old track

Fire Burnt >5 years ago

Note Quadrat shape adjusted to fit drainage line

BS4 Site BRO42

Raimond Orifici Described by Quadrat size 50 x 50 m

14/10/2004 Date

AMG Zone 50 526306mE, 7500243mN 525355mE, 7500240mN 526351mE, 7500190mN 526300mE, 7500193mN

Base of rocky hillslope Habitat

Red skeletal clay-loam over solid ironstone with lots of angular ironstone pebbles on Soil

Rock Type Ironstone

Vegetation Cassia pruinosa, C. luerssenii, Acacia bivenosa, A. synchronicia open shrubland over Triodia

brizoides (T. epactia, T. longiceps) closed hummock grassland

Veg. Condition

Fire Burnt in the last 2 years

BS4 Site BRO43

Described by Hana Eynon Quadrat size 40 x 80 m

Date 14/10/2004

525997mE, 7500193mN AMG Zone 526036mE, 7500201mN 526049mE, 7500124mN 526015mE, 7500114mN

Footslope of broad valley (S facing, gentle slope) Habitat

Red gravelly clay-loam with continuous surface layer of large pebbles Soil

Rock Type

Eucalyptus leucophloia subsp. leucophloia scattered low trees over Acacia aff. aneura (narrow fine Vegetation

veined; site 1259) low open woodland over Acacia xiphophylla tall open shrubland over Triodia

brizoides, T. epactia open hummock grassland.

Veg. Condition Excellent

Fire Unburnt for >7 years

BS4 Site BRO44

Described by Raimond Orifici Quadrat size 65 x 40 m

Date 14/10/2004

529983mE, 7501665mN AMG Zone 530014mE, 7501680mN 530059mE, 7501624mN 530018mE, 7501609mN

Habitat Crest and slopes of steep hill

Soil Red very shallow clay-loam with large angular cobbles, pebbles and gravel

Rock Type Some ironstone outcropping

Vegetation Eucalyptus leucophloia subsp. leucophloia, Corymbia zygophylla, C. hamersleyana scattered low

trees over Acacia citrinoviridis scattered tall shrubs over Triodia wiseana closed hummock grassland

Veg. Condition Excellent; vehicle track through part of the quadrat

Fire Unburnt for at least 5 years

BS4 Site BRO45

Described by Raimond Orifici Quadrat size 50 x 50 m

Date 14/10/2004

AMG Zone 519963mE, 7504861mN 520013mE, 7504850mN

> 520006mE, 7504807mN 519954mE, 7504808mN Broad seasonally wet drainage line

Habitat Soil Brown fine alluvial clay-loam Rock Type Ironstone and calcrete

Vegetation Corymbia hamersleyana, Eucalyptus xerothermica scattered low trees over Acacia bivenosa open

heath over Triodia angusta open hummock grassland and Themeda triandra very open tussock

grassland

Veg. Condition Excellent; signs of cattle Fire Burnt ~2 years ago

BS4 Site BRO46

Raimond Orifici Described by Quadrat size 50 x 50 m

15/10/2004 Date

519561mE, 7503678mN AMG Zone 519603mE, 7503655mN 519579mE, 7503612mN 519537mE, 7503634mN

Habitat Floodplain of broad cobbly creekline

Soil Red pebbly - gravelly alluvial loamy sand with very small amount of clay

Rock Type

Vegetation Petalostylis labicheoides, Acacia pyrifolia shrubland over Bonamia rosea, Corchorus lasiocarpus,

> Indigofera monophylla (BRO 46.12), Tephrosia rosea var. glabrior low open shrubland over Triodia epactia open hummock grassland and Eriachne mucronata, Themeda triandra very open tussock

Very Good; signs of cattle grazing and small localised patches of Buffel grass Veg. Condition

Probably burnt in the last 2 years Fire

BS4 Site BRO47

Raimond Orifici Described by Quadrat size 50 x 50 m

Date 15/10/2004

AMG Zone 523187mE, 7503923mN 523230mE, 7503899mN 50 523206mE, 7503860mN 523163mE, 7503880mN

Habitat Broad alluvial plain

Red gravelly clay-loam with surface layer of scattered ironstone pebbles and gravel Soil

Rock Type

Acacia stowardii tall open shrubland over Eremophila exilifolia scattered shrubs over Triodia epactia Vegetation

mid-dense to closed hummock grassland.

Veg. Condition Excellent; signs of cattle Fire Unburnt for the last 5 years

Note Painted finch (?) nest in spinifex - parents sighted

BS4 Site BRO49

Described by Raimond Orifici Quadrat size 20 x 125 m

15/10/2004 Date

AMG Zone 527860mE, 7504772mN 527953mE, 7504827mN 527971mE, 7504817mN 527871mE, 7504760mN

Cobbly bed of broad major creekline Habitat

Soil Red alluvial sandy loam with lots of ironstone pebbles and gravel on soil surface

Rock Type Ironstone

Vegetation Eucalyptus victrix open woodland over Goodenia lamprosperma very open herbland

Veg. Condition Excellent

No evidence of recent fire Fire

Note Quadrat shape adjusted to fit drainage line

BS4 Site BRO50

Raimond Orifici Described by Quadrat size 50 x 50 m

Date 15/10/2004

AMG Zone 525959mE, 7506007mN 526004mE, 7506004mN 525985mE, 7505943mN 525941mE, 7505965mN

Habitat Stony undulating plain (mild slope)

Soil Red clay-loam with gravel and ironstone pebble surface layer

Rock Type Ironstone and some calcrete

Vegetation Eucalyptus xerothermica low open woodland over Eremophila fraseri subsp. fraseri scattered shrubs

over Triodia wiseana mid-dense hummock grassland

Veg. Condition Excellent

Fire 3-5 years since last fire

BS4 Relevé BRO-HA

Described by Hana Eynon Quadrat size relevé

Date 11/10/2004

AMG Zone 521926mE, 7500897mN Habitat Crest of a tall stony hill

Red sandy clay loam with continuous surface layer of angular cobbles and pebbles Soil

Rock Type Ironstone

Vegetation Acacia atkinsiana tall shrubland over Triodia wiseana mid-dense hummock grassland. Veg. Condition Excellent; but area dissected by numerous exploration tracks

Fire Unburnt for at least 7 years

BS4 Relevé BRO-MA

Michi Maier Described by Quadrat size relevé

9/10/2004 Date

AMG Zone 522908mE, 7500936mN 50

Crest of tall stony hill Habitat

Soil Red-brown skeletal fine clay loam with continuous surface layer of ironstone pebbles, stones and

rocks

Rock Type Ironstone

Acacia maitlandii (A. atkinsiana, A. marramamba) open heath over Triodia wiseana mid-dense Vegetation

hummock grassland

Veg. Condition Excellent

Fire Unburnt for >5-7 years

Area dissected by numerous drill lines; no section large enough to fit a quadrat. Very species-poor. Note

Can include in an analysis - equivalent area searched around GPS to a standard quadrat.

BS4 Relevé BRO-MB

Described by Michi Maier Quadrat size relevé

Date 9/10/2004

AMG Zone 523676mE, 7501356mN

Habitat Crest of tall stony hill

Soil Red skeletal fine clay loam with continuous surface layer of pebbles and stones

Rock Type

Vegetation Acacia atkinsiana shrubland over Triodia wiseana mid-dense hummock grassland

Veg. Condition Excellent

Unburnt for >5-7 years Fire

Can include in an analysis - equivalent area searched around GPS to a standard quadrat. Very Note

species-poor

BS4 Relevé BRO-MC

Michi Maier Quadrat size Described by relevé

9/10/2004 Date

AMG Zone 524690mE, 7501236mN

Habitat Rocky gorge

Red-brown fine clay loam with scree of pebbles, stones and rocks Soil

Rock Type

Eucalyptus leucophloia subsp. leucophloia, E. pilbarensis low open woodland over Acacia Vegetation

hamersleyensis tall open shrubland over Triodia brizoides (T. epactia) mid-dense hummock

grassland and Themeda triandra, Eriachne mucronata open tussock grassland

Veg. Condition What remains is excellent; large exploration track has cleared entire base of gorge

Fire Burnt ~3 years ago

Note Can use as site. Vegetation description based on intact vegetation south of track

BS4 Relevé BRO-MD

Described by Michi Maier Quadrat size relevé

Date 10/10/2004

AMG Zone 518683mE, 7498768mN

Habitat Broad drainage plain

Soil Red-brown clay loam with ironstone pebbles

Rock Type Ironstone

Vegetation Acacia aff. aneura (narrow fine veined; site 1259), Acacia ayersiana low open woodland over

Acacia tetragonophylla tall open shrubland over Eremophila forrestii subsp. forrestii shrubland over

Triodia epactia mid-dense hummock grassland.

Veg. Condition Very good; occasional weeds

Fire Unburnt for >5 years

BS4 Relevé BRO-ME

Described by Michi Maier Quadrat size Relevé

Date 11/10/2004

AMG Zone 50 519832mE, 7500359mN

Habitat Rocky gully

Red-brown gravelly loam in pockets between rock outcropping Soil

Rock Type

Corymbia ferriticola, Eucalyptus leucophloia scattered low trees over Acacia hamersleyensis Vegetation

scattered tall shrubs over Dodonaea pachyneura open shrubland over Eriachne mucronata, E.

tenuiculmis, Cymbopogon ambiguus open tussock grassland and Triodia epactia open hummock

grassland

Veg. Condition Excellent

BS4 Relevé BRO-MF

Described by Michi Maier Quadrat size. relevé

11/10/2004 Date

AMG Zone 519405mE, 7501033mN

Habitat Crest of tall rocky hill

Red-brown skeletal clay loam with continuous surface layer of ironstone pebbles, stones Soil

Rock Type

Acacia maitlandii shrubland over Triodia wiseana mid-dense hummock grassland Vegetation

Veg. Condition Excellent

Burnt ~3 years ago

BS4 Relevé BRO-MG

Michi Maier Described by Quadrat size Relevé

Date 11/10/2004

AMG Zone 50 521086mE, 7500696mN Habitat Flowline between stony hills

Soil Red-brown clay loam with ironstone pebbles

Acacia citrinoviridis (A. pyrifolia) tall closed scrub over Triodia epactia hummock Vegetation

Veg. Condition Very good; some weeds

BS4 Relevé BRO-MH

Described by Michi Maier Quadrat size Relevé

AMG Zone 50 524864mE, 7509523mN

Habitat Narrow gully

Corymbia ferriticola low open woodland over Gossypium robinsonii, Acacia pyrifolia tall open Vegetation

shrubland over Themeda sp. Mt Barricade tussock grassland

Veg. Condition Excellent

BS4 Relevé BRO-MI

Described by Michi Maier Quadrat size relevé

Date 14/10/2004

525432mE, 7500069mN AMG Zone

Habitat Low stony rise in broad valley / stony undulating plain

Soil Red-brown fine clay-loam with continuous surface layer of ironstone gravel, pebbles and stones Vegetation Acacia aff. aneura (narrow fine veined; site 1259) and A. xiphophylla low woodland over Cassia

'stricta' low open shrubland over Triodia epactia, T. longiceps open hummock grassland

Veg. Condition Excellent

Fire Unburnt for >5 years

BS4 Relevé BRO-MJ

Quadrat size Described by Michi Maier Relevé

11/10/2004 Date

AMG Zone 520072mE, 7504577mN Habitat Stony plain (calcrete) Soil Brown calcareous loam

Rock Type Calcrete

Eucalyptus xerothermica scattered low trees over Triodia angusta (T. wiseana) mid-dense hummock Vegetation

grassland

Veg. Condition Excellent

BS4 Relevé BRO-MK

Described by Michi Maier Quadrat size relevé

15/10/2004 Date

AMG Zone 517322mE, 7502737mN 517372mE, 7502737mN 517372mE, 7502687mN 517322mE, 7502687mN

Habitat Stony undulating plain

Brown loam with continuous surface layer of calcrete pebbles and stones Soil

Rock Type Calcrete; some ironstone pebbles also

Vegetation Corymbia hamersleyana scattered low trees over Acacia bivenosa (wispy/weeping form) open

shrubland over Triodia wiseana mid-dense hummock grassland

Veg. Condition Excellent

Fire Burnt ~2-3 years ago BS4 Relevé BRO-ML

Described by Michi Maier Quadrat size relevé

Date 15/10/2004

517247mE, 7499934mN AMG Zone 50

Habitat Low stony hill

Red-brown skeletal clay-loam with continuous surface layer of ironstone pebbles and stones Soil Acacia pruinocarpa tall open shrubland over Acacia stowardii open shrubland over Acacia exilis Vegetation

low shrubland over Triodia wiseana mid-dense hummock grassland

Veg. Condition Excellent

Fire Unburnt for >5 years

Note Species poor - can include in analysis

BS4 Relevé BRO-MM

Michi Maier Quadrat size Described by Relevé

Date 11/10/2004

AMG Zone 50 516391mE, 7498869mN

Habitat Broad rocky gully

Eucalyptus leucophloia subsp. leucophloia low open woodland over Cassia glutinosa, C. pruinosa Vegetation

scattered shrubs over Triodia brizoides, T. wiseana (T. epactia) hummock grassland

Veg. Condition Very good; occasional weeds

BS4 Relevé BRO-RA

Raimond Orifici Described by Quadrat size relevé

Date 10/10/2004

517004mE, 7498819mN AMG Zone 50 Habitat Crest and slope of rocky hill Red skeletal clayey loam Soil

Rock Type

Vegetation Eucalyptus leucophloia subsp. leucophloia scattered trees over Acacia atkinsiana open shrubland

over Triodia wiseana mid-dense hummock grassland

Veg. Condition Excellent

Fire Burnt in the last 2-3 years

BS4 Relevé BRO-RB

Described by Raimond Orifici Quadrat size relevé

10/10/2004 Date

519351mE, 7499200mN AMG Zone Habitat Slope of colluvial hill (medium slope)

Red colluvial clay-loam with surface layer of angular ironstone pebbles Soil

Rock Type

Eucalyptus leucophloia subsp. leucophloia scattered trees over Acacia ancistrocarpa tall open Vegetation

shrubland over Triodia wiseana mid-dense hummock grassland

Veg. Condition Excellent

Unburnt for last 3 years or more

BS4 Relevé BRO-RC

Described by Raimond Orifici Quadrat size relevé

Date 12/10/2004

527534mE, 7515582mN AMG Zone Seasonally wet minor drainage line Habitat

Soil Red alluvial clay with small amount of loam.

Rock Type Ironstone

Vegetation Eucalyptus xerothermica scattered low trees over Gastrolobium grandiflorum open heath over

Eulalia aurea, Chrysopogon fallax tussock grassland

Excellent Veg. Condition Fire Burnt in the last 2-3 years

Species BR(01	02 03	D BRO	BRO 05	BRO 06	BRO BRO 07 08	BRO BRO 09 10	BRO	BRO 12	BRO 13	BRO BRO	BRO BRO	BRO 18	BRO E	3RO 1	BRO BRO	BRO BRO 23 24	BRO I	BRO BR	O BRO BRO 7 28 29	30 31	BRO 32	BRO BI	RO BR	0 BRO	BRO BRO 37 38	BRO 39	BRO E	BRO BI	RO BRO 42 43	BRO BRO	BRO 46	BRO E	BRO BRO 49 50
Abutilon cunninghamii																	+							+	1	_				1			+
Abutilon lepidum													1		1								1										
Abutilon aff. lepidum (1) (MET 15 352)		1														1																	
Abutilon otocarpum 1																	\perp	1			1									1		1	\perp
Abutilon oxycarpum subsp. prostratum														\rightarrow	1		\perp						\perp	\perp							\sqcup		
Abutilon trudgenii																	+				1				1		\vdash				1		
Abutilon sp.							1	1		1	1							1			+		+			+ .			1		.		
Acacia ancistrocarpa	1 1			1	1					1				1		1	1	1		1	1	1	_			1	1	1			1	1	
Acacia aneura var. longicarpa	1		1				1	-						-			+						+	1									1
Acacia aneura (flat curved; MET 15 548)	1				1			1					1				+	1			1		_					_					
Acacia aff. aneura (grey flat recurved tips; MET 15,828 Acacia aff. aneura (narrow fine veined: site 1259) 1			1					1									+ +	'	1		+ '		+					_	1			1	+
Acacia aff. aneura (narrow fine veined; site 1259) 1 Acacia aff. aneura (scythe-shaped; MET 15,743)			1					'									+ +	1					_						'			-	_
	1	1	1		1		1	1		1	1 1			1			1	1 '	1	1 1		1		1	1 1		1	1				1	_
Acacia ayersiana	'	_	1		'		+ '	'		'	' '			- +			+		+ + '	+ ' + '	+		+	+ '-	 		- 					1	_
	1		1	1			1	1	1	1	1		1		1 1	1	1	1 1	1	1	1	1	1	1	1 1	1	1	1	1 1	1 1		1	1
Acacia bivenosa (wispy/weeping form)	·	+ -	<u> </u>	<u> </u>			+ -	<u> </u>	<u> </u>	-			<u> </u>				+ • +	- -	+ - +	<u> </u>	+ -		·	+ -	 	+ -	·	-	· ·			-	
Acacia citrinoviridis				1		1		1							1		1	1												1	1		
Acacia colei var. colei																	+																\neg
Acacia cowleana																					1												
Acacia elachantha																					1	1											
	1 1	I			1		1			1 1	1				1			1		1 1	1	1	_ 1	1	1	1	1	1	1	1			1
Acacia farnesiana																																	
Acacia hamersleyensis							1	1		1	1 1	1						1	1														
Acacia inaequilatera	1 1		1		1					1					1	1	$\perp \Box$						1		1	1	1	1					
Acacia kempeana					1																	1			1		1				\Box		
Acacia maitlandii		1		1	1		_	1		1	1	1				1	1	1 1		-				1		1	1			1	\sqcup	1	
Acacia marramamba			1	\sqcup			1	_		1		_		1		1	\perp	1	1	+			\perp								\sqcup	1	\perp
Acacia monticola			_	1			1	+		1		_		\perp			\perp		1	-			\perp		1		1	1			\sqcup		\perp
Acacia pruinocarpa					1		1	1			1	1		1			+-+	1		1					\perp		\vdash	-		1	\perp	1	
Acacia pyrifolia		_		1		1						-		1			1	1 1			1		+		1		1				1		1
Acacia rhodophloia		_										_					+		1				+	_									\rightarrow
Acacia stowardii									1	1						1 1	+ . +	1		1			_	1				-	1			1	-
Acacia synchronicia				1	1			1	1	1	1		1	1	1 1	1 1	1	1 1	1		+	1	1	-			\vdash		1 1				1
Acacia tenuissima								-				-	1	_			+				-	1	+			-						_	-
Acacia tetragonophylla								1		1				-	1 1	1 1	+ ' +	1 1	1	1	_		_					_	1	1		1	
Acacia tumida var. pilbarensis Acacia xiphophylla													1			1	+ +			'	+		+					_	1				+
Acetosa vesicaria													<u> </u>			'	+ +						_						'				_
Alternanthera nana						1 1									1		1	1			1		+		1		1	_			1		1
Alternanthera nodiflora						1								_	'		+ ' +				+ '-		+		+ + '	+	- +				+ ' +		-
Amaranthus mitchellii																	+ +	1			+		+	+									+-
Amaranthus pallidiflorus						1				1					1		1	1					_		1								1
Amaranthus sp.										-							+ +																_
Ammannia multiflora						1											+		+		_		\neg	1		+							1
Amphipogon sericeus	1 1	1			1 1		1			1		1		1		1			1 1	1			1 1	1	1								1
Amyema fitzgeraldii		1	1																				\top						1			1	
Amyema miquelii																													1				
Amyema sp. Fortescue (M.E.Trudgen 5358)																																	
Aristida contorta 1					1	1									1	1 1		1	1	1	1		1	1	1	1		1		1 1	1	1	1
Aristida holathera var. holathera 1					1	1												1	1	1	1	1	1 1	1	1 1	1	1	1	1 1	1	1		
Aristida inaequiglumis																											1						
Aristida latifolia				\Box										\Box			$\perp \perp $													1	$\perp \Box$		\bot
Aristida sp. 1				\Box										\perp T			$\perp \perp$												\bot		$oxed{\Box}$		\bot
Astrotricha hamptonii			1	\sqcup						1	1	_		\perp			\perp	1					\perp								\sqcup		\perp
Bergia pedicellaris		1		\sqcup		1		1				_					+		\perp				\perp						\perp		\perp		1
Bergia trimera		1	1	\vdash		1	1	1				_		\rightarrow			+				_		+	+					\perp		\vdash		1
*Bidens bipinnata		-		-				-				-			1		+	1	+			\vdash	+			-	1		-		+		+
Boerhavia coccinea	+ , -	-		\vdash		1		1				-		\rightarrow	1		+						\perp			-			-		1		
Bonamia media var. villosa	1							-		1 1	1	_		_		1	+		+	+ +			+	_	 .	-	-		-	1 1	+		+
Bonamia rosea	1	+	-	1		1	+	1					\vdash	+			+				1	1	+	+	1	+	1	_	-	1	1		+-
Brachyachne convergens		+	-	\vdash		1 .	+	1					\vdash	-+			+	1		+ ,	+		+.	+	 	+_	\vdash	1			+	_	+
Bulbostylis barbata Bulbostylis turbinata		-	-	\vdash	1		-	1		1	1			-			+	1		1	-		1	+	1	1		1	1		+ -	1	1
Bulbostylis turbinata Calandrinia ptychosporma				+		1		+						-	_		+	-		+ +	-		+	+		+			+		+		1
Calandrinia ptychosperma Calocephalus knappii		+	-	+		1	+	1					\vdash	+	_	+ +	+	-	+	+ +	+	 	+	+	+ + -	+	\vdash	+	+		+	+	+
Calotis plumulifera		+		+		1	+	1						-			+ +						+	+	 	+			+		+ +		1
Capparis lasiantha		+		+		'	1	1		1			\vdash	_			+ +		+ +		1		1	1	+ +	+	1	1	+	 	+ +		+
Capparis iasiantna Capparis umbonata		+		+			+ '	+ 1		1				-	1	1	1		+ +		+ '		1	+ '	 	+		1	+		+ +		+
Cassia artemisioides		+		+				+						+	'	+ +	+ ' +		+ +		+		+	+	+ + -	+			-		+		+
Cassia arternisiolides Cassia ferraria		+		+				+			1		\vdash	+		1	+ +	1	+ +		+		1	+	+ + -	+			-		+		+
Cassia iglaucifolia'		+		+				+					\vdash	+		+ + '	+ +		+ +		+		+-	+	+ + -	+			-		+ +		+-
Cassia glaucifolia x ? (site 626)		+	+	+		1	+	+					\vdash	\dashv			+ +		+ + -		+		1	+		+	\vdash	+			+ +	_	+
Cassia giauciiolia x ? (site 626) Cassia glutinosa	1	1	+	1	1	 	1	1	1	1	1 1	1	1	1		1	1	1	1	1 1	1	-		1		1	1	1	1 1	1 1	1	1	1
Cassia giutinosa x luerssenii	1	_	+	+ +	'		+ '	+ '	<u> </u>		' ' '	+	 	-	1	+ + '	+ . +	- +	+ + '	+ ' + '	+ '-	- 	+-	+ '		+ '-	 	-+	· '	 	+ + +	- +	+
Cassia helmsii	+ + '	+	+	+		1	+	1					\vdash	\dashv	-	1	+ +	1	1		+		+	+		1	\vdash	1			+	_	1
Cassia luerssenii		+	1	1		 	+	1					1	1	1	1	1		1	1	1	1	+	+	1 1	1		_	1 1	1	1	1	1
Cassia luersseriii x 'stricta'		+	+ '	+ +			+	+ '				_	 	-+		1	+ • +		+ ' + -	+ + '	+ '-	 	+	+	+ + '	+ '-	\vdash	-+	' ' 	 	+ - +		+
LOUDDIN INCLUDE A SUITUR								1	1			1				1 1																	

Species	BRO BRO 01 02	BRO BRO	0 BRO BRO 05 06	O BRO 07	BRO BRO 08 09	BRO BRO	BRO BRO	BRO BF	RO BRC 5 16	BRO BRO 17 18	BRO BRO 19 20	BRO BF	RO BF	RO BRO 3 24	BRO 25	BRO BRO 26 27	BRO BRO 28 29	BRO B	RO BRO	BRO BRO 33 34	BRO BRO	BRO BF 37 3	RO BRC 8 39	BRO 1	BRO E	BRO BRO 42 43	BRO BR	RO BRO	O BRO	BRO BRO 49 50
Cassia notabilis						1	1							1			1		1								1	1 1		
Cassia oligophylla				1		1 1	1			1		1 1	1 1		1	1	1		1 1	1			1	1		1	1	1 1		
Cassia aff. oligophylla (thinly sericeous)					1		1						1		1		1													
Cassia oligophylla x helmsii	1					1																1 '	1			1				
Cassia ?oligophylla x glaucifolia (HD13-14)	1	1																	1	1	1			\perp			1	\perp	\perp	
Cassia ? oligophylla x											1													\perp		1		\perp	\perp	
Cassia pruinosa	1				1			1 '		1 1		1		1			1				1		1	1		1	1		\perp	
Cassia pruinosa x ?glutinosa									1																				\perp	
Cassia pruinosa x luerssenii																			1					1						
Cassia 'stricta'											1 1										1			1		1				
Cassia sturtii																													\perp	
Cassia venusta								1																1					\perp	
Cenchrus ciliaris					1	1					1	1 1				1			1	1			1	1				1	\perp	
Cenchrus setigerus																								1					\perp	
Centipeda minima					1																							_	\perp	1
Cheilanthes brownii										1														\perp				\perp	\perp	
Cheilanthes sieberi subsp. sieberi	1					1																		1					1	
Chenopodium melanocarpum																								\perp				+	\perp	
Chrysocephalum apiculatum						1																		\perp				1	\perp	
Chrysocephalum pterochaetum			\perp		$\perp \perp \perp$	1		\perp	\perp	\perp		\perp		\perp				\vdash	1			\perp		+		\Box		\perp	\perp	
Chrysopogon fallax								\vdash				1	_						1			-	1	1			1	1 1		
Cleome viscosa					1	1		1		1	1	1		\perp		1 1		\vdash	1			'	1	+				1	\perp	1
Clerodendrum floribundum var. angustifolium							1	1		1	1	\vdash	+	+				\vdash				+	\perp	+				+	+	
Clerodendrum tomentosum var. lanceolatum			+	_				\vdash						1		1		\vdash					\perp	+		-		+	+	
Codonocarpus cotinifolius	1 1	1 1	+	1	1	1		 	1 1		1	1		\perp			1	1		1	1 1	\perp	1	+	1	-		+	1	1
Commelina ensifolia			+	_	\vdash			\vdash						\perp								\perp	\perp	+		-		+	+	
Convolvulus angustissimus subsp. angustissimus			+		\vdash			\vdash				1 1	_	+				\vdash					\perp	+	\rightarrow	-		+	+	
Corchorus crozophorifolius			+	_		1		\vdash														+ + +		+ +				_	+	1
Corchorus Iasiocarpus	1		+	_	1 1	1 1		'	<u> </u>	1	1	1	1	1 1	1		1 1		1	1 1	1 1	1 '	1	1	\rightarrow	1		1 1	1	1
Corchorus sidoides subsp. sidoides								\vdash				\vdash		\perp										+				+	+	
Corchorus tridens												1	<u> </u>											+				+	+	
Corymbia deserticola	1											\vdash						1	1	1				+-+	1			-	\perp	
Corymbia ferriticola subsp. ferriticola																								+				\rightarrow	\perp	
Corymbia hamersleyana			1		1	1 1								1					1 1		1		1	1	1			1 1	\perp	
Corymbia zygophylla																							_	\perp			1	—	\perp	
Crotalaria medicaginea																							1	+				+	\perp	1
Cullen lachnostachys						1																		+					+	
Cullen martinii													_											1					+	
Cullen pogonocarpum																_							1	1			1	1		
Cymbopogon ambiguus			1			1	1	1		1 1	1	1 1		1	1	1				1				1			1		1	
Cymbopogon bombycinus									1										1					1					\perp	
Cymbopogon obtectus																								+					+	
Cyperus cunninghamii subsp. cunninghamii									_				_										_	+				+	+	
Cyperus iria					1				_				_										_	+				+	+	1
Cyperus squarrosus					1					-				+ ,		1								+				+	+	1
Dampiera candicans	1								1 1	1				1		1	1				1			+				+	+	
Dichanthium sericeum subsp. humilius Dicladanthera forrestii												 												+				+	+	
Digitaria brownii					1							-	_		1				1 1	 		 	1	1			_	1	+	1
Diplatia grandibractea					<u>'</u>								-		'				<u>' '</u>	+ +			<u>'</u>	+ ' +			_	+-	+	
Dipteracanthus australasicus subsp. australasicus													1							+ + -				+ +			_	+	+	_
Dodonaea coriacea													<u>'</u>				1		1	+ + -				+ +			_	+	+	_
Dodonaea lanceolata var. lanceolata									_				+					-	1				_	1				+	+	-
Dodonaea pachyneura Dodonaea pachyneura			+ + -	+			1	1	+	1			+	+		1		+ +	•			+ +	+	+ ' +	\dashv		_	+	+	_
Dysphania kalpari	1	1	+ + -					 				 	_				1	 			1 1	+ +	+	+ +	_			+	1	
Dysphania rhadinostachya subsp. rhadinostachya	1 1	1	+ + -	1	1 1	1 1	1	1	1	1 1	1	1		1		1 1	<u> </u>	 	1 1	 	 	 	1 1	1	1	1	1	1	1	1
Dysphania sphaerosperma				+					<u> </u>				+			-			<u> </u>	1			 	+ +	-			+	+	-
Ehretia saligna var. saligna																							\top	1				\top	+ +	-
Enchylaena tomentosa													1			1								1 1				\top	\top	
Enneapogon caerulescens var. caerulescens											1	1 1				1	1			1				1 1		1 1	1	1	\top	1
Enneapogon clelandii															1									1 1				\top	\top	
Enneapogon lindleyanus					1										1									 				\neg	\top	
Enneapogon polyphyllus	1		1							1			1		1	1 1				1	1			 				\neg	1	
Enteropogon acicularis											1													1 1				\top	\top	
Eragrostis cumingii					1	1						1										-	1	1				\top	\top	
Eragrostis eriopoda						1						1							1					1 1				1	\top	
Eragrostis leptocarpa					1																							\top	\top	
Eragrostis pergracilis	1																											\top	\top	
Eragrostis tenellula	1				1	1																			1			\top	1	1
Eremophila cuneifolia											1		1										\neg			1 1		\top	\top	
Eremophila exilifolia		1																					\neg					\top	1	
Eremophila forrestii subsp. forrestii	1	1	1			1	1									1	1		1 1	1		1		1 1					1	
Eremophila fraseri subsp. fraseri					1																				\neg			\top	\top	1
Eremophila latrobei subsp. glabra																								+					\top	
Eremophila longifolia													1		1				1			.	1	+			1 1	1	\top	
Eremophila magnifica subsp. magnifica																								1 1					\top	
Eriachne aristidea										1				1					1	1	1		1	1 1	1	1			\top	
Eriachne ciliata																							\top	1 1					\top	
																				-	-							$\overline{}$		

Species BRC 01	0 BRO BRO 02 03	D BRC	BRO E	BRO B	3RO BRO 07 08	BRO BRO 09 10	BRO 11	BRO 12	BRO 13	BRO BRO	BRO BR 16 17	O BRC	BRO I	BRO I	BRO BR	D BRO BF	O BRO	BRO 26	BRO 27	BRO BRO 28 29	BRO BRO	D BRO	BRO 33	BRO B	RO BRO	D BRO B	RO B	RO BR	O BRC	BRO BRO 42 43	BRO BF	RO BR	O BRC	D BRO	BRO 50
Eriachne mucronata	102 00	+	+	1	0. 00	07 10	1			1	1 1		+	-		120 12	1	1		1			+ + +	-	1		1	1		12 10	+ + -	1 1		+	00
Eriachne mucronata (arid form) (MET 12 736)								1			1			\neg									\Box	\neg								\top			
Eriachne pulchella subsp. dominii 1	1 1	1	1		1 1	1	1			1	1	1		1	1					1 1					1	1		1		1 1	1	\perp	1	\perp	1
Eriachne tenuiculmis				1				1		1			\perp	_			1	1									1	1							ـــــ
Eucalyptus gamophylla Eucalyptus leucophloja subsp. leucophloja 1		1	1	1				1	1	1 1	1 1	1	-	\rightarrow	1		_	1		1	1 1		1	+	1		_	1	1	1	1	+		+	-
Eucalyptus leucophloia subsp. leucophloia 1 Eucalyptus pilbarensis		+ '	1	-				'	1	-	' '	+ '		-	-			+						_				<u> </u>	+ '			+		+	-
Eucalyptus socialis									1															1								+		+	
Eucalyptus victrix						1			-																							_	1	1	
Eucalyptus xerothermica															1 1				1			1		1							1 1	1 1			1
Eulalia aurea																					1	1					1	1			1	1 1			
Euphorbia biconvexa						1									1				1			1	1								1	1			
Euphorbia boophthona							1							_									 	_	1		1					+			_
Euphorbia aff. boophthona (large seed form)							1			1							1	1					1	_			1		1			+		+-	-
Euphorbia coghlanii Euphorbia tannensis subsp. eremophila (Hamersley form)							'								1		+ '		1					-			-		+ '			1		+-	+
Euphorbia sp.	1				1	1	1	1			1			_	1 1			1	<u> </u>	1		1		1	1		1	1		1	1	_	1	1	
Evolvulus alsinoides var. decumbens																																			
Evolvulus alsinoides var. villosicalyx															1				1	1		1					1	1	1		1	1 1	1		
Ficus brachypoda										1	1							1																\perp	
Ficus virens														_																					_
Fimbristylis dichotoma	1 1	+	+ +	-	-			\vdash		1		+	+	\rightarrow			_		\vdash		 	+	+	-+	_	1	+	1	_	1	1	+		+	-
Fimbristylis simulans Flaveria australasica	1 1	+	+ +	+	+			\vdash		- '	 	+	+ +	+	1 1	1	1	+	\vdash		 	-	+	_	1	$+\cdot+$	1	1 1	_	+ 1 +	1 /	+		+	
Flueggea virosa subsp. melanthesoides		+	+ +	-+	-			\vdash				+	+ +	$\overline{}$	- 	+ ' +	+ '	+	\vdash			+	+ +	-	+	+	•	+-'	+	+ + -		+		+	
Gastrolobium grandiflorum		+	+	\dashv				\Box					+	$\overline{}$					\vdash			1	+	+	+	+ +	\dashv	1	+			+		+	
Glycine canescens				1		1									1							1					1	1							
Gompholobium polyzygum																					1											\perp			
Gomphrena canescens subsp. canescens			\perp			1 1							\coprod	\bot									\Box			\perp								1	<u> </u>
Gomphrena cunninghamii						1				1	1			_	1			1		1			\perp									—		1	<u> </u>
Gomphrena kanisii			+										-	_			_						+	-		+			1			+			-
Gomphrena leptoclada subsp. leptoclada Goodenia cusackiana														\rightarrow	_								+	-+		+ +						+		+	
Goodenia cusackiana Goodenia forrestii	+ + +		1			1 1					1			_	1	1	1		1				1	+			1			1	 	1 1	1	+	
Goodenia heterochila			+ ' +								 '				- ·	+ ' +	<u> </u>		<u> </u>			1	+ +	-			•			1		+	<u> </u>	+	\vdash
Goodenia lamprosperma						1																												1	
Goodenia microptera	1 1				1		1			1	1	1	1		1					1	1	1	1	1	1 1	1	1	1 1	1	1 1	1	1			1
Goodenia muelleriana																						1		1				1				\perp			
Goodenia stobbsiana	1 1				1					1 1	1 1	1			1	'				1 1	1 1			_	1	1		1 1			1	_	1	_	
Goodenia triodiophila			+ +			1							-				-		1					_	_	+	_	_					1		₩
Gossypium australe (Burrup Peninsula form) 1 Gossypium robinsonii			+ +	1		1	1	1		1			+ +	\dashv	1 1		1	1	1	1		1	1	+	1		1	1	_			1		+	
Gossypium sturtianum						'	+ '	'						-	1		+ '	+ +				+ '	+	+	_	+ +	-	+ '				+		+-	
Grevillea berryana	1						1	1							<u> </u>			1		1			+	-							1	+		+-	
Grevillea pyramidalis																																1			
Grevillea wickhamii (sterile / form not recorded)																					1											\perp		\perp	
Grevillea wickhamii subsp. aprica														_							1		\sqcup	\perp			1					\perp			
Grevillea wickhamii subsp. hispidula				1										_									\vdash		1			1				+		+	
Hakea chordophylla Hakea lorea subsp. lorea	1			_	1 1	1			1	1	1 1	1		\rightarrow				1	1	1	1		1	+	1 1	1	1		_		1 .	1 1		+	\vdash
Haloragis gossei	 				1	'	1		- 1		1 1	1		\rightarrow							1	1	1	1	1		1		_		 	_		+-	_
Harnieria kempeana subsp. muelleri							<u> </u>				- 	+ .		$\overline{}$							 	+ -	+ + +		Η.	+ ' +	•					+		+-	
Heliotropium chrysocarpum														\neg									\Box	1								\top			
Heliotropium cunninghamii																								1			1					1		1	
Heliotropium inexplicitum			\perp				1						\coprod	\perp									1		1	\perp	\Box								1
Hibiscus brachychlaenus		-	+		-			\vdash					-	\perp		+							\vdash		1	-	\perp			+ + -		\perp			-
Hibiscus partorii 1		1	+ +	-+			1	\vdash		1		+		\rightarrow		+	_	\vdash	\vdash	1		_	+	1	1	1	+	+	_	1		+	1	+	-
Hibiscus coatesii Hibiscus aff. coatesii	+ + -	+	+ +	-	_			1		1	 	+	1	+		+ +		+	\vdash		 	-	+	1	_	+ +	+	_		+ +	+ +	+		+-	\vdash
Hibiscus aff. coatesii (MET 16,542)		+	+ +	+	_						1	+	+	$\overline{}$		+ +			\vdash				+	1	+	+ +	+	_		+ + -		+		+	
Hibiscus aff. coatesii (site 664)		1		-			1					1		$\overline{}$											1	1	\top				1	+		+	
Hibiscus goldsworthii																																			
Hibiscus platychlamys																						1					1		1			1			
Hibiscus sturtii var. aff. platychlamys					1		1	1									1		1		1				1			1							
Hibiscus aff. sturtii		-	+ +	_								-	-	_	1	1						1	+		_	+ +	\perp	1		1		-		+	-
Hibiscus sp.		-	+ +	_	-	1 1	1	1		1	1		+ +	-		+ +		1			+ + -		+ -	_	-	+	1	-		+ +	+	+-		+-	-
Hybanthus aurantiacus Indigofera colutea		+	+ +	-	-	1 1				1	1			-	_	+ +					1			_	-	+ +	1	1				1		+-	
Indigofera monophylla	1	+	+	1	1		1	\vdash	\vdash	1 1			+	1		+ + -	1	1	\vdash	1 1	1	1	1	+	1 1	1	1	1 1	1	+ + -	1 .	+		+-	
Indigofera monophylla (BRO 46-12)	+ +		+ +	-	1		+ '			- '			+	•	_	+ +	+ '		\vdash	- '	 	+ '	+ +		+ '	+ + +	•	+ '	+ '	+ +	+ ' +	1		1	
Iseilema vaginiflorum			+ +		- -											1										+	\top			1				<u> </u>	
Isotropis atropurpurea																						1	1				1								
Jasminum didymum subsp. lineare 1				1		1 1	1	_		1	1		1	1	1 1		1	1	1	1 1	1	_	1	1	1	$\perp \top$	1	1	1	1		1 1			\perp
Keraudrenia nephrosperma		1	+	\perp	\perp			1		1						\perp				1 1	1		1		1 1	\perp	\perp		1	$\perp \perp$	1	\perp			
Lepidium pedicellosum		-	+	_				1				-		_		+ +							+			+	\perp					+		+	-
Lepidium pholidogynum		+	+ +	-	-			\vdash	1			1	+	\rightarrow		1	_		\vdash		 	+	+	-+		+ +	+		_	+ +		+		+	-
Lepidium platypetalum	+	+	+ +	+	$\overline{}$			\vdash					+++	+	1			+	\vdash			-	+	-	-	+	+	-	-	+ +	+ +	+		+-	
Leptopus decaisnei var. decaisnei															1																				

Section of the sectio		BRO BRO 02 03	BRO	BRO B	RO BRC	BRO 08	BRO BRO 09 10	BRO 11	BRO E	BRO E	BRO BRO	BRO BRO	BRO 18	BRO B	RO E	BRO BRO	BRO BRO	BRO BF	RO BRO	BRO BRO	BRO BRO	BRO	BRO BRO	BRO 35	BRO 36	BRO BRO	BRO	BRO B	RO BRO 41 42			BRO E	3RO B	RO BRO 49 50
SAME PROPERTY OF SAME P		02 03	04	05 (07	00		- ' '	12	13	14 15	16 17	10	19 2	20	21 22	23 24	25 2	.6 27	20 29	30 31	32	33 34	35	36	37 36	39	40 2	+1 42	43	44 45	46	47 4	9 30
Separation											1	1			+			 	1														+	
Manus Personang Manus Pers								1							\top															1			\top	
Month Mont	Maireana georgei									1							1												1	1				
Section 1.	Maireana melanocoma									1																								
Machanise Machan														1	1		1						1	\perp		1								
MANY MATERIAL PROPERTY AND MATERIAL PROPERTY															_				1			+ +		+									-	
Mandel Ma			1												+		1					+ +		+					1	1		-		1
Section 1.			- '												-	1	1		1			1		+		1				'				
Mathematic Mat										1					_	<u> </u>	·		'			+ ' +		+		- + '							-	+-
Seet Marke M										- +					\pm																	_	+	_
Set Methodological Me																						1				1								
Mathematical Algorithms Mathematical Alg	Mollugo molluginis						1 1					1					1															1		1
Agen Agent A	Mukia maderaspatana 1	1 1					1	1	1		1					1			1 1		1		1							1			1	
Seminomenone of the content of the c	Mukia sp.D Flora of Australia(A.A.Mitchell PRP 1121)																					\perp												
Mathematics						\perp									_							\perp		\perp							1		\rightarrow	\perp
Section 1.												1			\rightarrow			-	1														-	
Mathematic							1				1				+							+		+								-	_	+-
September 1	· · · · · · · · · · · · · · · · · · ·	1		+ +				\vdash	-	-	1 1	1 1	1		+		1	 	1			+ 1		1	-		1				1	-	+	+
Mathematic Mat		1		+ +				+	+	+	1 1	1 1			+	+	 		<u> </u>			+ +		+ '	+		+	_			1	+	+	+
Property control Property co			+	+ +				\vdash	+	+				\vdash	+			 				+ +		+ +			+ +	-+				-+	+	+
Segretal properties and the se				+ +					$\overline{}$	$\overline{}$					+	_						+ +		+								-+	+	+
Majorian Management Ma						1			$\overline{}$	\top	1		1	1	1	1	1	1	1	1	1	1	1 1	1	1	1 1		1	1 1		1	1	1	\neg
Mathematical Mathe								1	1		1	1 1				1			_			\perp	_	-	-		1	-		1				
Monophysis processes 1	·																																	
Manufacture (Manufacture (Manuf	Peplidium muelleri						1																										\perp	
Mathematic and the continue of					1									1				1	1			$\perp \perp \downarrow$		$\perp \perp \downarrow$			\sqcup				1	1		
PARTININA MATERIAL MA						\perp									_							\perp		\perp									\rightarrow	—
Noneman (1) 1 1 1 1 1 1 1 1 1			_												+						1	+		+-+								\rightarrow	-	
Magneting and assembly and assembly ass															_		1											1						1
Moneymen regulars		1					1			1	1		1		-						1	+		+								-	1	1
Monopolity May 1966 Monopolity May 1967 Monopolity Monopolity May 1967 Monopolity Mo					1	1						1 1	_		1		1		1	1		+ +		1	1	_	1	-			1	-+		-
Moreovers of the selection of the select		<u>'</u>	+ '-				1 1			_	_		<u> </u>		+		<u>'</u>	1 .	_	+ + '	+ ' + -	+ +		+ ' +	- +	1	-	1	1			+	+	1
Symptotic Sympto						1						•						<u> </u>	<u> </u>			1 1				- '	+ +	-	•		-		+	`
Propose processes																1								+							1			\top
Negles animation					1			1	1			1		1		1 1	1 1	1 '	1 1	1	1	1	1			1		1				1	1	
Processes processes with processes	Prostanthera albiflora																																	
Printed authorised were author	Psydrax suaveolens		1	1					1												1		1						1					
Philos seriouslessing suggestions and selections of the serious seriou	·						1 1	1				1				1 1		1 '	1 1			1						1	1		1		1	1
Process consistanting						\perp									_							\perp		1					_		1	_	\rightarrow	—
Propose consistanting was consistently as well as a series of the propose of the						_					1				_	1	1		_	1			1	+ .			.	1	1			1		1
Phills containing Phills containing Phills Phills			1	1	_			-	1	_			-		+	1			-			+				_	+ - +				1	\rightarrow	-	
Propose constant we constant w		1 1			1 1	+ '		1			<u> </u>	1			+	1	<u> </u>		<u>' </u>			+ +		+ ' +	1	1			'		-	_	-	
PRINTES ASSISTANT OF ASSISTANT			+								1	1		1	+	1 1	1		1				1	+ +					1		1	1	+	+-
## Professional Pr		1 1	1	1	1 1	1	1	1	1	1		-	1	· -	_				_		1 1	1		$\overline{}$	1	1 1	1	1	_	1	_	-	-	1
## Professional componentials with professional componential componentia			† ·				· ·	-	_	_		1 1	_		-				' '	+ + + + +	 	+ - 1		+ + +			+ +						\top	<u> </u>
### Deficies demonstrates								-							\neg									\top										
Philips absorbance		1 1		1		1	1	1				1 1	1	1	1	1	1 1	1	1	1 1		\perp	1 1	1	1	1 1	1	1	1 1	1	1	_1	1	1
## Professional Pr																						1											\bot	1
### Pillolus set/ment/0il 1 1 1 1 1 1 1 1 1						\perp		-			1			1		1 1	1	1	-			\rightarrow		$\perp \perp \downarrow$			\sqcup	-	1 1		1		_	
Pillote schwartzii Var. sc	Tillotus polystacityus Vai . polystacityus		1	1		1	1	1	\rightarrow	\rightarrow			_		_			\vdash	1			1	1	+	1	1 1	1	1				1	1	
Philotres sp. Brockman (E. Thoma & A. Loder ET & A. J. 14)		1	+	1	1	+		\vdash	+	+		1		\vdash	+			 	_			+		+	-		1	_		1	1	+	+	-
Phagotale forbitudes			+	+ ' +	1	+		\vdash	+	1				\vdash	+			 	-			+		+	-		+	_		- -	1	+	-+-	+
Productive marger than				+ +	_		1	+		- +				\vdash	1	1 1	1	1	1	1	+ + -	+	_	+		_	+ +	_		1		+	+	+
Rhydcharther all pearls 1				+ +			- '		-+	+					+		- -	 	+ '	1 '		+ +		+ +			+ +				1	_	+	+-
Rhynchstaminal linearies 1 1 1 1 1 1 1 1 1				+ +					\dashv	\dashv	1	1			+	- 		.	1			+ +		+			1 1				- 	-+	+	_
Rhynchosia minima var. australis Rulingia luteliflora 1 1 1 1 1 1 1 1 1 1 1 1 1 1 1 1 1 1 1															\top					1								1	1				\neg	\top
Rulingia luteiflora Rulingia luteiflora								1	1							1		1	_			1	1			1			1		1	1		
Salsola tragus 1					1																					1		1	1		1			
Santalum lanceolatum 1							1												1															
Sacostemma viminale subsp. australe 1							1							1		1 1	1					\perp	1 1	$\perp \perp 1$			$\perp \perp 1$					1		
Scaevola amblyanthera Image: Control of the control of t				\perp	1			1			1				_			1		1	1 1	\perp		\perp			\perp	1			1			
Scaevola parvifolia subsp. pilbarae Image: contract of the pilbarae in			1	+		4-4		\vdash	\perp	\perp				1	_			\perp				+		+			1						\perp	
Scaevola spinescens (broad form) 1 <				+				\vdash	_	_					+			 	_		1 .	+ 1	1	+			1				1	1	-	+
Schizachyrium fragile 1			1	+	_	+		\vdash	+	+					+			 	-		1	1	1	+			+ -						+	-
Sclerolaena cornishiana 1			+	+		1	_	\vdash		+					+	-		+	1		1	+	_	+ 1		1	1	_	1		1	-	+	+
Setaria dielsii 1			+	+	-	+ '		\vdash	-+	+	-			\vdash	+		 	 	1	+ + -	+ ' -	+ +		+ '	-		+ '	_	1	-		+	+	+-
Setaria verticilitata 1			+	+			_	+		+					+	1		 	+ '			+		+			+ +				_	+	+	+-
Sida arenicola 1			+	+ +				\vdash	-+	+					+		1		+			+ +		+	+	1	+ +	+		\vdash		-+	+	+
Sida atrovirens		1 1	+	+ +		1				+					+	- .	<u> </u>					+ +		+ -		- .						-+	+	_
			_						\dashv	\dashv					+							1 1		1 1			1 1					-+	\top	
power-sum-sum-sum-sum-sum-sum-sum-sum-sum-sum	Sida cardiophylla	1						1		-	1		1		\top		1			1				1			1					$\overline{}$	\top	\neg

E	DDO	DDO DE	20 25	20 000	DDO	BBO BB		DDO	DDO	DDO DD	N D D C	l ppoli	200	DDG DDG	LDDG		l DDO	DDO DD		20015	2001	DDO DDO	DDO DE	0 000		IDDO	DDO DE	0 00	20 000	DDO!	DDO DD	0 00	0 000	Innol	DDO DD	O DDO	I D D O
Species	01	02 BF	3 0 80 Br	4 05	06 BKO	07 08	09 BRO	10 10	11 11	12 13	14	15	16	17 18	19	BRO BRO 20 21	22	23 24	25 BRO E	26 E	27 E	28 29	30 3	1 32	33 34	35 880	36 3	7 3	8 39 8 39	40 40	41 42	2 43	3 44	45	46 47	7 49	50 BRO
Sida aff. cardiophylla																											1										
Sida aff. cardiophylla (site 1215)			1	1			\perp					1																								\perp	\Box
Sida echinocarpa																					1			1		1	1	1	1 1	1	1				1	\perp	\perp
Sida excedentifolia														1 1												1										\perp	\Box
Sida aff. fibulifera	1																					1		1 1												\perp	\Box
Sida aff. fibulifera (oblong; MET 15 220)																	1	1					1					1	1					1		$+\!-\!\!\!\!-$	\sqcup
Sida rohlenae subsp. rohlenae							\perp					\perp												\perp		\perp										\bot	\Box
Sida sp. Shovelanna Hill (S.van Leeuwen 3842)											1			1																						$\perp \!\!\! \perp \!\!\! \perp$	$\perp \perp$
Sida sp. spiciform panicles (E.Leyland s.n.14/8/90)			1	1			\perp	1				\perp									1			1		\perp		1	1	1				1	1	\bot	\Box
Sida sp. Wittenoom (W.R.Barker 1962)																						1		1										1		$\perp \!\!\! \perp \!\!\! \perp$	1
Sida sp. (BRO MH-1)							\perp																						_				_			+	\sqcup
Sida sp. 'rugose'	1						\perp	1		1											1								_		1		_	1		+	\sqcup
Sida sp.											1			1						_	_			_				_					1			\perp	\vdash
Solanum diversiflorum									1	1				1		1			1		1			_	1	1		1	1				1			\perp	\vdash
Solanum horridum							\perp			1 1	1	1		1				1		_	1					1							1			+	\sqcup
Solanum lasiophyllum			1 1	1		1			1	1	1			1		1 1	1	1		1	1	1		l		1	1				1 1	1	1 1		1 1	\perp	1
Solanum phlomoides			_																	_				_		1							_			\perp	+
Solanum sturtianum			\perp			1	-				-	+			1				+ +	_	_			1	1	+					1	_		+		+	+
Sporobolus australasicus	-		_		\vdash		\perp					+			1	1	1	1	1	_	_	1			1	1		_				1		1		\perp	+
Stackhousia intermedia			\perp	_			+				-	+			+	1	\vdash		+	_	_		1		1	+	1	-	+			_		\vdash		\perp	+
Stemodia grossa					1		1					+			-					_	_			+		-										1	+
Streptoglossa bubakii			1	1			+		_			+ +			+					_	-			+		+			+			_				+	+
Streptoglossa decurrens	1		_				+		1	1		+-+	_	1	-		-			_				+	1	+-+							+	-	1	1	+
Streptoglossa tenuiflora			_				+					+-+			-		1			_	1			+		+-+		_					+	-		+	+
Streptoglossa sp.	_		_				+					+-+		1	1		-			_	_			+		+-+	-	_			1		+	1		+	\vdash
Striga curviflora	_		_				+					+-+			-					_	_			+-		+-+	-	_					+	-		+	\vdash
Stylobasium spathulatum	+		+				+					+ +	-		+		1			-	_			1		-		+				_	_			+	+
Swainsona maccullochiana	1		_				+ ,					+ +			-	1	1			-	1	1				+ +		_					_			+	+-+
Synaptantha tillaeacea var. tillaeacea	1		+				1					+ +			+					-	-					-	1					_	_			+	+
Templetonia egena							-			1		+								_					1	+ +			+				_			+	+
Tephrosia arenicola			_									-								-	-			_		+ +		_					_			+	+-+
Tephrosia aff. clementii (11)			_									-								-	-			_	1	+ +		_		1			-	-		+	+-+
Tephrosia densa			_				1	1				+ +									1							+	1	'			_		1	1	+
Tephrosia rosea var. glabrior			-				+ ' +	- 1										1			-			_		-			1				_			+	+-
Tephrosia sp. Bungaroo Creek (M.E.Trudgen 11601)			-				+		-			1		_				'		-	-			+		+ +	-+		1		_		_	1		+	\vdash
Tephrosia sp. Pilbara Ranges (S.van Leeuwen 4246) Themeda triandra					1				1	1	1	+ ' +				1	1		1				.	1 1	1				+'		1		+	1	1	1	\vdash
Themeda sp. Mt Barricade (M.E.Trudgen 2471)					'		+		- '		1	+ +		1		- '	- '			1	-			<u>' </u>		+ +	-	+	1	1			_	+ ' +		+ '-	\vdash
Tinospora smilacina							+ -					+ +		-				1		-				+		+ +			<u> </u>	'						+	\vdash
Trachymene oleracea subsp. oleracea	1		1 1	1		1		1	1	1	1	1	1	1 1				1		1	1	1	1 1		1	1	1 1	, -	1		1	1	1 1		1	1	\vdash
Tragus australianus	+ '		' '	'		'		- +	- +		+ '	+ ' +	- +	·			1	'		- +	- +	-	'	<u>' </u>	'	+ ' +		'				+-'	+-			+	+
Tribulus astrocarpus	1																+ ' +			_	_			_				+	_							+	+
Tribulus hirsutus	+ '						+	1				1								1				+	1			-	1				_			+	1
Tribulus aff. hisutus (site 500)								- +				+ • +								•				_	 	1 1		-	·				_		1	+	+
Tribulus macrocarpus																								1				1	1							+	\vdash
Tribulus suberosus			1 1	1 1						1		1			1			1 1		1		1		<u> </u>	1							1	1 1			+	1
Tribulus suberosus		1																																		+	
Tribulus terrestris																	1							\top												+	\Box
Trichodesma zeylanicum var. zeylanicum		-	1 1	1		1 1	1	1	1	1	1	1		1 1	1	1 1	1	1	1	1	1	1	1 1	1 1	1 1	1	1 1	1 1	1 1	1	1 1	1	1 1	1	1 1	1	
Triodia angusta										1																								1		+	
Triodia brizoides										1				1						1											1	1				+	
Triodia epactia	1		1	1 1	1	1		1	1	1	1			1		1 1	1	1	1	1	1	1 1	-	1 1	1		1 1	1 1	1	1	1 1	1		1	1 1	+	1
Triodia longiceps																															1					+	
Triodia wiseana		1 '	1 1	1 1		1 1			1		1	1	1	1 1	1	1 1		1 1	+		\neg	1 1	1 1	1 1	1 1	1	1 1	1	1	1	1 1	_	1	1		\top	1
Triumfetta maconochieana											_	1		1		1			+		\neg															\top	
Velleia connata														1					+		\neg						1				1					\top	
Vittadinia arida									1	1				1					+		1															+	\Box
Vittadinia virgata																			1		\neg		1													\top	
Wahlenbergia tumidifructa							1																													1	
Waltheria indica							1	1													1							1	1	1						1	_
Yakirra australiensis var. australiensis																							1			1											
Zygophyllum iodocarpum																1									1											\top	
				-											_							-		-					_				-		$\overline{}$	$\overline{}$	$\overline{}$

Species	BRO-	BRO-	BRO-	BRO-	BRO-	BRO-	BRO-	BRO-	BRO-	BRO-	BRO-	BRO-	BRO-	BRO-	BRO-	BRO-	BRO-	BRO-
	HA	MA	MB	MC	MD	ME	MF	MG	MH	MI	MJ	MK	ML	MM	RA	RB	RC	OPP
Abutilon cunninghamii																		\sqcup
Abutilon lepidum	1								_		1		_	_				\vdash
Abutilon aff. lepidum (1) (MET 15 352) Abutilon otocarpum																		
Abutilon oxycarpum subsp. prostratum	1																	$\vdash \vdash \vdash$
Abutilon trudgenii											1							1
Abutilon sp.				1				1	1					1				
Acacia ancistrocarpa																1		
Acacia aneura var. longicarpa						1												
Acacia aneura (flat curved; MET 15 548)							1											\vdash
Acacia aff. aneura (grey flat recurved tips; MET 15,828	1	1			1					1								\vdash
Acacia aff. aneura (narrow fine veined; site 1259) Acacia aff. aneura (scythe-shaped; MET 15,743)	1	1			1					1			1					\vdash
Acacia atkinsiana	1	1	1	1	1		1						<u>'</u>		1			\vdash
Acacia ayersiana		-	-	-	1								1					
Acacia bivenosa					1											1		
Acacia bivenosa (wispy/weeping form)											1	1						
Acacia citrinoviridis					1			1										
Acacia colei var. colei																		1
Acacia cowleana																		\vdash
Acacia elachantha Acacia exilis	1		1				1						1		1			\vdash
Acacia farnesiana	 '		<u> </u>				<u> </u>						T.		<u> </u>			1
Acacia hamersleyensis				1		1	1											\Box
Acacia inaequilatera	1										1					1		
Acacia kempeana																		1
Acacia maitlandii	1	1		1			1	1					1			1		
Acacia marramamba	1	1		_									1	1				$\vdash \vdash \vdash$
Acacia monticola Acacia pruinocarpa	-		1	1		1		1					1	1		1		$\vdash\vdash\vdash$
Acacia pruinocarpa Acacia pyrifolia			'			<u>'</u>	1	1	1				'			'	1	\vdash
Acacia rhodophloia							<u>'</u>	<u>'</u>	<u> </u>								<u> </u>	\vdash
Acacia stowardii	1												1					1
Acacia synchronicia					1					1				1		1		
Acacia tenuissima																		
Acacia tetragonophylla					1								1					
Acacia tumida var. pilbarensis																		\vdash
Acacia xiphophylla Acetosa vesicaria										1								1
Alternanthera nana					1			1	1					1			1	- ' -
Alternanthera nodiflora					'			<u>'</u>	<u>'</u>					<u>'</u>			<u>'</u>	\vdash
Amaranthus mitchellii				1														
Amaranthus pallidiflorus								1										1
Amaranthus sp.									1					1				
Ammannia multiflora																		
Amphipogon sericeus		1	1															\vdash
Amyema fitzgeraldii	1				1													$\vdash \vdash \vdash$
Amyema miquelii Amyema sp. Fortescue (M.E.Trudgen 5358)																		1
Aristida contorta											1							\vdash
Aristida holathera var. holathera				1			1								1			
Aristida inaequiglumis																		
Aristida latifolia																		
Aristida sp.									1									\Box
Astrotricha hamptonii	-			1		1			1					1				\sqcup
Bergia trimora	-												_	_				$\vdash\vdash\vdash$
Bergia trimera *Bidens bipinnata					1			1					-					1
Boerhavia coccinea					<u> </u>			1										
Bonamia media var. villosa				1				<u> </u>	1									\vdash
Bonamia rosea																		\Box
Brachyachne convergens																		
Bulbostylis barbata	1	1	1	1		1		1	1				1					
Bulbostylis turbinata																		
Calandrinia ptychosperma																		\vdash
Calotes plumulifora																		\vdash
Calotis plumulifera Capparis lasiantha					1	1		1	1									$\vdash\vdash\vdash$
Capparis iasiantria Capparis umbonata					<u>'</u>	<u> </u>		<u> </u>	<u> </u>									\vdash
Cassia artemisioides																		1
Cassia ferraria																		
Cassia 'glaucifolia'													1					
Cassia glaucifolia x? (site 626)																		
Cassia glutinosa	1			1		1		1	1			1		1	1	1		
Cassia glutinosa x luerssenii	1												-					\vdash
Cassia helmsii	1				1		1			1	1		1			1		$\vdash\vdash\vdash$
Cassia luerssenii	1				1		1			1	1	_				1	_	$\vdash\vdash\vdash$
Cassia luerssenii x 'stricta'	1							l				L					l	$oldsymbol{oldsymbol{\sqcup}}$

MA	Species	BRO-	BRO-	BRO-	BRO-	BRO-	BRO-	BRO-	BRO-	BRO-	BRO-	BRO-	BRO-	BRO-	BRO-	BRO-	BRO-	BRO-	BRO-
Control Septembro	Species															RA			OPP
Season Angelogy Compress					1											1			
Caster Segregatives A Inferent Control of Caster (Application									1			1	1				1		
Scales Poliphysides & gloscottons (1941) 2-10 1 1 1 1 1 1 1 1 1									1								_		\vdash
Castles printings 1								1	'										
Contact promotions								<u>'</u>											
Comment Projections Comment		1	1	1				1						1	1		1		
Coasis stream																			
Cases a services Concrete collisions Concrete col																			
Contract and Selection	Cassia 'stricta'										1								
Concentrus ellisters																			1
Conclusions serigents					1					1									
Consideration Review Survey (Consideration Survey) (Consideration Su																			1
Contentions belowed subup, selected																			1
Contemporation independence																			
Centerpolation melamocarpsism							1							1					
Componentation	·								1					_					
Consequence controllates Controllates Consequence controllates Controllates																			
1	· · · · · ·																		
Contraction the Internation was inequalificities	Chrysopogon fallax																	1	1
Contractions were investible in the contraction of the contraction o	Cleome viscosa								1	1									
Controllerium	Clerodendrum floribundum var. angustifolium						1		1										
Commontation and professionary subsp. angustissimus			_																\vdash
Controlled anguestissimus subsp. anguestissimus subsp. anguestissimus subsp. anguestissimus subsp. anguestissimus subsp. anguestissimus subsp. activations controlled anguestissimus controlled anguestissimus subsp. activations controlled anguestissimus controlled	·		-	1						-			1						
Control of Control o			-	-					1					_					1
Curchons is Selectives subsp. side ides			-	-					1	-				-				_	$\vdash \vdash$
Control striction			-									1	1			1	1	_	\vdash
Corcinosa tricinos Corporato tricinos Corporato tricinos Corporato tricinos Corporato terrificials sustas, pertilicials Corporato terrificials Corporato			-					1				- '-	- '-			- ' -	 '		\vdash
Corymbia deserticola Corymbia principia subsp. ferriticola Corymbia principia Corymbia principia Corymbia principia Corymbia principia Corymbia principia Collen lacinostachya Cullen lacinostach								- '-											\vdash
Corymbia harmicicals subsp. herriticals																			\vdash
Corymbia Namersleyana							1			1					1				
Corymbia syspephylla Culien Inschnostachys I I I I I I I I I I I I I I I I I I I						1							1						
Cullen Indinications			L																
Cullen martini																			1
Cymbopogon ambiguus Cymbopogon bombyvinus Cymbopogon bombyvinus Cymbopogon bombyvinus Cymbopogon bombyvinus Cymbopogon bombyvinus Cymbopogon bothectus Cymbopogon obteetus Cymbopogon Cym	Cullen lachnostachys																		
1 1 1 1 1 1 1 1 1 1																			1
Cymbopogon obtectus Cymbopogon obtectus Cymbopogon obtectus Cyperus cunninghamii subsp. cunninghamii Cyperus siria Cyperus siria Cyperus siria Cyperus squarosus Dampiera candicans 1 1 1 1 1 1 1 1 1 1 1 1 1 1 1 1 1 1 1																			
Cymbopogen abtectus Cyperus cunninghamii subsp. cunninghamii Cyperus squarrosus Cyperus s					1	1	1		1	1		1			1	1	1		
Cyperus cunninghamii subsp. cunninghamii 1 Cyperus squarosus 1 Dampiera candicans 1 Dichanthum soriceum subsp. humilius 1 Dicladanthera forrestii 1 Digitaria brownii 1 Diplata grandibractea 1 Diplata grandibractea 1 Diplata grandibractea 1 Diplata grandibractea 1 Dodonaea loncoolsta var. lanceolata 1 Dodonaea pachyneura 1 Dodonaea pachyneura 1 Dysphania rhadinostachya subsp. rhadinostachya 1 Dysphania spherosperma 1 Envelta saligna var. saligna 1 Enchylaena tomentosa 1 Enneapogon cledandii 1 Enneapogon cledandii 1 Enneapogon cledandii 1 Enneapogon cledandii 1 Enneapogon polyphylius 1 Entergopona calcularis 1 Eragrostis leptocarpa 1 Eragrostis leptocarpa 1 Eragrostis lepellula			-	-										-					1
Cyperus siquarrosus										1									1
Cyperus squarrosus										+ '-									
Dehanthium sericeum subsp. humilius																			\vdash
Dichanthium sericeum subsp. humilius Dichadanthera forrestii Digitaria brownii Diplatia grandibractea Dipteracanthus australasicus subsp. australasicus Dodonaea coriacea Dodonaea Inaceolata Var. lanceolata Dodonaea patreolata Var. lanceolata Dodonaea patreolata Var. lanceolata Dodonaea patreolata Var. lanceolata Dosonaea patreolata Dysphania kalpari Dysphania rhadinostachya subsp. rhadinostachya 1 1 1 1 1 1 1 1 1 1 1 1 1 1 1 1 1 1 1			1		1			1								1			
Digitaria provmii Dodonaea Inanceolata var. Ianceolata Dodonaea Corlacea Dodonaea pachyneura Dodonaea pachyneura Dysphania kahaerolata var. Ianceolata Dodonaea pachyneura Dysphania kahaerolata var. Janceolata Dysphania kahaerolata var. Saligna Ehretia saligna var. saligna Ehretia saligna var. saligna Enchylaena tomentosa Enneapogon caerulescens var. caerulescens Enneapogon indleyanus Enneapogon indleyanus Enneapogon indleyanus Enteropogon accularis Eragrostis eriopoda Eragrostis eriopoda Eragrostis leptocarpa Eragrostis leptocarpa Eragrostis leptocarpa Eragrostis leptocarpa Eragrostis leptocarpa Eragrostis tenellula Eremophila Correstii Eremophila forrestii subsp. forestii Eremophila farseri subsp. forestii Eremophila farseri subsp. forestii Eremophila farseri subsp. forestii Eremophila farseri subsp. flaseri	,		Ė		Ė			Ė								Ė			1
Diplatia grandibractea Diptereacnitus australasicus subsp. australasicus Dodonaea coriacea Dodonaea lanceolata var. lanceolata Dodonaea pachyneura Dysphania kaljaari Dysphania kaljaari Dysphania kaljaari Dysphania sphaerosperma Diptereacnitus australasicus subsp. rhadinostachya Diptereacnitus australasicus subsp. rhadinostachya Dodonaea pachyneura Dysphania rhadinostachya subsp. rhadinostachya Diptereacnitus australasicus var. lanceolata Dodonaea pachyneura Dysphania rhadinostachya subsp. rhadinostachya Diptereacnitus subsp. rhadinostachya Diptereacnitus subsp. forrestii Eragrostis enellula Eremophila forrestii subsp. forrestii Eremophila lartoelei subsp. forrestii Eremophila lartoelei subsp. forrestii Eremophila fraseri subsp. forrestii Eremophila fraseri subsp. forrestii Eremophila fraseri subsp. farseri Eremophila fraseri subsp. farseri	·																		
Dipteracanthus australasicus subsp. australasicus Dodonaea coriacea Dodonaea coriacea Dodonaea lanceolata var. lanceolata Dodonaea pachyneura Dipsphania rhadinostachya subsp. rhadinostachya Dysphania rhadinostachya subsp. rhadinostachya Dysphania sphaerosperma Dysphania sphaerosperma Dysphania sphaerosperma Dipsphania sphaerosperma Dipsphaerosperma Dipsphaerosperma Dipsphaerosperma Dipsphaerosperma Dipsphaerosperma Dipsphaerosperma Dipsphaerosperma Dipsphaerosperma D																			
Dodonaea Inceolata var. Ianceolata	Diplatia grandibractea																		1
Dodonaea lanceolata var. lanceolata Dodonaea pachyneura Dysphania kalpari Dysphania rhadinostachya subsp. rhadinostachya 1 1 1 1 1 1 1 1 1 1 1 1 1 1 1 1 1 1 1	· · · · · · · · · · · · · · · · · · ·																		
Dodonaea pachyneura Dysphania kalpari Dysphania kalpari Dysphania rhadinostachya subsp. rhadinostachya Dysphania sphaerosperma Dysphaerosperma Dysphae																			
Dysphania kalpari																			igsquare
Dysphania rhadinostachya subsp. rhadinostachya			-				1		1	1					1				\vdash
Dysphania spheerosperma Ehretia saligna var. saligna Enchylaena tomentosa Enneapogon caerulescens var. caerulescens Enneapogon clelandii Enneapogon lindleyanus Enneapogon polyphyllus Enteropogon acicularis Eragrostis cumingli Eragrostis eriopoda Eragrostis leptocarpa Eragrostis pergracilis Eragrostis tenellula Eremophila cuneifolia Eremophila fraseri subsp. forrestii Eremophila latrobei subsp. glabra			-	1	1		1	1	1	1		1	_	1	_	1	-	1	\vdash
Ehretia saligna var. saligna Enchylaena tomentosa Enneapogon caerulescens var. caerulescens Enneapogon clelandii Enneapogon lindleyanus Enneapogon polyphyllus Enneapogon acicularis Enteropogon acicularis Eragrostis eriopoda Eragrostis eriopoda Eragrostis leptocarpa Eragrostis pergracilis Eragrostis tenellula Eremophila cuneifolia Eremophila exilifolia 1 1 1 1 1 1 1 1 1 1 1 1 1 1 1 1 1 1 1			-	-			'	'	'	+-		_	_	 		'	_		\vdash
Enchylaena tomentosa Enneapogon caerulescens var. caerulescens Enneapogon clelandii Enneapogon lindleyanus Enneapogon polyphyllus Enteropogon acicularis Eragrostis cumingii Eragrostis eriopoda Eragrostis leptocarpa Eragrostis pergracilis Eragrostis tenellula Eremophila cuneifolia Eremophila forrestii subsp. forrestii Eremophila latrobei subsp. glabra			-									- '-							$\vdash\vdash$
Enneapogon caerulescens var. caerulescens Enneapogon clelandii Enneapogon lindleyanus Enneapogon polyphyllus Enteropogon acicularis Eragrostis cumingii Eragrostis eriopoda Eragrostis leptocarpa Eragrostis pergracilis Eragrostis tenellula Eremophila cuneifolia Eremophila forrestii subsp. forrestii Eremophila latrobei subsp. glabra			-																\vdash
Enneapogon clelandii Enneapogon lindleyanus Enneapogon polyphyllus Enteropogon acicularis Eragrostis cumingii Eragrostis eriopoda Eragrostis leptocarpa Eragrostis leptocarpa Eragrostis tenellula Eragrostis tenellula Eremophila cuneifolia Eremophila exilifolia 1 1 Eremophila forrestii subsp. forrestii Eremophila latrobei subsp. glabra	-											1	1						
Enneapogon lindleyanus Enneapogon polyphyllus Enteropogon acicularis Eragrostis cumingii Eragrostis eriopoda Eragrostis leptocarpa Eragrostis pergracilis Eragrostis tenellula Eragrostis tenellula Eremophila cuneifolia Eremophila exilifolia 1 1 1 1 1 1 1 1 1 1 1 1 1 1 1 1 1 1 1												<u> </u>	<u> </u>						
Enneapogon polyphyllus Enteropogon acicularis Eragrostis cumingii Eragrostis eriopoda Eragrostis leptocarpa Eragrostis leptocarpa Eragrostis tenellula Eragrostis tenellula Eremophila cuneifolia Eremophila exilifolia 1 1 Eremophila forrestii subsp. forrestii Eremophila fraseri subsp. fraseri Eremophila latrobei subsp. glabra																			
Enteropogon acicularis Eragrostis cumingii Eragrostis eriopoda Eragrostis leptocarpa Eragrostis pergracilis Eragrostis tenellula Eremophila cuneifolia Eremophila exilifolia 1 Eremophila forrestii subsp. forrestii Eremophila latrobei subsp. glabra																			
Eragrostis eriopoda Eragrostis leptocarpa Eragrostis pergracilis Eragrostis tenellula Eremophila cuneifolia Eremophila exilifolia 1 1 Eremophila forrestii subsp. forrestii Eremophila fraseri subsp. fraseri Eremophila latrobei subsp. glabra			L																
Eragrostis leptocarpa Eragrostis pergracilis Eragrostis tenellula Eremophila cuneifolia 1 1 1 Eremophila exilifolia 1 1 1 Eremophila forrestii subsp. forrestii 1 Eremophila fraseri subsp. fraseri Eremophila latrobei subsp. glabra	Eragrostis cumingii								1										
Eragrostis pergracilis Eragrostis tenellula Eremophila cuneifolia 1 1 Eremophila exilifolia 1 1 Eremophila forrestii subsp. forrestii Eremophila fraseri subsp. fraseri Eremophila latrobei subsp. glabra													1						
Eragrostis tenellula Eremophila cuneifolia 1 Eremophila exilifolia 1 1 Eremophila forrestii subsp. forrestii 1 Eremophila fraseri subsp. fraseri Eremophila latrobei subsp. glabra																			\sqcup
Eremophila cuneifolia 1 1 1 1 Eremophila exilifolia 1 1 1 1 Eremophila forrestii subsp. forrestii 1 1 Eremophila fraseri subsp. fraseri Eremophila latrobei subsp. glabra 1 1 Eremophila latrobei subsp. glabra 1 Eremophila latrobei subsp. glabra 1 1 Eremophila latrobei subsp. glabra 1 1 Eremophila latrobei subsp. glabra 1 1 1 1 1 1 1 1 1 1 1 1 1 1 1 1 1 1 1																			
Eremophila exilifolia 1 1 1 Eremophila forrestii subsp. forrestii 1 1 Eremophila fraseri subsp. fraseri Eremophila latrobei subsp. glabra 1 1 Eremophila latrobei subsp. glabra			-																1
Eremophila forrestii subsp. forrestii 1 Eremophila fraseri subsp. fraseri Eremophila latrobei subsp. glabra											1								
Eremophila fraseri subsp. fraseri Eremophila latrobei subsp. glabra		1	1																\vdash
Eremophila latrobei subsp. glabra	· · · · · · · · · · · · · · · · · · ·		-			1											_		$\vdash \vdash$
	· · · · · · · · · · · · · · · · · · ·		-																1
						1											_		1
	Eremophila longifolia					<u>'</u>													1
Eremophila magnifica subsp. magnifica Eriachne aristidea 1																1			
Eriachne aristidea 1 1								1								<u> </u>			1

Species	BRO-	BRO-	BRO-	BRO-	BRO-	BRO-	BRO-	BRO-	BRO-	BRO-	BRO-	BRO-	BRO-	BRO-	BRO-	BRO-	BRO-	BRO-
Eriachne mucronata	HA	MA	MB	MC	MD	ME 1	MF	MG 1	MH 1	MI	MJ	MK 1	ML	MM 1	RA	RB	RC	OPP
				1		'		<u>'</u>	'			<u>'</u>		'				
Eriachne mucronata (arid form) (MET 12 736)	1	1	1	'			1			1			1		1			-
Eriachne pulchella subsp. dominii Eriachne tenuiculmis	+ -	+ '-	<u> </u>			1	<u> </u>	1					<u>'</u>	1	<u> </u>			
	+	-				'		<u>'</u>						'		_		\vdash
Eucalyptus gamophylla	1	1	1	1		1	1						1	1	1	1		\vdash
Eucalyptus leucophloia subsp. leucophloia	1	-	- '			<u> </u>	'						<u> </u>	<u> </u>	<u> </u>	<u> </u>		
Eucalyptus pilbarensis				1														-
Eucalyptus socialis																		₩
Eucalyptus victrix																		
Eucalyptus xerothermica											1						1	
Eulalia aurea																	1	1
Euphorbia biconvexa																		
Euphorbia boophthona																		
Euphorbia aff. boophthona (large seed form)																		
Euphorbia coghlanii																		
Euphorbia tannensis subsp. eremophila (Hamersley form)																		1
Euphorbia sp.				1		1		1			1							
Evolvulus alsinoides var. decumbens											1							
Evolvulus alsinoides var. villosicalyx					1	1		1										
Ficus brachypoda						1			1					1				
Ficus virens																		1
Fimbristylis dichotoma			1															<u> </u>
Fimbristylis simulans			<u> </u>															
Flaveria australasica											1	1						1
					_						- '-	- ' -		_	_	_		1
Flueggea virosa subsp. melanthesoides	+		-													_	-	- '-
Gastrolobium grandiflorum	+											_		_	_	_	1	
Glycine canescens								1										
Gompholobium polyzygum	-																	
Gomphrena canescens subsp. canescens																		
Gomphrena cunninghamii				1		1			1					1				<u> </u>
Gomphrena kanisii										1								
Gomphrena leptoclada subsp. leptoclada																		1
Goodenia cusackiana												1						1
Goodenia forrestii											1							
Goodenia heterochila																		
Goodenia lamprosperma																		1
Goodenia microptera				1							1				1			
Goodenia muelleriana															<u> </u>			-
	1	1	1	1			1								1	1		
Goodenia stobbsiana	1	'	'				'									-		┼
Goodenia triodiophila																		├──
Gossypium australe (Burrup Peninsula form)																1	1	
Gossypium robinsonii				1	1	1		1	1									
Gossypium sturtianum																		<u> </u>
Grevillea berryana	1					1							1		1			<u> </u>
Grevillea pyramidalis																		
Grevillea wickhamii (sterile / form not recorded)																		
Grevillea wickhamii subsp. aprica																		
Grevillea wickhamii subsp. hispidula																		
Hakea chordophylla	1		1				1					1			1			
Hakea lorea subsp. lorea					1											1		
Haloragis gossei				1					1									
Harnieria kempeana subsp. muelleri				Ė					<u> </u>									1
Heliotropium chrysocarpum												1						<u> </u>
Heliotropium cunninghamii	+										1	- -						1
Heliotropium inexplicitum											- '-							1
	+			_											_	_		
Hibiscus brachychlaenus	-		-					_		_		_		_	_	_		
Hibiscus burtonii	-											_		_	_	_		
Hibiscus coatesii																		
Hibiscus aff. coatesii																		
Hibiscus aff. coatesii (MET 16,542)																		
Hibiscus aff. coatesii (site 664)																		
Hibiscus goldsworthii																		1
Hibiscus platychlamys			L															
Hibiscus sturtii var. aff. platychlamys																		
Hibiscus aff. sturtii											1							
Hibiscus sp.				1								1						
Hybanthus aurantiacus																		
Indigofera colutea								1										t
Indigofera monophylla							1	<u> </u>	1		1	1				1		<u> </u>
							<u>'</u>		- ' -		- ' -	- ' -				- ' -		1
Indigofera monophylla (BRO 46-12)												1						- '-
Iseilema vaginiflorum	-				_							1		_	_	_		
Isotropis atropurpurea																		
L. La anna Para anna a Markamana ann ann ann ann ann an Aireann ann ann ann ann ann ann ann ann ann				1	1	1		1	1			1		1			1	
Jasminum didymum subsp. lineare		1													1			
Keraudrenia nephrosperma		<u> </u>	_															1
		·																
Keraudrenia nephrosperma				1						1								
Keraudrenia nephrosperma Lepidium pedicellosum				1						1								1

Species Lipocarpha microcephala	BRO- HA	BRO- MA	BRO- MB	BRO- MC	BRO- MD	BRO- ME	BRO-	BRO-	BRO-	BRO-	BRO-	BRO-	BRO-	BRO-	BRO-	BRO-	BRO-	BRO-
Lipocarpha microcephala						1412	MF	MG	MH	MI	MJ	MK	ML	MM	RA	RB	RC	OPP
	L					L							L	L			L	L
Lobelia heterophylla				1		1			1									
Lysiana casuarinae										1						1		
Maireana georgei					1					1								
Maireana melanocoma										1								
Maireana planifolia																		
Maireana tomentosa																		
Maireana triptera					_													
Maireana villosa					1			1										
Malvastrum americanum Melaleuca eleuterostachya								1										
Melaleuca glomerata																		1
Melhania sp. Turee Creek (MJ1-35)																		1
Mollugo molluginis																		<u> </u>
Mukia maderaspatana						1		1									1	
Mukia sp.D Flora of Australia(A.A.Mitchell PRP 1121)																		1
Neptunia dimorphantha																		
Nicotiana benthamiana				1										1				
Nicotiana cavicola																		
Nicotiana sp.									1									
Oldenlandia crouchiana				1							1				1			
Olearia stuartii																		1
Operculina aequisepala																		1
Panicum decompositum	-																	-
Paraneurachne muelleri	-			_		_	1	_	_		1	1	_	_	1	1	_	
Paspalidium clementii Pontalonis trichodosmoidos				1		1		1	1						1			1
Pentalepis trichodesmoides Penlidium muelleri																	_	1
Peplidium muelleri Petalostylis labicheoides					1	1						1					_	
Phyllanthus aridus					- '	- ' -						- '-						-
Phyllanthus erwinii																		
Phyllanthus maderaspatensis																		1
Pluchea dentex																		<u> </u>
Polycarpaea corymbosa var. corymbosa																		
Polycarpaea holtzei	1	1	1	1			1											
Polycarpaea longiflora				1		1		1	1									
Polygala aff. isingii							1											
Polymeria sp.																		
Porana commixta					1			1	1	1		1					1	
Prostanthera albiflora																		1
Psydrax suaveolens										1								
Pterocaulon sphaeranthoides				1				1	1									
Ptilotus aervoides																		1
Ptilotus astrolasius var. astrolasius	-															1		-
Ptilotus auriculifolius			_	1						1	1					<u> </u>		-
Ptilotus calostachyus var. calostachyus			1	1			1								1	1		
Ptilotus carinatus	-			1									_				_	-
Ptilotus clementii				1	1	1		1		1	1	1		1	1		1	-
Ptilotus exaltatus var. exaltatus				1	1	1		1	1	1	1	1		1	1		1	
Ptilotus fusiformis var. fusiformis				'					 '				_				_	_
Ptilotus gomphrenoides var. gomphrenoides Ptilotus helipteroides var. helipteroides							1			1	1							-
Ptilotus macrocephalus Ptilotus macrocephalus							Η'			<u> </u>	<u> </u>							
Ptilotus obovatus var. obovatus				1	1			1			1	1		1	1	1	1	
Ptilotus polystachyus var. polystachyus				1					1									
Ptilotus rotundifolius							1											
Ptilotus schwartzii var. schwartzii	1									1								
Ptilotus sp. Brockman (E.Thoma & A.Joder ET & AJ 145)																		
Rhagodia eremaea					1			1										
Rhodanthe floribunda																		
Rhodanthe margarethae				1		1								1				
Rhyncharrhena linearis																		
Rhynchosia minima var. australis								1	1									1
Rulingia luteiflora																		
Rutidosis helichrysoides																		
Salsola tragus											1							
Santalum lanceolatum					1			1										
Sarcostemma viminale subsp. australe													1					
Scaevola amblyanthera	-																_	
Scaevola parvifolia subsp. pilbarae																		
Scaevola spinescens (broad form)												1						
Schizachyrium fragile Sclerolaena cornishiana												- ' -						
Scierolaena cornisniana Setaria dielsii																		
Setaria verticillata								1										
Cota la Voltioniata	+																	
																ı	1	
Sida arenicola Sida atrovirens																		

Species	BRO- HA	BRO- MA	BRO- MB	BRO- MC	BRO- MD	BRO- ME	BRO-	BRO- MG	BRO- MH	BRO- MI	BRO-	BRO- MK	BRO-	BRO- MM	BRO- RA	BRO- RB	BRO- RC	BRO- OPP
Sida aff. cardiophylla																		
Sida aff. cardiophylla (site 1215)																		
Sida echinocarpa											1							
Sida excedentifolia				1														
Sida aff. fibulifera																		
Sida aff. fibulifera (oblong; MET 15 220)											1							
Sida rohlenae subsp. rohlenae									1									
Sida sp. Shovelanna Hill (S.van Leeuwen 3842)				1					1									
Sida sp. spiciform panicles (E.Leyland s.n.14/8/90)								1			1						1	
Sida sp. Wittenoom (W.R.Barker 1962)																		1
Sida sp. (BRO MH-1)									1									
Sida sp. 'rugose'																		1
Sida sp.																		<u> </u>
Solanum diversiflorum				1		1		1			1	1						
				<u> </u>		<u> </u>		 '		-	- '-	- '-		_		-		\vdash
Solanum horridum		-					-	-		-		-	_	-	-	-		┼
Solanum lasiophyllum	-	1					1	1		1		1	1	-	1	1		 _
Solanum phlomoides	-													-				1
Solanum sturtianum	1							-		-				-				₩
Sporobolus australasicus	-													-				—
Stackhousia intermedia							1											
Stemodia grossa																		↓
Streptoglossa bubakii										1								\perp
Streptoglossa decurrens				1											1			
Streptoglossa tenuiflora																		
Streptoglossa sp.											1							
Striga curviflora																		1
Stylobasium spathulatum														1				
Swainsona maccullochiana								1										
Synaptantha tillaeacea var. tillaeacea																		
Templetonia egena																		1
Tephrosia arenicola																		1
Tephrosia aff. clementii (11)																		<u> </u>
Tephrosia densa														_				
· ·								1		_				_				
Tephrosia rosea var. glabrior								 '		-				_				\vdash
Tephrosia sp. Bungaroo Creek (M.E.Trudgen 11601)								-						-		-		┼
Tephrosia sp. Pilbara Ranges (S.van Leeuwen 4246)								-		-				-		-		-
Themeda triandra				1	1			<u> </u>						١.			1	—
Themeda sp. Mt Barricade (M.E.Trudgen 2471)						1		1	1					1				
Tinospora smilacina										_				_				—
Trachymene oleracea subsp. oleracea			1	1		1	1	1	1				1	1				ـــــــ
Tragus australianus																		
Tribulus astrocarpus																		
Tribulus hirsutus											1							
Tribulus aff. hisutus (site 500)																		
Tribulus macrocarpus																		
Tribulus suberosus	1				1		1			1					1			
Tribulus suberosus																		
Tribulus terrestris																		
Trichodesma zeylanicum var. zeylanicum			1	1	1			1	1		1				1	1		
Triodia angusta					1					1	1							
Triodia brizoides	+			1	<u> </u>					1	T.			1				_
Triodia epactia	1	1		1	1	1		1		1				1				\vdash
Triodia longiceps	+	<u> </u>		<u> </u>	<u> </u>			-		1				Η.				\vdash
Triodia viseana	1	1	1				1			1	1	1	1	1	1	1		\vdash
	+ '	- ' -	'	1			+-		1	+-	- '-	 '	 '	+ '	_	+-		\vdash
Triumfetta maconochieana	-	-		1			-		1	-	_		_	-	1			\vdash
Velleia connata	-	-		-		_	-	-		-				-	-	-		₩
Vittadinia arida	1									-				-				
Vittadinia virgata				1					1					_				₩
Wahlenbergia tumidifructa																		↓
Waltheria indica								1										
Yakirra australiensis var. australiensis																		

- 1	BRO- RC	BRO- OPP
+		
1	1	4
		1
+		1
#		1
+		
-		1
	1	
1		
#		
+		
+		
#		
#		
-		