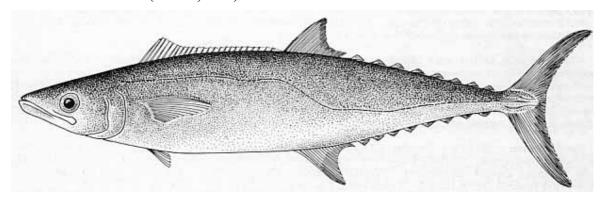
# Scomberomorus cavalla (Cuvier, 1829)



The King mackerel, *Scomberomorus cavalla* (Cuvier, 1829) is a tropical species, mostly distributed in the Western Atlantic Ocean, from Canada to Massachusetts and south to Brazil. In the Eastern Central Atlantic it is reported in St. Paul's Rocks. Large schools have been found to migrate over considerable distances along the Atlantic US coast. Its presence in the Mediterranean Sea is quite questionable but it appears in some fishery statistics, possibly due to misidentification or confusion with other species on the market.

A lateral line abruptly curves downwards below the second dorsal fin. Adults have no black area on the anterior part of the first dorsal fin; juveniles have bronze spots in 5 or 6 irregular rows. Body entirely covered with scales; swim bladder absent; dorsal spines (total): 12–18; dorsal soft rays (total): 15–18; anal spines: 0; anal soft rays: 16–20; vertebrae: 41–43. Interpelvic process small and bifid.

The maximum reported size is 184 cm TL; the maximum published weight is 45 kg and the maximum reported age is 14 years It is an oceanodromous species, often reef-associated; it feeds primarily on fishe and also on penaeid shrimps and squids.

A revision of the fishery statistics where these three species are present seems necessary.

### 2.7.3 References

**Collette, B.B. and Nauen, C.E.** 1983. FAO Species catalogue Vol.2. Scombrids of the world. An annotated and illustrated catalogue of tunas, mackarels, bonitos and realated species known to date. FAO Fish. Synop. (125) vol.2: 137 pp.

Golani, D., Orsi Relini, L., Massutì, E. and Quignard, J.P. 2002. CIESM Atlas of Exotic Species in the Mediterranean. Vol. 1. Fishes. F. Briand eds. CIESM Publishers, Monaco: 256 pp. *plus online updating*.

**Romeo, T., Azzurro, E. and Mostarda, E.** 2005. Record of Acanthocybium solandri in the Central Mediterranean Sea, with notes on parassites. J.Mar.Biol.Ass.UK, 85: 1295–1296.

**Torcu, H. and Mater, S.** 2000. Lessepsian Fishes Spreading Along the Coasts of the Mediterranean and the Southern Aegean Sea of Turkey. Turk. J. Zool 24: 139–148.

# 3. SMALL TUNA FISHERIES IN THE MEDITERRANEAN AND BLACK SEAS

This chapter aims to present a concise assessment of changes in small tuna fisheries of the Mediterranean Sea and Black Sea area. The various fishing methods used in the region and the main small tuna target species exploited in the study zone are described by country, along with the catch trends available from the FAO relative to the region. The last part of the current chapter of this report summarizes the most relevant legislation existing in each country in relation to small tuna fisheries.

Is it to be noted that the only source for the fishery data analysed in this chapter is the FAO database (FAO Fisheries and Aquaculture Information and Statistics Service). The use of a single source avoided difficulties due to discrepancies, as already observed, among the most relevant statistics services available (FAO, ICCAT and EUROSTAT) for some species. This issue will be discussed in the final part of this report, following the socio-economic section of this study.

The information reported in this chapter was mostly obtained from official sources and published scientific papers, but it has also been possible to check the details thanks to the kind assistance of the scientific community in the Mediterranean and the Black Seas. Several contacts were established with many of the national administrations in the region, in order to check the existing regulations.

Knowledge on the status of the small tuna stocks in the Mediterranean and Black Seas and the relative fisheries is poor and often unavailable. Several factors combine to cause this, such as the low economic importance perceived by the professionals of the sector and the administrations in relation to these species (brought about in many cases by a lack of proper knowledge), and in particular by the genuine difficulties in monitoring landings which take place all along the coasts often by the small-scale fisheriessector. Indeed, the small tuna species are exploited by a very large number of vessels, as target or bycatch, and the majority of the fleet is small-scale, although purse seiners, lamparo vessels, pelagic trawlers and other large vessels also catch these species.

In addition to the difficulties in properly monitoring and assessing the landings of small tuna species, there is the issue of the correct identification of the various species (i.e. *Auxis* spp., *Katsuwonus pelamis*, etc.) and the failure to differentiate between several species. This can affect the fishery statistics either in terms of total catch by species or in the quality of the basic data, thus leading to the existing discrepancies among the various data sets on these species at the FAO (GFCM), ICCAT or EUROSTAT.

The accuracy of declared landings by Mediterranean countries is uncertain for several reasons, including misidentification of the species at landing or on the market, mixed catches, incomplete declaration of catches (i.e. bycatch), under-declaration of landings or non-reported landings.

These uncertainties could theoretically influence trends in catches of individual species, creating problems in understanding fluctuations in catches.

# 3.1 Main fishing techniques

The geographical position of the Mediterranean Sea, its mild climate, the temperate sea water, the well established communication with the Atlantic Ocean, make its water an ideal habitat, reproduction and transit area for a great number of fish species of economic importance. Tuna and tuna-like species (including small tunas) rank among the most significant. This has also been true for centuries for the Black Sea, even though the environmental conditions there are rather different and several dramatic changes have happened in recent decades. The fisheries targeting tuna and tuna-like species have provided subsistence and a way of life for millions of inhabitants of the Mediterranean area since very early ages.

Schools of various species of tunas appear at many locations along the Mediterranean in accordance with partially predictable time schedules. During March to June/July, a huge number of tunas pass through the Strait of Gibraltar into the Mediterranean or leave the deep waters and come near to the shore or in surface layers or traverse the Strait of Gibraltar into the Mediterranean to spawn. In the late summer or at the beginning of autumn some tuna species migrate from the Mediterranean to the Atlantic Ocean or from the surface to deeper waters. In spring, many small tuna (mostly bonito and bullet tuna) traverse the Dardanelles, the Sea of Marmara and the Bosphorus to the Black Sea, where they spawn from June to July. In September, bonitos appear again in the Sea of Marmara, apparently migrating back to the Aegean Sea.

These biological and ethological features have directly influenced the fishery of these species for centuries. A huge number of small vessels were always ready to go to sea, close to the shore, to catch feeding or spawning aggregations of small tunas whenever they showed up in suitable areas. In recent decades, after World War II, with the introduction of engines on board the opportunities to extend the fishing range were dramatically improved, allowing fishermen to increase the potential of their activities. More recent technology has resulted in the further strengthening of fishing capacity. It is important to remark, however, that the fishery of small tunas remains, with a very few exceptions, a typical artisanal activity.

Important landings occur at the time of concentration of those species; an example is provided by the bullet tuna fishery. Certain areas in the Mediterranean Sea have already been identified among

possible spawning grounds for *Auxis* spp.: Greece and the Gulf of Catania (Bellot, 1954), the Balearic Islands (Duclerc *et al.*, 1974), Tunisian and Algerian waters (Postel, 1964) and off the Eastern Spanish Mediterranean coast (Macías *et al.*, 2004), but the list is certainly incomplete. According to the spawning period in the basin, which has been reported to occur mainly from June to September (Ehrenbaum, 1924; Piccinetti *et al.*, 1996; Alemany, 1997; Macías *et al.*, 2006), most of the catches are reported in this timeframe by several fleets. Yearly variation of the spawning period, according to oceanographic features or climatic effects, have direct effects on this fishery, as well as for the distribution of the related trophic chain and the presence/absence of feeding or spawning aggregations close to various coasts.

In the Mediterranean and Black Seas, various gears, such as purse seines, small surrounding nets, trap nets, driftnets, gillnets and a variety of lines, including troll-lines, pole-lines, surface and mid-water longlines, and hand lines (Yesaki and Arce, 1984) are used to catch small tunas. Pelagic trawls, light fishing (lamparo) and fish aggregating devices (FADs) are also used to catch these species. The main fishing techniques used in Mediterranean and Black seas for the exploitation of small tunas are described in the following sections of the report.

# 3.1.1 Hooks and lines

This category includes a huge variety of gears, which havein common the fact that the fish is attracted by natural or artificial (lures) bait, placed on a hook fixed at the end of a line, on which they get caught. Hook and line units may be used singly or in large numbers. These gears are hauled by hand in small-scale fisheries while bigger vessels are usually provided with powered line haulers and automatic hook handling and baiting systems.

### Pole and line or baitboats

A pole and line consists of a hooked line attached to a pole. This method is common to sport fisheries but is also used in commercial fisheries. Fishing rods/poles are made of wood (including bamboo) and increasingly of fibreglass. The technique has been described by several authors (Gobert, 1983; Portais, 1986). Fishing tunas by pole and line or baitboats consists of attracting and retaining the fish from a school with the aid of live bait thrown at sea, but this technique is not used in the Mediterranean or in the Black Sea for small tunas, while it was used in the past for albacore (*Thunnus alalunga*).

Pole and lines may be hand-operated or mechanized. They are used by commercial or sport fishing from any type of vessel and at all distances from the coast and at any depth.

# **Trolling lines**

A trolling line consists of a line with natural or artificial baited hooks and is trailed by a vessel near the surface or at a certain depth. Several lines are often towed at the same time, by using outriggers to keep the lines away from the wake of the vessel. Each line can have one or more hooks, although it is usually one. The line is hauled by hand or with small winches.

Hauling trolling lines might be mechanized. Outriggers (made from wood or metal) should be light and reasonably flexible.

A number of lures or baited hooks are towed astern at an adequate speed, the fish being hooked after snapping at the lure and held by the mouth until they can be brought aboard as the line is hauled in. These lines are used either by professionals or recreational fishermen to catch small tunas and other pelagic species.

### **Handlines**

This category includes a large variety of single lines equipped with various types of hooks, according to the target species, commonly used by small-scale or artisanal fishery, but also by recreational fishermen. In the case of the small tuna fisheries, hand lines are equipped with robust hooks, with natural or artificial bait. They can be used from an anchored vessel, from a drifting one ("dead lines") or from a slowly moving vessel.

# Longlines

Long-lining gets its name from the length of the lines that are commonly used. Longline fishing consists of mooring a main line in open water, kept near the surface or at a certain depth by means of regularly spaced floats and with relatively long snoods or branches with baited hooks, equally spaced on the mainline (Suzuki and Kume, 1982). Drifting longlines may be of considerable length. Some drifting longlines are set vertically, each line hanging from a float at the surface. The technique is also described by Woo Il Choo (1976), and Weeb (1973).

A longline for pelagic fishing is traditionally stored in pieces, in a series of baskets. More modern solutions have been developed to store the longline on a drum, to use spools for keeping buoy lines, etc. The baiting of hooks may be manual or by a baiting machine. Shooting machines are often used, but only for large tunas or swordfish. Longlines are set and retrieved every day. Longlines used to catch albacore or swordfish are reported to have a potential bycatch of several species of small tunas.

Longlines used to target small tunas (mostly bonito) are not very long and equipped with robust small-medium hooks, using sardines or anchovies as bait. They are used in areas not very distant from the coast.

# 3.1.2 Nets

#### **Beach seines**

A beach seine is a net operated from the shore. The gear is composed of a bunt and long wings lengthened with long ropes for towing the seine to the beach. The beach seine can be with or without a bag. The headrope with floats is on the surface, the footrope is usually in permanent contact with the bottom and the seine is therefore a barrier which prevents the fish from escaping from the area enclosed by the net. Demersal and pelagic species including small tuna are targeted by the beach seine. In past times it was used to catch various tuna species close to the coast, but now this gear is only rarely used for small tunas.

Because beach seining is used in waters close to the shore (in areas which are often spawning and nursery grounds), or over *Posidonia* meadows and lead frequently to the capture of juveniles, the use of beach seine in a number of countries is regulated, restricted or prohibited.

# **Encircling gillnets**

They are gillnets set vertically in shallow waters, encircling fish. After the fish have been encircled by the net, noise or other means are used to force them to gill or entangle themselves in the netting. It is a technology commonly used by groups of small-scale fishermen. These nets are rarely used for small tunas.

# Lampara nets

The lampara net is a surrounding net, with two lateral wings and a central bunt with small meshes to retain the catch. The leadline is much shorter than the floatline.

The net is usually used by a single, relatively small vessel. Once the shoal of fish has been surrounded the two wings are hauled up at the same time.

The principal impact produced by this net may be occasional bycatch/discards (undersize specimens, non-marketable specimens, non-target species, etc.), in particular when the lampara is used in association with aggregating devices (FADs). It is sometimes used for small tunas, particularly in the southern part of the Mediterranean.

# **Ring nets**

The ring net is a surrounding net and its form is an intermediate hybrid between a purse seine and a lampara net: like a purse seine, rings at the lower edge of the net allow the use of a purse line to close it under the fish (pursing) and like a lampara net, there is a central bunt (with smaller mesh) where the capture concentrates as the two wings are hauled together.

Most ring net vessels work in cooperation with another vessel and this procedure helps to tow the net. When a suitable shoal of fish is located and both vessels are ready, the first vessel drops its marker light over the side and proceeds round one side of the shoal, setting out bridles and net. After the aggregated fish have been surrounded, the purse line is hauled for pursing/closing the bottom of the net. Then, the two wings are pulled on board at the same time and the fish concentrate in the central bunt. Finally, the catch is taken from the bunt, alongside the boat, by using a scoop net.

Vessels using ring nets are usually small and simple in relation to the equipment, and their length ranges between 12 to 24 meters length. All small/medium pelagic fish are targeted by this gear.

The potential negative impact may come from occasional bycatch/discards effects (undersize specimens, non-marketable specimens, non-target species, etc

## **Surrounding nets**

A surrounding net has large netting walls set for surrounding aggregated fish, both from the sides and from underneath, thus preventing them from escaping by diving downwards. Apart from a few exceptions, these are surface nets. The netting wall is framed by lines: a floatline top and leadline at the bottom.

According to the type of surrounding net gear, specific equipment may be required, the main requirement being some facility for manoeuvring large to very large nets.

Vessels using surrounding nets can be included in the size ranging from <12 to >45 meters length.

Surrounding nets are the most important and most effective gears to catch aggregated pelagic species, including small tunas.

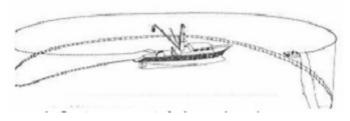
The increasing practice of encircling floating objects, including FADs, increases the capture of juvenile and immature fish aggregating around such devices.

# **Purse seines**

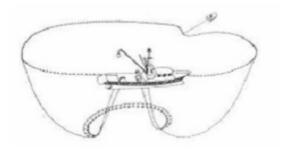
The purse seine fishing consists of encircling the school of fish located with a closing net which can be progressively reduced in volume. This technique was described by Neely (1962). The purse seines have a length between 800 m to over 1400 m and a drop of 60m to more than 200 m. The purse seines are made with a large single-panel multi-mesh size net, with a float rope and a foot rope. The foot rope has a steel wire running through the pursing rings, by means of which the bottom of the net is closed. The purse seiners used to catch tuna and tuna-like species are vessels with a length ranging from 15 to more than 40m and have a storage capacity between 18 and more than 350 tons. The power of their diesel engines varies from 300 to more than 2 000 hp. Vessels are equipped with a hydraulic crane with a multi-articulated and telescopic arm for loading the nets. A power block motor pulley is also installed on the crane.

The purse seiner circles the school of fish and eventually returns to the position of the skiff where it is recovered at the extremity of the net. Once circled, the purse line is hauled and this closes the net. The purse seine then forms an immense pocket with the bottom situated at around 70 - 90 m in depth. The skiff keeps the vessel outside of the net during its recovery and then fish concentrated in the pocked are loaded.

Purse seine fishery is the most diffused technique for catching tuna and it is used also for small tunas in some areas.



a – Launching the skiff and encirclement of the school



b – Closing the net and formation of the purse



c – Loading the content

Figure 33 – Various phases in the deployment of a purse seine

# Pelagic trawl

The pelagic trawl (or midwater trawl) is a sort of long cone-shaped net, with a central bunt and two lateral wings, trawled by a powerful vessel in mid-water, at various depths. This net can be towed by one vessel or by two vessels working together (pair trawl).

Information about this fishery targeting small tunas in the Mediterranean and in the Black Sea is very limited. The small tunas are among the target catches of the pelagic trawling, which is mostly directed to schooling pelagic species (i.e.: mackerels, clupeids, etc.).

# Trap nets

A relevant fishing method for tuna and tuna-like species, used since ancient times by the Phoenicians, Greeks, Romans and other ethnic groups, lies in the construction and operation of tuna traps. The first Mediterranean traps appear around 3 000–4 000 years ago (Fromentin *et al*, 2000) and, since the XV century, the most favourable locations along the migration routes of tuna have been well exploited throughout the Mediterranean Sea.

A tuna trap is a fixed passive gear that intercepts tuna and tuna-like species when swimming towards spawning or feeding grounds. Each surface net is provided with a float rope and heavily anchored by means of rope of about three times in length the bottom depth. The foot rope is equipped with lead, stones or iron chains, or various anchors attached along the lower edge of the net, thus maintaining ground contact. It is a net barrier going from close to the shore to off-shore at sea, sometimes for several miles. In the middle a succession of nets allowing the fish to concentrate in the last one called "chamber of death" or "copo". This chamber differs from the others because it has a horizontal net floor. The size of the mesh varies according to different parts of the trap net, it is about 50 cm for the land-side net and decreases progressively to reach 20 cm or less in the last chamber.

Dieuzeide and Novella (1953), defined the trap as follows: "if one does not take into account all its accessories, the trap-net looks like a massive box without bottom and cover. The upper part appears on the surface of the sea level and the lower part adapts to sea bottom. The sides are formed by vertical nets. The box is divided by transversal nets placed vertically in a certain number of compartments and chambers with different name in which the tuna is retained".

The trap is an obstacle for the tuna swimming along their course, they try to avoid it and get entrapped in the chambers. When there are enough fish in the last chambers, the fishers erect the dam, circle the fish and lead it towards the chamber of death. When all the fish are supposed to be in this last chamber, the upper bolt rope of the net is lifted and the bottom of the net is slowly lifted by fishermen. Once the bottom is almost on the surface the "Mattanza" (or "Matanza" in Spanish) takes place. It consists of loading, manually or with the aid of long-poled hooks, the fish on board the vessels set around the last chamber. The hauling is repeated once there is a suitable number of fish again and good weather conditions.

From an ecological point of view, the trap-net is an excellent example of an ecological fishing method for the following reasons:

- 1) it is a passive gear which does not increase its fishing effort over time;
- 2) it works in a limited period, 2 to 6 months;
- 3) its efficiency depends strongly on the weather conditions;
- 4) it has very low impact on bycatch species;
- 5) it allows the operators to release undesired species alive;
- 6) it allows for scientific tagging experiments on fish of various sizes;
- 7) it has a very limited environmental impact on the sea-bed.

In historical times there were hundreds of tuna traps set annually along all the Mediterranean coasts and even in the Black Sea. In Sicily alone there were more than 50 coastal tuna traps. Now the number of tuna traps has dramatically decreased, reaching its minimum level in the last centuries with a total of only thirteen active plants: one in Spain, one in Morocco, five in Italy, four in the Libyan Arab Jamahiriya and two in Turkey. The replacement of trap-nets by other techniques such as purse seine, longlines, etc. which are a less expensive method and which require a much smaller crew have probably contributed to the decline of the traps (Farrugio, 1981; Addis *et al.*, 1997; Doumenge, 1998; Hattour, 2004, 2005). The increase in coastal traffic and pollution have certainly decreased the traps' efficiency.

Some of the remaining tuna traps mostly catch bluefin tuna, while a few are specialized in catching small tunas and other pelagic fish species. Among these the most famous is the tuna trap ("tonnarella") of Camogli, in the Ligurian Sea.

In **Spain** four traps are located in the Atlantic area in the south west part of the Iberian peninsula (Conil, Barbate, Zahara and Tarifa). All these traps target both bluefin and tuna-like species during their genetic migration towards spawning grounds. Only one trap (Ceuta) is located in the Mediterranean Sea. Only the traps located in Barbate and Ceuta catch tuna and tuna-like fish during feeding migration. In **Morocco**, fifteen traps are still set along the two maritime coasts (ICCAT, 2007). Fourteen are in the Atlantic and one is in the Mediterranean (Principé). These traps deal with different phases in the migration of tunas, the Atlantic traps are drawn from April to June, targeting genetic tunas, while Mediterranean one targets fish during both genetic and trophic migration; it is drawn during a more extended period, from April to October. In **Tunisia**, where trap-net fishing has been practiced since Phoenician times (Plusquellec, 1956), there are no more active plants. The last two traps (Sidi Daud and Kuriat) ceased fishing in 2002. In the **Libyan Arab Jamahiriya**, there are the last four trap-nets (Gazira, Zreg, Zeletin and Garbulli), and they mostly target large tunas. In **Italy**, five trap-nets are still active: Isola Piana, Cala Vinagra, Porto Paglia, Favignana and Camogli; the last one only targets fish species other than bluefin tuna.

The tuna traps along the Mediterranean coasts catch several species other than the bluefin tuna, particularly swordfish and small tunas, like little tunny (*Euthynnus alletteratus*), Atlantic bonito (*Sarda sarda*) and frigate tuna (*Auxis rochei*), among others of minor importance.

# **Drifting gillnets**

Drifting gillnets or driftnets consist of a string of gillnets kept more or less vertical by floats on the upper line (head-rope) and weights on the lower line (ground-rope); the hanging ratio is variable, depending on the target species. These nets drift with the currents, usually near the surface or in midwater; sometimes linked to the operating vessel by a rope. Mesh size, thickness and material

(polyamide multifilament or nylon monofilament) of the net tissue also depends on the target species. The method of capture is by gilling or entangling (Figure 34) and driftnets are considered highly size-selective for the target species. The most frequently reported length range is from 500 to more than 8 000 m; the drop is between 12 and 30 m.

Net haulers are usually employed for setting and hauling driftnets. The drifter capstan on the forepart of the vessel is typical for driftnet vessels. In some countries mostnets are usually hauled by hand.

The driftnets are generally deployed at night, so that catch can be gathered early in the morning; twilight and sun rise are the ideal moments for a good catch. These nets are set up in a zig-zag manner, in the direction of the wind, taking into account the main direction of the current. This drifting barrier is invisible at night for most of the marine animals and this is why catches decrease according to the intensity of the moonlight. The CPUE depends upon the moon phase, the currents, the weather conditions, the main target species, and the ability of the fishers.

In the Mediterranean, as in the other areas, this fishing gear targets pelagic fish. Various types of drifting nets target small pelagic fish (mackerels, bogues, sardines, etc.), small tuna species (i.e.: Auxis spp., Sarda sarda, Euthynnus alletteratus) or specifically swordfish or albacore. The traditional driftnet fishing activity for large and medium pelagic species usually takes place from late April to the first part of August, but other driftnet fisheries are active for a longer period of the year and particularly in autumn for the small tunas.

The major problem for the use of this gear in the Mediterranean has been caused by the bycatch of some protected species (marine mammals and turtles) in the driftnet fishery for swordfish. As a consequence, several regulations have been issued by the competent authorities (EC, ICCAT, GFCM and coastal States), banning this fishery for almost the all of the Mediterranean and Black Sea countries.

The very large number of driftnet vessels existing in the eighties and nineties were gradually dismissed or converted to other fishing activities. In spite of the existing legislation, several hundred driftnet vessels are still active in the Mediterranean Sea (RAC/SPA, 2003), illegally targeting mostly swordfish but also small tuna species.

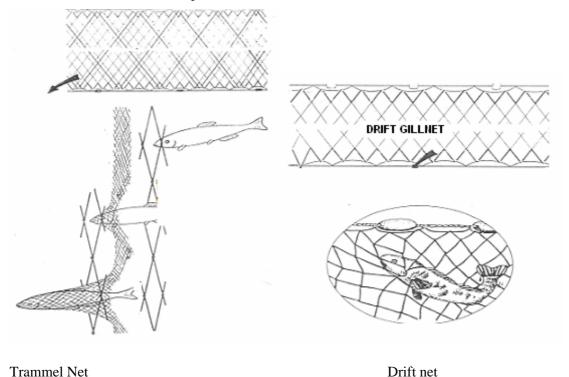


Figure 34 – Trammel and driftnet tecnique to catch a fish. The driftnets are also eble to entangle the fish, due to the type of tissue and the setting strategies

# 3.2 The exploitation of small tunas in the Mediterranean and the Black Sea

#### 3.2.1 Introduction

The small tunas (little tunny, Atlantic bonito, bullet tuna, etc.) are essentially exploited by the small scale fisheries but also by bigger vessels or tuna traps. For the purpose of this chapter it was decided only to use the fishery statistics provided by the FAO for all the Mediterranean and Black Sea Countries. This choice is motivated by the fact that not all the Countries are members of the ICCAT or of GFCM and therefore it is supposed that the FAO statistics should cover the whole area. The recent data from Lebanon have been provided directly for this report.

Of course, it is well known that some discrepancies already exist among the various databases (FAO, GFCM, ICCAT, EUROSTAT), as reported in paragraph 4.0, but this fact cannot be solved or analysed in a short time, because it was in all probability caused by various factors and for some of them the solution not immediate.

The main problem is related to the confusion existing with the common names in some countries, where some of them refer to several species together, while others have the same name in different countries, but refer to different species. Furthermore, several species are sometimes landed or marketed together, making it extremely difficult to isolate the landing or catch data for each species.

This is the rationale behind the category "small tunas" or Thunnini (TUN) in some statistics; the problems which exist for *Auxis rochei* and *Auxis thazard* is another point and the ICCAT had issued the category FRZ for the two species combined or for catches belonging to the genus *Auxis* but without a clear classification.

# 3.2.2 Catch data and trends

The historical landings of small tuna are given in Tables 14 and 15, and in Figures 35 and 36. The reported total landings of all species combined increased from about 15 000 tonnes in 1950 to nearly 55 000 tonnes in 1957. Reported landings remained very variable until 1972 followed by a decline until 1978 then growth remained relatively stable at a mean value of approximately 25 000 tonnes.

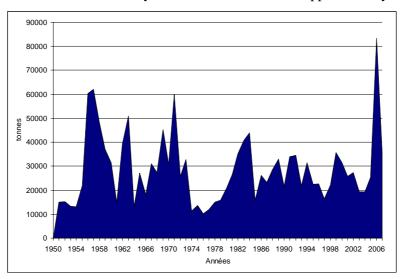


Figure 35 – Declared catches of small tunas combined in the study area from 1950 to 2006

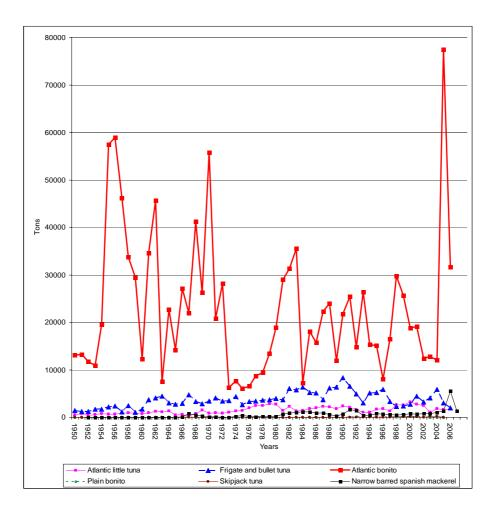


Figure 36 – Declared catches of small tunas by species in the study area from 1950 to 2006 (source FAO)

An exceptional landing was observed in 2005, due to an important declaration of catch data by Turkey. This resulted in a total declared catch of 83 386 tonnes in 2005, which is the highest value reported since 1950. Taking into account the fact than several countries are not reporting their catches and that the under-declaration is a logical consequence of scattered landings and the great difficulties in collecting good statistics, it is reasonable to suppose that total catches might be at a level of about 150 000 tons in some years.

The relative importance of those small tuna fisheries in the Mediterranean Sea officially accounts for about 25 percent of total reported catches of tuna and tuna-like species. Nevertheless, it is repeatedly noted by ICCAT/SCRS that uncertainties remain regarding the accuracy of reported landings in all Mediterranean and Black Sea countries.

Along with the uncertainties in total landings, as has already been mentioned in this study, further confusion exists for the species which make up these catches.

According to reported catches, the Atlantic bonito (*Sarda sarda*) constitutes the most important species landed by the Mediterranean and Black Sea countries with a percentage that varies between 55 percent and 96.5 percent of all small tunas combined. The bullet tuna, *Auxis rochei*, (together with catches reported as frigate tuna, *Auxis thazard*) is the second most important "species", showing a proportion varying from 2 percent to 32.7 percent of total catches. It should be noted that catches of *Auxis* spp. are known to occur in all Mediterranean countries, either as a target species for artisanal or recreational fishermen or as bycatch in several fisheries; as a consequence, it is reasonable to assume that the reported catches of *Auxis* spp. are greatly underestimated.

Table 14 – Catches of small tunas declared by country in the Mediterranean and in the Black Seas from 1950 to 2006. Catches in 2006 are incomplete (Source FAO)

	Euthynnys alletteratus	Auxis rochei & Auxis thazard	Sarda sarda	Orcynopsis unicolor	Katsuwonus pelamis	Thunnini	
	Little tunny	Bullet tuna & Frigate tuna	Atlantic bonito	Dogtooth tuna	Skipjack tuna	Other tunas	
Year	LTA	FRZ	BON	DOT	SKJ	TUN	TOTAL
1950	456	1451	13083	0			14990
1951	751	1224	13313	0			15288
1952	414	1212	11727	0			13353
1953	544	1694	10895	0			13133
1954	730	1689	19536	0			21955
1955	656	2172	57407	0			60235
1956	694	2392	58978	0			62064
1957	822	1132	46127	0			48081
1958	947	2500	33722	0			37169
1959	811	1072	29522	0			31405
1960	713 924	1723	12330	0		0	14766
1961		3703	34559				39186
1962	1231	4090 4490	45710	0			51031
1963 1964	1118 1348	2994	7526 22735	0			13134 27177
1964	1348	2994 2791	14188	1	0		18222
	527	2791	27101	1	0		31061
1966 1967	238	2932 4761	27101	48	0	300	27359
1968	768	3278	41206	40		100	45357
1969	1535	2886	26268	3			30792
1970	899	3366	55712	3			59980
1971	918	4095	20738	7	2	31	25791
1972	881	3445	28182	,			32736
1973	1061	3549	6282	3			11238
1974	1304	4388	7710	7	0		13592
1975	1386	2644	6038	Ó			10214
1976	2028	3290	6499	0			11960
1977	2499	3409	8699	135		236	14979
1978	2497	3567	9419	153	0	210	15846
1979	2870	3707	13486	28	11	690	20792
1980	2774	3952	18870	0	0	879	26475
1981	1446	3678	29019	0	0	1067	35210
1982	2281	6043	31242	0	0	1152	40718
1983	1361	5820	35545	0	2	1167	43895
1984	1450	6337	7222	0	10	880	15899
1985	1840	5240	18128	9	13	912	26142
1986	1966	5077	15719	1	2	527	23292
1987	2244	3740	22320			256	28599
1988	2205	6126	23987	8		681	33007
1989	1835	6387	11954				21760
1990	2417	8360	21786	37	0	1393	33993
1991	2123	6571	25436	101	0		34636
1992	1566	4901	14793	176	0		21899
1993	1066	3027	26345	252	2		31462
1994	1005	5123	15382	176			22374
1995	1694	5205	15071	115			22664
1996	1838	5909	8054	132	9		16422
1997	1349	3324	16521	227	4		21976
1998	2623	2297	29763	130			35727
1999	2586	2334	25655	217	53		31490
2000	3228	2763	18760	145	90		25731
2001	2753	4473	19154	154		724	27335
2002	2445	3222	12393	137	37	1015	19249
2003	1078	4038	12826	23	157	1288	19410
2004	1764	5832	12031	8		5540	25356
2005	1567	3029	77460	5	29	1296	83386
2006	1660	1960	31651				35271

As indicated by the proportion of reported catches, the little tunny, *Euthynnus alletteratus*, accounts for catches varying from 0.5 percent to 17.16 percent of the total. The plain bonito (*Orcynopsis unicolor*) and the skipjack tuna (*Katsuwonus pelamis*) each represent from 0 to about 1 percent of the total catches declared to FAO; for these last two species, it would be worthwhile to analyse the quality of the data in greater depth, in order to understand how far a possible misidentification of catches in some areas might affect the statistics.

Other small tuna species such as the Wahoo (*Acanthocybium solandri*), the West African Spanish mackerel (*Scomberomorus tritor*), but also the improbable king mackerel (*Scomberomorus cavalla*), the Dogtooth tuna (*Gymnosarda unicolor*) and the black skipjack (*Euthynnus lineatus*) are mentioned in Mediterranean and Black Sea waters among the small tunas and tuna-like fishes. No information related to landings is available for this study.

The narrow-barred Spanish mackerel (*Scomberomorus commerson*) is a Lessepsian fish. Four countries, Egypt, Israel, Lebanon and Algeria, have declared some landings of this species to FAO since 1964.

# Atlantic bonito, Sarda sarda

The reported catches in the Mediterranean and Black Seas for the period 1950 to 2005 fluctuated between a minimum of 6 083 to a maximum of 77 460 metric tons per year. 2005 catches were exceptionally high, reaching almost 77 460 tonnes, mostly related to the catches reported by Turkey, which alone account for 70 797 tonnes, obtained from the Eastern Mediterranean and the Black Seas combined (FAO, 2007) (Figure 37 and Table 14).

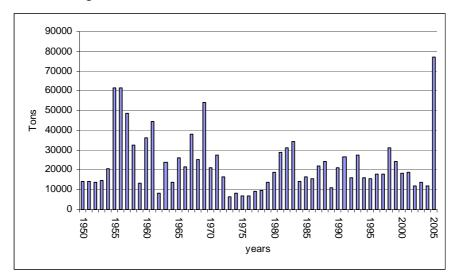


Figure 37 – Declared catches of bonito in the study area from 1950 to 2005 (source FAO)

According to the data, it would appear possible to identify periodic cycles for the fishery of this species over the last 55 years. A detailed analysis is necessary to define and understand these cycles better, and how they are linked to natural (environmental) factors or to other possible variables (fishery factors), or to several factors combined.

According to the catch data in the Mediterranean and Black Seas in the last decade, Turkey is the most important producer of Atlantic bonito with about 17 500 tonnes (96.5 percent in Black Sea), followed by Italy (1 907 tonnes), Greece (1 550 tonnes) and Morocco (1 500 tonnes) (Figure 38, Table 16).

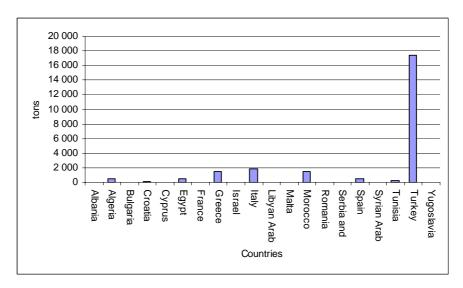


Figure 38 – Mean declared catches of Atlantic bonito by country in the study area from 1996 to 2005 (source FAO)

## Auxids (bullet tuna and frigate tuna), Auxis rochei and Auxis thazard

The catch of Auxidae reported to FAO, taking into account the caution and the uncertainties mentioned in paragraph 3.2.2, is in the order of 1 000 to 2 000 tonnes per year from 1950 to 1960, after which it increased, reaching about 9 500 tonnes in 1990. Since then, the catch statistics show a decreasing tendency, reaching an average of about 4 000 tonnes. Only the catches in the year 2004 constitute an exception, with total nominal catches of about 11 000 tonnes, because of the reported Egyptian catches (Figure 39).

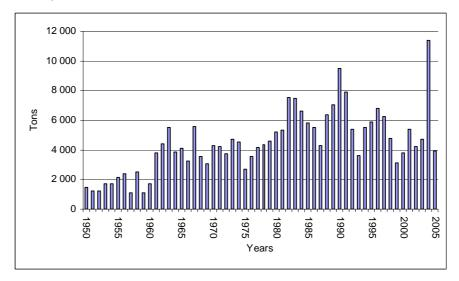


Figure 39 – Declared catches of frigate and bullet tuna in the study area from 1950 to 2005 (source FAO)

From the available data the identification of periodic cycles for the fishery of these species over the last 55 years would also seem possible.

According to the catch data from the Mediterranean and the Black Seas in the last decade, Morocco is the most important producer with approximately 1 433 tonnes, followed by Spain (829 tonnes), Egypt (802) and then Italy and Tunisia (with slightly more than 600 tonnes each) (Table 17, Figure 40).

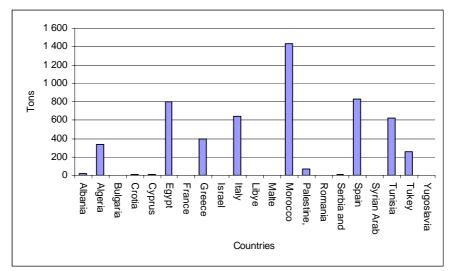


Figure 40 – Mean declared catches of frigate and bullet tuna combined by country in the study area from 1996 to 2005 (source FAO)

## Little tunny, Euthynnus alletteratus

During the historical period considered (1950 to 2006), the reported catches of little tunny varied enormously (Table 14). There are three main phases: (i) 1950–1975 with a maximum of 1 250 tonnes and an average of 625 tonnes; (ii) 1975–1995 with a maximum of 2 250 tonnes and an average of 1 100 tonnes and (iii) 1995–2005 with a maximum of 5 500 tonnes and an average of 2 500 tonnes. (Figure 41).

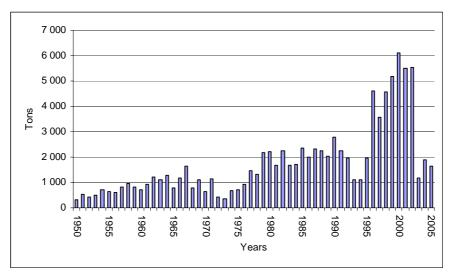


Figure 41 – Declared catches of Atlantic little tuna in the study area from 1950 to 2005 (source FAO)

According to the data, as with the species mentioned in the previous paragraphs, it seems that it should be possible to identify periodic cycles for the fishery of this species over the last 55 years, which is longer than for other small tuna species.

According to the catch averages in the Mediterranean and the Black Seas in the last decade, the largest catches have been declared by EC-France (1 636 tonnes), followed by Tunisia (835 tonnes), Turkey (457 tonnes) and Algeria (327 tonnes) (Table 18, Figure 42). These catches need to be investigated in greater depth, due to the possible misidentification of species, particularly in the Southern Mediterranean countries.

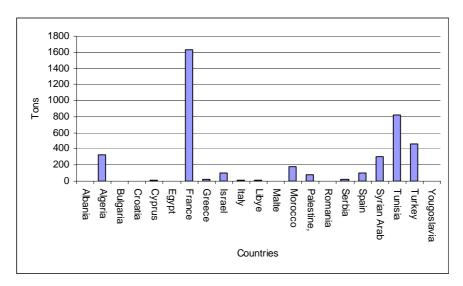


Figure 42 – Mean declared catches of little tunny by country in the study area from 1996 to 2005 (source FAO)

# Narrow-barred Spanish mackerel, Scomberomorus commerson

During the historical period considered (1950 to 2006), the reported catches of narrow-barred Spanish mackerel varied from 31 to 1 340 tonnes with an increasing trend (Figure 43).

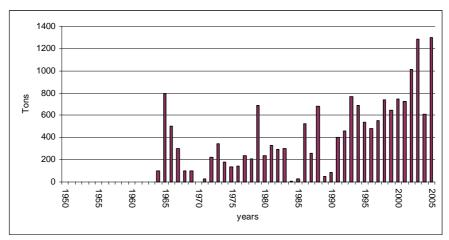


Figure 43 – Declared catches of narrow-barred Spanish mackerel in the study area from 1950 to 2005 (Source FAO)

Among all Mediterranean countries, only three declare their catches of this species (Algeria, Egypt, and Israel). New, unpublished information from Lebanon, provided for the purposes of this report, gives a rough idea about the catch of this species, with about 30 tonnes declared in 2007.

According to the catch averages in the Mediterranean in the last decade, the largest catches have been declared by Algeria (499 tonnes), followed by Egypt with (309 tonnes). Israel has not declared any catch since 1992. (Table 19, Figure 44).

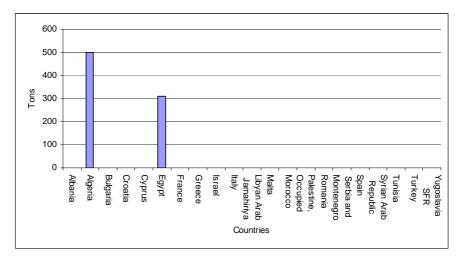


Figure 44 – Mean declared catches of narrow-barred Spanish mackerel by country in the study area from 1996 to 2005 (source FAO)

# Plain bonito, Orcynopsis unicolor

On the basis of the available information, it seems there is no fishery directly targeting this species. Some catches are taken incidentally in Morocco, Algeria and Tunisia (Figure 46). The estimated Mediterranean catch from 1965 (first declared catch) to 2005 fluctuated between 1 and 252 tonnes (Table 20, Figure 45).

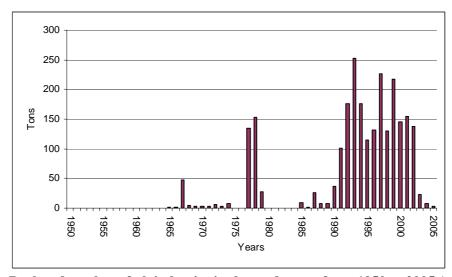


Figure 45 – Declared catches of plain bonito in the study area from 1950 to 2005 (source FAO)

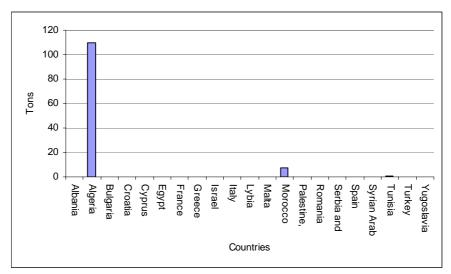


Figure 46 – Mean declared catches of plain bonito by country in the study area from 1996 to 2005 (source FAO)

# Skipjack tuna, Katsuwonus pelamis

The FAO catch statistics for skipjack tuna in the Mediterranean and Black Sea area have only existed since 1968 (Table 14). The catches were in the order of 1 to 13 tonnes until 1994, then they increased abruptly from 40 to 181.5 tonnes until 2005 (Figure 47).

According to the catch averages in the Mediterranean in the last decade, the largest catches have been declared by Algeria (38 tonnes), followed by EC-Greece (20 tonnes), Italy (8 tonnes), EC-France (7 tonnes) and then EC-Spain and Morocco (with about 4 tonnes each) (Table 21, Figure 48).

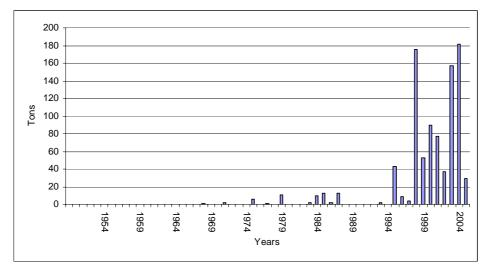


Figure 47 – Declared catches of skipjack tuna in the study area from 1950 to 2005 (source FAO)

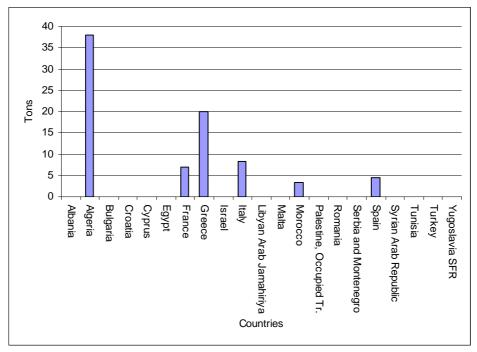


Figure 48 – Mean declared catches of skipjack tuna by country in the study area from 1996 to 2005 (source FAO)

### Discussion on catches of small tunas in the Mediterranean and Black Seas

Small tuna catches in the Mediterranean and Black Seas show strong interannual variations, with some periodic cycles, for all the interval covered by the FAO statistics (1950–2005). Their average landings (31 600 tonnes) for the most recent period 2000–2005, in which statistics are almost complete, represent 2.1 percent of the halieutic production in the Mediterranean and Black Seas for the same period (1 478 630 tonnes). For the whole time series, landings vary from about 11 000 tonnes to 83 000 tonnes. Efforts to improve the quality of statistics have been strongly recommended by the scientific committees of the ICCAT (SCRS) and the GFCM (SAC).

Among all the species reported in the Mediterranean and Black Seas, namely little tunny (*Euthynnus alletteratus*), Atlantic bonito (*Sarda sarda*), bullet tuna (*Auxis rochei*), frigate tuna (*Auxis thazard*), plain bonito (*Orcynopsis unicolor*), wahoo (*Acanthocybium solandri*), West African Spanish mackerel (*Scomberomorus tritor*), and narrow-barred Spanish mackerel (*Scomberomorus commerson*), some species constitute the bulk of the reported catches, namely the Atlantic bonito, the little tunny and the bullet tuna, taking into consideration the questionable catches of what is declared as frigate tuna.

Three species are vagrant and they are sometimes reported in the Mediterranean: wahoo (Acanthocybium solandri), West African Spanish mackerel (Scomberomorus tritor), and narrow-barred Spanish mackerel (Scomberomorus commerson). Some other species appears in some fishery statistics, but their very uncertain presence might be due to misidentification: king mackerel (Scomberomorus cavalla); dogtooth tuna (Gymnosarda unicolor), and black skipjack (Euthynnus lineatus).

The scientific community should intensify its efforts either to improve the existing statistics or the precise classification by species while also trying to obtain reliable correction factors to disentangle the category of "unidentified small tunas" which features in several data records.

Better statistics are necessary to understand the real situation in the Mediterranean and the Black Seas, in order to read the graphs more accurately and detect possible periodic cycles for each species. The lack of catch declaration in some countries is a problem that should be specifically addressed in the short term, because it is reasonable to assume that catches of small tunas take place in all the countries in the study area.

Table 15 – FAO catch statistics of small tunas declared by country in the Mediterranean and Black Seas from 1985 to 2006

Country	1985	1986	1987	1988	1989	1990	1991	1992	1993	1994	1995	1996	1997	1998	1999	2000	2001	2002	2003	2004	2005
Albania	0	0	0	0	0	0	0	0	0	0	1	2	0	12	30	25	30	24	4	2	23
Algeria	880	459	203	625	1528	1307	1044	1305	1512	1336	1380	1187	1208	1493	1469	1348	1209	1354	1434	1158	1238
Bulgaria	1	0	13	0	0	17	15	12	8	0	25	33	16	51	20	35	49	0	23	18	56
Croatia	0	0	0	0	0	0	0	152	284	107	217	194	196	186	120	120	54	28	30	32	102
Cyprus	32	13	25	41	20	23	25	21	11	23	10	19	30	19	16	33	13	10	10	6	4
Egypt	62	68	35	17	358	598	574	518	640	648	697	985	725	724	1442	1128	1072	1416	784	706	963
France	0	0	0	10	0	1	18	9	6	0	1	0	0	0	0	0	28	49	47	35	8
Greece	2740	2427	3248	2654	3934	3934	4090	4090	4090	2981	3516	3178	2985	945	2135	2110	1675	1672	1886	1646	1682
Israel	259	284	273	135	124	129	108	126	119	119	215	119	103	73	90	113	70	40	76	189	89
Italy	2781	2781	3054	2851	1878	1738	1519	1593	2041	2359	2947	2462	5079	2375	2053	1331	1381	1215	3607	3900	2273
Libyan Arab Jamahiriya	0	0	0	0	0	0	0	111	110	0	0	0	45	52	0	5	4	4	0	0	0
Malta	1	13	5	8	18	21	28	12	18	9	10	8	16	8	5	2	7	4	5	9	9
Morocco	127	229	344	939	1212	2574	1372	1676	211	1842	725	1762	615	1200	821	889	270	695	353	413	99
Romania	0	0	0	0	0	0	0	0	0	0	0	0	0	0	0	0	0	0	0	0	0
Serbia and Montenegro	0	0	0	0	0	0	0	12	31	23	43	38	36	38	39	41	42	40	47	42	42
Spain	3104	2289	682	3636	3190	3697	2912	1438	848	1468	2119	3004	1241	835	1102	1374	1292	996	1039	1348	897
Syrian Arab Republic	95	73	121	99	121	127	110	156	161	156	155	270	350	417	390	370	370	330	280	114	114
Tunisia	2290	2632	2909	3096	2648	3586	2633	1342	1054	522	1123	397	970	2061	2147	2996	4519	3004	2497	3645	2166
Turkey	12809	11426	17333	18133	5008	14737	19645	8863	19548	10093	8944	10284	7810	24500	18966	13066	14526	7352	5999	6553	72324
The former Yugoslav Republic of Macedonia	49	71	78	82	144	111	138	0	0	0	0	0	0	0	0	0	0	0	0	0	0
Small tuna	25230	22765	28323	32326	20183	32600	34231	21436	30692	21686	22128	23545	21425	34989	30845	24986	26611	18233	18121	19816	82089
Narrow-barred Spanish mackerel	32	527	256	681	49	86	405	463	770	688	536	480	551	738	645	745	724	1015	1288	609	1296
Total ST	25262	23292	28579	33007	20232	32686	34636	21899	31462	22374	22664	24025	21976	35727	31490	25731	27335	19248	19409	20425	83385

Table 16 – FAO catch statistics of Atlantic bonito (Sarda sarda) declared by country in the Mediterranean and Black Seas from 1985 to 2006

Country	1985	1986	1987	1988	1989	1990	1991	1992	1993	1994	1995	1996	1997	1998	1999	2000	2001	2002	2003	2004	2005
Albania	0	0	0	0	0	0	0	0	0	0	1	2	0	12	30	25	30	24	4	2	23
Algeria	880	459	203	625	1 528	1 307	261	315	471	418	506	277	357	511	475	405	350	597	839	609	575
Bulgaria	1	2	13	0	3	17	15	12	8	0	25	33	16	51	20	35	49	0	23	18	56
Croatia	0	0	0	0	0	0	0	128	230	70	182	159	171	158	120	120	54	28	30	32	102
Cyprus	0	0	0	0	0	0	0	0	0	0	0	0	0	0	0	14	0	0	0	0	0
Egypt	62	68	35	17	358	598	574	518	640	648	697	985	725	724	1 442	1 128	1 072	1 416	784	706	963
France	0	0 0	0 <i>0</i>	10	0	1	10	5	6	0	0	0	0	0	0	0	28	27	22	15	6
Greece	1321	1027	1848	1258	2534	2534	2690	2690	2690	1581	2116	1752	1559	945	2135	1914	1550	1420	1539	1321	1390
Israel	100	0	0	0	0	0	0	0	0	0	0	0	0	0	0	0	0	0	0	0	0
Italy	1437	1437	2148	2242	1369	1244	1087	1288	1662	1828	1512	2233	4580	2121	1614	1116	1006	944	2091	2009	1356
Libyan Arab Jamahiriya	0	0	0	0	0	0	0	71	70	0	0	0	0	0	0	0	0	0	0	0	0
Malta	0	0	0	0	0	0	0	0	0	0	0	2	7	2	2	1	1	0	0	1	1
Morocco	325	302	368	697	594	561	863	1099	1271	677	736	961	1304	1596	1510	2278	1705	2080	1013	1067	1449
Romania	32	92	3	255	136	8	212	84	0	0	0	0	0	0	0	0	0	0	0	0	0
Serbia and Montenegro	0	0	0	0	0	0	0	1	3	2	6	10	12	12	14	17	17	16	18	16	16
Spain	1 045	729	51	962	609	712	686	228	200	344	632	690	628	333	433	342	349	461	544	272	471
Syrian Arab Republic																					
Tunisia	482	504	500	600	422	488	305	643	792	305	413	560	611	855	1 350	1 528	1 183	1 112	848	1 251	1 666
Turkey	12809	11426	17333	18133	5008	14737	19645	8863	19548	10093	8944	10284	7810	24000	17900	12000	13460	6286	5999	5701	70797
The former Yugoslav Republic of Macedonia	34	38	62	36	98	79	94	0	0	0	0	0	0	0	0	0	0	0	0	0	0
Total	16603	15580	22064	24235	11131	20979	26442	15945	27591	15966	15770	17948	17780	31320	24253	18267	18599	11883	13754	11769	77205

Table 17 – FAO catch statistics of bullet tuna and frigate tuna (*Auxis rochei* and *Auxis thazard*) declared by country in the Mediterranean and Black Seas from 1985 to 2006

Country	1985	1986	1987	1988	1989	1990	1991	1992	1993	1994	1995	1996	1997	1998	1999	2000	2001	2002	2003	2004	2005
Albania	0	0	0	0	0	0	0	0	0	0	1	2	0	12	30	25	30	24	4	2	23
Algeria	0	0	0	0	0	0	174	270	348	306	230	237	179	299	173	225	230	481	588	391	547
Bulgaria	0	0	0	0	0	0	0	0	0	0	0	0	0	0	0	0	0	0	0	0	0
Crotia	0	0	0	0	0	0	0	21	52	22	28	26	16	12	0 0	0	0	0	0	0	0
Cyprus	32	13	25	41	20	23	25	21	11	23	10	19	30	19	16	19	13	10	10	6	4
Egypt	32	68	53	16	49	86	144	112	299	270	30	203	194	227	170	340	374	418	449	4931	721
France	0	0	0	0	0	0	8	4	0	0	1	0	0	0	0	0	0	0	0	0	0
Greece	1419	1400	1400	1400	1400	1400	1400	1400	1400	1400	1400	1426	1426	0	0	196	125	120	246	226	180
Israel	100	0	0	0	0	0	0	0	0	0	0	0	0	0	0	0	0	0	0	0	0
Italy	1344	1344	906	609	509	494	432	305	379	531	1435	229	499	254	439	215	375	251	1463	1819	866
Libyan Arab Jamahiriya	0	0	0	0	0	0	0	0	0	0	0	0	0	0	0	0	0	0	0	0	0
Malte	1	13	5	8	18	21	20	11	10	1	2	3	6	6	3	1	1	0 0	2	8	4
Morocco	472	477	643	1005	1776	3497	2420	1976	444	1848	1266	2216	3176	3277	1176	1345	674	1062	430	868	111
Palestine	0	0	0	0	0	0	0	0	0	0	0	90	59	61	70	70	70	129	38	57	93
Romania	0	51	15	0	0	0	0	0	0	0	0	0	0	0	0	0	0	0	0	0	0
Serbia and Montenegro	0	0	0	0	0	0	0	1	0 0	0 0	2	6	6	6	7	8	9	8	9	9	9
Spain	2047	1555	631	2669	2581	2985	2226	1210	648	1124	1472	2296	604	487	669	1024	861	493	495	1009	352
Syrian Arab Republic	0	0	0	0	0	0	0	0	0	0	0	0	0	0	0	0	0	0	0	0	0
Tunisia	367	538	606	588	660	985	985	35	20	13	14	13	26	93	45	15	2300	932	989	1760	1
Tukey	0	0	0	0	0	0	0	0	0	0	0	0	0	0	316	316	316	316	0	284	1020
The former Yugoslav Republic of Macedonia	14	32	14	41	42	23	37	0	0	0	0	0	0	0	0	0	0	0	0	0	0
Total	5828	5491	4298	6377	7055	9514	7871	5366	3611	5538	5891	6766	6221	4753	3114	3799	5378	4244	4723	11370	3931

Table 18 – FAO catch statistics of little tunny (*Euthynnus alletteratus*) declared by country in the Mediterranean and Black Sea zone from 1985 to 2006

Country	1985	1986	1987	1988	1989	1990	1991	1992	1993	1994	1995	1996	1997	1998	1999	2000	2001	2002	2003	2004	2005
Albania	0	0	0	0	0	0	0	0	0	0	0	0	0	0	0	0	0	0	0	0	0
Algeria	0	0	0	0	0	0	522	585	495	459	552	554	448	384	562	494	407	148	7	158	116
Bulgaria	0	0	0	0	0	0	0	0	0	0	0	0	0	0	0	0	0	0	0	0	0
Croatia	0	0	0	0	0	0	0	3	2	15	7	9	9	16	0	0	0	0	0	0	0
Cyprus	32	13	25	41	20	23	25	21	11	23	10	19	30	19	16	19	13	10	10	6	4
Egypt	0	0	0	0	0	0	0	0	0	0	0	0	0	0	0	0	0	0	0	0	0
France	0	0	0	0	195	0	74	13	8	54	59	2109	1981	1731	2438	2702	2681	2684	0	10	27
Greece	0	0	0	0	0	0	0	0	0	0	0	0	0	0	0	0	0	132	0	0	112
Israel	335	284	273	135	124	129	108	126	119	119	215	119	103	73	90	113	70	40	76	189	89
Italy	0	0	0	0	0	0	0	0	0	0	0	0	0	0	0	0	0	16	24	38	34
Libyan Arab Jamahiriya	0	0	0	0	0	0	0	0	0	0	0	0	45	52	0	5	4	4	0	0	0
Malte	0	0	0	0	0	0	8	1	8	8	8	3	3	0	0	0	5	4	3	0	4
Morocco	447	47	108	61	14	383	57	370	44	43	231	588	196	203	75	101	87	311	77	91	42
Palestine	0	0	0	0	0	0	0	0	0	0	0	90	59	61	70	70	70	129	38	57	93
Romania	0	0	0	0	0	0	0	0	0	0	0	0	0	0	0	0	0	0	0	0	0
Serbia montenegro	0	0	0	0	0	0	0	10	28	21	35	22	18	20	18	16	16	16	20	17	17
Spain	12	5	0	5	0	0	0	0	0	0	15	18	9	15	0	8	82	32	0	41	65
Syrian Arab Republic	95	73	121	99	121	127	110	156	161	156	155	270	350	417	390	370	370	330	280	114	114
Tunisia	1441	1590	1803	1908	1566	2113	1343	664	242	204	696	824	333	1113	752	1453	1036	960	657	633	496
Turkey	0	0	0	0	0	0	0	0	0	0	0	0	0	500	750	750	750	750	0	568	507
The former Yugoslav Republic of Macedonia	1	1	2	5	4	9	7	0	0	0	0	0	0	0	0	0	0	0	0	0	0
Total	2363	2013	2332	2254	2044	2784	2254	1949	1118	1102	1983	4625	3584	4604	5161	6101	5591	5566	1192	1922	1720

Table 19 – FAO catch statistics of narrow-barred Spanish mackerel (Scomberomorus commersonii) declared by country in the Mediterranean and Black Seas from 1985 to 2006

									10 0 001												
Country	1985	1986	1987	1988	1989	1990	1991	1992	1993	1994	1995	1996	1997	1998	1999	2000	2001	2002	2003	2004	2005
Albania	0	0	0	0	0	0	0	0	0	0	0	0	0	0	0	0	0	0	0	0	0
Algeria	880	459	203	625	1 528	1 307	261	315	471	418	506	277	357	511	475	405	350	597	839	609	575
Bulgaria	0	0	0	0	0	0	0	0	0	0	0	0	0	0	0	0	0	0	0	0	0
Croatia	0	0	0	0	0	0	0	0	0	0	0	0	0	0	0	0	0	0	0	0	0
Cyprus	0	0	0	0	0	0	0	0	0	0	0	0	0	0	0	0	0	0	0	0	0
Egypt	32	68	53	16	49	86	144	112	299	270	30	203	194	227	170	340	374	418	449	4 931	721
France	0	0	0	0	0	0	0	0	0	0	0	0	0	0	0	0	0	0	0	0	0
Greece	0	0	0	0	0	0	0	0	0	0	0	0	0	0	0	0	0	0	0	0	0
Israel	0	0	0	40	0	0	0	36	0	0	0	0	0	0	0	0	0	0	0	0	0
Italy	0	0	0	0	0	0	0	0	0	0	0	0	0	0	0	0	0	0	0	0	0
Libyan Arab Jamahiriya	0	0	0	0	0	0	0	0	0	0	0	0	0	0	0	0	0	0	0	0	0
Malta	0	0	0	0	0	0	0	0	0	0	0	0	0	0	0	0	0	0	0	0	0
Morocco	0	0	0	0	0	0	0	0	0	0	0	0	0	0	0	0	0	0	0	0	0
Palestine	0	0	0	0	0	0	0	0	0	0	0	0	0	0	0	0	0	0	0	0	0
Romania	0	0	0	0	0	0	0	0	0	0	0	0	0	0	0	0	0	0	0	0	0
Serbia and Montenegro	0	0	0	0	0	0	0	0	0	0	0	0	0	0	0	0	0	0	0	0	0
Spain	0	0	0	0	0	0	0	0	0	0	0	0	0	0	0	0	0	0	0	0	0
Syrian Arab Republic	0	0	0	0	0	0	0	0	0	0	0	0	0	0	0	0	0	0	0	0	0
Tunisia	0	0	0	0	0	0	0	0	0	0	0	0	0	0	0	0	0	0	0	0	0
Turkey	0	0	0	0	0	0	0	0	0	0	0	0	0	0	0	0	0	0	0	0	0
The former Yugoslav Republic of Macedonia	0	0	0	0	0	0	0	0	0	0	0	0	0	0	0	0	0	0	0	0	0
Grand total	32	527	256	681	49	86	405	463	770	688	536	480	551	738	645	745	724	1015	1288	609	1296

Table 20 – FAO catch statistics of plain bonito (Orcynopsis unicolor) declared by country in the Mediterranean and Black Seas from 1985 to 2006

Country	1985	1986	1987	1988	1989	1990	1991	1992	1993	1994	1995	1996	1997	1998	1999	2000	2001	2002	2003	2004	2005
Albania	0	0	0	0	0	0	0	0	0	0	0	0	0	0	0	0	0	0	0	0	0
Algeria	0	0	0	0	0	0	87	135	198	153	92	119	224	128	216	135	145	128	0	0	0
Bulgaria	0	0	0	0	0	0	0	0	0	0	0	0	0	0	0	0	0	0	0	0	0
Croatia	0	0	0	0	0	0	0	0	0	0	0	0	0	0	0	0	0	0	0	0	0
Cyprus	0	0	0	0	0	0	0	0	0	0	0	0	0	0	0	0	0	0	0	0	0
Egypt	0	0	0	0	0	0	0	0	0	0	0	0	0	0	0	0	0	0	0	0	0
France	0	0	0	0	0	0	0	0	0	0	0	0	0	0	0	0	0	0	0	0	0
Greece	0	0	0	0	0	0	0	0	0	0	0	0	0	0	0	0	0	0	0	0	0
Israel	0	0	0	0	0	0	0	0	0	0	0	0	0	0	0	0	0	0	0	0	0
Italy	0	0	0	0	0	0	0	0	0	0	0	0	0	0	0	0	0	0	0	0	0
Libyan Arab Jamahiriya	0	0	0	0	0	0	0	40	40	0	0	0	0	0	0	0	0	0	0	0	0
Malta	0	0	0	0	0	0	0	0	0	0	0	0	0	0	0	0	0	0	0	0	0
Morocco	9	1	26	8	7	37	14	1	14	23	23	13	3	2	1	10	9	9	20	7	1
Palestine	0	0	0	0	0	0	0	0	0	0	0	0	0	0	0	0	0	0	0	0	0
Romania	0	0	0	0	0	0	0	0	0	0	0	0	0	0	0	0	0	0	0	0	0
Serbia and Montenegro	0	0	0	0	0	0	0	0	0	0	0	0	0	0	0	0	0	0	0	0	0
Spain	0	0	0	0	0	0	0	0	0	0	0	0	0	0	0	0	0	0	0	0	0
Syrian Arab Republic	0	0	0	0	0	0	0	0	0	0	0	0	0	0	0	0	0	0	0	0	0
Tunisia	0	0	0	0	0	0	0	0	0	0	0	0	0	0	0	0	0	0	3	1	3
Turkey	0	0	0	0	0	0	0	0	0	0	0	0	0	0	0	0	0	0	0	0	0
The former Yugoslav Republic of Macedonia	0	0	0	0	0	0	0	0	0	0	0	0	0	0	0	0	0	0	0	0	0
Grand total	9	1	26	8	7	37	101	176	252	176	115	132	227	130	217	145	154	137	23	8	4

Table 21 – FAO catch statistics of skipjack (Katsuwonus pelamis) declared by country in the Mediterranean and Black Seas from 1985 to 2006

Country	1985	1986	1987	1988	1989	1990	1991	1992	1993	1994	1995	1996	1997	1998	1999	2000	2001	2002	2003	2004	2005
Albania	0	0	0	0	0	0	0	0	0	0	0	0	0	0	0	0	0	0	0	0	0
Algeria	0	0	0	0	0	0	0	0	0	0	0	0	0	171	43	89	77	0	0	0	0
Bulgaria	0	0	0	0	0	0	0	0	0	0	0	0	0	0	0	0	0	0	0	0	0
Croatia	0	0	0	0	0	0	0	0	0	0	0	0	0	0	0	0	0	0	0	0	0
Cyprus	0	0	0	0	0	0	0	0	0	0	0	0	0	0	0	0	0	0	0	0	0
Egypt	0	0	0	0	0	0	0	0	0	0	0	0	0	0	0	0	0	0	0	0	0
France	0	0	0	0	0	0	0	0	0	0	0	0	0	0	0	0	0	22	25	20	2
Greece	0	0	0	0	0	0	0	0	0	0	0	0	0	0	0	0	0	0	102	99	0
Israel	0	0	0	0	0	0	0	0	0	0	0	0	0	0	0	0	0	0	0	0	0
Italy	0	0	0	0	0	0	0	0	0	0	0	0	0	0	0	0	0	4	29	34	17
Libyan Arab Jamahiriya	0	0	0	0	0	0	0	0	0	0	0	0	0	0	0	0	0	0	0	0	0
Malta	0	0	0	0	0	0	0	0	0	0	0	0	0	0	0	0	0	0	0	0	0
Morocco	13	2	13	0	0	0	0	0	2	0	43	9	4	5	10	1	0	1	1	2	1
Palestine	0	0	0	0	0	0	0	0	0	0	0	0	0	0	0	0	0	0	0	0	0
Romania	0	0	0	0	0	0	0	0	0	0	0	0	0	0	0	0	0	0	0	0	0
Serbia and Montenegro	0	0	0	0	0	0	0	0	0	0	0	0	0	0	0	0	0	0	0	0	0
Spain	0	0	0	0	0	0	0	0	0	0	0	0	0	0	0	0	0	10	0	26	9
Syrian Arab Republic	0	0	0	0	0	0	0	0	0	0	0	0	0	0	0	0	0	0	0	0	0
Tunisia	0	0	0	0	0	0	0	0	0	0	0	0	0	0	0	0	0	0	0	0	0
Turkey	0	0	0	0	0	0	0	0	0	0	0	0	0	0	0	0	0	0	0	0	0
The former Yugoslav Republic of Macedonia	0	0	0	0	0	0	0	0	0	0	0	0	0	0	0	0	0	0	0	0	0
Total	13	2	13	0	0	0	0	0	2	0	43	9	4	176	53	90	77	37	157	181	29

# 3.2.3. Small tunas fishery characteristics by country in the Mediterranean and Black Seas.

This section of the report is limited to the small tuna fisheries for which there is information available by country, according to published reports, available grey literature or personal information provided by several scientists based in various countries.

# Algeria

### Generalities

At national level, the development strategy for the fishing of tuna-like species is based on the results of a national study carried out in the sector which has shown: (1) this fishery has existed since ancient times, (2) the predominance of the artisanal fishing method, and (3) the important social consequences of this activity. It is to be noted that the study was comprehensive for this sector, including the more relevant bluefin tuna fishery.

This study also resulted in an acknowledgement of the limits of this type of fishing, in particular the loss of profit in relation to the export of these products and to the socio-economic impact of modern fishing methods.

It should be noted that, in the past, the systems used for the collection of statistical data did not distinguish between tunas and other species. This did not facilitate the work of the scientists and researchers in monitoring and analyzing the results related to these fishery resources and has possibly resulted in biases in catch statistics provided to the regional fisheries management organizations (RFMOs) concerned. Changes that have been made to this general scheme are aimed at improving the reliability of the statistical data according to the recommendations of specialized regional and international organizations (FAO, ICCAT, GFCM, etc.).

# Fleets and fishing methods

The catches of tuna and tuna-like species are obtained by a fleet composed of:

- 106 artisanal longliners (1 specialized tuna vessel)<sup>2</sup>;
- 80 purse seiners (2 specialized tuna vessels)
- 11 trawlers.

There are many other non-specialized vessels, measuring from 6 to 24 m in length, equipped with engines from 9 to 500 hp. No distinction is made between vessels only fishing for tuna and those catching small tunas, besides the vessels >24 m listed in the ICCAT register.

# Croatia

No data are available on the small tuna fishery in Croatia, while data on stock composition of Atlantic bonito in Croatian waters are included in chapter 3.1.2.

### **EC Bulgaria**

No data are available on the characteristics of small tuna fishery.

# **EC Cyprus**

### Generalities

According to official statistics from Cyprus, the small tuna fishery mostly targets the Atlantic bonito and the Atlantic black skipjack. The correct identification of this species should be further investigated.

# Fleet and fishing methods

The fishing is mainly carried out by trolling.

## Fishing zones and seasons

The inshore fishery for small tunas takes place within the territorial waters of Cyprus. No more detailed data are available.

<sup>&</sup>lt;sup>2</sup> There are also 12 chartered tuna longliners measuring 45 m.

# Species caught

The small tuna species which occur in the waters of Cyprus were collectively reported as "tuna-like species" in the log records until 2002. Since 2003, they have been reported separately. According to some information, even Albacore (*Thunnus alalunga*) was sometimes included in the statistics before 2002.

### **EC France**

No data are available on the characteristics of small tuna fishery, but these species are caught along the Mediterranean coast and in Corsica by a fleet of driftnets, called "thonaille".

### **EC Greece**

#### Generalities

A national regulation specific to these species enforces a 3-month ban for all purse seiners (daylight and night).

# Fleet and fishing methods

Small tunas in Greece are mainly caught by "daylight purse seiners" and secondly by certain types of gillnets (small-scale fisheries); hand lines are also used by small boats. As all or most of these vessels are multi-licensed (they can use several types of gears) and small tunas are fished opportunistically, the fleet is difficult to identify.

The small tuna fishery targets mostly *Auxis rochei*, *Sarda sarda* and *Euthynnus alleteratus* but catch statistics appears very weak, due to the difficulty in monitoring the landings.

### Fishing zones and seasons

The main catch usually takes place in spring in Greek waters and concerns two species, *Sarda sarda* and *Auxis rochei*, caught by purse seiners and gillnets. Incidental catches of *Euthynnus alleteratus* in artisanal fisheries are reported in autumn.

# Species in the Greek fishery

Bullet tuna is the main small tuna species marketed in Greece, followed by the bonito and then the little tunny. The real composition of the *Auxis* spp. landings is confused, because statistics sometimes include both *Auxis thazard* and *Auxis rochei* but it is strongly suspected that only one species is present. *Auxis* spp. is the bulk of small tuna catches of the daylight purse seiners, also caught incidentally by certain types of gillnets in small quantities. Generally, with the exception of Atlantic bonito, most of the small tunas are marketed together, making it difficult to estimate their catches by species. Existing estimates are based on self-reporting without any quality-control system.

# **EC** Italy

### Generalities

The small tuna fisheries in the Italian Seas are usually considered as marginal and the catches have sometimes been mixed-up together, making it difficult to discriminate among species and follow stable trends. Nevertheless, in several Italian areas this is a traditional fishery, particularly in the southern and eastern Mediterranean targeting the Atlantic bonito.

Auxis rochei and Sarda sarda are target species in several fisheries. Other catches, which might also be relevant in some cases, are obtained as bycatch from other fisheries, mostly in the swordfish and the albacore fisheries.

# Fleet and fishing methods

The fleet directly targeting the small tunas is not well defined, because it includes small vessels for the most part (below 10 m length), which are not registered according to Italian regulations, and usually fall into the category "multipurpose". Furthermore, most of these vessels belong to recreational fishermen who seldom report their catches. The total number is estimated to be over 4 000 vessels.

The most relevant small tuna species in the Italian fishery, particularly *Auxis rochei* and *Sarda sarda*, are caught as bycatch in the swordfish and albacore fisheries, by driftnets and longlines.

The gears used are the following:

- for *Auxis* spp: hand lines, troll lines (including recreational fishery), pelagic gillnets (bycatch in pelagic longlines for albacore and swordfish as well as in driftnets);
- for *Sarda sarda*: pelagic gillnets, hand lines, troll lines also in sport fishery (bycatch in pelagic longlines for albacore and swordfish as well as in driftnets);
- for *Euthynnus alletteratus*: troll lines also in sport fishery (occasional bycatch in pelagic longlines for albacore and swordfish as well as in driftnets).

Other species can be unintentionally caught by several gears.

# Fishing zones and seasons

In Italy the small tuna species fishery is distributed in all seas, with a higher concentration in the southern areas (southern Tyrrhenian Sea, Strait of Sicily, Ionian Sea, southern Adriatic Sea), mostly due to tradition. Atlantic bonito fishery is also an opportunistic activity; catches of Atlantic bonito are apparently more common in the southern areas, (central and southern Tyrrhenian Sea, Straits of Sicily), but relevant catches are also reported from the northern Tyrrhenian Sea, while minor catches are reported everywhere.

Catches of *Euthynnus alletteratus* are mostly concentrated in late spring and the beginning of summer (May, June, July), as bycatch of the swordfish fishery offshore; catches of *Auxis rochei* are usually in late summer and autumn (July, August, September, October) but they are also in the bycatch of other fisheries from April to July. *Sarda sarda* is usually taken in winter and spring (September–November and February–May), but its presence is quite variable and specimens are also caught in summer and, more generally, all the year round. *Sarda sarda* and *Auxis rochei* are often found in coastal waters, particularly in bays or where the continental shelf is narrow.

Most of the catches are obtained by small-scale and artisanal fisheries, with landings scattered all along the coastline, around small islands and in harbours. This increases the difficulties in getting precise landing statistics.

Due to the high mobility of the Italian fleet carrying out large pelagic fishery, where small tunas are a bycatch, it is quite difficult to identify the areas more precisely, besides those in national waters.

## Species in the Italian fishery

The small tuna species reported in the Italian fishery are *Sarda sarda*, *Auxis rochei* (but reported catches of *Auxis thazard* do also exist, possibly due to a problem of misidentification), *Euthynnus alletteratus* and *Katsuwonus pelamis*. *Scomberomorus commerson* and maybe some specimens of other lessepsian migrants are occasionally present.

The occurrence and amount of the main species are reported in the previous sections 2.1.0. to 2.7.0.

Where the Tyrrhenian Sea and the Strait of Sicily are concerned, some catches were reported by Di Natale *et al.* (1992, 1995a, 1995b, 2001), while more detailed data for *Sarda sarda* were provided by Di Natale *et al.* in 2005. According to these data, the Atlantic bonito stock seems to be evenly distributed with small differences in size composition in these two large areas. The good catches reported in most of the Italian seas might imply a growing importance of this species, possibly correlated to favourable environmental conditions, where and when they occur.

# Small tuna as associated species

The fishery exploiting multispecies concentrations of small pelagic fish, predominately of clupeids, generate a bycatch of small tunas and other pelagic species in the Mediterranean (Santamaria *et al.*, 2005). The annual incidental catches of small tunas never exceed 5 percent of the total purse seine catches in the southern Italian seas. The species composition of small tuna bycatch showed that the Atlantic bonito, *S. sarda*, the little tunny, *E. alletteratus*, and the bullet tuna, *A. rochei*, represented the main species.

Observers' surveys on drifnets and surface longlines (Di Natale *et al.*, 1992 and DCR 2004) confirmed the presence of these species as bycatch in swordfish and albacore fisheries.

### **EC Malta**

No data are available on the small tuna fishery characteristics.

# **EC Portugal**

No data are available on the small tuna fishery characteristics. The reported catches to ICCAT are taken as a bycatch in the surface longline fishery carried out by a few vessels in the Mediterranean waters.

### **EC Romania**

No data are available on the small tuna fishery characteristics. During the period 1954–1960, *Sarda sarda* was the main species in offshore fishing in the Romanian Black Sea waters (99.8 percent in 1954 and 1955; 96.0 percent in 1956). In 1954, a total of 34 tons were caught in front of Sulina-St.Gheorghe branches; in 1955 and 1956 from June to August, the total amount reached 150 tons in the Portita-Constanta zone. In the following years the pollution in the Marmara Sea and in the Black Sea, together with possible overfishing, were the conditions which brought about a dramatic decrease of *Sarda sarda* in the Black Sea and in the Romanian fishery. No recent data are available.

#### **EC Slovenia**

No data are available on the small tuna fishery characteristics.

# **EC Spain**

#### **Generalities**

Bullet tuna (*Auxis rochei*), little tunny (*Euthynnus alletteratus*) and Atlantic bonito (*Sarda sarda*) are the most abundant small tuna species along Spanish Mediterranean coasts. These species are commercially exploited by traditional fisheries and particularly by the small scale fishery (Sabatés and Recasens, 2001; Demir, 1963).

# Fleet and fishing methods

Small tunas have traditionally been caught by Spanish seasonal coastal fisheries using several fishing gears as traps and other minor fixed gears, purse-seine and hand-lines (Uchida, 1981; Rey *et al.*, 1984). Even small driftnets were used in Southern Spain to catch small tunas (Di Natale *et al.*, 1992). No more detailed data on the fleet targeting the small tunas are available.

# Fishing zones and seasons

Catches of *A. rochei* can be seasonally relevant, with maximum values in the warmest months (June to September), which is also the spawning period. In summer adults of this species migrate from the Atlantic to the Western Mediterranean, including the Catalan Sea, to spawn, making them available for fishery, but they cannot be found in the Catalan Sea during the colder months. Catches are usually low between November and June (below 5 tonnes) and indeed between January to March the species is not usually caught at all.

Sarda sarda is fished throughout the year by the Spanish fleet, although the main catches are still seasonal. The highest values are usually recorded in autumn and winter (September to March), values fall to minimum levels in spring and summer (April–July). This trend is specially marked in the northern part of the Spanish Mediterranean coast.

In the western and central Mediterranean the Atlantic bonito is mainly fished in coastal waters, but large specimens (60–85 cm FL) are sporadically present offshore. *Sarda sarda* is present all year round in the Catalan Sea, with the maximum catches from September to March and the minimum levels during the spawning period (May to July). According to the results of tagging programmes (Rey and Cort, 1978, 1981), it is clear that *Sarda sarda* moves across the Straits of Gibraltar, and this might be one of the reasons for catches of this species taking place year round in the area, possibly due to the mixing of two different stocks (Atlantic and Mediterranean) and to different spawning seasons in the two areas (Dardignac, 1962; and paragraph 3.2.0 of this report).

# Species in the Spanish fishery

FAO fishery statistics include only three species of small tunas in the Spanish Mediterranean fishery.

According to Postel, (1973), the bullet tuna (*Auxis rochei*) is one of the most abundant small tuna species in the Spanish Mediterranean Sea, where it has been commercially exploited by seasonal artisanal fisheries for many years (Sabatés and Recasens, 2001). This species is abundant in the Strait of Gibraltar, along the Northern African coast and along the Spanish Mediterranean coast. In Spain, and is caught traditionally by seasonal coastal fisheries.

The Atlantic bonito (*Sarda sarda*) is present all along the Spanish Mediterranean coast and in the Balearic Sea, where there is one of the known spawning grounds for this species. It forms large mixed schools with other tuna species near the surface (Collete and Nauen, 1983).

The catches of this species have been studied for many years. Interesting data were provided by Rodriguez Roda (1966), studying the tuna trap fishery; these data, together with those already reported in the previous section 3.1.0., provide a good overview of the size distribution of the catch of *Sarda sarda* in the Spanish Mediterranean fishery, which also shows a similar distribution by sex (Figure 49).

The little tunny (*Euthynnus alletteratus*) also has a wide distribution and is caught in several Spanish Mediterranean fisheries.

## Small tunas as associated species

Summary data are available about some Spanish fisheries which have a bycatch of small tuna species in the Mediterranean Sea. These data, related only to bluefin tuna and swordfish fisheries in the year 2000, were collected through the IEO Information and Sampling Network within the project FAO-COPEMED/2000, and are shown on Table 22.

Table 22 – Associated species to the Spanish fisheries of Bluefin tuna

Target species	Fishing gear	Associated species
Bluefin tuna (BFT)	Trap	Sarda sarda
	_	Euthynnus alletteratus
		Auxis spp.
		Xiphias gladius
Bluefin tuna (BFT)	Hand	Sarda sarda
	Bait boat	Euthynnus alletteratus
	Purse seine	Auxis spp.
		Xiphias gladius
Swordfish (SWO)	Longline hand boat	Prionace glauca
	_	Isurus oxirynchus
		Sphyraena spp.
		Alopias spp.

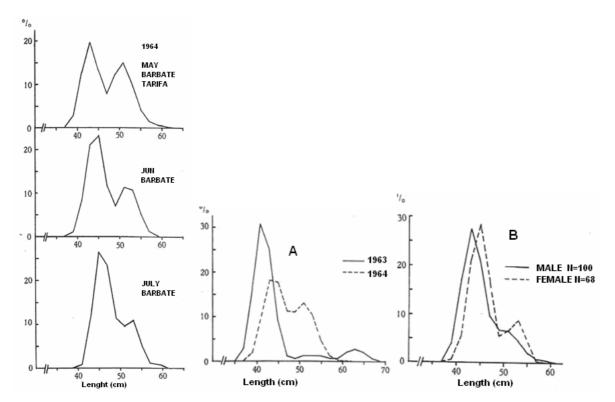


Figure 49 – Length/frequency distributions of *Sarda sarda* in Spanish waters in the tuna trap fishery in 1964 (left) and mode distribution by year and sex (centre A and right B) (Rodriguez-Roda 1966)

# **EC United Kingdom (Gibraltar)**

No data are available on the small tuna fishery characteristics, if any exists.

# **Egypt**

No data are available on the small tuna fishery characteristics.

## Israel

No data are available on the small tuna fishery characteristics.

#### Japan

No data are available on the small tuna fishery characteristics. Some catches are reported to ICCAT, taken as a bycatch in the surface longline fishery targeting bluefin tuna in the Mediterranean Sea.

# Lebanon

Few data on small tunas are present in the fishery statistics for Lebanon. Some more detailed data were provided for this report about the catches of *Sarda sarda*, *Euthynnus alletteratus* and *Scomberomorus commerson* in 2005, 2006 and 2007.

The level of unofficially reported catches is reported in Table 24, but more detailed studies are necessary to define quality and quantities better.

Table 24 – Unofficial catches of small tuna species in Lebanon

Species	ICCAT code	2005 tonnes	2006 tonnes	2007 tonnes
Sarda sarda	BON	59.7	51.3	233.4
Euthynnus alletteratus	LTA	0	136.7	61.1
Scomberomorus commerson	СОМ	0	6.2	30.2

# Libyan Arab Jamahiriya

# Generalities

Tuna and tuna-like species, including small tunas have been important components of the Libyan fishery since historical times and they represented a well-established tradition, particularly along the western coast during late spring and early summer (El-Tawil and Gashti, 1998) until a few years ago. These species are caught when large schools swim close to the coast, travelling eastward up to Misurata, during their movements related to migration or spawning behaviour during late spring and early summer (El-Tawil and Gashti, 1998) (Anon, 1976; Zupanovic and Mujahid, 1983; Secor *et al.*, 1997).

The tradition to catch tuna and tuna-like species is also linked to the use of tuna traps, that were quite frequent along the Libyan coast, reaching a maximum of twenty in the 1930s. (Anon 1976; Piccinetti and Omiccioli 1998). The last tuna trap, also able to catch *Euthynnus alletteratus*, was in Zreg and it was closed down in 2001.

# Fleet and fishing methods

Small tunas were traditionally caught by tuna traps in the Libyan Arab Jamahiriyan, but the last one ceased to be operational a few years ago. At the moment, according to unofficial information available, catches are obtained mostly by the small-scale fishery, using hand lines and occasionally gillnets. There is no information available about the characteristics of the fleet.

### Fishing zones and seasons

The bulk of the small tuna catches is obtained along the western Libyan coast, particularly in spring and Summer. No more detailed data are available.

# Species in the Libyan fisheries

Three species of small tunas seem mostly present in the Libyan fishery: *Euthynnus alletteratus*, *Sarda sarda* and *Orcynopsis unicolor*, even if other species, including some lessepsian migrants, are known to occur occasionally. *Scomberomorus commerson* is also frequently caught.

Some interesting statistics are available for *Euthynnus alletteratus* caught by the tuna trap in Zreg from 1930 to 1999: the catches showed an increasing trend from 1930 up to 1970 (Table 23 and Figure 50), with the best production period from 1960 to 1970. Then, a decreasing trend is quite evident until the last available data.

Table 23 – Historical catch of *Euthynnus alletteratus* from Zreg tuna trap (Libyan Arab Jamahiriyan)

Year	No. of fish	Year	No. of fish
1930	250	1965	8 628
1931	4200	1966	9 729
1932	358	1967	3 669
1933	6000	1968	12 508
1934	8239	1969	7 068
1935	2700	1970	12 210

Year	No. of fish	Year	No. of fish
1936	4000	1971	1 622
1937	11200	1972	8 579
1938	5670	1973	7 568
1939	7521	1974	3 460
1940	12620	1975	5 715
1941	3600	1976	6 675
1942	5780	1977	8 682
1943	9337	1978	2 429
1944	13605	1979	4 559
1945	_	1980	3 600
1946	_	1981	4 239
1947	9216	1982	2 314
1948	7654	1983	4 520
1949	10286	1984	2 877
1950	3728	1985	1 510
1951	16720	1986	1 492
1952	5680	1987	3 215
1953	8359	1988	2 970
1954	4382	1989	4 729
1955	8756	1990	2 575
1956	12210	1991	1 815
1957	11560	1992	2 300
1958	4567	1993	1 250
1959	9423	1994	2 500
1960	2920	1995	3 120
1961	9340	1996	900
1962	6973	1997	1 600
1963	15207	1998	1 920
1964	11216	1999	2 179

# Small tuna as associated species

The only available information for the Libyan fishery concerns, once more, the tuna trap. According to the historical data reported so far, 8.6 percent of the catch was related to small tuna species.

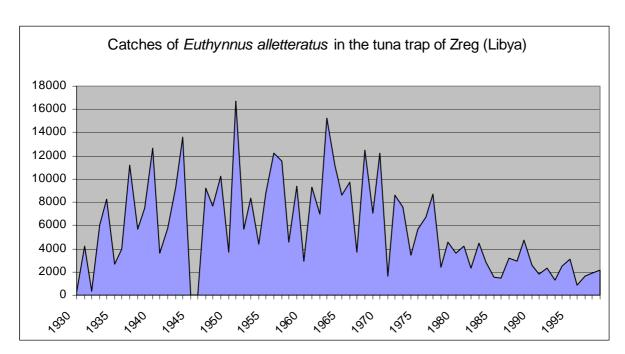


Figure 50 – Catches (in number of fish) of *Euthynnus alletteratus* in the tuna trap of Zreg in the Libyan Arab Jamahiriyan from 1930 to 1999

#### Monaco

No data are available on the small tuna fishery characteristics.

# Montenegro

No data are available on the small tuna fishery characteristics. Previous catches (BON, LTA and FRI) were reported as the former Serbia and Montenegro.

#### Morocco

### Generalities

The Moroccan maritime fishing sector is very active and continues to contribute towards financing the national economy. Tuna and tuna-like fishing is an important component of this sector due to the volume of investments, its development (mostly related to the bluefin tuna fishery), is monitored by the authorities and constitutes a multi-disciplinary activity that starts with artisanal fishing and extends to industrial activities.

Moreover, Morocco's geographic and climatic characteristics make it an area where pelagic species must pass should they migrate between the Atlantic and Mediterranean and where fish movements are always noteworthy.

### Fleet and fishing methods

Small tunas are caught by small boats along with other tuna species, mainly by artisanal vessels and coastal longliners. Small tunas are found in the landings of the artisanal and coastal fishing vessels at all the ports of the Kingdom of Morocco.

Tunas and tuna-like species are mainly caught by four fishing methods:

- a. Trap: one trap is set in national waters in the Mediterranean, it is not permanently operative. This gear targets mainly bluefin tuna and small tunas.
- b. Hand line: this gear is used primarily by an important community of artisanal fishers that have a fleet of hundreds of artisanal vessels (less than 7 m length and < 2 t GRT). This fishing activity targets large-size bluefin tuna but catches of small tuna species are also reported.
- c. Purse seine: this fishing technique is mostly directed towards species other than tunas, but the bycatch of small tuna species is not rare, even if these are not target species.
- d. Drifnet: this fishing gear usually targets swordfish, but bycatch of small tunas is not uncommon. The fleet using this gear consists mostly of "longliners" (due to the shape of the vessel and to the fact that they can also use longlines) and the majority of these are small-medium size vessels (14–16 m LOA).

# Fishing zones and seasons

Small tunas (Atlantic bonito, bullet tuna and skipjack tuna) are usually fished off the Mediterranean coast of Morocco. The major landing ports of tuna and tuna-like species are Tangier, M'diq, El Hoceima, Nador and Ras Kebdana in the Mediterranean

The hand line fishery is carried out practically the entire year round, except for a few months, while traps are active from April to July.

# Species in the Moroccan fishery

The major small tuna species caught by Moroccan fishers are skipjack, Atlantic bonito and frigate tuna, while other species can incidentally appears in the fishery.

# Small tuna as associated species

The only available information concerns the Moroccan swordfish fisheries with drift gillnets in the port of Tanger. These data show that the bycatch in this fishery consists mainly of small tunas, such as the bullet tuna (*Auxis rochei*), skipjack tuna (*Katsuwonus pelamis*), Atlantic bonito (*Sarda sarda*), little tunny (*Euthynnus alletteratus*) and plain bonito (*Orcynopsis unicolor*) (FAO/COPEMED/2000). The less abundant species are included as "other" in Table 25.

Table 25 – Bycatch in swordfish fishery with drift gillnet in Tanger, Morocco (year 2000)

Month	SKJ	BON	LTA	FRI	BUM	BFT	Others
1				0	0	0	252
2		192		0	0	18	461
3			247	1820	0		2210
4			140	290	0		5604
5			0	1625	360		6450
6			0	240	1122	70	2729
7			415	0	702		5025
8	700		0	0	10454		12144
9			830	885	24152		9550
10			640	0	9148		9756
11			370	0	2100		4339
12			454	0	44		861
Total	700	192	3096	4860	48082	88	59381

# **Palestine**

No data are available on the small tuna fishery characteristics.

### **Russian Federation**

No data are available on the small tuna fishery characteristics. Some catches of small tuna species were previously reported for the Black Sea as the former U.S.S.R.

# **Syrian Arab Republic**

No data are available on the small tuna fishery characteristics.

# Tunisia

### Generalities

The tuna and tuna-like species fisheries are among the most important species fished along the Tunisian coast. They occupy an important place in the economy and have a high market value and tunas constitute a preferential product for the export market.

Four species of small tunas are fished throughout the year, with peaks of landings during the hot season. These species are also favoured by the Tunisian consumers. The plain bonito and the Atlantic bonito are the most sought after and their commercial value is up to four times those of the bullet tuna and the little tunny.

# Fleet and fishing methods

In Tunisia the fishing gears used to catch small tuna species are mainly purse seine and surface longline. Small tunas can be taken as occasional catch or as a bycatch by gillnets, lampara, pelagic trawls and longlines. The traps, which were the major gear for catching bluefin tuna and small tunas, have been abandoned since 2003.

No data are available on the fleet concerned by the small tuna fishery.

## Fishing zones and seasons

In Tunisia purse seiners target mainly bluefin tuna, but small tuna species are a secondary target in this fishery all along the Tunisian coast. Purse seine vessels are active from March to October off the Tunisian coast, mainly in the gulf of Gabès and close to the Tunisian-Libyan border.

### Species in the Tunisian fishery

The most important small tuna species caught by Tunisian fishers are the little tunny (*Euthynnus alletteratus*), the bullet tuna (*Auxis rochei*), the Atlantic bonito (*Sarda sarda*) and the plain bonito (*Orcynopsis unicolor*). Other minor species are caught incidentally, including lessepsian migrants.

Besides the data reported in the previous sections 2.1.0. to 2.7.0, additional information is available for an improved definition of the catches of some species.

Where *Euthynnus alletteratus* is concerned, it should be noted that the large specimens caught in the past (FL of 110 cm, the maximum in the Mediterranean Sea) are becoming progressively rarer. This might be the effect of a prolonged, significant fishing effort, particularly during the genetic migration (Hattour, 2000). Looking at the catch data by age classes in the two tuna traps of Sidi Daoud and Monastir over the period 1950–1997 (Table 26 and Figures 51 and 52), the reduction of older specimens is quite apparent.

Table 26 – Distribution of captures of *Euthynnus alletteratus* by age in Tunisian traps (Hattour, 2000)

		Age	I+	II+	III+	IV+	V+	VI+	>VII	Total
	Sidi Daoud	N	205	15278	3861	5188	4391	1858	0	30781
1950		%	0,7	49,6	12,5	16,9	14,3	6	0	100
				ì	ì		ì		i .	
	Sidi Daoud	N	2634	9708	1044	1447	1042	2041	5	17921
1976		%	14,7	54,2	5,8	8,1	5,8	11,4	0	100
	Monastir	N	0	2409	510	555	701	2740	0	6915
		%	0	34,8	7,4	8	10,1	39,6	0	100
				T	T		r			
	Sidi Daoud	N	54	4177	867	549	743	0	1396	7786
1980		%	0,7	53,6	11,1	7,1	9,5	0	17,9	100
	Monastir	N	594	373	120	250	2819	41	0	4197
		%	14,2	8,9	2,9	6	67,2	1	0	100
				ı	ı		ı		ı	
	Sidi Daoud	N	210	6487	22820	0	0	213	111	29841
1988		%	0,7	21,7	76,5	0	0	0,7	0,4	
	Monastir	N	580	188	7680	1059	0	0	0	9507
		%	6,1	2	80,8	11,1	0	0	0	100
				ı	ı		ı			
	Sidi Daoud	N	7398	745	1802	0	0	0	0	9945
1997		%	74,4	7,5	18,1	0	0	0	0	100
	Monastir	N	369	110	92	0	0	0	0	571
		%	64,6	19,3	16,1	0	0	0	0	100

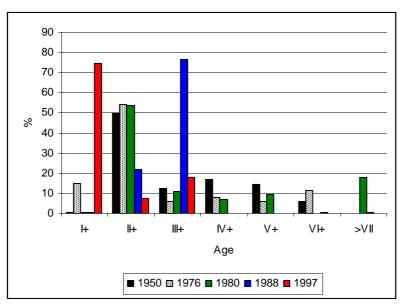


Figure 51 – Distribution of captures of *Euthynnus alletteratus* by age in the Tunisian trap of Sidi Daoud (Hattour, 2000)

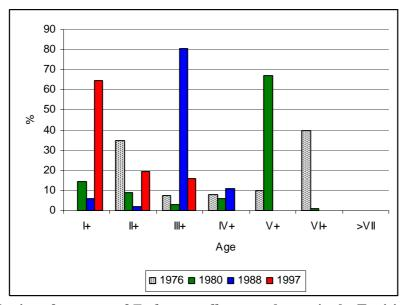


Figure 52 – Distribution of captures of *Euthynnus alletteratus* by age in the Tunisian trap of Monastir (Hattour, 2000)

This tendency is also confirmed by the variation of the annual mean weight average of the catches of little tunny in the same two traps (Figure 53). The two lines are quite similar (except in the years 1980–1985), providing additional evidence of this reduction, linked to the possible overfishing of this stock.

#### Euthynnus alletteratus

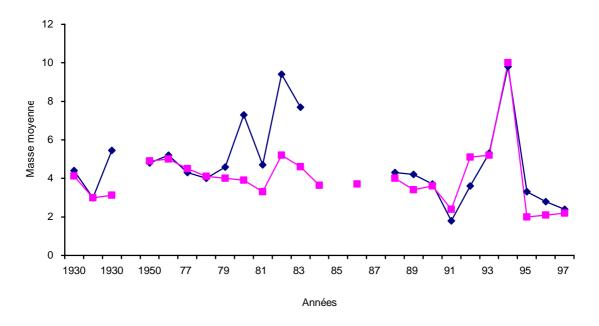


Figure 53 – Annual mean weight of *Euthynnus alletteratus* in the Tunisian traps of Sidi daoud and Monastir (Hattour, 2000)

Further information about the size distribution of the most relevant small tuna species in the Tunisian fisheries is provided by Table 27.

Table 27 - Distribution of sizes frequencies in number and percentages of *Orcynopsis unicolor*, Euthynnus alletteratus, Auxis rochei and Sarda sarda, in the Tunisian waters

Euthynnus alletteratus, Auxis rochei and Sarda sarda, in the Tunisian waters									
Species Fork length (cm)	· ·		Euthynnus alletteratus		Fork length (cm)	Auxis rochei		Sarda sar	da
	N	%	N	%		N	%	N	%
6–10	5	4,63	48	4,85	6–8	0	0	0	0
11–15	5	4,63	21	2,12	9–11	0	0	0	0
16–20	0	0	0	0	12–14	0	0	0	0
21–25	0	0	0	0	15–17	0	0	4	1,05
26–30	0	0	8	0,81	18–20	1	0,2	3	0,79
31–35	5	4,63	16	1,62	21–23	5	0,99	1	0,26
36–40	11	10,19	147	14,86	24–26	4	0,8	1	0,26
41–45	26	24,07	115	11,63	27–29	1	0,2	2	0,52
46–50	13	12,04	15	1,52	30–32	23	4,57	2	0,52
51–55	10	9,26	86	8,7	33–35	172	34,19	32	8,4
56–60	10	9,26	299	30,23	36–38	132	26,24	153	40,16
61–65	15	13,89	86	8,7	39–41	152	30,22	81	21,26
66–70	3	2,78	21	2,12	42–44	12	2,39	54	14,17
71–75	3	2,78	19	1,92	45–47	0	0	39	10,24
76–80	2	1,85	10	1,01	48–50	1	0,2	9	2,36
81–85			21	2,12	Total	503	100	381	100
86–90			8	0,81				L	
91–95			15	1,52	1				
96–100			29	2,93	1				

24

1

108

100

2,43

0,1

100

101-105

106-110

Total

## Small tunas as associated species

In addition to the main large pelagic species, such as bluefin tuna and the swordfish targeted by the Tunisian professionals, several small tunas are among the catches of the bluefin and swordfish fisheries in Tunisian waters, either as secondary target species or bycatch, particularly in the purse seine, traps and longline fishing.

Several small tuna species are captured in the surface longline fishery for swordfish, with a certain variability by year, as occurs in the other similar fisheries in the Mediterranean.

The catches obtained by the tuna trap in Sidi Daoud tell an interesting story of the changes which have happened in the Tunisian trap fishery over the two last decades.

In general, until the nineties, about 80 percent of the catches were related to bluefin tuna and the remaining part was mostly of bullet tuna (*Auxis rochei*), Atlantic bonito (*Sarda sarda*), little tunny (*Euthynnus alletteratus*) and plain bonito (*Orcynopsis unicolor*).

In the period between 2000 and 2003, the level of bluefin tuna in the catches of this trap decreased continuously, with an average of about 6 percent in the four years; at the same time, the catches of small tunas increased up to an average of about 94 percent and the little tunny become the dominant species (Figure 54 and Table 27).

Table 27 – Catches by species in the tuna trap of Sidi Daoud from 2000 to 2003 (Q = tonnes)

	2. Cutches by species in the tuna trap of Star Buoda irom 2000 to 2000 (Q tomics)											
	2000			2001			2002			2003		
Species	Q	No.	%	Q	No.	%	Q	No.	%	Q	No.	%
Bluefin	6.50	87	2.36	3.96	75	3.09	9.26	205	8.14	4.64	76	3.17
Little tunny	262.67		95.18	116.29		90.85	93.96		82.56	127.32		86.95
Bonito	0.31		0.11	3.02		2.36	2.20		1.93	10.18		6.95
Dogfish	0.83		0.30	2.93		2.29	0.41		0.36	0.95		0.65
Swordfish	0.88		0.32	0.07		0.06	0.39		0.34	0.27		0.19
Various	4.79		1.74	1.73		1.35	7.59		6.67	3.07		2.10
TOTAL	275.98		100	127.99		100	113.81		100	146.43		100

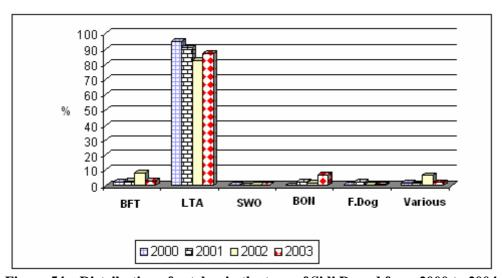
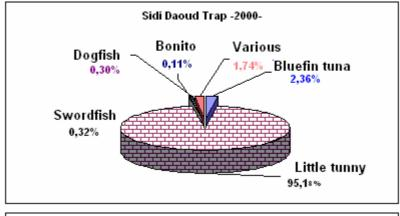
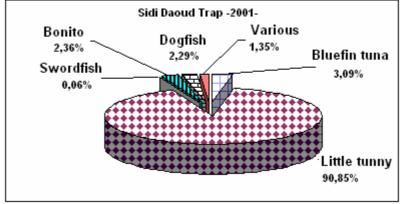
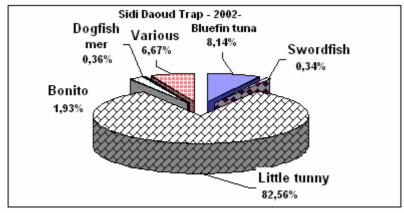


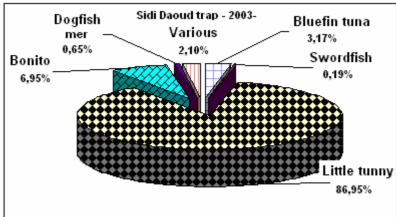
Figure 54 – Distribution of catches in the trap of Sidi Daoud from 2000 to 2004

A more graphic overview of this interesting situation by year is provided by the following figures 55 to 58.



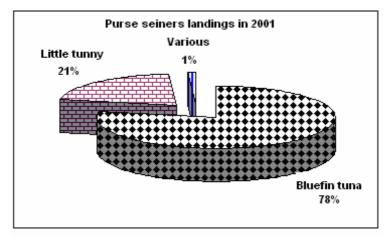


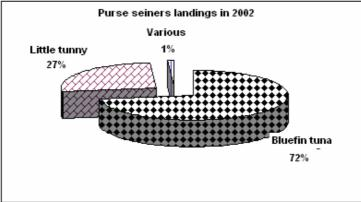


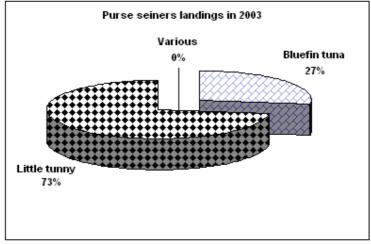


Figures 55–58 – Distribution of catches by species and by year in the tuna trap of Sidi Daoud between 2000 to 2003

The Tunisian purse seine fishery, targeting bluefin tuna, has the small tuna species as a secondary target. This is more evident when looking at the species composition of the catches between 2001 to 2003 (Hattour, 2001). Besides the bluefin tuna, the most abundant species is the little tunny (*Euthynnus alletteratus*), ranging from 21 to 27 percent. Occasional catches of Atlantic bonito (*Sarda sarda*), Bullet tuna (*Auxis rochei*) and plain bonito (*Orcynopsis unicolor*) are present among the other species caught in this fishery (Figures 59–61).







Figures 59–61 – Distribution of catches by species and by year in the Tunisian tuna purse seine fishery between 2001 to 2003

# **Turkey**

#### **Generalities**

The Turkish fishery is characterized by artisanal and industrial types of fisheries. The quantity of marine fishery products (460 000 to 522 000 tonnes) is more or less stable over recent years. More than 70 percent of marine catches is from the black sea. Small tunas are relatively important and the Atlantic bonito represents from 1 to 3 percent of the total. Among the pelagic fish in the Black Sea, the bonito has the

highest economic value. The most important factor affecting the catch and the fishing intensity of the Atlantic bonito in the Black sea seems to be the change in the annual seawater temperatures.

## Fleet and fishing methods

The fisheries of small tuna species in Turkey are more or less coastal, using trap nets, beach seines, surrounding gillnets, small purse seines, troll lines and pole-and-lines.

15.4 percent of the total Turkish catches of Atlantic bonito in the Black Sea are caught by gillnets and trammel nets on small wooden fishing boats with a mean length of 8,6 m (6,3–13,8 m) and mean engine power of 44.8 HP (8–135 HP). The CPUEs of these nets in September, October, November and December is almost stable, with an average value of 83.1 (0,6–967) kg/boat/trip (Zengin *et al.*, 2005). The gillnets and trammel nets (mesh sizes: between 16 and 45 mm) are used for various fish species, including small tunas.

A relevant part of the Atlantic bonito fishery (84,6 percent) is carried out by purse seining. Depending on the fishing season, purse seines are used intensively for bonito fishing from September to November. Bonito fishing by big boats is conducted around the eastern parts of the middle of the Black Sea. With vessels of 48 m and 1600 HP, bonito shoals are followed easily, operating 24 hours per day. During September, October and November when the bonito catches are at their peak, the CPUE of these vessels are reported to be 818.3, 601.7, and 156.5 kg boat/haul. (Zengin *et al.*, 2005). In Turkey, a fleet of around 28 to 30 purse-seiners also catch *Euthynnus alletteratus* as bycatch (Kahraman 1999). This species is also caught by trolling by artisanal fishermen with small boats between 8–12 m.

# Fishing zones and seasons

In Turkey small tuna species, along with other tuna species (bluefin tuna, albacore), are caught in the Gulf of Edremit, Ayvalýk, Ýzmir, Güllük, Fethiye, Antalya and Ýskenderun. (Bök and Oray, 2001). There is no permanent fishing activity for small tunas and some species are absent among the landings for some periods.

Fishing grounds of little tunny in Turkish waters are in the Bay of İskenderun, the Bay of Antalya, the area between the Bay of Güllük and Turgutreis, around Foça, Aliaga, Badem Islands, in the Bay of Edremit, between Cape Kadırga and Babakale, and around Gökçeada and Bozcaada Islands (Kahraman 1999). The fishing season is generally between February and June. In April and May, fishing is carried out intensively and mostly in Turkish waters, where Atlantic bonito is caught by purse-seiners as bycatch (Kahraman and Oray 2001).

## Species in the Turkish fisheries

There are three main species of small tunas in the Turkish fisheries: the Atlantic bonito (*Sarda sarda*), the bullet tuna (*Auxis rochei*), the little tunny (*Euthynnus alletteratus*), but other species are sometimes caught as secondary targets, incidental catches or bycatch. Among these, there are also lessepsian species.

The Atlantic bonito shows significant fluctuations in the catches in Turkey. According to (Ivanov and Beverton, 1985), these fluctuations are caused by the varying strengths of the year classes and by variations in the proportion of fish which migrates into the Black Sea from the Aegean Sea and the Sea of Marmara. With decreasing water temperatures at the end of the summer in the Black Sea, Atlantic bonito migrates for reproduction and feeding from the end of April until mid-August from the Aegean Sea to the Sea of Marmara, and they return to the Aegean Sea mostly in November and December. Atlantic bonito stay in the thermocline layer throughout the winter (Kuntaygil 1979) and, according to Nümann (1954) and Artüz (1958), small numbers of the migrating bonitos stay in the Black Sea throughout the year.

There were four huge migrations of the bonito stocks in the periods 1910–13, 1922–23, 1934–41, and 1955–57 years (Artüz, 1958), which demonstrated that these huge migrations occur every 7.5 or 8 years. The landings decrease or increase with intervals of approximately 5 years, according to Artüz (1957; 1958), also confirmed by Zengin *et al.*, (2005), who consider that a period of 5 to 6 years is necessary for the recovery of the stock. (Figure 62).

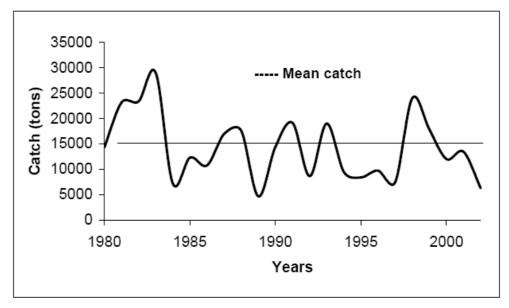


Figure 62 – Fluctuations of Atlantic bonito in the Turkish catches reported over the last 20 years (mean catch is taken as reference) (Zengin, et al., 2005)

One or more abundant year-classes, together with those of adjacent years, can aggregate in schools, most of which returns each year after their hibernation in the Sea of Marmara or in the Aegean Sea to the Black Sea, until the end of their life.

Due to these important movements, the Turkish fishery obtained abundant catch of Atlantic bonito in 1954. This increase probably resulted from recruitments at the age 0+, which were born in the Black Sea, who joined the stock in the Black Sea during the spring in 1954 (Artüz, 1958). Other important catches were obtained later. In 1956, the Turkish fishery reached a catch of about 55.5 \*10³ tonnes, and the USSR caught about 8.5 \*10³ tonnes in 1957. In Bulgaria, where the age group 1+ occurs only in autumn (September-December, mainly in October and November), the largest catch was obtained in 1954 (2 192 tonnes) (Ivanov and Beverton, 1985). The longest and most severe decline in the abundance of Atlantic bonito began in 1970 (Kocatas *et al.*, 1993) and continued until 1975 (Ivanov and Beverton, 1985). The causes of this phenomenon are still not clear, even though it might be correlated to a corresponding decline in immigration of the adult stocks into the Black Sea from the Sea of Marmara and the Aegean Sea. An additional explanation is supported by Zaitsev (2000), who correlated this decline with the strong sound emitted by ships' propellers in the Boshporus, which produce an acoustic barrier. Another possible reason for the decline was the overfishing by international fleets in the Black Sea from 1970 to 1980 (Ivanov and Beverton, 1985). Nevertheless, the presence each year of small quantities of bonito in the Black Sea is likely to result in a future recovery of the stock (Ivanov and Beverton, 1985).

The catch of *Auxis rochei* (sometimes also reported as *Auxis thazard*) in Turkey does not show any stability. The average catch per day by the purse seiners in Turkey was 72.8 tonnes in 1990; 18.4 tonnes in 1991; 108.6 tonnes in 1992; 456 tonnes in 1993 and 148,5 tonnes in 1994 (Bök, and Oray–1995).

The length structure of *Sarda sarda*, *Auxis rochei*, *Euthynnus alletteratus* and *Scomberomorus commerson* in the Turkish fisheries are reported in the previous chapter 3.0.

# 3.3 Fishery legislation

# 3.3.1 Governance of the Mediterranean and Black Sea

The Mediterranean and the Black Seas are two connected basins, surrounded by land and linked through the natural opening of the Straits of Gibraltar to the Atlantic Ocean and through the man-made Suez Canal to the Red Sea. The countries around this sea area have different traditions, stories, languages, cultures and state organizations, but they share among them an ancient link with the sea and with fishery. Finding the way to manage the shared resources together, at local or international level, (in practice, most of the existing species having halieutic interest) is a very difficult and complex exercise.

Much legislation has historical origins, but many laws were issued following the Second World War and as a consequence of political reorganization in the area. Specific international agencies were set up to deal with shared management issues under the UN umbrella.

The case of small tuna species is similar to many other pelagic species, which explains why in many cases specific legislation has not been designed, as these species are included with others having the same management.

Some information included in this report has been obtained from the recent IUCN compendium "Governance of the Mediterranean Sea. Outlook for the legal Regime" (Chevalier, 2005).

The Convention of Montego Bay, adopted on 10 December 1982 in Jamaica, stipulates that the sovereignty of any coastal State extends to an adjacent belt of sea, called the territorial sea, the breadth of which can extend up to a limit not exceeding 12 nautical miles. Most States in the Mediterranean and Black Seas have established a 12 nm territorial sea and only a few countries, namely Greece and Turkey in the Aegean Sea, still rely on narrower limits (6 nm).

Many treaties for a precise delimitation of the territorial sea in contiguous zones were endorsed between several Mediterranean and Black sea countries, such as Turkey and the former Union of the Soviet Socialist Republics (now Russian Federation) in 1973; France and Italy in 1986; Italy and Yugoslavia in 1975; Turkey and Bulgaria in 1997; Croatia and Bosnia and Herzegovina in 1999.

Since most Mediterranean states desire to preserve basin-wide access to fisheries, taking into account the presence of many islands and difficulties associated withdelimiting national waters which are still to be settled in this relatively narrow and complex sea, Mediterranean states have so far been reluctant to proclaim exclusive economic zones (EEZ)s. Nevertheless, in 1981, Morocco proclaimed a 200 nm EEZ, which in principle applies without distinction to both Atlantic and Mediterranean waters off the Moroccan coasts. However, Morocco has not yet enforced its EEZ legislation with regard to Mediterranean waters, partly due to the existence of some Spanish enclaves in the area. In 1983 Egypt declared that it "will exercise the rights attributed to it by the EEZ situated beyond and adjacent to its territorial sea in the Mediterranean and the Red Sea", it appears that the Egyptian declaration was followed by implementing legislation. Spain and France have proclaimed a 200 nm EEZ off their coasts, but have indicated that it is not applicable to Mediterranean waters. In 2004, Cyprus announced an EEZ in which rights and jurisdictions foreseen in the UNCLOS shall be exerted, and whose limit shall not extend beyond 200 nm from the baselines from which the breadth of the territorial sea is measured. The Maritime Code of Croatia, adopted in 1994, contains several provisions on the establishment of EEZ. However, such a zone has not been proclaimed and the Republic of Croatia has undertaken steps towards establishing a zone of ecological protection and fisheries. There is still an open discussion about the establishment of a sort of EEZ in the Libyan Arab Jamahiriya in 2005, going 62 nm beyond the national waters off the Gulf of Sirte and all the Libyan coast, which is considered valid by the Libyan authorities but not by some other states; indeed it is mostly considered as a Fisheries Protection Zone.

The Black Sea countries, on the contrary, have agreed EEZ for all relevant areas.

Where **international management** of fishery resources in the Mediterranean and the Black Seas is concerned, the tuna and tuna-like species are under the management responsibility of the International Commission for the Conservation of Atlantic Tuna (**ICCAT**). In 2008 ICCAT membership covered a total of 22 countries fishing in the area, including 2 non-bordering countries (EC Portugal and Japan). Other ICCAT members sometimes fish in the Mediterranean, but their catches are not reported separately eitherto ICCAT or to the GFCM.

The GFCM also has the responsibility of managing the fisheries in the area. In 2008 a total of 24 countries fishing in the Mediterranean or in the Black Sea were GFCM Members, including Japan. Five bordering countries or entities are not GFCM members.

The European Union (EU) is a supranational organization having the power to issue regulations on the fishery activities of its Member States which operate in the EU waters and on EU fleets. In 2008, a total of nine countries bordering the Mediterranean and the Black Sea were EU Members.

## **Fisheries protection zones**

In the Mediterranean there are five countries, namely Algeria, Malta, Spain, Tunisia and the Libyan Arab Jamahiriya, that have claimed Fisheries Protection Zones (FPZ) extending beyond their territorial waters.

In 1951 **Tunisia** claimed an exclusive fishing zone that is bordered for about half of its length by the 50 m isobath. The Tunisian fishing zone encompasses the rich bank called "Mammellone" by the Italian fishermen, considered as high seas by Italy.

**Malta** has claimed a 25 nm exclusive fishing zone since 1978, now included in the EC waters, mostly for the management of FAD (cannizzati) fishery.

In 1994 **Algeria** claimed an exclusive fishing zone, beyond its territorial sea and adjacent to it, which extends 32 nm from the western maritime border to Ras Ténés and 52 nm from Ras Ténés to the eastern maritime border.

In 1997 **Spain** claimed a 37-mile wide fisheries protection zone calculated from the outer limit of the territorial sea eastward into the Mediterranean Sea. The fisheries protection zone is delimited according to the line which is equidistant (median line) from the opposite coast of Algeria and Italy and the adjacent coast of France. In the preamble of the Royal Decree it is argued that extension of jurisdiction over fisheries resources beyond territorial waters is a necessary step to ensure adequate and effective protection of fisheries resources, particularly in view of the increasing fishing intensity (bluefin tuna) in recent years by ships flying non-Mediterranean flags.

In the Spanish fishing zone:

- (1) all ships flying non-EU flags are excluded (unless authorized);
- (2) the Spanish regulation 1626/94 applies;
- (3) control of fishing activities is exerted by Spanish authorities.

In 2005, **the Libyan Arab Jamahiriya** declared that the area to the north of Libyan territorial waters which extend up to 62 nm into the sea starting from the territorial sea line, represents a fishing area that falls under its jurisdiction and sovereignty.

# Zones of ecological protection

In a 2002 document laying down a Community Action Plan for the conservation and sustainable exploitation of fisheries resources in the Mediterranean, the European Union advocated the declaration of fisheries protection zones of up to 200 nm to improve fisheries management in the Mediterranean. It stressed the fact that establishment of fisheries protection zones would facilitate control and would contribute significantly to the fight against illegal, unreported and unregulated (IUU) fishing. The document emphasized the need to build a consensus through wide consultation and involvement of all countries bordering the Mediterranean basin, if such an undertaking is to be successful and effective. To achieve this, a common approach should first be agreed upon by Community Member States and, subsequently, by all countries in the region.

In 2003 **France** created an Ecological Protection Zone in the Mediterranean, although France did not assert an Exclusive Economic Zone for international reasons (in particular related to fishing), the EPZ allows for measures to be taken to limit pollution by foreign vessels. According to this new law, in this area the French authorities will be able to apply the competences recognized by international law in the field of protection and safeguarding the marine environment including scientific research. The EPZ along the French coasts in the Mediterranean extends further than 100 km offshore.

In the same year (2003), **Croatia** declared an Ecological and Fisheries Protection Zone (EFPZ) in the Adriatic. It extends temporarily to the Croato-Italian median line of the continental shelf in the Adriatic This EFPZ will allow Croatian authorities to protect its vulnerable marine environment and ensure sustainable harvesting of the fishing resources.

# The high seas in the Mediterranean

On the high seas, all States (whether coastal or landlocked) enjoy certain freedom of navigation and fishing; exercise of the latter is subject to some conditions. States which have the right for their nationals to engage in fishing on the high seas are subject to: (a) their treaty obligations; (b) the rights and duties as well as the interests of coastal States provided for in, amongst others, UNCLOS Article 63, paragraph 2, and Articles 64

to 67 and (c) obligations to conserve living resources of the high seas, to cooperate with other States in conserving and managing these resources, and to protect and correctly manage marine mammals.

For high seas law-enforcement, however, it is incumbent upon each State to apply international laws on matters within its jurisdiction.

The driftnet fishing ban falls, in many cases, under the High Seas Agreement. The resolutions 44/225 and 46/215 adopted in 1989 and 1991 by the United Nations recommended a moratorium on all the large pelagic driftnet fishery until June 30, 1992. In 1991, the United Nations banned the use of large-scale high seas driftnets having a length >2.5 km. Following this, European Regulation (EC) No. 345/92 prohibited driftnet fishing in the Mediterranean by nets exceeding a length of 2.5 km. A similar regulation was adopted in 1997 by the GFCM resolution 97/1. Finally, the adoption of European Regulation (EC) No. 1239/98 and later regulations totally banning the use of driftnets targeting swordfish, tuna and tuna-like species by EC fishing vessels within and outside EC waters from 1 January 2002. In 2004 the ICCAT adopted a driftnet ban for all the large pelagic fisheries in the Mediterranean Sea (Rec 03–04). The GFCM in 2005 decided to adopt the same ban (Rec. GFCM/2005/03).

No specific legislation is available for the small tuna species in the high seas, but they are always considered to be included among the large pelagic species.

#### National legislation related to small tunas fisheries

General rules are applied to all fisheries (including those associated with small tunas) in national legislations and it is not in the scope of this report to compile a comprehensive overview of the many existing regulations. This overview is thus limited to those rules which incorporate small tuna species fisheries.

# Albania

Albanian fisheries legislation provides a wide range of conservation and management measures combining technical, input control and catch control measures. Albanian law establishes a licensing system which states that "every navigating vessel used for professional fishing, as well as any other entity exerting professional fishing without using any vessel, must have a licence". Holders of professional or sports fishing licences are required to report information on their fishing activities periodically. The captain of every commercial fishing boat, whether national or foreign, are required to keep a logbook in which all required information must be regularly and legibly recorded.

The catching and selling of immature fish is prohibited (article 48 of regulation No. 1 of 1997). Tuna and tuna-like species whose minimum size is regulated are the following:

Scientific names	Minimum legal size in cm
Sarda sarda	30
Thunnus thynnus	70
Thunnus alalunga	40
Euthynnus alletteratus	30
Xiphias gladius	100

## Algeria

Algerian fisheries legislation combines a wide range of conservation and management measures.

The Legislative Decree No. 94–13 of 28 May 1994 establishes a licensing system applicable to all fishing activities taking place within waters under the national jurisdiction. It thus covers all forms of fishing whether or not a vessel is used. The Algerian fishery regulations in Executive Decree No. 95–38 of 28 January 1995 govern the fishing of highly migratory species by foreign fishing vessels in waters under national jurisdiction.

The Executive Decree No. 95–38 of 28 January 1995 rules that six species fall into the category of *highly migratory species*, namely: Bluefin tuna (*Thunnus thynnus*), skipjack (*Katsuwonus pelamis*), Atlantic bonito (*Sarda sarda*), little tunny (*Euthynnus alletteratus*), frigate and bullet tuna (*Auxis* spp.) and swordfish (*Xiphias gladius*). Foreign fishing vessels are required to be properly licensed to participate in this fishery (article 3). Fishing for highly migratory species must be exercised beyond the six-nautical mile area measured from the baselines (article 4). Purse seining and longlining are the only two fishing methods that can legally be used to catch highly migratory species within waters under Algerian jurisdiction (article 5).

An individual quota system is established whereby no vessel can harvest more than 500 tonnes of highly migratory species annually (article 8). Fishing permits are valid for one fishing trip only (article 7). Two observers appointed by the fishery administration and the coast guards are placed on board foreign fishing vessels (article 13). The captain of the foreign fishing vessel must keep a logbook in which fishing information relating to, *inter alia*, date, place, species and quantity of catch are recorded daily (article 19). In addition, at the end of the fishing trip, the captain is required to report catch and scientific data as shown in the forms annexed to the Executive Decree (article 17).

Two ministerial Decrees set out the minimum marketable size of highly migratory species, fix the commercial sizes of large pelagic fishes and the dates on which the commercial fishing seasons of these species open and close. The minimum commercial sizes are stipulated as follows:

Scientific names	Minimum legal (cm)
Thunnus thynnus	70 (6.4 kg)
Thunnus alalunga	50
Euthynnus alletteratus	40
Euthynnus pelamis	30
Sarda sarda	30
Auxis rochei	22

From 1 June to 31 July of each year a biological rest is observed during which the fishing of these species is strictly prohibited

The Decree of November 4 1995 determines the monitoring methods for the assessment of the commercial fishing of large pelagic fishes by foreign vessels in Algerian waters and subjects these vessels to technical, medical and administrative inspection. Moreover, this regulation specifies the mission of the observers, who are responsible for checking the conformity of the fishing gear used, for recording the captures and for ensuring that the ship operates in the authorized fishing zones.

The fishery of large pelagic species is regulated by the Executive Decree no. 06–367 of 19 October 2006, which establishes the rules for releasing the permits for the commercial fishery of these species in the waters under Algerian jurisdiction. This Decree lists six species, including *Euthynnus alletteratus*, *Auxis rochei*, *Katsuwonus pelamis* and *Sarda sarda*. Only two gears are permitted for these fisheries: the purse seine and the longline. A closed season is also enforced within the national waters from the 1<sup>st</sup> June to the 31<sup>st</sup> December (both during the day and night) for the longliners and from the 1<sup>st</sup> July to the 31<sup>st</sup> December for the purse-seiners.

## Bosnia and Herzegovina

No basic marine fisheries legislation has yet been issued in this country.

## Croatia

Croatia has adopted basic fisheries legislation as well as a series of regulations governing various aspects of both artisanal and commercial fishing. The Marine Fisheries Act of 22 April 1997 establishes a permit system applicable to both commercial and artisanal fishing operations.

The ordinance of 5 June 1996 on the protection of fish and other aquatic species establishes the minimum legal size of various species of fish and other aquatic organisms and sets out closed seasons for certain species of fish. (No information related to small tunas is available).

# European Union

Nine countries in the study area covered by this report, namely Bulgaria, Cyprus, France, Greece, Italy, Malta, Romania, Slovenia and Spain, are Member States of the European Union (EU). Where fisheries are concerned, guidance is provided by the Common Fishery Policy (CFP). It is therefore important to include a review of the relevant EC fisheries regulations in this study.

The EU has general competence in the field of fisheries, article 10 of Council Regulation (EEC) No. 3760/92 lays down the rules and measures for the conservation and management of fishery resources. It declares that Member States may adopt such measures in waters under their sovereignty or jurisdiction where:

• They involve strictly local stocks which are only of interest to fishermen from the Member State concerned, or they apply solely to the fishermen from the Member State concerned,

• They are compatible with the objectives of the Common Fisheries Policy (CFP) and are no less stringent than the measures governing the conditions of access to waters and resources and of the pursuit of exploitation activities adopted pursuant to Article 4.

The licensing system applies to all EC fishing vessels operating in the EC fishing waters, including the Mediterranean, or in the waters of a third country or on the high seas (article 5).

Regarding the fishing effort or the fishing capacity: Member States adopted a Multi-annual Guidance Programme aiming at ensuring a balance between resources and their exploitation through the restructuring of the EC fishing fleet (Council Decision No. 97/413/EC of 26 June 1997).

Where the technical measures are concerned, the most relevant for the conservation of fishery resources in the Mediterranean laid down in this Regulation, are summarized below and refer specifically to large pelagic fisheries:

- The use of encircling and towed nets set from a boat and operated from the shore (shore seines) must be prohibited as of 1 January 2002, unless it can be clearly established, on the basis of scientific data, that their use does not have a negative impact on the resources (article 2.3).
- The use of trawls, seines or similar nets is prohibited within three nautical miles of the coast or within the 50 m isobath, where that depth is reached at a shorter distance.
- Encircling nets (seines and *lampara* nets): the length of netting is restricted to 800 m and the drop to 120 m, except in the case of tuna seines.
- Minimum mesh size is 14 mm for encircling nets and 40 mm for towed nets (bottom trawls, surface trawls and anchored seines).
- Surface-set longline (floating): it is prohibited to have more than 60 km of longline on board and set per vessel.
- Supplementary measures: with the Council Regulation (EC) No. 1239/98, the Council agreed on
  a progressive driftnet ban, which came into effect fully as of 1 January 2002. The driftnet fishery
  is banned for a list of pelagic species, including all small tuna species and the landing of this
  species by driftnet vessels is prohibited. The Council Regulation (EC) No. 809/07 defined in
  details what a driftnet is from a technical point of view.
- Catch reporting: Council Regulation (EEC) No. 2847/93 of 12 October 1993 establishing a control system applicable to the Common Fisheries Policy requires that masters of Community fishing vessels exceeding 10 m in overall length keep a logbook of their operations, indicating in particular the quantities of each species caught and kept on board, the date and location of such catches and the type of gear used (article 6.1). In addition, the master of each such EC fishing vessel or his/her representative must, after each fishing trip and within 48 hours of landing, submit a declaration of catch to the competent authorities where the landing takes place (article 8.1).

Catches from a selected list of species, among the most representative in terms of landings by country, including those which are mandatory under the international obligation derived from GFCM or ICCAT, must be sampled a regular base according to a precise statistical scheme, under the Reg. (EC) 1543/2000 and further modifications. Some small tuna species are included in this list.

The EU fishery in the Mediterranean Sea is now regulated by Reg. (CE) no.1967/2006, which creates a legal framework for the sustainable management of fishery resources exploited by the EU fleets in the area. Under this regulation, which also governs other aspects of fisheries, several measures were adopted to improve the definition of the fishing gears.

# EC Bulgaria

As a Member of the European Union, Bulgaria is subject to the CFP and EU fisheries regulations. There is a minimum size for the Atlantic bonito, set at 28 cm. Data on national legislation on fishery for small tunas are not available for this report.

# EC Cyprus

As a Member of the European Union, Cyprus is subject to the CFP and EU fisheries regulations.

The Fisheries (Consolidation) Ordinance No. 2 of 1982 is the principal fisheries legislation in Cyprus. It dictates that no fishing vessel should engage in commercial fishing within the territorial waters of Cyprus without having obtained a licence. It also empowers the competent authority to impose conditions to the licence.

The Fisheries Regulation, 1991, determines the characteristics of nets (including mesh sizes), traps and longlines and regulates their conditions of use.

According to the Fisheries Law the Department of Fisheries and Marine Research is responsible for the collection and processing of fishery statistics, as well as their transmission to all international organizations and agencies. The collection of fishery statistics is based on the Fisheries Law, Chapter 135 and subsequent amendments of 1961 to 2000, as well as the Fisheries Regulations of 1990 to 2000, based on Article 6 of the Basic Law.

All trawlers and multi-purpose vessels are required by law to keep logbooks, while production data from the inshore fisheries are collected from a 10 percent sample of this fleet category. The collection of trawlers' data is carried out by the daily return of logbook sheets, which all skippers are required to hand in prior to landing their catch. The logbook sheets of the multi-purpose fleet are handed to the fisheries inspectors of the Department of Fisheries after each trip and always within one month of their last report.

No minimum size regulation is adopted for small tuna species.

#### EC France

France is a Member State of the European Union and is therefore subject to the CFP and relevant EU regulations.

Vessels flying the French flag, whether operating within the waters under the sovereignty or jurisdiction of France or outside these waters, are required, in accordance with EU regulations, to be properly licensed. Where appropriate, the type of authorized gear and the maximum quantity of fish that may be caught may also be mentioned on the licence.

The Order of 11 April 1997 introducing management measures regulating the coastal fishing in the continental Mediterranean dictates that fishing vessels equipped for commercial fishing operations known as *petite pêche* may be subject to a licensing regime when using, among other gears, purse seines or drift gillnets.

Decree No. 90–95 of 1990 determines the types of nets, fishing practices and fishing methods that can be used in the Mediterranean Sea; among them: gillnets, seine nets, lines and others.

The Order of 19 December 1994 laying down technical measures for professional fishing in the continental Mediterranean regulates the technical characteristics of fishing gears and the conditions of their use.

Licences authorizing the use of purse seines may only be issued in respect of vessels whose length is greater than 6 m and less than 18 m (article 11). The holder of a licence permitting the use of seine nets for the capture of small pelagics may use light devices to attract these species. However, it is prohibited for each licensed vessel to use more than one supporting boat equipped with fishing lamps (article 12).

With regard to trawl nets, the tonnage of catch per hauling of species other than sardines, anchovies, mackerels, tuna species, horse mackerel and bogues must not exceed 10 percent of the total live weight, provided that 70 percent of the total live weight is made of sardines and/or anchovies (article 7). Where purse seines are concerned, the tonnage of catch per hauling of species other than small pelagic, large pelagic, horse mackerel and bogues must not exceed 10 percent of the total live weight (article 13).

The Decree No. 90–618 of 11 July 1990 as amended, which regulates recreational fishing activities, empowers the competent authorities within the limit of their jurisdiction, to take measures aiming at reducing the number or type of fishing gear that may be kept on board vessels used for recreational fishing; (article 5) and establishing the list and characteristics of authorized gear that can be used for underwater fishing or fishing alongside the shore, prohibiting the capture of certain species or restricting the quantity that can be caught.

#### EC Greece

As a Member of the European Union, Greece is subject to the CFP and EU fisheries regulations.

Data on national legislation on fishery for small tunas are not available for this report. No minimum size is adopted for small tuna species. A surface longline ban is enforced every year, from September to December.

## EC Italy

As a Member State of the European Union, Italy is subject to the CFP and EU regulations applicable to the Mediterranean.

Most of the Italian fishery rules rely on the L. 14 luglio  $1965 \, n^\circ$  963 and the subsequent modifications, including many Ministerial Decrees and Regional laws. The Law n. 963 is implemented according to the DPR 2 October 1968 n. 1639. The Ministerial Decree of 26 July 1995 lays down the rules governing the granting of fishing licences; a fishing licence is required for every vessel operating within Italian waters.

The minimum landing size for marine resources are set out in Presidential Decree No. 1639 of 2 October 1968 and where the small tuna species are concerned, two of them are listed: *Sarda sarda* (25 cm) and *Euthynnus alletteratus* (30 cm).

Several Ministerial Decrees in 1990, 1991 and 1992 were issued to regulate driftnet fishery, that was banned in 2002, thus enforcing the EC Regulation.

#### EC Malta

As a Member of the European Union, Malta is subject to the CFP and EU fisheries regulations. The Fish Industry Act of 1953 empowers the competent authority to issue fishing licences to all the skippers in charge of any class of fishing vessels and to regulate the use of fishing gears, including nets, lines, floats and lampara.

Use of seine nets (*tartarun*) is prohibited within bays and creeks. However, special temporary permits may be granted for the use of such nets within the prohibited areas for the purpose of catching migratory fish (sections 14 and 17). The mesh size of seine nets must not be less than 8,5 mm measured when the net is wet (section 13).

Trammel and gillnets are not allowed to be used from 15 February to 15 July each year in those areas where the use of seine nets is prohibited. However, special derogation permits for the use of these nets within the prohibited areas may be granted should shoals of mature anchovies, sardines, mackerels, Atlantic bonito or other pelagic fish appear.

#### EC Romania

As a Member of the European Union, Romania is subject to the CFP and EU fisheries regulations. According to the information available for this report, no specific Romanian fishery regulation is related to the small tuna species, except for the minimum sizes.

## EC Slovenia

As a Member of the European Union, Slovenia is subject to the CFP and EU fisheries regulations. According to the information available for this report, no specific Slovenian fishery regulation is related to the small tuna species.

## EC Spain

As a Member of the European Union, Spain is subject to the CFP and EU fisheries regulations.

The Royal Decree No. 681 of 28 March 1980 dictates that no Spanish fishing vessel is allowed to operate outside the waters under Spanish sovereignty or jurisdiction without having acquired a temporary fishing permit. This permit authorizes the vessel to carry out the fishery in specified area(s) and for a period not exceeding one year.

The Royal Decree No. 71 of 23 January 1998 requires that all fishing vessels flying the Spanish flag targeting tuna and similar species in the Mediterranean Sea, whether in waters under Spanish jurisdiction or sovereignty or on the high seas, be properly licensed (article 13).

The Royal Decree No. 71 of 23 January 1998 regulates the capture of tuna and tuna-like species by vessels flying the Spanish flag in the Mediterranean Sea. This decree was adopted pursuant to the recommendation formulated by ICCAT in 1994 which stipulates that Member States must take all necessary measures to ensure a 25 percent reduction in the production of tuna and tuna-like species in the Mediterranean by the end of 1998. Provisions of this Royal Decree apply to the fishery of five species of fish, namely *Thunnus thynnus* (Bluefin tuna), *Auxis* spp., *Sarda sarda*, *Thunnus alalunga*, *Euthynnus alleteratus* (article 2).

It contains technical and management measures:

- It establishes the list of fishing gears that can be legally used for catching these species: tuna traps and similar gears, gillnets, purse seines, and lines with hooks (article 3).
- The maximum length of gillnets is restricted to 2,500 m and their mesh size must not be less than 50 mm. It is prohibited to fish any *Xiphias gladius*, *Thunnus thynnus*, *Thunnus alalunga* or *Isurus oxyrinchus* with this type of net (article 5).
- No lines with hooks other than surface longline, handline, trolling line and pole-and-line with live bait can be used to catch the species listed in the Decree; the minimum hook sizes are regulated and set in relation to the target species (article 7).
- Tuna and tuna-like fishing is prohibited at depths less than 50 m, except by traps and similar gear (article 8).
- If necessary and after consultation with the competent scientific authority, the Minister responsible for fisheries may establish seasonal closures for this type of fishing (article 9).
- The Royal Decree empowers the competent authority to limit the fishing effort through the establishment of a day-at-sea programme, and if necessary set a TAC and determine individual fishing quotas (articles 11 and 12).
- Masters of fishing vessels participating in the tuna and tuna-like species fishery are required to submit information about their fishing activities to the fisheries management authority by the 15th of every month (article 16).

An Order of 8 March 1999 regulates the use of surface longlines by vessels flying the Spanish flag operating in the Mediterranean Sea, whether in waters under Spanish jurisdiction or sovereignty or on the high seas (article 1). The length of longlines and the number of hooks with which they can be fitted vary in relation to the targeted species as follows:

- Longlines used for the capture of palometa, melva (*Auxis* spp.), bonito (*Sarda sarda*), atun blanco and bacoreta (*Euthynnus alletteratus*) must not exceed 25 000 m in length and must not be equipped by more than 10 000 hooks;
- Longlines used to target swordfish and make shark must not exceed 60 000 m in length and must not be equipped with more than 2 000 hooks (article 3).
- The sizes of hooks are also set in relation to the target species (article 4).
- It is prohibited for vessels authorized to fish by surface longlines to keep on board and use any other type of fishing gear simultaneously (article 5).
- The fishing effort is limited to a maximum of 20 days at sea per month and vessel (art. 9).

The Order of 22 October 1990, as amended, prohibited the use of driftnets in waters under the Spanish jurisdiction or sovereignty, except in the Mediterranean. In this area, the use of driftnets is subject to the following restrictions:

- The mesh size of driftnets used to catch melva (*Auxis* spp.), bonito (*Sarda sarda*) and similar species of small tunas must be not less than 150 mm;
- Driftnets must not exceed 1500 m in length (article 4).
- No gillnets of any type can be used to catch swordfish, tuna and make shark (art. 5).

The use of driftnets was subsequently banned by the enforcement of the EC regulation in 2002.

The Royal Decree No. 2349 of 28 November 1984 regulates the use of surrounding nets throughout the waters under the jurisdiction or sovereignty of Spain.

A Royal Decree of 4 July 1924 lays down the technical measures for the use of tuna traps (*almadraba*) in the waters under the jurisdiction or sovereignty of Spain.

# EC United Kingdom (Gibraltar)

As a Member of the European Union, the territory of Gibraltar (United Kingdom) is subject to the CFP and EU fisheries regulations. No information on any fishery regulation for small tuna species has been made available for this report.

## Egypt

The main Egyptian fisheries legislation is Act No. 124 of 18 August 1983 on fishing, aquatic resources and fish farming. Since then it seems that no major fisheries regulations have been adopted to implement this Act.

The Egyptian legislation provides a variety of conservation and management measures; the above mentioned Act requires that all fishing vessels operating within Egyptian territorial waters be properly licensed. It empowers the Minister responsible for fisheries to define the number of fishing licences to be issued for every class of vessel and fishing area. A vessel should not be transferred from one fishing area to another without having been authorized to do so by the fisheries management authority. This measure is designed to control the level of fishing effort that can be sustained in each fishing area (Gulf of Suez, Red Sea, Mediterranean Sea).

Every individual fisherman or master of a fishing vessel is required to submit data relating to fishing activities.

A number of issues that were addressed in this main fisheries Act have not yet been implemented, as no regulation has been adopted so far. Apparently, no fishing gear specifications have yet been prescribed, thus fishing nets and other fishing gears are not subject to any length and/or mesh-size restrictions.

# Georgia

No information on any fishery regulation for small tuna species in Georgia has been made available for this report.

## Israel

The fisheries legislation in Israel is based on two main legal instruments, namely the Fisheries Ordinance of 1937 as amended, and its implementing regulations laid out in the Fisheries Rules of 1937, as amended.

As a general rule, fishing vessels not registered in an Israeli port or place are not eligible for a fishing licence to operate in the territorial waters. The licensing authority may restrict the use of a licence with respect to the area within which the vessel may fish, the fishing activity and gear that can be employed from each vessel. Vessels operating hand-lines for fishing are exempted from the requirement to obtain a licence (sections 8A and 9 of the Fisheries Rules of 1937 as amended).

The master of any fishing vessel operating within Israeli territorial waters is required to keep a logbook in which information about the fishing activities must be recorded.

It is prohibited to use surface longlines of more than 6 000 m in length. The minimum mesh sizes for the nets must be not less than 12 mm (knot to knot) when new or 11 mm (knot to knot) when used or 10 mm (knot to knot) in any condition for any nets other than trawl nets and entangling nets.

The minimum landing size is not specified for small tuna fish.

Finally, in order to control the fishing effort of their fleet, the fisheries management authority restricts the maximum number of fishing licences that may be issued each year.

#### Lebanon

According to the Lebanese basic fisheries legislation and regulations made available for this report, it seems that fishery conservation and management measures focus mainly on the use of sardine and *chinchilla* nets and dredges, listing only the full protection measures for marine turtles, whales and seals.

No information is available about specific rules to be applied for the small tuna species fisheries.

## Libyan Arab Jamahiriya

The Law No. 14 of 1989 establishes a licence regime, this states that no fishing vessel, whether national or foreign, can operate within the Libyan territorial waters without having previously obtained a licence. Licences are issued for a 3-year period and are renewable.

Resolution No. 80 of 1991 laying down technical measures for the conservation and management of fishery resources defines the technical characteristics of fishing vessels, the list of authorized gear and equipment, the net specifications and the minimum landing sizes of commercial species of fish and other aquatic organisms, however no small tunas are listed.

#### Monaco

No information on any fishery regulation for small tuna species in Monaco has been made available for this report.

#### Montenegro

No information on any fishery regulation for small tuna species in Montenegro has been made available for this report.

## Morocco

The basic fisheries legislation in Morocco establishes a licensing system applicable to every vessel, whether national or foreign, operating within waters under Moroccan sovereignty or jurisdiction. A fishing licence is valid for a maximum period of one year (article 2).

The Order of 23 April 1934 regulates the use of surrounding nets in the territorial waters of Morocco, setting out the maximum length and height of such nets:

- 200 m in length and 30 m in height when used to catch sardines;
- 260 m in length and 45 m in height (but no less than 30 m in height) for the catching Scombrids, including Atlantic bonito and mackerels (article 2).

This Order was modified by the Decree No. 2–58–848 of 16 July 1958, prohibiting the use of surrounding nets in Moroccan territorial waters by fishing vessels exceeding 40 GRT.

With regard to gillnets, it prohibits:

- the use of gillnets whose mesh size is less than 70 mm (wet net);
- the use of gillnets exceeding 200 m in length and 30 m in width;
- the setting of gillnets by vessels other than those specifically fitted for this type of fishing;
- the setting of gillnets at a distance less than 200 m from each other (parallel to the coast) and at a distance less than 100 m perpendicular to the coast.

The decree No. 2–92–1026 of 29 December 1992 dictates that holders of fishing licences are required to communicate information relating to the fishing activities of each vessel at least once a year (article 2).

The Order No. 1154–88 of 3 October 1988 sets the minimum landing size of commercial species of fish, crustaceans, shellfish and molluscs occurring within Moroccan waters. No size limitation exists for small tuna species.

## Palestine

No information on any fishery regulation for small tuna species has been made available for this report.

#### Russian Federation

No information on any fishery regulation for small tuna species in the Russian Federation has been made available for this report.

# Syrian Arab Republic

The main fisheries legislation in the Syrian Arab Republic is the Legislative Decree No. 30 of 1964 supplemented by the Resolution No. 460 of 29 March 1965, which indicate that any person who wishes to undertake in fishing in the Syrian territorial waters is required to obtain a fishing permit (article 4 of Resolution No. 460 of 1965).

Conservation and management measures are listed as area and time restrictions. The Resolution No. 460 of 1965 establishes the list of authorized fishing gear (article 13). It includes fishing rods, hooks, spears, fishing traps and traps.

No particular measures concerning the small tuna species fishery is reported in the Legislation.

# Tunisia

The main Tunisian legislation on fishery is the Law No. 94–13 of 31 January 1994 as amended, and it aims to manage fishing effort in the various Tunisian fishing zones, to rationalize the harvesting of living resources, to protect them and preserve their habitats. No fishing vessel is allowed to fish within the Tunisian waters without having previously obtained an authorization to do so. Foreign fishing vessels are not permitted to operate therein unless for research or educational purposes (article 4 of Law No. 94–13 of 1994). This Law empowers the competent authority to define the characteristics of authorized fishing gears and the limits for their use (article 8), it establishes the list of prohibited fishing gears (article 9), and determines the areas and the periods in which fishing is prohibited (article 7 as modified by Law No. 99–74 of 26 July 1999).

The number of authorizations for fishing is predetermined by the decision of the apposite authority for the protection of the Environment and it is related to the fishing potential in the various zones. With regard to the various gears able to catch, among other species, small tunas, the rules are the following:

- The mesh size for gillnets must be at least 30 mm (per side). For the trammel, the mesh size of the net side must be at least three times of that of the main net.
- The mesh of the trawling nets must measure at least 20 mm (per side).
- The surrounding nets used for small pelagic species must have a minimum mesh size of 12 mm (per side).
- The mesh of the surrounding nets used for fishing tuna and other related species must be at least 50 mm (per side). The use of surrounding nets is prohibited at depths of less than 20 m.
- There are no particular national rules for the surface longlines targeting small tuna species.

There is no minimum landing size for small tuna species.

## **Turkey**

The Turkish Plan for the development of the Fishery is mainly focused on the sustainable exploitation of resources, institutional restructuring, strengthening of the institutional capacity and improvement of the necessary infrastructures, in view of the adoption of the Common Fisheries Policy.

As regards the limitations to be applied to the small tuna species fisheries, the following should be considered:

- Atlantic bonito (*Sarda sarda*): fishery by fixed nets is prohibited in the Turkish territorial waters between 1 April to 31 August. The use of longlines for bonito is permitted between 15 and 31 August. In Black Sea the fishery targeting Atlantic bonito is only permitted in the moonlight with gillnets, outside the previous reported closure, in the territorial waters from Kerempe Cape to the Bulgarian border.
- Little tunny (*Euthynnus alletteratus*), plain bonito (*Orcynopsis unicolor*), leer fish and greater amberjack: their fishery is permitted in the territorial waters between Mıhlı Stream and the Syrian border between 1 May and 31 May. A permit (Appendix 1) is required for the fishing

vessels requesting derogation and it should be released by the Province administration. In the Aegean Sea, it is prohibited to fish these species in the territorial waters east of the line between the estuary of River Meriç and Boztepe Cape, Büyük Kemikli Cape, Bozcaada Batı Cape and Küçükkuyu Mıhlı Stream, from 15 April to 15 August.

- The art. 15 establishes the minimum size for the following tuna and tuna-like species: bluefin tuna (90 cm), swordfish (130 cm), Atlantic bonito (25 cm) and little tunny (45 cm), A 5 percent tolerance is allowed for these species.
- The art. 16 prohibits the harvesting of these species, among others, by surrounding nets in the following areas: a) in the Bosphorus Strait, b) in the Strais of Dardanelles; c) in the traffic navigation zone between the Bosphorus and the straits of Dardanelles; d) in the Istanbul Islands, e) in Muğla Province, Güllük Bay, the Tuzla Strait to the east of the line connecting Bombataşı Cape and Marata Cape, f) in the area to the north of the line connecting the southern end of the Büyük Ziraat Island and Zeytin Cape.
- Purse seining is prohibited a) in the Black Sea, Marmara Sea, the Bosphorus and the Straits of Dardanelles between 1 May to 31 August; b) in the Aegean Sea, in the territorial waters between the river Meriç and Mihli Stream from 15 April to 15 August, and in the territorial waters between Mihli Stream and Eşen Stream from 1 May to 31 August; c) in the Mediterranean Sea, in the territorial waters between the Eşen Stream and Anamur Cape from 1 May to 31 August, and in the territorial waters between Anamur Cape and the Syrian border from 1 May to 15 September.
- The purse seine fishery for little tunny, plain bonito, leer fish and amberjack is permitted between Mıhlı Stream and the Syrian border from 1st May to 31 May.
- The maximum depth of purse seines which can be used in the Marmara Sea is 165 m (90 fathom).
- Fishing with non-pursing cast nets is permitted during the year up to a depth of 22 m, with or without trammel net and without eyebolt and wire.
- Purse seining is prohibited in all Turkish territorial waters shallower than 18 m, while fishing with cast nets is prohibited in waters shallower than 11 m. However, purse seining in waters up to a depth of 11 m is permitted in the territorial waters in the Black sea between Köpekkaya Cape in Cide District of Kastamonu Province and the Bulgarian border, and in the Marmara Sea from 1st September to 1st December; fishing with cast nets is permitted in İzmir Bay up to a depth of 6 m. In the Mediterranean Sea, surrounding net fishery is prohibited in the territorial waters between the Seyhan River and Yumurtalık Shelter, in waters shallower than 10 fathom (18 m), in the area between the Kaladuvar Shelter and the Seyhan River, in waters shallower than 11 m, and in the territorial waters between Yumurtalık Shelter and Akıncı Cape, in waters shallower than 14 m.
- Art. 18 includes the rules for harvesting the fishery resources with seine nets, gillnets and other fishing nets. The following rules can also be applied to small tuna species.
- All sorts of seining with igrip (seine net usually employed as a beach seine in Aegean and Mediterranean regions), trata (haul net used in Aegean and Mediterranean regions), tarlakoz (a pair seine that is local to Ayvalık), manyat (lower type of beach seine, used in the Marmara Sea) and other beach seines, are prohibited in all the Turkish territorial waters; these seine nets and the equipment enabling their use are prohibited on board fishing vessels. However, fishing with manyat is permitted outside the period from 1st May to 30 September in the areas specified by the provincial administrations.
- Fishing with haul nets (trata) in the Aegean Sea is permitted in the area east of the line between gribucak Cape to Babakale Cape, except from 1 April to 15 July. A permit is required.
- In cast net fishing areas specified by the provincial administrations, the harvesting with seine nets such as ığrıp (beach seine), manyat and tarlakoz (pair seine) and all types of gillnets is prohibited.

- In the Aegean and Mediterranean seas, all and any captures by shear legs are prohibited.
- All types of set nets and spearing are prohibited within 200 m of the coast line of Trabzon Province, of District, between Solaklı Stream to Hopa Port, from 1 April to 7 June.

#### Ukraina

No information on any fishery regulation for small tuna species in Ukraina has been made available for this report.

## Bibliography consulted

- Addis, P., Cau, A., Davini, M.A., Secci, E. and Scibaldi, G. 1997. Collection of tuna data catches by trapnets in Sardinia: historical (1825–1980) and recent catches (1992–1995). *Col.Vol.Sci.Pap*, *SCRS/1996/133.132–139*.
- Alemanyh, F. 1997. Ictioplancton del Mar Balear. Ph. D. thesis, Univ. Iles Balears.
- **Anon.** 1976. Report on the tuna fisheries development programme for the Government of Libyan Arab Republic, Univ. Mar. Cons. Co., 32 pp. (Mimeo)
- **Artŭz, M.İ.** 1957. Bazı Pelajik Balıklarımızda Görülen Av Periyotları. Et ve Balık Kurumu, Balıkçılık Araştırma Merkezi Raporları. Seri; Deniz Araştırmaları B. No: 1, Istanbul, 40 s.
- **Artüz, M.İ.** 1958. Seasonal and Annual Fisheries of *Sarda sarda* "torik and palamut". Et ve Balık Kurumu Balıkçılık Araştırma Merkezi Raporları. Seri B, No 3: 31 p. (in Turkish)
- **Artűz, M.İ.** 1958. Torik-Palamut (*Sarda sarda*) ların Mevsim ve Senelere Bağlı Av Periyotları. Et ve Balık Kurumu, Balıkçılık Araştırma Merkezi Raporları. Seri; Deniz Araştırmaları B. No: 3, Istanbul, 17 s.
- **Belloc, G.** 1954. Les thons de la Méditerranée. Première note: germon, pélamid et melva. Proch. Tech. Pap.Gen. Fish. Counc. Medit., FAO 2: 283–318.
- **Bilecenoglu, M., Taskavak, E., Mater, S. and Kaya, M.** 2002. Checklist of the marine fishes of Turkey. Zootaxa (113):1–194.
- **Bok, T. and Oray, I.K.** 1995. A preliminary report on the investigations of the bullet tuna (Auxis rochei, Risso 1810) caught in the Turkish waters. Col.Vol.Sci.Pap. ICCAT, 44(1): 144–146; SCRS/1994/057.
- **Bok, T. and Oray, I.K.** 2001. Age and Growth of bullet tuna Auxis rochei (Risso,1810) in Turkish waters *Col.Vol. Scie.Pap ICCAT* 52(2):708–718 SCRS/00/48
- Buhan, E., Yılmaz, H., Morkan, Y, Büke, E. and Yüksek, A. 1997. Güllük ve Gökova Körfezleri için Yeni Bir Av Potansiyeli: *Scomberomorus commerson* (Lacepède, 1800) (Pisces: Teleostei) "A new catch potential for Güllük Bay and Gökova Bay: *Scomberomorus commerson* (Lacepède, 1800) (Pisces: Teleostei)". In Akdeniz Balıkçılık Kongresi / Mediterranean Fisheries Congress 9–11 Nisan / April 1997. İzmir (Ed. Belgin Hoşsu). 937–944. (in Turkish)
- **Chevalier, C.** 2005. Governance of the Mediterranean Sea. Oulook for the legal Regime. IUCN-Med, Malaga (Spain)
- Collette, B.B. 1986. Scombridae. In: P.J.P. White head, M.-L. Bauchot, J.-C. Hureau, J. Nielsen, and E. Tortonese (eds.), Fishes of the North-eastern Atlantic and the Mediterranean. Vol II,. pp. 981–997. UNESCO, Paris. France.
- **Collette, B.B.** 2001. Scombridae. Tunas (also, albacore, bonitos, mackerels, Speerfishes, and wahoo). p. 3721–3756. In: K.E. Carpenter and V. Niem (eds.) FAO species identification guide for fishery purposes. The living marine resources of the Western Central Pacific. Vol. 6. Bony fishes part 4 (Labridae to Latimeriidae), estuarine crocodiles. FAO, Rome.
- **Collette, B.B. and Nauen., C.E.** 1983. FAO species catalogue. Vol. 2. Scombrids of the world. An annotated and illustrated catalogue of tunas, mackerels, bonitos and related species known to date. FAO Fish. Synop. 125(2). 137 p.
- **Dardignac, J.** 1962. La bonite du Maroc Atlantique (*Sarda sarda* Bloch). Rev. Trav. Inst. Pêches Marit. 26(4): 399–406.
- **Demir, M.** 1957. Migrations of *Sarda sarda* Bloch in the Marmara and Aegean Seas; The Probable Spawning Places and Time. GFCM Technical Paper. No: 18, pp 27.
- **Di Natale, A., Mangano, A., Celona, A., Navarra, E. and Valastro, M.** 2005. First information about the Atlantic bonito (*Sarda sarda*) catch composition in the Tyrrhenian Sea and in the Strait of Sicily in 2002 and 2003. Col. Vol. Sci. Pap. ICCAT, 58(4): 5 p.
- Di Natale, A., Mangano, A., Celona, A., Navarra, E., Valastro, M., Asaro, A. and Bascone, M. 2001. Osservazioni sulla pesca dei grandi Scombroidei nei bacini tirrenici e dello Stretto di Sicilia. Report

- to: Ministry of Agricultural, Food and Forestry Resources, Direction General for Fishery and Aquaculture, Rome: 300 p.
- Di Natale, A., Mangano, A., Maurizi, A., Montaldo, L., Navarra, E., Pinca, S., Schimmenti, G., Torchia, G. and Valastro, M. 1995a- A review of driftnet catches by the Italian fleet: species composition, observers data and distribution along the net. Third Expert Consultation on Stock of Large Pelagic Fishes in the Mediterranean Sea, Fuengirola, Spain, 1994). Col. Vol. Sci. Pap. ICCAT, 44 (1): 226–235.
- **Di Natale, A., Mangano, A., Navarra, E. and Valastro, M.** 1995b. Osservazioni sulla pesca dei grandi Scombroidei nei bacini tirrenici e dello Stretto di Sicilia (prosecuzione). Report to: Ministry of Agricultural, Food and Forestry Resources, Direction General for Fishery and Aquaculture, Rome: 329 p.
- Di Natale, A., Labanchi, G., Mangano, A., Maurizi, A., Montaldo, L., Navarra, E., Pederzoli, A., Pinca, S., Placenti, V., Schimmenti, G., Sieni, E., Torchia, G. and Valastro, M. 1992. Gli attrezzi pelagici derivanti utilizzati per la cattura del Pescespada (*Xiphias gladius*) adulto: valutazione comparata della funzionalità, della capacità di cattura, dell'impatto globale e della economia dei sistemi e della riconversione. Report to: Ministry of Merchant Marine, Direction General for Fishery and Aquaculture, Roma: 350 p. + 60 suppl.
- Dieuzeide, R. and Novella. 1953
- **Dieuzeide, R.** 1929. Sur quelques scombriniens des côtes algériennes, *Bull. Stat. Aquicult. Pêche castiglione,* (2ème fasc) 133–159.
- **Doumenge, F.** 1998. L'histoire des pêches thonières. Col.Vol.Sci.Pap, 50(2): 753–803.
- **Duclerc, J., Sacchi, J., Piccinetti, C., Piccinetti-Manfrin, G., Dicenta, A. and Barrois, J.M.** 1974. Nouvelles données sur la reproduction du thon rouge, *Thunnus thynnus* (Linnaeus), et d'autres espèces de Thonidés en Mediterraneé. Rev. Trav. Inst. Pêches maritime, 37: 163–176.
- **Ehrenbaum, E.** 1924. Scombriformes. Report on the Danish Oceanografical Expeditions 1908–1910. Mediterranean and Adjacent Seas, 2 (A, 11).
- **El-Tawil and Gashti.** 1998. An overview of Tuna catches in Libya Methodology-Biology and statistics scrs/98/92. 166–168.
- **Farrugio, H.** 1981. Exploitation et dynamique des populations de thon rouge, Thunnus thynnus (Linné, 1758), Atlanto-Méditerranéennes. Thèse de Doctorat d'Etat, Université des sciences et Techniques du Languedoc, Montpellier, 226 pp.
- Franičevič, M., Sinovčič, G., Čikeŝ Keč, V. and Zorica, B. 2005. Biometry analysis of the Atlantic bonito, *Sarda sarda* (Bloch, 1793), in the Adriatic Sea ACTA ADRIAT 46 (2): 213 222.
- **Frimodt, C.** 1995. Multilingual illustrated guide to the world's commercial warmwater fish. Fishing News Books, Osney Mead, Oxford, England. 215 p.
- **Fromentin, J.M., Fonteneau, A. and Farrugio, H.** 2000. Biological reference points and natural long-term flucuations: the case of the eastern Atlantic bluefin tuna. *Col.Vol.Sci.Pap*, 51(6): 2072–2083 (2000) *SCRS/1999/054*.
- Golani, D., Orsi Relini, L., Massutí, E. and Quignard, J.P. 2002. CIESM Atlas of Exotic Species in the Mediterranean. Vol. 1. Fishes. F. Briand (ed.). 256 pages. CIESM Publishers, Monaco.
- **Hattour, A.** 2000. Contribution à l'étude des poissons pélagiques des eaux tunisiennes, Thèse de Doctorat, Faculté des Sciences de Tunis, Université d'El Manar II. 327pp.
- **Hattour, A.** 2004. Analyse démographique des captures de thon rouge et de la thonine des madragues tunisiennes. *Bull. Inst. Natn. Scien. Techn. De Salammbô, Vol.*, 2005.
- **Hattour, A.** 2004. Commentaires des prises de thon rouge a la madrague tunisienne de Sidi Daoud. SCRS/2004/p98
- **Hattour, A.** 2005. Préservation de la spécificité d'une ancienne technique de pêche: La madrague tunisienne de Sidi Daoud et sa production de thon rouge (*Thunnus thynnus*, Linnaeus, 1758) *Bull. Inst. Natn. Scien. Techn. Mer de Salammbô. Vol.32*.
- **Ivanov, L. and Beverton, R.J.H.** 1985. The Fisheries Rsources of the Mediterranean, Part 2, Black Sea Etud. Rev., GFCM. No: 60, 135 p.
- **Kahraman**, **A.E.** 1999. The determination of age and growth parameters of Atlantic little tunny (*Euthynnus alleteratus* Raf., 1810) caught in Turkish waters, Istanbul University, Institute of Science, Fisheries Program, PhD Thesis, Istanbul.
- **Kahraman, A.E.** 2005. Preliminary investigations on Atlantic black skipjack (*Euthynnus alletteratus* Raf, 1810) in the eastern Mediterranean Sea. SCRS/2004/072 Col. Vol. Sci. Pap. ICCAT, 58(2): 502–509.

- **Kahraman, A.E. and Oray, I.K.** 2001. Age and growth of Atlantic little tunny (*Euthynnus alletteratus* Raf.,1810) in Turkish waters. Collective Volume of Scientific Papers, Vol. LII, ICCAT, International Commission for the Conservation of Atlantic Tunas, SCRS/00/049, 719–732, Spain.
- **Kahraman, A.E. and I.K. Oray.** 2001. The determination of age and growth parameters of Atlantic little tunny *Euthynnus alletteratus* (Rafinesque, 1810) in Turkish waters. ICCAT Col.Sci. Papers, 52 (2) 719–732.
- Kailola, P.J., Williams, M.J., Stewart, P.C., Reichelt, R.E., McNee, A. and Grieve, C. 1993. Australian fisheries resources. Bureau of Resource Sciences, Canberra, Australia. 422 p.
- **Kocatas, A., Koray, T., Kaya, M. and Kara, O.F.** 1993. Review of the fishery researches and their environment in the Sea of Marmara. Studies and Reviews. G.F.C.M., 64: 87–143.
- **Kutagil, N.** 1979. Denizlerimizdeki Önemli Balıkların Biyolojisi. TC Gıda ve Hayvancılık Bakanlığı Su Ürünleri Genel Müdürlüğü, İstanbul Bölge Müdürlüğü. Teknik Rapor. 58 s.
- Macías, D., Lema, L., Gómez-Vives, M.J. and de la Serna, J.M. 2006a. Some biological aspects of small tunas (*Euthynnus alletteratus*, *Sarda sarda & Auxis rochei*) from the south western Spanish Mediterranean traps. SCRS/2005/103 Col. Vol. Sci. Pap. ICCAT, 59(2): 579–589 (2006)
- Macías, D., Lema, L., Gómez-Vives, M.J. and de la Serna, J.M. 2006b. A preliminary approach to the bullet tuna (*Auxis rochei*) fecundity in the Spanish Mediterranean. Col. Vol. Sci. Pap. ICCAT, 59(2): 571–578 (2006) SCRS/2005/102
- Macías, D., Gómez-Vives, M.J. and de la Serna, J.M. 2006c. Some reproductive aspects of bullet tuna (*Auxis rochei*) from the south western Spanish Mediterranean. Col. Vol. Sci. Pap. ICCAT 58(2): 484–495
- **Majarova, A., Tkacheva, K.S.** 1960. Distribution and Conditions of Reproduction of Pelamid (*Sarda sarda*) in the Black Sea According to Data of the Period 1956–1957. Rapp. Comm. Int. Mer Medit. Vol. XV. Fasc. 3, pp. 17–23.
- **McPherson, G.R.** 1992. Age and growth of the narrow-barred Spanish mackerel (*Scomberomorus commerson* Lacepède, 1800) in north-eastern Queensland waters. Aust. J. Mar. Freshwat. Res. 43(5):1269–1282.
- Mostarda, E., Romeo, T., Scotti, G., Tarusello, M., Campo, D., Castriota, L., Consoli, P., Esposito, V., Florio, G. and Andaloro, F. 2004. The pelagic small-scale fishing fleet of the north-eastern Sicilian sea. Summaries of 39th EMBS, *Genoa. Biol. Mar. Medit.* 11 (2004) (3), p. 366.
- **Nikolov, D.C.** 1960. Biologie des Pelamiden (*Sarda sarda*, Bloch 1793) in Schwarz meer. In: Bulg., Russ. and Ger. summ. Tr. Tsentr. Nauch. Izsl. Inst. Rib. Varna 3:91–115.
- **Numann, W.** 1954. Coralance et Migrations des Pélamides (*Sarda sarda*) dans les Eaux de la Turquie. CGPM Documents de Travail, 3, Reunion. Doc. 42.
- Öğretmen, F., Yılmaz, F., Koç, H. and Torcu, H. 2005. Gökova Körfezi (Güney Ege Denizi) Balıkları Üzerine Bir Araştırma "An Investigation On Fishes Of Gökova Bay (Southern Aegean Sea)". Baü Fen Bil. Enst. Dergisi 7,2: 19–36. (in Turkish)
- Orsi Relini1, L., Garibaldi1, F., Cima1, C., Palandri1, G., Lanteri1, L. and Relini, M. 2005. Biology of *Atlantic bonito*, *Sarda sarda* (Bloch, 1793), in the western and central Mediterranean a summary concerning a possible stock unit, SCRS/2003/078 Col. Vol. Sci. Pap. ICCAT, 58(2): 575–588 (2005)
- **Piccinetti, C. and Oniccioli, H.** 1998. Contribution a la connaissance des captures du thon rouge par les madragues, GFCM, ICCAT meeting Genoa ITALY SCRS/98/95 pp 23.
- **Piccinetti, C., Piccinetti-Manfrin, G. and Soro, S.** 1996. Larve di Tunnidi in the Mediterranean. Biol. Mar. Medit., 3: 303–309.
- Plusquellec, P. 1956. Les madragues de Tunisie: Pêche maritime, 942 : 385–389
- Por, F.D. 1978. Lessepsian migration. Springer-Verlag, Berlin, Heidelberg, New York. 228 p.
- **Postel, E.** 1955. Contribution à l'étude de la biologie de quelques Scombridae de l'Atlantique tropico-oriental, *Ann. Stn. Oceanogr. Salammbô*, (10) 1–167.
- **Postel, E.** 1964. Les thonidés d'Afrique du Nord. Proc. Symp. Scombroid Fishes, Part I. Mar. Biol. Assoc. India, Symp. Ser. 1: 211–220.
- **Postel, E.** 1973. Thunnidae. Check-list of the fishes of the north-eastern Atlantic and of the Mediterranean. Clofnam I. Editors: J.C. Hureau and Th. Monod, Paris. UNESCO.
- **RAC/SPA.** Regional Activity Centre for Specially Protected Areas. 2003. Effects of fishing practices on the Mediterranean sea: Impact on marine sensitive habitats and species, technical solution and recommendations, Project for the Preparation of a Strategic Action Plan for the Conservation of Biological Diversity in the Mediterranean Region, (SAP BIO).

- **Rey, J.C. and Cort, J.L.** 1978. Nota sobre los primeros resultados de la campaña de marcado de túnidos frente al litoral de Castellón. Bol. Inst. Esp. Oceanogr. 4 (3): 140–142
- **Rey, J.C. and Cort, J.L.** 1981. Contribution à la connaissance de la migration des Scombridae en Méditerranée Occidentale. Rapp. P-V, Commn. Int. Explor. Scient. Mer Méditerr., 27: 97–98.
- **Rey, J.C., Alot, E. and Ramos, A.** 1984. Sinopsis biológica del bonito, *Sarda sarda* (Bloch), del Mediterráneo y Atlántico Este. Iccat, Coll. Vol. Sci. Pap. 20(2): 469–502.
- **Rey, J.C., Alot, E. and Ramos, A.** 1986. Growth of the Atlantic bonito (*Sarda sarda* Bloch, 1793) in the Atlantic and Mediterranean area of the Strait of Gibraltar. Inv. Pesq. 50 (2): 179–185.
- **Robert, M. and Roesti.** 1966. The Declining Economic Role of the Mediterranean Tuna Fishery American Journal of Economics and Sociology 25 (1), 77–90.
- **Rodriguez Roda, J.** 1966. Estudio de la bacoreta, *Euthynnus alleteratus* (Raf.) bonito, *Sarda sarda* (Bloch) y melva, *Auxis thazard* (Lac.), capturados por las almadrabas españolas. Inv. Pesq. 30: 247–292.
- **Rodriguez Roda, J.** 1981. Estudio de la edad y crecimiento del bonito, *Sarda sarda* (Block), de la costa sudatlantica de España. Inv. Pesq. 45(1):181–186.
- **Rodriguez Roda, J.** 1983. Edad y crecimiento de la melva, *Auxis rochei* (Risso), del Sur de España. Invest. Pesq. (Barc.), 47 (3): 397–402.
- **Sabatés, A. and Recasens, L.** 2001. Seasonal distribution and spawning of small tunas, *Auxis rochei* (Risso) and *Sarda sarda* (Bloch) in the northwestern Mediterranean. Sci. Mar. 65 (2): 95–100.
- Santamaria, N., Deflorio, M. and De Metrio, G. 2005. Preliminary study on age and growth of juveniles of Sarda sarda, *Bloch and Euthynnus alletteratus Rafinesque*, caught by clpeoids purse seine in the Southern Italian Seas, SCRS/2004/087 Col. Vol. Sci. Pap. ICCAT, 58(2): 630–643 (2005)
- **Secor, D.H. and Chesney, E.J.** 1997. Summary of a workshop: Otolith microconstituent analysis of Atlantic Bluefin tuna. ICCAT warking document scrs/97/62 13 pp.
- **Shakman, E.A. and Kinzelbach, R.** 2007. Distribution and characterization of lessepsian fishes along the coast of Libya. Acta Ichthyol. Pisc. 37(1):7–15.
- **Torcu, H. and Mater, S.** 2000. Lessepsian Fishes Spreading Along the Coasts of the Mediterranean and the Southern Aegean Sea of Turkey. Turk J Zool 24: 139–148.
- **Uchida, R.N.** 1981. Synopsis of biological data on frigate tuna, *Auxis thazard*, and bullet tuna, *Auxis rochei*. FAO Fish. Synop. 124.
- **Yesaki, M. and Arche, F.** 1994. A review of the Auxis fisheries of the Philippines and some aspects of the biology of frigate (*Auxis thazard*) and Bullet (*Auxis rochei*) tunas in the Indo-Pacific tuna fisheries. Vol. II pp. 409–439.
- **Yoshida, H.O.** 1980. Synopsis of biological data on bonitos of the genus *Sarda*, *FAO Fish. Synop*. (1980), p. 118.
- **Zaitsev, Yu.** 2000. Mediterranean–Black Sea Faunal Exchange. In Proceedings of the International Symposium "The Aegean Sea 2000", 5–7 May 2000, Bodrum-Turkey (Ed. Bayram Öztürk): 1–7.
- **Zengin, M., Karakulak, F.S. and Oray, I.K.** 2005. Investigation on bonitos (Sarda sarda, Bloch 1793) on the southernen Black Sea coast of Turkey. *SCRS/2004/073 Col. Vol. Sci. Pap. ICCAT*, 58(2): 510–516 (2005)
- **Zupanovic, S., Mugahid, A. and Gerges, M.** 1985. Some ecological aspects of Bluefin tuna (*Thunnus thynnas L.*) Bull. Mar. Res. Cent. Tripoli N 64, 5–41pp.
- Zusser, S.G. 1954. Biology and fishery for bonito in the Black Sea. Tr. VNIRO 28:160–174.

# 4. SOCIO-ECONOMICAL ASPECTS OF THE SMALL TUNA SPECIES FISHERIES IN THE MEDITERRANEAN AND BLACK SEA

Many difficulties were encountered to get access to the proper databases in order to obtain the necessary data for the purposes of this report. Nevertheless, the few data collected allowed the construction of a preliminary analysis, which may be considered as a first step towards a better understanding of the relevance of these fisheries.

These species were and are under-considered, this is mainly due to the fact that most of the species are exploited as subsistence resources for many artisanal fishermen and local communities. A further consideration is that landings and catches are obtained by a great number of small vessels, mostly belonging to the small-scale segment of the fleets, landing everywhere and without actively directing the product towards a particular market. With a few exceptions (Turkey is one), the fisheries related to the small tuna species are not usually considered able to catch significant quantities or to activate productive economic