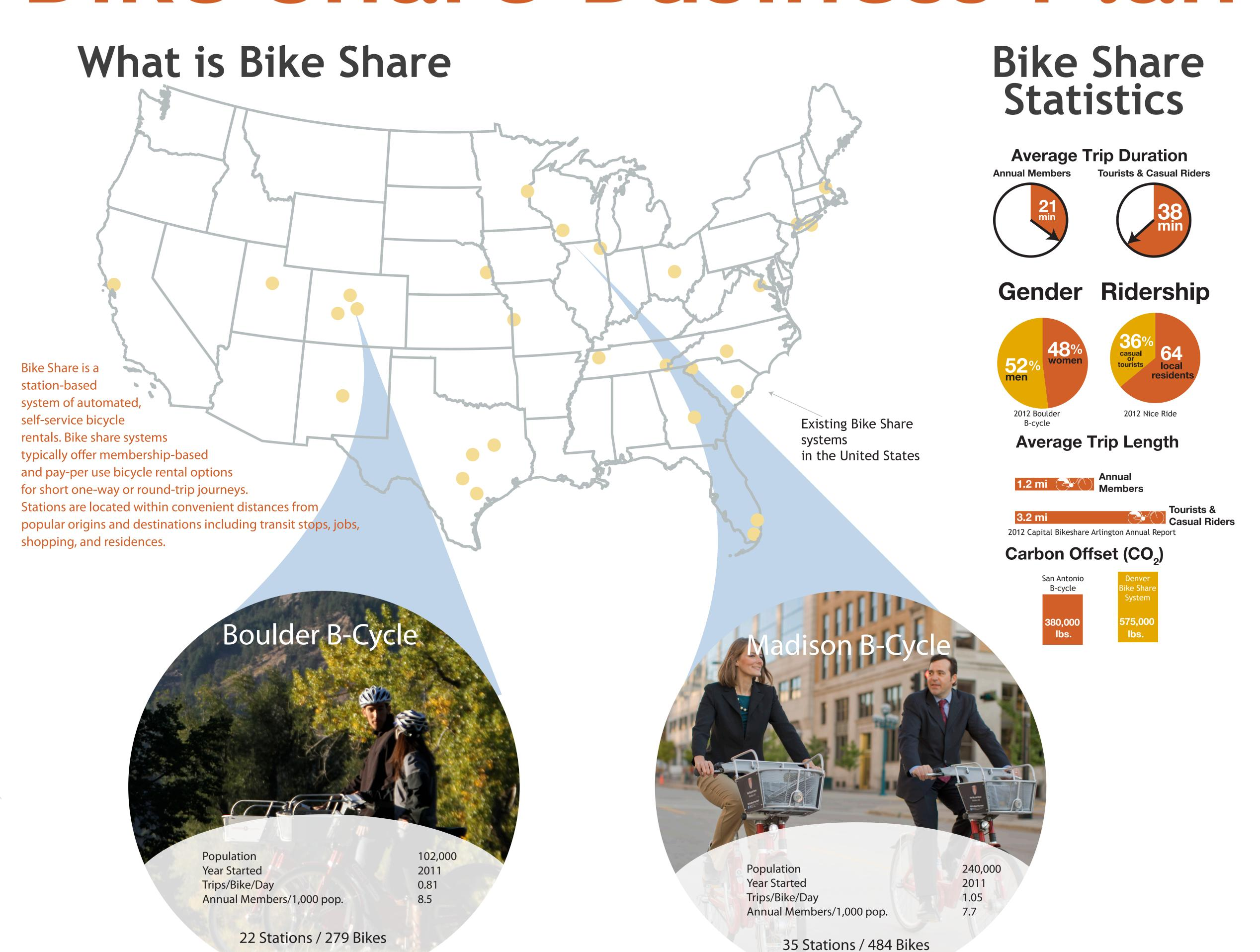


Bicycle Plan Fort Collins innovate sustain connect

Bike Share Business Plan



In order to expand the public bike system in Fort Collins, the City completed a Bike Share Business Plan in the spring of 2014.

What Can Bike Share Do for Fort Collins?

- Complement and extend transit trips including MAX
- Provide transportation options by increasing bicycling
- Provide convenient access to destinations for all socioeconomic groups
- Attract new users to bicycling through a seamless, worry-free bike share experience
 - Provide a new financially sustainable transportation operation

Check Out the Full Business Plan!

www.fcgov.com/bikeshare

Next Steps for Bike Share

- City to issue RFP for Bike Share vendor
 - Potential Bike
 Share launch in
 Spring 2015

























Potential Bike Share System

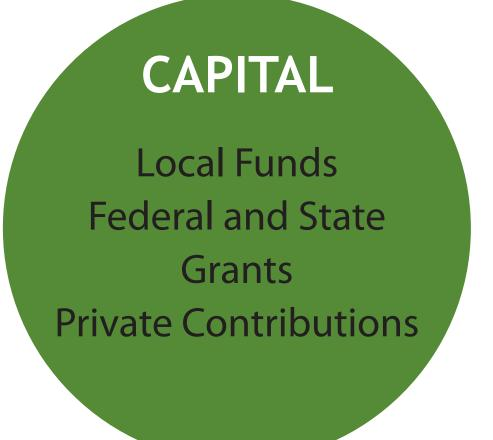
Potential System Costs For 20 Express Self Check-Out Stations and Bike Library



Capital

Operations (per year)

Funding Sources



OPERATIONS

Membership Fees
Usage Fees
Sponsorship
Local Funding

Proposed Bike Share Fees

MEMBERSHIP FEES
Annual
\$65
24-Hour
\$7

USAGE FEES

0-30 min

\$0

30-60 min

\$2

Each add'l 30 min.

\$2

Proposed Governance Model

Public Agency Ownership, Third Party Operator

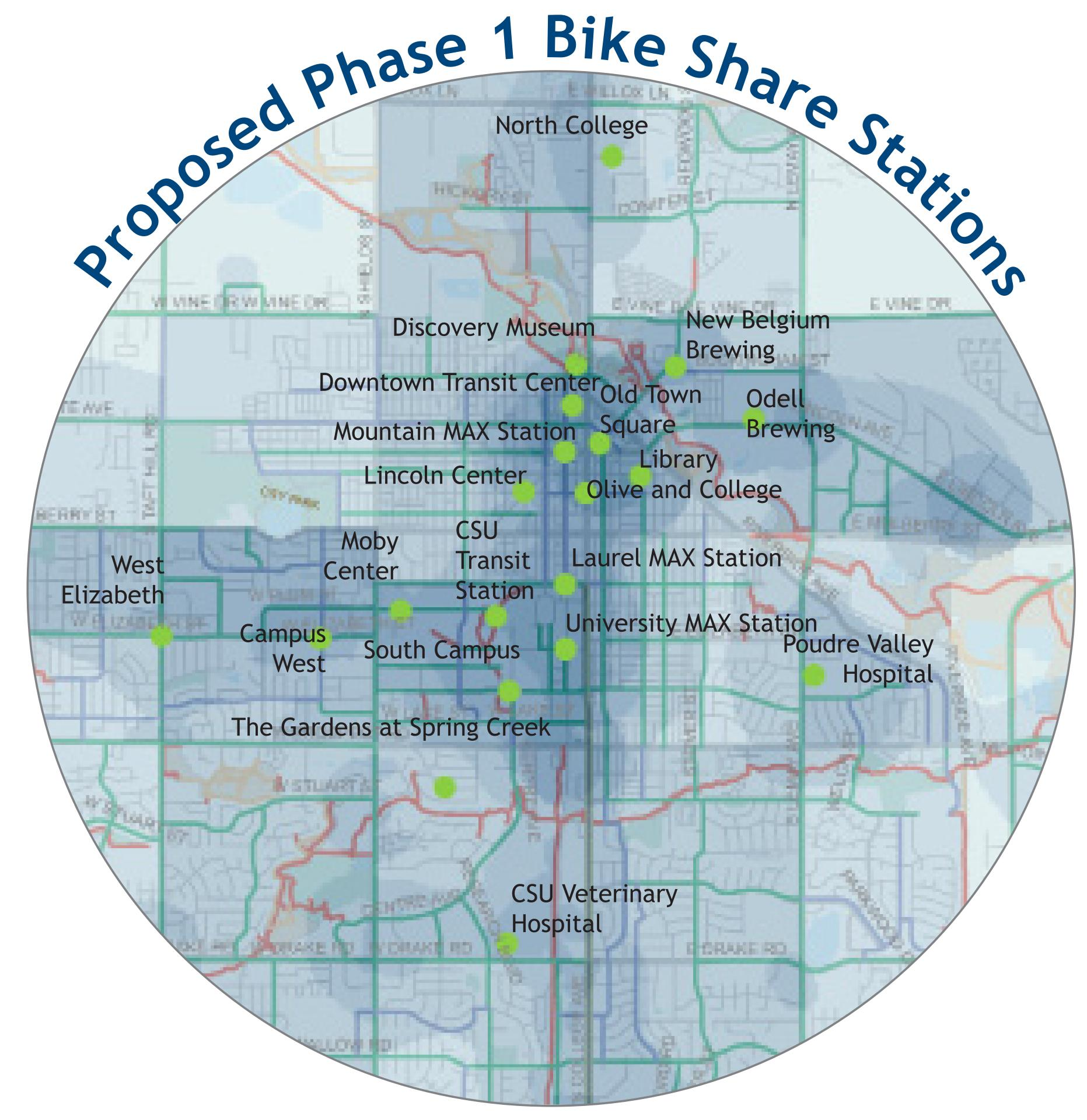
ADVANTAGES

- Maximizes agency control and transparency
- Offers fundraising diversity
- Organizational mission aligns with many of the goals of bike sharing
- Profits can be reinvested into the system, potentially in lower demand areas
- Makes use of the established skills of a private operator
- Similar to current Bike Library Model which has a proven record of success

DISADVANTAGES

- Risk and ongoing financial responsibility are taken on by the agency
- Financial and operating performance is not the only priorities
- City-owned systems can be difficult to expand beyond jurisdictional boundaries





The bike share system will complement the existing Bike Library through the introduction of 20 express self-checkout stations that serve Downtown, Old Town, the CSU campus, and the Elizabeth, Plum, and Lincoln corridors. Station locations were selected from a weighted analysis of where people live, work, play, shop, and take transit.

