

ISSN: 2347-5129 IJFAS 2014; 1(3): 86-93 © 2014 IJFAS www.fisheriesjournal.com Received: 21-10-2013 Accepted: 25-10-2013

Akash Kachari

Department of Zoology, Rajiv Gandhi University, Rono Hills, Itanagar- 791112, India Email: akashkachari20@gmail.com

Budhin Gogoi

Department of Zoology, Rajiv Gandhi University, Rono Hills, Itanagar- 791112, India Email: gogoi_budhin@yahoo.in

Rashmi Dutta

Department of Zoology, Rajiv Gandhi University, Rono Hills, Itanagar- 791112, India Email: Rashmidutta07@gmail.com

Kamhun Aran

Department of Zoology, Rajiv Gandhi University, Rono Hills, Itanagar- 791112, India Email: kamhunarn@gmail.com

Pritha Ghosh

Department of Zoology, Visva Bharati University, Santiniketan- 731235, India Email: mail4pritha@gmail.com

Sudipta Maitra

Department of Zoology, Visva Bharati University, Santiniketan- 731235, India Email: Smaitra3@gmail.com

Samir Bhattacharya

Department of Zoology, Visva Bharati University, Santiniketan- 731235, India Email: Bhattacharyasa@gmail.com

Debangshu .N.Das

Department of Zoology, Rajiv Gandhi University, Rono Hills, Itanagar- 791112, India Email: debangshu.das@rgu.ac.in

Correspondence:

Debangshu N. Das Department of Zoology, Rajiv Gandhi University, Rono Hills, Itanagar- 791112, India Email: debangshu.das@rgu.ac.in_ Tel: +91 9436220201

Habitat Preference of an Endangered Hill Stream Catfish *Olyra longicaudata* (McClelland) From Arunachal Pradesh, India

Akash Kachari, Budhin Gogoi, Rashmi Dutta, Kamhun Aran, Pritha Ghosh, Sudipta Maitra, Samir Bhattacharya, Debangshu N. Das

ABSTRACT

Habitat predilection of *Olyra longicaudata*, was studied systematically in a mountain stream of Dengka village of papumpare district Arunachal Pradesh, India. The enumeration of habitat parameters *in-situ* revealed that this catfish has the specialized and distinguishable habitat fondness in lotic system. This fish is basically bottom dweller and prefers the places with rocky stream beds, devoid of clay and detrital deposits, surrounding areas enriched with larval and aquatic insects, crustaceans, annelids, molluscs etc. The fish prefers shallower and clear running water but cool, soft, slightly alkaline with high level of dissolved oxygen and under a good cover of riparian vegetation. The population properties of the species showed a dismal picture with adult count going remarkably down.

Keywords: Olyra longicaudata, Dengka, lotic system, endangered.

1. Introduction

North- east India is considered as one of the hot spots of freshwater fish biodiversity in the world ^[32]. Arunachal Pradesh (AP) is the largest state in North east India both in geographical area and having river drainage networks and harbours innumerable rivers and rivulets which are the home to diverse species of freshwater fishes having numbers of species endemic to this region. AP is regarded as the unique type locality for more than 11 freshwater fish species in the world ^[6]. The drainage system traverse through steep mountains to foothills flood plains forming environmentally variable segments of stream habitats facilitating mosaic of microhabitat complexes and assemblages of fishes in different stages of the life cycle.

Human demands on freshwater ecosystem have risen steeply over the past century, leading to increasing threat to biodiversity around the world ^[17]. Many fish species are on the verge of extinction, the reason behind human proclivity to shape and modify the environment leading to loss of habitat and degradation of environment .Freshwater fish are one of the most threatened taxonomic groups ^[15] because of their high sensitivity to the quantitative and qualitative alteration of aquatic habits ^[33, 28, 47]. The loss of fish diversity is undesirable on the basis of aesthetic, ecological, economical and ethical arguments ^[19] and aquatic habitat management becomes a great challenge ^[17] which requires detail characterization of habitat based on the target species to be conserved. Such approaches of conservation and management of freshwater fish are very scanty and whatever studies have been conducted so far is limited only to food fishes of the major river systems ^[39, 44].

On the view point of conservation, the habitat provides the foundation upon which the biological processes of organisms, structure of population and communities occur ^[49]. The assemblage of any fish in any water bodies is directly influenced by physical habitat, effects of disturbance on the environment ^[30] being bio indicator through its water quality, geomorphology, water connectivity or flow regime ^[12]. Understanding all those habitat relationship is essential for proper management and development of conservation strategies of a particular fish species ^[31, 55]. With this backdrops the present research aims to habitat predilection of *Olyra longicaudata* one of the most endangered endemic catfish inhabiting mountain streams of eastern Himalaya has been under taken aiming to assess their natural status of richness, habitat ecology, threats and conservation possibilities in particular.

2. Materials and methodology

2.1 General survey and selection of site:

For the selection of habitat study site intensive field survey was done by performing sequential field trips (Table 1) and occasional fishing. For quantitative assessment of the population status, sampling in rivers and streams of Papum Pare was conducted following all indigenous and available scientific methods used for catching fishes from hill streams. The primary investigation revealed that the distribution of *Olyra longicaudata* population is sparse and mostly restricted to some streams of the foothills region. So, keeping in view the abundance, accessibility and feasibility from every aspect the streams of Dengka village was selected for the study of

habitat ecology. Dengka is a small village situated at a distance of 45 km from Itanagar town under Doimukh revenue circle at a latitude of $27^{0}11'38.6'$ N and longitude $93^{0}52'38.7''$ E. The streams of this area have good cover of riparian vegetations and drains into a small rivers namely Patiya or Dhekia river (Figure 1), which flows through middle of this village. This small river originates from the dense forested and mountainous region of Ranga reserve forest and flows through different stretches of Arunachal Pradesh and finally drains into the Ranga River (one of the major tributary of Subansiri River). In Assam Patiya or Dhekia River is known as Pabha River which covers a distance of 102 km before meeting river Ranga.

Table 1: Co-ordinates of the ra	ndom sampling s	sites along with their	Visible Parameters
---------------------------------	-----------------	------------------------	--------------------

S.	Random sampling sites	coordinates		Visible Parameter			
No		Latitude	Longitude	Substrate Dominance	Riparian cover	Human interference	Catch frequency
1	Dikrong river (Banderdewa)	27°06′44.31″N	93°49′33.89″ E	1	+	+++	+
2	Karsingsa Nalla	27°06′55.28″N	93°48′26.05″ E	4	++	+++	+
3	Nirjuli A sector nalla	27°07′06.7″N	93°47′56.40″ E	4	++	+++	+
4	Poma Nadi	27°04′01.43″N	93°31′25.75″ E	5	++	++	+
5	Poma Nalla	27°03′42.34″N	93°31′15.69″ E	5	+++	+	+
6	Chimpu Nalla	27°04′47.10″ N	93°36′33.13″ E	5	++	++	+
7	Nirupjuli Nalla	27°07′55.14″ N	93°44′49.75″ E	4	+	+++	+
8	Dikrong river (Doimukh)	27°08′20.95″ N	93°44′52.32″ E	4	+	+++	+
9	EMCHI Nallah	27°08′32.35″N	93°46′03.22″ E	4	++	++	+
10	Hati Nallah	27°08′45.04″N	93°46′28.35″E	4	+++	++	+
11	Tulan Nallah	27°08′42.44″ N	93°46′54.05″ E	4	+++	++	+
12	Gumto Nallah	27°08′58.04″ N	93°47′23.13″ E	4	++	++	+
13	Nyortha Nallah (Yupia)	27°08′50.23″N	93°42′41.50″ E	5	+++	++	+
14	Rono Basti	27°09′14.18″ N	93°45′34.05″ E	4	++	+++	+
15	Tumru Basti	27°09′43.94″ N	93°46′40.7″E	4	++	+++	+
16	Midphu	27°10′35.53″ N	93°47′10.19″ E	4	+	+++	+
17	Kimin	27°18′12.14″ N	93°58′32.34″E	5	++	++	+
18	Deb Nadi (Segalee)	27°14′52.26″ N	93°29′57.03″E	5	++	+	+
19	Dengka	27 ⁰ 11'38.6'' N	93°52'38.7'' E	3	+++	+	+++

5 =Boulder, 4 =Cobble, 3 =Pebble, 2 =Gravel, 1 =Sand, 0 =Silt and Clay, + =Low, ++ =Medium, +++ = High

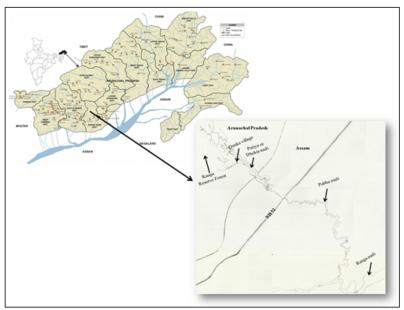


Fig 1: Map of the sampling site along with route of Patiya or Dhekia river

2.2 Biotic and Abiotic parameters:

The collection of samples and analysis of the water parameter of the streams were assessed maintaining all standard protocols. The altitudinal and co-ordinate variations were recorded with global positioning system (GPS, Garmin eTrex Legend). Both atmospheric and water temperature was measured with the help of Mercury thermometer graduated upto 100 °C. The pH, dissolved oxygen (DO), total dissolved solids (TDS), electrical conductivity (EC), salinity was assessed using systronic water analyzer 361. Total alkalinity (TA) mgl⁻¹ ^[4], free carbon dioxide (FCO₂) mgl⁻¹ ^[51], total hardness (TH) mgl⁻¹ ^[4] of samples was estimated titrimatically following standard methodology. The sampling of plankton was done following standard method ^[4] and identified upto genus level using standard literatures ^[18, 8, 3]. The substrate composition of the stream bed was assessed ^[13] by line quadrate method. Standard data sheets were prepared based on standard protocols ^[38] and habitat inventory manual ^[41] for studying the riparian vegetation of the study site. The parameters considered for study were vegetation type, vegetation stage, dominant land use and sign of soil erosion

3. Results

3.1 Physical and chemical parameters

Seasonal variation in physical and chemical attributes has been presented in Table 2. The pH recorded at the study sites varied from 6.8 ± 0.42 to 7.6 ± 0.04 . The maximum was recorded during pre-monsoon and the minimum during post-monsoon.

While others physical parameters such as air temperature, water temperature, water current, TDS, conductivity were evaluated that respectively ranged from 22.8 ± 3.54 to 28.6±2.34 (°C); 19.8±3.63 to 24.8±1.18 (°C); 0.94±0.03 to 1.07±0.14 (m/s); 45.13±6.86 to 66.24±31.01 (ppt) and 202.5 \pm 53.72 to 240 \pm 32.37 (µ mhos cm ⁻²) at the stream sites. Chemical parameters of the stream included dissolved oxygen (DO), dissolved carbon dioxide (DCO₂), alkalinity, hardness and salinity. The DO recorded ranged from 6.4±1.35 to 8.4±0.51 (mg/l) having maximum DO during pre-monsoon and minimum during monsoon. While other chemical parameters showed significant variation during each of the sampling in the stream which were between 2.2 ± 0 to 3.3 ± 1.27 (mg/l); 31.5 ± 9.19 to 76.94 ± 1.21 (mg/l); 6 ± 1.14 to 6.7 ± 1.5 (mg/l) respectively for DCO₂, alkalinity, hardness and salinity. Being freshwater stream, the salinity ranging 11±0.01 to 0.14±0.07 (ppt) was almost uniform throughout the whole study period between Nov 2011 to Oct 2012 (Figure 2).

Table 2: Seasonal variation in physical and chemical parameters from Dengka stream during November 2011 - October 2012

Parameter	Pre- Monsoon	Monsoon	Post- Monsoon	
Physical and chemical				
pH	7.6 ± 0.04	7.5 ± 0.35	6.8 ± 0.42	
-	(7.63 – 7.73)	(7.05 - 7.8)	(6.41 - 6.9)	
Air temp. (°C)	22.8 ± 3.54	28.6 ± 2.34	25.9 ± 3.23	
	(19.7 – 26.3)	(26.7 – 31.4)	(22.5 – 29.8)	
Water temp. (°C)	19.8 ± 3.63	24.8 ± 1.18	22 ± 2.52	
	(16.6 - 24.5)	(23.8 - 26.5)	(18.4 – 23.8)	
Water current (m/s)	0.94 ± 0.03	1.07 ± 0.14	1.04 ± 0.14	
	(0.88 - 0.94)	(0.96 - 1.29)	(0.89 - 1.20)	
TDS (ppt)	45.13 ± 6.86	66.24 ± 31.01	63.7 ± 26.88	
	(41.26 - 55.39)	(41.66 - 106.2)	(48.62 - 104)	
Conductivity	202.5 ± 53.72	240 ± 32.37	206.25 ± 123.21	
(µ mhos cm ⁻²)	(146 – 274)	(201 - 274)	(114 – 382)	
DO (mg/l)	8.4 ± 0.51	6.4 ± 1.35	8.3 ± 0.73	
	(8.04 – 9.2)	(5.6 - 8.5)	(7.6 – 9.2)	
DCO ₂ (mg/l)	2.2 ± 0	2.7 ± 1.1	3.3 ± 1.27	
	(2.2)	(2.2 - 2.4)	(2.2 - 2.4)	
Alkalinity (mg/l)	76.94 ± 1.21	31.5 ± 9.19	41.95 ± 35.90	
	(75.69 – 78.6)	(60.21 – 75.18)	(59.6 - 76.65)	
Hardness (mg/l)	6 ± 1.14	6.7 ± 1.5	6.25 ± 1.25	
	(5 – 8)	(5 - 8)	(5 – 8)	
Salinity (ppt)	0.12 ± 0.01	0.11 ± 0.01	0.14 ± 0.07	
	(0.05 - 0.3)	(0.1 - 0.13)	(0.05 - 0.23)	

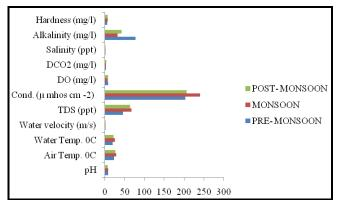


Fig 2: Seasonal variation in physical and chemical parameters from Dengka stream during November 2011 - October 2012

3.2. Biological Parameter:

Zooplankton counts were comparatively low in comparison to Phytoplankton. Phytoplankton counts ranged from 59 to 90 (units/l) whereas Zooplankton ranged between 8 to 13 (units/l) Zooplankton. The maximum count was recorded during postmonsoon and minimum during monsoon for both the planktonic life forms (Figure 3). 7 genera of Bacillariophyceae, 9 genera of chlorophyceae and 6 genera Zooplankton were sampled from the stream (Table 3).

S. No	Family	Genus
	Phytoplankton	
1	Bacillariophyceae	Navicula
		Pinnularia
		Gomphonema
		Melosira
		Tabellaria
		Surirella
		fragillaria
2.	chlorophyceae	Closterium
		Euastrum
		Cosmarium
		Spirogyra
		Zygnema
		Ülothrix
		Microspora
		Oedogonium
		Netrium
	Zooplankton	
3	Copepod	Diaptomus
	••	Epischura
4	Tubillaria	Microstomum
		Bothrioplana
5	Cladocera	Daphnia
6	Rotifera	Asplancha

 Table 3: Planktonic community sampled from Dengka stream during November 2011 – October 2012
S. No Family

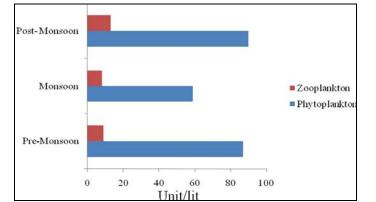
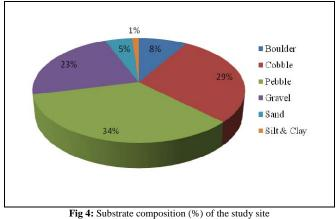


Fig 3: Seasonal variation of planktonic community from Dengka stream during November 2011 - October 2012

3.3. Substrate composition

Substrate components studied (Figure 4) were Boulders, Cobbles, Pebbles, Gravels, Sands and silts. The stream sites

were dominated with pebbles having 34% of the total substrate followed by cobble (29 %), gravel (23 %) boulder (8 %), sand (5%), silt and clay (1%) composition was remarkably low.



3.4. Riparian vegetation:

The study was focused on the vegetation types, vegetation stages, dominant land uses and bank shapes of the site. The findings (figure 5) revealed the dominance of shrubs (12.28%)

in vegetation types, shrubs (11.4%) and mature (11.4%) stages dominating the vegetation stages, land used for agriculture (11.4%) was recorded as the most dominant form of land use and bank shapes was found mostly sloping (17.54%).

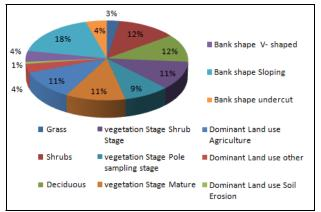


Fig 5: Riparian composition (%) of the sampling site

3.5. Population status and size frequency:

Population distribution (Figure 6) of *Olyra longicaudata* showed larval stages dominating the pre-monsoon and post-monsoon period while adult stages dominated in the monsoon season. Percentile population (Figure 7) frequency of this species during sampling season showed that the size group (7.6–8.5 cm) was dominant followed by the group (6.6-7.5 cm) size.

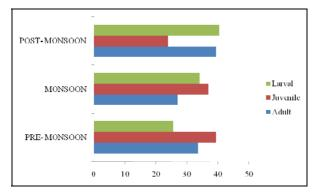


Fig 6: Population distribution of Olyra longicaudata during different season

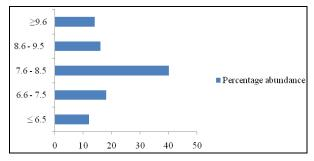


Fig 7: Size frequency distribution of *Olyra longicaudata* during November 2011- October 2012

4. Discussion

The selection of study sites for portraying habitat parameters is one of the most crucial aspects and was performed through random search of sizable population of the target species in various streams and rivers of Arunachal Pradesh, India. A rapid bench mark population survey was under taken in the year of 2011-12 and accordingly study site was selected based on highest catch frequency of the target fish in the streams of Dengka village compared to that of the other sites. The habitat analysis of different sites provided the preliminary clues for habitat selectivity of *Olyra longicaudata* in that particular stream of Dengka village, despite certain anthropogenic activities were also found there common to like that of other such locations. A comparative account of occurrence level (Table 1) of the species and rapid habitat features indicate the differences clearly.

Water temperature plays an important factor influencing all biological and chemical processes directly or indirectly in all aspects of stream ecology ^[11]. The optimal growths of aquatic life forms are influenced by temperature [11]. In the present findings, both air and water temperature showed maximum values during monsoon and minimum values during premonsoon. Being the running waters, seasonal and daily variations were caused among different locations probably due to climate, elevation, extent of streamside vegetations and the relative importance of the ground water inputs ^[2]. The pH of a water body governed the water quality of the streams since it affects other chemical reactions such as solubility and toxicity ^[20]. Study ^[10] has revealed that pH ranging from 6.09 to 8.45 as ideal for supporting aquatic life forms including fish. The pH value obtained during the study was within the acceptable limit which was almost neutral with mild alkalinity during the pre-monsoon period and the fluctuations were also negligible during the whole period of study. Biologist have long believe that water as medium and current as a force strongly determine ecological distributions and shape the anatomical and behavioural adaptations inhabiting life forms ^[2]. Observations made by researcher ^[22, 40, 5, 26, 42] reveal water velocity as one of the major factors for the distribution of fish species in the different habitats. The water current in Dengka stream was found to differ from slow (pre-monsoon) to highly turbulent (monsoon) during different season of the year. Being perennial and high gradient riffle surface runoff from the nearby area contribute to the turbulence during monsoon whereas during pre-monsoon the only source of stream flow is its origin. Being hill stream catfish water current may facilitates building of nest by removing fine particles such as silt and also decreases egg mortality by continuous supply of oxygen, similar findings has been reported in Rhinogobius sp. [25] and Salaria fluviatilis [53]. Electrical conductivity (EC) of water indicated the total dissolved ions and directly related to the total dissolved solids ^[9] where conductivity values of water were recorded maximum during monsoon and minimum during pre-monsoon. TDS values were also comparatively lower in general mostly with clear water, the highest levels were recorded during monsoon and the lowest during premonsoon. The low level of EC and TDS indicated the lower concentration of dissolved ions and were within the permissible limits. The dissolved oxygen (DO) being very essential for many metabolic processes [1] showed maximum value during pre-monsoon and minimum during monsoon, indicating a very congenial habitat for hill stream fishes. CO₂ content showed maximum value during post monsoon, there was no much fluctuation observed during the whole study period. Low CO2 was resulted due to absence of aquatic macrophytes which are mostly responsible for higher CO2 concentration. Further being lotic water detrital deposits were hardly been noticed except the dropped off leaf liters from the riparian vegetations. Alkalinity determines the buffering capacity or ability to neutralize acid. Well buffered waters are often productive for fish ^[7]. The United States environment protection agency ^[52] specifies a minimum alkalinity of 20 mg/l as quality criteria for maintaining healthy aquatic biota. The present findings were within the permissible limit ^[52] that classified the stream into moderately buffered to highly buffered ^[35]. Hardness comprised of calcium and magnesium ions, indicating total hardness. The hardness value recorded was comparatively lower during the whole survey period, which might have resulted due to low concentration of dissolved ions. The salinity count was low and also found to be uniform during the whole survey period supporting the characteristic features of inland freshwater ^[21]. Planktonic communities play a key role in such freshwater streams by maintaining all the essential ecological functions of all the available aquatic life forms. Physicochemical factors probably influenced the growth of planktons [16] that were in conformity with many other mountain streams as studied by many authors ^[36,48]. The planktonic counts (phytoplankton and zooplankton) were indicative of the general trend ^[24, 43, 23, 14, 48] that displayed maximum population during post monsoon and minimum abundance during monsoon season. The higher counts of planktonic life forms during post monsoon and pre monsoon compared to monsoon was probably because of moderate water temperature and optimum levels required growth parameters available in the stream ^[27, 46]. Broadly the climate and geomorphology of the stream might have influenced intricate nature of such aquatic habitats through hydrology, nutrient dynamics and temperature regimes, substrates qualities as well as quantities along with dynamic stream morphology ^[37]. The substrates were dominated by pebbles and being devoid of clay and negligible detrital deposits facilitated hideout and micro habitats for various aquatic insects, insect larvae and crustaceans which might have formed preferred trophic niche of this catfish and may be one of the reasons for making this stream habitat more ideal for this bottom dweller fish. Further, the habitat as a whole is a complex product of the surrounding land and climate [34] skewed by a good cover of riparian vegetations signifying the suitability of the habitat for the fish and other interacting aquatic organisms ^[29, 50]. In the context of population structure of the fish, Dengka stream showed an optimum microhabitat quality where pattern of age structure and sex ratios were normally maintained whereas rest other streams population structure itself indicated a stress situation with very fragmented and small population either of monosex or having disparity in age and sexes of the fish. The explanation against

such critical condition is not available as there exists hardly any evidence of exogenous chemicals in those streams except microhabitat degradation due to physical reasons.

The present investigation demonstrated that Olyra longicaudata have the specialized and distinguishable habitat predilection in lotic system. The field enumeration also revealed that environment stressors like habitat degradation, effect of global warming and anthropocentric as well as anthropogenic intervention in the recent past might have caused decrease in their reproductive potential which needs further investigation and which might be causing decline of their population in wild. The conservation of any declining aquatic species may be possible either through in-situ habitat conservation or by induced breeding in captivity followed by ranching in natural habitat ^[45, 54]. For designing a conservation strategy it is mandatory to generate basic information of its life cycle strategy, habitat ecology as well as sexual dimorphism including *in-situ* pattern of reproduction. In this context the findings of this study will provide baseline information regarding the habitat ecology of this fish and will help future researcher in designing conservation strategy for the fish.

5. Acknowledgement

The authors are grateful to Department of Biotechnology (DBT), New Delhi for their financial assistance and to the tribal people of Dengka village, Papumpare, Arunachal Pradesh for their assistance during fish sampling and data collection.

6. Reference

- 1. Ahmad S. Preface. In: Oxidative stress and Antioxidant defences in Biology. Chapman and Hall, NY, 1995, 11-17.
- 2. Allan JD. Stream ecology, Structure and function of running waters. Chapman and Hall, London, 1995, 388p.
- Anand N. Indian freshwater microalgae. Edn 1, Bishen Singh Mahendra Pal Singh, 23- A, Connaught place, Dehradun, India, 1998, 94.
- APHA. Standard methods for the examination of water and waste water. Edn 21, Amer Pub Health Assoc inc, Washington DC, 2005.
- Arunachalam M. Assemblage structure of stream fishes in the Western Ghats (India). Hydrobiologia 2000; 430:1-31.
- 6. Bagra K, Kadu K, Nabeswar KS, Laskar BA, Sarkar UK, Das DN. Ichthyological survey and review of the checklist of fish fauna of Arunachal Pradesh, India. Check list 2009; 5(2):330-350.
- Bain MB. Interpreting chemical data. In MB Bain, NJ Stevenson (eds) Aquatic habitat assessment. Common methods. American Fisheries Society, Bethesda, Maryland, 1999, 181-192.
- 8. Battish SK. Freshwater zooplankton of India. Oxford and IBH Publishing Co. Pvt. Ltd, 1992.
- Bhatt LR, Lacoul P, Lekhak HD, Jha PK. Physicochemical characteristics and phytoplankton of Taudaha Lake, Kathmandu. Poll Res 1999; 18(14):353-358.
- 10. Boyd CE, Lichkoppler F. Water quality management in pond fish culture. International centre for Aquaculture,

Aubum University, Research and Development, 1979, 22, 1-30.

- 11. Buttner JK, Soderberg RW, Terlizzi DE. An introduction to water chemistry in freshwater aquaculture. NRAC fact sheet no. 170, University of Massachusetts, Dartmouth, North Dartmouth, Massachusetts, 1993, 4.
- Chovance A, Hoffer R, Schiemer F. Fish as bioindicators. Bioindicatos and biomonitors, 2003, 639-675.
- 13. Cummins KW. An evaluation of some techniques for the collection and analysis of benthic samples with special emphasis on lotic waters. American Midland Naturalist 1962; 67:477-504.
- 14. Daimari P, Choudhury M, Dutta A. Ecology and Fishery of River subansiri (Arunachal Pradesh). Environment & Ecology 2005; 23(1):49-54.
- Darwall W, Vie JC. Identifying important sites for conservation of freshwater biodiversity. Extending the species-based approach. IUCN – The World Conservation Union, Gland, Switzerland and Cambridge, UK, 2005.
- Davis CC. A preliminary study of the plankton of the Cleveland Harbor area, Ohio. II. The distribution and quantity of the phytoplankton. Ecol Monogr 1954; 24(4):321-347.
- Dudgeon D, Arthington AH, Gessner MO, Kawabata ZI, Knowler DJ, Leveque C, Naiman RJ, Prieur-Richard AH, Soto D, Stiassny MLJ, Sullivan CA. Freshwater biodiversity: importance, threats, status and conservation challenges. Biological Review 2006; 81:163-182.
- Edmondson WT. Fresh water Biology. Edn 2, John Wiley and sons, New York, 1959.
- 19. Ehrlich PR, Wilson EO. Biodiversity studies: Science and policy. Science 1991; 253:758-762.
- Fakayode SO. Impact Assessment of Industrial Effluent on Water Quality of the Receiving Alaro River in Ibadan, Nigeria. Ajeam-Ragee 2005; 10:1-13.
- Flaherty M, Szuster BW, Miller P. Low Salinity Shrimp Farming in Thailand. Ambio 2000; 29(3):174-179.
- 22. Gorman OT, Karr JR. Habitat structure and stream fish communities. Ecology 1978; 59:507-15.
- Gurumayum SD, Daimari P, Goswami BS, Sarkar A, Choudhury M. Ecology of the river Subansiri in Arunachal Pradesh. J Inland Fish Soc India 2000; 33(2):50-54.
- Hussainy SU. Studies on limnology and primary production of a tropical lake. Hydrobiologia 1967; 30:335-352.
- Ito S, Yanagisawa Y. Mate choice and cannibalism in a natural population of a stream goby, *Rhinogobius sp.* Ichthyological Research 2000; 47:51-58.
- Joha MS, Tandon KK, Tyor AK, Rawal YK. Fish diversity in different habitats in the streams of lower, Middle Western Himalayas Pol J Ecol 2002; 50(1):45-56.
- Jones RI, Francis RC. Dispersion patterns of phytoplankton in lakes. Hydrobiologia 2004; 86(1-2):21-28.

- Kang B, He D, Perrett L, Wang H, Hu W, Deng W, Wu Y. Fish and fisheries in the Upper Mekong: current assessment of the fish community, threats and conservation. Rev Fish Biol Fisheries 2009; 19:465-480.
- 29. Karr JR, Schlosser IJ. Water resources and the land water interface. Science 1979; 210:229-234.
- 30. Karr JR. Assessment of biotic integrity using fish communities. Fisheries 1981; 6:21-26.
- Kessler RK, Thorp JH. Microhabitat segregation of the threatened spotted darter (*Etheostoma maculatum*) and closely related orange fin darter (*E. bellum*). Canadian Journal of Fisheries and Aquatic Sciences 1993; 50:1084-1091.
- 32. Kottelat M, Whitten T. Freshwater biodiversity in Asia with special reference to fish. World Bank Technical Paper no. 343, Washington, 1996, 59.
- 33. Laffaille P, Briand C, Fatin D, Lafage D, Lasne E. Point sampling the abundance of European eel (*Anguilla anguilla*) in freshwater areas. Archiv fur Hydrobiologie 2005; 162:91-98.
- Likens GE, Bormann FH. Linkages between terrestrial and aquatic ecosystems. Bioscience 1974; 24:447-456.
- Lind OT. Handbook of common methods in limnology. Mosby CV, Saint Louis, Missouri, 1974; 199.
- Malik DS, Bharti U. Status of plankton diversity and biological productivity of Sahastradhara stream at Uttarakhand. India Journal of Applied and Natural Science 2012; 4(1):96-103.
- Meixler MS. Regional setting. Aquatic habitat assessment. Common methods. American fisheries society, Bethesda, Maryland, 1999.
- Mills KE, Stevenson JN. Riparian vegetation. In: Bain MB & Stevenson NJ (eds). Aquatic habitat assessment. Common methods. American Fisheries Society, Bethesda, Maryland, 1999; 125-133
- 39. Mishra DN, Moza U. Changing scenario of fish and fisheries of River Yamuna-part II. In: Vass KK, Sinha M (eds) Changing perspectives of inland fisheries. Proceedings of the national seminar, march 16–17, 1997, Inland Fisheries Society of India, Barrackpore, 1997, 57–62.
- 40. Moyle PB, Vondracek B. Persistence and structure of the fish assemblage in a small California stream. Ecology 1985; 65:1-13.
- 41. NBFGR. Part of manual on habitat and biological inventory under NATP "Germplasm inventory and gene banking of freshwater fishes" NBFGR, Lucknow, 2000, 26.
- 42. Negi RK, Joshi BD, Negi T, Chand P. A study on stream morphology of some selected streams hill streams of district Nainital with special reference to its biotic communities. Proceedings of National Seminar on Limnology at Jaipur, India, 2007.
- 43. Pathak V, Choudhury M, Laal AK, Bhattacharjee BK, Sarkar A, Mahavar LR. Ecology and production dynamics of river Brahmaputra with special emphasis on its tributaries. Central Inland Fisheries Research Institute, Barrackpore, India, 2000, 97.
- 44. Payne AI, Sinhua R, Singh HR, Huq S. A review of the Ganges basin, its fish and fisheries. In: Welcome RL, Petr R (eds) Proceedings of the second international

symposium on the management of large rivers for fisheries. Vol 1, Food and Agriculture Organization of the United Nations, Regional office for Asia and the Pacific. Mekong River Commission (MRC), Fisheries Programme (FP), 2004, 229-251.

- 45. Philippart JC. Is captive breeding an efficient solution for propagation of endemic species? Biological Conservation 1995; 72(2):281-295.
- 46. Rana KS. Assessment of pollution in river Jamuna, (Part-III: Zooplankton). Biosphere 1997; 14(1):16-23.
- Sarkar UK, Pathak AK, Lakra WS. Conservation of freshwater fish resources of India. New approaches, assessment and challenges. Biodiversity and Conservation 2008; 17:2495–2511.
- 48. Sarma D, Das DN, Dutta R, Baruah D, Kumar P, Tyagi BC, Mahanta PC. Coldwater lakes and rivers in Arunachal Pradesh, India.Directorate of Coldwater Fisheries Research: Bhimtal, 2012, 19.
- 49. Southwood TRE. Habitat, the templet of ecological strategies? Journal of Animal Ecology 1997; 46:337-365
- 50. Swamon FJ, Lienkaemper GW, Sedell JR. History, Physical effects and management implications of large organic debris in western Oregon streams. USDA Forest Service General Technical Report PNW-56, Pacific Northwest Forest and Range Experiment station, Portland, Orgon, 1976.
- 51. Trivedi RK, Goel PK. Chemical and Biological Methods for Water Pollution Studies. Edn 1, Environmental Publication, India, 1984; 215.
- 52. USEPA. Methods of measuring the acute toxicity of effluents and receiving waters to freshwater and marine organism. Edn 5, Pennsylvania avenue, Washington DC, 2002, 266.
- 53. Vinyoles D, CoteI M, De Sostoa A. Nest orientation patterns in *Salaria fluviatilis* Journal of Fish Biology 2002; 61:405-416.
- 54. Vrijenhoek RC. Conservation genetics of freshwater fish. Journal of Fish Biology 1998; 53:394-412.
- 55. Wildhaber ML, Allert AL, Schmitt CJ, Tabor VM, Mulhern D, Powell KL, Sowa SP. Natural and anthropogenic influences on the distribution of the threatened Neosho mad tom in a Midwestern warm water stream. Transactions of the American Fisheries Society 2000; 129:243-261.