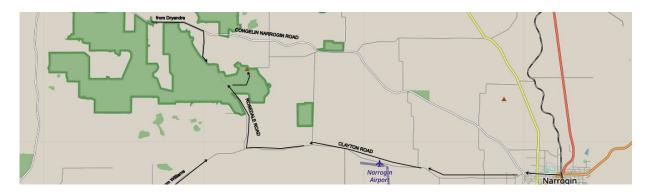


Located 24 km west of Narrogin, Contine Hill is a great spot to visit for a picnic and a walk, in all but the hottest part of the year.

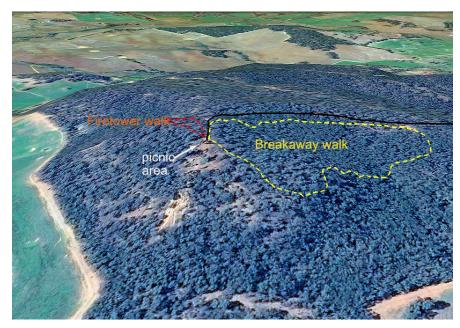
The site is a laterite breakaway with a commanding view of the countryside. You'll find picnic tables, and BBQ plates (May to September use), an information bay, and two walk trails, but no toilet. Cars with caravans can reach the spot but camping is not permitted. Fantastic camping and caravan sites are available at nearby <a href="Mailto:Gnaala Mia">Gnaala Mia</a> and <a href="Congelin">Congelin</a>. Do not take pets as baits are laid in the reserve to protect the native wildlife from feral animals.



## **Historic spot**

From 1933 to the 1960s
Contine Hill was one of
series of fire lookout
towers in Dryandra
Woodland. In summer,
the overseer and his wife
scanned the landscape
constantly in summer for
signs of fire that could
destroy the mallet
plantations and farmland.
The family lived here in a
small house with no
facilities.

Being many miles from town, the children went to school on the bus but



had to walk several miles to get to the bus stop. They were never bored at Contine Hill, amusing themselves by hunting rabbits, climbing trees, wandering around the bush, riding ponies or bikes, or doing odd jobs for farmers.



The Firetower Loop walk (450m 15 minutes) is a short meander along the edge of the breakaway to the two fire lookout points.

The dense ironstone soil here has similar sparse proteaceae vegetation including the stunning spring-flowering pink *Isopogon crithmifolius*, and the secretive King Dryandra (*Banksia proteoides*) that hides flowers inside the bush. Keep your eyes and ears open for bird life. There is also a geocache hidden around here!



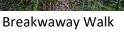


Isopogon crithmifolius September, October

King Dryandra August/ September

The one kilometre Breakaway Walk (Grade 3, 45 minutes) leads to the western side of the mesa, and winds through ironstone pavement around the edge of the breakaway, before a moderately steep descent into a cool shady gully in rock sheoak/wandoo woodland, with abundant winter ferns, rushes, cowslip orchids and everlastings. The track goes past the old dam, follows an old fenceline, and across a rock where you may find Lemon scented sun orchids. The loop then heads back to the picnic site







Peregrine falcon image R Playle

