# Sensitive Plant Survey and Reporting Requirements - BLM

#### **BLM Vernal Field Office**

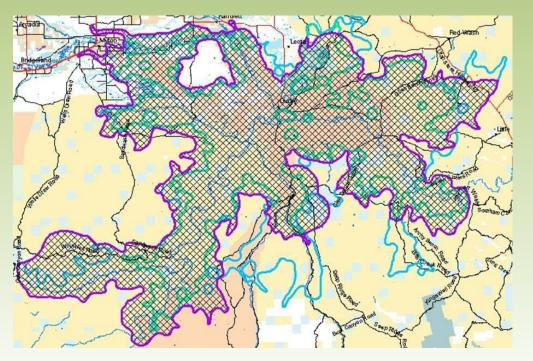


# Habitat definitions

VFO RMP (Appendix L-6,7 footnote)

#### • Potential:

For most listed species, defined by "potential habitat polygon;" remains at discretion of USFWS and BLM botanists



- Suitable:
  Can be marginal or
  ideal
- Occupied: Known occurrence plus 300 feet

#### What are BLM-Sensitive Plant Species?


In addition to threatened, endangered, and candidate plants:

- Conservation Agreement plants
- Other sensitive plants that are not listed

Utah BLM list will be revised soon?

Table 1. BLM-VFO Sensitive Plant Species						
Genus	Species	Variety/Subspecies	Common Name	County		
Aquilegia	atwoodii		Atwood columbine	Uintah		
Aquilegia	scopulorum	var. <i>goodrichii</i>	rock columbine	Duchesne		
Astragalus	equisolensis		horseshoe milkvetch	Uintah		
Astragalus	hamiltonii		Hamilton milkvetch	Uintah		
Boechera	fernaldiana	ssp. vivariensis	Fernald rockcress	Uintah		
Cleomella	hillmanii	var. <i>goodrichii</i>	desert stinkweed	Uintah		
Cryptantha	barnebyi		Barneby catseye	Uintah		
*Cryptantha	grahamii		Graham catseye	Duchesne, Uintah		
Erigeron	untermannii		marly ridge daisy	Duchesne, Uintah		
Frasera	ackermaniae		Ackerman gentian	Uintah		
Hymenoxys	lapidicola		rock hymenoxys	Uintah		
Lepidium	huberi		Huber pepperplant	Uintah		
Mentzelia	goodrichii		Goodrich blazingstar	Duchesne		
Penstemon	acaulis	var. <i>acaulis</i>	stemless beardtongue	Daggett		
Penstemon	gibbensii		Gibben beardtongue	Daggett		
Penstemon	goodrichii		Goodrich beardtongue	Duchesne, Uintah		
Penstemon	grahamii		Graham beardtongue	Duchesne, Uintah		
Penstemon	scariosus	var. <i>albifluvis</i>	White River beardtongue	Uintah		
Phacelia	argylensis		Argyle Canyon phacelia	Duchesne		
Thelesperma	subnudum	var. caespitosum	Green River greenthread	Duchesne		
*Townsendia	strigosa	var. <i>prolixa</i>	srigose townsendia	Duchesne		
Yucca	sterilis		sterile yucca	Uintah		
This list is updated regularly and plant species can be added or deleted based on changes made to the state list of sensitive plant species. * These species have been proposed to the State Office for de-listing.						

#### VERNAL FIELD OFFICE BLM-SENSITIVE PLANT SPECIES PROTOCOL



#### Same as it ever was ...

#### **Listed Plant Species**

Hesperidanthus (Schoenocrambe) argillaceus Hesperidanthus (Schoenocrambe) suffrutescens Sclerocactus brevispinus Sclerocactus wetlandicus Spiranthes diluvialis

- For *Sclerocactus*, 100 percent clearance surveys within polygon
  - Maybe surveys outside of polygon too
- For all other species, habitat assessments within polygons
  - 100 percent clearance within suitable habitat
- Survey during flowering or demonstrate identification
  - Prior approval from USFWS
  - Sclerocactus brevispinus: additional requirements

#### And...

#### 300 foot surveys for <u>ALL</u> BLM-sensitive plants



Survey and reporting for BLM sensitive plant species is the same as for listed species (see 2011 USFWS guidance):

-300 foot buffer (pipeline exception)

-conducted by qualified individuals

-data submitted to BLM at end of year, UNHP forms ... etc.

Exception:

Surveys can be good for up to 4 years (may need spot checks)

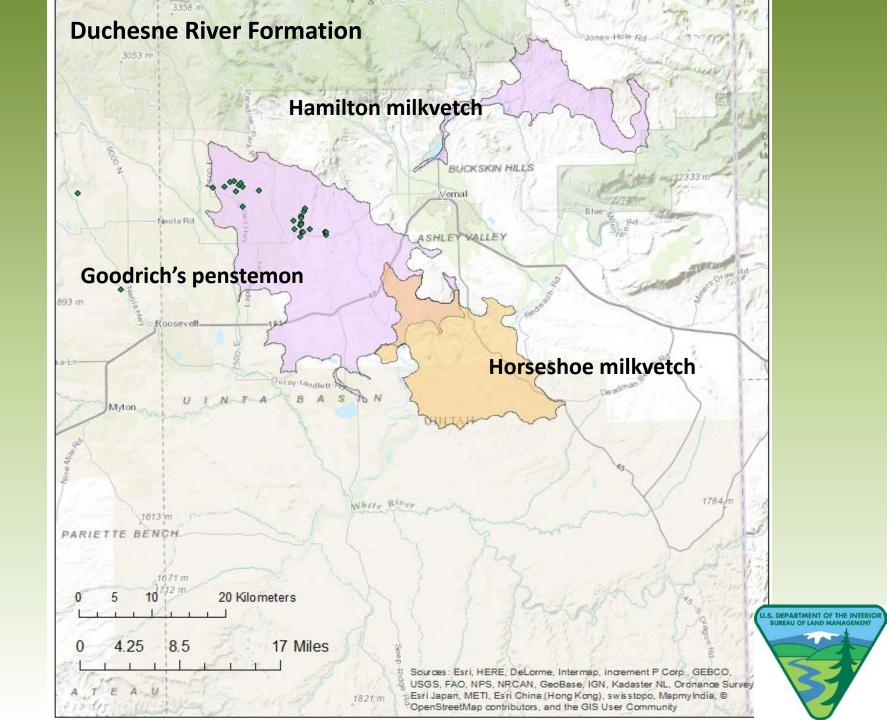
It is up to you, the third-party surveyor, to make sure you and your field crews are trained and practiced in identification.

- Uinta Herbarium (BLM)
- USU Uinta Basin Herbarium



... can prevent misidentification.

Group	Genus	Species	Variety/Subspecies	Common Name	County	
	Astragalus	equisolensis		horseshoe milkvetch	Uintah	
chesne River Formation	Astragalus	hamiltonii		Hamilton milkvetch	Uintah	
	Penstemon	goodrichii		Goodrich beardtongue	Duchesne, Uintah	
	Cryptantha	barnebyi		Barneby catseye	Uintah	
	*Cryptantha	grahamii		Graham catseye	Duchesne, Uintah	
Crear Divor Shale	Penstemon	grahamii		Graham beardtongue	Duchesne, Uintah	
East Green River Shale	Penstemon	scariosus	var. <i>albifluvis</i>	White River beardtongue	Uintah	
	Hesperidanthus	argillaceus		Clay reed-mustard	Uintah	
	Hesperidanthus	suffrutescens		Shrubby reed-mustard	Duchesne, Uintah	
	Үисса	sterilis		sterile yucca	Uintah	
idespread (with Scleros)	Sclerocactus	<b>brevispinus</b>		Pariette cacatus	Duchesne, Uintah	
	Sclerocactus	<i>wetlandicus</i>		Uinta Basin hookless cactus	Uintah	
SE Flank of Uintas	Lepidium	huberi		Huber pepperplant	Deggett Ducheene Linteh	
SE Flank of Unitas	Spiranthes	diluvialis		Ute ladies'-tresses	Daggett, Duchesne, Uintah	
	Aquilegia	scopulorum	var. goodrichii	rock columbine	Duchesne	
	Erigeron	untermannii		marly ridge daisy	Duchesne, Uintah	
West Green River Shale	Mentzelia	goodrichii		Goodrich blazingstar	Duchesne	
	Phacelia	argylensis		Argyle Canyon phacelia	Duchesne	
	Thelesperma	subnudum	var. caespitosum	Green River greenthread	Duchesne	
rowns Park White Shale	Penstemon	acaulis	var. <i>acaulis</i>	stemless beardtongue	Daggett	
Towns I ark white Shale	Penstemon	gibbensii		Gibben beardtongue	Daggett	
	Boechera	fernaldiana	ssp. vivariensis	Fernald rockcress	Uintah	
Near Dinosaur National Monument	Cleomella	hillmanii	var. goodrichii	desert stinkweed	Uintah	
	Hymenoxys	lapidicola		rock hymenoxys	Uintah	
Coyote Gulch	Frasera	ackermaniae		Ackerman gentian	Uintah	
Desolation Canyon	Aquilegia	atwoodii		Atwood columbine	Uintah	
Widespread	*Townsendia	strigosa	var. prolixa	srigose townsendia	Duchesne	



# Hamilton milkvetch Astragalus hamiltonii







#### Goodrich penstemon (beardtongue)







# Horseshoe milkvetch Astragalus equisolensis

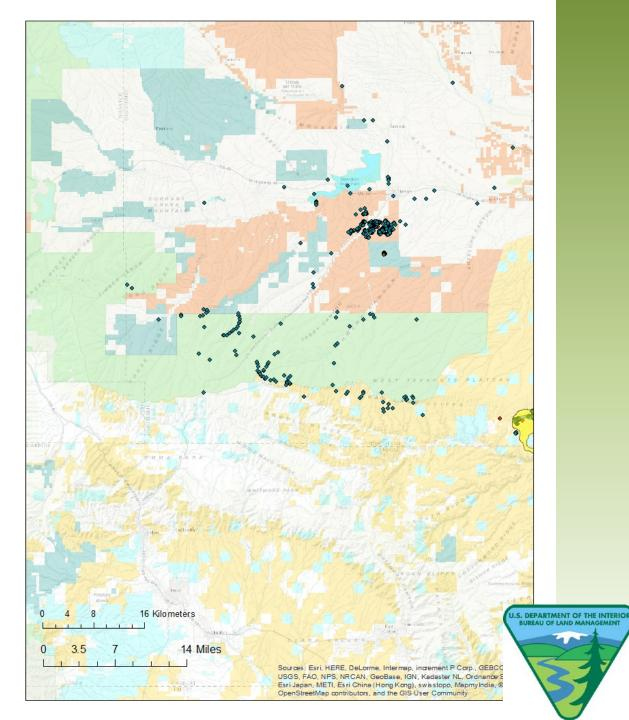


Photo by Aaron Roe, BLM



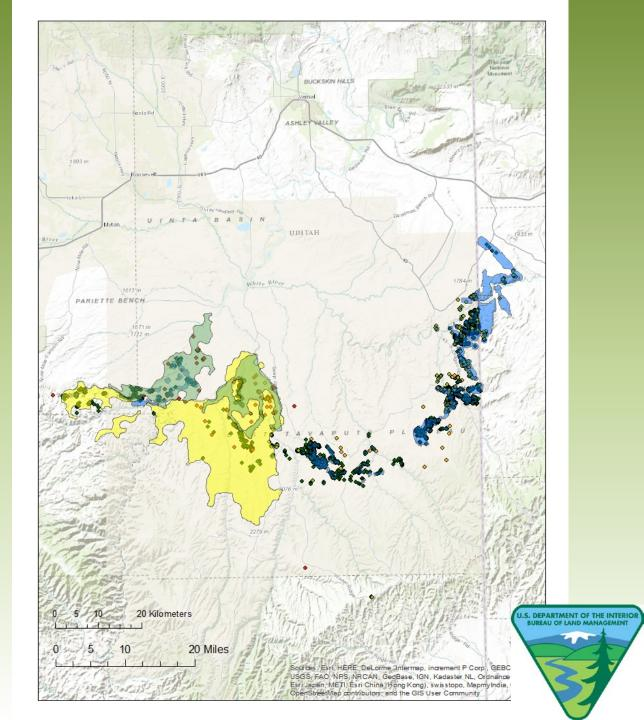
#### Western Tavaputs/Green River Shale?

Talk to VFO Botanists ...



#### **Eastern Green River Shale**

Barneby cryptanth Graham cryptanth Graham penstemon White River penstemon Shrubby reed-mustard Clay reed-mustard



# Barneby catseye (Cryptantha barnebyi)



Photos by Sherel Goodrich, Matt Lewis

# Graham catseye (Cryptantha grahamii)





# Graham penstemon (*Penstemon grahamii*)





#### White River penstemon (Penstemon albifluvis)





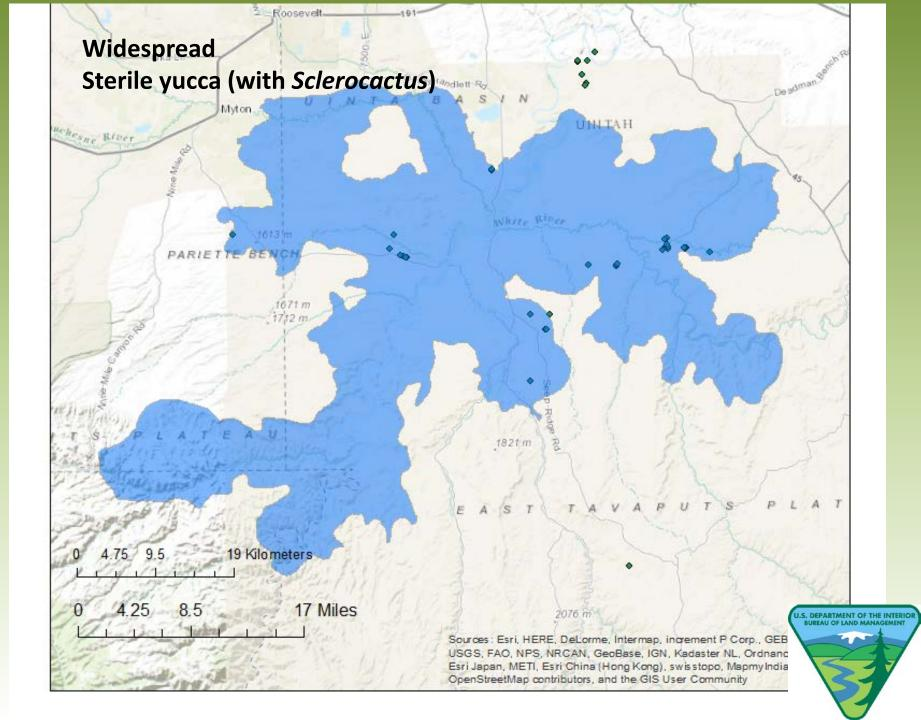
# Shrubby reed-mustard (Hesperidanthus suffrutescens)





# Clay reed-mustard (Hesperidanthus argillaceus)





# Sterile yucca (*Yucca sterilis*)

Strongly rhizomatous Clone forming Apparently sterile Leaves narrow, thin, flexible Marginal fibers little exfoliating Sandy places







Photos by Sherel Goodrich, USFS

#### Uinta Basin hookless cactus (Sclerocactus wetlandicus)





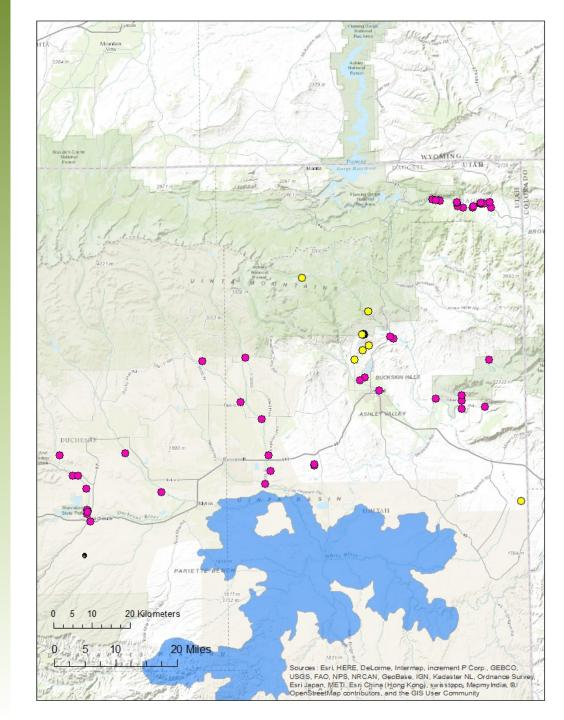
### Pariette cactus (Sclerocactus brevispinus)





#### SE Flank Uinta mtns

Ute ladies'-tresses Huber lepidium





# Ute ladies'-tresses (Spiranthes diluvialis)





Photo by Jim Spencer, NRCS

# Huber lepidium (*Lepidium huberii*)



Photos by Sherel Goodrich, USFS



# **On to Reporting Requirements!**

Follow your previous report format (unless directed otherwise) or USFWS 2011 guidelines

If you have additional questions, contact us.

#### TES REPORTING REQUIREMENTS

Aaron Roe BLM Vernal Field Office

# Additional Reporting Requirements

- For all species except *Sclerocactus*: fill out a field form and submit data directly to UNHP
- Include a copy of the UNHP forms in the BLM report
- Submit a digital copy of survey reports to BLM botanist as completed or at end of year, or both

# Submitting Survey Data to BLM

- End of January (with reports)
  - ESRI shapefile
  - MS Excel Spreadsheet

**Projection: UTM** Zone: 12 North Units: Meters Datum: NAD 1983

In an effort to help standardize the BLM Vernal Field Office's GIS layer for threatened and indangered plants, we are requesting that the plant data you collect be submitted electronically in BOTH of the following formats:

Format 1: An ESRI Shapefile ANE Format 2: A Microsoft Excel Spreadsheet

Please submit your data in the following projection

#### Projection: UTM Zone: 12 North Units: Meters Datum: NAD 1983

If, for some reason, you cannot get your data into this projection, you must let us know the projection parameters of your data

Minimum attribute table names definitions domains

The following attribute table items should be included as part of the shapefile and spreadsheet. This list includes the minimum attributes that we would like to rec

SYMBOL (text, 12) Four letter plant code (first two letters of the genus and of the specific epithet)

LATIN NAME (text, 50) Latin plant name

COMMON NAME (text, 50) Common plant name

STATUS (text, 20) Status of the plant
Values
Bureau-sensitive
Candidate
de-listed, monitor
Endangered
Forest-sensitive
Monument-sensitive
non-status
not listed
potential status
Threatened

SURVEYOR (text, 50) Name of person/company/organization who collected datum

SURV DATE (date, 8) Date datum was collected

METHOD (text, 10) Data collection method

Values TD = Tablet Digitized HD = Heads-up Digitized on-screen GPS1 = High accuracy GPS unit < 1 meter accuracy GPS2 = Resource grade GPS unit 1.5 meter accuracy GPS3 = Recreation grade GPS unit > 5 meter accuracy OTH = Other

ACCURACY (text, 10) Estimated or known accuracy of the datum

PLANTS (number) Number of plants the point represents

Optional additional fields:

SEEDLING/JUVENILE/VEGETATIVE/FLOWERING/FRUITING (number) Number of plants in each stage class at that location, if col-

NUMBER ALIVE (number) Number of living plants at that point location

NUMBER DEAD (number) Number of dead plants at that point location; if number of dead and alive plants are not reported, we will assume that the number reported in the "PLANTS" field are all alive

COMMENTS (text, 100) Comments

Fields that must be included in the spreadsheet (with tabular data):

The following two fields are required with tabular data so that the points may be displayed based on the easting northing values.

EASTING EastWest coordinate value, in UTM, zone 12, meters, NAD 1983

NORTHING North/South coordinate value, in UTM, zone 12, meters, NAD 1983

#### Ouestions?

Matt Lewis	Jessi Brunson	Kyle Smith
Botanist	Botanist	GIS Specialist
BLM - Vernal Field Office	BLM – Vernal Field Office	BLM - Vernal Field Offic
435-791-4437	425-781-4448	435-781-4402
mlewis@blm.gov	jorunson@blm.gov	iksmith@blm.gov
miewis @our.gov	Jorunson genn.gov	learning our for

# **Minimum Attributes**

**SYMBOL** (text, 12) Four letter plant code (first two letters of the genus and of the specific epithet)

LATIN\_NAME (text, 50) Latin plant name

COMMON\_NAME (text, 50) Common plant name

**STATUS** (text, 20) Status of the plant *Values* 

**Bureau-sensitive** 

Candidate de-listed, monitor Endangered Forest-sensitive Monument-sensitive non-status not listed potential status Threatened

**SURVEYOR** (text, 50) Name of person/company/organization who collected datum

**SURV\_DATE** (date, 8) Date datum was collected

METHOD (text, 10) Data collection method Values TD = Tablet Digitized HD = Heads-up Digitized on-screen GPS1 = High accuracy GPS unit < 1 meter accuracy GPS2 = Resource grade GPS unit 1-5 meter accuracy GPS3 = Recreation grade GPS unit > 5 meter accuracy OTH = Other

**ACCURACY** (text, 10) Estimated or known accuracy of the datum

**PLANTS** (number) Number of plants the point represents

#### **Optional Additional Fields**

**SEEDLING/JUVENILE/VEGETATIVE/FLOWERING/FRUI TING** (number) Number of plants in each stage class at that location, if collected

**NUMBER ALIVE** (number) Number of living plants at that point location

**NUMBER DEAD** (number) Number of dead plants at that point location; if number of dead and alive plants are not reported, we will assume that the number reported in the "PLANTS" field are all alive

**COMMENTS** (text, 100) Comments

#### **Required Spreadsheet Fields**

**EASTING** East/West coordinate value, in UTM, zone 12, meters, NAD 1983

**NORTHING** North/South coordinate value, in UTM, zone 12, meters, NAD 1983

