RUGRON EXPLORATION CO (PTY) LTD PROSPECTING RIGHT

PROPOSED PROSPECTING OF IRON ORE ON THE FARMS RUGBY NO. 43, PADSTOCK NO.
50, RHOKANA NO. 61, MAGONAT NO. 507, OLNEY NO. 44, NEVEN NO. 45 AND HOLMBY NO.
49, WHICH FALLS IN THE GA-SEGONYANA LOCAL MUNICIPALITY, KGALAGADI DISTRICT MUNICIPALITY, KURUMAN MAGISTERIAL DISTRICT, NORTHERN CAPE PROVINCE.



DRAFT BASIC ASSESSMENT REPORT

SEPTEMBER 2018

REFERENCE NUMBER: NC 30/5/1/12/12269 PR

PREPARED FOR:

Rugron Exploration Co(Pty) Ltd Phillip Le Roux 165 Main Road, Paarl, 7646

Cell: 083 701 3887 phillip@duneresources.co.za

PREPARED BY:

Greenmined Environmental (Pty) Ltd Yolandie Coetzee Postnet Suite 62, Private Bag X15 Somerset West,7129 Tel: 011 966 4390 Fax: 086 546 0579 Cell: 082 734 5113 E-mail: yolandie.c@greenmined.co.za



ABBREVIATIONS

BID	Background Information Document
DBAR	Draft Basic Assessment Report
DEAT	Department of Environment, Agriculture and Tourism
DMR	Department of Mineral and Resources
DWS	Department of Water and Sanitation
EA	Environmental Authorisation
EAP	Environmental Assessment Practitioner
ECO	Environmental Control Officer
EIA	Environmental Impact Assessment
EMP	Environmental Management Plan
EMPR	Environmental Management Programme
FBAR	Final Basic Assessment Report
GN	Government Notice
GNR	Government Notice Regulation
HIA	Heritage Impact Assessment
I&AP's	Interested and Affected Parties
LED	Local Economic Development
NEMA	National Environmental Management Act, 1998
NC	Northern Cape Province
MHSA	Mine Health and Safety Act
MPRDA	Minerals and Petroleum Resources Development Act, 2002
PPP	Public Participation Process
PPE	Personal Protective Equipment
Ptn.	Portion
SAHRA	South African Heritage Resources Agency
SAHRIS	South African Heritage Resources Information System
SHE	Safety, Health and Environmental
WMA	Water Management Area



TABLE OF CONTENTS

I.	Ir	nportant Noticeii
2.	С	bjective of The Basic Assessment Processiii
PAR	TA:	SCOPE OF ASSESSMENT AND BASIC ASSESSMENT REPORT
3.	С	Contact Person and correspondence address 4
	a)	Details of 4
	b)	Location of the overall Activity
	c)	Locality map6
	d)	Description of the scope of the proposed overall activity
	e)	Policy and Legislative Context
	f)	Need and desirability of the proposed activities
	g)	Motivation for the overall preferred site, activities and technology alternative
	h)	Full description of the process followed to reach the proposed preferred alternatives within the site. 25
		Full description of the process undertaken to identify, assess and rank the impacts and risks the vity will impose on the preferred site (In respect of the final site layout plan) through the life of the vity
	j)	Assessment of each identified potentially significant impact and risk 153
	k)	Summary of specialist reports
	I)	Environmental impact statement 161
	m) the	Proposed impact management objectives and the impact management outcomes for inclusion in EMPR;
	n)	Aspects for inclusion as conditions of Authorisation
	o)	Description of any assumptions, uncertainties and gaps in knowledge
	p)	Reasoned opinion as to whether the proposed activity should or should not be authorised 170
	q)	Period for which the Environmental Authorisation is required
	r)	Undertaking 170
	s)	Financial Provision
	t)	Specific Information required by the competent Authority
	u)	Other matters required in terms of section 24(4)(a) and (b) of the Act
PAR	TB:	ENVIRONMENTAL MANAGEMENT PROGRAMME REPORT 175
1)	D	Praft Environmental Management Programme



	a)	Details of the EAP, (Confirm that the requirements for the provision of the details and expertise of	of the
	EA	P are already included in Part A, section 1(a) herein as required)	. 175
	b)	Description of the Aspects of the Activity	. 175
	c)	Composite Map	. 175
	d)	Description of impact management objectives including management statements	. 175
	e)	Impact Management Outcomes	. 193
	f)	Impact Management Actions	. 203
	g)	Specific information required by the Competent Authority	. 248
2)	ι	Jndertaking	. 249

List of Figures

Figure 1: Google Earth Image of the proposed prospecting right area
Figure 2: Proposed Exploration Boreholes15
Figure 3: Average rainfall and Temperature for Kuruman43
Figure 4: Cloudy, sunny and precipitation days of Hotazel
Figure 5: Maximum temperatures of Hotazel 45
Figure 6: Precipitation amounts for Hotazel 45
Figure 7: Average rainfall and Temperature for Hotazel
Figure 8: Wind rose for Hotazel
Figure 9: Geology of the proposed prospecting area 48
Figure 10: Geology of the proposed prospecting area 49
Figure 11: Generalised Geology of the WMA 50
Figure 12: Land cover of the area 51
Figure 13: Catchment areas of the Lower Vaal Management Area (DWAF, 2017) 56
Figure 14: Surface water 57
Figure 15: Wetlands in the area
Figure 16: Total dissolved solids for the WMA with main abstraction and water quality monitoring points 58
Figure 17: View shed of the proposed prospecting area61
Figure 18: Electricity Services
Figure 19: Sanitation Services
Figure 20: Waste Removal

List of Tables

Table 1: Stakeholders	30
Table 2: Registered landowners	32
Table 3: Interested and Affected Parties	34



Table 4: Soil Patterns of the Proposed Prospecting Right Area.	52
Table 5: Soil groups in the prospecting area	53
Table 6: Important Taxa of the area	54
Table 7: Biographically Important Taxa	55
Table 8: Species of concern expected to occur within the Northern Cape area.	55
Table 9: Typical rating levels for ambient noise in districts (extracted from the sans cop 10103:2003)	60
Table 10: Education level	62
Table 11: Employment Industry	63
Table 12: Employment Statistics	63
Table 13: Racial Makeup of the municipality	63
Table 14: Population	64
Table 15: Households in the municipality	64
Table 16: Household services	66
Table 17: Sanitation	66
Table 18: Social amenities.	68
Table 19: Impact Assessment of Rugron Exploration Co (Pty) Ltd	71
Table 20: Cumulative Impact Assessment of Rugron Exploration Co Prospecting Right	84
Table 21: Determining the extent of an impact	87
Table 22: Rating of Severity	87
Table 23: Rating of Duration	88
Table 24: Determining the probability of an impact	88
Table 25: Determining the reversibility of an impact	88
Table 26: Determining the mitigation rating of an impact	91
Table 27: Determining the confidence rating of an impact	91
Table 28: Impact Assessment of Rugron Exploration Co (Pty) Ltd Prospecting Right	101
Table 29: Environmental Awareness Plan	238



List of Appendices

Appendix A Re	egulation 2.2 Map
Appendix B 1:2	250 000 Map 250
Appendix C Pro	ospecting Activities Map 250
Appendix D Su	rrounding Land Use Map 250
Appendix E Re	ehabilitation Plan
Appendix F Geo	ology Plan
Appendix G P	Public Participation Documents
Appendix G	G1 Landowner Consent 250
Appendix G	G2 Comments and Response Report 250
Appendix G	G3 Proof of Consultation 250
Appendix H Su	pporting Impact Assessment
Appendix I Ph	notographs of the site
Appendix M C	V and Experience Record of EAP 250
Appendix N Alie	en Invasive Management Plan 251
Appendix O Fir	nancial Provision
Appendix P Sp	pecialist Reports





BASIC ASSESSMENT REPORT

And

ENVIRONMENTAL MANAGEMENT PROGRAMME REPORT

SUBMITTED FOR ENVIRONMENTAL AUTHORIZATION IN TERMS OF THE NATIONAL ENVIRONMENTAL ACT, 1998 AND THE NATIONAL ENVIRONMENTAL MANAGEMENT WASTE ACT, 2008 IN RESPECT OF LISTED ACTIVITIES THAT HAVE BEEN TRIGGERED BY APPLICATIONS IN TERMS OF THE MINERAL AND PETROLEUM RESOURCES DEVELOPMENT ACT, 2002 (MPRDA) (AS AMENDED).

NAME OF APPLICANT: TEL NO: FAX NO: POSTAL ADDRESS: Rugron Exploration Co(Pty) Ltd 083 701 3887 018 787 9904 165 Main Road, Paarl, 7646

FILE REFERENCE NUMBER SAMRAD:

NC 30/5/1/12/12269 PR



I. Important Notice

In terms of the Mineral and Petroleum Resources Development Act (Act 29 of 2002) as amended), the Minister must grant a prospecting or mining right if among others the mining "will not result in unacceptable pollution, ecological degradation or damage to the environment".

Unless an Environmental Authorisation can be granted following the evaluation of an Environmental Impact Assessment and an Environmental Management Programme report in terms of the National Environmental Management Act (Act 107 of 1998) (NEMA), it can be concluded that the said activities will not result in unacceptable pollution, ecological degradation or damage to the environment.

In terms of section 16(3)(b) of the EIA Regulations, 2014, any report submitted as part of an application must be prepared in a format that may be determined by the Competent Authority and in terms of section 17(1)(c) the competent Authority must check whether the application has taken into account any minimum requirements applicable or instructions or guidance provided by the competent authority to the submission of applications.

It is therefore an instruction that the prescribed reports required in respect of applications for an environmental authorisation for listed activities triggered by an application for a right or a permit are submitted in the exact format of, and provide all the information required in terms of, this template. Furthermore, please be advised that failure to submit the information required in the format provided in this template will be regarded as a failure to meet the requirements of the Regulation and will lead to the Environmental Authorisation being refused.

It is furthermore an instruction that the Environmental Assessment Practitioner must process and interpret his/her research and analysis and use the findings thereof to compile the information required herein. (Unprocessed supporting information may be attached as appendices). The EAP must ensure that the information required is placed correctly in the relevant sections of the Report, in the order, and under the provided headings as set out below, and ensure that the report is not cluttered with un-interpreted information and that it unambiguously represents the interpretation of the applicant.



2. Objective of The Basic Assessment Process

The objective of the basic assessment process is to, through a consultative process-

- (a) determine the policy and legislative context within which the proposed activity is located and how the activity complies with and responds to the policy and legislative context;
- (b) identify the alternatives considered, including the activity, location, and technology alternatives;
- (c) describe the need and desirability of the proposed alternatives,
- (d) through the undertaking of an impact and risk assessment process inclusive of cumulative impacts which focused on determining the geographical, physical, biological, social, economic, heritage, and cultural sensitivity of the sites and locations within sites and the risk of impact of the proposed activity and technology alternatives on these aspects to determine:

(i) the nature, signification, consequence, extent, duration, and probability of the impacts occurring to; and

- (ii) the degree to which these impacts -
 - (aa) can be reversed;
 - (bb) may cause irreplaceable loss of resources; and
 - (cc) can be managed, avoided or mitigated;
- (e) through a ranking of the site sensitivities and possible impacts the activity and technology alternatives will impose on the sites and location identified through the life of the activity to
 - (i) identify and motivate a preferred site, activity and technology alternative;
 - (ii) identify suitable measures to manage, avoid or mitigate identified impacts; and
 - (iii) identify residual risks that need to be managed and monitored.



PART A: SCOPE OF ASSESSMENT AND BASIC ASSESSMENT REPORT

3. Contact Person and correspondence address

a) Details of

i) Details of the EAP

Name of the Practitioner:	Greenmined Environmental		
	Yolandie Coetzee		
Tel No.:	011 966 4390 / 082 734 5113		
Fax No.:	086 546 0579		
E-mail address:	yolandie.c@greenmined.co.za		

ii) Expertise of the EAP.

(1) The qualifications of the EAP

(with evidence).

Mrs. Yolandie Coetzee has a B.Sc. Degree in Microbiology and Biochemistry and an Honours Degree in Environmental Sciences. Please find full CV attached in Appendix J.

(2) Summary of the EAP's past experience.

(In carrying out the Environmental Impact Assessment Procedure)

Yolandie Coetzee is an Environmental Consultant with 8 years' experience in the environmental sector. She specialized the last 5 years in the rehabilitation of mines where she conducted the conceptual rehabilitation and management designs and the closure plans and programs. She has also been involved in a number of other environmental projects including railway sidings, filling stations, abattoir's, logistics hub, prospecting and mining sites where she compiled environmental management plans, environmental impact assessments, environmental audits, due diligences, IWULA's/IWWMP's and alien invasive encroachment programs. She studied at the University of Potchefstroom where she has successfully completed her undergraduate degree in microbiology and biochemistry and her Honours degree in environmental sciences. See a list of past project attached as Appendix J.



b) Location of the overall Activity.

	The farms Rugby No. 43, Padstock No. 50, Rhokana No. 61, Magonat No.		
Farm Name:	507, Olney No. 44, Neven No. 45 and Holmby No. 49, which falls in the		
Falli Nalle.	Motshaweng Local Municipality, Kgalagadi District Municipality, Kuruman		
	Magisterial District, Northern Cape Province.		
Application area (Ha)	±36976.6936 (Ha)		
Magisterial district:	Kuruman Magisterial District		
Distance and direction from the nearest	The farms Rugby No. 43, Padstock No. 50, Rhokana No. 61, Magonat No.		
	507, Olney No. 44, Neven No. 45 and Holmby No. 49 is situated		
town	approximately 53 km North-North- East of Hotazel, Northern Cape Province.		

	PROPERTY DESCRIPTION			
	Cadastral Code	FARM	PTN	HA
	C0410000000004300000	Rugby 43 IM	0	7725,9186
	T0IM0000000004300000	Durahar 40 IM	0	
	C0410000000004300003	Rugby 43 IM	3	
	C0410000000006100000	Rhokana 61 IM	0	428,266
	C0410000000006100001	Rhokana 61 IM	1	342,6128
	T0IM0000000006100001			
	C041000000006100002	Rhokana 61 IM	2	303,3681
	C0410000000004400000	Olney 44 IM	0	171,6022
	C0410000000004400004	Olney 44 IM	4	428,2819
_	C0410000000004400002	Olney 44 IM - No longer exist	2	548,1805
0	C0410000000004400003	Olney 44 IM	3	856,532
	C0410000000004400005	Olney 44 IM	5	829,5956
ð.	C0410000000004400006	Olney 44 IM	6	1027,8384
	C0410000000004400007	Olney 44 IM	7	465,0969
digit Surveyor General Code for each farm portion	C0410000000004400008	Olney 44 IM	8	449,6793
	C0410000000005000002	Padstow 50 IM	2	1027,8384
or e	C0410000000005000001	Padstow 50 IM	1	1284,798
2	C0410000000005000000	Padstow 50 IM	0	2760,6026
DO	C0410000000004500000	Neven 45 IM	0	17,13
neral C	C0410000000004500001	Neven 45 IM	1	828,1806
	C0410000000004500002	Neven 45 IM	2	840,6388
26	C0410000000004500003	Neven 45 IM	3	1654,6481
Yor	C0410000000004500004	Neven 45 IM	4	828,1806
e l	C0410000000004900000	Holmby 49 IM	0	2213,2787
Inc	C0410000000004900001	Holmby 49 IM	1	0
lgit	C0410000000004900002	Holmby 49 IM	2	0
	C0810000000050700000	Maganot 507 IM	0	6470,30779
7	TOTAL AREA (HA)			±31 502,5759 (Ha)



c) Locality map

(show nearest town, scale not smaller than 1:250000).

The requested map is attached as Error! Reference source not found..

d) Description of the scope of the proposed overall activity.

Provide a plan drawn to a scale acceptable to the competent authority but not less than 1:10 000 that shows the location, and area (hectares) of all aforesaid main and listed activities, and infrastructure to be placed on site

Rugron Exploration Co (Pty) Ltd intends to apply for a prospecting right on the farms Rugby No. 43, Padstock No. 50, Rhokana No. 61, Magonat No. 507, Olney No. 44, Neven No. 45 and Holmby No. 49, which falls in the Motshaweng Local Municipality, Kgalagadi District Municipality, Kuruman Magisterial District, Northern Cape Province.

The farms Rugby No. 43, Padstock No. 50, Rhokana No. 61, Magonat No. 507, Olney No. 44, Neven No. 45 and Holmby No. 49 is situated approximately 53 km North-North- East of Hotazel, Northern Cape Province. The towns of Padstow, Goedbegin and Rugby, Moed and Magonata falls within the proposed prospecting area. The commodity of interest is Iron Ore.

The prospecting methods will entail exploration drilling of the proposed footprint area, and is described below:

Description of planned non-invasive activities:

(These activities do not disturb the land where prospecting will take place, e.g. aerial photography, desktop studies, aeromagnetic surveys, etc)

Phase 1 (Month 0 To 6), Phase 3 (Months 15 To 27) and Phase 4 (Months 30 To 36)

The non-invasive phase of the exploration study will consist of a data collection period, interpretation of the data and the definition of a specific exploration target for drilling (6 months). During this period all the information that is available and relates to the geology of the region will be collected. This will include maps, drilling information, borehole logs, and geological articles. All this information will be studied, combined and re-interpreted if necessary. As the mineralization presents a "deep" target this phase will also include the interpretation of any geophysical survey data that is available for the area. The outcome of this study will be to better understand, interpret and define the drilling target. The objective is to obtain the maximum chance of a successful first phase drilling program outcome.

Desktop studies [Month 0 – 3]

Desktop studies form a very important preparatory step in a new iron ore exploration project, and as the name suggests, this task is executed mainly from an office environment. Desktop studies will be conducted by the project geologist as part of preliminary investigations into the prospecting area by looking at all relevant published literature, geological maps, mining maps and any available evidence or records of iron ore findings.



The outcome of the desktop studies will be a geological report of the prospecting area with a particular emphasis on the prospectively of the area. This report will also inform other subsequent prospecting steps.

Geological Field Mapping [Month 3 - 6]

All spatial information accessed and collected in the field will be standardized using the WGS84 datum. Field mapping will be focused on potential prospective area to improve understanding of the structure & geology in order to define targets for ground based geophysics as well as to be able to interpret geophysical results. Geological mapping will be on a scale suitable for the observed geological variability and will be conducted by an in house well trained and highly experience geologist.

During the geological field mapping activity soil and litho-sampling along with analysis (XRF & or assaying) may be conducted to determine prospective horizons.

Ground Magnetic Survey [Month 3 - 6]

Both airborne and ground geophysical surveys may be undertaken for the prospecting right area, depending on the results of the desktop study. A small airborne magnetic / radiometric survey may be carried out over the prospect and surrounding areas to map the structural geology of the area. Follow up ground geophysical surveys will be carried out on coincident targets from the compilation of geological and geophysical data. These surveys may include ground gravity, ground electromagnetics, IP and controlled source audio magnetotellurics (csamt).

Field geological studies will follow after the desktop studies, and they typically include walking over the prospecting area making general observations of the geology and topography. Geological mapping activities, if terrain is suitable, may include detailed outcrop mapping, identification of iron ore hosting strata, iron ore seam outcrop mapping and sampling of exposed iron ore seams where available.

The 3D geological modelling and resource estimation step will follow after favourable exploration drilling results. This geological modelling step mainly entails geological interpretation of collected log sheet data and the subsequent geological domain. The geological model, which shows the physical continuity of the iron ore seams and the distribution of the iron ore qualities, is a critical input in iron ore resource estimation. The iron ore resource statement, which is an outcome of the resource estimation process, gives an indication of the amount of available iron ore resources in tonnage and associated qualities.

Description of Planned Invasive Activities:

(These activities result in land disturbances e.g. sampling, drilling, etc.)

Phase 2 (month 6 to 15) and phase 4 (months 27 to 30)

Drilling:

The exact location where drilling will be carried out will be determined by the results of geophysical and geological work carried out in Phase 1 of the prospecting programme. It will be assumed that a drill hole will be



located in intervals of 350 meters (measured resource as per SAMREC code) with no more than 1 holes being actively drilled at any given time. The initial holes will be drilled on the Prospecting area that forms part of this application. All drill holes will be approved by the team's environmental manager prior to approval thereof. The environmental management plan related to this project will consider environmental sensitivities and advise on the location of drilling holes. During this stage the defined target will be tested by a two phase drilling program with the second phase subject to a successful outcome of the first phase drilling program. It is suggested that the first phase drilling program will consist of 4 RC boreholes. It is expected that these boreholes will be between 100 m and 250 m deep. These boreholes will test the desktop model, target and mineralization. If the outcome is positive follow-up drilling will be implemented after the detailed interpretation of the drilling results.

Second phase drilling (6 – 15 months) will consist of 4 diamond boreholes in order to get detailed information regarding the geology and geological controls related to the mineralization. The diamond core will also provide for reliable samples and accurate mineralization thicknesses. The 4 diamond boreholes will be followed by another 10 RC boreholes that will define and determine the outer contacts of mineralization. The samples will be crushed and milled and then analysed at an accredited laboratory in for iron ore quality.

With successful results a third drilling program will be implemented during year 3 to determine resources volumes and grades for the deposit. The resultant drill holes will be cased and capped to make it safe for people and animals, and also allow for future access by the exploration team.

MAIN PROSPECTING ACTIVITIES:

Drill site establishment:

A drill site of approximately 400 m² will be established that will require:

- Clearing of vegetation for sumps and the drill entrance point;
- Earth sumps for water recycling;
- Laydown area for drill rods, fuel and chemical storage;
- Chemical toilets.
- Drilling and removal of geological cores:
 Drilling a hole of approximately 110 mm in diameter and removing of rock core. Number of boreholes will be finalised once non-invasive prospecting is completed.
- Casing of boreholes:

1 m² per borehole.

Rehabilitation of drill sites.

Description of Pre-/Feasibility Studies:

(Activities in this section include but are not limited to: initial geological modelling, resource determination, possible future funding models, etc.)



The pre-/feasibility studies team will comprise of a diverse team of technical expertise in the field of mineral projects, including, geologists, mining engineers, metallurgical engineers, civil engineers, mechanical engineers, environmental scientists, marketing professionals and mineral project finance professionals. During this phase and infill drilling program will have to be completed in order to define the resources that supports the project.

The list of activities under pre-/feasibility studies includes the following:

- Geological modelling and iron ore resource estimation;
- Iron Ore reserve estimation;
- Mine design and scheduling;
- Mineralogy;
- Metallurgical processing;
- Market study;
- Infrastructure design (Roads, Power, Water and Housing);
- Plant design and processing;
- Engineering development;
- Human resourcing;
- Social Economic Impacts;
- Project development and operational costing; and
- Financial modelling.

The mining site will contain the following:

- Surveying Equipment;
- Drilling equipment;
- Magnetometer;
- Geophysical logging equipment;
- Field Vehicles;
- Sample Analysis equipment; and
- Other relevant field equipment.

Please refer to **Error! Reference source not found.** for a copy of the plan and schematic indication of the proposed prospecting activities.



Phase	Activity (what are the activities that are planned to achieve optimal prospecting)	Skill(s) required (refers to the competent personnel that will be employed to achieve the required results)	Timeframe (in months) for the activity)	Outcome (What is the expected deliverable, e.g. Geological report, analytical results, feasibility study, etc.)	Timeframe for outcome (deadline for the expected outcome to be delivered)	What technical expert will sign off on the outcome? (e.g. geologist, mining engineer, surveyor, economist, etc)
1	Non-Invasive Prospecting Desktop study: Literature Review / Survey	Qualified Geologist (B.Sc. (Hons) a minimum qualification)	Month 0 - 3	Geological report based on literature survey (historical records and historical data) of records or evidence of findings in the Kathu / Sishen Iron Field.	Month 2 - 3	Geologist
1	Non-invasive Prospecting Geological Field Mapping	Geologist & Field Crew	Month 3 – 6	Geological report accompanied by maps & plans of ground truthing of initial geological targeting.	Month 5 - 6	Geologist
1	Non-Invasive Prospecting Ground Magnetic Survey	Geophysicist / Geologist / Field Crew	Month 3 – 6	Survey report detailing possible targets for further exploration, report supported by maps, plans & cross sections.	Month 5 - 6	Geologist
2	Invasive Prospecting Exploration Boreholes Drilling of the first three boreholes in optimal positions. Detailed geological logs and interpretations (combined with regional information).	Geologist, surveyor, field crew, laboratory technicians, geophysicist and drilling contractor	Month 6 -9 months	First phase exploration drilling for detailed information. Borehole cored data. Lithological logs, geophysical down hole surveys (if required), assays results for mineralized intercepts	Month 8-9	Geologist
2	Invasive Prospecting Second phase drilling using diamond coring (4x) and additional RC drilling (10x). Laboratory test work on recovered core samples. Boreholes to confirm continuity of mineralisation & potential deposit size	Geologist, surveyor, geophysicist, drilling contractor and laboratory contractor	Month 9 - 15	Second phase exploration drilling report based on first phase interpretations, geological logs and geophysics. Optimal borehole placement, diamond drilling, collection of samples for analysis.	Month 14 - 15	Geologist
3	Non-Invasive Prospecting 3D geological modelling and resource estimation	Geologist / Geophysicist	Month 15 - 21	3D geological model and inferred resource statement. Generation & ranking of mineralised targets for further work.	Month 20-21	Geologist



F	Phase	Activity (what are the activities that are planned to achieve optimal prospecting)	Skill(s) required (refers to the competent personnel that will be employed to achieve the required results)	Timeframe (in months) for the activity)	Outcome (What is the expected deliverable, e.g. Geological report, analytical results, feasibility study, etc.)	Timeframe for outcome (deadline for the expected outcome to be delivered)	What technical expert will sign off on the outcome? (e.g. geologist, mining engineer, surveyor, economist, etc)
3	8	Non-Invasive Prospecting Prefeasibility study	Geologist, Mining Engineer, Environmental practitioner, Metallurgist, Marketing specialist, Accountant	Month 21 - 27	Geological and Prefeasibility report, maps & plans	Month 26 - 27	Geologist and Mining Engineer
4	ļ	Invasive Prospecting Infill drilling for detailed resource definition and mine design	Geologist, surveyor, geophysicist, drilling contractor and laboratory contractor	Month 27 - 30	3D geological model and indicated to measured resource statement. Closely spaced borehole cored data: lithological lots, geophysical down hole surveys, assay results for mineralised intercepts, metallurgical test work. Resource estimation work producing an inferred mineral resource	Month 29 - 30	Geologist
4	ŀ	Non-Invasive Prospecting Bankable feasibility Study	Geologist, Mining Engineer, Environmental practitioner, Metallurgist, Marketing specialist, Accountant	Month 30 - 36	Bankable feasibility report	Month 35 - 36	Geologist and Mining Engineer

NAME OF ACTIVITY	SIZE AND SCALE OF DISTURBANCE	LISTED ACTIVITY	APPLICABLE LISTING NOTICE
whether listed or not listed	(volumes, tonnages and hectares or m ²)	Mark with an X where applicable or affected	(GNR 324, GNR 325, GNR 326 OR GNR 327)
(E.g. Excavations, blasting, stockpiles, discard dumps or dams, Loading, hauling and transport, Water supply dams and boreholes, accommodation, offices, ablution, stores, workshops, processing plant, storm water control, berms, roads, pipelines, power lines, conveyors, etcetc. Etc.)			
Site Visits By Various Specialist	±36976.6936 (Ha)	N/A	Not Listed
Demarcation Of Site With Visible Beacons.	400 m ²	N/A	Not Listed
Establishment of Temporary Office and Ablution Infrastructure Within Boundaries of Site.	400 m ²	N/A	Not Listed
Stripping And Stockpiling Of Topsoil	400 m ²	X	GNR 327 Listing Notice 1: Activity 20
Drilling for continues resource evaluation	400 m ²	X	GNR 327 Listing Notice 1: Activity 20
General Activities	400 m ²	Х	GNR 327 Listing Notice 1: Activity 20
Sloping, Landscaping and Replacement of topsoil over disturbed area (final rehabilitation)	400 m ²	X	GNR 327 Listing Notice 1: Activity 20

i) Listed and specified activities

ii) Description of the activities to be undertaken

(Describe Methodology or technology to be employed, including the type of commodity to the prospected/mined and for a linear activity, a description of the rout of the activity)

Rugron Exploration Co(Pty) Ltd intends to apply for a prospecting right on The farms Rugby No. 43, Padstock No. 50, Rhokana No. 61, Magonat No. 507, Olney No. 44, Neven No. 45 and Holmby No. 49, (±36976.6936 (Ha)), which falls in the Motshaweng Local Municipality, Kgalagadi District Municipality, Kuruman Magisterial District, Northern Cape Province. The prospecting methods will entail exploration drilling of the proposed footprint area.



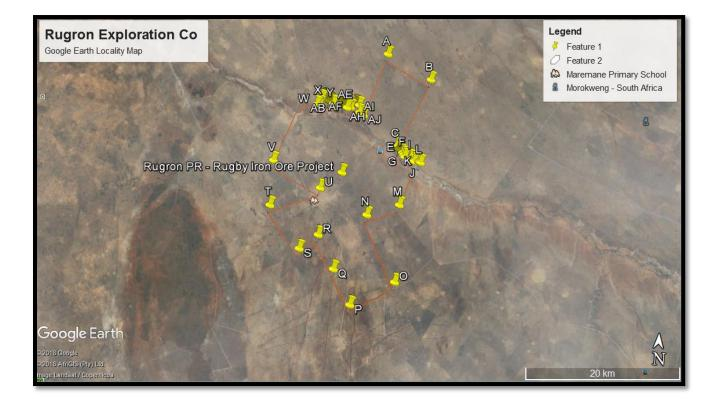


Figure 1: Google Earth Image of the proposed prospecting right area.

	East	East	East	North	North	North		
Name	Degr	Min	Sec	Degr	Min	Sec	Longitude	Latitude
А	23	17	12,74	26	38	42,23	23,2868722222	-26,6450638889
В	23	20	53,64	26	40	26,98	23,3482333333	-26,6741611111
С	23	18	26,48	26	45	37,09	23,3073555556	-26,7603027778
D	23	18	36,58	26	45	49,77	23,3101611111	-26,7638250000
E	23	18	55,43	26	46	5,7	23,3153972222	-26,7682500000
F	23	19	1,77	26	46	14,14	23,3171583333	-26,7705944444
G	23	19	7,08	26	46	23	23,3186333333	-26,7730555556
Н	23	19	24,38	26	46	21,46	23,3234388889	-26,7726277778
I	23	19	38,47	26	46	26,08	23,3273527778	-26,7739111111
J	23	19	54,72	26	46	39,96	23,3318666667	-26,7777666667
K	23	20	20	26	46	40,13	23,3388888889	-26,7778138889
L	23	20	25,92	26	46	43,56	23,3405333333	-26,7787666667
М	23	18	55,44	26	49	55,23	23,3154000000	-26,8320083333
N	23	16	22,07	26	50	48,06	23,2727972222	-26,8466833333
0	23	18	55,67	26	55	26,14	23,3154638889	-26,9239277778
Р	23	15	30,91	26	57	14,15	23,2585861111	-26,9539305556
Q	23	14	0,33	26	54	49,12	23,2334250000	-26,913644444
R	23	12	35,39	26	52	27,92	23,2098305556	-26,8744222222
S	23	11	9,56	26	53	32,41	23,1859888889	-26,8923361111
Т	23	8	30,62	26	50	34,59	23,1418388889	-26,8429416667
U	23	12	26,74	26	49	4,98	23,2074277778	-26,8180500000
V	23	8	27,99	26	47	17,41	23,1411083333	-26,7881694444
W	23	11	37,55	26	42	54,53	23,1937638889	-26,7151472222

The GPS coordinates of the proposed prospecting area are as follow:



	East	East	East	North	North	North		
Name	Degr	Min	Sec	Degr	Min	Sec	Longitude	Latitude
Х	23	11	51,04	26	42	49,01	23,1975111111	-26,7136138889
Y	23	12	0,29	26	42	26,39	23,2000805556	-26,7073305556
Z	23	12	12,88	26	42	21,38	23,2035777778	-26,7059388889
AA	23	12	36,91	26	42	34,23	23,2102527778	-26,7095083333
AB	23	12	59,01	26	42	45,92	23,2163916667	-26,7127555556
AC	23	13	29,85	26	42	49,52	23,2249583333	-26,7137555556
AD	23	13	50,92	26	42	49,39	23,2308111111	-26,7137194444
AE	23	14	8,52	26	42	59,41	23,2357000000	-26,7165027778
AF	23	14	24,72	26	42	57,36	23,2402000000	-26,7159333333
AG	23	14	47,46	26	42	39,75	23,2465166667	-26,7110416667
AH	23	15	7,114	26	42	45,15	23,2519761111	-26,7125416667
AI	23	15	11,23	26	43	17,79	23,2531194444	-26,7216083333
AJ	23	15	31,66	26	43	29,22	23,2587944444	-26,7247833333

The proposed borehole locations is provided in the figure below.



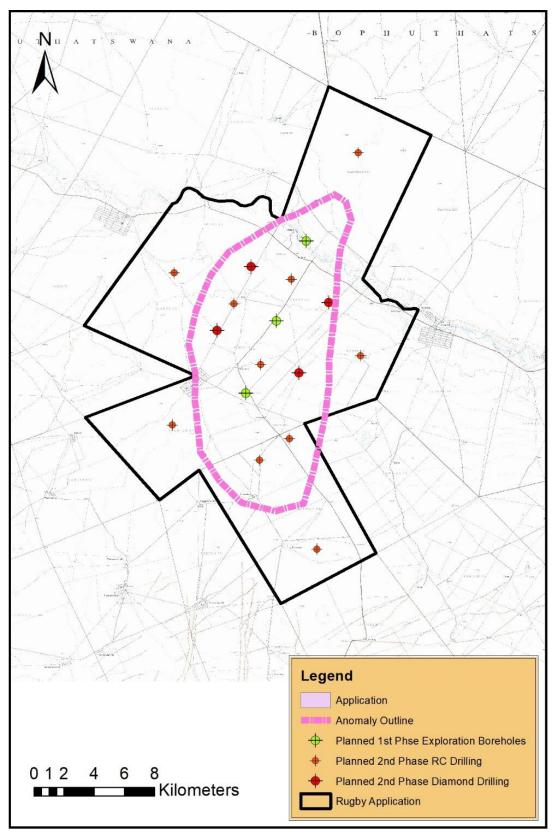


Figure 2: Proposed Exploration Boreholes

The prospecting methods will entail exploration drilling of the proposed footprint area, and is described below:



Description of planned non-invasive activities:

(These activities do not disturb the land where prospecting will take place, e.g. aerial photography, desktop studies, aeromagnetic surveys, etc)

Phase 1 (Month 0 To 6), Phase 3 (Months 15 To 27) And Phase 4 (Months 30 To 36)

The non-invasive phase of the exploration study will consist of a data collection period, interpretation of the data and the definition of a specific exploration target for drilling (6 months). During this period all the information that is available and relates to the geology of the region will be collected. This will include maps, drilling information, borehole logs, geological articles. All this information will be studied, combined and re-interpreted if necessary. As the mineralization presents a "deep" target this phase will also include the interpretation of any geophysical survey data that is available for the area. The outcome of this study will be to better understand, interpret and define the drilling target. The objective is to obtain the maximum chance of a successful first phase drilling program outcome.

Desktop studies [Month 0 – 3]

Desktop studies form a very important preparatory step in a new iron ore exploration project, and as the name suggests, this task is executed mainly from an office environment. Desktop studies will be conducted by the project geologist as part of preliminary investigations into the prospecting area by looking at all relevant published literature, geological maps, mining maps and any available evidence or records of iron ore findings. The outcome of the desktop studies will be a geological report of the prospecting area with a particular emphasis on the prospectively of the area. This report will also inform other subsequent prospecting steps.

Geological Field Mapping [Month 3 - 6]

All spatial information accessed and collected in the field will be standardized using the WGS84 datum. Field mapping will be focused on potential prospective area to improve understanding of the structure & geology in order to define targets for ground based geophysics as well as to be able to interpret geophysical results. Geological mapping will be on a scale suitable for the observed geological variability and will be conducted by an in house well trained and highly experience geologist.

During the geological field mapping activity soil and litho-sampling along with analysis (XRF & or assaying) may be conducted to determine prospective horizons.

Ground Magnetic Survey [Month 3 - 6]

Both airborne and ground geophysical surveys may be undertaken for the prospecting right area, depending on the results of the desktop study. A small airborne magnetic / radiometric survey may be carried out over the prospect and surrounding areas to map the structural geology of the area. Follow up ground geophysical surveys will be carried out on coincident targets from the compilation of geological and geophysical data. These surveys may include ground gravity, ground electromagnetics, IP and controlled source audio magnetotellurics (csamt).

Field geological studies will follow after the desktop studies, and they typically include walking over the prospecting area making general observations of the geology and topography. Geological mapping activities, if terrain is suitable, may include detailed outcrop mapping, identification of iron ore hosting strata, iron ore seam outcrop mapping and sampling of exposed iron ore seams where available.

The 3D geological modelling and resource estimation step will follow after favourable exploration drilling results. This geological modelling step mainly entails geological interpretation of collected log sheet data and the subsequent geological domain. The geological model, which shows the physical continuity of the iron ore seams and the distribution of the iron ore qualities, is a critical input in iron ore resource estimation. The iron ore resource statement, which is an outcome of the resource estimation process, gives an indication of the amount of available iron ore resources in tonnage and associated qualities.

Description of Planned Invasive Activities:

(These activities result in land disturbances e.g. sampling, drilling, etc.)

Phase 2 (month 6 to 15) and phase 4 (months 27 to 30)

Drilling:

The exact location where drilling will be carried out will be determined by the results of geophysical and geological work carried out in Phase 1 of the prospecting programme. It will be assumed that a drill hole will be located in intervals of 350 meters (measured resource as per SAMREC code) with no more than 1 holes being actively drilled at any given time. The initial holes will be drilled on the Prospecting area that forms part of this application. All drill holes will be approved by the team's environmental manager prior to approval thereof. The environmental management plan related to this project will consider environmental sensitivities and advise on the location of drilling holes. During this stage the defined target will be tested by a two phase drilling program with the second phase subject to a successful outcome of the first phase drilling program. It is suggested that the first phase drilling program will consist of 4 RC boreholes. It is expected that these boreholes will be between 100 m and 250 m deep. These boreholes will test the desktop model, target and mineralization. If the outcome is positive follow-up drilling will be implemented after the detailed interpretation of the drilling results.

Second phase drilling (6 – 15 months) will consist of 4 diamond boreholes in order to get detailed information regarding the geology and geological controls related to the mineralization. The diamond core will also provide for reliable samples and accurate mineralization thicknesses. The 4 diamond boreholes will be followed by another 10 RC boreholes that will define and determine the outer contacts of mineralization. The samples will be crushed and milled and then analysed at an accredited laboratory in for iron ore quality.

With successful results a third drilling program will be implemented during year 3 to determine resources volumes and grades for the deposit. The resultant drill holes will be cased and capped to make it safe for people and animals, and also allow for future access by the exploration team.



MAIN PROSPECTING ACTIVITIES:

Drill site establishment:

A drill site of approximately 400 m² will be established that will require:

- Clearing of vegetation for sumps and the drill entrance point;
- Earth sumps for water recycling;
- Laydown area for drill rods, fuel and chemical storage;
- Chemical toilets.
- Drilling and removal of geological cores:
 Drilling a hole of approximately 110 mm in diameter and removing of rock core. Number of boreholes will be finalised once non-invasive prospecting is completed.
- Casing of boreholes:

1 m² per borehole.

Rehabilitation of drill sites.

Description of Pre-/Feasibility Studies:

(Activities in this section include but are not limited to: initial geological modelling, resource determination, possible future funding models, etc.)

The pre-/feasibility studies team will comprise of a diverse team of technical expertise in the field of mineral projects, including, geologists, mining engineers, metallurgical engineers, civil engineers, mechanical engineers, environmental scientists, marketing professionals and mineral project finance professionals. During this phase and infill drilling program will have to be completed in order to define the resources that supports the project.

The list of activities under pre-/feasibility studies includes the following:

- Geological modelling and iron ore resource estimation;
- Iron Ore reserve estimation;
- Mine design and scheduling;
- Mineralogy;
- Metallurgical processing;
- Market study;
- Infrastructure design (Roads, Power, Water and Housing);
- Plant design and processing;
- Engineering development;
- Human resourcing;
- Social Economic Impacts;
- Project development and operational costing; and



Financial modelling.

The mining site will contain the following:

- Surveying Equipment;
- Drilling equipment;
- Magnetometer;
- Geophysical logging equipment;
- Field Vehicles;
- Sample Analysis equipment; and
- Other relevant field equipment.



Please refer to **Error! Reference source not found.** for a copy of the plan and schematic indication of the proposed prospecting activities.

A mobile site office, workshop and service area and chemical ablution facility will be present on the site. A generator will be used to supply power for the Temporary Infrastructure on site. Potable water will daily be transported to site. The solid waste produced during the operational phase of the project will be transported from site to the Hotazel / Kuruman landfill site. Approximately 6 workers will be employed at the site. Prospecting will be done in daylight hours. From time to time it may be required to work an alternative Saturday.

Site vehicles will use the existing gravel farm roads that leads to Padstow, Laxey, and Loopeng.

The primary objective is to obtain a closure certificate at the end of the life of the mine at minimum cost and in as short a time period as possible whilst still complying with the requirements of the Minerals and Petroleum Resources Development Act. To realise this, the following objectives must be achieved:

- Remove all temporary infrastructure and waste from the site as per the requirements of this EMPR and of the Provincial Department of Mineral Regulation;
- Demolish / rehabilitate all roads with no post -prospecting use potential;
- Clear all carbonaceous material from site;
- Clear boulders form site;
- Remove all waste from site;
- Any wetlands in the area should not be compromised or destructed;
- Future public health and safety are not compromised;
- Ensure that no threat to surface and underground water quality remains;
- Ensure that all permanent changes in topography are sustainable and do not cause erosion or the damming up of runoff;
- Shape and contour all disturbed areas in compliance with the EMPR;
- The stockpiled topsoil will be spread over the disturbed area to a depth of at least 500 mm;
- Make safe any dangerous excavations or subsidence on the surface;

Rehabilitate all disturbed areas in compliance with the EMPR and of the Provincial Department of Mineral Regulation;

- Ensure that all rehabilitated areas are safe, stable and self-sustaining in terms of vegetation;
- Control of weeds and alien invasive plant species is an important aspect after topsoil replacement and seeding has been done in an area;
- The applicant will comply with the minimum closure objectives as prescribed by DMR;
- Any adverse socio-economic impacts are minimised; and
- All socio-economic benefits are maximised.



Phase	Activity (what are the activities that are planned to achieve optimal prospecting)	Skill(s) required (refers to the competent personnel that will be employed to achieve the required results)	Timeframe (in months) for the activity)	Outcome (What is the expected deliverable, e.g. Geological report, analytical results, feasibility study, etc.)	Timeframe for outcome (deadline for the expected outcome to be delivered)	What technical expert will sign off on the outcome? (e.g. geologist, mining engineer, surveyor, economist, etc)
1	Non-Invasive Prospecting Desktop study: Literature Review / Survey	Qualified Geologist (B.Sc. (Hons) a minimum qualification)	Month 0 - 3	Geological report based on literature survey (historical records and historical data) of records or evidence of findings in the Kathu / Sishen Iron Field.	Month 2 - 3	Geologist
1	Non-invasive Prospecting Geological Field Mapping	Geologist & Field Crew	Month 3 – 6	Geological report accompanied by maps & plans of ground truthing of initial geological targeting.	Month 5 - 6	Geologist
1	Non-Invasive Prospecting Ground Magnetic Survey	Geophysicist / Geologist / Field Crew	Month 3 – 6	Survey report detailing possible targets for further exploration, report supported by maps, plans & cross sections.	Month 5 - 6	Geologist
2	Invasive Prospecting Exploration Boreholes Drilling of the first three boreholes in optimal positions. Detailed geological logs and interpretations (combined with regional information).	Geologist, surveyor, field crew, laboratory technicians, geophysicist and drilling contractor	Month 6 -9 months	First phase exploration drilling for detailed information. Borehole cored data. Lithological logs, geophysical down hole surveys (if required), assays results for mineralized intercepts	Month 8-9	Geologist
2	Invasive Prospecting Second phase drilling using diamond coring (4x) and additional RC drilling (10x). Laboratory test work on recovered core samples. Boreholes to confirm continuity of mineralisation & potential deposit size	Geologist, surveyor, geophysicist, drilling contractor and laboratory contractor	Month 9 - 15	Second phase exploration drilling report based on first phase interpretations, geological logs and geophysics. Optimal borehole placement, diamond drilling, collection of samples for analysis.	Month 14 -15	Geologist
3	Non-Invasive Prospecting 3D geological modelling and resource estimation	Geologist / Geophysicist	Month 15 - 21	3D geological model and inferred resource statement. Generation & ranking of mineralised targets for further work.	Month 20-21	Geologist
3	Non-Invasive Prospecting Prefeasibility study	Geologist, Mining Engineer, Environmental practitioner,	Month 21 - 27	Geological and Prefeasibility report, maps & plans	Month 26 -27	Geologist and Mining Engineer



Phase	Activity (what are the activities that are planned to achieve optimal prospecting)	Skill(s) required (refers to the competent personnel that will be employed to achieve the required results)	Timeframe (in months) for the activity)	Outcome (What is the expected deliverable, e.g. Geological report, analytical results, feasibility study, etc.)	Timeframe for outcome (deadline for the expected outcome to be delivered)	What technical expert will sign off on the outcome? (e.g. geologist, mining engineer, surveyor, economist, etc)
		Metallurgist, Marketing specialist, Accountant				
4	Invasive Prospecting Infill drilling for detailed resource definition and mine design	Geologist, surveyor, geophysicist, drilling contractor and laboratory contractor	Month 27 -30	3D geological model and indicated to measured resource statement. Closely spaced borehole cored data: lithological lots, geophysical down hole surveys, assay results for mineralised intercepts, metallurgical test work. Resource estimation work producing an inferred mineral resource	Month 29 - 30	Geologist
4	Non-Invasive Prospecting Bankable feasibility Study	Geologist, Mining Engineer, Environmental practitioner, Metallurgist, Marketing specialist, Accountant	Month 30 -36	Bankable feasibility report	Month 35 - 36	Geologist and Mining Engineer

e) Policy and Legislative Context

APPLICABLE LEGISLATION AND GUIDELINES USED TO COMPILE THE REPORT	REFERENCE WHERE APPLIED	HOW DOES THIS DEVELOPMENT COMPLY AND RESPOND TO THE LEGISLATION AND POLICY CONTEXT.
(a description of the policy and legislative context within which the development is proposed including an identification of all legislation, policies, plans, guidelines, spatial tools, municipal development planning frameworks and instruments that are applicable to this activity and are to be considered in the assessment process)		(E.g. in terms of the National Water Act a Water Use License has/has not been applied for)
Mineral and Petroleum Resources Development Act, 2002, (Act No. 28 of 2002) Section 16	Part A(d) Description of the scope of the proposed overall activity. Application for a prospecting Right Ref No: NC 30/5/1/12/12269 PR	Mineral and Petroleum Resources Development Act, 2002, (Act No. 28 of 2002) - Section 16 – Application for a prospecting right submitted to DMR-NC.
National Environmental Management Act 1998 (Act No. 107 of 1998) and the Environmental Impact Assessment Regulations, 2017, GNR 326 effective 7 April 2017) GNR 327 Listing Notice 1 Activity 20	Part A(d)(i) Listing and specified activities. Application for environmental authorisation Ref No: NC 30/5/1/12/12269 PR	Application for environmental authorisation submitted to DMR-NC. GNR 327 Activity 20
National Environmental Management: Air Quality Control Act, 39 (Act No 39 of 2004) read together with applicable amendments and regulations thereto specifically the National Dust Control Regulations, GN No R827	Part A(iv)(1)(a) Type of environment affected by the proposed activity – Air and Noise Quality.	
National Water Act, 36 (Act No 36 of 1998) read together with applicable amendments and regulations thereto.	Part A(iv)(1)(a) Type of environment affected by the proposed activity – Aquatic Features.	No prospecting will be conducted within 100m from a watercourse.
National Environmental Management Act: Biodiversity Act, 2004 (Act No. 10 of 2004) and amendments	Biophysical Environment	Weed / Alien vegetation clearing. Should the proposed mitigation measures be implemented no aspects of the project could be identified that triggers the NEM:BA, 2004.
National Environmental Management: Waste Act, 59 (Act No 59 of 2008) read together with applicable amendments and regulations thereto.	Part A(ii) Description of the activities to be undertaken: <i>Operational phase – Waste</i> <i>Handling</i>	The mitigation measures proposed for the site take into account the NEM:WA.
NEM:WA, 2008: National norms and standards for the storage of waste (GN 926)		
Mine Health and Safety Act, 1996 (Act No. 29 of 1996)	The mitigation measures proposed for the site includes specifications of the MHSA. Part A(iv)(1)(viii) The possible mitigation measures that could be applied on the level of risk – <i>Management of Health and</i> <i>Safety Aspects.</i>	The operational phase of the site will trigger the MHSA. The mitigation measures proposed for the site includes specifications of the MHSA, 1996
National Heritage Resources Act No. 25 of 1999	Cultural and Heritage Environment. Part A(iv)(1)(a) Type of environment affected by the	No aspects of the project could be identified that triggers the NHRA. A Notice of Intent to Develop in terms of Section 38(8) of the NHRA, 1999 was



APPLICABLE LEGISLATION AND GUIDELINES USED TO COMPILE THE REPORT	REFERENCE WHERE APPLIED	HOW DOES THIS DEVELOPMENT COMPLY AND RESPOND TO THE LEGISLATION AND POLICY CONTEXT.
	proposed activity – Human Environment	submitted to SAHRA on 3 August 2018 to determine the action required for the proposed project. SAHRA requested that a HIA and Palaeontological Study be conducted.
		the site includes specifications of the NHRA, 1999.
Conservation of Agricultural Resources Act, 1983 (Act No. 43 of 1983)	Part A(iv)(1)(a) Type of environment affected by the proposed activity: <i>Physical</i> <i>Environment</i> – <i>Geology and</i> <i>Soil.</i>	The mitigation measures proposed for the site includes specifications of the CARA, 1983.
	Part A(iv)(1)(viii) The possible mitigation measures that could be applied on the level of risk – <i>Management of weeds- or</i> <i>invader plants.</i>	
Land Use Planning Ordinance (Ordinance 15 of 1985)	Land use zoning requirements	Land Use Planning Ordinance (Ordinance 15 of 1985)
Northern Cape Nature Conservation Ordinance 8 of 1969 Northern Cape Nature Conservation Act No. 9	Biophysical Environment	No aspects on site could be identified that needs protection.
of 2009		
Cape Nature and Environmental Conservation Ordinance 9 of 1974		
Motshaweng Local Municipality Spatial Planning and Land Use Management By-law 2015	Description of the current land uses	Land Rezoning will be conducted once the Prospecting Right application has been converted to a mining right
Northern Cape Planning and Development Act No 7 of 1998		application.
Northern Cape Spatial Planning and Land Use Management Bill 2012		
Motshaweng Local Municipality Integrated Development Plan		
Spatial Planning and Land Use Management Act, Act 16		
Public Participation Guideline in terms of the NEMA EIA Regulations	Part A(ii) Details of the Public Participation Process Followed	Public Participation Guideline in terms of the NEMA EIA Regulations
	Application for a prospecting Right Ref No: NC 30/5/1/12/12269 PR Application for a Environmental Authorisation Ref No: NC 30/5/1/12/12269 PR	



f) Need and desirability of the proposed activities.

(Describe Methodology or technology to be employed, including the type of commodity to the prospected/mined and for a linear activity, a description of the rout of the activity)

The proposed prospecting will also contribute to the diversification of activities on the property, extending it from agriculture to include small scale mining. The need is to find iron ore, qualify and quantify the iron ore to develop a business model.

g) Motivation for the overall preferred site, activities and technology alternative.

Due to the remote location of the excavation area, the potential impacts on the surrounding environment associated with prospecting is deemed of low significance. It is proposed that all prospecting related temporary infrastructure will be contained within the boundary of the prospecting area. As no permanent buildings will be established on site the layout / position of the temporary infrastructure will be determined by the prospecting progress and available space within the ± 31502.5759 (Ha) of prospecting area.

Rugron Exploration Co (Pty) Ltd will make use of temporary infrastructure during the prospecting operations. Prospecting only to be done in gravel roads, where no flora will need to be removed or disturbed. Workers will be transported to and from the site daily.

h) Full description of the process followed to reach the proposed preferred alternatives within the site.

NB!! – This section is about the determination of the specific site layout and the location of infrastructure and activities on site, having taken into consideration the issues raised by interested and affected parties, and the consideration of alternatives to the initially proposed site layout.

i) Details of The Development Footprint Alternatives Considered.

With reference to the site plan provided as Appendix 4 and the location of the individual activities on site, provide details of the alternatives considered with respect to:

- (a) the property on which or location where it is proposed to undertake the activity;
- (b) the type of activity to be undertaken;
- (c) the design or layout of the activity;
- (d) the technology to be used in the activity;
- (e) the operational aspects of the activity; and
- (f) the option of not implementing the activity.



Rugron Exploration Co(Pty) Ltd intends to apply for a prospecting right on the farms Rugby No. 43, Padstock No. 50, Rhokana No. 61, Magonat No. 507, Olney No. 44, Neven No. 45 and Holmby No. 49, which falls in the Motshaweng Local Municipality, Kgalagadi District Municipality, Kuruman Magisterial District, Northern Cape Province. The farms are situated approximately 53 km North-North- East of Hotazel, Northern Cape Province. Please refer to **Error! Reference source not found.** for a copy of the plan and schematic indication of the proposed prospecting activities.

The land is currently under cultivated grazing and mixed farming. No buildings will not be impacted by prospecting and are situated in the exclusion zones on the prospecting plan.

No alternatives sites where considered during this prospecting drilling. If drill sites where found unfeasible due to the natural environment, these drill sites will be relocated to a position possible with minimal impacts associated. Please refer to **Error! Reference source not found.** for the proposed exploration boreholes. However, the applicant considered two activity alternatives during the planning phase of this project:



- 1. Temporary Infrastructure (Preferred Alternative) vs Permanent Temporary Infrastructure:
 - a. The use of temporary Infrastructure will entail the use of machinery that is either track-based or can be removed without difficulty. Temporary Infrastructure to be used in the prospecting mining method will entail some temporary offices, storage facility and chemical toilet, with servicing of vehicles and equipment being done off-site at the existing workshop on the applicant's farm.
 - i. **Positive Aspects**: The positive aspects associated with the use of temporary infrastructure firstly enable the applicant to move the temporary infrastructure within the boundaries of the prospecting mining area as prospecting mining of the mineral progresses. Secondly the decommissioning phase is facilitated as the removal of temporary infrastructure from the prospecting mining area during the rehabilitation of the site is easy and highly effective.
 - b. The use of permanent infrastructure will entail the construction of an office building with ablution facilities, and installation of a permanent vehicle service area.
 - i. The use of permanent Infrastructure will increase the impact of the proposed project on the environment as it will entail the establishment of more structures, lengthen the period required for rehabilitation as well as increase the rehabilitation amount as the permanent Infrastructure will either have to be decommissioned or be maintained after the closure of the site.
 - ii. The construction of permanent Infrastructure at the site will also increase the visual impact of the proposed project on the surrounding environment and additional mitigation measures will have to be implemented to address the impact.

In the light of the above the use of temporary Infrastructure is deemed to be the most viable preferred alternative.

No-go Alternative:

The 'No Go' option for development was considered. However, this was adjudged to not be the best land-use option for the following reasons: The grazing value of the land is at present considered to be extremely low due to the high level of disturbance, resulting in the area being characterized by non-palatable grasses and low biomass. The no-go alternative entails no change to the status quo and is therefore a real alternative that must be considered. In the event that the no-go alternative is implemented it will prevent the prospecting of the study area.



The proposed rehabilitation of the area that includes:

- The preservation of the topsoil to cover disturbed areas;
- Implementation of measures to monitor the natural establishment of plants growth and to re-vegetate with representative seed mixes in the case of poor plant establishment;
- The proposed program to combat invader weeds on a regular base; and
- Will ensure that the land use will remain almost the same when prospecting operations cease.

The no-go alternative was not deemed to be the preferred alternative as:

- The applicant will not be able to supply in the demand for iron ore in the vicinity;
- The application, if approved, would allow the applicant to utilize the available iron ore as well as provide employment opportunities to local employees. Should the no-go alternative be followed these opportunities will be lost to the applicant, potential employees and clients; and
- The applicant will not be able to diversify the income of the property.

Not proceeding with the proposed operation will entail that a mineral which if prospected will contribute towards the local and provincial social and economic structures of the area, will not be mined, and that this opportunity will be lost.

It is important to note that as previously discussed, that execution of the prospecting operation will not leave the land unproductive, so that the proposed prospecting operation can be considered to be a sustainable land-use option for the area. If the prospecting project does not go ahead the farm will be used for cultivating grazing and mixed farming. This is also the current use of the land in question.

ii) Details of the Public Participation Process Followed

Describe the process undertaken to consult interested and affected parties including public meetings and one on one consultation. NB the affected parties must be specifically consulted regardless of whether or not they attended public meetings. (Information to be provided to affected parties must include sufficient detail of the intended operation to enable them to assess what impact the activities will have on them or on the use of their land.

An application for environmental authorisation will be submitted in terms of section 16 of The Mineral and Petroleum Resources Development Act, 2002 (Act No. 28 Of 2002) And The National Environmental Management Act, 1998 (Act No. 107 Of 1998 NEMA) As Well as The Environmental Impact Assessment Regulations as Amended 2017.

Initial public participation process started on the 3rd of August 2018. The stakeholders and I&AP's were informed of the project by means of I&AP comment / notification letters that were sent directly to the contact persons. A 30 days commenting period were allowed that ended on the 3rd of September 2018.



A public consultation meeting was held on the 18th of September at the Padstow Primary School, which was subsequently moved to the local town hall by the public. The communities of Laxey, Padstow and Rhokana withheld the attendance register from the EAP, due to them being afraid of "signing away the right to their land" from underneath their feet and them needing to relocate. The EAP explained to them that this is not the case, as it is just an attendance register as clearly indicated on the attendance register that all members of the community was consulted. It was then decided by the chairperson to withheld the attendance register.

A Draft Basic Assessment Report (DBAR), with reference number: **NC 30/5/1/12/12269 PR** was distributed to the stakeholders and I&APs for their perusal over a 30 days commenting period ending on 9 December 2018.

All comments received on the DBAR during the commenting period will be incorporated into the Final Basic Assessment Report (FBAR) and subsequently compiled and distributed to all the registered I&AP's and stakeholders. A 30 days commenting period was allowed for perusal of the documentation and submission of comments ending on the 9 December 2018. This report will be submitted to DMR for decision making.



The following I&AP's and stakeholders were contacted to obtain their comments:

Table 1: Stakeholders

Department	Physical Address	Postal Address	Contact	Tel Number	Fax Number	Email	Date Contact ed
Joe Morolong Local Municipality		Private Bag X117 Kuruman 8460	Municipal Manager Mr Tebogo Tlhoaele	0537739300 0800773930	053 773 9350	mm@joemorolong.gov. za	
Joe Morolong Local Municipality <i>Ward 2 (Ganap Village)</i>		PO Box 515 Mothibi stad 8476	Cllr Keikantsemang Novility Tswere	072 0684 540		novilitytswere@gmail.c om	2 Aug 2018
Joe Morolong Local Municipality Ward 6 (Moshaweng)		PO Box 2577 Kuruman 8460	Cllr Lesego Freddy Seikaneng	082 0763170		seikanenglesego.0@g mail.com	2 Aug 2018
John Taolo Gaetsewe District Municipality		PO Box 1480 Kuruman 8460	Mr D Molaole PA/ Tembe	053 712 8700		mmsec@taologaetsew e.gov.za	2 Aug 2018
Department of Agriculture, Land Reform and Rural Development		Private Bag X5018 Kimberley 8300	Head of Department: Mr W D Mothibi	(053) 838 9102 083 448 9151	(053) 831 3635	fortunec@ncpg.gov.za	2 Aug 2018
Department of Environment and Nature Conservation	Sasko Building 90 Long Street Kimberley 8301	Private Bag X6102 Kimberley 8300	Director for Environmental Quality Management Mr B Fisher	053-8077431 0824630224	0866543050 0538321035	bfisher@ncpg.gov.za, tmakaudi@ncpg.gov.za	2 Aug 2018
Department of Economic Development and Tourism	Cnr Knight & Stead Street Market Square Post Office Building NetlifeTowers 13th Floor Room 1313 Kimberley 8300	Private Bag X6108 Kimberley 8300	Head of Department: Mrs H Samson Nadia Paulse	(053) 839 4002	(053) 832 6805	npaulse@ncpg.gov.za	2 Aug 2018



Department	Physical Address	Postal Address	Contact	Tel Number	Fax Number	Email	Date Contact ed
Department of Roads and Public Works	9-11 Stokroos Street, Squarehill Park, Kimberley 8300	PO Box 3132 Kimberley 8300	Head of Department: Mr Kholekile Nogwili	(053) 839 2241 (053) 839 2100	(053) 839 2291	KNogwili@ncpg.gov.za	2 Aug 2018
Water Quality Management: Orange Proto-CMA Department of Water and Sanitation	Louisvale Road Upington 8801	Private Bag X 5912 Upington 8800	Melinda Mei	0543385847 054 334 0205	054 334 0205	<u>Mei Melinda (UPN)</u> <meim@dws.gov.za></meim@dws.gov.za>	2 Aug 2018
Department of Labour	Labria House Cnr Pniel & Compound Road Kimberley 8301		Head of Department Mr Albanie	(053) 838 1500	(053)832 9386	zolile.albanie@labour.g ov.za	2 Aug 2018
South African Heritage Resource Agency		PO Box 4637 Cape Town	Katie Smuts	021 462 4502	021 462 4509	ksmuts@sahra.org.za	
Department of Mineral Resources (DMR)	65 Phakamile Mabija, 1st floor perm building, Kimberly 8300	Vincent Muila	Private Bag X 6093, Kimberly 8300	<u>0538328593</u>	0538071700	vincent.muila@dmr.gov .za	

It should be noted that the landowners of the proposed prospecting application farms are all indicated as per the title deeds as the Republic of South Africa. Department of Roads and Public Works was contacted in this regards.



Table 2: Registered landowners

PROPERTY DESCRIPTION				I&AP / Landowner	TITLE DEED
Cadastral Code	FARM	PTN	HA		
C0410000000004300000 T0IM0000000004300000	Rugby 43 IM	0	7725,9186	Republic of South Africa	T315/1968BP T758/1979BP
C0410000000004300003	Rugby 43 IM	3		Republic of South Africa	
C041000000006100000	Rhokana 61 IM	0	428,266	Republic of South Africa	T496/1968BP
C0410000000006100001 T0IM0000000006100001	Rhokana 61 IM	1	342,6128	Republic of South Africa	T63/1968BP
C0410000000006100002	Rhokana 61 IM	2	303,3681	Republic of South Africa	T495/1968BP
C0410000000004400000	Olney 44 IM	0	171,6022	Republic of South Africa	T611/1968BP
C0410000000004400004	Olney 44 IM	4	428,2819	Republic of South Africa	T611/1968BP
C0410000000004400002	Olney 44 IM - No longer exist	2	548,1805	Republic of South Africa	T532/1968BP
C0410000000004400003	Olney 44 IM	3	856,532		T389/1968BP
C0410000000004400005	Olney 44 IM	5	829,5956	Republic of South Africa	T315/1968BP
C0410000000004400006	Olney 44 IM	6	1027,8384	Republic of South Africa	T495/1968BP
C0410000000004400007	Olney 44 IM	7	465,0969	Republic of South Africa	T532/1968BP
C0410000000004400008	Olney 44 IM	8	449,6793	Republic of South Africa	T496/1968BP
C041000000000500002	Padstow 50 IM	2	1027,8384	Republic of South Africa	T305/1968BP
C0410000000005000001	Padstow 50 IM	1	1284,798	Republic of South Africa	T927/1968BP
C0410000000005000000	Padstow 50 IM	0	2760,6026	Republic of South Africa	T927/1968BP
C0410000000004500000	Neven 45 IM	0	17,13	Republic of South Africa	T623/1968BP
C0410000000004500001	Neven 45 IM	1	828,1806	Republic of South Africa	T623/1968BP
C0410000000004500002	Neven 45 IM	2	840,6388	Republic of South Africa	T879/1967BP
C0410000000004500003	Neven 45 IM	3	1654,6481	Republic of South Africa	T419/168
C0410000000004500004	Neven 45 IM	4	828,1806	Republic of South Africa	T495/1968BP
C0410000000004900000	Holmby 49 IM	0	2213,2787	Republic of South Africa	T1133/1963BP
C0410000000004900001	Holmby 49 IM	1	0	Republic of South Africa	T236/1979BP
C0410000000004900002	Holmby 49 IM	2	0	Republic of South Africa	T1336/1963BP
C0810000000050700000	Maganot 507 IM	0	6470,30779	Republic of South Africa	T2690/2016
C0410000000005300003	Ayr 53 IM	3		Republic of South Africa	
C0410000000005300000	Ayr 53 IM	0		Republic of South Africa	



PROPERTY DESCRIPTION	OPERTY DESCRIPTION			I&AP / Landowner	TITLE DEED		
Cadastral Code	FARM	PTN	HA				
C0410000000004200000	Laxy 42 IM	0		Republic of South Africa			
C0810000000035000000	Ganap 350 IM	0		Republic of South Africa			
C0810000000050600000	Gapita 506	0		Republic of South Africa			
C0410000000050500000	Linopen 505 IM	0		Republic of South Africa			
C0810000000035100000	Kelso 351	0		Republic of South Africa			
C0410000000104000001	No details available	1					
C0410000000004600002	Slough 46 IM	2		Republic of South Africa			
C0410000000005000001	Padstow 50 IM	1		Republic of South Africa			
C0410000000005500006	No farm 55 IM	6		Republic of South Africa			
C0410000000005100000	Ruthven 51 IM	0		Republic of South Africa			
C0410000000005100001	Ruthven 51 IM	1		Republic of South Africa			
C0410000000005300004	Ayr 53 IM	4		Republic of South Africa			
C0410000000005300003	Ayr 53 IM	3		Republic of South Africa			
C0410000000005300000	Ayr 53 IM	0		Republic of South Africa			
C0410000000007400001	74 IM	1		Republic of South Africa			
C0410000000007500001	Foster 75 IM	1		Republic of South Africa			
C0410000000004200000	Laxy 42 IM	0		Republic of South Africa			
C0410000000004600000	Slough 46 IM			Republic of South Africa			

Table 3: Interested and Affected Parties

I&AP	POSTAL ADDRESS	PHYSICAL ADDRESS	TELEPHONE	FAX	CELL	EMAIL
	ADDRESS					
Maremane Primary School (Padstow) Mrs. Jeanette Dipuo Masiane	PO Box 1823, Kuruman, 8460			053 775 2255	0828380499	masainejeanette@gmail.com
Moshaweng Secondary School K.B. Dichabe	P.O.Box 198, Mothibistad, 8474				0769735377 072 397 2759	moshawenghighschool@gmail.com
Diro Managanese (Pty) Ltd		557 Dibeng Dibeng, 0046 South Africa				
Beukes JJ Tiger Eye				053 791 9100	053 7919 199	
Mampestad Primary School (Loopeng/ Dinopeng) M.A. Mampe	P.O.Box 919, Kuruman, 8460		Dinopeng, Moshaweng Rural Northern Cape, South Africa		0763468467 +27 72 996 0787	PMAMPAESTAD@YAHOO.COM
Sesheng Primary School Mopalami	PO BOX 3088 SESHENG 8447	Loopeng, Mothibistad, 8460, Northern Cape Province, South Africa			0827981816 27 72 969 0904	DISANG@VODAMAIL.CO.ZA
Khumani Mine	Private bag X503 Katu 8446			0537238000 053 7238090		dirk.coetzee@assmang.co.za
M Mathane		Laxey		0721864118		
NEIS Maneed		Magonat		0767624287		
SB Gaobusile (Chairperson)		Magonat		0606406256		
GW Mabilo		Padstow		0823613860		
KV Gondiwe		Padstow		0713523528		
VM. Mosimayana		Padstow		0712039075		



On-site notices were placed at the site at the Maremane Primary School in Padstow, Segopotso Secondary School in Laxey, Sesheng Primary School in Slough, on a boundary fence at the farm Rugby and at Joe Morolong Local Municipality on the 2nd of August 2018. The project was also advertised in the Kathu Gazette on the 3rd of September 2018. The stakeholders and I&AP's will be notified of the availability of the Draft Basic Assessment Report (DBAR) for their perusal. A 30 days commenting period will be allowed for the perusal of the document. Comments received on the document will be added to the Final Basic Assessment Report (FBAR) to be submitted to DMR for review. See attached as **Error! Reference source not found.** proof that the stakeholders and I&AP's were contacted.

iii) Summary of issues raised by I&AP's

(Compile the table summarising comments and issues raised, and reaction to those responses)

Interested and Affected	Date	Issues raised	EAPs response to	Section and paragraph reference in this report where the issues and or
Parties	Comments		issues as mandated by	response were incorporated.
List the name of persons consulted in this column, and	Received		the applicant	
Mark with an X where those who				
must be consulted were in fact				
consulted				
AFFECTED PARTIES				
Landowner/s				
Republic of South Africa	N/A	N/A	N/A	N/A
Lawful occupier/s of the	land			
Communities of Padstow	18 September	Land being sold or given away and they are consenting to	No land will be taken over	N/A
Communities of Rugby	2018	this if they sign the attendance register.	or bought from the legal	
Communities of Magonat		Will they be compensated in any way?	landowners or occupiers.	
			Compensations will be	
			discussed once the	
			Prospecting right is	
			approved.	
Landowners or lawful oc	cupiers on adjac	ent properties		
Communities of Laxey	18 September	Land being sold or given away and they are consenting to	No land will be taken over	N/A
Communities of Slough	2018	this if they sign the attendance register.	or bought from the legal	
Communities of Rugby		Will they be compensated in any way?	landowners or occupiers.	
			Compensations will be	
			discussed once the	
			Prospecting right is	
			approved.	

Interested and Affected	Date	Issues raised	EAPs response to	Section and paragraph reference in this report where the issues and or
Parties	Comments		issues as mandated by	response were incorporated.
List the name of persons consulted in this column, and	Received		the applicant	
Mark with an X where those who				
must be consulted were in fact consulted				
Communities of Ga Pitiela	18 September	Land being sold or given away and they are consenting to	No land will be taken over	N/A
	2018	this if they sign the attendance register.	or bought from the legal	
		Will they be compensated in any way?	landowners or occupiers.	
			Compensations will be	
			discussed once the	
			Prospecting right is	
			approved.	
Municipal councillor	•			
Joe Morolong Local Municipality <i>Ward 2 (Ganap Villiage)</i> Cllr Keikantsemang Novility Tswere	N/A	N/A	N/A	N/A
Joe Morolong Local Municipality <i>Ward 6 (Moshaweng)</i> Cllr Lesego Freddy Seikaneng	N/A	N/A	N/A	N/A

Interested and Affected	Date	Issues raised	EAPs response to	Section and paragraph reference in this report where the issues and or
Parties	Comments		issues as mandated by	response were incorporated.
List the name of persons consulted in this column, and	Received		the applicant	
Mark with an X where those who				
must be consulted were in fact				
consulted				
Municipality				
Joe Morolong Local Municipality Municipal Manager Mr Tebogo Tlhoaele		N/A	N/A	N/A
John Taolo Gaetsewe District Municipality Mr D Molaole PA/ Tembe		N/A	N/A	N/A
		ucture that may be affected Roads Department, Esko		
Department of Environment and Nature Conservation Director for Environmental Quality Management Mr B Fisher	N/A	N/A	N/A	N/A
Department of Economic Development and Tourism Head of Department: Mrs H Samson Nadia Paulse	N/A	N/A	N/A	N/A
Department of Roads and Public Works Head of Department: Mr Kholekile Nogwili		N/A	N/A	N/A
Water Quality Management: Orange Proto-CMA Department of Water and Sanitation Melinda Mei	N/A	N/A	N/A	N/A



Interested and Affected Parties List the name of persons consulted in this column, and Mark with an X where those who must be consulted were in fact consulted	Comments Received	Issues raised	issues as mandated by the applicant	Section and paragraph reference in this report where the issues and or response were incorporated.
Department of Labour Head of Department Mr Albanie	N/A	N/A	N/A	N/A
Communities				
N/A, please refer to land occupiers above for communities affected.				N/A
Dept. Land Affairs				
Department of Agriculture, Land Reform and Rural Development Head of Department: Mr W D Mothibi		N/A	N/A	N/A
Traditional Leaders				

Interested and Affected	Date	Issues raised	EAPs response to	Section and paragraph reference in this report where the issues and or
Parties	Comments		issues as mandated by	response were incorporated.
List the name of persons consulted in this column, and	Received		the applicant	
Mark with an X where those who				
must be consulted were in fact				
consulted				
Dept. Environmental Affa	airs			
Department of Environment and Nature Conservation Director for Environmental Quality Management Mr B Fisher	N/A	N/A	N/A	N/A
Other Competent Author	ities affected			
South African Heritage Resource Agency Natasha Higgit	16 August 2018	The developer is to ensure that a HIA is done together with a Paleontological Assessment as the proposed prospecting right falls within a moderate to high sensitivity in terms of paleontological resource area.	HIA and Paleontological Assessment will be conducted.	N/A
Department of Water and Sanitation	11/10/2018	Not enough information provided in the BID to state the water use and what uses are to be triggered. Reference number to be provided as supplied by the DMR. Conditions where provided.	Clear information will be provided in the DBAR. During the BID process the project was not as yet uploaded to the SAMRAND online system where a PR number could have been provided. Since the BID the project has been uploaded onto the SAMRAND and the PR number provided.	Please refer to Section 3, h), iv), (a), (vii and viii) for the water uses of the site.
INTERESTED PARTIES				
Maremane Primary School (Padstow) Mrs. Jeanette Dipuo Masiane	N/A	N/A	N/A	N/A
Moshaweng Secondary School K.B. Dichabe	N/A	N/A	N/A	N/A



Interested and Affected	Date	Issues raised	EAPs response to	Section and paragraph reference in this report where the issues and or
Parties	Comments		issues as mandated by	response were incorporated.
List the name of persons consulted in this column, and	Received		the applicant	
Mark with an X where those who				
must be consulted were in fact				
consulted				
Diro Managanese (Pty) Ltd	N/A	N/A	N/A	N/A
Beukes JJ Tiger Eye	N/A	N/A	N/A	N/A
Mampestad Primary School (Loopeng/ Dinopeng) M.A. Mampe	N/A	N/A	N/A	N/A
Sesheng Primary School Mopalami	N/A	N/A	N/A	N/A
Khumani Mine	N/A	N/A	N/A	N/A

iv) The Environmental attributes associated with the alternatives.

(The environmental attributes described must include socio-economic, social, heritage, cultural, geographical, physical and biological aspects)

(1) Baseline Environment

(a) Type of environment affected by the proposed activity.

(Its current geographical, physical, biological, socio-economic, and cultural character)

(i) Climate

According to SA Explorer and Meteoblue, Hotazel normally receives about 223 mm of rain per year, with most rainfall occurring mainly during summer. The figure shows the average rainfall values for Hotazel per month. It receives the lowest rainfall in June and the highest in February. The monthly distribution of average daily maximum temperatures shows that the average midday temperatures for Hotazel range from 19.1 °C in June to 33.2 °C in January. The region is the coldest during July when the mercury drops to 1 °C on average during the night. Frost is frequent in the winter. Consult the figure for an indication of the monthly variation of average minimum daily temperatures (Explorer, 2018) (Meteoblue, 2018).

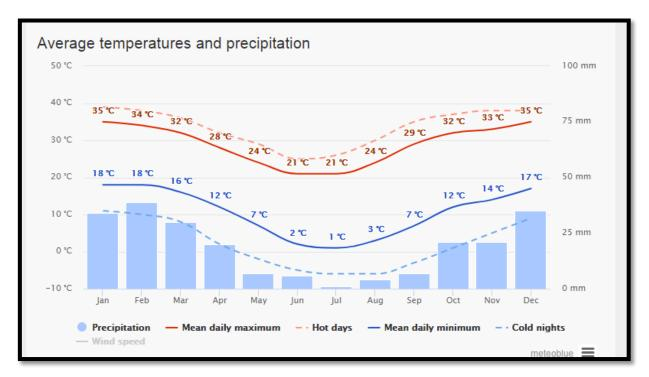


Figure 3: Average rainfall and Temperature for Kuruman



The **Error! Reference source not found.** shows the monthly number of sunny, partly cloudy, overcast and precipitation days. Days with less than 20% cloud cover are considered as sunny, with 20-80% cloud cover as partly cloudy and with more than 80% as overcast. As indicated in the figure below, sunny days are in June-July during winter, with overcast and precipitation days occurring in the summer season (Meteoblue, 2018).

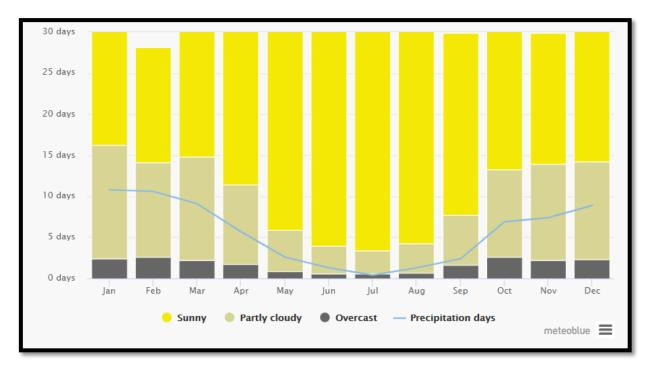


Figure 4: Cloudy, sunny and precipitation days of Hotazel.

The maximum temperature diagram for Hotazel displays how many days per month reach certain temperatures. As indicated in the figure below, the hottest temperatures occur during the summer season with temperatures reaching 35 °C, and during 1 °C when frost can occur. The monthly distribution of average daily maximum temperatures shows that the average midday temperatures for Hotazel range from 19.1 °C in June to 33.2 °C in January. The region is the coldest during July when the mercury drops to 1 °C on average during the night. Consult the figure below for an indication of the monthly variation of average minimum daily temperatures (Explorer, 2018) (Meteoblue, 2018).



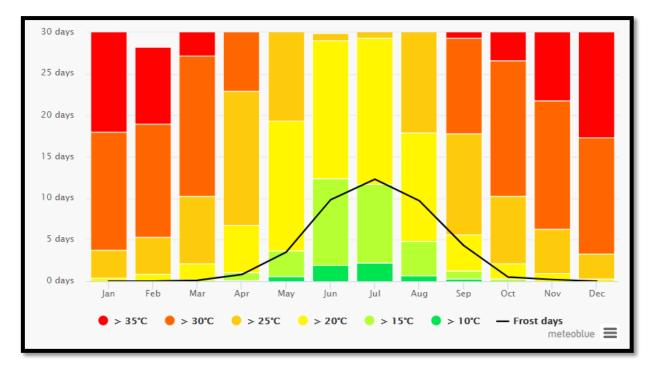


Figure 5: Maximum temperatures of Hotazel.

The precipitation diagram for Hotazel shows on how many days per month, certain precipitation amounts are reached. In tropical and monsoon climates, the amounts may be underestimated. As indicated in the figure below, Hotazel normally receives about 223 mm of rain per year, with most rainfall occurring mainly during summer. It receives the lowest rainfall in June and the highest in February (Meteoblue, 2018).

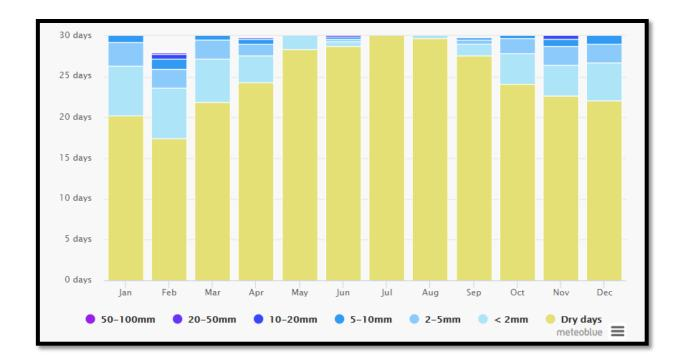


Figure 6: Precipitation amounts for Hotazel.



The diagram for Hotazel shows the days per month, during which the wind reaches a certain speed. Wind speeds of above 39 km/h is reached during July, August and September. As indicated in the figure below, the average wind direction is from an East-South Easterly direction.

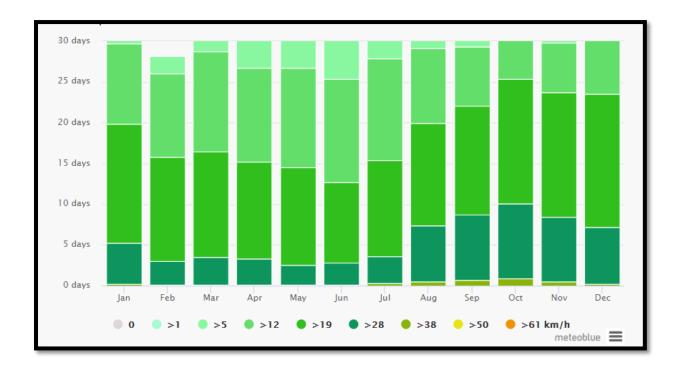


Figure 7: Average rainfall and Temperature for Hotazel

The wind rose for Hotazel shows how many hours per year the wind blows from the indicated direction.



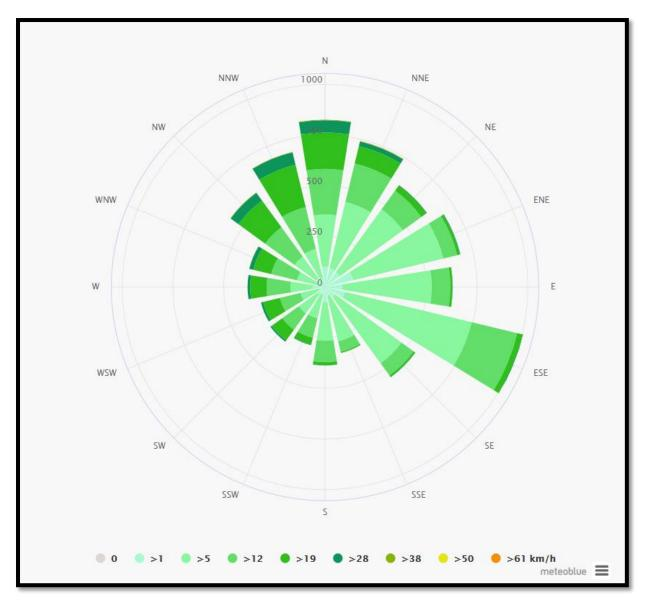


Figure 8: Wind rose for Hotazel.

(ii) Geology

The geology of the proposed prospecting area is dominated by a very stable block of ancient continental crust known as the Kaapvaal Craton. During the early protezoic, subsidence lead to the development of stable continental platforms on part of the craton that formed large sedimentary basins. The two large basins were the Transvaal Basin, near the centre of the craton, and the Griqualand West basin on the western edge. Hence, the Griqualand West Supergroup correlated both chronologically and genetically to the Transvaal Supergroup. Thick packages of chemical sediment (of the Ghaap and Chuniespoort groups respectively), including dolomites and banded Iron Formations (BIF). The BIFs host important iron and manganese deposits for the country.



Enormous amounts of iron ore are present in the Asbestos Hills Subgroup of the Transvaal Supergroup in the Griqualand West Basin. This Subgroup crops out in a broken arc stretching from Prieska, northwards towards the Botswana border. The targeted prospect is located to the immediate north of the well-known Northern Cape iron producing region of Sishen/Kathu (> 2 300 Mt @ >60% Fe).

The target was identified from a variety of data including regional exploration boreholes, an understanding of local geological controls, and certain magnetic anomaly interpretations. The presence of the Asbestos Hills Subgroup, that hosts the Sishen iron ore deposits, is extrapolated from this information to be present below a post- Cretaceous, Kalahari Formation blanket.

The geological setting for the deposit is based on a magnetic signature that suggests a northwards extension of a dolomite dome that is present within the Campbellrand Sub-Group, which locally underlies the iron rich Asbestos Hills Sub-Group. Archean granites are present to the west of this feature with quartzites of the Vryburg Formation present to the east. A prominent north-south trending graben structure (Riries Graben), which is indicated by magnetics and borehole intersections, transects this structure and it is inferred that the iron rich Asbestos Hills Sub-Group is preserved within this graben feature.



Figure 9: Geology of the proposed prospecting area.



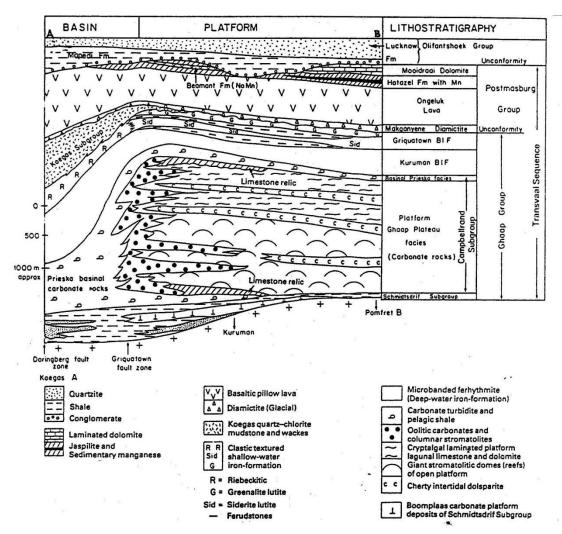


Figure 10: Geology of the proposed prospecting area.



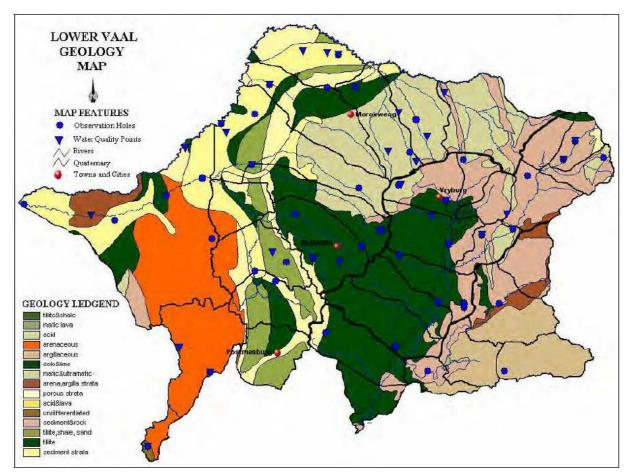


Figure 11: Generalised Geology of the WMA

(iii) Topography

The study area lies at an altitude below 1800 m. The area consists out of Flat rocky plains and some sloping hills with very well developed, closed shrub layer and well developed open tree stratum consisting of *Acasia erioloba*.

The water in the Lower Vaal WMA flows from the Upper Vaal, across the Middle Vaal, Lower Vaal and Lower Orange WMAs before reaching the Atlantic Ocean near the town of Alexander Bay in the western corner of the country. This cascading characteristics illustrated the interdependence of the 5 WMA's n the Vaal River system and emphasises the need for water resource management to take place across the WMA boundaries.

There are no distinct topographical features in the WMA with most of the terrain being relatively flat. As a results of the generally arid climate, vegetation over the water management area is sparse, consisting mainly of grassland and some thorn trees, notably the majestic camel thorns.



(iv) Soil, land use and land capability

Pre- prospecting Land Use Capability

The Hutton and Clovelly soil forms area classified as having grazing land use capability in terms of the Soil, Climate and Water Land Capability Classification System for South Africa.

The agricultural activities in the area are mainly focussed on livestock farming. Land Capability generally refers to the ability of given soil and contextual conditions to sustain productive agricultural cultivation.

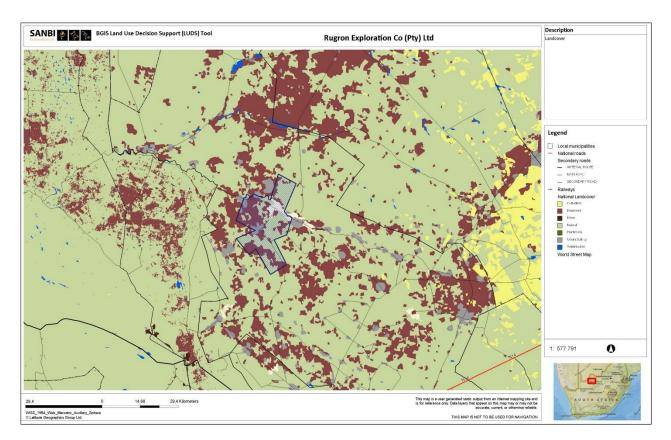


Figure 12: Land cover of the area

From the figure above, the land cover consists out of mostly degraded land, with natural areas in between. There are "urban build up" areas where the townships area established. The land cover of the area consists out of low shrubland, grassveld and small urban villages.



Soil

Soils can be identified as red, yellow well drained soils (Augrabies and Addo Soil form) to sandy soils with a high base status. Soils in some areas close to the river is free draining to structure less soils. Soils that can be located in this area includes Augrabies, Addo and Coega occurs. Coega Soil forms can be found in over the Ghaap Plateau.

Red aeolean sand of the recent age with surface calcretes and silcrete. Soils are deep (>1.2 m) and sandy (Hutton and Clovelly forms) land types are mainly Ae with little Fc. Some Campbell group dolomite and chert and mostly younger, superficial Kalahari Group sediment, with ref wind-blown (0.3-1.2 m deep) sand. Locally, rocky pavements are formed in places. Most important land types Ae, Ai, Ag, and Ah, with Hutton soil forms.

Table 4: Soil Patterns of the Proposed Prospecting Right Area.

. .	Soil group (%)											
Bioregion	A2	A3	A4	A5	AR	B1	B2	C1	D1	E1	G1	H1
Central Bushveld	6	2	38	2	6	3	0	1	9	19	12	2
Mopane	0	0	32	0	16	0	0	4	1	45	0	1
Lowveld	8	1	7	1	5	1	1	2	15	53	3	0
Sub-Escarpment Savanna	6	2	1	0	0	0	1	5	1	83	0	0
Eastern Kalahari Bushveld	0	0	27	1	49	0	0	2	0	17	5	0
Kalahari Duneveld	0	0	1	0	99	0	0	0	0	0	0	0
Lixisols). Land type: Ab. A3–Red and yellow, massive Lixisols and one or more of Re A4–Red, massive or weakly s A5–Red, massive or weakly s Regosols, Leptosols, Calcisols oils within a plinthic catena: B1–Red, yellow and greyish s soils with plinthic and gleyic p	egosols, Le tructured s and Duris coils with le	eptosols, (soils with l soils with l sols). Lanc ow to mee	Calcisols (high base high base d types: A dium base	and Duris status (a status (a g & Ah. g & Ah.	ols). Land ssociation ssociation	l types: An of well-d of well-d	c & Ad. Irained Lix Irained Lix	cisols, Ca cisols, Ca	mbisols, L mbisols, L	uvisols). l uvisols ar	and type ad one or	: Ae. more of
B2–Red, yellow and greyish s plinthic and gleyic properties oils with a strong texture cont	oils with h may also t rast:	nigh base be preser	status (as nt). Land t	sociation ypes: Bc	of Lixisol: & Bd.	s, Cambis						
C1-Soils with a marked clay					Planosols	and Solo	onetz. In o	ddition, o	one or mo	ore of Plin	thosols, V	ertisols
and Cambisols may be prese												
oils with a high clay content of D1–Black and red, strongly si addition, one or more Leptoso	tructured o ols, Calciso	clayey soi ols and C	ls with hig					, Phaeoz	ems, Kast	anozems	and Nitis	ols. In
oils with limited pedological o												
E1–Soils with minimal develop Regosols, Calcisols and Durisc	ols. In addi excessively	ition, one y drained	or more o sandy so	f Cambis ils (Arenc	ols, Luviso osols). Lan	ls and Pho d types: A	aeozems i Af & Ha.	nay be pi	resent). La	ind types:	Fa, Fb &	Fc.
AR–Red, yellow and greyish H1–Soils with negligible to w	eak pronk											
H1–Soils with negligible to w and Gleysols). Land type: Ia.	eux pronit											
H1–Soils with negligible to w												

From the table above, it case be seen that the Mopane Bioregion's soils is classified as A4, AR, C1, D1,E1 and H1. These are indicative of the following soil types.



Soil	Percentage	Soil Group	Description	Land	
Group				Туре	
A4	32%	Red-Yellow Well	Red massive or weakly structures soils with high base	Ae	
		Drained soil lacking	status, association with well drained lixisols Cambisols,		
		texture contrast	luvisols		
AR	16%	Soils with limited	Red, yellow and greyish excessively drained sandy soils	Af & Ha	
		pedological			
		development			
C1	4%	Soils with a strong	Soils with a marked clay accumulation (associated with	Da, Db	
		texture contrast	luvisols, planosols, solonets. In addition, one r more of	&Dc	
			Plithosols, Vertisols and Cambisols may be present.		
D1	1%	Soils with a high clay	Black and red, strongly structured clayey soils with a high	Ca	
		content and swelling	bases status.		
		properties	(Vertisols, Phaeozems, Kastanozems and		
			Nitisols, Leptosols, Calcisols and Cambisols)		
E1	45%	Soils with limited	Soils with minimal development, usually shallow on hard	Fa, Fb	
		pedological	or weathered rock, with r without intermitted divers soils	and Fc	
H1	1%	development	Soils with negligible to weak profile development usually		
			occurring on recent floodplains		

(v) Flora

The study area lies within the Savanah Biome, specifically the Molopo Bushveld (SVk 11) and Kuruman Thorveld (Svk9). The Molopo Bushveld consist out of open woodlands to a closed shrubland with the trees *Acacia erioloba* and *Boscia albitrunca* and shrubs *Lycium cinereum*, *L. hirsutum* and *Rhigozum trichotomum*. Grass layers is well developed in part hog the north east, but unusually fairly open.

The Kuruman Thornveld is located on the flats from the vicinity of Postmansburg and Danielskuil (here west of the Kuruman Hills) in the south extending via Kuruman to Tsineng Dewar in the north. Altitude $1\ 100 - 1\ 500$ m. the area consists out of Flat rocky plains and some sloping hills with very well developed, closed shrub layer and well developed open tree stratum consisting of *Acasia erioloba*.

Conservation Areas

Least threatened. Target 16%. Only 1% statutorily conserved in the Molopo nature reserve. More than 1% already transformed. In the Morokweng, Konke and Ewbank regions, intense utilisation has led to encroachment of *Geigeria ornativa*, *Tribulus terrestris* and *Acacia melifera*, while much *A. eriobloba* has been destroyed by fire wood collection. Erosion is very low.

Only 2% of the of the Kuruman Thornveld is transformed. Erosion is very low.



Table 6: Important Taxa of the area.

Important taxa		
Tall Trees		
Acacia erioloba		
Small Trees		
Boscia albitrunca	Terminalia sericea	Acacia melifera subsp detinens
Tall Shrubs		
Lycium hirsutum	Rhigozum trichotomum	Grewia flava
Lycium villosum	Rus burchelli	Tarchonanthus camphoratus
Gymnosporia buxifolia		
Herbs		
Acanthosicyos naudinianus	Acrotome angustifolia	A Inflata
Dicoma schinzii	Geigeria ornativa	Helichysum cerastioides
Hermannia tomestosa	Hermbstaedtia fleckii	H linearis
Limeum arenicolum	L fenestratum	L viscosum
Lotonos platycarpa	Senna italic subsp arachoides	Sericorema remotiflora
Tephrosia purpurea subsp	Tribulus terrestris	Giseka africana
leptostachya		
Harpagophytum procumbens subs	Indigofera daleoides	Nolletia ciliaris
procumbens		
Seddera capensis	Tripteris aghillana	Vahlia capensis subsp vulgaris
Herbaceous Climber		
Momordica balsamina		
Low Shrubs		
Acacia hebeclada subsp. Hebeclada	Apotisum albomarginatum	A.Marlothii
Eriocephalus ericoides	Monechma divaricatum	M. incanum
Gnidia polycephala	Plinthus sericeus	
Geoxylic Suffrutex		
Elephantorrhiza elephantina		
Graminoids		
Aristida meridionalis	A. Stipitata subsp spicata	Cenchrus ciliiaris
Eragrostis lehmanniana	Aristida congesta	Eragrostis biflora
E.pallens	E.rigidior	Pogonarthria squarrosa
Schmidtia kalahariensis	S. pappophorpoides	Stipagrostis ciliata
S. uniplumis	E. echinochloidea	Melinis repens



Table 7: Biographically Important Taxa

Biogeographically Important Taxa:							
Kalahari endemics (K), Griqualand West endemic (GW), Southernmost distribution in interior of southern Africa.							
Small Tree							
Acacia luederitzii var luederitzii ^k	Terminilia sercea ^s						
Tall Shrub							
Acacia haematoxuylon ^k	Acacia haematoxuylon ^k						
Graminoids							
Anthephora argentea ^k	Megaloprotachne albescens ^k	Panicum kalaharense ^k					
Digitaria polyphylla ^{GWn}							
Low Shrub							
Blepharis marginata ^{GW}							
Herb							
Corchorus pinnatipartitus							

Endemic Taxon

The herb *Gnaphalium englerianum* is endemic to the region.

Disturbed areas north of Kuruman is characterised by *Aristidica adscensionis, A. congesta, Enneapogon scoparius, Geigeria ornativa, Melhania rehmannii, Rhigozum trichotomum* and *Sericorema remotiflora* and the absence of *Acacia erioloba, A. haematoxylon* and *Grewia flava*.

(vi) Fauna

The Savannahs of Africa are occupied by the earth's richest and most spectacular large mammal fauna. Farming practices, prospecting and mining activities within and surrounding the proposed project area, have disturbed the local faunal population.

No animals where spotted during the site inspection. The fauna at the site will not be impacted by the proposed mining activity as they will be able to move away through the site, without being harmed. Workers must be educated and managed to ensure that no fauna at the site is harmed.

Table 8: Species of concern expected to occur within the Northern Cape are	ea.
--	-----

Common Name	Scientific Name	Red Data Category	
Schlosz's Opal Butterfly	Chrysoritis thysbe schloszae	CR – Critically Endangered	
Scarce Mountain Copper Butterfly	Trimenia malagrida	CR	
Wallengren's Silver spotted Copper Butterfly	Trimenia wallengrenii	CR	
Namaqua Dwarf Adder	Bitis scheneideri	P - Protected	
Desert Mountain Adder	Bitis xeropaga	Р	
Horned Adder	Bitis caudalis	Р	
Friks House Snake	Lamprophis fiski	Р	
Egyptian Vulture	Neophoron percnopterus	CR	
Ludwig's Bustard	Neotis ludwigii	EN - Endangered	
Kori Bustard	Ardeotis kori	Р	
Riverine Rabbit	Bunolagus monticularis	CR	
Grey Rhebok	Pelea capreolus	Р	



Aquatic Environment.

The Moshaweng River flows along the northern boundary of the proposed prospecting right area. According to the national freshwater ecosystem priority area (NFEPA) Database the Kuruman River in considered to be in largely natural condition.

(vii) Surface water

The proposed prospecting area falls within the Moshaweng Catchment Management Agency, within the Lower Vaal Water Management Area (WMA), specifically in the Molopo Sub Water Management Area. There is an upstream FEPA. The Moshaweng River runs north of the proposed site. The quaternary catchment areas of the proposed mining area is D41M, D41L, D41G.

The Moshaweng River flows along the northern boundary of the proposed prospecting right area. According to the national freshwater ecosystem priority area (NFEPA) Database the Kuruman River in considered to be in largely natural condition.

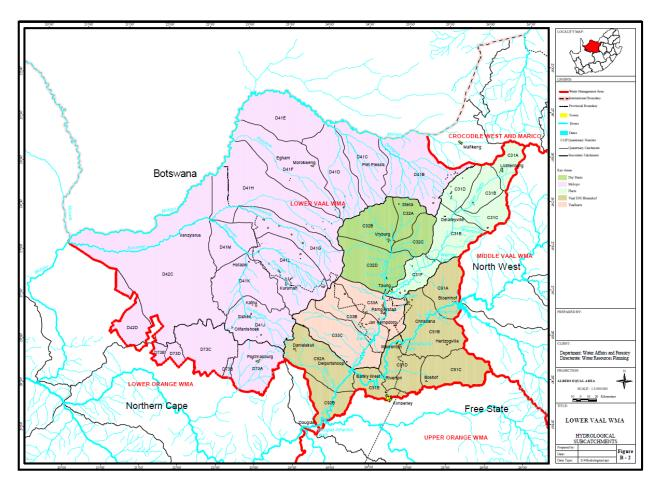


Figure 13: Catchment areas of the Lower Vaal Management Area (DWAF, 2017)



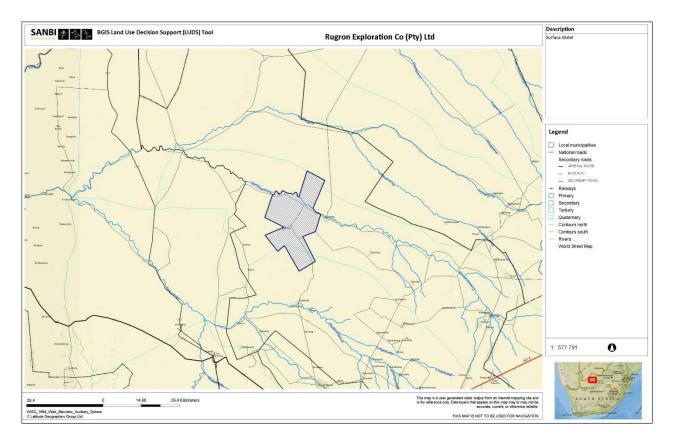


Figure 14: Surface water

As per the figure below, there are no classified wetlands in the area.

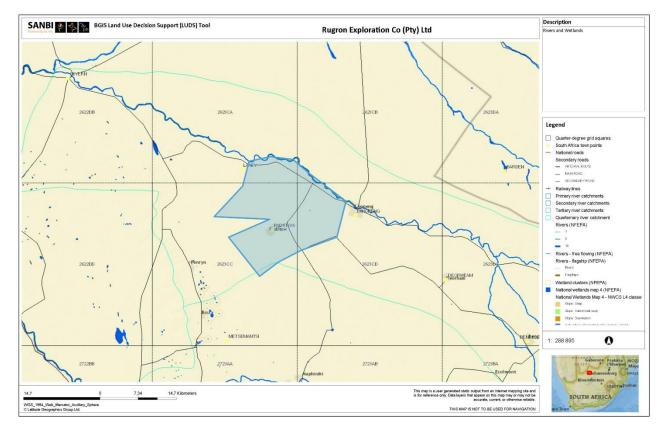


Figure 15: Wetlands in the area.



There are no indicated wetlands as indicated as per the figure above. Precautions do however need to be taken when working in close proximity to the Moshaweng River. During the site inspection, the Moshaweng river was inspected. This riverbed was however dry during the inspection.

Wetlands will be delineated and not be impacted during the prospecting project.

(viii) Ground water

The prospecting processes should not have any influence on the quality or quantity of ground water. A negative impact on groundwater usually occurs where subsurface water is pumped out of an excavation pit. This can lower the water table in the immediate surroundings of the excavation, which can negatively impact upon surrounding wetlands (specifically hill slope or seepage wetlands) and boreholes. The proposed method of prospecting will not entail deep excavations from which groundwater will need to be removed and there are no known wetlands on the farm.

Hotazel receives its water supply form the Groundwater & Vaal Gamagara Pipeline.

The natural accruing water quality in the WMA is generally good in the dolomitic/karstic and fractured / crystalline aquifers. In the western portion of the WMA in the Kalahari group primary (sand /grave/) aquifers and clay formation the quality is often naturally poor with TDS values ranging from 1500 mg/l and higher.

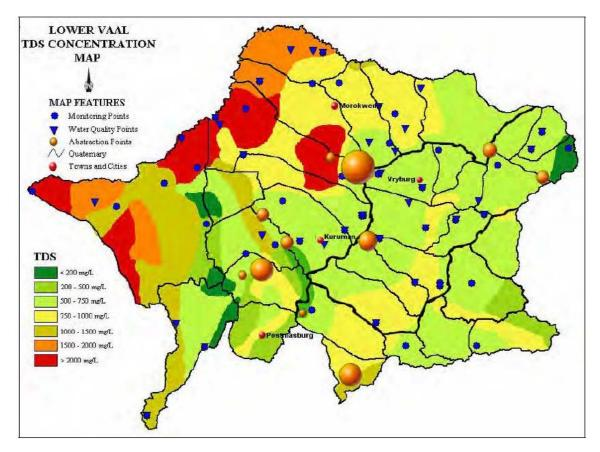


Figure 16: Total dissolved solids for the WMA with main abstraction and water quality monitoring points.



Three aquifer types are present in the WMA: Intergranular and fractured, karstic and fractured. The following is a brief geohydrological description of the main exploitable aquifers in the WMA from Vryburg and Kimberly geohydrological maps.

The ability of granite and gneiss units to host groundwater is enhanced by the presence of fractures and dykes and the associated weathering the aquifers cab ben divided into weathered, intermediate and fractured bedrock zones. Borehole yield vary across the unit depending on the waterbearing features. In the Louwna area the weathered pegmatic graninte yields are generally greater than 5l/s as well as the contact sone of the Kraaipan Group and the granite (Stella area). In the Delareyvill area the contact between the Allaridge formation and the granited can be targete for exploitetable water. In the schweiser reneke are yield of up to 2l/s can be drilled in weathered ones of the granite.

(ix) Air quality

The background air quality of the surrounding area is highly impacted on by vehicles travelling along the road. Given the surrounding extent of mostly covered vegetated areas, no extreme dust generation under windy conditions is experienced.

Emission into the atmosphere is controlled by the National Management: Air Quality Act, 2004. The proposed activity at the site will however not trigger an application in terms of the Air Quality Act as the emissions to be produced at the prospecting site will only entail dust generation due to the disturbance of soil. Dust will be generated by the movement of earthmoving equipment, the loading of material and transporting of material from site.

The trucks driving on site has to comply with the speed limits. Loads will be flattened to ensure that minimal spillage of the material takes place during transportation. Topsoil stockpiles will be planted with indigenous grass species to ensure that exposed surface areas are minimised, reducing windblown dust from the site. The vegetation will also assist in capturing wind born dust and minimising the spread of dust from the site.

Dust generation on the access and haul roads as well as mechanical excavation can be managed through the implementation of dust suppression measures via water carts and a sprinkler system. The applicant has to conduct formal dust monitoring on site to provide management with an effective management tool for mitigating the impact of the prospecting activity on the surrounding environment with regard to dust pollution.

(x) Noise

The background noise level of the surrounding area is impacted on by traffic travelling along the R31 and unnamed roads towards Padstow. Due to the nature of the proposed activity, noise will be generated as a result of mechanical excavation. The nuisance value of noise generated by heavy earthmoving equipment for residence in the near vicinity is deemed to be of low – medium significance, as the mine is expected to be operational only during daylight hours, and when necessary during the night. All prospecting vehicles will also be equipped with silencers and maintained in a road worthy condition in terms of the National Road Traffic Act, 1996 (Act No. 93 of 1996).



Noise levels will be compared against those described in Error! Reference source not found..

Table 9: Typical rating levels for ambient noise in districts (extracted from the sans cop 10103:2003)

Type of District	Equivalent Continuous Rating Level, LReq.T For Noise Outdoors Indoors, with Open					
			Windows			
	Daynight	Day time 06:00 to 22:00	Night time 22:00 to 06:00	Daynight	Day time 06:00 to 22:00	Night time 22:00 to 06:00
Residential Districts/ Rural Districts	45	45	35	35	35	25
Industrial districts	70	70	60	60	60	50

(xi) Archaeological and cultural interest

During the field investigation, various cemeteries have been observed in the small settlements around the proposed prospecting area A specialist study has been commissioned to identify and manage any archaeological or cultural sites if found or identified.

(xii) Visual exposure

The mining area was identified to constitute the lowest possible visual impact on the surrounding environment. Please note that prospecting will be done, so the sites of interest will be small and will be viewable from different areas. The proposed prospecting footprint falls within a rural area and the presence of community areas. In light of this the invasive activities associated with the proposed prospecting project will impact the aesthetics of the study area at the location of each drill site.

Due to the current prospecting disturbance nearby the area the site has a low aesthetic value. The proposed prospecting area will visible from the surrounding farms and will therefore have a visual impact on the immediate surrounding area.

The applicant should ensure that housekeeping is managed to standard, as this will mitigate the visual impacts during the operational phase of the stockpile area. Upon closure of the prospecting area and decommissioning of the site, the area should be fully rehabilitated and all exposed areas should be seeded to enhance vegetation recovery should natural vegetation not establish within six months of completion of rehabilitation.



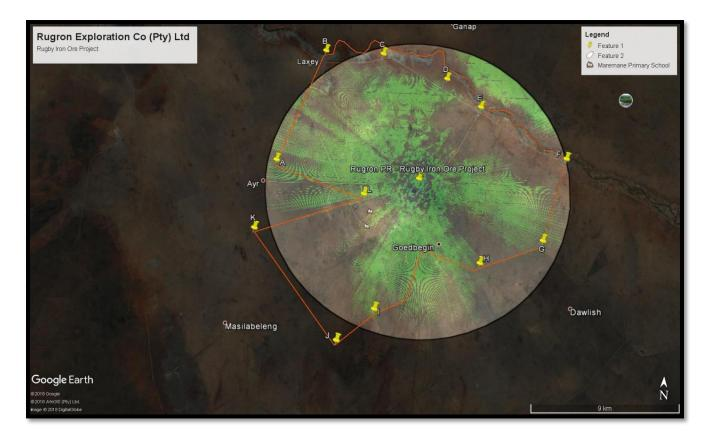


Figure 17: View shed of the proposed prospecting area.

From the above figure, the green areas indicated the areas that can see the prospecting area location. The purple areas indicate the areas that cannot be seen by the surrounding landowners.

(xiii) Regional socio economic structure

The Joe Morolong Local Municipality is a Category B municipality located in the Northern Cape Province within the John Taolo Gaetsewe District. It is the largest municipality of the three that make up the district, accounting for three quarters of its geographical area. The Municipality is located in the John Taolo Gaetsewe District in the Northern Cape Province, is approximately 20, 172km² and has more than 100 villages. The total number of Councillors serving in the Municipality is sixty (29) of which thirty (15) are Ward Councillors and fourteen (14) are Proportional Representatives of the Political Parties constituting the Council. Joe Morolong Municipal Council is having 15 wards as per the ward delimitation by Municipal Demarcation board.

The area is mostly rural, with about 60% of it comprising virgin land surface. The village is situated approximately 24km north-east of Kuruman. Although unemployment is high, the municipality has a great deal of potential for developers, especially those interested in ecotourism and conservation.

Joe Morolong it is located in the Northern Cape Province based in the John Taolo Gaetsewe District, on the North eastern and western part of the District. The Municipality is accessible via the National infrastructure through the N14 which links North West and the Northern Cape Provinces.

Joe Morolong Local Municipality was established on the 6 th December 2000 under the name of "Moshaweng" which is now called Joe Morolong named after Taolo Joseph Morolong who was born at Ditshipeng Village on July the 1st 1927.

Joe Morolong Local Municipality covers 20, 172km² area and covers one semi-urban area, villages and commercial farms Our municipality is characterized by rural establishments that are mostly connected through gravel and dirt roads. There are Tribal authorities in our municipal jurisdiction with nine Paramount Chiefs. Our municipality is regarded as the poorest area in the district. Our population is 89 377 as per the Census 2011 report, with 145 villages and 2 small towns and surrounding commercial farms. There are 20 707 households with a population growth of -0,9%, We have 168 schools, 4 police stations, 24 clinics and 3 community health centres. Agriculture, mining and community services are our primary economic sectors

The following mining houses are found within the jurisdiction of our municipality: UMK, BHP Billiton, Assmang Blackrock Mine, Tshipi-e-Ntle, Kalagadi, Kudumane Mining Resources, Sebilo Mine and Aqcuila mine (Municipality, 2018).

The proposed prospecting falls within the boundaries of ward 2 and ward 6 of the Joe Morolong Local Municipality.

(a) Education and Employment

Education has been identified as one of the priorities of government. Low literacy levels as indicated in the Census 2011 makes it difficult for the populace to get jobs which will pay them well. Access to quality education is important as it contributes to the breaking of poverty cycle. The department has been consistent in attending the IDP Representatives Forum meetings. Find out from DoE if the number of schools increased and the renovations that were made thereof.

Table 10: Education level

EDUCATION LEVEL	NUMBER
No schooling	10 204
Some primary school	11 887
Completed primary school	2 324
Some Secondary school	12 384
Grade 12	5 986
Higher education	1 823
(Source: Census 2011)	



Table 11: Employment Industry

Sector	Number of jobs created				
Agriculture related	720				
work					
Manufacturing	144				
Mining , Quarrying	471				
Electricity, gas,	116				
water					
Construction	283				
Wholesale, Retail	432				
Transport	122				
Business services	100				
Community services	1 693				
Undetermined	87 171				
(Courses Municipal	Domoventions Boord)				

(Source: Municipal Demarcations Board)

Table 12: Employment Statistics

	Category					
Employed	Unemployed		Other not economically active	Not applicable	Total	
7 828	4 912	6 200	29 569	41 022	89 530	
(Severes Comerce 2011)						

(Source: Census 2011)

(b) Racial Makeup

Table 13: Racial Makeup of the municipality

RACIAL MAKE UP

RACE	PERCENTAGE
Black African	96.4%
Coloured	2,0%
Indian/Asian	0,3%
White	1,2%

Source: Census 2011



(c) Population Density, Growth and Location

Table 14: Population

Population group	2001	2011
Black	95 584	86 341
Coloured	1 183	1 754
Indian/Asian	19	237
White	1 160	1 045
TOTAL	97 946	89 377

(Census Report: 2011)

The incorporation of Vanzylsrus and Hotazel has increased the geographical area of the municipality. Census 2011 shows that the population has decreased as a result of people migrating to Gasegonyana and Gamagara, being closer to business centre. The rural nature of the Joe Morolong municipal area has implications in a variety of areas and concerns. The first is the obvious need for the Municipality to respond to service delivery in terms of Government's policy framework for the upliftment of previously disadvantaged communities. In this regard, target groups would include blacks, with women, youth and persons with disabilities as target groups. The second implication of the composition of the population are in terms of the staff establishment. The third one is lack of economic opportunities in the municipal area, and the fourth and last implication is the vastness of the area.

(d) Households

The Census 2011 reported a decline in our population by - 0, 9%, as our residents are moving to areas where there is a lot of economic activity. We do not own any land in our jurisdiction. Most of the land either belongs to the state or falls under the jurisdiction of the Tribal leaders, this to some extent creates problems in terms of planning and the expansion of settlement areas. Our good relations with the tribal authority has enabled us to deliver houses to the people without any challenges. We have been able to deliver houses to qualifying beneficiaries.

HOUSEHOLDS	NUMBER OF HOUSEHOLDS	%
Female headed	12 016	50.7%
Male headed	11 447	48,3%
Child headed	244	1,0%
TOTAL	23 707	100%

Table 15: Households in the municipality

(Source: Census 2011)



(e) Language

FIRST LANGUAGES

LANGUAGE	PERCENTAGE
Setswana	90,1%
Afrikaans	3,6%
English	1,9%
Other	4,4%
C	

Source: Census 2011

(f) Water and Power Supply

Joe Morolong Local Municipality is not an implementing agent for electrification projects. The Municipality acts as a project coordinator for project implemented by ESKOM and DOE. For the year 2014/15 JMLM had a total backlog of 3 710 and we managed to eradicate 430 on the particular year. JMLM has approval of 1 824 connections to be done in 2015/16 through ESKOM. The successful implementation of this Programme would reduce our backlog to 1 456.

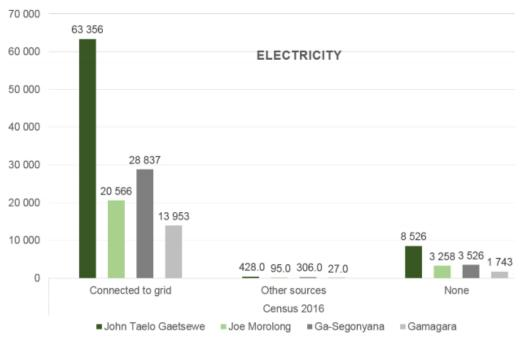


Figure 18: Electricity Services



Table 16: Household services

Household Services		
Flush toilet connected to sewerage	17.5%	23.4%
Weekly refuse removal	12.3%	17.6%
Piped water inside dwelling	11.0%	19.9%
Electricity for lighting	87.0%	91.2%

(g) Sanitation services

Sanitation falls within the priority of the municipality. Due to the shortage or lack of water, we are unable to provide adequate sanitation to our communities. The 2013/14 internal verification exercise pronounced that: 5 387 Households are below the RDP standard, of which the municipality intends to eradicate this over a period of 5 years by means of eradicating a minimum of 800 Plus units per financial year.

Vanzylsrus and Hotazel (1 424 households) are the only areas that have water borne system in the Joe Morolong municipality, which accounts for less than 5%. In all our rural areas only dry sanitation (VIP or UDS) systems are to be found. The municipality is using VIP or UDS, dependent on the groundwater protocol. The state of our sanitation presents a challenge to our Council. We are receiving MIG funds and in some cases, SLP funding for eradication of our sanitation backlog.

The table below shows the sanitation backlogs: (Census 2011) *Table 17: Sanitation*

RDP standard			Below RDP						
Flush toilet (connected to sewerage system)	Flush toilet (with septic tank)	Chemical toilet	Pit toilet with ventila tion (VIP)	Pit toilet without ventilati on	Bucket toilet	None	Other	Unspec ified	Total Numb er of House holds
1424	308	399	9563	8691	469	2432	421		23707

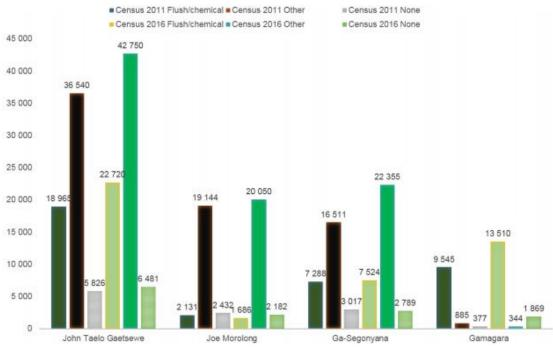


Figure 19: Sanitation Services

(h) Roads and maintenance

Joe Morolong Local Municipality is a rural municipality in nature with an area of 20 172 km². As it would be expected our road infrastructure is of an undesirable nature whereby an estimated 95% of our roads are gravel roads with a combination of access and internal roads. We are currently funded by MIG and SLP, which is found to be limited. JMLM has embarked on a process of establishing a Road Master Plan that would be specific to number of Km's within our jurisdiction.

(i) Waste management

The Municipality has been consistent in collecting refuse in Hotazel and Vanzylsrus. We are serving 1 144 households in the two areas. Refuse is collected twice in a week in these two (2) areas. DEA funded the development of landfill site in Glenred for the 2015/16 financial year, which will be completed in three (3) years. The removal of water in Hotazel has been performed by the BHP Billiton on behalf of the municipality and the function was handed back to the municipality in February 2015. Department of Environmental Affairs funded the development of landfill site at Glenred from 2015/16 to 2017/18. The department has appointed the implementing agent for the development of Glenred landfill site. The Indigent/Pauper Burial Support has been shifted to the District municipality as it is their function.



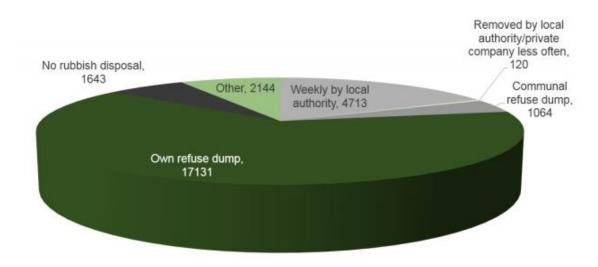


Figure 20: Waste Removal

(j) Social/community services

In terms of safety and security, a positive trend is noticeable in the municipal area, with decreasing crime levels. There are 3 police stations in the municipal area of Ga-Segonyana (Municipality, 2018).

Table 18: Social amenities.

		De	nsity			Area	Total area
Type of facility	Peopl	e	Units	(H)	Number of facilities for this area	required for a single facility (ha):	required for each land use (ha):
Educational Facilities							
Créche	1 per	5 000	1 per	500	1.0	0.3000	0.30
Primary School	1 per	3 000	1 per	750-1000	1.0	4.8000	4.80
Secondary School	1 per	8 000	1 per	2250-3000	0.0	6.2000	0.00
Health Facilities							
Clinic	1 per	15 000	1 per	3 000	0.0	0.2500	0.00
Day Hospital	1 per	50 000	1 per	10 000	0.0	1.5000	0.00
District Hospital	1 per	80 000	1 per	16 000	0.0	10 000	0.00
Social Facilities							
Service centre for the elderly	1 per	200 000	1 per	40 000	0.0	0.2000	0.00
Orphanage	l per	200 000	l per	40 000	0.0	2.0000	0.00
Place of safety	l per	200 000	1 per	40 000	0.0	2.0000	0.00



		De	ensity				-
Type of facility	Peopl	e	Units	(H)	Number of facilities for this area	Area required for a single facility (ha):	Total area required for each land use (ha):
Frail care home	1 per	20 000	1 per	4 000	0.0	0.7500	0.00
Library	1 per	8 000	1 per	1 600	0.0	0.0800	0.00
Community Centre	1 per	10 000	1 per	2 000	0.0	0.5000	0.00
Place of Workshop	1 per	2 000	1 per	500	1.0	0.2500	0.25
Public Service Facilitie	'S						
Post Office	1 per	20 000	1 per	4 000	0.0	0.0250	0.00
Police Station	1 per	25 000	1 per	5 000	0.0	0.5000	0.00
Fire Station	1 per	60 000	1 per	12 000	0.0	1.2000	0.00
Local Government	1 per	50 000	1 per	10 000	0.0	0.3000	0.00
Community Information Centre	1 per	22 000	1 per	4 400	0.0	0.0100	0.00

(b) Description of the current land uses.

Traditional settlements are present in the area, land use is mostly residential and mixed farming and residential purposes. Population density is fairly low. A dirt road services the farm and surrounding properties.

There are no tourism destinations in the immediate vicinity of the farm.

(c) Description of specific environmental features and infrastructure on the site.



Rugron Exploration Co (Pty) Ltd intends to apply for a prospecting right on the Remaining Extent and Portion 1 of farm The farms Rugby No. 43, Padstock No. 50, Rhokana No. 61, Magonat No. 507, Olney No. 44, Neven No. 45 and Holmby No. 49 (±36976.6936 (Ha)), which falls in the Motshaweng Local Municipality, Kgalagadi District Municipality, Kuruman Magisterial District, Northern Cape Province

The farm The farms Rugby No. 43, Padstock No. 50, Rhokana No. 61, Magonat No. 507, Olney No. 44, Neven No. 45 and Holmby No. 49 is 53 km North-North- East of Hotazel, Northern Cape Province.

The existing infrastructure on the proposed farms includes houses, schools and clinics within the small townships around the area. There is telephone lines running across the farms. No infrastructure or telephone lines will be affected during prospecting activities.

The impact of the proposed prospecting activities on the infrastructural features of the surrounding area is deemed to be of low significance as the impact of the mining activity will be concentrated to the 400 m² footprint of the proposed drill sites.

(d) Environmental and current land use map.

(Show all environmental and current land use features)

The environmental and current land use map is attached as Error! Reference source not found..

v) Impacts and risks identified including the nature, significance, consequence, extent, duration and probability of the impacts, including the degree to which these impacts

(Provide a list of the potential impacts identified of the activities described in the initial site layout that will be undertaken, as informed by both the typical known impacts of such activities, and as informed by the consultations with affected parties together with the significance, probability, and duration of the impacts. Please indicate the extent to which they can be reversed, the extent to which they may cause irreplaceable loss of resources, and can be avoided, managed or mitigated.)

The following potential impacts were identified of each main activity in each phase. The significance rating was determined using the methodology as explained under *vi*) *Methodology Used in Determining and Ranking the Significance*. The impact rating listed below was determined for each impact **prior** to bringing the proposed mitigation measures into consideration. The degree of mitigation indicates the possibility of partial, full or no mitigation of the identified impact.



Prospecting Right Draft BAR & EMPr

Table 19: Impact Assessment of Rugron Exploration Co (Pty) Ltd

Nature of Impact	Impact	tive/ t										gui
		Positive/Negative/ Neutral Impact	Reversibility	Extent	Severity	Duration	Consequence	Probability	Frequency	Likelihood	Significance	Mitigation Rating
SITE ESTABLISH	IENT PHASE/ CONSTRUCTION PHASE											
ACTIVITY:	SITE VISITS BY VARIOUS SPECIALIST											
Air Quality	Dust Generation	Neg	Reversible	2	2	4	2,7	4	5	4,5	12	Med
Air Quality	Emissions	Neg	Reversible	1	2	1	1,3	5	5	5	7	Low-Med
Archaeological & cultural sites	Loss and disturbance to surface archaeological sites	Neg	Irreversible	1	1	5	2,3	5	5	5	12	Med
Archaeological & cultural sites	Potential disruption to grave sites	Neg	Irreversible	1	1	5	2,3	5	5	5	12	Med
Groundwater	Potential hydrocarbon contamination from leeching into the water table	Neg	Reversible	2	3	2	2,3	3	2	2,5	6	Low-Med
Fauna	loss of food, nest sites and refugia	Neg	Reversible	1	1	3	1,7	5	3	4	7	Low-Med
Fauna	Potential damage to or destruction of sensitive faunal habitats: Pans & Watering Points	Neg	Reversible	1	3	4	2,7	3	5	4	11	Med
Flora	Loss of biodiversity.	Neg	Reversible	1	3	4	2,7	3	3	3	8	Low-Med
Noise	Increased noise levels	Neg	Reversible	1	2	4	2,3	3	4	3,5	8	Low-Med
Soils	Potential compaction of soils in neighbouring areas. Potential contamination through littering. Potential for loss of soil & damage to soil characteristics. Initial increased potential for loss of soils and soil erosion. Potential hydrocarbon contamination	Neg	Reversible	1	2	1	1,3	3	3	3	4	Low
Sensitive Landscape	Potential for damage or destruction of sensitive faunal habitats: Pans and watering points	Neg	Reversible	1	3	4	2,7	3	5	4	11	Med
Surface Water	Potential hydro carbonation contamination form leaks or spills which may reach downstream surface water bodies	Neg	Reversible	3	3	1	2,3	3	5	4	9	Low-Med
Traffic and Safety	Road degradation. Increased potential for road incidences Potential distraction to road users	Neg	Reversible	2	2	1	1,7	2	5	3,5	6	Low-Med
ACTIVITY:	DEMARCATION OF SITE WITH VISIBLE BEACONS.											
	No impact could be identified other than the beacons being outside the boundaries of the approved processing area.	Neg	Reversible									Low
ACTIVITY:	ESTABLISHMENT OF TEMPORARY BUILDINGS AND INFRASTRUCTURE WITHIN BOUNDARIES OF SITE.											
	If the infrastructure is established within the boundaries of the approved mining area, no impact could be identified.	Neg										Low

Nature of Impact	Impact	Positive/Negative/ Neutral Impact	Reversibility	Extent	Severity	Duration	Consequence	Probability	Frequency	Likelihood	Significance	Mitigation Rating
Social & Safety	Influx of unsuccessful job seekers which may informally settle in area.	Neg	Reversible	1	3	5	3	3	5	4	12	Med
	Potential danger to surrounding communities											
Hazardous Waste	Contamination of area with hydrocarbons or hazardous waste materials	Neg	Reversible	1	3	4	2,7	3	5	4	11	Med
Geology	Disturbance of geological strata	Neg	Irreversible	1	3	5	3	5	5	5	15	Med -High
Soils	Potential compaction of soils in neighbouring areas.	Neg	Reversible	1	3	4	2,7	3	5	4	11	Med
	Potential contamination through littering.											
	Potential for loss of soil & damage to soil characteristics.											
	Initial increased potential for loss of soils and soil erosion.											
	Potential hydrocarbon contamination to soils.								_			
Flora	Loss of biodiversity.	Neg	Reversible	1	2	4	2,3	3	5	4	9	Low-Med
	Potential damage to vegetation in neighbouring areas.											
	Alien invasive encroachment			1.		_	0.7	_	-	0.5	_	
Topography	Alteration of topography	Neg	Irreversible	1	2	5	2,7	2	5	3,5	9	Low-Med
Land Use	Veldt fire might seriously impact on surrounding land-use (livestock/irrigation of neighbouring farmers). Degrading of grazing potential for livestock farming	Neg	Reversible	1	2	2	1,7	3	5	4	7	Low-Med
Visual aspect	Deterioration in visual aesthetics of the area	Neg	Reversible	2	1	3	2	2	5	3,5	7	Low-Med
Archaeological & cultural sites	Loss of and disturbance to surface archaeological sites	Neg	Irreversible	1	5	5	3,7	1	5	3	11	Med
Noise	Noise nuisance caused by machinery stripping and stockpiling the topsoil.	Neg	Reversible	1	2	4	2,3	5	5	5	12	Med
Air quality	Dust nuisance caused by the disturbance of soil.	Neg	Reversible	2	2	4	2,7	4	5	4,5	12	Med
Air quality	Emissions caused by vehicles and equipment	Neg	Reversible	2	2	4	2,7	4	5	4,5	12	Med
Fauna	Alienation of animals from the area.	Neg	Reversible	2	2	4	2,7	3	5	4	11	Med
	Potential risk to avifauna.			-				-	-			
	Potential harm through littering.											
	Loss of food, nest sites and refugia											
	Hindrance to nocturnal animals and change in behaviour of nocturnal prey and predators.											
	New habitat available to fauna in the area and reduced activity should result in influx of animals to the area.											
	Impact to nocturnal insects and their predators and other nocturnal animals.											
Surface water	Potential silt-loading of drainage lines, downstream and surrounding water bodies.	Neg	Reversible	3	3	4	3,3	2	1	1,5	5	Low-Med
	Potential hydrocarbon contamination which may reach downstream surface water bodies.											
	Potential surface water contamination if leaks escape into the environment.											
	Potential impact of mining activities on the runoff and infiltration of storm water.											

Nature of Impact	Impact	Positive/Negative/ Neutral Impact	Reversibility	Extent	Severity	Duration	Consequence	Probability	Frequency	Likelihood	Significance	Mitigation Rating
Groundwater	Potential hydrocarbon contamination leeching into the water table. Reduction of local groundwater. Potential contamination through littering leeching into the groundwater table	Neg	Reversible	2	3	3	2,7	3	5	4	11	Med
SUB ACTIVITY: A	BLUTION FACILITIES											
Groundwater	Portable Toilets Potential harm through sewage leaks	Neg	Reversible	2	3	5	3,3	3	5	4	13	Med
Surface water	Portable Toilets Potential harm through sewage leaks	Neg	Reversible	2	3	5	3,3	3	5	4	13	Med
Noise	Noise nuisance caused by machinery stripping and stockpiling the topsoil.	Neg	Reversible	1	2	4	2,3	5	5	5	12	Med
Visual aspect	Deterioration in visual aesthetics of the area	Neg	Reversible	2	1	3	2	2	5	3,5	7	Low-Med
Soils	Portable Toilets Potential harm through sewage leaks	Neg	Reversible	1	3	5	3	3	5	4	12	Med
SUB ACTIVITY: A	CCESS ROADS			•	•	1			1	1		
Hazardous Waste	Contamination of area with hydrocarbons or hazardous waste materials	Neg	Reversible	1	3	4	2,7	3	5	4	11	Med
Soils	Potential compaction of soils in neighbouring areas. Potential contamination through littering. Potential for loss of soil & damage to soil characteristics. Initial increased potential for loss of soils and soil erosion. Potential hydrocarbon contamination to soils.	Neg	Reversible	1	3	4	2,7	3	5	4	11	Med
Noise	Noise nuisance caused by machinery stripping and stockpiling the topsoil.	Neg	Reversible	1	2	4	2,3	5	5	5	12	Med
Air quality	Dust nuisance caused by the disturbance of soil.	Neg	Reversible	2	2	4	2,7	4	5	4,5	12	Med
Air quality	Emissions caused by vehicles and equipment	Neg	Reversible	2	2	4	2,7	4	5	4,5	12	Med
Surface water	Potential silt-loading of drainage lines, downstream and surrounding water bodies. Potential hydrocarbon contamination which may reach downstream surface water bodies. Potential surface water contamination if leaks escape into the environment. Potential impact of mining activities on the runoff and infiltration of storm water.	Neg	Reversible	3	3	4	3,3	2	1	1,5	5	Low-Med
Groundwater	Potential hydrocarbon contamination leeching into the water table. Reduction of local groundwater. Potential contamination through littering leeching into the groundwater table	Neg	Reversible	2	3	3	2,7	3	5	4	11	Med
SUB ACTIVITY: SI	TE OFFICES											
Hazardous Waste	Contamination of area with hydrocarbons or hazardous waste materials	Mag	Reversible	4	3	4	2,7	3	5	4	4.4	Med

Nature of Impact	Impact	Positive/Negative/ Neutral Impact	Reversibility	Extent	Severity	Duration	Consequence	Probability	Frequency	Likelihood	Significance	Mitigation Rating
Soils	Potential compaction of soils in neighbouring areas. Potential contamination through littering. Potential for loss of soil & damage to soil characteristics. Initial increased potential for loss of soils and soil erosion. Potential hydrocarbon contamination to soils.	Neg	Reversible	1	3	4	2,7	3	5	4	11	Med
Visual aspect	Deterioration in visual aesthetics of the area	Neg	Reversible	2	1	3	2	2	5	3,5		Low-Med
Noise	Noise nuisance caused by machinery stripping and stockpiling the topsoil.	Neg	Reversible	1	2	4	2,3	5	5	5		Med
Surface water	Potential silt-loading of drainage lines, downstream and surrounding water bodies. Potential hydrocarbon contamination which may reach downstream surface water bodies. Potential surface water contamination if leaks escape into the environment. Potential impact of mining activities on the runoff and infiltration of storm water.	Neg	Reversible	3	3	4			1	1,5		Low-Med
Groundwater	Potential hydrocarbon contamination leeching into the water table. Reduction of local groundwater. Potential contamination through littering leeching into the groundwater table	Neg	Reversible	2	3	3	2,7	3	5	4	11	Med
SUB ACTIVITY: VE	HICLE SERVICE AREA											
Hazardous Waste	Contamination of area with hydrocarbons or hazardous waste materials	Neg	Reversible	1	3	4	2,7	3	5	4	11	Med
Soils	Potential compaction of soils in neighbouring areas. Potential contamination through littering. Potential for loss of soil & damage to soil characteristics. Initial increased potential for loss of soils and soil erosion. Potential hydrocarbon contamination to soils.	Neg	Reversible	1	3	4	2,7	3	5	4	11	Med
Visual aspect	Deterioration in visual aesthetics of the area	Neg	Reversible	2	1	3	2	2	5	3,5	7	Low-Med
Noise	Noise nuisance caused by machinery stripping and stockpiling the topsoil.	Neg	Reversible	1	2	4	2,3	5	5	5	12	Med
Air quality	Emissions caused by vehicles and equipment	Neg	Reversible	2	2	4	2,7	4	5	4,5	12	Med
Surface water	Potential silt-loading of drainage lines, downstream and surrounding water bodies. Potential hydrocarbon contamination which may reach downstream surface water bodies. Potential surface water contamination if leaks escape into the environment. Potential impact of mining activities on the runoff and infiltration of storm water.	Neg	Reversible	3	3	4	3,3	2	1	1,5	5	Low-Med
Groundwater SUB ACTIVITY: W	Potential hydrocarbon contamination leeching into the water table. Reduction of local groundwater. Potential contamination through littering leeching into the groundwater table	Neg	Reversible	2	3	3	2,7	3	5	4	11	Med
					1.	T .	1		1 -	1.		
Hazardous Waste	Contamination of area with hydrocarbons or hazardous waste materials	Neg	Reversible	1	3	4	2,7	3	5	4	11	Med

Nature of Impact	Impact	Positive/Negative/ Neutral Impact	Reversibility	Extent	Severity	Duration	Consequence	Probability	Frequency	Likelihood	Significance	Mitigation Rating
Soils	Potential compaction of soils in neighbouring areas. Potential contamination through littering. Potential for loss of soil & damage to soil characteristics. Initial increased potential for loss of soils and soil erosion. Potential hydrocarbon contamination to soils.	Neg	Reversible	1	3	4	2,7	3	5	4	11	Med
Visual aspect	Deterioration in visual aesthetics of the area	Neg	Reversible	2	1	3	2	2	5	3,5		Low-Med
Noise	Noise nuisance caused by machinery stripping and stockpiling the topsoil.	Neg	Reversible	1	2	4	2,3	5	5	5	12	Med
Air quality	Emissions caused by vehicles and equipment	Neg	Reversible	2	2	4	2,7	4	5	4,5	12	Med
Surface water	Potential silt-loading of drainage lines, downstream and surrounding water bodies. Potential hydrocarbon contamination which may reach downstream surface water bodies. Potential surface water contamination if leaks escape into the environment. Potential impact of mining activities on the runoff and infiltration of storm water.	Neg	Reversible	3	3	4	3,3	2	1	1,5		Low-Med
Groundwater	Potential hydrocarbon contamination leeching into the water table. Reduction of local groundwater. Potential contamination through littering leeching into the groundwater table	Neg	Reversible	2	3	3	2,7	3	5	4	11	Med
SUB ACTIVITY: W												
Hazardous Waste	Contamination of area with hydrocarbons or hazardous waste materials	Neg	Reversible	1	3	4	2,7	3	5	4	11	Med
Soils	Potential compaction of soils in neighbouring areas. Potential contamination through littering. Potential for loss of soil & damage to soil characteristics. Initial increased potential for loss of soils and soil erosion. Potential hydrocarbon contamination to soils.	Neg	Reversible	1	3	4	2,7	3	5	4	11	Med
Flora	Loss of biodiversity. Potential damage to vegetation in neighbouring areas. Alien invasive encroachment	Neg	Reversible	1	2	4	2,3	3	5	4	9	Low-Med
Visual aspect	Deterioration in visual aesthetics of the area	Neg	Reversible	2	1	3	2	2	5	3,5	7	Low-Med
Noise	Noise nuisance caused by machinery stripping and stockpiling the topsoil.	Neg	Reversible	1	2	4	2,3	5	5	5	12	Med
Air quality	Emissions caused by vehicles and equipment	Neg	Reversible	2	2	4	2,7	4	5	4,5		Med
Surface water	Potential silt-loading of drainage lines, downstream and surrounding water bodies. Potential hydrocarbon contamination which may reach downstream surface water bodies. Potential surface water contamination if leaks escape into the environment. Potential impact of mining activities on the runoff and infiltration of storm water.	Neg	Reversible	3	3	4	3,3	2	1	1,5	5	Low-Med

Nature of Impact	Impact	Positive/Negative/ Neutral Impact	Reversibility	Extent	Severity	Duration	Consequence	Probability	Frequency	Likelihood	Significance	Mitigation Rating
Groundwater	Potential hydrocarbon contamination leeching into the water table. Reduction of local groundwater. Potential contamination through littering leeching into the groundwater table	Neg	Reversible	2	3	3	2,7	3	5	4	11	Med
SUB ACTIVITY:	SALVAGE YARD											
Hazardous Waste	Contamination of area with hydrocarbons or hazardous waste materials	Neg	Reversible	1	3	4	2,7	3	5	4	11	Med
Soils	Potential compaction of soils in neighbouring areas. Potential contamination through littering. Potential for loss of soil & damage to soil characteristics. Initial increased potential for loss of soils and soil erosion. Potential hydrocarbon contamination to soils.	Neg	Reversible	1	3	4	2,7	3	5	4	11	Med
Visual aspect	Deterioration in visual aesthetics of the area	Neg	Reversible	2	1	3	2	2	5	3,5	7	Low-Med
Noise	Noise nuisance caused by machinery stripping and stockpiling the topsoil.	Neg	Reversible	1	2	4	2,3	5	5	5	12	
Air quality	Emissions caused by vehicles and equipment	Neg	Reversible	2	2	4	2,7	4	5	4,5	12	Med
Surface water	Potential silt-loading of drainage lines, downstream and surrounding water bodies. Potential hydrocarbon contamination which may reach downstream surface water bodies. Potential surface water contamination if leaks escape into the environment. Potential impact of mining activities on the runoff and infiltration of storm water.	Neg	Reversible	3	3	4	3,3	2	1	1,5	5	Low-Med
Groundwater	Potential hydrocarbon contamination leeching into the water table. Reduction of local groundwater. Potential contamination through littering leeching into the groundwater table BUNDED DIESEL AND OIL STORAGE FACILITIES	Neg	Reversible	2	3	3	2,7	3	5	4	11	Med
			_								1	
Soils	Potential compaction of soils in neighbouring areas. Potential contamination through littering. Potential for loss of soil & damage to soil characteristics. Initial increased potential for loss of soils and soil erosion. Potential hydrocarbon contamination to soils.	Neg	Reversible	1	3	4	2,7	3	5	4	11	Med
Visual aspect	Deterioration in visual aesthetics of the area	Neg	Reversible	2	1	3	2	2	5	3,5	7	Low-Med
Noise	Noise nuisance caused by machinery stripping and stockpiling the topsoil.	Neg	Reversible	1	2	4	2,3	5	5	5	12	Med
Surface water	Potential silt-loading of drainage lines, downstream and surrounding water bodies. Potential hydrocarbon contamination which may reach downstream surface water bodies. Potential surface water contamination if leaks escape into the environment. Potential impact of mining activities on the runoff and infiltration of storm water.	Neg	Reversible	3	3	4	3,3	2	1	1,5	5	Low-Med

Nature of Impact	Impact	Positive/Negative/ Neutral Impact	Reversibility	Extent	Severity	Duration	Consequence	Probability	Frequency	Likelihood	Significance	Mitigation Rating
Groundwater	Potential hydrocarbon contamination leeching into the water table. Reduction of local groundwater. Potential contamination through littering leeching into the groundwater table	Neg	Reversible	2	3	3	2,7	3	5	4	11	Med
SUB ACTIVITY: (GENERATOR AREA (BUNDED)											
Soils	Potential compaction of soils in neighbouring areas. Potential contamination through littering. Potential for loss of soil & damage to soil characteristics. Initial increased potential for loss of soils and soil erosion. Potential hydrocarbon contamination to soils.	Neg	Reversible	1	3	4	2,7	3	5	4	11	Med
Noise	Noise nuisance caused by machinery stripping and stockpiling the topsoil.	Neg	Reversible	1	2	4	2,3	5	5	5	12	Med
Surface water	Potential silt-loading of drainage lines, downstream and surrounding water bodies. Potential hydrocarbon contamination which may reach downstream surface water bodies. Potential surface water contamination if leaks escape into the environment. Potential impact of mining activities on the runoff and infiltration of storm water.	Neg	Reversible	3	3	4	3,3	2	1	1,5	5	Low-Med
Groundwater	Potential hydrocarbon contamination leeching into the water table. Reduction of local groundwater. Potential contamination through littering leeching into the groundwater table	Neg	Reversible	2	3	3	2,7	3	5	4	11	Med
SUB ACTIVITY: N	NEIGH BRIDGE											
Hazardous Waste	Contamination of area with hydrocarbons or hazardous waste materials	Neg	Reversible	1	3	4	2,7	3	5	4	11	Med
Soils	Potential compaction of soils in neighbouring areas. Potential contamination through littering. Potential for loss of soil & damage to soil characteristics. Initial increased potential for loss of soils and soil erosion. Potential hydrocarbon contamination to soils.	Neg	Reversible	1	3	4	2,7	3	5	4	11	Med
Visual aspect	Deterioration in visual aesthetics of the area	Neg	Reversible	2	1	3	2	2	5	3,5	7	Low-Med
Noise	Noise nuisance caused by machinery stripping and stockpiling the topsoil.	Neg	Reversible	1	2	4	2,3	5	5	5	12	Med
Air quality	Dust nuisance caused by the disturbance of soil.	Neg	Reversible	2	2	4	2,7	4	5	4,5	12	Med
Air quality	Emissions caused by vehicles and equipment	Neg	Reversible	2	2	4	2,7	4	5	4,5	12	Med
Surface water	Potential silt-loading of drainage lines, downstream and surrounding water bodies. Potential hydrocarbon contamination which may reach downstream surface water bodies. Potential surface water contamination if leaks escape into the environment. Potential impact of mining activities on the runoff and infiltration of storm water.	Neg	Reversible	3	3	4	3,3	2	1	1,5	5	Low-Med

Nature of Impact	Impact	Positive/Negative/ Neutral Impact	Reversibility	Extent	Severity	Duration	Consequence	Probability	Frequency	Likelihood	Significance	Mitigation Rating
Groundwater	Potential hydrocarbon contamination leeching into the water table. Reduction of local groundwater. Potential contamination through littering leeching into the groundwater table	Neg	Reversible	2	3	3	2,7	3	5	4	11	Med
SUB ACTIVITY:	PARKING AREA			•		•						
Soils	Potential compaction of soils in neighbouring areas. Potential contamination through littering. Potential for loss of soil & damage to soil characteristics. Initial increased potential for loss of soils and soil erosion. Potential hydrocarbon contamination to soils.	Neg	Reversible	1	3	4	2,7	3	5	4	11	Med
Noise	Noise nuisance caused by machinery stripping and stockpiling the topsoil.	Neg	Reversible	1	2	4	2,3	5	5	5		Med
Air quality	Emissions caused by vehicles and equipment	Neg	Reversible	2	2	4		4	5	4,5	12	Med
SUB ACTIVITY:	WASTE AREA											
Hazardous Wast	Contamination of area with hydrocarbons or hazardous waste materials	Neg	Reversible	1	3	4	2,7	3	5	4	11	Med
Soils	Potential compaction of soils in neighbouring areas. Potential contamination through littering. Potential for loss of soil & damage to soil characteristics. Initial increased potential for loss of soils and soil erosion. Potential hydrocarbon contamination to soils.	Neg	Reversible	1	3	4	2,7	3	5	4	11	Med
Visual aspect	Deterioration in visual aesthetics of the area	Neg	Reversible	2	1	3	2	2	5	3,5	7	Low-Med
Fauna	Alienation of animals from the area. Potential risk to avifauna. Potential harm through littering. Loss of food, nest sites and refugia Hindrance to nocturnal animals and change in behaviour of nocturnal prey and predators. New habitat available to fauna in the area and reduced activity should result in influx of animals to the area. Impact to nocturnal insects and their predators and other nocturnal animals.	Neg	Reversible	2	2	4	2,7	3	5	4		Med
Surface water	Potential silt-loading of drainage lines, downstream and surrounding water bodies. Potential hydrocarbon contamination which may reach downstream surface water bodies. Potential surface water contamination if leaks escape into the environment. Potential impact of mining activities on the runoff and infiltration of storm water.	Neg	Reversible	3	3	4	3,3	2	1	1,5	5	Low-Med
Groundwater	Potential hydrocarbon contamination leeching into the water table. Reduction of local groundwater. Potential contamination through littering leeching into the groundwater table	Neg	Reversible	2	3	3	2,7	3	5	4	11	Med

Nature of Impact	Impact	Positive/Negative/ Neutral Impact	Reversibility	Extent	Severity	Duration	Consequence	Probability	Frequency	Likelihood	Significance	Mitigation Rating
ACTIVITY:	STRIPPING AND STOCKPILING OF TOPSOIL		•									
Geology	Disturbance of geological strata	Neg	Irreversible	1	3	5	3	5	5	5	15	Med -High
Hazardous Waste	Contamination of area with hydrocarbons or hazardous waste materials	Neg	Reversible	1	3	4	2,7	3	5	4	11	Med
Soils	Potential compaction of soils in neighbouring areas. Potential contamination through littering. Potential for loss of soil & damage to soil characteristics. Initial increased potential for loss of soils and soil erosion. Potential hydrocarbon contamination to soils.	Neg	Reversible	1	3	4	2,7	3	5	4	11	Med
Flora	Loss of biodiversity. Potential damage to vegetation in neighbouring areas. Alien invasive encroachment	Neg	Reversible	1	2	4	2,3	3	5	4	9	Low-Med
Topography	Alteration of topography	Neg	Irreversible	1	2	5	2,7	2	5	3,5	9	Low-Med
Land Use	Veldt fire might seriously impact on surrounding land-use (livestock/irrigation of neighbouring farmers). Degrading of grazing potential for livestock farming	Neg	Reversible	1	2	2	1,7	3	5	4	7	Low-Med
Visual aspect	Deterioration in visual aesthetics of the area	Neg	Reversible	2	1	3	2	2	5	3,5	7	Low-Med
Archaeological & cultural sites	Loss of and disturbance to surface archaeological sites	Neg	Irreversible	1	5	5	3,7	1	5	3	11	Med
Noise	Noise nuisance caused by machinery stripping and stockpiling the topsoil.	Neg	Reversible	1	2	4	2,3	5	5	5	12	Med
Air quality	Dust generation	Neg	Reversible	2	2	4	2,7	4	5	4,5		Med
Air quality	Emissions caused by vehicles and equipment	Neg	Reversible	2	2	4	2,7	4	5	4,5	12	Med
Fauna	Alienation of animals from the area. Potential risk to avifauna. Potential harm through littering. Loss of food, nest sites and refugia Hindrance to nocturnal animals and change in behaviour of nocturnal prey and predators. New habitat available to fauna in the area and reduced activity should result in influx of animals to the area. Impact to nocturnal insects and their predators and other nocturnal animals.	Neg	Reversible	2	2	4	2,7	3	5	4	11	Med
Surface water	Potential silt-loading of drainage lines, downstream and surrounding water bodies. Potential hydrocarbon contamination which may reach downstream surface water bodies. Potential surface water contamination if leaks escape into the environment. Potential impact of mining activities on the runoff and infiltration of storm water.	Neg	Reversible	3	3	4	3,3	2	1	1,5	5	Low-Med

Nature of Impact	Impact	Positive/Negative/ Neutral Impact	Reversibility	Extent	Severity	Duration	Consequence	Probability	Frequency	Likelihood	Significance	Mitigation Rating
Groundwater	Potential hydrocarbon contamination leeching into the water table. Reduction of local groundwater. Potential contamination through littering leeching into the groundwater table	Neg	Reversible	2	3	3	2,7	3	5	4	11	Med
OPERATIONAL PH	IASE											
ACTIVITY:	DRILLING FOR CONTINUED RESOURCE EVALUATION											
Soils	Potential compaction of soils in neighbouring areas. Potential contamination through littering. Potential for loss of soil & damage to soil characteristics. Initial increased potential for loss of soils and soil erosion. Potential hydrocarbon contamination to soils.	Neg	Reversible	1	3	4	2,7	3	5	4	11	Med
Noise	Noise nuisance generated by drilling equipment	Neg	Reversible	2	2	1	1,7	1	3	2	3	Low
Hazardous Waste	Contamination of area with hydrocarbons or hazardous waste materials	Neg	Reversible	1	3	4	2,7	3	5	4	11	Med
Flora	Loss of biodiversity. Potential damage to vegetation in neighbouring areas. Alien invasive encroachment	Neg	Reversible	1	4	2	2,3	2	5	3,5	8	Low-Med
Topography	Alteration of topography	Neg	Irreversible	1	2	5	2,7	2	5	3,5	9	Low-Med
Geology	Disturbance of geological strata	Neg	Irreversible	1	3	5	3	5	5	5	15	Med
Land Use	Veldt fire might seriously impact on surrounding land-use (livestock/irrigation of neighbouring farmers). Degrading of grazing potential for livestock farming	Neg	Reversible	1	2	2	1,7	3	5	4	7	Low-Med
Visual aspect	Deterioration in visual aesthetics of the area	Neg	Reversible	2	1	3	2	2	5	3,5	7	Low-Med
Archaeological & cultural sites	Loss of and disturbance to surface archaeological sites	Neg	Irreversible	1	5	5	3,7	1	5	3	11	Med
Noise	Noise nuisance generated by drilling equipment	Neg	Reversible	2	2	1	1,7	1	3	2	3	Low
Air quality	Dust generation	Neg	Reversible	1	2	1	1,3	1	3	2	3	Low
Fauna	Alienation of animals from the area. Potential risk to avifauna. Potential harm through littering. Loss of food, nest sites and refugia Hindrance to nocturnal animals and change in behaviour of nocturnal prey and predators. New habitat available to fauna in the area and reduced activity should result in influx of animals to the area. Impact to nocturnal insects and their predators and other nocturnal animals.	Neg	Reversible	2	2	4	2,7	3	5	4	11	Low-Med

Nature of Impact	Impact	Positive/Negative/ Neutral Impact	Reversibility	Extent	Severity	Duration	Consequence	Probability	Frequency	Likelihood	Significance	Mitigation Rating
Surface water	Potential silt-loading of drainage lines, downstream and surrounding water bodies. Potential hydrocarbon contamination which may reach downstream surface water bodies. Potential surface water contamination if leaks escape into the environment. Potential impact of mining activities on the runoff and infiltration of storm water.	Neg	Reversible	2	1	2	1,7	2	5	3,5	6	Low-Med
Groundwater	Potential hydrocarbon contamination leeching into the water table. Reduction of local groundwater. Potential contamination through littering leeching into the groundwater table	Neg	Reversible	3	3	4	3,3	2	1	1,5	5	Low-Med
Social & Safety	Health and Safety Risk by Prospecting Activities. Potential danger to surrounding communities	Neg	Reversible	1	3	1	1,7	1	3	2	3	Low
ACTIVITY: GENER	AL ACTIVITIES											
SUB ACTIVITY: CI	REATION OF JOBS											
Social & Safety	Potential for more employment	Pos	Reversible	2	2	1	1,7	4	5	4,5	8	Low-Med
SUB ACTIVITY: A	BLUTION FACILITIES											
Groundwater	Portable Toilets Potential harm through sewage leaks	Neg	Reversible	2	3	5	3,3	3	5	4	13	Med
Surface water	Portable Toilets Potential harm through sewage leaks	Neg	Reversible	2	3	5	3,3	3	5	4	13	Med
Noise	Portable Toilets Potential harm through sewage leaks	Neg	Reversible	1	2	4	2,3	5	5	5	12	Med
Visual aspect	Portable Toilets Potential harm through sewage leaks	Neg	Reversible	2	1	3	2	2	5	3,5	7	Low-Med
Soils	Portable Toilets Potential harm through sewage leaks	Neg	Reversible	1	3	5	3	3	5	4	12	Med
SUB ACTIVITY: W	ASTE GENERATION			1	1	1	1	1	1	1		
Fauna	Potential harm through littering	Neg	Reversible	1	3	4	2,7	3	5	4	11	Med
GROUNDWATER	Potential contamination through littering	Neg	Reversible	1	3	4	2,7	3	5	4	11	Med
soils	Potential contamination through littering	Neg	Reversible	2	1	3	2	2	5	3,5	7	Low-Med
Sensitive Landscape	Potential contamination through littering	Neg	Reversible	2	2	4	2,7	3	5	4	11	Med
Surface water	Potential contamination through littering	Neg	Reversible	3	3	4	3,3	2	1	1,5	5	Low-Med

Nature of Impact	Impact	: Positive/Negative/ Neutral Impact	Reversibility	Extent	Severity	Duration	Consequence	Probability	Frequency	Likelihood	Significance	Mitigation Rating
Groundwater	Potential contamination through littering	Neg	Reversible	2	3	3	2,7	3	5	4	11	Med
DECOMMISSION	IING PHASE											
ACTIVITY:	SLOPING, LANDSCAPING AND REPLACEMENT OF TOPSOIL OVER DISTURBED AREA (FINAL REHABILITATION)											
Soils	Potential compaction of soils in neighbouring areas. Potential contamination through littering. Potential for loss of soil & damage to soil characteristics. Initial increased potential for loss of soils and soil erosion. Potential hydrocarbon contamination to soils.	Neg Reversible			3	4	2,7	3	5	4	11	Med
Soils	Soils replaced and ameliorated	Pos	Reversible	1	3	4	2,7	3	5	4	11	Med
Flora	Loss of biodiversity. Potential damage to vegetation in neighbouring areas. Alien invasive encroachment	Neg	Reversible	1	4	2	2,3	2	5	3,5	8	Low-Med
Flora	Area revegetated with indigenous plants	Pos	Reversible	1	2	1	1,3	3	5	4	5	Low-Med
Topography	Alteration of topography	Neg	Irreversible	1	2	5	2,7	2	5	3,5	9	Low-Med
Topography	Eradication of trenches and berms. Re-contouring of area for free surface water drainage. Eradication of stockpiles	Pos	Irreversible	1	2	5	2,7	2	5	3,5	9	Low-Med
Land Use	Veldt fire might seriously impact on surrounding land-use (livestock/irrigation of neighbouring farmers). Degrading of grazing potential for livestock farming	Neg	Reversible	1	2	2	1,7	3	5	4	7	Low-Med
Visual aspect	Improved aesthetics through rehabilitation	Pos	Reversible	2	1	3	2	2	5	3,5		Low-Med
Noise	Noise nuisance caused by machinery	Neg	Reversible	2	2	4	2,7	4	3	3,5		Low-Med
Air quality	Dust nuisance caused during landscaping activities	Neg	Reversible	2	2	4	2,7	4	5	4,5	12	
Air quality	 Emission Monitoring: The emissions generated by the processing activities must be continuously monitored, and addressed by the implementation of dust suppression methods. 	Neg	Reversible	1	2	1	1,3	5	5	5	7	Low-Med
Fauna	Reintroduction of fauna attracted to flora to the area	Pos	Reversible	1	2	4	2,3	3	5	4	9	Low-Med
Social & Safety	Health and safety risk posed by un-sloped areas	Neg	Reversible	1	3	4	2,7	3	3	3	8	Low-Med
Surface water	Potential silt-loading of drainage lines, downstream and surrounding water bodies. Potential hydrocarbon contamination which may reach downstream surface water bodies. Potential surface water contamination if leaks escape into the environment. Potential impact of mining activities on the runoff and infiltration of storm water.	Neg	Reversible	2	1	2	1,7	2	5	3,5	6	Low-Med

Nature of Impact	Impact	Positive/Negative/ Neutral Impact	Reversibility	Extent	Severity	Duration	Consequence	Probability	Frequency	Likelihood	Significance	Mitigation Rating
Surface water	Containment of dirty water. Improve response to issues relating to deterioration of surface water quality or quantity. free drainage resorted to area. Revegetation of disturbed areas reduces risk of silt loading on downstream water bodies. Large area of surface water runoff return to catchment	Pos	Reversible	3	3	2	2,7	5	1	3	8	Low-Med
Hazardous Waste	Contamination of area with hydrocarbons or hazardous waste materials	Neg	Reversible	1	3	4	2,7	3	5	4	11	Med
Groundwater	Potential hydrocarbon contamination leeching into the water table. Reduction of local groundwater. Potential contamination through littering leeching into the groundwater table	Neg	Reversible	2	3	2	2,3	2	5	3,5	8	Low-Med
Groundwater	Improve response to issues relating to deterioration of groundwater quality or quantity	Pos	Reversible	2	1	2	1,7	2	5	3,5	6	Low-Med
ACTIVITY: Applica	tion for Closure Certificate											

(1) Cumulative Impacts

Table 20: Cumulative Impact Assessment of Rugron Exploration Co Prospecting Right

Nature of Impact	Impact	Positive/Negative/ Neutral Impact	Reversibility	Extent	Severity	Duration	Consequence	Probability	Frequency	Likelihood	Significance	Mitigation Rating
CONSTRUCTION AND OPERATIONAL	CONSTRUCTION AND OPERATIONAL PHASES											
ACTIVITY: Utilization of haul and access roads within the prospecting right area												
SUB ACTIVITY: Truck and heavy machinery operations												
Traffic & Safety	Road degradation	Neg	Reversible	1	3	1	4.3	2	5	4	15.17	Med

Cumulative effects are caused by the accumulation and interaction of multiple stresses affecting the parts and the functions of ecosystems. Of particular concern is the knowledge that ecological system sometimes changes abruptly and unexpectedly in response to apparently small incremental stresses. For purposes of this report, cumulative impacts have been defined as **"the changes to the environment caused by an activity in combination with other past, present, and reasonably foreseeable human activities"**.

Generally, as the sites are in non-existence and no major additional environmental impacts are expected, the cumulative impacts will generally be of medium significance.

vi) Methodology used in determining and ranking the nature, significance, consequences, extent, duration and probability of potential environmental impacts and risks;

(Describe how the significance, probability, and duration of the aforesaid identified impacts that were identified through the consultation process was determined in order to decide the extent to which the initial site layout needs revision.)

A "significant impact" is defined as it is defined in the EIA Regulations (2014): "an impact that may have a notable effect on one or more aspects of the environment or may result non-compliance with accepted environmental quality standards, thresholds or targets and is determined through rating the positive and negative effects of an impact on the environment based on criteria such as by its duration, magnitude, intensity or probability of occurrence". The objective of this EIA methodology is to serve as framework for accurately evaluating impacts associated with current or proposed activities in the biophysical, social and socio-economical spheres. It aims to ensure that all legal requirements and environmental considerations are met in order to have a complete and integrated environmental framework for impact evaluations.

The process of determining impacts to be assessed is one of the most important parts of the environmental impact assessment process. It is of such high importance because the environmental impacts identified can and are often linked to the same impact stream.

In this method all impacts on the biophysical environment are assessed in terms of the overall integrity of ecosystems, habitats, populations and individuals affected. The Environmental Impact Assessment (EIA) 2014 Regulations promulgated in terms of Sections 24 (5), 24M and 44 of the National Environmental Management Act (NEMA) (Act No. 107 of 1998) [as amended] requires that all identified potential impacts associated with the proposed project be assessed in terms of their overall potential significance on the natural, social and economic environments.

The criteria identified in the EIA Regulations (2014) include the following:

- Nature of the impact;
- Extent of the impact;
- Duration of the impact;
- Probability of the impact occurring;
- Degree to which impact can be reversed;
- Degree to which impact may cause irreplaceable loss of resources;
- Degree to which the impact can be mitigated; and
- Cumulative impacts.



Greenmined Environmental has developed an impact assessment methodology (as defined below) whereby the significance of a potential impact is determined through the assessment of the relevant temporal and spatial scales determined of the extent, magnitude and duration criteria associated with a particular impact.

This method does not explicitly define each of the criteria but rather combines them and results in an indication of the overall significance.

DEFINITIONS AND CONCEPTS:

Environmental significance:

The concept of significance is at the core of impact identification, evaluation and decision-making. The concept remains largely undefined and there is no international consensus on a single definition. The following common elements are recognised from the various interpretations:

- Environmental significance is a value judgement;
- The degree of environmental significance depends on the nature of the impact;
- The importance is rated in terms of both biophysical and socio-economic values; and
- Determining significance involves the amount of change to the environment perceived to be acceptable to affected communities.

Significance can be differentiated into impact magnitude and impact significance. Impact magnitude is the measurable change (i.e. intensity, duration and likelihood). Impact significance is the value placed on the change by different affected parties (i.e. level of acceptability) (DEAT (2002) Impact Significance, Integrated Environmental Management, Information Series 5).

The concept of risk has two dimensions, namely the consequence of an event or set of circumstances, and the likelihood of particular consequences being realised (Environment Australia (1999) Environmental Risk Management).

(1) Methodology that will be used

(a) Nature of the impact

The nature of an impact can be defined as "a brief description of the impact being assessed, in terms of the proposed activity or project, including the socio-economic or environmental aspect affected by this impact".

(b) Extent of the impact

The extent of an impact can be defined as "a brief description of the spatial influence of the impact or the area that will be affected by the impact".



Table 21: Determining the extent of an impact

	Footprint	Only as far as the activity, such as footprint occurring within the total site area
EXTENT	Site	Only the site and/or 500m radius from the site will be affected
Extent or spatial	Local	Local area / district (neighbouring properties, transport routes and adjacent towns) is affected
influence of impact	Region	Entire region / province is affected
	National	Country is affected

(c) Severity of the impact

Severity relates to the nature of the event, aspect or impact to the environment and describes how severe the aspects impact on the biophysical and socio-economic environment.

Table 22: Rating of Severity

Type of criteria			Rating		
	1	2	3	4	5
Quantitative	0-20%	21-40%	41-60%	61-80%	81-100%
Qualitative	Insignificant / Non-harmful	Small / Potentially harmful	Significant/ Harmful	Great/ Very harmful	Disastrous Extremely harmful
Social/ Community response	Acceptable / I&AP satisfied	Slightly tolerable / Possible objections	Intolerable/ Sporadic complaints	Unacceptable / Widespread complaints	Totally unacceptable / Possible legal action
Irreversibility	Very low cost to mitigate/ High potential to mitigate impacts to level of insignificance/ Easily reversible	Low cost to mitigate	Substantial cost to mitigate/ Potential to mitigate impacts/ Potential to reverse impact	High cost to mitigate	Prohibitive cost to mitigate/ Little or no mechanism to mitigate impact Irreversible
Biophysical (Air quality, water quantity and quality, waste production, fauna and flora)	Insignificant change / deterioration or disturbance	Moderate change / deterioration or disturbance	Significant change / deterioration or disturbance	Very significant change / deterioration or disturbance	Disastrous change / deterioration or disturbance

(d) Duration of the impact

Duration refers to the amount of time that the environment will be affected by the event, risk or impact, if no intervention e.g. remedial action takes place.



Table 23: Rating of Duration

Rating		Description
1	Very Short Term	Up to three months (quarter) after construction
2	Short Term	Three months to one year after construction
3	Medium Term	One year to six years after construction
4	Long Term	Six to ten years after construction
5	Permanent	Beyond ten years after construction

(e) Probability of the impact occurring

The probability of an impact can be defined as "the estimated chance of the impact happening". Probability refers to how often the activity or aspect has an impact on the environment.

Table 24: Determining the probability of an impact

	1	Almost never / almost impossible	Impossible to occur (0 – 20% probability of occurring)							
	2	Very seldom / highly unlikely	Unlikely to occur (20 -40% probability of occurring)							
PROBABILITY	3	Infrequent / unlikely / seldom	May occur (40-60% chance of occurring)							
	4	Often / regularly / likely / possible	Likely to occur (60-80% chance of occurring)							
	5	Daily / highly likely / definitely	Will <i>certainly</i> occur (80-100% chance of occurring)							

(f) Degree to which impact can be reversed

The reversibility of an impact can be defined as "the ability of an impact to be changed from a state of affecting aspects to a state of not affecting aspects".

Table 25: Determining the reversibility of an impact

REVERSIBILITY	Reversible	Impacts can be reversed through the implementation of mitigation measures
REVERSIBILIT	Irreversible	Impacts are permanent and can't be reversed by the implementation of mitigation measures

(g) Determination of Likelihood



The irreplaceability (likelihood) of an impact can be defined as "the amount of resources that can/can't be replaced". The determination of likelihood is a combination of Duration and Probability. Each factor is assigned a rating of 1 to 5, as described below and in tables 6 and 7.

Overall Likelihood

Overall likelihood is calculated by adding the factors determined above and summarised below, and then dividing the sum by 2.

Example of calculating Overall Likelihood

Consequence	Rating
Duration	Example 4
Probability	Example 2
SUBTOTAL	6
TOTAL LIKELIHOOD (Subtotal divided by 2)	3

(h) Determination of Overall Environmental Significance:

The environmental significance assessment methodology is based on the following determination:

Environmental Significance = Overall Consequence X Overall Likelihood

The multiplication of overall consequence with overall likelihood will provide the environmental significance, which is a number that will then fall into a range of **LOW**, **LOW-MEDIUM**, **MEDIUM**, **MEDIUM-HIGH** or **HIGH**, as shown in the table below.

Significance or Risk	Low	Low-Medium	Medium	Medium-High	High
Overall Consequence					
X	1 - 4.9	5 - 9.9	10 - 14.9	15 – 19.9	20 - 25
Overall Likelihood					

Based on the above, the significance rating scale has been determined as follows:

High Of the highest order possible within the bounds of impacts which could occur. In the case of negative impacts, there would be no possible mitigation and / or remedial activity to offset the impact at the spatial or time scale for which it was predicted. In the case of positive impacts, there is no real alternative to achieving the benefit.

- Medium-High Impacts of a substantial order. In the case of negative impacts, mitigation and / or remedial activity would be feasible but difficult, expensive, time-consuming or some combination of these. In the case of positive impacts, other means of achieving this benefit would be feasible, but these would be more difficult, expensive, time-consuming or some combination of these.
- Medium Impact would be real but not substantial within the bounds of those, which could occur. In the case of negative impacts, mitigation and / or remedial activity would be both feasible and fairly easily possible, in case of positive impacts; other means of achieving these benefits would be about equal in time, cost and effort.
- Low-Medium Impact would be of a low order and with little real effect. In the case of negative impacts, mitigation and / or remedial activity would be either easily achieved of little would be required, or both. In case of positive impacts alternative means for achieving this benefit would likely be easier, cheaper, more effective, less time-consuming, or some combination of these.
- Low Impact would be negligible. In the case of negative impacts, almost no mitigation and or remedial activity would be needed, and any minor steps, which might be needed, would be easy, cheap and simple. In the case of positive impacts, alternative means would almost all likely be better, in one or a number of ways, than this means of achieving the benefit
- Insignificant There would be a no impact at all not even a very low impact on the system or any of its parts.

(i) Determination of Overall Consequence



Consequence analysis is a mixture of quantitative and qualitative information and the outcome can be positive or negative. Several factors can be used to determine consequence. For the purpose of determining the environmental significance in terms of consequence, the following factors were chosen: **Severity/Intensity, and Extent/Spatial Scale**. Each factor is assigned a rating of 1 to 5, as described in the tables above.

(j) Degree to which the impact can be mitigated

The degree to which an impact can be mitigated can be defined as "the effect of mitigation measures on the impact and its degree of effectiveness".

Table 26: Determining the mitigation rating of an impact

	MITIGATED	High	Impact 100% mitigated
MITIGATION	Degree impact	Medium	Impact >50% mitigated
RATING	can be mitigated	Low	Impact <50% mitigated
		LOW	impact <50% miligated

(k) Cumulative Impacts

The effect of cumulative impacts can be described as "the effect the combination of past, present and "reasonably foreseeable" future actions have on aspects".

Table 27: Determining the confidence rating of an impact



		Low	Minor cumulative effects
CUMULATIVE RATING	CUMULATIVE EFFECTS	Medium	Moderate cumulative effects
KATING		High	Significant cumulative effects

vii) The positive and negative impacts that the proposed activity (in terms of the initial site layout) and alternatives will have on the environment and the community that may be affected.

(Provide a discussion in terms of advantages and disadvantages of the initial site layout compared to alternative layout options to accommodate concerns raised by affected parties)

No alternatives sites where considered during this prospecting drilling. If drill sites where found unfeasible due to the natural environment, these drill sites will be relocated to a position possible with minimal impacts associated.

However, the applicant considered two activity alternatives during the planning phase of this project:

- 1. Temporary Infrastructure (Preferred Alternative) vs Permanent Temporary Infrastructure:
 - a. The use of temporary Infrastructure will entail the use of machinery that is either track-based or can be removed without difficulty. Temporary Infrastructure to be used in the prospecting mining method will entail some temporary offices, storage facility and chemical toilet, with servicing of vehicles and equipment being done off-site at the existing workshop on the applicant's farm.
 - i. **Positive Aspects**: The positive aspects associated with the use of temporary infrastructure firstly enable the applicant to move the temporary infrastructure within the boundaries of the prospecting mining area as prospecting mining of the mineral progresses. Secondly the decommissioning phase is facilitated as the removal of temporary infrastructure from the prospecting mining area during the rehabilitation of the site is easy and highly effective.
 - b. The use of permanent infrastructure will entail the construction of an office building with ablution facilities, and installation of a permanent vehicle service area.
 - i. The use of permanent Infrastructure will increase the impact of the proposed project on the environment as it will entail the establishment of more structures, lengthen the period required for rehabilitation as well as increase the rehabilitation amount as the permanent Infrastructure will either have to be decommissioned or be maintained after the closure of the site.
 - The construction of permanent Infrastructure at the site will also increase the visual impact of the proposed project on the surrounding environment and additional mitigation measures will have to be implemented to address the impact.



In the light of the above the use of temporary Infrastructure is deemed to be the most viable preferred alternative.

No-go Alternative:

The 'No Go' option for development was considered. However, this was adjudged to not be the best land-use option for the following reasons: The grazing value of the land is at present considered to be extremely low due to the high level of disturbance, resulting in the area being characterized by non-palatable grasses and low biomass.

The proposed rehabilitation of the area that includes:

- The preservation of the topsoil to cover disturbed areas;
- Implementation of measures to monitor the natural establishment of plants growth and to re-vegetate with representative seed mixes in the case of poor plant establishment;
- The proposed program to combat invader weeds on a regular base; and
- Will ensure that the land use will remain almost the same when prospecting operations cease.

The no-go alternative entails no change to the status quo and is therefore a real alternative that needs to be considered. The 'No Go' option for development was considered. However, this was adjudged to not be the best land-use option for the following reasons: The grazing value of the land is at present considered to be extremely low due to the high level of disturbance, resulting in the area being characterized by non-palatable grasses and low biomass.

The no-go alternative was not deemed to be the preferred alternative as:

- The applicant will not be able to supply in the demand for iron ore in the vicinity;
- The application, if approved, would allow the applicant to utilize the available iron ore as well as provide employment opportunities to local employees. Should the no-go alternative be followed these opportunities will be lost to the applicant, potential employees and clients; and
- The applicant will not be able to diversify the income of the property.

Not proceeding with the proposed operation will entail that a mineral which if mined will contribute towards the local and provincial social and economic structures of the area, will not be mined, and that this opportunity will be lost.

It is important to note that as previously discussed, that execution of the prospecting operation will not leave the land unproductive, so that the proposed prospecting operation can be considered to be a sustainable land-use option for the area. If the prospecting project does not go ahead the farm will be used for cultivating grazing and mixed farming. This is also the current use of the land in question.

Positive Impacts:

- The prospecting site offers the mineral sought after;
- The site is located within neighbouring sand mines, and will minimally affect the community with regards to dust and noise;



- The prospecting area can be reached by an existing farm access roads. No new road infrastructure need to be constructed;
- Due to the small size of the activity and the remote location of the prospecting area the potential impacts on the surrounding environment, associated with prospecting is deemed to be of low significance; and
- No residual waste as a result of the prospecting activity will be produced that needs to be treated on site. Any general waste that may be produced on-site will be contained in sealed refuse bins to be transported to the local municipal landfill site (Driefontein/Hotazel / Kuruman). The amount of hazardous waste to be produced at the site will be minimal and will mainly be as a result of accidental leakage. Contaminated soil will be removed to the depth of the spillage and contained in sealed bins until removed from site by a hazardous waste handling contractor to be disposed of at a registered hazardous waste handling site.

Negative Impacts:

- Due to the remote location of the prospecting area very little negative impacts on the community could be identified that were deemed to be of significant importance. The dust and noise impacts that may emanate from the prospecting area during the operational phase could have a negative impact on the surrounding community if the mitigation measures proposed in this document is not implemented and managed on-site; and
- Negative impacts with regard to the environment include potential contamination of the area due to spillage of hydrocarbon products.

The land is currently under cultivated grazing and mixed farming.

viii) The possible mitigation measures that could be applied and the level of risk.

(With regard to the issues and concerns raised by affected parties provide a list of the issues raised and an assessment/discussion of the mitigation or site layout alternatives available to accommodate or address their concerns, together with an assessment of the impacts or risks associated with the mitigation or alternatives considered)

Visual Mitigation:

The risk of the proposed mining activity having a negative impact on the aesthetic quality of the surrounding environment can be reduced to a low – medium risk through the implementation of the mitigation measures listed below:

- The site needs to have a neat appearance and be kept in good condition at all times.
- Upon closure the site needs to be rehabilitated to insure that the visual impact on the aesthetic value of the area is kept to a minimum.

Dust Handling:

The risk of dust, generated from the proposed prospecting activity, having a negative impact on the surrounding environment can be reduced to being low through the implementation of the mitigation measures listed below:

- The liberation of dust into the surrounding environment must be effectively controlled by the use of, inter alia, water spraying and/or other dust-allaying agents.
- The site manager must ensure continuous assessment of all dust suppression equipment to confirm its effectiveness in addressing dust suppression.
- Speed on the access roads must be limited to 40km/h to prevent the generation of excess dust.
- All roads will be sprayed with water or an environmental friendly dust-allaying agent that contained PCB's (e.g. DAS products/ Pro/base) at regular intervals to ensure that dust is adequately suppressed in the prospecting of roads.
- All disturbed or exposed areas will be re-vegetated as soon as possible during the prospecting to prevent any dust source from being created.
- A fall out and nuisance dust monitoring programme could be submitted to the principle inspector of mines (DMR-Northern Cape) on an annual basis if required. If any complaint is received form the public or state department regarding dust levels, the fall-out and nuisance dust levels will again be monitored at prescribed monitoring points. The result will then be compiled into monthly reports and forwarded to the Director-Occupational Hygiene.
- Fallout dust will be monitored via a fallout dust bucket system on the boundaries of the prospecting area.

Noise Handling:

The risk of noise, generated from the proposed mining activity, having a negative impact on the surrounding environment can be reduced to being low-medium through the implementation of the mitigation measures listed below:

- The applicant must ensure that employees and staff conduct themselves in an acceptable manner while on site, both during work hours and after hours.
- No loud music may be permitted at the mining area.
- All mining vehicles must be equipped with silencers and maintained in a road worthy condition in terms of the Road Transport Act.

Management of weed or invader plants:

The risk of weeds or invader plants invading the disturbed area can be reduced to being low through the implementation of the mitigation measures listed below:

- A weed and invader plant control management plan must be implemented at the site to ensure eradication of all listed invader plants in terms of the National Environmental Biodiversity Act [NEMBA] (Act No. 10 of 2004) Alien and Invasive Species Regulation GNR 598 and 599 of 2014 Species regarded as need to be eradicated from the site on final closure.
- Management must take responsibility to control declared invader or exotic species on the rehabilitated areas. The following control methods can be used:
 - "The plants can be uprooted, felled or cut off and can be destroyed completely."

- "The plants can be treated with an herbicide that is registered for use in connection therewith and in accordance with the directions for the use of such an herbicide."
- The temporary topsoil stockpiles need to be kept free of weeds.

Storm water Handling:

The risk of contamination through dirty storm water escaping from work areas, or erosion or loss of stockpiled topsoil caused due to uncontrolled storm water flowing through the prospecting area can be reduced to being low through the implementation of the mitigation measures listed below:

- Storm water must be diverted around the topsoil heaps, and access roads to prevent erosion and loss of material.
- Prospecting must be conducted only in accordance with the Best Practice Guideline for small scale mining that relates to storm water management, erosion and sediment control and waste management, developed by the Department of Water and Sanitation (DWS), and any other conditions which that Department may impose:
- Runoff water should be diverted around the site areas with trenches and contour structures to prevent erosion of the work areas.
- Clean water (e.g. rainwater) must be kept clean and be routed to a natural watercourse by a system separate from the dirty water system. You must prevent clean water from running or spilling into dirty water systems.
- Dirty water must be collected and contained in a system separate from the clean water system.
- Dirty water must be prevented from spilling or seeping into clean water systems.
- The storm water management plan must apply for the entire life cycle of the mining activity and over different hydrological cycles (rainfall patterns).
- The statutory requirements of various regulatory agencies and the interests of stakeholders must be considered and incorporated into the management plan.

Handling of Hazardous Materials and Substances:

- All hazardous materials or substances should be stored in a closed storage facility with an impermeable floor.
- The storage area should meet the following conditions:
 - The storage area should be constructed on a level area to prevent offsite migration of any spilled product.
 - The floor of the storage area should be impermeable to prevent seepage of spilled products into the ground or ground water.
 - The storage area should be out of the 1:100-year flood line or further than 100m from the edge of a watercourse, whichever is greatest.
 - The facility should be such that access to the materials/substances can only take place with the prior notification of an appropriate staff member.



- All fuel storage tanks should have secondary containment in the form of an impermeable bund wall and base within which the tanks sits, raised above the floor, on plinths. This bund capacity should be sufficient to contain 110% of the tank's maximum capacity.
- The distance and height of the bund wall relative to that of the tank should also be taken into consideration to ensure that any spillage does not result in oil spouting beyond the confines of the bund.
- The site manager should establish a formal inspection routine to check all equipment in the bund area, as well as the bund area itself for malfunctions or leakages. The bund area should be inspected at least weekly and any accumulated rainwater removed. All valves and outlets should be checked to ensure that they are intact and closed securely.
- The bund base must slope towards a rainwater sump of sufficient size.
- Contaminated water may not be allowed to mix with clean water, and contained until it can be collected by a registered hazardous waste handling contractor or be disposed of at a registered hazardous waste handling facility.
- Drip trays should be available to be place underneath all stationary equipment or vehicles.
- The layer of material at the vehicle service area should be removed and if contaminated with hazardous substances such as hydrocarbons should be disposed of as hazardous waste by an appropriately qualified waste handling contractor. The compacted areas should be ripped and the topsoil returned over the area.
- The site should be cleared of all hazardous substances once decommissioning has been completed and should be disposed of by an appropriately qualified waste handling contractor.

Waste Management:

The risk of waste generation having a negative impact on the surrounding environment can be reduced to being low through the implementation of the mitigation measures listed below:

- No waste stockpile area may be established outside the boundaries of the mining area.
- Vehicle maintenance may only take place within the service bay area of the off-site workshop.
- The diesel bowser needs to be equipped with a drip tray at all times. Drip trays have to be used during each and every refuelling event.
- The nozzle of the bowser needs to rest in a sleeve to prevent dripping after refuelling.
- Site management must ensure drip trays are cleaned after each use. No dirty drip trays may be used on site.
- Any effluents containing oil, grease or other industrial substances must be collected in a suitable receptacle and removed from the site, either for resale or for appropriate disposal at a recognised facility.
- Spills must be cleaned up immediately to the satisfaction of the Regional Manager by removing the spillage together with the polluted soil and by disposing it at a recognised facility. Proof should be filed.
- Suitable covered receptacles should be available at all times and conveniently placed for the disposal of waste.



- Non-biodegradable refuse such as glass bottles, plastic bags, metal scrap, etc, should be stored in a container with a closable lid at a collecting point and collected on a regular basis and disposed of at a recognised landfill site. Specific precautions should be taken to prevent refuse from being dumped on or in the vicinity of the mine area.
- Biodegradable refuse generated should be handled as indicated above.
- Water from the wash bay should drain into the oil sump from where it should be removed by an approved contractor.
- Drip trays should be available to be place underneath all stationary equipment or vehicles.
- Waste material of any description, including receptacles, scrap, rubble and tyres, should be removed entirely from the mining area and disposed of at a recognized landfill facility once decommissioning has been completed. It will not be permitted to be buried or burned on the site.

Management of Health and Safety Risks:

The health and safety risk, posed by the proposed prospecting activity can be reduced to being low through the implementation of the mitigation measures listed below:

- Workers must have access to the correct personal protection equipment (PPE) as required by law.
- All operations must comply with the Occupational Health and Safety Act.

Protection of fauna and flora:

The risk on the fauna and flora of the footprint area as well as the surrounding environment, as a result of the proposed mining activity, can be reduced to being low through the implementation of the mitigation measures listed below:

- The site manager should ensure that no fauna is caught, killed, harmed, sold or played with.
- Workers should be instructed to report any animals that may be trapped in the working area.
- No snares may be set or nests raided for eggs or young.
- No plants or trees may be removed without the approval of the ECO.
- Clearing of vegetation has to be restricted to the smallest possible area.

Management of Access Roads:

The risk on the condition of the roads, as a result of the proposed prospecting activities, can be reduced to being low-medium through the implementation of the mitigation measures listed below:

- Storm water should be diverted around the access roads to prevent erosion.
- Erosion of access road: Vehicular movement must be restricted to existing access routes to prevent crisscrossing of tracks through undisturbed areas. Rutting and erosion of the access road caused as a result of the mining activity should be repaired by the applicant.
- On completion of prospecting operations, the surface of these areas, if compacted due to hauling and dumping operations, should be scarified to a depth of at least 300 mm and graded to an even surface condition and the previously stored topsoil should be returned to its original depth over the area.



Topsoil Handling:

The risk of loss of topsoil can be reduced to being low through the implementation of the mitigation measures listed below:

- Where applicable the first 300 mm of topsoil should be removed in strips and stored along the boundary of the mining area. Stockpiling of topsoil must be done to protect it from erosion, mixing with overburden or other material. The topsoil must be used to cover the rehabilitated area and improve the establishment of natural vegetation.
- The temporary topsoil stockpiles should be kept free of weeds.
- Topsoil stockpiles should be placed on a levelled area and measures should be implemented to safeguard the piles from being washed away in the event of heavy rains/storm water.
- Topsoil heaps should not exceed 1.5 m in order to preserve micro-organisms within the topsoil, which can be lost due to compaction and lack of oxygen.
- Should natural vegetation not establish on the heaps within 6 months of stockpiling it should be planted with an indigenous grass species.
- Storm- and runoff water should be diverted around the topsoil stockpiles and access roads to prevent erosion.

ix) Motivation where no alternative sites were considered.

Not applicable.

x) Statement motivating the alternative development location within the overall site.

(Provide a statement motivating the final site layout that is proposed)

Rugron Exploration Co (Pty) Ltd identified the need for iron ore in the area. The prospecting right application area of (±36976.6936 (Ha)) within the boundaries of the farms Rugby No. 43, Padstock No. 50, Rhokana No. 61, Magonat No. 507, Olney No. 44, Neven No. 45 and Holmby No. 49, which falls in the Motshaweng Local Municipality, Kgalagadi District Municipality, Kuruman Magisterial District, Northern Cape Province, for iron ore. Due to the remote location of the excavation area the potential impacts on the surrounding environment, associated with prospecting drilling, is deemed to be of low significance. It is proposed that all prospecting drilling related temporary infrastructure will be contained within the boundary of the prospecting mining area.



i) Full description of the process undertaken to identify, assess and rank the impacts and risks the activity will impose on the preferred site (In respect of the final site layout plan) through the life of the activity.

(Including (i) a description of all environmental issues and risks that were identified during the environmental impact assessment process and (ii) an assessment of the significance of each issue and risk and an indication of the extent to which the issue and risk could be avoided or addressed by the adoption of mitigation measures)

During the impact assessment process the following potential impacts were identified of each main activity in each phase. An initial significance rating (listed under v) *Impacts and Risks Identified*) was determined for each potential impact should the mitigation measures proposed in this document not be implemented on-site. The impact assessment process then continued in identifying mitigation measures to address the impact that the proposed prospecting activity may have on the surrounding environment.

The significance rating was again determined for each impact using the methodology as explained under *vi*) *Methodology Used in Determining and Ranking the Significance*. The impact ratings listed below was determined for each impact <u>after</u> bringing the proposed mitigation measures into consideration and therefore represents the final layout/activity proposal.



Table 28: Impact Assessment of Rugron Exploration Co (Pty) Ltd Prospecting Right

SITE ESTABLISHM	Impact MENT PHASE/ CONSTRUCTION PHASE SITE VISITS BY VARIOUS SPECIALIST	Positive/Negative/ Neutral Impact	Reversibility	Mitigation	Extent	Severity	Duration	Consequence	Probability	Frequency	Likelihood	Significance	Mitigation Rating
	Dust Generation	Neg	Reversible	Dust Handling: • The liberation of dust into the surrounding environment must be effectively controlled by the use of, inter alia, water spraying and/or other dust-allaying agents. • During periods of high wind spells, the stockpiles must be dampened to control dust emission. • The site manager must ensure continuous assessment of all dust suppression equipment to confirm its effectiveness in addressing dust suppression. • Speed on the access roads must be limited to 40km/h to prevent the generation of excess dust. All contractors will enforce speed limits. • Gravel roads must be sprayed with water or an environmentally friendly dust-allaying agent that contains no PCB's (e.g. DAS products) if dust is generated above acceptable limits. Roads will be sprayed with water regularly ,especially during times of high dust generation.		1	3	2	5	3	4	8	Low-Med
Air Quality	Emissions	Neg	Reversible	Emission Handling: All vehicles will be regularly services to ensure they are in proper working condition and to reduce risk of excessive emissions.	1	1	1	1	5	3	4	4	Low
	Loss and disturbance to surface archaeological sites	Neg	Irreversible	Should artefacts or archaeological items be observed, then all activity should cease immediately, the area marked off and a specialists consulted prior to any further activity. Should graves be observed on site during activity progress then all activity should be ceased and the area demarcated as a no-go zone. A specialists will need to be consulted and responsible action considered, whether grave relocation or ceasing activity		1	5	2,3	5	1	3	7	Low-Med
cultural sites	Potential disruption to grave sites	J	Irreversible	Should artefacts or archaeological items be observed, then all activity should cease immediately, the area marked off and a specialists consulted prior to any further activity. Should graves be observed on site during activity progress then all activity should be ceased and the area demarcated as a no-go zone. A specialists will need to be consulted and responsible action considered, whether grave relocation or ceasing activity		1	5	2,3		1	3		Low-Med
	Potential hydrocarbon contamination from leeching into the water table	Neg	Reversible	Truck, machinery and equipment will be regularly serviced to reduce risk of leaks. Any leakages should be reported and treated immediately in a reputable manner. For large spills Hazmat will called in.	2	2	2	2	2	2	2	4	Low



Nature of Impact	Impact	Positive/Negative/ Neutral Impact	Reversibility	Mitigation	Extent	Severity	Duration	Consequence	Probability	Frequency	Likelihood	Significance	Mitigation Rating
Fauna	loss of food, nest sites and refugia	Neg	Reversible	Inform staff, contractors and visitors to not harm fauna in the area. Consider the use of bird flappers and balls on the power lines to reduce risk of birds colliding with power lines. Relocate larger animals with the aid of specialists. Ensure relevant permits are in place. Utilize directional lighting and use yellow and orange lighting where possible to reduce impacts on insects. Waste generated on site should be recycled as far as possible and sold/ given to interested contractors. Recycled waste should not be stored on site for excessive periods to reduced risk of environmental contamination. Refuse bins will be placed around site to collect all non-recycle waste for disposal at the municipality. Conduct annual surveys to monitor faunal biodiversity. Negative impact on fauna that may enter the area: • The site manager must ensure that no fauna is caught, killed, harmed, sold or played with. • Workers must be instructed to report any animals that may be trapped in the working area. • No snares may be set or nests raided for eggs or young.	1	2		2,7	2	5	3,5	9	Low-Med
Fauna	Potential damage to or destruction of sensitive faunal habitats: Pans & Watering Points	Neg	Reversible	Inform staff, contractors and visitors to not harm fauna in the area. Consider the use of bird flappers and balls on the power lines to reduce risk of birds colliding with power lines. Relocate larger animals with the aid of specialists. Ensure relevant permits are in place. Utilize directional lighting and use yellow and orange lighting where possible to reduce impacts on insects. Waste generated on site should be recycled as far as possible and sold/ given to interested contractors. Recycled waste should not be stored on site for excessive periods to reduced risk of environmental contamination. Refuse bins will be placed around site to collect all non-recycle waste for disposal at the municipality. Conduct annual surveys to monitor faunal biodiversity. Negative impact on fauna that may enter the area: • The site manager must ensure that no fauna is caught, killed, harmed, sold or played with. • Workers must be instructed to report any animals that may be trapped in the working area. • No snares may be set or nests raided for eggs or young.	1	2	3	2	2	3	2,5	5	Low-Med
Flora	Loss of biodiversity.	Neg	Reversible	All vehicles will be regularly serviced to ensure they are in proper working condition and to reduce risk of leaks. All leaks will be cleaned up immediately using an absorbent material.	1	2	3	2	2	2	2	4	Low
Noise	Increased noise levels	Neg	Reversible	Noise Handling: The applicant must ensure that employees and staff conduct themselves in an acceptable manner while on site. No No loud music may be permitted at the processing area. All project-associated vehicles must be equipped with silencers and maintained in a road worthy condition in terms of the Road Transport Act. Trucks, machinery and equipment will be regularly serviced to ensure acceptable noise levels are not exceeded. Point Point	1	2	1	1,3	1	3	2	3	Low



Nature of Impact	Impact	Positive/Negative/ Neutral Impact	Reversibility	Mitigation sources will be enclosed where possible. Silencers will be utilized where possible. Screens will be considered if I&AP complaints are received.	Extent	Severity	Duration	Consequence	Probability	Frequency	Likelihood	Significance	Mitigation Rating
Soils	Potential compaction of soils in neighbouring areas. Potential contamination through littering. Potential for loss of soil & damage to soil characteristics. Initial increased potential for loss of soils and soil erosion. Potential hydrocarbon contamination	Neg	Reversible	Activity should be limited to area of disturbance. Where required the compacted soils should be disked to an adequate depth and re-vegetated with indigenous plants. Waste generated on site should be recycled as far as possible and sold/ given to interested contractors. Recycled waste should not be stored on site for excessive periods to reduced risk of environmental contamination. Refuse bins will be placed around site to collect all non-recycle waste for disposal at the municipality. Vegetate rehabilitated area as soon as possible. Vegetable berms and stockpiles. Activity should be limited to area of disturbance. Where required the compacted soils should be disked to an adequate depth and re-vegetated with indigenous plants. Re-vegetate any bare soil immediately. Inspect, especially after first heavy rain falls to ensure adequate surface water drainage. Truck, machinery and equipment will be regularly serviced to reduce risk of leaks. Any leakages should be reported and treated immediately in a reputable manner. For large spills Hazmat will called in. Loss of topsoil due to incorrect storm water management • Storm water must be diverted around the topsoil heaps, processing and stockpiles areas to prevent erosion. • Topsoil heaps must be stockpiled along the northerm and western boundaries of the study area to divert runoff water away from the processing area. Site management must weekly monitor the stockpiles and should any signs of erosion become apparent soil erosion protection measures must be implemented. • The effectiveness of the storm water infrastructure needs to be continuously monitored. • The activity must be conducted and cortoin away from the processing area. Site management control and waste management, erosion and sediment control and waste management, developed by the Department of Water and Sanitation (DWS), and any other conditions which that Department of Mineral Resources may impose: o Clean water must be collected and contained in a system separate from the clean water systems. o Dirty wat	1	2	1	1	1	1	1	1	Low



Nature of Impact	Impact	Positive/Negative/ Neutral Impact	Reversibility	Mitigation	Extent	Severity	Duration	Consequence	Probability	Frequency	Likelihood	Significance	Mitigation Rating
				o The statutory requirements of various regulatory agencies and the interests of stakeholders must be considered and incorporated into the storm water management.									
Sensitive Landscape	Potential for damage or destruction of sensitive faunal habitats: Pans and watering points	Neg	Reversible	Ensure clean and dirty water separation and storm water management systems are established on site prior to construction place. All hydrocarbons will be stored in mobile bunded containers fitted with taps. Bunded area will have adequate capacity to capacity to contain leaks. Large leaks will be cleared by reputable oil recycling company. Inspect area for erosion and pooling and rehabilitate if necessary. Continue with surface water monitoring. Ensure water management facilities are operating adequately. Clean out silt build up over dry season. Truck, machinery and equipment will be regularly serviced to reduce risk of leaks. Any leakages should be reported and	3	3	1	2,3	2	2	2	5	Low-Med



Nature of Impact	Impact	Positive/Negative/ Neutral Impact	Reversibility	Mitigation	Extent	Severity	Duration	Consequence	Probability	Frequency	Likelihood	Significance	Mitigation Rating
				treated immediately in a reputable manner. For large spills Hazmat will called in. Pans will be placed under potential leak sites. Any leakages should be reported and treated as per the emergency response plan.									
Surface Water	Potential hydro carbonation contamination form leaks or spills which may reach downstream surface water bodies	Neg	Reversible	Ensure clean and dirty water separation and storm water management systems are established on site prior to construction taking place. All hydrocarbons will be stored in mobile bunded containers fitted with taps. Bunded area will have adequate capacity to capacity to contain leaks. Large leaks will be cleared by reputable oil recycling company. Inspect area for erosion and pooling and rehabilitate if necessary. Continue with surface water monitoring. Ensure water management facilities are operating adequately. Clean out silt build up over dry season. Truck, machinery and equipment will be regularly serviced to reduce risk of leaks. Any leakages should be reported and treated immediately in a reputable manner. For large spills Hazmat will called in. Pans will be placed under potential leak sites. Any leakages should be reported and treated as per the emergency response plan.	3	3	1	2,3		5	3,5		Low-Med
Traffic and Safety	Road degradation. Increased potential for road incidences Potential distraction to road users	Neg	Reversible	All intersections with main tarred roads will be clearly signposted. drivers will be enforced to keep to set speed limits. Trucks will be road-worthy condition. A fund will be set aside to maintain the serviceability of the road verge where the trucks approach or depart from the main road. Ensure directional floodlights are utilized that focus light on the necessary areas and reduce light pollution to surrounding environment.	1	2	1	1,3	2	5	3,5	5	Low-Med
ACTIVITY:	DEMARCATION OF SITE WITH VISIBLE BE	ACON	-										
	No impact could be identified other than the beacons being outside the boundaries of the approved processing area.	Neg	Reversible	Demarcation of the site will ensure that all employees are aware of the boundaries of the processing area and that work stay within approved area.									Low
ACTIVITY:	ESTABLISHMENT OF TEMPORARY BUILD	INGS A	ND INFRASTR	UCTURE WITHIN BOUNDARIES OF SITE.									
	If the infrastructure is established within the boundaries of the approved mining area, no impact could be identified.	Neg		None.									Low
Social & Safety	Influx of unsuccessful job seekers which may informally settle in area.	Neg	Reversible	Ensure advertising is limited to local and regional areas, and only specifically advertise for Jobs nationally if skills are not available. Ensure that all power-related structures are adequately marked with relevant signs and warnings and fenced off.	1	2	5	2,7	2	5	3,5	9	Low-Med



Nature of Impact	Impact	Positive/Negative/ Neutral Impact	Reversibility	Mitigation	Extent	Severity	Duration	Consequence	Probability	Frequency	Likelihood	Significance	Mitigation Rating
	Potential danger to surrounding communities												
Hazardous Waste	Contamination of area with hydrocarbons or hazardous waste materials	Neg	Reversible	Contamination of surface or groundwater due to hazardous spills not cleaned • Regular vehicle maintenance may only take place at the workshop on site. If emergency repairs are needed on equipment not able to move to the workshop, drip trays must be present. All waste products must be disposed of in a 200 litter closed container/bin to be removed from the emergency service area to the formal workshop in order to ensure proper disposal • Any effluents containing oil, grease or other industrial substances must be collected in a suitable receptacle and removed from the site, either for resale or for appropriate disposal at a recognized facility • Spills must be cleaned up immediately to the satisfaction of the Regional Manager of DMR by removing the spillage together with the polluted soil and by disposing it at a recognized facility. Proof must be filed • Non-biodegradable refuse such as glass bottles, plastic bags, metal scrap, etc., must be stored in a container with a closable lid at a collecting point, collected on a weekly basis, and disposed of at a recognized landfill site. Specific precautions must be taken to prevent refuse from being dumped on or near the processing area • Biodegradable refuse generated must be handled as indicated above.		3	4	2,7	2	5	3,5	9	Low-Med
Geology	Disturbance of geological strata	Neg	Irreversible	None.	1	3	5	3	5	5	5	15	Med-High

Nature of Impact	Impact	Positive/Negative/ Neutral Impact	Ř	Mitigation	Extent	Severity	Duration	Consequence	Probability	Frequency	Likelihood	Significance	Mitigation Rating
Soils	Potential compaction of soils in neighbouring areas. Potential contamination through littering. Potential for loss of soil & damage to soil characteristics. Initial increased potential for loss of soils and soil erosion. Potential hydrocarbon contamination to soils.	Neg	Reversible	Activity should be limited to area of disturbance. Where required the compacted soils should be disked to an adequate depth and re-vegetated with indigenous plants. Waste generated on site should be recycled as far as possible and sold/ given to interested contractors. Recycled waste should not be stored on site to collect all non-recycle waste for disposal at the municipality. Vegetate rehabilitated area as soon as possible. Vegetable berms and stockpiles. Activity should be limited to area of disturbance. Where required the compacted soils should be disked to an adequate depth and re-vegetated with indigenous plants. Re-vegetate any bare soil immediately. Inspect, especially after first heavy rain falls to ensure adequate surface water drainage. Truck, machinery and equipment will be regularly serviced to reduce risk of leaks. Any leakages should be reported and treated immediately in a reputable manner. For large spills Hazmat will called in. Loss of topsoil due to incorrect storm water management estorem vary from the processing area. Site management must weekly monitor the stockpile area to divert runoff water away from the processing area. Site management must weekly monitor the stockpiles and should any signs of erosion become apparent soil erosion protection measures must be continuously monitored. • The effectiveness of the storm water infrastructure needs to be continuously monitored. • The effectiveness of the storm water due to a natural waterourse by a system separate from the direct and be routed and be routed to a natural waterourse by a system separate from the direct and be conditions which that Department of Mineral Resources may impose: o Clean water (e.g. rainwater) must be kept clean and be routed to a natural waterourse by a system separate from the dirty water system. So Dirty water must be collected and contained in a system separate from the clean water system. o Dirty water must be torma of the entire life cycle of the site and over different hydrological cycles (rainfall patterns).	1	3	4	2,7	2	4	3		Low-Med
Flora	Loss of biodiversity. Potential damage to vegetation in neighbouring areas. Alien invasive encroachment	Neg	Reversible	Ensurepermitsareobtainedtoremoveprotectedspecies.Relocateallprotectedspecieswithaidofspecialists.Onlyremovespecies inareasdesignatedforactivityanddonotdisturbsurroundingareas.Planactivitiescarefullysothatonlyvegetationthatneedstobeimpactedisimpacted.Incorporateherbaceousvegetationintosoilstockpilestomaintainaseedbank.	1	4	2	2,3	2	3	2,5	6	Low-Med



Mature of large t	Incoment	_			_				_	_			
Nature of Impact	Impact	^o ositive/Negative/ Veutral Impact	Reversibility	Mitigation	Extent	Severity	Duration	Consequence	Probability	-requency	-ikelihood	Significance	Mitigation Rating
Topography Land Use	Alteration of topography Veldt fire might seriously impact on surrounding land-use (livestock/irrigation of	Neg	Irreversible Reversible	Limit activity to area of disturbance and revegetated impacted areas as soon as possible. Eradicate and control all alien invasive species on site. Rehabilitate and revegetated all areas where alien invasive species were removed. Management of weed- or invader plants: • A weed and invader plant management plan must be implemented at the site to ensure eradication of all listed invader plants in terms of the National Environmental Biodiversity Act [NEMBA] (Act No. 10 of 2004) Alien and Invasive Species Regulation GNR 598 and 599 of 2014. • Management must take responsibility to control declared invader or exotic species on the habilitated areas. The following control methods can be used: o "The plants can be uprooted, felled or cut off and can be destroyed completely." o "The plants can be treated with an herbicide that is registered for use in connection therewith and in accordance with the directions for the use of such an herbicide." • The temporary topsoil stockpiles needs to be kept free of weeds. Keep mining in footprint Precautionary measures such as fire breaks would be taken into account and the company will join the local FPA. Should it be found that after mining operation have ceased, that the natural vegetation of the area is unacceptable, the	1	222	52	2,7 1,7		3	2,5	7 5	Low-Med Low-Med
	neighbouring farmers). Degrading of grazing potential for livestock farming			area would be re-vegetated with an indigenous s grass seed mix.									
Visual aspect	Deterioration in visual aesthetics of the area	Neg	Reversible	Visual Mitigation: • The site must have a neat appearance and be kept in good condition at all times. • The height of the stockpiles must be controlled to manage the visual impact on the surrounding environment. • Upon rehabilitation of the processing area all infrastructure must be removed and the area must be returned to its prior status. Screens will be considered if I&AP complaints are received. Directional lighting and soft lighting will be utilized to ensure that only areas required to be lit are lit. screens will be considered if I&AP complains are received. Waste generated on site should be recycled as far as possible and sold/given to interested contractors. Recyclable waste should not be stored on site for excessive periods to reduced risk of environmental contamination. Refuse bins will be placed around site to collect all non-recyclable waste for disposal at the municipality.		1	3	2	2	3	2,5	5	Low-Med
Archaeological & cultural sites	Loss of and disturbance to surface archaeological sites	Neg	Irreversible	Should artefacts or archaeological items be observed, then all activity should cease immediately, the area marked off and a specialists consulted prior to any further activity.	1	5	5	3,7	1	3	2	7	Low-Med



Nature of Impact	Impact	Positive/Negative/ Neutral Impact	Reversibility	Mitigation	Extent	Severity	Duration	Consequence	Probability	Frequency	Likelihood	Significance	Mitigation Rating
Noise	Noise nuisance caused by machinery stripping and stockpiling the topsoil.	Neg	Reversible	Noise Handling: The applicant must ensure that employees and staff conduct themselves in an acceptable manner while on site. No No loud music may be permitted at the processing area. All project-associated vehicles must be equipped with silencers and maintained in a road worthy condition in terms of the Road Transport Act. Trucks, machinery and equipment will be regularly serviced to ensure acceptable noise levels are not exceeded. Point sources will be enclosed where possible. Silencers will be utilized where possible. Screens will be considered if I&AP complaints are received.	1	1	3	1,7	2	3	2,5	4	Low
Air quality	Dust nuisance caused by the disturbance of soil.	Neg	Reversible	Dust Handling: • The liberation of dust into the surrounding environment must be effectively controlled by the use of, inter alia, water spraying and/or other dust-allaying agents. • During periods of high wind spells, the stockpiles must be dampened to control dust emission. • The site manager must ensure continuous assessment of all dust suppression equipment to confirm its effectiveness in addressing dust suppression. • Speed on the access roads must be limited to 40km/h to prevent the generation of excess dust. All contractors will enforce speed limits. • Gravel roads must be sprayed with water or an environmentally friendly dust-allaying agent that contains no PCB's (e.g. DAS products) if dust is generated above acceptable limits. Roads will be sprayed with water regularly ,especially during times of high dust generation.	2	2	1	1,7	2	3	2,5	4	Low
Air quality	Emissions caused by vehicles and equipment	Neg	Reversible	Emission All vehicles will be regularly services to ensure they are in proper working condition and to reduce risk of excessive emissions.	2	2	1	1,7	2	3	2,5	4	Low
Fauna	Alienation of animals from the area. Potential risk to avifauna. Potential harm through littering. Loss of food, nest sites and refugia Hindrance to nocturnal animals and change in behaviour of nocturnal prey and predators. New habitat available to fauna in the area and reduced activity should result in influx of animals to the area.	Neg	Reversible	Inform staff, contractors and visitors to not harm fauna in the area. Consider the use of bird flappers and balls on the power lines to reduce risk of birds colliding with power lines. Relocate larger animals with the aid of specialists. Ensure relevant permits are in place. Utilize directional lighting and use yellow and orange lighting where possible to reduce impacts on insects. Waste generated on site should be recycled as far as possible and sold/ given to interested contractors. Recycled waste should not be stored on site for excessive periods to reduced risk of environmental contamination. Refuse bins will be placed around site to collect all non-recycle waste for disposal at the municipality. Conduct annual surveys to monitor faunal biodiversity. Negative impact on fauna that may enter the area: • The site manager must ensure that no fauna is caught, killed, harmed, sold or played with.	2	2	4	2,7	2	5	3,5	9	Low-Med



Noture of Instruct	Immont			Mitigation	_	_	_	_	_	_	_	_	
Nature of Impact	Impact	Positive/Negative/ Neutral Impact	Reversibility	Mitigation	Extent	Severity	Duration	Consequence	Probability	Frequency	Likelihood	Significance	Mitigation Rating
	Impact to nocturnal insects and their predators and other nocturnal animals.			 Workers must be instructed to report any animals that may be trapped in the working area. No snares may be set or nests raided for eggs or young. 									
Surface water	Potential silt-loading of drainage lines, downstream and surrounding water bodies. Potential hydrocarbon contamination which may reach downstream surface water bodies. Potential surface water contamination if leaks escape into the environment. Potential impact of mining activities on the runoff and infiltration of storm water.	Neg	Reversible	Ensure clean and dirty water separation and storm water management systems are established on site prior to construction place. All hydrocarbons will be stored in mobile bunded containers fitted with taps. Bunded area will have adequate capacity to capacity to contain leaks. Large leaks will be cleared by reputable oil recycling company. Inspect area for erosion and pooling and rehabilitate if necessary. Continue with surface water monitoring. Ensure water management facilities are operating adequately. Clean out silt build up over dry season. Truck, machinery and equipment will be regularly serviced to reduce risk of leaks. Any leakages should be reported and treated immediately in a reputable manner. For large spills Hazmat will called in. Pans will be placed under potential leak sites. Any leakages should be reported and treated as per the emergency response plan.	3	2	4	3	1	1	1	3	Low
Groundwater	Potential hydrocarbon contamination leeching into the water table. Reduction of local groundwater. Potential contamination through littering leeching into the groundwater table	Neg	Reversible	Potential hydrocarbon contamination leeching into the water table. Reduction of local groundwater. Potential contamination through littering leeching into the groundwater table	2	1	2	1,7	2	3	2,5	4	Low
SUB ACTIVITY: AB	BLUTION FACILITIES			•		•						•	
Groundwater	Portable Toilets Potential harm through sewage leaks	Neg	Reversible	Portable toilets will be managed by reputable contractors and inspected daily for potential leaks	1	2	3	2	2	5	3,5	7	Low-Med
Surface water	Portable Toilets Potential harm through sewage leaks	Neg	Reversible	Portable toilets will be managed by reputable contractors and inspected daily for potential leaks	1	2	3	2	2	5	3,5		Low-Med
Noise	Noise nuisance caused by machinery stripping and stockpiling the topsoil.	Neg	Reversible	Noise Handling: The applicant must ensure that employees and staff conduct themselves in an acceptable manner while on site. No No loud music may be permitted at the processing area. All project-associated vehicles must be equipped with silencers and maintained in a road worthy condition in terms of the Road Transport Act. Trucks, machinery and equipment will be regularly serviced to ensure acceptable noise levels are not exceeded. Point Point	1	1	3	1,7	2	3	2,5	4	Low



Nature of Impact	Impact	Positive/Negative/ Neutral Impact	Reversibility	Mitigation sources will be enclosed where possible. Silencers will be utilized where possible. Screens will be considered if I&AP complaints are received.	Extent	Severity	Duration	Consequence	Probability	Frequency	Likelihood	Significance	Mitigation Rating
Visual aspect	Deterioration in visual aesthetics of the area	Neg	Reversible	Visual Mitigation: • The site must have a neat appearance and be kept in good condition at all times. • The height of the stockpiles must be controlled to manage the visual impact on the surrounding environment. • Upon rehabilitation of the processing area all infrastructure must be removed and the area must be returned to its prior status. Screens will be considered if I&AP complaints are received. Directional lighting and soft lighting will be utilized to ensure that only areas required to be lit are lit. screens will be considered if I&AP complaints are vaste generated on site should be recycled as far as possible and sold/given to interested contractors. Recyclable waste should not be stored on site for excessive periods to reduced risk of environmental contamination. Refuse bins will be placed around site to collect all non-recyclable waste for disposal at the municipality.	2	1	3	2	2	3	2,5	5	Low-Med
Soils	Portable Toilets Potential harm through sewage leaks	Neg	Reversible	Portable toilets will be managed by reputable contractors and inspected daily for potential leaks	1	2	5	2,7	2	5	3,5	9	Low-Med
SUB ACTIVITY: AC Hazardous Waste	CONTRACTION OF A STATE AND A S	Neg	Reversible	Contamination of surface or groundwater due to hazardous spills not cleaned: • Regular vehicle maintenance may only take place at the workshop on site. If emergency repairs are needed on equipment not able to move to the workshop, drip trays must be present. All waste products must be disposed of in a 200 litter closed container/bin to be removed from the emergency service area to the formal workshop in order to ensure proper disposal. • Any effluents containing oil, grease or other industrial substances must be collected in a suitable receptacle and removed from the site, either for resale or for appropriate disposal at a recognized facility. • Spills must be cleaned up immediately to the satisfaction of the Regional Manager of DMR by removing the spillage together with the polluted soil and by disposing it at a recognized facility. Proof must be filed. • Suitable covered receptacles must be available at all times and conveniently placed for the disposal of waste. • Non-biodegradable refuse such as glass bottles, plastic bags, metal scrap, etc., must be stored in a container with a closable lid at a collecting point, collected on a weekly basis, and disposed of at a recognized landfill site. Specific precautions must be taken to prevent refuse from being dumped on or near the processing area. • Biodegradable refuse generated must be handled as indicated above.	1	3	4	2,7	2	5	3,5	9	Low-Med



Nature of Impact	Impact	Positive/Negative/ Neutral Impact	Reversibility	Mitigation	Extent	Severity	Duration	Consequence	Probability	Frequency	Likelihood	Significance	Mitigation Rating
Soils	Potential compaction of soils in neighbouring areas. Potential contamination through littering. Potential for loss of soil & damage to soil characteristics. Initial increased potential for loss of soils and soil erosion. Potential hydrocarbon contamination to soils.	Neg	Reversible	Activity should be limited to area of disturbance. Where required the compacted soils should be disked to an adequate depth and re-vegetated with indigenous plants. Waste generated on site should be recycled as far as possible and sold/ given to interested contractors. Recycled waste should not be stored on site to collect all non-recycle waste for disposal at the municipality. Vegetate rehabilitated area as soon as possible. Vegetable berms and stockpiles. Activity should be limited to area of disturbance. Where required the compacted soils should be disked to an adequate depth and re-vegetated with indigenous plants. Re-vegetate any bare soil immediately. Inspect, especially after first heavy rain falls to ensure adequate surface water drainage. Truck, machinery and equipment will be regularly serviced to reduce risk of leaks. Any leakages should be reported and treated immediately in a reputable manner. For large spills Hazmat will called in. Loss of topsoil due to incorrect storm water management estorement erosion. • Topsoil heaps must be diverted around the topsoil heaps, processing and stockpile areas to prevent erosion. • Topsoil heaps must be diverted around the topsoil neasures must be continuoting work for estimating that relates to storm water management soil erosion protection measures must be continuously monitored. • The activity must be conducted in accordance with the Best Practice Guideline for small scale mining that relates to storm water management, erosion and sediment control and waste management, developed by the Department of Water and Sanitation (DWS), and any other conditions which that Department of Mineral Resources may impose: o Clean water guisted and contained in a system separate from the clean water system. So Dirty water must be collected and contained in a system separate from the clean water system. o Dirty water must be tore the clean and be routed to a natural waterocurse by a system separate from the dirty water must be prevented from spilling or seeping into clean water	1	3	4	2,7	2		3	8	Low-Med
Noise	Noise nuisance caused by machinery stripping and stockpiling the topsoil.	Neg	Reversible	Noise Handling: The applicant must ensure that employees and staff conduct themselves in an acceptable manner while on site. No loud music may be permitted at the processing area. All project-associated vehicles must be equipped with silencers and maintained in a road worthy condition in terms of the Transport Act.	1	1	3	1,7	2	3	2,5	4	Low



Nature of Impact	Impact	Positive/Negative/ Neutral Impact	Reversibility	Mitigation Trucks, machinery and equipment will be regularly serviced to ensure acceptable noise levels are not exceeded. Point	Extent	Severity	Duration	Consequence	Probability	Frequency	Likelihood	Significance	Mitigation Rating
				sources will be enclosed where possible. Silencers will be utilized where possible. Screens will be considered if I&AP complaints are received.									
Air quality	Dust nuisance caused by the disturbance of soil.	Neg	Reversible	Dust Handling: • The liberation of dust into the surrounding environment must be effectively controlled by the use of, inter alia, water spraying and/or other dust-allaying agents. • During periods of high wind spells, the stockpiles must be dampened to control dust emission. • The site manager must ensure continuous assessment of all dust suppression equipment to confirm its effectiveness in addressing dust suppression. • Speed on the access roads must be limited to 40km/h to prevent the generation of excess dust. All contractors will enforce speed limits. • Gravel roads must be sprayed with water or an environmentally friendly dust-allaying agent that contains no PCB's (e.g. DAS products) if dust is generated above acceptable limits. Roads will be sprayed with water regularly ,especially during times of high dust generation.	2	2	1	1,7	2	3	2,5	4	Low
Air quality	Emissions caused by vehicles and equipment	Neg	Reversible	Emission Handling: All vehicles will be regularly services to ensure they are in proper working condition and to reduce risk of excessive emissions.	2	2	1	1,7	2	3	2,5	4	Low
Surface water	Potential silt-loading of drainage lines, downstream and surrounding water bodies. Potential hydrocarbon contamination which may reach downstream surface water bodies. Potential surface water contamination if leaks escape into the environment. Potential impact of mining activities on the runoff and infiltration of storm water.	Neg	Reversible	Ensure clean and dirty water separation and storm water management systems are established on site prior to construction place. All hydrocarbons will be stored in mobile bunded containers fitted with taps. Bunded area will have adequate capacity to capacity to contain leaks. Large leaks will be cleared by reputable oil recycling company. Inspect area for erosion and pooling and rehabilitate if necessary. Continue with surface water monitoring. Ensure water management facilities are operating adequately. Clean out silt build up over dry season. Truck, machinery and equipment will be regularly serviced to reduce risk of leaks. Any leakages should be reported and treated immediately in a reputable manner. For large spills Hazmat will called in. Pans will be placed under potential leak sites. Any leakages should be reported and treated as per the emergency response plan.	3	2	4	3	1	1	1	3	Low

Nature of Impact	Impact	Positive/Negative/ Neutral Impact	Reversibility	Mitigation	Extent	Severity	Duration	Consequence	Probability	Frequency	Likelihood	Significance	Mitigation Rating
Groundwater	Potential hydrocarbon contamination leeching into the water table. Reduction of local groundwater. Potential contamination through littering leeching into the groundwater table	Neg	Reversible	Potential hydrocarbon contamination leeching into the water table. Reduction of local groundwater. Potential contamination through littering leeching into the groundwater table	2	1	2	1,7	2	3	2,5	4	Low
SUB ACTIVITY: SI	TE OFFICES												
Hazardous Waste	Contamination of area with hydrocarbons or hazardous waste materials	Neg	Reversible	Contamination of surface or groundwater due to hazardous spills not cleaned: • Regular vehicle maintenance may only take place at the workshop on site. If emergency repairs are needed on equipment not able to move to the workshop, drip trays must be present. All waste products must be disposed of in a 200 litter closed container/bin to be removed from the emergency service area to the formal workshop in order to ensure proper disposal. • Any effluents containing oil, grease or other industrial substances must be collected in a suitable receptacle and removed from the site, either for resale or for appropriate disposal at a recognized facility. • Spills must be cleaned up immediately to the satisfaction of the Regional Manager of DMR by removing the spillage together with the polluted soil and by disposing it at a recognized facility. Proof must be filed. • Non-biodegradable refuse such as glass bottles, plastic bags, metal scrap, etc., must be stored in a container with a closable lid at a collecting point, collected on a weekly basis, and disposed of at a recognized landfill site. Specific precautions must be taken to prevent refuse from being dumped on or near the processing area. • Biodegradable refuse generated must be handled as indicated above.	1	3	4	2,7	2	5	3,5	9	Low-Med

Nature of Impact	Impact	Positive/Negative/ Neutral Impact	Reversibility	Mitigation	Extent	Severity	Duration	Consequence	Probability	Frequency	Likelihood	Significance	Mitigation Rating
Soils	Potential compaction of soils in neighbouring areas. Potential contamination through littering. Potential for loss of soil & damage to soil characteristics. Initial increased potential for loss of soils and soil erosion. Potential hydrocarbon contamination to soils.	Neg F	Reversible	Activity should be limited to area of disturbance. Where required the compacted soils should be disked to an adequate depth and re-vegetated with indigenous plants. Waste generated on site should be recycled as far as possible and sold/ given to interested contractors. Recycled waste should not be stored on site to collect all non-recycle waste for disposal at the municipality. Vegetate rehabilitated area as soon as possible. Vegetable berms and stockpiles. Activity should be limited to area of disturbance. Where required the compacted soils should be disked to an adequate depth and re-vegetated with indigenous plants. Re-vegetate any bare soil immediately. Inspect, especially after first heavy rain falls to ensure adequate surface water drainage. Truck, machinery and equipment will be regularly serviced to reduce risk of leaks. Any leakages should be reported and treated immediately in a reputable manner. For large spills Hazmat will called in. Loss of topsoil due to incorrect storm water management estorem aparent soil erosion protection measures of the study area to divert runoff water away from the processing area. Site management must weekly monitor the stockpiles and should any signs of erosion become aparent soil accordance with the Best Practice Guideline for small scale mining that relates to storm water management, erosion and sediment control and waste management, developed by the Department of Water and Sanitation (DWS), and any other conditions which that Department of Mineral Resources may impose: o Clean water (e.g. rainwater) must be kept clean and be routed to a natural watercourse by a system separate from the dirty water system. So Dirty water must be prevented from spilling or seeping into clean water systems. o Dirty water must be prevented from spilling or seeping into clean water systems. o Storm water management must apply for the entire life cycle of the site and over different hydrological cycles (rainfall patterns).		3	4	2,7	2	4	3	8	Low-Med

Nature of Impact	Impact	Positive/Negative/ Neutral Impact	teversibility	Mitigation	Extent	everity	uration	onsequence	robability	requency	ikelihood	Significance	Aitigation Rating
Visual aspect	Deterioration in visual aesthetics of the area	Neg	Reversible	Visual Mitigation: • The site must have a neat appearance and be kept in good condition at all times. • The height of the stockpiles must be controlled to manage the visual impact on the surrounding environment. • Upon rehabilitation of the processing area all infrastructure must be removed and the area must be returned to its prior status. Screens will be considered if I&AP complaints are received. Directional lighting and soft lighting will be utilized to ensure that only areas required to be lit are lit. screens will be considered if I&AP complains are received. Waste generated on site should be recycled as far as possible and sold/given to interested contractors. Recyclable waste should not be stored on site for excessive periods to reduced risk of environmental contamination. Refuse bins will be placed around site to collect all non-recyclable waste for disposal at the municipality.	2	1	3	2	2	3	2,5	5	Low-Med
Noise	Noise nuisance caused by machinery stripping and stockpiling the topsoil.	Neg	Reversible	Noise Handling: The applicant must ensure that employees and staff conduct themselves in an acceptable manner while on site. No loud music may be permitted at the processing area. All project-associated vehicles must be equipped with silencers and maintained in a road worthy condition in terms of the Road Transport Act. Trucks, machinery and equipment will be regularly serviced to ensure acceptable noise levels are not exceeded. Point sources will be enclosed where possible. Silencers will be utilized where possible. Screens will be considered if I&AP complaints are received.	1	1	3	1,7	2	3	2,5	4	Low
Surface water	Potential silt-loading of drainage lines, downstream and surrounding water bodies. Potential hydrocarbon contamination which may reach downstream surface water bodies. Potential surface water contamination if leaks escape into the environment. Potential impact of mining activities on the runoff and infiltration of storm water.	Neg	Reversible	Ensure clean and dirty water separation and storm water management systems are established on site prior to construction taking place. All hydrocarbons will be stored in mobile bunded containers fitted with taps. Bunded area will have adequate capacity to capacity to contain leaks. Large leaks will be cleared by reputable oil recycling company. Inspect area for erosion and pooling and rehabilitate if necessary. Continue with surface water monitoring. Ensure water management facilities are operating adequately. Clean out silt build up over dry season. Truck, machinery and equipment will be regularly serviced to reduce risk of leaks. Any leakages should be reported and treated immediately in a reputable manner. For large spills Hazmat will called in. Pans will be placed under potential leak sites. Any leakages should be reported and treated as per the emergency response plan.	3	2	4	3	1	1	1	3	Low
Groundwater	Potential hydrocarbon contamination leeching into the water table. Reduction of local groundwater. Potential contamination through littering leeching into the groundwater table	Neg	Reversible	Potential hydrocarbon contamination leeching into the water table. Reduction of local groundwater. Potential contamination through littering leeching into the groundwater table	2	1	2	1,7	2	3	2,5	4	Low



Nature of Impact	Impact	Positive/Negative/ Neutral Impact	Reversibility	Mitigation	Extent	Severity	Duration	Consequence	Probability	Frequency	Likelihood	Significance	Mitigation Rating
	HICLE SERVICE AREA												
Hazardous Waste	Contamination of area with hydrocarbons or hazardous waste materials	Neg	Reversible	Contamination of surface or groundwater due to hazardous spills not cleaned: • Regular vehicle maintenance may only take place at the workshop on site. If emergency repairs are needed on equipment not able to move to the workshop, drip trays must be present. All waste products must be disposed of in a 200 litter closed container/bin to be removed from the emergency service area to the formal workshop in order to ensure proper disposal. • Any effluents containing oil, grease or other industrial substances must be collected in a suitable receptacle and removed from the site, either for resale or for appropriate disposal at a recognized facility. • Spills must be cleaned up immediately to the satisfaction of the Regional Manager of DMR by removing the spillage together with the polluted soil and by disposing it at a recognized facility. Proof must be filed. • Suitable covered receptacles must be available at all times and conveniently placed for the disposal of waste. • Non-biodegradable refuse such as glass bottles, plastic bags, metal scrap, etc., must be stored in a container with a closable lid at a collecting point, collected on a weekly basis, and disposed of at a recognized landfill site. Specific precautions must be taken to prevent refuse from being dumped on or near the processing area. • Biodegradable refuse generated must be handled as indicated above.	1	3	4	2,7	2	5	3,5	9	Low-Med
Soils	Potential compaction of soils in neighbouring areas. Potential contamination through littering. Potential for loss of soil & damage to soil characteristics. Initial increased potential for loss of soils and soil erosion. Potential hydrocarbon contamination to soils.	Neg	Reversible	Activity should be limited to area of disturbance. Where required the compacted soils should be disked to an adequate depth and re-vegetated with indigenous plants. Waste generated on site should be recycled as far as possible and sold/ given to interested contractors. Recycled waste should not be stored on site for excessive periods to reduced risk of environmental contamination. Refuse bins will be placed around site to collect all non-recycle waste for disposal at the municipality. Vegetate rehabilitated area as soon as possible. Vegetable berms and stockpiles. Activity should be limited to area of disturbance. Where required the compacted soils should be disked to an adequate depth and re-vegetated with indigenous plants. Re-vegetate any bare soil immediately. Inspect, especially after first heavy rain falls to ensure adequate surface water drainage. Truck, machinery and equipment will be regularly serviced to reduce risk of leaks. Any leakages should be reported and treated immediately in a reputable manner. For large spills Hazmat will called in. Loss of topsoil due to incorrect storm water management erosion. Topsoil heaps must be stockpiled along the northern and western boundaries of the study area to divert runoff water away from the processing area. Site management must weekly monitor the stockpiles and should any signs of erosion become apparent soil erosion protection measures must be implemented. The effectiveness of the storm water infrastructure needs to be continuously monitored.	1	3	4	2,7	2	4	3	8	Low-Med



Nature of Impact	Impact	Positive/Negative/ Neutral Impact	Reversibility	Mitigation	Extent	Severity	Duration	Consequence	Probability	⁻ requency	-ikelihood	Significance	Mitigation Rating
				Sanitation (DWS), and any other conditions which that Department of Mineral Resources may impose: o Clean water (e.g. rainwater) must be kept clean and be routed to a natural watercourse by a system separate from the dirty water system. You must prevent clean water from running or spilling into dirty water systems. o Dirty water must be collected and contained in a system separate from the clean water system. o Dirty water must be prevented from spilling or seeping into clean water systems. o Storm water management must apply for the entire life cycle of the site and over different hydrological cycles (rainfall patterns). o The statutory requirements of various regulatory agencies and the interests of stakeholders must be considered and incorporated into the storm water management.									
Visual aspect	Deterioration in visual aesthetics of the area	Neg	Reversible	Visual • The site must have a neat appearance and be kept in good condition at all times. • The height of the stockpiles must be controlled to manage the visual impact on the surrounding environment. • Upon rehabilitation of the processing area all infrastructure must be removed and the area must be returned to its prior status. Screens will be considered if I&AP complaints are received. Directional lighting and soft lighting will be utilized to ensure that only areas required to be lit are lit. screens will be considered if I&AP complains are received. Waste generated on site should be recycled as far as possible and sold/given to interested contractors. Recyclable waste should not be stored on site for excessive periods to reduced risk of environmental contamination. Refuse bins will be placed around site to collect all non-recyclable waste for disposal at the municipality.	2	1	3	2	2	3	2,5	5	Low-Med
Noise	Noise nuisance caused by machinery stripping and stockpiling the topsoil.	Neg	Reversible	Noise Handling: The applicant must ensure that employees and staff conduct themselves in an acceptable manner while on site. No No loud music may be permitted at the processing area. All project-associated vehicles must be equipped with silencers and maintained in a road worthy condition in terms of the Road Transport Act. Trucks, machinery and equipment will be regularly serviced to ensure acceptable noise levels are not exceeded. Point sources will be enclosed where possible. Silencers will be utilized where possible. Screens will be considered if I&AP complaints are received.	1	1	3	1,7	2	3	2,5	4	Low
Air quality	Emissions caused by vehicles and equipment	Neg	Reversible	Emission Handling: All vehicles will be regularly services to ensure they are in proper working condition and to reduce risk of excessive emissions.	2	2	1	1,7	2	3	2,5	4	Low



Nature of Impact	Impact	Positive/Negative/ Neutral Impact	Reversibility	Mitigation	Extent	Severity	Duration	Consecuence	Probability	requency	-ikelihood	Significance	Mitigation Rating
Surface water	Potential silt-loading of drainage lines, downstream and surrounding water bodies. Potential hydrocarbon contamination which may reach downstream surface water bodies. Potential surface water contamination if leaks escape into the environment. Potential impact of mining activities on the runoff and infiltration of storm water.	Neg	Reversible	Ensure clean and dirty water separation and storm water management systems are established on site prior to construction taking place. All hydrocarbons will be stored in mobile bunded containers fitted with taps. Bunded area will have adequate capacity to capacity to contain leaks. Large leaks will be cleared by reputable oil recycling company. Inspect area for erosion and pooling and rehabilitate if necessary. Continue with surface water monitoring. Ensure water management facilities are operating adequately. Clean out silt build up over dry season. Truck, machinery and equipment will be regularly serviced to reduce risk of leaks. Any leakages should be reported and treated immediately in a reputable manner. For large spills Hazmat will called in. Pans will be placed under potential leak sites. Any leakages should be reported and treated as per the emergency response plan.	3	2	4	3	1	1	1	3	Low
Groundwater	Potential hydrocarbon contamination leeching into the water table. Reduction of local groundwater. Potential contamination through littering leeching into the groundwater table	Neg	Reversible	Potential hydrocarbon contamination leeching into the water table. Reduction of local groundwater. Potential contamination through littering leeching into the groundwater table	2	1	2	1,	7 2	3	2,5	4	Low
SUB ACTIVITY: W			-				.					_	
Hazardous Waste	Contamination of area with hydrocarbons or hazardous waste materials	Neg	Reversible	Contamination of surface or groundwater due to hazardous spills not cleaned: • Regular vehicle maintenance may only take place at the workshop on site. If emergency repairs are needed on equipment not able to move to the workshop, drip trays must be present. All waste products must be disposed of in a 200 litter closed container/bin to be removed from the emergency service area to the formal workshop in order to ensure proper disposal. • Any effluents containing oil, grease or other industrial substances must be collected in a suitable receptacle and removed from the site, either for resale or for appropriate disposal at a recognized facility. • Spills must be cleaned up immediately to the satisfaction of the Regional Manager of DMR by removing the spillage together with the polluted soil and by disposing it at a recognized facility. Proof must be filed. • Suitable covered receptacles must be available at all times and conveniently placed for the disposal of waste. • Non-biodegradable refuse such as glass bottles, plastic bags, metal scrap, etc., must be stored in a container with a closable lid at a collecting point, collected on a weekly basis, and disposed of at a recognized landfill site. Specific precautions must be taken to prevent refuse from being dumped on or near the processing area. • Biodegradable refuse generated must be handled as indicated above.		3	4	2,	7 2	5	3,5	9	Low-Med

Nature of Impact	Impact	Positive/Negative/ Neutral Impact	Reversibility	Mitigation	Extent	Severity	Duration	Consequence	Probability	Frequency	Likelihood	Significance	Mitigation Rating
Soils	Potential compaction of soils in neighbouring areas. Potential contamination through littering. Potential for loss of soil & damage to soil characteristics. Initial increased potential for loss of soils and soil erosion. Potential hydrocarbon contamination to soils.	Neg	Reversible	Activity should be limited to area of disturbance. Where required the compacted soils should be disked to an adequate depth and re-vegetated with indigenous plants. Waste generated on site should be recycled as far as possible and sold/ given to interested contractors. Recycled waste should not be stored on site to collect all non-recycle waste for disposal at the municipality. Vegetate rehabilitated area as soon as possible. Vegetable berms and stockpiles. Activity should be limited to area of disturbance. Where required the compacted soils should be disked to an adequate depth and re-vegetated with indigenous plants. Re-vegetate any bare soil immediately. Inspect, especially after first heavy rain falls to ensure adequate surface water drainage. Truck, machinery and equipment will be regularly serviced to reduce risk of leaks. Any leakages should be reported and treated immediately in a reputable manner. For large spills Hazmat will called in. Loss of topsoil due to incorrect storm water management estorement erosion. • Topsoil heaps must be diverted around the topsoil heaps, processing and stockpiles and should any signs of erosion become apparent soil erosion protection measures must be continuously monitored. • The effectiveness of the storm water infrastructure needs to be continuously monitored. • The effectiveness of the storm water conticions which that Department of Mineral Resources may impose: o Clean water (e.g. rainwater) must be key teen and be routed to a natural waterocurse by a system separate from the dirty water system. You must prevent clean and be routed to a natural waterocurse by a system separate from the dirty water system. o Dirty water must be ordected and contained in a system separate from the clean water system. o Dirty water must be tower conditions which that Department of dirty water system. o Dirty water must be prevented from spilling or seeping into clean water system. o Dirty water must be prevented from spilling or seeping into clean water system. o Dirty water must be pre	1	3	4	2,7	2	4	3	8	Low-Med
Visual aspect	Deterioration in visual aesthetics of the area	Neg	Reversible	Visual • The site must have a neat appearance and be kept in good condition at all times. • The height of the stockpiles must be controlled to manage the visual impact on the surrounding environment. • Upon rehabilitation of the processing area all infrastructure must be removed and the area must be returned to its prior status.	2	1	3	2	2	3	2,5	5	Low-Med



Nature of Impact	Impact	Positive/Negative/ Neutral Impact	eversibility	Mitigation	ixtent	Severity	uration	onsequence	robability	requency	ikelihood	Significance	litigation Rating
			∞	Screens will be considered if I&AP complaints are received. Directional lighting and soft lighting will be utilized to ensure that only areas required to be lit are lit. screens will be considered if I&AP complains are received. Waste generated on site should be recycled as far as possible and sold/given to interested contractors. Recyclable waste should not be stored on site for excessive periods to reduced risk of environmental contamination. Refuse bins will be placed around site to collect all non-recyclable waste for disposal at the municipality.		S						S	2
Noise	Noise nuisance caused by machinery stripping and stockpiling the topsoil.	Neg	Reversible	Noise Handling: The applicant must ensure that employees and staff conduct themselves in an acceptable manner while on site. No loud music may be permitted at the processing area. All project-associated vehicles must be equipped with silencers and maintained in a road worthy condition in terms of the Road Transport Act. Trucks, machinery and equipment will be regularly serviced to ensure acceptable noise levels are not exceeded. Point sources will be enclosed where possible. Silencers will be utilized where possible. Screens will be considered if I&AP complaints are received.	1	1	3	1,7	2	3	2,5	4	Low
Air quality	Emissions caused by vehicles and equipment	Neg	Reversible	Emission Handling: All vehicles will be regularly services to ensure they are in proper working condition and to reduce risk of excessive emissions.	2	2	1	1,7	2	3	2,5	4	Low
Surface water	Potential silt-loading of drainage lines, downstream and surrounding water bodies. Potential hydrocarbon contamination which may reach downstream surface water bodies. Potential surface water contamination if leaks escape into the environment. Potential impact of mining activities on the runoff and infiltration of storm water.	Neg	Reversible	Ensure clean and dirty water separation and storm water management systems are established on site prior to construction place. All hydrocarbons will be stored in mobile bunded containers fitted with taps. Bunded area will have adequate capacity to capacity to contain leaks. Large leaks will be cleared by reputable oil recycling company. Inspect area for erosion and pooling and rehabilitate if necessary. Continue with surface water monitoring. Ensure water management facilities are operating adequately. Clean out silt build up over dry season. Truck, machinery and equipment will be regularly serviced to reduce risk of leaks. Any leakages should be reported and treated immediately in a reputable manner. For large spills Hazmat will called in. Pans will be placed under potential leak sites. Any leakages should be reported and treated as per the emergency response plan.	3	2	4	3	1	1	1	3	Low
Groundwater	Potential hydrocarbon contamination leeching into the water table. Reduction of local groundwater. Potential contamination through littering leeching into the groundwater table	Neg	Reversible	Potential hydrocarbon contamination leeching into the water table. Reduction of local groundwater. Potential contamination through littering leeching into the groundwater table	2	1	2	1,7	2	3	2,5	4	Low



Nature of Impact SUB ACTIVITY: W		Positive/Negative/ Neutral Impact	Reversibility	uoitadi Extent Severity Duration Probability Probability Duration Consequence Probability Duration Mitigation Rating
Hazardous Waste	Contamination of area with hydrocarbons or hazardous waste materials	Neg	Reversible	Contamination of surface or groundwater due to hazardous spills not cleaned: • Regular vehicle maintenance may only take place at the workshop on site. If emergency repairs are needed on equipment not able to move to the workshop, drip trays must be present. All waste products must be disposed of in a 200 litter closed container/bin to be removed from the emergency service area to the formal workshop in order to ensure proper disposal. • Any effluents containing oil, grease or other industrial substances must be collected in a suitable receptacle and removed from the site, either for resale or for appropriate disposal at a recognized facility. • Spills must be cleaned up immediately to the satisfaction of the Regional Manager of DMR by removing the spillage together with the polluted soil and by disposing it at a recognized facility. Proof must be filed. • Non-biodegradable refuse such as glass bottles, plastic bags, metal scrap, etc., must be stored in a container with a closable lid at a collecting point, collected on a weekly basis, and disposed of at a recognized landfill site. Specific precautions must be taken to prevent refuse from being dumped on or near the processing area. • Biodegradable refuse generated must be handled as indicated above.

Nature of Impact	Impact	Positive/Negative/ Neutral Impact	Å.	Mitigation	Extent	Severity	Duration	Consequence	Probability	Frequency	Likelihood	Significance	Mitigation Rating
Soils	Potential compaction of soils in neighbouring areas. Potential contamination through littering. Potential for loss of soil & damage to soil characteristics. Initial increased potential for loss of soils and soil erosion. Potential hydrocarbon contamination to soils.	Neg	Reversible	Activity should be limited to area of disturbance. Where required the compacted soils should be disked to an adequate depth and re-vegetated with indigenous plants. Waste generated on site should be recycled as far as possible and sold/ given to interested contractors. Recycled waste should not be stored on site to collect all non-recycle waste for disposal at the municipality. Vegetate rehabilitated area as soon as possible. Vegetable berms and stockpiles. Activity should be limited to area of disturbance. Where required the compacted soils should be disked to an adequate depth and re-vegetated with indigenous plants. Re-vegetate any bare soil immediately. Inspect, especially after first heavy rain falls to ensure adequate surface water drainage. Truck, machinery and equipment will be regularly serviced to reduce risk of leaks. Any leakages should be reported and treated immediately in a reputable manner. For large spills Hazmat will called in. Loss of topsoil due to incorrect storm water management estorem vary from the processing area. Site management must be diverted around the topsoil heaps, processing and stockpiles and should any signs of erosion become apparent soil erosion protection measures must be continuously monitored. • The effectiveness of the storm water infrastructure needs to be continuously monitored. • The effectiveness of the storm water conditions which that Department of Mineral Resources may impose: o Clean water (e.g. rainwater) must be kept clean and be routed to a autral waterources by a system separate from the dirty water system. So must be prevented from spilling or seeping into clean water systems. o Dirty water must be prevented from spilling or seeping into clean water system. o Dirty water must be torted and the tops of the site and over different hydrological cycles (rainfall patterns).	1	3	4	2,7	2	4	3		Low-Med
Flora	Loss of biodiversity. Potential damage to vegetation in neighbouring areas. Alien invasive encroachment	Neg	Reversible	Ensurepermitsareobtainedtoremoveprotectedspecies.Relocateallprotectedspecieswithaidofspecialists.Onlyremovespeciesinareasdesignatedforactivityanddonotdisturbsurroundingareas.Planactivitiescarefullysothatonlyvegetationthatneedstobeimpactedisimpacted.Incorporateherbaceousvegetationintosoilstockpilestomaintainaseedbank.	1	4	2	2,3	2	3	2,5	6	Low-Med



Nature of Impact	Impact	Positive/Negative/ Neutral Impact	Reversibility	Mitigation	Extent	Severity	Duration	Consequence	Probability	-requency	-ikelihood	Significance	Mitigation Rating
				Limit activity to area of disturbance and revegetated impacted areas as soon as possible. Eradicate and control all alien invasive species on site. Rehabilitate and revegetated all areas where alien invasive species were removed. Management of weed- or invader plants: • A weed and invader plant management plan must be implemented at the site to ensure eradication of all listed invader plants in terms of the National Environmental Biodiversity Act [NEMBA] (Act No. 10 of 2004) Alien and Invasive Species Regulation GNR 598 and 599 of 2014. • Management must take responsibility to control declared invader or exotic species on the habilitated areas. The following control methods can be used: o "The plants can be uprooted, felled or cut off and can be destroyed completely." o "The plants can be treated with an herbicide that is registered for use in connection therewith and in accordance with the directions for the use of such an herbicide."				-					
Visual aspect	Deterioration in visual aesthetics of the area	Neg	Reversible	Visual • The site must have a neat appearance and be kept in good condition at all times. • The height of the stockpiles must be controlled to manage the visual impact on the surrounding environment. • Upon rehabilitation of the processing area all infrastructure must be removed and the area must be returned to its prior status. Screens will be considered if I&AP complaints are received. Directional lighting and soft lighting will be utilized to ensure that only areas required to be lit are lit. screens will be considered if I&AP complains are received. Waste generated on site should be recycled as far as possible and sold/given to interested contractors. Recyclable waste should not be stored on site for excessive periods to reduced risk of environmental contamination. Refuse bins will be placed around site to collect all non-recyclable waste for disposal at the municipality.	2	1	3	2	2	3	2,5	5	Low-Med
Noise	Noise nuisance caused by machinery stripping and stockpiling the topsoil.	Neg	Reversible	Noise Handling: The applicant must ensure that employees and staff conduct themselves in an acceptable manner while on site. No No loud music may be permitted at the processing area. All project-associated vehicles must be equipped with silencers and maintained in a road worthy condition in terms of the Road Transport Act. Trucks, machinery and equipment will be regularly serviced to ensure acceptable noise levels are not exceeded. Point sources will be enclosed where possible. Silencers will be utilized where possible. Screens will be considered if I&AP complaints are received.	1	1	3	1,7	2	3	2,5	4	Low



Nature of Impact	Impact	Positive/Negative/ Neutral Impact		Mitigation	Extent	Severity	Duration	Consequence	Probability	Frequency		Significance	Mitigation Rating
Air quality	Emissions caused by vehicles and equipment	Neg	Reversible	Emission All vehicles will be regularly services to ensure they are in proper working condition and to reduce risk of excessive emissions.	2	2	1	1,7	2	3	2,5	4	Low
Surface water	Potential silt-loading of drainage lines, downstream and surrounding water bodies. Potential hydrocarbon contamination which may reach downstream surface water bodies. Potential surface water contamination if leaks escape into the environment. Potential impact of mining activities on the runoff and infiltration of storm water.	Neg	Reversible	Ensure clean and dirty water separation and storm water management systems are established on site prior to construction place. All hydrocarbons will be stored in mobile bunded containers fitted with taps. Bunded area will have adequate capacity to capacity to contain leaks. Large leaks will be cleared by reputable oil recycling company. Inspect area for erosion and pooling and rehabilitate if necessary. Continue with surface water monitoring. Ensure water management facilities are operating adequately. Clean out silt build up over dry season. Truck, machinery and equipment will be regularly serviced to reduce risk of leaks. Any leakages should be reported and treated immediately in a reputable manner. For large spills Hazmat will called in. Pans will be placed under potential leak sites. Any leakages should be reported and treated as per the emergency response plan.		2	4	3	1	1	1	3	Low
Groundwater	Potential hydrocarbon contamination leeching into the water table. Reduction of local groundwater. Potential contamination through littering leeching into the groundwater table	Neg	Reversible	Potential hydrocarbon contamination leeching into the water table. Reduction of local groundwater. Potential contamination through littering leeching into the groundwater table	2	1	2	1,7	2	3	2,5	4	Low
SUB ACTIVITY: SA	ALVAGE YARD												
Hazardous Waste	Contamination of area with hydrocarbons or hazardous waste materials	Neg	Reversible	Contamination of surface or groundwater due to hazardous spills not cleaned: • Regular vehicle maintenance may only take place at the workshop on site. If emergency repairs are needed on equipment not able to move to the workshop, drip trays must be present. All waste products must be disposed of in a 200 litter closed container/bin to be removed from the emergency service area to the formal workshop in order to ensure proper disposal. • Any effluents containing oil, grease or other industrial substances must be collected in a suitable receptacle and removed from the site, either for resale or for appropriate disposal at a recognized facility. • Spills must be cleaned up immediately to the satisfaction of the Regional Manager of DMR by removing the spillage together with the polluted soil and by disposing it at a recognized facility. Proof must be filed. • Suitable covered receptacles must be available at all times and conveniently placed for the disposal of waste. • Non-biodegradable refuse such as glass bottles, plastic bags, metal scrap, etc., must be stored in a container with a closable lid at a collecting point, collected on a weekly basis, and disposed of at a recognized landfill site. Specific precautions must be taken to prevent refuse from being dumped on or near the processing area. • Biodegradable refuse generated must be handled as indicated above.		3	4	2,7	2	5	3,5	9	Low-Med



Nature of Impact	Impact	Positive/Negative/ Neutral Impact	l Ž	Mitigation	Extent	Severity	Duration	Consequence	Probability	Frequency	Likelihood	Significance	Mitigation Rating
Soils	Potential compaction of soils in neighbouring areas. Potential contamination through littering. Potential for loss of soil & damage to soil characteristics. Initial increased potential for loss of soils and soil erosion. Potential hydrocarbon contamination to soils.	Neg	Reversible	Activity should be limited to area of disturbance. Where required the compacted soils should be disked to an adequate depth and re-vegetated with indigenous plants. Waste generated on site should be recycled as far as possible and sold/ given to interested contractors. Recycled waste should not be stored on site for excessive periods to reduced risk of environmental contamination. Refuse bins will be placed around site to collect all non-recycle waste for disposal at the municipality. Vegetate rehabilitated area as soon as possible. Vegetable berms and stockpiles. Activity should be limited to area of disturbance. Where required the compacted soils should be disked to an adequate depth and re-vegetated with indigenous plants. Re-vegetate any bare soil immediately. Inspect, especially after first heavy rain falls to ensure adequate surface water drainage. Truck, machinery and equipment will be regularly serviced to reduce risk of leaks. Any leakages should be reported and treated immediately in a reputable manner. For large spills Hazmat will called in. Loss of topsoil due to incorrect storm water management estorement erosion. • Topsoil heaps must be diverted around the topsoil heaps, processing and stockpiles and should any signs of erosion become apparent soil erosion protection measures must be continuously monitored. • The effectiveness of the storm water infrastructure needs to be continuously monitored. • The effectiveness of the storm water control and waste management, developed by the Department of Water and Sanitation (DWS), and any other conditions which that Department of Mineral Resources may impose: o Dirty water must be collected and contained in a system separate from the clean water system. So Dirty water must be collected and contained in a system separate from the clean water system. o Dirty water must be tork condining in a system separate from the clean water system. So Torwater must be the prevented from spilling or seeping into clean water system. O Dirty water must be collected and conta	1	3	4	2,7	2	4	3	8	Low-Med
Visual aspect	Deterioration in visual aesthetics of the area	Neg	Reversible	Visual Mitigation: • The site must have a neat appearance and be kept in good condition at all times. • The height of the stockpiles must be controlled to manage the visual impact on the surrounding environment. • Upon rehabilitation of the processing area all infrastructure must be removed and the area must be returned to its prior status.	2	1	3	2	2	3	2,5	5	Low-Med



Nature of Impact	Impact	Positive/Negative/ Neutral Impact	ersibility	Mitigation	- t	ity	on	Consequence	Probability	requency	ikelihood	Significance	litigation Rating
		Positi Neutr	Rever	Screens will be considered if I&AP complaints are received. Directional lighting and soft lighting will be utilized to ensure that only areas required to be lit are lit. screens will be considered if I&AP complains are received. Waste generated on site should be recycled as far as possible and sold/given to interested contractors. Recyclable waste	Extent	Severity	Duration	Conse	Proba	Frequ	Likeli	Signif	Mitiga
Noise	Noise nuisance caused by machinery	Nog	Reversible	should not be stored on site for excessive periods to reduced risk of environmental contamination. Refuse bins will be placed around site to collect all non-recyclable waste for disposal at the municipality. Noise Handling:	1	1	3	1,7	0	3	2,5	4	Low
NUISE	stripping and stockpiling the topsoil.	Neg		The applicant must ensure that employees and staff conduct themselves in an acceptable manner while on site. No loud music may be permitted at the processing area. All project-associated vehicles must be equipped with silencers and maintained in a road worthy condition in terms of the Road Transport Act. Trucks, machinery and equipment will be regularly serviced to ensure acceptable noise levels are not exceeded. Point sources will be enclosed where possible. Silencers will be utilized where possible. Screens will be considered if I&AP complaints are received.	1		5			5		4	LOW
Air quality	Emissions caused by vehicles and equipment	Neg	Reversible	Emission All vehicles will be regularly services to ensure they are in proper working condition and to reduce risk of excessive emissions.	2	2	1	1,7	2	3	2,5	4	Low
Surface water	Potential silt-loading of drainage lines, downstream and surrounding water bodies. Potential hydrocarbon contamination which may reach downstream surface water bodies. Potential surface water contamination if leaks escape into the environment. Potential impact of mining activities on the runoff and infiltration of storm water.	Neg	Reversible	Ensure clean and dirty water separation and storm water management systems are established on site prior to construction place. All hydrocarbons will be stored in mobile bunded containers fitted with taps. Bunded area will have adequate capacity to capacity to contain leaks. Large leaks will be cleared by reputable oil recycling company. Inspect area for erosion and pooling and rehabilitate if necessary. Continue with surface water monitoring. Ensure water management facilities are operating adequately. Clean out silt build up over dry season. Truck, machinery and equipment will be regularly serviced to reduce risk of leaks. Any leakages should be reported and treated immediately in a reputable manner. For large spills Hazmat will called in. Pans will be placed under potential leak sites. Any leakages should be reported and treated as per the emergency response plan.	3	2	4	3	1	1	1	3	Low
Groundwater	Potential hydrocarbon contamination leeching into the water table. Reduction of local groundwater. Potential contamination through littering leeching into the groundwater table	Neg	Reversible	Potential hydrocarbon contamination leeching into the water table. Reduction of local groundwater. Potential contamination through littering leeching into the groundwater table	2	1	2	1,7	2	3	2,5	4	Low



Rugron Exploration Co (Pty) Ltd

Nature of Impact		Positive/Negative/ Neutral Impact	Reversibility	Mitigation	Extent	Severity	Duration	Consequence	Probability	Frequency	Likelihood	Significance	Mitigation Rating
SUB ACTIVITY: BU	NDED DIESEL AND OIL STORAGE FACILI Potential compaction of soils in	Nog	Reversible	Activity should be limited to area of disturbance. Where required the compacted soils should be disked to an adequate	1	3	4	2,7	2	Λ	3	Q	Low-Med
Suis	Potential compaction of solis in neighbouring areas. Potential contamination through littering. Potential for loss of soil & damage to soil characteristics. Initial increased potential for loss of soils and soil erosion. Potential hydrocarbon contamination to soils.	Ney	Reversible	Activity should be initiated to area of disturbatice. Write'require the Compacted solis should be disked to an adequate depth and re-vegetated with indigenous plants. Waste generated on site should be recycled as far as possible and sold/ given to interested contractors. Recycled waste should not be stored on site for excessive periods to reduced risk of environmental contamination. Refuse bins will be placed around site to collect all non-recycle waste for disposal at the municipality. Vegetate rehabilitated area as soon as possible. Vegetable berms and stockpiles. Activity should be limited to area of disturbance. Where required the compacted soils should be disked to an adequate depth and re-vegetated with indigenous plants. Re-vegetate any bare soil immediately. Inspect, especially after first heavy rain falls to ensure adequate surface water drainage. Truck, machinery and equipment will be regularly serviced to reduce risk of leaks. Any leakages should be reported and treated immediately in a reputable manner. For large spills Hazmat will called in. Loss of topsoil due to incorrect storm water management • Storm water must be diverted around the topsoil heaps, processing and stockpile areas to prevent erosion. • Topsoil heaps must be stockpiled along the northern and western boundaries of the study area to divert runoff water away from the processing area. Site management must weekly monitor the stockpiles and should any signs of erosion become apparent soil erosion protection measures must be implemented. • The activity must be conducted in accordance with the Best Practice Guideline for small scale mining that relates to storm water management, erosion and sediment control and waste management, developed by the Department of Water and Sanitation (DWS), and any other conditions which that Department of Mineral Resources may impose: o Dirty water must be collected and contained in a system separate from the clean water system. So Dirty water must be prevented from spilling or seeping into clean water syste		5	4	2,1		4	5	0	LOW-IMEG
Visual aspect	Deterioration in visual aesthetics of the area	Neg	Reversible	Visual • The site must have a neat appearance and be kept in good condition at all times. • The height of the stockpiles must be controlled to manage the visual impact on the surrounding environment. • Upon rehabilitation of the processing area all infrastructure must be removed and the area must be returned to its prior	2	1	3	2	2	3	2,5	5	Low-Med



Rugron Exploration Co (Pty) Ltd

Nature of Impact	Impact	Positive/Negative/ Neutral Impact	Reversibility	Mitigation	Extent	Severity	Duration	Consequence	Probability	Frequency	Likelihood	Significance	Mitigation Rating
				status. Screens will be considered if I&AP complaints are received. Directional lighting and soft lighting will be utilized to ensure that only areas required to be lit are lit. screens will be considered if I&AP complains are received. Waste generated on site should be recycled as far as possible and sold/given to interested contractors. Recyclable waste should not be stored on site for excessive periods to reduced risk of environmental contamination. Refuse bins will be placed around site to collect all non-recyclable waste for disposal at the municipality.									
Noise	Noise nuisance caused by machinery stripping and stockpiling the topsoil.	Neg	Reversible	Noise Handling: The applicant must ensure that employees and staff conduct themselves in an acceptable manner while on site. No No loud music may be permitted at the processing area. All project-associated vehicles must be equipped with silencers and maintained in a road worthy condition in terms of the Road Transport Act. Trucks, machinery and equipment will be regularly serviced to ensure acceptable noise levels are not exceeded. Point sources will be enclosed where possible. Silencers will be utilized where possible. Screens will be considered if I&AP complaints are received.		1	3	1,7	2	3	2,5	4	Low
Surface water	Potential silt-loading of drainage lines, downstream and surrounding water bodies. Potential hydrocarbon contamination which may reach downstream surface water bodies. Potential surface water contamination if leaks escape into the environment. Potential impact of mining activities on the runoff and infiltration of storm water.		Reversible	Potential silt-loading of drainage lines, downstream and surrounding water bodies. Potential hydrocarbon contamination which may reach downstream surface water bodies. Potential surface water contamination if leaks escape into the environment. Potential impact of mining activities on the runoff and infiltration of storm water.	3	2	4	3	1	1	1	3	Low
Groundwater	Potential hydrocarbon contamination leeching into the water table. Reduction of local groundwater. Potential contamination through littering leeching into the groundwater table	Neg	Reversible	Potential hydrocarbon contamination leeching into the water table. Reduction of local groundwater. Potential contamination through littering leeching into the groundwater table	2	1	2	1,7	2	3	2,5	4	Low
SUB ACTIVITY: GF	GENERATOR AREA (BUNDED)												
Soils	Potential compaction of soils in neighbouring areas. Potential contamination through littering.	Neg	Reversible	Activity should be limited to area of disturbance. Where required the compacted soils should be disked to an adequate depth and re-vegetated with indigenous plants.Waste generated on site should be recycled as far as possible and sold/ given to interested contractors. Recycled waste		3	4	2,7	2	4	3	8	Low-Med



Nature of Impact	Impact	Positive/Negative/ Neutral Impact	Reversibility	Mitigation	Extent	Severity	Duration	Consequence	Probability	-requency	-ikelihood	Significance	Mitigation Rating
	Potential for loss of soil & damage to soil characteristics. Initial increased potential for loss of soils and soil erosion. Potential hydrocarbon contamination to soils.			should not be stored on site for excessive periods to reduced risk of environmental contamination. Refuse bins will be placed around site to collect all non-recycle waste for disposal at the municipality. Vegetate rehabilitated area as soon as possible. Vegetable berms and stockpiles. Activity should be limited to area of disturbance. Where required the compacted soils should be disked to an adequate depth and re-vegetated with indigenous plants. Re-vegetate any bare soil immediately. Inspect, especially after first heavy rain falls to ensure adequate surface water drainage. Truck, machinery and equipment will be regularly serviced to reduce risk of leaks. Any leakages should be reported and treated immediately in a reputable manner. For large spills Hazmat will called in. Loss of topsoil due to incorrect storm water management soil everted around the topsoil heaps, processing and stockpile areas to prevent erosion. Topsoil heaps must be stockpiled along the northern and western boundaries of the study area to divert runoff water away from the processing area. Site management must weekly monitor the stockpiles and should any signs of erosion become apparent soil erosion protection measures must be implemented. The effectiveness of the storm water infrastructure needs to be continuously monitored. The activity must be conducted in accordance with the Best Practice Guideline for small scale mining that relates to storm water management, erosion and sediment control and waste management, developed by the Department of Water and Sanitation (DWS), and any other conditions which that Department of Mineral Resources may impose: o Clean water must be collected and contained in a system separate from the clean water system. So Dirty water must be collected and contained in a system separate from the clean water systems. The statutory requirements of various regulatory agencies and the interests of stakeholders must be considered and contained in a system separate from the clean water system. So Sorm water management mus									
Noise	Noise nuisance caused by machinery stripping and stockpiling the topsoil.	Neg	Reversible	Noise Handling: The applicant must ensure that employees and staff conduct themselves in an acceptable manner while on site. No loud music may be permitted at the processing area. All project-associated vehicles must be equipped with silencers and maintained in a road worthy condition in terms of the Road Transport Act. Trucks, machinery and equipment will be regularly serviced to ensure acceptable noise levels are not exceeded. Point sources will be enclosed where possible. Silencers will be utilized where possible. Screens will be considered if I&AP complaints are received.	1	1	3	1,7	2	3	2,5	4	Low



Nature of Impact	Impact	Positive/Negative/ Neutral Impact	Reversibility	Mitigation	Extent	Severity	Duration	Consequence	Probability	Frequency	Likelihood	Significance	Mitigation Rating
Surface water	Potential silt-loading of drainage lines, downstream and surrounding water bodies. Potential hydrocarbon contamination which may reach downstream surface water bodies. Potential surface water contamination if leaks escape into the environment. Potential impact of mining activities on the runoff and infiltration of storm water.	Neg	Reversible	Ensure clean and dirty water separation and storm water management systems are established on site prior to construction place. All hydrocarbons will be stored in mobile bunded containers fitted with taps. Bunded area will have adequate capacity to capacity to contain leaks. Large leaks will be cleared by reputable oil recycling company. Inspect area for erosion and pooling and rehabilitate if necessary. Continue with surface water monitoring. Ensure water management facilities are operating adequately. Clean out silt build up over dry season. Truck, machinery and equipment will be regularly serviced to reduce risk of leaks. Any leakages should be reported and treated immediately in a reputable manner. For large spills Hazmat will called in. Pans will be placed under potential leak sites. Any leakages should be reported and treated as per the emergency response plan.	3	2	4	3	1	1	1	3	Low
Groundwater	Potential hydrocarbon contamination leeching into the water table. Reduction of local groundwater. Potential contamination through littering leeching into the groundwater table	Neg	Reversible	Potential hydrocarbon contamination leeching into the water table. Reduction of local groundwater. Potential contamination through littering leeching into the groundwater table	2	1	2	1,7	2	3	2,5	4	Low
SUB ACTIVITY: WI	EIGH BRIDGE			•				•	•	•	•		
Hazardous Waste	Contamination of area with hydrocarbons or hazardous waste materials	Neg	Reversible	Contamination of surface or groundwater due to hazardous spills not cleaned: • Regular vehicle maintenance may only take place at the workshop on site. If emergency repairs are needed on equipment not able to move to the workshop, drip trays must be present. All waste products must be disposed of in a 200 litter closed container/bin to be removed from the emergency service area to the formal workshop in order to ensure proper disposal. • Any effluents containing oil, grease or other industrial substances must be collected in a suitable receptacle and removed from the site, either for resale or for appropriate disposal at a recognized facility. • Spills must be cleaned up immediately to the satisfaction of the Regional Manager of DMR by removing the spillage together with the polluted soil and by disposing it at a recognized facility. Proof must be filed. • Suitable covered receptacles must be available at all times and conveniently placed for the disposal of waste. • Non-biodegradable refuse such as glass bottles, plastic bags, metal scrap, etc., must be stored in a container with a closable lid at a collecting point, collected on a weekly basis, and disposed of at a recognized landfill site. Specific precautions must be taken to prevent refuse from being dumped on or near the processing area. • Biodegradable refuse generated must be handled as indicated above.	1	3	4	2,7	2	5	3,5	9	Low-Med

Nature of Impact	Impact	Positive/Negative/ Neutral Impact	Ř	Mitigation	Extent	Severity	Duration	Consequence	Probability	Frequency	Likelihood	Significance	Mitigation Rating
Soils	Potential compaction of soils in neighbouring areas. Potential contamination through littering. Potential for loss of soil & damage to soil characteristics. Initial increased potential for loss of soils and soil erosion. Potential hydrocarbon contamination to soils.	Neg	Reversible	Activity should be limited to area of disturbance. Where required the compacted soils should be disked to an adequate depth and re-vegetated with indigenous plants. Waste generated on site should be recycled as far as possible and sold/ given to interested contractors. Recycled waste should not be stored on site to collect all non-recycle waste for disposal at the municipality. Vegetate rehabilitated area as soon as possible. Vegetable berms and stockpiles. Activity should be limited to area of disturbance. Where required the compacted soils should be disked to an adequate depth and re-vegetated with indigenous plants. Re-vegetate any bare soil immediately. Inspect, especially after first heavy rain falls to ensure adequate surface water drainage. Truck, machinery and equipment will be regularly serviced to reduce risk of leaks. Any leakages should be reported and treated immediately in a reputable manner. For large spills Hazmat will called in. Loss of topsoil due to incorrect storm water management estorkpile areas to prevent erosion. • Topsoil heaps must be diverted around the topsoil heaps, processing and stockpiles and should any signs of erosion become apparent soil erosion protection measures must be continuously monitored. • The effectiveness of the storm water infrastructure needs to be continuously monitored. • The effectiveness of the storm water conditions which that Department of Mineral Resources may impose: o Clean water (e.g. rainwater) must be kept clean and be routed to a natural waterourse by a system separate from the dirty water system. You must prevent clean water from running or spilling into clean water systems. o Dirty water must be prevented from spilling or seeping into clean water systems. o Dirty water must be to various regulatory agencies and the interests of stakeholders must be considered and in arreputed from spilling or seeping into clean water systems. O Dirty water must be transperiment from spilling or seeping into clean water system. O Dirty water must be considered and co	1	3	4	2,7	2	4	3	8	Low-Med
Visual aspect	Deterioration in visual aesthetics of the area	Neg	Reversible	Visual • The site must have a neat appearance and be kept in good condition at all times. • The height of the stockpiles must be controlled to manage the visual impact on the surrounding environment. • Upon rehabilitation of the processing area all infrastructure must be removed and the area must be returned to its prior status.	2	1	3	2	2	3	2,5	5	Low-Med



Nature of Impact	Impact	Positive/Negative/ Neutral Impact	Reversibility	Mitigation	Extent	Severity	Duration	Consequence	Probability	Frequency	Likelihood	Significance	Mitigation Rating
				Screens will be considered if I&AP complaints are received. Directional lighting and soft lighting will be utilized to ensure that only areas required to be lit are lit. screens will be considered if I&AP complains are received. Waste generated on site should be recycled as far as possible and sold/given to interested contractors. Recyclable waste should not be stored on site for excessive periods to reduced risk of environmental contamination. Refuse bins will be placed around site to collect all non-recyclable waste for disposal at the municipality.									
Noise	Noise nuisance caused by machinery stripping and stockpiling the topsoil.	Neg	Reversible	Noise Handling: The applicant must ensure that employees and staff conduct themselves in an acceptable manner while on site. No No loud music may be permitted at the processing area. All project-associated vehicles must be equipped with silencers and maintained in a road worthy condition in terms of the Road Transport Act. Trucks, machinery and equipment will be regularly serviced to ensure acceptable noise levels are not exceeded. Point sources will be enclosed where possible. Silencers will be utilized where possible. Screens will be considered if I&AP complaints are received.	1	1	3	1,7	2	3	2,5	4	Low
Air quality	Dust nuisance caused by the disturbance of soil.	Neg	Reversible	Dust Handling: • The liberation of dust into the surrounding environment must be effectively controlled by the use of, inter alia, water spraying and/or other dust-allaying agents. • During periods of high wind spells, the stockpiles must be dampened to control dust emission. • The site manager must ensure continuous assessment of all dust suppression equipment to confirm its effectiveness in addressing dust suppression. • Speed on the access roads must be limited to 40km/h to prevent the generation of excess dust. All contractors will enforce speed limits. • Gravel roads must be sprayed with water or an environmentally friendly dust-allaying agent that contains no PCB's (e.g. DAS products) if dust is generated above acceptable limits. Roads will be sprayed with water regularly ,especially during times of high dust generation. is generated above acceptable limits.	2	2	1	1,7	2	3	2,5	4	Low
Air quality	Emissions caused by vehicles and equipment	Neg	Reversible	Emission All vehicles will be regularly services to ensure they are in proper working condition and to reduce risk of excessive emissions.	2	2	1	1,7	2	3	2,5	4	Low



Nature of Impact	Impact	Positive/Negative/ Neutral Impact	Reversibility	Mitigation	Extent	Severity	Duration	Consequence	Probability	Frequency	Likelihood	Significance	Mitigation Rating
Surface water	Potential silt-loading of drainage lines, downstream and surrounding water bodies. Potential hydrocarbon contamination which may reach downstream surface water bodies. Potential surface water contamination if leaks escape into the environment. Potential impact of mining activities on the runoff and infiltration of storm water.	Neg	Reversible	Ensure clean and dirty water separation and storm water management systems are established on site prior to construction place. All hydrocarbons will be stored in mobile bunded containers fitted with taps. Bunded area will have adequate capacity to capacity to contain leaks. Large leaks will be cleared by reputable oil recycling company. Inspect area for erosion and pooling and rehabilitate if necessary. Continue with surface water monitoring. Ensure water management facilities are operating adequately. Clean out silt build up over dry season. Truck, machinery and equipment will be regularly serviced to reduce risk of leaks. Any leakages should be reported and treated immediately in a reputable manner. For large spills Hazmat will called in. Pans will be placed under potential leak sites. Any leakages should be reported and treated as per the emergency response plan.	3	2	4	3	1	1	1	3	Low
Groundwater SUB ACTIVITY: PA	Potential hydrocarbon contamination leeching into the water table. Reduction of local groundwater. Potential contamination through littering leeching into the groundwater table	Neg	Reversible	Truck, machinery and equipment will be regularly serviced to reduce risk of leaks. Any leakages should be reported and treated immediately in a reputable manner. For large spills Hazmat will called in. All leaks will be cleaned up immediately using an absorbent material. Rigs will be regularly serviced to reduce risk of leaks. Pans will be placed under potential leak sites. Any leakages should be reported and treated as per the emergency response plan. Utilize water on site responsibly. Ensure all pipelines and water containment facilities are adequately sealed to prevent leaks. Waste generated on site should be recycled as far as possible and sold/given to interested contractors. Recyclable waste should not be stored on site for excessive periods to reduced risk of environmental contamination. Refuse bins will be placed around site to collect all non-recyclable waste for disposal at the municipality. All hydrocarbons will be stored in mobile bunded containers fitted with taps. Bunded area will have adequate capacity to capacity to contain leaks. Large leaks will be cleared by reputable oil recycling company.	2	1	2	1,7	2	3	2,5	4	Low

Nature of Impact	Impact	Positive/Negative/ Neutral Impact	l Ž	Mitigation	Extent	Severity	Duration	Consequence	Probability	Frequency	Likelihood	Significance	Mitigation Rating
Soils	Potential compaction of soils in neighbouring areas. Potential contamination through littering. Potential for loss of soil & damage to soil characteristics. Initial increased potential for loss of soils and soil erosion. Potential hydrocarbon contamination to soils.	Neg	Reversible	Activity should be limited to area of disturbance. Where required the compacted soils should be disked to an adequate depth and re-vegetated with indigenous plants. Waste generated on site should be recycled as far as possible and sold/ given to interested contractors. Recycled waste should not be stored on site for excessive periods to reduced risk of environmental contamination. Refuse bins will be placed around site to collect all non-recycle waste for disposal at the municipality. Vegetate rehabilitated area as soon as possible. Vegetable berms and stockpiles. Activity should be limited to area of disturbance. Where required the compacted soils should be disked to an adequate depth and re-vegetated with indigenous plants. Re-vegetate any bare soil immediately. Inspect, especially after first heavy rain falls to ensure adequate surface water drainage. Truck, machinery and equipment will be regularly serviced to reduce risk of leaks. Any leakages should be reported and treated immediately in a reputable manner. For large spills Hazmat will called in. Loss of topsoil due to incorrect storm water management estore versent erosion. • Topsoil heaps must be diverted around the topsoil heaps, processing and stockpile area to divert runoff water away from the processing area. Site management must weekly monitor the stockpiles and should any signs of erosion become apparent soil erosion protection measures must be implemented. • The effectiveness of the storm water infrastructure needs to be continuously monitored. • The effectiveness of the storm water infrastructure needs to be continuously monitored. • The edivity must be collected and contained which that Department of Mineral Resources may impose: o Clean water (e.g. rainwater) must be kept clean and be routed to a natural watercourse by a system separate from the dirty water system. You must prevent clean water from running or spilling into dirty water systems. o Dirty water must be prevented from spilling or seeping into clean water systems. o Dirty water must	1	3	4	2,7	2	4	3	8	Low-Med
Noise	Noise nuisance caused by machinery stripping and stockpiling the topsoil.	Neg	Reversible	Noise Handling: The applicant must ensure that employees and staff conduct themselves in an acceptable manner while on site. No loud music may be permitted at the processing area. All project-associated vehicles must be equipped with silencers and maintained in a road worthy condition in terms of the Road Transport Act.	1	1	3	1,7	2	3	2,5	4	Low



Nature of Impact	Impact	Positive/Negative/ Neutral Impact	Reversibility	Mitigation	Extent	Severity	Duration	Consequence	Probability	Frequency	Likelihood	Significance	Mitigation Rating
				Trucks, machinery and equipment will be regularly serviced to ensure acceptable noise levels are not exceeded. Point sources will be enclosed where possible. Silencers will be utilized where possible. Screens will be considered if I&AP complaints are received.									
Air quality	Emissions caused by vehicles and equipment	Neg	Reversible	Emission Handling: All vehicles will be regularly services to ensure they are in proper working condition and to reduce risk of excessive emissions.	2	2	1	1,7	2	3	2,5	4	Low
SUB ACTIVITY: W	ASTE AREA				1	<u> </u>	1	1			-		
Hazardous Waste	Contamination of area with hydrocarbons or hazardous waste materials	Neg	Reversible	Contamination of surface or groundwater due to hazardous spills not cleaned: • Regular vehicle maintenance may only take place at the workshop on site. If emergency repairs are needed on equipment not able to move to the workshop, drip trays must be present. All waste products must be disposed of in a 200 litter closed container/bin to be removed from the emergency service area to the formal workshop in order to ensure proper disposal. • Any effluents containing oil, grease or other industrial substances must be collected in a suitable receptacle and removed from the site, either for resale or for appropriate disposal at a recognized facility. • Spills must be cleaned up immediately to the satisfaction of the Regional Manager of DMR by removing the spillage together with the polluted soil and by disposing it at a recognized facility. Proof must be filed. • Suitable covered receptacles must be available at all times and conveniently placed for the disposal of waste. • Non-biodegradable refuse such as glass bottles, plastic bags, metal scrap, etc., must be stored in a container with a closable lid at a collecting point, collected on a weekly basis, and disposed of at a recognized landfill site. Specific precautions must be taken to prevent refuse from being dumped on or near the processing area. • Biodegradable refuse generated must be handled as indicated above.	1	3	4	2,7	2	5	3,5	9	Low-Med

Nature of Impact	Impact	Positive/Negative/ Neutral Impact	l Ž	Mitigation	Extent	Severity	Duration	Consequence	Probability	Frequency	Likelihood	Significance	Mitigation Rating
Soils	Potential compaction of soils in neighbouring areas. Potential contamination through littering. Potential for loss of soil & damage to soil characteristics. Initial increased potential for loss of soils and soil erosion. Potential hydrocarbon contamination to soils.	Neg	Reversible	Activity should be limited to area of disturbance. Where required the compacted soils should be disked to an adequate depth and re-vegetated with indigenous plants. Waste generated on site should be recycled as far as possible and sold/ given to interested contractors. Recycled waste should not be stored on site for excessive periods to reduced risk of environmental contamination. Refuse bins will be placed around site to collect all non-recycle waste for disposal at the municipality. Vegetate rehabilitated area as soon as possible. Vegetable berms and stockpiles. Activity should be limited to area of disturbance. Where required the compacted soils should be disked to an adequate depth and re-vegetated with indigenous plants. Re-vegetate any bare soil immediately. Inspect, especially after first heavy rain falls to ensure adequate surface water drainage. Truck, machinery and equipment will be regularly serviced to reduce risk of leaks. Any leakages should be reported and treated immediately in a reputable manner. For large spills Hazmat will called in. Loss of topsoil due to incorrect storm water management estorement erosion. • Topsoil heaps must be diverted around the topsoil heaps, processing and stockpiles and should any signs of erosion become apparent soil erosion protection measures must be continuously monitored. • The effectiveness of the storm water infrastructure needs to be continuously monitored. • The effectiveness of the storm water control and waste management, developed by the Department of Water and Sanitation (DWS), and any other conditions which that Department of Mineral Resources may impose: o Dirty water must be collected and contained in a system separate from the clean water system. So Dirty water must be collected and contained in a system separate from the clean water system. o Dirty water must be tork condining in a system separate from the clean water system. So Torwater must be the prevented from spilling or seeping into clean water system. O Dirty water must be collected and conta	1	3	4	2,7	2	4	3	8	Low-Med
Visual aspect	Deterioration in visual aesthetics of the area	Neg	Reversible	Visual Mitigation: • The site must have a neat appearance and be kept in good condition at all times. • The height of the stockpiles must be controlled to manage the visual impact on the surrounding environment. • Upon rehabilitation of the processing area all infrastructure must be removed and the area must be returned to its prior status.	2	1	3	2	2	3	2,5	5	Low-Med



Nature of Impact	Impact	Positive/Negative/ Neutral Impact	Reversibility	Mitigation	Extent	Severity	Duration	Consequence	Probability	Frequency	Likelihood	Significance	Mitigation Rating
				ScreenswillbeconsideredifI&APcomplaintsarereceived.Directional lighting and soft lighting will be utilized to ensure that only areas required to be lit are lit. screens will be consideredifI&APcomplainsarereceived.Waste generated on site should be recycled as far as possible and sold/given to interested contractors. Recyclable waste should not be stored on site for excessive periods to reduced risk of environmental contamination. Refuse bins will be placed around site to collect all non-recyclable waste for disposal at the municipality.									
Fauna	Alienation of animals from the area. Potential risk to avifauna. Potential harm through littering. Loss of food, nest sites and refugia Hindrance to nocturnal animals and change in behaviour of nocturnal prey and predators. New habitat available to fauna in the area and reduced activity should result in influx of animals to the area. Impact to nocturnal insects and their predators and other nocturnal animals.	Neg	Reversible	Inform staff, contractors and visitors to not harm fauna in the area. Consider the use of bird flappers and balls on the power lines to reduce risk of birds colliding with power lines. Relocate larger animals with the aid of specialists. Ensure relevant permits are in place. Utilize directional lighting and use yellow and orange lighting where possible to reduce impacts on insects. Waste generated on site should be recycled as far as possible and sold/ given to interested contractors. Recycled waste should not be stored on site for excessive periods to reduced risk of environmental contamination. Refuse bins will be placed around site to collect all non-recycle waste for disposal at the municipality. Conduct annual surveys to monitor faunal biodiversity. Negative impact on fauna that may enter the area: • The site manager must ensure that no fauna is caught, killed, harmed, sold or played with. • Workers must be instructed to report any animals that may be trapped in the working area. • No snares may be set or nests raided for eggs or young.	2	2	4	2,7	2	5	3,5	9	Low-Med
Surface water	Potential silt-loading of drainage lines, downstream and surrounding water bodies. Potential hydrocarbon contamination which may reach downstream surface water bodies. Potential surface water contamination if leaks escape into the environment. Potential impact of mining activities on the runoff and infiltration of storm water.	Neg	Reversible	Ensure clean and dirty water separation and storm water management systems are established on site prior to construction taking place. All hydrocarbons will be stored in mobile bunded containers fitted with taps. Bunded area will have adequate capacity to capacity to contain leaks. Large leaks will be cleared by reputable oil recycling company. Inspect area for erosion and pooling and rehabilitate if necessary. Continue with surface water monitoring. Ensure water management facilities are operating adequately. Clean out silt build up over dry season. Truck, machinery and equipment will be regularly serviced to reduce risk of leaks. Any leakages should be reported and treated immediately in a reputable manner. For large spills Hazmat will called in. Pans will be placed under potential leak sites. Any leakages should be reported and treated as per the emergency response plan.	3	2	4	3	1	1	1	3	Low

Nature of Impact	Impact	Positive/Negative/ Neutral Impact	Reversibility	Mitigation	Extent	Severity	Duration	Consequence	Probability	Frequency	Likelihood	Significance	Mitigation Rating
Groundwater	Potential hydrocarbon contamination leeching into the water table. Reduction of local groundwater. Potential contamination through littering leeching into the groundwater table	Neg	Reversible	Truck, machinery and equipment will be regularly serviced to reduce risk of leaks. Any leakages should be reported and treated immediately in a reputable manner. For large spills Hazmat will called in. All leaks will be cleaned up immediately using an absorbent material. Rigs will be regularly serviced to reduce risk of leaks. Pans will be placed under potential leak sites. Any leakages should be reported and treated as per the emergency response plan. Utilize water on site responsibly. Ensure all pipelines and water containment facilities are adequately sealed to prevent leaks. Waste generated on site should be recycled as far as possible and sold/given to interested contractors. Recyclable waste should not be stored on site for excessive periods to reduced risk of environmental contamination. Refuse bins will be placed around site to collect all non-recyclable waste for disposal at the municipality. All hydrocarbons will be stored in mobile bunded containers fitted with taps. Bunded area will have adequate capacity to capacity to contain leaks. Large leaks will be cleared by reputable oil recycling company.	2	1	2	1,7	2	3	2,5	4	Low
ACTIVITY:	STRIPPING AND STOCKPILING OF TOPSO	NL											
Geology	Disturbance of geological strata	Neg	Irreversible	None.	1	3	5	3	5	5	5	15	Med-High
Hazardous Waste	Contamination of area with hydrocarbons or hazardous waste materials	Neg	Reversible	Contamination of surface or groundwater due to hazardous spills not cleaned: • Regular vehicle maintenance may only take place at the workshop on site. If emergency repairs are needed on equipment not able to move to the workshop, drip trays must be present. All waste products must be disposed of in a 200 litter closed container/bin to be removed from the emergency service area to the formal workshop in order to ensure proper disposal. • Any effluents containing oil, grease or other industrial substances must be collected in a suitable receptacle and removed from the site, either for resale or for appropriate disposal at a recognized facility. • Spills must be cleaned up immediately to the satisfaction of the Regional Manager of DMR by removing the spillage together with the polluted soil and by disposing it at a recognized facility. Proof must be filed. • Suitable covered receptacles must be available at all times and conveniently placed for the disposal of waste. • Non-biodegradable refuse such as glass bottles, plastic bags, metal scrap, etc., must be stored in a container with a closable lid at a collecting point, collected on a weekly basis, and disposed of at a recognized landfill site. Specific precautions must be taken to prevent refuse from being dumped on or near the processing area. • Biodegradable refuse generated must be handled as indicated above.	1	3	4	2,7		5	.,.	9	Low-Med
Soils	Potential compaction of soils in neighbouring areas. Potential contamination through littering. Potential for loss of soil & damage to soil characteristics. Initial increased potential for loss of soils and soil erosion. Potential hydrocarbon contamination to soils.	Neg	Reversible	Contamination of surface or groundwater due to hazardous spills not cleaned: • Regular vehicle maintenance may only take place at the workshop on site. If emergency repairs are needed on equipment not able to move to the workshop, drip trays must be present. All waste products must be disposed of in a 200 litter closed container/bin to be removed from the emergency service area to the formal workshop in order to ensure proper disposal. • Any effluents containing oil, grease or other industrial substances must be collected in a suitable receptacle and removed from the site, either for resale or for appropriate disposal at a recognized facility. • Spills must be cleaned up immediately to the satisfaction of the Regional Manager of DMR by removing the spillage together with the polluted soil and by disposing it at a recognized facility. Proof must be filed. • Suitable covered receptacles must be available at all times and conveniently placed for the disposal of waste.	1	3	4	2,7	2	4	3	8	Low-Med

Nature of Impact	Impact	Positive/Negative/ Neutral Impact	Reversibility	Mitigation	Extent	Severity	Duration	Consequence	Probability	Frequency	Likelihood	Significance	Mitigation Rating
				 Non-biodegradable refuse such as glass bottles, plastic bags, metal scrap, etc., must be stored in a container with a closable lid at a collecting point, collected on a weekly basis, and disposed of at a recognized landfill site. Specific precautions must be taken to prevent refuse from being dumped on or near the processing area. Biodegradable refuse generated must be handled as indicated above. 									
Flora	Loss of biodiversity. Potential damage to vegetation in neighbouring areas. Alien invasive encroachment	Neg	Reversible	Ensure permits are obtained to remove protected species. Relocate all protected species with aid of specialists. Only remove species in areas designated for activity and do not disturb surrounding areas. Plan activities carefully so that only vegetation that needs to be impacted is impacted. Incorporate herbaceous vegetation into soil stockpiles to maintain a seed bank. Limit activity to area of disturbance and revegetated impacted areas as soon as possible. Eradicate and control all alien invasive species on site. Rehabilitate and revegetated all areas where alien invasive species were removed. Management of weed- or invader plants: • A weed and invader plant management plan must be implemented at the site to ensure eradication of all listed invader plants in terms of the National Environmental Biodiversity Act [NEMBA] (Act No. 10 of 2004) Alien and Invasive Species Regulation GNR 598 and 599 of 2014. • Management must take responsibility to control declared invader or exotic species on the habilitated areas. The following control methods can be used: o "The plants can be uprooted, felled or cut off and can be destroyed completely." o "The plants can be treated with an herbicide that is registered for use in connection therewith and in accordance with the directions for the use of such an herbicide." • The temporary topsoil stockpiles needs to be kept free of weeds.	1	4	2	2,3	2	3	2,5	6	Low-Med
Topography	Alteration of topography	Neg	Irreversible	Keep mining in footprint	1	2	5	2,7	2	3	2,5	7	Low-Med
Land Use	Veldt fire might seriously impact on surrounding land-use (livestock/irrigation of neighbouring farmers). Degrading of grazing potential for livestock farming	Neg	Reversible	Precautionary measures such as fire breaks would be taken into account and the company will join the local FPA. Should it be found that after mining operation have ceased, that the natural vegetation of the area is unacceptable, the area would be re-vegetated with an indigenous s grass seed mix.	1	2	2	1,7	3	3	3	5	Low-Med
Visual aspect	Deterioration in visual aesthetics of the area	Neg	Reversible	Visual Mitigation: • The site must have a neat appearance and be kept in good condition at all times. • The height of the stockpiles must be controlled to manage the visual impact on the surrounding environment. • Upon rehabilitation of the processing area all infrastructure must be removed and the area must be returned to its prior status. Screens will be considered if I&AP complaints are received.	2	1	3	2	2	3	2,5	5	Low-Med



Nature of Impact	Impact	Positive/Negative/ Neutral Impact	Reversibility	Mitigation	Extent	Severity	Duration	Consequence	Probability	Frequency	Likelihood	Significance	Mitigation Rating
				Directional lighting and soft lighting will be utilized to ensure that only areas required to be lit are lit. screens will be considered if I&AP complains are received. Waste generated on site should be recycled as far as possible and sold/given to interested contractors. Recyclable waste should not be stored on site for excessive periods to reduced risk of environmental contamination. Refuse bins will be placed around site to collect all non-recyclable waste for disposal at the municipality.									
Archaeological & cultural sites	Loss of and disturbance to surface archaeological sites	Neg	Irreversible	Should artefacts or archaeological items be observed, then all activity should cease immediately, the area marked off and a specialists consulted prior to any further activity.	1	5	5	3,7	1	3	2	7	Low-Med
Noise	Noise nuisance caused by machinery stripping and stockpiling the topsoil.	Neg	Reversible	Noise Handling: The applicant must ensure that employees and staff conduct themselves in an acceptable manner while on site. No No loud music may be permitted at the processing area. All project-associated vehicles must be equipped with silencers and maintained in a road worthy condition in terms of the Road Transport Act. Trucks, machinery and equipment will be regularly serviced to ensure acceptable noise levels are not exceeded. Point sources will be enclosed where possible. Silencers will be utilized where possible. Screens will be considered if I&AP complaints are received.	1	1	3	1,7	2	3	2,5	4	Low
Air quality	Dust generation	Neg	Reversible	Dust Handling: • The liberation of dust into the surrounding environment must be effectively controlled by the use of, inter alia, water spraying and/or other dust-allaying agents. • During periods of high wind spells, the stockpiles must be dampened to control dust emission. • The site manager must ensure continuous assessment of all dust suppression equipment to confirm its effectiveness in addressing dust suppression. • Speed on the access roads must be limited to 40km/h to prevent the generation of excess dust. All contractors will enforce speed limits. • Gravel roads must be sprayed with water or an environmentally friendly dust-allaying agent that contains no PCB's (e.g. DAS products) if dust is generated above acceptable limits. Roads will be sprayed with water regularly ,especially during times of high dust generation.	2	2	1	1,7	2	3	2,5	4	Low
Air quality	Emissions caused by vehicles and equipment	Neg	Reversible	Emission Handling: All vehicles will be regularly services to ensure they are in proper working condition and to reduce risk of excessive emissions.	2	2	1	1,7	2	3	2,5	4	Low

Nature of Impact	Impact	Positive/Negative/ Neutral Impact	Reversibility	Mitigation	Extent	Severity	Duration	Consequence	Probability	Frequency	Likelihood	Significance	Mitigation Rating
Fauna	Alienation of animals from the area. Potential risk to avifauna. Potential harm through littering. Loss of food, nest sites and refugia Hindrance to nocturnal animals and change in behaviour of nocturnal prey and predators. New habitat available to fauna in the area and reduced activity should result in influx of animals to the area. Impact to nocturnal insects and their predators and other nocturnal animals.	Neg	Reversible	Inform staff, contractors and visitors to not harm fauna in the area. Consider the use of bird flappers and balls on the power lines to reduce risk of birds colliding with power lines. Relocate larger animals with the aid of specialists. Ensure relevant permits are in place. Utilize directional lighting and use yellow and orange lighting where possible to reduce impacts on insects. Waste generated on site should be recycled as far as possible and sold/ given to interested contractors. Recycled waste should not be stored on site for excessive periods to reduced risk of environmental contamination. Refuse bins will be placed around site to collect all non-recycle waste for disposal at the municipality. Conduct annual surveys to monitor faunal biodiversity. Negative impact on fauna that may enter the area: • The site manager must ensure that no fauna is caught, killed, harmed, sold or played with. • Workers must be instructed to report any animals that may be trapped in the working area. • No snares may be set or nests raided for eggs or young.	2	2	4	2,7	2	5	3,5	9	Low-Med
Surface water	Potential silt-loading of drainage lines, downstream and surrounding water bodies. Potential hydrocarbon contamination which may reach downstream surface water bodies. Potential surface water contamination if leaks escape into the environment. Potential impact of mining activities on the runoff and infiltration of storm water.	Neg	Reversible	Ensure clean and dirty water separation and storm water management systems are established on site prior to construction place. All hydrocarbons will be stored in mobile bunded containers fitted with taps. Bunded area will have adequate capacity to capacity to contain leaks. Large leaks will be cleared by reputable oil recycling company. Inspect area for erosion and pooling and rehabilitate if necessary. Continue with surface water monitoring. Ensure water management facilities are operating adequately. Clean out silt build up over dry season. Truck, machinery and equipment will be regularly serviced to reduce risk of leaks. Any leakages should be reported and treated immediately in a reputable manner. For large spills Hazmat will called in. Pans will be placed under potential leak sites. Any leakages should be reported and treated as per the emergency response plan.	3	2	4	3	1	1	1	3	Low
Groundwater	Potential hydrocarbon contamination leeching into the water table. Reduction of local groundwater. Potential contamination through littering leeching into the groundwater table	Neg	Reversible	Truck, machinery and equipment will be regularly serviced to reduce risk of leaks. Any leakages should be reported and treated immediately in a reputable manner. For large spills Hazmat will called in. All leaks will be cleaned up immediately using an absorbent material. Rigs will be regularly serviced to reduce risk of leaks. Pans will be placed under potential leak sites. Any leakages should be reported and treated as per the emergency response plan. Utilize water on site responsibly. Ensure all pipelines and water containment facilities are adequately sealed to prevent leaks. Waste generated on site should be recycled as far as possible and sold/given to interested contractors. Recyclable waste should not be stored on site for excessive periods to reduced risk of environmental contamination. Refuse bins will be placed around site to collect all non-recyclable waste for disposal at the municipality. All hydrocarbons will be stored in mobile bunded containers fitted with taps. Bunded area will have adequate capacity to capacity to contain leaks. Large leaks will be cleared by reputable oil recycling company.	2	1	2	1,7	2	3	2,5	4	Low
OPERATIONAL PH													
ACTIVITY:	DRILLING FOR CONTINUED RESOURCE E	VALUA	TION										

Nature of Impact	Impact	Positive/Negative/ Neutral Impact	Reversibility	Mitigation	Extent	Severity	Duration	Consequence	Probability	Frequency	Likelihood	Significance	Mitigation Rating
Soils	Potential compaction of soils in neighbouring areas. Potential contamination through littering. Potential for loss of soil & damage to soil characteristics. Initial increased potential for loss of soils and soil erosion. Potential hydrocarbon contamination to soils.	Neg	Reversible	Activity should be limited to area of disturbance. Where required the compacted soils should be disked to an adequate depth and re-vegetated with indigenous plants. Waste generated on site should be recycled as far as possible and sold/ given to interested contractors. Recycled waste should not be stored on site to collect all non-recycle waste for disposal at the municipality. Vegetate rehabilitated area as soon as possible. Vegetable berms and stockpiles. Activity should be limited to area of disturbance. Where required the compacted soils should be disked to an adequate depth and re-vegetated with indigenous plants. Re-vegetate any bare soil immediately. Inspect, especially after first heavy rain falls to ensure adequate surface water drainage. Truck, machinery and equipment will be regularly serviced to reduce risk of leaks. Any leakages should be reported and treated immediately in a reputable manner. For large spills Hazmat will called in. Loss of topsoil due to incorrect storm water management estorem and setter boundaries of the study area to divert runoff water away from the processing area. Site management must weekly monitor the stockpiles and should any signs of erosion protection measures must be continuously monitored. • The effectiveness of the storm water infrastructure needs to be continuously monitored. • The effectiveness of the storm water control and waste management, developed by the Department of Water and Sanitation (DWS), and any other conditions which that Department of Mineral Resources may impose: o Diety water must be collected and contained in a system separate from the clean water system. So Dirty water must be collected and contained in a system separate from the clean water system. o Dirty water must be collected and contained in a system separate from the clean water system. So Dirty water must be collected and contained in a system separate from the clean water systems. o Dirty water must be collected and contained in a system separate from the clean water systems. So The stat	1	3	4	2,7	2	3	2,5		Low-Med
Noise	Noise nuisance generated by drilling equipment	Neg	Reversible	Prospecting alternatives will be considered to reduce noise and associated vibrations	2	1	1	1,3	1	3	2	3	Low



Nature of Impact	Impact	Positive/Negative/ Neutral Impact	Reversibility	Mitigation	Extent	Severity	Duration	Consequence	Probability	-requency	-ikelihood	Significance	Mitigation Rating
Hazardous Waste	Contamination of area with hydrocarbons or hazardous waste materials	Neg	Reversible	Contamination of surface or groundwater due to hazardous spills not cleaned: • Regular vehicle maintenance may only take place at the workshop on site. If emergency repairs are needed on equipment not able to move to the workshop, drip trays must be present. All waste products must be disposed of in a 200 litter closed container/bin to be removed from the emergency service area to the formal workshop in order to ensure proper disposal. • Any effluents containing oil, grease or other industrial substances must be collected in a suitable receptacle and removed from the site, either for resale or for appropriate disposal at a recognized facility. • Spills must be cleaned up immediately to the satisfaction of the Regional Manager of DMR by removing the spillage together with the polluted soil and by disposing it at a recognized facility. Proof must be filed. • Suitable covered receptacles must be available at all times and conveniently placed for the disposal of waste. • Non-biodegradable refuse such as glass bottles, plastic bags, metal scrap, etc., must be stored in a container with a closable lid at a collecting point, collected on a weekly basis, and disposed of at a recognized landfill site. Specific precautions must be taken to prevent refuse from being dumped on or near the processing area. • Biodegradable refuse generated must be handled as indicated above.	1	3	4	2,7	2	5	3,5	9	Low-Med
Flora	Loss of biodiversity. Potential damage to vegetation in neighbouring areas. Alien invasive encroachment	Neg	Reversible	Ensure permits are obtained to remove protected species. Relocate all protected species with aid of specialists. Only remove species in areas designated for activity and do not disturb surrounding areas. Plan activities carefully so that only vegetation that needs to be impacted is impacted. Incorporate herbaceous vegetation into soil stockpiles to maintain a seed bank. Limit activity to area of disturbance and revegetated impacted areas as soon as possible. Eradicate and control all alien invasive species on site. Rehabilitate and revegetated all areas where alien invasive species were removed. Management of weed- or invader plants: • A weed and invader plant management plan must be implemented at the site to ensure eradication of all listed invader plants in terms of the National Environmental Biodiversity Act [NEMBA] (Act No. 10 of 2004) Alien and Invasive Species Regulation GNR 598 and 599 of 2014. • Management must take responsibility to control declared invader or exotic species on the habilitated areas. The following control methods can be uprooted, felled or cut off and can be destroyed completely." o "The plants can be uprooted, felled or cut off and can be destroyed completely." o "The plants can be treated with an herbicide that is registered for use in connection therewith and in accordance with the directions for the use of such an herbicide." • The temporary topsoil stockpiles needs to be kept free of weeds.	1	4	2	2,3	2	3	2,5	6	Low-Med
Topography	Alteration of topography	Neg	Irreversible	Keep mining in footprint	1	2	5	2,7	2	3	2,5	7	Low-Med
Geology	Disturbance of geological strata	Neg	Irreversible	None.	1	3	5	3	5	1	3	9	Low-Med



Nature of Impact	Impact	Positive/Negative/ Neutral Impact	l x	Mitigation	Extent	Severity	Duration	Consequence	Probability	Frequency	Likelihood	Significance	Mitigation Rating
Land Use	Veldt fire might seriously impact on surrounding land-use (livestock/irrigation of neighbouring farmers). Degrading of grazing potential for livestock farming	Neg	Reversible	Precautionary measures such as fire breaks would be taken into account and the company will join the local FPA. Should it be found that after mining operation have ceased, that the natural vegetation of the area is unacceptable, the area would be re-vegetated with an indigenous s grass seed mix.	1	2	2	1,7	3	3	3	5	Low-Med
Visual aspect	Deterioration in visual aesthetics of the area	Neg	Reversible	Visual • The site must have a neat appearance and be kept in good condition at all times. • The height of the stockpiles must be controlled to manage the visual impact on the surrounding environment. • Upon rehabilitation of the processing area all infrastructure must be removed and the area must be returned to its prior status. Screens will be considered if I&AP complaints are received. Directional lighting and soft lighting will be utilized to ensure that only areas required to be lit are lit. screens will be considered if I&AP complains are received. Waste generated on site should be recycled as far as possible and sold/given to interested contractors. Recyclable waste should not be stored on site for excessive periods to reduced risk of environmental contamination. Refuse bins will be placed around site to collect all non-recyclable waste for disposal at the municipality.	2	1	3	2	2	3	2,5	5	Low-Med
Archaeological & cultural sites	Loss of and disturbance to surface archaeological sites	Neg	Irreversible	Should artefacts or archaeological items be observed, then all activity should cease immediately, the area marked off and a specialists consulted prior to any further activity.	1	5	5	3,7	1	3	2	7	Low-Med
Noise	Noise nuisance generated by drilling equipment	Neg	Reversible	Prospecting alternatives will be considered to reduce noise and associated vibrations	1	1	1	1	1	3	2	2	Low
Air quality	Dust generation	Neg	Reversible	Dust Handling: • The liberation of dust into the surrounding environment must be effectively controlled by the use of, inter alia, water spraying and/or other dust-allaying agents. • During periods of high wind spells, the stockpiles must be dampened to control dust emission. • The site manager must ensure continuous assessment of all dust suppression equipment to confirm its effectiveness in addressing dust suppression. • Speed on the access roads must be limited to 40km/h to prevent the generation of excess dust. All contractors will enforce speed limits. • Gravel roads must be sprayed with water or an environmentally friendly dust-allaying agent that contains no PCB's (e.g. DAS products) if dust is generated above acceptable limits. Roads will be sprayed with water regularly ,especially during times of high dust generation.	1	1	1	1	1	3	2	2	Low



Nature of Impact	Impact	Positive/Negative/ Neutral Impact	Reversibility	Mitigation	Extent	Severity	Duration	Consequence	Probability	Frequency	Likelihood	Significance	Mitigation Rating
Fauna	Alienation of animals from the area. Potential risk to avifauna. Potential harm through littering. Loss of food, nest sites and refugia Hindrance to nocturnal animals and change in behaviour of nocturnal prey and predators. New habitat available to fauna in the area and reduced activity should result in influx of animals to the area. Impact to nocturnal insects and their predators and other nocturnal animals.	Neg	Reversible	Inform staff, contractors and visitors to not harm fauna in the area. Consider the use of bird flappers and balls on the power lines to reduce risk of birds colliding with power lines. Relocate larger animals with the aid of specialists. Ensure relevant permits are in place. Utilize directional lighting and use yellow and orange lighting where possible to reduce impacts on insects. Waste generated on site should be recycled as far as possible and sold/ given to interested contractors. Recycled waste should not be stored on site for excessive periods to reduced risk of environmental contamination. Refuse bins will be placed around site to collect all non-recycle waste for disposal at the municipality. Conduct annual surveys to monitor faunal biodiversity. Negative impact on fauna that may enter the area: • The site manager must ensure that no fauna is caught, killed, harmed, sold or played with. • Workers must be instructed to report any animals that may be trapped in the working area. • No snares may be set or nests raided for eggs or young.	2	2	4	2,7	2	5	3,5	9	Low
Surface water	Potential silt-loading of drainage lines, downstream and surrounding water bodies. Potential hydrocarbon contamination which may reach downstream surface water bodies. Potential surface water contamination if leaks escape into the environment. Potential impact of mining activities on the runoff and infiltration of storm water.	Neg	Reversible	Ensure clean and dirty water separation and storm water management systems are established on site prior to construction taking place. All hydrocarbons will be stored in mobile bunded containers fitted with taps. Bunded area will have adequate capacity to capacity to contain leaks. Large leaks will be cleared by reputable oil recycling company. Inspect area for erosion and pooling and rehabilitate if necessary. Continue with surface water monitoring. Ensure water management facilities are operating adequately. Clean out silt build up over dry season. Truck, machinery and equipment will be regularly serviced to reduce risk of leaks. Any leakages should be reported and treated immediately in a reputable manner. For large spills Hazmat will called in. Pans will be placed under potential leak sites. Any leakages should be reported and treated as per the emergency response plan.	2	1	2	1,7	2	3	2,5	4	Low
Groundwater	Potential hydrocarbon contamination leeching into the water table. Reduction of local groundwater. Potential contamination through littering leeching into the groundwater table	Neg	Reversible	Truck, machinery and equipment will be regularly serviced to reduce risk of leaks. Any leakages should be reported and treated immediately in a reputable manner. For large spills Hazmat will called in. All leaks will be cleaned up immediately using an absorbent material. Rigs will be regularly serviced to reduce risk of leaks. Pans will be placed under potential leak sites. Any leakages should be reported and treated as per the emergency response plan. Utilize water on site responsibly. Ensure all pipelines and water containment facilities are adequately sealed to prevent leaks. Waste generated on site should be recycled as far as possible and sold/given to interested contractors. Recyclable waste should not be stored on site for excessive periods to reduced risk of environmental contamination. Refuse bins will be placed around site to collect all non-recyclable waste for disposal at the municipality. All hydrocarbons will be stored in mobile bunded containers fitted with taps. Bunded area will have adequate capacity to capacity to contain leaks. Large leaks will be cleared by reputable oil recycling company.	3	3	4	3,3	1	1	1	3	Low
Social & Safety	Health and Safety Risk by Prospecting Activities.	Neg	Reversible	Ensure procedures in place to compensate for damage. Ensure that all power-related structures are adequately marked with relevant signs and warnings and fenced off.	1	3	1	1,7	1	3	2	3	Low



Nature of Impact	Impact	Positive/Negative/ Neutral Impact	Reversibility	Mitigation	Extent	Severity	Duration	Consequence	Probability	Frequency	Likelihood	Significance	Mitigation Rating
	Potential danger to surrounding communities												
ACTIVITY: GENER					1	1	1	1	1				
SUB ACTIVITY: CR	EATION OF JOBS												
Social & Safety	Potential for more employment	Pos	Reversible	N/A	2	1	2	1,7	2	3	2,5	4	Low
SUB ACTIVITY: AB	LUTION FACILITIES			·		•				•			
Groundwater	Portable Toilets Potential harm through sewage leaks	Neg	Reversible	Portable toilets will be managed by reputable contractors and inspected daily for potential leaks	1	2	3	2	2	5	3,5	7	Low-Med
Surface water	Portable Toilets Potential harm through sewage leaks	Neg	Reversible	Portable toilets will be managed by reputable contractors and inspected daily for potential leaks	1	2	3	2	2	5	3,5	7	Low-Med
Noise	Portable Toilets Potential harm through sewage leaks	Neg	Reversible	Portable toilets will be managed by reputable contractors and inspected daily for potential leaks	1	1	3	1,7	2	3	2,5	4	Low
Visual aspect	Portable Toilets Potential harm through sewage leaks	Neg	Reversible	Portable toilets are to be emptied and cleaned regularly. Ensure reputable contractors are utilize for management of facilities. Portable toilets will be managed by a reputable contractor and inspected daily for any potential leaks. Water should not be released into the surrounding environment unless relevant permission obtained from DWS	2	1	3	2	2	3	2,5	5	Low-Med
Soils	Portable Toilets Potential harm through sewage leaks	Neg	Reversible	Portable toilets will be managed by reputable contractors and inspected daily for potential leaks	1	2	5	2,7	2	5	3,5	9	Low-Med
SUB ACTIVITY: WA	ASTE GENERATION			•		<u> </u>				_		•	
Fauna	Potential harm through littering	Neg	Reversible	Waste generated on site should be recycled as far as possible and sold/ given to interested contractors. Recycled waste should not be stored on site for excessive periods to reduced risk of environmental contamination. Refuse bins will be placed around site to collect all non-recycle waste for disposal at the municipality.	1	3	4	2,7	2	5	3,5	9	Low-Med
GROUNDWATER	Potential contamination through littering	Neg	Reversible	Waste generated on site should be recycled as far as possible and sold/ given to interested contractors. Recycled waste should not be stored on site for excessive periods to reduced risk of environmental contamination. Refuse bins will be placed around site to collect all non-recycle waste for disposal at the municipality.	1	3	4	2,7	2	4	3	8	Low-Med
Soils	Potential contamination through littering	Neg	Reversible	Waste generated on site should be recycled as far as possible and sold/ given to interested contractors. Recycled waste should not be stored on site for excessive periods to reduced risk of environmental contamination. Refuse bins will be placed around site to collect all non-recycle waste for disposal at the municipality.	2	1	3	2	2	3	2,5	5	Low-Med

Nature of Impact	Impact	Positive/Negative/ Neutral Impact	Reversibility	Mitigation	Extent	Severity		U U				Significance	Mitigation Rating
Sensitive Landscape	Potential contamination through littering	Neg	Reversible	Pans and artificial watering points must be cordoned off with at least 100m horizontal distance buffer zones and no activity is too take place within these areas. Consideration should be given to create alternative watering point if existing artificial water point will be disturbed.	2	2	4	2,7	2	5	3,5	9	Low-Med
Surface water	Potential contamination through littering	Neg	Reversible	Waste generated on site should be recycled as far as possible and sold/ given to interested contractors. Recycled waste should not be stored on site for excessive periods to reduced risk of environmental contamination. Refuse bins will be placed around site to collect all non-recycle waste for disposal at the municipality.	3	2	4	3	1	1	1	3	Low
Groundwater	Potential contamination through littering	Neg	Reversible	Waste generated on site should be recycled as far as possible and sold/ given to interested contractors. Recycled waste should not be stored on site for excessive periods to reduced risk of environmental contamination. Refuse bins will be placed around site to collect all non-recycle waste for disposal at the municipality.	2	1	2	1,7	2	3	2,5	4	Low
DECOMMISSIONIN	IG PHASE							<u> </u>					
ACTIVITY:	SLOPING, LANDSCAPING AND REPLACE	MENT (OF TOPSOIL O	VER DISTURBED AREA (FINAL REHABILITATION)									
Soils	Potential compaction of soils in neighbouring areas. Potential contamination through littering. Potential for loss of soil & damage to soil characteristics. Initial increased potential for loss of soils and soil erosion. Potential hydrocarbon contamination to soils.	Neg	Reversible	Activity should be limited to area of disturbance. Where required the compacted soils should be disked to an adequate depth and re-vegetated with indigenous plants. Waste generated on site should be recycled as far as possible and sold/ given to interested contractors. Recycled waste should not be stored on site for excessive periods to reduced risk of environmental contamination. Refuse bins will be placed around site to collect all non-recycle waste for disposal at the municipality. Vegetate rehabilitated area as soon as possible. Vegetable berms and stockpiles. Activity should be limited to area of disturbance. Where required the compacted soils should be disked to an adequate depth and re-vegetated with indigenous plants. Re-vegetate any bare soil immediately. Inspect, especially after first heavy rain falls to ensure adequate surface water drainage. Truck, machinery and equipment will be regularly serviced to reduce risk of leaks. Any leakages should be reported and treated immediately in a reputable manner. For large spills Hazmat will called in. Loss of topsoil due to incorrect storm water management • Storm water must be diverted around the topsoil heaps, processing and stockpile areas to prevent erosion. • Topsoil heaps must be stockpiled along the northerm and western boundaries of the study area to divert runoff water away from the processing area. Site management must weekly monitor the stockpiles and should any signs of erosion become apparent soil erosion protection measures must be implemented. • The effectiveness of the storm water infrastructure needs to be continuously monitored. • The activity must be conducted in accordance with the Best Practice Guideline for small scale mining that relates to storm water management, erosion and sediment control and waste management, developed by the Department of Water and Sanitation (DWS), and any other conditions which that Department of Mineral Resources may impose: o Clean water (e.g. rainwater) must be kept clean and be routed to a natural watercourse	1	2	1	1,3	2	3	2,5	3	Low



Nature of Impact	Impact	Positive/Negative/	Reversibility	Mitigation	Extent	Severity	Duration	Consequence	Probability	-requency	-ikelihood	Significance	Mitigation Rating
				dirty water system. You must prevent clean water from running or spilling into dirty water systems. o Dirty water must be collected and contained in a system separate from the clean water system. o Dirty water must be prevented from spilling or seeping into clean water systems. o Storm water management must apply for the entire life cycle of the site and over different hydrological cycles (rainfall patterns). o The statutory requirements of various regulatory agencies and the interests of stakeholders must be considered and incorporated into the storm water management.									
Soils	Soils replaced and ameliorated	Pos	Reversible	Ensure activities occur only within the designated areas and stockpile and revegetated soil as soon as possible. Topsoil will be removed before mining activities commence and stored outside of the active mining cell.	1	3	4	2,7	2	3	2,5	7	Low-Med
Flora	Loss of biodiversity. Potential damage to vegetation in neighbouring areas. Alien invasive encroachment	Neg	Reversible	 Ensure permits are obtained to remove protected species. Relocate all protected species with aid of specialists. Only remove species in areas designated for activity and do not disturb surrounding areas. Plan activities carefully so that only vegetation that needs to be impacted is impacted. Incorporate herbaceous vegetation into soil stockpiles to maintain a seed bank. Limit activity to area of disturbance and revegetated impacted areas as soon as possible. Eradicate and control all alien invasive species on site. Rehabilitate and revegetated all areas where alien invasive species were removed. Management of weed- or invader plants: A weed and invader plant management plan must be implemented at the site to ensure eradication of all listed invader plants in terms of the National Environmental Biodiversity Act [NEMBA] (Act No. 10 of 2004) Alien and Invasive Species Regulation GNR 598 and 599 of 2014. Management must take responsibility to control declared invader or exotic species on the habilitated areas. The following control methods can be used: o "The plants can be uprooted, felled or cut off and can be destroyed completely." o "The plants can be treated with an herbicide that is registered for use in connection therewith and in accordance with the directions for the use of such an herbicide." 	1	4	2	2,3		3	2,5		Low-Med
Flora	Area revegetated with indigenous plants	Pos	Reversible	Rehabilitate disturbed areas with natural indigenous flora. Monitor for cover abundance.	1	2	2	1,7	3	4	3,5	6	Low-Med
Topography	Alteration of topography	Neg	Irreversible	Keep mining in footprint. Excavation areas will be sloped during rehabilitation to even out depressions.	1	2	5	2,7	2	3	2,5	7	Low-Med

Nature of Impact	Impact	Positive/Negative/ Veutral Impact	Reversibility	Mitigation	Extent	Severity	Duration	Consequence	Probability	-requency	Likelihood	Significance	Mitigation Rating
Topography	Eradication of trenches and berms. Re-contouring of area for free surface water drainage. Eradication of stockpiles	Pos	Irreversible	Monitor, especially after first heavy rain falls to ensure adequate surface water drainage	1	2	5	2,7	2	3	2,5	7	Low-Med
Land Use	Veldt fire might seriously impact on surrounding land-use (livestock/irrigation of neighbouring farmers). Degrading of grazing potential for livestock farming	Neg	Reversible	Precautionary measures such as fire breaks would be taken into account and the company will join the local FPA. Should it be found that after mining operation have ceased, that the natural vegetation of the area is unacceptable, the area would be re-vegetated with an indigenous s grass seed mix.	1	2	2	1,7	3	3	3	5	Low-Med
Visual aspect	Improved aesthetics through rehabilitation	Pos	Reversible	Visual Mitigation: • The site must have a neat appearance and be kept in good condition at all times. • The height of the stockpiles must be controlled to manage the visual impact on the surrounding environment. • Upon rehabilitation of the processing area all infrastructure must be removed and the area must be returned to its prior status. Screens will be considered if I&AP complaints are received. Directional lighting and soft lighting will be utilized to ensure that only areas required to be lit are lit. screens will be considered if I&AP complains are received. Waste generated on site should be recycled as far as possible and sold/given to interested contractors. Recyclable waste should not be stored on site for excessive periods to reduced risk of environmental contamination. Refuse bins will be placed around site to collect all non-recyclable waste for disposal at the municipality.	2	1	3	2	2	3	2,5	5	Low-Med
Noise	Noise nuisance caused by machinery	Neg	Reversible	Noise Handling: The applicant must ensure that employees and staff conduct themselves in an acceptable manner while on site. No No loud music may be permitted at the processing area. All project-associated vehicles must be equipped with silencers and maintained in a road worthy condition in terms of the Road Transport Act. The applicant must be equipped with silencers and maintained in a road worthy condition in terms of the Road Transport Act.	2	1	4	2,3	3	3	3	7	Low-Med
Air quality	Dust nuisance caused during landscaping activities	Neg	Reversible	Dust will be contained within the property boundaries and will therefore affect only the landowner.	2	2	1	1,7	2	3	2,5	4	Low
Air quality	Emission Monitoring: • The emissions generated by the processing activities must be continuously monitored, and addressed by the implementation of dust suppression methods.	Neg	Reversible	Emission Handling: All vehicles will be regularly services to ensure they are in proper working condition and to reduce risk of excessive emissions.	2	2	1	1,7	2	3	2,5	4	Low



Nature of Impact	Impact	tive/ :t		Mitigation									ing
		Positive/Negative/ Neutral Impact	Reversibility		Extent	Severity	Duration	Consequence	Probability	Frequency	Likelihood	Significance	Mitigation Rating
Fauna	Reintroduction of fauna attracted to flora to the area	Pos	Reversible	Inform staff, contractors and visitors to not harm fauna in the area. Conduct annual surveys to monitor faunal biodiversity.	1	2	3	2	1	3	2	4	Low
Social & Safety	Health and safety risk posed by un-sloped areas	Neg	Reversible	Ensure that all stuff are made aware of all working conditions on site	2	1	3	2	1	3	2	4	Low
Surface water	Potential silt-loading of drainage lines, downstream and surrounding water bodies. Potential hydrocarbon contamination which may reach downstream surface water bodies. Potential surface water contamination if leaks escape into the environment. Potential impact of mining activities on the runoff and infiltration of storm water.	Neg	Reversible	Ensure clean and dirty water separation and storm water management systems are established on site prior to construction taking place. All hydrocarbons will be stored in mobile bunded containers fitted with taps. Bunded area will have adequate capacity to capacity to contain leaks. Large leaks will be cleared by reputable oil recycling company. Inspect area for erosion and pooling and rehabilitate if necessary. Continue with surface water monitoring. Ensure water management facilities are operating adequately. Clean out silt build up over dry season. Truck, machinery and equipment will be regularly serviced to reduce risk of leaks. Any leakages should be reported and treated immediately in a reputable manner. For large spills Hazmat will called in. Pans will be placed under potential leak sites. Any leakages should be reported and treated as per the emergency response plan.	2	1	2	1,7	2	3	2,5	4	Low
Surface water	Containment of dirty water. Improve response to issues relating to deterioration of surface water quality or quantity. free drainage resorted to area. Revegetation of disturbed areas reduces risk of silt loading on downstream water bodies. Large area of surface water runoff return to catchment		Reversible	Monitor area for erosion and pooling and rehabilitate if necessary. Continue with Surface water monitoring. Ensure water management facilities are operating adequately. Clean out silt build up over dry season.	2	1	2	1,7	2	3	2,5	4	Low
Hazardous Waste	Contamination of area with hydrocarbons or hazardous waste materials	Neg	Reversible	Truck, machinery and equipment will be regularly serviced to reduce risk of leaks. Any leakages should be reported and treated immediately in a reputable manner. For large spills Hazmat will called in. All leaks will be cleaned up immediately using an absorbent material. Rigs will be regularly serviced to reduce risk of leaks. Pans will be placed under potential leak sites. Any leakages should be reported and treated as per the emergency response plan. Utilize water on site responsibly. Ensure all pipelines and water containment facilities are adequately sealed to prevent leaks. Waste generated on site should be recycled as far as possible and sold/given to interested contractors. Recyclable waste should not be stored on site for excessive periods to reduced risk of environmental contamination. Refuse bins will be placed around site to collect all non-recyclable waste for disposal at the municipality. All hydrocarbons will be stored in mobile bunded containers fitted with taps. Bunded area will have adequate capacity to capacity to contain leaks. Large leaks will be cleared by reputable oil recycling company.	1	3	4	2,7	2	5	3,5	9	Low-Med



Rugron Exploration Co (Pty) Ltd

Nature of Impact	Impact	Positive/Negative/ Neutral Impact	Reversibility	Mitigation	Extent	Severity	Duration	Consequence	Probability	Frequency	Likelihood	Significance	Mitigation Rating
Groundwater	Potential hydrocarbon contamination leeching into the water table. Reduction of local groundwater. Potential contamination through littering leeching into the groundwater table	Neg	Reversible	Truck, machinery and equipment will be regularly serviced to reduce risk of leaks. Any leakages should be reported and treated immediately in a reputable manner. For large spills Hazmat will called in. All leaks will be cleaned up immediately using an absorbent material. Rigs will be regularly serviced to reduce risk of leaks. Pans will be placed under potential leak sites. Any leakages should be reported and treated as per the emergency response plan. Utilize water on site responsibly. Ensure all pipelines and water containment facilities are adequately sealed to prevent leaks. Waste generated on site should be recycled as far as possible and sold/given to interested contractors. Recyclable waste should not be stored on site for excessive periods to reduced risk of environmental contamination. Refuse bins will be placed around site to collect all non-recyclable waste for disposal at the municipality. All hydrocarbons will be stored in mobile bunded containers fitted with taps. Bunded area will have adequate capacity to capacity to contain leaks. Large leaks will be cleared by reputable oil recycling company.	2	1	2	1,7	2	3	2,5	4	Low
Groundwater	Improve response to issues relating to deterioration of groundwater quality or quantity	Pos	Reversible	Specialist must be consulted f issues with groundwater are observed and qualities do not fall within the DWS target qualities or water qualities for livestock watering. Any affected registered water user must be compensated if levels an quality are impacted by the mining activities	2	1	2	1,7	2	5	3,5	6	Low-Med

j) Assessment of each identified potentially significant impact and risk

(This section of the report must consider all the known typical impacts of each of the activities (including those that could or should have been identified by knowledgeable persons and not only those that were raised by registered interested and affected parties).

	POTENTIAL IMPACT	ASPECTS AFFECTED		ш	MITIGATION TYPE	ш
NAME OF ACTIVITY			PHASE	SIGNIFICANCE		SIGNIFICANC
whether listed or I	(Including the potential impacts for cumulative impacts)		In which impact is anticipated	f not mitigated	(modify, remedy, control, or stop) through (e.g. noise control measures, storm-water control, dust control, rehabilitation, design measures, blasting controls, avoidance, relocation, alternative activity etcetc)	f mitigated
(E.g. Excavations, blasting, stockpiles, discard dumps or dams, Loading, hauling and transport, r Water supply dams and boreholes, accommodation, offices, ablution, stores, workshops, processing plant, storm water control, berms, roads, pipelines, power lines,	(e.g. dust, noise, drainage surface disturbance, fly rock, surface water contamination, groundwater contamination, air pollution etcetc)		(e.g. Construction, commissioning, operational I Decommissioning, closure, post-closure))		E.g. Modify through alternative method. Control through noise control. Control through management and monitoring. Remedy through rehabilitation.	
	Dust Generation	Dust will be contained within the property boundaries and will therefore affect only the landowner.		Med	Control: Dust suppression	Low- Med
	Emissions	Emissions will be contained within the property boundaries and will therefore affect only the landowner.		Low- Med	Control: Emissions	Low- Med
	Loss and disturbance to surface archaeological sites	Archaeological and Cultural Sites		Med	Control: Survey area before site clearance	Low
	Potential disruption to grave sites	Archaeological and Cultural Sites		Med	Control: Survey area before site clearance	Low
IST	Potential hydrocarbon contamination from leeching into the water table	Surface Water	es	Low- Med	Control through proper site management	Low
SPECIALIST	Loss of food, nest sites and refugia	Flora	it pha	Low- Med	Control: Implementation of fauna protection measures	Low- Med
	Potential damage to or destruction of sensitive faunal habitats: Pans & Watering Points	Surface Water	hmen	Med	Control: Implementation of fauna protection measures	Low- Med
VARIOUS	Loss of biodiversity.	Flora	Establishment phase	Low- Med		Low- Med
B≺	Increased noise levels	The noise impact should be contained within the boundaries of the property, and will represent the current noise levels of the farm.		Low- Med	Control: Noise control measures	Low
SITE VISITS	Potential compaction of soils in neighbouring areas. Potential contamination through littering. Potential for loss of soil & damage to soil characteristics. Initial increased potential for loss of soils and soil erosion. Potential hydrocarbon contamination	Loss of topsoil will affect the rehabilitation of the processing area and the future agricultural potential of the site.	Construction / Site	Low	Control: Storm water management Site Management Soil Management	Low

	POTENTIAL IMPACT	ASPECTS AFFECTED		ANCE	MITIGATION TYPE	ANCE
ACTIVITY			PHASE	SIGNIFICANCE		SIGNIFIC/
	Potential hydrocarbon contamination to soils	Soils	t phase	Med	Control: Storm water management Site Management Soil Management	MO
	increased risk of erosion	Soils	Establishment	-ow-Med	Control: Storm water management Site Management Soil Management	
	Potential for damage or destruction of sensitive faunal habitats: Pans and watering points	Surface Water Bodies	Site	-ow-Med	<u>Control:</u> Surface water Management Implement storm water control measures. Measures will be implemented as subscribed by DWS.	
	Potential hydro carbonation contamination form leaks or spills which may reach downstream surface water bodies	Surface Water	Construction /	_ow-Med L	Control: Surface water Management Implement storm water control measures. Measures will be implemented as subscribed by DWS.	
	Road degradation. Increased potential for road incidences Potential distraction to road users	All road users will be affected	Operational 0 phase	Mo.	Control & Remedy: Road management	Medium-High L
OF SITE WITH VISIBLE BEACONS.	No impact could be identified other than the beacons being outside the boundaries of the approved processing area.	N/A	Construction / Constr		N/A	
	If the infrastructure is established within the boundaries of the approved mining area, no impact could be identified.	N/A		N/A	N/A	
.:	Portable Toilets Potential harm through sewage leaks	Groundwater	Site		Control through proper site management	
	Portable Toilets Potential harm through sewage leaks	Surface Water	on / S ent p	Med .	Control through proper site management	
5	Portable Toilets Potential harm through sewage leaks	Soils	Construction / S Establishment p	Med	Control through proper site management	
АКІЕ	Portable Toilets Potential harm through sewage leaks	Social	Cons¹ Estab	Med	Control through proper site management	
	Deterioration in visual aesthetics of the area	The visual impact may affect the aesthetics of the landscape.		-ow-	Control: Implementation of proper housekeeping	
	Dust nuisance caused by the disturbance of soil.	Dust will be contained within the property boundaries and will therefore affect only the landowner.		Med	<u>Control:</u> Dust suppression	
JRE WIT	Emissions caused by vehicles and equipment	Emissions will be contained within the property boundaries and will therefore affect only the landowner.		Med	Control: Emissions	
IRUCTL	Noise nuisance caused by machinery stripping and stockpiling the topsoil.	The noise impact should be contained within the boundaries of the property, and will represent the current noise levels of the farm.	ā	Med	Control: Noise control measures	
INFRASTRUCTURE WITHIN BOUNDARIES OF	Loss of biodiversity. Potential damage to vegetation in neighbouring areas. Alien invasive encroachment	Flora	Operational	Low- Med	Control & Remedy: Implementation of weed control and weed/invader plant management plan	-wo



	POTENTIAL IMPACT	ASPECTS AFFECTED		ICE	MITIGATION TYPE	CE
NAME OF ACTIVITY			PHASE	SIGNIFICANCE		SIGNIFICANCE
					Management of buffer areas and demarcation of work areas. Modify: Consider use of a less sensitive area	
OF SITE.	Potential compaction of soils in neighbouring areas. Potential contamination through littering. Potential for loss of soil & damage to soil characteristics. Initial increased potential for loss of soils and soil erosion. Potential hydrocarbon contamination to soils.	Loss of topsoil will affect the rehabilitation of the processing area and the future agricultural potential of the site.		Med	Control: Storm water management Site Management Soil Management	Low – Medium
S	Contamination of area with hydrocarbons or hazardous waste materials	Contamination may cause surface or ground water pollution if not addressed		Med	Control: Waste management	Low- Med
BOUNDARIE	Alteration of topography	Topography		Medium N -High	Control: Surface water Monitoring	-Medium-L High
	Loss of and disturbance to surface archaeological sites	Artefacts or graves	1	Med N	Control: Survey area before site clearance	Low-Ned F
E WITHIN	Potential hydrocarbon contamination leeching into the water table. Reduction of local groundwater. Potential contamination through littering leeching into the groundwater table	Groundwater pollution		Med	Control: Proper site management.	Low
INFRASTRUCTURI	 Potential silt-loading of drainage lines, downstream and surrounding water bodies. Potential hydrocarbon contamination which may reach downstream surface water bodies. Potential surface water contamination if leaks escape into the environment. Potential impact of mining activities on the runoff and infiltration of storm 	Surface water Bodies		ow-Med	<u>Control:</u> Surface water Management Implement storm water control measures. Measures will be implemented as subscribed by DWS.	мо
ORARY BUILDINGS AND II	water.Alienation of animals from the area.Potential risk to avifauna.Potential harm through littering.Loss of food, nest sites and refugiaHindrance to nocturnal animals and change in behaviour of nocturnalprey and predators.New habitat available to fauna in the area and reduced activity shouldresult in influx of animals to the area.Impact to nocturnal insects and their predators and other nocturnal	The impact of the fauna of the area will not be significant as vibration and noise will drive the fauna away	al phase	Med	Control: Implementation of fauna protection measures	ow-Med Lo
- TEMPO	animals. Veldt fire might seriously impact on surrounding land-use (livestock/irrigation of neighbouring farmers). Degrading of grazing potential for livestock farming	Land use	Operational	Low- Med	Control: Fire	Low- Med
ESTABLISHMENT OF	Influx of unsuccessful job seekers which may informally settle in area. Potential danger to surrounding communities	Social	Construction / Site C	Med	Control through proper site management	Low-Med N
STRI I PPIN G AND STOC	Deterioration in visual aesthetics of the area	The visual impact may affect the aesthetics of the landscape.	Opera(tional F	Low- Med	Control: Implementation of proper housekeeping	Low- I Med

	POTENTIAL IMPACT	ASPECTS AFFECTED		Щ	MITIGATION TYPE	L H
NAME OF ACTIVITY			PHASE	SIGNIFICANCE		SIGNIFICANCE
	Dust nuisance caused by the disturbance of soil.	Dust will be contained within the property boundaries and will therefore affect only the landowner.		Med	Control: Dust suppression	o Mo
	Emissions caused by vehicles and equipment	Emissions will be contained within the property boundaries and will therefore affect only the landowner.		≥₽	Control: Emissions	Low
	Noise nuisance caused by machinery stripping and stockpiling the topsoil.	The noise impact should be contained within the boundaries of the property, and will represent the current noise levels of the farm.		Med	Control: Noise control measures	Tow
	Loss of biodiversity. Potential damage to vegetation in neighbouring areas. Alien invasive encroachment	Flora		ow-Med	Control & Remedy: Implementation of weed control and weed/invader plant management plan Management of buffer areas and demarcation of work areas. Modify: Consider use of a less sensitive area	-ow-Med
	Potential compaction of soils in neighbouring areas. Potential contamination through littering. Potential for loss of soil & damage to soil characteristics. Initial increased potential for loss of soils and soil erosion. Potential hydrocarbon contamination to soils.	Loss of topsoil will affect the rehabilitation of the processing area and the future agricultural potential of the site.		Med	Control: Storm water management Site Management Soil Management	Low – L Medium
	Contamination of area with hydrocarbons or hazardous waste materials	Contamination may cause surface or ground water pollution if not addressed		Medil um	Control: Waste management	Low- Med
	Alteration of topography	Topography]	Low-	Control: Surface water Monitoring	Low-
	Loss of and disturbance to surface archaeological sites	Artefacts or graves		Med	Control: Survey area before site clearance	Low- I Med I
	Potential hydrocarbon contamination leeching into the water table. Reduction of local groundwater. Potential contamination through littering leeching into the groundwater table	Groundwater pollution		Med	<u>Control:</u> Proper site management.	NO NO
OF TOPSOIL	 Potential silt-loading of drainage lines, downstream and surrounding water bodies. Potential hydrocarbon contamination which may reach downstream surface water bodies. Potential surface water contamination if leaks escape into the environment. Potential impact of mining activities on the runoff and infiltration of storm water. 	Surface water Bodies	-	_ow-Med	<u>Control:</u> Surface water Management Implement storm water control measures. Measures will be implemented as subscribed by DWS.	MO
AND STOCKPILING	Alienation of animals from the area. Potential risk to avifauna. Potential harm through littering. Loss of food, nest sites and refugia Hindrance to nocturnal animals and change in behaviour of nocturnal prey and predators. New habitat available to fauna in the area and reduced activity should result in influx of animals to the area. Impact to nocturnal insects and their predators and other nocturnal	The impact of the fauna of the area will not be significant as vibration and noise will drive the fauna away	al phase	Med	Control: Implementation of fauna protection measures	ow-Med
STRIPPING	animals. Veldt fire might seriously impact on surrounding land-use (livestock/irrigation of neighbouring farmers). Degrading of grazing potential for livestock farming	Land use	Operational	Low- Med	Control: Fire	Low- Med

POTENTIAL IMPACT	ASPECTS AFFECTED		Ш	MITIGATION TYPE	
		HASE	SIGNIFICANCE		
Disturbance of male visal strate	On all any	L T	S		
Disturbance of geological strata	Geology		Ι.	N/A	
			Med . High		
Deterioration in visual aesthetics of the area	The visual impact may affect the aesthetics of the landscape.		Low- Med F	Control: Implementation of proper housekeeping	
Dust nuisance due to excavation activities	Dust will be contained within the property boundaries and will therefore affect only the landowner.		N N	Control: Dust Suppression	
Noise nuisance generated by drilling equipment	The noise impact should be contained within the boundaries of the property, and will represent the current noise levels of the farm.		Low	Control: Noise Control Measures	
 Potential silt-loading of drainage lines, downstream and surrounding water bodies. Potential hydrocarbon contamination which may reach downstream surface water bodies. Potential surface water contamination if leaks escape into the environment. Potential impact of mining activities on the runoff and infiltration of storm water. 	Surface water Bodies		-ow-Med	<u>Control:</u> Surface water Management Implement storm water control measures. Measures will be implemented as subscribed by DWS.	
Potential hydrocarbon contamination leeching into the water table. Reduction of local groundwater. Potential contamination through littering leeching into the groundwater table	Groundwater pollution		Low- L Med	Control: Proper site management.	
Potential compaction of soils in neighbouring areas. Potential contamination through littering. Potential for loss of soil & damage to soil characteristics. Initial increased potential for loss of soils and soil erosion. Potential hydrocarbon contamination to soils.	Loss of topsoil will affect the rehabilitation of the processing area and the future agricultural potential of the site.		Med	Control: Storm water management Site Management Soil Management	
Health and Safety Risk by drilling Activities. Potential danger to surrounding communities	The Unsafe working conditions should only impact the applicant. Safety measures will be implemented]	NO-	Control: Implementation of safety control measures	
Alienation of animals from the area. Potential risk to avifauna. Potential harm through littering. Loss of food, nest sites and refugia Hindrance to nocturnal animals and change in behaviour of nocturnal prey and predators. New habitat available to fauna in the area and reduced activity should result in influx of animals to the area. Impact to nocturnal insects and their predators and other nocturnal animals.	The impact of the fauna of the area will not be significant as vibration and noise will drive the fauna away		Low-Med L	Control: Implementation of fauna protection measures	
Loss of biodiversity. Potential damage to vegetation in neighbouring areas. Alien invasive encroachment	Flora		Low-Med	Control & Remedy: Implementation of weed control and weed/invader plant management plan Management of buffer areas and demarcation of work areas. Modify: Consider use of a less sensitive area	
Alteration of topography	Topography	lase	Low-	Control: Surface water Monitoring	
Disturbance of geological strata	Geology	nal pr	Low- L Med N	N/A	
Veldt fire might seriously impact on surrounding land-use (livestock/irrigation of neighbouring farmers). Degrading of grazing potential for livestock farming	Land use	Dperational phase	Low- Med	Control: Fire	

	POTENTIAL IMPACT	ASPECTS AFFECTED		Ш	MITIGATION TYPE	Ш
			PHASE	SIGNIFICANCE		SIGNIFICANCE
	Contamination of area with hydrocarbons or hazardous waste materials	Contamination may cause surface or ground water pollution if not addressed		Med	Control: Waste management	-wo-
	Loss of and disturbance to surface archaeological sites	Artefacts or graves	1	Med	Control: Survey area before site clearance	Low-
RESOURCE EVALUATION	 Potential silt-loading of drainage lines, downstream and surrounding water bodies. Potential hydrocarbon contamination which may reach downstream surface water bodies. Potential surface water contamination if leaks escape into the environment. Potential impact of mining activities on the runoff and infiltration of storm water. 	Surface water Bodies	Operational phase	Low-Med	<u>Control:</u> Surface water Management Implement storm water control measures. Measures will be implemented as subscribed by DWS.	Nox
	Potential for more employment	Social		Med	Control through proper site management	-wo-
	Portable Toilets Potential harm through sewage leaks	Groundwater		Med	Control through proper site management	
	Portable Toilets Potential harm through sewage leaks	Surface Water		Med	Control through proper site management	Low-I
	Portable Toilets Potential harm through sewage leaks	Soils		Med	Control through proper site management	Low
	Portable Toilets Potential harm through sewage leaks	Social		Low- Med	Control through proper site management	MO-
	Potential harm through littering	Fauna		Med	Control: Implementation of fauna protection measures	Low-
	Potential contamination through littering	Surface Water	phase	Med	<u>Control:</u> Surface water Management Implement storm water control measures. Measures will be implemented as subscribed by DWS.	_ow-Med
	Potential contamination through littering	Soil	onal	Low- Med	Control through proper site management	Low-
	Potential contamination through littering	Groundwater O		Med	Control: Implementation of proper housekeeping	Low-L
DISTURBED AREA (FINAL REHABILITATION)	Potential compaction of soils in neighbouring areas. Potential contamination through littering. Potential for loss of soil & damage to soil characteristics. Initial increased potential for loss of soils and soil erosion. Potential hydrocarbon contamination to soils.	Loss of topsoil will affect the rehabilitation of the processing area and the future agricultural potential of the site.		Med	Control: Storm water management Site Management Soil Management	
L REHABI	Soils replaced and ameliorated	Loss of topsoil will affect the rehabilitation of the processing area and the future agricultural potential of the site.		Med	Control: Storm water management Site Management Soil Management	Low-Med
	Dust nuisance caused during landscaping activities	Dust will be contained within the property boundaries and will therefore affect only the landowner.	ase	Med	Control: Dust Suppression	Mo
	Emissions caused by vehicles and equipment	Emissions will be contained within the property boundaries and will therefore affect only the landowner.	jg ph	Low-	Control: Emissions	Low
	Noise nuisance caused by machinery	The noise impact should be contained within the boundaries of the property, and will represent the current noise levels of the farm.	Decommissioning phase	Low- Med	Control: Noise Management	Low-
ייסופות	Potential hydrocarbon contamination leeching into the water table. Reduction of local groundwater. Potential contamination through littering leeching into the groundwater table	Groundwater pollution	Decomn	Low- Med	<u>Control:</u> Proper site management.	Low

NAME OF ACTIVITY	POTENTIAL IMPACT	ASPECTS AFFECTED	Щ	SIGNIFICANCE	MITIGATION TYPE	SIGNIFICANCE
			HASE	IGN		NIGN
	Contamination of area with hydrocarbons or hazardous waste materials	Contamination may cause surface or ground water pollution if not addressed		Medi <mark>S</mark> um	Control: Waste management	#RE <mark>S</mark> F!
	Loss of biodiversity. Potential damage to vegetation in neighbouring areas. Alien invasive encroachment	Flora		Low-Med	Control & Remedy: Implementation of weed control and weed/invader plant management plan Management of buffer areas and demarcation of work areas. Modify: Consider use of a less sensitive area	Low-Med
DISTURBED AREA	Area revegetated with indigenous plants	Flora		Low-Med	Control & Remedy: Implementation of weed control and weed/invader plant management plan Management of buffer areas and demarcation of work areas. Modify: Consider use of a less sensitive area	Low-Med
	Improve response to issues relating to deterioration of groundwater quality or quantity	Groundwater improvement		Low- Med	Control: Proper site management.	Low- Med
F OF TOPSOIL OVER	Potential silt-loading of drainage lines, downstream and surrounding water bodies. Potential hydrocarbon contamination which may reach downstream surface water bodies. Potential surface water contamination if leaks escape into the environment. Potential impact of mining activities on the runoff and infiltration of storm water.	Surface water Bodies		Low-Med	<u>Control:</u> Surface water Management Implement storm water control measures. Measures will be implemented as subscribed by DWS.	Low
PLACEMEN	Containment of dirty water. Improve response to issues relating to deterioration of surface water quality or quantity. free drainage resorted to area. Revegetation of disturbed areas reduces risk of silt loading on downstream water bodies. Large area of surface water runoff return to catchment	Surface water Bodies		Low-Med	<u>Control:</u> Surface water Management Implement storm water control measures. Measures will be implemented as subscribed by DWS.	Low
D RE	Health and safety risk posed by un-sloped areas	The impact on health and safety due to un-sloped areas will be contained within the site boundary.		Medi um	Control: Sloping of areas upon decommission	Low- Med
AND (Reintroduction of fauna attracted to flora to the area	Fauna returning to area		-ow- Med	Control: Implementation of fauna protection measures	NO-
	Alteration of topography	Topography	ase	Low-L Med N	<u>Control:</u> Surface water Monitoring	Low- L Med
ANDSC/ ABILITA	Eradication of trenches and berms. Re-contouring of area for free surface water drainage. Eradication of stockpiles	Topography	ning phase	Low-	Control: Surface water Monitoring	Low- Med
G, L/ REH/	Improved aesthetics through rehabilitation	The visual impact may affect the aesthetics of the landscape.	nissio	Low-I Med I	Control: Implementation of proper housekeeping	Low-I Med I
SLOPING, LANDSCAPING (FINAL REHABILITATION)	Veldt fire might seriously impact on surrounding land-use (livestock/irrigation of neighbouring farmers). Degrading of grazing potential for livestock farming	Land use	Decommissioning	Low- Med N	<u>Control:</u> <u>Fire</u>	Low- Med

The supporting impact assessment conducted by the EAP must be attached as an appendix, marked Error! Reference source not found.

k) Summary of specialist reports.

(This summary must be completed if any specialist reports informed the impact assessment and final site layout process and must be in the following tabular form): -

LIST OF STUDIES UNDERTAKEN	RECOMMENDATIONS OF SPECIALIST REPORTS	SPECIALIST RECOMMENDATIONS THAT HAVE BEEN INCLUDED IN THE EIA REPORT (Mark with an X where applicable)	REFERENCE TO APPLICABLE SECTION OF REPORT WHERE SPECIALIST RECOMMENDATIONS HAVE BEEN INCLUDED
Heritage Impact Assessment			Please refer to: Part A h) iv) (1) (a); and Part A t) i)
No other specialist studies were deem urban developments.	ed necessary for this project as the project entails the establishment	of the prospecting area over an area pre-	viously used for grazing and



I) Environmental impact statement

xi) Summary of the key findings of the environmental impact assessment;

Please refer to the Environmental Impact Assessment in **Error! Reference source not found.**. The key findings of the environmental impact assessment entail the following:

Project Proposal:

Rugron Exploration Co (Pty) Ltd intends to apply for a prospecting right on the Remaining Extent and Portion 1 of farm The farms Rugby No. 43, Padstock No. 50, Rhokana No. 61, Magonat No. 507, Olney No. 44, Neven No. 45 and Holmby No. 49 (±36976.6936 (Ha)), Motshaweng Local Municipality, Kgalagadi District Municipality, Kuruman Magisterial District, Northern Cape Province. The prospecting methods will entail exploration drilling of the proposed footprint area. A mobile site office, workshop and service area and chemical ablution facility will be present on the site. A generator will be used to supply power for the temporary infrastructure on site. Potable water will daily be transported to site. The solid waste produced during the operational phase of the project will be transported from site to the Hotazel / Kuruman landfill site. Approximately 6 workers will be employed at the Prospecting site. Prospecting will be done in daylight hours. From time to time it may be required to work an alternative Saturday.

Site vehicles will use the existing gravel farm roads on the proposed farms where the prospect drilling will also be conducted. To access the site, take the R31 towards Hotazel, take the off ramp towards Bathlaro and continue towards Loopeng.

LAND USE

Rugron Exploration will not have to compete with other land uses at the site. Upon closure of the prospecting area, the land will revert back to agricultural grazing for livestock farming.

Due to the remote location of the proposed project very little to no negative impacts on the community could be identified that were deemed to be of significant importance. The dust and noise impacts that may emanate from the prospecting area during the operational phase could have a negative impact on the surrounding community if the mitigation measures proposed in this document is not implemented and managed on-site.



FLORA

Although the surrounding area has natural vegetation of open woodlands to closed shrubland with trees, pioneer species are present on site. No protected or sensitive plant species were noted during the site inspection in the proposed prospecting area, although some protected plants are located in the area. The development of the proposed prospecting area will therefore not have a negative impact on the surrounding area, it is proposed that the applicant remove as little vegetation as possible. This will lessen the area to be managed for erosion and weed invasion purposes. Topsoil management must be implemented to ensure that topsoil is available upon rehabilitation of the area.

FAUNA

The fauna at the site will not be impacted by the proposed prospecting activity as they will be able to move away or through the site, without being harmed. Workers must be informed and managed to ensure that no fauna at the site is harmed. Upon commencement of the proposed prospecting activities, the fence surrounding the property must be maintained to prevent large animals such as goats entering the site.

AIR QUALITY

The background air quality of the surrounding area is relatively good due to low industrial activity. Factors contributing to air pollution are the burning of veld, and agriculture in the area. Given the surrounding extent of mostly covered areas, no extreme dust generation under windy conditions is experienced.

Dust will be generated by the proposed operation through the movement of machinery and vehicles. Dust suppression measures must be implemented to prevent excessive dust on site. Due to the remote setting of the proposed prospecting area the potential impact of dust nuisance on the surrounding environment is deemed to be of low significance.

NOISE

The surrounding areas are characterised by an agricultural setting in which vehicles and farm equipment operate. The traffic on the public roads surrounding the property contributes to the ambient noise of the area.

The noise to be generated at the proposed prospecting operation is expected to temporarily increase the noise levels of the area. Loading and transportation of the material will generate noise daily. The significance of noise on the surrounding environment is therefore deemed to be of low significance. Mitigation measures must be implemented to ensure employees conduct them in an acceptable manner while on site in order to lessen the noise impact of the proposed activity on the surrounding environment.



ARCHAEOLOGICAL AND CULTURAL CHARACTER

A specialist will conduct and HIA and Palaeontological assessment on the proposed prospecting farms. Rugron Exploration Co(Pty) Ltd will make use of temporary infrastructure during the prospecting operations. Workers will be transported to and from the site daily.

EXISTING INFRASTRUCTURE

It is expected that the proposed processing activity will have a very low impact on the surrounding environment as activities will be contained within the boundaries of the site. The proposed footprint area will not require the building of any permanent structures. The proposed production of aggregate on the property will also reduce the amount of trucks delivering aggregate, from outside sources. This will have a direct positive impact on the traffic volumes of the surrounding roads and price of the aggregate.

VISUAL EXPOSURE

The prospecting area was identified to constitute the lowest possible visual impact on the surrounding environment. The surrounding area has previously been disturbed by agricultural activities. The applicant must however ensure that housekeeping is managed to standard, as this will mitigate the visual impacts during the operational phase of the mine.

Upon closure the site will be rehabilitated and sloped to insure that the visual impact on the aesthetic value of the area is kept to a minimum. The site will have a neat appearance and be kept in good condition at all times.

xii) Final Site Map

Provide a map at an appropriate scale which superimposes the proposed overall activity and its associated structure and infrastructure on the environmental sensitivities of the preferred site indicating any areas that should be avoided, including buffers. Attach as Appendix.

See the map indicating site activities attached as Error! Reference source not found..

xiii) Summary of the positive and negative impacts and risks of the proposed activity and identified alternatives;

Associated Positive Impacts – Temporary Infrastructure:

- Low intensity site establishment;
- Easy movement of infrastructure as processing progress; and
- Complete removal of infrastructure at closure of the mine.

The negative impacts associated with the project that was deemed to have a Low-Medium or Medium significance includes:

Disturbance of the geological strata	Med-High
Dust nuisance stemming from proposed project	Low-Med
Loss of and disturbance of surface archaeological sites	Low-Med



 Contamination of area with hydrocarbons or hazardous waste materials 	Low-Med
Potential for loss of soil and damage to soil characteristics	Low -Med
Potential for erosion, loss of soil characteristics, Compaction of soil & degradation through	gh stockpiling
	Low-Med
Loss of biodiversity	Low-Med
Alteration of topography	Low-Med
 Visual intrusion due to the proposed project 	Low – Med
Emissions from vehicles and drilling equipment on site	Low-Med
Potential disruption to graves (if found) Med	
Potential hydrocarbon contamination from leaks or spills leaching into the wat table	Low-Med
Loss of food, nest sites and refugia for fauna	Low-Med
Potential hydrocarbon contamination which may reach downstream surface water bodie	S
	Low-Med
Potential damage to or destruction of sensitive faunal habitats	Low-Med
Pans & watering points	Low-Med

m) Proposed impact management objectives and the impact management outcomes for inclusion in the EMPR;

Based on the assessment and where applicable the recommendations from specialist reports, the recording of proposed impact management objectives, and the impact management outcomes for the development for inclusion in the EMPR as well as for inclusion as condition of authorisation.



Management	Role	nagement Outcomes	
Objectives			
Visual Aspect	Site Manager to ensure compliance with the guidelines as stipulated in the EMPr. Compliance to be monitored by the Environmental Control Officer.	Ensure that the site have a neat appearance and is kept in good condition at all tir Remove all infrastructure upon rehabilitation of the processing area and return th status.	
Dust Handling	Site Manager to ensure compliance with the guidelines as stipulated in the EMPR. Compliance to be monitored by the Environmental Control Officer. Dust monitoring consultant to check dust results and provide guidelines.	Control the liberation of dust into the surrounding environment by the use of; inter a and/or other dust-allaying agents. Limit speed on the access roads to 40km/h to prevent the generation of excess du Spray roads with water or an environmentally friendly dust-allaying agent that of (e.g. DAS products) if dust is generated above acceptable limits. Assess effectiveness of dust suppression equipment. Re-vegetate all disturbed or exposed areas as soon as possible to prevent any being created. Thoroughly soak all stockpiles to ensure dust suppression on the site. Conduct formal dust monitoring on a monthly basis.	ust. contains no PCB's dust source from
Noise Handling	Site Manager to ensure compliance with the guidelines as stipulated in the EMPR. Compliance to be monitored by the Environmental Control Officer. Compliance to be monitored by the Noise Monitoring Specialist.	Ensure that employees and staff conduct themselves in an acceptable manner we No loud music may be permitted at the prospecting area. Ensure that all prospecting vehicles are equipped with silencers and maintained condition in terms of the Road Transport Act. Compliance with the appropriate legislation with respect to noise will be mandator Implement formal noise monitoring on a quarterly basis.	d in a road worthy
Management of weed/invader plants	Site Manager to ensure compliance with the guidelines as stipulated in the EMPR. Compliance to be monitored by the Environmental Control Officer.	Implement a weed and invader plant control management plan. Control declared invader or exotic species on the rehabilitated areas. Keep the temporary topsoil stockpiles free of weeds.	



Management	Role	Management Outcomes
Objectives		
Surface and Storm water Handling	Site Manager to ensure compliance with the guidelines	 Divert storm water around the topsoil heaps and access roads to prevent erosion and loss of material. Divert runoff water around the stockpile areas with trenches and contour structures to prevent erosion
	as stipulated in the EMPR.	of the work areas.
	Compliance to be monitored by	
	the Environmental Control	
	Officer.	
Topsoil management	Site Manager to ensure	Strip and stockpile the upper 500 mm of the soil and protect as topsoil.
	compliance with the guidelines	Remove topsoil at right angles to the slope to slow down surface runoff and prevent erosion.
	as stipulated in the EMPr.	Conduct topsoil stripping, stockpiling and re-spreading in a systematic way. Ensure topsoil is
	Compliance to be monitored by	
	the Environmental Control	Protect topsoil stockpiles against losses by water and wind erosion through the establishment of
	Officer.	plants on the stockpiles.
		Place topsoil stockpiles along the northern and western boundaries of the site. Topsoil heaps may
		not exceed 1.5m in order to preserve microorganism within the topsoil.
Protection of natural	Site Manager to ensure	Contain all activities within the boundaries of the approved prospecting area.
vegetation	compliance with the guidelines	Demarcate, signpost and manage the 20m buffer area as no-go area around areas with natural
	as stipulated in the EMPr.	vegetation.
	Compliance to be monitored by	
	the Environmental Control	
F	Officer.	
Fauna Management	Site Manager to ensure	Ensure no fauna is caught, killed, harmed, sold or played with.
	compliance with the guidelines	Instruct workers to report any animals that may be trapped in the working area.
	as stipulated in the EMPr.	Ensure no snares are set or nests raided for eggs or young.
	Compliance to be monitored by	
	the Environmental Control Officer.	
	Officer.	

Management Objectives	Role	Management Outcomes
Management of health and safety risks	Site Manager to ensure compliance with the guidelines as stipulated in the EMP. Compliance to be monitored by the Environmental Control Officer.	 Ensure that workers have access to the correct PPE as required by law. Ensure all operations comply with the Occupational Health and Safety Act.
Handling of Hazardous Materials and Substance	Site Manager to ensure compliance with the guidelines as stipulated in the EMPR. Compliance to be monitored by the Environmental Control Officer	 Store all hazardous materials or substances in a closed storage facility with an impermeable floor. Storage area to meet the following conditions: Construct storage area on a level area. Floor of the storage area should be impermeable. Storage area should be outside the 1:100-year flood line or further than 100m from the edge of a watercourse, whichever is greatest. Access to the materials/substances may only take place with the prior notification of the site manager. Fuel storage tanks should have an impermeable bund wall and base within which the tanks sits, raised above the floor, on plinths. The bund capacity should be sufficient to contain 110% of the tank's maximum capacity. Consider the distance and height of the bund wall relative to that of the tank to ensure that oil does not spout beyond the confines of the bund. Establish a formal inspection routine to check all equipment in the bund area, as well as the bund area itself for malfunctions or leakages. Inspection should be at least weekly and any accumulated rainwater should be removed. All valves and outlets should be checked to ensure that they are intact and closed securely. Slope the bund base towards a rainwater sump of sufficient size. Contain contaminated water until it can be collected by a registered hazardous waste handling contractor or be disposed of at a registered hazardous waste handling facility. Ensure availability of drip trays underneath all stationary equipment or vehicles.

Management	Role	Management Outcomes
Objectives		
Waste management	Site Manager to ensure compliance with the guidelines as stipulated in the EMPR. Compliance to be monitored by the Environmental Control Officer.	 Ensure no waste storage area is established outside the boundaries of the prospecting area. Ensure vehicle maintenance only take place within the service bay area of the off-site workshop. If emergency repairs are needed on site, ensure drip trays is present. Ensure all waste products are disposed of in a 200 litre closed container/bin inside the emergency service area. Ensure diesel bowser is equipped with a drip tray at all times. Use drip trays during each and every refuelling event. Ensure the nozzle of the bowser rests in a sleeve to prevent dripping after refuelling. Keep drip trays clean. No dirty drip trays may be used on site. Collect any effluents containing oil, grease or other industrial substances in a suitable receptacle and removed from the site, either for resale or for appropriate disposal at a recognised facility. Clean spills immediately to the satisfaction of the Regional Manager by removing the spillage together with the polluted soil and by disposing of them at a recognised facility. File proof on site. Place all used oils, grease or hydraulic fluids therein and remove these receptacles from the site on a regular basis for disposal at a registered or licensed hazardous disposal facility. Store non-biodegradable refuse such as glass bottles, plastic bags etc., in a container with a closable lid at a collecting point. Collection should take place on a regular basis and disposed of at the recognised landfill site. Prevent refuse from being dumped on or in the vicinity of the prospecting area. Biodegradable refuse to be handled as indicated above.
Management of access roads	Site Manager to ensure compliance with the guidelines as stipulated in the EMP. Compliance to be monitored by the Environmental Control Officer.	 Maintain newly constructed access roads so as to minimise dust, erosion or undue surface damage. Divert storm water around the access roads to prevent erosion. Erosion of access road: Restrict vehicular movement to existing access routes to prevent crisscrossing of tracks through undisturbed areas. Repair rutting and erosion of the access roads caused by the proposed activities.

Management	Role	Management Outcomes
Objectives		
Protection of Cultural or Heritage Artefacts	Site Manager to ensure compliance with the guidelines as stipulated in the EMPr. Compliance to be monitored by the Environmental Control Officer.	 Immediately stop work should any evidence of human burials or other heritage artefact be discovered during the execution of the activities. Notify Heritage and the ECO immediately.
After care on rehabilitated areas	Site Manager to ensure compliance with the guidelines as stipulated in the EMPr. Compliance to be monitored by the Environmental Control Officer.	 Control run-off water via temporary banks to ensure that accumulation of run-off does not cause down-slope erosion. Only do topsoil spreading at a time of year when vegetation cover can be established as quickly as possible afterwards, so that erosion of returned topsoil by both rain and wind is minimized. The best time of year is at the end of the rainy season, when there is moisture in the soil for vegetation establishment and the risk of heavy rainfall events is minimal. Plant a cover crop immediately after spreading of topsoil, to stabilize the soil and protect it from erosion. Fertilize the cover crop for optimum production. Ensure rehabilitation be taken up to the point of cover crop stabilization. Rehabilitation must not be considered complete until the first cover crop is well established. Monitor all rehabilitated areas for erosion, and appropriately stabilized if any erosion occurs.

n) Aspects for inclusion as conditions of Authorisation.

Any aspects which must be made conditions of the Environmental Authorisation

The management objectives listed in this report under Point m above should be considered for inclusion in the environmental authorisation.

o) Description of any assumptions, uncertainties and gaps in knowledge.

(Which relate to the assessment and mitigation measures proposed)

The assumptions made in this document which relate to the assessment and mitigation measures proposed, stem from site specific information gathered from the property owner, as well as site inspections, and background information gathering.

p) Reasoned opinion as to whether the proposed activity should or should not be authorised

i) Reasons why the activity should be authorised or not.

Should the mitigation measures and monitoring programmes proposed in this document be implemented on site, no fatal flaws could be identified that were deemed as severe as to prevent the activity continuing.

ii) Conditions that must be included in the authorisation

The management objectives listed in this report under Point m should be considered for inclusion in the environmental authorisation.

q) Period for which the Environmental Authorisation is required.

The applicant requests the Environmental Authorisation to be valid for a three (3)-year period to correspond with the maximum validity of the Prospecting Right.

r) Undertaking

Confirm that the undertaking required to meet the requirements of this section is provided at the end of the EMPR and is applicable to both the Basic assessment report and the Environmental Management Programme report.

The undertaking required to meet the requirements of this section is provided at the end of the EMPR and is applicable to both the Basic Assessment Report and the Environmental Management Programme report.



s) Financial Provision

State the amount that is required to both manage and rehabilitate the environment in respect of rehabilitation.

i) Explain how the aforesaid amount was derived

The annual amount required to manage and rehabilitate the environment was estimated to be R 6 499.19.

Please see the explanation as to how this amount was derived at attached as **Error! Reference source not found.** A Bank Guarantee will be provided for the proposed site.

ii) Confirm that this amount can be provided from operating expenditure.

(Confirm that the amount is anticipated to be an operating cost and is provided for as such in the prospecting Work Programme, Financial and Technical Competence Report or Prospecting Work Programme as the case may be).

The prospecting operation will be self-funded through income generated Rugron Exploration Co (Pty) Ltd. A bank guarantee will be ceded to the DMR for the required amount.

t) Specific Information required by the competent Authority

- iii) Compliance with the provisions of sections 24(4)(a) and (b) read with section 24 (3)(a) and (7) of the National Environmental Management Act (Act 107 of 1998). The EIA report must include the: -
 - (1) Impact on the socio-economic conditions of any directly affected person. (Provide the results of investigation, assessment, and evaluation of the impact of the mining, bulk sampling or alluvial diamond prospecting on any directly affected person including the landowner, lawful occupier, or, where applicable, potential beneficiaries of any land restitution claim, attach the investigation report as an Appendix)

The following potential impacts were identified that may impact on socio-economic conditions of directly affected persons:

Visual exposure:

The prospecting area was identified to constitute the lowest possible visual impact on the surrounding environment. The surrounding areas have previously been disturbed by prospecting activities and surrounding mines in the area. The applicant should however ensure that housekeeping is managed to standard, as this will mitigate the visual impacts during the operational phase of the mine.



Upon closure the site will be rehabilitated and sloped to insure that the visual impact on the aesthetic value of the area is kept to a minimum. The site will have a neat appearance and be kept in good condition at all times.

Air Quality:

The background air quality of the surrounding area is relatively good due to low industrial activity. Factors contributing to air pollution are the burning of veld and agriculture in the area. Given the surrounding extent of mostly covered areas, no extreme dust generation under windy conditions is experienced.

Dust will be generated by the movement of machinery and vehicles. Dust suppression measures should be implemented to prevent excessive dust on site. Due to the remote setting of the proposed prospecting area the potential impact of dust nuisance on the surrounding environment is deemed to be of low significance.

Noise:

The surrounding areas are characterised by an agricultural setting in which vehicles and farm equipment operate. The traffic on the roads surrounding the property contributes to the ambient noise of the area. The noise to be generated at the proposed site operation is expected to temporarily increase the noise levels of the area. Loading and transportation of the material will generate noise daily. The significance of noise on the surrounding environment is therefore deemed to be of low significance. Mitigation measures should be implemented to ensure employees conduct them in an acceptable manner while on site in order to lessen the noise impact of the proposed activity on the surrounding environment.

Existing Infrastructure:

It is expected that the proposed processing activity will have a very low impact on the surrounding environment as activities will be contained within the boundaries of the site. The proposed footprint area will not require the building of any permanent structures. The proposed prospecting on the property will also reduce the amount of trucks delivering materials, from outside sources. This will have a direct positive impact on the traffic volumes of the surrounding roads and price of the aggregate.

> (2) Impact on any national estate referred to in section 3(2) of the National Heritage Resources Act. (Provide the results of investigation, assessment, and evaluation of the impact of the mining, bulk sampling or alluvial diamond prospecting on any national estate referred to in section 3(2) of the National Heritage Resources Act, 1999 (Act No 25 of 1999) with the exception of the national estate contemplated in section 3(2)(i)(vi) and (vii) of the Act, attach the investigation report as Appendix 2.19.2 and confirm that the applicable mitigation is reflected in 2.5.3; 2.11.6 and 2.12 herein).

A Heritage Impact Assessment Report will be conducted by a qualified specialist and will be included in the FBAR report.



u) Other matters required in terms of section 24(4)(a) and (b) of the Act.

(the EAP managing the application must provide the competent authority with detailed, written proof of an investigation as required by section 24(4)(b)(i) of the Act and motivation if no reasonable or feasible alternatives, as contemplated in sub-regulation 22(2)(h), exist. The EAP must attach such motivation as Appendix 4)

No alternatives sites where considered during this prospecting drilling. If drill sites where found unfeasible due to the natural environment, these drill sites will be relocated to a position possible with minimal impacts associated. Please refer to Figure 2 for the proposed exploration boreholes.

However, the applicant considered two activity alternatives during the planning phase of this project:

- 1. Temporary Infrastructure (Preferred Alternative) vs Permanent Temporary Infrastructure:
 - a. The use of temporary Infrastructure will entail the use of machinery that is either track-based or can be removed without difficulty. Temporary Infrastructure to be used in the prospecting mining method will entail some temporary offices, storage facility and chemical toilet, with servicing of vehicles and equipment being done off-site at the existing workshop on the applicant's farm.

Positive Aspects: The positive aspects associated with the use of temporary infrastructure firstly enable the applicant to move the temporary infrastructure within the boundaries of the prospecting mining area as prospecting mining of the mineral progresses. Secondly the decommissioning phase is facilitated as the removal of temporary infrastructure from the prospecting mining area during the rehabilitation of the site is easy and highly effective.

The use of permanent infrastructure will entail the construction of an office building with ablution facilities, and installation of a permanent vehicle service area.



- i. The use of permanent Infrastructure will increase the impact of the proposed project on the environment as it will entail the establishment of more structures, lengthen the period required for rehabilitation as well as increase the rehabilitation amount as the permanent Infrastructure will either have to be decommissioned or be maintained after the closure of the site.
- ii. The construction of permanent Infrastructure at the site will also increase the visual impact of the proposed project on the surrounding environment and additional mitigation measures will have to be implemented to address the impact.

In the light of the above the use of temporary Infrastructure is deemed to be the most viable preferred alternative.

No-go Alternative:

The 'No Go' option for development was considered. However, this was adjudged to not be the best land-use option for the following reasons: The grazing value of the land is at present considered to be extremely low due to the high level of disturbance, resulting in the area being characterized by non-palatable grasses and low biomass. The no-go alternative entails no change to the status quo and is therefore a real alternative that must be considered. In the event that the no-go alternative is implemented it will prevent the prospecting of the study area.



PART B: ENVIRONMENTAL MANAGEMENT PROGRAMME REPORT

- 1) Draft Environmental Management Programme.
 - a) Details of the EAP, (Confirm that the requirements for the provision of the details and expertise of the EAP are already included in Part A, section 1(a) herein as required).

The details and expertise of Yolandie Coetzee of Greenmined Environmental that acts as EAP on this project has been included in Part A Section 1(a) as well as **Error! Reference source not found.** as required.

b) Description of the Aspects of the Activity (Confirm that the requirements to describe the aspects of the activity that are covered by the draft environmental management programme is already included in PART A, section (1)(h) herein as required).

The aspects of the activity that are covered by the draft environmental management programme has been described and included in Part A, section (1)(h).

c) Composite Map

(Provide a map (Attached as an Appendix) at an appropriate scale which superimposes the proposed activity, its associated structures, and infrastructure on the environmental sensitivities of the preferred site, indicating any areas that any areas that should be avoided, including buffers)

As mentioned under Part A, section (1)(L)(ii) this map has been compiled and is attached as **Error! Reference** source not found. to this document.

d) Description of impact management objectives including management statements

i) Determination of closure objectives. (Ensure that the closure objectives are informed by the type of environment described)

Prospecting activities are to be undertaken in a manner which facilitates site rehabilitation and the restoration of existing land capabilities. The primary objectives for rehabilitation includes:

- a) The facilitation of the re-establishment of the land use and capability to as close as reasonably to the original conditions;
- b) Removal of all infrastructure and material introduced to site
- c) Removal of all wastes and their and their related disposal; and
- d) And promotion of the rapid re-establishment of natural vegetation and the restoration of site ecology.



The disturbed areas shall be rehabilitated to ensure that:

- The biodiversity habitat is encouraged by the new land use after the prospecting;
- Future public health and safety are not compromised;
- The site is reversed to almost its original state;
- Environmental and resources are not subject to physical and chemical deterioration;
- The after-use of the site is beneficial and sustainable in the long term;
- Any adverse socio-economic impacts are minimized; and
- All socio-economic benefits are maximized.

This will be done by complying with the conditions in the environmental management program below, and relevant statuary requirements. The contractor and employee will be made aware of their environmental responsibilities and will be empowered to executed the work program in compliance with the requirements of this EMPR.

The following closure objectives are proposed with regard to rehabilitation of the prospecting area:

- On completion of operations, all structures or objects shall be dealt with in accordance with section 44 of the Mineral and Petroleum Resources Development Act, 2002 (Act 28 of 2002):
 - Where sites have been rendered devoid of vegetation/grass or where soils have been compacted owing to traffic, the surface shall be scarified or ripped.
 - The topsoil will be placed back as a growth medium and the sides of the excavation will be sloped with acceptable contours to prevent soil erosion.
- No trees to be removed over areas where prospecting is required.
- Rehabilitation will be conducted after the prospect drilling is complete.
- Rehabilitation will be ongoing and conform to 400 m² being stripped of topsoil and 400 m² being rehabilitated after the oversized and processed soil is worked back into the excavation.
- Thus there will only be 400 m² of land open for rehabilitation in operational times.
- Fill and topsoil could be placed over the slopes to provide a suitable medium for the establishment of vegetation.
- No waste will be permitted to be deposited in the excavations.
- If a reasonable assessment indicates that the re-establishment of vegetation is unacceptably slow, the Regional Manager may require that the soil be analysed and any deleterious effects on the soil arising from the prospecting mining operation be corrected and the area be seeded with a vegetation seed mix to his or her specification.
- Photographs of the camp and office sites, before and during the prospecting mining operation and after rehabilitation, shall be taken at selected fixed points and kept on record for the information of the Regional Manager.
- Prior to replacing the topsoil, the material that was removed from these areas will be replaced in the same order as it originally occurred.
- All Temporary Infrastructures, equipment, plant, temporary housing and other items used during the prospecting mining period will be removed from the site.



- Waste material of any description, including receptacles, scrap, rubble and tyres, will be removed entirely from the prospecting mining area and disposed of at a recognized landfill facility, proof of this removal will be kept on file at the applicant's office. It will not be permitted to be buried or burned on the site.
- Weed / Alien clearing will be done in a sporadic manner during the life of the prospecting activities. Species regarded as the National Environmental Biodiversity Act [NEMBA] (Act No. 10 of 2004) Alien and Invasive Species Regulation GNR 598 and 599 of 2014 Species regarded as need to be eradicated from the site on final closure. Final rehabilitation shall be completed within a period specified by the Regional Manager.
- Final rehabilitation shall be completed within a period specified by the Regional Manager.

ii) Volume and rate of water use required for the operation

It is proposed that the prospecting activities will require approximately 2 5000L of water per drill site.

iii) Has a water use licence has been applied for?

N/A. Water will be brought to site every day for use on site. Diamond drilling does not require water, as the RC drilling works with air pressure. Potable water would be bought locally and supplied to site.



iv) Impacts to be mitigated in their respective phases

			MITIGATION MEASURES	COMPLIANCE WITH STANDARD /	TIME PERIOD FOR
NAME OF ACTIVITY	SIZE AND SCALE OF DISTURBANCE	PHASE		STANDARD TO BE ACHIEVED	IMPLEMENTATION
whether listed or not listed	(volumes, tonnages and hectares or m ²)	In which impact is anticipated			
(E.g. Excavations, blasting, stockpiles, discard dumps or dams, Loading, hauling and transport, Water supply dams and boreholes, accommodation, offices, ablution, stores, workshops, processing plant, storm water control, berms, roads, pipelines, power lines, conveyors, etcetc. Etc.)		(e.g. Construction, commissioning, operational Decommissioning, closure, post- closure))			
			 Dust Handling: The liberation of dust into the surrounding environment must be effectively controlled by the use of, inter alia, water spraying and/or other dust-allaying agents. During periods of high wind spells, the stockpiles must be dampened to control dust emission. The site manager must ensure continuous assessment of all dust suppression equipment to confirm its effectiveness in addressing dust suppression. Speed on the access roads must be limited to 40km/h to prevent the generation of excess dust. All contractors will enforce speed limits. Gravel roads must be sprayed with water or an environmentally friendly dust-allaying agent that contains no PCB's (e.g. DAS products) if dust is generated above acceptable limits. Roads will be sprayed with water regularly ,especially during times of high dust generation. 	<u>Dust Handling:</u> • NEM:AQA, 2004 Regulation 6(1)	Construction / Site Establishment phase
ECIALISI		nt phase	Emission Handling: All vehicles will be regularly services to ensure they are in proper working condition and to reduce risk of excessive emissions.	Dust Handling: • NEM:AQA, 2004 Regulation 6(1)	
		Establishmer	Should artefacts or archaeological items be observed, then all activity should cease immediately, the area marked off and a specialists consulted prior to any further activity. Should graves be observed on site during activity progress then all activity should be ceased and the area demarcated as a no-go zone. A specialists will need to be consulted and responsible action considered, whether grave relocation or ceasing activity	Loss of Artefacts and Graves: National Heritage Resources Act No. 25 of 1999	
0115 BY	2,5759 (Ha)	/ Site	Should artefacts or archaeological items be observed, then all activity should cease immediately, the area marked off and a specialists consulted prior to any further activity. Should graves be observed on site during activity progress then all activity should be ceased and the area demarcated as a no-go zone. A specialists will need to be consulted and responsible action considered, whether grave relocation or ceasing activity	Loss of Artefacts and Graves: National Heritage Resources Act No. 25 of 1999	
	±31 502	Construction	Truck, machinery and equipment will be regularly serviced to reduce risk of leaks. Any leakages should be reported and treated immediately in a reputable manner. For large spills Hazmat will called in.	Not applicable as these are mobile and will be removed during rehabilitation and closure of the site.	

environ

АСТІИТҮ	SIZE AND SCALE OF DISTURBANCE	PHASE	MITIGATION MEASURES	COMPLIANCE WITH STANDARD / STANDARD TO BE ACHIEVED	TIME PERIOD F
			Inform staff, contractors and visitors to not harm fauna in the area. Consider the use of bird flappers and balls on the power lines to reduce risk of birds colliding with power lines. Relocate larger animals with the aid of specialists. Ensure relevant permits are in place. Utilize directional lighting and use yellow and orange lighting where possible to reduce impacts on insects. Waste generated on site should be recycled as far as possible and sold/ given to interested contractors. Recycled waste should not be stored on site for excessive periods to reduced risk of environmental contamination. Refuse bins will be placed around site to collect all non-recycle waste for disposal at the municipality. Conduct annual surveys to monitor faunal biodiversity. Negative impact on fauna that may enter the area: • The site manager must ensure that no fauna is caught, killed, harmed, sold or played with. • Workers must be instructed to report any animals that may be trapped in the working area. • No snares may be set or nests raided for eggs or young.	Negative impact on fauna that may enter the area: • NEM:BA, 2004 • Site management has to strive to eliminate the impact on fauna in the surrounding environment for the duration of the processing activities.	Throughout operational and decommissionin phases
			All vehicles will be regularly serviced to ensure they are in proper working condition and to reduce risk of leaks. All leaks will be cleaned up immediately using an absorbent material. Noise Handling: The applicant must ensure that employees and staff conduct themselves in an acceptable manner while on site. No loud music may be permitted at the processing area. All project-associated vehicles must be equipped with silencers and maintained in a road worthy condition in terms of the Road Transport Act. Trucks, machinery and equipment will be regularly serviced to ensure acceptable noise levels are not exceeded. Point sources will be enclosed where possible. Silencers will be utilized where possible. Screens will be considered if I&AP complaints are received.	Nem: AQA, 2004 Regulation 6(1) All project related vehicles must be in a road worthy condition in terms of the Road Transport Act, 1987	
	9 (Ha)	<pre>/ Site Establishment phase</pre>	 Activity should be limited to area of disturbance. Where required the compacted soils should be disked to an adequate depth and re-vegetated with indigenous plants. Waste generated on site should be recycled as far as possible and sold/ given to interested contractors. Recycled waste should not be stored on site for excessive periods to reduced risk of environmental contamination. Refuse bins will be placed around site to collect all non-recycle waste for disposal at the municipality. Vegetate rehabilitated area as soon as possible. Vegetable berms and stockpiles. Activity should be limited to area of disturbance. Where required the compacted soils should be disked to an adequate depth and re-vegetated with indigenous plants. Re-vegetate any bare soil immediately. Inspect, especially after first heavy rain falls to ensure adequate surface water drainage. Truck, machinery and equipment will be regularly serviced to reduce risk of leaks. Any leakages should be reported and treated immediately in a reputable manner. For large spills Hazmat will called in. Loss of topsoil due to incorrect storm water management Storm water must be diverted around the topsoil heaps, processing and stockpile areas to prevent erosion. Topsoil heaps must be stockpiled along the northern and western boundaries of the study area to divert runoff water away from the processing area. Site management must weekly monitor the stockpiles and should any signs of erosion become apparent soil erosion protection measures must be implemented. The affectiveness of the storm water infrastructure needs to be continuously monitored. The activity must be conducted in accordance with the Best Practice Guideline for small scale mining that relates to storm water management, developed by the Department of Water and Sanitation (DWS), and any other conditions which that Department of Mineral Resources may impose: O Clean water (e.g. rainwater) must be kept clea	Loss of topsoil due to incorrect storm water management: • NEMA, 1998 • NWA, 1998 • NEMBA, 2004 • GNR 598 and 599 of 2014 • The replacement of the topsoil is of utmost importance to ensure the effective future use of the area for agricultural purposes. Loss of soil due to un- vegetated areas: • NEMBA (Act No. 10 of 2004). • NEMA, 1998 Bare areas need to be re-vegetation to prevent soil erosion.	
	±31 502,5759	Construction	 o Dirty water must be prevented from spilling or seeping into clean water systems. o Storm water management must apply for the entire life cycle of the site and over different hydrological cycles (rainfall patterns). o The statutory requirements of various regulatory agencies and the interests of stakeholders must be considered and incorporated into the storm water management. 		

Seattined The seatting

	Щ.		MITIGATION MEASURES	COMPLIANCE WITH STANDARD /	TIME PERIOD FOR
ACTIVITY	SIZE AND SCALE OF DISTURBANCE	PHASE		STANDARD TO BE ACHIEVED	IMPLEMENTATION
		Operational Construction / Site phase Establishment phase	 Ensure clean and dirty water separation and storm water management systems are established on site prior to construction taking place. All hydrocarbons will be stored in mobile bunded containers fitted with taps. Bunded area will have adequate capacity to capacity to contain leaks. Large leaks will be cleared by reputable oil recycling company. Inspect area for erosion and pooling and rehabilitate if necessary. Continue with surface water monitoring. Ensure water management facilities are operating adequately. Clean out silt build up over dry season. Truck, machinery and equipment will be regularly serviced to reduce risk of leaks. Any leakages should be reported and treated immediately in a reputable manner. For large spills Hazmat will called in. Pans will be placed under potential leak sites. Any leakages should be reported and treated as per the emergency response plan. All intersections with main tarred roads will be clearly signposted. drivers will be enforced to keep to set speed limits. Trucks will be road-worthy condition. A fund will be set aside to maintain the serviceability of the road verge where the trucks approach or depart from the main road. Ensure directional floodlights are utilized that focus light on the necessary areas and reduce light pollution to surrounding environment. 	<u>NWA, 1998</u> <u>Degradation of the gravel access road:</u> • NRTA, 1996 The gravel access road needs to be monitored for signs of degradation. Should any signs become apparent immediate rectification actions must be implemented.	Throughout operational and decommissioning phases
OF SITE WITH VISIBLE BEACONS.		Establishment	Demarcation of the site will ensure that all employees are aware of the boundaries of the processing area and that work stay within approved area.	Processing of the waste rock/stone is only allowed within the boundaries of the approved processing area. • MHSA, 1996 • OHSA, 1993	Beacons need to be in place throughout the life of the activity.
		Construction / Site phase	N/A Portable toilets are to be emptied and cleaned regularly. Ensure reputable contractors are utilize for management of facilities. Portable toilets will be managed by a reputable contractor and inspected daily for any potential leaks. Water should not be released into the surrounding environment unless relevant permission obtained from DWS	Not applicable as these are mobile and will be removed during rehabilitation and closure of the site. Not applicable as these are mobile and will be removed during rehabilitation and closure of the site.	Construction / Site Establishment phase Throughout operational and decommissioning phases
			Visual Mitigation: • The site must have a neat appearance and be kept in good condition at all times. • The height of the stockpiles must be controlled to manage the visual impact on the surrounding environment. • Upon rehabilitation of the processing area all infrastructure must be removed and the area must be returned to its prior status. Screens will be considered if I&AP complaints are received. Directional lighting and soft lighting will be utilized to ensure that only areas required to be lit are lit. screens will be considered if I&AP complaints are received. Waste generated on site should be recycled as far as possible and sold/given to interested contractors. Recyclable waste should not be stored on site for excessive periods to reduced risk of environmental contamination. Refuse bins will be placed around site to collect all non-recyclable waste for disposal at the municipality. Dust Handling:	Land use zoning: • Northern Cape LUPA • Local Municipality: Land Use Planning Bylaws • The property is zoned for agriculture as primary use. <u>Dust Handling:</u> • NEM:AQA_2004 Regulation 6(1)	
WITHIN BOUNDARIES OF SITE.	400 m ²	Operational phase	 The liberation of dust into the surrounding environment must be effectively controlled by the use of, inter alia, water spraying and/or other dust-allaying agents. During periods of high wind spells, the stockpiles must be dampened to control dust emission. The site manager must ensure continuous assessment of all dust suppression equipment to confirm its effectiveness in addressing dust suppression. Speed on the access roads must be limited to 40km/h to prevent the generation of excess dust. All contractors will enforce speed limits. Gravel roads must be sprayed with water or an environmentally friendly dust-allaying agent that contains no PCB's (e.g. DAS products) if dust is generated above acceptable limits. Roads will be sprayed with water regularly ,especially during times of high dust generation. 	• NEM:AQA, 2004 Regulation 6(1)	

	SIZE AND SCALE OF DISTURBANCE	PHASE	MITIGATION MEASURES	COMPLIANCE WITH STANDARD / STANDARD TO BE ACHIEVED	TIME PERIOD F
AG	SIZ SC,	H	Emission Handling: All vehicles will be regularly services to ensure they are in proper working condition and to reduce risk of excessive emissions.	Dust Handling: • NEM:AQA, 2004 Regulation 6(1)	Throughout operational and decommissionin phases
			Noise Handling: The applicant must ensure that employees and staff conduct themselves in an acceptable manner while on site. No loud music may be permitted at the processing area. All project-associated vehicles must be equipped with silencers and maintained in a road worthy condition in terms of the Road Transport Act. Trucks, machinery and equipment will be regularly serviced to ensure acceptable noise levels are not exceeded. Point sources will be enclosed where possible. Silencers will be utilized where possible. Screens will be considered if I&AP complaints are received.	Noise Handling: NEM: AQA, 2004 Regulation 6(1) All project related vehicles must be in a road worthy condition in terms of the Road Transport Act, 1987	
			 Considered if IRAP complaints are received. Ensure permits are obtained to remove protected species. Relocate all protected species with aid of specialists. Only remove species in areas designated for activity and do not disturb surrounding areas. Plan activities carefully so that only vegetation that needs to be impacted is impacted. Incorporate herbaceous vegetation into soil stockpiles to maintain a seed bank. Limit activity to area of disturbance and revegetated impacted areas as soon as possible. Eradicate and control all alien invasive species on site. Rehabilitate and revegetated all areas where alien invasive species were removed. Management of weed- or invader plants: A weed and invader plant management plan must be implemented at the site to ensure eradication of all listed invader plants in terms of the National Environmental Biodiversity Act [NEMBA] (Act No. 10 of 2004) Alien and Invasive Species Regulation GNR 598 and 599 of 2014. Management must take responsibility to control declared invader or exotic species on the habilitated areas. The following control methods can be used: o "The plants can be uprooted, felled or cut off and can be destroyed completely." o "The plants can be treated with an herbicide that is registered for use in connection therewith and in accordance with the directions for the use of such an herbicide." 	Management of weed- or invader plants: • NEMBA (Act No. 10 of 2004). • Alien and Invasive Species Regulation GNR 598 and 599 of 2014. Negative impact on biodiversity of the area (Site Alternative 1): • NEM:BA, 2004	
		Operational phase	 Activity should be limited to area of disturbance. Where required the compacted soils should be disked to an adequate depth and re-vegetated with indigenous plants. Waste generated on site should be recycled as far as possible and sold/ given to interested contractors. Recycled waste should not be stored on site for excessive periods to reduced risk of environmental contamination. Refuse bins will be placed around site to collect all non-recycle waste for disposal at the municipality. Vegetate rehabilitated area as soon as possible. Vegetable berms and stockpiles. Activity should be limited to area of disturbance. Where required the compacted soils should be disked to an adequate depth and re-vegetated with indigenous plants. Re-vegetate any bare soil immediately. Inspect, especially after first heavy rain falls to ensure adequate surface water drainage. Truck, machinery and equipment will be regularly serviced to reduce risk of leaks. Any leakages should be reported and treated immediately in a reputable manner. For large spills Hazmat will called in. Loss of topsoil due to incorrect storm water management Storm water must be diverted around the topsoil heaps, processing and stockpile areas to prevent erosion. Topsoil heaps must be stockpiled along the northern and western boundaries of the study area to divert runoff water away from the processing area. Site management must weekly monitor the stockpiles and should any signs of erosion become apparent soil erosion protection measures must be implemented. The effectiveness of the storm water infrastructure needs to be continuously monitored. The activity must be conducted in accordance with the Best Practice Guideline for small scale mining that relates to storm water management, erosion and sediment control and waste management, developed by the Department 	Loss of topsoil due to incorrect storm water management: • NEMA, 1998 • NWA, 1998 • NEMBA, 2004 • GNR 598 and 599 of 2014 • The replacement of the topsoil is of utmost importance to ensure the effective future use of the area for agricultural purposes. Loss of soil due to un- vegetated areas: • NEMBA (Act No. 10 of 2004). • NEMA, 1998 Bare areas need to be re-vegetation to prevent soil erosion.	

	ш		MITIGATION MEASURES	COMPLIANCE WITH STANDARD /	TIME PERIOD FOR
NAME OF ACTIVITY	SIZE AND SCALE OF DISTURBANCE	PHASE		STANDARD TO BE ACHIEVED	IMPLEMENTATION
<u> </u>			 o Clean water (e.g. rainwater) must be kept clean and be routed to a natural watercourse by a system separate from the dirty water system. You must prevent clean water from running or spilling into dirty water systems. o Dirty water must be collected and contained in a system separate from the clean water system. o Dirty water must be prevented from spilling or seeping into clean water systems. o Storm water management must apply for the entire life cycle of the site and over different hydrological cycles (rainfall patterns). o The statutory requirements of various regulatory agencies and the interests of stakeholders must be considered and incorporated into the storm water management. Contamination of surface or groundwater due to hazardous spills not cleaned: Regular vehicle maintenance may only take place at the workshop on site. If emergency repairs are needed on equipment not able to move to the workshop, drip trays must be present. All waste products must be disposed of in a 200 litre closed container/bin to be removed from the emergency service area to the formal workshop in order to ensure proper disposal. Any effluents containing oil, grease or other industrial substances must be collected in a suitable receptacle and 	Contamination of surface or groundwater due to hazardous spills not cleaned: • NWA, 1998 • NEM: WA, 2008 • Every precaution must be taken to	Throughout operational and decommissioning phases
INFRASTRUCTURE WITHIN			 removed from the site, either for resale or for appropriate disposal at a recognized facility. Spills must be cleaned up immediately to the satisfaction of the Regional Manager of DMR by removing the spillage together with the polluted soil and by disposing it at a recognized facility. Proof must be filed. Suitable covered receptacles must be available at all times and conveniently placed for the disposal of waste. Non-biodegradable refuse such as glass bottles, plastic bags, metal scrap, etc., must be stored in a container with a closable lid at a collecting point, collected on a weekly basis, and disposed of at a recognized landfill site. Specific precautions must be taken to prevent refuse from being dumped on or near the processing area. Biodegradable refuse generated must be handled as indicated above. Keep mining in footprint Should artefacts or archaeological items be observed, then all activity should cease immediately, the area marked 	prevent contamination. The precautionary principal must apply.	
BUILDINGS AND			 off and a specialists consulted prior to any further activity. Should graves be observed on site during activity progress then all activity should be ceased and the area demarcated as a no-go zone. A specialists will need to be consulted and responsible action considered, whether grave relocation or ceasing activity Truck, machinery and equipment will be regularly serviced to reduce risk of leaks. Any leakages should be reported and treated immediately in a reputable manner. For large spills Hazmat will called in. All leaks will be cleaned up immediately using an absorbent material. Rigs will be regularly serviced to reduce risk of leaks. Pans will be placed under potential leak sites. Any leakages should be reported and treated as per the emergency response plan. Utilize water on site responsibly. Ensure all pipelines and water containment facilities are adequately sealed to prevent leaks. Waste generated on site should be recycled as far as possible and sold/given to interested contractors. Recyclable waste should not be stored on site for excessive periods to reduced risk of environmental contamination. Refuse bins will be placed around site to collect all non-recyclable waste for disposal at the 	National Heritage Resources Act No. 25 of 1999 Contamination of surface or groundwater due to hazardous spills not cleaned:	
ESTABLISHMENT OF TEMPORARY I BOUNDARIES OF SITE.	400 m²	Operational phase	 Containination. Refuse bins will be placed around site to collect all non-recyclable waste for disposal at the municipality. All hydrocarbons will be stored in mobile bunded containers fitted with taps. Bunded area will have adequate capacity to capacity to contain leaks. Large leaks will be cleared by reputable oil recycling company. Ensure clean and dirty water separation and storm water management systems are established on site prior to construction taking place. All hydrocarbons will be stored in mobile bunded containers fitted with taps. Bunded area will have adequate capacity to capacity to contain leaks. Large leaks will be cleared by reputable oil recycling company. Inspect area for erosion and pooling and rehabilitate if necessary. Continue with surface water monitoring. Ensure water management facilities are operating adequately. Clean out silt build up over dry season. Truck, machinery and equipment will be regularly serviced to reduce risk of leaks. Any leakages should be reported and treated immediately in a reputable manner. For large spills Hazmat will called in. Pans will be placed under potential leak sites. Any leakages should be reported and treated as per the emergency response plan. 	<u>NWA, 1998</u>	

	E C C		MITIGATION MEASURES	COMPLIANCE WITH STANDARD / STANDARD TO BE ACHIEVED	TIME PERIOD FOR IMPLEMENTATION
NAME OF ACTIVITY	SIZE AND SCALE OF DISTURBANCE	PHASE			
ESTABLISHMENT OF TEMPORARY BUILDINGS AND INFRASTRUCTURE WITHIN BOUNDARIES OF SITE.		Establishment phase	Inform staff, contractors and visitors to not harm fauna in the area. Consider the use of bird flappers and balls on the power lines to reduce risk of birds colliding with power lines. Relocate larger animals with the aid of specialists. Ensure relevant permits are in place. Utilize directional lighting and use yellow and orange lighting where possible to reduce impacts on insects. Waste generated on site should be recycled as far as possible and sold/ given to interested contractors. Recycled waste should not be stored on site for excessive periods to reduced risk of environmental contamination. Refuse bins will be placed around site to collect all non-recycle waste for disposal at the municipality. Conduct annual surveys to monitor faunal biodiversity. Negative impact on fauna that may enter the area: • The site manager must ensure that no fauna is caught, killed, harmed, sold or played with. • Workers must be instructed to report any animals that may be trapped in the working area. • No snares may be set or nests raided for eggs or young.	Negative impact on fauna that may enter the area: • NEM:BA, 2004 • Site management has to strive to eliminate the impact on fauna in the surrounding environment for the duration of the processing activities.	Throughout operational and decommissioning phases
LISHMENT O FRASTRUCT		/ Site	Precautionary measures such as fire breaks would be taken into account and the company will join the local FPA. Should it be found that after mining operation have ceased, that the natural vegetation of the area is unacceptable, the area would be re-vegetated with an indigenous s grass seed mix.	• Every precaution must be taken to prevent contamination. The precautionary principal must apply.	
ESTABI AND IN SITE.		Construction	Ensure advertising is limited to local and regional areas, and only specifically advertise for Jobs nationally if skills are not available. Ensure that all power-related structures are adequately marked with relevant signs and warnings and fenced off.	Not applicable as these are mobile and will be removed during rehabilitation and closure of the site.	
			Visual Mitigation: • The site must have a neat appearance and be kept in good condition at all times. • The height of the stockpiles must be controlled to manage the visual impact on the surrounding environment. • Upon rehabilitation of the processing area all infrastructure must be removed and the area must be returned to its prior status. Screens will be considered if I&AP complaints are received. Directional lighting and soft lighting will be utilized to ensure that only areas required to be lit are lit. screens will be considered if I&AP complains are received. Waste generated on site should be recycled as far as possible and sold/given to interested contractors. Recyclable waste should not be stored on site for excessive periods to reduced risk of environmental contamination. Refuse bins will be placed around site to collect all non-recyclable waste for disposal at the municipality.	Land use zoning: • Northern Cape LUPA • Local Municipality: Land Use Planning Bylaws • The property is zoned for agriculture as primary use.	
AND STOCKPILING OF TOPSOI	400 m² Operational phase	phase	 Dust Handling: The liberation of dust into the surrounding environment must be effectively controlled by the use of, inter alia, water spraying and/or other dust-allaying agents. During periods of high wind spells, the stockpiles must be dampened to control dust emission. The site manager must ensure continuous assessment of all dust suppression equipment to confirm its effectiveness in addressing dust suppression. Speed on the access roads must be limited to 40km/h to prevent the generation of excess dust. All contractors will enforce speed limits. Gravel roads must be sprayed with water or an environmentally friendly dust-allaying agent that contains no PCB's (e.g. DAS products) if dust is generated above acceptable limits. Roads will be sprayed with water regularly ,especially during times of high dust generation. 	• NEM:AQA, 2004 Regulation 6(1)	
STRIPPING		Operational	Emission Handling: All vehicles will be regularly services to ensure they are in proper working condition and to reduce risk of excessive emissions.	Dust Handling: • NEM:AQA, 2004 Regulation 6(1)	

	ANCE			COMPLIANCE WITH STANDARD / STANDARD TO BE ACHIEVED	TIME PERIOD FO
	SIZE AND SCALE OF DISTURBANCE				
-			Noise Handling: The applicant must ensure that employees and staff conduct themselves in an acceptable manner while on site. No loud music may be permitted at the processing area. All project-associated vehicles must be equipped with silencers and maintained in a road worthy condition in terms of the Road Transport Act. Trucks, machinery and equipment will be regularly serviced to ensure acceptable noise levels are not exceeded. Point sources will be enclosed where possible. Silencers will be utilized where possible. Silencers will be utilized where possible. Screens will be considered if I&AP complaints are received. Ensure permits are obtained to remove protected species. Relocate all protected species with aid of specialists. Only remove species in areas designated for activity and do not disturb surrounding areas.	Noise Handling: NEM: AQA, 2004 Regulation 6(1) All project related vehicles must be in a road worthy condition in terms of the Road Transport Act, 1987Management of weed- or invader plants: • NEMBA (Act No. 10 of 2004).	Throughout operational and decommissioning phases Throughout operational and decommissioning
			 Plan activities carefully so that only vegetation that needs to be impacted is impacted. Incorporate herbaceous vegetation into soil stockpiles to maintain a seed bank. Limit activity to area of disturbance and revegetated impacted areas as soon as possible. Eradicate and control all alien invasive species on site. Rehabilitate and revegetated all areas where alien invasive species were removed. Management of weed- or invader plants: A weed and invader plant management plan must be implemented at the site to ensure eradication of all listed invader plants in terms of the National Environmental Biodiversity Act [NEMBA] (Act No. 10 of 2004) Alien and Invasive Species Regulation GNR 598 and 599 of 2014. Management must take responsibility to control declared invader or exotic species on the habilitated areas. The following control methods can be used: o "The plants can be uprooted, felled or cut off and can be destroyed completely." o "The plants can be treated with an herbicide that is registered for use in connection therewith and in accordance with the directions for the use of such an herbicide." The temporary topsoil stockpiles needs to be kept free of weeds. 	 Alien and Invasive Species Regulation GNR 598 and 599 of 2014. Negative impact on biodiversity of the area (Site Alternative 1): NEM:BA, 2004 	phases
	400 m ²	Operational phase	 Activity should be limited to area of disturbance. Where required the compacted soils should be disked to an adequate depth and re-vegetated with indigenous plants. Waste generated on site should be recycled as far as possible and sold/ given to interested contractors. Recycled waste should not be stored on site for excessive periods to reduced risk of environmental contamination. Refuse bins will be placed around site to collect all non-recycle waste for disposal at the municipality. Vegetate rehabilitated area as soon as possible. Vegetable berns and stockpiles. Activity should be limited to area of disturbance. Where required the compacted soils should be disked to an adequate depth and re-vegetated with indigenous plants. Re-vegetate any bare soil immediately. Inspect, especially after first heavy rain falls to ensure adequate surface water drainage. Truck, machinery and equipment will be regularly serviced to reduce risk of leaks. Any leakages should be reported and treated immediately in a reputable manner. For large spills Hazmat will called in. Loss of topsoil due to incorrect storm water management Storm water must be diverted around the topsoil heaps, processing and stockpile areas to prevent erosion. Topsoil heaps must be stockpiled along the northern and western boundaries of the study area to divert runoff water away from the processing area. Site management must weekly monitor the stockpiles and should any signs of erosion become apparent soil erosion notection measures must be implemented. The effectiveness of the storm water infrastructure needs to be continuously monitored. The activity must be conducted in accordance with the Best Practice Guideline for small scale mining that relates to storm water management, erosion and sediment control and waste management, developed by the Department of Water and Sanitation (DWS), and any other conditions which that Department of Mineral Resources may impose: <l< td=""><td>Loss of topsoil due to incorrect storm water management: • NEMA, 1998 • NWA, 1998 • NEMBA, 2004 • GNR 598 and 599 of 2014 • The replacement of the topsoil is of utmost importance to ensure the effective future use of the area for agricultural purposes. Loss of soil due to un- vegetated areas: • NEMBA (Act No. 10 of 2004). • NEMA, 1998 Bare areas need to be re-vegetation to prevent soil erosion.</td><td>Throughout operational phas</td></l<>	Loss of topsoil due to incorrect storm water management: • NEMA, 1998 • NWA, 1998 • NEMBA, 2004 • GNR 598 and 599 of 2014 • The replacement of the topsoil is of utmost importance to ensure the effective future use of the area for agricultural purposes. Loss of soil due to un- vegetated areas: • NEMBA (Act No. 10 of 2004). • NEMA, 1998 Bare areas need to be re-vegetation to prevent soil erosion.	Throughout operational phas

Solution and States

	Щ		MITIGATION MEASURES	COMPLIANCE WITH STANDARD /	TIME PERIOD FOI
NAME OF ACTIVITY	SIZE AND SCALE OF DISTURBANCE	PHASE		STANDARD TO BE ACHIEVED	IMPLEMENTATIO
			o The statutory requirements of various regulatory agencies and the interests of stakeholders must be considered and incorporated into the storm water management.		
			 Contamination of surface or groundwater due to hazardous spills not cleaned: Regular vehicle maintenance may only take place at the workshop on site. If emergency repairs are needed on equipment not able to move to the workshop, drip trays must be present. All waste products must be disposed of in a 200 litre closed container/bin to be removed from the emergency service area to the formal workshop in order to ensure proper disposal. Any effluents containing oil, grease or other industrial substances must be collected in a suitable receptacle and removed from the site, either for resale or for appropriate disposal at a recognized facility. Spills must be cleaned up immediately to the satisfaction of the Regional Manager of DMR by removing the spillage together with the polluted soil and by disposing it at a recognized facility. Proof must be filed. Suitable covered receptacles must be available at all times and conveniently placed for the disposal of waste. Non-biodegradable refuse such as glass bottles, plastic bags, metal scrap, etc., must be stored in a container with a closable lid at a collecting point, collected on a weekly basis, and disposed of at a recognized landfill site. Specific precautions must be taken to prevent refuse from being dumped on or near the processing area. 	Contamination of surface or groundwater due to hazardous spills not cleaned: • NWA, 1998 • NEM: WA, 2008 • Every precaution must be taken to prevent contamination. The precautionary principal must apply.	Throughout operational and decommissioning phases
			Biodegradable refuse generated must be handled as indicated above.		
			Keep mining in footprint Should artefacts or archaeological items be observed, then all activity should cease immediately, the area marked off and a specialists consulted prior to any further activity. Should graves be observed on site during activity progress then all activity should be ceased and the area demarcated as a no-go zone. A specialists will need to be consulted and responsible action considered, whether grave relocation or ceasing activity	Loss of Artefacts and Graves: National Heritage Resources Act No. 25 of 1999	_
			Truck, machinery and equipment will be regularly serviced to reduce risk of leaks. Any leakages should be reported and treated immediately in a reputable manner. For large spills Hazmat will called in. All leaks will be cleaned up immediately using an absorbent material. Rigs will be regularly serviced to reduce risk of leaks. Pans will be placed under potential leak sites. Any leakages should be reported and treated as per the emergency response plan. Utilize water on site responsibly. Ensure all pipelines and water containment facilities are adequately sealed to prevent leaks. Waste generated on site should be recycled as far as possible and sold/given to interested contractors. Recyclable waste should not be stored on site for excessive periods to reduced risk of environmental contamination. Refuse bins will be placed around site to collect all non-recyclable waste for disposal at the municipality. All hydrocarbons will be stored in mobile bunded containers fitted with taps. Bunded area will have adequate capacity to capacity to contain leaks. Large leaks will be cleared by reputable oil recycling company.	Contamination of surface or groundwater due to hazardous spills not cleaned:	
			 Ensure clean and dirty water separation and storm water management systems are established on site prior to construction taking place. All hydrocarbons will be stored in mobile bunded containers fitted with taps. Bunded area will have adequate capacity to capacity to contain leaks. Large leaks will be cleared by reputable oil recycling company. Inspect area for erosion and pooling and rehabilitate if necessary. Continue with surface water monitoring. Ensure water management facilities are operating adequately. Clean out silt build up over dry season. Truck, machinery and equipment will be regularly serviced to reduce risk of leaks. Any leakages should be reported and treated immediately in a reputable manner. For large spills Hazmat will called in. Pans will be placed under potential leak sites. Any leakages should be reported and treated as per the emergency response plan. 	<u>NWA, 1998</u>	
	°E	Operational phase	Inform staff, contractors and visitors to not harm fauna in the area. Consider the use of bird flappers and balls on the power lines to reduce risk of birds colliding with power lines. Relocate larger animals with the aid of specialists. Ensure relevant permits are in place. Utilize directional lighting and use yellow and orange lighting where possible to reduce impacts on insects. Waste generated on site should be recycled as far as possible and sold/ given to interested contractors. Recycled waste should not be stored on site for excessive periods to reduced risk of environmental contamination. Refuse bins will be placed around site to collect all non-recycle waste for disposal at the municipality. Conduct annual surveys to monitor faunal biodiversity. Negative impact on fauna that may enter the area: • The site manager must ensure that no fauna is caught, killed, harmed, sold or played with. • Workers must be instructed to report any animals that may be trapped in the working area.	 Negative impact on fauna that may enter the area: NEM:BA, 2004 Site management has to strive to eliminate the impact on fauna in the surrounding environment for the duration of the processing activities. 	

	Ш		MITIGATION MEASURES	COMPLIANCE WITH STANDARD / STANDARD TO BE ACHIEVED	TIME PERIOD FOR IMPLEMENTATION
NAME OF ACTIVITY	SIZE AND SCALE OF DISTURBANCE	PHASE			
STRIP N STRIP N PING A AND STOC KPILIN G OF TOPS			 Precautionary measures such as fire breaks would be taken into account and the company will join the local FPA. Should it be found that after mining operation have ceased, that the natural vegetation of the area is unacceptable, the area would be re-vegetated with an indigenous s grass seed mix. <u>Visual Mitigation:</u> The site must have a neat appearance and be kept in good condition at all times. The height of the stockpiles must be controlled to manage the visual impact on the surrounding environment. Upon rehabilitation of the processing area all infrastructure must be removed and the area must be returned to its prior status. Screens will be considered if I&AP complaints are received. Directional lighting and soft lighting will be utilized to ensure that only areas required to be lit are lit. screens will be considered if I&AP complains are received. Waste generated on site should be recycled as far as possible and sold/given to interested contractors. Recyclable waste should not be stored on site for excessive periods to reduced risk of environmental contamination. Refuse bins will be placed around site to collect all non-recyclable waste for disposal at the municipality. 	 Every precaution must be taken to prevent contamination. The precautionary principal must apply. Land use zoning: Northern Cape LUPA Local Municipality: Land Use Planning Bylaws The property is zoned for agriculture as primary use. 	Throughout operational and decommissioning phases
			 Dust Handling: The liberation of dust into the surrounding environment must be effectively controlled by the use of, inter alia, water spraying and/or other dust-allaying agents. During periods of high wind spells, the stockpiles must be dampened to control dust emission. The site manager must ensure continuous assessment of all dust suppression equipment to confirm its effectiveness in addressing dust suppression. Speed on the access roads must be limited to 40km/h to prevent the generation of excess dust. All contractors will enforce speed limits. Gravel roads must be sprayed with water or an environmentally friendly dust-allaying agent that contains no PCB's (e.g. DAS products) if dust is generated above acceptable limits. 	Dust Handling: • NEM:AQA, 2004 Regulation 6(1)	
UATION			drilling alternatives will be considered to reduce noise and associated vibrations	Noise Handling: NEM: AQA, 2004 Regulation 6(1) All project related vehicles must be in a road worthy condition in terms of the Road Transport Act, 1987	-
DRILLING FOR CONTINUED RESOURCE EVALU 400 m ²			Ensure clean and dirty water separation and storm water management systems are established on site prior to construction taking place. All hydrocarbons will be stored in mobile bunded containers fitted with taps. Bunded area will have adequate capacity to capacity to contain leaks. Large leaks will be cleared by reputable oil recycling company. Inspect area for erosion and pooling and rehabilitate if necessary. Continue with surface water monitoring. Ensure water management facilities are operating adequately. Clean out silt build up over dry season. Truck, machinery and equipment will be regularly serviced to reduce risk of leaks. Any leakages should be reported and treated immediately in a reputable manner. For large spills Hazmat will called in. Pans will be placed under potential leak sites. Any leakages should be reported and treated as per the emergency response plan.	<u>NWA, 1998</u>	
		Operational phase	Truck, machinery and equipment will be regularly serviced to reduce risk of leaks. Any leakages should be reported and treated immediately in a reputable manner. For large spills Hazmat will called in. All leaks will be cleaned up immediately using an absorbent material. Rigs will be regularly serviced to reduce risk of leaks. Pans will be placed under potential leak sites. Any leakages should be reported and treated as per the emergency response plan. Utilize water on site responsibly. Ensure all pipelines and water containment facilities are adequately sealed to prevent leaks. Waste generated on site should be recycled as far as possible and sold/given to interested contractors. Recyclable waste should not be stored on site for excessive periods to reduced risk of environmental contamination. Refuse bins will be placed around site to collect all non-recyclable waste for disposal at the municipality. All hydrocarbons will be stored in mobile bunded containers fitted with taps. Bunded area will have adequate capacity to capacity to contain leaks. Large leaks will be cleared by reputable oil recycling company.	Contamination of surface or groundwater due to hazardous spills not cleaned:	

NAME OF ACTIVITY	SIZE AND SCALE OF DISTURBANCE	PHASE	MITIGATION MEASURES	COMPLIANCE WITH STANDARD / STANDARD TO BE ACHIEVED	TIME PERIOD FOR IMPLEMENTATION
EVALUATION			 Activity should be limited to area of disturbance. Where required the compacted soils should be disked to an adequate depth and re-vegetated with indigenous plants. Waste generated on site should be recycled as far as possible and sold/ given to interested contractors. Recycled waste should not be stored on site for excessive periods to reduced risk of environmental contamination. Refuse bins will be placed around site to collect all non-recycle waste for disposal at the municipality. Vegetate rehabilitated area as soon as possible. Vegetable berms and stockpiles. Activity should be limited to area of disturbance. Where required the compacted soils should be disked to an adequate depth and re-vegetated with indigenous plants. Re-vegetate any bare soil immediately. Inspect, especially after first heavy rain falls to ensure adequate surface water drainage. Truck, machinery and equipment will be regularly serviced to reduce risk of leaks. Any leakages should be reported and treated immediately in a reputable manner. For large spills Hazmat will called in. Loss of topsoil due to incorrect storm water management Storm water must be diverted around the topsoil heaps, processing and stockpile areas to prevent erosion. Topsoil heaps must be stockpiled along the northern and western boundaries of the study area to divert runoff water away from the processing area. Site management must weekly monitor the stockpiles and should any signs of erosion become apparent soil erosion protection measures must be implemented. The effectiveness of the storm water infrastructure needs to be continuously monitored. The activity must be conducted in accordance with the Best Practice Guideline for small scale mining that relates to storm water management, erosion and sediment control and waster management. Geveloped by the Department of Water and Sanitation (DWS), and any other conditions which that Department of Mineral Resources may impose:	Loss of topsoil due to incorrect storm water management: • NEMA, 1998 • NWA, 1998 • NEMBA, 2004 • GNR 598 and 599 of 2014 • The replacement of the topsoil is of utmost importance to ensure the effective future use of the area for agricultural purposes. Loss of soil due to un- vegetated areas: • NEMBA (Act No. 10 of 2004). • NEMA, 1998 Bare areas need to be re-vegetation to prevent soil erosion.	Throughout operational and decommissioning phases
RESOURCE EVA			Ensure baseline photographs are taken of all structures which may be impacted for photographic evidence prior to any drilling Ensure procedures in place to compensate for damage. Ensure that all power-related structures are adequately marked with relevant signs and warnings and fenced off.	The Occupational Health and safety act in conjunction with the Mine Health and Safety act as mitigation measure. • MHSA, 1996 • OHSA, 1993	
DRILLING FOR CONTINUED RES		Operational phase	Inform staff, contractors and visitors to not harm fauna in the area. Consider the use of bird flappers and balls on the power lines to reduce risk of birds colliding with power lines. Relocate larger animals with the aid of specialists. Ensure relevant permits are in place. Utilize directional lighting and use yellow and orange lighting where possible to reduce impacts on insects. Waste generated on site should be recycled as far as possible and sold/ given to interested contractors. Recycled waste should not be stored on site for excessive periods to reduced risk of environmental contamination. Refuse bins will be placed around site to collect all non-recycle waste for disposal at the municipality. Conduct annual surveys to monitor faunal biodiversity. Negative impact on fauna that may enter the area: • The site manager must ensure that no fauna is caught, killed, harmed, sold or played with. • Workers must be instructed to report any animals that may be trapped in the working area. • No snares may be set or nests raided for eggs or young.	Negative impact on fauna that may enter the area: • NEM:BA, 2004 • Site management has to strive to eliminate the impact on fauna in the surrounding environment for the duration of the processing activities.	

			MITIGATION MEASURES	COMPLIANCE WITH STANDARD /	TIME PERIOD FOR
	SIZE AND SCALE OF DISTURBANCE			STANDARD TO BE ACHIEVED	IMPLEMENTATION
11 ×					
NAME OF ACTIVITY		- I m			
빙 은		ASI			
ACIA		PHASE			
2 4		<u> </u>	Ensure permits are obtained to remove protected species.	Management of weed- or invader	Throughout
			Relocate all protected species with aid of specialists.	plants:	operational and
			Only remove species in areas designated for activity and do not disturb surrounding areas.	• NEMBA (Act No. 10 of 2004).	decommissioning
			Plan activities carefully so that only vegetation that needs to be impacted is impacted.	Alien and Invasive Species	phases
			Incorporate herbaceous vegetation into soil stockpiles to maintain a seed bank.	Regulation GNR 598 and 599 of 2014.	
			Limit activity to area of disturbance and revegetated impacted areas as soon as possible.		
			Eradicate and control all alien invasive species on site. Rehabilitate and revegetated all areas where alien invasive	Negative impact on biodiversity of the	
			species were removed. Management of weed- or invader plants:	area (Site Alternative 1): • NEM:BA, 2004	
			• A weed and invader plant management plan must be implemented at the site to ensure eradication of all listed	• NEWI.BA, 2004	
			invader plants in terms of the National Environmental Biodiversity Act [NEMBA] (Act No. 10 of 2004) Alien and		
			Invasive Species Regulation GNR 598 and 599 of 2014.		
			Management must take responsibility to control declared invader or exotic species on the habilitated areas. The		
			following control methods can be used:		
			o "The plants can be uprooted, felled or cut off and can be destroyed completely."		
			o "The plants can be treated with an herbicide that is registered for use in connection therewith and in accordance		
			with the directions for the use of such an herbicide."		
			The temporary topsoil stockpiles needs to be kept free of weeds.		-
			Keep mining in footprint Precautionary measures such as fire breaks would be taken into account and the company will join the local FPA.	Every precaution must be taken to	-
			Should it be found that after mining operation have ceased, that the natural vegetation of the area is unacceptable,	prevent contamination. The	
			the area would be re-vegetated with an indigenous s grass seed mix.	precautionary principal must apply.	
			Contamination of surface or groundwater due to hazardous spills not cleaned:	Contamination of surface or	-
			Regular vehicle maintenance may only take place at the workshop on site. If emergency repairs are needed on	groundwater due to hazardous spills	
			equipment not able to move to the workshop, drip trays must be present. All waste products must be disposed of in		
			a 200 litre closed container/bin to be removed from the emergency service area to the formal workshop in order to	• NWA, 1998	
Z			ensure proper disposal.	• NEM: WA, 2008	
			• Any effluents containing oil, grease or other industrial substances must be collected in a suitable receptacle and	• Every precaution must be taken to	
ξ.			removed from the site, either for resale or for appropriate disposal at a recognized facility.	prevent contamination. The	
2			Spills must be cleaned up immediately to the satisfaction of the Regional Manager of DMR by removing the anillage tagether with the polluted acid and by dispersing it at a recognized facility. Dreef must be filed	precautionary principal must apply.	
			 spillage together with the polluted soil and by disposing it at a recognized facility. Proof must be filed. Suitable covered receptacles must be available at all times and conveniently placed for the disposal of waste. 		
> 			Non-biodegradable refuse such as glass bottles, plastic bags, metal scrap, etc., must be stored in a container with		
			a closable lid at a collecting point, collected on a weekly basis, and disposed of at a recognized landfill site.		
			Specific precautions must be taken to prevent refuse from being dumped on or near the processing area.		
			Biodegradable refuse generated must be handled as indicated above.		
ļ			Should artefacts or archaeological items be observed, then all activity should cease immediately, the area marked	Loss of Artefacts and Graves:	
			off and a specialists consulted prior to any further activity. Should graves be observed on site during activity	National Heritage Resources Act No.	
			progress then all activity should be ceased and the area demarcated as a no-go zone. A specialists will need to be	25 of 1999	
			consulted and responsible action considered, whether grave relocation or ceasing activity		-
			Ensure clean and dirty water separation and storm water management systems are established on site prior to	<u>NWA, 1998</u>	
		Φ	construction taking place. All hydrocarbons will be stored in mobile bunded containers fitted with taps. Bunded area will have adequate		
		las	capacity to capacity to contain leaks. Large leaks will be cleared by reputable oil recycling company.		
		Operational phase	Inspect area for erosion and pooling and rehabilitate if necessary. Continue with surface water monitoring.		
		nal	Ensure water management facilities are operating adequately. Clean out silt build up over dry season.		
	2	atio	Truck, machinery and equipment will be regularly serviced to reduce risk of leaks. Any leakages should be reported		
	0 m ²	era	and treated immediately in a reputable manner. For large spills Hazmat will called in. Pans will be placed under		
	400	l d	potential leak sites. Any leakages should be reported and treated as per the emergency response plan.		
< ⊏		LO (1)	Portable toilets are to be emptied and cleaned regularly. Ensure reputable contractors are utilize for management	Not applicable as these are mobile and	Construction / Site
		atic	of facilities.	will be removed during rehabilitation	Establishment
GENERA L ACTIVITI ES		Operation al phase	Portable toilets will be managed by a reputable contractor and inspected daily for any potential leaks. Water should	and closure of the site.	phase and
ычы		ਡ ਹੈ	not be released into the surrounding environment unless relevant permission obtained from DWS		Operational Phase



NAME OF ACTIVITY	SIZE AND SCALE OF DISTURBANCE	PHASE	MITIGATION MEASURES	COMPLIANCE WITH STANDARD / STANDARD TO BE ACHIEVED	TIME PERIOD FOR IMPLEMENTATION
AC BENERAL ACTIVITIES		Operational phase	Waste generated on site should be recycled as far as possible and sold/ given to interested contractors. Recycled waste should not be stored on site for excessive periods to reduced risk of environmental contamination. Refuse bins will be placed around site to collect all non-recycle waste for disposal at the municipality. Pans and artificial watering points must be cordoned off with at least 100m horizontal distance buffer zones and no activity is too take place within these areas. Consideration should be given to create alternative watering point if existing artificial water point will be disturbed.	Negative impact on fauna that may enter the area: • NEM:BA, 2004 • Site management has to strive to eliminate the impact on fauna in the surrounding environment for the duration of the processing activities. NWA, 1998	Throughout operational phases Throughout operational and decommissioning phases
SLOPING, LANDSCAPING AND REPLACEMENT OF TOPSOIL OVER DISTURBED AREA (FINAL REHABILITATION) G	400 m ²	Decommissioning phase	 Activity should be limited to area of disturbance. Where required the compacted soils should be disked to an adequate depth and re-vegetated with indigenous plants. Waste generated on site should be recycled as far as possible and sold/ given to interested contractors. Recycled waste should not be stored on site for excessive periods to reduced risk of environmental contamination. Refuse bins will be placed around site to collect all non-recycle waste for disposal at the municipality. Vegetate rehabilitated area as soon as possible. Vegetable berms and stockpiles. Activity should be limited to area of disturbance. Where required the compacted soils should be disked to an adequate depth and re-vegetated with indigenous plants. Re-vegetate any bare soil immediately. Inspect, especially after first heavy rain falls to ensure adequate surface water drainage. Truck, machinery and equipment will be regularly serviced to reduce risk of leaks. Any leakages should be reported and treated immediately in a reputable manner. For large spills Hazmat will called in. Loss of topsoil due to incorrect storm water management Storm water must be diverted around the topsoil heaps, processing and stockpile areas to prevent erosion. Topsoil heaps must be stockpiled along the northern and western boundaries of the study area to divert runoff water away from the processing area. Site management must weekly monitor the stockpiles and should any signs of erosion become apparent soil erosion protection measures must be implemented. The activity must be conducted in accordance with the Best Practice Guideline for small scale mining that relates to storm water management, developed by the Department of Water and Sanitation (DWS), and any other conditions which that Department of Mineral Resources may impose: O Clean water (e.g. rainwater) must be kept clean and be routed to a natural watercourse by a system separate from the dirty water system. You mu	Loss of topsoil due to incorrect storm water management: • NEMA, 1998 • NWA, 1998 • NEMBA, 2004 • GNR 598 and 599 of 2014 • The replacement of the topsoil is of utmost importance to ensure the effective future use of the area for agricultural purposes. Loss of soil due to un- vegetated areas: • NEMBA (Act No. 10 of 2004). • NEMA, 1998 Bare areas need to be re-vegetation to prevent soil erosion.	Throughout decommissioning phases

۲	SIZE AND SCALE OF DISTURBANCE		MITIGATION MEASURES	COMPLIANCE WITH STANDARD / STANDARD TO BE ACHIEVED	TIME PERIOD FOR IMPLEMENTATION
NAME OF ACTIVITY	SIZE AN SCALE DISTUR	PHASE			
DISTURBED AREA (FINAL			Ensure soils are replaced to an adequate depth and ensure soil quality is adequate.	Loss of topsoil due to incorrect storm water management: • NEMA, 1998 • NWA, 1998 • NEMBA, 2004 • GNR 598 and 599 of 2014 • The replacement of the topsoil is of utmost importance to ensure the effective future use of the area for agricultural purposes. Loss of soil due to un- vegetated areas: • NEMBA (Act No. 10 of 2004). • NEMA, 1998 Bare areas need to be re-vegetation to prevent soil erosion.	Throughout decommission phase
IT OF TOPSOIL OVER			 <u>Dust Handling:</u> The liberation of dust into the surrounding environment must be effectively controlled by the use of, inter alia, water spraying and/or other dust-allaying agents. During periods of high wind spells, the stockpiles must be dampened to control dust emission. The site manager must ensure continuous assessment of all dust suppression equipment to confirm its effectiveness in addressing dust suppression. Speed on the access roads must be limited to 40km/h to prevent the generation of excess dust. Gravel roads must be sprayed with water or an environmentally friendly dust-allaying agent that contains no PCB's (e.g. DAS products) if dust is generated above acceptable limits. 	Dust Handling: • NEM:AQA, 2004 Regulation 6(1)	
ACEMENT			Emission Handling: All vehicles will be regularly services to ensure they are in proper working condition and to reduce risk of excessive emissions.	Dust Handling: • NEM:AQA, 2004 Regulation 6(1)	
AND REPL			Noise Handling: The applicant must ensure that employees and staff conduct themselves in an acceptable manner while on site. No loud music may be permitted at the processing area. All project-associated vehicles must be equipped with silencers and maintained in a road worthy condition in terms of the Road Transport Act.	Noise Handling: _NEM: AQA, 2004 Regulation 6(1) All project related vehicles must be in a road worthy condition in terms of the Road Transport Act, 1987	
SLOPING, LANDSCAPING REHABILITATION)	400 m ²	Decommissioning phase	Truck, machinery and equipment will be regularly serviced to reduce risk of leaks. Any leakages should be reported and treated immediately in a reputable manner. For large spills Hazmat will called in. All leaks will be cleaned up immediately using an absorbent material. Rigs will be regularly serviced to reduce risk of leaks. Pans will be placed under potential leak sites. Any leakages should be reported and treated as per the emergency response plan. Utilize water on site responsibly. Ensure all pipelines and water containment facilities are adequately sealed to prevent leaks. Waste generated on site should be recycled as far as possible and sold/given to interested contractors. Recyclable waste should not be stored on site for excessive periods to reduced risk of environmental contamination. Refuse bins will be placed around site to collect all non-recyclable waste for disposal at the municipality. All hydrocarbons will be stored in mobile bunded containers fitted with taps. Bunded area will have adequate capacity to capacity to contain leaks. Large leaks will be cleared by reputable oil recycling company.	<u>Contamination of surface or</u> <u>groundwater due to hazardous spills</u> <u>not cleaned:</u>	

	Щ		MITIGATION MEASURES	COMPLIANCE WITH STANDARD /	TIME PERIOD FOR
NAME OF ACTIVITY	SIZE AND SCALE OF DISTURBANCE	PHASE		STANDARD TO BE ACHIEVED	
L REHABILITATION)			 Contamination of surface or groundwater due to hazardous spills not cleaned: Regular vehicle maintenance may only take place at the workshop on site. If emergency repairs are needed on equipment not able to move to the workshop, drip trays must be present. All waste products must be disposed of in a 200 litre closed container/bin to be removed from the emergency service area to the formal workshop in order to ensure proper disposal. Any effluents containing oil, grease or other industrial substances must be collected in a suitable receptacle and removed from the site, either for resale or for appropriate disposal at a recognized facility. Spills must be cleaned up immediately to the satisfaction of the Regional Manager of DMR by removing the spillage together with the polluted soil and by disposing it at a recognized facility. Proof must be filed. Suitable covered receptacles must be available at all times and conveniently placed for the disposal of waste. Non-biodegradable refuse such as glass bottles, plastic bags, metal scrap, etc., must be stored in a container with a closable lid at a collecting point, collected on a weekly basis, and disposed of at a recognized landfill site. Specific precautions must be taken to prevent refuse from being dumped on or near the processing area. Biodegradable refuse generated must be handled as indicated above. 	Contamination of surface or groundwater due to hazardous spills not cleaned: • NWA, 1998 • NEM: WA, 2008 • Every precaution must be taken to prevent contamination. The precautionary principal must apply.	Throughout decommissioning phase
: TOPSOIL OVER DISTURBED AREA (FINAL REHABILITATION)			 Relocate all protected species with aid of specialists. Only remove species in areas designated for activity and do not disturb surrounding areas. Plan activities carefully so that only vegetation that needs to be impacted is impacted. Incorporate herbaceous vegetation into soil stockpiles to maintain a seed bank. Limit activity to area of disturbance and revegetated impacted areas as soon as possible. Eradicate and control all alien invasive species on site. Rehabilitate and revegetated all areas where alien invasive species were removed. Management of weed- or invader plants: A weed and invader plant management plan must be implemented at the site to ensure eradication of all listed invader plants in terms of the National Environmental Biodiversity Act [NEMBA] (Act No. 10 of 2004) Alien and Invasive Species Regulation GNR 598 and 599 of 2014. Management must take responsibility to control declared invader or exotic species on the habilitated areas. The following control methods can be used: o "The plants can be uprooted, felled or cut off and can be destroyed completely." o "The plants can be treated with an herbicide that is registered for use in connection therewith and in accordance with the directions for the use of such an herbicide." 	plants: • NEMBA (Act No. 10 of 2004). • Alien and Invasive Species Regulation GNR 598 and 599 of 2014. Negative impact on biodiversity of the area (Site Alternative 1): • NEM:BA, 2004	
AND REPLACEMENT OF			Rehabilitate disturbed areas with natural indigenous flora. Monitor for cover abundance.	Management of weed- or invader plants: • NEMBA (Act No. 10 of 2004). • Alien and Invasive Species Regulation GNR 598 and 599 of 2014. Negative impact on biodiversity of the area (Site Alternative 1): • NEM:BA, 2004	
SLOPING, LANDSCAPING AND	E	Jecommissioning phase	 Specialist must be consulted f issues with groundwater are observed and qualities do not fall within the DWS target qualities or water qualities for livestock watering. Any affected registered water user must be compensated if levels an quality are impacted by the mining activities Ensure clean and dirty water separation and storm water management systems are established on site prior to construction taking place. All hydrocarbons will be stored in mobile bunded containers fitted with taps. Bunded area will have adequate capacity to capacity to contain leaks. Large leaks will be cleared by reputable oil recycling company. Inspect area for erosion and pooling and rehabilitate if necessary. Continue with surface water monitoring. Ensure water management facilities are operating adequately. Clean out silt build up over dry season. Truck, machinery and equipment will be regularly serviced to reduce risk of leaks. Any leakages should be reported and treated immediately in a reputable manner. For large spills Hazmat will called in. Pans will be placed under 	<u>Contamination of surface or</u> <u>groundwater due to hazardous spills</u> <u>not cleaned:</u> <u>NWA, 1998</u>	-

NAME OF ACTIVITY	SIZE AND SCALE OF DISTURBANCE	PHASE	MITIGATION MEASURES	COMPLIANCE WITH STANDARD / STANDARD TO BE ACHIEVED	TIME PERIOD FOR IMPLEMENTATION
OVER	001		Monitor area for erosion and pooling and rehabilitate if necessary. Continue with Surface water monitoring. Ensure water management facilities are operating adequately. Clean out silt build up over dry season. Ensure that all stuff are made aware of all working conditions on site	<u>NWA, 1998</u> <u>The Occupational Health and safety</u> <u>act in conjunction with the Mine Health</u> <u>and Safety act as mitigation measure.</u> • MHSA, 1996 • OHSA, 1993	Throughout decommissioning phase
ENT OF TOPSOIL			Inform staff, contractors and visitors to not harm fauna in the area. Conduct annual surveys to monitor faunal biodiversity.	Negative impact on fauna that may enter the area: • NEM:BA, 2004 • Site management has to strive to eliminate the impact on fauna in the surrounding environment for the duration of the processing activities.	
LACEM			Keep mining in footprint. Excavation areas will be sloped during rehabilitation to even out depressions. Monitor, especially after first heavy rain falls to ensure adequate surface water drainage		-
SLOPING, LANDSCAPING AND REPLACEMENT DISTURBED AREA (FINAL REHABILITATION)		ecommissioning phase	 <u>Visual Mitigation:</u> The site must have a neat appearance and be kept in good condition at all times. The height of the stockpiles must be controlled to manage the visual impact on the surrounding environment. Upon rehabilitation of the processing area all infrastructure must be removed and the area must be returned to its prior status. Screens will be considered if I&AP complaints are received. Directional lighting and soft lighting will be utilized to ensure that only areas required to be lit are lit. screens will be considered if I&AP complains are received. Waste generated on site should be recycled as far as possible and sold/given to interested contractors. Recyclable waste should not be stored on site for excessive periods to reduced risk of environmental contamination. Refuse bins will be placed around site to collect all non-recyclable waste for disposal at the municipality. 	Land use zoning: • Northern Cape LUPA • Local Municipality: Land Use Planning Bylaws • The property is zoned for agriculture as primary use.	
SLOPIN DISTUR	400 m ²	Decomr	Precautionary measures such as fire breaks would be taken into account and the company will join the local FPA. Should it be found that after mining operation have ceased, that the natural vegetation of the area is unacceptable, the area would be re-vegetated with an indigenous s grass seed mix.	• Every precaution must be taken to prevent contamination. The precautionary principal must apply.	

e) Impact Management Outcomes

		ation of ima		gement outcomes	مرابع المناجع مراجا	ملم مرجع مرجاع بم	مسمعها كممام سم						بمثلم مدمل			Λ.
	A descri	onon or im	oaci manao	tement outcomes	Identitvin	o me stanoa	ard of imp;	act manac	iement rea	uirea tor m	e aspecis	conterni	nateo in i	oaraor	aoni	() ⁻
,	, , , , , , , , , , , , , , , , , , , ,		paormana	jointoint outcointoo	iaonaiyini	g ino olanac		aotimanag	,0,,,,0,,,,,,,,,,,,,,,,,,,,,,,,,,,,,,,,	anoa ioi ai	o aopoolo	001100111	natoa in j	paragr		(),

また	POTENTIAL IMPACT	ASPECTS AFFECTED		MITIGATION TYPE	COMPLIANCE WITH STA
NAME OF ACTIVITY		AFFECTED	PHASE		
vhether listed or not listed	(Including the potential impacts for cumulative impacts)		In which impact	(modify, remedy, control, or stop) through (e.g. noise control measures, storm- water control, dust control, rehabilitation, design measures, blasting controls, avoidance, relocation, alternative activity etcetc)	
E.g. Excavations, blasting, stockpiles, E.g. Excavations, blasting, stockpiles, discard dumps or dams, Loading, hauling and ransport, Water supply dams and boreholes, taccommodation, offices, abution, stores, taccommodation, offices, pablition, stores, tocorkhops, processing plant, storm water control, berms, roads, pipelines, power lines, conveyors, etcetc. Etc.)	(e.g. dust, noise, drainage surface disturbance, fly rock, surface water contamination, groundwater contamination, air pollution etcetc)		(e.g. Construction, commissioning, operational Decommissioning, closure, post- closure))	E.g. Modify through alternative method. Control through noise control. Control through management and monitoring. Remedy through rehabilitation.	
	Dust Generation	Air Quality		Control: Dust suppression	Dust Handling: • NEM:AQA, 2004 Regulation
	Emissions	Air Quality		Control: Emissions	Dust Handling: • NEM:AQA, 2004 Regulation
	Loss and disturbance to surface archaeological sites	Archaeological and Cultural Resources		Control: Survey area before site clearance	Loss of Artefacts and Grave National Heritage Resource
	Potential disruption to grave sites	Archaeological and Cultural Resources		Control: Survey area before site clearance	Loss of Artefacts and Grave National Heritage Resource
5	Potential hydrocarbon contamination from leeching into the water table	Surface Water		Control through proper site management	Not applicable as these ar rehabilitation and closure
SPECIALIST	loss of food, nest sites and refugia	Fauna	nent phase	Control: Implementation of fauna protection measures	 Negative impact on fauna NEM:BA, 2004 Site management has to surrounding environment f
	Potential damage to or destruction of sensitive faunal habitats: Pans & Watering Points	Surface Water	Establishment	Control: Implementation of fauna protection measures	Negative impact on fauna • NEM:BA, 2004 • Site management has to surrounding environment f
S BY V	Loss of biodiversity.	Flora	n / Site	Control: Implementation of flora protection measures	Negative impact on fauna • NEM:BA, 2004
SITE VISITS BY VARIOUS	Increased noise levels	Noise	Construction	Control: Noise control measures	Noise Handling: NEM: AQA, 2004 Regula All project related vehicle of the Road Transport Act.

TANDARD / STANDARD TO BE ACHIEVED

lation 6(1)

lation 6(1)

Braves: ources Act No. 25 of 1999

<u>Braves:</u> Durces Act No. 25 of 1999

e are mobile and will be removed during re of the site.

na that may enter the area:

to strive to eliminate the impact on fauna in the nt for the duration of the processing activities. na that may enter the area:

to strive to eliminate the impact on fauna in the nt for the duration of the processing activities. na that may enter the area:

ulation 6(1) icles must be in a road worthy condition in terms Act, 1987

POTENTIAL IMPACT	ASPECTS		MITIGATION TYPE	COMPLIANCE WITH STANDARD / STANDARD TO BE ACHIEVED
	AFFECTED	PHASE		
Potential compaction of soils in neighbouring areas. Potential contamination through littering. Potential for loss of soil & damage to soil characteristics. Initial increased potential for loss of soils and soil erosion. Potential hydrocarbon contamination	Soils		<u>Control:</u> Storm water management Site Management Soil Management	Loss of topsoil due to incorrect storm water management: • NEMA, 1998 • NWA, 1998 • NEMBA, 2004 • GNR 598 and 599 of 2014 • The replacement of the topsoil is of utmost importance to ensure the effective future use of the area for agricultural purposes. Loss of soil due to un- vegetated areas: • NEMBA (Act No. 10 of 2004). • NEMA, 1998 Bare areas need to be re-vegetation to prevent soil erosion.
Potential hydrocarbon contamination to soils	Soils		<u>Control:</u> Storm water management Site Management Soil Management	Loss of topsoil due to incorrect storm water management: • NEMA, 1998 • NWA, 1998 • NEMBA, 2004 • GNR 598 and 599 of 2014 • The replacement of the topsoil is of utmost importance to ensure the effective future use of the area for agricultural purposes. Loss of soil due to un- vegetated areas: • NEMBA (Act No. 10 of 2004). • NEMA, 1998 Bare areas need to be re-vegetation to prevent soil erosion.
increased risk of erosion	Soils	it phase	Control: Storm water management Site Management Soil Management	Loss of topsoil due to incorrect storm water management: • NEMA, 1998 • NWA, 1998 • NEMBA, 2004 • GNR 598 and 599 of 2014 • The replacement of the topsoil is of utmost importance to ensure the effective future use of the area for agricultural purposes. Loss of soil due to un- vegetated areas: • NEMBA (Act No. 10 of 2004). • NEMA, 1998 Bare areas need to be re-vegetation to prevent soil erosion.
Potential for damage or destruction of sensitive faunal habitats: Pans and watering points	SurfaceWater	Site Establishment	<u>Control:</u> Surface water Management Implement storm water control measures. Measures will be implemented as subscribed by DWS.	<u>NWA, 1998</u>
Potential hydro carbonation contamination form leaks or spills which may reach downstream surface water bodies	Surface Water	Construction /	<u>Control:</u> Surface water Management Implement storm water control measures. Measures will be implemented as subscribed by DWS.	<u>NWA, 1998</u>
Road degradation.	All road users will be	Operati onal phase	Control & Remedy:	Degradation of the gravel access road:

SITE VISITS BY VARIOUS SPECIALIST

Soon mined

٤	POTENTIAL IMPACT	ASPECTS		MITIGATION TYPE	COMPLIANCE WITH STA
NAME OF ACTIVITY		AFFECTED	PHASE		
					Should any signs become be implemented.
DEMARCATION OF SITE WITH VISIBLE BEACONS.	No impact could be identified other than the beacons being outside the boundaries of the approved processing area.	N/A	Construction / Site Establishment	N/A	Processing of the waste ro of the approved processin • MHSA, 1996 • OHSA, 1993
	If the infrastructure is established within the boundaries of the approved mining area, no impact could be identified.	N/A		N/A	Not applicable as these ar rehabilitation and closure
ES OF	Portable Toilets Potential harm through sewage leaks Portable Toilets	Groundwater Surface Water	Construction / Site Establishment phase	Control through proper site management Control through proper site	Not applicable as these ar rehabilitation and closure of Not applicable as these ar
KII	Potential harm through sewage leaks	Sullace Waler	ent	management	rehabilitation and closure
	Portable Toilets Potential harm through sewage leaks	Soils	tructic	Control through proper site management	Not applicable as these ar rehabilitation and closure
0 B Z	Portable Toilets Potential harm through sewage leaks	Social	Cons Estab	Control through proper site management	Not applicable as these ar rehabilitation and closure
ZE WITHIN	Deterioration in visual aesthetics of the area	The visual impact may affect the aesthetics of the landscape.		Control: Implementation of proper housekeeping	Land use zoning: • Northern Cape LUPA • Local Municipality: Land • The property is zoned for
INFRASTRUCTURE WITHIN BOUNDARIES	Dust nuisance caused by the disturbance of soil.	Dust will be contained within the property boundaries and will therefore affect only the landowner.		Control: Dust suppression	Dust Handling: • NEM:AQA, 2004 Regula
S AND	Emissions caused by vehicles and equipment	Emissions will be contained within the property boundaries and will therefore affect only the landowner.		Control: Emissions	<u>Dust Handling:</u> • NEM:AQA, 2004 Regula
TEMPORARY BUILDING	Noise nuisance caused by machinery stripping and stockpiling the topsoil.	The noise impact should be contained within the boundaries of the property, and will represent the current noise levels of the farm.		Control: Noise control measures	Noise Handling: NEM: AQA, 2004 Regula All project related vehicle of the Road Transport Act
ESTABLISHMENT OF TE SITE.	Loss of biodiversity. Potential damage to vegetation in neighbouring areas. Alien invasive encroachment	Flora	Operational phase	Control & Remedy: Implementation of weed control and weed/invader plant management plan Management of buffer areas and demarcation of work areas. Modify:	Management of weed- or i • NEMBA (Act No. 10 of 20 • Alien and Invasive Speci Negative impact on biodive • NEM:BA, 2004
EST, SITE			Oper	Consider use of a less sensitive area	

TANDARD / STANDARD TO BE ACHIEVED
ne apparent immediate rectification actions must
rock/stone is only allowed within the boundaries ing area.
are mobile and will be removed during e of the site.
are mobile and will be removed during e of the site.
are mobile and will be removed during e of the site.
are mobile and will be removed during e of the site.
are mobile and will be removed during e of the site.
d Use Planning Bylaws for agriculture as primary use.
lation 6(1)
lation 6(1)
ulation 6(1) cles must be in a road worthy condition in terms ct, 1987
or invader plants: 2004).
cies Regulation GNR 598 and 599 of 2014.
liversity of the area (Site Alternative 1):

	POTENTIAL IMPACT	ASPECTS		MITIGATION TYPE	COMPLIANCE WITH STANDARD / STANDARD TO BE ACHIEVED
NAME OF ACTIVITY		AFFECTED	PHASE		
	Potential compaction of soils in neighbouring areas. Potential contamination through littering. Potential for loss of soil & damage to soil characteristics. Initial increased potential for loss of soils and soil erosion. Potential hydrocarbon contamination to soils.	Loss of topsoil will affect the rehabilitation of the processing area and the future agricultural potential of the site.		Control: Storm water management Site Management Soil Management	Loss of topsoil due to incorrect storm water management: • NEMA, 1998 • NWA, 1998 • NEMBA, 2004 • GNR 598 and 599 of 2014 • The replacement of the topsoil is of utmost importance to ensure the effective future use of the area for agricultural purposes. Loss of soil due to un- vegetated areas: • NEMBA (Act No. 10 of 2004). • NEMA, 1998 Bare areas need to be re-vegetation to prevent soil erosion.
BOUNDARIES	Contamination of area with hydrocarbons or hazardous waste materials	Contamination may cause surface or ground water pollution if not addressed		Control: Waste management	Contamination of surface or groundwater due to hazardous spills not cleaned: • NWA, 1998 • NEM: WA, 2008 • Every precaution must be taken to prevent contamination. The precautionary principal must apply.
	Alteration of topography	Topography		Control: Surface water Monitoring	
E WITHIN	Loss of and disturbance to surface archaeological sites	Artefacts or graves		Control: Survey area before site clearance	Loss of Artefacts and Graves: National Heritage Resources Act No. 25 of 1999
STRUCTURE	Potential hydrocarbon contamination leeching into the water table. Reduction of local groundwater. Potential contamination through littering leeching into the groundwater table	Groundwater pollution		Control: Proper site management.	Contamination of surface or groundwater due to hazardous spills not cleaned:
AND INFRA	Potential silt-loading of drainage lines, downstream and surrounding water bodies. Potential hydrocarbon contamination which may reach downstream surface water bodies. Potential surface water contamination if leaks escape into the environment. Potential impact of mining activities on the runoff and infiltration of storm water.	Surface water Bodies		<u>Control:</u> Surface water Management Implement storm water control measures. Measures will be implemented as subscribed by DWS.	<u>NWA, 1998</u>
OF TEMPORARY BUILDINGS	Alienation of animals from the area. Potential risk to avifauna. Potential harm through littering. Loss of food, nest sites and refugia Hindrance to nocturnal animals and change in behaviour of nocturnal prey and predators. New habitat available to fauna in the area and reduced activity should result in influx of animals to the area. Impact to nocturnal insects and their predators and other nocturnal animals.	The impact of the fauna of the area will not be significant as vibration and noise will drive the fauna away	nal phase	<u>Control:</u> Implementation of fauna protection measures	 <u>Negative impact on fauna that may enter the area:</u> NEM:BA, 2004 Site management has to strive to eliminate the impact on fauna in the surrounding environment for the duration of the processing activities.
ESTABLISHMENT OF SITE.	Veldt fire might seriously impact on surrounding land-use (livestock/irrigation of neighbouring farmers). Degrading of grazing potential for livestock farming	Land use	Operational	Control: Fire	• Every precaution must be taken to prevent contamination. The precautionary principal must apply.
ABLIS SITE.	Influx of unsuccessful job seekers which may informally settle in area.	Social	tructi site olish	Control through proper site management	Not applicable as these are mobile and will be removed during rehabilitation and closure of the site.
OF	Potential danger to surrounding communities		Cor On / Esta		

10F	POTENTIAL IMPACT	ASPECTS AFFECTED	ω	MITIGATION TYPE	COMPLIANCE WITH STA
NAME OF ACTIVITY			PHASE		
	Deterioration in visual aesthetics of the area	The visual impact may affect the aesthetics of the landscape.		Control: Implementation of proper housekeeping	Land use zoning: • Northern Cape LUPA • Local Municipality: Land • The property is zoned fo
	Dust nuisance caused by the disturbance of soil.	Dust will be contained within the property boundaries and will therefore affect only the landowner.	-	Control: Dust suppression	<u>Dust Handling:</u> • NEM:AQA, 2004 Regula
	Emissions caused by vehicles and equipment	Emissions will be contained within the property boundaries and will therefore affect only the landowner.		<u>Control:</u> Emissions	<u>Dust Handling:</u> • NEM:AQA, 2004 Regula
	Noise nuisance caused by machinery stripping and stockpiling the topsoil.	The noise impact should be contained within the boundaries of the property, and will represent the current noise levels of the farm.		Control: Noise control measures	Noise Handling: NEM: AQA, 2004 Regula All project related vehicle of the Road Transport Act
	Loss of biodiversity. Potential damage to vegetation in neighbouring areas. Alien invasive encroachment	Flora		Control & Remedy: Implementation of weed control and weed/invader plant management plan Management of buffer areas and demarcation of work areas. Modify: Consider use of a less sensitive area	Management of weed- or • NEMBA (Act No. 10 of 2 • Alien and Invasive Speci Negative impact on biodiv • NEM:BA, 2004
STOCKPILING OF TOPSOIL	Potential compaction of soils in neighbouring areas. Potential contamination through littering. Potential for loss of soil & damage to soil characteristics. Initial increased potential for loss of soils and soil erosion. Potential hydrocarbon contamination to soils.	Loss of topsoil will affect the rehabilitation of the processing area and the future agricultural potential of the site.		Control: Storm water management Site Management Soil Management	Loss of topsoil due to inco • NEMA, 1998 • NWA, 1998 • NEMBA, 2004 • GNR 598 and 599 of 207 • The replacement of the t effective future use of the Loss of soil due to un- veg • NEMBA (Act No. 10 of 2 • NEMA, 1998 Bare areas need to be re-
STRIPPING AND STO	Contamination of area with hydrocarbons or hazardous waste materials	Contamination may cause surface or ground water pollution if not addressed	Operational phase	Control: Waste management	Contamination of surface cleaned: • NWA, 1998 • NEM: WA, 2008 • Every precaution must b precautionary principal mu
STRI	Alteration of topography	Topography	Opera	Control: Surface water Monitoring	

TANDARD / STANDARD TO BE ACHIEVED
id Use Planning Bylaws for agriculture as primary use.
lation 6(1)
lation 6(1)
ulation 6(1) cles must be in a road worthy condition in terms ct, 1987
or invader plants: 2004).
ecies Regulation GNR 598 and 599 of 2014.
liversity of the area (Site Alternative 1):
correct storm water management:
014 e topsoil is of utmost importance to ensure the
e area for agricultural purposes.
egetated areas: 2004).
e-vegetation to prevent soil erosion.
e or groundwater due to hazardous spills not
be taken to prevent contamination. The nust apply.

	POTENTIAL IMPACT	ASPECTS		MITIGATION TYPE	COMPLIANCE WITH STANDARD / STANDARD TO BE ACHIEVED
NAME OF ACTIVITY		AFFECTED	PHASE		
	Loss of and disturbance to surface archaeological sites	Artefacts or graves		Control: Survey area before site clearance	Loss of Artefacts and Graves: National Heritage Resources Act No. 25 of 1999
	Potential hydrocarbon contamination leeching into the water table. Reduction of local groundwater. Potential contamination through littering leeching into the groundwater table	Groundwater pollution		Control: Proper site management.	Contamination of surface or groundwater due to hazardous spills not cleaned:
TOPSOIL	 Potential silt-loading of drainage lines, downstream and surrounding water bodies. Potential hydrocarbon contamination which may reach downstream surface water bodies. Potential surface water contamination if leaks escape into the environment. Potential impact of mining activities on the runoff and infiltration of storm water. 	Surface water Bodies		<u>Control:</u> Surface water Management Implement storm water control measures. Measures will be implemented as subscribed by DWS.	<u>NWA, 1998</u>
G AND STOCKPILING OF	Alienation of animals from the area. Potential risk to avifauna. Potential harm through littering. Loss of food, nest sites and refugia Hindrance to nocturnal animals and change in behaviour of nocturnal prey and predators. New habitat available to fauna in the area and reduced activity should result in influx of animals to the area. Impact to nocturnal insects and their predators and other nocturnal animals.	The impact of the fauna of the area will not be significant as vibration and noise will drive the fauna away		Control: Implementation of fauna protection measures	 Negative impact on fauna that may enter the area: NEM:BA, 2004 Site management has to strive to eliminate the impact on fauna in the surrounding environment for the duration of the processing activities.
STRIPPING	Veldt fire might seriously impact on surrounding land-use (livestock/irrigation of neighbouring farmers). Degrading of grazing potential for livestock farming	Land use		Control: <u>Fire</u>	• Every precaution must be taken to prevent contamination. The precautionary principal must apply.
STF STF	Disturbance of geological strata	Geology		N/A	
NOIL	Deterioration in visual aesthetics of the area	The visual impact may affect the aesthetics of the landscape.		<u>Control:</u> Implementation of proper housekeeping	<u>Land use zoning:</u> • Northern Cape LUPA • Local Municipality: Land Use Planning Bylaws • The property is zoned for agriculture as primary use.
EVALUA	Dust nuisance due to excavation activities	Dust will be contained within the property boundaries and will therefore affect only the landowner.		Control: Dust Suppression	Dust Handling: • NEM:AQA, 2004 Regulation 6(1)
CONTINUED RESOURCE	Noise nuisance generated by drilling equipment	The noise impact should be contained within the boundaries of the property, and will represent the current noise levels of the farm.		Control: Noise Control Measures	Noise Handling: _NEM: AQA, 2004 Regulation 6(1) All project related vehicles must be in a road worthy condition in terms of the Road Transport Act, 1987
DRILLING FOR CON	 Potential silt-loading of drainage lines, downstream and surrounding water bodies. Potential hydrocarbon contamination which may reach downstream surface water bodies. Potential surface water contamination if leaks escape into the environment. Potential impact of mining activities on the runoff and infiltration of storm water. 	Surface water Bodies	Operational phase	<u>Control:</u> Surface water Management Implement storm water control measures. Measures will be implemented as subscribed by DWS.	<u>NWA, 1998</u>

POTENTIAL IMPACT	ASPECTS		MITIGATION TYPE	COMPLIANCE WITH STANDARD / STANDARD TO BE ACHIEVED
	AFFECTED	PHASE		
Potential hydrocarbon contamination leeching into the water table. Reduction of local groundwater. Potential contamination through littering leeching into the groundwater table	Groundwater pollution		Control: Proper site management.	Contamination of surface or groundwater due to hazardous spills not cleaned:
Potential compaction of soils in neighbouring areas. Potential contamination through littering. Potential for loss of soil & damage to soil characteristics. Initial increased potential for loss of soils and soil erosion. Potential hydrocarbon contamination to soils.	Loss of topsoil will affect the rehabilitation of the processing area and the future agricultural potential of the site.		<u>Control:</u> Storm water management Site Management Soil Management	Loss of topsoil due to incorrect storm water management: • NEMA, 1998 • NWA, 1998 • NEMBA, 2004 • GNR 598 and 599 of 2014 • The replacement of the topsoil is of utmost importance to ensure the effective future use of the area for agricultural purposes. Loss of soil due to un- vegetated areas: • NEMBA (Act No. 10 of 2004). • NEMA, 1998 Bare areas need to be re-vegetation to prevent soil erosion.
Health and Safety Risk by Drilling Activities. Potential danger to surrounding communities	The Unsafe working conditions should only impact the applicant. Safety measures will be implemented		Control: Implementation of safety control measures	The Occupational Health and safety act in conjunction with the Mine Health and Safety act as mitigation measure. • MHSA, 1996 • OHSA, 1993
Alienation of animals from the area. Potential risk to avifauna. Potential harm through littering. Loss of food, nest sites and refugia Hindrance to nocturnal animals and change in behaviour of nocturnal prey and predators. New habitat available to fauna in the area and reduced activity should result in influx of animals to the area. Impact to nocturnal insects and their predators and other nocturnal animals.	The impact of the fauna of the area will not be significant as vibration and noise will drive the fauna away		<u>Control:</u> Implementation of fauna protection measures	 <u>Negative impact on fauna that may enter the area:</u> NEM:BA, 2004 Site management has to strive to eliminate the impact on fauna in t surrounding environment for the duration of the processing activities.
Loss of biodiversity. Potential damage to vegetation in neighbouring areas. Alien invasive encroachment	Flora		Control & Remedy: Implementation of weed control and weed/invader plant management plan Management of buffer areas and demarcation of work areas. Modify: Consider use of a less sensitive area	 Management of weed- or invader plants: NEMBA (Act No. 10 of 2004). Alien and Invasive Species Regulation GNR 598 and 599 of 2014. Negative impact on biodiversity of the area (Site Alternative 1): NEM:BA, 2004
Alteration of topography	Topography		<u>Control:</u> Surface water Monitoring	
Disturbance of geological strata	Geology	1	N/A	_
Veldt fire might seriously impact on surrounding land-use (livestock/irrigation of neighbouring farmers). Degrading of grazing potential for livestock farming	Land use	lse	Control: Fire	• Every precaution must be taken to prevent contamination. The precautionary principal must apply.
Contamination of area with hydrocarbons or hazardous waste materials	Contamination may cause surface or ground water pollution if not addressed	Operational phase	<u>Control:</u> Waste management	Contamination of surface or groundwater due to hazardous spills not cleaned: • NWA, 1998 • NEM: WA, 2008 • Every precaution must be taken to prevent contamination. The precautionary principal must apply.

DRILLING FOR CONTINUED RESOURCE EVALUATION

Soon mined

II N	POTENTIAL IMPACT	ASPECTS		MITIGATION TYPE	COMPLIANCE WITH STANDARD / STANDARD TO BE ACHIEVED
NAME OF ACTIVITY		AFFECTED	PHASE		
	Loss of and disturbance to surface archaeological sites	Artefacts or graves		Control: Survey area before site clearance	Loss of Artefacts and Graves: National Heritage Resources Act No. 25 of 1999
DRILLING FOR CONTINUED RESOURCE EVALUATION	 Potential silt-loading of drainage lines, downstream and surrounding water bodies. Potential hydrocarbon contamination which may reach downstream surface water bodies. Potential surface water contamination if leaks escape into the environment. Potential impact of mining activities on the runoff and infiltration of storm water. 	Surface water Bodies	-	<u>Control:</u> Surface water Management Implement storm water control measures. Measures will be implemented as subscribed by DWS.	<u>NWA, 1998</u>
	Potential for more employment	Social		Control through proper site management	Not applicable as these are mobile and will be removed during rehabilitation and closure of the site.
	Portable Toilets Potential harm through sewage leaks	Groundwater		Control through proper site management	Not applicable as these are mobile and will be removed during rehabilitation and closure of the site.
	Potential harm through littering	Fauna	Operational phase	Control: Implementation of fauna protection measures	 Negative impact on fauna that may enter the area: NEM:BA, 2004 Site management has to strive to eliminate the impact on fauna in the surrounding environment for the duration of the processing activities.
СТІVІТІЕЅ	Potential contamination through littering	Surface Water		<u>Control:</u> Surface water Management Implement storm water control measures. Measures will be implemented as subscribed by DWS.	<u>NWA, 1998</u>
ACT	Potential contamination through littering	Soils		Control through proper site management	Not applicable as these are mobile and will be removed during rehabilitation and closure of the site.
GENERAL	Potential contamination through littering	Soils		Control: Implementation of proper housekeeping	Land use zoning: • Northern Cape LUPA • Local Municipality: Land Use Planning Bylaws • The property is zoned for agriculture as primary use.
G AND REPLACEMENT OF BED AREA (FINAL	Potential compaction of soils in neighbouring areas. Potential contamination through littering. Potential for loss of soil & damage to soil characteristics. Initial increased potential for loss of soils and soil erosion. Potential hydrocarbon contamination to soils.	Loss of topsoil will affect the rehabilitation of the processing area and the future agricultural potential of the site.		Control: Storm water management Site Management Soil Management	Loss of topsoil due to incorrect storm water management: • NEMA, 1998 • NWA, 1998 • NEMBA, 2004 • GNR 598 and 599 of 2014 • The replacement of the topsoil is of utmost importance to ensure the effective future use of the area for agricultural purposes. Loss of soil due to un- vegetated areas: • NEMBA (Act No. 10 of 2004). • NEMA, 1998 Bare areas need to be re-vegetation to prevent soil erosion.
SLOPING, LANDSCAPING AND REPLACEMENT TOPSOIL OVER DISTURBED AREA (FINAL REHABILITATION)	Soils replaced and ameliorated	Loss of topsoil will affect the rehabilitation of the processing area and the future agricultural potential of the site.	Decommissioning phase	<u>Control:</u> Storm water management Site Management Soil Management	Loss of topsoil due to incorrect storm water management: • NEMA, 1998 • NWA, 1998 • NEMBA, 2004 • GNR 598 and 599 of 2014 • The replacement of the topsoil is of utmost importance to ensure the effective future use of the area for agricultural purposes. Loss of soil due to un- vegetated areas: • NEMBA (Act No. 10 of 2004).



₩ .≻	POTENTIAL IMPACT	ASPECTS		MITIGATION TYPE	COMPLIANCE WITH STA
NAME OF ACTIVITY		AFFECTED	PHASE		
					• NEMA, 1998 Bare areas need to be re-
	Dust nuisance caused during landscaping activities	Dust will be contained within the property boundaries and will therefore affect only the landowner.		Control: Dust Suppression	<u>Dust Handling:</u> • NEM:AQA, 2004 Regula
REHABILITATION)	Emissions caused by vehicles and equipment	Emissions will be contained within the property boundaries and will therefore affect only the landowner.		Control: Emissions	<u>Dust Handling:</u> • NEM:AQA, 2004 Regula
AREA (FINAL RE	Noise nuisance caused by machinery	The noise impact should be contained within the boundaries of the property, and will represent the current noise levels of the farm.		Control: Noise Management	Noise Handling: _NEM: AQA, 2004 Regula All project related vehicle of the Road Transport Act
DISTURBED	Potential hydrocarbon contamination leeching into the water table. Reduction of local groundwater. Potential contamination through littering leeching into the groundwater table	Groundwater pollution		<u>Control:</u> Proper site management.	Contamination of surface of cleaned:
OVER	Contamination of area with hydrocarbons or hazardous waste materials	Contamination may cause surface or ground water pollution if not addressed		Control: Waste management	Contamination of surface of cleaned: • NWA, 1998 • NEM: WA, 2008 • Every precaution must be precautionary principal mu
REPLACEMENT OF TOPSOIL	Loss of biodiversity. Potential damage to vegetation in neighbouring areas. Alien invasive encroachment	Flora		Control & Remedy: Implementation of weed control and weed/invader plant management plan Management of buffer areas and demarcation of work areas. Modify: Consider use of a less sensitive area	Management of weed- or i • NEMBA (Act No. 10 of 20 • Alien and Invasive Speci Negative impact on biodive • NEM:BA, 2004
LANDSCAPING AND	Area revegetated with indigenous plants	Flora	ecommissioning phase	Control & Remedy: Implementation of weed control and weed/invader plant management plan Management of buffer areas and demarcation of work areas. Modify: Consider use of a less sensitive area	Management of weed- or i • NEMBA (Act No. 10 of 20 • Alien and Invasive Speci Negative impact on biodive • NEM:BA, 2004
SLOPING,	Improve response to issues relating to deterioration of groundwater quality or quantity Potential silt-loading of drainage lines, downstream and surrounding	Groundwater improvement	ommis	Control: Proper site management.	Contamination of surface of cleaned:
SLC	water bodies.	Surface water Bodies	Dec	Control: Surface water Management	<u>NWA, 1998</u>

TANDARD / STANDARD TO BE ACHIEVED
e-vegetation to prevent soil erosion.
lation 6(1)
lation 6(1)
ulation 6(1) cles must be in a road worthy condition in terms ct, 1987
e or groundwater due to hazardous spills not
e or groundwater due to hazardous spills not
be taken to prevent contamination. The must apply. or invader plants: 2004).
ecies Regulation GNR 598 and 599 of 2014. liversity of the area (Site Alternative 1):
or invader plants: 2004). ecies Regulation GNR 598 and 599 of 2014.
liversity of the area (Site Alternative 1):
e or groundwater due to hazardous spills not

NAME OF ACTIVITY	POTENTIAL IMPACT	ASPECTS AFFECTED	PHASE	MITIGATION TYPE	COMPLIANCE WITH ST
	Potential hydrocarbon contamination which may reach downstream surface water bodies. Potential surface water contamination if leaks escape into the environment. Potential impact of mining activities on the runoff and infiltration of storm water.			Implement storm water control measures. Measures will be implemented as subscribed by DWS.	
TOPSOIL	Containment of dirty water. Improve response to issues relating to deterioration of surface water quality or quantity. free drainage resorted to area. Revegetation of disturbed areas reduces risk of silt loading on downstream water bodies. Large area of surface water runoff return to catchment	Surface water Bodies		<u>Control:</u> Surface water Management Implement storm water control measures. Measures will be implemented as subscribed by DWS.	<u>NWA, 1998</u>
SLOPING, LANDSCAPING AND REPLACEMENT OF TOPSOIL OVER DISTURBED AREA (FINAL REHABILITATION)	Health and safety risk posed by un-sloped areas	The impact on health and safety due to un- sloped areas will be contained within the site boundary.		Control: Sloping of areas upon decommission	The Occupational Health a Health and Safety act as n • MHSA, 1996 • OHSA, 1993
D REPLA(AL REHA	Reintroduction of fauna attracted to flora to the area	Fauna returning to area		Control: Implementation of fauna protection measures	Negative impact on fauna NEM:BA, 2004 Site management has to surrounding environment f
G AN (FIN	Alteration of topography	Topography		Control: Surface water Monitoring	
D AREA	Eradication of trenches and berms. Re-contouring of area for free surface water drainage. Eradication of stockpiles	Topography	phase	Control: Surface water Monitoring	
IG, LANDS DISTURBE	Improved aesthetics through rehabilitation	The visual impact may affect the aesthetics of the landscape.	Decommissioning phase	Control: Implementation of proper housekeeping	Land use zoning: • Northern Cape LUPA • Local Municipality: Land • The property is zoned for
SLOPIN OVER D	Veldt fire might seriously impact on surrounding land-use (livestock/irrigation of neighbouring farmers). Degrading of grazing potential for livestock farming	Land use	Decomn	Control: Fire	Every precaution must be precautionary principal mu

TANDARD / STANDARD TO BE ACHIEVED
a and safety act in conjunction with the Mine mitigation measure.
a that may enter the area: to strive to eliminate the impact on fauna in the t for the duration of the processing activities.
d Use Planning Bylaws for agriculture as primary use. be taken to prevent contamination. The nust apply.

f) Impact Management Actions

(A description of impact management actions, identifying the manner in which the impact management objectives and outcomes in paragraph (c) and (d) will be achieved)

NAME OF ACTIVITY	POTENTIAL IMPACT	MITIGATION TYPE	COMPLIANCE WITH STANDARD / STANDARD TO BE ACHIEVED	TIME PERIOD FOR IMPLEMENTATION
	(Including the potential impacts for cumulative impacts)	(modify, remedy, control, or stop) through (e.g. noise control		
whether listed or not listed		measures, storm-water control, dust control, rehabilitation, design measures, blasting controls, avoidance, relocation, alternative activity etcetc)		
E.g. Excavations, blasting, stockpiles, discard dumps or dams, Loading, hauling and transport, Water supply dams and boreholes, accommodation, offices, ablution, stores, workshops, processing plant, storm water control, berms, roads, pipelines, power lines, conveyors, etcetc. Etc.)	(e.g. dust, noise, drainage surface disturbance, fly rock, surface water contamination, groundwater contamination, air pollution etcetc)	E.g. Modify through alternative method. Control through noise control. Control through management and monitoring. Remedy through rehabilitation.		
	Dust Generation	<u>Control:</u> Dust suppression	Dust Handling: • NEM:AQA, 2004 Regulation 6(1)	Throughout operational and
	Emissions	<u>Control:</u> Emissions	<u>Dust Handling:</u> • NEM:AQA, 2004 Regulation 6(1)	decommissioning phases
	Loss and disturbance to surface archaeological sites	<u>Control:</u> Survey area before site clearance	Loss of Artefacts and Graves: National Heritage Resources Act No. 25 of 1999	
	Potential disruption to grave sites	Control: Survey area before site clearance	Loss of Artefacts and Graves: National Heritage Resources Act No. 25 of 1999	
	Potential hydrocarbon contamination from leeching into the water table	Control through proper site management	Not applicable as these are mobile and will be removed during rehabilitation and closure of the site.	-
	loss of food, nest sites and refugia	Control: Implementation of fauna protection measures	Negative impact on fauna that may enter the area: • NEM:BA, 2004 • Site management has to strive to eliminate the impact on fauna in the surrounding environment for the duration of the processing activities.	
LIST	Potential damage to or destruction of sensitive fauna habitats: Pans & Watering Points	I <u>Control:</u> Implementation of fauna protection measures	Negative impact on fauna that may enter the area: • NEM:BA, 2004 • Site management has to strive to eliminate the impact on fauna in the surrounding environment for the duration of the processing activities.	
	Loss of biodiversity.			
VARIOUS SPECIALIST	Increased noise levels	<u>Control:</u> Noise control measures	Noise Handling: NEM: AQA, 2004 Regulation 6(1) All project related vehicles must be in a road worthy condition in terms of the Road Transport Act, 1987	
SITE VISITS BY VARIO	Potential compaction of soils in neighbouring areas. Potential contamination through littering. Potential for loss of soil & damage to soil characteristics. Initial increased potential for loss of soils and soil erosion. Potential hydrocarbon contamination	<u>Control:</u> Storm water management Site Management Soil Management	Loss of topsoil due to incorrect storm water management: • NEMA, 1998 • NWA, 1998 • NEMBA, 2004 • GNR 598 and 599 of 2014 • The replacement of the topsoil is of utmost importance to ensure the effective future use of the area for agricultural purposes. Loss of soil due to un- vegetated areas:	

Sontined Providence

ACTIVITY ACTIVITY	POTENTIAL IMPACT	MITIGATION TYPE	COMPLIANCE WITH STANDARD / STANDARD TO BE ACHIEVED	TIME PERIOD FOR IMPLEMENTATION
2 4			 NEMBA (Act No. 10 of 2004). NEMA, 1998 Bare areas need to be re-vegetation to prevent soil erosion. 	
		<u>Control:</u> Storm water management Site Management Soil Management	Loss of topsoil due to incorrect storm water management: • NEMA, 1998 • NWA, 1998 • NEMBA, 2004 • GNR 598 and 599 of 2014 • The replacement of the topsoil is of utmost importance to ensure the effective future use of the area for agricultural purposes. Loss of soil due to un- vegetated areas: • NEMBA (Act No. 10 of 2004). • NEMA, 1998	Throughout operational and decommissioning phases
IST		<u>Control:</u> Storm water management Site Management Soil Management	Bare areas need to be re-vegetation to prevent soil erosion. Loss of topsoil due to incorrect storm water management: • NEMA, 1998 • NWA, 1998 • NEMBA, 2004 • GNR 598 and 599 of 2014 • The replacement of the topsoil is of utmost importance to ensure the effective future use of the area for agricultural purposes. Loss of soil due to un- vegetated areas: • NEMBA (Act No. 10 of 2004). • NEMA, 1998 Bare areas need to be re-vegetation to prevent soil erosion.	
RIOUS SPECIALIST	Potential for damage or destruction of sensitive faunal habitats: Pans and watering points	<u>Control:</u> Surface water Management Implement storm water control measures. Measures will be implemented as subscribed by DWS.	NWA, 1998	
VISITS BY VARIO	Potential hydro carbonation contamination form leaks or spills which may reach downstream surface water bodies	Control:	<u>NWA, 1998</u>	
SITE VISIT	Road degradation. Increased potential for road incidences Potential distraction to road users	Control & Remedy: Road management	Degradation of the gravel access road: • NRTA, 1996 The gravel access road needs to be monitored for signs of degradation. Should any signs become apparent immediate rectification actions must be implemented.	
DEMARCATION OF SITE WITH VISIBLE BEACONS.	No impact could be identified other than the beacons being outside the boundaries of the approved processing area.	N/A	Processing of the waste rock/stone is only allowed within the boundaries of the approved processing area. • MHSA, 1996 • OHSA, 1993	Beacons need to be in place throughout the life of the activity.
ESTABLISHMEN [T OF TEMPORARY BUILDINGS AND F INFRASTRUCTU RE WITHIN BOUNDARIES OF SITE.	If the infrastructure is established within the boundaries of the approved mining area, no impact could be identified.	N/A	Not applicable as these are mobile and will be removed during rehabilitation and closure of the site.	Construction / Site Establishment phase



₩	POTENTIAL IMPACT	MITIGATION TYPE	COMPLIANCE WITH STANDARD / STANDARD TO BE
NAME OF ACTIVITY			
	Portable Toilets Potential harm through sewage leaks	Control through proper site management	Not applicable as these are mobile and will be removed du of the site.
ЯП Е.	Deterioration in visual aesthetics of the area	Control: Implementation of proper housekeeping	Land use zoning: • Northern Cape LUPA • Local Municipality: Land Use Planning Bylaws • The property is zoned for agriculture as primary use.
OF 9	Dust nuisance caused by the disturbance of soil.	<u>Control:</u> Dust suppression	Dust Handling: • NEM:AQA, 2004 Regulation 6(1)
RIES	Emissions caused by vehicles and equipment	<u>Control:</u> Emissions	Dust Handling: • NEM:AQA, 2004 Regulation 6(1)
	Noise nuisance caused by machinery stripping and stockpiling the topsoil.	<u>Control:</u> Noise control measures	Noise Handling: NEM: AQA, 2004 Regulation 6(1) All project related vehicles must be in a road worthy cond Transport Act, 1987
CTURE WITHIN	Loss of biodiversity. Potential damage to vegetation in neighbouring areas. Alien invasive encroachment	Control & Remedy: Implementation of weed control and weed/invader plant management plan Management of buffer areas and demarcation of work areas.	 Management of weed- or invader plants: NEMBA (Act No. 10 of 2004). Alien and Invasive Species Regulation GNR 598 and 599 Negative impact on biodiversity of the area (Site Alternative NEM:BA, 2004
ESTABLISHMENT OF TEMPORARY BUILDINGS AND INFRASTRUCTURE WITHIN BOUNDARIES OF SITE	Potential compaction of soils in neighbouring areas. Potential contamination through littering. Potential for loss of soil & damage to soil characteristics. Initial increased potential for loss of soils and soil	Modify: Consider use of a less sensitive area Control: Storm water management Site Management Soil Management	Loss of topsoil due to incorrect storm water management: • NEMA, 1998 • NWA, 1998 • NEMBA, 2004 • GNR 598 and 599 of 2014
ARY BUILDINGS	erosion. Potential hydrocarbon contamination to soils.		 The replacement of the topsoil is of utmost importance to use of the area for agricultural purposes. Loss of soil due to un- vegetated areas: NEMBA (Act No. 10 of 2004). NEMA, 1998 Bare areas need to be re-vegetation to prevent soil erosio
IF TEMPOR	Contamination of area with hydrocarbons or hazardous waste materials	<u>Control:</u> Waste management	Contamination of surface or groundwater due to hazardou • NWA, 1998 • NEM: WA, 2008 • Every precaution must be taken to prevent contamination must apply.
	Alteration of topography	<u>Control:</u> Surface water Monitoring	
STABLISHME	Loss of and disturbance to surface archaeological sites Potential hydrocarbon contamination leeching into the water table. Reduction of local groundwater. Potential contamination through littering leeching into the groundwater table	Control: Survey area before site clearance Control: Proper site management.	Loss of Artefacts and Graves: National Heritage Resources Act No. 25 of 1999 Contamination of surface or groundwater due to hazardou

E ACHIEVED	TIME PERIOD FOR IMPLEMENTATION
during rehabilitation and closure	Construction / Site Establishment
	phase and Operational Phase
ndition in terms of the Road	
99 of 2014.	
ive 1):	
t:	
to ensure the effective future	
on. ous spills not cleaned:	
on. The precautionary principal	
ous spills not cleaned:	
	1

ш. <u>></u>	POTENTIAL IMPACT	MITIGATION TYPE	COMPLIANCE WITH STANDARD / STANDARD TO BE ACHIEVED	TIME PERIOD FOR
NAME OF ACTIVITY				IMPLEMENTATION
	and surrounding water bodies. Potential hydrocarbon contamination which may	<u>Control:</u> Surface water Management Implement storm water control measures. Measures will be implemented as subscribed by DWS.	<u>NWA, 1998</u>	Throughout operational and decommissioning phases
ESTABLISHMENT OF TEMPORARY BUILDINGS AND INFRASTRUCTURE WITHIN BOUNDARIES OF SITE.	Potential risk to avifauna. Potential harm through littering. Loss of food, nest sites and refugia Hindrance to nocturnal animals and change in behaviour of nocturnal prey and predators. New habitat available to fauna in the area and reduced activity should result in influx of animals to the area. Impact to nocturnal insects and their predators and other nocturnal animals.	Control: Implementation of fauna protection measures	Negative impact on fauna that may enter the area: • NEM:BA, 2004 • Site management has to strive to eliminate the impact on fauna in the surrounding environment for the duration of the processing activities.	
TABLISHMENT	Degrading of grazing potential for livestock farming	<u>Control:</u> <u>Fire</u> Control through proper site management	Every precaution must be taken to prevent contamination. The precautionary principal must apply. Not applicable as these are mobile and will be removed during rehabilitation and closure of the site.	-
<u>8 Z</u>	Potential danger to surrounding communities Deterioration in visual aesthetics of the area	Control: Implementation of proper housekeeping	Land use zoning: • Northern Cape LUPA • Local Municipality: Land Use Planning Bylaws • The property is zoned for agriculture as primary use.	
		<u>Control:</u> Dust suppression	Dust Handling: NEM:AQA, 2004 Regulation 6(1)	
	Emissions caused by vehicles and equipment	Control: Emissions	• NEM:AQA, 2004 Regulation 6(1)	
SOIL	Noise nuisance caused by machinery stripping and	Control: Noise control measures	Noise Handling: NEM: AQA, 2004 Regulation 6(1) All project related vehicles must be in a road worthy condition in terms of the Road Transport Act, 1987	
STRIPPING AND STOCKPILING OF TOPSOIL	Potential damage to vegetation in neighbouring areas. Alien invasive encroachment	Control & Remedy: Implementation of weed control and weed/invader plant management plan Management of buffer areas and demarcation of work areas. Modify:	Management of weed- or invader plants: • NEMBA (Act No. 10 of 2004). • Alien and Invasive Species Regulation GNR 598 and 599 of 2014. Negative impact on biodiversity of the area (Site Alternative 1): • NEM:BA, 2004	
PING AND STOC	Potential compaction of soils in neighbouring areas. Potential contamination through littering. Potential for loss of soil & damage to soil characteristics. Initial increased potential for loss of soils and soil	Consider use of a less sensitive area Control: Storm water management Site Management Soil Management	Loss of topsoil due to incorrect storm water management: • NEMA, 1998 • NWA, 1998 • NEMBA, 2004 • GNR 598 and 599 of 2014 The option of the tenerities of other strengthere to ensure the offection fortune	
STRIP	erosion. Potential hydrocarbon contamination to soils.		 The replacement of the topsoil is of utmost importance to ensure the effective future use of the area for agricultural purposes. 	

as annined

₩ ≻	POTENTIAL IMPACT	MITIGATION TYPE	COMPLIANCE WITH STANDARD / STANDARD TO BE A
NAME OF ACTIVITY			
			Loss of soil due to un- vegetated areas: • NEMBA (Act No. 10 of 2004). • NEMA, 1998 Bare areas need to be re-vegetation to prevent soil erosion
	Contamination of area with hydrocarbons or hazardous waste materials	<u>Control:</u> Waste management	Contamination of surface or groundwater due to hazardous • NWA, 1998 • NEM: WA, 2008 • Every precaution must be taken to prevent contamination. must apply.
	Alteration of topography	Control: Surface water Monitoring	
	Loss of and disturbance to surface archaeological sites	Control: Survey area before site clearance	Loss of Artefacts and Graves: National Heritage Resources Act No. 25 of 1999
	Potential hydrocarbon contamination leeching into the water table. Reduction of local groundwater. Potential contamination through littering leeching into the groundwater table	Control: Proper site management.	Contamination of surface or groundwater due to hazardous
IPSOIL	Potential silt-loading of drainage lines, downstream and surrounding water bodies. Potential hydrocarbon contamination which may reach downstream surface water bodies. Potential surface water contamination if leaks escape into the environment. Potential impact of mining activities on the runoff and		<u>NWA, 1998</u>
STRIPPING AND STOCKPILING OF TOPSOIL	infiltration of storm water. Alienation of animals from the area. Potential risk to avifauna. Potential harm through littering. Loss of food, nest sites and refugia Hindrance to nocturnal animals and change in behaviour of nocturnal prey and predators. New habitat available to fauna in the area and reduced activity should result in influx of animals to the area. Impact to nocturnal insects and their predators and other nocturnal animals.	Control: Implementation of fauna protection measures	Negative impact on fauna that may enter the area: • NEM:BA, 2004 • Site management has to strive to eliminate the impact on environment for the duration of the processing activities.
RIPPING	Veldt fire might seriously impact on surrounding land use (livestock/irrigation of neighbouring farmers). Degrading of grazing potential for livestock farming	Fire	 Every precaution must be taken to prevent contamination. must apply.
	Disturbance of geological strata Deterioration in visual aesthetics of the area	N/A Control: Implementation of proper housekeeping	Land use zoning: • Northern Cape LUPA • Local Municipality: Land Use Planning Bylaws • The property is zoned for agriculture as primary use.
ATIO	Dust nuisance due to excavation activities	Control: Dust Suppression	Dust Handling: • NEM:AQA, 2004 Regulation 6(1)
DRILLING FOR CONTINUED RESOURCE EVALUATION	Noise nuisance generated by drilling equipment	Control: Noise Control Measures	Noise Handling: NEM: AQA, 2004 Regulation 6(1) All project related vehicles must be in a road worthy condi Transport Act, 1987

BE ACHIEVED	TIME PERIOD FOR
osion.	
-	Throughout operational and decommissioning
ation. The precautionary principal	phases
dous spills not cleaned:	
et on fauna in the surrounding s.	
ation. The precautionary principal	
condition in terms of the Road	

POTENTIAL IMPACT	MITIGATION TYPE	COMPLIANCE WITH STANDARD / STANDARD TO BE A
and surrounding water bodies. Potential hydrocarbon contamination which may reach downstream surface water bodies.		<u>NWA, 1998</u>
	<u>Control:</u> Proper site management.	Contamination of surface or groundwater due to hazardous
Potential contamination through littering. Potential for loss of soil & damage to soil	<u>Control:</u> Storm water management Site Management Soil Management	Loss of topsoil due to incorrect storm water management: • NEMA, 1998 • NWA, 1998 • NEMBA, 2004 • GNR 598 and 599 of 2014 • The replacement of the topsoil is of utmost importance to use of the area for agricultural purposes. Loss of soil due to un- vegetated areas: • NEMBA (Act No. 10 of 2004). • NEMA, 1998 Bare areas need to be re-vegetation to prevent soil erosion.
Health and Safety Risk by Drilling Activities. Potential danger to surrounding communities	Control: Implementation of safety control measures	The Occupational Health and safety act in conjunction with act as mitigation measure. • MHSA, 1996 • OHSA, 1993
Alienation of animals from the area. Potential risk to avifauna. Potential harm through littering. Loss of food, nest sites and refugia Hindrance to nocturnal animals and change in behaviour of nocturnal prey and predators. New habitat available to fauna in the area and reduced activity should result in influx of animals to the area. Impact to nocturnal insects and their predators and other nocturnal animals.	Control: Implementation of fauna protection measures	Negative impact on fauna that may enter the area: • NEM:BA, 2004 • Site management has to strive to eliminate the impact on the environment for the duration of the processing activities.
Potential damage to vegetation in neighbouring areas. Alien invasive encroachment	Implementation of weed control and weed/invader plant management plan Management of buffer areas and demarcation of work areas. Modify:	 Management of weed- or invader plants: NEMBA (Act No. 10 of 2004). Alien and Invasive Species Regulation GNR 598 and 599 Negative impact on biodiversity of the area (Site Alternative NEM:BA, 2004
Alteration of topography	Consider use of a less sensitive area <u>Control:</u> Surface water Monitoring	
Disturbance of geological strata	N/A	 Every precaution must be taken to prevent contamination.
	Potential silt-loading of drainage lines, downstream and surrounding water bodies. Potential hydrocarbon contamination which may reach downstream surface water bodies. Potential surface water contamination if leaks escape into the environment. Potential impact of mining activities on the runoff and infiltration of storm water. Potential hydrocarbon contamination leeching into the water table. Reduction of local groundwater. Potential contamination through littering leeching into the water table. Reduction of soils in neighbouring areas. Potential contamination through littering. Potential contamination through littering. Potential contamination through littering. Potential contamination through littering. Potential for loss of soil & damage to soil characteristics. Initial increased potential for loss of soils and soil erosion. Potential hydrocarbon contamination to soils. Health and Safety Risk by Drilling Activities. Potential danger to surrounding communities Alienation of animals from the area. Potential risk to avifauna. Potential risk to avifauna. Potential harm through littering. Loss of food, nest sites and refugia Hindrance to nocturnal animals and change in behaviour of nocturnal prey and predators. New habitat available to fauna in the area and reduced activity should result in influx of animals to the area. Impact to nocturnal insects and their predators and other nocturnal animals. Loss of biodiversity. Potential damage to vegetation in neighbouring areas. Alien invasive encroachment Alteration of topography Disturbance of geological strata	Potential silt-loading of drainage lines, downstream and surrounding water bodies. Control: Potential hytoroarbon contamination which may reach downstream surface water bodies. Surface water Management Implemented as subscribed by WS. Potential surface water contamination if leaks escape into the environment. Control: Potential impact of mining activities on the runoff and infitration of storm water. Control: Potential contamination through littering leeching into the water table. Reduction of local groundwater. Control: Potential comparison of soils in neighbouring areas. Control: Potential comparison of soils in neighbouring areas. Control: Potential concatination through littering. Storm water management. Potential concation of soils in neighbouring areas. Storm water management. Potential orceased potential for loss of soils and soil erosion. Storm water management. Potential hydrocarbon contamination to soils. Control: Health and Safety Risk by Drilling Activities. Control: Potential hydrocarbon contamination and change in behaviour of noctumal animals and change in behaviour of noctumal animals and change in behaviour of noctumal prey and predators. Control: New habitat available to fauna in the area and reduced activity should result in influx of animals to the area. Control & Remedy: Detential mixeus

BE ACHIEVED	TIME PERIOD FOR IMPLEMENTATION
	Throughout operational and decommissioning phases
dous spills not cleaned: ent:	
ce to ensure the effective future	
osion.	
with the Mine Health and Safety	
et on fauna in the surrounding s.	
599 of 2014.	
native 1):	
ation. The precautionary principal	

· · ·	POTENTIAL IMPACT	MITIGATION TYPE	COMPLIANCE WITH STANDARD / STANDARD TO BE ACHIEVED	TIME PERIOD FOR IMPLEMENTATION
ACTIVITY ACTIVITY				INFLEMENTATION
RESOURCE RESOURCE RESOURCE RESOURCE	Contamination of area with hydrocarbons or hazardous waste materials	<u>Control:</u> Waste management	 Contamination of surface or groundwater due to hazardous spills not cleaned: NWA, 1998 NEM: WA, 2008 Every precaution must be taken to prevent contamination. The precautionary principal must apply. 	Throughout operational and decommissioning phases
CONTINUED F CONTINUED F CONTINUED F	Loss of and disturbance to surface archaeological sites	<u>Control:</u> Survey area before site clearance	<u>Loss of Artefacts and Graves:</u> National Heritage Resources Act No. 25 of 1999	Throughout operational and decommissioning phases
DRILLING FOR CON EVALUATION DRILLING FOR CON EVALUATION DRILLING FOR CON DRILLING FOR CON EVALUATION	Potential silt-loading of drainage lines, downstream and surrounding water bodies. Potential hydrocarbon contamination which may reach downstream surface water bodies. Potential surface water contamination if leaks escape into the environment. Potential impact of mining activities on the runoff and infiltration of storm water.	Control: Surface water Management Implement storm water control measures. Measures will be implemented as subscribed by DWS.	<u>NWA, 1998</u>	Throughout operational and decommissioning phases
	Potential for more employment	Control through proper site management	Not applicable as these are mobile and will be removed during rehabilitation and closure of the site.	Throughout operational phases
	Portable Toilets Potential harm through sewage leaks Potential harm through littering	Control through proper site management <u>Control:</u> Implementation of fauna protection measures	 Not applicable as these are mobile and will be removed during rehabilitation and closure of the site. <u>Negative impact on fauna that may enter the area:</u> NEM:BA, 2004 Site management has to strive to eliminate the impact on fauna in the surrounding 	
	Potential contamination through littering	Control through proper site management	environment for the duration of the processing activities. Not applicable as these are mobile and will be removed during rehabilitation and closure of the site.	-
ACTIVITIES	Potential contamination through littering	Control: Surface water Management Implement storm water control measures. Measures will be implemented as subscribed by DWS.	NWA, 1998	
GENERAL	Potential contamination through littering	Control: Implementation of proper housekeeping	Land use zoning: • Northern Cape LUPA • Local Municipality: Land Use Planning Bylaws • The property is zoned for agriculture as primary use.	
SLOPING, LANDSCAPING AND REPLACEMENT OF TOPSOIL OVER DISTURBED AREA (FINAL REHABILITATION)	Potential compaction of soils in neighboring areas. Potential contamination through littering. Potential for loss of soil & damage to soil characteristics. Initial increased potential for loss of soils and soil erosion. Potential hydrocarbon contamination to soils.	<u>Control:</u> Storm water management Site Management Soil Management	Loss of topsoil due to incorrect storm water management: • NEMA, 1998 • NWA, 1998 • NEMBA, 2004 • GNR 598 and 599 of 2014 • The replacement of the topsoil is of utmost importance to ensure the effective future use of the area for agricultural purposes. Loss of soil due to un- vegetated areas: • NEMBA (Act No. 10 of 2004). • NEMA, 1998 Bare areas need to be re-vegetation to prevent soil erosion.	Throughout operational phases
SLOPING, LANG REPLACEMENT DISTURBED ARI	Soils replaced and ameliorated	Control: Storm water management Site Management Soil Management	Loss of topsoil due to incorrect storm water management: • NEMA, 1998 • NWA, 1998 • NEMBA, 2004 • GNR 598 and 599 of 2014 • The replacement of the topsoil is of utmost importance to ensure the effective future	-



NAME OF ACTIVITY	POTENTIAL IMPACT	MITIGATION TYPE	COMPLIANCE WITH STANDARD / STANDARD TO BE A
Z 4			use of the area for agricultural purposes. Loss of soil due to un- vegetated areas: • NEMBA (Act No. 10 of 2004). • NEMA, 1998 Bare areas need to be re-vegetation to prevent soil erosion
	Dust nuisance caused during landscaping activities Emissions caused by vehicles and equipment	Control: Dust Suppression Control:	Dust Handling: • NEM:AQA, 2004 Regulation 6(1) Dust Handling:
INAL	Noise nuisance caused by machinery	Emissions Control: Noise Management	NEM:AQA, 2004 Regulation 6(1) Noise Handling: NEM: AQA, 2004 Regulation 6(1) All project related vehicles must be in a road worthy condi Transport Act, 1987
ED AREA (F	Potential hydrocarbon contamination leeching into the water table. Reduction of local groundwater. Potential contamination through littering leeching into the groundwater table		Contamination of surface or groundwater due to hazardous
R DISTURBE	Contamination of area with hydrocarbons or hazardous waste materials	<u>Control:</u> Waste management	Contamination of surface or groundwater due to hazardous • NWA, 1998 • NEM: WA, 2008 • Every precaution must be taken to prevent contamination. must apply.
NT OF TOPSOIL OVER DISTURBED AREA (FINAL	Loss of biodiversity. Potential damage to vegetation in neighbouring areas. Alien invasive encroachment	Control & Remedy: Implementation of weed control and weed/invader plant management plan Management of buffer areas and demarcation of work areas. Modify: Consider use of a less sensitive area	 Management of weed- or invader plants: NEMBA (Act No. 10 of 2004). Alien and Invasive Species Regulation GNR 598 and 599 Negative impact on biodiversity of the area (Site Alternative • NEM:BA, 2004
ND REPLACEMENT	Area revegetated with indigenous plants	Control & Remedy: Implementation of weed control and weed/invader plant management plan Management of buffer areas and demarcation of work areas. Modify: Consider use of a less sensitive area	 Management of weed- or invader plants: NEMBA (Act No. 10 of 2004). Alien and Invasive Species Regulation GNR 598 and 599 Negative impact on biodiversity of the area (Site Alternative • NEM:BA, 2004
NG A	Improve response to issues relating to deterioration of groundwater quality or quantity	<u>Control:</u> Proper site management.	Contamination of surface or groundwater due to hazardous
SLOPING, LANDSCAPING AND REPLACEME REHABILITATION)	Potential silt-loading of drainage lines, downstream and surrounding water bodies. Potential hydrocarbon contamination which may reach downstream surface water bodies. Potential surface water contamination if leaks escape into the environment. Potential impact of mining activities on the runoff and infiltration of storm water.		<u>NWA, 1998</u>

BE ACHIEVED	TIME PERIOD FOR IMPLEMENTATION
sion.	
	Throughout operational and
	decommissioning phases
ondition in terms of the Road	
dous spills not cleaned:	
dous spills not cleaned:	
ious spills not cleaned.	
tion. The precautionary principal	
599 of 2014.	
ative 1):	
F00 -£ 2044	
599 of 2014. ative 1):	
· · · · · ·	
dous spills not cleaned:	_

NAME OF ACTIVITY	POTENTIAL IMPACT	MITIGATION TYPE	COMPLIANCE WITH STANDARD / STANDARD TO BE ACHIEVED	TIME PERIOD FOR IMPLEMENTATION
SLOPING, LANDSCAPING AND REPLACEMENT OF TOPSOIL OVER DISTURBED AREA (FINAL REHABILITATION)	quality or quantity. free drainage resorted to area. Revegetation of disturbed areas reduces risk of silt	<u>Control:</u> Surface water Management Implement storm water control measures. Measures will be implemented as subscribed by DWS.	<u>NWA, 1998</u>	Throughout operational and decommissioning phases
T OF TOP	Health and safety risk posed by un-sloped areas	<u>Control:</u> Sloping of areas upon decommission	The Occupational Health and safety act in conjunction with the Mine Health and Safety act as mitigation measure. • MHSA, 1996 • OHSA, 1993	
LACEMEN ITATION)	Reintroduction of fauna attracted to flora to the area	Control: Implementation of fauna protection measures	 Negative impact on fauna that may enter the area: NEM:BA, 2004 Site management has to strive to eliminate the impact on fauna in the surrounding environment for the duration of the processing activities. 	
ABILI	Alteration of topography	<u>Control:</u> Surface water Monitoring		
VING AND	Eradication of trenches and berms. Re-contouring of area for free surface water drainage. Eradication of stockpiles	<u>Control:</u> Surface water Monitoring		
ANDSCAF AREA (FI	Improved aesthetics through rehabilitation	<u>Control:</u> Implementation of proper housekeeping	<u>Land use zoning:</u> Northern Cape LUPA Local Municipality: Land Use Planning Bylaws The property is zoned for agriculture as primary use. 	
SLOPING, L DISTURBED	Veldt fire might seriously impact on surrounding land- use (livestock/irrigation of neighbouring farmers). Degrading of grazing potential for livestock farming	Control: Fire	 Every precaution must be taken to prevent contamination. The precautionary principal must apply. 	

i) Financial Provision

(1) Determination of the amount of Financial Provision.

(a) Describe the closure objectives and the extent to which they have been aligned to the baseline environment described under the Regulation.

The primary objective is to obtain a closure certificate at the end of the life of the prospecting at minimum cost and in as short a time period as possible whilst still complying with the requirements of the Minerals and Petroleum Resources Development Act. To realise this, the following objectives must be achieved:

- Remove all temporary infrastructure and waste from the site as per the requirements of this EMPR and of the Provincial Department of Mineral Regulation;
- Demolish / rehabilitate all roads with no post -prospecting use potential;
- Clear all carbonaceous material from site;
- Clear boulders form site;
- Remove all waste from site;
- Any wetlands in the area should not be compromised or destructed;
- Future public health and safety are not compromised;
- Ensure that no threat to surface and underground water quality remains;
- Ensure that all permanent changes in topography are sustainable and do not cause erosion or the damming up of runoff;
- Shape and contour all disturbed areas in compliance with the EMPR;
- The stockpiled topsoil will be spread over the disturbed area to a depth of at least 500 mm;
- Make safe any dangerous excavations or subsidence on the surface;
- Rehabilitate all disturbed areas in compliance with the EMPR and of the Provincial Department of Mineral Regulation;
- Ensure that all rehabilitated areas are safe, stable and self-sustaining in terms of vegetation;
- Control of weeds and alien invasive plant species is an important aspect after topsoil replacement and seeding has been done in an area;
- The applicant will comply with the minimum closure objectives as prescribed by DMR;
- Any adverse socio-economic impacts are minimised; and
- All socio-economic benefits are maximised.

(b) Confirm specifically that the environmental objectives in relation to closure have been consulted with landowner and interested and affected parties.



This report, the Draft Basic Assessment Report, includes all the environmental objectives in relation to closure and will be made available for perusal of I&AP's and stakeholders. Any additional comments received during the commenting period will be added to the Final Basic Assessment Report to be submitted to DMR for approval.

(c) Provide a rehabilitation plan that describes and shows the scale and aerial extent of the main prospecting activities, including the anticipated prospecting area at the time of closure.

The requested rehabilitation plan is attached in **Error! Reference source not found.** Upon closure of the prospecting activity all infrastructure will be removed. The compacted areas will be ripped and levelled upon which the topsoil will be replaced. No permanent structures will remain upon closure of the site. The rehabilitation plan shall entail removal of all generated waste, infrastructures and materials, re-vegetation of disturbed and cleared areas, rehabilitation of access roads, ensuring the growth of the existing grasses and plants species and cleaning of spillages etc.

A magnetic survey will be conducted, upon approval, to give an overview of the physical properties of the property, drilling will commence as soon as equipment can be secured and moved to the site. The drilling process is determined by the local conditions but can generally be based on 25m deep per rig per day for a week. A number of diamond drill holes will be drilled in the strategic locations to fill the gaps and confirm existing holes and information derived from the magnetic field survey.

(d) Explain why it can be confirmed that the rehabilitation plan is compatible with the closure objectives.



The rehabilitation of the prospecting area as indicated on the rehabilitation plan attached as **Error! Reference source not found.** will comply with the minimum closure objectives as prescribed by DMR and detailed below, and therefore is deemed to be compatible:

The following closure objectives are proposed with regard to rehabilitation of the processing area:

- Rehabilitation will be ongoing and conform to 400 m² being stripped of topsoil and 400 m² being rehabilitated after the oversized and processed soil is worked back into the excavation.
- Thus there will only be 400 m² of land open for rehabilitation in operational times. One excavator will be used to excavate the alluvial soil.
- Fill and topsoil could be placed over the slopes to provide a suitable medium for the establishment of vegetation.
- No waste will be permitted to be deposited in the excavations.
- On completion of operations, all structures or objects shall be dealt with in accordance with section 44 of the Mineral and Petroleum Resources Development Act, 2002 (Act 28 of 2002):
 - Where sites have been rendered devoid of vegetation/grass or where soils have been compacted owing to traffic, the surface shall be scarified or ripped.
 - The topsoil will be placed back as a growth medium and the sides of the excavation will be sloped with acceptable contours to prevent soil erosion.
 - The site shall be seeded with a vegetation seed mix adapted to reflect the local indigenous flora.
- Photographs of the camp and office sites, before and during the prospecting mining operation and after rehabilitation, shall be taken at selected fixed points and kept on record for the information of the Regional Manager.
- Prior to replacing the topsoil, the material that was removed from these areas will be replaced in the same order as it originally occurred.

Final rehabilitation:

- Rehabilitation of the surface area shall entail landscaping, levelling, top dressing, land preparation, seeding and maintenance, and weed / alien clearing.
- All Temporary Infrastructures, equipment, plant, temporary housing and other items used during the prospecting mining period will be removed from the site.
- Waste material of any description, including receptacles, scrap, rubble and tyres, will be removed entirely from the prospecting mining area and disposed of at a recognized landfill facility, proof of this removal will be kept on file at the applicant's office. It will not be permitted to be buried or burned on the site.
- Weed / Alien clearing will be done in a sporadic manner during the life of the prospecting activities. Species regarded as the National Environmental Biodiversity Act [NEMBA] (Act No. 10 of 2004) Alien and Invasive Species Regulation GNR 598 and 599 of 2014 Species regarded as need to be eradicated from the site on final closure. Final rehabilitation shall be completed within a period specified by the Regional Manager.



- Final rehabilitation shall be completed within a period specified by the Regional Manager.
 - (e) Calculate and state the quantum of the financial provision required to manage and rehabilitate the environment in accordance with the applicable guideline.



The calculation of the quantum for financial provision was according to Section B of the working manual.

Mine type and saleable mineral by-product

According to Tables B.12, B.13 and B.14

Mine type	Iron ore
Saleable mineral by-product	N/A

Primary Risk Class

According to Tables B.12 or B.13

Primary risk ranking	Class C
Revised risk ranking	N/A

Environmental sensitivity of the mine area

According to Table B.4

Environmental sensitivity of the mine	Low
---------------------------------------	-----

Level of information

According to Step 4.1

Level of information available	Limited
--------------------------------	---------

Identification of closure components

According to Table B.5 and site-specific conditions



Component No.	Main description	Applicability of closure components (Circle Yes or No)	
		Prospecti	
1	Dismantling of processing plant and related structures	-	NO
	(including overland conveyors and power lines)		
2(A)	Demolition of steel buildings and structures	-	NO
2(B)	Demolition of reinforced concrete buildings and structures	-	NO
3	Rehabilitation of access roads		NO
4(A)	Demolition and rehabilitation of electrified railway lines	-	NO
4(B)	Demolition and rehabilitation of non-electrified railway lines	-	NO
5	Demolition of housing and facilities	-	NO
6	Opencast rehabilitation including final voids and ramps	- NO	
7	Sealing of shafts, adits and inclines	YES	-
8(A)	Rehabilitation of overburden and spoils	-	NO
8(B)	Rehabilitation of processing waste deposits and evaporation	-	NO
. ,	ponds (basic, salt-producing)		
8(C)	Rehabilitation of processing waste deposits and evaporation	-	NO
	ponds (acidic, metal-rich)		
9	Rehabilitation of subsided areas	-	NO
10	General surface rehabilitation, including grassing of all	YES	-
	denuded areas		
11	River diversions	-	NO
12	Fencing	-	NO
13	Water management (Separating clean and dirty water,	-	NO
	managing polluted water and managing the impact on		
	groundwater)		
14	2 to 3 years of maintenance and aftercare	-	NO

Unit rates for closure components

According to Table B.6 master rates and multiplication factors for applicable closure components. The master rate from the DMR Master Rates table for financial provision of 2018 has been used.



Component No.	Main description	Master rate	Multiplication factor
1	Dismantling of processing plant and related structures (including overland conveyors and power lines)	-	-
2(A)	Demolition of steel buildings and structures	-	-
2(B)	Demolition of reinforced concrete buildings and structures	-	-
3	Rehabilitation of access roads	-	-
4(A)	Demolition and rehabilitation of electrified railway lines	-	-
4(B)	Demolition and rehabilitation of non-electrified railway lines	-	-
5	Demolition of housing and facilities	-	-
6	Opencast rehabilitation including final voids and ramps	-	-
7	Sealing of shafts, adits and inclines	R 115	-
8(A)	Rehabilitation of overburden and spoils	-	-
8(B)	Rehabilitation of processing waste deposits and evaporation ponds (basic, salt-producing)	-	-
8(C)	Rehabilitation of processing waste deposits and evaporation ponds (acidic, metal-rich)	-	-
9	Rehabilitation of subsided areas	-	-
10	General surface rehabilitation, including grassing of all denuded areas	R 118 924	-
11	River diversions	-	-
12	Fencing	-	-
13	Water management (Separating clean and dirty water, managing polluted water and managing the impact on groundwater)	-	-
14	2 to 3 years of maintenance and aftercare	-	-

Determine weighting factors

According to Tables B.7 and B.8

Weighting factor 1: Nature of terrain/accessibility	1.00 (Undulating)
Weighting factor 2: Proximity to urban area where goods and services are to be supplied	1.00 (Urban)

Calculation of closure costs

The amount that will be necessary for the rehabilitation of damages caused by the operation, both sudden closures during the normal operation of the project and at final, planned closure gives a sum total of **R 6 499.19**. Prospecting will be conducted one drill site at a time. Not more than 1 site will be drilled at a time.

(f) Confirm that the financial provision will be provided as determined.

Herewith I, the person, whose name is stated below confirm that I am the person authorised to act as representative of the applicant in terms of the resolution submitted with the application. I herewith confirm that the company will provide the amount that will be determined by the Regional Manager in accordance with the prescribed guidelines.



Mechanisms for monitoring compliance with and performance assessment against the environmental management programme and reporting thereon, including

- (g) Monitoring of Impact Management Actions
- (h) Monitoring and reporting frequency
- (i) Responsible persons
- (j) Time period for implementing impact management actions
- (k) Mechanisms for monitoring compliance

NAME OF ACTIVITY	IMPACTS REQUIRING MONITORING PROGRAMMES	FUNCTIONAL REQUIREMENTS FOR MONITORING	ROLES AND RESPONSIBILITIES	MONITORING AND REPORTING FREQUENCY and TIME PERIODS FOR IMPLEMENTING IMPACT MANAGEMENT ACTIONS
whether listed or not listed			(FOR THE EXECUTION OF THE MONITORING PROGRAMMES)	
(E.g. Excavations, blasting, stockpiles, discard dumps or dams, Loading, hauling and transport, Water supply dams and boreholes, accommodation, offices, ablution, stores, workshops, processing plant, storm water control, berms, roads, pipelines, power lines, conveyors, etcetc. Etc.)				
DUS SPECIALIST	Dust Monitoring: • The dust generated by the processing activities must be continuously monitored, and addressed by the implementation of dust suppression methods.	 Dust Handling and Monitoring: Dust suppression equipment such as a water car and water dispenser. The applicant already has this equipment available. Dust Monitoring will also be conducted on site on a monthly basis. 	 Responsibility: Site Manager to ensure compliance with the guidelines as stipulated in the EMPR. Compliance to be monitored by the Environmental Control Officer. Role: Control the liberation of dust into the surrounding environment by the use of; inter alia, water spraying and/or other dust-allaying agents. Dampen the stockpiles during periods of high wind spells. Assess effectiveness of dust suppression equipment. Limit speed on the access roads to 40km/h to prevent the generation of excess dust. Spray gravel roads with water or an environmentally friendly dust-allaying agent that contains no PCB's (e.g. DAS products) if dust is generated above acceptable limits. 	 Throughout Construction, Operational and Decommissioning Phase Daily compliance monitoring by site management. Monthly compliance monitoring of site by fallout dust monitoring consultant.
VISITS BY VARIOU	Emission Monitoring: • The emissions generated by the processing activities must be continuously monitored, and addressed by the implementation of dust suppression methods.	Emission Handling and Monitoring: • Emissions will be monitored	Responsibility: • Site Manager to ensure compliance with the guidelines as stipulated in the EMPR. • Compliance to be monitored by the Environmental Control Officer. Role: • All vehicles in good working order to reduce risk of emissions	 Quarterly compliance monitoring of site by an Environmental Control Officer.
SITE VIS	Archaeological & cultural sites	Should any artefacts be discovered the area needs to be demarcated and work needs to be stopped.	Responsibility: • Site Manager to ensure compliance with the guidelines as stipulated in the EMPR. • Compliance to be monitored by the Environmental Control Officer.	 Annual compliance monitoring of site by an

NAME OF ACTIVITY	IMPACTS REQUIRING MONITORING PROGRAMMES	FUNCTIONAL REQUIREMENTS FOR MONITORING	ROLES AND RESPONSIBILITIES	MONITORING AND REPORTING FREQUENCY and TIME PERIODS FOR IMPLEMENTING IMPACT MANAGEMENT ACTIONS
			 Role: Immediately stop work should any evidence of human burials or other heritage artefact be discovered during the execution of the activities. Notify Heritage Northern Cape and the ECO immediately. Work may only commence once the area was cleared by Heritage Northern Cape. 	Independent Environmental
	Groundwater	Groundwater Monitoring: Equipment's needs to be monitored to prevent any hydrocarbon spills.	 Responsibility: Site Manager to ensure compliance with the guidelines as stipulated in the EMPR. Compliance to be monitored by the Environmental Control Officer. Role: Immediately stop work should any evidence of hydrocarbon spills be discovered during the execution of the activities. 	 Throughout Construction, Operational and Decommissioning Phase Daily compliance monitoring by site management.
	Protection of fauna	Monitor any ecologically sensitive species	 Notify DWS and the ECO immediately. Clean waterbody immediate with the proper mitigation measures. Conduct the activity in terms of the Best Practice Guidelines for small scale mining as stipulated by DWS. Responsibility: Site Manager to ensure compliance with the guidelines on stipulated in the EMPR. 	 Monthly compliance monitoring of site by fallout dust monitoring consultant.
		should they be observed on site.	 Site Manager to ensure compliance with the guidelines as stipulated in the EMPR. Compliance to be monitored by the Environmental Control Officer. Role: Contain all activities within the boundaries of the approved processing area. Demarcate, signpost and manage the 20 m buffer area as no-go area around areas with natural vegetation. Ensure no fauna is caught, killed, harmed, sold or played with. Instruct workers to report any animals that may be trapped in the working area. Ensure no snares are set or nests raided for eggs or young. 	 Quarterly compliance monitoring of site by an Environmental Control Officer. Annual compliance monitoring of site by an Independent Environmental
	Management of weed or invader plants • The presence of weed and/or invader plants must be continuously monitored, and any unwanted plants must be removed. Loss of natural vegetation.	Inspect progress of construction & ensure activity is in designated areas. Inspect area for damage to flora species. Establish alien invasive monitoring programme Management of weed or invader plants: • Removal of weeds must be manually or by	Responsibility: • Site Manager to ensure compliance with the guidelines as stipulated in the EMPR. • Compliance to be monitored by the Environmental Control Officer. Role: • Implement a weed and invader plant management plan. • Control declared invader or exotic species on the rehabilitated areas. • Keep the temporary topsoil stockpiles free of weeds.	
JS SPECIALIST		 the use of an approved herbicide. Management of buffer areas: Site management has to ensure the use of visible beacons to demarcate the boundaries of the approved area. Protection of fauna: Site management has to protect fauna that onter the processing area. 		
SITE VISITS BY VARIOUS	Noise Monitoring • The noise impact should be contained within the boundaries of the property, as it will represent the current activities.	 enters the processing area. Noise Handling and Monitoring: Site manager to ensure that the vehicles are equipped with silencers and maintained in a road worthy condition. Compliance with the appropriate legislation with respect to noise will be mandatory. 	Responsibility: • Site Manager to ensure compliance with the guidelines as stipulated in the EMPR. • Compliance to be monitored by the Environmental Control Officer. Role: • Ensure that employees and staff conduct themselves in an acceptable manner while on site. • No loud music may be permitted at the processing area. • Ensure that all project related vehicles are equipped with silencers and maintained in a road worthy condition in terms of the Road Transport Act.	

NAME OF ACTIVITY	IMPACTS REQUIRING MONITORING PROGRAMMES	FUNCTIONAL REQUIREMENTS FOR MONITORING	ROLES AND RESPONSIBILITIES	MONITORING AND REPORTING FREQUENCY and TIME PERIODS FOR IMPLEMENTING IMPACT MANAGEMENT ACTIONS
	Soils	 Soil Handling: Excavating equipment to remove the first 500 mm of topsoil from the proposed work areas. The applicant already has this equipment available. Berms to be made to direct storm- and runoff water around the stockpiled topsoil area. Ensure that topsoil is being kept separate form overburden. Erosion monitoring: Grader to restore areas prone to soil erosion. Planting of a cover crop to stabilize reinstated soil Erosion prevention equipment. 	 Responsibility: Site Manager to ensure compliance with the guidelines as stipulated in the EMPR. Compliance to be monitored by the Environmental Control Officer. Role: Strip and stockpile the upper 500 mm of the soil and protect as topsoil. Remove topsoil at right angles to the slope to slow down surface runoff and prevent erosion. Conduct topsoil stripping, stockpiling and re-spreading in a systematic way. Ensure topsoil is stockpiled for the minimum possible time. Protect topsoil stockpiles against losses by water and wind erosion through the establishment of plants on the stockpiles. Topsoil heaps may not exceed 1.5 m in order to preserve microorganism within the topsoil. Conduct the activity in accordance with the Best Practice Guideline for small-scale mining as stipulated by DWS. 	
SPECIALIST	Surface Water and Sensitive Landscapes	Surface water Monitoring: Ensure no litter or contaminants lie on the ground.	 Responsibility: Site Manager to ensure compliance with the guidelines as stipulated in the EMPR. Compliance to be monitored by the Environmental Control Officer. Role: Immediately stop work should any evidence of hydrocarbon spills be discovered during the execution of the activities. Notify DWS and the ECO immediately. Clean waterbody immediate with the proper mitigation measures. Conduct the activity in terms of the Best Practice Guidelines for small scale mining as stipulated by DWS. 	 Throughout Construction, Operational and Decommissioning Phase Daily compliance monitoring by site management. Monthly compliance monitoring of site by fallout dust monitoring
/ISITS BY VARIOUS	Management of Access Roads • The condition of the access road must be continuously monitored.	 Management of Access Roads: Dust suppression equipment such as a water car and dispenser. Grader to restore the road surface when needed. Inspect intersections and roads will be clearly signposted. Drivers will be enforced to keep to set speed limits. Trucks will be in worthy condition with reflective strips 	Responsibility: • Site Manager to ensure compliance with the guidelines as stipulated in the EMPR. • Compliance to be monitored by the Environmental Control Officer. Role: • Divert storm water around the access roads to prevent erosion. • Restrict vehicular movement to existing access routes to prevent crisscrossing of tracks through undisturbed areas. • Repair rutting and erosion of the access roads caused by the processing activities	 Quarterly compliance monitoring of site by an Environmental Control Officer. Annual compliance monitoring of site by an Independent Environmental
DEMARCATION SITE V OF SITE WITH VISIBLE BEACONS.	Maintenance of beacons	 Visible beacons need to be established at the corners of the processing area. A 20m buffer area (if applicable) from any natural areas need to be demarcated. A 30m buffer area from a watercourse needs to be demarcated if applicable. 	 Role: Ensure beacons are in place throughout the life of the activity. Responsibility: Site Manager to ensure compliance with the guidelines as stipulated in the EMPR. Compliance to be monitored by the Environmental Control Officer. 	Officer.
ESTABLI SHMENT OF TEMPOR ARY	Groundwater Surface Water Soils Social	Monitor portable toilets for any leaksMonitor portable toilets for any leaksMonitor portable toilets for any leaksMonitor portable toilets for any leaks		

11 N	IMPACTS REQUIRING	FUNCTIONAL REQUIREMENTS FOR	ROLES AND RESPONSIBILITIES	MONITORING AND
NAME OF ACTIVITY	MONITORING PROGRAMMES	MONITORING		REPORTING FREQUENCY and TIME PERIODS FOR IMPLEMENTING IMPACT MANAGEMENT ACTIONS
	Monitoring of visual impacts. Inspect area for illegal littering and dumping	 Ensure that the site have a neat appearance and is kept in good condition at all times. Control the height of the stockpiles to minimize the visual impact on the surrounding environment. Remove all infrastructure upon rehabilitation of the processing area and return the area to its prior status. 	 Responsibility: Site Manager to ensure compliance with the guidelines as stipulated in the EMPR Compliance to be monitored by the Environmental Control Officer. Role: Minimize the visual impact of the activity on the surrounding environment 	
WITHIN BOUNDARIES OF SITE.	Dust Monitoring: • The dust generated by the processing activities must be continuously monitored, and addressed by the implementation of dust suppression methods.	 Dust Handling and Monitoring: Dust suppression equipment such as a water car and water dispenser. The applicant already has this equipment available. Dust Monitoring will also be conducted on site on a monthly basis. 	 Responsibility: Site Manager to ensure compliance with the guidelines as stipulated in the EMPR. Compliance to be monitored by the Environmental Control Officer. Role: Control the liberation of dust into the surrounding environment by the use of; inter alia, water spraying and/or other dust-allaying agents. Dampen the stockpiles during periods of high wind spells. Assess effectiveness of dust suppression equipment. Limit speed on the access roads to 40km/h to prevent the generation of excess dust. Spray gravel roads with water or an environmentally friendly dust-allaying agent that contains no PCB's (e.g. DAS products) if dust is generated above acceptable limits. 	 Throughout Construction, Operational and Decommissioning Phase Daily compliance monitoring by site management. Monthly compliance monitoring of site by fallout dust monitoring consultant.
TEMPORARY BUILDINGS AND INFRASTRUCTURE WITHIN E	Emission Monitoring: • The emissions generated by the processing activities must be continuously monitored, and addressed by the implementation of dust suppression methods.	Emission Handling and Monitoring: • Emissions will be monitored	 Responsibility: Site Manager to ensure compliance with the guidelines as stipulated in the EMPR. Compliance to be monitored by the Environmental Control Officer. Role: All vehicles in good working order to reduce risk of emissions 	 Quarterly compliance monitoring of site by an Environmental Control Officer. Annual compliance
	Noise Monitoring • The noise impact should be contained within the boundaries of the property, as it will represent the current activities.	 Noise Handling and Monitoring: Site manager to ensure that the vehicles are equipped with silencers and maintained in a road worthy condition. Compliance with the appropriate legislation with respect to noise will be mandatory. 	 Responsibility: Site Manager to ensure compliance with the guidelines as stipulated in the EMPR. Compliance to be monitored by the Environmental Control Officer. 	monitoring of site by an Independent Environmental
	Management of weed or invader plants • The presence of weed and/or invader plants must be continuously monitored, and any unwanted plants must be removed. Loss of natural vegetation.	Inspect progress of construction & ensure activity is in designated areas. Inspect area for damage to flora species. Establish alien invasive monitoring programme Management of weed or invader plants: • Removal of weeds must be manually or by the use of an approved herbicide.	 Responsibility: Site Manager to ensure compliance with the guidelines as stipulated in the EMPR. Compliance to be monitored by the Environmental Control Officer. Role: Implement a weed and invader plant management plan. Control declared invader or exotic species on the rehabilitated areas. Keep the temporary topsoil stockpiles free of weeds. 	
ESTABLISHMENT OF		 Management of buffer areas: Site management has to ensure the use of visible beacons to demarcate the boundaries of the approved area. Protection of fauna: Site management has to protect fauna that enters the processing area. 		

	IMPACTS REQUIRING	FUNCTIONAL REQUIREMENTS FOR	ROLES AND RESPONSIBILITIES	MONITORING AND
NAME OF ACTIVITY	MONITORING PROGRAMMES	MONITORING		REPORTING FREQUENCY and TIME PERIODS FOR IMPLEMENTING IMPACT MANAGEMENT ACTIONS
AND INFRASTRUCTURE WITHIN BOUNDARIES	Soil Management Topsoil Management <u>Soil erosion:</u> • Loss of reinstated topsoil after rehabilitation.	 Soil Handling: Excavating equipment to remove the first 500 mm of topsoil from the proposed work areas. The applicant already has this equipment available. Berms to be made to direct storm- and runoff water around the stockpiled topsoil area. Ensure that topsoil is being kept separate form overburden. Erosion monitoring: Grader to restore areas prone to soil erosion. Planting of a cover crop to stabilize reinstated soil Erosion prevention equipment. 	 Responsibility: Site Manager to ensure compliance with the guidelines as stipulated in the EMPR. Compliance to be monitored by the Environmental Control Officer. Role: Strip and stockpile the upper 500 mm of the soil and protect as topsoil. Remove topsoil at right angles to the slope to slow down surface runoff and prevent erosion. Conduct topsoil stripping, stockpiling and re-spreading in a systematic way. Ensure topsoil is stockpiled for the minimum possible time. Protect topsoil stockpiles against losses by water and wind erosion through the establishment of plants on the stockpiles. Topsoil heaps may not exceed 1.5 m in order to preserve microorganism within the topsoil. Conduct the activity in accordance with the Best Practice Guideline for small-scale mining as stipulated by DWS. 	 Throughout Construction, Operational and Decommissioning Phase Daily compliance monitoring by site management. Monthly compliance monitoring of site by fallout dust monitoring consultant. Quarterly compliance monitoring of site by an Environmental Control Officer.
TEMPORARY BUILDINGS	 Waste Management: Management of waste must be a daily monitoring activity. Hydrocarbon spills need to be cleaned immediately and the site manager must check compliance daily. 	 Waste Management: Closed containers for the storage of general of hazardous waste until waste is removed to the appropriate landfill site. A hydrocarbon spill kit to enable sufficient clean-up of contaminated areas. Drip trays must be available to place underneath equipment parked for the night. Should a vehicle have a break down, it must be decommissioned immediately and removed from site to be serviced. Waste disposal register and file for the keeping of safe disposal records. Ensure that hazardous substances if any are stored within a securely fenced area. 	 Responsibility: Site Manager to ensure compliance with the guidelines as stipulated in the EMPR. Compliance to be monitored by the Environmental Control Officer. Role: Ensure regular vehicle maintenance only take place within the service bay area of the on-site workshop. If emergency repairs are needed on site, ensure drip trays is present. Ensure all waste products are disposed of in a 200 litre closed container/bin inside the emergency service area. Collect any effluents containing oil, grease or other industrial substances in a suitable receptacle and removed from the site, either for resale or for appropriate disposal at a recognized facility. Clean spills immediately to the satisfaction of the Regional Manager by removing the spillage together with the polluted soil and by disposing of them at a recognized facility. File proof. Ensure the availability of suitable covered receptacles at all times and conveniently placed for the disposal of waste. Store non-biodegradable refuse such as glass bottles, plastic bags, metal scrap, etc., in a container 	Annual compliance monitoring of site by an Independent Environmental
ESTABLISHMENT OF OF SITE.	N/A	Inspect area for erosion and pooling.	 with a closable lid at a collecting point. Collection must take place on a regular basis and waste must be disposed of at the recognized landfill site at Robertson. Prevent refuse from being dumped on or near the processing area. Biodegradable refuse to be handled as indicated above. Ensure that chemical toilet facilities function properly, is not abused and does not pose any harm to the environment. Ensure that pollution control measures are adequate and well maintained, e.g. bund walls, drop pan and concrete slabs, in order to prevent soil and water pollution. 	
ESTABLISHMENT OF TEMPORARY BUILDINGS AND INFRASTRUCTURE WITHIN BOUNDARIES OF SITE.	Protection of Cultural and Heritage Artefacts	Should any artefacts be discovered the area needs to be demarcated and work needs to be stopped.	 Responsibility: Site Manager to ensure compliance with the guidelines as stipulated in the EMPR. Compliance to be monitored by the Environmental Control Officer. Role: Immediately stop work should any evidence of human burials or other heritage artefact be discovered during the execution of the activities. Notify Heritage Northern Cape and the ECO immediately. Work may only commence once the area was cleared by Heritage Northern Cape. 	
ESTABI TEMPO AND INF WITHIN SITE.	Groundwater	Groundwater Monitoring: Equipment's needs to be monitored to prevent any hydrocarbon spills.	Responsibility: Site Manager to ensure compliance with the guidelines as stipulated in the EMPR.	

	IMPACTS REQUIRING	FUNCTIONAL REQUIREMENTS FOR	ROLES AND RESPONSIBILITIES	MONITORING AND
NAME OF ACTIVITY	MONITORING PROGRAMMES	MONITORING		REPORTING FREQUENCY and TIME PERIODS FOR IMPLEMENTING IMPACT MANAGEMENT ACTIONS
	Surface water Bodies	Surface water Monitoring: Ensure no litter or contaminants lie on the ground.	 Compliance to be monitored by the Environmental Control Officer. Role: Immediately stop work should any evidence of hydrocarbon spills be discovered during the execution of the activities. Notify DWS and the ECO immediately. Clean waterbody immediate with the proper mitigation measures. Conduct the activity in terms of the Best Practice Guidelines for small scale mining as stipulated by DWS. 	 Throughout Construction, Operational and Decommissioning Phase Daily compliance monitoring by site management. Monthly compliance
	Protection of fauna	Monitor any ecologically sensitive species should they be observed on site.	 Responsibility: Site Manager to ensure compliance with the guidelines as stipulated in the EMPR. Compliance to be monitored by the Environmental Control Officer. Role: Contain all activities within the boundaries of the approved processing area. Demarcate, signpost and manage the 20 m buffer area as no-go area around areas with natural vegetation. Ensure no fauna is caught, killed, harmed, sold or played with. Instruct workers to report any animals that may be trapped in the working area. Ensure no snares are set or nests raided for eggs or young. 	 monitoring of site by fallout dust monitoring consultant. Quarterly compliance monitoring of site by an Environmental Control Officer. Annual compliance monitoring of site by an Independent
TOPSOIL	Fire Management	Fire Management	 Responsibility: Site Manager to ensure compliance with the guidelines as stipulated in the EMPR. Compliance to be monitored by the Environmental Control Officer. Role: Do not collect fire wood In the event of a fire an alarm will be activated to alert all employees and contractors; Identify the type of fire and the appropriate extinguishing material. For example, water for a grass fire, and mono ammonium phosphate based fire extinguisher for chemical and electrical fires; In the event of a small fire the fire extinguishers placed around the mine will be used to contain and extinguish the fire; In the event of a large fire, the fire department will be notified and must react timeously; A Fire Association will be set up with the mine and surrounding land owners to facilitate communication during fire events and assist in fighting fires, where necessary; 	Environmental
STOCKPILING OF TOF	Social	Ensure employment is in line with SLP initiatives. Inspect all complaints received and compare against photographic evidence. Inspect areas and ensue fences haven't been tampered with and no illegal connections have been added to lines	Responsibility: • Site Manager to ensure compliance with the guidelines as stipulated in the EMPR. • Compliance to be monitored by the Environmental Control Officer. Role: • Ensure beacons are in place throughout the life of the activity.	
STRIPPING AND STOC	Monitoring of visual impacts. Inspect area for illegal littering and dumping	 Ensure that the site have a neat appearance and is kept in good condition at all times. Control the height of the stockpiles to minimize the visual impact on the surrounding environment. Remove all infrastructure upon rehabilitation of the processing area and return the area to its prior status. 	Responsibility: Site Manager to ensure compliance with the guidelines as stipulated in the EMPR Compliance to be monitored by the Environmental Control Officer. Role: Minimize the visual impact of the activity on the surrounding environment	

Se Services

NAME OF ACTIVITY	IMPACTS REQUIRING MONITORING PROGRAMMES	FUNCTIONAL REQUIREMENTS FOR MONITORING	ROLES AND RESPONSIBILITIES	MONITORING AND REPORTING FREQUENCY and TIME PERIODS FOR IMPLEMENTING IMPACT MANAGEMENT ACTIONS
	Dust Monitoring: • The dust generated by the processing activities must be continuously monitored, and addressed by the implementation of dust suppression methods.	Dust Handling and Monitoring: • Dust suppression equipment such as a water car and water dispenser. The applicant already has this equipment available. Dust Monitoring will also be conducted on site on a monthly basis.	 Responsibility: Site Manager to ensure compliance with the guidelines as stipulated in the EMPR. Compliance to be monitored by the Environmental Control Officer. Role: Control the liberation of dust into the surrounding environment by the use of; inter alia, water spraying and/or other dust-allaying agents. Dampen the stockpiles during periods of high wind spells. Assess effectiveness of dust suppression equipment. Limit speed on the access roads to 40km/h to prevent the generation of excess dust. Spray gravel roads with water or an environmentally friendly dust-allaying agent that contains no PCB's 	 Throughout Construction, Operational and Decommissioning Phase Daily compliance monitoring by site management. Monthly compliance monitoring of site by fallout dust monitoring
	Emission Monitoring: • The emissions generated by the processing activities must be continuously monitored, and addressed by the implementation of dust suppression methods. <u>Noise Monitoring</u> • The noise impact should be contained within the boundaries of the property, as it will represent the current activities.	 Emission Handling and Monitoring: Emissions will be monitored Noise Handling and Monitoring: Site manager to ensure that the vehicles are equipped with silencers and maintained in a road worthy condition. Compliance with the appropriate legislation with respect to noise will be mandatory. 	 (e.g. DAS products) if dust is generated above acceptable limits. Responsibility: Site Manager to ensure compliance with the guidelines as stipulated in the EMPR. Compliance to be monitored by the Environmental Control Officer. Role: All vehicles in good working order to reduce risk of emissions Responsibility: Site Manager to ensure compliance with the guidelines as stipulated in the EMPR. Compliance to be monitored by the Environmental Control Officer. Responsibility: Site Manager to ensure compliance with the guidelines as stipulated in the EMPR. Compliance to be monitored by the Environmental Control Officer. Role: Ensure that employees and staff conduct themselves in an acceptable manner while on site. No loud music may be permitted at the processing area. Ensure that all project related vehicles are equipped with silencers and maintained in a road worthy 	 consultant. Quarterly compliance monitoring of site by an Environmental Control Officer. Annual compliance monitoring of site by an Independent Environmental
STRIPPING AND STOCKPILING OF TOPSOIL	Management of weed or invader plants • The presence of weed and/or invader plants must be continuously monitored, and any unwanted plants must be removed. Loss of natural vegetation.	Inspect progress of construction & ensure activity is in designated areas. Inspect area for damage to flora species. Establish alien invasive monitoring programme Management of weed or invader plants: • Removal of weeds must be manually or by the use of an approved herbicide. Management of buffer areas: • Site management has to ensure the use of visible beacons to demarcate the boundaries of the approved area. Protection of fauna: • Site management has to protect fauna that enters the processing area.	 condition in terms of the Road Transport Act. Responsibility: Site Manager to ensure compliance with the guidelines as stipulated in the EMPR. Compliance to be monitored by the Environmental Control Officer. Role: Implement a weed and invader plant management plan. Control declared invader or exotic species on the rehabilitated areas. Keep the temporary topsoil stockpiles free of weeds. 	

NAME OF ACTIVITY	IMPACTS REQUIRING MONITORING PROGRAMMES	FUNCTIONAL REQUIREMENTS FOR MONITORING	ROLES AND RESPONSIBILITIES	MONITORING AND REPORTING FREQUENCY and TIME PERIODS FOR IMPLEMENTING IMPACT MANAGEMENT ACTIONS
	Soil Management Topsoil Management <u>Soil erosion:</u> • Loss of reinstated topsoil after rehabilitation.	 Soil Handling: Excavating equipment to remove the first 500 mm of topsoil from the proposed work areas. The applicant already has this equipment available. Berms to be made to direct storm- and runoff water around the stockpiled topsoil area. Ensure that topsoil is being kept separate form overburden. Erosion monitoring: Grader to restore areas prone to soil erosion. Planting of a cover crop to stabilize reinstated soil Erosion prevention equipment. 	 Responsibility: Site Manager to ensure compliance with the guidelines as stipulated in the EMPR. Compliance to be monitored by the Environmental Control Officer. Role: Strip and stockpile the upper 500 mm of the soil and protect as topsoil. Remove topsoil at right angles to the slope to slow down surface runoff and prevent erosion. Conduct topsoil stripping, stockpiling and re-spreading in a systematic way. Ensure topsoil is stockpiled for the minimum possible time. Protect topsoil stockpiles against losses by water and wind erosion through the establishment of plants on the stockpiles. Topsoil heaps may not exceed 1.5 m in order to preserve microorganism within the topsoil. Conduct the activity in accordance with the Best Practice Guideline for small-scale mining as stipulated by DWS. 	 Throughout Construction, Operational and Decommissioning Phase Daily compliance monitoring by site management. Monthly compliance monitoring of site by fallout dust monitoring consultant. Quarterly compliance monitoring of site by an Environmental Control Officer.
STRIPPING AND STOCKPILING OF TOPSOIL	 Waste Management: Management of waste must be a daily monitoring activity. Hydrocarbon spills need to be cleaned immediately and the site manager must check compliance daily. 	 Waste Management: Closed containers for the storage of general of hazardous waste until waste is removed to the appropriate landfill site. A hydrocarbon spill kit to enable sufficient clean-up of contaminated areas. Drip trays must be available to place underneath equipment parked for the night. Should a vehicle have a break down, it must be decommissioned immediately and removed from site to be serviced. Waste disposal register and file for the keeping of safe disposal records. Ensure that hazardous substances if any are stored within a securely fenced area. 	 Responsibility: Site Manager to ensure compliance with the guidelines as stipulated in the EMPR. Compliance to be monitored by the Environmental Control Officer. Role: Ensure regular vehicle maintenance only take place within the service bay area of the on-site workshop. If emergency repairs are needed on site, ensure drip trays is present. Ensure all waste products are disposed of in a 200 litre closed container/bin inside the emergency service area. Collect any effluents containing oil, grease or other industrial substances in a suitable receptacle and removed from the site, either for resale or for appropriate disposal at a recognized facility. Clean spills immediately to the satisfaction of the Regional Manager by removing the spillage together with the polluted soil and by disposing of them at a recognized facility. File proof. Ensure the availability of suitable covered receptacles at all times and conveniently placed for the disposal of waste. Store non-biodegradable refuse such as glass bottles, plastic bags, metal scrap, etc., in a container with a closable lid at a collecting point. Collection must take place on a regular basis and waste must be disposed of at the recognized landfill site at Robertson. Prevent refuse from being dumped on or near the processing area. Biodegradable refuse to be handled as indicated above. Ensure that chemical toilet facilities function properly, is not abused and does not pose any harm to the environment. Ensure that pollution control measures are adequate and well maintained, e.g. bund walls, drop pan and concrete slabs, in order to prevent soil and water pollution. 	 Annual compliance monitoring of site by an Independent Environmental

NAME OF ACTIVITY	IMPACTS REQUIRING MONITORING PROGRAMMES	FUNCTIONAL REQUIREMENTS FOR MONITORING	ROLES AND RESPONSIBILITIES	MONITORING AND REPORTING FREQUENCY and TIME PERIODS FOR IMPLEMENTING IMPACT MANAGEMENT ACTIONS
	N/A	Inspect area for erosion and pooling.	Responsibility: • Site Manager to ensure compliance with the guidelines as stipulated in the EMPR. • Compliance to be monitored by the Environmental Control Officer.	 Throughout Construction, Operational and Decommissioning Phase
TOPSOIL	Protection of Cultural and Heritage Artefacts	Should any artefacts be discovered the area needs to be demarcated and work needs to be stopped.	 Role: Ensure regular vehicle maintenance only take place within the service bay area of the on-site workshop. If emergency repairs are needed on site, ensure drip trays is present. Ensure all waste products are disposed of in a 200 litre closed container/bin inside the emergency service area. Collect any effluents containing oil, grease or other industrial substances in a suitable receptacle and removed from the site, either for resale or for appropriate disposal at a recognized facility. Clean spills immediately to the satisfaction of the Regional Manager by removing the spillage together with the polluted soil and by disposing of them at a recognized facility. File proof. Ensure the availability of suitable covered receptacles at all times and conveniently placed for the disposal of waste. Store non-biodegradable refuse such as glass bottles, plastic bags, metal scrap, etc., in a container with a closable lid at a collecting point. Collection must take place on a regular basis and waste must be disposed of at the recognized landfill site at Robertson. Prevent refuse from being dumped on or near the processing area. Biodegradable refuse to be handled as indicated above. Ensure that chemical toilet facilities function properly, is not abused and does not pose any harm to the environment. Ensure that pollution control measures are adequate and well maintained, e.g. bund walls, drop pan and concrete slabs, in order to prevent soil and water pollution. Responsibility: Site Manager to ensure compliance with the guidelines as stipulated in the EMPR. Compliance to be monitored by the Environmental Control Officer. Role: Immediately stop work should any evidence of human burials or other heritage artefact be discovered during the execution of the activities. Notify Heritage Northern Cape and the ECO immediately. Work may only commence once the area was cleared by Heritage Nort	 Daily compliance monitoring by site management. Monthly compliance monitoring of site by fallout dust monitoring consultant. Quarterly compliance monitoring of site by an Environmental Control Officer. Annual compliance monitoring of site by an Independent Environmental
STRIPPING AND STOCKPILING OF TOF	Groundwater	Groundwater Monitoring: Equipment's needs to be monitored to prevent any hydrocarbon spills.	Responsibility: Site Manager to ensure compliance with the guidelines as stipulated in the EMPR. Compliance to be monitored by the Environmental Control Officer. Role: Immediately stop work should any evidence of hydrocarbon spills be discovered during the	
	Surface water Bodies	Surface water Monitoring: Ensure no litter or contaminants lie on the ground.	 execution of the activities. Notify DWS and the ECO immediately. Clean waterbody immediate with the proper mitigation measures. Conduct the activity in terms of the Best Practice Guidelines for small scale mining as stipulated by DWS. 	

NAME OF ACTIVITY	IMPACTS REQUIRING MONITORING PROGRAMMES	FUNCTIONAL REQUIREMENTS FOR MONITORING	ROLES AND RESPONSIBILITIES	MONITORING AND REPORTING FREQUENCY and TIME PERIODS FOR IMPLEMENTING IMPACT MANAGEMENT ACTIONS
	Protection of fauna	Monitor any ecologically sensitive species should they be observed on site.	Responsibility: • Site Manager to ensure compliance with the guidelines as stipulated in the EMPR. • Compliance to be monitored by the Environmental Control Officer.	 Throughout Construction, Operational and Decommissioning Phase
			 Role: Contain all activities within the boundaries of the approved processing area. Demarcate, signpost and manage the 20 m buffer area as no-go area around areas with natural vegetation. 	 Daily compliance monitoring by site management.
			 Ensure no fauna is caught, killed, harmed, sold or played with. Instruct workers to report any animals that may be trapped in the working area. Ensure no snares are set or nests raided for eggs or young. 	 Monthly compliance monitoring of site by fallout dust monitoring consultant.
IG OF TOPSOIL	Fire Management	Fire Management	Responsibility: Site Manager to ensure compliance with the guidelines as stipulated in the EMPR. Compliance to be monitored by the Environmental Control Officer. Role:	 Quarterly compliance monitoring of site by an Environmental Control Officer.
STRIPPING AND STOCKPILING			 Do not collect fire wood In the event of a fire an alarm will be activated to alert all employees and contractors; Identify the type of fire and the appropriate extinguishing material. For example, water for a grass fire, and mono ammonium phosphate based fire extinguisher for chemical and electrical fires; In the event of a small fire the fire extinguishers placed around the mine will be used to contain and extinguish the fire; In the event of a large fire, the fire department will be notified and must react timeously; A Fire Association will be set up with the mine and surrounding land owners to facilitate communication during fire events and assist in fighting fires, where necessary; 	 Annual compliance monitoring of site by an Independent Environmental
TRIF	N/A	N/A	Responsibility: • Site Manager to ensure compliance with the guidelines as stipulated in the EMPR.	
ESOURCE S'	Monitoring of visual impacts. Inspect area for illegal littering and dumping	 Ensure that the site have a neat appearance and is kept in good condition at all times. Control the height of the stockpiles to minimize the visual impact on the surrounding environment. Remove all infrastructure upon rehabilitation of the processing area and return the area to its prior status. 	 Site Manager to ensure compliance with the guidelines as stipulated in the EMPR. Site Manager to ensure compliance with the guidelines as stipulated in the EMPR Compliance to be monitored by the Environmental Control Officer. Role: Minimize the visual impact of the activity on the surrounding environment 	
DRILLING FOR CONTINUED R EVALUATION	Dust Monitoring: • The dust generated by the processing activities must be continuously monitored, and addressed by the implementation of dust suppression methods.	Dust Handling and Monitoring: • Dust suppression equipment such as a water car and water dispenser. The applicant already has this equipment available. Dust Monitoring will also be conducted on site on a monthly basis.	 Responsibility: Site Manager to ensure compliance with the guidelines as stipulated in the EMPR. Compliance to be monitored by the Environmental Control Officer. Role: Control the liberation of dust into the surrounding environment by the use of; inter alia, water spraying and/or other dust-allaying agents. Dampen the stockpiles during periods of high wind spells. Assess effectiveness of dust suppression equipment. Limit speed on the access roads to 40km/h to prevent the generation of excess dust. Spray gravel roads with water or an environmentally friendly dust-allaying agent that contains no PCB's (e.g. DAS products) if dust is generated above acceptable limits. 	

AGIIVIIY	IMPACTS REQUIRING MONITORING PROGRAMMES	FUNCTIONAL REQUIREMENTS FOR MONITORING	ROLES AND RESPONSIBILITIES	MONITORING AND REPORTING FREQUENCY and TIME PERIODS FOR IMPLEMENTING IMPACT MANAGEMENT ACTIONS
	Noise Monitoring • The noise impact should be contained within the boundaries of the property, as it will represent the current activities.	 Noise Handling and Monitoring: Site manager to ensure that the vehicles are equipped with silencers and maintained in a road worthy condition. Compliance with the appropriate legislation with respect to noise will be mandatory. 	 Responsibility: Site Manager to ensure compliance with the guidelines as stipulated in the EMPR. Compliance to be monitored by the Environmental Control Officer. Role: Ensure that employees and staff conduct themselves in an acceptable manner while on site. No loud music may be permitted at the processing area. Ensure that all project related vehicles are equipped with silencers and maintained in a road worthy condition in terms of the Road Transport Act. 	 Throughout Construction, Operational and Decommissioning Phase Daily compliance monitoring by site management. Monthly compliance
	Surface water Bodies	Surface water Monitoring: Ensure no litter or contaminants lie on the ground.	 Responsibility: Site Manager to ensure compliance with the guidelines as stipulated in the EMPR. Compliance to be monitored by the Environmental Control Officer. Role: Immediately stop work should any evidence of hydrocarbon spills be discovered during the execution of the activities. 	 monitoring of site by fallout dust monitoring consultant. Quarterly compliance monitoring of site by an Environmental Control
	Groundwater	Groundwater Monitoring: Equipment's needs to be monitored to prevent any hydrocarbon spills.	 Notify DWS and the ECO immediately. Clean waterbody immediate with the proper mitigation measures. Conduct the activity in terms of the Best Practice Guidelines for small scale mining as stipulated by DWS. 	 Officer. Annual compliance monitoring of site by an
	Soil Management Topsoil Management <u>Soil erosion:</u> • Loss of reinstated topsoil after rehabilitation.	 Soil Handling: Excavating equipment to remove the first 500 mm of topsoil from the proposed work areas. The applicant already has this equipment available. Berms to be made to direct storm- and runoff water around the stockpiled topsoil area. Ensure that topsoil is being kept separate form overburden. Erosion monitoring: Grader to restore areas prone to soil erosion. Planting of a cover crop to stabilize reinstated soil Erosion prevention equipment. 	 Responsibility: Site Manager to ensure compliance with the guidelines as stipulated in the EMPR. Compliance to be monitored by the Environmental Control Officer. Role: Strip and stockpile the upper 500 mm of the soil and protect as topsoil. Remove topsoil at right angles to the slope to slow down surface runoff and prevent erosion. Conduct topsoil stripping, stockpiling and re-spreading in a systematic way. Ensure topsoil is stockpiled for the minimum possible time. Protect topsoil stockpiles against losses by water and wind erosion through the establishment of plants on the stockpiles. Topsoil heaps may not exceed 1.5 m in order to preserve microorganism within the topsoil. Conduct the activity in accordance with the Best Practice Guideline for small-scale mining as stipulated by DWS. 	monitoring of site by an Independent Environmental
	Social Health and Safety Risk	Health and Safety Management	 Responsibility: Site Manager to ensure compliance with the guidelines as stipulated in the EMPR. Compliance to be monitored by the Environmental Control Officer. Role: Ensure workers have access to the correct personal protection equipment (PPE) as required by law. Manage all operations in compliance with the Occupational Health and Safety Act as well as the Mine Health and Safety Act. 	
	Protection of fauna	Monitor any ecologically sensitive species should they be observed on site.	Responsibility: • Site Manager to ensure compliance with the guidelines as stipulated in the EMPR. • Compliance to be monitored by the Environmental Control Officer. Role: • Contain all activities within the boundaries of the approved processing area. • Demarcate, signpost and manage the 20 m buffer area as no-go area around areas with natural vegetation. • Ensure no fauna is caught, killed, harmed, sold or played with.	

Solution and States

NAME OF ACTIVITY	IMPACTS REQUIRING MONITORING PROGRAMMES	FUNCTIONAL REQUIREMENTS FOR MONITORING	ROLES AND RESPONSIBILITIES
			 Instruct workers to report any animals that may be trapped in the working area. Ensure no snares are set or nests raided for eggs or young.
	Management of weed or invader plants • The presence of weed and/or invader plants must be continuously monitored, and any unwanted plants must be removed. Loss of natural vegetation.	Inspect progress of construction & ensure activity is in designated areas. Inspect area for damage to flora species. Establish alien invasive monitoring programme Management of weed or invader plants: • Removal of weeds must be manually or by the use of an approved herbicide. Management of buffer areas: • Site management has to ensure the use of visible beacons to demarcate the boundaries of the approved area. Protection of fauna: • Site management has to protect fauna that	 Responsibility: Site Manager to ensure compliance with the guidelines as stipulated in the EMPR. Compliance to be monitored by the Environmental Control Officer. Role: Implement a weed and invader plant management plan. Control declared invader or exotic species on the rehabilitated areas. Keep the temporary topsoil stockpiles free of weeds.
JED RESOURCE EVALUATION	N/A	enters the processing area. Inspect area for erosion and pooling.	 Responsibility: Site Manager to ensure compliance with the guidelines as stipulated in the EMPR. Compliance to be monitored by the Environmental Control Officer. Role: Ensure regular vehicle maintenance only take place within the service bay area of the o workshop. If emergency repairs are needed on site, ensure drip trays is present. Ensure products are disposed of in a 200 litre closed container/bin inside the emergency service Collect any effluents containing oil, grease or other industrial substances in a suitable removed from the site, either for resale or for appropriate disposal at a recognized facility Clean spills immediately to the satisfaction of the Regional Manager by removing the spwith the polluted soil and by disposing of them at a recognized facility. File proof. Ensure the availability of suitable covered receptacles at all times and conveniently place disposal of waste. Store non-biodegradable refuse such as glass bottles, plastic bags, metal scrap, etc., in with a closable lid at a collecting point. Collection must take place on a regular basis and disposed of at the recognized landfill site at Robertson. Prevent refuse from being dump the processing area. Biodegradable refuse to be handled as indicated above. Ensure that chemical toilet facilities function properly, is not abused and does not pose environment. Ensure that pollution control measures are adequate and well maintained, e.g. bund waa and concrete slabs, in order to prevent soil and water pollution.
CONTINUED	N/A	N/A	Responsibility:Site Manager to ensure compliance with the guidelines as stipulated in the EMPR.
DRILLING FOR COI	Fire Management	Fire Management	 Responsibility: Site Manager to ensure compliance with the guidelines as stipulated in the EMPF Compliance to be monitored by the Environmental Control Officer. Role: Do not collect fire wood In the event of a fire an alarm will be activated to alert all employees and contract

	RE and IM	ONITORING AND PORTING FREQUENCY d TIME PERIODS FOR PLEMENTING IMPACT ANAGEMENT ACTIONS
	•	Throughout Construction, Operational and Decommissioning Phase
		Daily compliance monitoring by site management.
		Monthly compliance monitoring of site by fallout dust monitoring consultant.
	•	Quarterly compliance monitoring of site by an Environmental Control Officer.
		Annual compliance monitoring of site by an Independent Environmental
the on-site nsure all waste rvice area. ole receptacle and acility. ne spillage together		
placed for the		
c., in a container s and waste must be umped on or near		
ose any harm to the		
d walls, drop pan		
EMPR.		
ntractors;		

NAME OF ACTIVITY	IMPACTS REQUIRING MONITORING PROGRAMMES	FUNCTIONAL REQUIREMENTS FOR MONITORING	ROLES AND RESPONSIBILITIES	MONITORING AND REPORTING FREQUENCY and TIME PERIODS FOR IMPLEMENTING IMPACT MANAGEMENT ACTIONS
ALUATION	Waste Management: • Management of waste must be a daily monitoring activity. • Hydrocarbon spills need to be cleaned immediately and the site manager must check compliance daily.	Waste Management: • Closed containers for the storage of general of hazardous waste until waste is removed to the appropriate landfill site. • A hydrocarbon spill kit to enable sufficient clean-up of contaminated areas. • Drip trays must be available to place underneath equipment parked for the night. • Should a vehicle have a break down, it must be decommissioned immediately and removed from site to be serviced. • Waste disposal register and file for the keeping of safe disposal records. • Ensure that hazardous substances if any are stored within a securely fenced area.	 Identify the type of fire and the appropriate extinguishing material. For example, water for a grass fire, and mono ammonium phosphate based fire extinguisher for chemical and electrical fires; In the event of a small fire the fire extinguishers placed around the mine will be used to contain and extinguish the fire; In the event of a large fire, the fire department will be notified and must react timeously; A Fire Association will be set up with the mine and surrounding land owners to facilitate communication during fire events and assist in fighting fires, where necessary; Report all fires Responsibility: Site Manager to ensure compliance with the guidelines as stipulated in the EMPR. Compliance to be monitored by the Environmental Control Officer. Role: Ensure regular vehicle maintenance only take place within the service bay area of the on-site workshop. If emergency repairs are needed on site, ensure drip trays is present. Ensure all waste products are disposed of in a 200 litre closed container/bin inside the emergency service area. Collect any effluents containing oil, grease or other industrial substances in a suitable receptacle and removed from the site, either for resale or for appropriate disposal at a recognized facility. Clean spills immediately to the satisfaction of the Regional Manager by removing the spillage together with the polluted soil and by disposing of them at a recognized facility. File proof. Ensure the availability of suitable covered receptacles at all times and conveniently placed for the disposal of waste. Store non-biodegradable refuse such as glass bottles, plastic bags, metal scrap, etc., in a container with a closable lid at a collecting point. Collection must take place on a regular basis and waste must be disposed of at the recognized landfill site at Robertson. Prevent refuse from being dumped o	 Throughout Construction, Operational and Decommissioning Phase Daily compliance monitoring by site management. Monthly compliance monitoring of site by fallout dust monitoring consultant. Quarterly compliance monitoring of site by an Environmental Control Officer. Annual compliance monitoring of site by an Independent Environmental Control Officer.
RESOURCE EV	Protection of Cultural and Heritage Artefacts	Should any artefacts be discovered the area needs to be demarcated and work needs to be stopped.	 Responsibility: Site Manager to ensure compliance with the guidelines as stipulated in the EMPR. Compliance to be monitored by the Environmental Control Officer. Role: Immediately stop work should any evidence of human burials or other heritage artefact be discovered during the execution of the activities. Notify Heritage Northern Cape and the ECO immediately. Work may only commence once the area was cleared by Heritage Northern Cape. 	
DRILLING FOR CONTINUED	Surface water Bodies	Surface water Monitoring: Ensure no liter or contaminants lie on the ground.	 Responsibility: Site Manager to ensure compliance with the guidelines as stipulated in the EMPR. Compliance to be monitored by the Environmental Control Officer. Role: Immediately stop work should any evidence of hydrocarbon spills be discovered during the execution of the activities. Notify DWS and the ECO immediately. Clean waterbody immediate with the proper mitigation measures. Conduct the activity in terms of the Best Practice Guidelines for small scale mining as stipulated by DWS. 	
GENERA L ACTIVITI ES	Social	Monitor portable toilets for any leaks	Responsibility: Site Manager to ensure compliance with the guidelines as stipulated in the EMPR.	
ES L GI	Groundwater	Monitor portable toilets for any leaks		



NAME OF ACTIVITY	IMPACTS REQUIRING MONITORING PROGRAMMES	FUNCTIONAL REQUIREMENTS FOR MONITORING	ROLES AND RESPONSIBILITIES	MONITORING AND REPORTING FREQUENCY and TIME PERIODS FOR IMPLEMENTING IMPACT MANAGEMENT ACTIONS
	Surface Water	Monitor portable toilets for any leaks	 Compliance to be monitored by the Environmental Control Officer. Role: Immediately stop work should any evidence of hydrocarbon spills be discovered during the execution of the activities. Notify DWS and the ECO immediately. Clean waterbody immediate with the proper mitigation measures. Conduct the activity in terms of the Best Practice Guidelines for small scale mining as stipulated by DWS. 	
	Soils	Monitor portable toilets for any leaks	 Responsibility: Site Manager to ensure compliance with the guidelines as stipulated in the EMPR. Compliance to be monitored by the Environmental Control Officer. Role: Ensure beacons are in place throughout the life of the activity. 	 Throughout Construction, Operational and Decommissioning Phase Daily compliance monitoring by site
	Social	Monitor portable toilets for any leaks	Responsibility: Site Manager to ensure compliance with the guidelines as stipulated in the EMPR. Compliance to be monitored by the Environmental Control Officer. Role: Ensure beacons are in place throughout the life of the activity. 	 Monthly compliance monitoring of site by fallout dust monitoring consultant.
	Fauna	Monitor portable toilets for any leaks	 Responsibility: Site Manager to ensure compliance with the guidelines as stipulated in the EMPR. Compliance to be monitored by the Environmental Control Officer. Role: Contain all activities within the boundaries of the approved processing area. Demarcate, signpost and manage the 20 m buffer area as no-go area around areas with natural vegetation. Ensure no fauna is caught, killed, harmed, sold or played with. Instruct workers to report any animals that may be trapped in the working area. 	 Quarterly compliance monitoring of site by an Environmental Control Officer. Annual compliance monitoring of site by an Independent Environmental
VITIES	Groundwater	Monitor portable toilets for any leaks	Responsibility: Site Manager to ensure compliance with the guidelines as stipulated in the EMPR. Compliance to be monitored by the Environmental Control Officer. Role: Immediately stop work should any evidence of hydrocarbon spills be discovered during the execution of the activities. Notify DWS and the ECO immediately. Clean waterbody immediate with the proper mitigation measures. Conduct the activity in terms of the Best Practice Guidelines for small scale mining as stipulated by DWS.	
GENERAL ACTIVITIES	Soils	Monitor portable toilets for any leaks	DWS. Responsibility: • Site Manager to ensure compliance with the guidelines as stipulated in the EMPR. • Compliance to be monitored by the Environmental Control Officer. Role: • Ensure beacons are in place throughout the life of the activity.	

NAME OF ACTIVITY	IMPACTS REQUIRING MONITORING PROGRAMMES	FUNCTIONAL REQUIREMENTS FOR MONITORING	ROLES AND RESPONSIBILITIES	MONITORING AND REPORTING FREQUENCY and TIME PERIODS FOR IMPLEMENTING IMPACT MANAGEMENT ACTIONS
	Sensitive Landscapes	Monitor portable toilets for any leaks	Responsibility: Site Manager to ensure compliance with the guidelines as stipulated in the EMPR. Compliance to be monitored by the Environmental Control Officer. Role: Immediately stop work should any evidence of hydrocarbon spills be discovered during the	 Throughout Construction, Operational and Decommissioning Phase Daily compliance monitoring by site
			 execution of the activities. Notify DWS and the ECO immediately. Clean waterbody immediate with the proper mitigation measures. Conduct the activity in terms of the Best Practice Guidelines for small scale mining as stipulated by DWS. 	 Monthly compliance monitoring of site by fallout dust monitoring
	Surface Water	Monitor portable toilets for any leaks	 Responsibility: Site Manager to ensure compliance with the guidelines as stipulated in the EMPR. Compliance to be monitored by the Environmental Control Officer. Role: Ensure beacons are in place throughout the life of the activity. 	 Consultant. Quarterly compliance monitoring of site by an Environmental Control Officer.
GENERAL ACTIVITIES	Monitoring of visual impacts. Inspect area for illegal littering and dumping	 Ensure that the site have a neat appearance and is kept in good condition at all times. Control the height of the stockpiles to minimize the visual impact on the surrounding environment. Remove all infrastructure upon rehabilitation of the processing area and return the area to its processing area. 	Responsibility: Site Manager to ensure compliance with the guidelines as stipulated in the EMPR Compliance to be monitored by the Environmental Control Officer. Role:	 Annual compliance monitoring of site by an Independent Environmental
AND REPLACEMENT OF TOPSOIL OVER REHABILITATION) G	Soil Management Topsoil Management <u>Soil erosion:</u> • Loss of reinstated topsoil after rehabilitation.	 its prior status. Soil Handling: Excavating equipment to remove the first 500 mm of topsoil from the proposed work areas. The applicant already has this equipment available. Berms to be made to direct storm- and runoff water around the stockpiled topsoil area. Ensure that topsoil is being kept separate form overburden. Erosion monitoring: Grader to restore areas prone to soil erosion. Planting of a cover crop to stabilize reinstated soil Erosion prevention equipment. 	 Minimize the visual impact of the activity on the surrounding environment Responsibility: Site Manager to ensure compliance with the guidelines as stipulated in the EMPR. Compliance to be monitored by the Environmental Control Officer. Role: Strip and stockpile the upper 500 mm of the soil and protect as topsoil. Remove topsoil at right angles to the slope to slow down surface runoff and prevent erosion. Conduct topsoil stripping, stockpiling and re-spreading in a systematic way. Ensure topsoil is stockpiled for the minimum possible time. Protect topsoil stockpiles against losses by water and wind erosion through the establishment of plants on the stockpiles. Topsoil heaps may not exceed 1.5 m in order to preserve microorganism within the topsoil. Conduct the activity in accordance with the Best Practice Guideline for small-scale mining as stipulated by DWS. 	
SLOPING, LANDSCAPING AN DISTURBED AREA (FINAL RE	Dust Monitoring: • The dust generated by the processing activities must be continuously monitored, and addressed by the implementation of dust suppression methods.	 Dust Handling and Monitoring: Dust suppression equipment such as a water car and water dispenser. The applicant already has this equipment available. Dust Monitoring will also be conducted on site on a monthly basis. 	 Responsibility: Site Manager to ensure compliance with the guidelines as stipulated in the EMPR. Compliance to be monitored by the Environmental Control Officer. Role: Control the liberation of dust into the surrounding environment by the use of; inter alia, water spraying and/or other dust-allaying agents. Dampen the stockpiles during periods of high wind spells. Assess effectiveness of dust suppression equipment. Limit speed on the access roads to 40km/h to prevent the generation of excess dust. Spray gravel roads with water or an environmentally friendly dust-allaying agent that contains no PCB's (e.g. DAS products) if dust is generated above acceptable limits. 	



NAME OF ACTIVITY	IMPACTS REQUIRING MONITORING PROGRAMMES	FUNCTIONAL REQUIREMENTS FOR MONITORING	ROLES AND RESPONSIBILITIES	MONITORING AND REPORTING FREQUENCY and TIME PERIODS FOR IMPLEMENTING IMPACT MANAGEMENT ACTIONS
ITATION)	Emission Monitoring: • The emissions generated by the processing activities must be continuously monitored, and addressed by the implementation of dust suppression methods.	Emission Handling and Monitoring: • Emissions will be monitored	 Responsibility: Site Manager to ensure compliance with the guidelines as stipulated in the EMPR. Compliance to be monitored by the Environmental Control Officer. Role: Control the liberation of dust into the surrounding environment by the use of; inter alia, water spraying and/or other dust-allaying agents. Dampen the stockpiles during periods of high wind spells. Assess effectiveness of dust suppression equipment. Limit speed on the access roads to 40km/h to prevent the generation of excess dust. Spray gravel roads with water or an environmentally friendly dust-allaying agent that contains no PCB's (e.g. DAS products) if dust is generated above acceptable limits. 	 Throughout Construction, Operational and Decommissioning Phase Daily compliance monitoring by site management. Monthly compliance monitoring of site by fallout dust monitoring consultant.
SLOPING, LANDSCAPING AND REPLACEMENT OF TOPSOIL OVER DISTURBED AREA (FINAL REHABILITATION)	Noise Monitoring • The noise impact should be contained within the boundaries of the property, as it will represent the current activities.	 Noise Handling and Monitoring: Site manager to ensure that the vehicles are equipped with silencers and maintained in a road worthy condition. Compliance with the appropriate legislation with respect to noise will be mandatory. 	 Responsibility: Site Manager to ensure compliance with the guidelines as stipulated in the EMPR. Compliance to be monitored by the Environmental Control Officer. Role: Ensure that employees and staff conduct themselves in an acceptable manner while on site. No loud music may be permitted at the processing area. Ensure that all project related vehicles are equipped with silencers and maintained in a road worthy condition in terms of the Road Transport Act. 	 Quarterly compliance monitoring of site by an Environmental Control Officer. Annual compliance monitoring of site by an Independent
	Groundwater	<u>Groundwater Monitoring:</u> Equipment's needs to be monitored to prevent any hydrocarbon spills.	 Responsibility: Site Manager to ensure compliance with the guidelines as stipulated in the EMPR. Compliance to be monitored by the Environmental Control Officer. Role: Immediately stop work should any evidence of hydrocarbon spills be discovered during the execution of the activities. Notify DWS and the ECO immediately. Clean waterbody immediate with the proper mitigation measures. Conduct the activity in terms of the Best Practice Guidelines for small scale mining as stipulated by DWS. 	Environmental
	Waste Management: • Management of waste must be a daily monitoring activity. • Hydrocarbon spills need to be cleaned immediately and the site manager must check compliance daily.	 Waste Management: Closed containers for the storage of general of hazardous waste until waste is removed to the appropriate landfill site. A hydrocarbon spill kit to enable sufficient clean-up of contaminated areas. Drip trays must be available to place underneath equipment parked for the night. Should a vehicle have a break down, it must be decommissioned immediately and removed from site to be serviced. Waste disposal register and file for the keeping of safe disposal records. Ensure that hazardous substances if any are stored within a securely fenced area. 	 Responsibility: Site Manager to ensure compliance with the guidelines as stipulated in the EMPR. Compliance to be monitored by the Environmental Control Officer. Role: Ensure regular vehicle maintenance only take place within the service bay area of the on-site workshop. If emergency repairs are needed on site, ensure drip trays is present. Ensure all waste products are disposed of in a 200 litre closed container/bin inside the emergency service area. Collect any effluents containing oil, grease or other industrial substances in a suitable receptacle and removed from the site, either for resale or for appropriate disposal at a recognized facility. Clean spills immediately to the satisfaction of the Regional Manager by removing the spillage together with the polluted soil and by disposing of them at a recognized facility. File proof. Ensure the availability of suitable covered receptacles at all times and conveniently placed for the disposal of waste. Store non-biodegradable refuse such as glass bottles, plastic bags, metal scrap, etc., in a container with a closable lid at a collecting point. Collection must take place on a regular basis and waste must be disposed of at the recognized landfill site at Robertson. Prevent refuse from being dumped on or near the processing area. Biodegradable refuse to be handled as indicated above. Ensure that chemical toilet facilities function properly, is not abused and does not pose any harm to the environment. Ensure that pollution control measures are adequate and well maintained, e.g. bund walls, drop pan and concrete slabs, in order to prevent soil and water pollution. 	



	IMPACTS REQUIRING	FUNCTIONAL REQUIREMENTS FOR	ROLES AND RESPONSIBILITIES	MONITORING AND
ACTIVITY	MONITORING PROGRAMMES	MONITORING		REPORTING FREQUENCY and TIME PERIODS FOR IMPLEMENTING IMPACT MANAGEMENT ACTIONS
	Management of weed or invader plants • The presence of weed and/or invader plants must be continuously monitored, and any unwanted plants must be removed. Loss of natural vegetation.	 Inspect progress of construction & ensure activity is in designated areas. Inspect area for damage to flora species. Establish alien invasive monitoring programme Management of weed or invader plants: Removal of weeds must be manually or by the use of an approved herbicide. Management of buffer areas: Site management has to ensure the use of visible beacons to demarcate the boundaries of the approved area. Protection of fauna: Site management has to protect fauna that 	 Responsibility: Site Manager to ensure compliance with the guidelines as stipulated in the EMPR. Compliance to be monitored by the Environmental Control Officer. Role: Implement a weed and invader plant management plan. Control declared invader or exotic species on the rehabilitated areas. Keep the temporary topsoil stockpiles free of weeds. 	 Throughout Construction. Operational and Decommissioning Phase Daily compliance monitoring by site management. Monthly compliance monitoring of site by fallout dust monitoring consultant. Quarterly compliance monitoring of site by an Environmental Control Officer.
	Groundwater	enters the processing area. <u>Groundwater Monitoring:</u> Equipment's needs to be monitored to prevent any hydrocarbon spills.	 Responsibility: Site Manager to ensure compliance with the guidelines as stipulated in the EMPR. Compliance to be monitored by the Environmental Control Officer. Role: Immediately stop work should any evidence of hydrocarbon spills be discovered during the execution of the activities. Notify DWS and the ECO immediately. Clean waterbody immediate with the proper mitigation measures. Conduct the activity in terms of the Best Practice Guidelines for small scale mining as stipulated by DWS. 	Annual compliance monitoring of site by an Independent Environmental
REPLACEMENT OF TOPSOIL OVER DISTURBED	Surface water Bodies	Surface water Monitoring: Ensure no litter or contaminants lie on the ground.	Responsibility: Site Manager to ensure compliance with the guidelines as stipulated in the EMPR. Compliance to be monitored by the Environmental Control Officer. Role: Immediately stop work should any evidence of hydrocarbon spills be discovered during the execution of the activities. Notify DWS and the ECO immediately. Clean waterbody immediate with the proper mitigation measures. Conduct the activity in terms of the Best Practice Guidelines for small scale mining as stipulated by DWS.	
	Health and safety risk	Health and safety Management:	 Responsibility: Site Manager to ensure compliance with the guidelines as stipulated in the EMPR. Compliance to be monitored by the Environmental Control Officer. Role: Ensure workers have access to the correct personal protection equipment (PPE) as required by law. Manage all operations in compliance with the Occupational Health and Safety Act as well as the Mine Health and Safety Act. 	
	Protection of fauna	Monitor any ecologically sensitive species should they be observed on site.	Responsibility: • Site Manager to ensure compliance with the guidelines as stipulated in the EMPR. • Compliance to be monitored by the Environmental Control Officer. Role: • Contain all activities within the boundaries of the approved processing area. • Demarcate, signpost and manage the 20 m buffer area as no-go area around areas with natural	

and the second

NAME OF ACTIVITY	IMPACTS REQUIRING MONITORING PROGRAMMES	FUNCTIONAL REQUIREMENTS FOR MONITORING	ROLES AND RESPONSIBILITIES	MONITORING AND REPORTING FREQUENCY and TIME PERIODS FOR IMPLEMENTING IMPACT MANAGEMENT ACTIONS
			 vegetation. Ensure no fauna is caught, killed, harmed, sold or played with. Instruct workers to report any animals that may be trapped in the working area. Ensure no snares are set or nests raided for eggs or young. 	
CEMENT OF TOPSOIL OVER DISTURBED AREA (FINAL REHABILITATION)	Inspect area for erosion and pooling.	Inspect area for erosion and pooling.	 Responsibility: Site Manager to ensure compliance with the guidelines as stipulated in the EMPR. Compliance to be monitored by the Environmental Control Officer. Role: Ensure regular vehicle maintenance only take place within the service bay area of the on-site workshop. If emergency repairs are needed on site, ensure drip trays is present. Ensure all waste products are disposed of in a 200 litre closed container/bin inside the emergency service area. Collect any effluents containing oil, grease or other industrial substances in a suitable receptacle and removed from the site, either for resale or for appropriate disposal at a recognized facility. Clean spills immediately to the satisfaction of the Regional Manager by removing the spillage together with the polluted soil and by disposing of them at a recognized facility. File proof. Ensure the availability of suitable covered receptacles at all times and conveniently placed for the disposal of waste. Store non-biodegradable refuse such as glass bottles, plastic bags, metal scrap, etc., in a container with a closable lid at a collecting point. Collection must take place on a regular basis and waste must be disposed of at the recognized landfill site at Robertson. Prevent refuse from being dumped on or near the processing area. Biodegradable refuse to be handled as indicated above. Ensure that chemical toilet facilities function properly, is not abused and does not pose any harm to the environment. Ensure that pollution control measures are adequate and well maintained, e.g. bund walls, drop pan and concrete slabs, in order to prevent soil and water pollution. 	 Throughout Construction, Operational and Decommissioning Phase Daily compliance monitoring by site management. Monthly compliance monitoring of site by fallout dust monitoring consultant. Quarterly compliance monitoring of site by an Environmental Control Officer. Annual compliance monitoring of site by an Independent Environmental
	dumping	 condition at all times. Control the height of the stockpiles to minimize the visual impact on the surrounding environment. Remove all infrastructure upon rehabilitation of the processing area and return the area to its prior status. 	 Site Manager to ensure compliance with the guidelines as stipulated in the EMPR Compliance to be monitored by the Environmental Control Officer. Role: Minimize the visual impact of the activity on the surrounding environment 	
3 AND REPLA	Fire Management	Fire Management	Responsibility: Site Manager to ensure compliance with the guidelines as stipulated in the EMPR. Compliance to be monitored by the Environmental Control Officer. Role:	
SLOPING, LANDSCAPING			 Do not collect fire wood In the event of a fire an alarm will be activated to alert all employees and contractors; Identify the type of fire and the appropriate extinguishing material. For example, water for a grass fire, and mono ammonium phosphate based fire extinguisher for chemical and electrical fires; In the event of a small fire the fire extinguishers placed around the mine will be used to contain and extinguish the fire; In the event of a large fire, the fire department will be notified and must react timeously; A Fire Association will be set up with the mine and surrounding land owners to facilitate communication during fire events and assist in fighting fires, where necessary; Report all fires 	

(I) Indicate the frequency of the submission of the performance assessment/environmental audit report.

The Mineral and Petroleum Resources Development Regulations stipulates that performance assessment reporting should be done annually. The applicant commits to submitting the performance assessment reports of the proposed processing activity annually to DMR for perusal.

(m) Environmental Awareness Plan

(1) Manner in which the applicant intends to inform his or her employees of any environmental risk which may result from their work.

The purpose of this section is to outline the methodology that will be used to educate the mine's employees and contractors of any environmental risks associated with their work and the manner in which these risks must be dealt with so as to avoid pollution and minimize the degradation of the environment.

Once prospecting of the proposed area starts a copy of the Basic Assessment Report and Environmental Management Programme report will be handed to the site manager during the site establishment meeting. Issues such as topsoil handling, site clearance, fire principals and hazardous waste handling will be discussed. An induction meeting will be held with all the site workers to inform them of the Basic Rules of Conduct with regard to the environment. Please refer to **Error! Reference source not found.** for the Environmental Awareness Plan for the proposed prospecting right area.

The operations manager must ensure that he/she understands the EMPR document and its requirement and commitments. An Environmental Control Officer needs to check compliance of the prospecting activities to the management programmes described in the EMPR.

Training Needs

A training needs analysis will be performed through all levels of the organization including those within the administration, plant and prospecting worker sectors. Each of the categories / levels of the organization have different responsibilities and roles, accordingly different knowledge requirements are applicable. These are summarized in **Error! Reference source not found.** below.

After the training needs have been identified, it is the responsibility of the SHE Office to ensure that personnel attend the relevant identified training.

Training will also address the specific measures and actions as listed in the EMPR. This Environmental Awareness Plan (EAP) is intended to supplement the Safety, Health and Environmental (SHE) training and awareness requirements. Issues such as topsoil handling, site clearance, fire principals and waste handling will be discussed with the manager to ensure that he understands the goals as set out in the EMPR. An induction meeting will also be held with all the site workers to inform them of the basic steps towards environmental awareness with regard to the environment.

Rugron Exploration Co (Pty) Ltd

Table 29: Environmental Awareness Plan

OCCUPATION CATEGORY	ENVIRONMENTAL MANAGEMENT RESPONSIBILITY / ROLE	REQUIRED KNOWLEDGE AND INPUT	TRAINING REQUIRED	INTERVAL
	Managing the Social & Environmental Assessment & Management System	Understanding the purpose of the SEAMS and SHE Management System Knowledge of the significant impacts as described in the EIA/EMP during the various phases	General in-house, management training	Once off
Senior Management including Process Managers and Head of Department	(SEAMS), and the Safety, Health & Environmental (SHE) Management System	Knowledge of the commitments made in the EMP relevant to the various phases Setting and reviewing the mine's Environmental objectives Directing the SEAMS and SHE management system, and monitoring their progress Accessing the legal register and searching for details	Training on the legal register	Once off
	Managing the SEAMS and the SHE Management System	Emergency preparedness and response Understanding the purpose of the SEAMS and SHE Management System	General in-house, management training	Once off
Management Officer &	Monitoring and auditing	Knowledge of the significant impacts as described in the EIA/EMP during the various phases Knowledge of the commitments made in the EMP relevant to the various phases Directing the SEAMS and SHE management system, and monitoring their progress		
SHE	<u>1</u> 5	Current knowledge of South African regulatory requirements, best practice guidelines and applicable legislation Emergency preparedness and response	Training on the legal register	On going
Environmental Representative, Internal Auditor		Knowledge in spill management, stockpile management, discard management, water management and waste management Knowledge of the relevant Operational procedures, Emergency Response Plans and Incident reporting	Meetings and Talk Topics	Continuous
Environi Represe Internal		Knowledge of the SABS standards and other relevant legislation regarding the correct storage of chemicals	Training on the SABS standards and other legislation	Annual
ళ	Implementation and daily management of the SEAMS and the SHE Management	Knowledge of auditing techniques and report writing Understanding the purpose of the SEAMS and SHE Management System Knowledge of the relevant department's significant impacts as described in the EIA/EMP during	Auditor training General in-house, management training	Annual Once off
Managers ngineers	System	the construction and operational phases Actively implementing actions to achieve SEAMS Management Plans and Environmental Objectives.	Meetings and talk topics	Continuous
Ш		Knowledge in stockpile management, discard management, water management and waste management Knowledge of the relevant Operational procedures, Emergency Response Plans and Incident		
Section	Implementation and daily	reporting Knowledge in the correct storage of chemicals Understanding the purpose of the SEAMS and SHE Management System	General in-house, management training	Once off
Jineering	management of the SEAMS and the SHE Management System	Knowledge of the relevant department's significant impacts as described in the EIA/EMP during the construction and operational phases	gg	
sor Eng		Actively implementing actions to achieve SEAMS Management Plans and Environmental Objectives. Knowledge in spill management and waste management	Meetings and talk topics	Continuous
Engineering HOD & General Engineering Supervisor		Knowledge in spin management and waste management Knowledge of the relevant Operational procedures, Emergency Response Plans and Incident reporting Knowledge in the correct storage of chemicals		Continuous
Mine Captain & General Engineeri ng Superviso rs	Implementation and daily management of the SEAMS and the SHE Management System	Understanding the purpose of the SEAMS and SHE Management System Knowledge of the relevant department's significant impacts as described in the EIA/EMP during the construction and operational phases Actively implementing actions to achieve SEAMS Management Plans and Environmental Objectives.	General in-house, management training	Once off

OCCUPATION CATEGORY	ENVIRONMENTAL MANAGEMENT RESPONSIBILITY / ROLE	REQUIRED KNOWLEDGE AND INPUT	TRAINING REQUIRED	INTERVAL
		Knowledge in spill management and waste management Knowledge of the relevant Operational procedures, Emergency Response Plans and Incident reporting Knowledge in the correct storage and handling of chemicals Understanding the requirements for not polluting the environment	Meetings and talk topics	Continuous
Supervisors, Shift Boss & Forman	General Environmental Awareness and job specific impacts	Understanding the purpose of the SEAMS and SHE Management System Knowledge of the relevant department's significant impacts as described in the EIA/EMP during the construction and operational phases Knowledge of the relevant Operational procedures, Emergency Response Plans and Incident reporting Knowledge in spill management and waste management Understanding the requirements for not polluting the environment	General in-house, management training	Once off
Operators tradesper sons & Floor s s	General Environmental Awareness and job specific impacts	General Awareness of aim and purpose of the SEAMS and SHE Management System Understanding the SEAMS Management Plan relevant to their operations Understanding the requirements for not polluting the environment General understanding of the relevant Operational procedures, Emergency Response Plans and Incident reporting	Environmental Awareness Training	Annual
General Administr ation Staff	General Environmental Awareness and job specific impacts	General Awareness of aim and purpose of the SEAMS and SHE Management System Understanding the SEAMS Management Plan relevant to their operations Understanding the requirements for not polluting the environment General understanding of the relevant Operational procedures, Emergency Response Plans and Incident reporting	Environmental Awareness Training	Annual
Security	General Environmental Awareness and job specific impacts	General Awareness of aim and purpose of the SEAMS and SHE Management System Understanding the requirements for not polluting the environment General understanding of the relevant Operational procedures, Emergency Response Plans and Incident reporting	Environmental Awareness Training	Annual
or agement ding ess agers and d artment artment	Environmental Assessment & Management System (SEAMS),	Understanding the purpose of the SEAMS and SHE Management System Knowledge of the significant impacts as described in the BAR/EMP during the various phases Knowledge of the commitments made in the EMP relevant to the various phases Setting and reviewing the mine's Environmental objectives Directing the SEAMS and SHE management system, and monitoring their progress	General in-house, management training	Once off
Senior Managen Process Manager Head Departme	Management System	Accessing the legal register and searching for details Emergency preparedness and response	Training on the legal register	Once off
Management SHE Officer &	Managing the SEAMS and the SHE Management System Monitoring and auditing	Understanding the purpose of the SEAMS and SHE Management System Knowledge of the significant impacts as described in the EIA/EMP during the various phases Knowledge of the commitments made in the EMP relevant to the various phases Directing the SEAMS and SHE management system, and monitoring their progress	General in-house, management training	Once off
Mar SHE C		Current knowledge of South African regulatory requirements, best practice guidelines and applicable legislation Emergency preparedness and response	Training on the legal register	On going
Environmental Representative, Internal Auditor		Knowledge in spill management, stockpile management, discard management, water management and waste management Knowledge of the relevant Operational procedures, Emergency Response Plans and Incident reporting	Meetings and Talk Topics	Continuous
epres terna		Knowledge of the SABS standards and other relevant legislation regarding the correct storage of chemicals	Training on the SABS standards and other legislation	Annual
目 氏 戸		Knowledge of auditing techniques and report writing	Auditor training	Annual
Secti on Man ager s & Secti on Engi s s	Implementation and daily management of the SEAMS and the SHE Management System	Understanding the purpose of the SEAMS and SHE Management System Knowledge of the relevant department's significant impacts as described in the EIA/EMP during the construction and operational phases	General in-house, management training	Once off

OCCUPATION CATEGORY	ENVIRONMENTAL MANAGEMENT RESPONSIBILITY / ROLE	REQUIRED KNOWLEDGE AND INPUT	TRAINING REQUIRED	INTERVAL
		Actively implementing actions to achieve SEAMS Management Plans and Environmental Objectives. Knowledge in stockpile management, discard management, water management and waste management Knowledge of the relevant Operational procedures, Emergency Response Plans and Incident reporting Knowledge in the correct storage of chemicals	Meetings and talk topics	Continuous
Engineering HOD & General Engineering Supervisor	Implementation and daily management of the SEAMS and the SHE Management System	Understanding the purpose of the SEAMS and SHE Management System Knowledge of the relevant department's significant impacts as described in the EIA/EMP during the construction and operational phases Actively implementing actions to achieve SEAMS Management Plans and Environmental Objectives.	General in-house, management training	Once off
Engineeri General I Superviso		Knowledge in spill management and waste management Knowledge of the relevant Operational procedures, Emergency Response Plans and Incident reporting Knowledge in the correct storage of chemicals	Meetings and talk topics	Continuous
Mine Captain & General Engineering Supervisors	Implementation and daily management of the SEAMS and the SHE Management System	Understanding the purpose of the SEAMS and SHE Management System. Knowledge of the relevant department's significant impacts as described in the BAR/EMP during the construction and operational phases Actively implementing actions to achieve SEAMS Management Plans and Environmental	General in-house, management training	Once off
Mine Gen Supgi		Objectives.	Meetings and talk topics	Continuous
Supervisors, Shift Boss & Forman	General Environmental Awareness and job specific impacts	Knowledge in spill management and waste management Knowledge of the relevant Operational procedures, Emergency Response Plans and Incident reporting Knowledge in the correct storage and handling of chemicals Understanding the requirements for not polluting the environment	General in-house, management training	Once off
Operators tradesper sons & Floor s		General Awareness of aim and purpose of the SEAMS and SHE Management System Understanding the SEAMS Management Plan relevant to their operations Understanding the requirements for not polluting the environment	Environmental Awareness Training	Annual
General Administr ation Staff				
Security				

Specialized Skills

The Training Department in conjunction with the SHE Officer are responsible for ensuring job specific training for personnel performing tasks, which can cause significant environmental and social impacts (e.g. receipt of bulk hazardous chemicals/fuel, hazardous materials handling, responding to emergency situations etc.). The Prospecting Right Manager with the assistance of the SHE Officer must identify relevant personnel and training courses.

On the job training is an essential tool in environmental awareness. Employees must be given details of the expected environmental issues and concerns specifically related to their occupation. Employees must be trained on how to respond if an environmental problem or source of environmental pollution arises. The training will be on-going, and all new employees will be provided with the same standard of training as existing employees.

Review of Training Material

Effectiveness of the environmental management training will be done by the management through task observations and during internal and external audits.

All training material for presentation to personnel and contractors will be reviewed annually to ensure consistency with organizational requirements and best practice guidelines. In addition to this, annual monitoring reports, audit results and all incident reports will be reviewed, any short comings and non-compliancy will be highlighted and management measures incorporated or improved upon within the training material.

Records

Records from the implementation of this EAP will be kept and controlled in accordance with the SHE Management System Control of Records Procedure, which is required to be implemented so as to provide evidence of conformity and effective operation of the relevant requirements of the SHE management system.

(2) Manner in which risk will be dealt with in order to avoid pollution or the degradation of the environment.

The operations manager must ensure that he/she understands the EMPR document and its requirement and commitments before any prospecting takes place. An Environmental Control Officer needs to check compliance of the prospecting activity to the management programmes described in the EMPR.



EMERGENCY RESPONSE PLAN AND PROCEDURES

As part of its management tools, a mine must have an Emergency Response Plan. These plans will be disseminated to all employees and contractors in the event of an emergency. In the case of a medical accident or problem, the mine has first aid kits available at various points and an emergency room. A First Aid officer will be on duty at all times. In the event of an emergency the checklist of emergency response units must be consulted and the relevant units notified.

Communication is vital in an emergency and thus communication devices, such as mobile phones, two-way radios, pagers or telephones, must be placed around the mine. Should the emergency have the potential to affect the surrounding communities, they will be alerted via alarm signals or contacted in person.

Emergency services will be sourced from the nearest main town, Kuruman wherever possible. Contact details for the emergency services and local authorities are listed below; these will be displayed on site and made available to all employees and contractors.

Police Department (Severn):	053 731 2000
Police Station (Bathlaros):	053 774 1743
Ambulance:	053 721 1304
Fire Department:	053 712 1095
Hospital:	053 712 8100
Department of Water and Sanitation:	056 811 5834
Department of Mineral Resources:	053 807 1700
Department of Environment and Nature Conservation:	053 807 7300
Department of Roads and Public Works:	053 839 2100
Department of Economic Development and Tourism:	053839 4000
Department of Agriculture, land reform and rural development:	053 838 9100

The following list represents the basic steps towards environmental awareness, which all participants in this project must consider whilst carrying out their tasks.

Site Management

- Stay within boundaries of site do not enter adjacent properties;
- Keep tools and material properly stored;
- Smoke only in designated areas; and
- Use toilets provided report full or leaking toilets.

Water Management and Erosion

- Check that rainwater flows around work areas and are not contaminated;
- Report any erosion;
- Check that dirty water is kept from clean water;



- Do not swim in or drink from streams; and
- Any of the above actions will be included in the performance assessment report to the Department of Mineral Resources (DMR).

Flooding

There is potential for flooding during the rainy season. This could result in a large volume of water flowing downstream or accumulating in a water containment facility and could cause major damage to equipment and endanger the lives of employees on site. Procedures must be put in place to ensure that there is a quick response to flood events and damage is kept to a minimum.

The procedure for flooding is as follows:

- DWS's flood warning system will be reviewed annually;
- Mine management will be made aware of any such event so they can take appropriate action to ensure production losses are kept to a minimum;
- All contaminated water will be contained on site, as far as possible and discharges to the environment will only occur if absolutely necessary in an extreme flood event.
- Check that rainwater flows around work areas and are not contaminated;
- Report any erosion;
- Check that dirty water is kept from clean water; and
- Do not swim in or drink from streams or the quarry.

Waste Management

- Take care of your own waste;
- Keep waste separate into labelled containers report full bins;
- Place waste in containers and always close lid;
- Don't burn waste; and
- Pick-up any litter laying around.

Hazardous Waste Management (Petrol, Oil, Diesel, Grease)

Hydrocarbons such as diesel, petrol, and oil which are used as fuel for mine machinery which is kept on site, increases the possibility that spillage may occur. As this is a product mine there is also the possibility of a product spillage occurring. In the event of a spillage, procedures must be put into place to ensure that there are minimal impacts to the surrounding environment.

Diesel, engine oil and hydraulic oil are the most likely hydrocarbons identified during impact assessments that can result in an emergency situation.

The following procedure applies to a hydrocarbon spill:



- If any spills take place the contaminant together with the soil will be removed and placed in acceptable container to be removed with industrial waste to a recognised licence facility or licenced company.
- Bioremediation will be done on site to the satisfaction of DEA
- A spill clean-up kit is available at the storage yard
- All personnel will be trained n spill clean-up methodologies.
- Every precaution will be taken to prevent the spill from entering the surface water environment;
- In the event of a large spillage, adequate emergency equipment for spill containment or collection, such as additional supplies of booms and absorbent materials, will be made available and if required, a specialised clean-up crew will be called in to decontaminate the area. The soil will be removed and treated at a special soil rehabilitation facility;
- If the spill is larger than 100 litres the Department of Environmental Affairs and Tourism (DEAT) will be notified by fax and or phone within 24-hour of the event.
- Reasonable measures must be taken to stop the spread of hydrocarbons and secure the area to limit access;
- Dispatch necessary services;
- The incident must be reported to the Environmental coordinator immediately;
- The Environmental Coordinator will assess the situation from the information provided, and set up an investigation team or relevant personnel. Included in this team could be the Mine Manager, Chief Safety Officer, the employee who reported the incident and any individual responsible for the incident;
- When investigating the incident, priority must be given to safety;
- Once the situation has been assessed, the Environmental Coordinator must report back to the Mine Manager;
- The Mine Manager and the investigation team must make a decision on what measures can be taken to limit the damage caused by the incident, and if possible any remediation measures that can be taken;
- The source / reason of the spill or leak will be addressed immediately;
- Never mix general waste with hazardous waste;
- Use only sealed, non-leaking containers;
- Keep all containers closed and store only in approved areas;
- Always put drip trays under vehicles and machinery;
- Empty drip trays after rain;
- Stop leaks and spills, if safe;
- Keep spilled liquids moving away;
- Immediately report the spill to the site manager/supervision;
- Locate spill kit/supplies and use to clean-up, if safe;
- Place spill clean-up wastes in proper containers; and
- Label containers and move to approved storage area.

Breakdown of vehicles or equipment outside vehicle maintenance yard:

If any equipment of vehicles breaks down inside the pit or outside the storage yard the following emergency procedure will be followed:



- Drip pans will be placed at all point s where diesel, oil or any hydraulic fluid can rip and contaminate the oil;
- All efforts will be made to remove the vehicle or equipment to the storage area;
- If the vehicle or equipment cannot be removed the broken part will be drained of all fluid and the specific part remove to the service area;
- No repairs will be allowed to take place outside the maintenance yard or service area; and
- Any spills will be managed as described in the hydrocarbon section above.

Explosions

Explosions can occur in the plant and workshop areas when working with gas cylinders and chemicals. These could result in large numbers of employees being injured and requiring medical assistance.

The procedure to be followed is:

- Alternative evacuation routes will be devised, should a rock fall occur as a result of the explosion; and
- All relevant emergency response units must be notified and hospitals informed of incoming patients.

Discoveries:

- Stop work immediately;
- Notify site manager/supervisor; and
- Includes Archaeological finds, Cultural artefacts, Contaminated water, Pipes, Containers, Tanks and drums, Any buried structures.

Air Quality:

- Wear protection when working in very dusty areas;
- Implement dust control measures:
- Sweep paved roads;
- Water all roads and work areas;
- Minimize handling of material; and
- Obey speed limit and cover trucks.

Driving and Noise

- Use only approved access roads;
- Respect speed limits;
- Only use turn-around areas no crisscrossing through undisturbed areas;
- Avoid unnecessary loud noises; and
- Report or repair noisy vehicles.

Flora and Fauna

- Do not remove any plants or trees without approval of the site manager;
- Do not collect fire wood;



- Do not catch, kill, harm, sell or play with any animal, reptile, bird or amphibian on site;
- Report any animal trapped in the work area; and
- Do not set snares or raid nests for eggs or young.

Fire Management

Veld fires and fires resulting from other sources must be handled with extreme caution. Fire extinguishers will be placed around the mine.

The following procedures apply to fires:

- In the event of a fire an alarm will be activated to alert all employees and contractors;
- Identify the type of fire and the appropriate extinguishing material. For example, water for a grass fire, and mono ammonium phosphate based fire extinguisher for chemical and electrical fires;
- In the event of a small fire the fire extinguishers placed around the mine will be used to contain and extinguish the fire;
- In the event of a large fire, the fire department will be notified and must react timeously;
- All staff will receive training in response to a fire emergency on site;
- A Fire Protection Association will be set up with the mine and surrounding land owners to facilitate communication during fire events and assist in fighting fires, where necessary;
- Fire breaks has been established and will be maintained around the prospecting area for the duration of the project;
- If possible all surrounding drains, such as storm water drains need to be covered and or protected to prevent any contaminated water from entering the drains
- In case of a chemical or petroleum fire, run-off from the area will be contained as far as possible using the most appropriate measures e.g. spill absorbent cushions, sand or a physical barrier;
- Sontaminated run-off must be diverted into an oil sump, or cleaned up;
- All firefighting equipment will be inspected at least monthly to ensure that these are functioning;
- Do not light any fires on site, unless contained in a drum at demarcated area;
- Put cigarette butts in a rubbish bin;
- Do not smoke near gas, paints or petrol;
- Know the position of firefighting equipment;
- Report all fires; and
- Don't burn waste or vegetation.

In addition to the induction meeting to be held with the site employees to inform them of the basic steps towards environmental awareness, the operators of earth moving equipment should be informed of the following requirements:

- Prospecting within demarcated areas;
- No-go areas;
- Establishment of access roads;



- Handling of hazardous waste and their storage facilities;
- Handling of biodegradable and non-degradable waste;
- Vehicle maintenance;
- Mining methods to be followed;
- Handling and storing of topsoil;
- Capping of drill holes;
- Speed control in order to reduce dust;
- Emergency procedure awareness;
- Labourers must be informed of the following during "toolbox talks":
- Reporting of unusual observations to management (e.g. fossils, graves, etc.);
- Reporting of spills to management;
- Felling or damaging trees for firewood not allowed;
- Making fires not allowed;
- Hunting and killing of animals not allowed;
- Demarcated areas for mining;
- Establishing of access roads and erection of gates in fence lines;
- Toilet facilities and hygiene measures;
- Handling of waste;
- Vehicle maintenance and vehicle maintenance yard;
- Handling of topsoil; and
- Emergency procedures awareness.

g) Specific information required by the Competent Authority

(Among others, confirm that the financial provision will be reviewed annually)

The applicant undertakes to annually review and update the financial provision calculation, upon which it will be submitted to DMR for review and approved as being sufficient to cover the environmental liability at the time and for closure of the mine at that time.

Effectiveness of the environmental management training will be done by the management through task observations and during internal and external audits. All training material for presentation to personnel and contractors will be reviewed annually to ensure consistency with organizational requirements and best practice guidelines. In addition to this, annual monitoring reports, audit results and all incident reports will be reviewed, any short comings and non-compliancy will be highlighted and management measures incorporated or improved upon within the training material.



Х

Х

Х

2) Undertaking

The EAP herewith confirms

- a) the correctness of the information provided in the reports
- b) the inclusion of comments and inputs from stakeholders and I&AP's
- c) the inclusion of inputs and recommendations from the specialist reports where relevant, and

Х

d) that the information provided by the EAP to interested and affected parties and any response by the EAP to comments or inputs made by interested and affected parties are correctly reflected herein

Anti

Signature of the environmental assessment practitioner:

Greenmined Environmental

Name of Company:

31 July 2018

Date:



-END-

APPENDIX LIST

Appendix A	Regulation 2.2 Map
Appendix B	1:250 000 Мар
Appendix C	Prospecting Activities Map
Appendix D	Surrounding Land Use Map
Appendix E	Rehabilitation Plan
Appendix F	Geology Plan
Appendix G	Public Participation Documents
Appendix G1	Landowner Consent
Appendix G2	Comments and Response Report
Appendix G3	Proof of Consultation
Appendix H	Supporting Impact Assessment
Appendix I	Photographs of the site
Appendix J	CV and Experience Record of EAP



- Appendix KAlien Invasive Management PlanAppendix LFinancial ProvisionAppendix MSpecialist Reports
- Appendix N Environmental Awareness Plan

