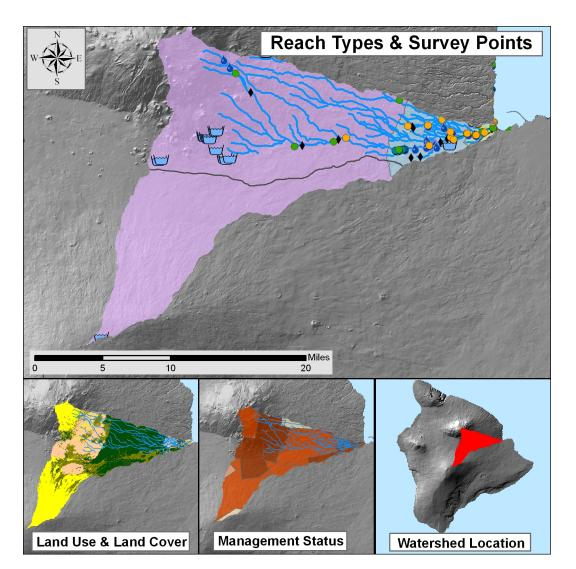
DAR Watershed Code: 82060



Wailuku River, Hawai'i

WATERSHED FEATURES

Wailuku River watershed occurs on the island of Hawai'i. The Hawaiian meaning of the name is "water [of] destruction". The area of the watershed is 252.2 square mi (653.2 square km), with maximum elevation of 13779 ft (4200 m). The watershed's DAR cluster code is not yet determined. The percent of the watershed in the different land use districts is as follows: 22.4% agricultural, 76.9% conservation, 0% rural, and 0.7% urban.

Land Stewardship: Percentage of the land in the watershed managed or controlled by the corresponding agency or entity. Note that this is not necessarily ownership.

<u>Military</u>	Federal	<u>State</u>	<u>OHA</u>	<u>County</u>	Nature Conservancy	Other Private
1.0	3.9	60.1	28.3	0.0	0.0	6.7

Land Management Status: Percentage of the watershed in the categories of biodiversity protection and management created by the Hawaii GAP program.

Permanent Biodiversity	Managed for Multiple	Protected but	
Protection	Uses	<u>Unmanaged</u>	Unprotected
3.9	1.2	56.0	38.9

Land Use: Areas of the various categories of land use. These data are based on NOAA C-CAP remote sensing project.

	Percent	<u>Square mi</u>	<u>Square km</u>
High Intensity Developed	0.1	0.17	0.43
Low Intensity Developed	0.2	0.54	1.39
Cultivated	0.2	0.57	1.48
Grassland	20.6	52.08	134.88
Scrub/Shrub	18.1	45.73	118.45
Evergreen Forest	31.8	80.24	207.83
Palustrine Forested	0.0	0.00	0.00
Palustrine Scrub/Shrub	0.0	0.06	0.16
Palustrine Emergent	0.0	0.00	0.00
Estuarine Forested	0.0	0.00	0.00
Bare Land	28.9	72.81	188.57
Unconsolidated Shoreline	0.0	0.00	0.00
Water	0.0	0.01	0.03
Unclassified	0.0	0.00	0.00

STREAM FEATURES

Wailuku River is a perennial stream. Total stream length is 196.1 mi (315.6 km). The terminal stream order is 4.

Reach Type Percentages: The percentage of the stream's channel length in each of the reach type categories.

<u>Estuary</u>	Lower	Middle	<u>Upper</u>	Headwaters
0.0	0.2	3.9	30.4	65.5

The following stream(s) occur in the watershed:							
Aale	'Āwehi	Hoʻokelekele	Kahoama	Kalohewahewa			
Kapehu	Kioho'ole	Kipi	Laualu	Mokupau			
Nakakauila	Nukupahu	Pakaluahine	Waiau	Wailuku			
Waipāhoehoe							

BIOTIC SAMPLING EFFORT

Biotic samples were gathered in the following year(s):						
1953	1966	1967	1977	1978	1979	1984
1994	1995	2001	2002	2003		

Distribution of Biotic Sampling: The number of survey locations that were sampled in the various reach types.

Survey type	<u>Estuary</u>	Lower	Middle	<u>Upper</u>	Headwaters
Damselfly Surveys	0	0	0	0	2
DAR Point Quadrat	0	0	0	36	0
HDFG	0	0	4	7	1
Published Report	2	0	3	1	4

BIOTA INFORMATION

Species List Native Species Native Species Crustaceans Amphipod sp. Insects Anax junius Atyoida bisulcata Anax sp. Copepod sp. Anax strenuus Ostracod sp. Campsicnemus tibialis Fish Awaous guamensis Chironomus hawaiiensis Gobiid sp. Dasyhelea hawaiiensis Sicyopterus stimpsoni Forcipomyia hardyi Snails Ferrissia sharpi Hyposmocoma sp. Neritina granosa Limonia hawaiiensis Worms Limonia jacobus Hirudinean sp. Oligochaete sp. Megalagrion blackburni Megalagrion calliphya Megalagrion hawaiiense Megalagrion sp. Microvelia vagans Paraliancalus metallicus Procanace sp. Rhantus pacificus Saldula exulans Saldula procellaris Scatella clavipes Scatella fluvialis Scatella oahuense Scatella williamsi Sigmatineurum englundi Telmatogeton sp. Tipulid sp. Introduced Species Introduced Species

ind oddood op		maoaaooa	opeolee
Amphibians	Rana catesbiana	Insects	Cheumatopsyche analis
Crustaceans	Hyalella azteca		Chironomid larvae
	Macrobrachium lar		Cricotopus bicinctus
	Procambarus clarkii		Enallagma civile
Fish	Poecilia reticulata		Hydroptila potosina
	Poeciliid sp.		Ischnura posita

Snails	<i>Cipangopaludina chinensis</i> Lymnaeid sp.
	Physid sp.
	Pseudosuccinea columella
Worms	Camallanus cotti

Limonia advena Trichoptera larvae

Species Size Data: Species size (inches) observed in DAR Point Quadrat Surveys.

Scientific Name	<u>Status</u>	Minimum Size	<u>Maximum Size</u>	Average Size
Rana catesbiana	Introduced	1.5	3	2.3
Atyoida bisulcata	Endemic	1	1.5	1.2
Megalagrion sp.	Endemic	0.38	0.5	0.5
Anax junius	Indigenous	1.5	1.5	1.5

Average Density: The densities (#/square yard) for species observed in DAR Point Quadrat Surveys averaged over all sample dates in each reach type.

<u>Status</u>	<u>Estuary</u>	Low	Mid	Upper Headwaters
Endemic				0.1
Endemic				0.34
Indigenous				0.05
Introduced				0.05
Introduced				0.1
	Endemic Endemic Indigenous Introduced	Endemic Endemic Indigenous Introduced	Endemic Endemic Indigenous Introduced	Endemic Endemic Indigenous Introduced

Species Distributions: Presence (P) of species in different stream reaches.

Scientific Name	<u>Status</u>	<u>Estuary</u> Lower	Middle	Upper H	leadwaters
Atyoida bisulcata	Endemic	Р	Р	Р	
Sicyopterus stimpsoni	Endemic	Р			
Anax strenuus	Endemic				Р
Campsicnemus tibialis	Endemic				Р
Chironomus hawaiiensis	Endemic	Р			Р
Dasyhelea hawaiiensis	Endemic			Р	
Forcipomyia hardyi	Endemic				Р
Hyposmocoma sp.	Endemic			Р	Р
Limonia hawaiiensis	Endemic				Р
Limonia jacobus	Endemic				Р
Megalagrion blackburni	Endemic			Р	Р
Megalagrion calliphya	Endemic			Р	Р
Megalagrion hawaiiense	Endemic			Р	Р
Megalagrion sp.	Endemic		Р	Р	Р
Microvelia vagans	Endemic			Р	Р
Paraliancalus metallicus	Endemic				Р

					,
Rhantus pacificus	Endemic				Р
Saldula exulans	Endemic				Ρ
Saldula procellaris	Endemic				Р
Scatella clavipes	Endemic			Р	
Scatella fluvialis	Endemic			Р	
Scatella oahuense	Endemic			Р	
Scatella williamsi	Endemic			Р	
Sigmatineurum englundi	Endemic			Р	
Ferrissia sharpi	Endemic				Р
Neritina granosa	Endemic	Р			
Amphipod sp.	Indigenous			Р	
Awaous guamensis	Indigenous		Ρ		
Gobiid sp.	Indigenous		Ρ	Р	
Anax junius	Indigenous		Р	Р	Р
Anax sp.	Indigenous		Ρ	Р	
Procanace sp.	Indigenous			Р	
Telmatogeton sp.	Indigenous		Ρ	Р	Ρ
Rana catesbiana	Introduced			Р	
Hyalella azteca	Introduced		Ρ		
Macrobrachium lar	Introduced		Ρ		
Procambarus clarkii	Introduced		Р	Р	
Poecilia reticulata	Introduced		Ρ		
Poeciliid sp.	Introduced		Ρ	Р	
Cheumatopsyche analis	Introduced	Р	Ρ	Р	Ρ
Chironomid larvae	Introduced		Ρ	Р	
Cricotopus bicinctus	Introduced			Р	Ρ
Enallagma civile	Introduced			Р	
Hydroptila potosina	Introduced			Р	
Ischnura posita	Introduced			Р	
Limonia advena	Introduced			Р	
Trichoptera larvae	Introduced		Р		
Lymnaeid sp.	Introduced	Р		Ρ	
Physid sp.	Introduced				Р
Pseudosuccinea columella	Introduced				Ρ
Pseudosuccinea columella	Introduced				Ρ

Wailuku River, Hawai'i

Copepod sp.	Undetermined	Р	Р	Ρ
Ostracod sp.	Undetermined		Р	Ρ
Tipulid sp.	Undetermined			Ρ
Hirudinean sp.	Undetermined		Р	Ρ
Oligochaete sp.	Undetermined	Р	Р	Ρ

HISTORIC RANKINGS

Historic Rankings: These are rankings of streams from historical studies. "Yes" means the stream was considered worthy of protection by that method. Some methods include non-biotic data in their determination. See Atlas Key for details.

Multi-Attribute Prioritization of Streams - Potential Heritage Streams (1998): No Hawaii Stream Assessment Rank (1990): Moderate

U.S. Fish and Wildlife Service High Quality Stream (1988): Yes

The Nature Conservancy- Priority Aquatic Sites (1985): No

National Park Service - Nationwide Rivers Inventory (1982): No

Current DAR Decision Rule Status: The following criteria are used by DAR to consider the biotic importance of streams. "Yes" means that watershed has that quality.

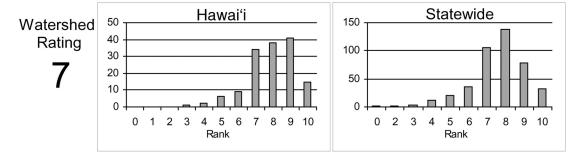
Native Insect Diversity	Native Macrofauna	Absence of Priority 1
> 19 spp.	Diversity > 5 spp.	Introduced
No	Yes	No
Abundance of Any	Presence of Candidate	Endangered Newcomb's
Native Species	Endangered Species	<u>Snail Habitat</u>
No	No	No

CURRENT WATERSHED AND STREAM RATINGS

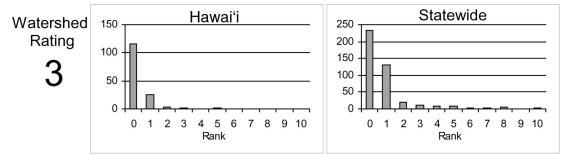
The current watershed and stream ratings are based on the data contained in the DAR Aquatic Surveys Database. The ratings provide the score for the individual watershed or stream, the distribution of ratings for that island, and the distribution of ratings statewide. This allows a better understanding of the meaning of a particular ranking and how it compares to other streams. The ratings are standardized to range from 0 to 10 (0 is lowest and 10 is highest rating) for each variable and the totals are also standardized so that the rating is not the average of each component rating. These ratings are subject to change as more data are entered into the DAR Aquatic Surveys Database and can be automatically recalculated as the data improve. In addition to the ratings, we have also provided an estimate of the confidence level of the ratings. This is called rating strength. The higher the rating strength the more likely the data and rankings represent the actual condition of the watershed, stream, and aquatic biota.

WATERSHED RATING: Wailuku River, Hawai'i

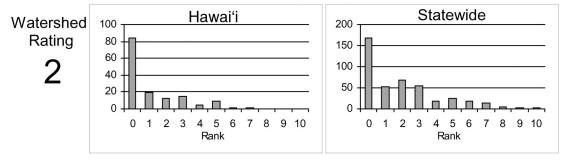
Land Cover Rating: Rating is based on a scoring sytem where in general forested lands score positively and developed lands score negatively.



<u>Shallow Waters Rating</u>: Rating is based on a combination of the extent of estuarine and shallow marine areas associated with the watershed and stream.

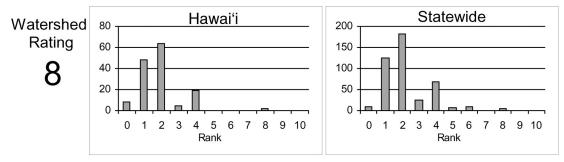


<u>Stewardship Rating</u>: Rating is based on a scoring system where higher levels of land and biodiversity protection within the watershed score positively.

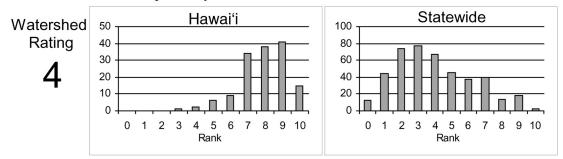


WATERSHED RATING (Cont): Wailuku River, Hawai'i

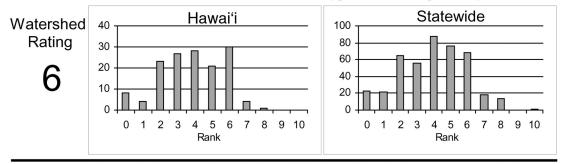
<u>Size Rating</u>: Rating is based on the watershed area and total stream length. Larger watersheds and streams score more positively.



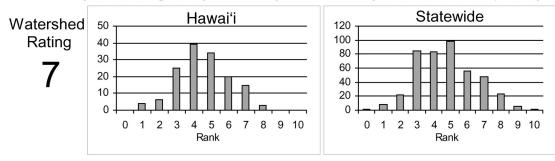
Wetness Rating: Rating is based on the average annual rainfall within the watershed. Higher rainfall totals score more positively.



<u>Reach Diversity Rating</u>: Rating is based on the types and amounts of different stream reaches available in the watershed. More area in different reach types score more positively.

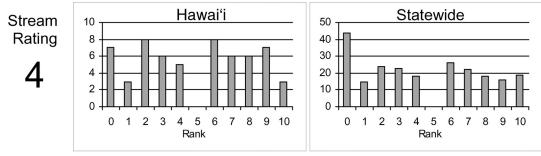


Total Watershed Rating: Rating is based on combination of <u>Land Cover Rating</u>, <u>Shallow</u> <u>Waters Rating</u>, <u>Stewardship Rating</u>, <u>Size Rating</u>, <u>Wetness Rating</u>, and <u>Reach Diversity Rating</u>.

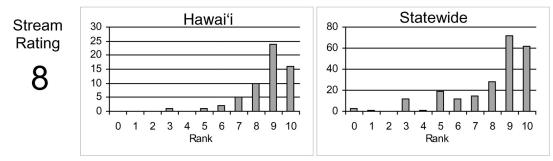


BIOLOGICAL RATING: Wailuku River, Hawai'i

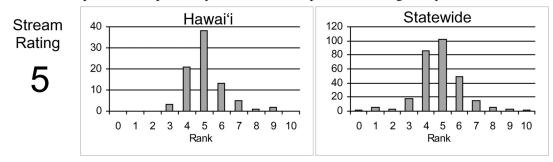
<u>Native Species Rating</u>: Rating is based on the number of native species observed in the watershed.



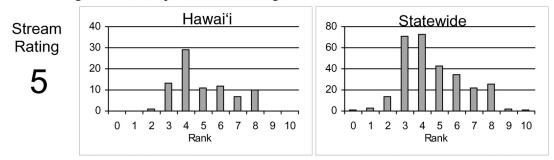
Introduced Genera Rating: Rating is based on the number of introduced genera observed in the watershed.



<u>All Species' Score Rating:</u> Rating is based on the Hawaii Stream Assessment scoring system where native species score positively and introduced species score negatively.

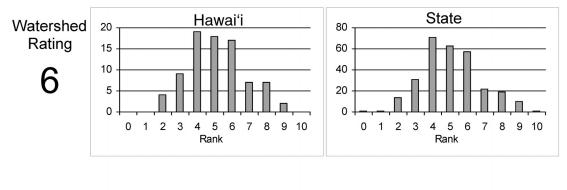


<u>Total Biological Rating</u>: Rating is the combination of the <u>Native Species Rating</u>, <u>Introduced</u> <u>Genera Rating</u>, and the <u>All Species' Score Rating</u>.



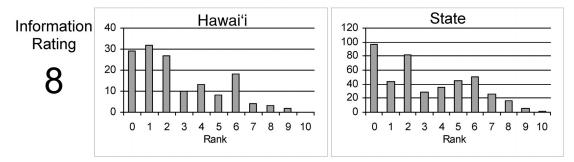
OVERALL RATING: Wailuku River, Hawai'i

Overall Rating: Rating is a combination of the <u>Total Watershed Rating</u> and the <u>Total Biological</u> <u>Rating</u>.



RATING STRENGTH: Wailuku River, Hawai'i

<u>Rating Strength</u>: Represents an estimate of the overall study effort in the stream and is a combination of the number of studies, number of different reaches surveyed, and the number of different survey types.



REFERENCES

1966. Shima, S.I. Limnological Survey for Introduction of Exotic Species of Fish.

- 1967. Shima, S.I. Limnological Survey for Introduction of Exotic Species of Fish.
- 1978. Chan, J.G. Some Aspects of a Shell Disease in the Hawaiian Freshwater Shrimp, Atya bisulcata (Randall). Proc. Second Conf. Nat. Sci., Hawaii Volcanoes National Park. 42-50.
- 1979. Hookano, B. and J.G. Chan. Morphological Anomalies of the Eye in the Hawaiian Freshwater Shrimp, Atya bisulcata. The Wasmann Journal of Biology. 37 (1 & 2). 40-47.

- 1986. Chan, J.G. Bacteria-Caused Mortality of Freshwater Shrimp ('opae-kala-'ole, Atyoida bisculcata) from the Island of Hawaii. Journal of the Hawaii Audubon Society, Vol. 46, 8.
- 1986. Yee, J.J.S. and C.J. Ewert. Biological, Morphological, and Chemical Characteristics of Wailuku River, Hawai'i. Water-Resources Investigations Report. 86-4043.
- 1993. Cowie, R.H. Identity, Distribution and Impacts of Introduced Ampullariidae and Viviparidae in the Hawaiian Islands. J. Med & Appl. Malacol., 5. 61-67.
- 1996. Font, W.F., Tate, D.C. and D.W. Llewellyn. Colonization of Native Hawaiian Stream Fishes by Helminth Parasites. Will Stream Restoration Benefit Freshwater, Estuarine, and Marine Fisheries? 94-111.
- 1997. Schoenfuss, H.L., Blanchard, T.A. and D.G.K. Kuamo'o. Metamorphosis in the Cranium of Postlarval Sicyopterus Stimpsoni, an Endemic Hawaiian Stream Goby. Micronesia (30) 1. 93-105.
- 2002. Englund, R.A. et al. Aquatic Organism Study for Koa Timber Commercial Harvest Operation, South Hilo District, County of Hawai'i. Final Report, Hawaii Biological Survey.
- 2003. Englund, R.A. et al. Systematic Inventory of Rare and Alien Aquatic Species in Selected O'ahu, Maui, and Hawai'i island Streams. Hawaii Biological Survey.
- 2006. Brasher, A.M.D., Lunton, C.D., Goodbred, S.L. and R.H. Wolff. Invasion Patterns Along Elevation and Urbanization Gradients in Hawaiian Streams. Transactions of the American Fisheries Society. 135. 1109-1129.
- 2006. Polhemus, D.A. Megalagrion Survey Notes in spreadsheet form.
- 2008. Hawai'i Division of Aquatic Resources. DAR Point Quadrat Survey Data from the DAR Aquatic Surveys Database.

Blank Page