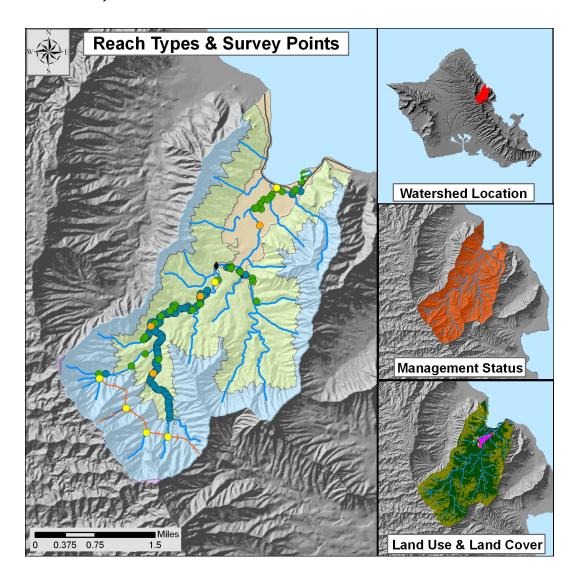
Kahana, Oʻahu



WATERSHED FEATURES

Kahana watershed occurs on the island of Oʻahu. The Hawaiian meaning of the name is "cutting". The area of the watershed is 8.5 square mi (22.1 square km), with maximum elevation of 2641 ft (805 m). The watershed's DAR cluster code is 4, meaning that the watershed is medium size, steep in the upper watershed, and with embayment. The percent of the watershed in the different land use districts is as follows: 0.9% agricultural, 98.2% conservation, 0% rural, and 0.9% urban.

Land Stewardship: Percentage of the land in the watershed managed or controlled by the corresponding agency or entity. Note that this is not necessarily ownership.

<u>Military</u>	<u>Federal</u>	<u>State</u>	<u>OHA</u>	<u>County</u>	Nature Conservancy	Other Private
0.1	0.0	94.4	0.0	3.0	0.0	2.5

Land Management Status: Percentage of the watershed in the categories of biodiversity protection and management created by the Hawaii GAP program.

Permanent Biodiversity	Managed for Multiple	Protected but	
<u>Protection</u>	<u>Uses</u>	<u>Unmanaged</u>	<u>Unprotected</u>
0.0	0.0	97.5	2.5

Land Use: Areas of the various categories of land use. These data are based on NOAA C-CAP remote sensing project.

	Percent	Square mi	Square km
High Intensity Developed	0.0	0.00	0.00
Low Intensity Developed	1.0	0.09	0.23
Cultivated	0.0	0.00	0.00
Grassland	0.7	0.06	0.14
Scrub/Shrub	40.3	3.44	8.91
Evergreen Forest	56.1	4.80	12.42
Palustrine Forested	0.0	0.00	0.00
Palustrine Scrub/Shrub	0.0	0.00	0.00
Palustrine Emergent	1.1	0.10	0.25
Estuarine Forested	0.0	0.00	0.00
Bare Land	0.1	0.01	0.03
Unconsolidated Shoreline	0.1	0.01	0.03
Water	0.5	0.04	0.10
Unclassified	0.0	0.00	0.00

STREAM FEATURES

Kahana is a perennial stream. Total stream length is 18.4 mi (29.7 km). The terminal stream order is 3.

Reach Type Percentages: The percentage of the stream's channel length in each of the reach type categories.

<u>Estuary</u>	Lower	Middle	<u>Upper</u>	<u>Headwaters</u>
4.2	0.0	70.7	25.2	0.0

The following stream(s) occur in the watershed:

Huilua fishpond Kahana Kāwā Keaniani Pu'upiei

BIOTIC SAMPLING EFFORT

Biotic samples were gathered in the following year(s):

1961	1969	1970	1980	1990	1995	2000
2002	2003	2006				

Distribution of Biotic Sampling: The number of survey locations that were sampled in the various reach types.

Survey type	<u>Estuary</u>	Lower	<u>Middle</u>	<u>Upper</u>	<u>Headwaters</u>
Damselfly Surveys	1	3	0	5	0
DAR Observation	0	0	2	0	0
DAR Point Quadrat	0	18	231	2	0
DAR Rapid BioAssessment	1	1	0	0	0
HDFG	0	1	3	0	0
Published Report	18	11	15	1	0

BIOTA INFORMATION

Species List				
Native Species	S	Native Species		
Crustaceans	Atyoida bisulcata Grapsus tenuicrustatus Macrobrachium grandimanus Macrobrachium sp. Metopograpsus thukuhar Palaemon debilis Palaemon pacificus Palaemon sp. Podophthalmus vigil Portunus sanguinolentus Thalamita crenata	Insects	Campsicnemus brevipes Dasyhelea hawaiiensis Limonia jacobus Megalagrion hawaiiense Megalagrion leptodemas Megalagrion nigrohamatum nigrolineatum Megalagrion sp. Microvelia vagans Saldula exulans Scatella cilipes	
Fish	Abudefduf abdominalis Abudefduf sordidus Acanthurus triostegus Acanthurus xanthopterus Albula sp. Arothron hispidus Atherinomorus insularum Awaous guamensis		Scatella clavipes Scatella oahuense Tipulid sp.	

Bothus pantherinus Carangid sp. Carangoides ferdau Caranx ignobilis Diodon holocanthus Diodon hystrix Eleotris sandwicensis Epinephelus sp. Fistularia commersonii Gobiid sp.

Bathygobius cocosensis

Bothus mancus

Kuhlia sandvicensis

Kuhlia xenura Lentipes concolor Mugil cephalus Mugilid sp.

Mulloidichthys flavolineatus Oxyurichthys lonchotus Parupeneus porphyreus

Saurida gracilis Seriola dumerili

Sicyopterus stimpsoni Sphyraena barracuda Stenogobius hawaiiensis

Synodus ulae

Tylosurus crocodilus

Snails Neritina granosa

Neritina vespertina

Worms Hirudinean sp.

Oligochaete sp.

Introduced Species

Fish

Introduced Species

Amphibians Bufo marinus Insects Buenoa pallipes

Ranid sp. Cheumatopsyche analis

Crustaceans Macrobrachium lar Chironomid larvae

Macrobrachium rosenbergii Cricotopus bicinctus Procambarus clarkii Crocothemis servilia

Scylla serrata Culex pervigilans
Clarias fuscus Hydroptila potosina

Gambusia affinis Ischnura ramburi Hypostomus watwata Orthemis ferruginea

Limia vittata Pantala flavescens
Lutjanus fulvus
Poecilia latipinna
Poecilia reticulata

Sarotherodon melanotheron

Tilapia sp.

unidentified poeciliid

Valamugil engeli

Poecilia sphenops

Xiphophorus helleri

Snails Lymnaeid sp.

Melania sp.

Melanoides tuberculata

Physid sp. Thiarid sp.

Worms Dugesia sp.

Species Size Data: Species size (inches) observed in DAR Point Quadrat Surveys.

Scientific Name	<u>Status</u>	Minimum Size	Maximum Size	Average Size
Ranid sp.	Introduced	2	2	2.0
Atyoida bisulcata	Endemic	1	2.5	1.4
Macrobrachium lar	Introduced	1	10	3.2
Kuhlia xenura	Endemic	2.5	4	3.2
Lentipes concolor	Endemic	3	3	3.0
Sicyopterus stimpsoni	Endemic	1.5	2.75	2.3
Stenogobius hawaiiensis	Endemic	3.25	4	3.8
Awaous guamensis	Indigenous	1	7.5	3.3
Gobiid sp.	Indigenous	1	1	1.0
Poecilia reticulata	Introduced	0.5	2	1.0
unidentified poeciliid	Introduced	1	1	1.0
Xiphophorus helleri	Introduced	1	4.25	1.8
Neritina granosa	Endemic	1.5	2	1.8

Average Density: The densities (#/square yard) for species observed in DAR Point Quadrat Surveys averaged over all sample dates in each reach type.

,	•			• •	
Scientific Name	<u>Status</u>	Estuary	<u>Low</u>	Mid	<u>Upper</u> <u>Headwaters</u>
Atyoida bisulcata	Endemic			0.11	0.06
Kuhlia xenura	Endemic			0.02	
Lentipes concolor	Endemic				0.03
Neritina granosa	Endemic			0.01	
Sicyopterus stimpsoni	Endemic			0.01	0.03
Stenogobius hawaiiensis	Endemic		0.24		
Awaous guamensis	Indigenous			0.06	0.22
Gobiid sp.	Indigenous			0.01	
Macrobrachium lar	Introduced		0.3	0.72	0.06
Poecilia reticulata	Introduced		2.04		
Ranid sp.	Introduced		0.18		
unidentified poeciliid	Introduced		0.06		
Xiphophorus helleri	Introduced		3.3	0.23	

Species Distributions: Presence (P) of species in different stream reaches.

Scientific Name	<u>Status</u>	<u>Estuary</u>	Lower	<u>Middle</u>	<u>Upper</u> <u>Headwaters</u>
Atyoida bisulcata	Endemic	Р	Р	Р	Р
Macrobrachium grandimanus	Endemic	Р	Р	Р	
Eleotris sandwicensis	Endemic	Р	Р	Р	
Kuhlia xenura	Endemic	Р	Р	Р	
Lentipes concolor	Endemic				Р
Oxyurichthys lonchotus	Endemic	Р			
Parupeneus porphyreus	Endemic	Р			

Kahana, Oʻahu

Sicyopterus stimpsoni	Endemic		Р	Р	Р
Stenogobius hawaiiensis	Endemic	Р	Р		
Campsicnemus brevipes	Endemic			Р	
Dasyhelea hawaiiensis	Endemic			Р	
Limonia jacobus	Endemic			Р	
Megalagrion hawaiiense	Endemic		Р	Р	Р
Megalagrion leptodemas	Endemic		Р		
Megalagrion nigrohamatum nigrolineatum	Endemic		Р		Р
Megalagrion sp.	Endemic		Р	Р	
Microvelia vagans	Endemic			Р	
Saldula exulans	Endemic			Р	
Scatella cilipes	Endemic			Р	
Scatella clavipes	Endemic			Р	
Scatella oahuense	Endemic			Р	
Neritina granosa	Endemic		Р	Р	
Neritina vespertina	Endemic		Р		
Grapsus tenuicrustatus	Indigenous	Р			
Metopograpsus thukuhar	Indigenous	Р	Р		
Palaemon debilis	Indigenous	Р	Р		
Palaemon pacificus	Indigenous	Р			
Podophthalmus vigil	Indigenous	Р			
Portunus sanguinolentus	Indigenous	Р			
Thalamita crenata	Indigenous	Р			
Abudefduf abdominalis	Indigenous	Р			
Abudefduf sordidus	Indigenous	Р			
Acanthurus triostegus	Indigenous	Р			
Acanthurus xanthopterus	Indigenous	Р			
Arothron hispidus	Indigenous	Р			
Awaous guamensis	Indigenous	Р	Р	Р	Р
Bathygobius cocosensis	Indigenous	Р			
Bothus mancus	Indigenous	Р			
Bothus pantherinus	Indigenous	Р			
Carangid sp.	Indigenous	Р	Р		
Carangoides ferdau	Indigenous	Р			
Caranx ignobilis	Indigenous	Р			

Diodon holocanthus	Indigenous	Р			
Diodon hystrix	Indigenous	Р			
Fistularia commersonii	Indigenous	Р			
Gobiid sp.	Indigenous		Р	Р	
Kuhlia sandvicensis	Indigenous	Р	Р		
Mugil cephalus	Indigenous	Р	Р		
Mugilid sp.	Indigenous	Р	Р		
Mulloidichthys flavolineatus	Indigenous	Р			
Saurida gracilis	Indigenous	Р			
Seriola dumerili	Indigenous	Р			
Sphyraena barracuda	Indigenous	Р	Р		
Synodus ulae	Indigenous	Р			
Bufo marinus	Introduced		Р		
Ranid sp.	Introduced		Р		
Macrobrachium lar	Introduced	Р	Р	Р	Р
Macrobrachium rosenbergii	Introduced	Р			
Procambarus clarkii	Introduced		Р		
Scylla serrata	Introduced	Р	Р		
Clarias fuscus	Introduced		Р	Р	
Gambusia affinis	Introduced		Р		
Limia vittata	Introduced	Р	Р		
Lutjanus fulvus	Introduced	Р			
Poecilia latipinna	Introduced	Р			
Poecilia reticulata	Introduced		Р	Р	
Sarotherodon melanotheron	Introduced	Р			
Tilapia sp.	Introduced	Р			
unidentified poeciliid	Introduced	Р	Р		
Valamugil engeli	Introduced	Р			
Xiphophorus helleri	Introduced	Р	Р	Р	
Buenoa pallipes	Introduced			Р	
Cheumatopsyche analis	Introduced		Р	Р	
Chironomid larvae	Introduced			Р	
Cricotopus bicinctus	Introduced			Р	
Crocothemis servilia	Introduced		Р		
Culex pervigilans	Introduced			Р	

Hydroptila potosina	Introduced			Р
Ischnura ramburi	Introduced			Р
Orthemis ferruginea	Introduced		Р	
Pantala flavescens	Introduced			Р
Melania sp.	Introduced		Р	Р
Physid sp.	Introduced		Р	Р
Palaemon sp.	Undetermined	Р		
Albula sp.	Undetermined	Р		
Epinephelus sp.	Undetermined	Р		
Tipulid sp.	Undetermined			Р
Hirudinean sp.	Undetermined		Р	Р
Oligochaete sp.	Undetermined		Р	Р
Macrobrachium sp.	Unknown		Р	

HISTORIC RANKINGS

Historic Rankings: These are rankings of streams from historical studies. "Yes" means the stream was considered worthy of protection by that method. Some methods include non-biotic data in their determination. See Atlas Key for details.

Multi-Attribute Prioritization of Streams - Potential Heritage Streams (1998): No Hawaii Stream Assessment Rank (1990): Outstanding U.S. Fish and Wildlife Service High Quality Stream (1988): No The Nature Conservancy- Priority Aquatic Sites (1985): No National Park Service - Nationwide Rivers Inventory (1982): No

Current DAR Decision Rule Status: The following criteria are used by DAR to consider the biotic importance of streams. "Yes" means that watershed has that quality.

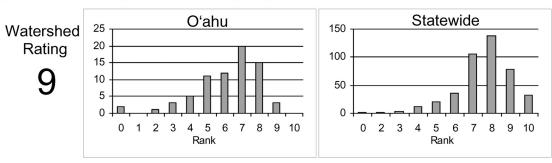
Native Insect Diversity > 19 spp.	Native Macrofauna <u>Diversity > 5 spp.</u>	Absence of Priority 1 <u>Introduced</u>
No	Yes	No
Abundance of Any Native Species	Presence of Candidate Endangered Species	Endangered Newcomb's <u>Snail Habitat</u>
No	Yes	No

CURRENT WATERSHED AND STREAM RATINGS

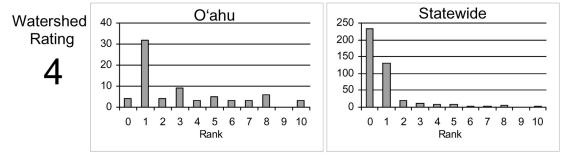
The current watershed and stream ratings are based on the data contained in the DAR Aquatic Surveys Database. The ratings provide the score for the individual watershed or stream, the distribution of ratings for that island, and the distribution of ratings statewide. This allows a better understanding of the meaning of a particular ranking and how it compares to other streams. The ratings are standardized to range from 0 to 10 (0 is lowest and 10 is highest rating) for each variable and the totals are also standardized so that the rating is not the average of each component rating. These ratings are subject to change as more data are entered into the DAR Aquatic Surveys Database and can be automatically recalculated as the data improve. In addition to the ratings, we have also provided an estimate of the confidence level of the ratings. This is called rating strength. The higher the rating strength the more likely the data and rankings represent the actual condition of the watershed, stream, and aquatic biota.

WATERSHED RATING: Kahana, Oʻahu

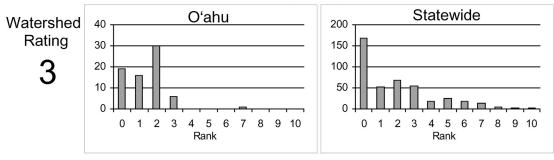
<u>Land Cover Rating</u>: Rating is based on a scoring system where in general forested lands score positively and developed lands score negatively.



<u>Shallow Waters Rating</u>: Rating is based on a combination of the extent of estuarine and shallow marine areas associated with the watershed and stream.



<u>Stewardship Rating</u>: Rating is based on a scoring system where higher levels of land and biodiversity protection within the watershed score positively.

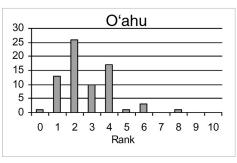


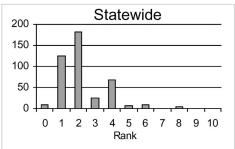
WATERSHED RATING (Cont): Kahana, Oʻahu

<u>Size Rating</u>: Rating is based on the watershed area and total stream length. Larger watersheds and streams score more positively.

Watershed Rating

4

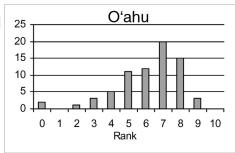


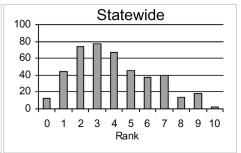


Wetness Rating: Rating is based on the average annual rainfall within the watershed. Higher rainfall totals score more positively.

Watershed Rating

5

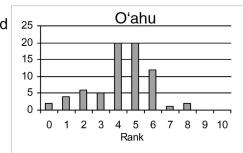


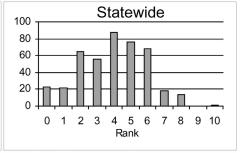


<u>Reach Diversity Rating</u>: Rating is based on the types and amounts of different stream reaches available in the watershed. More area in different reach types score more positively.

Watershed Rating

5

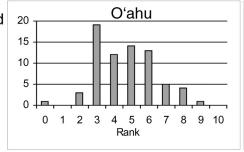


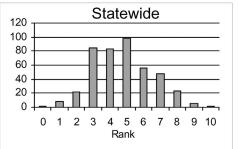


<u>Total Watershed Rating</u>: Rating is based on combination of <u>Land Cover Rating</u>, <u>Shallow Waters Rating</u>, <u>Stewardship Rating</u>, <u>Size Rating</u>, <u>Wetness Rating</u>, and <u>Reach Diversity Rating</u>.

Watershed Rating

7



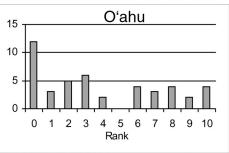


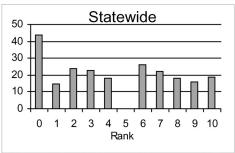
BIOLOGICAL RATING: Kahana, Oʻahu

<u>Native Species Rating</u>: Rating is based on the number of native species observed in the watershed.

Stream Rating

10

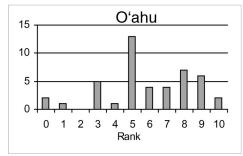


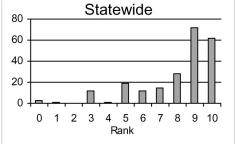


<u>Introduced Genera Rating</u>: Rating is based on the number of introduced genera observed in the watershed.

Stream Rating

1

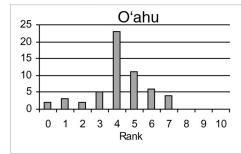


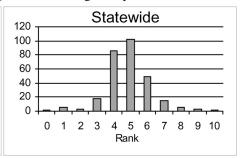


<u>All Species' Score Rating:</u> Rating is based on the Hawaii Stream Assessment scoring system where native species score positively and introduced species score negatively.

Stream Rating

7

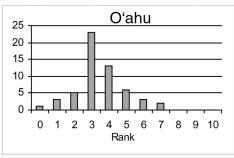


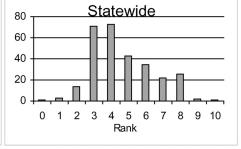


<u>Total Biological Rating</u>: Rating is the combination of the <u>Native Species Rating</u>, <u>Introduced Genera Rating</u>, and the <u>All Species' Score Rating</u>.

Stream Rating

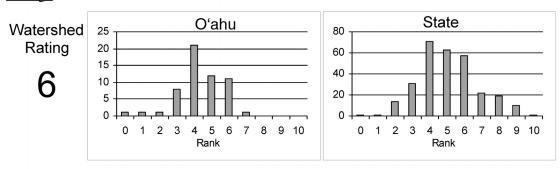
5





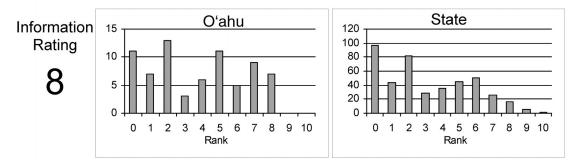
OVERALL RATING: Kahana, O'ahu

Overall Rating: Rating is a combination of the <u>Total Watershed Rating</u> and the <u>Total Biological Rating</u>.



RATING STRENGTH: Kahana, Oʻahu

<u>Rating Strength:</u> Represents an estimate of the overall study effort in the stream and is a combination of the number of studies, number of different reaches surveyed, and the number of different survey types.



REFERENCES

- 1961. Shima, S.I. Limnological Survey for Introduction of Exotic Species of Fish.
- 1972. Maciolek, J.A. Diadromous Macrofauna and the Kahana Stream-Estuary Ecosystem.
- 1980. Archer, K.M., A.S. Timbol and J.D. Parrish. Biological Survey of Kahana Stream System. Hawaii Cooperative Fishery Research Unit Technical Report 80-2. 1980.
- 1981. Maciolek, J.A. Consumer Trophic Relations in a Tropical Insular Estuary. Bulletin of Marine Science, 31 (3). 702-711.

- 1981. Maciolek, J.A. and A.S. Timbol. Environmental Features and Macrofauna of Kahana Estuary, Oʻahu, Hawaiʻi. Bulletin of Marine Science. 31 (3). 712-722.
- 1989. Kinzie III, R.A. Species Profiles: Life Histories and Environmental Requirements of Coastal Vertebrates and Invertebrates, Pacific Ocean Region, Report 3, Amphidromous Macrofauna of Island Streams. Technical Report EL-89-10.
- 1996. Tagawa, A.W. and G.R. Higashi. Management of a Database on the Occurrence, Abundance and Distribution of Native Freshwater Species. Job Progress Report.
- 2000. Tagawa, A.W. Management of a Database on the Occurrence, Abundance and Distribution of Native Freshwater Species. Job Progress Report.
- 2002. Englund, R.A. and D.J. Preston. Addendum to Non-insect Aquatic Invertebrate Surveys of Four Windward Oʻahu Stream Systems Impacted by the Waiāhole Ditch. Hawaii Biological Survey.
- 2002. Englund, R.A. and L.S. Godwin. Non-insect Aquatic Invertebrate Surveys of Four Windward Oʻahu Stream Systems Impacted by the Waiahole Ditch. Hawaii Biological Survey.
- 2002. McRae, M.G. and J.M. Fitzsimons. Downstream Migration of Newly Hatched Amphidromous Organisms in Hakipu'u, Waikane, Waiahole, and Kahana Streams, Island of O'ahu.
- 2003. Englund, R.A., Preston, D.J., Arakaki, K. and M.K.K. McShane. Aquatic Insect Surveys of Four Windward Oʻahu Stream Systems Impacted by Waiāhole Ditch. Final Report, Hawaiʻi Biological Survey.
- 2005. Fitzsimons, J.M., Parham, J.E., Benson, L.K., McRae, M.G. and R.T. Nishimoto. Biological Assessment of Kahana Stream, Island of O'ahu, Hawai'i: An Application of PABITRA Survey Methods. Pacific Science, Vol. 59, No. 2. 273-281.
- 2006. Polhemus, D.A. Maps of Damselfly Locations.
- 2006. Polhemus, D.A. Megalagrion Survey Notes in spreadsheet form.

- 2006. Poort, M.J., Whipps, C.M., Watral, V.G., Font, W.F., and M.L. Kent. Molecular Characterization of a Myobacterium Species in Non-Native Poeciliids in Hawai'i Using DNA Sequences. The Journal of Fish Diseases, Vol. 29. 181-185.
- 2008. Hawai'i Division of Aquatic Resources. DAR Point Quadrat Survey Data from the DAR Aquatic Surveys Database.
- 2008. Hawai'i Division of Aquatic Resources. Rapid Assessment Surveys in DAR Aquatic Surveys Database.