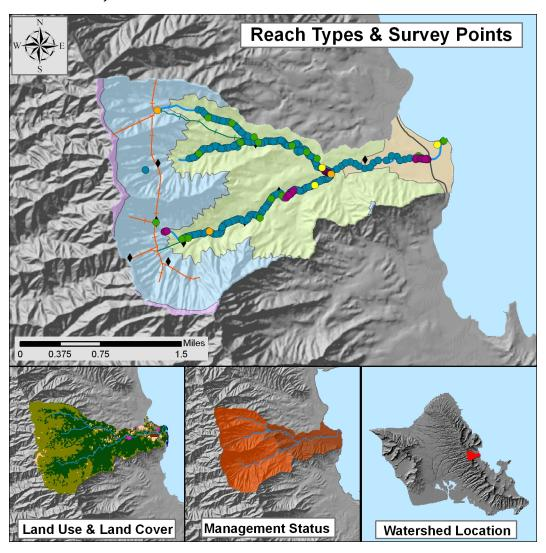
Waiāhole, Oʻahu



WATERSHED FEATURES

Waiāhole watershed occurs on the island of Oʻahu. The Hawaiian meaning of the name is "mature *āhole* (a fish) water". The area of the watershed is 4 square mi (10.4 square km), with maximum elevation of 2743 ft (836 m). The watershed's DAR cluster code is 4, meaning that the watershed is medium size, steep in the upper watershed, and with embayment. The percent of the watershed in the different land use districts is as follows: 19.7% agricultural, 78.7% conservation, 0% rural, and 1.5% urban.

Land Stewardship: Percentage of the land in the watershed managed or controlled by the corresponding agency or entity. Note that this is not necessarily ownership.

<u>Military</u>	<u>Federal</u>	<u>State</u>	<u>OHA</u>	County	Nature Conservancy	Other Private
0.0	0.2	47.3	0.0	23.7	0.0	28.8

Land Management Status: Percentage of the watershed in the categories of biodiversity protection and management created by the Hawaii GAP program.

Permanent Biodiversity	Managed for Multiple	Protected but	
<u>Protection</u>	<u>Uses</u>	<u>Unmanaged</u>	<u>Unprotected</u>
0.2	0.0	70.9	28.8

Land Use: Areas of the various categories of land use. These data are based on NOAA C-CAP remote sensing project.

	<u>Percent</u>	Square mi	Square km
High Intensity Developed	0.0	0.00	0.00
Low Intensity Developed	1.3	0.05	0.14
Cultivated	1.6	0.06	0.17
Grassland	2.7	0.11	0.28
Scrub/Shrub	43.8	1.75	4.54
Evergreen Forest	49.6	1.98	5.14
Palustrine Forested	0.0	0.00	0.00
Palustrine Scrub/Shrub	0.0	0.00	0.00
Palustrine Emergent	0.3	0.01	0.03
Estuarine Forested	0.0	0.00	0.00
Bare Land	0.1	0.00	0.01
Unconsolidated Shoreline	0.1	0.00	0.01
Water	0.5	0.02	0.05
Unclassified	0.0	0.00	0.00

STREAM FEATURES

Waiāhole is a perennial stream. Total stream length is 6.3 mi (10.1 km). The terminal stream order is 2.

Reach Type Percentages: The percentage of the stream's channel length in each of the reach type categories.

<u>Estuary</u>	Lower	Middle	<u>Upper</u>	<u>Headwaters</u>
0.0	20.5	77.4	2.0	0.0

The following stream(s) occur in the watershed:
Uwao Waiāhole Waianu

BIOTIC SAMPLING EFFORT

Biotic samples were gathered in the following year(s):

1961	1974	1990	1995	1999	2000	2002
2003						

Distribution of Biotic Sampling: The number of survey locations that were sampled in the various reach types.

Survey type	<u>Estuary</u>	Lower	<u>Middle</u>	<u>Upper</u>	<u>Headwaters</u>
Damselfly Surveys	0	1	2	0	0
DAR Point Quadrat	0	45	214	0	0
HDFG	0	0	2	1	0
Microhabitat Survey	0	49	17	0	0
Published Report	0	3	17	1	0

BIOTA INFORMATION

Species List

Native Species		Native Species		
Crustaceans	Atyoida bisulcata Macrobrachium sp. Metopograpsus thukuhar	Insects	Anax junius Campsicnemus brevipes Clunio vagans	
Fish	Awaous guamensis Eleotris sandwicensis Kuhlia xenura Lentipes concolor Mugil cephalus Sicyopterus stimpsoni Stenogobius hawaiiensis Snail sp.		Collembola sp. Dasyhelea hawaiiensis Dasyrhicnoessa insularis Empidid sp. Hemerodromia sp. Hydroptila sp. Hyposmocoma sp. Limonia jacobus	
Worms	Namalycastis sp. Oligochaete sp.		Limonia sp. Megalagrion hawaiiense Megalagrion oceanicum Megalagrion sp. Microvelia vagans Nesogonia blackburni Orthocladius sp. Procanace bifurcata Procanace williamsi Procanace wirthi Saldula exulans Scatella cilipes Scatella clavipes Scatella hawaiiensis Scatella oahuense Scatella sexnotata Thambemyia acrosticalis	

Corbicula fluminea

Macrobrachium lar

Procambarus clarkii

Introduced Species

Crustaceans Hyalella azteca

Clams

Insects

Introduced Species

Brachydeutera ibari

Canaceoides angulatus

Cheumatopsyche analis Cheumatopsyche pettiti

Fish	Clarias fuscus	Chironomid larvae
	Poecilia reticulata	Cricotopus bicinctus
	Poecilia sphenops	Dixa longistyla
	Poeciliid sp.	Hydroptila arctia
	Tilapia sp.	Hydroptila potosina
	unidentified poeciliid	Ischnura posita
	Xiphophorus helleri	Ischnura ramburi
	Xiphophorus sp.	Limonia advena
Snails	Helisoma sp.	Orthemis ferruginea
	Lymnaeid sp.	Pantala flavescens
	Melania sp.	Syntormon flexible
	Melanoides tuberculata	

Planorbella duryi
Pomacea canaliculata

Bothriocephalus acheilognathi

Camallanus cotti Dugesia sp.

Worms

Species Size Data: Species size (inches) observed in DAR Point Quadrat Surveys.

Scientific Name	<u>Status</u>	Minimum Size	Maximum Size	Average Size
Corbicula fluminea	Introduced	0.25	0.5	0.3
Atyoida bisulcata	Endemic	0.5	2.5	1.3
Macrobrachium lar	Introduced	1	7	4.2
Macrobrachium sp.	Unknown	0.38	0.75	0.5
Eleotris sandwicensis	Endemic	1.75	6	4.4
Kuhlia xenura	Endemic	1	5	2.7
Sicyopterus stimpsoni	Endemic	4	4	4.0
Stenogobius hawaiiensis	Endemic	1.5	4	2.4
Awaous guamensis	Indigenous	0.75	7.5	3.7
Mugil cephalus	Indigenous	3	10	7.4
Clarias fuscus	Introduced	6	6	6.0
Poecilia reticulata	Introduced	0.5	2	1.0
Poecilia sphenops	Introduced	0.25	4	1.2
Poeciliid sp.	Introduced	0.25	1.5	1.1
Xiphophorus helleri	Introduced	0.5	4	1.8
Pomacea canaliculata	Introduced	0.13	0.75	0.4

Average Density: The densities (#/square yard) for species observed in DAR Point Quadrat Surveys averaged over all sample dates in each reach type.

Scientific Name	<u>Status</u>	<u>Estuary</u>	Low	Mid	<u>Upper</u>	<u>Headwaters</u>
Atyoida bisulcata	Endemic			2.16		
Eleotris sandwicensis	Endemic		0.05			
Kuhlia xenura	Endemic		0.45	0.25		
Stenogobius hawaiiensis	Endemic		0.05			
Awaous guamensis	Indigenous		0.1	0.25		
Mugil cephalus	Indigenous		0.15			

Clarias fuscus	Introduced		0.02
Corbicula fluminea	Introduced	0.15	0.05
Helisoma sp.	Introduced		0.09
Macrobrachium lar	Introduced	0.1	0.46
Melania sp.	Introduced	0.05	0.19
Poecilia reticulata	Introduced		0.76
Poecilia sphenops	Introduced		0.58
Pomacea canaliculata	Introduced	0.05	0.09
Xiphophorus helleri	Introduced	0.45	2.97
Macrobrachium sp.	Unknown	0.3	

Species Distributions: Presence (P) of species in different stream reaches.

Scientific Name	<u>Status</u>	Estuary	Lower	<u>Middle</u>	Upper Headwaters
Atyoida bisulcata	Endemic			Р	Р
Eleotris sandwicensis	Endemic		Р		
Kuhlia xenura	Endemic		Р	Р	
Sicyopterus stimpsoni	Endemic		Р		
Stenogobius hawaiiensis	Endemic		Р		
Campsicnemus brevipes	Endemic			Р	
Clunio vagans	Endemic				Р
Dasyhelea hawaiiensis	Endemic			Р	
Hyposmocoma sp.	Endemic			Р	Р
Limonia jacobus	Endemic			Р	Р
Megalagrion hawaiiense	Endemic				Р
Megalagrion oceanicum	Endemic			Р	
Megalagrion sp.	Endemic			Р	Р
Microvelia vagans	Endemic			Р	
Nesogonia blackburni	Endemic			Р	
Orthocladius sp.	Endemic		Р		
Procanace bifurcata	Endemic			Р	
Procanace williamsi	Endemic		Р		
Procanace wirthi	Endemic			Р	Р
Saldula exulans	Endemic			Р	Р
Scatella cilipes	Endemic			Р	
Scatella clavipes	Endemic			Р	
Scatella hawaiiensis	Endemic			Р	
Scatella oahuense	Endemic			Р	Р

Thambemyia acrosticalis	Endemic	Р		
Metopograpsus thukuhar	Indigenous		Р	
Awaous guamensis	Indigenous	Р	Р	
Mugil cephalus	Indigenous	Р		
Anax junius	Indigenous		Р	
Dasyrhicnoessa insularis	Indigenous	Р	Р	
Limonia sp.	Indigenous		Р	
Scatella sexnotata	Indigenous	Р		
Namalycastis sp.	Indigenous		Р	
Corbicula fluminea	Introduced	Р	Р	
Hyalella azteca	Introduced		Р	
Macrobrachium lar	Introduced	Р	Р	
Procambarus clarkii	Introduced		Р	Р
Clarias fuscus	Introduced		Р	
Poecilia reticulata	Introduced	Р	Р	Р
Poecilia sphenops	Introduced		Р	
Poeciliid sp.	Introduced	Р		
Xiphophorus helleri	Introduced	Р	Р	Р
Xiphophorus sp.	Introduced		Р	
Brachydeutera ibari	Introduced		Р	
Canaceoides angulatus	Introduced	Р		Р
Cheumatopsyche analis	Introduced	Р	Р	Ρ
Chironomid larvae	Introduced	Р		
Cricotopus bicinctus	Introduced	Р	Р	
Hydroptila potosina	Introduced		Р	
Ischnura posita	Introduced		Р	
Ischnura ramburi	Introduced	Р	Р	
Limonia advena	Introduced		Р	
Orthemis ferruginea	Introduced		Р	
Pantala flavescens	Introduced		Р	
Syntormon flexible	Introduced	Р		
Helisoma sp.	Introduced		Р	
Lymnaeid sp.	Introduced		Р	
Melania sp.	Introduced	Р	Р	
Melanoides tuberculata	Introduced		Р	

Planorbella duryi	Introduced		Р
Pomacea canaliculata	Introduced	Р	Р
Dugesia sp.	Introduced		Р
Empidid sp.	Undetermined		Р
Hydroptila sp.	Undetermined		Р
Snail sp.	Undetermined		Р
Oligochaete sp.	Undetermined		Р
Macrobrachium sp.	Unknown	Р	Р

HISTORIC RANKINGS

Historic Rankings: These are rankings of streams from historical studies. "Yes" means the stream was considered worthy of protection by that method. Some methods include non-biotic data in their determination. See Atlas Key for details.

Multi-Attribute Prioritization of Streams - Potential Heritage Streams (1998): No Hawaii Stream Assessment Rank (1990): Moderate U.S. Fish and Wildlife Service High Quality Stream (1988): No The Nature Conservancy- Priority Aquatic Sites (1985): No

National Park Service - Nationwide Rivers Inventory (1982): No

Current DAR Decision Rule Status: The following criteria are used by DAR to consider the biotic importance of streams. "Yes" means that watershed has that quality.

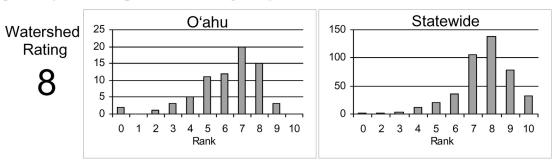
Native Insect Diversity > 19 spp.	Native Macrofauna <u>Diversity > 5 spp.</u>	Absence of Priority 1 Introduced
Yes	Yes	No
Abundance of Any Native Species	Presence of Candidate Endangered Species	Endangered Newcomb's <u>Snail Habitat</u>
Yes	Yes	No

CURRENT WATERSHED AND STREAM RATINGS

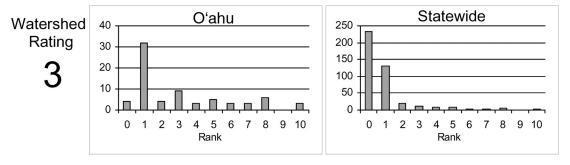
The current watershed and stream ratings are based on the data contained in the DAR Aquatic Surveys Database. The ratings provide the score for the individual watershed or stream, the distribution of ratings for that island, and the distribution of ratings statewide. This allows a better understanding of the meaning of a particular ranking and how it compares to other streams. The ratings are standardized to range from 0 to 10 (0 is lowest and 10 is highest rating) for each variable and the totals are also standardized so that the rating is not the average of each component rating. These ratings are subject to change as more data are entered into the DAR Aquatic Surveys Database and can be automatically recalculated as the data improve. In addition to the ratings, we have also provided an estimate of the confidence level of the ratings. This is called rating strength. The higher the rating strength the more likely the data and rankings represent the actual condition of the watershed, stream, and aquatic biota.

WATERSHED RATING: Waiāhole, Oʻahu

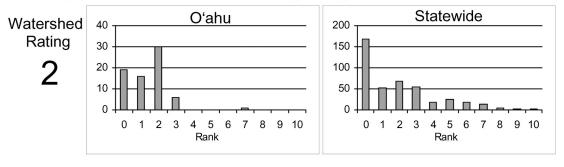
<u>Land Cover Rating</u>: Rating is based on a scoring sytem where in general forested lands score positively and developed lands score negatively.



<u>Shallow Waters Rating</u>: Rating is based on a combination of the extent of estuarine and shallow marine areas associated with the watershed and stream.



<u>Stewardship Rating</u>: Rating is based on a scoring system where higher levels of land and biodiversity protection within the watershed score positively.

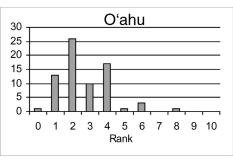


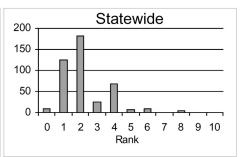
WATERSHED RATING (Cont): Waiāhole, Oʻahu

<u>Size Rating</u>: Rating is based on the watershed area and total stream length. Larger watersheds and streams score more positively.

Watershed Rating

2

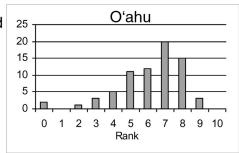


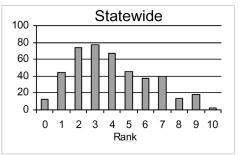


<u>Wetness Rating</u>: Rating is based on the average annual rainfall within the watershed. Higher rainfall totals score more positively.

Watershed Rating

5

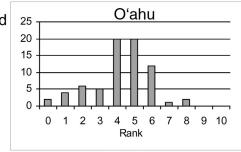


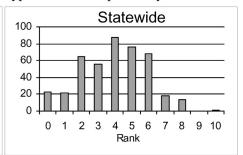


<u>Reach Diversity Rating</u>: Rating is based on the types and amounts of different stream reaches available in the watershed. More area in different reach types score more positively.

Watershed Rating

4

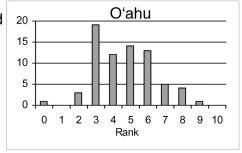


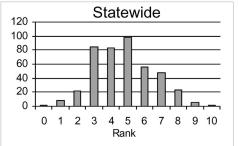


<u>Total Watershed Rating</u>: Rating is based on combination of <u>Land Cover Rating</u>, <u>Shallow Waters Rating</u>, <u>Stewardship Rating</u>, <u>Size Rating</u>, <u>Wetness Rating</u>, and <u>Reach Diversity Rating</u>.

Watershed Rating

6



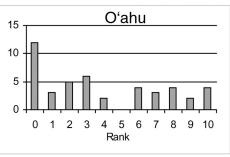


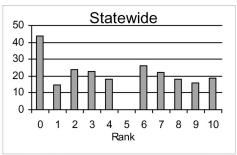
BIOLOGICAL RATING: Waiāhole, O'ahu

<u>Native Species Rating</u>: Rating is based on the number of native species observed in the watershed.

Stream Rating

8

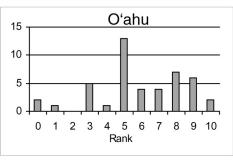


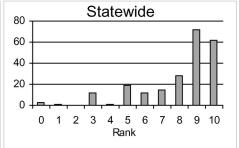


<u>Introduced Genera Rating</u>: Rating is based on the number of introduced genera observed in the watershed.

Stream Rating

5

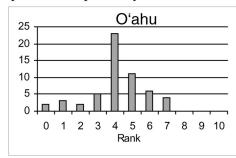


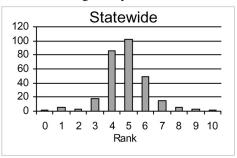


<u>All Species' Score Rating:</u> Rating is based on the Hawaii Stream Assessment scoring system where native species score positively and introduced species score negatively.

Stream Rating

4

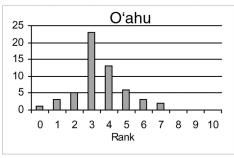


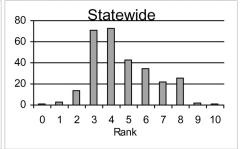


<u>Total Biological Rating</u>: Rating is the combination of the <u>Native Species Rating</u>, <u>Introduced Genera Rating</u>, and the <u>All Species' Score Rating</u>.

Stream Rating

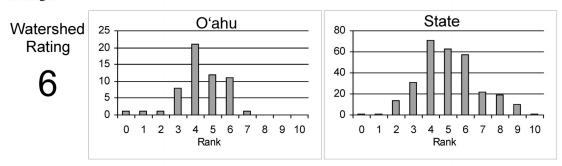
5





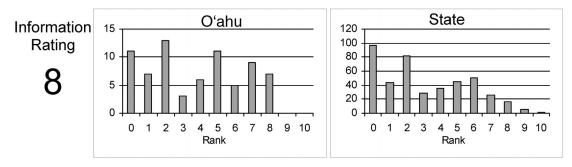
OVERALL RATING: Waiāhole, Oʻahu

Overall Rating: Rating is a combination of the <u>Total Watershed Rating</u> and the <u>Total Biological</u> Rating.



RATING STRENGTH: Waiāhole, O'ahu

<u>Rating Strength:</u> Represents an estimate of the overall study effort in the stream and is a combination of the number of studies, number of different reaches surveyed, and the number of different survey types.



REFERENCES

- 1961. Shima, S.I. Limnological Survey for Introduction of Exotic Species of Fish.
- 1995. Hawai'i Division of Aquatic Resources. Waiahole Stream status report.
- 1996. Cox, E.F. and P.L. Jokiel. Assessment of Environmental Impacts of Increases Flow from Waiahole Stream on Nearshore Coral Reefs in Kāne'ohe Bay. Will Stream Restoration Benefit Freshwater, Estuarine, and Marine Fisheries? 57-67.
- 1996. Tagawa, A.W. and G.R. Higashi. Management of a Database on the Occurrence, Abundance and Distribution of Native Freshwater Species. Job Progress Report.

- 2000. Tagawa, A.W. Management of a Database on the Occurrence, Abundance and Distribution of Native Freshwater Species. Job Progress Report.
- 2002. Englund, R.A. and D.J. Preston. Addendum to Non-insect Aquatic Invertebrate Surveys of Four Windward O'ahu Stream Systems Impacted by the Waiāhole Ditch. Hawaii Biological Survey.
- 2002. Englund, R.A. and L.S. Godwin. Non-insect Aquatic Invertebrate Surveys of Four Windward Oʻahu Stream Systems Impacted by the Waiahole Ditch. Hawaii Biological Survey.
- 2002. McRae, M.G. and J.M. Fitzsimons. Downstream Migration of Newly Hatched Amphidromous Organisms in Hakipu'u, Waikane, Waiahole, and Kahana Streams, Island of O'ahu.
- 2002. Parham, J.E. Microhabitat Surveys from Dissertation Spatial Models of Hawaiian Streams and Stream Fishes.
- 2003. Englund, R.A. et al. Systematic Inventory of Rare and Alien Aquatic Species in Selected O'ahu, Maui, and Hawai'i island Streams. Hawaii Biological Survey.
- 2003. Englund, R.A., Preston, D.J. and K. Arakaki. Kane ohe Bay, O ahu Stream Estuary Study. Hawaii Biological Survey.
- 2003. Englund, R.A., Preston, D.J., Arakaki, K. and M.K.K. McShane. Aquatic Insect Surveys of Four Windward Oʻahu Stream Systems Impacted by Waiāhole Ditch. Final Report, Hawaiʻi Biological Survey.
- 2003. Vincent, A.G. and W.F. Font. Host Specificity and Population Structure of Two Exotic Helminths, Camallanus Cotti (Nematoda) and Bothriocephalus Acheilognathi (Cestoda), Parasitizing Exotic Fishes in Waianu Stream, Oʻahu, Hawaiʻi. The Journal of Parasitology, Vol. 83, No. 3. 540-544.
- 2004. Brasher, A.M, Wolff, R., and C. Luton. Associations Among Land Use, Habitat Characteristics, and Invertebrate community Structure in Nine Streams on the Island of Oʻahu, Hawaiʻi, 1999-2001.
- 2005. Luton, C.D., Brasher, A.M.D., Durkin, C.D. and P. Little. Larval drift of amphidromous shrimps and gobies on the island of Oʻahu, Hawaiʻi. Micronesia 38 (1). 1-16.

- 2006. Brasher, A.M.D., Lunton, C.D., Goodbred, S.L. and R.H. Wolff. Invasion Patterns Along Elevation and Urbanization Gradients in Hawaiian Streams. Transactions of the American Fisheries Society. 135. 1109-1129.
- 2006. Polhemus, D.A. Maps of Damselfly Locations.
- 2006. Polhemus, D.A. Megalagrion Survey Notes in spreadsheet form.
- 2008. Hawai'i Division of Aquatic Resources. DAR Point Quadrat Survey Data from the DAR Aquatic Surveys Database.

Blank Page