Databasing workflows for 3D objects in trays and drawers, fluid-preserved invertebrates, and microscopic slides

When streamlined data entry slows to a crawl

Paul Valentich-Scott

Santa Barbara Museum of Natural History

What do we have??



- Historic "odd-lot" collections of invertebrates
 - Little expeditionary material
- Specimens in vials, boxes and jars
- Few field catalogues or notes
- Approximately 10% of the collection currently digitized in Specify

What do we have??



- Over 3,400 invertebrate type lots
- Over 500,000 mollusk lots (wet and dry)
 - Global repository for bivalves, cephalopods, chitons and gastropods
- Over 150,000 wet lots in jars
- Internationally significant collections
 - Cnidaria, Bryozoa, Brachiopoda, Foraminifera

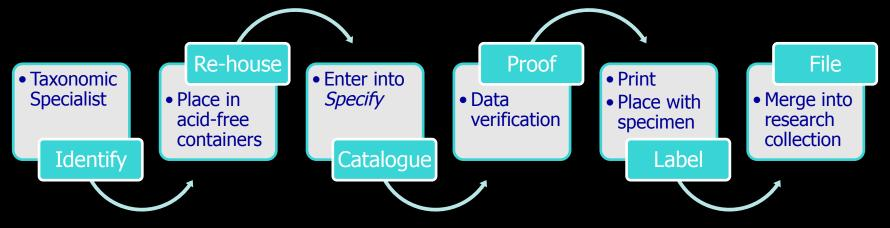
How does it arrive?



Our current curation workflow

Start with uncurated incoming specimens





About 5 minutes per lot to process











































Numeric catalogues

	*80000	<u>36nus nux</u> Broderip, 1833 Playa Caracol, Near Bahia San Carlos, Sonora, Leg. & Det. Faye B. Howard. March 1966	Mexico.	Tesora	K-921 Exped.
	730001	Conus princeps Linnaeus, 1858 Playa Carecol, near Bahia San Carlos, Sonora, Leg. & Det. Faye B. Howard. March 1966	Mexico.	Tesora	K-922; Expedition.
	30002	Conus brunneus Wood, 1828 Playa Caracol, near Bahia San Carlos, Sonora, Leg. & Det. Faye B. Howard. March 1966	Mexico.	Tesera	K-917 Expedition
	8 0003	Mitra tristis Broderip, 1836 Playa Caracol, near Bahia San Carlos, Sonora, Leg. & Det. Faye B. Howard March 1966	Mexico.	Tesota	K-656 Expedition.
	3 000 4	Mitra solitaria C. B. Adams, 1858 Flaya Caracol, near Bahia San Carlos, Sonora, Leg. & Det. Faye B. Howard	Mexico.	Tesora	K-646 Expedition
	30005	Turbo fluctuosus Wood, 1828 Playa Caracol, near Bahia San C rlos, Sonora, Leg. & Det. Faye B. Howard. Mafch 1966	Mexico.	Tesora	K-64 Expedition.
ŀ	30006	Modulus cerodes (## B. Adams, 1851) Flaya Caracol, near Bahla San Carlos, Sonora, Leg. & Det. Faye B. Howard . March 1966	Mexico.	Tesora	K-196 Expedition.
	38667	Vermicularia pellucida eburnea (Reeve, 1842) Playa Caracol, near Bahia San Carlos, Sonora, Leg. & Det. Faye B. Howard. March 1966	Mexico.	Tesora	K-189a Expedition.
	39008	Trivia solandri (Sowerby, 1832) Playa Caracol, near Bahia San Carlos, Sonora, Leg. & Det. Faye B. Howard. March 1966	Mexico,	Tesora	K-299 Expedition
	30009	<u>Crassispira nymphia</u> Pilsbry & Lowe, 1932 Playa Caracol, near Bahia San Carlos, Sonora, Leg. & Det. Faye B. Howard. March 1966	Mexico.	Tesora	K-822 Expedition.
	30010	Haminoea strongi Baker & Hannaa, 1927 Playa Caracol, near Bahla San Carlos, Sonora, Leg. & Det. Faye B. Howard. March 1966	Mexico.	Tesora	K-986 Expedition
	30011	Thais biserialis (Blainville, 1832) Playa Caracol, near Bahia San Carlos, Sonora,	Mexico:	Tesora	K-398 Expedition.

Wednesday, January 13, 1909

	10	, , , , , , , , , , , , , , , , , , , ,	
)	5251.	Brachypodalla maulaccygni W.F. Chiph Bratypes Swan!	d., Caribean
,	2252.	thatus lamin eferus Ancey) later. Tecobina & Chique	highe,
#	5253.		
ر.		(Mildy.) Malagos, Davas	Mindanao,
) 5254.	Camaena tailli (2/1/1)	in. L. Woud)
3		Camaena trailli (Pfeinfer) Palawan, P.1.	(Weber)
-2	5255.	for Desi W. F. Claff Paratyles Bacuit,	c)
2	5256		()
Υ.	5257.		(")
//	5258,	" mnochroa palawcer ensis Bertch "	(")
(رو	5259.	" "	
7	5260.	" " " " " " " " " " " " " " " " " " " "	()
*	5261.	" campanula (Pfr.) Bintum, Bueurny	
3	5262.	bintuanancio Heid.	٠, ١٠١. (١٠٠٠)
,	5263. C	Cochleatyla (Helicasta f.) Labour	
77	5264.	Cochlotyla (Helicatyla) palawanensis Darkeh Palawan	
-)	5265.		()
ز		Dxu-9-1-10 1 1	()7
)	5267.	Exystyla floridenais 5%. Chaholoshee Kay,	Fla. (Brooks)
,	5268. L)	" (}
-)	5269.	ignus crenatus septentionalis Pils, E.of Ft. Landerdal	, " (Drooks) Des
)		" fasciatus (Miller) Letw. S. Francisco de Parla & G	torra, Cuba (Barbit.
١.	5270.	" " " " " " " " " " " " " " " " " " " "	" "(" 5
	5271.	". Sumidero de Velle de huis has	.,
	5272	" crenatus Swains	Rio, . c y
	5273.		·- · (··)
. :	\$274.	" facciatus rosantis Pils Brickell's Humack, Mi	mi, File. (")
أبهد	\$275.		
. 1	5276 .		-y " (& domina)
	5277.	Snepper Co. " Carel "	· · (")
	5278.		
1	5279.	Wallenahim Hammak, new Ken	Male (Marie)
	5280.	" fasciatus casteriozonatis	· · · C ·)
	f	7ds. " " "	10 - 7

Locality data

QUALITATIVE OBSERVATIONS RECENT FORAMINIFERAL TESTS, WITH EMPHASIS, EASTERN PACIFIC

STATION TABLES OF RECORDS

To save time, Station records have been grouped into Tables using both index letters and numbers to indicate the areas of Eastern Pacific where collections were made. Beginning with letter "A", off Alaska; "V" off Vancouver, Canada; "W" off Washington; "Ito" off norther California; no. 1-199 irregular before system adopted; with "100" *letero III stations off California; "2" off Mexico; "3" off Central America; "4" off Galapagos Islands; "5" off South America; "6" Miscellaneous including western, south, north Pacific, Initially there were no collections off Oregon - when made later they are "Or" in last Table. An Asterisk marks the stations out of place.

TABLE 1 — OFF COAST OF ALASKA

			irings		
Station	Locality	Latitude	Longitude	Fathoms	Date
A-1	Ketchikan, Alaska, off wharf of Alaska Steamship Co.			8	Aug. 1, 193.
A-2	Wrengell, off wharf, Alaska Steamship Co.			2	1, 193
A-3	Juneau, off boat			10	2, 193
A-4	Cordova, off wharf			2	4, 193
A-5	Cordova, Observation Island			low tide	6, 193
A-6	Knott Point, Hawkins Island			low tide	6, 193
A-7	Dype Bay, Hawkins Island			low tide	6, 193
A-8	Excursion Bay near Astoria Puget Sound Cannery			low tide	2, 1933
A-9	Valdez, off the Aleutian, near dock			5	4, 1933
A-10	Seward			low tide	5, 1933
A-11	Seward, near cannery			low tide	5, 1933
A-12	Seward, near wharf			low tide	5, 1933
A-13	Skagway, near wharf			6	7, 1933
A-14	Skagway, near wharf			6	7, 1933
A-15	Ketchikan, near wharf			7	9, 1933
A-16	Simpson's Bay, north arm			35	Aug. to Dec., 1933
A-17	Mile Thirteen, Copper River and Northwestern R R			surface	
A-18	Hartley Bay			med. low tide surf.	
A-19	Greenes Bay			90	Aug. to Dec., 1933
A-20	Anderson Bay			med. low tide	
A-21	Cross Wilson Slough, Copper R floats			surface	
A-22	Orca Bay			28	
A-23	Nurmay Island			med. low tide	
A-24	Cordova, local clam beds			med. low tide	
A-25	Bearin River, Katilla			med. low tide	
A-26	Edwards River, Controller Bay			med. low tide	
A-27	Sheep Bay, near Cordova			med. low tide	F20 - 6000 000000
A-28	off Pt. Barrow, Alaska			217	Sept. 6, 1949
A-29	off Arctic Research Laboratory, Pt. Barrow, Alaska			216	Oct. 6, 1949
A-30	off Arctic Research Laboratory, Pt. Barrow, Alaska			175	Oct. 10, 1949
A-31	off Arctic Research Laboratory, Pt. Barrow, Alaska			184	Aug. 30, 1949
A-32	off Arctic Research Laboratory, Pt. Barrow, Alaska			149	Jan. 2, 1950
A-33	off Arctic Research Laboratory, Pt. Barrow, Alaska			477	Sept. 6, 1949
A-34 A-35	off Arctic Research Laboratory, Pt. Barrow, Alaska off Arctic Research Laboratory, Pt. Barrow, Alaska			175 453	Oct. 14, 1949 Oct. 10, 1949
A-36					
A-30 A-37	off Arctic Research Laboratory, Pt. Barrow, Alaska			162 216	Feb. 18, 1950
A-38	off Arctic Research Laboratory, Pt. Barrow, Alaska			328	Oct. 6, 1949
A-39	off Arctic Research Laboratory, Pt. Barrow, Alaska off Arctic Research Laboratory, Pt. Barrow, Alaska			217	Sept. 1, 1949 Sept. 6, 1949
A-40	off Arctic Research Laboratory, Pt. Barrow, Alaska			522	Aug. 17, 1949
A-41	off Arctic Research Laboratory, Pt. Barrow, Alaska			328	
A-42	off Arctic Research Laboratory, Pt. Barrow, Alaska			328 295	Sept. 1, 1949 Oct. 6, 1949
A-43	off Arctic Research Laboratory, Pt. Barrow, Alaska			216	Oct. 6, 1949
A-44	off Arctic Research Laboratory, Pt. Barrow, Alaska			216	Oct. 6, 1949
A-45	off Arctic Research Laboratory, Pt. Barrow, Alaska			453	Oct. 11, 1949
A-46					
M-40	off Arctic Research Laboratory, Pt. Barrow, Alaska			341	Oct. 11, 1949

species nume _A	leona tubu	litera		Canu and Bass Le	hor date	
original rafe type locality identified by revised by	rongy					
station	specimen number	18,8	13/	j / locality	collector	
1 V.810-38	425	vial		Off Barrington Island Galapagos Island	5	
2 V 143-34	1813	vial		Off Wenman Island	3	
3 V 155-34	584	vial		Off Tagus bove, Albernar Balepagos FS: Sulphur Bay, Clarion	le Is.	
V.137-34	2078	vial		Sulphur Bay, Clarion Mexico	₹.,	
V.B.S. 450	1553	vial		Galapagos Islands		
V.190-34	1554	vial		E. of S. end of Albert Galapagas Islan	arle I., ads	
7 1.147-34	2080	vial		Tagus Cove, Albemari Balapagos Tsiai	e In	
0 V./43-34	2079	vial		off Wenman Island	,	
V.310-35	3040	via/		off Bindioe Island Balapagos Island		
Hancock 155-34	35c-10	1115	V	Date of the second	7.3	
Hancock 155-34	350-11		V			
2 155-34	350-12		V			

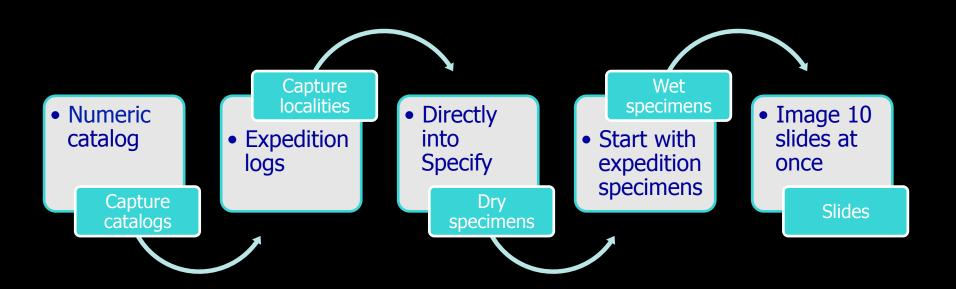
	CALIPORNIA	Page 21.
281.	The State of the State of Stat	
282.	Rockaway Beach, San Mateo County(52) 37° 36.5 ±'N. ; 22° 30.0 ± 'W.	
283.	San Pedro Point, San Mateo County (incl. old north and 37° 35.4-) 34.0'N.; 122° 30.2-7 30.2'W. 196-1963	south,53,54)
284,	Montara Point, San Mateo County(55) 1969-1858 37°32 N 122°31 W	County (s.4)
285.	North Moss Beach, San Mateo County(56) 1956-64	
	37°31 122°30W	
286.	Moss Beach, San Mateo County(57) 1956-1959	
288.	Pilar Point, San Mateo County(59) 57° 24.4~ 28.6'M.; /22° 28.4~ 28.7'W	
289.	Pilar Point Breakwater, San Mateo County	
290.		
291.	"Pescadero Paint, San Mateo County(60) 9 76 1967	
292.		
293.	Pebble Beach Area, San Mateo County(60a) 60-64 37° 14.0 → 14.1 'N.; 122° 24.8' W.	
(294.)	** Aggres 76 Us feight cars **Marib of Boar Hollow, San Mateo County(61) (860 10 10 17 127 14.0'N.; 122° 246 246 W.	1959

295. (Bean Hollow Beach) San Mateo County(62)



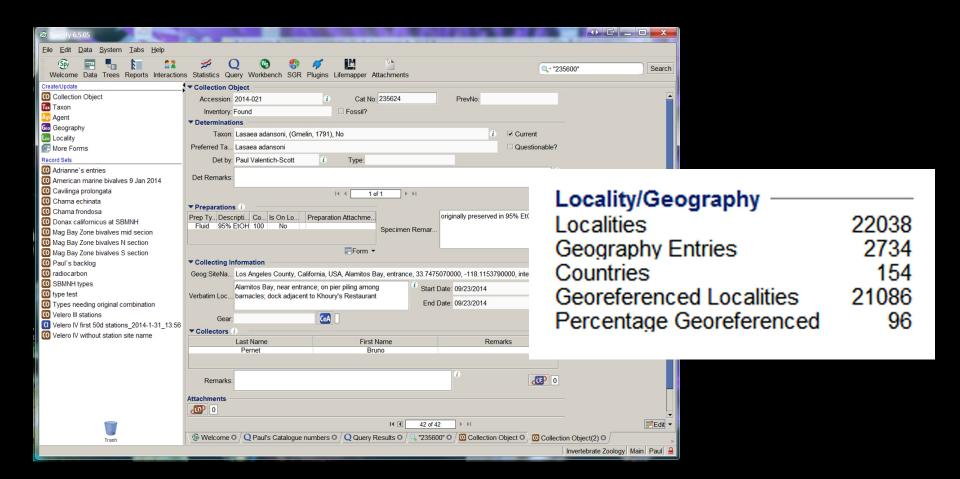
Our proposed digitizing workflow

 Start with curated and identified specimens



About 1-2 minutes per lot to digitize

Previously georeferenced localities





Still looking for funding...

How does it arrive?

