# Insular Shelf, Slope and Bathyal Bivalve and Scaphopod Fauna in the Southwestern Sector of the Sea of Japan Based on the Collection by the T/V *Tanshu-maru* during 2009 Summer

Takashi Okutani<sup>1</sup> and Hiroshi Saito<sup>2</sup>

 <sup>1</sup>#714, 4–17–1 Takaishi, Asao-ku, Kawasaki-shi, Kanagawa, 215–0003 Japan. E-mail: okutani@kir.biglobe.ne.jp
 <sup>2</sup> Department of Zoology, National Museum of Nature and Science, 4–1–1 Amakubo, Tsukuba-shi, Ibaraki, 305–0005 Japan. E-mail: h-saito@kahaku.go.jp

**Abstract:** From the bottom trawl catches in 2009 summer from depths of 132 m to 1898 m in the southwestern sector of the Sea of Japan, 29 species of bivalves and 7 scaphopods were sorted out. The bivalve fauna of this area and depth contains apparent subarctic cold-water elements, such as *Delectopecten randolphi, Parvamussium alaskense, Cardiomya behringensis* among others mixed with probable endemic species, such as *Portlandia toyamaensis, Nuculana robai, Cuspidaria trosaetes* and so on. Most of other species are common to intermediate-water in temperate Japan, namely, *Acila divaricata, Limopsis obliqua, Poromya castanea, Cardiomya sagamiana* and others.

Key words: Bathyal, insular shelf, slope, bivalves, scaphopods, Sea of Japan.

#### Introduction

The shelf to bathyal zones in the southwestern sector of the Sea of Japan is one of the most productive fishing areas for bottom fishes, snow crabs (*Chionoecetes opilio* and *C. japonica*) and buccinid whelks (*Buccinum* spp. and *Neptunea* spp.).

The reports on offshore bivalve fauna in this sea area (western sector of the Sea of Japan) are rather scarce except Ito (1967, 1979), Tsuchida and Hayashi (1994) and Tsuchida and Hori (1996), in contrast to richer information on those in mid-sector of the Sea of Japan, such as around Noto Peninsula and Toyama Bay (Kuroda and Kikuchi, 1933; Habe, 1952, 1973; Ito, 1954, 1990; Ito *et al.*, 1986), and Sado Island – Niigata area (Kuroda, 1957; Ito, 1978, 1979, 1981, 1985, 1989). Those of the northern coastal waters, such as along the coast of Primorye to the Korean Peninsula are recently thoroughly compiled by Lutaenko and Norseworthy (2012) emphasizing the rich diversity of bivalve mollusks in the Sea of Japan. Kamenev (2012) reported 26 bathyal and abyssal bivalves from the northern and central Sea of Japan.

This paper reports results of identification of bivalves and scaphopods sorted out from the trawl catches for test investigation on *Chionoecetes* resources conducted by Kasumi High School of Hyogo Prefecture on board the Training Ship *Tanshu-maru* in 2009 summer. The surveyed area was restricted to the southwestern sector of the Sea of Japan, such as west of Oki Islands and off Shimane Prefecture. The trawling depths ranged from 150 m down to 1898 m.

Table 1. Data relevant to trawl sampling by the T/V *Tanshu-maru*, in 2009. Abbreviations for sampling gears: OT, otter trawl; ZY, beam trawl.

| Stn. no.                 | Date                         | Gear     | Position in  | Position out                                       | Depth (m)          | Locality                     |
|--------------------------|------------------------------|----------|--|--|--------------------|------------------------------|
| TS09-T047                | 1 June 2009                  | OT       | 36°08.90'N, 133°46.83'E                            | 36°07.75′N, 133°47.49′E                            | 207-207            | E of Oki Is.                 |
| TS09-T088                | 3 June 2009                  | OT       | 35°49.20'N, 134°51.89'E                            | 35°49.25'N, 134°52.56'E                            | 200-200            | Off Kinosaki                 |
| TS09-T102                | 30 May 2009                  | OT       | 35°53.27′N, 135°48.27′E                            | 35°53.02'N, 135°47.72'E                            | 242-242            | Wakasa Bay                   |
| TS09-T104                | 30 May 2009                  | OT       | 35°55.25′N, 135°46.77′E                            | 35°55.22′N, 135°46.45′E                            | 261-262            | Wakasa Bay                   |
| TS09-T107                | 30 May 2009                  | OT       | 36°09.30'N, 135°54.87'E                            | 36°08.43′N, 135°54.91′E                            | 202-201            | off Echizen-misaki           |
| TS09-T116                | 7 June 2009                  | OT       | 36°43.36′N, 135°54.23′E                            | 36°42.03′N, 135°53.38′E                            | 441-442            | E of Kanazawa                |
| TS09-BZ200               | 29 June 2009                 | ZY       | 35°10.31′N, 132°20.85′E                            | 35°10.44′N, 132°21.06′E                            | 200-200            | W of Hino-misaki             |
| TS09-BZ250               | 26 June 2009                 | ZY       | 35°44.53′N, 132°16.58′E                            | 35°44.43′N, 132°16.25′E                            | 250-251            | W of Oki Is.                 |
| TS09-BZ300-1             | 29 June 2009                 | ZY       | 35°48.31′N, 132°15.79′E                            | 35°48.03′N, 132°16.45′E                            | 311-301            | W of Oki Is.                 |
| TS09-BZ300-2             | 25 June 2009                 | ZY       | 35°47.95′N, 132°16.35′E                            | 35°47.90'N, 132°16.14'E                            | 302-302            | W of Oki Is.                 |
| TS09-BZ350               | 26 June 2009                 | ZY       | 35°49.82′N, 132°15.69′E                            | 35°49.76'N, 132°15.30'E                            | 349-350            | W of Oki Is.                 |
| TS09-BZ400               | 29 June 2009<br>29 June 2009 | ZY       | 35°50.88′N, 132°12.86′E<br>35°52.93′N, 132°13.32′E | 35°51.01′N, 132°13.27′E                            | 400-402            | W of Oki Is.                 |
| TS09-BZ500<br>TS09-BZ600 | 29 June 2009<br>26 June 2009 | ZY<br>ZY | 35°54.43′N, 132°12.70′E                            | 35°53.29′N, 132°13.99′E<br>35°54.36′N, 132°12.30′E | 493–506<br>612–605 | W of Oki Is.<br>W of Oki Is. |
| TS09-BZ650               | 26 June 2009                 | ZY       | 35°54.66′N, 132°10.95′E                            | 35°54.61′N, 132°10.37′E                            | 644–648            | W of Oki Is.                 |
| TS09-BZ700               | 26 June 2009                 | ZY       | 35°55.09′N, 132°10.50′E                            | 35°55.06′N, 132°09.80′E                            | 697-710            | W of Oki Is.                 |
| TS09-C160                | 30 June 2009                 | ZY       | 35°42.10′N, 132°36.85′E                            | 35°42.53′N, 132°37.21′E                            | 160-160            | W of Oki Is.                 |
| TS09-C170                | 30 June 2009                 | ZY       | 35°44.42′N, 132°35.35′E                            | 35°44.63′N, 132°35.57′E                            | 171-171            | W of Oki Is.                 |
| TS09-C180                | 30 June 2009                 | ZY       | 35°46.23′N, 132°33.64′E                            | 35°46.55′N, 132°33.92′E                            | 180-180            | W of Oki Is.                 |
| TS09-C190                | 30 June 2009                 | ZY       | 35°20.84′N, 132°34.25′E                            | 35°51.32′N, 132°34.56′E                            | 191–191            | W of Oki Is.                 |
| TS09-C210                | 1 July 2009                  | ZY       | 35°53.85′N, 132°32.84′E                            | 35°53.36′N, 132°32.58′E                            | 210-210            | W of Oki Is.                 |
| TS09-C220                | 28 June 2009                 | ZY       | 35°50.62′N, 132°25.55′E                            | 35°50.83'N, 132°25.71'E                            | 251-251            | W of Oki Is.                 |
| TS09-C300                | 28 June 2009                 | ZY       | 35°51.89'N, 132°23.02'E                            | 35°52.06′N, 132°23.28′E                            | 301-300            | W of Oki Is.                 |
| TS09-C350                | 28 June 2009                 | ZY       | 35°52.76′N, 132°21.04′E                            | 35°52.97′N, 132°21.30′E                            | 350-350            | W of Oki Is.                 |
| TS09-C400                | 28 June 2009                 | ZY       | 35°53.55′N, 132°20.01′E                            | 35°53.96′N, 132°20.17′E                            | 402-401            | W of Oki Is.                 |
| TS09-C420                | 28 June 2009                 | ZY       | 35°54.87′N, 132°19.76′E                            | 35°55.15′N, 132°20.05′E                            | 455-455            | W of Oki Is.                 |
| TS09-C600                | 4 July 2009                  | ZY       | 35°56.00'N, 132°17.77'E                            | 35°56.40′N, 132°18.30′E                            | 598-593            | W of Oki Is.                 |
| TS09-C650                | 4 July 2009                  | ZY       | 35°56.18′N, 132°16.84′E                            | 35°56.32′N, 132°17.07′E                            | 648-651            | W of Oki Is.                 |
| TS09-C700                | 4 July 2009                  | ZY       | 35°57.20′N, 132°17.12′E                            | 35°57.41′N, 132°17.36′E                            | 701-702            | W of Oki Is.                 |
| TS09-H1                  | 3 July 2009                  | ZY       | 35°55.74′N, 132°36.54′E                            | 35°56.22′N, 132°36.92′E                            | 196-196            | W of Oki Is.                 |
| TS09-HC150               | 30 June 2009                 | ZY       | 35°41.99'N, 132°39.08'E                            | 35°42.37′N, 132°39.53′E                            | 151-150            | W of Oki Is.                 |
| TS09-HC170               | 30 June 2009                 | ZY       | 35°51.12′N, 132°23.96′E                            | 35°51.58'N, 132°24.35'E                            | 280-280            | W of Oki Is.                 |
| TS09-HN230<br>TS09-N180  | 2 July 2009<br>3 July 2009   | ZY<br>ZY | 35°53.40′N, 132°30.18′E<br>35°51.08′N, 132°37.66′E | 35°53.94′N, 132°30.47′E<br>35°51.55′N, 132°38.10′E | 230–230<br>180–180 | W of Oki Is.<br>W of Oki Is. |
| TS09-N190                | 3 July 2009                  | ZY       | 35°54.06′N, 132°36.80′E                            | 35°54.53'N, 132°37.09'E                            | 190–190            | W of Oki Is.                 |
| TS09-N220                | 1 July 2009                  | ZY       | 35°55.18′N, 132°32.18′E                            | 35°54.71′N, 132°31.90′E                            | 220-220            | W of Oki Is.                 |
| TS09-N300                | 1 July 2009                  | ZY       | 35°57.93′N, 132°27.65′E                            | 35°28.40′N, 132°28.05′E                            | 300-300            | W of Oki Is.                 |
| TS09-N220                | 1 July 2009                  | ZY       | 35°55.18′N, 132°32.18′E                            | 35°54.71′N, 132°31.90′E                            | 220-220            | W of Oki Is.                 |
| TS09-N300                | 1 July 2009                  | ZY       | 35°57.93′N, 132°27.65′E                            | 35°28.40′N, 132°28.05′E                            | 300-300            | W of Oki Is.                 |
| TS09-N400                | 1 July 2009                  | ZY       | 36°00.43'N, 132°25.93'E                            | 36°00.30'N, 132°25.79'E                            | 398-398            | W of Oki Is.                 |
| TS09-N450                | 4 July 2009                  | ZY       | 35°59.40'N, 132°23.59'E                            | 35°56.68'N, 132°23.61'E                            | 452-447            | W of Oki Is.                 |
| TS09-ZY10-1              | 25 June 2009                 | ZY       | 35°46.22'N, 132°05.03'E                            | 35°46.24'N, 132°04.89'E                            | 284-284            | W of Oki Is.                 |
| TS09-ZY10-2              | 2 July 2009                  | ZY       | 35°46.15′N, 132°04.99′E                            | 35°46.25′N, 132°04.29′E                            | 281-281            | W of Oki Is.                 |
| TS09-ZY12-1              | 25 June 2009                 | ZY       | 35°43.47′N, 132°07.28′E                            | 35°43.68'N, 132°07.88'E                            | 253-255            | W of Oki Is.                 |
| TS09-ZY12-2              | 2 July 2009                  | ZY       | 35°43.34′N, 132°07.11′E                            | 35°43.36′N, 132°06.42′E                            | 251-250            | W of Oki Is.                 |
| TS09-ZY14-1              | 4 July 2009                  | ZY       | 36°00.10′N, 132°32.53′E                            | 36°00.59′N, 132°33.26′E                            | 251-250            | W of Oki Is.                 |
| TS09-ZY10-1              | 25 June 2009                 | ZY       | 35°46.22′N, 132°05.03′E                            | 35°46.24′N, 132°04.89′E                            | 284–284            | W of Oki Is.                 |
| TS09-ZY16-1              | 25 June 2009                 | ZY       | 35°46.15′N, 132°13.90′E                            | 35°46.13′N, 132°13.79′E                            | 281-280            | W of Oki Is.                 |
| TS09-ZY10-1              | 25 June 2009                 | ZY       | 35°46.22′N, 132°05.03′E                            | 35°46.24′N, 132°04.89′E                            | 284-284            | W of Oki Is.                 |
| TS09-ZY16-2              | 25 June 2009                 | ZY       | 35°46.79'N, 132°16.64'E                            | 35°46.77'N, 132°16.58'E                            | 281-281            | W of Oki Is.                 |
| TS09-ZY10-1              | 25 June 2009                 | ZY       | 35°46.22′N, 132°05.03′E                            | 35°46.24'N, 132°04.89'E                            | 284-284            | W of Oki Is.                 |
| TS09-ZY16-3              | 2 July 2009                  | ZY<br>ZV | 35°46.09′N, 132°13.31′E                            | 35°46.19'N, 132°14.16'E                            | 280-280            | W of Oki Is.<br>W of Oki Is  |
| TS09-ZY17                | 29 June 2009                 | ZY<br>ZV | 35°40.16′N, 132°17.38′E                            | 35°40.49'N, 132°18.03'E                            | 210-210            | W of Oki Is.<br>W of Oki Is. |
| TS09-ZY18<br>TS09-ZY20   | 29 June 2009<br>29 June 2009 | ZY<br>ZY | 35°43.23′N, 132°16.32′E                            | 35°43.10′N, 132°16.49′E                            | 237-235            | W of Oki Is.<br>W of Oki Is. |
| TS09-ZY20<br>TS09-ZY23   | 29 July 2009                 | ZY<br>ZY | 35°43.33′N, 132°21.91′E<br>35°50.19′N, 132°23.83′E | 35°43.75′N, 132°22.46′E<br>35°50.66′N, 132°24.23′E | 215–215<br>269–270 | W of Oki Is.<br>W of Oki Is. |
| TS09-ZY25                | 30 June 2009                 | ZY       | 35°49.80'N, 132°26.95'E                            | 35°50.26′N, 132°27.41′E                            | 230-230            | W of Oki Is.                 |
| TS09-ZY27                | 1 July 2009                  | ZY       | 35°56.78′N, 132°28.05′E                            | 35°56.35′N, 132°27.64′E                            | 280-280            | W of Oki Is.                 |
| TS09-ZY29-1              | 25 June 2009                 | ZY       | 35°48.05′N, 132°10.11′E                            | 35°47.83′N, 132°09.66′E                            | 322-318            | W of Oki Is.                 |
| TS09-ZY29-2              | 2 July 2009                  | ZY       | 35°48.03'N, 132°09.43'E                            | 35°48.03'N, 132°10.12'E                            | 320-320            | W of Oki Is.                 |
|                          |                              | -        |  |  |                    |                              |

Table 1. (continued)

| Stn. no.               | Date                             | Gear      | Position in             | Position out            | Depth (m)            | Locality                     |
|------------------------|----------------------------------|-----------|-------------------------|-------------------------|----------------------|------------------------------|
| TS09-ZY31              | 1 July 2009                      | ZY        | 35°59.27′N, 132°27.77′E | 35°58.79'N, 132°27.36'E | 319-320              | W of Oki Is.                 |
| TS09-ZY33              | 29 June 2009                     | ZY        | 35°51.96′N, 132°09.33′E | 35°52.25'N, 132°10.03'E | 445-460              | W of Oki Is.                 |
| TS09-ZY34              | 19 August 2009                   | ZY        | 35°57.17′N, 132°34.18′E | 35°57.45′N, 132°34.33′E | 211-211              | W of Oki Is.                 |
| TS09-OW01              | 19 August 2009                   | ZY        | 35°39.77'N, 132°19.75'E | 35°39.89'N, 132°20.03'E | 199-199              | W of Oki Is.                 |
| TS09-OW02              | 19 August 2009                   | ZY        | 35°48.19'N, 132°17.08'E | 35°48.24'N, 132°17.31'E | 301-301              | W of Oki Is                  |
| TS09-OW03              | 19 August 2009                   | ZY        | 35°50.89'N, 132°12.97'E | 35°50.93'N, 132°13.22'E | 400-400              | W of Oki Is                  |
| TS09-OW04              | 19 August 2009                   | ZY        | 35°53.37'N, 132°14.99'E | 35°53.31′N, 132°14.73′E | 500-499              | W of Oki Is                  |
| TS09-OW05              | 19 August 2009                   | ZY        | 35°54.66'N, 132°14.63'E | 35°54.58'N, 132°14.42'E | 604-602              | W of Oki Is                  |
| TS09-OW06              | 19 August 2009                   | ZY        | 35°55.30'N, 132°13.15'E | 35°55.12′N, 132°12.66′E | 701-696              | W of Oki Is                  |
| TS09-OW07              | 24 August 2009                   | ZY        | 35°56.07′N, 132°10.83′E | 35°55.97′N, 132°11.37′E | 800-801              | W of Oki Is                  |
| TS09-OW08              | 24 August 2009                   | ZY        | 35°57.96′N, 132°13.05′E | 35°58.17′N, 132°13.53′E | 897-908              | W of Oki Is                  |
| TS09-OW09              | 24 August 2009                   | ZY        | 35°58.93′N, 132°12.28′E | 35°59.06'N, 132°12.83'E | 997-1001             | W of Oki Is                  |
| TS09-OW10              | 24 August 2009                   | ZY        | 36°01.24′N, 132°12.43′E | 36°01.21′N, 132°13.03′E | 1100-1101            | W of Oki Is                  |
| TS09-OW11              | 24 August 2009                   | ZY        | 36°05.30′N, 132°13.78′E | 36°05.48′N, 132°14.31′E | 1204-1204            | W of Oki Is                  |
| TS09-OW12              | 23 August 2009                   | ZY        | 36°09.88′N, 132°11.48′E | 36°10.12′N, 132°11.98′E | 1299–1298            | W of Oki Is                  |
| TS09-OW13              | 23 August 2009                   | ZY        | 36°13.06′N, 132°08.71′E | 36°13.34′N, 132°09.21′E | 1408–1396            | W of Oki Is                  |
| TS09-OW14              | 23 August 2009                   | ZY        | 36°13.48′N, 132°03.53′E | 36°13.93′N, 132°03.71′E | 1496-1499            | W of Oki Is                  |
| TS09-OW15              | 23 August 2009                   | ZY        | 36°16.14′N, 131°58.77′E | 36°16.57′N, 131°59.01′E | 1600–1597            | W of Oki Is                  |
| TS09-OW17              | 20 August 2009                   | ZY        | 36°31.52′N, 131°50.35′E | 36°31.18′N, 131°50.10′E | 1797-1797            | W of Oki Is                  |
| TS09-OW18              | 20 August 2009                   | ZY        | 36°37.88′N, 131°40.95′E | 36°37.60′N, 131°40.65′E | 1895-1895            | W of Oki Is                  |
| TS09-OW10              | 21 August 2009                   | ZY        | 36°26.06′N, 131°45.23′E | 36°26.42′N, 131°45.58′E | 1797-1797            | W of Oki Is.                 |
| TS09-OW22              | 21 August 2009                   | ZY        | 36°32.00'N, 131°37.26'E | 36°32.33′N, 131°37.61′E | 1898-1897            | W of Oki Is.                 |
| TS09-OW22              | 22 August 2009                   | ZY        | 36°33.64′N, 132°03.57′E | 36°33.89′N, 132°03.98′E | 1700–1697            | W of Oki Is.                 |
| TS09-OW24<br>TS09-OW25 | 22 August 2009<br>22 August 2009 | ZY        | 36°35.03′N, 131°55.07′E | 36°35.38′N, 131°55.38′E | 1790–1795            | W of Oki Is.                 |
| TS09-OW25              | 22 August 2009<br>22 August 2009 | ZY        | 36°40.54′N, 131°45.09′E | 36°40.54′N, 131°45.09′E | 1895-1895            | W of Oki Is.                 |
| TS09-OW20<br>TS09-OW27 | 22 August 2009<br>22 August 2009 | ZY        | 36°50.37′N, 131°47.51′E | 36°50.53′N, 131°47.95′E | 1995–1993            | W of Oki Is.                 |
| TS09-OW27              | 26 August 2009                   | ZY        | 36°12.95′N, 132°34.97′E | 36°12.16′N, 132°34.89′E | 601-598              | W of Oki Is.                 |
| TS09-OW28<br>TS09-OW29 | 26 August 2009<br>26 August 2009 | ZY        | 36°12.48′N, 132°33.60′E | 36°12.05′N, 132°33.52′E | 697–702              | W of Oki Is.<br>W of Oki Is. |
| TS09-OW29              | 26 August 2009                   | ZY        |                         |                         | 796-796              | W of Oki Is.                 |
|                        | U                                |           | 36°08.72′N, 132°33.77′E | 36°08.48'N, 132°33.44'E |                      |                              |
| TS09-OW31<br>TS09-OW32 | 26 August 2009<br>25 August 2009 | ZY<br>ZY  | 36°07.19'N, 132°29.53'E | 36°07.00'N, 132°29.06'E | 888–900<br>1008–1007 | W of Oki Is.<br>W of Oki Is. |
|                        | 0                                | Z Y<br>ZY | 36°10.65′N, 132°28.19′E | 36°10.22′N, 132°28.02′E |                      |                              |
| TS09-OW33              | 25 August 2009                   |           | 36°13.58'N, 132°26.30'E | 36°13.19'N, 132°26.53'E | 1090-1082            | W of Oki Is.<br>W of Oki Is  |
| TS09-OW34              | 25 August 2009                   | ZY        | 36°08.64′N, 132°19.53′E | 36°08.85′N, 132°20.01′E | 1200-1190            | W of Oki Is.                 |
| TS09-OW36              | 25 August 2009                   | ZY        | 36°16.24'N, 132°11.40'E | 36°16.48'N, 132°11.91'E | 1400-1396            | W of Oki Is.                 |
| TS09-OW37              | 25 August 2009                   | ZY        | 36°22.52′N, 132°11.64′E | 36°22.97′N, 132°11.79′E | 1500-1497            | W of Oki Is.                 |
| TS09-OW38              | 26 August 2009                   | ZY        | 36°16.25′N, 132°36.27′E | 36°15.76'N, 132°36.12'E | 600-604              | W of Oki Is.                 |
| TS09-OW39              | 26 August 2009                   | ZY        | 36°16.45′N, 132°35.15′E | 36°16.08'N, 132°35.02'E | 702-704              | W of Oki Is.                 |
| TS09-OW40              | 28 August 2009                   | ZY        | 36°14.04′N, 132°32.72′E | 36°13.70'N, 132°32.44'E | 795-800              | W of Oki Is.                 |
| TS09-OW41              | 28 August 2009                   | ZY        | 36°13.40′N, 132°30.78′E | 36°13.66′N, 132°31.25′E | 885-870              | W of Oki Is.                 |
| TS09-OW42              | 28 August 2009                   | ZY        | 36°16.76'N, 132°28.36'E | 36°16.65′N, 132°27.86′E | 1000-1015            | W of Oki Is.                 |
| TS09-OW43              | 27 August 2009                   | ZY        | 36°18.10′N, 132°26.43′E | 36°17.72′N, 132°26.15′E | 1097-1090            | W of Oki Is.                 |
| TS09-OW44              | 27 August 2009                   | ZY        | 36°17.34′N, 132°23.04′E | 36°12.11′N, 132°22.70′E | 1200-1197            | W of Oki Is.                 |
| TS09-OW45              | 27 August 2009                   | ZY        | 36°22.09′N, 132°21.22′E | 36°22.44′N, 132°21.61′E | 1295-1288            | W of Oki Is.                 |
| TS09-OW46              | 27 August 2009                   | ZY        | 36°20.51′N, 132°16.54′E | 36°20.93'N, 132°16.81'E | 1397–1397            | W of Oki Is.                 |
| TS09-OW47              | 27 August 2009                   | ZY        | 36°27.23′N, 132°14.29′E | 36°27.71′N, 132°14.61′E | 1504-1497            | W of Oki Is.                 |

#### **Materials and Methods**

*Collecting gears.* The specimens were collected by two types of trawl nets operated by T/S *Tanshu-maru*: an otter trawl and a beam trawl. The sizes of the otter trawl was 53.9 m in length, 7.8 m in width and 6 m in height at the mouth, with a span of 18 m between the tips of the side net. The stretched mesh size of the main part of the net was 50 mm, that of the cod end is 20 mm. The beam trawl has 8.2 m mouth span, and composed of a pair of steel skids with 0.7 m wide and 2 m length, two beams, and 27.2 m collecting net. The stretched mesh size of the main part of the net was 25 mm, that of the cod end is 20 mm.

Small bivalves and scaphopods under this paper are non-commercial species, thus all specimens were brought home for study.

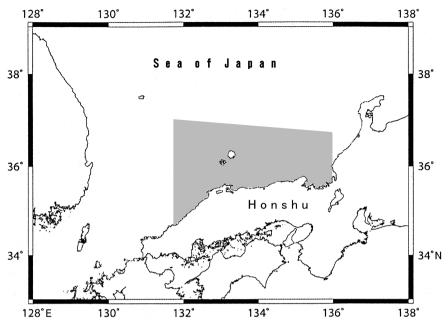


Fig. 1. Sampling area (shaded) that contains trawl stations in Table 1.

The position, date, and depth of the positive stations for the present material are shown in Table 1, and the area that includes all positive stations is depicted in Fig. 1.

*Format.* Under the entry of "Material examined" forerun by the scientific name and Japanese name (Jn), station number prefixed by TS09- and number of specimens with range of shell length (both in parenthesis) are recorded only for live-taken specimens. Dead, empty shells or detached valves are not into consideration. If any, some observations on specimens and taxonomic comments on the specimens are all given under "Remarks", in which previous distribution records are also occasionally referred.

The systematic arrangement of taxa primarily follows Bieler and Mikkelsen (2006).

### Taxonomy

CLASS BIVALVIA Subclass Protobranchia Order Nuculoida Family Nuculidae

Acila divaricata (Hinds, 1843) [Jn: Ōkiraragai] (Fig. 2A)

*Material examined.* TS09-T047 (5: 17.8–24.5); TS09-T088 (5: 17.9–27.4); TS09-T102 (75: 8.5–25.8); TS09-T104 (1: 28.9); TS09-T107 (1: 14.5); TS09-BZ200 (99: 10.3–29.2); TS09-BZ250 (2: 14.0, 27.1); TS09-C170 (10: 10.0–28.4); TS09-C180 (10: 8.0–19.3); TS09-C190 (17: 14.7–25.0); TS09-C210 (27: 20.5–28.0); TS09-C220 (37: 8.4–31.7); TS09-C250 (8: 12.9–28.2); TS09-H1 (43: 16.3–27.4); TS09-HN230 (4: 25.7–29.4); TS09-N190 (1: 8.1); TS09-ZY12-2 (1: 22.4); TS09-ZY16-1 (1: 25.4); TS09-ZY17 (5: 21.7–25.4); TS09-ZY18 (5: 16.0–29.3); TS09-ZY20 (6: 15.3–26.4); TS09-ZY25 (16: 16.0–31.3); TS09-ZY34 (23: 8.3–25.8); TS09-ZY141 (1:




Fig. 2. Protobranchia and Pteriomorphia. A. Nucula divaricata, HN230; B. Leionucula tenuis, BZ250; C. Petrasma pervernicosa, HN230; D. Nuculana (Robaia) robai, C400; E. Nuculana (Thestyleda) arai, C180; F. Portlandia toyamaensis, C300, G. Ditto. juvenile, BZ250; H. Yoldia similis, C170; I. Yoldiella philippiana. OW31; J. Limopsis obliqua, C170; K. Limopsis tajimae, HC150; L. Modiolus margaritaceus, HC150; M. Dacrydium vitreum, OW31; N. Delectopecten randolphi, OW32; O. Parvamussium alaskense, OW02. Scales: 10 mm for A, C, D, F, H, J, K, N, O; 5 mm for B, E, G, L; 1 mm for I, M.

# 243); TS09-OW01 (64: 15.2–28.2); TS09-OW02 (1: 20.3).

*Remarks.* The present specimens are safely identified to be *A. divaricata.* The present representatives from the Sea of Japan have less inflated shell with less prominent flexure and finer sculpture than the population of the Pacific coast. The phenotypic variability is thus suggested.

# Leionucula tenuis (Montagu, 1808) [Jn: Kogurumigai] (Fig. 2B)

*Material examined.* TS09-C160 (2: 3.5, 6.2); TS09-ZY18 (3: 1.0–2.5); TS09-BZ250 (2: 3.8, 9.7).

*Remarks.* The bathymetrical range of this species in the Sea of Japan given in Kamenev (2012) is 10-1075 m. The present collection (160-250 m) falls within that range.

Order Solemyoida Family Solemyidae

# Petrasma pervernicosa (Kuroda, 1948) [Jn: Abura-kinutarégai] (Fig. 2C)

Material examined. TS09-OW10 (1: badly fractured, 42.9); TS09-OW43 (1: fractured).

*Remarks.* The occurrence of this species from the Sea of Japan is unusual. This species has been known from bathyal depths from off Hokkaido and southward to middle Honshu on the Pacific side, 100–500 m depth (Kuroda, 1948b; Higo *et al.*, 1999). Another unusual occurrence in the past was from the sea bottom under whale carcasses laid on the sea-bottom at around 200 m depth. This suggests that the present species prefers such reducing environment (Fujiwara *et al.*, 2009).

# Order Nuculanoida Family Nuculanidae

### Nuculana (Robaia) robai (Kuroda, 1929) [Jn: Rōbai = Chirirōbai] (Fig. 2D)

Material examined. TS09-BZ300 (1: 18.2); TS09-BZ350 (3: 10.6–18.3); TS09-BZ400 (1; 16.2); TS09-BZ700 (3: 16.6-19.6); TS-C160 (2: 4.9, 8.4); TS09-C170 (8: 12.0-13.9); TS09-C180 (3: 14.6–15.3); TS09-C250 (3: 13.0–15.1); TS09-C300 (80: 10.0–18.4); TS09-C330 (1: 17.9); TS09-C350 (11: 5.7-18.7); TS09-C400 (9: 8.4-18.4); TS09-C550 (1: 19.3); TS09-C600 (3: 10.0-20.0); TS09-C650 (7: 8.2-20.9); TS09-C700 (1: 18.6); TS09-HC150 (2: 19.5, 20.1); TS09-HC280 (1: 16.0); TS09-N400 (10: 14.7-18.6); TS09-N450 (42: 12.0-19.1); TS09-ZY16-1 (2: 9.3, 12.0); TS09-ZY29-1 (9: 16.1–19.8); TS09-ZY29-2 (4: 17.3–18.4); TS09-ZY33 (3: 17.9– 18.3); TS09-ZY141 (1: 13.1); TS09-OW02 (5: 16.1-18.5); TS09-OW03 (23: 8.7-18.8); TS09-OW04 (19: 15.1–20.7); TS09-OW05 (6: 7.9–17.6); TS09-OW06 (2: 17.8,19.6); TS09-OW07 (9: 16.8-21.5); TS09-OW08 (21: 16.7-20.8); TS09-OW09 (4: 4.3-18.5); TS09-OW11 (5: 15.6-18.7); TS09-OW12 (18: 15.2–18.9); TS09-OW14 (17: 14.0–17.0); TS09-OW15 (138: 4.1–15.6); TS09-OW21 (2: 2.5, 3.5); TS09-OW28 (3: 3.0-4.2); TS09-OW29 (4: 15.6-18.8); TS09-OW30 (3: 16.3–19.7); TS09-OW31 (5: 14.1–18.0); TS09-OW32 (1: 16.4); TS09-OW33 (25: 2.8–20.2); TS09-OW34 (1: 15.8); TS09-OW36 (1: 16.2); TS09-OW37 (2: 15.2, 16.2); TS09-OW39 (7: 2.0-18.5); TS09-OW40 (6: 16.4–18.3); TS09-OW43 (9: 13.9–17.8); TS09-OW44 (5: 15.5–19.2); TS09-OW45 (19: 15.0–17.6); TS09-OW47 (1: 13.9).

*Remarks.* Small (immature) specimens (such as those from St. TS09-OW21) are characterized in having prominent beak, iridescent yellow sheen, strong growth lamellae, heaved escutcheon and sharply pointed posterior end, demonstrating that this species undergoes some morphological transformation with growth. Kamenev (2012) considered that *Robaia habei* Scarlato, 1981 is conspecific with this species.

## Nuculana (Thestyleda) arai Habe, 1958 [Jn: Oni-arabori-rōbai] (Fig. 2E)

Material examined. TS09-C180 (1: 11.0).

*Remarks.* Habe (1958) originally described this taxon from the S.S. Soyo-maru stations 324, 371, 468 and 484 as a subspecies of *N. yokoyamai* (Kuroda, 1934) that "separable from the real *N. yokoyamai* in having the decidedly coarser concentric ribs on the surface. Therefore, the writer gives a new subspecific term, *arai* for this form ...." But, according to Habe's records, both typical *N. yokoyamai* and this taxon are sympatric, thus this is herein treated a species rank, but not subspecies.

#### Family Yoldiidae

# Portlandia toyamaensis (Kuroda, 1929) [Jn: Toyama-sodegai] (Figs. 2F, G)

TS09-T088 (1: 21.3); TS09-T102 (1: 21.1); TS09-T116 (1: 23.7); Material examined. TS09-BZ200 (6; 12.6-16.9); TS09-BZ250 (26: 6.9-19.3); TS09-BZ300 (9: 19.1-25.7); TS09-BZ350 (2: 7.7, 17.9); TS09-BZ400(2: 17.8, 20.1); TS09-BZ500 (5: 20.7-25.7); TS09-BZ600 (11: 23.5–26.3); TS09-BZ650 (5: 21.3–25.5); TS09-BZ700 (26: 18.1–29.0); TS09-C220 (10.7– 18.7); TS09-C250 (56: 7.2–23.3); TS09-C300 (70: 12.8–28.7); TS90-C330 (5: 12.2–20.2); TS09-C350 (6: 8.8–25.3); TS09-C400 (4: 16.2–20.5); TS09-C450 (1: 17.2); TS09-C600 (6: 21.9–15.3); TS09-C650 (25: 21.9–28.4); TS09-C700 (28: 20.7–29.4); TS09-H4 (1: 16.8) TS09-HC280 (6: 18.9-22.6); TS09-N220 (2: 16.3, 17.9); TS09-N300 (1: 19.6); TS09-N400 (19: 13.9-25.4); TS09-N450 (14: 12.3–26.5); TS09-ZY10-1 (11: 11.9–24.5); TS09-ZY10-2 (1: 13.6); TS09-ZY12 (2: 15.7, 17.2); TS09-ZY16-1 (21: 10.6–27.0); TS09-ZY16-2 (34: 11.1–24.7); TS09-ZY16-3 (8: 14.1–20.9); TS09-ZY18 (38: 8.6–22.5); TS09-ZY23 (10: 17.9–25.3); TS09-ZY25 (1: 10.5); TS09-ZY27 (1: 18.8); TS09-ZY29-1 (50: 11.3-26.8); TS09-ZY29-2 (13: 13.4-24.6); TS09-ZY33 (2: 15.6, 21.3); TS09-ZY34 (1: 12.7); TS09-OW02 (15: 14.5–25.5); TS09-OW03 (17: 16.2-24.7); TS09-OW04 (27: 17.4-24.3); TS09-OW05 (37: 16.6-29.0); TS09-OW06 (42: 12.9-27.7); TS09-OW07 (38: 20.3–28.1); TS09-OW08 (22: 16.3–25.6); TS09-OW28 (41: 11.9–28.1); TS09-OW29 (55: 16.2–26.5); TS09-OW30 (69: 11.7–29.7); TS09-OW31 (7: 19.9–29.3); TS09-OW33 (1: 2.8); TS09-OW34 (7: 14.5-17.7); TS09-OW38 (74: 18.7-31.4); TS09-OW39 (75: 21.3-29.7); TS09-OW40 (67: 19.9-30.9); TS09-OW41 (2: 24.0, 25.9); TS09-O45 (5: 13.3-20.29).

*Remarks.* Since the name of this taxon was listed by Kuroda (1929) with the remarks for the illustrations (figs 14, 15 in appendix p. 6) that "Type specimen, Toyama Bay, 13 mm (Kikuchi)", no description by himself has been given since. Habe (1961) subsequently described in Japanese that "Shell well inflated, umbo situated near center, ventral margin gently round. Toyama Bay to off southern Kyushu, 200–600 m depth" and also in English (Habe, 1964) that "This is similar to *P*. (*P*.) *japonica* (Adams et Reeve), but has a more inflated shell which is covered with a shiny greenish grey periostracum. Uncommon at 200–600 m deep, from Toyama Bay in Japan Sea to southern Kyushu"

This species is closer in profile to *P. lischkei* (E. A. Smith, 1885) from bathyal depths in Sagami Bay and the Sea of Enshu-Nada. However, this species is easily separable from that congener in having more inflated shell (Fig. 3). The full description of conchological characters may be as below:

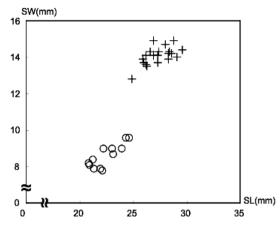


Fig. 3. Comparison of shell width (SW)/shell length (SL) between P. lischkei (open circle) and P. toyamensis (plus)

Shell thin but sturdy, elongate oval with upturned posterior part, equivalve, inequilateral, laterally inflated. Beaks low, situated at about 45% anteriorly, orthogyrous. Surface porcellaneous white, covered by adherent, shining olive-colored periostracum, which is usually corroded at umbonal area. Antero-dorsal margin gently descending to continue to gently convex ventral margin via round anterior margin. After postero-ventral corner, posterior margin abruptly ascending, vertically meeting weakly concave postero-dorsal margin forming nearly rectangular posterodorsal angle. Posterior part weakly compressed laterally with somewhat auriculated appearance. No lunule, but escutcheon distinct. One to three very feeble radial ridges occasionally running from umbo towards postero-ventral corner or around midpoint of posterior margin.

Inner surface white with weak pinkish hue. Hinge plate strong, with about 14–15 strong teeth with several proximal minute ones on anterior arch, 15–16 strong teeth with several minute ones on posterior arch which is much thicker than anterior arch. Chondrophore large, hemi-circular, accommodating strong resilium. Anterior adductor scar drop-shaped, situated below anterior extremity of anterior arch of hinge plate, posterior one elliptical, situated near end of posterior arch. Pallial line apparent, pallial sinus so deep that reaching to level of umbo.

Yoldia similis Kuroda and Habe in Habe, 1958 [Jn: Naga-sodegai] (Fig. 2H)
Material examined. TS09-T088 (1: 18.30); TS09-C170 (33: 19.5–26.8).
Remarks. Yoldia bartschi Scarlato, 1981 may be conspecific with this species.

#### Yoldiella philippiana (Nyst, 1844) [Jn: Kibi-sodegai] (Fig. 2I)

*Material examined.* TS09-BZ200 (1: 2.3); TS09-ZY18 (11: 1.4–2.6); TS09-ZY33 (5: 1.8–2.3); TS09-OW07 (37: 1.0–3.5); TS09-OW08 (41: 0.9–3.4); TS09-OW09 (18: 0.8–2.8); TS09-OW11 (22: 1.2–3.0); TS09-OW12 (3: 1.2–2.9); TS09-OW15 (4: 2.1–2.3); TS09-OW21 (109: 0.9–1.9); TS09-OW22 (3: 2.1–2.4); TS09-OW25 (1: 2.1); TS09-OW27 (3: 2.1–2.5); TS09-OW28 (225: 0.6–2.8); TS09-OW29 (3: 1.1–2.0); TS09-OW30 (74: 0.9–3.1); TS09-OW31 (60: 1.0–2.8); TS09-OW33 (7: 1.2–3.4); TS09-OW34 (4: 1.6–2.0); TS09-OW36 (7: 1.5–2.8); TS09-OW37 (32: 0.9–2.6); TS09-OW38 (281: 0.7–3.9); TS09-OW39 (256: 1.1–2.6); TS09-OW40 (26: 1.0–2.6); TS09-OW41 (22: 1.2–2.3); TS09-OW42 (1: 2.7); TS09-OW43 (31: 1.2–2.9); TS09-OW45 (13: 2.0–3.0); TS09-OW47 (13: 1.5–2.9).

*Remarks.* Since this taxon was listed by Kuroda (1929) with the remarks for the illustra-

tions (figures 20, 21 in appendix p. 6) under the name of *Yoldia (Yoldiella) kibi* Kuroda that "Type specimen, Toyama Bay, 3 mm (Kikuchi)", no description by Kuroda himself has been given. Habe (1961) subsequently described in Japanese using the name *Portlandia (Yoldiella) pygmaea* (Münster) that "Shell small, ovate. The Sea of Japan (100–200 m)", and also in English (Habe, 1964) that "This shell is minute, shiny brown, ovate, in shape. The umbo is rather nearer to the posterior end than to the anterior. At 100–200 m in depth from the Sea of Japan to the Arctic Seas. The Japanese form is named *P*. (*Y*) *p. kibi* Kuroda".

Higo *et al.* (1999) claimed that Münster's name was *nomen nudum*, consequently, *Yoldiella philippiana* (Nyst, 1844) is the correct name for this species. Kurozumi and Tsuchida (2000) used this name. Sasaki *et al.* (2006) reported this species in the stomach content of a sea-star *Ctenodiscus crispatus* in Toyama Bay. They gave a detailed description (in Japanese) of their specimens including biometrical proportions of the shell, conditions of prodissoconch, and hinge armatures in use of SEM images.

This species has been known from off Hokkaido (40–450 m) and Suruga Bay (2230 m) (Higo *et al.*, 1999). Thus, this is not endemic to the Japan Sea, although it is likely more abundant and commoner here than elsewhere. Among seven species of the genus *Yoldiella* reported by Scalrato (1981), two species, namely, *Y. derjugini* Scarlato, 1981 and *Y. orbicula* Bartsch in Scarlato, 1981 were found from bathyal depths by Kamenev (2012). The former is most likely identical with *Y. philippiana*.

# Subclass Pteriomorphia (=Autolamellibranchiata) Order Arcoida Family Limopsidae

#### Limopsis obliqua A. Adams, 1863 [Jn: Nanamé-shirasunagai] (Fig. 2J)

*Material examined.* TS09-C160 (2: 14.3, 21.5); TS09-C170 (186: 10.6–15.6); TS09-C180 (34: 12.8–17.6); TS09-C190 (16: 14.2–17.2); TS09-H1 (3: 13.5–15.4); TS09-H2 (4: 9.6–10.0); TS09-N180 (2: 16.5, 16.6); TS09-N190 (13: 12.5–17.6); TS09-ZY34 (101: 6.5–16.9); TS09-ZY35 (3: 8.9–10.6).

*Remarks.* The relation between this species and *L. kurilensis* Scarlato, 1981 merits more comparative study. Habe (1953) described another oblique species, *L. crassula* from the Sea of Japan (off Tsugaru Peninsula and near Sado Island). But Habe's species has more oblique, thinner and less inflated shell with straight hinge plate. Many specimens carry *Modiolus margaritaceus* on shell surface.

#### Limopsis tajimae (Sowerby, 1914) [Jn: Ō-shirasunagai] (Fig. 2K)

Material examined. TS09-HC150 (123: 10.8–34.2).

*Remarks.* This name was thought to be a junior synonym of *L. belcheri* (A. Adams and Reeve, 1850) (*e.g.*, Habe, 1977), but we retained *L. tajimae* as valid, because the photographs of type specimens in Higo *et al.* (2001) show minor morphological differences between both species. "Tajima" is an old name of Hyogo Prefecture, which is a part of the cost of the area covered by the present survey.

#### Takashi Okutani and Hiroshi Saito

# Order Mytiloida Family Mytilidae

## Modiolus margaritaceus (Nomura and Hatai, 1940) [Jn: Mamé-hibarigai] (Fig. 2L)

*Material examined.* TS09-C160 (3: 8.0–17.4); TS09-C180 (1: 8.7); TS09-HC150 (200<: 2.0–10.6); TS09-HC170 (2: 7.2, 7.4).

*Remarks.* Aggregately byssate on shell surface of *Limopsis obliqua*. They seem to utilize shell surface of *Limopsis* shell for hard stratum at settlement rather than the special commensalism.

#### Dacrydium vitreum (Möller, 1842) [Jn: Kitano-hibarigai] (Fig. 2M)

*Material examined.* TS09-OW08 (1: 2.5); TS09-OW09 (1: 2.5); TS09-OW21 (1: 3.0); TS09-OW28 (3: 2.4–2.5); TS09-OW30 (4: 3.0–3.5); TS09-OW31 (10: 2.1–2.9); TS09-OW36 (1: 2.0); TS09-OW37 (8: 1.5–2.2); TS09-OW39 (2: 2.2–3.5); TS09-OW41 (3: 1.7–2.6); TS09-OW43 (3: 2.5–3.5).

*Remarks.* This small bathyal mytilid is identifiable to be *D. minimum* Okutani and Izumidate, 1992 described from the Yamatotai Bank, 400–1200 m depth. However, Kamenev (2012) agreed with Scarlato (1981) and Coan *et al.* (2000) that this species along with *D. nipponicum* Okutani, 1975 represent infraspecific variabilities, otherwise young growth stages of circumboreal species, *D. vitreum* (Möller, 1842).

> Order Pectioida Family Pectinidae

### Delectopecten randolphi (Dall, 1897) [Jn: Ōhari-nadeshiko] (Fig. 2N)

*Material examined.* TS09-OW11 (3: 14.6–16.8); TS09-OW13 (2: 16.9–19.7); TS09-OW14 (1: 11.0); TS09-OW15 (1: 8.1); TS09-OW18 (142: 3.7–19.2); TS09-OW21 (5: 3.9–20.4); TS09-OW22 (2: 7.5, 15.0); TS09-OW24 (84: 5.4–27.1); TS09-OW26 (2: 14.1, 14.4); TS09-OW27 (1: 10.0); TS09-OW-29 (8: 9.2–19.7); TS09-OW30 (3: 19.7–21.3); TS09-OW31 (1: 2.9); TS09-OW32 (21: 9.7–26.5); TS09-OW37 (3: 12.6–14.0); TS09-OW44 (1: fractured); TS09-T108 (8: 7.0–12.7).

*Remarks.* Coan *et al.* (2000) applied the name of *D. vancouverensis* (Whiteaves, 1893) to this species.

#### Family Propeamussiidae

### Parvamussium alaskense (Dall, 1871) [Jn: Arasuka-nishiki] (Fig. 2O)

*Material examined.* TS09-BZ300 (2: 8.5, 17.6); TS09-BZ350 (3: 8.7–17.8); TS09-C450 (1: 21.8); TS09-N250 (2: 17.3, 19.0); TS09-N300 (15: 14.8–22.3); TS09-ZY10-1 (3: 15.6–17.0); TS09-ZY10-2 (3: 11.3–18.1); TS09-ZY27 (11: 15.4–23.6); TS09-ZY31 (8: 14.8–20.6); TS09-ZY53 (11: 15.4–24.4); TS09-ZY141 (28: 13.5–22.7); TS09-OW02 (9: 9.6–19.0); TS09-OW03 (2: 13.1–14.1); TS09-OW05 (1: 12.3).

Cyclocardia rjabininae (Scarlato, 1955) [Jn: Erimo-marufumigai] (Fig. 4A)

Material examined. TS09-C170 (1: 11.4)

*Remarks.* A single specimen is close to *C. ferruginea* (Clessin, 1888) in having about 25 radial ribs, but differs in having less pronouncedly prosogyrous beaks, and less convex ventral margin with angulated posterior margin generating sub-quadrate profile. This is thus referable to a subarctic species, *C. rjabininae* (= *C. erimoensis* Tiba, 1972 *fide* Scarlato, 1981), which is distributed from the Kamchatka, Okhotsk Sea to Hokkaido, southward to the present locality.

Family Astartidae

Tridonta polaris Dall, 1921 [Jn: Shijiminari-shiraogai] (Fig. 4B)

*Material examined.* TS09-C120 (103: 7.3–12.3); TS09-C170 (3: 6.7–9.6); TS-C180 (119: 7.1–12.0); TS09-N190 (2: 10.7, 11.3).

*Remarks.* Scarlato (1981) considered this taxon being a junior synonym of *T. borealis* Schumacher, 1817.

Order Anomalodesmata Family Pandoridae

*Pandorella otukai* Habe, 1952 [Jn: Nerigai] (Fig. 4C) *Material examined.* TS09-C170 (1: 11.2)

Family Periplomatidae

Periploma (Takashia) plane (Ozaki, 1958) [Jn. Ryūgū-hagaoromo] (Fig. 4D)

Material examined. TS09-ZY18 (2: 8.7–14.5).

*Remarks.* Scarlato and Kafanov (1988) had described a similar looking species, *Periploma subfragilis* from the Sea of Japan and southern Okhotsk Sea, 40–515 m depth, which was later considered to be conspecific with *P. aleutica* (Krause, 1885) by Coan *et al.* (2000). The present species has shorter posterior region and sharply truncated posterior end than Scarlato and Kafanov's species.

Family Poromyidae

Poromya castanea Habe, 1952 [Jn: Kuriiro-sunamégai] (Fig. 4E)

*Material examined.* TS09-BZ250 (2: 5.0, 8.2); TS09-BZ500 (1: 16.5); TS09-BZ650 (1: 12.9); TS09-C220 (5: 10.4–13.2); TS09-C250 (5: 7.5–15.4); TS09-C330 (1: 13.4); TS09-C350 (1: 14.4); TS09-C400 (TS09-C400(1: 15.4); TS09-C450 (1: 14.0); TS09-C650 (2: 12.7, 13.7); TS09-C700(1: 13.4); TS09-H2 1 (1: 11.6); TS09-H4 (1: 8.8); TS09-N250 (2: 10.0, 13.1); TS09-N450 (1: 16.2); TS09-ZY10–1(1: 12.7); TS09-ZY16-1 (5: 8.4–11.4); TS09-ZY16-2 (3: 10.6–13.4); TS09-ZY18 (7: 8.0–16.4); TS09-ZY25 (6: 9.9–11.9); TS09-ZY29-1 (12: 7.9–14.5); TS09-ZY29-3 (5: 11.7–14.3); TS09-ZY33 (1: 13.2); TS09-ZY34 (1: 10.1); TS09-ZY53 (1: 10.5);




Fig. 4. Hetroconchia. A. Cyclocardia rjabininae, C170; B. Tridonta prolata, C120; C. Pandorella otukai, C170; D. Periploma plane, St.18; E. Poromya castanea, C700; F. Cuspidaria trosaetes, OW08; G. Cardiomya behringensis, OW30; H. Cardiomya cf. gouldiana, OW05; I. Cardiomya sagamiana, OW04; J. Thyasira tokunagai, OW44; K. Axinulus yamatotaiensis, OW39; L. Mendicula ferruginosa, OW28; M. Montacuta sp. OW38; N. Hiatella orientalis OW02; O. Serripes groenlandica T104. Scales: 10 mm for F, G, O; 5 mm for A-E, H-J; 2 mm for K, L, N; 1 mm for M.

TS09-OW02 (2: 6.1, 14.5); TS09-OW03 (4: 12.5–16.2); TS09-OW04 (3: 11.8–15.8); TS09-OW09 (2: 13.9, 14.4); TS09-OW28 (1: 18.9); TS09-OW32 (1: 15.5).

#### Family Cuspidariidae

# Cuspidaria (Nordoneaera) trosaetes Dall, 1925 [Jn: Atsu-shakushi] (Fig. 4F)

*Material examined.* TS06-BZ700 (1: 24.1); TS09-H2 (1: 15.8); TS09-OW05 (1: 22.9); TS09-OW06 (1: 23.8); TS09-OW07 (4: 18.7–26.2); TS09-OW08 (1: 24.0); TS09-OW29 (2: 29.1); TS09-OW32 (1: 27.7); TS09-OW33 (2: 19.0, 25.5); TS09-OW41 (1: 25.2); TS09-OW47 (1: 15.7).

*Remarks.* Strangely enough, neither Lutaenko and Noseworthy (2012) nor Kamenev (2012) listed this species, despite it is one of representative bivalves of the Sea of Japan.

#### Cardiomya behringensis Leche, 1883 [Jn: Tengu-shakushi] (Fig. 4G)

*Material examined.* TS09-BZ250 (1: fractured); TS09-BZ400 (1: 12.7); TS09-BZ600 (3: 15.0–15.3); TS09-C100 (11: 11.8–21.1); TS09-C300 (7: 11.1–15.4); TS09-C650 (3: 13.2–17.7); TS09-N180 (1: 12.3); TS09-ZY16-1 (4: 1.7, 3 fractured); TS09-ZY16-2 (1: 13.7); TS09-ZY29-1 (2: 17.3, fractured); TS09-OW03 (2: fractured); TS09-OW04 (2: fractured); TS09-OW06 (2: 17.6); TS09-OW09 (1: 28.6); TS09-OW11 (1: 20.8); TS09-OW17 (1 : 17.6); TS09-OW18 (1: 14.1); TS09-OW21 (2: 14.5, fractured); TS09-OW25 (1: fractured); TS09-OW26 (10: 13.0–18.5); TS09-OW28 (3: 14.3–16.4); TS09-OW29 (7: 13.3–17.8); TS09-OW30 (21: 12.8–26.5): TS09-OW31 (1: 26.9); TS09-OW34 (1: 25.5); TS09-OW36 (1: 19.3); TS09-OW43 (1: 18.4); TS09-OW46 (1: fractured).

*Remarks.* This species represents a subarctic element. It ranges from the Bering Sea and northern North Pacific down south to the Sea of Japan and to Sagami Bay (Okutani *et al.*, 1988; Coan *et al.*, 2000; Higo *et al.*, 2001). Habe (1977) claimed that both *C. robiginosa* Okutani and Sakurai, 1964 from bathyal depths in Sagami Bay, and *C. behringensis okutanii* Scarlato, 1972 from the Sea of Japan are only phenotypes of this taxon.

#### Cardiomya cf. gouldiana (Hinds, 1843) [Jn: Himé-shakushi] (Fig. 4H)

Material examined. TS09-BZ500 (1: 9.1); TS09-OW05 (1: 12.3).

*Remarks.* The specimens under examination have higher disc than the typical ones. They merit further comparative studies using more materials from other localities.

Cardiomya sagamiana Okutani and Sakurai, 1964 [Jn: Sagami-himeshakushi] (Fig. 4I)

*Material examined.* TS09-C250 (1: fractured); TS09-N190 (1: 8.6); TS09-N450 (1: 10.4); TS09-OW04 (1: 11.4).

*Remarks.* The present specimen is separable from *C. behringensis* in having smaller shell with less number of radial ribs, which are as wide as inter-rib spaces, and more elongated rostrum. *C. gouldiana* is separable from this species in having more irregularly spaced radial ribs of which strong ones located near the base of rostrum. Habe (1977) considered that *C. sagamiana* Okutani and Sakurai, 1964 may be synonymised with *C. tosaensis* (Kuroda, 1948a). However, *C. tosaensis* has slender ribs, 18–20 in number, occasionally intercalated, and wider inter-rib spaces. *C. tosaensis* has strongly opisthogyrous beaks and upturned rostrum generating concave dorsal margin of the rostrum (Kikuchi *et al.* 1996; Higo *et al.*, 2001). Instead, *C. sagamiana* has more than 25 ribs, which are parallel-sided and as wide as or sometimes wider than inter-rib space, and less opisthogyrous beak and sub-straight rostral dorsal margin. Habe's suggestion cannot be supported.

# Order Veneroida Family Thyasiriidae

Thyasira (Thyasira) tokunagai Kuroda and Habe in Habe, 1951 [Jn: Hanashigai] (Fig. 4J)

*Material examined.* TS09-OW06 (1 : 13.2); TS09-OW07 (3: 12.2–15.4); TS09-OW08 (1: 13.8); TS09-OW11 (1 : 16.8); TS09-OW29 (1: 15.2); TS09-OW-30 (2: 13.9, 15.4); TS09-OW31 (9: 8.2–13.5); TS09-OW32 (1: 15.9); TS09-OW33 (1: 12.6); TS09-OW44 (2: 15.6, 18.4); TS09-OW45 (1: fractured).

Axinulus yamatotaiensis (Okutani and Izumidate, 1992) [Jn: Yamato-usu-hanashigai] (Fig. 4K)

*Material examined.* TS09-ZY18 (33: 1.2–2.8); TS09-OW11 (2: 2.1, 2.5) ; TS09-OW12 (1: 3.1); TS09-OW21 (5: 1.8–2.9); TS09-OW28 (11: 1.2–2.1); TS09-OW30 (10: 0.9–3.8); TS09-OW31 (11: 1.5–3.5); TS09-OW38 (29: 1.4–4.1); TS09-OW39 (4: 3.0–3.5); TS09-OW41 (2: 2.0, 2.1).

*Remarks.* The type locality of this species is Yamatotai Bank, central Japan Sea, 375 m depth, concurrent with the next species. Kamenev (2012) considered that this may be conspecific with *Adontorhina cyclia* Berry, 1947.

Mendicula ferruginosa (Forbes, 1844) [Jn: Sabitsuki-hanashigai] (Fig. 4L)

*Material examined.* TS09-ZY18 (136: 1.2–2.4); TS09-OW21 (1: 2.7); TS09-OW28 (1: 3.0); TS09-OW39 (1: 2.5).

*Remarks.* We have concluded that *Axinopsida rubiginosa* Okutani and Izumidate, 1992 described from the Yamatotai Bank is a synonym of a circumpolar species, *M. ferruginosa*, based on investigation on large number of the additional specimens collected by the R/V *Hakuho-maru* from the neighborhood of the Ensei Knoll (unpublished).

Family Galeonmatidae

Montacuta sp. (Fig. 4M)

Material examined. TS09-OW36 (1: 2.0); TS09-OW38 (2: 1.1, 2.0).

Family Hiatellidae

*Hiatella orientalis* (Yokoyama, 1920) [Jn: Kinumatoigai] (Fig. 4N) *Material examined*. TS09-BZ150 (1: 5.5); TS09-BZ250 (1: 8.7); TS09-OW02 (1: 6.6). *Remarks*. This species byssate onto sunken timbers.

### Family Cardiidae

*Serripes groenlandica* (Bruguière, 1789) [Jn: Uba-torigai] (Fig. 4O) *Material examined.* TS09-T104 (1: 25.5)

68

# CLASS SCAPHOPODA Order Dentaliida Family Dentaliidae

Striodentalium rhabdotum (Pilsbry, 1905) [Jn: Muchi-tsunogai] (Fig. 5A)
 Material examined. TS09-C150 (1: 15.0); TS09-C160 (1: 9.90); TS09-C170 (41: 18.6– 34.5); TS09-C190 (1: 29.4); TS09-HC150 (11: 25.3–33.7).

*Striodentalium tosaensis* (Habe, 1963) [Jn: Tosa-tsunogai] (Fig. 5B) *Material examined.* TS09-C160 (30: 26.8–37.2)

Family Fustiariidae

*Fustiaria nipponica* (Yokoyama, 1922) [Jn: Saké-tsunogai] (Fig. 5C) *Material examined.* TS09-OW02 (5: 31.9–36.7); TS09-OW3 (1: 29.2); TS09-OW41 (1: fractured); TS09-OW30 (2: fractured)




Fig. 5. Scaphopoda. A. Striodentalium rhabdotum, C170; B. Striodentalium tosaensis, C160; C. Fustiaria nipponica, OW02; D. Laevidentalium toyamaense, OW39; E. Laevidentalium coruscum, BZ350; F. Laevidentalium sp., C350; G. Gadilina sp. OW39. Scales: 10 mm for A-F; 5 mm for G.

#### Takashi Okutani and Hiroshi Saito

Family Laevidentaliidae

*Laevidentalium toyamaense* (Kuroda and Kikuchi, 1933) [Jn: Toyama-tsunogai] (Fig. 5D) *Material examined.* TS09-N400 (4: 34.9–56.6); TS09-OW30 (3: 34.4–48.3); TS09-OW31 (3: 30.3–43.1); TS09-OW39 (1: 44.4).

*Laevidentalium coruscum* (Pilsbry, 1905) [Jn: Setomono-tsunogai] (Fig. 5E) *Material examined.* TS09-C420 (1: 33.2); TS09-ZY350 (2: 20.5, 46.2)

## Laevidentalium sp. (Fig. 5F)

*Material examined.* TS09-C300 (1: 19.8); TS09-C350 (1: 17.2); TS09-C400 (2: 13.1, 29.9); TS09-N450 (1: 19.6); TS09-ZY29-1 (2: 22.2, 28.3); TS09-OW03 (fragmented shells 2: 24.5, 42.4); TS09-OW29 (1: fractured).

# Order Gadilida Family Gadilidae

#### Gadilia sp. (Fig. 5G)

*Material examined.* TS09-BZ300 (2: 5.0, 6.9); TS09-BZ350 (3: 6.3–10.2); TS09-ZY18 (3: 4.8–6.9); TS09-ZY29 (2: fractured); TS09-OW11 (1: 3.6); TS09-OW28 (6: 4.0–8.7); TS09-OW31 (5: 6.0–11.2); TS09-OW38 (12: 3.0–12.1); TS09-OW39 (1: 14); TS09-OW43 (1: 4.5); TS09-T107 (2: 24.6, 25.5).

#### Discussion

Twenty-nine species of bivalves and seven scaphopods (including four species identifiable only to the generic level) were discovered from the present material. The total number of specimens examined is over 5100, among which 4950 are bivalves. The constituents of the present material represent soft bottom endobiont fauna excluding a few byssate epibionts, such as *Delectopecten randolphi*, *Modiolus margaritacesus*, *Dacrydium vitreum* and *Hiatella orientalis*.

In spite of the fact that sampling of this survey was not quantitative, but numbers of individuals examined and collecting stations by species may indicate "relative abundance" and "frequency" (Tables 2 and 3).

Thus, four protobranchs, namely, *Acila divaricata*, *Nuculana robai*, *Portlandia toyamaensis*, and *Yoldiella philippiana* are most abundant and most frequent among the bivalves in the present material. It is interesting to note here that Yamashita (1978) found that *Portlandia japonica*, *Nuculana acinea* and *Acila divaricata* are among five dominant mollusks in trawl catch in the Yellow Sea. *Portlandia japonica* is close to *P. toyamaensis*, and *Nuculana acinacea* allies to *N. robai*, respectively, thus the dominancy of these species in the Yellow Sea may suggest a certain "parallel fauna" of the western sector of the Sea of Japan. Two septibranchs, *Poromya castanea* and *Cardiomya behringensis* are frequent, but less abundant than above-mentioned four protobranchs.

The major part of area covered by the present survey overlaps that reported by Ito (1967) and Tsuchida and Hayashi (1994). Ito listed 324 littoral to offshore bivalves, among which bathymetrical range for those taken by bottom-trawl were given. Depth ranges of species in Tables 4 are here compared with Ito's and Kamenev's data. Such a discrepancy may be caused by the fact that

Table 2. Ten "most abundant" bivalve species.

| Species                 | Numbers of specimen |  |  |
|-------------------------|---------------------|--|--|
| Yoldiella philippiana   | 1313                |  |  |
| Portlandia toyamaensis  | 1128                |  |  |
| Nuculana robai          | 570                 |  |  |
| Acila divaricata        | 468                 |  |  |
| Limopsis obliqua        | 371                 |  |  |
| Delectopecten randolphi | 284                 |  |  |
| Astarte polaris         | 227                 |  |  |
| Modiolus margaritaceus  | 206                 |  |  |
| Mendicula ferruginosa   | 139                 |  |  |
| Axinulus yamatotaiensis | 106                 |  |  |

Table 3. Ten "most frequent" bivalve species.

| Species                 | Numbers of positive station |  |  |
|-------------------------|-----------------------------|--|--|
| Portlandia toyamaensis  | 60                          |  |  |
| Nuculana robai          | 53                          |  |  |
| Poromya castanea        | 31                          |  |  |
| Yoldiella philippiana   | 29                          |  |  |
| Cardiomya behringensis  | 28                          |  |  |
| Acila divaricata        | 26                          |  |  |
| Delectopecten randolphi | 17                          |  |  |
| Parvamussium alaskense  | 14                          |  |  |
| Dacrydium vitreum       | 11                          |  |  |
| Thyasira tokunagai      | 11                          |  |  |

Table 4. Comparison of depth range data (in m). Over all distribution ranges are shown in Higo et al. (1999)

| Species                | Ito (1967)  | Kamenev (2012) | Presnt study | Higo et al. (1999) |
|------------------------|-------------|----------------|--------------|--------------------|
| Acila divaricata       | ND          | ND             | 191–211      | 50-350             |
| Nuculana robai         | ca. 250–400 | 83-2900        | 132-1504     | 100-335            |
| Portlandia toyamaensis | ca. 250–400 | ND             | 200-1295     | 100-600            |
| Yodiella philippiana   | ca. 350-450 | ND             | 600-1898     | 40-2230            |
| Poromya castanea       | ca. 175     | 30-950         | 211-1008     | 30-350             |
| Cardiomya behringensis | ca. 175–275 | 100-800        | 281-1985     | 40–500             |

Ito's survey was focused in shallower strata than the present investigation.

The present investigation revised vertical range for selected species in the Sea of Japan. In the most recent paper, Kamenev (2012) treated 26 deep-sea bivalves from the central and western sectors, as well as Primorye coast of the Sea of Japan. His data on bathymetrical range of distribution of every species also show a certain discrepancy form those of the present survey. This may because the geographical coverage of Kamenev's paper is more extensive than that of the present materials.

By referring to a huge number of past bibliographies, Lutaenko and Noseworthy (2012) published a catalogue of bivalves living along the cost of Primorye down south to the eastern coast of the Korean Peninsula, listing 367 species. In their catalogue, eight species in the present collection are lacking: *Petrasma pervernicosa, Nuculana arai, Yoldia similis, Limopsis obliqua, Dacrydium vitreum, Thyasira tokunagai, Periploma plane* and *Cuspidaria trosaetes*. It may because these bivalves may live more southerly than the geographical coverage by Lutaenko and Noseworthy (2012). For instance, they claimed that *Thyasira tokunagai* never occur in the Rus-

#### Takashi Okutani and Hiroshi Saito

| Assumed "elements"                           | Number of species | Ratio (%) |
|--|-------------------|-----------|
| Subarctic cold-water (+circumboreal) element | 8                 | 27.6      |
| Endemic element                              | 4                 | 13.8      |
| Temperate/intermediate-water element         | 15                | 51.7      |
| Unknown                                      | 2                 | 6.9       |

Table 5. Ratio of assumed "elements" classification of bivalves in the present material.

sian waters.

In comparison to Lutaenko and Noseworthy's work, Kamenev treated only 26 bivalve species living in bathyal and abyssal zones in the Sea of Japan. Only 12 species are common with the present material: *Leionucula tenuis*, *Nuculana robai*, *Portlandia toyamaensis* (=Megayoldia sp. of Kamenev), *Yoldiella philippiana* (?=Y. derjugini by Kamenev), *Dacrydium vitreum*, *Parvamussium alaskense*, *Axinulus yamatotaiensis* (?=Adontorhina cyclia by Kamenev), *Mendicula ferruginosa*, *Cyclocardia rjabininae*, *Hiatella orientalis* (?=H. arctica by Kamenev), *Cardiomya behringensis*, and *Poromya castanea*. This may because the difference of intensity of sampling by area and by depth.

In faunal element analyses, Lutaenko and Noseworthy (2012) proposed six elements, namely, Tropical-subtropical, subtropical, subtropical-low boreal, low boreal, widely distributed boreal+circumboreal, and boreal-arctic, while Kamenev (2012) classified into five categories: North Pacific-Arctic, Circumboreal-Arctic, North Pacific, Sea of Japan, and Northwest Pacific.

The present material contains apparent cold-water subarctic North Pacific elements including circumboreal species. For example, *Delectopecten randolphi, Parvamussium alaskense,, Cardio-mya behringensis, Mendicula ferruginosa* among others mixed with probable endemic species, namely, *Portlandia toyamaensis, Nuculana robai, Cuspidaria torsaetes,* and *Poromya castanea.* Most species are common to temperate intermediate-water fauna along the Pacific coast, such as off Sanriku Coast, and Sagami Bay, namely, *Acila divaricata, Petrasma pervernicosa,, Limopsis tajimae, Modiolus margariataceus, Cardiomya sagamiana* and others.

The probable ratio of each element, based on high degree of assumption in reference to the past records (*e.g.*, Habe, 1977: Scarlato 1981; Higo *et al.*, 1999; Coan *et al.*, 2000; Kamenev, 2012) and personal observations, may be like what is shown in Table 5.

Lumping Kamenev's data for comparison with this table, subarctic cold-water (arctic+ circumboreal) elements may be 30.8%, endemic elements, 19.2%, and temperate (North and Northwest Pacific) elements, 50.0%. It is interesting that both values do not show a spectacular difference between each other, in spite of the fact that sampling areas and depths are not the same.

Thus, the bivalve components represented by the present material is a mixture of cold-water elements conveyed by the Liman Current and temperate intermediate-water dwellers under the influence of the Tsushima Warm Current which is the major branch of the Kuroshio.

This general view will support Tsuchida and Hayashi's (1994) analyses of molluscan fauna below 150–200 m depth. They claimed that the said fauna occupies uppermost part of "the Japan Sea Intermediate Water" defined by Ogata (1972), and consisted by endemic species (such as *Portlandia toyamaensis*), cold currents species (such as *Parvamussium alaskense*) and those with bathyal habitat on the Pacific coast, namely, from off Sanriku Coast down south to Sagami Bay, Suruga Bay and Tosa Bay. The last-mentioned one is equivalent to "temperate/intermediate-water elements" in Table 5. They occupy more than half of the components indicating that they are the majority of bathyal bivalve fauna in the (south-) western sector of the Sea of Japan, and cold-

water subarctic and endemic elements are apparent but minor ones.

# Acknowledgements

We deeply thank to Drs. T. Kinoshita, Y. Ueda, T. Hirose, K. Fujiwara, and I. Yosho of the Fisheries Research Agency and the crew of the T/V *Tanshu-maru* of Kasumi High School, Hyogo Prefecture, for their warm cooperation of sampling specimens under study. We also extend our heartfelt gratitude to Drs. K. Hasegawa and H. Komatsu of the National Museum of Nature and Science for their effort in sampling on board the T/V *Tanshu-maru* as well as handling and sorting specimens on land laboratory.

## References

- Bieler, R. and P. M. Mikkelsen, 2006. Bivalvia a look at the branches. *Zoological Journal of the Linnean Society*, **128**: 223–235.
- Coan, E. V., P. V. Scott and F. R. Barnard, 2000. Bivalve seashells of western North America. Marine bivalve mollusks from arctic Alaska to Baja California. Santa Barbara Museum of Natural History Monograph, 2: i-viii+1–764.
- Fujiwara, Y., Okutani, T., Yamanaka, T., Kawato, M., Mizota, C., Fujikura, K., Yamamoto, T. and K. Okoshi, 2009. Solemya pervernicosa lives in sediment underneath submerged whale carcasses: Its biological significance. Venus, 68: 27–37.
- Habe, T. 1952. Benthic communities and molluscan thanocoenoses. Special Publication of the Japan Sea Regional Fisheries Research Laboratory on the 3rd Anniversary of its Foundation: 59–64.
- Habe, T. 1953. Limopsidae and Arcidae (I) in Japan. Illustrated Catalogue of Japanese Shells, (25): 201-213, pls. 29-30.
- Habe, T. 1958. Report on the Mollusca chiefly collected by the S.S. Sôyô-maru of the Imperial Fisheries Experimental Station on the continental shelf bordering Japan during the years 1922–1930. Part 3. Lamellibranchia (1). *Publications of the Seto Marine Biological Laboratory*, **4**: 241–280, pls. 11–13.
- Habe, T. 1961. Colored Illustrations of the Shells of Japan (II). 182 pp., 66 pls. Hoikusha, Osaka.
- Habe, T. 1964. Shells of the Western Pacific in Color, Vol. II. 233 pp., 66 pls. Hoikusha, Osaka.
- Habe, T. 1973. The molluscs of Tsukumo Bay, Noto Peninsula. Annual Report of the Noto Marine Laboratory, 13: 13-23.
- Habe, T. 1977. Systematics of Mollusca in Japan. Bivalvia and Scaphopoda. 372 pp. Zukan-no-Hokuryukan, Tokyo.
- Higo, S., Callomon, P. and Y. Goto, 1999. Catalogue and Bibliography of the Marine Shell-bearing Mollusca of Japan. 749 pp. Elle Scientific Publication, Yao.
- Higo, S., Callomon, P. and Goto, Y. 2001. *Catalogue and Bibliography of the Marine Shell-bearing Mollusca of Japan. Type Figures.* 208 pp. Elle Scientific Publication, Yao.
- Ito, K. 1954. A catalogue of the marine molluscan shells collected on the coast of Wakura, Noto Peninsula. Annual Report of Japan Sea Fisheries Research Laboratory, (1): 93–104.
- Ito, K. 1967. A catalogue of the marine molluscan shell-fish collected on the coast of and off Tajima, Hyogo Prefecture. Bulletin of Japan Sea Regional Fisheries Research Laboratory, (18): 39–91.
- Ito, K. 1969. Distribution of the molluscan shells in the surrounding areas of Sado and Awa Isls, Niigata Prefecture. Bulletin of Japan Sea Regional Fisheries Research Laboratory, (35): 23–127.
- Ito, K. 1978. The distribution of shell remains in the Mano Bay of Sado Island and its vicinity. *Bulletin of Japan Sea Regional Fisheries Research Laboratory* (29): 201–229.
- Ito, K. 1979. Addition to "The distribution of shell remains in the Mano Bay of Sado Island and its vicinity." Bulletin of Japan Sea Regional Fisheries Research Laboratory, (30): 41–66.
- Ito, K. 1981. Molluscan shells obtained by bottom trawl in the Sado Straits. Shibukitsubo (8): 6-10.
- Ito, K. 1985. Distribution of the molluscan shells in the surrounding areas of Sado and Awa Isls, Niigata Prefecture. Bulletin of Japan Sea Regional Fisheries Research Laboratory, (35): 23–127.
- Ito, K. 1989. Distribution of molluscan shells in the coastal areas of Chuetsu, Kaetsu and Sado Island, Niigata Prefecture, Japan. Bulletin of Japan Sea Regional Fisheries Research Laboratory, (39): 37–133.
- Ito, K. 1990. Distribution of molluscan shells in Wakasa Bay, Japan Sea. Bulletin of Japan Sea Regional Fisheries Research Laboratory, (40): 79–211.

- Ito, K., Matano, Y., Yamada, Y. and S. Igarashi, 1986. Shell species caught S/S Rokko-Maru off the coast Ishikawa Prefecture. Bulletin of Ishikawa Prefectural Fisheries Station, (4): 1–179.
- Kamenev, G.M. 2012. Species composition and distribution of bivalves in bathyal and abyssal depths of the Sea of Japan. *Deep-Sea Research II*, (86–87): 124–139.
- Kikuchi, N., Ohara, K., Otani, Y. and H. Katori (eds.), 1996. *Catalogue of the Shellfish Type Specimens Described by the Late Dr. Tokubei Kuroda in the Possession of Nishinomiya City*. 154 pp. Nishinomiya City.
- Kuroda, T. 1929. An illustrated catalogue of the Japanese shells. The Venus. A quarterly Journal devoted to the Study of Mollusca, 1: appendices 1–16.
- Kuroda, T. 1948a. Studies on Japanese species of *Cuspidaria. Venus: The Japanese Journal of Malacology*, **15**: 1–28, 2 pls.
- Kuroda, T. 1948b. Two new gigantic species of Solemya. Venus: The Japanese Journal of Malacology, 15: 29-32.
- Kuroda, T. 1957. A catalogue of molluscan shells of Sado Island, Sea of Japan. The Transaction of the Sado Natural History Society, 1: 13–32.
- Kuroda, T. and K. Kikuchi, 1933. Studies on molluscan fauna of Toyama Bay. *The Venus. A quarterly Journal devoted to the Study of Mollusca*, **4**: 1–14.
- Kurozumi, T. and E. Tsuchida, 2000. Nuculanidae. In: Okutani, T. (ed.) Marine Mollusks in Japan, Tokai University Press, Hatano, pp. 839–845.
- Lutaenko, K. A. and R. G. Noseworthy, 2012. Catalogue of the Living Bivalvia of the Continental Coast of the Sea of Japan (East Sea). 247 pp. Russian Academy of Sciences Far East Branch, A.V. Zhirmunsky Institute of Marine Biology and Russian Far East Malacological Society, Vladivostok, Dalnauka.
- Ogata, T. 1972. Ecology of main commercial species in the Japan Sea. Kaiyo-no-Kagaku, 4: 40-45.
- Okutani, T., Tagawa, M. and H. Horikawa, 1988. *Bivalves from Continental Shelf and Slope around Japan*. 190 pp. Japan Fisheries Resource Conservation Association, Tokyo.
- Sasaki, T., Muro, K. and M. Komatsu, 2006. Yoldiella philippiana (Nyst, 1844) (Bivalvia: Yoldiellidae) as the food sources of the sea-star Ctenodiscus crispatus. Chiribotan, 36: 125–127.
- Scarlato, O. A. 1981. Bivalve mollusks of temperate latitudes of the western portion of the Pacific Ocean. Fauna USSR. Zoological institute, Academia Nauka, USSR. 126: 1–479.
- Scarlato, O. A. and G. M. Kafanov, 1988. Contribution to the fauna of bivalve mollusks in the USSR Far East seas. Zoological Journal, 67: 937–942.
- Tsuchida, E. and S. Hori, 1996. Marine mollusks around Mishima and Tsunoshima Islands, Japan Sea, collected by the R/V *Tansei-Maru. Bulletin of the National Science Museum*. Series A (Zoology), **22**: 219–261.
- Tsuchida, E. and I. Hayashi, 1994. Characteristics of lower-sublittoral and bathyal mollusks in the western area of the Sea of Japan. *Bulletin of the Japan Sea National Fisheries Research Institute*, (44): 81–129.
- Yamashita, H. 1978. Studies on the benthic organisms collected from the East China Sea and the Yellow Sea V. Distribution of shellfish, Gastropoda, Scaphopoda and Pelecypoda. *Bulletin of the Seikai Regional Fisheries Research Laboratory*, **51**: 45–95.