Las Vegas Wash Coordination Committee







Las Vegas Wash Bat Survey, 2004-2005







October 2006





Las Vegas Wash Bat Survey, 2004-2005

SOUTHERN NEVADA WATER AUTHORITY Las Vegas Wash Project Coordination Team

Prepared For: Las Vegas Wash Coordination Committee

Prepared by:

Michael J. O'Farrell, Ph.D.¹ and Seth A. Shanahan²

¹O'Farrell Biological Consulting 7320 Heggie Avenue Las Vegas, Nevada 89113

²Southern Nevada Water Authority Las Vegas Wash Project Coordination Team 1900 E. Flamingo Road Las Vegas, Nevada 89119

ACKNOWLEDGEMENTS

We wish to thank the U.S. Bureau of Reclamation for providing funding to the Southern Nevada Water Authority under assistance agreement 03FG300027 for this study. The Southern Nevada Water Authority furnished the hardware to construct the three monitoring stations and provided personnel to service and maintain these units. Marissa Foster was invaluable for maintaining the monitoring stations and ensuring high quality data acquisition. Nick Rice contributed significantly with maintaining and configuring monitoring stations. Chris Corben has continued to provide advances in the analytic software allowing projects such as the present one to reach a successful conclusion. Chris Lowrey and Jason Williams provided invaluable help with statistics. Photographs on the cover of this document of the Townsend's big-eared bat (center, lower left) and California leaf-nosed bat (center, upper right) are courtesy of Bruce Lund. We would like to thank the members of the Research and Environmental Monitoring Study Team for reviewing this document and the Las Vegas Wash Coordination Committee for their continued support for this project and the implementation of the Las Vegas Wash Comprehensive Adaptive Management Plan.

Las Vegas Wash Bat Survey, 2004-2005

Table of Contents

Ackn	nowledgements	ii
Table	e of Contents	iii
List o	of Tables	iii
List o	of Figures	iv
List o	of Appendices	V
1.0	SUMMARY	1
2.0	INTRODUCTION	2
3.0	MATERIALS AND METHODS	2
4.0	RESULTS	4
5.0	DISCUSSION	23
6.0	LITERATURE CITED	27

List of Tables

Table 1.	Checklist of bats documented acoustically in Las Vegas Wash, 2004-2005	
	(Bradley et al., 2005)	5
Table 2.	Summary of Species Richness (number of species) and Index of Activity	
	(number of minutes of activity/nights of recording*100) at the three monitoring	
	stations in Las Vegas Wash, 2004-2005	6
Table 3.	Activity Index (number of minutes of activity/nights of recording*100) by	
	month and species at the Downstream Site, Las Vegas Wash, 2004. The number	
	of minutes of activity is given in Appendix A-2	7

Table 4.	Activity Index (number of minutes of activity/nights of recording*100) by	
	month and species at the Downstream Site, Las Vegas Wash, 2005. The	
	number of minutes of activity is given in Appendix A-3	8
Table 5.	Activity Index (number of minutes of activity/nights of recording*100) by	
	month and species at the Midstream Site, Las Vegas Wash, 2004. The number	
	of minutes of activity is given in Appendix A-4	9
Table 6.	Activity Index (number of minutes of activity/nights of recording*100) by	
	month and species at the Midstream Site, Las Vegas Wash, 2005. The number	
	of minutes of activity is given in Appendix A-5	10
Table 7.	Activity Index (number of minutes of activity/nights of recording*100) by	
	month and species at the Upstream Site, Las Vegas Wash, 2004. The number	
	of minutes of activity is given in Appendix A-6	11
Table 8.	Activity Index (number of minutes of activity/nights of recording*100) by	
	month and species at the Upstream Site, Las Vegas Wash, 2005. The number	
	of minutes of activity is given in Appendix A-7	12

List of Figures

Figure 1.	Locations of the three monitoring stations in Las Vegas Wash, Clark County,	
	Nevada	3
Figure 2.	Nightly activity by season for Myotis californicus, M. yumanensis, and	
	<i>Pipistrellus hesperus</i> at the Downstream Unit. Season 3 = Summer	14
Figure 3.	Nightly activity by season for Myotis californicus, M. yumanensis, and	
	<i>Pipistrellus hesperus</i> at the Midstream Unit. Season 3 = Summer	15
Figure 4.	Nightly activity by season for Myotis californicus, M. yumanensis, and	
	<i>Pipistrellus hesperus</i> at the Upstream Unit. Season 3 = Summer	16
Figure 5.	Nightly activity by season for Eptesicus fuscus, Lasiurus xanthinus, and	
	<i>Tadarida brasiliensis</i> at the Downstream Unit. Season 3 = Summer	17

Figure 6.	Nightly activity by season for Antrozous pallidus, Eptesicus fuscus, Lasiurus	
	xanthinus, and Tadarida brasiliensis at the Midstream Unit.	
	Season 3 = Summer1	8
Figure 7.	Nightly activity by season for Eptesicus fuscus, Lasiurus xanthinus, and	
	<i>Tadarida brasiliensis</i> at the Upstream Unit. Season 3 = Summer1	9
Figure 8.	Nightly activity by season for Lasiurus blossevillii and L. cinereus at the	
	Downstream Unit. Season 2 = Spring; Season 3 = Summer; Season 4 = Fall2	0
Figure 9.	Nightly activity by season for Corynorhinus townsendii, Lasiurus blossevillii	
	and <i>L. cinereus</i> at the Downstream Unit. Season 2 = Spring;	
	Season 3 = Summer; Season 4 = Fall2	1
Figure 10.	Nightly activity by season for Antrozous pallidus, Lasiurus blossevillii and L.	
	<i>cinereus</i> at the Upstream Unit. Season $2 =$ Spring; Season $3 =$ Summer;	
	Season 4 = Fall	2

List of Appendices

Appendix A	Raw data of sampling effort and number of minutes of activity at the three
	acoustic monitoring stations in Las Vegas Wash, Clark County, Nevada during
	the present study (2004-2005)

Appendix B Representative vocal signatures of each species of bat detected within Las Vegas Wash, Clark County, Nevada during the present study (2004-2005)

1.0 SUMMARY

Three continuous acoustic monitoring stations were established in the Las Vegas Wash (Wash) approximately 1.6 km apart in January 2004. Sites were intentionally selected to sample the range of microhabitats available. The Downstream Station is located in a broad open portion of channel that includes patches of common reed (*Phragmites australis*), quail bush (*Atriplex lentiformis var. lentiformis*), and tamarisk (*Tamarix ramosissima*). The Midstream Station is located in a backwater marsh habitat bordered by a dense stand of common reed and a patchy distribution of open water, unvegetated sandbars, and dense tamarisk. The Upstream Station is located along a narrow, incised portion of the Wash 4 m below the historical floodplain and is bordered by dense tamarisk and common reed.

A total of 17 species were documented for 2004 and 2005; eight are listed as Federal Species of Special Concern, four are State-listed Sensitive, and four are State-listed Protected. Fifty percent of all bat activity was recorded at the Upstream Station. The greatest species richness was found at the Downstream Station with 16 species and the least was found at the Midstream Station with 13 species. Four species (Myotis yumanensis, My. californicus, Pipistrellus hesperus, and *Tadarida brasiliensis*) comprised \geq 90% of the activity at the Downstream Station both years and the Midstream Station in 2004 and My. californicus was replaced by Lasiurus cinereus in 2005. Three of the species (My. californicus, M. yumanensis, and T. brasiliensis) were core species at the Upstream Station but required Lasiurus xanthinus, and Eptesicus fuscus in 2004 and L. *xanthinus* and *P. hesperus* in 2005 to account for \geq 90% of activity. Based on the amount of time spent at each monitoring station, habitat selection was determined for six species: P hesperus spent 49 and 54% of the time (2004 and 2005, respectively) at the Downstream Station; Antrozous pallidus (57 and 69%, 2004 and 2005, respectively) and Corynorhinus townsendii (62%) selected the Midstream Station; and, T brasiliensis (65 and 55%, 2004 and 2005, respectively), L. xanthinus (66 and 96%, 2004 and 2005, respectively), and E. fuscus (92 and 90%, 2004 and 2005, respectively) predominated at the Upstream Station. Some species showed crepuscular activity with the peak within the first hour after sunset, minor activity through the night, and a small but distinct peak within the hour prior to sunrise. Others showed a somewhat later peak and then prolonged moderate to high activity through most of the night. A few species demonstrated a later peak around 4-5 hours after sunset and then declining activity through the remainder of the night.

Of the 17 species documented along the Wash in 2004-2005, four were uncommon statewide (*Macrotus californicus, L. xanthinus, Nyctinomops macrotis*, and *Eumops perotis*) and five had never been found in Las Vegas Valley before (*Myotis ciliolabrum, M. thysanodes, M. yumanensis, Lasiurus blossevillii,* and *Idionycteris phyllotis*). The sensitive *C. townsendii* was found consistently within the Wash from spring through fall indicating the potential of a nearby maternity roost. Most species comprise a breeding community. Two of the migratory species (*L. cinereus* and *L. blossevillii*) were found in small numbers through the summer. These individuals probably composed of males and non-reproductive females. Although some species may roost long distances from the Wash, it is clearly used as an important foraging area. Four of the species are known to be particularly quiet and difficult to detect acoustically (*A. pallidus, C. townsendii, M. thysanodes*, and *Macrotus californicus*) indicating a more widespread use and quantity of activity within the Wash.

The present study provides an initial database of unprecedented detail of bat presence, activity, and habitat use within the Wash. The data demonstrate clearly that activity was variable from night to night and year to year. These variations are probably due to changes in weather patterns and other unknown abiotic and biotic factors. Only a long-term database will address these factors.

2.0 INTRODUCTION

Prior to 1954, all records of bat occurrence were based on shooting, finding dead animals, or locating a roost site (Hall, 1946). In 1954, mist nets were introduced to North American bat work (Dalquest, 1954), resulting in the ability to conduct focused surveys. Little was known about bat occurrence and distribution in southern Nevada until mist net studies were initiated by me in 1964. These studies were confined to small water holes that could be effectively netted. Thus the sites studied were confined to the fringes of the Las Vegas Valley and beyond.

Although mist nets provide an enhanced ability to study localized bat faunas, there is considerable bias inherent in their use (Kunz and Kurta, 1988). Technological advances over the past decade have produced acoustic equipment capable of recording and displaying the time-frequency structure of echolocation calls which then allows identification of the vocalizing species (O'Farrell, 1997; O'Farrell et al., 1999). Acoustic surveys have limitations, particularly for quiet species (O'Farrell and Gannon, 1999). However, significantly more species can be documented by acoustic means than standard capture methods (Kalko et al., 1996; O'Farrell and Gannon, 1999; Ochoa et al., 2000).

The purpose of the present study is to provide a baseline of knowledge on temporal changes in inventory and differential habitat use within the Wash. Because the baseline is being accrued during the initial phase of an extensive riparian restoration program in the Wash, the effects of the program can be documented on resident and transient bat populations. This is a final report of the initial phase of baseline collection from January 2004 through December 2005.

3.0 MATERIALS AND METHODS

Three acoustic monitoring stations were established at select sites within the Wash that reflect the range of habitat configurations present (Figure 1). The Downstream Station was located in a broad open portion of channel (25 m wide) with tamarisk, patches of common reed, and quail bush nearby. The unit sampled a volume over this open area. The Midstream Station was located in a backwater marsh habitat created behind one of the erosion control structures. The station sampled a volume above a dense stand of common reed and cattails (*Typha domingensis*) although a portion of the sampling volume includes a patchy distribution of open water, unvegetated sandbars, and dense tamarisk. The Upstream Station was located along a narrow portion of the Wash where the active channel has incised the historical floodplain by 4 m. The station sampled a 10 m wide portion of the stream, which was bordered on the north by dense tamarisk and the south by a moderately vegetated sandbar of tamarisk and common reed. All stations were deployed and activated on January 7, 2004. However, technical problems with the Midstream station prevented data collection until February 5, 2004.

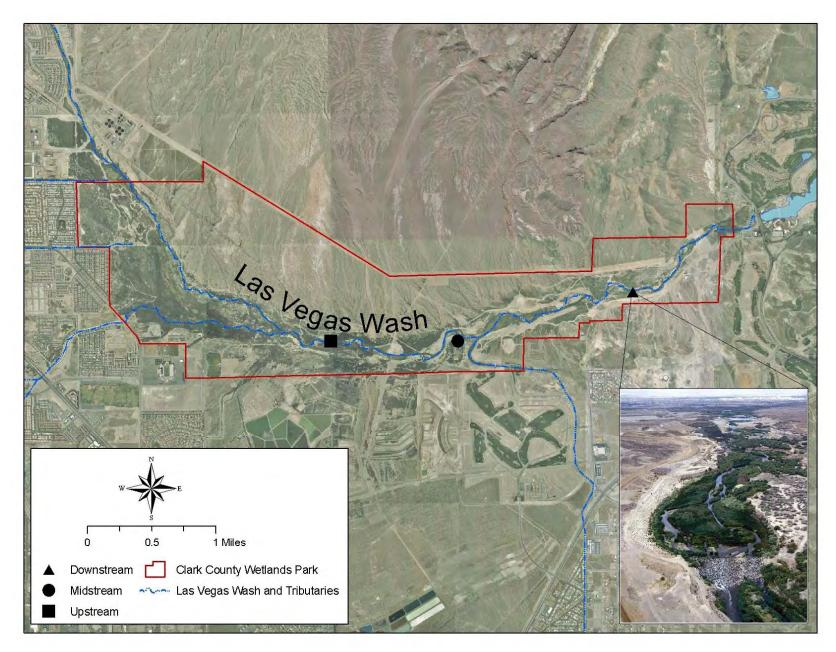


Figure 1: Locations of the three monitoring stations in Las Vegas Wash, Clark County, Nevada.

Likewise, during the first few months of data collection there were periodic gaps in data collection due to minor technical problems or extraneous noise, primarily from insects. Techniques were developed to orient the reflector to minimize general noise and judicious pruning of vegetation directly within the envelope of detection likewise minimized deleterious insect noise.

Each station contained an Anabat II bat detector with the microphone (i.e., transducer) encased in a protective shroud utilizing a reflector plate to collect bat vocalizations and mounted on a post approximately 3 m above ground level. The remaining equipment consisted of a Compact Flash Zero Crossings Analysis Interface Module (CF ZCAIM), a 5-watt solar panel, two rechargeable batteries, and a solar charge controller encased in a weatherproof NEMA case. The detector and CF ZCAIM were obtained from Titley Electronics, Ballina, New South Wales, Australia. In addition, a Hobo Pro Series temperature and humidity data logger (Onset Computer Corporation, Bourne, Massachusetts) were housed in a solar radiation shield and mounted on the microphone post.

Identification of species followed the methods of O'Farrell et al., 1999, based on frequency characteristics, call shape, and comparison with a comprehensive library of vocal signatures developed by O'Farrell and colleagues. Thus, species richness (# species verified as present) was obtained for each location. A key feature of the Anabat system is that each file saved to the computer is named with a time date code (e.g., B8012024.16#, where B = 2001, 8 = August, 01 = day of the month, 2024.16 = 8:24:16 PM). Thus, activity data was derived for each monitoring station. Relative abundance, or the magnitude of each species contribution to spatial use, was obtained using an Index of Activity (IA) modified from Miller (2001). The method is based upon the presence/absence of a species occurrence within 1-minute time increments. Thus, IA was the sum of increments with a species presence divided by the unit effort (IA = # minutes/nights of recording*100).

Statistical analyses were performed using SPSS (version 14.0). Standardized occurrence data (IA) were used to compare abundance/use of each species by habitat between years, which prompted use of a multiple analysis of variance (MANOVA) followed by Tukey-Kramer multiple comparisons (Zar, 1996). Statistical significance was determined using a P < 0.05 value for all tests.

4.0 RESULTS

A total of 17 species of bats have been recorded to date within the Wash (Table 1). Eight of the species are listed as Federal Species of Special Concern, four of them are State-listed Sensitive and four are State-listed Protected. Species richness varied among the sites and from year to year but no site demonstrated the entire inventory of species found within the Wash (Table 2). The trend was for species to be absent during 2005 although one species (*Lasionycteris noctivagans*) was added to the inventory at the Downstream Station. *Myotis thysanodes* was only found at the Downstream and Upstream stations and was absent at both in 2005. *Macrotus californicus* was only found at the Downstream Station and was absent in 2005.

The sampling effort generated differences among the three sites as well as from year to year at a specific site (Table 2; Appendix A-1). All measures of sampling effort (number of files, number of calls, and number of minutes) showed similar trends with a sharp drop in activity from 2004 to

Family Name	Species Name	Common Name
Phyllostomidae	Macrotus californicus	California Leaf-nosed Bat **,++
Vacantilianidaa	Mustia selifornious	California Mustia
Vespertilionidae	Myotis californicus	California Myotis
Vespertilionidae	Myotis ciliolabrum	Western Small-footed Myotis ++
Vespertilionidae	Myotis thysanodes	Fringed Myotis ‡,++
Vespertilionidae	Myotis yumanensis	Yuma Myotis ++
Vespertilionidae	Lasionycteris noctivagans	Silver-haired Bat
Vespertilionidae	Lasiurus blossevillii	Western Red Bat **
Vespertilionidae	Lasiurus cinereus	Hoary Bat
Vespertilionidae	Lasiurus xanthinus	Western Yellow Bat
Vespertilionidae	Pipistrellus hesperus	Western Pipistrelle
Vespertilionidae	Eptesicus fuscus	Big Brown Bat
Vespertilionidae	Corynorhinus townsendii townsendii	Pacific Western Big-eared Bat **,++
Vespertilionidae	Idionycteris phyllotis	Allen's Big-eared Bat ‡,++
Vespertilionidae	Antrozous pallidus	Pallid Bat ‡
Molossidae	Tadarida brasiliensis	Brazilian Free-tailed Bat ‡
Molossidae	Nyctinomops macrotis	Big Free-tailed Bat ++
Molossidae	Eumops perotis californicus	Greater Western Mastiff Bat **,++

Table 1: Checklist of bats documented acoustically in Las Vegas Wash, 2004-2005(Bradley et al., 2005).

** State-listed Sensitive

[‡]State-listed Protected

⁺⁺ Federal Species of Special Concern (formerly Category 2 for Federal Listing)

2005: a 25% decrease at the Downstream Station, a 57% decrease at the Midstream Station, and a 43% decrease at the Upstream Station.

The Downstream Station demonstrated the greatest species richness (16 species for both years combined), lacking only *Idionycteris phyllotis* (Tables 3 and 4; Appendices A-2 and A-3). Four to five species were active through the winter although seven species were recorded in February 2005. The winter was the least active in number of minutes present. Mid-to late summer through early fall had the greatest activity in both years. Spring was the second most active season in both years. In 2004, *Tadarida brasiliensis, Pipistrellus hesperus,* and *Myotis yumanensis* were the primary species with *My. californicus, Lasiurus xanthinus, L. cinereus,* and *Eptesicus fuscus* as secondary in contribution to activity levels. In 2005, *T. brasiliensis* was the primary species and *M. yumanensis, P. hesperus,* and *My. californicus* were secondary in contribution to activity levels. In 2005 although *Lasionycteris noctivagans* only occurred in mid-fall 2005. Consistent, low activity of *Corynorhinus townsendii* from March through October 2004 is noteworthy as is the reduction in 2005 to July through October. This was the only site with

		Downstream	Midstream	Upstream
Species Richness				
	2004	15	13	14
	2005	14	13	13
Number of Minute	es			
	2004	101,614	66,127	168,428
	2005	76,134	28,594	95,305
Total		177,748	94,721	263,734

Table 2: Summary of Species Richness (number of species) and Index of Activity (number of minutes of activity/nights of recording*100) at the three monitoring stations in Las Vegas Wash, 2004-2005.

Macrotus californicus.

The Midstream Station demonstrated the smallest species richness (13 species for both years combined), lacking *Ma. californicus*, *M. thysanodes*, *L. noctivagans*, and *N. macrotis* (Tables 5 and 6; Appendices A-4 and A-5). Three to four species were active through the winter although January and March 2004 and December 2005 were lost due to equipment problems. The winter was the

least active in number of minutes present although a large presence of *T. brasiliensis* occurred in February 2004. Mid- to late summer through early fall had the greatest activity in both years. Spring was the second most active season in both years. In 2004, *My. californicus, Pipistrellus hesperus*, and *M. yumanensis* were the primary species with *T. brasiliensis, Lasiurus xanthinus, and A. pallidus* as secondary in contribution to activity levels. In 2005, *L. cinereus* and *M. yumanensis* were the primary species with *T. brasiliensis, P. hesperus*, and *A. pallidus* were secondary in contribution to activity levels. The primary migratory species (*Lasiurus* spp.) were minor components in 2005 except for the significant presence of *L. cinereus* in 2005 and the increase in *L. blossevillii* by a factor of 10. Consistent, moderate activity of *C. townsendii* from May through October 2004 was three times greater than found at the other stations; the reduction in activity stretching from March through September 2005 remained three times greater than the other stations. This was the only site that demonstrated presence of *I. phyllotis*.

The Upstream Station was intermediate in species richness (14 species for both years combined), lacking *Ma. californicus, I. phyllotis,* and *L. noctivagans* (Tables 7 and 8; Appendices A-6 and A-7). Four to six species were active through the winter although seven species were recorded in February 2004. The winter was the least active in number of minutes present. Summer through mid-fall had the greatest activity in both years with the peak occurring in late summer. Spring was the second most active season in both years. In both years, *T. brasiliensis* was the overwhelming primary species with *My. californicus, M. yumanensis, L. xanthinus, E. fuscus,* and *P. hesperus* as secondary in contribution to activity levels. The primary migratory species (*Lasiurus* spp.) were reduced in activity in 2005 although *L. xanthinus* was secondary in importance for both years. Consistent, low activity of *C. townsendii* was restricted to summer months.

Either four or five species accounted for $\ge 90\%$ of the minutes of activity at all sites in both years (Tables 3-8; Appendices A-2 to A-7). At the Downstream Station, *P. hesperus*, *T. brasiliensis*, *M*.

Species	Jan ^a	Feb	Mar	Apr	May	Jun	Jul	Aug	Sep	Oct	Nov	Dec	Total
Antrozous pallidus	12	0	16	27	23	37	61	61	43	19	3	0	303
Corynorhinus townsendii	0	0	19	10	3	17	10	10	23	3	0	0	95
Eptesicus fuscus	0	3	65	250	103	147	13	87	250	0	0	0	918
Eumops perotis	0	0	0	0	0	17	3	0	23	0	0	0	43
Lasiurus blossevillii	0	0	113	3	3	0	0	0	0	3	0	0	123
Lasiurus cinereus	0	0	55	597	113	0	6	245	30	13	10	0	1069
Lasiurus xanthinus	0	0	242	103	135	167	187	2519	3700	606	263	39	7962
Macrotus californicus	0	0	0	0	0	0	3	0	0	0	0	0	3
Myotis californicus	12	172	832	587	1381	2040	1561	2597	3340	1210	47	6	13785
Myotis ciliolabrum	0	0	0	0	6	0	3	3	3	0	0	0	16
Myotis thysanodes	0	0	0	0	0	0	3	0	0	0	0	0	3
Myotis yumanensis	32	17	552	223	258	797	2903	7868	7857	1487	73	10	22077
Nyctinomops macrotis	0	0	0	0	0	0	0	0	0	13	0	0	13
Pipistrellus hesperus	20	103	2397	637	1513	2847	5942	7068	6470	1184	123	29	28332
Tadarida brasiliensis	220	707	3648	4767	2810	2543	1826	4503	4153	819	730	145	26872
Total	296	1003	7939	7203	6348	8610	12523	24961	25893	5358	1250	229	101614

Table 3: Activity Index (number of minutes of activity/nights of recording*100) by month and species at the Downstream Site, Las Vegas Wash, 2004. The number of minutes of activity is given in Appendix A-2.

^a No records for January 1-6

Species	Jan	Feb	Mar	Apr	May	Jun	Jul ^a	Aug	Sep	Oct	Nov	Dec	Total
Antrozous pallidus	0	0	6	13	23	23	60	48	40	0	0	0	214
Corynorhinus townsendii	0	0	0	0	0	0	4	3	3	10	0	0	20
Eptesicus fuscus	0	32	55	27	10	13	24	32	90	55	7	0	344
Eumops perotis	0	0	3	0	0	3	36	6	10	10	0	0	69
Lasionycteris noctivagans	0	0	0	0	0	0	0	0	0	3	0	0	3
Lasiurus blossevillii	0	0	0	3	0	0	0	0	7	3	0	0	13
Lasiurus cinereus	0	4	13	77	77	3	0	26	93	3	0	0	296
Lasiurus xanthinus	0	0	16	10	26	87	56	45	87	42	10	3	382
Myotis californicus	6	14	248	383	558	990	1456	703	1827	1474	73	16	7750
Myotis ciliolabrum	0	4	0	0	0	0	0	0	7	0	0	0	10
Myotis yumanensis	3	39	148	207	819	1440	2728	3926	6587	2229	673	84	18884
Nyctinomops macrotis	0	0	0	3	0	3	0	6	20	0	0	0	33
Pipistrellus hesperus	29	50	226	420	1200	1780	4224	3916	2943	726	507	29	16050
Tadarida brasiliensis	368	832	2526	7147	4294	2973	2500	4210	3420	2503	893	400	32065
Total	406	975	3242	8290	7006	7317	11088	12923	15133	7058	2163	532	76134

Table 4: Activity Index (number of minutes of activity/nights of recording*100) by month and species at the Downstream Site,Las Vegas Wash, 2005. The number of minutes of activity is given in Appendix A-3.

^{**a**} No records for July 11-14 and 30-31

Species	Jan	Feb ^a	Mar	Apr ^b	May	Jun	Jul	Aug	Sep	Oct	Nov ^c	Dec ^d	Total
Antrozous pallidus	-	31	-	77	410	400	481	687	193	13	0	0	2292
Corynorhinus townsendii	-	0	-	0	16	27	106	52	7	39	0	0	246
Eptesicus fuscus	-	0	-	8	129	113	103	294	127	6	0	0	780
Eumops perotis	-	0	-	0	0	0	0	0	3	0	0	0	3
Idionycteris phyllotis	-	0	-	0	0	0	0	0	3	0	0	0	3
Lasiurus blossevillii	-	0	-	0	6	3	0	3	7	3	0	0	23
Lasiurus cinereus	-	0	-	0	0	3	0	0	10	0	0	0	13
Lasiurus xanthinus	-	0	-	65	174	163	384	761	1547	119	119	10	3343
Myotis californicus	-	13	-	319	781	1670	4503	6071	5963	2216	24	3	21563
Myotis ciliolabrum	-	0	-	0	3	13	3	19	13	3	0	0	56
Myotis yumanensis	-	0	-	15	235	637	1548	4477	7553	1542	71	7	16087
Pipistrellus hesperus	-	19	-	100	510	1290	5197	4400	3677	874	29	3	16098
Tadarida brasiliensis	-	1150	-	515	623	337	461	716	1210	442	152	13	5620
Total	-	1213	-	1100	2887	4657	12787	17481	20313	5258	395	37	66127

Table 5: Activity Index (number of minutes of activity/nights of recording*100) by month and species at the Midstream Site,Las Vegas Wash, 2004. The number of minutes of activity is given in Appendix A-4.

^{**a**} No records for February 1-4 and 21-29

^b No records for April 1-4

^c No records for November 22-30

d No records for December 1

Species	Jan ^a	Feb	Mar	Apr	May	Jun	Jul	Aug	Sep	Oct	Nov ^b	Dec	Total
Antrozous pallidus	0	0	0	23	252	683	232	103	50	0	0	-	1344
Corynorhinus townsendii	0	0	3	0	3	30	10	16	10	0	0	-	72
Eptesicus fuscus	0	0	13	0	6	47	58	48	33	0	0	-	206
Eumops perotis	0	0	0	0	0	0	3	6	0	0	0	-	10
Idionycteris phyllotis	0	0	0	10	13	0	3	3	0	0	0	-	29
Lasiurus blossevillii	0	0	16	3	23	33	103	61	0	0	0	-	240
Lasiurus cinereus	4	11	71	67	413	1493	2906	926	2403	1558	0	-	9852
Lasiurus xanthinus	0	0	0	0	10	0	6	0	0	0	0	-	16
Myotis californicus	0	0	0	0	10	0	0	3	3	3	0	-	19
Myotis ciliolabrum	0	0	0	0	0	0	0	0	0	6	0	-	6
Myotis yumanensis	0	4	32	77	271	523	1739	1823	3000	768	11	-	8247
Pipistrellus hesperus	21	4	26	77	365	660	1510	723	670	145	0	-	4199
Tadarida brasiliensis	96	96	532	780	448	580	458	316	170	242	633	-	4353
Total	121	114	694	1037	1813	4050	7029	4029	6340	2723	644	-	28594

Table 6: Activity Index (number of minutes of activity/nights of recording*100) by month and species at the Midstream Site,Las Vegas Wash, 2005. The number of minutes of activity is given in Appendix A-5.

^a No records for January 8-10

b No records for November 5-16 and 22-30

Species	Jan ^a	Feb	Mar ^b	Apr ^c	May ^d	Jun ^e	Jul ^f	Aug	Sep ^g	Oct ^h	Nov	Dec ⁱ	Total
Antrozous pallidus	0	17	28	36	73	358	396	365	87	79	13	3	1455
Corynorhinus townsendii	0	0	0	7	0	8	54	6	0	0	0	0	75
Eptesicus fuscus	0	45	244	1143	445	2185	9979	4145	209	4	13	3	18415
Eumops perotis	0	0	0	0	0	0	0	0	0	4	0	0	4
Lasiurus blossevillii	0	0	0	0	0	8	4	13	4	29	0	0	58
Lasiurus cinereus	0	3	56	521	27	0	121	97	74	0	0	0	900
Lasiurus xanthinus	0	79	1164	279	882	1446	3332	8506	4883	1025	237	7	21840
Myotis californicus	4	31	348	657	664	2431	5568	6039	6070	2217	13	0	24041
Myotis ciliolabrum	0	0	0	0	0	0	29	6	4	17	0	0	56
Myotis thysanodes	0	0	0	7	0	0	0	0	0	0	0	0	7
Myotis yumanensis	4	7	104	143	227	354	2579	9358	11757	3021	60	10	27623
Nyctinomops macrotis	0	0	0	0	0	0	0	3	0	0	0	0	3
Pipistrellus hesperus	8	0	116	93	136	388	3804	4542	3774	288	17	7	13172
Tadarida brasiliensis	292	359	4484	3464	2327	3181	14164	19519	8504	3871	417	197	60779
Total	308	541	6544	6350	4782	10358	40029	52600	35365	10554	770	228	168428

Table 7: Activity Index (number of minutes of activity/nights of recording*100) by month and species at the Upstream Site,Las Vegas Wash, 2004. The number of minutes of activity is given in Appendix A-6.

^a No records for January 1-6	^f No records for July 1 and 14-15
^b No records for March 26-31	^g No records for September 24-30
^c No records for April 1-8 and 23-30	^h No records for October 1-7
^d No records for May 1-20	ⁱ No records for December 30-31
^e No records for June 27-30	

Species	Jan ^a	Feb	Mar	Apr	May ^b	Jun ^c	Jul ^d	Aug	Sep	Oct	Nov	Dec	Total
Antrozous pallidus	-	0	-	7	28	158	111	35	33	3	0	0	375
Corynorhinus townsendii	-	0	-	0	0	4	17	3	0	0	0	0	24
Eptesicus fuscus	-	0	-	30	97	2008	1667	219	817	110	10	29	4986
Eumops perotis	-	0	-	0	0	0	0	3	0	0	0	0	3
Lasiurus blossevillii	-	0	-	3	0	0	0	0	27	55	0	0	85
Lasiurus cinereus	-	0	-	43	55	4	0	23	127	6	0	0	258
Lasiurus xanthinus	-	5	-	23	493	1485	878	2945	2920	1035	7	0	9791
Myotis californicus	-	10	-	107	345	892	1856	629	1947	1832	3	3	7623
Myotis ciliolabrum	-	0	-	0	0	0	56	0	7	0	0	0	62
Myotis yumanensis	-	5	-	77	766	2477	4411	3697	5550	1842	87	6	18917
Nyctinomops macrotis	-	0	-	0	0	0	0	0	7	0	0	0	7
Pipistrellus hesperus	-	5	-	90	355	1023	3561	2371	1633	390	33	6	9469
Tadarida brasiliensis	-	90	-	4763	4328	6958	7922	6248	4083	7255	607	1452	43706
Total	-	114	-	5143	6466	15008	20478	16174	17150	12529	747	1497	95305

Table 8: Activity Index (number of minutes of activity/nights of recording*100) by month and species at the Upstream Site,Las Vegas Wash, 2005. The number of minutes of activity is given in Appendix 7.

^a No records for February 1-3 and 25-28

^b No records for May 30-31

^c No records for 27-30

d No records for July 1-5, 9-14 and 30-31

yumanensis, and *My.californicus* comprised 90 and 98% for 2004 and 2005, respectively. The same species assemblage accounted for 90% of the activity at the Midstream Station in 2004 but in 2005, *My. californicus* was a minor component and was replaced by *L. cinereus* thus accounting for 97% of the activity in 2005. At the Upstream Station, *T. brasiliensis, M. yumanensis, L. xanthinus* and *My.californicus* comprised the core species but required *E. fuscus* in 2004 to account for 91% and *P. hesperus* in 2005 to account for 94% of the activity.

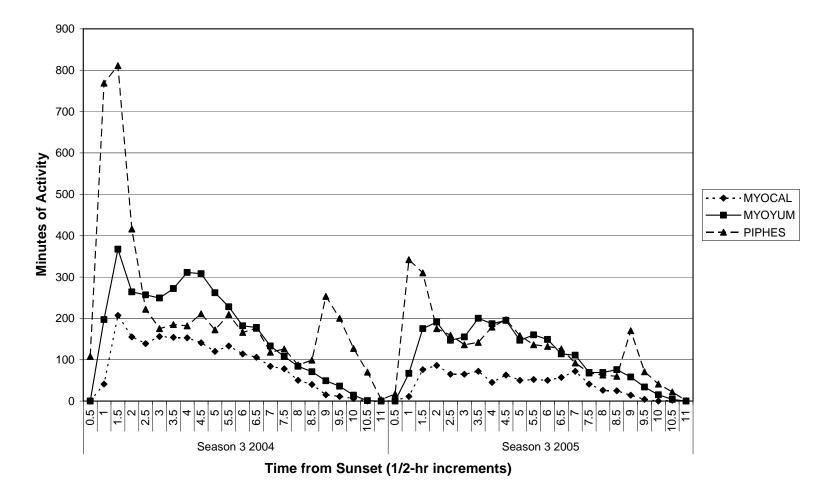
An examination of bat occurrence and abundance among the three habitat types and between years showed significant differences (MANOVA for habitat F = 2.479, d.f. = 34, P < 0.0001; and year F = 2.389, d.f. = 17, P < 0.05). A comparison of mean differences between sites revealed three species selected Upstream more than either Midstream or Downstream habitats: *E. fuscus* (P < 0.05); *L. xanthinus* (P < 0.05 and P < 0.01, respectively); and, *T. brasiliensis* (P < 0.05 and P < 0.001, respectively). One species selected Downstream more than either Midstream or Upstream: E. perotis (P < 0.05). Two species selected Midstream more than Downstream or both Upstream and Downstream: *A. pallidus* (P < 0.01); and, *N. macrotis* (P < 0.01), respectively). Remaining species showed no preference among the three habitats however, several species were represented by insufficient sample size to adequately assess selection (*I. phyllotis, L. noctivagans*, and *Ma. californicus*).

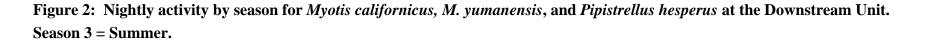
The patterns and magnitude of activity through the night is variable among species as well as among sampling locations. *Pipistrellus hesperus* was crepuscular in activity patterns with a major peak of activity within the first 1-1.5 hr after sunset, low and declining activity through the night, and a small distinct peak within the hour before sunrise (Figures 2-4). *Myotis californicus* and *M. yumanensis* demonstrated a similar initial crepuscular peak but a more prolonged period of moderate to high activity through much of the night. The clear patterns shown for summer of both years (Figures 2-4) was similar in other seasons; the general trend was for spring number of minutes to be very low, whereas fall number of minutes to be near or slightly lower than summer values. The reduction in number of minutes of use from 2004 and 2005 was constant among these species and sites.

Antrozous pallidus and L. xanthinus generally showed a crepuscular pattern of activity although for L. xanthinus a more prolonged period of activity was found at the Upstream Station (Figures 5-7). However, A. pallidus demonstrated relatively constant activity through the night in summer 2004 (Figure 10). Eptesicus fuscus tended to show a peak of activity at 2.5-3 hrs after sunset with declining activity through the remainder of the night. Tadarida brasiliensis demonstrated moderate to high activity through much of the night with relatively consistent peak in activity after midnight. The clear patterns shown for summer of both years (Figures 2-4) was similar in other seasons; the general trend was for spring number of minutes to be very low, whereas fall number of minutes to be lower than summer values except for T. brasiliensis and L. xanthinus for fall 2004 at the Midstream Station. The reduction in number of minutes of use from 2004 and 2005 was constant among these species and sites.

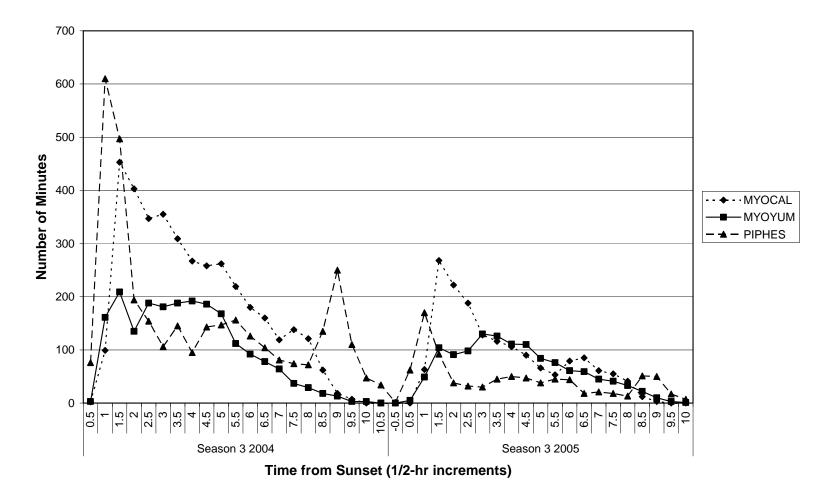
Lasiurus cinereus and *L. blossevillii* showed erratic bouts of activity throughout the night for most seasons and most sites (Figures 8-10). Both species showed an early peak of activity between 2-4 hrs after sunset with declining activity through the remainder of the night in spring 2004 at the Downstream Station. The Midstream Station was the only site with sufficient

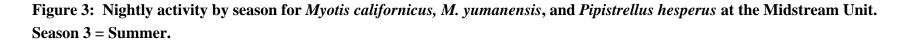
Downstream Unit



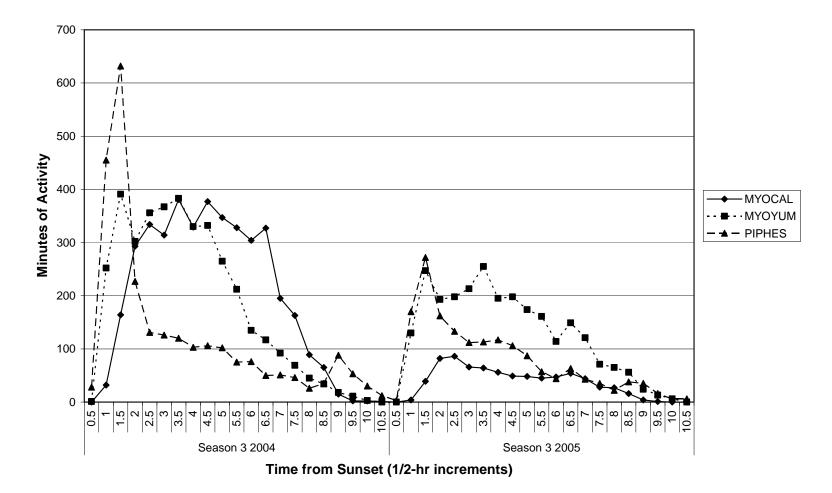


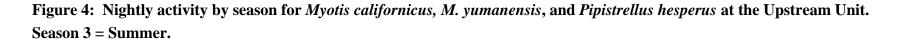
Midstream Unit



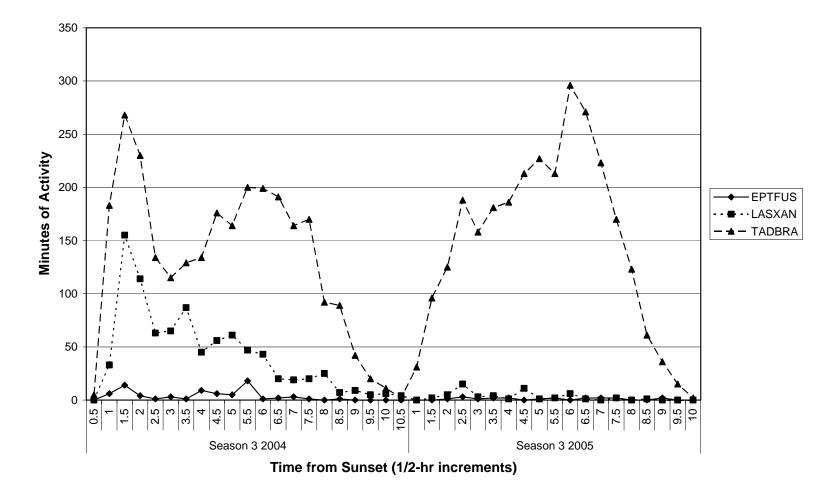


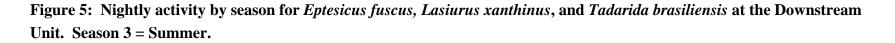
Upstream Unit





Downstream Unit





Midstream Unit

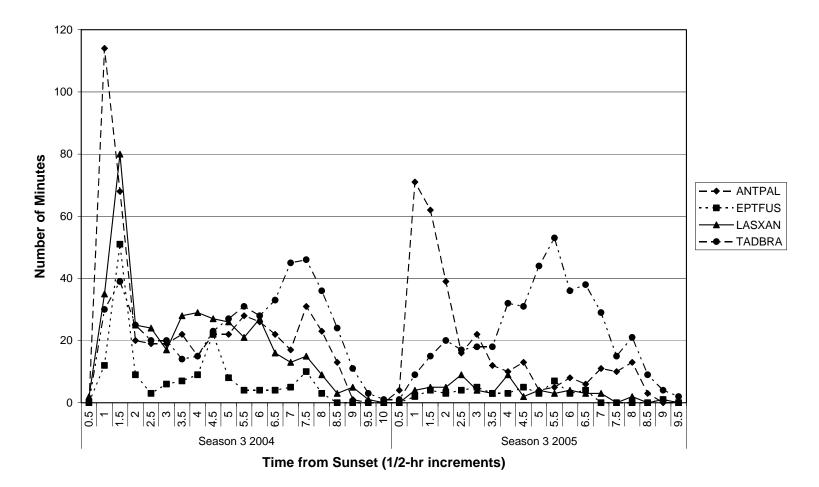
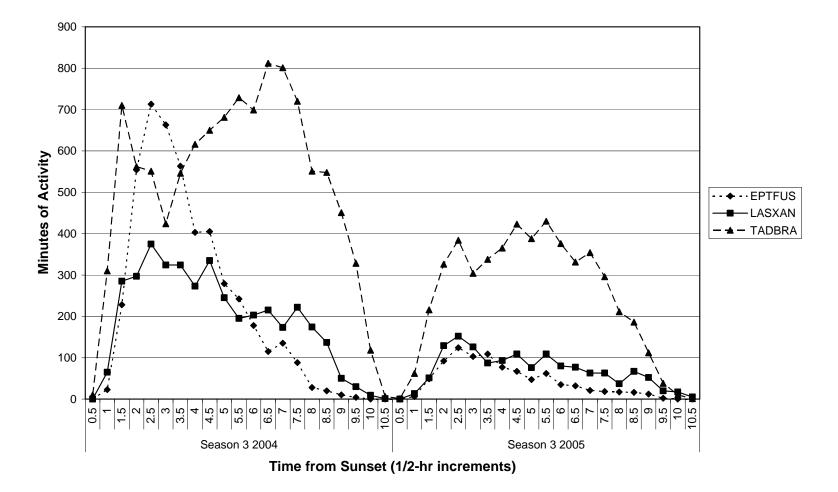
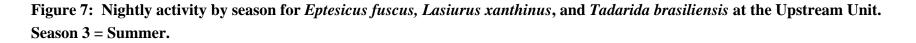


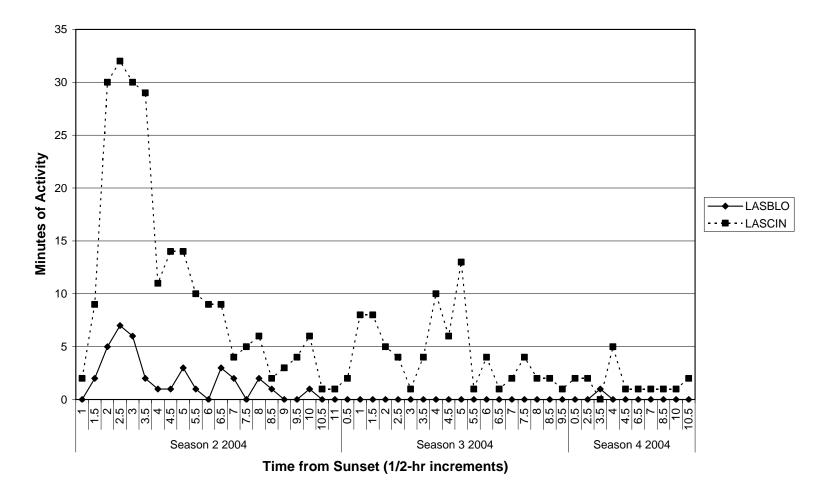
Figure 6: Nightly activity by season for *Antrozous pallidus, Eptesicus fuscus, Lasiurus xanthinus*, and *Tadarida brasiliensis* at the Midstream Unit. Season 3 = Summer.

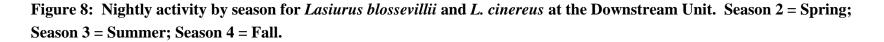
Upstream Unit





Downstream Unit





Midstream Unit

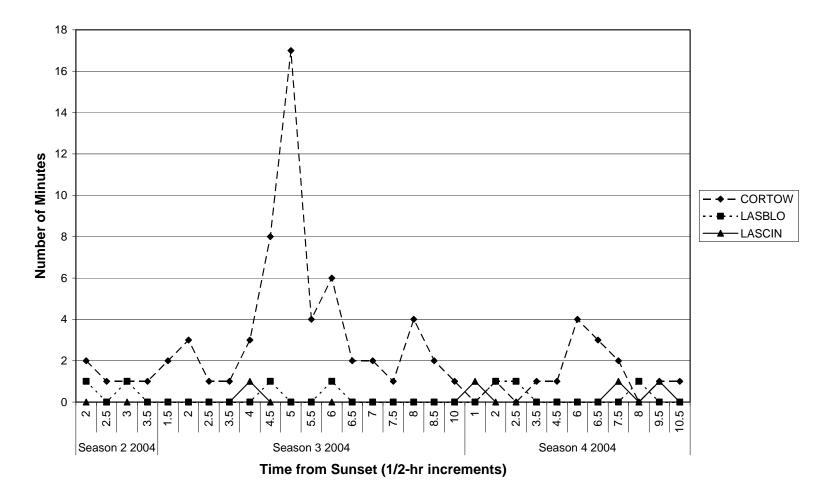


Figure 9: Nightly activity by season for *Corynorhinus townsendii*, *Lasiurus blossevillii* and *L. cinereus* at the Downstream Unit. Season 2 = Spring; Season 3 = Summer; Season 4 = Fall.

Upstream Unit

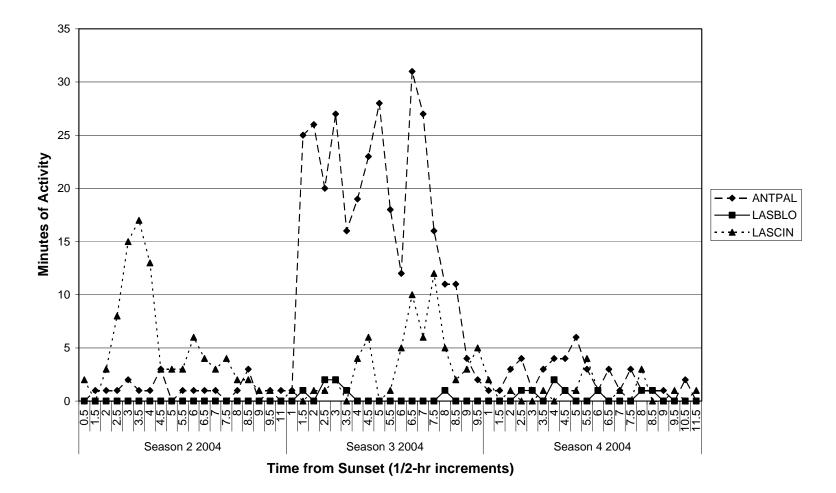


Figure 10: Nightly activity by season for *Antrozous pallidus, Lasiurus blossevillii* and *L. cinereus* at the Upstream Unit. Season 2 = Spring; Season 3 = Summer; Season 4 = Fall.

activity to examine temporal use by *C. townsendii* (Figure 9). The peak in activity was at 5 and 6 hours after sunset, summer and fall respectively. Where numbers permitted, the patterns in 2005 tended to show a reduction in number of minutes in all seasons except for an increase in number of minutes for *L. blossevillii* at the Upstream Station in fall 2005.

5.0 DISCUSSION

There were four species of uncommon (for the state of Nevada) bats documented within the Wash; three of these have designated sensitive status (Bradley et al., 2005; Table 1): Macrotus californicus, Lasiurus xanthinus, Nyctinomops macrotis, and Eumops perotis. Macrotus californicus was known from an historic roost in Frenchman's mine at the southern end of Frenchman's Mountain near the Wash but that was permanently closed by 1960 (O'Farrell, 1970). Lasiurus xanthinus is a bat recently new to the State and was only found as a transient in the Wash in May 2002 (O'Farrell et al., 2004). Nyctinomops macrotis was known in Nevada from a single animal found in Henderson (Bradley et al., 1965). Recent acoustic surveys have documented autumn occurrence in the Upper Moapa Valley (Williams, 2001) and Kyle and Lee canyons (O'Farrell, 2002; 2006). Eumops perotis was known in Nevada from a single animal found in southeast Las Vegas (Bradley and O'Farrell, 1967). Recent acoustic surveys have documented summer occurrences in Kyle Canyon (O'Farrell, 2003). The occurrence of Ma. *californicus* in the present study indicates at least a summer roost in the general vicinity of the Wash. Solitary presence at the Downstream Station further suggests a roost in the Rainbow Gardens area immediately to the north. The population of *L. xanthinus* within the Wash appears to have evolved from transient migratory use to that of year round use similar to that established in the Upper Moapa Valley (O'Farrell et al., 2004). The large molossids (N. macrotis and E. *perotis*) tend to fly at high altitudes and forage frequently in association with large reservoirs. They tend to roost in fissures on high cliff faces, which would suggest that these species are commuting from outside the Wash proper. Nearby Lake Las Vegas and the large open volume above the Wash would provide ample foraging space.

Five species have never been recorded in Las Vegas Valley; all have been accorded sensitive status (Bradley et al., 2005; Table 1): Myotis ciliolabrum, M. thysanodes, M. yumanensis, Lasiurus blossevillii, and Idionycteris phyllotis. Myotis ciliolabrum is a relatively common species of mid- to high elevations but appears to periodically use the Wash, probably as a transient. *Myotis thysanodes* was known only from a single location in Nevada near the historic town of St. Thomas which was inundated with the formation of Lake Mead (Hall, 1946). More recently, it has been documented in the Upper Moapa Valley (Williams, 2001). All further observations have been associated with mid- to high elevations within the Spring Mountain Range (O'Farrell, 2002a and b; 2006). Sparse occurrence in the Wash suggests only transient use. Myotis yumanensis is common along the Colorado River and associated lakes. It forages low over water. Occurrence within the valley is probably associated with the recent formation of Lake Las Vegas and construction of several weirs within the Wash. Lasiurus blossevillii was known in Nevada from one animal each at Overton and Fallon (Hall, 1946). Since then, several individuals have been captured near Fallon in 1958 (J. R. Alcorn collection, Nevada State Museum of Natural History). Recently, observations verified a year round presence in the Upper Moapa Valley (Williams, 2001; O'Farrell et al., 2003) and seasonal occurrence in the Spring Mountain Range (O'Farrell, 2002a and b; 2006). Prolonged use of the species in the Wash

suggests that the Wash is being used as a stepping stone during seasonal migration but harbors small numbers of individual through the summer. These individuals are probably males and/or non-reproductive females. *Idionycteris phyllotis* has a patchy distribution in Nevada since it was initially discovered in Red Rock Canyon (O'Farrell and Bradley, 1969). A single capture occurred near Gold Butte (Bradley et al., 2005). The majority of locations center in the southern Spring Mountain Range at Red Rock Canyon, Lovell Canyon, and Mt. Potosi (O'Farrell, 2002b) and more recently in lower Kyle Canyon (O'Farrell, 2006). This species was found only at the Midstream Station but occurred through the spring and summer months. The purpose of such usage is not clear at this time.

The consistent presence of *C. townsendii* with the Wash was somewhat surprising. It is known to occur around the fringe of the valley and is primarily associated with abandoned mines and old buildings (Bradley et al., 2005). There may be roosts in abandoned mines found in the Rainbow Gardens area immediately to the north of the Wash. No known probable roosts occur within the Wash proper. The species may travel long distances to reach foraging grounds so there may be no close roosts. Regardless, it is clear that the Wash is used as a consistent foraging area.

Based upon the data collected in 2004 and 2005, general seasonal and behavioral characteristics can be formulated for the inventory generated in the present study (Table 1). Six species are year round residents of the Wash: *Myotis californicus, M. yumanensis, L. xanthinus, P. hesperus, A. pallidus,* and *T. brasiliensis.* Eight species were found in the spring, summer, and fall: *M. ciliolabrum, L. blossevillii, L. cinereus, E. fuscus, C. townsendii, I. phyllotis, N. macrotis,* and *E. perotis.* Two species were detected only during the summer (*Macrotus californicus* and *M. thysanodes*) and a single species occurred only during the fall (*L. noctivagans*). All year round species are known to breed in the area. Most of the species found either during the summer, including those detected in spring and summer also breed in the area. Possible exceptions are known migratory species (*Lasiurus* spp.) with known breeding grounds elsewhere. Individuals of these species collected in the Upper Moapa Valley during the summer were found to be males or non-reproductive females (Williams, 2001). *Lasionycteris noctivagans* apparently use the Wash solely as a stepping stone during migration. The remaining species found in small numbers presumably breed within the local geographic region but pass only periodically through the wash, probably as a minor feeding ground.

Occurrence of migrating species in southern Nevada has been poorly known (Bradley et al., 2005), particularly prior to 2001 because data were solely from capture methods. *Lasiurus cinereus* was known from a handful of specimens either as individuals found dead (Bradley et al., 1965) or isolated captures, generally in May. Intense acoustic work since 2000 has documented a prolonged spring period of movement from February through early June and shorter period in the fall from late August through October (Williams, 2001; O'Farrell, 2002a and b; O'Farrell, 2006; O'Farrell et al., 2003). In the present study, the IA increased from 13 in 2004 to 9852 (Tables 5 and 6) which was mirrored by an IA of 11,963 documented simultaneously in lower Kyle Canyon in 2005 (O'Farrell, 2006). Unfortunately, the latter study did not start until November 2004. Unlike a declining trend in activity for other species (see below), the large increase for *L. cinereus* in 2005 appeared to be an unusual phenomenon in southern Nevada.

A similar, but far less dramatic, increase in activity was found for *L. blossevillii*. However, the quantity of data generated for this species from recent acoustic studies has been significant. Prior to 2001, this species was known from southern Nevada from a single specimen found in a mesquite near Overton in the 1940's (Hall, 1946). Acoustic studies documented prolonged presence in the Upper Moapa Valley (Williams, 2001; O'Farrell et al., 2003). A few isolated occurrences have been documented in the Spring Mountain Range (O'Farrell, 2002a and b). The level of activity in 2005 was similar at the Midstream Station (IA = 240; Table 6) and lower Kyle Canyon (IA = 284; O'Farrell, 2006).

Large-eared bats tend to forage in closed, cluttered microhabitats and tend to have simple short duration calls of low intensity and therefore difficult to detect acoustically (O'Farrell and Gannon, 1999). The documentation of presence of large-eared quiet species (*A. pallidus, C. townsendii, M. thysanodes,* and *Macrotus californicus*) demonstrates significant presence of these species. The large quantity of minutes of activity recorded for *C. townsendii* was unexpected because it is a very quiet bat and only can be detected at distances of less than 10 m. *Macrotus* is a whispering bat and usually cannot be recorded at distances more than 1 or 2 m. It is reasonable to assume that there is more widespread use and quantity of activity for these species within the Wash.

MANOVA analysis determined significant differences in abundance and use among the three habitats and between years. Multiple comparisons showed that Midstream was selected more than Downstream by A. pallidus and more than both the other habitats by N. macrotis. Midstream habitat differed from the other two habitats by representing a large open section of wash that was dominated by sedges and reeds with a mosaic of stream channels and other small open water. Midstream also had the largest amount of activity of C. townsendii but sample size was small and statistical significance was not reached (P < 0.08). *N. macrotis* is a high altitude, fast flying species and may prefer the large expanse of sedges and reeds for presence of adequate insects in an open setting. Downstream was selected by E. perotis more that either of the other two habitats. This may be a reflection of the close proximity of Downstream to Lake Las Vegas; *E. perotis* appears to prefer foraging near large reservoirs. Three species selected Upstream more than the other two habitats: E. fuscus, L. xanthinus, and T. brasiliensis, which differed from the other habitats by representing a narrow, deeply incised segment of wash bordered by dense, robust tamarisk woodland. E. fuscus and L. xanthinus are known to roost and forage in various woodland habitats. However, T. brasiliensis is a high altitude species that apparently is finding greater quantities of insects above the narrow, heavily wooded channel. This is borne out by activity patterns (Figure 5-7). Activity away from Upstream tended to be unimodal or bimodal, but at Upstream activity remained high throughout the majority of the night. Remaining species did not show a preference for any of the habitat types and were relatively evenly distributed throughout the Wash.

The significant difference between years is visually apparent with the sharp decline in the quantity of activity from 2004 to 2005 (Tables 3-8). The only exceptions were *N. macrotis* and *T. brasiliensis* at the Downstream Station and *L. cinereus* at the Midstream Station. The proximal cause for the disparity between years is not clear. Records from the National Weather Service at McCarran International Airport indicate that the winter of 2004-2005 was the fourth

wettest on record. The associated storm fronts accounted for greatly reduced bat activity in winter and early spring, but does not account for the magnitude of activity decline documented for 2005. In contrast, winter of 2005-2006 was unusually warm and dry promoting prolonged and greater bat activity. It was predicted that activity would increase in summer of 2005 because of the high levels of winter-spring rains and the expected increase in vegetation growth and associated insect availability. This obviously did not happen. It is equally obvious that two years do not provide a sufficient database to understand annual variations in occurrence and levels of activity, as well as potential changes in habitat preference due to prey availability in the different habitat types.

It is clear from the present study that continuous acoustic sampling has allowed an unprecedented look at bat presence, activity, and habitat use within the Wash. The operation of the monitoring stations for two years provides ample evidence of seasonal variation in occurrence and magnitude of spatial use. However, causes of these annual fluctuations and resulting magnitude of such changes remain unknown. Further, operation of other monitoring stations throughout the region will allow meaningful comparison of the simultaneous dynamics with the bat community. Not only will a greater understanding of community dynamics be determined, but also critical changes at the individual population level can be identified. Thus, deleterious events potentially can be determined and remediated in a timely manner. With respect to the Wash, a long-term database will provide an understanding of the basic dynamics of the bat community and enable the assessment of future progress in riparian restoration. The current study is part of the first step in achieving the recommendation of the Nevada Bat Conservation Plan to create a network of acoustic monitoring stations throughout the state in order to follow regional patterns in bat community dynamics (Bradley et al., 2005). Implementation of such a plan will provide invaluable knowledge in order to conserve a valuable natural resource.

6.0 LITERATURE CITED

Bradley, P. V., M. J. O'Farrell, J. A. Williams, J. E. Newmark. Editors. 2005. The revised Nevada Bat Conservation Plan. Nevada Bat Working Group, Reno, Nevada. 209 pp.

Bradley, W.G., G.T. Austin, and M.J. O'Farrell. 1965. *Lasionycteris noctivagans, Lasiurus cinereus*, and *Tadarida molossa* in Clark Co., Nevada. Southwestern Naturalist, 10:220.

Bradley, W. G. and M. J. O'Farrell. 1967. The mastiff bat, *Eumops perotis*, in southern Nevada. Journal of Mammalogy, 48:672.

Dalquest, W. W. 1954. Netting bats in tropical Mexico. Transactions of the Kansas Academy of Science, 57:1-10.

Hall, E. R. 1946. Mammals of Nevada. University of California Press, Berkeley. 710 pp.

Kalko, E. K. V., C. O. Handley, Jr., and D. Handley. 1996. Organization, diversity, and long-term dynamics of a Neotropical bat community. Pp. 503--553, *in* Long-term studies of vertebrate communities (M. Cody and J. Smallwood, eds.). Academic Press, Inc., New York, 597 pp.

Kunz, T. H., and A. Kurta. 1988. Capture methods and holding devices. Pp 1-29 in Ecological and behavioral methods for the study of bats (T. H. Kunz, ed.). Smithsonian Institution Press, Washington. D.C.

Miller, B. W. 2001. A method for determining relative activity of free flying bats using a new activity index for acoustic monitoring. Acta Chiropterologica, 3:93-105.

Ochoa G, J., M. J. O'Farrell, and B. W. Miller. 2000. Contribution of acoustic methods to the study of insectivorous bat diversity in protected areas from northern Venezuela. Acta Chiropterologica, 2:171-184.

O'Farrell, M. J. 1970. Notes on the distribution of *Macrotus waterhousii* in southern Nevada. Great Basin Naturalist, 30:53

O'Farrell, M. J. 1997. Use of echolocation calls for the identification of free-flying bats. Transactions of the Western Section of the Wildlife Society, 33:1-8.

O'Farrell, M. J. 2002a. Final report - bat survey at selected water sources within the Humboldt-Toiyabe National Forest in the Spring Mountains, Clark County, Nevada. Prepared for U.S. Forest Service, Humboldt-Toiyabe SMNRA, Las Vegas, Nevada. 21 pp + appendices.

O'Farrell, M. J. 2002b. Final Report - bat survey at selected water sources and abandoned mines within the Humboldt-Toiyabe National Forest in the Spring Mountains, Clark County, Nevada. Prepared for U.S. Forest Service, Humboldt-Toiyabe SMNRA, Las Vegas, Nevada. 20 pp + appendices.

O'Farrell, M. J. 2006. Final report bat survey at selected water sources and three stationary monitoring sites within the Humboldt-Toiyabe National Forest in the Spring Mountains, Clark County, Nevada. Prepared for U.S. Forest Service, Humboldt-Toiyabe SMNRA, Las Vegas, Nevada. 30 pp + appendices.

O'Farrell, M. J. and W. G. Bradley. 1969. A new bat record, *Plecotus phyllotis*, from Nevada. Journal of Mammalogy, 50:128

O'Farrell, M. J. and W. L. Gannon. 1999. A comparison of acoustic versus capture techniques for the inventory of bat. Journal of Mammalogy, 80:24-30.

O'Farrell, M. J., B. W. Miller, and W. L. Gannon. 1999. Qualitative identification of free-flying bats using the Anabat detector. Journal of Mammalogy, 80:11-23.

O'Farrell, M. J., J. A. Williams, and T. Messina. 2003. A continuously operating acoustic monitoring station at the Moapa National Wildlife Refuge, Clark County, Nevada. Poster presentation at the 2nd Four Corners Regional Bat Conference, Durango, CO.

O'Farrell, M. J., J. A. Williams, and B. Lund. 2004. The western yellow bat (*Lasiurus xanthinus*) in southern Nevada. Southwestern Naturalist, 49:514-518.

Williams, J. A. 2001. Community structure and habitat use by bats in the upper Moapa Valley, Clark County, Nevada. Unpublished M.A.S. thesis, University of Nevada, Las Vegas. 39 pp + appendices.

Zar, J.H. 1996. Biostatistical analysis. 3rd ed. Prentice Hall, Upper Saddle River, New Jersey.

Appendix A

Raw data of sampling effort and number of minutes of activity at the three acoustic monitoring stations in Las Vegas Wash, Clark County, Nevada during the present study (2004-2005).

	Downstream	Midstream	Upstream
Number of Files			
2004	39,847	27,917	73,516
2005	26,930	10,482	34,238
Total	66,777	38,399	107,754
Number of Calls			
2004	479,636	317,413	1,459,709
2005	255,189	49,303	343,543
Total	734,825	366,716	1,803,252
Number of Minutes			
2004	31,033	19,973	44,458
2005	22,578	8,601	25,761
Total	53,611	28,574	70,219

Appendix A-1. Summary of sampling effort (Number of Files, Number of Calls, and Number of Minutes recorded) at the three monitoring stations in Las Vegas Wash, 2004-2005.

Appendix A-2. A summary of the number of minutes of acoustic activity recorded by month and species at the Downstream Site, Las Vegas Wash, 2004.

Species	Jan ^a	Feb	Mar	Apr	May	Jun	Jul	Aug	Sep	Oct	Nov	Dec	Total
Antrozous pallidus	3	0	5	8	7	11	19	19	13	6	1	0	92
Corynorhinus townsendii	0	0	6	3	1	5	3	3	7	1	0	0	29
Eptesicus fuscus	0	1	20	75	32	44	4	27	75	0	0	0	278
Eumops perotis	0	0	0	0	0	5	1	0	7	0	0	0	13
Lasiurus blossevillii	0	0	35	1	1	0	0	0	0	1	0	0	38
Lasiurus cinereus	0	0	17	179	35	0	2	76	9	4	3	0	325
Lasiurus xanthinus	0	0	75	31	42	50	58	781	1110	188	79	12	2426
Macrotus californicus	0	0	0	0	0	0	1	0	0	0	0	0	1
Myotis californicus	3	50	258	176	428	612	484	805	1002	375	14	2	4209
Myotis ciliolabrum	0	0	0	0	2	0	1	1	1	0	0	0	5
Myotis thysanodes	0	0	0	0	0	0	1	0	0	0	0	0	1
Myotis yumanensis	8	5	171	67	80	239	900	2439	2357	461	22	3	6752
Nyctinomops macrotis	0	0	0	0	0	0	0	0	0	4	0	0	4
Pipistrellus hesperus	5	30	743	191	469	854	1842	2191	1941	367	37	9	8679
Tadarida brasiliensis	55	205	1131	1430	871	763	566	1396	1246	254	219	45	8181
Total	74	291	2461	2161	1968	2583	3882	7738	7768	1661	375	71	3103

^a No records for January 1-6

Species	Jan	Feb	Mar	Apr	May	Jun	Jul ^a	Aug	Sep	Oct	Nov	Dec	Total
Antrozous pallidus	0	0	2	4	7	7	15	15	12	0	0	0	62
Corynorhinus townsendii	0	0	0	0	0	0	1	1	1	3	0	0	6
Eptesicus fuscus	0	9	17	8	3	4	6	10	27	17	2	0	103
Eumops perotis	0	0	1	0	0	1	9	2	3	3	0	0	19
Lasionycteris noctivagans	0	0	0	1	0	0	0	0	2	1	0	0	4
Lasiurus blossevillii	0	1	4	23	24	1	0	8	28	1	0	0	90
Lasiurus cinereus	0	0	0	0	0	0	0	0	0	1	0	0	1
Lasiurus xanthinus	0	0	5	3	8	26	14	14	26	13	3	1	113
Myotis californicus	2	4	77	115	173	297	364	218	548	457	22	5	2282
Myotis ciliolabrum	0	1	0	0	0	0	0	0	2	0	0	0	3
Myotis yumanensis	1	11	46	62	254	432	682	1217	1976	691	202	26	5600
Nyctinomops macrotis	0	0	0	1	0	1	0	2	6	0	0	0	10
Pipistrellus hesperus	9	14	70	126	372	534	1056	1214	883	225	152	9	4664
Tadarida brasiliensis	114	233	783	2144	1331	892	625	1305	1026	776	268	124	9621
Total	126	273	1005	2487	2172	2195	2772	4006	4540	2188	649	165	2257

Appendix A-3. A summary of the number of minutes of acoustic activity recorded by month and species at the Downstream Site, Las Vegas Wash, 2005.

^a No records for July 11-14 and 30-31

Appendix A-4. A summary of the number of minutes of acoustic activity recorded by month and species at the Midstream Site, Las Vegas Wash, 2004.

Species	Jan	Feb ^a	Mar	Apr ^b	May	Jun	Jul	Aug	Sep	Oct	Nov ^c	Dec ^d	Total
Antrozous pallidus	-	5	-	20	127	120	149	213	58	4	0	0	696
Corynorhinus townsendii	-	0	-	0	5	8	33	16	2	12	0	0	76
Eptesicus fuscus	-	0	-	2	40	34	32	91	38	2	0	0	239
Eumops perotis	-	0	-	0	0	0	0	0	1	0	0	0	1
Idionycteris phyllotis	-	0	-	0	0	0	0	0	1	0	0	0	1
Lasiurus blossevillii	-	0	-	0	2	1	0	1	2	1	0	0	7
Lasiurus cinereus	-	0	-	0	0	1	0	0	3	0	0	0	4
Lasiurus xanthinus	-	0	-	17	54	49	119	236	464	37	25	3	1004
Myotis californicus	-	2	-	83	242	501	1396	1882	1789	687	5	1	6588
Myotis ciliolabrum	-	0	-	0	1	4	1	6	4	1	0	0	17
Myotis yumanensis	-	0	-	4	73	191	480	1388	2266	478	15	2	4897
Pipistrellus hesperus	-	3	-	26	158	387	1611	1364	1103	271	6	1	4930
Tadarida brasiliensis	-	184	-	134	193	101	143	222	363	137	32	4	1513
Total	-	194	-	286	895	1397	3964	5419	6094	1630	83	11	19973

^a No records for February 1-4 and 21-29

b No records for April 1-4

^c No records for November 22-30

d No records for December 1

Species	Jan ^a	Feb	Mar	Apr	May	Jun	Jul	Aug	Sep	Oct	Nov ^b	Dec	Total
Antrozous pallidus	0	0	0	7	78	205	72	32	15	0	0	-	409
Corynorhinus townsendii	0	0	1	0	1	9	3	5	3	0	0	-	22
Eptesicus fuscus	0	0	4		2	14	18	15	10	0	0	-	63
Eumops perotis	0	0	0	0	0	0	1	2	0	0	0	-	3
Idionycteris phyllotis	0	0	0	3	4		1	1	0	0	0	-	9
Lasiurus blossevillii	0	0	5	1	7	10	32	19	0	0	0	-	74
Lasiurus cinereus	1	3	22	20	128	448	901	287	721	483	0	-	3014
Lasiurus xanthinus	0	0	0	0	3	0	2	0	0	0	0	-	5
Myotis californicus	0	0	0	0	3	0	0	1	1	1	0	-	6
Myotis ciliolabrum	0	0	0	0	0	0	0	0	0	2	0	-	2
Myotis yumanensis	0	1	10	23	84	157	539	565	900	238	1	-	2518
Pipistrellus hesperus	6	1	8	23	113	198	468	224	201	45	0	-	1287
Tadarida brasiliensis	27	27	165	234	139	174	142	98	51	75	57	-	1189
Total	34	32	215	311	562	1215	2179	1249	1902	844	58	-	8601

Appendix A-5. A summary of the number of minutes of acoustic activity recorded by month and species at the Midstream Site, Las Vegas Wash, 2005.

^a No records for January 8-10

b No records for November 5-16 and 22-30

Appendix A-6. A summary of the number of minutes of acoustic activity recorded by month and species at the Upstream Site, Las Vegas Wash, 2004.

Species	Jan ^a	Feb	Mar ^b	Apr ^c	May ^d	Jun ^e	Jul ^f	Aug	Sep ^g	Oct ^h	Nov	Dec ⁱ	Total
Antrozous pallidus	0	5	7	5	8	93	111	113	20	19	4	1	386
Corynorhinus townsendii	0	0	0	1	0	2	15	2	0	0	0	0	20
Eptesicus fuscus	0	13	61	160	49	568	2794	1285	48	1	4	1	4984
Eumops perotis	0	0	0	0	0	0	0	0	0	1	0	0	1
Lasiurus blossevillii	0	0	0	0	0	2	1	4	1	7	0	0	15
Lasiurus cinereus	0	1	14	73	3	0	34	30	17	0	0	0	172
Lasiurus xanthinus	0	23	291	39	97	376	933	2637	1123	246	71	2	5838
Myotis californicus	1	9	87	92	73	632	1559	1872	1396	532	4	0	6257
Myotis ciliolabrum	0	0	0	0	0	0	8	2	1	4	0	0	15
Myotis thysanodes	0	0	0	1	0	0	0	0	0	0	0	0	1
Myotis yumanensis	1	2	26	20	25	92	722	2901	2704	725	18	3	7239
Nyctinomops macrotis	0	0	0	0	0	0	0	1	0	0	0	0	1
Pipistrellus hesperus	2		29	13	15	101	1065	1408	868	69	5	2	3577
Tadarida brasiliensis	73	104	1121	485	256	827	3966	6051	1956	929	125	57	15950
Total	77	157	1636	889	526	2693	11208	16306	8134	2533	231	66	44456

^a No records for January 1-6

^b No records for March 26-31

^c No records for April 1-8 and 23-30

^d No records for May 1-20

^e No records for June 27-30

^f No records for July 1 and 14-15

^g No records for September 24-30

^h No records for October 1-7

ⁱ No records for December 30-31

Appendix A-7. A summary of the number of minutes of acoustic activity recorded by month and species at the Upstream Site, Las Vegas Wash, 2005.

Species	Jan	Feb ^a	Mar	Apr	May ^b	Jun ^c	Jul ^d	Aug	Sep	Oct	Nov	Dec	Total
Antrozous pallidus	-	0	-	2	8	41	20	11	10	1	0	0	93
Corynorhinus townsendii	-	0	-	0	0	1	3	1	0	0	0	0	5
Eptesicus fuscus	-	0	-	9	28	522	300	68	245	34	3	9	1218
Eumops perotis	-	0	-	0	0	0	0	1	0	0	0	0	1
Lasiurus blossevillii	-	0	-	1	0	0	0	0	8	17	0	0	26
Lasiurus cinereus	-	0	-	13	16	1	0	7	38	2	0	0	77
Lasiurus xanthinus	-	1	-	7	143	386	158	913	876	321	2	0	2807
Myotis californicus	-	2	-	32	100	232	334	195	584	568	1	1	2049
Myotis ciliolabrum	-	0	-	0	0	0	10	0	2	0	0	0	12
Myotis thysanodes	-	1	-	23	222	644	794	1146	1665	571	26	2	5094
Myotis yumanensis	-	0	-	0	0	0	0	0	2	0	0	0	2
Nyctinomops macrotis	-	1	-	27	103	266	641	735	490	121	10	2	2396
Pipistrellus hesperus	-	19	-	1429	1255	1809	1426	1937	1225	2249	182	450	11981
Tadarida brasiliensis	-	0	-	2	8	41	20	11	10	1	0	0	93
Total	_	24	_	1543	1875	3902	3686	5014	5145	3884	224	464	2576

^a No records for February 1-3 and 25-28

^b No records for May 30-31

^c No records for June 27-30
^d No records for July 1-5, 9-14 and 30-31

Appendix B

Representative vocal signatures of each species of bat detected within Las Vegas Wash, Clark County, Nevada during the present study (2004-2005).

🔍 C:\Ba	ts\Monitorin	g Stations L	as ¥egas ₩	ash\CF-133	8 Middle\20	0509\2005	0902\ANTP	AL\														
	: View Filter																					
	🔒 X 🖻																					
	 F1	F2 F3 F	4 F5 F6	F7 F8 F9	10 All 🛛	U 🖾 🖊	$\cdot \leftarrow \rightarrow \cdot$	₩ М														
				Unk25	Trash	MYOCAL	TADBRA	PIPHES	ANTPAL	Replace	I Undo 🗠	ave Buf1	-									
					EPTFUS	LASCIN	LASXAN	MYOYUM	LASBLO	Edit		ave Buf2	+									
					CORTOW	MYOTHY	MYOCIL IDIPHY	MYOVOL NYCMAC	LASNOC EUMPER	Load Save		ave Buf3 ave Buf4	·] .]									
	ats∖Monitori	a Stations	ac Voqac I	Wach\CE_13	3 Middle\2	00500\200				0010			_									
\ C , \D	acs (Pionicorn	ig stations	Las Yeyas (masii\ci=13	io Pilodie (2	00303\200	30302 (AIT	FML (1 50210	140.40#													
140k-																						
120k-																						
100k-																						
90k- 80k-																						
70k																						
60k-																						
		:																				
50k 45k																						
40k-																						
35k-	<u> </u>	<u>``</u>																				
30k-	• •	•																				
25k-		•																				
20k-																						
18k-																						
16k-																						
14k-																						
12k-																						
10k-																						
9k- 8k-																						
7k-																						
6k-																						
5k-																						
4.5k																						
secsr 0.0	· · ·		0.04	0.06	0.08	, ,	10	0.12	0.14	0.	14	0.18	0.20		.22	0.24	0.3		0.28	0.30	0.32	0.34
0.0			0.04				. 10					U.18	0.20	, U	. 22	U.24	U.:	20	0.28	0.30	0.32	U.34
Tape	CF 00133	Date		Loc La	us Vegas li			lark Co.,		um WGS84	1 08945 N											
	Antrozous							4F4A00000	057 Lon	114.9	97610 W											
Notes	1			facing do	wnstream	along dev	reloped ri	iparian si	des (Alt	465 m											
Div: 16	Filetime: 2005	50902 1840 4)													Filtor: P	uiltin 6, Smo	oth - 16				//.
A Start] 🖙 🥭 (s 👘 🔹	> 🛃 1.50) SNWA Las V	egas 16	Nevada			\Bats\Moni	toving Ct						Plicer: Bi	uliun 6, SMO	501 = 16		J	u = 🚗	⁽⁾⁾ 🎯 11:18 AM
a scarc]] 🛶 😂 🌾	9 🖽 🔹	1:53	, DINWALAS V	egas [🚽 Nevada			(pacs/Moni	coring St.	•										🚷 🚳 🛛	A TI:TO WA

	ts∖Monitorin¢				3 Middle\20	0508\2005	0801\CORT	0W\														<u> </u>
	t View Filter																					
	🔒 🕺 🖻																					
		F2 F3 F4	4 F5 F6		4																	
				Unk25	Trash	MYOCAL	TADBRA	PIPHES	ANTPAL	Replace	Undo	Save Buf1	빅									
	-				EPTFUS CORTOW	LASCIN MYOTHY	LASXAN MYOCIL	MYOYUM MYOVOL	LASBLO LASNOC	Edit Load		Save Buf2- Save Buf3-										
					Connow		IDIPHY	NYCMAC	EUMPER	Save	Clear	Save Buf4	1									
C:\B	ats\Monitorir	g Stations	, Las Vegas	Wash\CF-1:	, 33 Middle\2	00508\200	, 50801\COR	, TOW\F8020	, 105.33#				_									_ 🗆 🗵
140k-																						
120k-																						
100k- 90k-																						
80k-																						
70k-	<u> </u>																					
60k-	— iiii	in																				
50k-																						
45k-																						
40k- 35k																						
30k		•																				
25k-																						
20k-	•	•																				
18k- 16k-																						
14k-																						
12k-																						
10k-																						
9k-																						
8k-																						
7k-																						
6k-																						
5k-																						
4.5k-																						
0.0	0.	02	0.04	0.06	0.0	8 0	.10	0.12	0.14	0.	16	0.18	0.2	0 0	.22	0.24	0.26	5 0	. 28	0.30	0.32	0.34
Tape	CF 00133	Date		Loc La	as Vegas I	Jash, Las	Vegas, Cl	ark Co.,		um WGS84												
Specie	Corynorhi	nus towns	endii				Spec 0417	4F4A00000	057 Lon	36.0	8945 N											
Notes	Midstream	acoustic	station	facing do	wnstream	along dev	7eloped ri	parian si			465 m											
Div: 16	Filetime: 2005	0802 0105 3	3													ent:						//
A		> => - ×	» 🗖				My Pictures				100			1		Filter: no	one			1		🔊 🎯 11:22 AM
<u> </u>] 🗋 🎑 🌔	2 💷 🔹	1:5	/ SNWA Las \	regas	🔄 My Picturi	es	C:	\Bats\Moni	toring St	. 🦉 un	cicled - Paint										™ 😚 11:22 AM

<mark><!--</mark--></mark>	<u>-0×</u>
File Edit View Filter Tools Record Window Help	
IIII IIII IIII IIII IIII III III III I	
Unk25 Trash MYOCAL TADBRA PIPHES ANTPAL Replace Save Buf1+	
EPTFUS LASLIN LASAAN MYUTUM LASELU Edit Save Burze	
CORTOW MYOTHY MYOCIL MYOVOL LASNOC Load Save Buf3- Clear IDIPHY NYCMAC EUMPER Save Buf4-	
C:\Bats\Monitoring Stations Las Vegas Wash\CF-133 Middle\200507\20050704\EPTFUS\F7042137.16#	_ <u>_</u> _ ×
140k	
120k	
100k	
90k	
80k	
60k	
50k 45k 45k 45k 45k 45k 45k 45k 45k 45k 45	
35k 4 4 4 4 4 4 4 4 4 4	
30k + k + k + k + k + k + k + k + k + k +	
25k	
20k	
18k	
14k	
101	
10k	
8k	
7k	
6k	
5k	
4.5k	
secsr	0.30 0.32 0.34
,	0.04
Tape CF 00133 Date Loc Las Vegas Wash, Las Vegas, Clark Co., NV Datum WGS84	
Species Bytesicus fuscus Spec 04174F4AU0000057 Lon 114.97610 W	
Notes Midstream acoustic station facing downstream along developed riparian sides (Alt 465 m	
Div: 16 Filetime: 20050704 2137 16	
Filter: Builtin 6, Smooth = 16	
🥼 Start 📔 🏠 🥭 🍪 🏩 👋 🔯 2:00 SNWA Las Vegas 🔛 My Pictures 🛛 💽 C:\Bats\Monitoring St 🦉 untitled - Paint	< 😋 🛞 🛒 🛜 11:25 AM

<u> C:</u> \Ba	ats\Monitoring	g Stations Las	s Vegas W	/ash\CF-61∘	4 Downstre	am\200507	7\20050720	\EUMPER\														_ 🗆 ×
	t View Filter																					
	: 🖪 X 🖻																					
	: : . F1	F2 F3 F4	F5 F6	F7 F8 F9	10 All 🛛	u 🖾 🖊	• 🔶 • •	▶ М														
				Unk25	Trash	MYOCAL		PIPHES	ANTPAL	Replace	l Undo I	Save Buf1-	-									
		-			EPTFUS	LASCIN	LASXAN	MYOYUM	LASBLO	Edit	-	Save Buf2	+									
	_				CORTOW	MYOTHY	MYOCIL IDIPHY	MYOVOL NYCMAC	LASNOC EUMPER	Load Save		Save Buf3 Save Buf4	·									
N CAR	ats\Monitorin	a Stations I :	e Vegas I	Wach\CE-61	A Downstre	app\20050						ouro parr			_							
	acs (Homeon	ig stations to	is regas (masir\cr-0	t4 Downscr	20030	11/2003012	U LOPIPER \	17210110.5	-0#												
140k-																						
120k-																						
100k-																						
90k-																						
80k- 70k-																						
60k-																						
50k- 45k-																						
40k-																						
35k-																						
30k-																						
25k-																						
20k-																						
18k-			· ·																			
16k-		Ň																				
14k-	1 1	· /		$\langle \ \rangle $	$\langle \cdot \rangle$																	
		·	·••																			
10k- 9k-																						
8k-																						
7k-																						
6k-																						
5k-																						
4.5k-																						
secsr 0.0	0 0.	02 0	.04	0.06	0.08	3 0	.10	0.12	0.14	0.	16	0.18	0.2	20	0.22	0.24	0.3	26	0.28	0.30	0.32	0.34
Tape	CF 00614	Date		Loc La	as Vegas D	Jash, Las	Vegas, Ci	lark Co.,		um WGS84												
	s Eumops pe				-			4D5600000	070 Lat		09484 N											
Notes		um acoustic	monitor	ing stati	on orient	ed south	along ope	en stream	(454		95176 W 454 m											
Div: 16	Filetime: 2005	50721 0118 36																				//
🐣 Starl	t 🗀 🥑 🄇	🔊 🕋 🛛 »	2:04	SNWA Lee V	legas [[My Pictur	es		\Bats\Moni	itoring St	💱 unt	titled - Paint		1		Filter: B	uiltin 6, Smo	oth = 16			« 🔿 🚇	, 🖓 11:29 AM
- scare	- j 🛶 😂 🌾	9 🖽] 🔛 2:04	Drawwe Las (cgas	- Hy Hotur			(pars (mon	coring 3C.	. <u> </u>	aciou - Fairlu										>> 0° 11.22 AM

<u> C:</u> \Bat	s\Monitorin	g Stations	Las Vegas '	Wash\CF-13	3 Middle\2	00409\2004	0916\IDIP	HY\												<u>- 🗆 ×</u>
File Edit	View Filter	Tools R	ecord Wind	ow Help																
🗋 🗅 🖻	🔒 X 🖻	6 6	8 🕅	🖉 💽 🐼																
	: . F1	F2 F3	F4 F5 F6	F7 F8 F9	10 All	<u>₩</u> 🖻 🖊	+ ← → ·	₩ М												
				Unk25	Trash	MYOCAL	TADBRA		ANTPAL	Replace	il llodo 🖛	Save Buf1+	·							
		ļ			EPTFUS		LASXAN	MYOYUM	LASBLO	Edit	-	Save Buf2+	·							
					CORTOW	MYOTHY	MYOCIL IDIPHY	MYOVOL NYCMAC	LASNOC EUMPER	Load Save		Save Buf3- Save Buf4-	-							
	l lts∖Monitorii	ng Station	e Lac Voqae	Wach\CE_1	33 Middle\3	200400\200	·			3010		Save Ball								
	ics (Pionicorn	ig scacion	s cas regas	masii\ci-i	55 Pildule \2	200403\200	40310/101	FIII (E91023	21.30#											
140k-																				
120k-																				
100k-																				
90k-																				
80k- 70k-																				
60k-																				
50k- 45k-																				
40k-																				
35k-																				
30k-																				
25k	<u></u>				<u> </u>															
						•														
20k- 18k-				•			•													
16k							•													
14k-				•																
12k-	•				-															
10k-																				
9k-																				
8k-																				
7k-																				
6k-																				
5k-																				
4.5k																				
secsr 0.0	o'o.	02	0.04	0.06	0.0	8 0	.10	0.12	0.14	0.	16	0.18	0.20	0.22	0.24	0.26	0.28	0.30	0.32	0.34
Tape	CF 00133	Date		Loc L	as Vegas	Wash, Las	Vegas, C	lark Co.,												
Species	Idionycte	eris phyl	Llotis				Spec 041	74F4A00000	057 Lat											
Notes	Midstream	acousti	ic station	h facing d	ownstream	along dev	7eloped r	iparian si		Alt	m									
Div: 16	Filetime: 2004	40916 2321	58																	//.
								1					1		Filter: Bui	iltin 6, Smooth = 1	16			//
💋 Start] 🔄 🍠 🌔	9	° 🛛 🔯 5:3	31 SNWA Las	Vegas	🞑 CF-614 D	ownstream] 🔽 C:	\Bats\Mon	itoring St.	🦉 unti	itled - Paint							« 🋞 🔊	🖗 2:56 PM

	s\Monitorin				5 Upstream	200509/2	0050906\L	ASBLO\														_ 🗆 ×
	View Filter																					
-	🔒 X 🖻																					
		F2 F3 F	4 F5 F6	F7 F8 F9	10 All	<u>u</u> 🖾 🖊	• • • •	₩ М		•												
				Unk25	Trash	MYOCAL	TADBRA	PIPHES	ANTPAL	Replace	il Indo III	ave Buf1	-									
			<u> </u>		EPTFUS CORTOW	LASCIN MYOTHY	LASXAN MYOCIL	MYOYUM MYOVOL	LASBLO LASNOC	Edit		ave Buf2 ave Buf3	_									
					Comow	MIOIIII	IDIPHY	NYCMAC	EUMPER	Load Save		ave Buf4										
C:\Ba	ts\Monitorii	ng Stations	Las Venas '	Wash\CE-61	, 15 Unstrean	n\200509\2													_			
140k-																						
120k-																						
100k-																						
90k- 80k-																						
70k-																						
60k 🔆	1.1	<u> </u>	ι.																			
50k	\mathcal{L}	くし																				
45k-	:	~	•																			
40k-	•																					
35k-																						
30k-																						
25k-																						
20k-																						
18k-																						
16k-																						
14k-																						
12k-																						
10k-																						
9k- 8k-																						
7k-																						
6k-																						
5k-																						
4.5k																						
secs			0.04	0.06	0.08		'	0.12	0.14		14	0.18	0.20		22	0.24	0.26).28	0.30	0.32	0.34
0.00	0.	02	0.04	0.06	0.08	8 0	. 10	0.12	0.14	0.	16	0.18	0.20	J U.	22	0.24	0.20	5 L	J. 28	0.30	0.32	U.34
Tape	CF 00615	Date		Loc La	as Vegas W					um WGS84	1 08955 N											
Species	Lasiurus	blossevi	1111				Spec 0407	\$35600000	084	114.9												
Notes	Upstream	acoustic	station	facing dou	wnstream a	along deve	loped rip	parian sid	les (4	Alt	481 m											
Div: 16	Filetime: 2005	50907 0129 1	17																			//.
-	10 -				1			1					1			Filter: Bu	iltin 6, Smoot	h = 16				/
🦺 Start] 🞑 🥭 🄇	5 🛄	"] 🛃 6:11	1 SNWA Las \	legas 🧯	CF-614 D	ownstream		\Bats\Moni	toring St	. 🦉 untitl	led - Paint									« 🎨) 🎯 3:36 PM

		g Stations Las ¥		15 Upstream	n\200508\2	0050831\L	ASCIN\													
		Tools Record																		
	(F2 F3 F4 F		4							0 10 4	1								
			Unk25	Trash EPTFUS	MYOCAL LASCIN	TADBRA LASXAN	PIPHES MYOYUM	ANTPAL LASBLO	Replace Edit	Undo	Save Buf1+ Save Buf2+									
	_			CORTOW	MYOTHY	MYOCIL	MYOVOL	LASNOC	Load		Save Burg-	1								
						IDIPHY	NYCMAC	EUMPER	Save	Clear	Save Buf4-]								
C:\B	ats\Monitorii	ng Stations Las \	'egas Wash∖CF-	615 Upstrea	m\200508\	20050831\	LASCIN\F83	12122.01#												
140k-																				
120k-																				
100k-																				
90k-																				
80k-																				
70k-																				
60k-																				
50k- 45k-		:			:															
40k-																				
35k							<u>.</u>													
30k-	\cdot	\cdot		<u>\.</u>	- \ `		; t													
25k-	1.111	(((,)	. / /	·	$\langle \cdot , \cdot \rangle$	<u>```</u>	<u> </u>													
20k-			•			\sim														
18k-																				
16k-																				
14k-																				
12k-																				
10k- 9k-																				
8k-																				
7k-																				
6k-																				
5k-																				
4.5k-																				
secsr 0.0	0 0.	02 0.0	4 0.06	0.0	8 0	.10	0.12	0.14	0.	16	0.18	0.2	20 0.	22	0.24	0.26	0.28	0.30	0.32	0.34
Tape	CF 00615	Date	Loc	Las Vegas '	Wash, Las	Vegas, C	lark Co.,	NV Dat	um WGS84											
	Lasiurus	cinereus				Spec 0407	7535600000	OE4 Lon		08955 N 99373 W										
Notes	Upstream	acoustic stat	ion facing d	ownstream	along dev	eloped rij	parian si			481 m										
Div: 16	Filetime: 2005	50831 2122 01													Cilian Decili	in 6, Smooth = 16				
🏄 Starl	🖙 🥭 🄇	👌 🔝 🔹 🔰	👳 5:13 SNWA La	s Vegas	🔄 xnews		C 🔽 🗌	\Bats\Monitor	ring Stati	🛛 🦉 un	titled - Paint				pricer; Build	in o, billooti = 10		J	« 🛞 🛒	@ 2:38 PM

	ts\Monitorin				4 Downstre	am\200510	\20051005	5\LASNOC\												<u> </u>
	View Filter																			
	🔛 X 🖻																			
	: . F1	F2 F3 F	4 F5 F6		4				((I			1							
				Unk25	Trash EPTFUS	MYOCAL LASCIN	TADBRA LASXAN	PIPHES MYOYUM	ANTPAL LASBLO	Replace Edit	l Undo 🖛	Save Buf1+ Save Buf2+	·							
	-				CORTOW	MYOTHY	MYOCIL	MYOVOL	LASNOC	Load		Gave Buf3-	1							
							IDIPHY	NYCMAC	EUMPER	Save		Save Buf4-]							
C:\Ba	ats\Monitori	ng Stations	Las Vegas	Wash\CF-6	14 Downstr	eam\20051	0\2005100	5\LASNOC\I	A051809.0	5#										- D ×
140k-																				
120k																				
100k- 90k-																				
80k-																				
70k-																				
60k-																				
50k-																				
45k- 40k-						-														
35k-				<u></u>																
30k-	$\mathbf{\mathbf{x}}$		/ : /	- ()		J J	·\													
25k		1. ~	The second		~ ~		. `													
20k- 18k-																				
16k-																				
14k-																				
12k-																				
10k-																				
9k- 8k-																				
7k-																				
6k-																				
5k-																				
4.5k																				
secsr 0.0		02	0.04	0.06	0.0	· · ·	.10	0.12	0.14	0.	16	0.18	0.20	0.22	0.24	0.26	0.28	0.30	0.32	0.34
2			0.04									0.10	0.20	0.22	0.24	0.20	0.20	0.30	0.32	0.34
Tape	CF 00614	Date		Loc L:	as Vegas I			lark Co.,		um WGS84 36.0	1)9484 N									
	LASNOC							4D5600000	Lon	114.9	95176 W									
Notes	<u> </u>	am acousti		ring stat:	ion orient	ced south	along ope	en stream	(454	Alt	454 m									
Div: 16	Filetime: 200	51005 1809 0	5												Filter: Bui	iltin 7, Smooth = 8	3			//
👌 Start] 😂 🥭 (s 🖬 🔹	> 🛃 5:1	8 SNWALas !	/egas [[CE-614 Dr	wostream		\Bats\Moni	itorina St	🥡 untit	led - Paint	1		pricers bu	ian i y omoodi – c	,	,	« 🛞 🕬	🖗 2:44 PM
]] 🛶 📼 🤇	a a a a a a a a a a a a a a a a a a a		- 5				[<u>```</u> C	(adds (rioni	conny sta	• unici								- W	U. CHINA

Rie Bit Wie There Taxis Ready Matcher Hab IBB ER Hill, IN C2 51 Feb 77 R3 F3 10 AUI (V C) (K ← → N U) IBB ER Hill, IN C2 51 Feb 77 R3 F3 10 AUI (V C) (K ← → N U) IBB ER Hill, IN C2 51 Feb 77 R3 F3 10 AUI (V C) (K ← → N U) IBB ER Hill, IN C2 51 Feb 77 R3 F3 10 AUI (V C) (K ← → N U) IBB ER Hill, IN C2 51 Feb 77 R3 F3 10 AUI (V C) IBB ER AUTOL, LUSSIN, MYTHIN MOOL (K LSQUE), LUKER Sone IBB ER Hill, IN C2 51 Feb 77 R3 F3 10 AUI (V C) IBB ER AUTOL, LUSSIN, MYTHIN MYOOL (K LSQUE), LUKER Sone IBB ER Hill, IN C2 51 Feb 77 R3 F3 10 AUI (V C) (K SQUE)/ JOING J11 (V LSSNN V/ J RUBOL (LLKER Sone) IBB ER Hill, IN C2 51 (V LKER Sone) IBB ER Hill, IN C2 51 Feb 78 (Fe 70 K S50) IBB ER Hill, IN C2 51 (V LKER Sone) IBB ER Hill, IN C2 51 (V LKER Sone) IBB ER Hill, IN C2 51 (V LKER Sone) IBB ER Hill, IN C2 51 (V LKER Sone) IBB ER Hill, IN C2 50 (V LKER Sone) IBB ER Hill, IN C2 51 (V LKER Sone) IBB ER Hill, IN C2 50 (V LKER Sone) IBB ER Hill, IN C2 50 (V LKER Sone) IBB ER Hill, IN C2 51 (V LKER Sone) IBB ER Hill, IN C2 50 (V LKER Sone) IBB ER Hill, IN C2 50 (V LKER Sone) IBB ER Hill, IN C2 50 (V LKER Sone) IBB ER Hill, IN C2 50 (V LKER Sone) IBB ER Hill, IN C2 50 (V LKER Sone) IBB ER Hill, IN C2 50 (V LKER Sone) IBB ER Hill, IN C2 50 (V LKER Sone) IBB ER Hill, IN C2 50 (V LKER Sone) ISS II Sone IBB	🔽 C:\Bats\Monitoring Stations Las Vegas Wash\CF-615 Upstream\200507\20050716\LASXAN\	
Image: Proc Proc Proc Proc Proc Proc Proc Proc		
Uracity Uracity <t< td=""><td></td><td></td></t<>		
Image: State of the s	闘 問: : : : : : : :	
Image: State of the s		
DUPY: NYOMAC EMAR 5. See Dirac CLUESS/Vendorup Stations tax Vrgus Wash (f + 51 Statuream) 200507 A20020716 (ASXAM F1 VF1001.41# Image: See		
Nonloging Stations Les Voges Wash (1f - 615 Lipstream) 200507 20050710 (LASSAN / 71 TO 100.412 100. </td <td></td> <td></td>		
140. 100.		
100 100 100 100 100 100 100 100		
100 300 400 500 500 700 500 500 500 500 5		
90. 90. 90. 90. 90. 90. 90. 90. 90. 90. 90. 90. 90. 90. 90. 90. 91.0 92.	120k	
00k 50k 5		
70k 60k 45k 5k 80000004 010 0.12 014 0.16 0.18 0.20 0.26 0.28 0.30 0.32 0.34 80000004 batta base (bases trip base (bases trip attain sides (4) batta (ball a brite Moset base (bases trip base (ball a base (bases trip base (ball a		
60k 50k 50k 50k 50k 60k 50k 50k 50k 20k 50k 20k 50k 20k 50k 10k 10k 10k		
50k	60k	
45k 40k 36k 30k 25k 25k 20k 10k 10k 10k 12k 1		
404 35k 30k 25k 20k 18k 18k 18k 14k 14k 12k 14k 12k 12k 12k 12k 12k 12k 12k 12	50A	
30k 25k 20k 		
25k 20k 10k 10k 12k 12k 10k 9k 8k 7k 6k 5k 4.5k 5k 4.5k 5k 4.5k 5k 4.5k 5k 6k 7k 7k 6k 7k 7k 6k 7k 7k 7k 7k 7k 7k 7k 7k 7k 7		
20k 18k 18k 18k 18k 14k 12k 10k 9k 8k 7k 6k 5k 4.5k 5ccs 0.00 0.02 0.04 0.06 0.08 0.10 0.12 0.14 0.16 0.18 0.20 0.22 0.24 0.26 0.28 0.30 0.32 0.34 Tape CF 00615 Date Loc Las Vegas Wash, Las Vegas, Clark Co., NV Species Lasiurus xanthinus Spec 04C753560000084 Notes Upstream acoustic station facing downstream along developed riparian sides (4 Alt 481 m DN: 15 Fletme: 20050717 010841	30k	
18k 16k 16k 14k 12k 12k 12k 12k 12k 12k 12k 12	25k	
18k 16k 16k 14k 12k 12k 12k 12k 12k 12k 12k 12	201-	
14k - 12k - 10k - 3k - 5k - 4.5k - 5k		
12k . 10k	16k	
10k 9k 8k 7k 6k 5k 4.5k 5c 4.5k 5c 5c 6k 5k 4.5k 5c 6k 5k 4.5k 5c 6k 5k 4.5k 5c 6k 5k 4.5k 5c 6k 5k 4.5k 5c 6k 5k 4.5k 5c 6k 5k 5k 6k 5k 6k 5k 6k 5k 6k 5k 6k 5k 6k 5k 6k 5k 6k 5k 6k 5k 6k 5k 6k 7k 6k 7k 6k 7k 6k 7k 7k 6k 7k 7k 7k 7k 7k 7k 7k 7k 7k 7	14k	
9k 8k 7k 6k 5k 4.5k 9cs 0.00 0.02 0.04 0.06 0.08 0.10 0.12 0.14 0.16 0.18 0.20 0.22 0.24 0.26 0.28 0.30 0.32 0.34 Tape CF 00615 Date Loc Las Vegas Wash, Las Vegas, Clark Co., NV Species Lastinus Spec 04C753560000084 Lat 56.08555 N Notes Upstream acoustic station facing downstream along developed riparian sides (4 Alt 481 m 114.99373 N Div: 16 Filter: Builth 6, Smooth = 16 Filter: Builth 6, Smooth = 16 7	12k	
8k 7k 6k 5k 5k 5k 4.5k 5k 90.00 0.02 0.04 0.06 0.08 0.10 0.12 0.14 0.16 0.18 0.20 0.22 0.24 0.26 0.28 0.30 0.32 0.34 Tape CF 00615 Date Loc Las Vegas Wash, Las Vegas, Clark Co., NV Species Last 36.08955 N Last 36.08955 N 114.99373 W Notes Upstream acoustic station facing downstream along developed riparian sides (4 Ait 481 m 114.99373 W Ait 481 m		
7k 6k 5k 4.5k 8ecs 0.00 0.02 0.04 0.06 0.08 0.10 0.12 0.14 0.16 0.18 0.20 0.22 0.24 0.26 0.28 0.30 0.32 0.34 Tape CF 00615 Date Loc Las Vegas Wash, Las Vegas, Clark Co., NV Bacum W0584 Lat 36.08955 N Lon I14.99373 W Att 414 481 m Att Att 481 m Att Att <td></td> <td></td>		
6k- 5k 4.5k 5c- 5c- 5c- 5c- 5c- 5c- 5c- 5c-		
Sk- 4.5k- Secsy 0.00 0.02 0.04 0.06 0.08 0.10 0.12 0.14 0.16 0.18 0.20 0.22 0.24 0.26 0.28 0.30 0.32 0.34 Tape CF 00615 Date Loc Las Vegas Wash, Las Vegas, Clark Co., NV Species Lasiurus xanthinus Spec 04C7535600000084 Lat 36.08955 N Lat 481 m Div: 16 Filter: Bulkin 6, Smooth = 16		
4.5k- secs 0.00 0.02 0.04 0.06 0.08 0.10 0.12 0.14 0.16 0.18 0.20 0.22 0.24 0.26 0.28 0.30 0.32 0.34 Tape CF 00615 Date Loc Las Vegas Wash, Las Vegas, Clark Co., NV Species Lasiurus xanthinus Spec 04C75356000000R4 Lat 36.08955 N Notes Upstream acoustic station facing downstream along developed riparian sides (4 Alt 481 m Div: 16 Fletime: 20050717 0108 41 Fleter: Bulkin 6, Smooth = 16		
Secsion 0.02 0.04 0.06 0.08 0.10 0.12 0.14 0.16 0.18 0.20 0.22 0.24 0.26 0.28 0.30 0.32 0.34 Tape CF 00615 Date Loc Las Vegas Wash, Las Vegas, Clark Co., NV Datum W0584 Lat 36.08955 N Lat 36.08955 N Lat 36.08955 N Lat 36.08955 N Lat 411.99373 N Notes Vpstream acoustic station facing downstream along developed riparian sides (4 Alt 481 m Filter: Bulkin 6, Smooth = 16 Image: Smooth =		
Tape CF 00615 Date Loc Las Vegas Wash, Las Vegas, Clark Co., NV Datum WCS84 Species Lasiurus xanthinus Spec 04C75356000000E4 Lat 36.08955 N Notes Upstream acoustic station facing downstream along developed riparian sides (4 Alt 481 m 114.99373 W Div: 16 Filetime: 20050717 0108 41 Filter: Bulkin 6, Smooth = 16 ////////////////////////////////////		
Species Lasiurus xanthinus Spec 04C7535600000B4 Lat 36.08955 N Notes Upstream acoustic station facing downstream along developed riparian sides (4 Lat 36.08955 N Div: 16 Filetime: 20050717 0108 41 Filter: Bulkin 6, Smooth = 16 ////////////////////////////////////		U U.22 U.24 U.26 U.28 U.30 U.32 U.34
Species Lasiurus Spec Vet/Sassuduous Notes Upstream acoustic station facing downstream along developed riparian sides (4 Lon 114.99373 W Div: 16 Filetime: 20050717 0108 41 Filter: Builtin 6, Smooth = 16 ////////////////////////////////////	Lat 26 00015 M	
Div: 16 Filetime: 20050717 0108 41 Filter: Builtin 6, Smooth = 16 ////////////////////////////////////	Species Lasiurus xanthinus X	
Filter: Builtin 6, Smooth = 16		
	Div: 16 Filetime: 20050717 0108 41	Filter: Builtip 6, Smooth = 16
🥂 Start 🛛 😰 🧑 🗿 🎽 🐂 💽 5:08 SNWA Las Vegas 😭 xnews 🔤 C:\Bats\Monitoring St 🦉 untitled - Paint 🔍 😪 🚱 2:33 PM	🦹 Start 🛛 😰 🧑 🖄 👋 😽 5:08 SNWA Las Vegas 🖓 xnews 🛛 🔽 C:\Bats\Monitoring St 🔮 unlitled - Paint	ر است. المتدادي (۲۰ مال ۲۰ مال ۲۰ ۲۰ مال ۲۰ مال

	ats\Monitoring				4 Downstre	am\200407	7\20040714	\maccal\														<u> </u>
	it View Filter																					
	; 🖬 X 🖻																					
	: F1	F2 F3 F	4 F5 F6	F7 F8 F9	10 All	w 🖾 🖊	· ← → ·	₩ М														
	_			Unk25	Trash	MYOCAL		PIPHES	ANTPAL	Replace	Undo	Save Buff										
			<u> </u>		EPTFUS		LASXAN	MYOYUM	LASBLO	Edit		Save Buf2										
					CORTOW	MYOTHY	MYOCIL IDIPHY	MYOVOL NYCMAC	LASNOC EUMPER	Load Save	Clear	Save Buf	_									
N CAL	ats\Monitorir	, og Stations	Las Venas	Wash\CE-61	4 Downstre	eam\20040	·						_									
		ig seations	Lus regus	indsin(cir o.		cum (coord		- p meene														
140k-																						
120k-																						
100k-																						
90k- 80k-																						
70k																						
60k	113111																					
50k-	iiiiii	11																				
45k-		•																				
40k-																						
35k-																						
30k-																						
25k-																						
20k-																						
18k-																						
16k-																						
14k-																						
12k-																						
10k-																						
9k- 8k-																						
7k-																						
6k-																						
5k-																						
4.5k-																						
secs	. 0 0		0.04	0.06	0.08	· · ·	.10	0.12	0.14	0.	16	0.18		0.20	0.22	0.24		. 26	0.28	0.30	0.32	0.34
0.0		_	0.04								10	0.18		0.20	0.22	U.24	0	. 20	υ.28	0.30	U.32	U.34
Tape	CF 00614	Date	<u> </u>	Loc La	as Vegas D			lark Co.,	T at			_										
Specie Notes	Macrotus			ring stat:	on orient		- ,	4D5600000	070 Lon	-	î											
	Filetime: 2004			ing scat.	on orient	Jea south	arong ope	scream	,101	AIC	ш											
0.0.10	p accine, 2004	.0714 1930 5														Filter:	Builtin 6, Sn	nooth = 16	;			//
🍂 Star	t 🗀 🥭 🍕	3	» 🛛 🛃 2:0	8 SNWA Las V	/egas 🛛	🔄 My Pictur	es	C:	\Bats\Moni	itoring St	. 🦉 ur	ntitled - Paint									« 🛛 🕄	🔊) 🛜 11:33 AM

C:\Bats\Monitoring Stations Las Vegas Wash\CF-514 Downstream\200407\20040722\MYDCAL\	×
File Edit View Filter Tools Record Window Help	
」 □	
Unk25 Trash MYOCAL TABBA PIPHES ANTPAL Replace Save Buf1+	
EPTPUS LASCIN LASCAN MYOYUM LASBLO Edit Undo Save Bullzy	
CORTOW MYOTHY MYOCLL MYOVOL LASNOC Load Clear Save Buff3-	
C:\Bats\Monitoring Stations Las Vegas Wash\CF-614 Downstream\200407\20040722\MYDCAL\E7222044.12#	ᆀ
140k	-
120k	-
100k	-
	-
30k 45k	-1
40k	-
35k	
30k	
25k	-1
20k	-
	-1
16k	
12k	_
10k	
lon 9k-	-
8k	-1
7k	
6k	
5k	
	-
Tape CF 00614 Date Loc Las Vegas Wash, Las Vegas, Clark Co., NV Datum	
Species Hyotis californicus Spec 04CA4D5600000070 Lon	
Notes Downstream acoustic monitoring station oriented south along open stream (454 Alt m Div: 16 Filebime: 20040722 2044 12	
DUV: 16 Fileame: 20040722 2044 12 Filter: Builtin 6, Smooth = 16 1.222 752s 4.1kHz st= 0	
😰 Start 📔 🏠 🤌 🎉 🍅 📓 🐉 📓 👔 👔 SNWA Las Vegas 🏠 My Pictures 🔤 C:\Bats\Monitoring St 🦉 untitled - Paint 🤍 🤯 🐯 👘 11:38 A	

	ts\Monitorin				5 Upstream	\200507\2	0050720\M	YOCIL\													<u> </u>
	t View Filter																				
	- 🖬 X 🖻																				
		F2 F3 F4	1 F5 F6	F7 F8 F9	10 All	.u 🖾 🖊	• + + +	₩ М													
	_			Unk25	Trash	MYOCAL	TADBRA	PIPHES	ANTPAL	Replace	Undo	Save Buf1	-								
		<u> </u>		<u> </u>	EPTFUS		LASXAN	MYOYUM	LASBLO	Edit		Save Buf2	+								
	_				CORTOW	MYOTHY	MYOCIL IDIPHY	MYOVOL NYCMAC	LASNOC EUMPER	Load Save	Clear	Save Buf3 Save Buf4	<u>.</u>								
	ats\Monitori	ng Stations I	as Venas '	Wash\CE-61	5 Unstream	n\200507\	·			,			_								_ U ×
	des (Fromeorie	ng stations t	us regus	indoni (cr. o.	to opsciedi		200001201	inocie (i re	.02101100#												
140k-																					
120k-																					
100k-																					
90k-																					
80k-																					
60k-																					
			1111																		
50k 45k	w. Wi	111	1111	1111:																	
40k-	1	<u></u>	111.																		
35k-																					
30k-																					
25k-																					
20k- 18k-																					
16k-				•																	
14k-																					
12k-																					
10k-																					
9k-																					
8k-																					
7k-																					
6k-																					
5k- 4.5k-																					
secsr		,					· ·			-,			· · ·				· · ·	· · ·	· · · ·	, , , , , , , , , , , , , , , , , , , 	
0.0	0 0.	02 C	0.04	0.06	0.0	8 0	.10	0.12	0.14	0.	16	0.18	0.2	20 0.	22	0.24	0.26	0.28	0.30	0.32	0.34
Tape	CF 00615	Date		Loc La	as Vegas I	Jash, Las	Vegas, C	lark Co.,		um WGS84											
	s Myotis c:	iliolabrum					Spec 0407	535600000	0E4 Lat	36.0	08955 N										
Notes	Upstream	acoustic s	station :	facing dot	mstream a	along dev	eloped rip	arian sid			481 m										
Div: 16	Filetime: 200	50720 2137 05	5																		
																Filter: Buil	tin 8, Smooth =	4			
🍂 Starl	i 🗀 🥭 (🖻 🛄 🛛 🔊	6:16	5 SNWA Las \	/egas 🔰	🏹 CF-614 D	ownstream	📃 🔽 C:	\Bats\Moni	toring St.	. 🦉 un	ititled - Paint								« 🛞 🛒	🛜 3:41 PM

🔍 C:\Bal	ts∖Monitorin	g Stations La	s Vegas ¥	Vash\CF-13	3 Middle\20	00505\2005	0502\MYO	ГНҮ\												_ 🗆 ×
		Tools Reco																		
		8 8 4																		
	 F1	F2 F3 F4	F5 F6	F7 F8 F9	10 All	.u ≌ ♦	· ← → ·	▶ М												
				Unk25	Trash	MYOCAL	TADBRA	PIPHES	ANTPAL	Replace	i Undo IT	Save Buf1+	·							
		ļļ		ļ	EPTFUS	LASCIN	LASXAN	MYOYUM	LASBLO	Edit	<u> </u>	Save Buf2+								
					CORTOW	MYOTHY	MYOCIL IDIPHY	MYOVOL NYCMAC	LASNOC EUMPER	Load Save	i liear i –	Save Buf3- Save Buf4-	-							
NCAR:	ats\Monitori	ng Stations La	ac Vogac	Wach\CE_11	2 Middle\2	00505\200				3470			_							
, c. (0)	acs (Homeon	ig stations to	as regas	masii\ci-i.	55 Pilidale \2	.00303\200	50502 (FITC	51111 (1 5050	511.05#											
140k-																				
120k-																				
100k-																				
90k-																				
80k-																				
70k-																				
60k-	1																			
50k- 45k-																				
40k																				
35k÷																				
30k-																				
25k-																				
1 - OK																				
20k-	•	•																		
18k- 16k-	•																			
14k-																				
12k-		•																		
10k-																				
9k-																				
8k-		•																		
7k-																				
6k-		-																		
5k-																				
4.5k-		•																		
secsr 0.0	o ['] O.	02 0	.04	0.06	0.0	8 0	.10	0.12	0.14	0.	16	0.18	0.20	0.22	0.24	0.26	0.28	0.30	0.32	0.34
Tape	CF 00133	Date		Loc La	as Vegas I	Jash, Las	Vegas, Ci	lark Co.,	NV Dat	um WGS84	1									
	Myotis th				-		Spec 0417		057 Lat		08945 N									
Notes		acoustic	station	facing do	wnstream		,		Lon	114.9 Alt	465 m									
Div: 16	Filetime: 2005	50503 0311 03																		///
	1.1							(Filter: n	one		ļ		
💋 Start]] 🞑 🥭 🄇	🖻 🛄 🛛 👋	4:13	3 SNWA Las \	/egas	🔄 MYOCIL		C	\Bats\Moni	toring St	🦉 untit	tled - Paint							« 😋 🛞 🛒	😚 3:54 PM

<mark> 🖓</mark> C:\Bat	s\Monitorin	g Stations I	Las Vegas V	₩ash\CF-61	4 Downstre	am\200407	\20040722	\myoyum\												<u> </u>
	View Filter																			
	🖬 X 🖻																			
		F2 F3 F	4 F5 F6	F7 F8 F9	10 All 🛛	🖻 🖌	· ← → ·	▶ М												
			<u> </u>	Unk25	Trash	MYOCAL	TADBRA	PIPHES	ANTPAL	Replace	il Undo 📑	Save Buf1+								
		<u> </u>	ļ		EPTFUS		LASXAN	MYOYUM	LASBLO	Edit		Save Buf2+								
					CORTOW	MYOTHY	MYOCIL IDIPHY	MYOVOL NYCMAC	LASNOC EUMPER	Load Save		Save Buf3- Save Buf4-	-							
	ts∖Monitorii	ng Stations	Las Venas	Wash\CE-61	4 Downstre	eam\20040				· · · · · · · · · · · · · · · · · · ·		and a start	_							
	es y tonicorn	ng stations	- Lus regus	indani (cir o.	, i bonnsti	cum (20010	1,2001012	2,01010,1	(CIECTEO)											
140k-																				
120k-																				
100k-																				
90k- 80k-																				
70k			-																	
60k-																				
50k	1.111	((((111	$\langle \cdot \rangle$																
45k	• • •			۱.																
40k-				· ·																
35k-																				
30k-																				
25k-																				
201																				
20k- 18k-																				
16k-																				
14k-																				
12k-																				
10k-																				
9k-																				
8k- 7k-																				
6k-																				
11																				
5k- 4.5k-																				
secs															· · · ·					
) 0.	02	0.04	0.06	0.08	8 0	.10	0.12	0.14	0.	16	0.18	0.20	0.22	0.24	0.26	0.28	0.30	0.32	0.34
Tape	CF 00614	Date		Loc La	as Vegas D	Jash, Las			T											
Species	Myotis yu					1	- ,	4D5600000	070 Lon											
Notes				ring stat:	ion orient	ed south	along ope	en stream	(454	Alt	m									
Div: 16	Filetime: 2004	40722 2123 4	14												Cilcana D. 1	Via C. Courath - C				
A const	100 @ 4	a 🗈	» 🗖 o t	0 CNULA I	[c	A Mu Diat					1 00		1		Filter: Buil	tin 6, Smooth = 1	ь	J	« 😋 🛞 🛒	() () () () () () () () () () () () () (
Start] 🞑 🥭 🄇	2 🖽	2:1	2 SNWA Las \	regas	🔄 My Picture	55	C:	\Bats\Moni	toring St.	🦉 unti	icied - Paint							- I « 🚷 🕰 🔤 "	W 11:37 AM

120k 1906 80k 80k 50k 50k 50k 50k 50k 50k 50k 5		n\CF-614 Downstream\200509\20050925\NYCM	AC\		
Image: International processing of the set of the processing of the pro					
Image: state Hords: state Hords: state					
Image: Control to the state of the					
Image: State of the s					
Image: Class of the second contract and south later space (later contrate south later space (later contract and south later					
C (2 bd 2 \ 4 bindom les Vegas Wash (1 = 61 4 Dommit ream \ 2000.09) 2000.0925 (VIC MAC () P25221 4.11 # 100. 121. 122. 123. 124. 125. 125. 126. 127. 128. 129. 120. 120. 121. 122. 123. 124. 125. 126. 127. 128. 128					
100. 100.	C V Pate Manitoving Stations Las Vogas Wa				
120k 1906 80k 80k 50k 50k 50k 50k 50k 50k 50k 5	C: (bats (Homeoning Stations Las Vegas wa	m/cr-014 Downstream/200303/20030323//mci	ME (F9252514.11#		
100 00	140k				
00. 70. 60. 50. 45. 40. 50. 45. 40. 50. 45. 40. 50. 45. 40. 50. 40. 50. 40. 50. 40. 50. 40. 50. 40. 50. 40. 50. 50. 40. 50. 50. 40. 50. 50. 50. 50. 50. 50. 50. 5	120k				
00. 0.0 <td>100k</td> <td></td> <td></td> <td></td> <td></td>	100k				
00k 00k 60k 00k 50k 00k 50k 00k 50k 00k 50k 00k 50k 00k 50k 00k 10k 00k 9k 00k 10k 00k 10k					
60k 50k 45k 40k 35k 30k 25k 20k 10k 25k 20k 10k 10k 10k 10k 10k 10k 10k 1					
50 45 40 30 25 20 18 4 18 4 18 4 18 4 18 4 18 4 18 4 18 4 18 4 18 4 18 4 18 4 18 4 18 4 18 18 18 18 18 18 18 18 18 18 18 18 18 18 18 18 18 18 19 10 10					
400 35k 30k 25k 20k 20k 20k 20k 20k 20k 20k 20	60k				
004 354 354 205 205 205 205 205 205 205 205					
35k 30k 25k 25k 20k 10k 10k 12k 12k 12k 12k 12k 12k 12k 12k 12k 12					
30k 25k 20k 19k 19k 10k 14k 12k 12k 12k 12k 12k 12k 12k 12					
255. 2014 104 104 124 124 124 124 124 124 124 12					
20k	308				
204 184 184 184 184 184 184 184 18	25k	$ \cdot \cdot$		· · ·	
10k			$\overline{\langle \langle \langle \rangle \rangle}$	<u> </u>	
14k 12k 10k 9k 9k 8k 7k 6k 5k 4.5k 5k 4.5k 5k 4.5k 5k 5k 4.5k 5k 5k 5k 5k 5k 5k 5k 5k 5k	18k				
14k 12k 12k 12k 10k 9k 9k 9k 9k 8k 7k 6k 5k 4.5k 5k 6.5k 5k 4.5k 5k 6.5k 5k 6.5k 5k 6.5k 5k 6.5k 5k 6.5k 5k 6.5k 7k 7k 6.5k 7k 7k 6.5k 7k 7k 7k 7k 7k 7k 7k 7k 7k 7	16k .				
10k 9k 8k 7k 6k 5k 4.5k ************************************	14k				
9k 8k 7k 6k 5k 5k 5k 5c 5c 0.00 0.02 0.04 0.06 0.08 0.10 0.12 0.14 0.16 0.18 0.20 0.22 0.24 0.26 0.28 0.30 0.32 0.34 Tape CF 00614 Date Loc Las Vegas Wash, Las Vegas, Clark Co., NV Species Nyctinomops macrotis Spec 04CA4D560000070 Mores Downstream acoustic monitoring station oriented south along open stream (454 M kit 36.09484 M kit 454 m Mr:16 Filetime: 20050925 2314 11 Filter: none	12k .	•		· · · · · · · · · · · · · · · · · · ·	
9k 8k 7k 6k 5k 5k 5k 5c 5c 0.00 0.02 0.04 0.06 0.08 0.10 0.12 0.14 0.16 0.18 0.20 0.22 0.24 0.26 0.28 0.30 0.32 0.34 Tape CF 00614 Date Loc Las Vegas Wash, Las Vegas, Clark Co., NV Species Nyctinomops macrotis Spec 04CA4D560000070 Mores Downstream acoustic monitoring station oriented south along open stream (454 M kit 36.09484 M kit 454 m Mr:16 Filetime: 20050925 2314 11 Filter: none	10k				
7k -			-		
6k 5k 4.5k secs 0.00 0.02 0.04 0.06 0.08 0.10 0.12 0.14 0.16 0.18 0.20 0.22 0.24 0.26 0.28 0.30 0.32 0.34 Tape CF 00614 Date Loc Las Vegas Wash, Las Vegas, Clark Co., NV Datum WGS84 Data 36.0944 N N Lon 114.95176 W Lon 114.95176 W Alt 454 m 41t 454 m Filter: none Filter:			•		
6k 5k 4.5k secs 0.00 0.02 0.04 0.06 0.08 0.10 0.12 0.14 0.16 0.18 0.20 0.22 0.24 0.26 0.28 0.30 0.32 0.34 Secs: 0.00 0.02 0.04 0.06 0.08 0.10 0.12 0.14 0.16 0.18 0.20 0.22 0.24 0.26 0.28 0.30 0.32 0.34 Image: CF 00614 Date Loc Las Vegas Wash, Las Vegas, Clark Co., NV Datum WCS84 Lat 36.09484 N Lat 36.09484 N Lat 36.09484 N Lat 114.95176 W Lat 114.95176 W Lat 1454 m String Wash String Wash <t< td=""><td>7k</td><td></td><td></td><td></td><td></td></t<>	7k				
4.5k- Secs 0.00 0.02 0.04 0.06 0.08 0.10 0.12 0.14 0.16 0.18 0.20 0.22 0.24 0.26 0.28 0.30 0.32 0.34 Tape CF 00614 Date Loc Las Vegas Wash, Las Vegas, Clark Co., NV Species Nyctinomops macrotis Spec 04CA4D560000070 Lon 114.95176 W Notes Downstream acoustic monitoring station oriented south along open stream (454 Alt 454 m NY: 16 Filetime: 20050925 2314 11 Filter: none	6k				
Secsion 0.02 0.04 0.06 0.08 0.10 0.12 0.14 0.16 0.18 0.20 0.22 0.24 0.26 0.28 0.30 0.32 0.34 Tape CF 00614 Date Loc Las Vegas Wash, Las Vegas, Clark Co., NV Datum W05894 Lat 36.09484 N Species Nyctinomops macrotis Spec 04CA4D5600000070 Lat 36.09484 N N Notes Pownstream acoustic monitoring station oriented south along open stream (454 Alt 454 M N <td>5k</td> <td></td> <td></td> <td></td> <td></td>	5k				
0.00 0.02 0.04 0.06 0.08 0.10 0.12 0.14 0.16 0.18 0.20 0.22 0.24 0.26 0.28 0.30 0.32 0.34 Tape CF 00614 Date Loc Las Vegas Wash, Las Vegas, Clark Co., NV Datum W0584 Lat 36.09484 N Lat 454 N 114.95176 N N N 1454 N Lat 454 N	4.5k				
Iape CF 00614 Date Loc Las Vegas Vark Co., NV Species Myctinomops macrotis Spec 04CA4D560000070 Lat 36.09484 Lot Notes Downstream acoustic monitoring station oriented south along open stream (454 Alt 454 Not: Filter: none Filter: none Filter: none					
Species Nyctinomops macrotis Spec 04CA4D560000070 Lat 36.09484 N Notes Downstream acoustic monitoring station oriented south along open stream (454 Alt 454 Alt Niv: 16 Filetime: 20050925 2314 11 Filter: none Image: Construction of the stream of the st				0.22 0.24 0.20	0.20 0.30 0.32 0.34
Species Myctinomops macrotis Spec [04CA40s60000070] Lon 114.95176 Notes Downstream acoustic monitoring station oriented south along open stream (454 Ait 454 m					
Filetime: 20050925 2314 11 Filet::::::::::::::::::::::::::::::::::::			Lon 114.95176 W		
Filter: none	Notes Downstream acoustic monitorir	g station oriented south along open str	eam (454 Alt 454 m		
	Div: 16 Filetime: 20050925 2314 11				//
💆 Start 🎧 🥮 🇐 🤹 🎽 🔀 4:18 SWWA Las Vegas 🚰 MYOCIL 🛛 🖸 C:\Bats\Monitoring St 🦉 unkilded - Paint 🦿 🧐 🖏 3:59 PM				Filter: none	
	🏄 Start 🗍 🞑 🥌 🊱 🛄 🛛 » 🛛 🔣 4:18 S	IWA Las Vegas 🏠 MYOCIL	🕄 C:\Bats\Monitoring St 🦉 untitled - Paint		< 😋 🔀 💷 😚 3:59 PM

<u> C:</u> \Bats	Monitorin	g Stations I	.as ¥egas ¥	Vash\CF-61	4 Downstrea	am\200407	\20040721	\PIPHES\												<u>- 🗆 ×</u>
File Edit	View Filter	Tools Re	cord Windo	w Help																
				ନ 🚺 🛃																
	11: 1- F1	F2 F3 F	4 F5 F6	F7 F8 F9	10 All	l 🖻 🖊	$\cdot \leftarrow \rightarrow \cdot$	▶ М												
				Unk25	Trash	MYOCAL	TADBRA	PIPHES	ANTPAL	Replace	il Undo 📭	Save Buf1-	-							
					EPTFUS	LASCIN	LASXAN	MYOYUM	LASBLO	Edit		Save Buf2-	-							
					CORTOW	MYOTHY	MYOCIL IDIPHY	MYOVOL NYCMAC	LASNOC EUMPER	Load Save		Save Buf3 Save Buf4								
	/ s\Monitorir) a Stations		Wash\CF-6:		am\20040						Save Ball								
C. (Dat	SVHOIICOI	ig stations	Las Yeyas	wasii\ci-o.	14 DOWIISCI C	am\20040	1\2004072	1 (PIPHES/E	.7211555.52	-#										
140k-																				
120k-																				
100k-																				
90k-																				
80k 70k																				
60k																				
							•													
50k 45k				~~		فرنر لر	20 m	1.00												
40k	· · ·	•••			•		•													
35k-																				
30k-																				
25k-				•																
20k																				
18k— 16k—																				
14k-																				
12k-																				
10k-							•													
9k																				
8k—																				
7k-																				
6k-																				
5k-																				
4.5k-																				
secsr 0.00	0.	02	0.04	0.06	0.08	. 0.	10	0.12	0.14	0.	16	0.18	0.20	0.22	0.24	0.26	0.28	0.30	0.32	0.34
[/	CF 00614	Date			as Vegas W							1								
Tape	Pipistrel		erus	206 128	is vegas W			4D5600000	DZ0 Lat											
	,			ring stat:	lon orient		,		Lon	Alt	h									
	, Filetime: 2004			-																
,															Filter: Bu	uiltin 6, Smooth =	16			
🛃 Start] 🔄 🥭 🄇	3 🛄	» 🛛 🛃 2:1	1 SNWA Las V	/egas 🛛	🧿 My Picture	s	C:	\Bats\Moni	toring St.	. 🦉 unti	itled - Paint							« 🕺 🛞 🛒	

C:\Bats\Monitoring Stations Las Vegas Wash\CF-614 Downstream\200407\20040725\TADBRA\		
ile Edit View Filter Tools Record Window Help		
鼬鼬鼬科 F1 F2 F3 F4 F5 F6 F7 F8 F9 10 All 🔍 🖾 🛠 ← → 券 M		
Unk25 Trash MYDCAL TADBRA PIPHES ANTPAL Replace Save Buf1+		
EPIFUS LASLIN LASXAN MITUTUM LASBLU Edit Save Burze		
CORTOW MYOTHY MYOCIL MYOVOL LASNOC Load Clear Save Buf3- Save Buf3-		
C:\Bats\Monitoring Stations Las Vegas Wash\CF-614 Downstream\200407\20040725\TADBRA\E7260056.23#		
40k-		
20k-		
00k		
90k-		
80k		
70k		
60k		
50%		
45k		
40k		
35k		
30k - Jak the state and		
25k		
20k-		
16k		
14k		
122		
· ·		
10k		
8k		
6k		
5k		
5x		
	· · · · · · · · · · · · · · · · · · ·	
0.00 0.02 0.04 0.06 0.08 0.10 0.12 0.14 0.16 0.18 0.20 0	0.22 0.24 0.26 0.28	0.'30 0.'32 0.'34
ape CF 00614 Date Loc Las Vegas Wash, Las Vegas, Clark Co., NV Datum		
necies Tadarida brasiliensis		
by test Downstream acoustic monitoring station oriented south along open stream (454 Alt m		
v: 16 Filetime: 20040726 0056 23		
	Filter: Builtin 6, Smooth = 16	
🖢 Start 🛛 🙆 🧐 🤢 🔷 🖉 2:15 SNWA Las Vegas 🖓 My Pictures 🔤 🖸 C\Bats\Monitoring St		< 👩 🔀 🛒 🛜 11:40 AM
The Chee August and and a state of the August and a state of the Augus		