APPENDIX H

ERDC Report: Shale Barren Mapping and Threatened and Endangered Species Survey for Raystown Lake, PA






Shale Barren Mapping and Threatened and Endangered Species Surveys for Raystown Lake, PA: U.S. Army Corps of Engineers, Baltimore District

Prepared for USACE – Baltimore District Raystown Lake, 6145 Seven Points Road, Hesston, PA 16647

Prepared by Michael P. Guilfoyle, Kevin D. Philley, Eric R. Britzke, Audrey B. Harrison, William T. Slack, and Neil Schoppmann



Abstract

This study mapped and surveyed shale barren plant communities at Raystown Lake, Huntingdon County, Pennsylvania. The location and extent of the shale barren communities were assessed, and various botanical species, including state and federal listed species were identified. An acoustic bat survey was done to revise and update a prior bat survey completed in 2014. In addition, invertebrate surveys of aquatic insects and fresh water mussels were also performed. Finally, numerous endemic Noctuid moths were collected to assess the presence or absence of state listed, or other rare and sensitive species, on the shale barrens.

A total of 73 potential shale barren areas were identified and mapped. All shale barren endemic species previously known from Huntingdon County were confirmed at Raystown Lake, with the exception of shale barren goldenrod (*Solidago arguta*). Some endemic shale barren plants located during the surveys include Kate's Mountain clover (*Trifolium virginicum*), shale barren bindweed (*Calystegia spithamaea*), shale barren evening primrose (*Oenothera argillicola*), mountain nailwort (*Paronychia fastigiata* var. *pumila*), and shale barren pussytoes (*Antennaria virginica*). New localities of some species, including low false-bindweed (*Caystegia spithamaea*) and eastern prickly-pear (*Opuntia* sp.) were noted.

Acoustic bat surveys were performed at 10 sites determined to be the most important for detecting threatened or endangered bats species based on prior acoustic surveys performed in 2014. During August 2018, the long-eared bat (*Myotis septentrionalis*), listed under ESA in 2015, was detected at 4 sites. Other species detected include the big brown bat (*Eptesicus fuscus*), eastern red bat (*Lasiurus borealis*), hoary bat (*Lasiurus cinereus*), and the little brown bat (*Myotis lucifugus*).

Aquatic invertebrate sampling yielded specimens of the Sparkling Jewelwing Damselfly (*Calopteryx dimidiata*), which was thought to be extirpated from Pennsylvania and represents a new county record. Some other additional rare, sensitive aquatic insects collected during this study include the Ocellated Darner Dragonfly (*Boyeria grafiana*), Tiger Spiketail Dragonfly (*Cordulegaster erronea*), and some Perlid stonefly species, *Acroneuria internata* and *Perlesta ephelida*, and the Isonychid mayfly (*Isonychia sayi*). Fresh water mussels detected include the Yellow Lampmussel (*Lampsilis cariosa*), but not the Brook Floater (*Alasmidonta varicosa*). A new detection of the Rainbow Mussel (*Villosa iris*) was documented in the Juniata River.

A total of 11,397 specimens of 349 unique species of terrestrial Lepidoptera and other insects were collected during the Noctuid moth surveys around the shale barrens. Six species identified during the moth surveys are listed by the Pennsylvania Natural Heritage Program as rare, threatened or endangered in the state including, *Xestia elimata*, *Zanclognatha dentata*, *Virbia laeta*, *Megalopyge crispata*, *Macaria promiscuata*, and *Cisthene packardii*.

Breeding birds were also surveyed using point-counts at 26 locations around Raystown Lake in May 2018. Over 400 birds of 63 species, including 16 species identified as Partners in Flight (PIF) priority species for the Appalachian Mountain Bird Conservation Region. Three individuals of the rare Cerulean Warbler (*Setophaga cerulea*) were detected.

Results of all these surveys are expected to update the knowledge and understanding of rare, sensitive, state or federal listed species on Raystown Lake. These results are discussed in relation to

potential management actions that may assist with the conservation and protection of these species and their habitats. Further, these data can now be used to update the Raystown Lake Master Plan.

Table of Contents

Abstract	i
Figures and Tables	vi
Preface	xiii
1 – Survey of Mid-Appalachian Shale Barrens, Raystown Lake, Pennsylvania (K. D. Philley	y and M.
P. Guilfoyle)	1
Introduction	2
Background	2
Methods	6
Results	10
Species of Concern	10
Invasive/Non-Native Species	26
Survey Areas	33
Classification and Extent of Shale Barrens	54
Discussion	57
Summary	58
References	58
2 – Acoustic Bat Surveys at Critical Locations for Determination of Presence of Threaten	ed and
Endangered Species, Raystown Lake, Pennsylvania (E. R. Britzke).	60
Introduction	61
Methods	61
Data Analysis	62
Results	63
Discussion	69

References	69
3 – USACE Raystown Lake Aquatic Invertebrate Survey, Huntingdon County, Pennsylvan	a (A. B.
Harrison and W. T. Slack)	71
Introduction	72
Site Description and Sampling Conditions	75
Methods	76
Insect Sampling	76
Mussel Sampling	84
Results	89
Aquatic Insects	89
Mussels	92
Summary	96
References	97
4 – Noctuid Moth Surveys on Shale Barren Habitats, USACE Raystown Lake, Pennsylvania	a (N.
Schoppmann).	100
Introduction	101
Methods	101
Results	104
Discussion	104
Recommendations	105
References	106
Appendix I: State Rank Codes and Definitions	107
Appendix II: Plot Datasheets	108
Appendix III: Shale Barren Classification Summary of Survey Areas	114

Appendix IV: Breeding Bird Surveys on Raystown Lake, PA, May 16-21, 2018	116
Appendix V: Macroinvertebrate Taxa Captured Downstream, Upstream, and Within Tributa	ries of
Raystown Lake Project Area, Pennsylvania	132
Appendix VI: Site Locality, Collection, and Environmental Data for Each Mussel Sampling Sta	ation, as
well as, Comments Noted during Field Sampling	137
Appendix VII: List of all Species Recorded by N. Schoppmann during the 2018 Field Season a	at
Raystown Lake, Pennsylvania, Sorted by Family	142
Appendix VIII: List of all Lepidoptera Collected by S. Johnson at Raystown Lake, Pennsylvani	a,
during Preliminary Visit in the 2018 Field Season, Sorted by Family	146
Appendix IX: Total Number of all Lepidoptera Species Captured at each Sampling Station du	ıring the
Moth Sampling Period, July 18 – October 1, 2018, Raystown Lake Pennsylvania,	Sorted
by Family	149

Figures and Tables

Figures

Figure 1-1. Extent of the Ridge and Valley Province (insert map), and the lithology of the R	aystown
Lake area, PA (Pennsylvania Geological Survey, 2018)	3
Figure 1-2. Shale barrens along a southwest-facing slope, Raystown Lake, PA	4
Figure 1-3. Survey areas (dark blue Polygons) within the northern portion of Raystown Lak	e, PA
8	
Figure 1-4. Survey areas (dark blue Polygons) within the southern portion of Raystown Lak	e, PA
9	
Figure 1-5. Taenidia integerrini in flower (left) and its mature fruits (right), Raystown Lake,	PA
11	
Figure 1-6. Low-false-bindweed at Raystown Lake, PA	12
Figure 1-7. Occurrences of low false-bindweed recorded during the spring survey, Raystov	vn Lake,
PA	13
Figure 1-8. (A) Shale barren evening-primrose in flower at RLB_07; (B) non-flowering speci	mens of
shale barren evening-primrose, Raystown Lake, PA	14
Figure 1-9. Occurrences of shale barren evening-primrose, Raystown Lake, PA	15
Figure 1-10. Kate's Mountain clover at RLB_27, Raystown Lake, PA	16
Figure 1-11. Occurrences of Kate's Mountain clover, with a new locality at RLB_07, Raysto	wn Lake,
PA	17
Figure 1-12. Mountain nailwort at RLB_07, Raystown Lake, PA	18
Figure 1-13. Occurrences of mountain nailwort at Raystown Lake, PA	19
Figure 1-14. Shale barren pussytoes at RLB_37, Raystown Lake, PA	20
Figure 1-15. Occurrences of shale barren pussytoes at Raystown Lake, PA	21

Figure 1-16. (A) Eastern prickly-pear on Marty's Island (yellow circle); (B) clumps of prickly-	pear at
RLB_29, Raystown Lake, PA	22
Figure 1-17. Smallflower phacelia at RLB_39, Raystown Lake, PA	23
Figure 1-18. Veiny-pea along the upper slope of RLB_27, Raystown Lake, PA	24
Figure 1-19. Leonard's skullcap at RLB_39, Raystown Lake, PA	25
Figure 1-20. Common prickly-ash at RLB_50, Raystown Lake, PA	26
Figure 1-21. Stringy-stonecrop forming extensive colonies on lower slopes of RLB_62, Rays	town
Lake, PA	27
Figure 1-22. German knotweed at RLB_35, Raystown Lake, PA	28
Figure 1-23. Crown-vetch along the upper edge of RLB_35, Raystown Lake, PA	29
Figure 1-24. Clump of spotted knapweed near the crest of Ridenour, Raystown Lake, PA	30
Figure 1-25. Bush honeysuckle at RLB_02, Raystown Lake, PA	31
Figure 1-26. Asiatic tearthumb at RLB_02, Raystown Lake, PA	32
Figure 1-27. Yellow toadflax at RLB_35, Raystown Lake, PA	33
Figure 1-28. Central portion of RLB_02, Raystown Lake, PA	34
Figure 1-29. Southeastern portion of RLB_02, Raystown Lake, PA	34
Figure 1-30. Rock outcropping at RLB_04, overlooking Raystown Branch, Raystown Lake, P.	A
35	
Figure 1-31. Eastern red cedar dominated portion of RLB_07, Raystown Lake, PA	36
Figure 1-32. Well-developed barren area near the central portion of RLB_07, Raystown Lak	e, PA
36	
Figure 1-33. Rocky outcrops and cliffs along the base of RLB_11, Raystown Lake, PA	. 37
Figure 1-34. Shrub dominated area of bear oak at RLB_14, Raystown Lake, PA	38
Figure 1-35, Southwestern tip of Hawn's Peninsula, RLB, 16, Raystown Lake, PA	39

Figure 1-36. Sparsely vegetated area within RLB_17, Raystown Lake, PA	40	
Figure 1-37. Shrub dominated area at RLB_19, Raystown Lake, PA		
Figure 1-38. Virginia pine dominated area at RLB_19, Raystown Lake, PA	41	
Figure 1-39. Herbaceous dominated area at RLB_24, Raystown Lake, PA	42	
Figure 1-40. Eastern red cedar dominated at RLB_27, Raystown Lake, PA	43	
Figure 1-41. Area of significant tree mortality at RLB_31, Raystown Lake, PA	44	
Figure 1-42. Herbaceous dominated opening within RLB_35, Raystown Lake, PA	45	
Figure 1-43. Virginia pine dominated shale woodland at RLB_37, Raystown Lake, PA	46	
Figure 1-44. Eastern red cedar dominated area at RLB_39, Raystown Lake, PA	47	
Figure 1-45. Chestnut oak dominated shale barren at RLB_41, Raystown Lake, PA	48	
Figure 1-46. Herb and shrub dominated bald along the northern portion of RLB_50, Rayston	wn Lake	
PA	49	
Figure 1-47. Shale woodland dominated by chestnut oak at RLB_50, Raystown Lake, PA	49	
Figure 1-48. Chestnut oak dominated area at RLB_57, Raystown Lake, PA	50	
Figure 1-49. Ridge bald at RLB_58, Raystown Lake, PA		
Figure 1-50. Sparse understory at RLB_62, Raystown Lake, PA		
Figure 1-51. RLB_65 with shale barren evening-primrose in the understory, Raystown Lake,	, PA	
53		
Figure 1-52. Rock outcropping within an eastern red cedar dominated area at RLB_65, Rays	stown	
Lake, PA	53	
Figure 1-53. Shale woodland at RLB_72, Raystown Lake, PA	54	
Figure 1-54. Extent of shale barren communities (yellow polygons) mapped and classified a	t	
Paystown Lake DA	E.6	

Figure 1-5!	5. Evidence of tree harvesting (left) and branch removal (right) at survey areas, R	aystow
	Lake, PA	58
Figure 2-1.	Example of Anabat bat detector setup for recording at Raystown Lake, PA, Augu	ıst 2018
	62	
Figure 2-2.	Map showing location of sites 1-4 sampled with Anabat detectors at Raystown I	_ake, PA
	August 2018	64
Figure 2-3.	Map showing location of sites 5-10 sampled with Anabat detectors at Raystown	Lake,
	PA, August 2018	65
Figure 2-4.	Map showing sampling sites in which the little brown bat (Myotis lucifugus) was	5
	detected during acoustic sampling of Raystown Lake, PA, August 2018	68
Figure 2-5.	Map showing sampling sites in which the northern long-eared bat (Myotis	
	septentrionalis) was detected during acoustic sampling of Raystown Lake, PA, A	ugust
	2018	69
Figure 3-1.	Male Spine-crowned Clubtail (Gomphus abbreviatus). Photo credit: Tom Murry	
	72	
Figure 3-2.	Male Appalachian Jewelwing Damselfly (Calopteryx angustipennis). Photo credi	t: Kyle
	Kittelberger	73
Figure 3-3.	Brook Floater Mussel (Alasmidonta varicosa). Photo credit: E. Nedeau.	
	https://wildlife.state.nh.us/wildlife/profiles/brook-floater-mussel.html	74
Figure 3-4.	Yellow Lampmussel (Lampsilis cariosa) displaying lure. Photo credit: Jeffery Cole	e, USGS
	75	
Figure 3-5.	Mean annual precipitation and departure from average values (inches) from Oc	tober
	2017-October 2018. Pennsylvania Counties, Huntingdon, Bedford, and Fulton, a	re
	circled in red	76

Figure 3-6. Insect sampling reach within and near the Raystown Lake Project Area, PA. Gea	r types
used at each site are represented in the Legend. "N/A" represents a failed atter	mpt to
sample due to hazardous river conditions, which restricted access. Map created	d using
ArcMap version 10	78
Figure 3-7. Dr. Reese Worthington kicknetting in Raystown Lake Branch of the Juniata Rive	r below
Raystown Lake, PA	80
Figure 3-8. Townes-style malaise trap set along the LDB of Tatman Run in the USACE Rayst	own Lake
Project Area, PA	81
Figure 3-9. Blacklight and sheet set near the Raystown Branch of the Juniata River at the N	ature
Trail area in the Raystown Lake Project Area, PA	82
Figure 3-10. Lindgren Funnel set at the Raystown Branch of the Juniata River at the Nature	Trail
area in the Raystown Lake Project Area, PA	83
Figure 3-11. One of four pitfall traps set along the transect near the Raystown Branch of the	ne Juniata
River at the Nature Trail area in the Raystown Lake Project Area, PA	84
Figure 3-12. Mussel survey locations in the Raystown Branch of the Juniata River upstream	n and
downstream of Raystown Lake, PA. Downstream sites are numbered and prefix	ed by
"DS" and upstream sites are numbered and prefixed by "US". Map created using	g
ArcMap version 10	85
Figure 3-13. Raystown Branch Juniata River at stations DS-9, illustrating biologists Steve Ge	eorge and
Bradley Lewis acquiring habitat transect data and performing visual scans for m	iussels,
Raystown Lake, PA	86
Figure 3-14. Raystown Branch Juniata River at station DS-10, illustrating substrate compos	ition and
water clarity at stations in the reach downstream of Raystown Lake, PA. Photog	graphed:
Steve George measuring water velocity and depth along transect	87

Figure 3-15. Display of sampled mussels from efforts at Corbin Island (DS-7), Raystown Lake, PA	1
88	
Figure 3-16. Non-metric multidimensional scaling of Bray-Curtis similarity of macroinvertebrate	
samples collected from/near the Raystown Branch of the Juniata River, Raystown La	ke,
PA	
Figure 3-17. Examples of Eastern Elliptio (left), Rainbow Mussel (center), Yellow Lampmussel (to	ор
right), and Asian Clam (bottom right) documented at Corbin Island (DS-7), Raystown	
Lake, PA	
Figure 3-18. Series of live Eastern Elliptio documented at station DS-8, Raystown Lake, PA. Note	!
extensive shell erosion on dorsal half of most specimens	
Figure 4-1. Locations of the eight sites around Raytown Lake, PA, where Lepidoptera were colle	cted
during the 2018 field season	<u>.</u>
Figure 4-2. Photography of each site selected for repeated moth surveys at Raystown Lake, PA,	in
2018	}
Tables	
Table 1-1. Mid-Appalachian Shale Barren Endemics and their PA Natural Heritage Program Rank	king
(PANHP) (Keener 1983; PANHP 2018)	
Table 2-1. GPS locations of the 10 sites sampled for bats at Raystown Lake, PA, August 2018	
63	
Table 2-2. Results of the Anabat bat surveys conducted at Raystown Lake, PA, August 2018	
66	
Table 3-1. Insect sampling dates and localities at Raystown Lake, PA	

Table 3-2. Richness and composition measures calculated for each of the site types, including	ng the
Raystown Branch of the Juniata River, downstream, upstream, and sampled tribi	utaries
and nearby streams (i.e., other), Raystown Lake, PA	90
Table 3-3. Typifying taxa for each site type based on SIMPER analysis at a 70% cutoff of simi	larity,
Raystown Lake, PA	91
Table 3-4. Diversity metrics calculated for each sample from/near the Raystown Branch of t	he
Juniata River, Raystown Lake, PA	91
Table 3-5. Mollusk taxa collected during survey of the Raystown Branch of the Juniata River	.,
upstream and downstream of the Raystown Lake, PA	93

PREFACE

This study was conducted for the U.S. Army Corps of Engineers (USACE), Baltimore District, under Project 122148, "Environmental Stewardship Operations". The purpose of the study was to conduct botanical surveys on sensitive shale barren habitats for the USACE Raystown Lake project. The shale barrens were mapped and additional surveys took place including surveys of Threatened and Endangered species of bats, aquatic invertebrates, and endemic Noctuid moths associated with the shale barrens. Results of this study will improve new Master Plan updates for the Raystown Lake Project Area.

The work was performed by the Ecological Resources Branch (EEE-E), the Wetlands and Coastal Ecology Branch (EE-W), and the Aquatics and Invasive Species Branch (EE-A), of the Ecosystem Evaluation and Engineering Division (EE), U.S. Army Engineer Research and Development Center, Environmental Laboratory (ERDC-EL). At the time of publication, Dr. Jennifer Seiter-Moser was the Branch Chief (CEERD-EE-E), Ms. Patricia Tolley was the Branch Chief (CEERD-EE-W) and Dr. Tim Lewis was the Branch Chief (CEERD-EE-A), Dr. Mark Farr was Division Chief (CEERD-EE) and Dr. Al Cofrancesco (CEERD-EM-W) was the Technical Director. The Deputy Director of ERDC-EL was Dr. Jack Davis and the Director was Dr. Ilker Adiguzel.

Funding for this project was provided by the USACE, Baltimore District. Ms. Avis Kennedy, USACE Nashville District, and Ms. Tara Whitsal, USACE Raystown Lake, helped to coordinate the project and provide information on past work at Raystown Lake, plus assisted with coordination of sampling efforts, monitor site conditions, and with provided access to study sites on the project lands. Mr. Glenn Werner, USACE Raystown Lake, provided important documentation on past research on the Raystown Lake project area. Dr. Nathan Beane (ERDC-EL), provided assistance in the field during fall shale barren surveys. In August, Dr. Jake Jung and Mr. Joey Minter, (both with ERDC-EL), assisted with acoustic bat surveys, while Ms. Hannah McGuire of ERDC-EL, assisted with report preparations. We also thank Mr. Nevin Welte, Pennsylvania Fish and Boat Commission, who provided confirmations of mussel identifications, Mrs. Lauren Leonard (GSI) for contributions in data management and record compilation, and USACE Raystown Lake personnel, Mr. Aiden Nagel and Mr. Hunter Maas, for assistance in Noctuid moth sample collection. Mr. Steve Johnson assisted in moth sampling and Dr. David Wagner, University of Connecticut, and Mr. Dale Schweitzer, assisted with identification of rare or difficult moth species. Collection of aquatic specimens were made under Pennsylvania Fish and Boat Commission Scientific Collection Permits 2018-02-0337 and 2018-02-0340. Mr. Bradley Lewis, Mr. Steven George, and Dr. Reese Worthington (all with ERDC-EL) provided invaluable support for both field and laboratory efforts. The authors thank Drs. Richard Fischer and Jake Jung (both with ERDC-EL), for providing internal peer review.

The Commander of ERDC was COL Bryan S. Green and the Director was Dr. David W. Pittman.

1 Survey of Mid-Appalachian Shale Barrens, Raystown Lake, Pennsylvania

Kevin Philley, Research Biologist

Michael P. Guilfoyle, Ph.D., CWB, Research Wildlife Biologist

USACE - ERDC, Environmental Laboratory 3909 Halls Ferry Road, Vicksburg, Mississippi 39180



Introduction

The purpose of this survey was to identify and delineate shale barrens within the project boundaries of Raystown Lake, and characterize their plant communities with an emphasis on determining the presence of federal and state listed plant species. This report is intended to provide information on the location, extent, and condition of shale barrens and woodlands detected during the survey and support current and future management.

Background

Raystown Lake is situated in the Ridge and Valley Province, an area of alternating linear ridges and continuous valleys occurring from New York to Alabama along the Appalachian Plateau Region (USGS 2018). Ridges are underlain by rock strata that have experienced uplift and are resistant to weathering, while valleys are underlain by softer sediments, shale, and limestone that have weathered to a moderately level surface. Shale barrens occur on slopes in this province as woodlands and openings with short-statured trees, and total cover that is often sparse relative to adjacent areas. The barrens are distributed in Maryland (MD), Virginia (VA), West Virginia (WV), and south-central Pennsylvania (PA) where Upper Devonian, Ordovician, and Silurian shales outcrop (Platt 1951; Keener 1983; Figure 1-1). The shale surface layer of these barrens, combined with other site factors, severely inhibits seedling development, leading to their characteristic open vegetation structure.

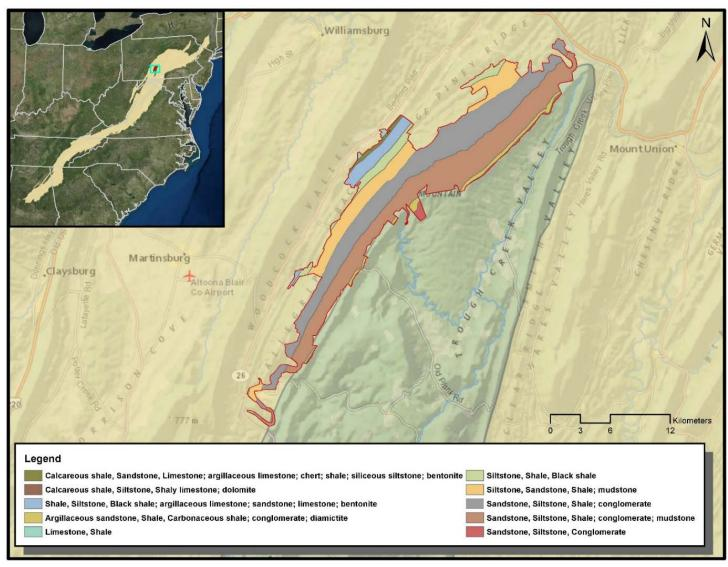


Figure 1-1. Extent of the Ridge and Valley Prince (inset map), and the Lithology of the Raystown Lake area, PA (Pennsylvania Geological Survey 2018).

Barrens typically occupy south-east to west facing exposures with inclines of 20 to 70 degrees, and are often conspicuous in aerial imagery (Keener 1983; Figure 1-2). While most sites are relatively stable, some exhibit active erosion and downslope movement of the shale fragments, especially at exceedingly steep locations. These factors reduce the accumulation of litter on the surface and may dislodge seedlings. The porosity of the coarse rock fragments allows water to infiltrate the soil horizons below, but maintains a xeric surface layer. Seedlings that do not rapidly establish their roots below the surface layer of rock fragments perish during the summer growing season. Shale barrens also experience high surface temperatures during the summer months, often exceeding 55°C for several hours per day, and have been known to reach 63°C (Platt 1951). These temperatures are greater than the tolerance level of most plants, and cause tissue damage at points of contact. Platt (1951) estimated that approximately 156 seedlings/m² were present on a portion of a shale barren in VA during the month of April. A return visit to the same area in mid-June resulted in an estimate of 0.04 seedlings/m².




Figure 1-2. Shale barrens along a southwest-facing slope, Raystown Lake, PA.

Woody plants that occupy shale barrens exhibit reduced growth when compared to adjacent non-barren areas. The same factors that affect seedling development are believed to affect the surface-feeding roots of established plants (Platt 1951). Plants cope with the xeric surface layer of the barrens by altering their root-to-shoot ratio in order to supply the required amount of nutrients and water to their above ground tissues (Keener 1983). As trees and shrubs grow larger, they require an equivalent increase in feeder roots near the soil surface. On typical sites, plants have access to moisture and available nutrients from the organic matter on the surface and the A soil horizon immediately below. Barrens lack an organic surface layer and an A soil horizon, therefore, only the C soil horizon below the

shale layer supplies moisture and available soil nutrients. These conditions act as a growth limiting factor for trees and shrubs as they increase in size (Platt 1951).

Mid-Appalachian shale barrens are typically occupied by trees such as eastern red cedar (Juniperus virginiana var. virginiana L.), Virginia pine (Pinus virginiana Mill.), chestnut oak (Quercus montana Willd.), and pignut hickory (Carya glabra [Mill.] Sweet). Northern red oak (Quercus rubra L.) and Table-mountain pine (Pinus pungens Lamb.) are also known to frequently occur on barrens. White ash (Fraxinus americana L.) was a common component but has been dramatically reduced by the nonnative emerald ash-borer (Agrilus planipennis Fairmaire). Shrubs are often absent entirely, patchy, or primarily line the perimeter of the barrens where they transition to other forest types. Dwarf hackberry (Celtis tenuifolia Nutt.), bear oak (Quercus ilicifolia Wangenh.), blueridge blueberry (Vaccinium pallidum Aiton), black huckleberry (Gaylussacia baccata [Wangenh.] K. Koch), and winged sumac (Rhus copallinum L.) are common shrub species. The herbaceous layer tends to be highly variable and can be extremely sparse or have moderate to high cover. Pennsylvania sedge (Carex pensylvanica Lam.), poverty oats (Danthonia spicata [L.] P. Beauv. ex Roem. & Schult.), and wavy hairgrass (Deschampsia flexuosa [L.] Trin.) are the most common graminoids, with Pennsylvania sedge likely having the highest constancy of any herb. Alum-root (Heuchera americana L.), rattlesnake-weed (Hieracium venosum L.), hairy beardtongue (Penstemon hirsutus [L.] Willd.), common dittany (Cunila origanoides [L.] Britton), and blue wood aster (Symphyotrichum cordifolium [L.] G.L. Nesom) are listed as forbs commonly occurring on shale barrens in PA (Zimmerman et al. 2012).

The openness of the barrens provides conditions of low competition and high available light in the herbaceous layer. Several plant species are adapted to occupy these features exclusively (shale barren endemic) and are unable to compete in other open habitats such as prairies, fields, and roadsides, while quantity and quality of light in forested areas is inadequate for their survival and reproduction (Norris & Sullivan 2002). Several other species are considered near-endemics, most frequently occurring on shale barrens but also found occupying other suitable open habitats (e.g. rock outcrops, glades). Seventeen species are regarded as shale barren endemics/near endemics and are shown in Table 1-1 (Keener 1983; PANHP 2018). Eight are known to occur in PA and are tracked by the state Natural Heritage Program (Definitions of species rankings provided throughout this report can be found in Appendix I. The remaining species, in addition to the eight known from PA, occur primarily in WV and VA.

The greater level of endemism in the south-central portion of the shale barren system is not well understood. It has been hypothesized that a combination of factors such as glaciation in the northern portion during the last glacial maximum, dispersal patterns (arriving from the southwestern United States across temporary "stepping-stones" of suitable habitat), geographic barriers, and differences in evolutionary age likely explain the current distribution of these species (Keener 1983). Lilydale onion (Allium oxyphilum), shale barren rockcress (Arabis serotina), bent milkvetch (Astragalus distortus var. distortus), Virginia white-haired leatherflower (Clematis coactilis), Millboro leatherflower (C. viticaulis), and Harris' goldenrod (Solidago arguta var. harrisii) are believed to have limited distributions because they are relatively young in origin, and have not yet expanded to their maximum distribution potential ("neoschizoendemics"). Low false bindweed (Calystegia spithamaea ssp. purshiana), white-hair leatherflower (Clematis albicoma), shale-barren wild-buckwheat (Eriogonum allenii), mountain nailwort (Paronychia fastigiata var. pumila), mountain pimpernel (Taenidia montana), and shale-barren ragwort (Packera antennariifolia) are considered "holoschizoendemics". These species are believed to have achieved their distribution potential because they are restricted by barriers to dispersal, and/or lack

additional suitable habitat. Kate's Mountain clover (*Trifolium virginicum*) and Buckley's phlox (*Phlox buckleyi*) are considered relics or "paleoendemics". These species have been restricted to the region for a long period of time, are relatively old in evolutionary age, and lack closely related living taxa. Shale barren pussytoes (*Antennaria virginica*) and shale barren evening primrose (*Oenothera argillicola*) are "patroendemics". These are species that arose from paleoendemic taxa that may or may not be extinct, and are themselves considered ancestral to at least two other living species. Smooth sunflower (*Helianthus laevigatus*) is the only "apoendemic" species in this group. Apoendemics are polyploids with a restricted distribution that derived from a more widely distributed diploid ancestor. The difference in ploidy leads to genetic incompatibility between the two closely related taxa (Keener 1983).

Table 1-1. Mid-Appalachian Shale Barren Endemics and their PA Natural Heritage Program Ranking (PANHP) (Keener 1983; PANHP 2018).

Species recorded from Huntingdon County, PA	PANHP Rank
Antennaria virginica Stebbins	S3 N
Calystegia spithamaea ssp. purshiana (Wherry) Brummitt	S4 N
Oenothera argillicola Mack.	S2 PT
Paronychia fastigiata var. pumila (Alph. Wood) Fernald	SP NR
Solidago arguta var. harrisii (Steele) Cronquist	S1 PE
Trifolium virginicum Small ex Small & Vail	S1 PE
Species recorded from PA counties near Raystown Lake	
Packera antennariifolia (Britton) W.A. Weber & Á. Löve	S1 PE
Taenidia montana (Mack.) Cronquist	S1 PE

Species recorded from other states

Allium oxyphilum Wherry - (WV)

Arabis serotina Steele – (WV/VA)

Astragalus distortus Torr. & A. Gray - (MD/WV/VA)

Clematis albicoma Wherry – (WV/VA)

Clematis coactilis (Fernald) Keener – (VA)

Clematis viticaulis Steele – (VA)

Eriogonum allenii S. Watson – (WV/VA)

Helianthus laevigatus Torr. & A. Gray - (MD/WV/VA/North Carolina)

Phlox buckleyi Wherry – (WV/VA)

Shale barrens have been studied since the early 1900's and continue to be a subject of fascination for botanists, ecologists, and amateur naturalists. Despite this relatively long period of study, there are knowledge gaps pertaining to the processes that create and maintain the characteristic vegetation structure, as well as the taxonomy of endemic/near endemic flora and fauna, their distribution, and ability to persist in the face of impacts (Keener 1983; Norris & Sullivan 2002). Barrens are unsuitable for both merchantable timber production and agricultural purposes, with primary threats from utility and transportation corridor construction, overspray/drift from pesticide applications for gypsy moths (*Lymantria dispar* L.), human foot-traffic, and non-native invasive plants (Norris & Sullivan 2002).

Methods

Areas of interest for investigation were determined using aerial image interpretation and existing records of shale barrens from the PA Natural Heritage Program. Distinct features that occurred

on south-east to west slopes with estimated tree canopy cover of approximately 70 percent or less were digitized in ArcMap and assigned a unique identification number (i.e. Raystown Lake Barren 1; "RLB_01"). Areas that appeared to be maintained, developed, or mowed were excluded from further consideration. A total of 73 potential survey areas were identified and are shown in Figures 1-3 and 1-4.

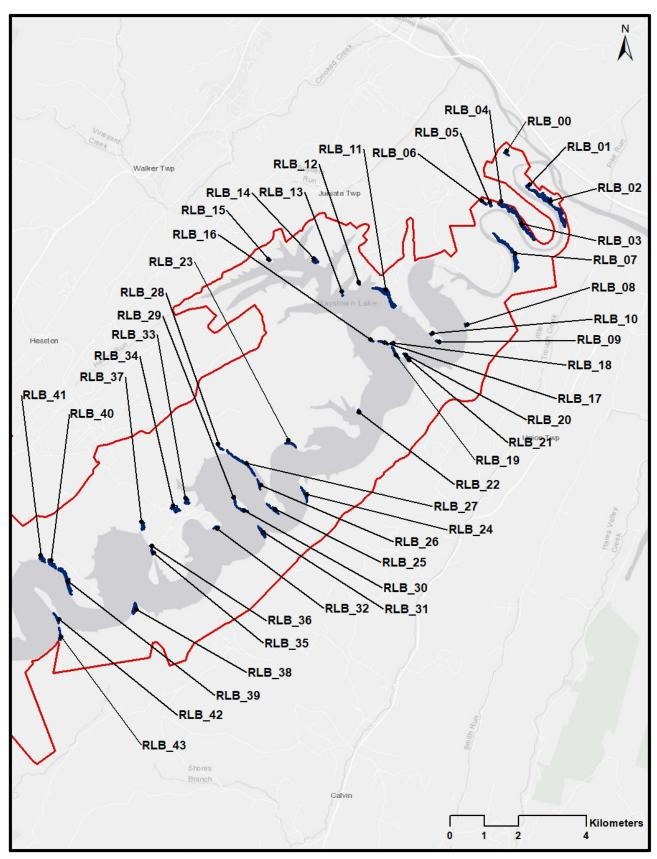


Figure 1-3. Survey areas (dark blue polygons) within the northern portion of Raystown Lake, PA.

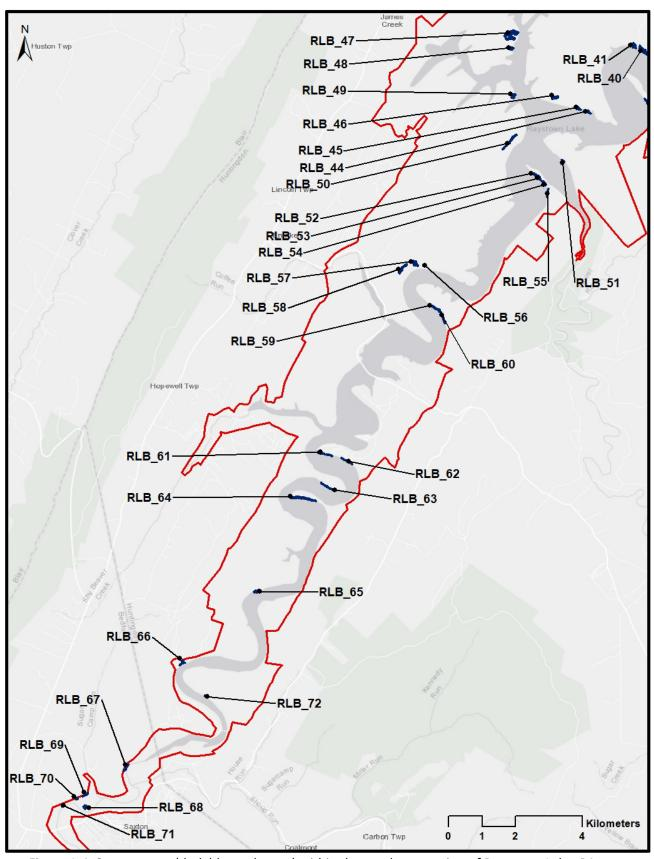


Figure 1-4. Survey areas (dark blue polygons) within the southern portion of Raystown Lake, PA.

Field data collection occurred May 16 - 21 and September 21 - 25, 2018. The extent of shale barrens and woodlands were mapped by traversing these features while using handheld GPS units. Boundaries with adjacent plant communities were determined based on species assemblages, visual tree height and cover estimates, in conjunction with thresholds of percent cover by strata. For example, if trees >5 meters in height occupied >70 percent of the total absolute cover, the area was considered "forested/non-barren". Each survey area was randomly searched for endemic/near-endemic plants listed in Table 1-1, as well as additional listed species. A subset of survey areas was surveyed utilizing a combination of randomized searches and fixed-area plots to determine species abundance and describe the plant community structure.

Results

Species of Concern

All shale-barren endemic/near-endemic species that were previously known from Huntingdon County PA were encountered at Raystown Lake, with the exception of shale-barren goldenrod. Specimens of Solidago arguta Aiton were encountered occasionally but lacked mature achenes that are required for determining the correct subspecies. Shale barren ragwort is documented in PA from Bedford, Fulton, and Franklin Counties but was not observed. Mountain pimpernel (Taenidia montana) is documented from Bedford County on shale barrens south of Raystown Lake. Plants belonging to this genus are easier to detect when flowering in spring but require mature fruits in order to confirm the species. All occurrences of Taenidia that were encountered during the spring were revisited during the fall to observe their fruit morphology. According to the key in Rhoads and Block (2007), the fruits of T. montana are 5-7mm long, 3-5mm wide, and narrowly winged. Fruits from all observed occurrences were shorter, narrower, and lacked distinct wings (Figure 1-5); therefore, these populations appear to be Taenidia integerrima (L.) Drude, a species common to most of the eastern U.S. (USDA - NRCS 2018). None of the endemic/near-endemic plants with known distributions limited to adjacent states were detected during this survey. Maps provided throughout this section denote survey observations as yellow circles (USACE) and records from PANHP as blue circles. Drawing order of these occurrences places historical records on top of survey observations, if they occurred at the same location.



Figure 1-5. Taenidia integerrima in flower (left) and its mature fruits (right), Raystown Lake, PA.

Low false-bindweed (*Calystegia spithamaea ssp. purshiana*) was recorded at four locations. This species occurred as small patches and was not flowering during the spring or fall sampling visits (Figure 1-6). The largest concentration occurred near the brink of a hazardous ledge at RLB_11. Other notable sites where it occurred were along lower slopes, with little competition from other herbaceous plants. All of these sites appear to be new localities for this species (Figure 1-7).



Figure 1-6. Low false-bindweed at, Raystown Lake, PA.

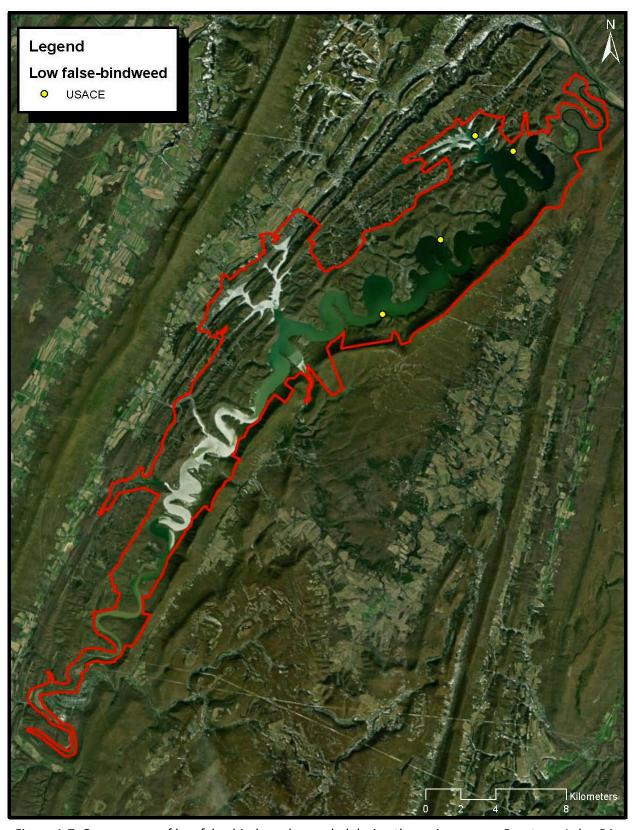


Figure 1-7. Occurrences of low false-bindweed recorded during the spring survey, Raystown Lake, PA.

Shale barren evening-primrose (*Oenothera argillicola*) was flowering and often conspicuous during the fall survey, although non-flowering individuals were also regularly encountered (Figure 1-8). This species occurred predominantly in the northern portion of the Raystown Lake area, with scattered localities farther south (Figure 1-9). Common evening-primrose (*Oenothera biennis* L.) was frequently observed along lower slopes that approached the lake. This species is considered common in PA and found throughout much of eastern North America.



Figure 1-8. (A) Shale barren evening-primrose in flower at RLB_07; (B) non-flowering specimens of shale barren evening-primrose, Raystown Lake, PA.

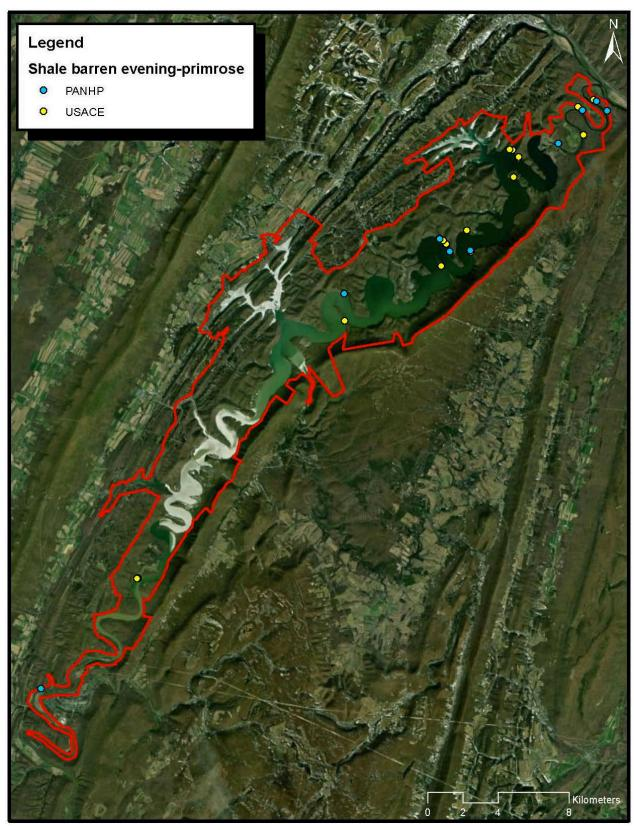


Figure 1-9. Occurrences of shale barren evening-primrose, Raystown Lake, PA.

Kate's Mountain clover (*Trifolium virginicum*) was observed in three survey areas (Figure 1-10). All but one of these locations (RLB_07) were known localities, including the largest patches (approximately 12-18 plants each) that were encountered at RLB_27. Most locations consisted of only a few individuals, and is a commonly observed pattern throughout its range (Keener 1983). Sites RLB_03 and RLB_31 have existing records, but were not detected during this survey. This species was concentrated in the northern portion of the Raystown Lake area (Figure 1-11). Specimens that were observed during the fall sampling period had developed a uniform shade of green, lacking the prominent whitish coloration present on the leaflets during the spring.



Figure 1-10. Kate's Mountain clover at RLB_27, Raystown Lake, PA.

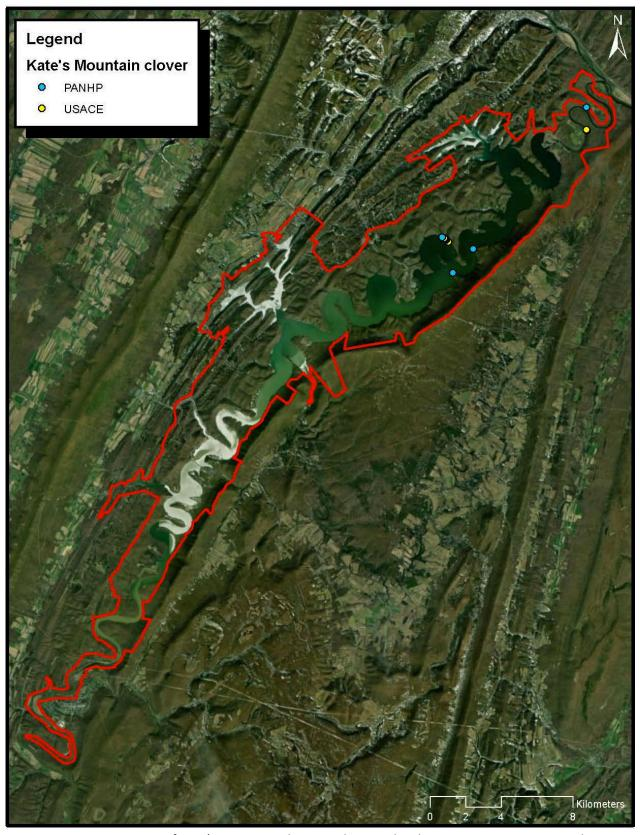


Figure 1-11. Occurrences of Kate's Mountain clover, with a new locality at RLB_07, Raystown Lake, PA.

Mountain nailwort (*Paronychia fastigiata var. pumila*) was not detected during the spring field sampling, and had begun to senesce during the fall (Figure 1-12). This annual plant was usually observed on open, sparsely vegetated areas, and rarely encountered in part shade with competing vegetation. Observations were scattered throughout the Raystown Lake area (Figure 1-13).



Figure 1-12. Mountain nailwort at RLB_07, Raystown Lake, PA.

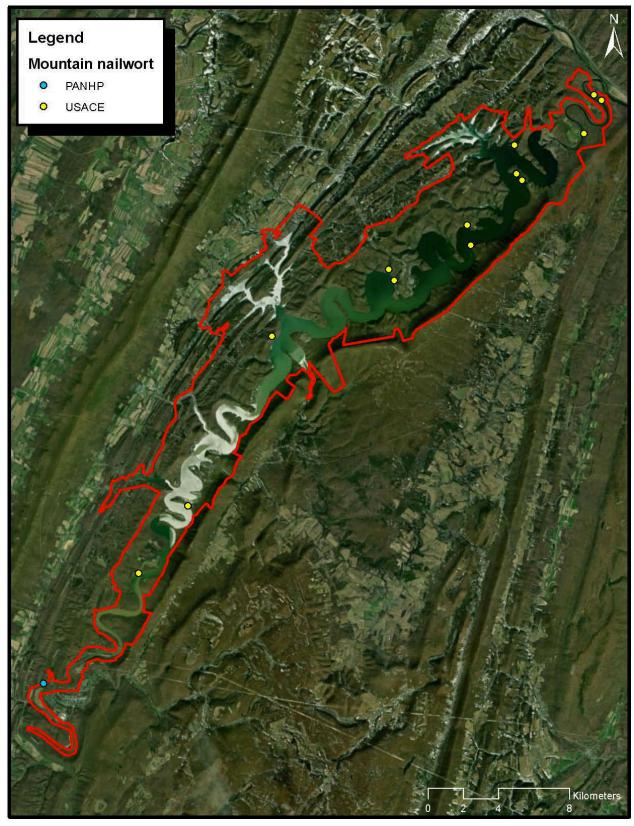


Figure 1-13. Occurrences of mountain nailwort at Raystown Lake, PA.

Shale barren pussytoes (*Antennaria virginica*; Figure 1-14) appeared to be tolerant of partial shading, frequently growing underneath eastern red cedar or Virginia pine. Plantain-leaved pussytoes (*Antennaria plantaginifolia* [L.] Hook.) and Howell's pussytoes (*A. howellii* Greene) are considered common in PA and were regularly encountered in survey areas. Many of the specimens that were observed had morphological attributes that were intermediate or shared with those described for *A. virginica* and *A. howellii*, in both Rhoads and Block (2007) and Weakley (2015). Howell's pussytoes is described as mostly producing pistillate (female) flowers, unlike the plants shown in Figure 1-14 that are predominantly staminate flowers (male). Time constraints during field sampling prohibited detailed examination of each discrete clump. In consideration of these factors, the locations provided for this taxon (Figure 1-15) should be revisited if possible to collect specimens for detailed examination and further confirmation.



Figure 1-14. Shale barren pussytoes at RLB_37, Raystown Lake, PA.

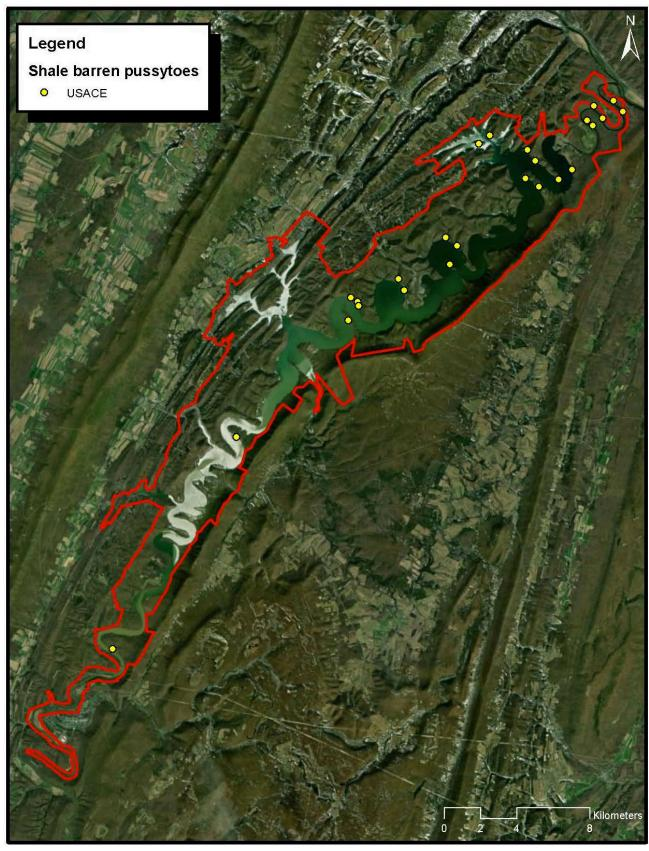


Figure 1-15. Occurrences of shale barren pussytoes at Raystown Lake, PA.

Eastern prickly-pear (*Opuntia sp.*) occurred at a single location on the lower slope of Martys Island near N 40.38672° W 78.05942° (Figure 1-16). It is listed as an S3 under the name *Opuntia humifusa* (Raf.) Raf. The specimens outwardly appear to be *O. cespitosa* Raf., which has been considered synonymous with *O. humifusa*. However, it has been indicated that its separation as a distinct species is warranted based on both morphological and molecular attributes (Majure et al. 2017; Weakley 2015). Although prickly-pear is not a shale barren endemic/near-endemic, these features provide suitable habitat with low competition for light in an otherwise densely forested landscape. Because this species occurs at a single location on a lower slope near the water, it is susceptible to extirpation from the site (and possibly the Raystown Lake area) due to potential erosion, and unsuitable conditions downslope for seeds or disarticulated cladodes ("pads") that may fall. Prickly-pear can be propagated vegetatively by half-burying cladode sections in the soil (Hartmann et al. 1997). Because this species is state listed, any attempts at propagation should be coordinated with the PANHP.



Figure 1-16. (A) Eastern prickly-pear on Martys Island (yellow circle); (B) clumps of prickly-pear at RLB_29, Raystown Lake, PA.

Smallflower phacelia (*Phacelia dubia* [L.] Trel.) is listed as an S3S4 and was observed frequently during the spring field sampling (Figure 1-17). It was among the most abundant herbs encountered at locations such as RLB_02, RLB_27, and RLB_39. According to del Castillo (1994), this species exhibits wide oscillations in its abundance from year to year.



Figure 1-17. Smallflower phacelia at RLB_39, Raystown Lake, PA.

Veiny-pea (*Lathyrus venosus* Muhl. ex Willd.) is listed as an S2 and was observed at RLB_27 along the ridge crest near a hiking trail (Figure 1-18). Three small clumps were also encountered at RLB_57. Both of these locations appear to be new localities based on data provided by PANHP. A previous record from 1889 located near the dam appears to be inundated by the lake.



Figure 1-18. Veiny-pea along the upper slope of RLB_27, Raystown Lake, PA.

Leonard's skullcap (*Scutellaria parvula* Michx. *var. missouriensis* [Torr.] Goodman & C.A. Lawson) was recorded at three survey locations (RLB_27, RLB_39, and RLB_50). This species is tracked by the state (but not ranked) under the synonym *Scutellaria leonardii* Epling, which was rejected in 2011 (https://www.itis.gov/). The lack of a ranking, yet continued tracking is likely due to recent taxonomic changes, and need for clarification on existing collections within the state. This species may be underreported and overlooked due to its diminutive size (Figure 1-19).



Figure 1-19. Leonard's skullcap at RLB_39, Raystown Lake, PA.

Common prickly-ash (*Zanthoxylum americanum* Mill.) occurred as a colony of shrubs along a ridge bald at the northern terminus of RLB_50 (Figure 1-20). It is ranked as an S4 and was only encountered at this location, which appears to be a new locality. A PANHP record indicates this species is also known from RLB_03. The armed twigs and branches, along with lemon-scented foliage are distinctive for this member of the Citrus family (Rutaceae).



Figure 1-20. Common prickly-ash at RLB_50, Raystown Lake, PA.

Invasive/non-native species

Despite the inherent edaphic factors that inhibit the establishment of most seedlings, shale barrens are susceptible to colonization by non-native species. Prior disturbance or proximity to maintained areas and roads may facilitate introduction. Managing these species can be accomplished through a variety of physical, mechanical, and chemical methods that are beyond the scope of this report. The presence of some noteworthy species was recorded. The following section provides a description of these species, important locations where they were encountered, and representative photos.

Oriental bittersweet (*Celastrus orbiculatus* Thunberg) was occasionally observed within portions of RLB_02 and RLB_07. This woody vine is capable of forming thickets, and is now considered more common than the American bittersweet (*Celastrus scandens* L.; Weakley 2015). Tree-of-heaven (*Ailanthus altissima* [Mill.] Swingle) occurred occasionally, and typically as a scattered shrub or seedling, with the exception of one area at RLB_31. No mature, fruit-producing individuals were observed within any of the survey areas, although they likely occur in nearby plant communities. Hand-pulling small seedlings and herbicide applications or injections for shrubs and trees are recommended (https://extension.psu.edu/tree-of-heaven).

Stringy stonecrop (*Sedum sarmentosum* Bunge) occurred infrequently but was often locally abundant on lower portions of slopes near the lake (Figure 1-21). This species is considered native to China and is capable of rooting from nodes and forming dense mats that may preclude the establishment of other species. Its bright yellowish-green color is distinctive and can often be detected from a considerable distance when en masse. Notable locations for this species included RLB_32 and RLB_62.



Figure 1-21. Stringy-stonecrop forming extensive colonies on lower slopes of RLB_62, Raystown Lake, PA.

German knotweed (*Scleranthus annuus* [Knawel]) was frequently encountered and occasionally abundant near areas that were previously disturbed or frequented by human foot-traffic (RLB_35 and RLB_36; Figure 1-22). It is a winter annual, completing its lifecycle before the barrens reach their highest surface temperatures and moisture deficit during the summer.



Figure 1-22. German knotweed at RLB_35, Raystown Lake, PA.

Crown-vetch (*Securigera varia* [L.] Lassen) is an herbaceous legume capable of forming dense mats (Figure 1-23). It occurred frequently along the margins of survey areas near hiking trails, footpaths, and access roads. This species has an affinity for disturbance but can spread to adjacent areas by seeds and rhizomes http://www.docs.dcnr.pa.gov/cs/groups/public/documents/document/dcnr_010284.pdf).



Figure 1-23. Crown-vetch along the upper edge of RLB_35, Raystown Lake, PA.

Spotted knapweed (*Centaurea stoebe ssp. micranthos* [Gugler] Hayek) was observed infrequently. It was most abundant near areas with frequent human foot-traffic. Noteworthy locations include RLB_35, RLB_36, and the crest of Ridenour overlook (RLB_11; Figure 1-24). Its seeds are dispersed by humans, animals, and wind. This species develops a deep taproot that can make hand-pulling problematic

(http://www.docs.dcnr.pa.gov/cs/groups/public/documents/document/dcnr_010255.pdf).



Figure 1-24. Clump of spotted knapweed near the crest of Ridenour, Raystown Lake, PA.

Bush honeysuckle (*Lonicera maackii* [Rupr.] Herder) was encountered occasionally along boundaries of survey areas that were adjacent to roads and trails (RLB_02 and RLB_03; Figure 1-25). It is capable of forming dense shrub thickets that outcompete native species and shade out herbaceous plants. It breaks dormancy in late winter/early spring before most native plants and is tardily deciduous, retaining leaves into late fall/early winter. This extended period of carbon assimilation gives it a competitive advantage, yet also provides an opportunity for chemical control while minimizing or eliminating damage to non-targeted species. Weese and Barnes (2017) were able to achieve effective control of *Lonicera sp.* with herbicide applications timed on sufficiently warm days after leaf-fall of native deciduous species from October to April, with no perceivable damage to desirable plants. Japanese honeysuckle (*Lonicera japonica* Thunb.), a climbing or sprawling woody vine, was also observed occasionally along upper boundaries of survey areas, and infrequently within interior portions (RLB_02).



Figure 1-25. Bush honeysuckle at RLB_02, Raystown Lake, PA.

Asiatic tearthumb (*Persicaria perfoliata* [L.] H. Gross) is an annual sprawling vine, with reflexed prickles and distinctive blue fruits (Figure 1-26). This species was observed at RLB_07, but was also noted along the edge of RLB_02, adjacent to a public road which may provide a seed source for continual infestations. Repeated herbicide applications or removal may be required before exhausting its seed bank (https://www.invasive.org/alien/fact/pdf/pepe1.pdf). This locality may be a new county record for PA.



Figure 1-26. Asiatic tearthumb at RLB_02, Raystown Lake, PA.

Yellow toadflax (*Linaria vulgaris* Mill.) was observed along margins, and occasionally within survey areas that were near trails and roads. It may also be referred to locally as "butter-and-eggs" or "butter-and-bread" due to the contrasting yellow and white flowers. This species was abundant at RLB_35 and RLB_36, and is capable of forming dense mats that compete with native plants (Figure 1-27).



Figure 1-27. Yellow toadlflax at RLB_35, Raystown Lake, PA.

Survey Areas

The following section describes findings from each survey area, including endemic/near-endemic plant species, invasive species, and other noteworthy information regarding plant community structure. Locations where state-listed wildlife species were encountered are provided as well. Twenty of the 73 identified survey areas were not visited due to access limitations, time constraints, weather conditions, and survey efforts that focused on larger features that would be more likely to have species of concern. These sites include RLB_00, RLB_05, RLB_06, RLB_12, RLB_13, RLB_15, RLB_22, RLB_28, RLB_46, RLB_47, RLB_48, RLB_49, RLB_69, RLB_70, and RLB_71.

- RLB_00 was not surveyed.
- RLB_01 was an extension of the western end of RLB_02, dominated by eastern red cedar.
- RLB_02 was a relatively large eastern red cedar dominated shale barren (27.5 acres) adjacent to Corbin Road, and bisected by an unnamed tributary of Raystown Branch (Figures 1-28 and 1-29).
 Shale barren pussytoes, shale barren evening-primrose, and mountain nailwort occurred here.
 Non-native species including bush-honeysuckle, Japanese honeysuckle, Asiatic tearthumb, and tree-of-heaven were observed.



Figure 1-28. Central portion of RLB_02, Raystown Lake, PA.



Figure 1-29. Southeastern portion of RLB_02, Raystown Lake, PA.

- RLB_03 was predominately a rock outcropping feature adjacent to Point Road. The majority of
 the area appeared to be on private property; however, shale barren pussytoes and shale barren
 evening primrose were observed. Bush honeysuckle was the only invasive species noted.
- RLB_04 was primarily a series of rock outcroppings with interbedded shale layers (Figure 1-30).
 The vegetation components were variable with areas dominated by eastern red cedar, while
 others were dominated by various herbs and shrubs such as Carolina rose (*Rosa carolina* L.),
 fragrant sumac, and ninebark (*Physocarpus opulifolius* [L.] Maxim.). Shale barren pussytoes was
 recorded along with several patches of shale barren evening-primrose.



Figure 1-30. Rock outcropping at RLB_04, overlooking Raystown Branch, Raystown Lake, PA.

- RLB_05 and RLB_06 were not surveyed.
- RLB_07 was a relatively large feature (21.2 acres) with several distinct vegetation zones. Virginia pine and chestnut oak dominated a small area along the eastern portion, while the central and western portion was dominated by eastern red cedar (Figure 1-31). The central portion also had a well-developed shale outcropping with sparse tree cover (Figure 1-32). Kate's Mountain clover, shale barren pussytoes, mountain nailwort, and shale barren evening-primrose were recorded here. Chestnut oak dominated a substantial area east of a utility corridor crossing. This area had a sparse understory, which appears to be characteristic of most shale barren features at Raystown Lake where chestnut oak is dominant. The western-most portion was dominated by eastern red cedar with an understory of little bluestem.



Figure 1-31. Eastern red cedar dominated portion of RLB_07, Raystown Lake, PA.



Figure 1-32. Well-developed barren area near the central portion of RLB_07, Raystown Lake, PA.

- RLB_08 was a shale outcropping feature just above the dam structure along the east side of the lake. Shale barren pussytoes was the only species of concern recorded here.
- RLB_09 and RLB10 were small Virginia pine dominated features (2.1 and 0.3 acres respectively) with a single patch of shale barren pussytoes recorded at each.
- RLB_11 encompassed shale barrens and vertical rock outcroppings in an area known as
 Ridenour overlook (Figure 1-33). This feature is exceedingly steep in many locations with
 discontinuous ledges that were too hazardous to traverse without technical climbing gear. Shale
 barren pussytoes, shale barren evening-primrose, low false-bindweed, and nailwort were
 observed. A large clump of spotted knapweed was recorded near the upper edge of the
 overlook, adjacent to a trail.



Figure 1-33. Rocky outcrops and cliffs along the base RLB 11, Raystown Lake, PA.

- RLB_12 and RLB_13 were not surveyed.
- RLB_14 was a shrub dominated community of bear oak (Figure 1-34). Herbaceous cover was sparse, however, shale barren pussytoes and low false-bindweed occurred along lower slopes.



Figure 1-34. Shrub dominated area of bear oak at RLB_14, Raystown Lake, PA.

- RLB_15 was not surveyed.
- RLB_16 was a shale woodland located along the western tip of Hawn's Peninsula (Figure 1-35). No species of concern were recorded.



Figure 1-35. Southwestern tip of Hawn's Peninsula, RLB_16, Raystown Lake, PA.

- RLB_17 was a Virginia pine dominated shale woodland located along the western portion of Hawn's Peninsula. A small patch of shale barren pussytoes, mountain nailwort, and a few individuals of shale barren evening-primrose were recorded on the west side of the survey area (Figure 1-36).
- RLB_18 was a small opening dominated by various shrubs, located along the center of Hawn's Peninsula. No species of concern were noted.



Figure 1-36. Sparsely vegetated area within RLB_17, Raystown Lake, PA.

RLB_19 was a shale outcropping feature dominated by shrubs and chestnut oak along the southern portion, then transitioned to Virginia pine throughout the northern portion (Figures 1-37 and 1-38). Mountain nailwort was the only species recorded here. Areas along the ridge and northeast facing slope had dense stands of barberry (*Berberis thunbergii* DC.), bush honeysuckle, and Japanese honeysuckle.



Figure 1-37. Shrub dominated area at RLB_19, Raystown Lake, PA.



Figure 1-38. Virginia pine dominated area at RLB_19, Raystown Lake, PA.

- RLB_20 was a graded embankment along an abandoned road bed with no distinct outcroppings of shale. An Eastern box turtle (*Terrapene carolina carolina*; S3S4) was observed here. Dense stands of bush honeysuckle occurred south of this area.
- RLB 21 was the remnants of a rock-covered dam at Hawn's Peninsula.
- RLB 22 was not surveyed.
- RLB_23 was a shale barren abutting an unimproved access road. Shale barren evening-primrose
 and mountain nailwort were observed. Bush honeysuckle was the only invasive species
 recorded.
- RLB_24 was a shale barren feature with Kate's Mountain clover, shale barren evening-primrose, and mountain nailwort (Figure 1-39). Yellow toadflax was the only invasive species recorded here.



Figure 1-39. Herb dominated opening at RLB_24, Raystown Lake, PA.

- RLB_25 was a patchy woodland strip near the shoreline with minor shale outcropping. No species of concern were recorded.
- RLB_26 was located on an island dominated by rock outcrops. Shale barren evening primrose was noted at a single location near the center.

 RLB_27 was an eastern red cedar dominated shale barren feature with evening-primrose, shale barren pussytoes, Kate's Mountain clover, and veiny-pea present (Figure 1-40). This survey area had the largest concentration of Kate's Mountain clover that was observed at Raystown Lake. Crown-vetch, autumn olive, tree-of-heaven, bush honeysuckle, and spotted knapweed were observed near the hiking trail that borders the upper slope of this survey area.



Figure 1-40. Eastern red cedar dominated area at RLB_27, Raystown Lake, PA.

- RLB_28 was not surveyed.
- RLB_29 was a shale barren along the west-facing slope of Marty's Island. Shale barren pussytoes and eastern prickly pear were observed.
- RLB_30 was a shale barren and rock outcrop feature along the southern tip of Marty's Island. Shale barren evening-primrose was the only species of concern that occurred.
- RLB_31 was a woodland with minor areas of shale outcropping. No endemic/near-endemic species were recorded, although Kate's Mountain clover has been observed here (PANHP).
 Significant mortality and crown die-back of various tree species (i.e. *Celtis, Pinus, Quercus*) was observed, with tree-of-heaven appearing to colonize the site (Figure 1-41).



Figure 1-41. Area of significant tree mortality at RLB_31, Raystown Lake, PA.

- RLB_32 was a relatively small area of shale outcropping near a recreation area. No species of concern were recorded.
- RLB_33 and RLB_34 appeared to be recently thinned forested areas with no distinct outcroppings of shale.
- RLB_35 was a Virginia pine dominated shale barren feature adjacent to a recreation area (Figure 1-42). One small patch of shale barren pussytoes and mountain nailwort were observed.
 Spotted knapweed, German knotweed, Bradford pear, Japanese honeysuckle, toadflax, and crown-vetch were observed along the upper slopes of this feature.
- RLB_36 was a small extension of RLB_35. No species of concern were recorded.



Figure 1-42. Herbaceous dominated opening within RLB_35, Raystown Lake, PA.

 RLB_37 was a Virginia pine dominated shale woodland (Figure 1-43). Mountain nailwort and two small clumps of shale barren pussytoes were observed.




Figure 1-43. Virginia pine dominated shale woodland at RLB_37, Raystown Lake, PA.

- RLB_38 was a chestnut oak dominated feature with a small clump of low false-bindweed along the lower slope. Stringy stonecrop was the only non-native species recorded here.
- RLB_39 was an eastern red cedar dominated shale barren occupying approximately 13.0 acres, with areas of rock outcropping along the southern boundary (Figure 1-44). Some locations appeared to be influenced by seeps during the spring, and had abundant herbaceous cover.
 Shale barren pussytoes and Leonard's skullcap were observed here.




Figure 1-44. Eastern red cedar dominated area at RLB_39, Raystown Lake, PA.

- RLB_40 was an eastern red cedar dominated feature with several patches of shale barren pussytoes. Tree-of-heaven was noted along lower slopes.
- RLB_41 was a chestnut oak dominated feature with a sparse understory (Figure 1-45). No species of concern were recorded.



Figure 1-45. Chestnut oak dominated shale barren at RLB_41, Raystown Lake, PA.

- RLB_42 was an eastern red cedar dominated feature. A small patch of shale barren eveningprimrose was observed.
- RLB_43 was an eastern red cedar dominated feature with shale barren pussytoes occurring as two small clumps. Patches of stringy stonecrop were observed along lower slopes.
- RLB_44 and RLB_45 were Virginia pine dominated features separated by a small cove. No species of concern were recorded. Tree-of-heaven was noted along upper slopes.
- RLB_46, RLB_47, RLB_48, and RLB_49 were not surveyed.
- RLB_50 was predominantly a bald, where herbaceous plants and shrubs occurred on shallow soils over bedrock along the south-facing crest (Figure 1-46). Shale outcroppings were immediately downslope within forested communities and within a chestnut oak and northern red oak dominated woodland near the center of this feature (Figure 1-47). Leonard's skullcap and mountain nailwort were observed. Common prickly-ash was recorded at the northernmost portion of this survey location. Crown-vetch was also noted near the ridge crest.



Figure 1-46. Herb and shrub dominated bald along the northern portion of RLB_50, Raystown Lake, PA.



Figure 1-47. Shale woodland dominated by chestnut oak at RLB_50, Raystown Lake, PA.

- RLB_51 was a forested area along the shoreline with no discernable shale outcropping. No species of concern were recorded.
- RLB_52, RLB_53, RLB_54, and RLB_55 occurred as a series of openings along the shoreline. No species of concern were recorded.
- RLB_56 was a Virginia pine dominated shale barren feature. No species of concern were recorded.
- RLB_57 was a shale woodland with two distinct vegetation zones. The central portion was
 dominated by chestnut oak (Figure 1-48), while the western and eastern portions were
 dominated by Virginia pine. Veiny pea and shale barren evening-primrose were recorded.



Figure 1-48. Chestnut oak dominated area at RLB_57, Raystown Lake, PA.

RLB_58 was a bald along a ridge crest dominated by dwarf hackberry, fragrant sumac, and
various herbs (Figure 1-49). Openness at this location appears to have been enhanced by recent
tree fall gaps and ash mortality. No species of concern were recorded.



Figure 1-49. Ridge bald at RLB_58, Raystown Lake, PA.

- RLB_59 was a small extension of RLB_60. No species of concern were recorded.
- RLB_60 was a Virginia pine dominated shale barren. Shale barren pussytoes was the only species
 of concern observed.
- RLB_61, RLB_62 (Figure 1-50), RLB_63, and RLB_64 were narrow shale outcroppings near the shoreline. No species of concern were recorded.



Figure 1-50. Sparse understory at RLB_62, Raystown Lake, PA.

RLB_65 was a shale barren and rock outcrop community largely dominated by Virginia pine (Figure 1-51 and 1-52). Inclusions of eastern red cedar were occasionally observed along particular shale strata. Shale barren evening-primrose and mountain nailwort were frequently encountered. Yellow toadflax, stringy stonecrop, and crabgrass (*Digitaria sp.*) were observed.



Figure 1-51. RLB_65 with shale barren evening-primrose in the understory, Raystown Lake, PA.



Figure 1-52. Rock outcropping within an eastern red cedar dominated area at RLB_65, Raystown Lake, PA.

- RLB_66 and RLB_67 were rock outcrops with no distinct shale barren features.
- RLB_68 appeared to be a mining scar.
- RLB_69, RLB_70, and RLB_71 were inaccessible, with posted signs indicating that it was private property, despite appearing to occur within the boundaries of Raystown Lake.
- RLB_72 was a relatively small shale woodland immediately downslope from Tressler Road (Figure 1-53). Shale barren pussytoes was the only species of concern recorded here.



Figure 1-53. Shale woodland at RLB_72, Raystown Lake, PA.

Classification and Extent of Shale barrens

Areas identified as shale barrens varied considerably in plant community structure, species abundance, and presence of endemic/near-endemic plants. This variation occurred both between sites and within individual survey areas. Datasheets from representative communities are included in Appendix II.

The National Vegetation Classification System (USNVCS) lists three mid-Appalachian shale barren associations as reported or potentially occurring in PA. Two are listed as "confident or certain" and include the North-Central Appalachian Acidic Shale Woodland and the Central Appalachian Circumneutral Barrens. These associations differ in substrate pH which leads to differences in species composition and structure. The Central Appalachian Xeric Shale Woodland association is listed as

"potential" in PA, with documented sites in MA and VA. Some areas at Raystown Lake appeared to belong to this association and were classified as such (RLB_7, RLB_38, RLB_41, RLB_50, and RLB_57). A brief description of each association from the NVCS (2018) is provided below. Electronic versions of this report are hyperlinked to the NVCS and PANHP descriptions.

North-Central Appalachian Acidic Shale Woodland (*Virginia Pine - Eastern Red-cedar - Northern Red Oak / Shale Barren Goldenrod - Eastern Prickly-pear Woodland*; PANHP = *Virginia pine - mixed hardwood shale woodland*)

This association occurs over acidic shale, often with sandstone outcroppings or bedrock. The community structure is typically an open woodland with small patches of closed canopy forest, scattered shrubs, and sparsely vegetated openings. Virginia pine is dominant or co-dominant in the overstory, along with eastern red cedar, chestnut oak, and northern red oak. The herbaceous layer is typically sparse, and less species rich than the *Central Appalachian Circumneutral Barrens*.

<u>Central Appalachian Circumneutral Barrens (Eastern Red-cedar - White Ash / Pennsylvania Sedge - Hairy Lipfern Open Woodland; PANHP = Red-cedar - mixed hardwood rich shale woodland or Red-cedar - prickly pear shale shrubland)</u>

This association occurs over calcareous shale with occasional bedrock outcroppings. The overstory is typically dominated by eastern red cedar. Other tree species such as Virginia pine, pignut hickory, chestnut oak, northern red oak, and white ash frequently co-occur. Shrubs are patchy or sparse, and the herbaceous layer varies from sparse to extensive (up to 90% cover). High frequencies of eastern red cedar, dwarf hackberry, and white ash, along with the presence of hairy lip fern (*Cheilanthes lanosa* [Michx.] D.C. Eaton), smallflower phacelia, and clasping Venus' looking-glass (*Triodanis perfoliata* [L.] Nieuwl) are considered probable indicators of this association.

Central Appalachian Xeric Shale Woodland (Chestnut Oak / Bear Oak / Poverty Oatgrass Woodland)

This community occurs as open woodlands dominated by chestnut oak that are usually stunted and contorted. Pignut hickory and northern red oak frequently occur as minor components in the tree and shrub layers. Conifers such as Virginia pine and eastern red cedar are usually scarce or absent. The herb layer is typically sparse or patchy, and sometimes dominated by chestnut oak seedlings.

The majority of feature boundaries initially identified as survey areas for investigation corresponded with approximate shale barren community boundaries based on height and cover criteria outlined in the methods section above. These communities were concentrated in the northern portion of the Raystown Lake area, with smaller features scattered throughout the southern portion (Figure 1-54). Upper slopes of these features often had an abrupt boundary where they transitioned to forest, however, the bottom and lateral portions often graded slowly into other community types. A total of 200.3 acres were classified as shale barrens and with some inclusions of closed canopy forest, shrublands, and rock outcrops. Areas classified as *North-Central Appalachian Acidic Shale Woodland* occupied 51 acres. Many of these features had a sparse understory and lacked endemic/non-endemic plants. *Central Appalachian Circumneutral Barrens* occupied 139 acres, and commonly held at least one of the endemic/near-endemic species. Areas classified as *Central Appalachian Xeric Shale Woodland* occupied approximately 10.3 acres. These communities typically had a sparse understory and rarely contained any endemic/near-endemic species or species of concern. Inclusions of this type likely occur in other features and could potentially be separated with additional field work and observations. A table of all survey areas and their classification is provided in Appendix III.

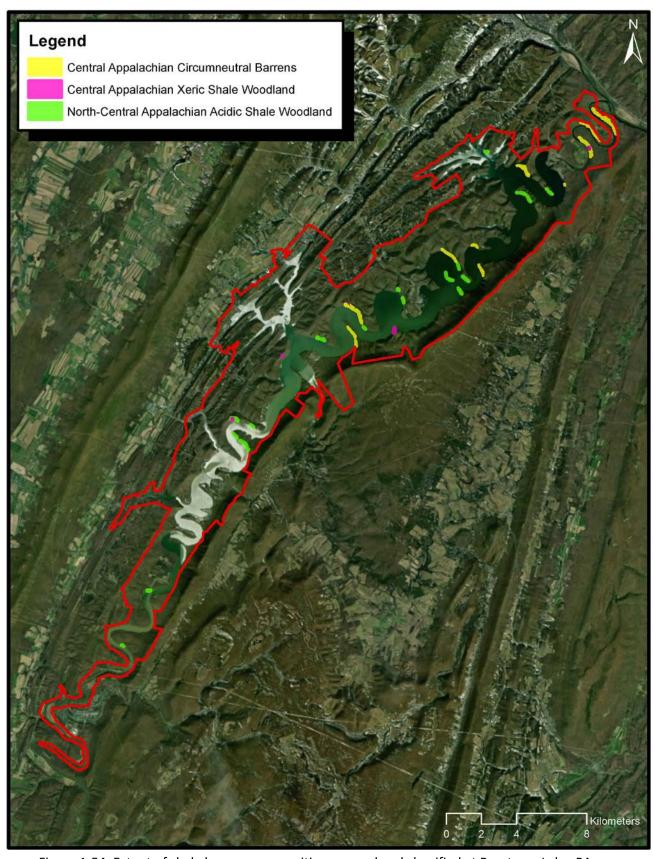


Figure 1-54. Extent of shale barren communities mapped and classified at Raystown Lake, PA.

Discussion

The distribution of shale barren endemic/near-endemic plant species recorded at Raystown Lake was irregular, with many suitable areas found to be unoccupied, or with only one endemic/near-endemic species present. These observations are repeated in findings made by other studies within the mid-Appalachian shale barren region, and likely explained by their inherent seed dispersal mechanisms, probability of colonization at a suitable location, and long term survival and reproduction (Keener 1983). Some sites had conditions that outwardly appeared to be similar to occupied sites in regard to openness, shale substrate, and co-occurring plant species, but may have only recently developed these characteristics. The construction of the lake caused permanent inundation of areas that were previously forested. Mortality of these flooded trees increased the amount of light reaching areas immediately upslope that were previously shaded. Beaver (*Castor canadensis* Kuhl) activity was frequently observed at survey areas, and appeared to increase openness, especially along lower slopes. Most of these sites were likely too far from the river and its adjacent wetlands, and thus too energetically expensive to attract beavers prior to construction of the lake. Some sites had increased openness due to ash mortality caused by emerald ash borer. It may be valuable to return to these sites periodically in the future to assess the potential of recent colonization and/or changes in the vegetation structure.

Observed anthropogenic effects to the shale barrens largely resulted from foot-traffic near roads and trails. These areas also had the highest abundance of non-native plant species. Signage may be helpful to encourage visitors to stay on designated trails to minimize direct impacts and potential introduction of invasive species. Evidence of tree harvesting and branch removal from eastern red cedar was frequently observed (Figure 1-55). It is unclear when harvesting occurred or why these trees were targeted but it could be speculated that their contorted forms are attractive for decorative objects, walking sticks, etc. Additionally, these areas may have been utilized historically by the local population as a source for eastern red cedar wood, which has several homestead applications due to its decay-resistance and insect-repelling qualities (Weakley 2015).

Shale barren communities are considered self-sustaining and require no landscape-level processes such as fire, grazing, or human involvement for their continued existence (Keener 1983). Management practices involve little more than establishing buffers to prevent anthropogenic impacts, and occasional monitoring for invasive species. Buffers for these communities should ideally encompass the crest of the ridge above, to the toe slope below. Impacts to these areas have the potential to influence the inherent erosional processes and act as vectors for invasive species. Lateral extent of buffers should extend into the woodland/forest transitional zone at a minimum.



Figure 1-55. Evidence of tree harvesting (left) and branch removal (right) at survey areas, Raystown Lake, PA.

Summary

The shale barren communities that were surveyed and classified at Raystown Lake are representative of the northern extent of a unique system restricted to the central Appalachian region. Many of the endemic/near-endemic species approach their northernmost distribution in this area. Several new localities for these species were established, including the state endangered Kate's Mountain clover. Additionally, new localities for other state listed plant species such as veiny-pea and common prickly-ash were documented.

The best examples of shale barrens occurred in the northern portion of the Raytown Lake area, especially along the Raystown Branch between the dam and the confluence with the Juniata River. These features were relatively large, intact, and contained multiple endemic/near-endemic species. Shale barrens throughout the southern portion of the Raystown Lake area were mostly small features, often with invasive species, and usually with fewer species of concern. Limiting anthropogenic impacts through establishment of buffers, along with periodic monitoring and control of invasive species is recommended for managing these communities.

References

del Castillo, R.F. 1994. Factors influencing the genetic structure of Phacelia dubia, a species with a seed bank and large fluctuations in population size. Heredity 72: 446-458.

Hartmann, H.T., D.E. Kester, F.T. Davies Jr., and R.L. Geneve. Plant propagation: principles and practices. Sixth edition. Prentice-Hall Incorporated, New Jersey.

- Keener, C.S. 1983. Distribution and biohistory of the endemic flora of the mid-Appalachian shale barrens. The Botanical Review. 49: 1(65-115).
- Majure, L.C., W.S. Judd, P.S., Soltis, and D.E. Soltis. 2017. Taxonomic revision of the Opuntia humifusa complex (Opuntieae: Cactaceae) of the eastern United States Vol 290, No 1.
- Norris, S. J. and R. E. Sullivan. 2002. Conservation assessment for the mid-Appalachian shale barrens. West Virginia Division of Natural Resources, Elkins, WV.
- Pennsylvania Geologic Survey. 2018. Bedrock Geology of Pennsylvania. https://www.dcnr.pa.gov/Geology/PublicationsAndData/Pages/default.aspx (Accessed September 2018).
- Pennsylvania Natural Heritage Program (PANHP). 2018. Pennsylvania Natural Heritage Program Species Lists. (http://www.naturalheritage.state.pa.us/Species.aspx). Retrieved May 2018.
- Platt, R. B. 1951. An ecological study of the mid-Appalachian shale barrens and of the plants endemic to them. Ecological Monographs 23:339-358.
- Rhoads, A.F. and T.A. Block. 2007. The plants of Pennsylvania: an illustrated manual. University of Pennsylvania Press. Second edition.
- USDA NRCS. 2018. The PLANTS Database (http://plants.usda.gov). National Plant Data Team, Greensboro, NC 27401-4901 USA. Retrieved November 2018.
- United States National Vegetation Classification (USNVC). 2017. United States National Vegetation Classification Database, V2.01. Federal Geographic Data Committee, Vegetation Subcommittee, Washington DC. (usnvc.org). Retrieved November, 2018.
- Weakley, A.S. 2015. Flora of the southern and mid-Atlantic states. Working draft of 29 May 2015. University of North Carolina Herbarium, Chapel Hill, North Carolina.
- Weese, Z. and T.G. Barnes. 2017. Efficacy of dormant season herbicide application on control of Japanese honeysuckle (Lonicera japonica) in Kentucky. Natural Areas Journal. 37(3):286-293.
- Western Pennsylvania Conservancy. 2018. Conservation Science, Special Places, Shale Barrens. https://waterlandlife.org/wildlife-pnhp/special-places-2/shale-barrens/ (Accessed September 2018).
- Zimmerman, E., T. Davis, G. Podniesinski, M. Furedi, J. McPherson, S. Seymour, B. Eichelberger, N. Dewar, J. Wagner, and J. Fike. 2012. Terrestrial and Palustrine Plant Communities of Pennsylvania, 2nd Edition. Pennsylvania Natural Heritage Program, Pennsylvania Department of Conservation and Natural Resources, Harrisburg, Pennsylvania.

2 Acoustic Bat Surveys at Critical Locations for Determination of Presence of Threatened and Endangered Species, Raystown Lake, Pennsylvania

Eric R. Britzke, Ph.D., Research Wildlife Biologist



Introduction

Bat conservation and management has become a major concern on state, federal, and private lands throughout the United States. Bats represent an important component of many ecosystems and contribute significantly to an area's biodiversity. Bats have a higher proportion of species that are considered rare, sensitive, threatened or endangered within some regulatory or assessment framework than any other group of mammals in North America. Reasons for these listings range from loss of roosting and/or foraging habitat, pesticides, persecution, and disturbance of hibernacula (Racey and Entwistle 2003).

Recently, wind energy development (Johnson et al. 2003; Fiedler 2004; Arnett et al. 2008) and White-nose Syndrome (WNS) have emerged as additional threats (USGS, 2008). WNS is an emerging disease that is responsible for the death of over 6 million hibernating bats. These declines has resulted in the listing of the once common northern long-eared bat (*Myotis septentrionalis*) as federally threatened in 2015. Mortality rates observed at wind energy production facilities have been variable, but at 1 facility in West Virginia, > 40 bats per turbine per year have been killed, including the Lasurine or "tree" species not believed to be impacted by WNS (Arnett et al. 2008). As bat populations continue to experience stress from these sources, understanding bat distributions becomes more important.

Bats in the eastern United States use echolocation to orient to their surroundings and to locate prey. Ultrasonic detectors are now widely available and allows researchers to detect echolocation calls to assist in studies of bat ecology. Research has shown the presence of species-specific echolocation calls exists for many species (Krusic and Neefus 1996; Britzke et al. 2011). Ultrasonic detectors have many advantages over mist netting, including detection of more species at a site than mist nets (Murray et al. 1999; O'Farrell and Gannon 1999), sampling multiple sites without a researcher present, and sampling habitats that lack a constricted flyway necessary for traditional capture techniques. Use of ultrasonic detectors has the potential to increase detectability of some species, thereby improving the efficiency of bat surveys. This has prompted the US Fish and Wildlife Service (USFWS) to incorporate acoustic surveys into the survey guidance for federally listed bats species in the eastern United States.

In order to inform natural resource personnel at Raystown Lake about bat species presence on their project, we initiated a bat survey using ultrasonic detectors in August 2018.

Methods

Raystown Lake covers approximately 30,000 acres in Huntingdon County, Pennsylvania. Bat sampling was conducted for listed bat species following the USFWS 2018 Bat Survey guidance. Bat activity was recorded using the SD2 Anabat II bat detector system (Titley Scientific; www.titley-scientific.com). Prior to initial deployment, units were calibrated using an ultrasonic pest repeller following Larson and Hayes (2000). Sampling was only conducted on nights when temperatures were high enough to maintain bat activity, there was no precipitation, and wind speed was minimal.

Stationary units were placed at a suitable locations within the forested habitats at sites in which previous sampling had detected various *Myotis* species. Detectors were housed in a weatherproof box on a tripod (Figure 2-1) and were set to record from sunset to sunrise.



Figure 2-1. Example of Anabat bat detector setup for recording at Raystown Lake, PA, August 2018.

Data analysis

Upon completion of 2 nights with suitable weather conditions, equipment was picked up and the CF card was removed. The CFCRead program was used to download the data on a laptop computer for later analysis. The software saves bat echolocation files (calls) that are separated by 2 seconds to individual files, thereby providing an index of general bat activity at the site. However, since it is impossible to determine if a single bat flew by multiple times or multiple bats flew by once, activity measures are only useful for coarse assessment of bat activity at the site. Files were organized by site and analyzed using the EchoClass automated analysis program. The program filters files, extracts parameters, and classifies files based on statistical comparison to a known call library. The species set was picked to include all 6 species of Myotis present in the eastern United States. An output file is created that summarizes the bat activity at the site. Because of accuracy rates below 100% it is impossible to determine the exact number of files produced by a species. Therefore, we can simply determine presence/probable absence of a species using a maximum likelihood estimator (Britzke et al. 2002). Files were then visually examined to support species presence designations.

Results

A total of 10 points were sampled in August 2018 (Table 2-1; Figure 2-2). Recording resulted in sampling of 14,469 files (mean = 498; range 7-2480 files / night). A total of 5 bat species were detected: big brown (*Eptesicus fuscus*), eastern red (*Lasiurus borealis*), hoary (*Lasiurus cinereus*), little brown (*Myotis lucifugus*), and northern long-eared (*Myotis septentrionalis*). Red bats were detected at all 10 sites and big brown bats were detected at 8 sites. Little brown bats were detected at site 10 (Figure 2-3), while northern long-eared bats were detected at 4 sites (Table 2-2; Figure 2-4).

Table 2-1. GPS location of the 10 sites sampled for bats at Raystown Lake, PA, August 2018.

Site	Latitude	Longitude
1	40.242596	-78.222405
2	40.245291	-78.221707
3	40.332189	-78.171263
4	40.325585	-78.174529
5	40.409541	-77.99957
6	40.405732	-78.010555
7	40.409144	-78.00978
8	40.41188	-78.010059
9	40.421767	-77.987268
10	40.420758	-77.989733



Figure 2-2. Map showing location of sites 1-4 sampled with Anabat detectors at Raystown Lake, PA, August 2018.



Figure 2-3. Map showing location of sites 5-10 sampled with Anabat detectors at Raystown Lake, PA, August 2018.

Table 2-2. Results of the Anabat bat survey conducted in Raystown Lake, PA, August 2018.

Location	Date	Total # of files	Bat species detected
Site 1	08/07/2018	39	Eastern Red
	08/08/2018	36	Eastern Red, Big Brown
Site 2	08/07/2018	125	Eastern Red
	08/08/2018	18	Eastern Red
	08/09/2018	131	Eastern Red, Big Brown
Site 3	08/07/2018	2480	Eastern Red, Big Brown
	08/08/2018	1677	Eastern Red, Big Brown
	08/09/2018	1968	Eastern Red, Big Brown
Site 4	08/07/2018	682	Eastern Red, Northern Long-eared
	08/08/2018	1001	Eastern Red, Big Brown, Northern Long- eared
	08/09/2018	494	Eastern Red
Site 5	08/07/2018	337	Big Brown
	08/08/2018	523	Hoary Bat
	08/09/2018	314	Eastern Red, Big Brown
Site 6	08/07/2018	86	Northern Long-eared
	08/08/2018	23	Northern Long-eared
	08/09/2018	1947	Eastern Red
Site 7	08/07/2018	55	Eastern Red, Big Brown
	08/08/2018	16	Eastern Red
	08/09/2018	41	Eastern Red, Northern Long-eared
Site 8	08/07/2018	53	Eastern Red
	08/08/2018	7	Eastern Red
	08/09/2018	44	Eastern Red
	1	1	1

Site 9	08/07/2018	316	Eastern Red, Big Brown
	08/08/2018	218	Eastern Red, Big Brown, Northern Long- eared
	08/09/2018	602	Eastern Red, Big Brown
Site 10	08/07/2018	766	Eastern Red, Big Brown
	08/08/2018	97	Eastern Red, Big Brown
	08/09/2018	373	Eastern Red, Big Brown, Little Brown



Figure 2-4. Map showing sampling sites in which the little brown bat (*Myotis lucifugus*) was detected during acoustic sampling of Raystown Lake, PA, August 2018.

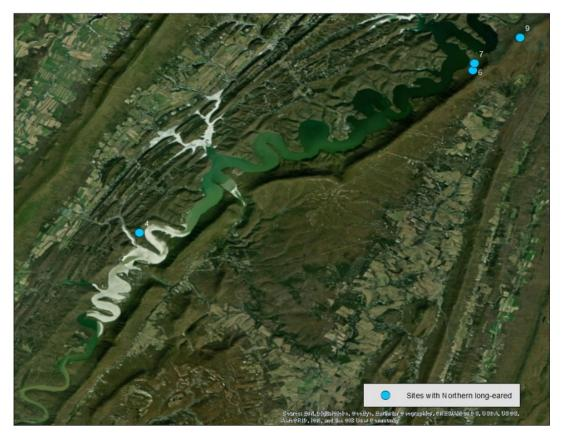


Figure 2-5. Map showing sampling sites in which the northern long-eared bat (*Myotis septentrionalis*) was detected during acoustic sampling of Raystown Lake, PA, August 2018.

Discussion

Activity levels varied substantially throughout the sites sampled during this project, but in general, activity was very high. As expected, the red bat and big brown bat were commonly detected during this sampling event. Detection of the federally threatened northern long-eared bat at multiple sites was surprising given the dramatic decline of this species in recent years. Additional sampling in these areas can determine the distribution and extent of this species on the Raytown Lake project area.

References

Arnett, E. B., K. Brown, W. P. Erickson, J. K. Fiedler, B. L. Hamilton, T. H. Henry, A. Jain, G. D. Johnson, J. Kerns, R. R. Koford, C. P. Nicholson, T. J. O'Connell, M. D. Piorkowski, and R. D. Tankersley JR. 2008. Patterns of bat fatalities at wind energy facilities in North America. *Journal of Wildlife Management* 72:61-78.

Britzke, E. R., J. E. Duchamp, K. L. Murray, L. W. Robbins, and R. K. Swihart. 2011. Acoustic identification of bats in the eastern United States: A comparison of parametric and nonparametric methods. *Journal of Wildlife Management* 75:660-667.

- Britzke, E. R., K. L. Murray, J. S. Heywood, and L. W. Robbins. 2002. Acoustic identification. Pp. 220-224 in The Indiana bat: biology and management of an endangered species (A. Kurta and J. Kennedy, eds.). Bat Conservation International, Austin, TX.
- Fiedler, J. K. 2004. Assessment of Bat Mortality and Activity at Buffalo Mountain Windfarm, Eastern Tennessee. University of Tennessee Knoxville, TN (MS thesis).
- Johnson, G. D., W. P. Erickson, and M. D. Strickland. 2003. Mortality of bats at a large-scale wind power development at Buffalo Ridge, Minnesota. *American Midland Naturalist* 150:332-42.
- Krusic, R. A. and C. D. Neefus. 1996. Habitat associations of bat species in the White Mountains National Forest. Pp. 185-198 in *Bats and Forest Symposium* (R. M. R. Barclay and R. M. Brigham, eds.). British Columbia Ministry of Forests, Victoria, British Columbia, Canada.
- Larson D.J., and J.P. Hayes. 2000. Variability in sensitivity of Anabat II bat detectors and a method of calibration. *Acta Chiropterologica* 2:209-213.
- Murray, K. L., E. R. Britzke, B. M. Hadley, and L. W. Robbins. 1999. Surveying bat communities: a comparison between mist nets and the Anabat II bat detector system. *Anta Chiropterologica* 1:105-112.
- O'Farrell, M. J. and W. L. Gannon. 1999. A comparison of acoustic versus capture techniques for the inventory of bats. *Journal of Mammalogy* 80:24-30.
- Racey, P. A. and A. C. Entwhistle. 2003. Conservation ecology of bats. Pp. 680-743 in (T. H. Kunz and M. B. Fenton, Eds.) *Bat Ecology*. University of Chicago Press, Chicago, IL. 779 pp.
- United States Geological Survey, National Wildlife Health Center (USGS). 2008. White Nose Syndrome (WNS). Available online at http://www.nwhc.usgs.gov/disease_information/white-nose_syndrome/index.jsp

3 USACE Raystown Lake Aquatic Invertebrate Survey, Huntingdon County, Pennsylvania

Audrey B. Harrison, Ph.D., Research Entomologist William T. Slack, Ph.D., Research Fisheries Biologist USACE - ERDC, Environmental Laboratory 3909 Halls Ferry Road, Vicksburg, Mississippi 39180



Introduction

The purpose of this effort was to conduct aquatic invertebrate sampling in the Raystown Lake Project Area, specifically below the dam structure on the Raystown Branch of the Juniata River, in order to confirm the presence or absence of state-listed Odonata (Insecta) species and Unionidae (Mollusca: Bivalvia) species. These taxa include the Appalachian Jewelwing Damselfly (*Calopteryx angustipennis*), Spine-crowned Clubtail Dragonfly (*Gomphus abbreviatus*), Brook Floater Mussel (*Alasmidonta varicosa*), and the Yellow Lampmussel (*Lampsilis cariosa*), which were identified as species of concern in the Juniata River, and potentially occurring in the project area.

The Spine-crowned Clubtail (*G. abbreviatus*) (Figure 3-1) is one of six members of the subgenus *Hylogomphus* occurring in North America. Larvae of this species, as well as those of other *Hylogomphus* species, are known to occur in fine substrates associated with riffles in medium-large rivers in the region (Needham et al. 2000). Adults can be distinguished from closely related species by the presence of a yellow face without dark crossbands, and the presence of a flattened medial carina at the apical end of the male posterior hamule. Larvae are distinguished from other *Hylogomphus* species by the presence of small end hooks on the labial palpae and the presence of small dorsal hooks on the posterior margins of abdominal segments 8 and 9 (Needham et al. 2000). Emergence periods for this species occur between May – June in Pennsylvania and surrounding states.



Figure 3-1. Male Spine-crowned Clubtail (Gomphus abbreviatus). Photo credit: Tom Murray.

The Appalachian Jewelwing (*C. angustipennis*) (Figure 3-2) is also a riverine species occurring within Appalachian streams and rivers in the region, although seldom collected (Johnson 1974). It is a large, clear-winged species that is found association with riffles. Adults can be separated from closely related species based on wing patterning (Westfall and May 2006). Larvae can be separated from other *Calopteryx* species based on the presence of low tubercles behind the eyes, and comparison of length ratios of antennal flagella and gills. (Tennessen 1984; Westfall and May 2006). Emergence period for this species ranges from May – June in Pennsylvania and surrounding states.



Figure 3-2. Male Appalachian Jewelwing Damselfly (*Calopteryx angustipennis*). Photo credit: Kyle Kittelberger.

The Brook Floater (*Alasmidonta varicosa* (Lamarck)) (Figure 3-3) is a freshwater pearly mussel known to occur in Atlantic drainages, ranging from the Gulf of St. Lawrence to Georgia (NatureServe 2018; Spoo 2008). It is known to occur in the Potomac, Susquehanna, and Delaware River drainages in Pennsylvania, occurring in streams and rivers with permanent flowing conditions, including the Juniata River and its tributaries (Nedeau et al. 2000). The Brook Floater is associated with gravel or mixed sand and gravel substrates in clean water. Fertilization is thought to occur in summer with glochidial release during the following spring;

known hosts include Slimy Sculpin (*Cottus cognatus*), Golden Shiner (*Notemigonus crysoleucas*), Longnose Dace (*Rhinichthys cataractae*), and Pumpkinseed Sunfish (*Lepomis gibbosus*) (Spoo 2008). This species can be separated from closely related species by its distinctive radial ridging on its posterior slope, and indentation on the ventral margin (Nedeau 2008; Spoo 2008).



Figure 3-3. Brook Floater Mussel (*Alasmidonta varicosa*). Photo credit: E. Nedeau. https://wildlife.state.nh.us/wildlife/profiles/brook-floater-mussel.html

The Yellow Lampmussel (*Lampsilis cariosa* (Say)) (Figure 3-4) is a pearly mussel occurring in the Atlantic region, known from Nova Scotia to Georgia (NatureServe 2018; Spoo 2008). In Pennsylvania, this species has been collected in the Susquehanna and Delaware basins, including the Juniata River and its tributaries. The Yellow Lampmussel is associated with riffle habitat, where it buries itself in fine gravel and mud (Spoo 2008). This species is a long-term brooder, with fertilization occurring in summer followed by glochidial release during the following spring (NatureServe 2018). More research is needed to understand species interactions for the Yellow Lampmussel, however in coastal areas, White Perch (*Morone americana*) and Yellow Perch (*Perca flavescens*) have been reported as glochidial hosts. This species can be distinguished from closely related species based on the lack of rays, glossy yellow shells, and truncate females (Welte 2018).



Figure 3-4. Yellow Lampmussel (Lampsilis cariosa) displaying lure. Photo credit: Jeffrey Cole, USGS.

Site Description and Sampling Conditions

Raystown Lake is a USACE flood control project constructed in 1973, through the impoundment of the Raystown Branch of the Juniata River. The project area is located in Huntingdon County in south-central Pennsylvania. The Raystown Branch and Raystown Lake lie within the Ridge-and-Valley Appalachians, a physiological province situated between the Appalachian Plateau and Blue Ridge Mountains (Stanley 1999). The Raystown Branch of the Juniata River is one of three primary tributaries of the Juniata River, which is within the Susquehanna River Basin. The Susquehanna River Basin is known for an abundant and diverse invertebrate assemblage, with estimates of aquatic insect taxa well exceeding 100 species (Benke and Cushing 2005). With its broad channel and shallow cobble reaches, the Raystown Branch as well as other rivers in the Susquehanna Valley support a variety of functional groups of invertebrate organisms. In comparable rivers in the basin, commonly collected aquatic insects include anthopotamid, baetid, heptageniid, and isonychiid mayflies, chironomids, hydropsychid mayflies, and elmid beetles (Benke and Cushing 2005). There are thirteen known native mussel species in the Susquehanna River Basin, and ten are known to occur in the Juniata River watershed.

The Susquehanna Basin is known for its frequent flooding, and 2018 was no exception. In fact, annual precipitation rates in Huntingdon and Bedford counties far exceeded the yearly average (Figure 3-5). Precipitation levels and timing are important when considering changes to river stage, velocity rates, turbidity levels, and habitat stability, and their effects on the local biota. At the time of insect sampling, river stages were higher than average, limiting the availability of wadeable river reaches for macroinvertebrate sampling. However, every effort was taken to ensure the aquatic insect community was fully characterized. Due to the fully aquatic nature of mussels, sampling for Yellow Lampmussel and Brook Floater was delayed until river conditions were more favorable.

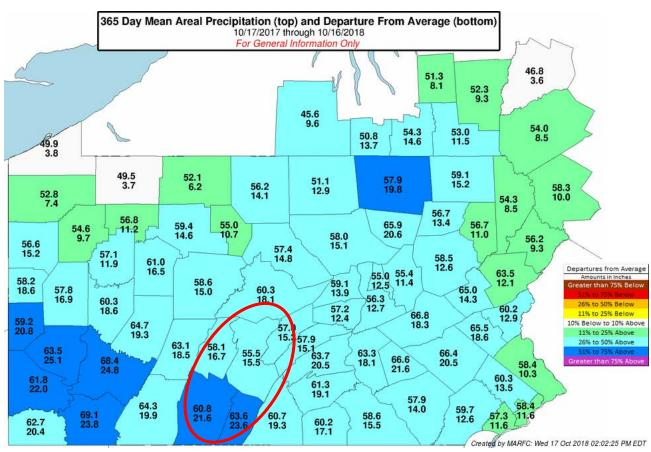


Figure 3-5. Mean annual precipitation and departure from average values (inches) from October 2017-October 2018. Pennsylvania Counties, Huntingdon, Bedford, and Fulton, are circled in red.

Methods

Insect Sampling

Field collections of aquatic insects were conducted by Dr. Audrey Harrison and Dr. Reese Worthington (Missouri Department of Conservation). Ms. Tara Whitsel (USACE – Baltimore District) provided insight on collection localities, as well as access to tributary streams. Field collections were carefully planned to occur between the last larval instar and emergence of both target species. Sampling occurred 21-24 May 2018 targeting a total of 17 sites, including Raystown Branch of the Juniata River upstream and downstream of Raystown Lake, as well as tributaries and nearby streams for comparison (Figure 3-6; Table 3-1). Sampling of upstream sites and tributaries is important, because many species have the ability to colonize the downstream reach from these nearby habitats. Unfortunately, due to river stage and high flows during the sampling window, some sampling locations were limited due to

inaccessibility. Each sample station was georeferenced with a hand-held Garmin 64ST (WGS84 datum, dd.ddd).

Table 3-1. Insect sampling dates and localities in the Raystown Lake area, PA.

DATE	LOCATION	GEAR	LATITUDE	LONGITUDE
5/21/2018	Raystown Branch of the Juniata River @	N/A	40.12086097	-78.27394201
	Coopertsite Recreational Area @ Hopewell			
	Raystown Branch of the Juniata River @ USACE Nature Trail	Blacklight	40.43970899	-77.98132399
	Sandy Run @ Kearny Rd	Kicknet	40.12276903	-78.23025201
	Sideling Hill Creek @ Hwy 915	Kicknet	40.07156398	-78.14082004
	Yellow Creek @ Hwy 26	Kicknet	40.14111903	-78.28317502
5/22/2018	Fairfield Marriott Hotel Parking Lot	Hand	40.48780804	-78.04268296
	Raystown Branch of the Juniata River @ boat ramp downstream of span bridge	Berlese	40.45610097	-77.97860599
	Raystown Branch of the Juniata River @ boat ramp downstream of span bridge	Kicknet	40.45610097	-77.97860599
	Raystown Branch of the Juniata River @ Corbin Island Boat Access and Rec Area	Kicknet	40.42903899	-77.98985501
5/23/2018	Raystown Branch of the Juniata River under Corbin Rd Bridge	Kicknet	40.45398697	-77.98245002
	Tatman Run off Hwy 994	Kicknet	40.30483997	-78.16861502
	Tatman Run off Hwy 994	Lindgren Funnel	40.30483997	-78.16861502
	Tatman Run off Hwy 994	Malaise	40.30483997	-78.16861502
	Tatman Run off Hwy 994	Pitfall	40.30483997	-78.16861502
	Trough Creek @ Copperas Rock Campground #3	Kicknet	40.32064799	-78.12187501
	Trough Creek @ Paradise Rd Camp Area	Kicknet	40.30911399	-78.12603797
	Trough Creek @ Terrace Mtn. Trail Road	Malaise	40.33581203	-78.12294303
	Trough Creek @ Terrace Mtn. Trail Road	Sweepnetting	40.33581203	-78.12294303
	Trough Creek @ Trough Creek State Park, Picnic Area 4	Kicknet	40.32140697	-78.12343396
5/24/2018	Raystown Branch Juniata @ Warriors Path State Park picnic area	Blacklight	40.20356898	-78.26636301
	Raystown Branch Juniata @ Warriors Path State Park picnic area	Kicknet	40.20356898	-78.26636301
	Raystown Branch of the Juniata River @ confluence of Sixmile Run @ Hwy 26 & Sixmile Run Rd	Kicknet	40.16186700	-78.25481501
	Raystown Branch of the Juniata River @ Warriors Path State Park, Pavillion #2	Kicknet	40.19655299	-78.25163500
	Raystown Branch of the Juniata River @ Warriors Path State Park, Pavillion #2	Malaise	40.19655299	-78.25163500
	Raystown Branch of the Juniata River @ Warriors Path State Park, Pavillion #2	Pitfall	40.19655299	-78.25163500
	Raystown Branch of the Juniata River off Hwy 26 between Riddlesburg & Marysville	Kicknet	40.16899296	-78.24933803
	Raystown Branch of the Juniata River off Hwy	Lindgren	40.16899296	-78.24933803

26 between Riddlesburg & Marysville	Funnel		
Raystown Branch of the Juniata River off Hwy 26 between Riddlesburg & Marysville	Malaise	40.16899296	-78.24933803
Raystown Branch of the Juniata River off Hwy 26 between Riddlesburg & Marysville	Pitfall	40.16899296	-78.24933803

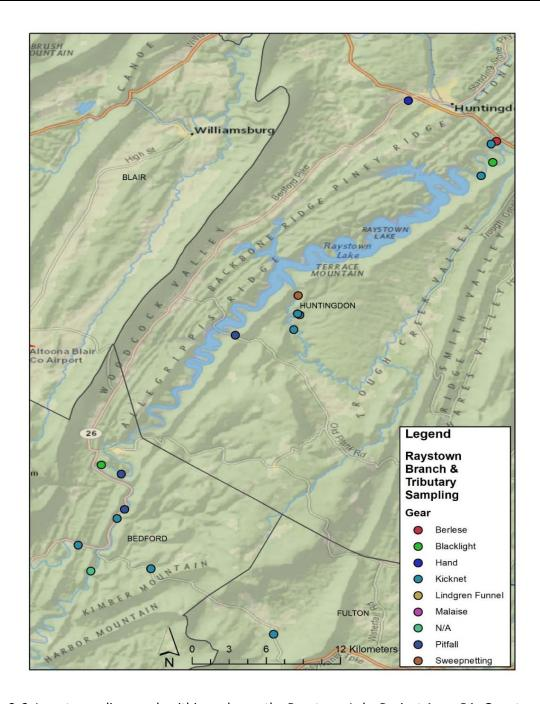


Figure 3-6. Insect sampling reach within and near the Raystown Lake Project Area, PA. Gear types used at each sample site are represented in the legend. "N/A" represents a failed attempt to sample due to hazardous river conditions, which restricted access. Map created using ArcMap version 10.

At each site, standard rectangular kicknets were used to sample for macroinvertebrates. Sampling was standardized by taking twenty 1-m kicknet samples at each site (10 standardized samples per researcher), within a 100 m reach (Figure 3-7). Additionally, in order to maximize the likelihood of capturing the taxa of interest, targeted (qualitative) kicknet sampling focused on select microhabitats listed in published literature (e.g. Needham et al. 2000; Westfall & May 2006; Paulson 2012; Lam 2004), including riffles (*C. angustipennis*) and soft bottom substrates (*G. abbreviatus*). Targeted aerial sweepnetting was used to collect adult dragonflies and damselflies. These attempts were largely unsuccessful, however, because odonate emergence had not yet begun. Therefore, with one exception, all odonates collected were in their larval stage. Specimens were fixed and preserved in 80% EtOH and returned to ERDC in Vicksburg, MS, where they were sorted, enumerated, and identified to the lowest possible taxon (genus or species) using appropriate taxonomic keys (Merritt et al. 2008; Needham et al. 2014; Westfall and May 1996). Collections are vouchered in the US Army ERDC insect collection, and specimens are available for display at the Raystown Lake Project Headquarters Building upon request. List of all species identified at each location is provided in Appendix V.

Data were compiled using Microsoft Excel. Richness and composition measures were selected from standard bioassessment protocols for wadeable rivers (Barbour et al. 1999). Univariate diversity analyses were performed using PRIMER (version 7), as were multivariate analyses including resemblance, non-metric multidimensional scaling, and similarity percentages (see Clarke et al. 2014). Diversity metrics are provided and highlighted in table columns that are color-coded using conditional formatting to highlight visually the differences in values across sites.




Figure 3-7. Dr. Reese Worthington kicknetting in Raystown Branch of the Juniata River below Raystown Lake, PA.

Additional gear types were used to further characterize insect communities (emergent aquatic and terrestrial) within and near the project area. To increase chances of capturing flying odonates, as well as other terrestrial and emergent aquatic insects, passive sampling was employed through the use of Townes-style malaise traps, which were set for 24 hours at each site, along the riverbank perpendicular to the flow, or within a natural insect flight corridor (Figure 3-8). Each night, blacklighting was used to attract positively phototactic nocturnal insects (Figure 3-9). Additionally, Lindgren funnels (Figure 3-10) were hung from tree branches to collect insects attracted to rotting wood and pitfall traps (Figure 3-11) were placed in along transects to capture ground dwelling species, for 24 hours all according to the methodology of Triplehorn and Johnson (2005). These collections are housed at the US Army ERDC in Vicksburg, MS, and can be processed upon request if funding becomes available in the future.



Figure 3-8. Townes-style malaise trap set along the LDB of Tatman Run in the USACE Raystown Lake Project Area, PA.




Figure 3-9. Blacklight and sheet set near the Raystown Branch of the Juniata River at the Nature Trail area in the Raystown Lake Project Area, PA.



Figure 3-10. Lindgren Funnel set at the Raystown Branch of the Juniata River at the Nature Trail area in the Raystown Lake Project Area, PA.



Figure 3-11. One of four pitfall traps set along transect near the Raystown Branch of the Juniata River at the Nature Trail area in the Raystown Lake Project Area, PA.

Mussel Sampling

Field sampling of mussels was undertaken at 13 sampling stations by Dr. Todd Slack, Steven George, and Bradley Lewis on 28-29 August 2018 (Figure 3-12, Appendix V). Semi-quantitative wadeable stream surveys were conducted in the Raystown Branch of the Juniata River to assess mussel occurrences within the designated project area. During timed searches, live mussels were located by feeling along the bottom and sifting through the substrate (i.e., polly-wog type search) (Figure 3-13). Visual searches were also conducted where water clarity

permitted. In addition to searches for live mussels, shorelines and emergent portions of sand/gravel bars at each site were searched for empty shells. These general sampling strategies are described in more detail by Strayer and Smith (2003).

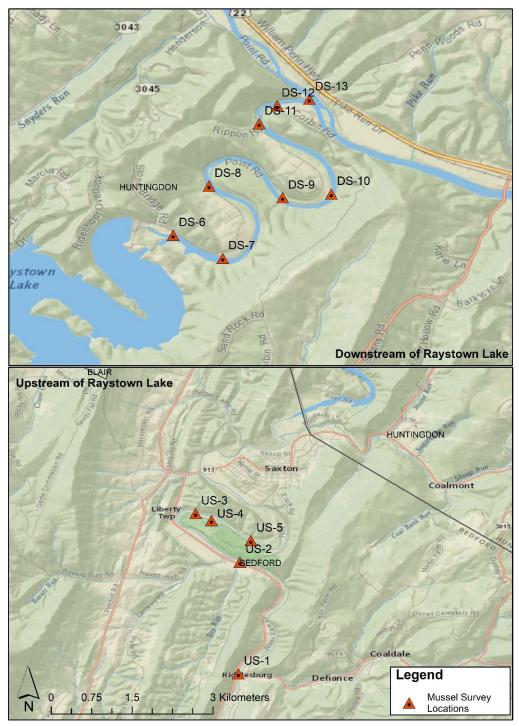


Figure 3-12. Mussel survey locations in the Raystown Branch of the Juniata River upstream and downstream of Raystown Lake, PA. Downstream sites are numbered and prefixed by "DS" and upstream sites are numbered and prefixed by "US". Map created using ArcMap version 10.



Figure 3-13. Raystown Branch Juniata River at station DS-9, illustrating biologists Steven George and Bradley Lewis acquiring habitat transect data and performing visual scans for mussels, Raystown Lake, PA.

General stream conditions (e.g., water temperature [C], dissolved oxygen [mg/L], specific conductivity [mS/cm], pH) were measured at each sample station using a YSI ProDSS® at 5 equidistant points along a cross-channel transect (Figure 3-14). Each sample station was georeferenced with a hand-held Garmin 64ST (WGS84 datum, dd.ddd), and observations regarding predominant substrate and general weather conditions were noted and recorded (Appendix V). Following timed searches, all mussels were identified and enumerated on-site (Figure 3-15), following the nomenclature outlined by Turgeon et al. (1998). Categorizations of dead shell conditions (freshly dead, weathered dead, or relict dead), followed Haag and Warren (1998). Live specimens were returned near the point of original capture and embedded firmly into the substrate. Select voucher specimens were retained from non-living material, for confirmation of identifications in the ERDC laboratory in Vicksburg, MS, and representatives are available upon request.



Figure 3-14. Raystown Branch Juniata River at station DS-10 illustrating substrate composition and water clarity typical at stations in the reach downstream of Raystown Lake, PA. Photographed: Steven George measuring water velocity and depth along transect.




Figure 3-15. Display of sampled mussels from efforts at Corbin Island (DS-7), Raystown Lake, PA.

Results

Aquatic Insects

Sampling efforts within the 21-24 May 2018 period resulted in collection of 626 macroinvertebrate individuals comprised of 103 individual taxa (Appendix V). Specimens of the target odonate species were not encountered at any of the sampled locations, despite intensive sampling of associated microhabitats. However, sampling of the Raystown Branch of the Juniata River upstream and downstream of Raystown Lake did result in collection of a congener of one of the target species, *Calopteryx dimidiata* Burmeister, the Sparkling Jewelwing Damselfly, which was thought to be possibly extirpated in the state of Pennsylvania, and represents a new county record, extending the known range by approximately 200 km (Johnson 1974; NatureServe 2018). The Ocellated Darner Dragonfly, *Boyeria grafiana* Williamson, of which specimens were collected in Trough Creek State Park, is listed as vulnerable according to NatureServe Ranks (NatureServe 2018), as is the Tiger Spiketail Dragonfly, *Cordulegaster erronea* Hagen, of which a single specimen was collected from Tatman Run. The Perlid stonefly species *Acroneuria internata* (Walker) and *Perlesta ephelida* Grubbs and Desalt are listed for the state of Pennsylvania for the first time, as is Isonychid mayfly species *Isonychia sayi* Burks.

Composition of key taxa indicative of increased water quality and environmental stability (i.e., Ephemeroptera, Plecoptera, Trichoptera), was high across all site types sampled, whereas composition of tolerant taxa, including non-insecta and Chironomidae, were low across all sites (Table 3-2). Community-level resemblance analyses (non-metric multidimensional scaling of Bray-Curtis similarities) of macroinvertebrate collection data suggest some overall differences in taxa collected upstream vs. downstream of Raystown Lake, as well as differences in taxa present in Raystown Branch tributaries and other nearby streams (Figure 3-16). Further investigation into these differences through SIMPER analysis, suggest typifying taxa for each of these major site types differ (Table 3-3). Tributary sites were most heavily characterized by sensitive taxa (EPT – Ephemeroptera, Plecoptera, Trichoptera), as were upstream sites, compared to downstream sites, of which typifying taxa only included one EPT taxon, *Eurylophella* sp. Diversity metrics, indicate lower levels of diversity (H') downstream of Raystown Lake than upstream or in tributaries, which had higher taxa richness and higher diversity values (Table 3-4).

Table 3-2. Richness and composition measures calculated for each of the site types, including the Raystown Branch of the Juniata River, downstream, upstream and sampled tributaries and nearby streams (i.e., other), Raystown Lake, PA.

	DOWNSTREAM	UPSTREAM	OTHER
EPT RICHNESS	24	18	38
% EPT	66.48	49.68	77.16
% NON-INSECTA	8.79	3.87	1.04
% CHIRONOMIDAE	3.3	5.16	3.46

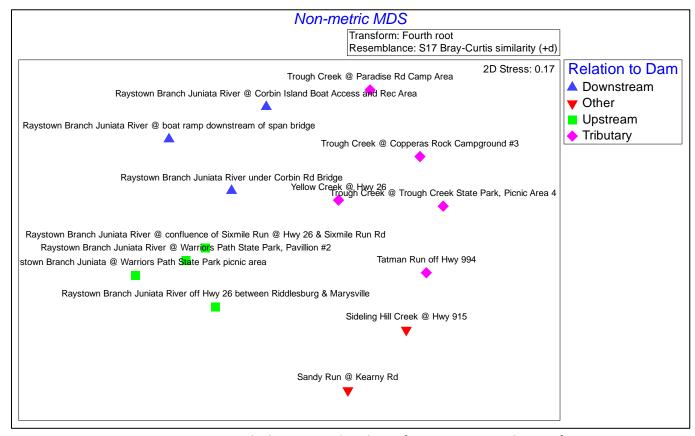


Figure 3-16. Non-metric multidimensional scaling of Bray-Curtis similarity of macroinvertebrate samples collected from/near the Raystown Branch of the Juniata River, Raystown Lake, PA.

Table 3-3. Typifying taxa for each site type based on SIMPER analysis at a 70% cutoff of similarity, Raystown Lake, PA.

Site Type	Typifying Taxa	EPT
Downstream		
	Gammaridae	
	Eurylophella	X
	Psephenus	
	Enallagma	
Upstream	Enallagma	
	Eurylophella	X
	Perlesta	X
	Anthopotamus	X
	Leptophlebia	Х
	Peltodytes	
	Chironomidae	
Tributary	Pycnopsyche	X
	Penelomax septentrionalis	X
	Isonychia	X
	Siphlonurus	X
	Chironomidae	
	Maccaffertium	X
	Ephemerella	X
	Gammaridae	
	Isoperla	Χ

Table 3-4. Diversity metrics calculated for each sample from/near the Raystown Branch of the Juniata River, Raystown Lake, PA.

							1-
Site Type	Location	S	N	d	J'	H'(loge)	Lambda'
	Raystown Branch Juniata River under						
Downstream	Corbin Rd Bridge	13	27	3.641	0.8642	2.217	0.8746
Other	Sideling Hill Creek @ Hwy 915	16	53	3.778	0.9065	2.513	0.918
Other	Sandy Run @ Kearny Rd	7	11	2.502	0.9488	1.846	0.9091
Tributary	Yellow Creek @ Hwy 26	34	125	6.835	0.882	3.11	0.9418
	Raystown Branch Juniata River @ boat						
Downstream	ramp downstream of span bridge	5	8	1.924	0.9284	1.494	0.8571
	Raystown Branch Juniata River @ Corbin						
Downstream	Island Boat Access and Rec Area	7	22	1.941	0.7982	1.553	0.7359
Tributary	Tatman Run off Hwy 994	34	141	6.668	0.7652	2.698	0.8794

	Trough Creek @ Copperas Rock						
Tributary	Campground #3	12	22	3.559	0.9554	2.374	0.9394
	Trough Creek @ Trough Creek State Park,						
Tributary	Picnic Area 4	23	45	5.779	0.9236	2.896	0.9485
Tributary	Trough Creek @ Paradise Rd Camp Area	10	17	3.177	0.9471	2.181	0.9265
	Raystown Branch Juniata River @						
	confluence of Sixmile Run @ Hwy 26 &						
Upstream	Sixmile Run Rd	14	37	3.6	0.8633	2.278	0.8844
	Raystown Branch Juniata River off Hwy 26						
Upstream	between Riddlesburg & Marysville	23	61	5.352	0.853	2.675	0.912
	Raystown Branch Juniata River @						
Upstream	Warriors Path State Park, Pavillion #2	18	34	4.821	0.9166	2.649	0.9394
	Raystown Branch Juniata @ Warriors Path						
Upstream	State Park picnic area	14	23	4.146	0.9339	2.465	0.9407

S = Species (or taxa) richness, N = number of individuals collected, d = Margalef's richness index, J' = Pielou's evenness index, H'(loge) = Shannon Diversity, 1-Lambda' = Simpson index). Each column is scaled green – red (high to low) to highlight range of values across sites.

Mussels

A total of 511 individual mollusks representing 5 taxa were collected 28-29 August 2018 (Table 3-5). Six individuals of Yellow Lampmussel (Lampsilis cariosa), one of the two targeted mussel species, was found in the Raystown Lake Project area, while the other target species, the Brook Floater (Alasmidonta varicosa) was not detected. All of the Yellow Lampmussel specimens were collected downstream of Raystown Lake, and five were collected live. Overall, the majority of the mussels collected were found in the Raystown Branch of the Juniata River downstream of Raystown Lake. Although only three species of native Unionidae taxa were encountered during this survey, one novel taxon, the Rainbow Mussel (Villosa iris) was documented from Raystown Branch for the first time. To our knowledge, this species has only been collected within the Juniata Basin in the Juniata River proper and Tuscarora Creek (Welte 2018). The Eastern Elliptio (Elliptio complanata) (Figures 3-17 and 3-18) was highly abundant within the watershed and found at all but one sampled station (Table 3-5). In most cases, it was represented by live and/or fresh dead specimens. The non-native Asian Clam (Corbicula fluminea) was documented at all sampled stations (Figure 3-17). Aquatic snails (Pleuroceridae) were noted at one station (Table 3-5). Evans and Ray (2008) and Johnson et al. (2013) list three pleurocerid taxa (Sharp Hornsnail (Pleurocera acuta), Silty Hornsnail (P. canaliculata), and Piedmont Elimia (Elimia virginica) for Pennsylvania. However, Dillon et al. (2013) do not include the *Pleurocera* taxa in Atlantic coastal drainages and the specimens likely represent the Piedmont Elimia P. virginica (= Elimia virginica). All mussels detected during sampling events are presented in Appendix VI.

Table 3-5. Mollusk taxa collected during survey of the Raystown Branch of the Juniata River upstream and downstream of Raystown Lake, PA.

SITE NUMBER Mussel Condition	Elliptio complanata	Lampsilis cariosa	Villosa iris	Pleuroceridae	Corbicula fluminea	Total
US-1					2	2
Live						
Fresh Dead						
Weathered					2	2
Relict						
US-2	11				12	23
Live	3					3
Fresh Dead	2				1	3
Weathered					4	4
Relict	6				7	13
US-3	5				13	18
Live	1					1
Fresh Dead					3	3
Weathered	4				10	14
Relict						
US-4	8				30	38
Live	5				6	11
Fresh Dead					13	13
Weathered	3				2	5
Relict					9	9
US-5	15				16	31
Live	3				1	4
Fresh Dead	5				5	10
Weathered						
Relict	7				10	17

DS-6	2	3		2	57	64
Live	_	3		1	13	17
Fresh Dead				1	25	26
Weathered	1				6	7
Relict	1				13	14
DS-7	26	1	1		21	49
Live	26	1	1		10	38
Fresh Dead					5	5
Weathered					6	6
Relict						
DS-8	71				10	81
Live	46				2	48
Fresh Dead	5				3	8
Weathered	1				5	6
Relict	19					19
DS-9	33				22	55
Live	14				8	22
Fresh Dead	2					2
Weathered	12				14	26
Relict	5					5
DS-10	3				21	24
Live	2				8	10
Fresh Dead					9	9
Weathered						
Relict	1				4	5
DS-11	35				21	56
Live	17				8	25
Fresh Dead	1				3	4
Weathered					5	5
Relict	17				5	22
DS-12	12	1			14	27
Live	6				5	11
Fresh Dead	2				2	4
Weathered		1			7	8
Relict	4					4
DS-13	28	1			14	43
Live	26	1			11	38
Fresh Dead						
Weathered	2					2
Relict					3	3
Total	249	6	1	2	253	avstown Lake

US = Upstream of Raystown Lake; DS = Downstream of Raystown Lake.

See Figure X for site numbers and locations.



Figure 3-17. Examples of Eastern Elliptio (left), Rainbow Mussel (center), Yellow Lampmussel (top right) and Asian Clam (bottom right) documented at Corbin Island (DS-7), Raystown Lake, PA.



Figure 3-18. Series of live Eastern Elliptio documented at station DS-8, Raystown Lake, PA. Note extensive shell erosion on dorsal half of most specimens.

Summary

Overall, EPT diversity was very high across all sites sampled, indicating stable conditions and good water quality (Barbour et al. 1999). In general, higher diversity was measured in samples collected upstream of Raystown Lake, as well as tributary streams, however this could be related to stream conditions at the time of sampling, which limited access to many of the downstream sites. Although neither of the targeted Odonata species were collected during this sampling effort, other notable taxa were, including other river-breeding dragonflies and damselflies. Additionally, several novel taxa, including stoneflies and mayflies were reported for Pennsylvania.

Mussel diversity was low both upstream and downstream of Raystown Lake in the Raystown Branch of the Juniata River. Compared to rivers in other geographical provinces, however, this region has comparatively low diversity overall (Haag 2012). Within the Juniata River Basin, there are only 10-11 known mussel taxa, and within the Raystown Branch, only 6 taxa have been reported previously (Welte 2018). By comparison, the 20 rivers within North

America with the most diverse mussel assemblages occur in the southeastern United States with richness ranging from 104 taxa in the Tennessee River to 43 in the Meramec (Missouri) and Kaskaskia rivers (Illinois) (Haag 2012). The number of mussels reported per state varies greatly with Alabama (177), Tennessee (132), Kentucky (103), Georgia (98) and Mississippi (87) comprising the top five (Williams et al. 1993; Lydeard et al. 1999; Jones et al. 2005) while the fewest number of freshwater mussels (1-6 per state) occur in states west of the Great Plains (LaRoe et al. 1995; Haag 2012). Pennsylvania ranks 13th for total mussel diversity with 67 native species occurring in six major drainages: Delaware (14), Genesee (3), Lake Erie (23), Ohio (54), Potomac (9) and Susquehanna (12) (LaRoe et al. 1995; Welte 2018). Raystown Lake and the associated watershed (Raystown Branch Juniata River) is located within the Juniata River watershed which is included within the Susquehanna drainage. Diversity within the drainage ranges 1-11 species per watershed with a mean of 2.89 species per watershed (Welte 2018, Appendix M, N, O and P).

In order to protect the existing biotic integrity of the Raystown Branch of the Juniata River, it is our recommendation to maintain habitat stability by mimicking to the extent possible the natural flow regime, as well as reducing any activities that could lead to decline of water quality or clarity through nutrient or sediment pollution.

References

- Barbour, M.T., J. Gerritsen, B.D. Snyder, and J.B. Stribling. 1999. Rapid bioassessment protocols for use in streams and wadeable rivers: Periphyton, benthic macroinvertebrates and fish, Second Edition. EPA 841-B-99-002. US Environmental Protection Agency, Office of Water, Washington, D.C.
- Benke, A.C. and C.E. Cushing (eds). 2005. Rivers of North America. Elsevier Academic Press, Burlington, Massachusetts. 1144 pp.
- Clarke, K.R., R.N. Gorley, P.J. Somerflied, and R.M. Warwick. 2014. Change in marine communities: An approach to statistical analysis and interpretation, 3rd edition. PRIMER-E: Plymouth.
- Dillon, R. T., Jr., M. Ashton, M. Kohl, W. Reeves, T. Smith, T. Stewart and B. Watson 2013. The freshwater gastropods of North America. Web address: http://www.fwgna.org
- Evans, R. and S. Ray. 2008. Checklist of the freshwater snails (Mollusca: Gastropoda) of Pennsylvania, USA. Journal of the Pennsylvania Academy of Science 82(2/3):92-97.
- Haag, W.R. 2012. North American freshwater mussels: natural history, ecology, and conservation. Cambridge University Press, New York, New York. 505 pp.
- Haag, W.R. and M.L. Warren, Jr. 1998. Freshwater mussels of the Delta National Forest, Mississippi. Final report submitted to the National Forests in Mississippi and FS/BLM

- National Aquatic Monitoring Center.
- Johnson, C. 1974. Taxonomic keys and distributional patterns for Nearctic species of *Calopteryx* damselflies. The Florida Entomologist 57(3): 231-248.
- Johnson, P.D., A.E. Bogan, K.M. Brown, N.M. Burkhead, J.R. Cordeiro, J.T. Garner, P.D. Hartfield, D.A.W. Lenitzki, G.L. Mackie, E. Pip, T.A. Tarpley, J.S. Tiemann, N.V. Whelan and E.E. Strong. 2013. Conservation status of freshwater gastropods of Canada and the United States. Fisheries 38(6): 247-282.
- Jones, R. L., W.T. Slack and P.D. Hartfield. 2005. The freshwater mussels (Mollusca: Bivalvia: Unionidae) of Mississippi. The Southeastern Naturalist 4(1): 77-92.
- Lam, E. 2004. Damselflies of the Northeast. Biodiversity Books, Forest Hills, New York. 96 pp.
- LaRoe, E.T., Farris, G.S., Puckett, C.E., Doran, P.D., and M.J. Mac, eds. (1995). Our living resources: a report to the nation on the distribution, abundance, and health of U.S. plants, animals, and ecosystems. U.S. Department of the Interior, National Biological Service, Washington, DC. 530 pp.
- Lydeard, C.L., J.T. Garner, P. Hartfield and J.D. Williams. 1999. Freshwater mussels in the Gulf region: Alabama. Gulf of Mexico Science 1999(2): 125-134.
- Merritt, R.W., Cummins, K.W., and Berg, M.B. 2008. An Introduction to the Aquatic Insects of North America, 4th Edition. Kendall Hunt.
- NatureServe. 2018. NatureServe Explorer: An online encyclopedia of life [web application]. Version 7.0. NatureServe, Arlington, Virginia, USA. Web address: http://www.explorer.natureserve.org. (Accessed: November 2018).
- Nedeau, E.J. 2008. Freshwater mussels and the Connecticut River Watershed. Connecticut River Watershed Council and Biodiversity, LLC. 132 pp.
- Nedeau, E.J., M.A. McCollough, and B.I. Swartz. 2000. The Freshwater Mussels of Maine. Maine Department of Inland Fisheries and Wildlife, Augusta, Maine. 118 pp.
- Needham, J.G., M.J. Westfall, and M.L. May. 2000. Dragonflies of North America (Revised Edition). Scientific Publishers, Gainesville, Florida. 939 pp.
- Paulson, D. 2012. Dragonflies and Damselfies of the East. Princeton University Press, USA. 544 pp.
- Tennessen, K.J. 1984. The nymphs of *Calopteryx amata* and *C. angustipennis* (Odonata: Calopterygidae). Proceedings of the Entomological Society of Washington 83(3): 602-607.

- Triplehorn, C.A., and N.F. Johnson. 2005. Borror and DeLong's introduction to the study of insects. Thomson Brooks/Cole, USA. 864 pp.
- Turgeon, D.D., J.F. Quinn, Jr., A.E. Bogan, E.V. Coan, F. G. Hochberg, W.G. Lyons, P.M.
 Milleson, R.J. Neves, C.F. E. Roper, G. Rosenberg, B. Roth, A. Scheltema, F.G. Thompson,
 M. Vecchione and J.D. Williams. 1998. Common and Scientific Names of Aquatic
 Invertebrates from the United States and Canada: Mollusks, 2nd Edition. American
 Fisheries Society, Special Publication 26, Bethesda, MD. 526 pp.
- Spoo, A. 2008. The pearly mussels of Pennsylvania. Coachwhip Publications. 210 pp.
- Stanley, S.M. 1999. Earth System History. W.H. Freeman & Company, New York, NY.
- Strayer, D.L. and D.R. Smith. 2003. A Guide to Sampling Freshwater Mussel Populations. American Fisheries Society, Monograph 8, Bethesda, Maryland. 103 p.
- Welte, N. 2018. A field guide to Pennsylvania's freshwater mussels. Prepared for the Pennsylvania Chapter American Fisheries Society Mussel Identification Workshop. Pennsylvania Fish & Boat Commission Division of Environmental Services, February 9, 2018.
- Westfall, M.J., and M.L. May 2006. Damselflies of North America (Revised Edition). Scientific Publishers, Gainesville, Florida. 502 pp.

4 Noctuid Moth Surveys on Shale Barren Habitats, USACE Raystown Lake, Pennsylvania

Neil Schoppmann, Entomologist

244 Scottholm Terrace, Syracuse, NY 13224



Introduction

This study was conducted at the request of the United States Army Core of Engineers (USACE) to inform updates to Master Plan of the Raystown Lake Reservoir and Recreation Area. My survey efforts focused primarily on the Lepidoptera inhabiting the area's shale barrens, as well as other habitats or plant communities deemed most likely to harbor rare, endangered or threatened species.

Lepidoptera, as a group, are widely variable in their ecologies and flight periods throughout the year. Habitat specialists are often tightly bound to a single plant species or genus, and many moth species fly for no more than a few weeks each growing season. Given these inherent difficulties in their detection, as well as the targeted nature of my study, this survey should not be considered a comprehensive inventory of all Lepidoptera present in Raystown Lake.

Methods

An initial site survey was conducted by Steve Johnson on May 20, 2018 (40°23'56" - 78°02'39") (Figure 4-1), using a 200W Mercury Vapor light. Mr. Johnson monitored the light over the course of one night, and recorded the species of any Lepidoptera that were attracted.

Six trapping sites were selected for systematic sampling during the first site visit in July 2018. Sites were selected based on the presence of plant species or communities deemed likely to host rare or threatened Lepidoptera. Initial site surveying and discussion with the project botanist focused on locating New Jersey tea (*Ceanothus americanus* L.) and roundleaf ragwort (*Pakera obovata* (Muhl. ex Willd.) W.A. Weber & Á. Löve), both of which prefer to grow in well-drained habitats and host several of the rarest Lepidoptera found in Shale barrens. During my visits to Raystown, I did not locate either plant. With input from Raystown Lake personnel, two sites were selected on Upper Corners peninsula (Sites 1 and 2), one on Valley Camp peninsula (Site 3), and three on Hawns peninsula (Sites 4-6). During the first collection visit, one trap was also placed at the Ridenor Overlook (40°25'47" -78 01'10"); this site was abandoned due to concerns that heavy foot traffic in the area created a risk of equipment tampering (Figure 4-1).

Sites 1 (40°22'25", -78°04'53"), 2 (40°22'34", -78°06'37"), and 3 (40°22'33", -78°06'35") were located along the upper boundaries of steep, south-facing shale barren habitats, in areas dominated by mature oaks and hard pines, with an understory of lowbush blueberry (*Vaccinium angustifolium* Aiton). Site 4 (40°24'52", -78°00'45") was located in a ~0.5-ha grassland, surrounded by an upland hardwood forest. Site 5 (40°25'00", -78°00'51") was centered in a dense Virginia pine (*Pinus virginiana* Mill.) thicket. Site 6 (40°25'01", -78°00'55") was located in a dry oak woodland, adjacent to a small clearing (Figure 4-2).

Sampling was conducted at roughly 14-day intervals from July 9 to October 1, 2018. Each sample was conducted on a single night, using one 15W black light bucket trap, run with a photo sensor and a 12V deep cycle battery, at each site. Traps were armed with either Ethyl acetate or Acetone to kill captured insects. The complete catch from each trap was collected the next morning and frozen for storage and subsequent identification.

Sample collection was conducted by Neil Schoppmann, or by Raystown Lake seasonal staff members, Mr. Aiden Nagle and Mr. Hunter Maas. Moth identifications were conducted by Neil Schoppmann, and rare or difficult species were determined with assistance from Dr. David Wagner (University of Connecticut) and Dale Schweitzer. Individuals from the following families were identified to the finest possible taxonomic classification: Apatelodidae, Drepanidae, Erebidae, Geometridae, Lasiocampidae, Limacodidae, Noctuidae, Nolidae, Notodontidae, Saturniidae, Sesiidae, Sphingidae, Thyatiridae, Uraniidae, and Yponomeutidae. Mr. Johnson also included the families Crambidae, Depressariidae, Gelechiidae, Pyralidae, and Tortricidae in his sample. All other Lepidoptera, as well as all other Arthropods collected, were refrozen and returned to the USACE for further sorting.



Figure 4-1. Locations of the eight sites around Raystown Lake, PA, where Lepidoptera were collected during the 2018 field season.



Figure 4-2. Photography of each site selected for repeated surveying at Raystown Lake, PA, in 2018.

Results

Over the remainder of the 2018 season we conducted 44 sampling events and collected 11,397 specimens from the Taxonomic families under consideration. From these, 300 species were positively identified (Appendix VII). During his initial site visit, Mr. Johnson recorded the presence of 79 species (Appendix VIII). In total, 347 unique species were recorded across both sampling efforts; total species captured at each sampling site are presented in Appendix IX.

Discussion

Six species were recorded over the course of the survey which are listed by the Pennsylvania Natural Heritage Program as rare, threatened or endangered in the state:

- Xestia elimata (Guenée) (G4, S2/S3) is found in well-drained pine woodlands and barrens across the eastern United States, and feeds exclusively on hard pines (Wagner et al. 2011).
- Zanclognatha dentata Wagner & McCabe (G3/G4, SNR) feeds on leaf litter and has been reared successfully or collected from a number of different plants. They are found sporadically across the eastern United States (Wagner et al. 2011).
- Virbia laeta (Guérin-Méneville) (G4, S1/S2) feeds on forbs and has a range extending from Nova Scotia to Kentucky (Covell 1984)
- Megalopyge crispata (Packard) (G5, S1) is a woody plant generalist. Its range extends across the southeastern United States, as well as into more northern states, primarily in coastal areas (Wagner 2005)
- Macaria promiscuata (Ferguson) (G4, S1) Feeds on maple and locust and is found in the east central and southeastern United States (Covell 1984).
- Cisthene packardii (Grote) (G5, S1/S3) is a lichen feeder, and has a range encompassing much of the eastern United States (Wagner 2005).

Of the six listed species that were recorded, *X. elimata* and *Z. dentata* are both commonly associated with barrens habitats across their ranges, and specifically in areas dominated by hard pines and other mature, woody plants. *X. elimata* is almost exclusively associated with Pine Barrens and similar habitats, while *Z. dentata* is most loosely associated, but almost always collected in the vicinity of either barrens or bogs (NatureServe 2018). Given the prevalence of mature hard pines and oaks found along the ridgeline throughout the Raystown Lake properties, I expect that both species are able to maintain stable populations in the area. Consideration should be given in the long term to management practices that maintain oakpine woodlands in well-drained soils, and prevent succession to more shade-tolerant species such as maples and hemlocks.

The remaining four listed species that were recorded are all, to some degree, habitat generalists south of Pennsylvania. They range primarily south of PA and in coastal areas farther north, which explains in part their rarity in collections in the state. Mr. Johnson reports increasing collections of *M. crispata* in recent years, which suggests an ongoing range shift to the north (Personal communication, November 2018). This pattern fits with the observations of many regional Lepidopterists in recent decades.

Recommendations

Because my survey efforts started in July, much of the latent Lepidoptera community remains undocumented. This is doubly true when considering the difficulties inherent in collecting nocturnal insects, in general; one-season surveys can document a species turnover of up to 30% if continued into a second field season. Given these circumstances, completing the remainder of my systematic survey in early-May-early-July in a future field season is advisable, and a fully comprehensive survey of the Nocturnal Lepidoptera at Raystown Lake will likely require a second year of sampling.

Many of the rarest Lepidoptera to inhabit shale barrens are diurnal (e.g. *Pyrgus wyandot* Edwards, the Appalachian grizzled skipper, and *Calephelis borealis* Grote and Robinson, the northern metalmark), and would not have been collected using my survey methods. They are also active as adults in the spring to early summer, before I began my work. As these species represent many potentially high-priority conservation targets, any future work should take care to conduct a comprehensive daytime survey for diurnal species, during their peak activity as adults.

My work lacks thorough historical context for species that were once present in the Raystown Lake area of Pennsylvania. This information can be obtained fairly easily, with visits to regional insect collections (ex. the Frost Entomological Museum at Pennsylvania State University). Historical data collection, in addition to a contemporary survey, will create a truly comprehensive picture of the past and current insect populations, and allow the Raystown lake staff to make better informed decisions about their conservation priorities and large scale management practices.

The Lepidoptera community, as currently documented, will require management practices that minimize or eliminate the presence of invasive plant species to remain stable in the long term. Some attention should also be given to maintaining the presence of hard pines around the lake, particularly Virginia pine, and creating areas of exposed, sclerified soil to allow recolonization by early-successional plants such as roundleaf ragwort and New jersey tea. Doing so will improve the condition of the available shale barren habitats and may allow for recolonization by many habitat specialist Lepidoptera which do not appear to be currently present.

References

- Covell Jr, C. V. (1984). *A field guide to the moths of eastern North America*. Houghton Mifflin Co., Boston, MA.
- NatureServe. 2015. NatureServe Explorer: An online encyclopedia of life [web application]. Version 7.1. NatureServe, Arlington, Virginia. Available http://explorer.natureserve.org. (Accessed: November 10, 2018).
- Wagner, D. L. (2005). *Caterpillars of eastern North America: a guide to identification and natural history*. Princeton University Press.
- Wagner, D. L., D. F. Schweitzer, J. B. Sullivan, and R. C. Reardon. (2011). *Owlet Caterpillars of Eastern North America. Princeton University Press.* Princeton, New Jersey.

Appendix I: State Rank Codes and Definitions

- **S1 Critically Imperiled** Critically imperiled in the nation or state because of extreme rarity (often 5 or fewer occurrences) or because of some factor(s) such as very steep declines making it especially vulnerable to extirpation from the state.
- **S2 Imperiled** Imperiled in the nation or state because of rarity due to very restricted range, very few populations (often 20 or fewer), steep declines, or other factors making it very vulnerable to extirpation from the nation or state.
- **Vulnerable** Vulnerable in the nation or state due to a restricted range, relatively few populations (often 80 or fewer), recent and widespread declines, or other factors making it vulnerable to extirpation.
- **S4 Apparently Secure** Uncommon but not rare; some cause for long-term concern due to declines or other factors.
- **Secure** Common, widespread, and abundant in the nation or state.
- **S#S#** Range Rank A numeric range rank (e.g., S2S3 or S1S3) is used to indicate any range of uncertainty about the status of the species or ecosystem.
- **SNR Not Ranked** State conservation status not yet assessed.
- **SU Unknown** Currently unrankable due to lack of information or due to substantially conflicting information about status or trends.
- **SX Presumed Extinct** -Species or community is believed to be extirpated from the nation or state. Not located despite intensive searches of historical sites and other appropriate habitat, and virtually no likelihood that it will be rediscovered.
- SH Possibly Extinct (Historical) -Species or community occurred historically in the nation or state/province, and there is some possibility that it may be rediscovered. Its presence may not have been verified in the past 20-40 years. A species or community could become NH or SH without such a 20-40 year delay if the only known occurrences in a nation or state were destroyed or if it had been extensively and unsuccessfully looked for. The NH or SH rank is reserved for species or communities for which some effort has been made to relocate occurrences, rather than simply using this status for all elements not known from verified extant occurrences.
- **SNA Not Applicable** A conservation status rank is not applicable because the species is not a suitable target for conservation activities.

Appendix II: Plot Datasheets

North-Central Appalachian Acidic Shale Woodland

Site Name/Project: Raystown Lake Shale-barren Survey Date: 9/22/2					
City/County: Huntingdon County			State: Penns	ylvania	Plot#: RLB23_PIVI
Investigators: K	evin Philley, Natha	n Beane			
Latitude/Longit	ude: N 40.39807 W	/ 78.04332			Datum: NAD83
Plot Size/Shape	: Rectangular, 12.5	mx8m			
% Slope: 30		Landform: hills	lope	Aspect: Southw	est
Cowardin	Hydrologic Mod	ifiers			
_X_Upland	Semipermaner	ntly Flooded	Intermitter	ntly Flooded	Salinity/Halinity
Estuarine	Seasonally Floo	oded	Permanent	tly Flooded	Saltwater
Riverine	Saturated		Permanent	tly Flooded tidal	Brackish
Palustrine	Temporarily Fl	ooded	Tidally Floo	oded	Freshwater
Lacustrine					
Surface Geolog	y:			Soil Taxon:	
Soil Texture					
sand	loamy sand	sandy loam	_X_loam	silt loam	silt
clay loam	silty clay	clay	peat	muck	
Soil Drainage					
_X_Rapidly draine	ed	Well drained		Moderately w	ell drained
Somewhat po	orly drained	Poorly draine	ed	Very poorly d	rained
Unvegetated Su	ırface - % by cover	class (see table)			
_02_Bedrock07_Small rocks (2 mm - 10 cm)Wood (>1cm)					
_02_Large rocks (> 10 cm)	Sand (0.1 - 2r	mm)	_03_Litter	
Bare soil		Other:			
Leaf Phenology	of dominant strate	um	Leaf Type of	dominant stratum	
Trees and shrubs		Herbs	Broad-leav	ed	Graminoid
_X_Evergreen		Annual	_X_Needle-leaved		Forb
Cold-deciduo	JS	PerennialMicrophy		llousPteridophyte	
Drought-decid	duous				
Physiognomic C	lass				
Forest	_X_Woodland	Shrubland	Dwarf shru	bland	
Herbaceous	Nonvascular	Sparsely vege	etated		
Strata	Height Class	Cover Class	Diagnostic S	pecies (if known)	
T1 Emergent					
T2 Canopy					
T3 Sub-canopy					
S1 Tall shrub					
S2 Short shrub					
S3 Dwarf shrub					
H Herbaceous					
Grass					
Forb					
Fern					
N Nonvascular					
V Vine/liana					
E Epiphyte					· · · · · · · · · · · · · · · · · · ·

	oject: Raystown Lake Shale-barren Survey	Plot#: RLB23_P
Stratum	Species name	% Cover
T2	Pinus virginiana	40
T2	Quercus montana	12
T1	Pinus virginiana	10
T1	Juniperus virginiana	5
S2	Pinus strobus	2
S2	Quercus rubra	2
S2	Quercus velutina	1
S2	Pinus virginiana	1
S2	Quercus montana	2
S2	Junuiperus virginiana	2
Н	Pinus virginiana	1
Н	Avenella flexuosa	2.5
Н	Verbascum thapsus	1
Н	Trichostema dichotomum	0.5
Н	Symphyotrichum patens	0.5
Н	Ambrosia artemisiifolia	1
Н	Solidago nemoralis	0.25
Н	Penstemon canescens	2
Н	Arabis lyrata	1
Н	Paronychia fastigiata	1
N	Cladonia spp.	5
N	Polytrichum spp.	5

Central Appalachian Circumneutral Barrens

Site Name/Proj	Site Name/Project: Raystown Lake Shale-barren Survey Date: 9/22/2018							
City/County: Huntingdon County			State: Pennsy	/Ivania	Plot #: RLB23_JUVI			
Investigators: K	Investigators: Kevin Philley, Nathan Beane							
Latitude/Longit	tude: N 40.39859 W	/ 78.04409			Datum: NAD83			
Plot Size/Shape	Plot Size/Shape: Rectangular, 12.5mx8m							
% Slope: 35		Landform: hills	lope	Aspect: South				
Cowardin	Hydrologic Mod	ifiers						
_X_Upland	Semipermaner	ntly Flooded	Intermitten	itly Flooded	Salinity/Halinity			
Estuarine	Seasonally Floo	oded	Permanent	ly Flooded	Saltwater			
Riverine	Saturated		Permanent	ly Flooded tidal	Brackish			
Palustrine	Temporarily Fl	ooded	Tidally Floo	ded	Freshwater			
Lacustrine								
Surface Geolog	y:			Soil Taxon:				
Soil Texture								
sand	loamy sand	sandy loam	_X_loam	silt loam	silt			
clay loam	silty clay	clay	peat	muck				
Soil Drainage								
_X_Rapidly drain		Well drained		Moderately v				
Somewhat po		Poorly draine	ed	Very poorly d	rained			
	ırface - % by cover							
_02_Bedrock		0.00		_01_Wood (>1cn	n)			
_01_Large rocks	(> 10 cm)	Sand (0.1 - 2)	mm)	_02_Litter				
Bare soil		Other:						
	of dominant stratu			dominant stratum				
Trees and shrubs		HerbsBroad-leave			Graminoid			
_X_Evergreen		Annual	_X_Needle-leaved		Forb			
Cold-deciduo		Perennial	Microphyllous		Pteridophyte			
Drought-decid								
Physiognomic (
Forest	_X_Woodland	ShrublandDwarf shrubland						
Herbaceous	Nonvascular	Sparsely vege						
Strata	Height Class	Cover Class	Diagnostic Sp	pecies (if known)				
T1 Emergent								
T2 Canopy								
T3 Sub-canopy								
S1 Tall shrub								
S2 Short shrub								
S3 Dwarf shrub								
H Herbaceous		-						
Grass Forb								
1 70.07								
Fern N Nonvascular								
V Vine/liana								
E Epiphyte								

	ject: Raystown Lake Shale-barren Survey	Plot#: RLB23_P
Stratum	Species name	% Cover
T2	Juniperus virginiana	15
T2	Pinus virginiana	5
T2	Quercus montana	8
S2	Quercus montana	2
S2	Carya glabra	1
S2	Quercus rubra	2
52	Robinia pseudoacacia	5
S2	Lonicera maackii	1
Н	Schizachyrium scoparium	10
Н	Avenella flexuosa	8
Н	Pinus virginiana	1
Н	Paronychia fastigiata	1
Н	Carex pensylvanica	12
H	Ailanthus altissima	0.5
H	Solidago nemoralis	1
H	Erechtites hieraciifolius	3
Н	Ebony spleenwort	1
H	Quercus velutina	0.5
Ĥ	Cunila origanoides	1
H	Verbascum thapsus	2
Ĥ	Trichostoma dichotomum	1
Н	Penstemon sp.	2
Н	Ambrosia artemisiifolia	0.5
Н	Polygonatum biflorum	0.5
Н	Juniperus virginiana	0.5
Н	Arabis lyrata	1
Н	Heuchera pubescens	1.5
Н	Fraxinus americana	0.5
H	Ostrya virginiana	0.5
Н	Parthenocissus quinquefolia	2

Central Appalachian Xeric Shale Woodland

Site Name/Proj	Site Name/Project: Raystown Lake Shale-barren Survey Date: 9/22/2018						
City/County: Huntingdon County State: Pennsylvania					Plot #:RLB50QUMO		
Investigators: Kevin Philley, Nathan Beane							
Latitude/Longit	ude: N 40.35554 W	78.14371			Datum: NAD83		
Plot Size/Shape	: Rectangular, 12.5	m x 8m					
% Slope: 45							
Cowardin	Hydrologic Mod	fiers					
_X_Upland	Semipermaner	ntly Flooded	Intermitten	tly Flooded	Salinity/Halinity		
Estuarine	Seasonally Floo	oded	Permanent	ly Flooded	Saltwater		
Riverine	Saturated			ly Flooded tidal	Brackish		
Palustrine	Temporarily Fl	ooded	Tidally Floo	ded	Freshwater		
Lacustrine							
Surface Geology	/ :			Soil Taxon:			
Soil Texture							
sand	loamy sand	sandy loam	_X_loam	silt loam	silt		
clay loam	silty clay	clay	peat	muck			
Soil Drainage							
_X_Rapidly draine		Well drained		Moderately v			
Somewhat po		Poorly draine	ed	Very poorly o	drained		
	ırface - % by cover						
_01_Bedrock				_01_Wood (>1cr	m)		
_01_Large rocks (> 10 cm)	Sand (0.1 - 2r	mm)	_02_Litter			
Bare soil		Other:					
	of dominant stratu			dominant stratur			
Trees and shrubs		Herbs _X_Broad-leaved			Graminoid		
Evergreen		Annual	Needle-leaved		Forb		
_X_Cold-deciduou		Perennial	Microphyllous		Pteridophyte		
Drought-decid							
Physiognomic C							
Forest	_X_Woodland	Shrubland	Dwarf shrul	bland			
Herbaceous	Nonvascular	Sparsely vege					
Strata	Height Class	Cover Class	Diagnostic Sp	pecies (if known)			
T1 Emergent							
T2 Canopy							
T3 Sub-canopy							
S1 Tall shrub							
S2 Short shrub							
S3 Dwarf shrub							
H Herbaceous							
Grass							
Forb							
Fern							
N Nonvascular							
V Vine/liana							
E Epiphyte							

e Name/Fit	ject: Raystown Lake Shale-barren Survey	Plot#: RLB50C
Stratum	Species name	% Cover
T2	Quercus montana	15
T2	Quercus rubra	8
T2	Carya glabra	5
T2	Pinus virginiana	1
S2	Quercus rubra	2
S2	Quercus montana	5
52	Quercus velutina	1
52	Prunus serotina	1
Н	Erechtites hieraciifolius	1
Н	Avenella flexuosa	3
Н	Cunila origanoides	2
Н	Ailanthus altissima	0.5
Н	Trichostema dichotomum	1
H	Hedeoma pulegioides	5
H	Carex pensylvanica	2
Н	Pinus virginiana	0.5
N	Cladonia	5

Appendix III: Shale Barren Classification Summary of Survey Areas

Survey Area	Classification	Area (acres)
RLB_00	Not surveyed	1.1
RLB_01	Central Appalachian Circumneutral Barrens	6.6
RLB_02	Central Appalachian Circumneutral Barrens	27.5
RLB_03	Central Appalachian Circumneutral Barrens	16.5
RLB_04	Central Appalachian Circumneutral Barrens	7.3
RLB_05	Not surveyed	0.4
RLB_06	Not surveyed	1.1
RLB_07	Central Appalachian Circumneutral Barrens	20.4
RLB_07	Central Appalachian Xeric Shale Woodland	0.8
RLB_08	Central Appalachian Circumneutral Barrens	0.5
RLB_09	North-Central Appalachian Acidic Shale Woodland	2.1
RLB_10	North-Central Appalachian Acidic Shale Woodland	0.3
RLB_11	Central Appalachian Circumneutral Barrens	17.4
RLB_12	Not surveyed	0.4
RLB_13	Not surveyed	0.2
RLB_14	North-Central Appalachian Acidic Shale Woodland	2.3
RLB_15	Not surveyed	0.4
RLB_16	North-Central Appalachian Acidic Shale Woodland	0.3
RLB_17	North-Central Appalachian Acidic Shale Woodland	2.2
RLB_18	Non-barren	0.5
RLB_19	North-Central Appalachian Acidic Shale Woodland	2.5
RLB_20	Non-barren	0.3
RLB_21	Non-barren	1.4
RLB_22	Not surveyed	0.6
RLB_23	Central Appalachian Circumneutral Barrens	3.3
RLB_24	Central Appalachian Circumneutral Barrens	5.3
RLB_25	North-Central Appalachian Acidic Shale Woodland	3.3
RLB_26	North-Central Appalachian Acidic Shale Woodland	1.3
RLB_27	Central Appalachian Circumneutral Barrens	7.4
RLB_28	Not surveyed	1.0
RLB_29	North-Central Appalachian Acidic Shale Woodland	1.8
RLB_30	North-Central Appalachian Acidic Shale Woodland	3.0
RLB_31	North-Central Appalachian Acidic Shale Woodland	4.3
RLB_32	Non-barren	1.1
RLB_33	Non-barren	3.1
RLB_34	Non-barren	4.9
RLB_35	North-Central Appalachian Acidic Shale Woodland	1.4
RLB_36	North-Central Appalachian Acidic Shale Woodland	0.5
RLB_37	North-Central Appalachian Acidic Shale Woodland	1.8
RLB_38	Central Appalachian Xeric Shale Woodland	5.6
RLB_39	Central Appalachian Circumneutral Barrens	13.0
RLB_40	Central Appalachian Circumneutral Barrens	5.6
RLB_41	Central Appalachian Xeric Shale Woodland	2.8
RLB_41	Central Appalachian Circumneutral Barrens	1.8

RLB_42	Central Appalachian Circumneutral Barrens	3.7
RLB_43	Central Appalachian Circumneutral Barrens	2.7
RLB_44	North-Central Appalachian Acidic Shale Woodland	1.8
RLB_45	North-Central Appalachian Acidic Shale Woodland	1.8
RLB_46	Not surveyed	1.8
RLB_47	Not surveyed	13.3
RLB_48	Not surveyed	1.3
RLB_49	Not surveyed	2.1
RLB_50	Non-barren	3.6
RLB_50	Central Appalachian Xeric Shale Woodland	0.4
RLB_51	Non-barren	0.5
RLB_52	Non-barren	1.6
RLB_53	Non-barren	1.0
RLB_54	Non-barren	1.4
RLB_55	Non-barren	1.1
RLB_56	North-Central Appalachian Acidic Shale Woodland	3.1
RLB_57	North-Central Appalachian Acidic Shale Woodland	3.9
RLB_57	Central Appalachian Xeric Shale Woodland	0.7
RLB_58	Non-barren	3.8
RLB_59	North-Central Appalachian Acidic Shale Woodland	0.2
RLB_60	North-Central Appalachian Acidic Shale Woodland	4.6
RLB_61	Non-barren	2.1
RLB_62	Non-barren	1.3
RLB_63	Non-barren	1.7
RLB_64	Non-barren	3.8
RLB_65	North-Central Appalachian Acidic Shale Woodland	2.7
RLB_66	Non-barren	1.3
RLB_67	Non-barren	1.5
RLB_68	Non-barren	1.5
RLB_69	Not surveyed	0.9
RLB_70	Not surveyed	0.4
RLB_71	Not surveyed	0.5
RLB_72	North-Central Appalachian Acidic Shale Woodland	0.7
N/A (observed)	North-Central Appalachian Acidic Shale Woodland	2.5
N/A (observed)	North-Central Appalachian Acidic Shale Woodland	1.5
N/A (observed)	North-Central Appalachian Acidic Shale Woodland	1.2

Appendix IV: Breeding Bird Surveys on Raystown Lake, PA, May 16-21, 2018

Introduction

This report presents initial results from breeding bird surveys conducted from May 16-21, 2018 on lands managed by the USACE Baltimore District on Raystown Lake in central Pennsylvania. This effort was conducted while performing botanical surveys on shale barren habitats on the project lands. Personnel from ERDC-EL, Vicksburg, MS, performed all avian surveys. Results can support the North American Bird Conservation Initiative, which includes Partners in Flight (PIF), and is designed to provide the Baltimore District personnel with a list of breeding bird species, diversity, and relative abundance throughout numerous forest and shale barren sites on Raystown Lake. Data collected provides an index of the relative abundance and species diversity of breeding Neotropical migrants¹, some Nearctic migrants², and resident species³. The results of this effort should provide a better understanding of the breeding bird community on Raystown Lake and could also provide a basis for future management decisions that seek to identify important areas and habitats for the protection and conservation of native flora and faunal populations.

Objectives

The main objective of this investigation is to inventory seasonal bird communities on forested and shale barren habitats around the Raystown Lake project areas. Specific objectives include:

- 1) Conduct a preliminary breeding season survey on bird communities in forested and shale barren found on project lands, and
- 2) Identify and document the presence of species listed by Partners in Flight (PIF) as regional species of concern

Partners In Flight

Partners in Flight (PIF) is a voluntary, international coalition of government agencies, conservation groups, academic institutions, private businesses, and everyday citizens dedicated to "keeping common birds common." PIF's goal is to direct resources toward the conservation of birds and their habitats through cooperative efforts in North America and the Neotropics. While PIF's focus applies mainly to the conservation of landbirds, it is intended to compliment similar efforts for other taxa including the North American Waterfowl Management Plan, United States Shorebird Conservation Plan, and North American Waterbird Conservation Plan (Carter et al. 2000).

The foundation of PIF's bird conservation strategy is a series of Bird Conservation Plans. These plans identify species and habitats most in need of conservation, and establish objectives for the bird populations and habitats in physiographic areas (Bird Conservation Regions; BCRs)

¹ Neotropical migrant bird species breed in North America but migrate to wintering areas in Mexico, Central and South America, and the Caribbean Islands.

² Nearctic migrant bird species (also called temperate migrants) reside in North America year-round and typically breed in the northern U.S. and Canada and winter in the southern U.S.

³ Resident species are typically non-migratory bird species that breed and winter within a general geographic area.

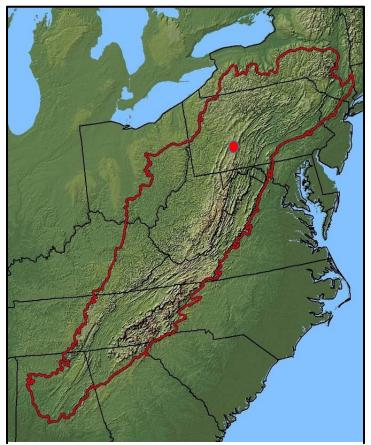
and states. The plans identify the general habitat requirements of priority species at the site-level, and then identify the quantity and quality of habitat required by birds at the landscape scale. These plans are being drafted for each of the BCRs in the contiguous United States. Raystown Lake lies within the Appalachian Mountain Physiographic region (BCR #28), as defined by the North American Bird Conservation Initiative (NABCI) and PIF (http://nabci-us.org/resources/bird-conservation-regions-map/) (PIF 2018).

A PIF Species Prioritization Scheme was developed to determine which species in each region are the most in need of conservation attention (Carter et al. 2000). The scheme ranks each species of North American breeding bird by BCR based upon seven measures of conservation "vulnerability." These factors include; (1) relative abundance (interspecific); (2) size of breeding range; (3) size of non-breeding range; (4) threats to the species on the breeding grounds; (5) threats to the species on the wintering grounds; (6) current known population trends; and (7) relative density (intraspecific) in a given planning unit compared to the maximum reached within its range. While focus is generally on breeding birds, information for all birds, including Neotropical migrants, wintering Nearctic migrants, and resident species are included in the measure of conservation vulnerability. Each species is rated from 1-5 in each category, with 1 indicating the least amount of vulnerability with regard to that parameter, and 5 the most vulnerable. Scores in each category are then summed to produce a composite score ranging from 7-35. Species with relatively high overall scores are considered most in need of conservation attention (although they are often not endangered at present) and need at least to be carefully monitored throughout their ranges. Scores for PIF species are posted on the internet at http://rmbo.org/pifpopestimates/ (Partners in Flight Science Committee 2013).

Study Area

Raystown Lake is a USACE reservoir project located in west-central Huntingdon County, PA, and was completed in 1973. This reservoir receives inflows from Juniata Creek and was created for flood control and recreation purposes. In addition to the open water area of approximately 8,300 acres (3,359 ha), the managed lands around the lake are approximately 29,700 acres (12,019.2 ha). The lake is situated in the Ridge and Valley Providence, a region of alternating ridges underlain by rock strata that have experienced uplift and are resistant to weathering, and valleys underlain by softer sediments, shale and limestone that have weathered to a moderately level surface. Bird surveys documented in this report were performed while conducting rare plant surveys on exposed shale barren habitats around the lake perimeter. Shale barren habitats occur on small rocky south-east to west facing exposures, typically on steep slopes surrounded by mature oak-hickory forests. Woody trees and shrubs found on these barrens typically exhibit stunted or reduced growth patterns compared to forested surroundings. The barrens also lack an organic surface and a soil horizon, which can act as a growth limiting factor for various woody plant species. Tree species found growing in the barrens of consist of eastern red cedar (Juniperus virginiana), Virginia pine (Pinus virginiana), chestnut oak (Quercus montana), northern red oak (Quercus rubra), table-mountain pine (Pinus pungens), and pignut hickory (Carya glabra). Shrubs may include dwarf hackberry (Celtis tenuifolia), bear oak (Quercus ilicifolia), blueridge blueberry (Vaccinium pallidum), black huckleberry (Gaylussacia baccata), and winged sumac (Rhus copallinum). Mature forests

surrounding or adjacent to most of the shale barren areas are mature oak-hickory forests, occasionally intersperse with patches of Virginia pine.



Appendix IV; Figure 1. Location of Raystown Lake in the Appalachian Mountain Bird Conservation Region (BCR #28) in southcentral Pennsylvania.

The Appalachian Mountain BCR #28 is extends from central New York south to northeastern Alabama and northern Georgia (Appendix IV; Figure 1). This region supports a wide-ranging diversity of forests types, including oak-hickory forests, northern hardwoods, high elevation spruce-fir forests and pine forests. Interspersed in this region are mountain grasslands, riparian and wetland communities, glades, cave and carst communities (Appalachian Mountains Joint Venture (AMJV) 2018). Many sensitive and rare bird species are experiencing significant declines including the Bewick's Wren (*Colinus virginianus*), Blue-winged Warbler (*Vermivora cyanoptera*), Cerulean Warbler (*Setophaga cerula*), Golden-winged Warbler (*Vermivora chrysoptera*), and Wood Thrush (*Hylocichla mustelina*), and are found in this region (AMJV 2018).

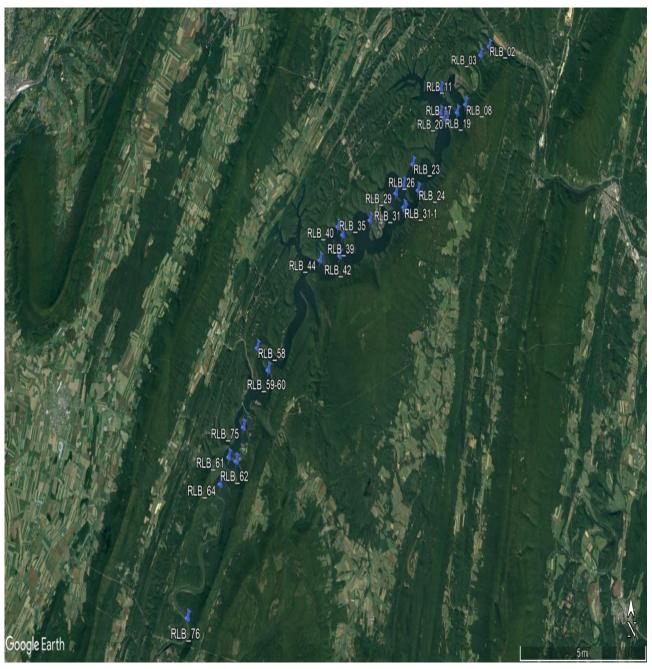
Avian Community Sampling

Establishment of Sampling Points

To provide a preliminary sample of the bird communities on Raystown Lake, areas managed by the USACE were located and point-count stations were established according to Hamel et al. (1986). In May 2018, 26 point-count stations were established in managed areas that represent most shale barren habitats and adjacent forested areas around the reservoir project lands (Figure 2). Sampling stations were occasionally established along roadsides and "off-road" areas within habitat stands. To reduce chances of double-counting individual birds, sampling stations were separated approximately at least 250 m (984 ft.) within habitat types (Hamel et al. 1996).

GPS Data

During May 2018, all established avian point-count stations were located and the positions of each station (Latitude/Longitude; NAD83) were documented using a hand-held global positioning (GPS) unit (Garmin ®E-trex). These data are now available to upload into a geographic information system (GIS) software (e.g., ARCGIS 10.1) for the purposes of graphical presentation, future relocation, and installation planning purposes (Appendix IV; Table 1). Data on the position of each sampling station will allow points to be relocated for any potential future monitoring efforts.



Appendix IV; Figure 2. Location of 26 point-count stations established and surveyed on Raystown Lake, Pennsylvania, May 16-21, 2018.

Appendix IV; Table 1. Established point-count number and coordinates for summer
breeding bird surveys on Raystown Lake, PA, May 16-21, 2018.

	Hords Creek Lake	
Point Count ID	Latitude	Longitude
RLB 02	N 40.44667	W 77.97604
RLB 03	N 40.44313	W 77.98380
RLB 08	N 40.42260	W 77.99865
RLB 09	N 40.41934	W 78.00601
RLB 11	N 40.42860	W 78.01942
RLB 17	N 40.41914	W 78.02015
RLB 19	N 40.41701	W 78.01715
RLB 20	N 40.41670	W 78.01474
RLB 23	N 40.39875	W 78.04468
RLB 24	N 40.38855	W 78.04089
RLB 26	N 40.39057	W 78.05309
RLB 29	N 40.38744	W 78.05948
RLB 31	N 40.38095	W 78.05225
RLB 31-1	N 40.38204	W 78.05306
RLB 35	N 40.37703	W 78.08127
RLB 39	N 40.37152	W 78.10402
RLB 40	N 40.37452	W 78.10772
RLB 42	N 40.36368	W 78.10645
RLB 44	N 40.36196	W 78.12244
RLB 58	N 40.32978	W 78.17245
RLB 59/60	N 40.32206	W 78.16356
RLB 61	N 40.29196	W 78.19324
RLB 62	N 40.29057	W 78.18740
RLB 64	N 40.28290	W 78.19929
RLB 75	N 40.30215	W 78.18233
RLB 76	N 40.23954	W 78.22127

Point-count Surveys

Point-sampling methodology followed Hamel et al. (1996) and consisted of 5-min counts during the 2018 May breeding season. All birds detected by sight or vocalizations were noted on a field data form. Birds detected during the surveys were denoted in 2 time categories (3min, and 3-5-min intervals) (Hamel et al. 1996). Birds were also denoted into 5-m distance intervals, up to ≥100 m; flyovers were noted separately. These distance category designations permit an estimation of detectability that can be used to estimate density and to verify the quality of the count data (Guilfoyle and Fischer 2007). Bird surveys were conducted once during the 2018 breeding season, May 16-21. Bird surveys were conducted while performing shale barren mapping and botanical surveys; therefore, surveys were not constrained during the morning hours as recommended by Hamel et al. (1986). While efforts were done to limit surveys in light rain or windy conditions, some surveys were conducted in non-optimal conditions due to time constraints and other logistic factors required for completion of shale barren survey and mapping efforts. Future bird survey work on Raystown Lake should focus solely on the bird communities. All survey data were entered into the MS Excel program, and all records were checked for accuracy. Data were summed by species groups (Neotropical migrants, Nearctic migrants and resident species, and total species) using Statistical Analysis Software (SAS), version 9.3 (SAS Institute, Inc., Cary, North Carolina 2010).

Results

May Breeding Season

During the May 16-21, breeding season, we detected 403 birds of 63 species at Raystown Lake (Appendix III; Table 2). Thirty-two species were year-round residents, 29 were Neotropical migrants, 2 were Nearctic migrants, and 16 were identified as PIF regional species of concern (RBJV 2013) (Appendix III; Table 2&3).

Common resident species on Raystown Lake include the Tufted Titmouse (Baeolophus bicolor) (26), American Crow (Corvus brachyrhynchos) (20), Chipping Sparrow (Spizella passerina) (19), Northern Cardinal (Cardinalis cardinalis) (19), Pileated Woodpecker (Dryocopus pileatus) (12) and Carolina Wren (Thryothorus Iudovicianus) (12)(Appendix III; Table 2). Common Neotropical migrants detected include the Red-eyed Vireo (Vireo olivaceus) (45), Indigo Bunting (Passerina cyanea) (29), Great-crested Flycatcher (Myiarchus crinitus) (12), Yellow-throated Vireo (Vireo flavifrons)(12) and Blue-gray Gnatcatcher (Polioptila caerula) (10) (Appendix III; Table 2). Although surveys were conducted during the breeding season (e.g., mid-May) several Nearctic species were still present in the area including the Eastern Phoebe (Sayornis phoebe)(1) and Yellow-rumped Warbler (Setophaga coronata)(1). Relatively common PIF Priority Species were detected that have been identified as regional species of concern within the Appalachian Mountain BCR include the Indigo Bunting (29), Yellow-throated Vireo (12), Eastern Towhee (Pipilo eryhrophthalmus)(9), Scarlet Tanager (Piranga olivacea)(7), Wood Thrush (Hylocichla mustelina)(7) and Eastern Wood-pewee (Contopus virens)(5) (Appendix IV; Table 3). Several Neotropical migrants detected breed north of Raystown Lake and were likely late spring migrants on passage to more northern breeding areas including the Black-poll Warbler (Setophaga striata)(3), and Tennessee Warbler (Oreaothlypis peregrina)(2)(Appendix

IV; Table 2). Several PIF Priority species of Highest Priority were detect during the surveys, including the Cerulean Warbler (*Setophaga cerulea*), Wood Thrush and Worm-eating Warbler (*Helmitheros vermivorum*) (Appendix IV; Tables 3 and 4). All birds detected at each point are presented in Appendix IV; Table 4.

Appendix IV; Table 2. Number of detections by species and number of points at which each species was detected during point-count surveys, Raystown Lake, PA, May 16-21, 2018.

Species		Spring 2018						
Indigo Bunting	Species	# Detected	# Points	Species	# Detected	# Points		
Tufted Titmouse 26 16 Tennessee Warbler 2 2 American Crow 20 12 Yellow-billed Cuckoo 2 1 Chipping Sparrow 19 14 Brown Thrasher* 1 1 Northern Cardinal 19 16 Cedar Waxwing 1 1 Pileaded Woodpecker 15 14 Chimney Swift* 1 1 Carolina Wren 12 9 Common Loon 1 1 Great-crested Flycatcher 12 9 Common Vellowthroat 1 1 Yellow-throated Vireo* 12 9 Common Vellowthroat 1 1 American Goldfinch 10 8 Eastern Bluebird 1 1 Blue-grap Gnatcatcher 10 8 Eastern Bluebird 1 1 Eastern Towhee* 9 5 House Wren 1 1 Veeninged Blackbird 8 7 Louisiana Waterthrush* 1 1 Red-bellield Woodpecker	Red-eyed Vireo	45	26	Hairy Woodpecker	2	2		
American Crow 20 12 Yellow-billed Cuckoo 2 1 1 Chipping Sparrow 19 14 Brown Thrasher³ 1 1 1 1 Cedar Waxwing 1 1 1 Pileated Woodpecker 15 14 Chimney Swift³ 1 1 1 1 Common Vellowthroat 1 1 1 Turkey Vulture 1 1 1 Turkey Vultur	Indigo Bunting [§]	29	15	Song Sparrow	2	2		
Chipping Sparrow 19	Tufted Titmouse	26	16	Tennessee Warbler	2	2		
Northern Gardinal 19 16 Cedar Waxwing 1 1 1 Pileated Woodpecker 15 14 Chimney Swift [§] 1 1 1 Carolina Wren 12 9 Common Loon 1 1 1 1 1 1 1 1 1 1 1 1 1 1 1 1 1 1	American Crow	20	12	Yellow-billed Cuckoo	2	1		
Pileated Woodpecker 15 14 Chimney Swift§ 1 1 1 1 Carolina Wren 12 9 Common Loon 1 2 2 2 4 4 4 2 4 4 4 4 4 4 4 4 4 1 1 1 1 1 1 1 1 1 1 1 1 1 2 4 4 4	Chipping Sparrow	19	14	Brown Thrasher§	1	1		
Carolina Wren 12 9 Common Loon 1 1 1 Great-crested Flycatcher 12 11 1 Common Yellow-throated Wireo 12 9 Chestnut-sided Warbler 1 1 1 1 1 1 1 1 1	Northern Cardinal	19	16	Cedar Waxwing	1	1		
Common Yellowthroat	Pileated Woodpecker	15	14	Chimney Swift [§]	1	1		
Yellow-throated Vireo ⁵ 12 9 Chestnut-sided Warbler 1 1 American Goldfinch 10 8 Eastern Bluebird 1 1 Blue-gray Gnatcatcher 10 8 Eastern Phoebe 1 1 1 Eastern Towhee 9 5 House Wren 1 1 1 Verbord 8 7 Louisiana Waterthrush ⁵ 1 1 Red-winged Blackbird 8 4 Magnolia Warbler 1 1 Red-winged Blackbird 8 4 Magnolia Warbler underbrish 1 1 Red-winged Blackbird 8 4 Magnolia Warbler 1 1 Red-winged Blackbird 7 2 Ruby-throated Hummingbird 1 1 Red-bellied Woodpecker 7 7 7 Yellow-rumped Warbler 1 1 Scarter Toroader 7 7 7 Yellow-rumped Warbler 1 1 Mortning Dove 6 5 5 4	Carolina Wren	12	9	Common Loon	1	1		
American Goldfinch 10 8 Eastern Bluebird 1 1 1 Blue-gray Gnatcatcher 10 8 Eastern Phoebe 1 <td< td=""><td>Great-crested Flycatcher</td><td>12</td><td>11</td><td>Common Yellowthroat</td><td>1</td><td>1</td></td<>	Great-crested Flycatcher	12	11	Common Yellowthroat	1	1		
Blue-gray Gnatcatcher 10 8 Eastern Phoebe 1 1 1 1 1 1 1 1 1	Yellow-throated Vireo§	12	9	Chestnut-sided Warbler	1	1		
Eastern Towhee [§] 9 5 House Wren 1 1 1 1 1 1 1 1 1 1 1 1 1 1 1 1 1 1 1	American Goldfinch	10	8	Eastern Bluebird	1	1		
Ovenbird 8 7 Louisiana Waterthrush§ 1 1 Red-winged Blackbird 8 4 Magnolia Warbler 1 1 Cliff Swallow 7 2 Ruby-throated Hummingbird 1 1 Red-bellied Woodpecker 7 5 Turkey Vulture 1 1 1 Scarlet Tanager§ 7 6 Baltimore Oriole 6 5 Total 403	Blue-gray Gnatcatcher	10	8	Eastern Phoebe	1	1		
Red-winged Blackbird S	Eastern Towhee§	9	5	House Wren	1	1		
Cliff Swallow	Ovenbird	8	7	Louisiana Waterthrush§	1	1		
Cliff Swallow	Red-winged Blackbird	8	4	Magnolia Warbler	1	1		
Red-bellied Woodpecker 7		7	2	Ruby-throated Hummingbird	1	1		
Scarlet Tanager S	Red-bellied Woodpecker	7	5	_ =	1	1		
Wood Thrush§ 7 6 Baltimore Oriole 6 5 Mallard 6 1 Total 403 Mourning Dove 6 5 American Redstart 5 4 American Robin 5 5 Eastern Wood-pewee§ 5 5 Fine Warbler 5 5 Fine Warbler 5 4 4 Black-and-white Warbler§ 4 4 4 4 4 Black-and-white Warbler§ 4	•	7		•	1	1		
Baltimore Oriole 6 5 Mallard 6 1 Mourning Dove 6 5 American Redstart 5 4 American Robin 5 5 Eastern Wood-pewee [§] 5 5 Pine Warbler 5 4 Black-and-white Warbler [§] 4 4 Black-and-white Warbler [§] 4 4 Canada Goose 4 2 Common Grackle 4 3 Northern Flicker [§] 4 4 Northern Parula [§] 4 4 Black-capped Chickadee [§] 3 3 Belted Kingfisher 3 3 Blue Jay 3 2 Blackpoll Warbler [§] 3 2 Cerulean Warbler [§] 3 2 Common Raven 3 2 Osprey 3 3 White-breasted Nuthatch 3 3 Worm-eating Warbler [§] 3 3 Yellow	Wood Thrush [§]	7	6					
Mallard 6 1 Total 403 Mourning Dove 6 5 4 American Redstart 5 4 4 American Robin 5 5 5 Eastern Wood-pewee§ 5 5 5 Pine Warbler 5 4 4 Brown-headed Cowbird 4 4 4 Canada Goose 4 2 ¹Neotropical migrants are denoted in italics; Short-distance migrants are underlined. Northern Flicker§ 4	Baltimore Oriole	6						
Mourning Dove American Redstart American Robin Eastern Wood-pewee [§] 5 Fine Warbler Black-and-white Warbler [§] Canada Goose Common Grackle Northern Flicker [§] Black-capped Chickadee [§] Black-capped Chickadee [§] Blue Jay Blue Jay Blue Jay Blue Jay Blackpoll Warbler [§] 3 Cerulean Warbler [§] 3 Common Raven Osprey White-breasted Nuthatch Worm-eating Warbler [§] 3 Yellow Warbler Barn Swallow Eastern Kingbird S 5 4 4 4 A A A A A A A A A A				Total	403			
American Redstart American Robin Eastern Wood-pewee [§] 5 Pine Warbler Black-and-white Warbler [§] Canada Goose Common Grackle Northern Flicker [§] Northern Flicker [§] Black-capped Chickadee [§] Black-capped Chickadee [§] Blue Jay Blue Ja								
American Robin Eastern Wood-pewee [§] 5 5 Pine Warbler Black-and-white Warbler [§] 4 Brown-headed Cowbird Canada Goose Common Grackle Northern Flicker [§] 4 Black-capped Chickadee [§] Blue Jay Blue Jay Blue Jay Blackpoll Warbler [§] 3 2 Cerulean Warbler [§] 3 2 Common Raven Osprey 3 White-breasted Nuthatch Worm-eating Warbler [§] 3 Yellow Warbler Barn Swallow Eastern Kingbird 5 5 5 5 5 7 No Fine Warbler Fine Wa	=							
Eastern Wood-pewee [§] Pine Warbler Black-and-white Warbler [§] Brown-headed Cowbird Canada Goose Common Grackle Northern Flicker [§] A Black-capped Chickadee [§] Blue Jay Blue Jay Blackpoll Warbler [§] Blue Jay Common Raven Osprey A Worm-eating Warbler [§] A Worm-eating Warbler [§] A Worm-eating Warbler Barn Swallow Eastern Kingbird 5 4 4 4 4 4 4 4 4 4 4 4 4			5					
Pine Warbler Black-and-white Warbler [§] Brown-headed Cowbird Canada Goose Common Grackle Northern Flicker [§] Black-capped Chickadee [§] Blue Jay Blue Jay Blackpoll Warbler [§] Common Raven Osprey White-breasted Nuthatch Worm-eating Warbler [§] Barn Swallow Eastern Kingbird S 4 4 4 4 4 4 4 4 4 4 4 4 4 4 4 4 4 4								
Black-and-white Warbler§ Brown-headed Cowbird Canada Goose Common Grackle Northern Flicker§ Northern Parula§ Black-capped Chickadee§ Black-capped Chickadee§ Blue Jay Blackpoll Warbler§ Common Raven Osprey White-breasted Nuthatch Worm-eating Warbler§ Sarn Swallow Eastern Kingbird 4 4 4 4 4 4 4 4 4 4 4 4 4								
Brown-headed Cowbird Canada Goose Common Grackle Northern Flicker§ Northern Parula§ Black-capped Chickadee§ Blue Jay Blue Jay Blackpoll Warbler§ Common Raven Osprey White-breasted Nuthatch Worm-eating Warbler§ Sarn Swallow Eastern Kingbird 4 4 4 4 4 4 4 4 4 4 4 4 4								
Canada Goose Common Grackle Northern Flicker§ Northern Parula§ Black-capped Chickadee§ Blue Jay Blue Jay Blackpoll Warbler§ Common Raven Osprey White-breasted Nuthatch Worm-eating Warbler§ Sarn Swallow Eastern Kingbird A 4 4 4 denoted in italics; Short- distance migrants are underlined. 4 4 4 underlined. Appalachian Mountain BCR Priority Species Priority Species Priority Species		4	4					
Common Grackle Northern Flicker§ Northern Parula§ Black-capped Chickadee§ Blue Jay Blue Jay Blackpoll Warbler§ Common Raven Osprey White-breasted Nuthatch Worm-eating Warbler Barn Swallow Eastern Kingbird 4 4 4 4 4 4 4 4 4 4 4 4 4		4		¹ Neotropical migrants are				
Northern Flicker§ Northern Parula§ Black-capped Chickadee§ Belted Kingfisher Blue Jay Blackpoll Warbler§ Cerulean Warbler§ Common Raven Osprey White-breasted Nuthatch Worm-eating Warbler Barn Swallow Eastern Kingbird distance migrants are underlined. 4 Appalachian Mountain BCR Priority Species Priority Species 3 3 4 Appalachian Mountain BCR Priority Species 3 Appalachian Mountain BCR Priority Species 4 Appalachian Mountain BCR Priority Species		4		_				
Northern Parula§ Black-capped Chickadee§ Blue Jay Blue Jay Blackpoll Warbler§ Cerulean Warbler§ Common Raven Osprey White-breasted Nuthatch Worm-eating Warbler§ Yellow Warbler Barn Swallow Eastern Kingbird A 4 4 4 4 underlined. underlined. underlined. underlined. underlined. underlined. yelloel. Appalachian Mountain BCR Priority Species Priority Species Appalachian Mountain BCR Priority Species S 3 2 2 2 2 2 2 2 2 2 2 2 2 2 2 2 2 2 2	Northern Flicker [§]	4		1				
Black-capped Chickadee§ Belted Kingfisher Blue Jay Blackpoll Warbler§ Cerulean Warbler§ Common Raven Osprey White-breasted Nuthatch Worm-eating Warbler§ Yellow Warbler Blackpoll Warbler Sam Swallow Eastern Kingbird Sam Span Swallow Barn Swallow Eastern Kingbird Sam Span Swallow Barn Swallow Sam Span Swallow Sam Span Swallow Barn S				_				
Belted Kingfisher Blue Jay Blue Jay Blackpoll Warbler§ Cerulean Warbler§ Common Raven Osprey White-breasted Nuthatch Worm-eating Warbler§ 3 3 4 5 6 6 6 6 6 6 6 6 6 6 6 6 6 6 6 6 6 6	_							
Blue Jay 3 2 Priority Species Blackpoll Warbler§ 3 2 Cerulean Warbler§ 3 2 Common Raven 3 2 Osprey 3 3 White-breasted Nuthatch 3 3 Worm-eating Warbler§ 3 3 Yellow Warbler 3 3 Barn Swallow 2 1 Eastern Kingbird 2 2				§ Appalachian Mountain BCR				
Blackpoll Warbler§ 3 2 Cerulean Warbler§ 3 2 Common Raven 3 2 Osprey 3 3 White-breasted Nuthatch 3 3 Worm-eating Warbler§ 3 3 Yellow Warbler 3 3 Barn Swallow 2 1 Eastern Kingbird 2 2	•			1				
Cerulean Warbler§ 3 2 Common Raven 3 2 Osprey 3 3 White-breasted Nuthatch 3 3 Worm-eating Warbler§ 3 3 Yellow Warbler 3 3 Barn Swallow 2 1 Eastern Kingbird 2 2				and the second				
Common Raven 3 2 Osprey 3 3 White-breasted Nuthatch 3 3 Worm-eating Warbler§ 3 3 Yellow Warbler 3 3 Barn Swallow 2 1 Eastern Kingbird 2 2								
Osprey 3 3 White-breasted Nuthatch 3 3 Worm-eating Warbler§ 3 3 Yellow Warbler 3 3 Barn Swallow 2 1 Eastern Kingbird 2 2								
White-breasted Nuthatch 3 Worm-eating Warbler [§] 3 Yellow Warbler 3 Barn Swallow 2 1 Eastern Kingbird 2 2		_						
Worm-eating Warbler [§] 3 3 Yellow Warbler 3 3 Barn Swallow 2 1 Eastern Kingbird 2 2								
Yellow Warbler 3 3 3 Barn Swallow 2 1 Eastern Kingbird 2 2								
Barn Swallow 2 1 Eastern Kingbird 2 2	_							
Eastern Kingbird 2 2		_	_					
	Gray Catbird	2	2					

Appendix IV; Table 3. Partner's in Flight "Priority" Species detected during summer breeding season point-count surveys, Raystown Lake, PA, May 16 – 21, 2018, as scored in the Appalachian Mountain Bird Conservation Region (#28) (Panjabi et al. 2012).

Species	PIF Concern Rank	Number of Detections
Cerulean Warbler	Highest	3
Wood Thrush	Highest	7
Worm-eating Warbler	Highest	3
Chimney Swift	High	1
Louisiana Waterthrush	High	1
Black-and-white Warbler	Moderate	4
Black-capped Chickadee	Moderate	3
Brown Thrasher	Moderate	1
Eastern Towhee	Moderate	9
Eastern Wood-pewee	Moderate	5
Indigo Bunting	Moderate	29
Northern Flicker	Moderate	4
Northern Parula	Moderate	4
Scarlet Tanager	Moderate	7
Yellow-throated Vireo	Moderate	12
Blackpoll Warbler	Low	3

Appendix IV; Table 4. Species and total counts of all birds detected at each point-count station during point-count surveys, Raystown Lake, PA, May 16-28, 2018. Partners in Flight Priority Species detected at each point are in **Bold**.

RLB 02		RLB 03	-	RLB 08		RLB 09	
Species	Count	Species	Count	Species	Count	Species	Count
American Crow	6	American Crow	1	Brown-headed Cowbird	1	American Redstart	2
American Goldfinch	1	American Goldfinch	1	Carolina Wren	1	Blackpoll Warbler	1
Black-and-White Warbler	1	Black-and-White Warbler	1	Chipping Sparrow	1	Chipping Sparrow	1
Blue Jay	1	Blue-gray Gnatcatcher	1	Common Loon	1	Common Raven	1
Brown Thrasher	1	Brown-headed Cowbird	1	Eastern Towhee	1	Indigo Bunting	3
Carolina Wren	2	Carolina Wren	1	Mourning Dove	1	Northern Cardinal	2
Common Grackle	1	Chipping Sparrow	1	Northern Cardinal	1	Pileated Woodpecker	1
Eastern Towhee	2	Eastern Wood-pewee	1	Pileated Woodpecker	1	Red-bellied Woodpecker	3
Eastern Wood-pewee	1	Great-crested Flycatcher	1	Red-eyed Vireo	2	Red-eyed Vireo	1
Great-crested Flycatcher	1	Indigo Bunting	2	Wood Thrush	1	Scarlet Tanager	1
Indigo Bunting	3	Northern Parula	1				
Northern Cardinal	1	Pileated Woodpecker	1				
Ovenbird	1	Red-eyed Vireo	2				
Pileated Woodpecker	2	Scarlet Tanager	1				
Red-eyed Vireo	1	Song Sparrow	1				
Yellow-throated Vireo	1	Wood Thrush	1				
		Yellow-throated Vireo	1				
RLB 11		RLB 17		RLB 19		RLB 20	
Species	Count	Species	Count	Species	Count	Species	Count
American Goldfinch	1	American Crow	2	American Robin	1	American Goldfinch	2
Blue-gray Gnatcatcher	2	American Goldfinch	1	Blue-gray Gnatcatcher	1	American Redstart	1
Brown-headed Cowbird	1	Carolina Wren	1	Hairy Woodpecker	1	Blue-gray Gnatcatcher	1
Carolina Wren	2	Tufted Titmouse	1	Northern Cardinal	1	Carolina Wren	1
Cerulean Warbler	2	Great-crested Flycatcher	1	Northern Parula	1	Common Yellowthroat	1
Chipping Sparrow	2	Red-bellied Woodpecker	1	Pine Warbler	1	Eastern Towhee	3
Cliff Swallow	1	Red-eyed Vireo	1	Pileated Woodpecker	1	Tufted Titmouse	1
Common Raven	2			Red-eyed Vireo	1	Hairy Woodpecker	1
Eastern Kingbird	1					Indigo Bunting	2
Tufted Titmouse	1					Norther Parula	1
Great-crested Flycatcher	2					Ovenbird	1
House Wren	1					Pine Warbler	1
Indigo Bunting	3					Red-eyed Vireo	3
Northern Cardinal	2						

Osprey	1						
Ovenbird	1						
Pileated Woodpecker	1						
Red-eyed Vireo	3						
Red-tailed Hawk	1						
Turkey Vulture	1						
Yellow-billed Cuckoo	2						
RLB 23		RLB 24		RLB 26		RLB 29	
Species	Count	Species	Count	Species	Count	Species	Count
American Robin	1	Baltimore Oriole	1	Blue-gray Gnatcatcher	1	American Robin	1
Black-capped Chickadee	1	Northern Cardinal	1	Eastern Phoebe	1	Baltimore Oriole	1
Chipping Sparrow	2	Northern Flicker	1	Magnolia Warbler	1	Blue-gray Gnatcatcher	1
Common Grackle	2	Ovenbird	1	Mourning Dove	1	Blackpoll Warbler	2
Tufted Titmouse	2	Red-eyed Vireo	2	Northern Cardinal	1	Chipping Sparrow	1
Mourning Dove	2	Wood Thrush	1	Northern Flicker	1	Tufted Titmouse	1
Northern Flicker	1	Yellow-throated Vireo	1	Red-eyed Vireo	3	Indigo Bunting	1
Pine Warbler	2			Scarlet Tanager	1	Northern Cardinal	1
Red-bellied Woodpecker	1			Yellow-rumped Warbler	1	Red-eyed Vireo	2
Red-eyed Vireo	3					Red-winged Blackbird	1
Yellow-throated Vireo	1					Song Sparrow	1
						Yellow Warbler	1
RLB 31		RLB 31-1		RLB 35		RLB 29	
Species	Count	Species	Count	Species	Count	Species	Count
American Crow	1	American Crow	1	Baltimore Oriole	1	American Crow	1
Belted Kingfisher	1	Black-capped Chickadee	1	Chipping Sparrow	2	Black-capped Chickadee	1
Cedar Waxwing	1	Carolina Wren	1	Cliff Swallow	6	Blue Jay	2
Tufted Titmouse	1	Common Grackle	1	Tufted Titmouse	1	Chipping Sparrow	1
Great-crested Flycatcher	1	Chestnut-sided Warbler	1	Mourning Dove	1	Eastern Bluebird	1
Indigo Bunting	1	Tufted Titmouse	3	Red-eyed Vireo	1	Tufted Titmouse	1
Red-eyed Vireo	1	Gray Catbird	1	Red-winged Blackbird	1	Great-crested Flycatcher	1
Yellow-throated Vireo	1	Northern Cardinal	2	Wood Thrush	1	Indigo Bunting	2
		Ovenbird	1	Yellow Warbler	1	Northern Cardinal	1
		Pileated Woodpecker	1			Pileated Woodpecker	1
		Red-bellied Woodpecker	1			Red-eyed Vireo	2
		Red-eyed Vireo	2				
		Red-winged Blackbird	4				
		Scarlet Tanager	1				

		Tennessee Warbler	1				
		Wood Thrush	2				
RLB 40		RLB 42		RLB 44		RLB 58	
Species	Count	Species	Count	Species	Count	Species	Count
American Crow	1	Carolina Wren	1	Indigo Bunting	1	Cerulean Warbler	1
Chipping Sparrow	1	Chipping Sparrow	1	Red-eyed Vireo	2	Eastern Towhee	2
Tufted Titmouse	1	Great-crested Flycatcher	1			Indigo Bunting	1
Indigo Bunting	2	Indigo Bunting	1			Northern Cardinal	1
Ovenbird	1	Northern Cardinal	1			Red-eyed Vireo	1
Pileated Woodpecker	1	Pileated Woodpecker	1				
Red-eyed Vireo	1	Red-eyed Vireo	1				
Worm-eating Warbler	1						
RLB 58/60		RLB 61		RLB 62		RLB 64	
Species	Count	Species	Count	Species	Count	Species	Count
American Crow	1	American Crow	1	American Crow	1	American Crow	3
American Redstart	1	American Goldfinch	1	American Goldfinch	1	Baltimore Oriole	1
American Robin	1	Brown-headed Cowbird	1	Tufted Titmouse	1	Black-and-White Warbler	1
Eastern Wood-pewee	1	Chipping Sparrow	1	Great-crested Flycatcher	1	Belted Kingfisher	1
Tufted Titmouse	2	Tufted Titmouse	3	Northern Cardinal	1	Blue-gray Gnatcatcher	2
Great-crested Flycatcher	1	Indigo Bunting	1	Pileated Woodpecker	1	Canada Goose	3
Northern Cardinal	1	Mallard	6	Red-eyed Vireo	1	Carolina Wren	2
Ovenbird	2	Northern Cardinal	1	Scarlet Tanager	1	Chimney Swift	1
Pine Warbler	1	Red-eyed Vireo	1	White-breasted	1	Eastern Wood-pewee	1
Pileated Woodpecker	1			Nuthatch		Tufted Titmouse	2
Red-eyed Vireo	2					Indigo Bunting	4
Scarlet Tanager	1					Northern Flicker	1
Yellow-throated Vireo	1					Osprey	1
						Pileated Woodpecker	1
						Red-bellied Woodpecker	1
						Red-eyed Vireo	2
						Ruby-throated Hummingbird	1
						Tennessee Warbler	1
						White Breasted Nuthatch	1
						Yellow-throated Vireo	4
RLB 65 RLB 75		RLB 76	1				
Species	Count	Species	Count	Species	Count	1	
Belted Kingfisher	1	American Crow	1	American Goldfinch	2		

Chipping Sparrow	1	Black-and-White Warbler	1	American Redstart	1	
		Chipping Sparrow	1	American Robin	1	
		Eastern Towhee	1	Baltimore Oriole	2	
		Eastern Wood-pewee	1	Barn Swallow	2	
		Tufted Titmouse	2	Blue-gray Gnatcatcher	1	
		Great-crested Flycatcher	1	Canada Goose	1	
		Red-eyed Vireo	1	Chipping Sparrow	3	
		Scarlet Tanager	1	Eastern Kingbird	1	
		White-breasted Nuthatch	1	Tufted Titmouse	2	
		Worm-eating Warbler	1	Great-crested Flycatcher	1	
		Yellow-throated Vireo	1	Gray Catbird	1	
				Indigo Bunting	2	
				Louisiana Waterthrush	1	
				Mourning Dove	1	
				Northern Cardinal	1	
				Northern Parula	1	
				Osprey	1	
				Pileated Woodpecker	1	
				Red-eyed Vireo	3	
				Red-winged Blackbird	2	
				Worm-eating Warbler	1	
				Wood Thrush	1	
				Yellow Warbler	1	

Discussion

The bird surveys summarized in this report represent an initial effort to document the breeding bird communities utilizing mature oak-hickory forests and shale barren habitat on Raystown Lake project lands. This effort is not an exhaustive effort and there are additional habitat types and likely several other PIF Priority species on the project lands that were missed. For example, several species of PIF Priority species of Highest rank, including the Blue-winged Warbler (Virmivora cyanoptera) and the Golden-winged Warbler (Virmivora chrysoptera), typically use open shrub and edge habitats. PIF Priority species that typically occupy open grass and shrub habitats, including the Prairie Warbler (Setophaga discolor), Field Sparrow (Spizella pusilla), Loggerhead Shrike (Lanius Iudovicianus) and Yellow-breasted Chat (Icteria virens), were also missed during these surveys. These habitats, and many other habitats types present on Raystown Lake were not included in this effort because of our emphasis on exposed shale barrens. Moreover, our survey approach did not include nocturnal surveys that may possibly detect other PIF Priority species such as the Whip-poor-will (Antrostomus vociferus), Chuckwill's-widow (Antrostomus carolinensis), and Northern Saw-whet Owl (Aegolius acadicus). Large forested areas, plus river systems and associated riparian habitats are often critical for fall and spring migrants (Gauthreaux and Belser 2005). Long distance migration is a key feature of many North American birds, and suitable stopover habitat is an essential feature required for the conservation of these species (Moore 2000). In addition, large hawk migration events are frequently documented at Hawk Mountain, PA, which is relatively close to Raystown Lake (approximately 174 km (108 mi) east). With the relative close proximity of Hawk Mountain, it is possible that the Raystown Lake area also experiences high abundance of raptors during fall migration. It is recommended that future efforts initiate at least a 3-season (breeding, spring/fall migration seasons), comprehensive (e.g., nocturnal and diurnal) effort to assess the relative abundance and distribution of seasonal bird communities in and around Raystown Lake. These data could inform Baltimore District personnel on the specific habitat types and locations of areas important to seasonal bird communities. Such data could inform management decisions on specific areas to protect and manage for target species as needed. A proactive approach that utilizes a scientifically sound monitoring effort (e.g., Bart et al. 2012; Guilfoyle and Fischer 2007), while incorporating sound management to identify, protect and enhance important bird habitat, may yield benefits to the USACE by providing habitat for rare and sensitive species, reducing likelihood that such species may be listed in the future, and by establishing a foundation for sound conservation management that permits compliance with all state and federal laws, and organizational regulations to protect and conserve seasonal and migratory bird populations.

Appendix IV: References

Appalachian Mountains Joint Venture. 2018. http://www.amjv.org/. Accessed November 2018.

Bart, J., A. Manning, L. Dunn, R. Fischer, and C. Eberly. 2012. Coordinated Bird Monitoring: Technical Recommendations for Military Lands. U.S. Geological Survey Open-File Report 2010-1078, 68 p.

- Carter, M. F., W. C. Hunter, D. N. Pashley, and K. V. Rosenberg. 2000. Setting conservation priorities for landbirds in the United States: The Partners In Flight Approach. Auk 117:541-548.
- Gauthreaux, S. A., Jr., and C. G. Belser. 2005. Radar ornithology and the conservation of migratory birds. USDA Forest Service General Technical Report PSW-GTR-191.
- Guilfoyle, M. P., and R. A. Fischer. 2007. Implementing avian inventory and monitoring efforts on Corps of Engineers project lands. EMRRP Technical Notes Collections (ERDC TN-EMRRP-SI-32), U.S. Army Engineer Research and Development Center, Vicksburg, MS. http://el.erdc.usace.army.mil/emrrp/techtran.html
- Hamel, P. B., W. P. Smith, D. J. Twedt, J. R. Woehr, E. Morris, R. B. Hamilton, and R. J. Cooper. 1996. A land manager's guide to point counts of birds in the Southeast. General Technical Report SO-120. New Orleans: U.S. Department of Agriculture, Forest Service, Southern Research Station, Stoneville, MS.
- Moore, F. R. (Editor). 2000. Stopover ecology of Nearctic-Neotropical landbird migrants: habitat relations and conservation implications. Studies in Avian Biology 20:133.
- North American Bird Conservation Initiative (NABCI). 2018. Bird Conservation Region Map. http://nabci-us.org/resources/bird-conservation-regions-map/. Accessed September 2018.
- Panjabi, A. O. P. J. Blancher, R. Dettmers, and K. V. Rosenberg. Version 2012. Partners in Flight Technical Series No. 3. Rocky Mountain Bird Observatory, http://www.rmbo.org/pubs/downloads/Handbook2012. AMJV Species Assessment: http://amjv.org/wp-content/uploads/2018/09/AMJV-Priority-Species.pdf
- Partners in Flight. 2018. Partners In Flight: Physiographic area plans. http://www.blm.gov/wildlife/pifplans.htm. Accessed September 2018.
- Partners in Flight Science Committee. 2013. Population Estimates Database, Version 2013. http://rmbo.org/pifpopestimates/. Accessed September 2018.
- SAS Institute, Inc. 2010. SAS/Stat v. 9.3 user's guide. SAS Institute, Inc., Cary, North Carolina.

Appendix V: Macroinvertebrate taxa captured downstream, upstream, and within Tributaries of Raystown Lake Project Area, Pennsylvania

STATION	CLASS	ORDER	TAXON	COUNT
DOWNSTREAM				
	Crustacea			
		Amphipoda		
			Gammaridae	9
			Hyallelidae	2
		Isopoda		
			Asellidae	4
	Insecta			
		Coleoptera		
			Curculionidae	1
			Psephenus	14
			Stenelmis	3
		Diptera		
			Atherix	1
			Chironomidae	6
			Stratiomys	1
			Tipula	5
		Ephemeroptera		
			Cinygmula	1
			Ephemera	3
			Ephemerella	22
			Eurylophella	8
			Isonychia	3
			Leucrocuta	3
			Maccaffertium	10
			Penelomax septentrionalis	1
			Stenonema_maccaffertium	23
			Teloganopsis deficiens	1
		Megaloptera		
			Corydalus	2
			Sialis	1
		Odonata		
			Argia	3
			Boyeria vinosa	3
			Calopteryx dimidiata	1
			Enallagma	4
		Plecoptera		
			Acroneuria abnormis	1
			Acroneuria internata	5
			Amphinemura	1

			languaria	1
			Isoperla	1
			Neoperla choctaw	1
			Paragnetina media	1
			Perlesta decipiens	4
			Perlesta ephelida	4
		Trichoptera		
			Cheumatopsyche	1
			Chimarra	5
			Helicopsyche	7
			Hydropsyche	5
			Pycnopsyche	6
			Rhyacophila	4
	Mollusca			
		Bivalvia		
			Bivalvia undet.	1
TRIBUTARIES				
AND NEARBY	Crustacea			
STREAMS		Amphipoda		
			Gammaridae	3
	Insecta			
		Coleoptera		
			Coleoptera (terrestrial).	19
			Elmidae	1
			Narpus	1
			Staphylinidae	1
		Collembola		_
		00.10.11.00.14	Salina	1
		Diptera	- Camila	_
		D.pte.a	Chironomidae	10
			Euparyphus	1
			Simuliidae	3
			Terrestrial Diptera Larva	2
			Tipula	5
		Ephemeroptera	. ipaiu	J
		Lphemeroptera	Amaletus	1
			Baetis	
			Drunella	2
			Epeorus	2
			Ephemera Ephemeralla	1
			Ephemerella Isaanshir	25
			Isonychia	6
			Laurana autai	
			Leucrocuta	1
			Maccaffertium	10

	Siphlonurus	6
	Stenonema	4
Hemiptera		
•	Aquarius	2
	Microvelia	2
Megaloptera		_
	Corydalus	1
	Nigronia	2
	Sialis	1
Neuroptera		
	Coniopterygidae	1
Odonata	, ,,	
	Boyeria grafiana	3
	Calopteryx dimidiata	1
	Calopteryx	3
	maculata/dimidiata	
	Cordulegaster erronea	1
	Stylogomphus albistylus	2
Plecoptera		
	Acroneuria	1
	Acroneuria abnormis	1
	Acroneuria carolinensis	2
	Acroneuria internata	1
	Agnetina	1
	Alloperla usa	2
	Amphinemura	51
	Isoperla	30
	Paragnetina media	2
	Paraleuctra sara	1
	Peltoperla	4
	Perlesta	5
	Perlesta decipiens	1
	Pteronarcys biloba	2
	Pteronarcys proteus	4
	Remenus bilobatus	2
Trichoptera		
	Chimarra	2
	Diplectrona modesta	11
	Dolophilodes distincta	1
	Hydropsyche	3
	Neophylax	2
	Philopotamidae	1
	Plectrocnemia	1
	Dalisaantuanssa	1
	Polycentropus Pycnopsyche	17

			Rhyacophila	4
UPSTREAM			, ,	
	Crustacea			
		Amphipoda		
			Amphipoda	1
			Gammaridae	3
			Hyallelidae	1
		Isopoda	·	
		·	Asellidae	1
	Insecta			
		Coleoptera		
		·	Chrysomelidae (terrestrial)	2
			Dineutus	5
			Peltodytes	3
			Psephenus	4
			Tenebrionidae (terrestrial)	1
		Diptera		
			Chironomidae	8
			Simulium	2
			Tipula	2
		Ephemeroptera		
			Anthopotamus myops	4
			Baetis	2
			Caenis	1
			Drunella	1
			Eurylophella	13
			Isonychia sayi	3
			Leptophlebia	9
			Serratella	1
			Siphlonurus	3
		Hemiptera		
			Corixidae	1
			Ranatra	1
			Trichocorixia	2
		Mecoptera		
			Panorpa insolens	1
			(terrestrial)	
		Megaloptera		
			Nigronia	1
			Sialis	1
		Odonata		
			Calopteryx dimidiata	3
			Dromogomphus	4
			Dromogomphus spinosus	3
			Enallagma	26

1	ı		
		Macromia taeniolata	1
		Ophiogomphus	1
	Plecoptera		
		Acroneuria carolinensis	1
		Acroneuria internata	1
		Clioperla clio	5
		Isoperla	2
		Perlesta decipiens	4
		Perlesta ephelida	21
	Trichoptera		
		Brachycentridae	1
		Hydropsychidae	1
		Pycnopsyche	4
GRAND TOTAL			626

Appendix VI: Site locality, collection, and environmental data for each mussel sampling station, as well as comments noted during field sampling.

FIELD NUMBER: Raystown Lake Upstream (US-1)

STATE: Pennsylvania COUNTY: Bedford WATER BODY: Raystown Branch Juniata River LOCALE: Junction of Six Mile Rd. and Hwy 265

LATITUDE: 40.16221401 LONGITUDE: -78.255157

DATE: 29 Aug 2018

MUSSEL COLLECTORS: Todd Slack, Steven George, Bradley Lewis

LOCATION TIME: 1205-1223 SEARCH TIME (min): 18

GEAR: Pollywog/hand WIDTH (yd): 40

WATER TEMPERATURE (C°): 21.7 SPECIFIC CONDUCTIVITY (mS/cm): 0.536 pH: 7.91 DISSOLVED OXYGEN (mg/L): 8.47 TURBIDITY (NTU): 7.2

VELOCITY RANGE (cm/s): 36-54 DEPTH RANGE (ft): 0.9-2.4

SUBSTRATE TYPE: Boulder/Cobble

COMMENT: Worked mostly Six Mile Run and downstream area of Raystown Branch along RDB.

FIELD NUMBER: Raystown Lake Upstream (US-2)

STATE: Pennsylvania COUNTY: Bedford WATER BODY: Raystown Branch Juniata River

LOCALE: Hwy 265 access at Raystown Brethren Church LATITUDE: 40.19138102 LONGITUDE: -78.25475299

DATE: 29 Aug 2018

MUSSEL COLLECTORS: Todd Slack, Steven George, Bradley Lewis

LOCATION TIME: 1249-1317 SEARCH TIME (min): 28

GEAR: Pollywog/hand WIDTH (yd): 53

WATER TEMPERATURE (C°): 25.4 SPECIFIC CONDUCTIVITY (mS/cm): 0.317 pH: 8.61 DISSOLVED OXYGEN (mg/L): 9.78 TURBIDITY (NTU): 2.6

VELOCITY RANGE (cm/s): 23-56 DEPTH RANGE (ft): 1.8-3.1

SUBSTRATE TYPE: Boulder/Cobble/Sand

COMMENT: RDB just along island with secondary channel; some search time in secondary channel.

FIELD NUMBER: Raystown Lake Upstream (US-3)

STATE: Pennsylvania COUNTY: Bedford WATER BODY: Raystown Branch Juniata River

LOCALE: Warriors Path State Park, N end of access road LATITUDE: 40.204004 LONGITUDE: -78.26629998

DATE: 29 Aug 2018

MUSSEL COLLECTORS: Todd Slack, Steven George, Bradley Lewis

LOCATION TIME: 0951-1016 SEARCH TIME (min): 25

GEAR: Pollywog/hand WIDTH (yd): 48

WATER TEMPERATURE (C°): 24.1 SPECIFIC CONDUCTIVITY (mS/cm): 0.320 pH: 8.27 DISSOLVED OXYGEN (mg/L): 8.21 TURBIDITY (NTU): 2.1

VELOCITY RANGE (cm/s): 0-4 DEPTH RANGE (ft): 1.6-3.0

SUBSTRATE TYPE: Mud/Silt over Rock

COMMENT: Warriors Path State Park Rd., N access at picnic area; RDB slower flow and sediment along near shore; transect halfway across, deep along opposite bank.

FIELD NUMBER: Raystown Lake Upstream 9 (US-4)

STATE: Pennsylvania COUNTY: Bedford WATER BODY: Raystown Branch Juniata River

LOCALE: Warriors Path State Park, S end of access road LATITUDE: 40.20220902 LONGITUDE: -78.26215304

DATE: 29 Aug 2018

MUSSEL COLLECTORS: Todd Slack, Steven George, Bradley Lewis

LOCATION TIME: 0834-0908 SEARCH TIME (min): 34

GEAR: Pollywog/hand WIDTH (yd): 44

WATER TEMPERATURE (C°): 23.6 SPECIFIC CONDUCTIVITY (mS/cm): 0.319 pH: 8.18 DISSOLVED OXYGEN (mg/L): 8.08 TURBIDITY (NTU): 2.6 VELOCITY RANGE (cm/s): 60-101 DEPTH RANGE (ft): 1.0-2.8

SUBSTRATE TYPE: Cobble

COMMENT: RDB on Warriors Path State Park Rd. in Warriors Path State Park; S end of access road, S of

picnic area; flow too fast to safely get full transect data; cobble slippery.

FIELD NUMBER: Raystown Lake Upstream (US-5)

STATE: Pennsylvania COUNTY: Bedford WATER BODY: Raystown Branch Juniata River LOCALE: Warriors Path State Park, Pavilion No. 2

LATITUDE: 40.19697603 LONGITUDE: -78.25188403

DATE: 29 Aug 2018

MUSSEL COLLECTORS: Todd Slack, Steven George, Bradley Lewis

LOCATION TIME: 1042-1110 SEARCH TIME (min): 28

GEAR: Pollywog/hand WIDTH (yd): 57

WATER TEMPERATURE (C°): 24.7 SPECIFIC CONDUCTIVITY (mS/cm): 0.316 pH: 8.51 DISSOLVED OXYGEN (mg/L): 8.65 TURBIDITY (NTU): 2.0

VELOCITY RANGE (cm/s): 26-52 DEPTH RANGE (ft): 2.4-3.1 SUBSTRATE TYPE: Sand/Silt over Rock/Gravel/Boulder/Cobble

COMMENT: RDB from access point upstream of braided channel (island); good flow near shore area

from braided island downstream to access point.

FIELD NUMBER: Raystown Lake Downstream (D-6) STATE: Pennsylvania COUNTY: Huntingdon WATER BODY: Raystown Branch Juniata River

LOCALE: 700 ft downstream of hydroelectric station outflow, adjacent to Raystown Lake fishing access

LATITUDE: 40.432865 LONGITUDE: -78.000078

DATE: 28 Aug 2018

MUSSEL COLLECTORS: Todd Slack, Steven George, Bradley Lewis

LOCATION TIME: 0910-0950 SEARCH TIME (min): 40

GEAR: Pollywog/hand WIDTH (yd): 58

WATER TEMPERATURE (C°): 23.8 SPECIFIC CONDUCTIVITY (mS/cm): 0.198

pH: 7.37 DISSOLVED OXYGEN (mg/L): 4.54 TURBIDITY (NTU): 0.2 VELOCITY RANGE (cm/s): 0-78 DEPTH RANGE (ft): 1-3.2

SUBSTRATE TYPE: Rock/Cobble/Sand

COMMENT: Worked LDB and areas adjacent to mid channel island

FIELD NUMBER: Raystown Lake Downstream (D-7) STATE: Pennsylvania COUNTY: Huntingdon WATER BODY: Raystown Branch Juniata River

LOCALE: Corbin Island Campground

LATITUDE: 40.42899599 LONGITUDE: -77.99180598

DATE: 28 Aug 2018

MUSSEL COLLECTORS: Todd Slack, Steven George, Bradley Lewis

LOCATION TIME: 1024-1057 SEARCH TIME (min): 33

GEAR: Pollywog/hand WIDTH (yd): 39

WATER TEMPERATURE (C°): 23.9 SPECIFIC CONDUCTIVITY (mS/cm): 0.188 pH: 7.37 DISSOLVED OXYGEN (mg/L): 6.94 TURBIDITY (NTU): 0.2

VELOCITY RANGE (cm/s): 0-51 DEPTH RANGE (ft): 2.5-2.9

SUBSTRATE TYPE: Big Cobble/Sand

COMMENT: Worked along LDB braided channel and cut between two islands

FIELD NUMBER: Raystown Lake Downstream (D-8)
STATE: Pennsylvania COUNTY: Huntingdon
WATER BODY: Raystown Branch Juniata River

LOCALE: Access off Point Rd. 0.44 miles NW of junction of Katherine Lane and Point Rd.

LATITUDE: 40.44107004 LONGITUDE: -77.99409801

DATE: 28 Aug 2018

MUSSEL COLLECTORS: Todd Slack, Steven George, Bradley Lewis

LOCATION TIME: 1205-1227 SEARCH TIME (min): 22

GEAR: Pollywog/hand WIDTH (yd): 86

WATER TEMPERATURE (C°): 25.4 SPECIFIC CONDUCTIVITY (mS/cm): 0.185 pH: 7.59 DISSOLVED OXYGEN (mg/L): 7.78 TURBIDITY (NTU): 0.1

VELOCITY RANGE (cm/s): 6-28 DEPTH RANGE (ft): 2.8-4.9

SUBSTRATE TYPE: Cobble/Bedrock

COMMENT: Access along LDB at roadside pull-off

FIELD NUMBER: Raystown Lake Downstream (D-9) STATE: Pennsylvania COUNTY: Huntingdon WATER BODY: Raystown Branch Juniata River

LOCALE: Upper access for Riverside Nature Trail, designated parking access off Point Rd.

LATITUDE: 40.43911999 LONGITUDE: -77.98181199

DATE: 28 Aug 2018

MUSSEL COLLECTORS: Todd Slack, Steven George, Bradley Lewis

LOCATION TIME: 1301-1328 SEARCH TIME (min): 27

GEAR: Pollywog/hand WIDTH (yd): 77

WATER TEMPERATURE (C°): 25.4 SPECIFIC CONDUCTIVITY (mS/cm): 0.187 pH: 7.63 DISSOLVED OXYGEN (mg/L): 7.91 TURBIDITY (NTU): 0.3

VELOCITY RANGE (cm/s): 21-46 DEPTH RANGE (ft): 1.9-2.8

SUBSTRATE TYPE: Cobble

COMMENT: Worked along LDB adjacent to and downstream of old boat ramp

FIELD NUMBER: Raystown Lake Downstream (D-10) STATE: Pennsylvania COUNTY: Huntingdon

WATER BODY: Raystown Branch Juniata River

LOCALE: Upstream of Campground along Riverside trail LATITUDE: 40.43972801 LONGITUDE: -77.97367701

DATE: 28 Aug 2018

MUSSEL COLLECTORS: Todd Slack, Steven George, Bradley Lewis

LOCATION TIME: 1354-1412 SEARCH TIME (min): 18

GEAR: Pollywog/hand WIDTH (yd): 58

WATER TEMPERATURE (C°): 26.5 SPECIFIC CONDUCTIVITY (mS/cm): 0.186 pH: 7.72 DISSOLVED OXYGEN (mg/L): 8.22 TURBIDITY (NTU): 0.3

VELOCITY RANGE (cm/s): 34-67 DEPTH RANGE (ft): 2.0-2.8 SUBSTRATE TYPE: Cobble/Boulder/Cobble mixed with Gravel

COMMENT: Worked along LDB 0.05 miles upstream of Raystown Branch Campground

FIELD NUMBER: Raystown Lake Downstream (D-11) STATE: Pennsylvania COUNTY: Huntingdon WATER BODY: Raystown Branch Juniata River LOCALE: Ripplin Rd. junction with Point Rd.

LATITUDE: 40.45147701 LONGITUDE: -77.98574503

DATE: 28 Aug 2018

MUSSEL COLLECTORS: Todd Slack, Steven George, Bradley Lewis

LOCATION TIME: 1434-1501 SEARCH TIME (min): 27

GEAR: Pollywog/hand WIDTH (yd): 62

WATER TEMPERATURE (C°): 25.9 SPECIFIC CONDUCTIVITY (mS/cm): 0.186 pH: 7.65 DISSOLVED OXYGEN (mg/L): 8.17 TURBIDITY (NTU): 0.3

VELOCITY RANGE (cm/s): 34-67 DEPTH RANGE (ft): 2.0-2.8

SUBSTRATE TYPE: Cobble/Bedrock

COMMENT: Access along LDB at junction of Ripplin Rd. with Point Rd. (River Rd.)

FIELD NUMBER: Raystown Lake Downstream (D-12) STATE: Pennsylvania COUNTY: Huntingdon WATER BODY: Raystown Branch Juniata River

LOCALE: Corbin Rd. (T428) crossing, Corbin Bridge No. 2 LATITUDE: 40.45447103 LONGITUDE: -77.98271203

DATE: 28 Aug 2018

MUSSEL COLLECTORS: Todd Slack, Steven George, Bradley Lewis

LOCATION TIME: 1526-1545 SEARCH TIME (min): 19

GEAR: Pollywog/hand WIDTH (yd): 64

WATER TEMPERATURE (C°): 26.4 SPECIFIC CONDUCTIVITY (mS/cm): 0.186 pH: 7.66 DISSOLVED OXYGEN (mg/L): 7.96 TURBIDITY (NTU): 0.1

VELOCITY RANGE (cm/s): 22-40 DEPTH RANGE (ft): 2.1-5.0

SUBSTRATE TYPE: Cobble/Boulder

COMMENT: RDB at Corbin Rd. (T428) crossing Corbin Bridge No. 2

FIELD NUMBER: Raystown Lake Downstream (D-13) STATE: Pennsylvania COUNTY: Huntingdon WATER BODY: Raystown Branch Juniata River

LOCALE: Raystown Branch Boat Launch

LATITUDE: 40.45555204 LONGITUDE: -77.97736103

DATE: 28 Aug 2018

MUSSEL COLLECTORS: Todd Slack, Steven George, Bradley Lewis

LOCATION TIME: 1603-1622 SEARCH TIME (min): 19

GEAR: Pollywog/hand WIDTH (yd): 93

WATER TEMPERATURE (C°): 27.2 SPECIFIC CONDUCTIVITY (mS/cm): 0.187 pH: 7.94 DISSOLVED OXYGEN (mg/L): 8.57 TURBIDITY (NTU): 0.2

COMMENT: No transect data (too wide). LDB at Raystown Branch boat launch at junction of Point Rd.

and River Rd.; upstream of confluence of Raystown Branch and Juniata River.

Appendix VII: List of all species recorded by N. Schoppmann during the 2018 field season at

Apatelodidae	Hypena palparia
Apatelodes torrefacta	Hypena scabra
Bombycidae	Hyperstrotia spp.
Olceclostera angelica	Hypoprepia fucosa
Drepanidae	Hypoprepia miniata
Drepana arcuata	Hypsoropha hormos
Oreta rosea	Idia aemula/concisa
Erebidae	Idia americalis
Allotria elonympha	Idia dimenuendis
Apantesis vittata	Idia lubricalis
Bleptina caradrinalis	Idia majoralis
Caenurgina crassiuscula	Idia rotundalis
Caenurgina erechtea	Idia scobialis
Catocala amica	Isogona tenuis
Catocala antinympha	Lascoria ambigualis
Catocala epione	Ledaea perditalis
Catocala ilia	Macrochilo litophora
Catocala lineella	Mocis texana
Catocala neogama	Palthis angulalis
Catocala obscura	Palthis asopialis
Catocala retecta	Pangrapta decoralis
Catocala ultronia	Panopoda carneicosta
Celiptera frustulum	Panopoda rufimargo
Chytolita morbidalis	Phalaenophana pyramusali
Cisseps fulvicollis	Phalaenostola larentioides
Cisthene packardii	Pyrrharctia isabella
Clemensia albata	Redectis vitrea
Crambidia pallida	Renia adspergillus
Crambidia uniformis	Renia discoloralis
Cycnia oregonensis	Renia factiosalis
Cycnia tenera	Renia flavipunctalis
Drasteria grandirena	Scoleocampa liburna
Euparthenos nubilis	Spargaloma sexpunctata
Grammia parthenice	Spiloloma lunilinea
Halysidota tessellaris	Spilosoma congrua
Haploa clymene	Spilosoma virginica
Hypena abalienalis	Tetanolita floridana
Hypena baltimoralis	-
Hypena deceptalis	Virbia ferruginosa
	Virbia laeta

Hypena edictalis

Hypena humuli

Virbia opella

Zale bethunei
Zale horrida
Zale lunata
Zale metatoides
Zanclognatha cruralis
Zanclognatha dentata
Zanclognatha protumnusalis

Eutellidae

Marathyssa inficita Paectes oculatrix

Geometridae

Aethalura intertexta
Anavitrinella pampinaria
Antepione thisoaria
Besma endopriaria
Besma quercivoraria
Biston betularia
Campaea perlata
Caripeta piniata

Chlorochlamys chloroleucaria

Coryphista meadii

Costaconvexa centrostrigaria

Cyclophora packardi Cyclophora pendulinaria Digrammia continuata Digrammia ocellinata Dyspteris abortivaria Epimecis hortaria Epirrhoe alternata Eubaphe mendica Euchlaena amoenaria Eulithis diversilineata Euphyia intermediata Eusarca confusaria Eutrapela clemataria Hypagyrtis piniata Hypagyrtis unipuncta Idaea demissaria Idaea dimidiata Idaea obfusaria Iridposis larvaria Iridopsis vellivolata

Macaria aemultaria

Macaria bicolorata
Macaria bisignata
Macaria granitata
Macaria minorata
Macaria notata
Macaria promiscuata
Melilla xanthometata
Nematocampa resistaria
Nemoria histriaris

Nemoria bistriaris
Pasiphila rectangulata
Patalene olyzonaria
Pero anceltaria
Plagodis alcoolaria
Plagodis fervidaria
Plagodis phlogosaria
Pleuroprucha insulsaria
Prochoerodes lineola
Protitame virginalis
Protoboarmia porcelaria
Rhumaptera prunivorata
Scopula inductata

Scopula limboundata
Selenia kentaria
Speranza pustularia
Tetracis crocallata
Timandra amaturaria
Trichodezia albovittata
Xanthotype urticaria
Xanthorhoe ferrugata
Glenoides texanaria

Lasiocampidae

Malacosoma americana

Tolype laricis Tolype velleda Limacodidae

Adoneta spinuloides Apoda biguttata Apoda y-inversum Euclea delphinii Isa textula

Lithacodes fasciola Parasa chloris Parasa indetermina Prolimacodes badia Tortricidia flexuosa

Lymantriidae

Dasichyra basiflava Lymantria dispar Orgyia leucostigma

Megalopygidae

Megalopyge crispata

Noctuidae

Abagrotis alternata
Abagrotis anchocelioides

Abagrotis unchoceilo
Abagrotis cupida
Acronicta americana
Acronicta connecta
Acronicta dactylina
Acronicta falcula
Acronicta fragilis
Acronicta hasta
Acronicta interrupta
Acronicta lithospila
Acronicta modica

Agnorisma badinodis Agriopodes fallax Agrotis gladaria Agrotis ipsilon

Amphipoea americana

Anathix ralla

Anterastria teratophora Argyrostrotis anilis Athetis tarda

Balsa labecula

Callopistria mollisima Calophasia lunula Cerma cerintha Chytonix palliatricula

Cirrhophanus triangulifer

Condica vecors Condica videns

Cucullia convexipennis Elaphria alapallida Elaphria chalcedonia Elaphria festivoides Elaphria grata Elaphria versicolor Eudryas grata Euplexia benesimilis Euxoa bostoniensis

Euxoa redimicula Eucoa messoria

Feltia herilis

Feltia geniculata Feltia jaculifera

Feltia subgothica/tricosa

Galgula partita
Helicoverpa zea
Homorthodes lindseyi
Lacinipolia implicata
Lacinipolia renigera
Lacinipolia teligera
Leucania inermis

Leucania phragmatidicola Leucania pseudargyria

Leucania ursula

Leuconycta diphteroides
Marimatha nigrofimbria
Melanchra adjuncta
Mythimna unipuncta
Nephelodes minians
Noctua pronuba
Ochropleura implecta
Ogdoconta cinereola
Orthodes cynica
Orthodes detracta

Ozarba aeria

Panthea acronyctoides

Orthodes majuscula

Panthea furcilla
Papaipema rutila
Parallelia bistriaris
Peridroma saucia

Phlogophora periculosa Phosphila turbulenta

Polygrammate hebraeicum Ponometia erastrioides Protodeltote muscosula Protolampra brunneicollis

Proxenus miranda

Pseudeustrotia carneola

Pseudohermonassa bicarnea

Pseudorthodes vecors

Rachiplusia ou

Raphia frater

Rivula propinqualis

Sideridis congermana

Spaelotis clandestina

Spodoptera frugiperda

Spodoptera ornithogalli

Striacosta albicosta

Sunira bicolorago

Tricholita signata

Xestia badicollis

Xestia c-nigrum/dolosa

Xestia elimata

Xestia normanianus

Xestia smithii

Nolidae

Baileya australis

Baileya opthalmica

Nola cilicoides

Notodontidae

Dasylophia anguina

Gluphisia septentrionis

Heterocampa biundata

Heterocampa guttivita

Heterocampa obliqua

Hyperaeschra georgica

Lochmaeus bilineata

Lochmeaus manteo

Macrurocampa marthesia

Nadata gibbosa

Nerice bidentata

Notodonta scitipennis

Oligocentria lignicolor

Peridea angulosa

Phoesia rimosa

Saturniidae

Actias luna

Anisota virginiensis

Anisota senatoria

Antheraea polyphemus

Automeris io

Dryocampa rubicunda

Eacles imperialis

Sesiidae

Synanthedon scitula

Sphingidae

Amorpha juglandis

Ceratomia amyntor

Ceratomia catalpae

Lapara bombycoides

Lapara coniferarum

Darapsa choerilus

Darapsa myron

Hyles lineata

Paonias excaecata

Paratrea plebeja

Thyatiridae

Pseudothyatira cymatophoroides

Uraniidae

Calledapteryx dryopterata

Yponomeutidae

Atteva aurea

Appendix VIII: List of all Lepidoptera collected by Mr. Johnson at Raystown Lake during his preliminary visit in the 2018 field season, sorted by family.

Cram	bi	d	а	e

Palpita magniferalis

Depressariidae

Antaeotricha humilis

Antaeotricha leucillana

Semioscopis packardella

Drepanidae

Drepana arcuata

Erebidae

Hypena palparia

Palthis angulalis

Parallelia bistriaris

Phalaenophana paramusalis

Zale horrida

Zale metatoides

Zale minerea

Gelechiidae

Dichomeris georgiella

Geometridae

Anavitrinella pampinaria

Besma quercivoraria

Biston betularia

Caripeta piniata

Coryphista meadii

Epimecis hortaria

Eufidonia notataria

Hydrelia inornata

Iridopsis larvaria

Lambdina pellucidaria

Lomographa vestaliata

Macaria continuata

Macaria minorata

Melanolophia canadaria

Mesoleuca ruficillata

Metarranthis angularia

Metarranthis obfirmaria

Nemoria bistriaria

Pero ancetaria

Pero morrisonaria

Phaeoura quernaria

Plagodis alcoolaria

Plagodis phlogosaria

Tetracis crocallata

Limacodidae

Tortricidia testacea

Noctuidae

Acronicta fallax

Acronicta lobeliae

Acronicta vinnula

Athetis tarda

Charadra deridens

Chytonix palliatricula

Crocigrapha normani

Elaphria alapallida

Elaphria georgei

Elaphria versicolor

Homorthodes lindseyi

Lacinipolia anguina

Morrisonia confusa

Morrisonia latex

Panthea furcilla

Ponometia erastrioides

Raphia frater

Ulolonche culea

Nolidae

Meganola phylla

Notodontidae

Clostera inclusa

Ellida caniplaga

Heterocampa biundata

Pyralidae

Desmia funeralis

Diacme adipaloides

Saturniidae

Actias luna

Dryocampa rubicunda

Sphingidae

Darapsa myron

Lapara coniferarum

Tortricidae

Acleris cervinana

Amorbia humerosana

Argyrotaenia mariana

Argyrotaenia velutinana

Clepsis peritana Ecdytolopha insiticiana Phaecasiophora confixana Proteoteras aesculana Pseudexentera costomaculana Retinia virginiana

Uraniidae

Callizzia amorata

Yponomeutidae

Atteva aurea

Appendix IX: Total Number of all Lepidoptera Species Captured at each Sampling Station during the Moth Sampling Period, July 18 – October 1, 2018, Raystown Lake, Pennsylvania, Sorted by Family.

Location	Ridenor	Site 1	Site 2	Site 3	Site 5	Site 6	Site 1	Site 2	Site 4	Site 6	Site 3	Site 5	Site 1	Site 2	Site 3	Site 4	Site 5	Site 6	Site 1	Site 2	Site 3	Site 4	Site 5	Site 6	Hawns	Site 4	Site 1	Site 2	Site 3	Site 4	Site 5	Site 6	Site 1	Site 2	Site 3	Site 4	Site 5	Site 6	Site 1	Site 2	Site 3	Site 4	Site 5	Site 6	species
Date	10-Jul-18	10-Jul-18	10-Jul-18	10-Jul-18	10-Jul-18	10-Jul-18	20-Jul-18	20-Jul-18	20-Jul-18	20-Jul-18	21-Jul-18	21-Jul-18	5-Aug-18	5-Aug-18	5-Aug-18	5-Aug-18	5-Aug-18	5-Aug-18	16-Aug-18	16-Aug-18	16-Aug-18	16-Aug-18	16-Aug-18	16-Aug-18	21-Aug-18	21-Aug-18	2-Sep-18	2-Sep-18	2-Sep-18	2-Sep-18	Z-Sep-18	2-Sep-18	16-Sep-18	16-Sep-18	16-Sep-18	16-Sep-18	16-Sep-18	16-Sep-18	1-0ct-18	1-0ct-18	1-0ct-18	1-Oct-18	1-0ct-18	1-0ct-18	Totals by
A patelo didae	_					_		_	-	_	-													_				_	_	_			_	_	_	_								ш	\vdash
A patelo des torrefacta	3	Н	1			₩							Н										-	\dashv						+	+	+	+	+	+	\dashv	_							\vdash	4
Bombycidae								╁	+								т						\exists							_	\dashv	T	T	\top	╅	\dashv									
Olce clostera angelica	13		5		2			3	3		3																				\neg				T	\neg									26
						Т	T																T								Ť	T	T	T	T							П			
Drepanidae								Ĺ																																					
Drepana arcuata																								1																					1
Oreta rosea		3		1			1	1		1	1 1				1			1					1				1		2	1		4					1								19
									-				Ш			_							_							_	_	4	4	4	4	_									<u> </u>
Erebidae	L .									_	_					_				<u> </u>			_	_	_			_		_	4	4	4	4	_	4					<u> </u>			ш	
Allo tria elo nympha	3	Ш		1		_			1				Ш		1	1			_	5	1			_1				1	_	_	-	_	_	_	1	-					1			ш	17
Apantesis vittata					_			_	_	_								1		1									_	_	_			_	4	4					_	_			2
Bleptina caradrinalis		14	7	9	1	7	3		_	_	<u> </u>		16		1	1			24	4	6		_	_	2	2	1		_	_	_	_	4	_		_						_		ш	136
Caenurgina crassiuscula		3											Ш																							_									3
Caenurgina erechtea	1	2					2	!	2				Ш			1			2	1					1		5									_									17
Cato cala amica													Ш		4																				4	_									4
Cato cala antinympha													Ш																				3												3
Cato cala epio ne	1														1																														2
Cato cala ilia	1			1			1	1	1				2		2	1			1	1						2		2			\perp			1											16
Cato cala lineella													1					1																		_									2
Cato cala neo gama															1				2	4														2	4				2						15
Cato cala obscura																																	1												1
Cato cala retecta																																		1											1
Cato cala sp.																													2																2
Cato cala ultronia	1												1		4		1	5	1	1	1										\Box														15
Celiptera frustulum																			1					2	1						1														5
Chytolita morbidalis		4		1																															T										5
Cisseps fulvicollis																											2						1												3
Cisthene packardii										Ī	Ī								7	3	4		2	2	4			1		1	2	3				T						Î			29
Clemensia albata							Î		П				1		6			2	5	18	19		4	5				1			1					T						Î			62
Crambidia pallida			2	1			3		11		1		4		15	12	1		2	1	2	3	2		2	2	1	1		İ	T	1	T			一									80
Crambidia uniformis											1		1		8	2		1		3	2						1	6	3			1				\neg									29
Cycnia o regonensis	1							1	1	Ť.	İ		1				П		1				T						\neg	\neg	T	T	T	T	寸	寸									3
Cycnia tenera		П		Ì			i	1	1	Î	İ				2			Î												T	Ť				T	ヿ						Ī	Î		3
Drasteria grandirena			3						Ť				П		_																\dashv	\dashv	\top		7	\dashv									3
Euparthenos nubilis			Ť	1		2					1		1					1		3			\neg	1						\rightarrow	\dashv	\top	\top		\neg	\dashv									10
Grammia parthenice				T.		Ī			1		<u>т</u>							T.	1				\neg	-1			1	5	5		2	2	\dashv		7	\dashv									17
Halysido ta tessellaris	181	15	60	23	33	122	9	8	24	2	41		ш		6		Ħ	1			2		\dashv				Ė	-	-	\rightarrow	Ť	Ť	\forall	7	7	\dashv					Ì				527
Haploa clymene	1		- 50	23	- 33		1				1		М		Ť		H	<u> </u>					7							\rightarrow	\dashv	7	7	+	7	7									3
Hypena abalienalis		Н	_			1	1		_		Η.		Ш	-									-				\vdash			\rightarrow	\dashv	-	\dashv	\dashv	\dashv	\dashv									1
Hypena baltimoralis			2			<u> </u>			1														-							-	1	\dashv	\dashv	+	\dashv	\dashv									4
Hypena deceptalis		H		1		-		1	+-'				Н				H						-							+	-	+	+	+	+	\dashv	-								1
Hypena edictalis		H	1	-			1	-	1				Н			_	1	1	-				-						-	-	+	+	+	+	+	+									4
rryperia edictalis	_				1	1			4	_																										_									-+

Location	Ridenor	Site 1	Site 2	Site 3	Site 5	Site 6	Site 1	Site 2	Site 4	Site 6	Site 3	Site 5	Site 1	Site 3	Site 4	Site 5	Site 6	Site 1	Site 2	Site 3	Site 4	Site 5	Site 6	Hawns	Site 4	Site 1	Site 2	Site 3	Site 4	Site 5	Site 6	Site 1	Site 2	Site 3	Site 4	Site 5	Site 6	Site 1	Site 2	Site 3	Site 4	Site 5	Site 6	species
Date	10-Jul-18	10-Jul-18	10-Jul-18	10-Jul-18	10-Jul-18	10-Jul-18	20-Jul-18	20-Jul-18	20-Jul-18	20-Jul-18	21-Jul-18	21-Jul-18	5-Aug-18	5-Aug-18	5-Aug-18	5-Aug-18	5-Aug-18	16-Aug-18	16-Aug-18	16-Aug-18	16-Aug-18	16-Aug-18	16-Aug-18	21-Aug-18	21-Aug-18	2-Sep-18	2-Sep-18	2-Sep-18	2-Sep-18	2-Sep-18	2-Sep-18	16-Sep-18	16-Sep-18	16-Sep-18	16-Sep-18	16-Sep-18	16-Sep-18	1-Oct-18	1-Oct-18	1-Oct-18	1-Oct-18	1-Oct-18	1-Oct-18	Totals by
Hypena humuli																	1																										\neg	1
Hypena palparia											2			9						2	2																							13
Hypena scabra		1	1					2																															1			1	1	8
Hypena sp.		4		1		1	1 1	_		1			2	6					6				2		2		1	1																28
Hyperstrotia spp.	20	1	22	22		3	3 2	13	3	4	10		2	##		1	4	3	27		2				1																			372
Hypoprepia fucosa	78	9		27			1 37		14		29	1	2	1 31		1	4		3																									357
Hypoprepia miniata	24	U	4		_	_	1 1		_		1	- 1	6	26		1			-		+		1																					67
Hypsoropha hormos	27				1	_					- 1		-	20		1							- 1																					2
Idia aemula/concisa	100	11	111	46	_		8	7	3		5	-	_	21		-	1 3	7	3	4			1	1		1	12	4	6	1	3	3	7	4			1	2	6	7				491
Idia americalis	2		116	10	_	7		_	_	1	-	-	4	6				15				4	-	1					U	7		3	5	1	2	1				3		1	1	142
Idia dimenuendis	_	19	2							1	3	-	4	- 0	-	+	-	15	0	0	•	-4	0	- 1	3	-	5			- 1	0		5	- 1		- 1	- '		3	3		- '	_'	79
Idia lubricalis	8		1					3			6	-	2	6		2			2		+	1	1		1	-	ີ 1	-		1	1								\vdash			-		52
	8	3	1	- 1	-	1 5)	3	Ö		О	-		0	-		-			1	4	- 1	- 1	1	1	-			_	- 1	- 1	-							\vdash					52
Idia majoralis		0.4				4.5	- 04				-00	-						-		_	•					_	3		_	- 4	_	-								_		_		
Idia rotundalis		21		23	4		5 34		3 14		33	-	15	86		3 2				32			1	6		8	26	12	3	1	1	-								_				547
Idia scobialis	16		3			4	5				2	-	1	7	-	-	7					_				-					-										_	_		64
Idia sp.		13										-	_			-		2		7						_						1												23
Isogona tenius							-	-				-		-	-	-	2				-					_						_							ш					2
Lascoria ambigualis						3	3 2	_	4		5	_	1	_	-	-	-	1			-					_				1	1	_												18
Ledaea perditalis					2								_																															2
Macrochilo litophora							-	_				_			_	3	2				-											_							ш					5
Mocis texana												_	_	1																														1
Palthis angulalis	9	17				4	22		4	3	1		17	4			1 6			1	1		3		1		1	-	1						1									115
Palthis asopialis						1	•										1 2					1		2	2			1	6	5	4	2					2	1	1	1	1	2	3	
Pangrapta decoralis		1		2			1			1			2	4			1 3																											15
Panopoda carneicosta	28	6	5	7		2	6		5		2		2	7			2	3	2	5	5			4	1						1													88
Panopoda rufimargo	23	5	18	9	2	5	5 5		3	1	1			6				1	1	1	1	1		1		1					1													85
Phalaenophana		2	1		1				1				1			3		1		١,	4		1	4		4			_	1	1													27
pyramusalis			1		'	'			1				1		١,	3		'	1	'	1		1	4		4			5	- 1	- 1													21
Phalaenostola	2		00	4			2						_			3	3							10			1		_ ,															05
larentioides	2		26	4			2		'	1			3	1	1 3	3	3			2	-			10			1		1															65
Phalaenostola sp.						1	1																																					1
Pyrrharctia isabella			1																1																									2
Redectis vitrea													1					1					1			1	1		1	1														7
Renia adspergillus														13	3																													13
Renia discoloralis									4		6		1	42		2 3	19	4	24	21	1		2	2			1																	131
Renia factiosalis							4		T.		6	\rightarrow	1	T.										-																				11
Renia flavipunctalis							+ -		1		J	\rightarrow	-																										\vdash					1
Renia spp.	31	5	7	1	4	1	1 6	5	15	2	1	-				1		3	3	3	3 2	3	1	2	9			4	1										\vdash		\vdash			110
Scoleocampa liburna	2		5						13	1	-	-	_	+		+		3	- 3	3		J	- 1		J			7	- 1										\vdash					16
Spargaloma sexpunctata			3	- 1		4	1			-	- 1	-	1	+		+						\vdash															\vdash		\vdash		\vdash		-	2
Spiloloma lunilinea	4				3		'	-		1		-	-1	+		-	3			1	1	-	3	1					-			-							\vdash		-			16
· ·	4				3		1		1	_		2	-	+	-	+	- 3	-		1	•	-	3 1	- 1		-						-							\vdash		-		-	9
Spilosoma congrua	1						1		1	3		2	+			+	-			1	1	\vdash	- 1			\vdash						-							\vdash	_	\vdash	-	\dashv	2
Spilosoma virginica	1						-					-	-	+-1	-	-					-					-													\vdash				-	
Tetanolita floridana	-						-			\vdash		-	-	+	-	+	-	4				\vdash				-	1					-							\vdash		\vdash	_		5
Virbia ferruginosa																	2																											2

Location	Ridenor	Site 1	Site 2	Site 3	Site 5	Site 6	Site 1	Site 2	Site 4	Site 6	Site 3	Site 1	Site 2	Site 3	Site 4	Site 5	Site 6	Site 1	Site 2	Site 3	Site 4	Site 5	Site 6			Site 2	Site 3	Site 4	Site 5	Site 6	Site 1	Site 2	olle 3	Site 4	Site 6	Site 1	Site 2	Site 3	Site 4	Site 5	Site 6	species
Date	10-Jul-18	10-Jul-18	10-Jul-18	10-Jul-18	10-Jul-18	10-Jul-18	20-Jul-18	20-Jul-18	20-Jul-18	20-Jul-18	21-Jul-18	5-Aug-18	5-Aug-18	5-Aug-18	5-Aug-18	5-Aug-18	5-Aug-18	16-Aug-18	16-Aug-18	16-Aug-18	16-Aug-18	16-Aug-18	16-Aug-18 21-Aug-18	21-Aug-18	2-Sep-18	2-Sep-18	2-Sep-18	2-Sep-18	2-Sep-18	2-Sep-18	16-Sep-18	16-Sep-18	10-Sep-18	16-Sep-18	16-Sep-18	1-0ct-18	1-Oct-18	1-0ct-18	1-Oct-18	1-0ct-18	1-Oct-18	Totals by
Virbia laeta	1													П																												1
Virbia opella	6		1	1	2		1	1		1	1			1							\neg																					24
Zale bethunei	6		1		3		2																																			17
Zale horrida			1	1	_								1																													3
Zale lunata	14	2	8	1	1 1	1		2			2			2									1					1														34
Zale metatoides		2				. 2		_			_			_																												13
Zale sp.	Ť													1			2			_	\rightarrow																					3
Zanclognatha cruralis			1		8	13	3 4		1	2	16	14	4	13				13	10	15	1	1	9	7 4	1 6	2	8	17	5	4												176
Zanciognatha dentata					0	4	_		-	1	10	- "	1	13				10	10	10			3		1		J		1	_	\rightarrow				+						\dashv	9
Zanclognatha						+ 4	1			1		-							\rightarrow	\rightarrow	\rightarrow	_	_	+	-				-		\rightarrow	-			+					\rightarrow	\dashv	3
protumnusalis							4	4																																		8
Zanclognatha spp.	29	4	17	16	6				7	1		-	1	12			1	3	6	-	+	+							3	2	2		+	+	1					-		105
Eutellidae																																										
Marathyssa inficita		2					2	:					1																													5
Paectes oculatrix																	1																									1
Geometridae																																										
Aethalura intertexta	2					1	1										2																									5
Anavitrinella pampinaria	19	3	2		4	l l	12		3	2	4	_ 2	2	16	4	1	15	2	1	1		1	1	1	3					5											1	104
Antepione thisoaria	5	1	1	1			3	1	3		1																															15
Besma endopriaria			1				3	3			5			114			1			2																						129
Besma quercivoraria	2		6				4	. 1	3		6	8	3	38			2	4	8	2																						84
Biston betularia			1										1	1					3	2			2							1												11
Cabera sp.	2	2			1	1																																				5
Campaea perlata																				1				1	2	4	7	1	1	2		3	1	1								24
Caripeta piniata																		1							1																	2
Chlorochlamys chloroleucaria	1																																									1
					1	1			1		-	-	+					-	-	+	+	+	-	+	+				-	-	-	+	+	-	+	+			\vdash	-	\dashv	2
Coryphista meadii						1			1			-	+						-	\rightarrow	\rightarrow	-	-	-	+				-	-	-	-	+	-	-					-	\dashv	
Costaconvexa centrostrigaria	2		1	1	ı																						1															5
Cyclophora packardi	8	1	5	2					3					4				2	11	4						3	1				1											45
Cyclophora pendulinaria	2		3						2		1			3										1		1															T	13
Digrammia continuata	37	1				1	1 1	1																																		40
Digrammia ocellinata	9	3	5	2		3	3		3	3	1	7	7				1	5	2						1																	48
Dyspteris abortivaria	1	-				Ť											1			\neg	\neg												\top								一	3
Epimecis hortaria	19			2	1	1 1	1		1		4						1																								T	29
Epirrhoe alternata		2																		\neg	\neg																					2
Eubaphe mendica		-																		\neg	\rightarrow							2			\rightarrow									\rightarrow	\neg	2
Euchlaena amoenaria												_						\neg		\rightarrow	\rightarrow			_	+			_	1		\rightarrow				_						\dashv	1
Euchlaena sp.														2				1	1	\rightarrow	\rightarrow									\rightarrow	\rightarrow				_						\dashv	4
Eulithis diversilineata	4	2	9	1	1 2	6	4				2			8			3	1		2		3	3	2	1 1				1		_				_							59

Location	Ridenor	Site 1	Site 2	Site 3	Site 5	Site 6	Site 1	Site 2	Site 4	Site 6	Site 3		Site 1	Site 2	Si di	Site 5	Site 6	Site 1	Site 2	Site 3	Site	Site 5	Site 6	Hawns	Site 4	Site 1	Site 2	Site 3	Site 4	Site 5	Site 6	Site 1	Site 2	Site 3	Site 4	Site 5	Site 6	Site 1	Site 2	Site 3	Site 4	Site 5	Site 6	by species
Date	10-Jul-18	10-Jul-18	10-Jul-18	10-Jul-18	10-Jul-18	10-Jul-18	20-Jul-18	20-Jul-18	20-Jul-18	20-Jul-18	21-Jul-18	21-Jul-18	5-Aug-18	5-Aug-18 5-Aug-18	5-4119-18	5-Aug-18	5-Aug-18	16-Aug-18	16-Aug-18	16-Aug-18	16-Aug-18	16-Aug-18	16-Aug-18	21-Aug-18	21-Aug-18	2-Sep-18	2-Sep-18	2-Sep-18	2-Sep-18	2-Sep-18	2-Sep-18	16-Sep-18	16-Sep-18	16-Sep-18	16-Sep-18	16-Sep-18	16-Sep-18	1-Oct-18	1-Oct-18	1-Oct-18	1-Oct-18	1-Oct-18	1-Oct-18	Totals by
Eupithecia spp.	14	18		8	10	40									j			1 4				2	3	3			1	1		3	59												1	173
Eusarca confusaria	1	2	2			5																			1		1		5		2	1	1											21
Eutrapela clemataria	2	1		1	2																																							6
Hypagyrtis piniata									2				40	13	7	7	(6																										192
Hypagyrtis sp.						1	16			2									1 34			1	15	2	1																		П	73
Hypagyrtis unipuncta								1			5		3	6	5		2	2												2														19
Idaea demissaria													1																															1
Idaea dimidiata			2																																									2
Idaea obfusaria	4			1	1																																							6
Iridposis larvaria									2		5			28			Ç	9																T	\neg									44
Iridopsis sp.			3				1	1								1																			\neg								\neg	6
Iridopsis vellivolata	1			1						2																																		8
Macaria aemultaria		6	16	6	2	7	6	1	6		8		3	1			2	2		7																								92
Macaria bicolorata		-					-		-		1			6				3 2	2				1				2			1	1													21
Macaria bisignata											Ė				1				_	_							_				- 1			\forall	\exists									1
Macaria granitata	1										2		_	7		_	1 4	1 .	1 8	2		2	7		1								_									\neg		36
Macaria minorata	7			6	24	7	3		6	3	-		_	—		_	-	1	1	_		_	ı,								1		_									\neg		60
Macaria notata	2			-	27	,	-		-	- 0								3	_												- '			+								_	\pm	5
Macaria promiscuata	4		2	2	2		4		2	4	3		_		1	_		3 2					1							3				+									-	35
Macaria sp.	_						7			-	- 0		_			+	+	, -	19						2	2	3			J	1			+									-	27
Melanolophia sp.	77	17	26	15	51	52	22	3	34	10	25		3	1:	2	3	6	3 6					12		1	_	6				- 1			+									\rightarrow	381
Melilla xanthometata					1	_			2		20		Ü					9									Ü		4	##	7			+									\dashv	31
Nematocampa resistaria	_									- 0		_	-	_	-	+	-	1	-		-								_	nn		-	-							-		_	\dashv	1
Nemoria bistriaria		7	1	1 5	1		1		3	1	9		1	1	7	+		-														-	-		-							-	-	62
Pasiphila rectangulata	- 0	-		3		3	-		- 3		3	_	-			+	+	+	-		-											-	-				-			-		_	\dashv	3
Patalene olyzonaria	3			1		3	23				1		14	1:	2	+	1 2	,	1 1													13	2	+	-	1	2	13	1	3		1	2	97
Pero anceltaria	1	-		1	-		8	1	14	8	_		14	6			2 1		2													13		+	-	- 1		13	- 1	3		- 1	-	67
Plagodis alcoolaria	_ '						0	- 1	14	0	- 11			3		- 4	2 1	3																+									\rightarrow	3
Plagodis fervidaria	02	20	52	38		1	20	8	8		29			1:		+		1	2															+									\rightarrow	287
Plagodis phlogosaria	28	20	1			4			0		12			3		+		1																+									\dashv	66
Pleuroprucha insulsaria	20		- '	. 0		-	-	- 1		2	12		-		,	+		-																+									\dashv	2
Prochoerodes lineola	5		4	2	9				1	_	1		-		1	+		-	1								1		2		2	2	2	+	4		6			1	1		2	49
Protitame virginalis	4	-	1		9		1		3	1			-		1	+	+	-	-								- '				3			+	4		U			- 1	- '	-	-	12
9	4		- 1			1	_		3	3			-			1		2	7											1		1	-	+	-								\dashv	22
Protoboarmia porcelaria	1			1	-	-	-	-	3	3	2	-	-			1	+	1	1	_	-									- 1		-1	-	+	-		-	-	-	-	-	-	\dashv	9
Rhumaptera prunivorata				- 1					-				-	-		1	+	1	-														-	+	-							-	\dashv	5
Scopula inductata	1 4		9		5	3			1	1	3	-	1	-		1	+		1				1		1	1					1	-	-	+	\dashv				-			-	\dashv	35
Scopula limboundata			9		_	_	1		- 1	1	3	-	- 1			+	+	-	1				- '		- 1	- 1					- 1		-	+	-							-	\rightarrow	
Selenia kentaria	2		3		1	5			1	_		-	-	+	-	+	+	+														-	-	+	-							-	\dashv	5 13
Speranza pustularia	<u> </u>		3			5	-		- 1			-	-	+		4	+	1														-	-	+	-							-	\dashv	7
Tetracis crocallata	1						-					-	-	- 4		1	+	I								-						-	-	+	-							-	\dashv	
Timandra amaturaria							-					-	-	+	-	+	+	+								1						-	-	+	-							-	\dashv	1
Trichodezia albovittata	_			_	1		40			_	_		20	-	-	٠.			1 400		-			_	40		_	4-	-					+	_		-		-	-	-		\dashv	1
worm specimens	9	1	25	8	1	2	10	1	4	2	5	1	30	1:	4	- (3 6	5 1	1102	_	-	11	6		10	2	1	17	-	6		1	2	+	5		-		-	-	-	2	\dashv	508
Xanthotype urticaria											-	-	4	-		+	+	-	3				2									-	-	+	\dashv				-	-	-	-	\dashv	5
Xanthorhoe ferrugata									4				1												1																			6

Location	Ridenor	Site 1	Site 2		Site 5	Site 6	Site 1	Site 2	Site 4	Site 6	Site 3	Sign of the contract of the co	Site 2	Site 3	Site 4	Site 5	Site 6	Site 1	Site 2	Site 3			Site 6	Hawns	Site 4	Site 2	Site 3	Site 4	Site 5	Site 6	Site 1	Site 2	Site 3	Site 4	Site 6	Site 1	Site 2	Site 3	Site 4	Site 5	Site 6	/ species
Date	10-Jul-18	10-Jul-18	10-Jul-18	10-Jul-18	10-Jul-18	10-Jul-18	20-Jul-18	20-Jul-18	20-Jul-18	20-Jul-18	21-Jul-18	5-Aug-18	5-Aug-18	5-Aug-18	5-Aug-18	5-Aug-18	5-Aug-18	16-Aug-18	16-Aug-18	16-Aug-18	16-Aug-18	16-Aug-18	16-Aug-18	21-Aug-18	21-Aug-18 2-Sep-18	2-Sep-18	2-Sep-18	2-Sep-18	2-Sep-18	2-Sep-18	16-Sep-18	16-Sep-18	16-Sep-18	16-Sep-18	16-Sep-18	1-Oct-18	1-Oct-18	1-Oct-18	1-Oct-18	1-Oct-18	1-Oct-18	Totals by species
Xanthorhoe sp.	5						1																																			7
Glenoides texanaria											_		\perp										\perp	1		5 4	4			50	_	\Box	_	2	32	:						122
Lasiocampidae											+		+								-		+	+	+	+					-	+	+	+	+							
Malacosoma americana			2																																							2
Tolype laricis				1																											1	1		\top	9					1		14
Tolype velleda																													1								1					2
, ,																																										
Limacodidae																																										
Adoneta spinuloides	2			1							1																															6
Apoda biguttata	1		2	1		1										1																										6
Apoda y-inversum	2			1 1				2						2			1																									10
Euclea delphinii			•					2																																		3
Isa textula	8			7		1																																				16
Lithacodes fasciola	3	1		I		1 2				1	3		Т	Т				1								Т																13
Parasa chloris	1	3	3	1						1	1		Т	Т										Т		Т																10
Parasa indetermina				1							1		Т	Т										Т		Т																2
Prolimacodes badia				1 1			2				1			1												Т									Т							6
Tortricidia flexuosa			10)		1		2			10		1	16	1		1			3																						45
Worn specimens							2																	1																		2
Lymantriidae											-		+										+	+		+						+	+	+	+							
Dasichyra basiflava	4	$\overline{}$																						_																		4
Lymantria dispar		1		1				1			1																															4
Orgyia leucostigma			2														1																						1			4
Orgyia sp.	1			2		1 4			1					2																		1			2	22	3	1		1	1	42
worm specimens		2												T																	1				Т							3
·																																										
Megalopygidae																																										
Megalopyge crispata	6	2	3			1 2					-	-	+							_	-	-	+	+	+	+					-	-	_	+	+					-		14
Noctuidae													+										+	+		+					-	-	+	+	+							
Abagrotis alternata	5			5				1			1			5			П		2	1						1	1 1	-			3	1	2	\top		2	2	3		1		37
Abagrotis anchocelioides		-		ı										+ 3					-	-1							1				3	-	-				-	J		-		1
Abagrotis cupida		-																				+		+								1										1
Acronicta americana	12	8	6	4		1		2		1	-		2	3			1			-		+	-	+								+	-	_								40
Acronicta connecta	12	-		7		<u>'</u>		1		,	-		-	"			1			-		+	-	+								+	-	_								1
Acronicta dactylina							8				-										_		-	+	-						-	+	-	-	+							8
Acronicta dactylina Acronicta falcula		-					0		\vdash		-		-	1			\vdash				-	-		+								-	-		+							1
Acronicta fragilis		-									-		+	+ '					4	-	-	-	-	+	+			\vdash			-	+	-							-		4
Acronicta hasta	3	-	2				5		\vdash		1		1	+			\vdash	2		-	-	-	-	+	-	+		\vdash			-	+	-	-	+					-		15
	ა 1	_					0				-	-	1	+			\vdash		- '		-	-	-	+	-	-					-	-	-	-	+							15
Acronicta interrupta	1										-	-	1	1				1		-	-	+	-	+	-	+					-	-	-	-	+							4
Acronicta lithospila	-1	_				-					-	-	1	1			\vdash	1		-	-	-	-	+	-	-	-				-	+	-	-	+	-				-		
Acronicta modica				1															2															- 1								2

Location	Ridenor	Site 1	Site 2	Site 3	Site 5	Site 6	Site 1	Site 2	Site 4	Site 6	Site 3	Site 5		Site 3	Site 4	Site 5	Site 6	Site 1	_	-	Site 4	Site 5	Site 6	Hawns	Site 1	Site 2	Site 3	Site 4	Site 5	Site 6	Site 1	Site 2	o di C			Site 1	Site 2	Site 3	Site 4	Site 5	Site 6
Date	10-Jul-18	10-Jul-18	10-Jul-18	10-Jul-18	10-Jul-18	10-Jul-18	20-Jul-18	20-Jul-18	20-Jul-18	20-Jul-18	21-Jul-18	21-Jul-18	5-Aug-10	5-Aug-18	5-Aug-18	5-Aug-18	5-Aug-18	16-Aug-18	16-Aug-18	16-Aug-18	16-Aug-18	16-Aug-18	16-Aug-18	21-Aug-18	2-Sep-18	2-Sep-18	2-Sep-18	2-Sep-18	2-Sep-18	2-Sep-18	16-Sep-18	16-Sep-18	16-Sep-18	16-Sep-18	16-Sep-18	1-Oct-18	1-Oct-18	1-Oct-18	1-Oct-18	1-Oct-18	1-Oct-18
Acronicta sp.	2		1								1		4	4			2	3						2																	
Agnorisma badinodis																																			1	4		1		1	
Agriopodes fallax																							1		1																
Agrotis gladaria													\top											\neg		\top							т			5					
Agrotis ipsilon									2	1			1			1	3	18	1			1	4	1	4 5	5				1	1		т		1					1	1
Agrotis sp.							1																																		
Amphipoea americana						1					6																						т								
Anathix ralla						_													1	1				_		3	3 1			1		1			1						
Anterastria teratophora	37		1				2										1		-i	- 1				_		+ *						-									
Anterastria teratopriora Apamea sp.	, , , , , , , , , , , , , , , , , , ,								4			_	1	+							-	+	_		_	-					_								\vdash	_	
Argyrostrotis anilis	1	1		1					7			_	+	+		-					_		_	_	_	+					_		+	+	+						
Athetis tarda				'							-	+		+	-			14	26		\rightarrow	+	10	g		3 8	3	1	\vdash		\rightarrow	_	+	+	+					-	
Balsa labecula			1								+	-	+	+				14	20		-	+	10	3	+	0	, 3	-			+	+	+	+				\vdash		+	\dashv
Balsa sp.	7	1	14		2	1					-	-	+									+		-		-						-	+								\dashv
Callopistria mollisima	2	- 1	14	- /		- 1		2			2	-	-								-		-	-	-	-							+	-							\dashv
Calophasia lunula		1			-	-				-		-	+	+	-	-			-	-	-	-	-	-	-	+			\vdash		-	-	+	+	+					-	\dashv
•	29	- 1	5	2		0					1	-	+	+		-					-	+	-	-	+	+		-			-	-	+	+	+			-			\dashv
Cerma cerintha		4			_	8		_	3		6	-	0	-							-	-	1	-	-	-						-	+	+	-						\dashv
Chytonix palliatricula	29	4	9	4	1	6	2	2	3		О	-	3	5							-	-	- 1	-	-	1						-	+	+	-						\dashv
Cirrhophanus triangulifer		2								1	-	-	-	-							-	00	-	-	-	1					-	-	+	-							
Condica vecors										1	-	-	4	+		ı			-		-	23	-	-	-	4					-	-	+	+	+					-	
Condica videns	1									-	-	-	1	-		-					-	-	-	-	-	1					-	-	+	+	-					-	\dashv
Cucullia convexipennis	1					1					1	-	+	-		-			- 4		-	-	-	-	-	+					-	-	+	+	-						\dashv
Cucullia sp.				_							-	-	+			-			1		-	-	-	-	-	-					-	-	+	+	-						\dashv
Elaphria alapallida				2						_	-	-				-					-	-	-	-	_	-					_	-	+	-	-					_	\dashv
Elaphria chalcedonia									9		-	-	1	-	-	-	1				-	-	-	-	_	-					-	-	+	-	-					_	\dashv
Elaphria festivoides								3		2		-	+	-		-			_		-	_	-		-						-	-	-	-	-						_
Elaphria grata									1		1	_	-		2						_	_	_	1	_	1				1			+	-							_
Elaphria versicolor	6		2	_		4				5	4	_	3	-		-			2		_	4	_	_	_	1					-	_	-	-	-					_	_
Eudryas grata	3	6		1		2	7		3	_	2	_	_	2		1 1				2	_	_	_	_									_							1	_
Euplexia benesimilis										1	4	_		1 3		_	2			1	_	_	_	_		_					_		_	_	_						
Euxoa bostoniensis											_	_				_					_	_	_	_		_					_		_		_						1
Euxoa redimicula												_	_					3					_																		
Eucoa messoria			1																																						
Euxoa sp.													2													3									1						
Feltia herilis									1									1						3	1 1	3	2	10	27	30				1	1 2						
Feltia geniculata																			1						1	9 12	2 14		3	1					1						
⁼ eltia jaculifera																										1					2										
Feltia subgothica/tricosa							1											3	1				2	5				5	1	1	3				1 3						
Galgula partita									1								1	1						1		1 1	1								1		1				
Helicoverpa zea																															1			2		2			1	1	
Homorthodes lindseyi													4	3		1		6	24	6		T		T									Т	Т							
Lacinipolia implicata																						T					1						Т	Ť							T
Lacinipolia renigera		1																4				\top				1								T		1					
Lacinipolia teligera																					\neg	Ť									1		\top			Ė					
Leucania inermis												\neg	+	Τ.							1	1	1	2	2			1		1	- 1									\rightarrow	

Location	Ridenor	Site 1	Site 2	Site 3	Site 5	Site 6	Site 1	Site 2	Site 4	Site 6	Site 3	Site 5	Site 1	Site 2	O ti O) (i.e. o	Site 6	Site 1	Site 2	Site 3	Site 4	Site 5	Site 6	Hawns	Site 4	Site 1	Site 2	Site 3	Site 4	Site 5	Site 6	Site 1	Site 2	olte 3	Site 4	Site 5	Site 6	Site 1	Site 2	Site 3	Site 4	Site 5	Site 6
Date	10-Jul-18	10-Jul-18	10-Jul-18	10-Jul-18	10-Jul-18	10-Jul-18	20-Jul-18	20-Jul-18	20-Jul-18	20-Jul-18	21-Jul-18	21-Jul-18	5-Aug-18	5-Aug-18	α τ - Δ - Δ - Δ - Δ - Δ - Δ - Δ - Δ - Δ -	5-Aug-18	5-Aug-18	16-Aug-18	16-Aug-18	16-Aug-18	16-Aug-18	16-Aug-18	16-Aug-18	21-Aug-18	21-Aug-18	2-Sep-18	2-Sep-18	2-Sep-18	2-Sep-18	2-Sep-18	2-Sep-18	16-Sep-18	16-Sep-18	01-dec-01	16-Sep-18	16-Sep-18	16-Sep-18	1-0ct-18	1-Oct-18	1-Oct-18	1-Oct-18	1-Oct-18	1-Oct-18
Leucania phragmatidicola	9																						1	1	1																		
Leucania pseudargyria						1	1									Т	Т			Т														Т		П		П					\top
Leucania sp.																				Т									1	2				Т									
Leucania ursula																				Т		1	9											Т									
Leuconycta diphteroides							1	1					1													8		4	1	2	4												
Marimatha nigrofimbria									2				2		2		1	2	1	Т	1						2				1			\top									
Melanchra adjuncta													_						1	1			1		2																		
Mythimna unipuncta													7			1	1 7	7 0		1		3				2						1		†		\rightarrow		\rightarrow					
Nephelodes minians												\rightarrow	÷			1	+												2		\rightarrow	Ť	\rightarrow	1	2	\dashv	1	\dashv					
Noctua pronuba	3			2		2	1	1			-	\rightarrow	+	_	1	+		5 4	1 3		_		1		1	1	1	2		-	1	\rightarrow	+	1		+	-	+	-	-	+	+	+
Ochropleura implecta	3						-	1					-		1	+	_	1	+ 3	-			1		1	-	- '				1	-	-	+		-		+		-	-	-	+
Ogdoconta cinereola									1			-	1	+							+		- 1		- 1	3			1		- 1	-	+	+	-	+	-	+	-	+	+	-	+
Oligia sp.						-			- 1	1		-	-1	-	+	+	+	+	-	+	-			\vdash		3			- 1	-	-	-	-	+	-	+	-	+		-	+	-	+
						+				- 1		-	-	-	4	+	+	-		;	2			1							-	-	-	1	-	-	-	-	-	-	-	-	-
Orthodes cynica		1				1						-	-	-	1	-	-	-	4		2			- 1							-	-	-	1	-	-	-	-		-	-	-	+
Orthodes detracta		- 1		-		1		-			-	-		-	-	+	+	-		+	4	-	4	_	-	-			_		-	-	-	+	-	-	-	-	-	-	-	-	_
Orthodes majuscula										1		-	2	-	5	-	-	3	3 3	3	1	1		1	1	5			2	1	1	-	-	+	-	-	-	-	-	-	-	-	_
Ozarba aeria						-					_	-	-	-		-	-	-	-	₩			1								-	-	-	+	-	-	-	-		-	-	-	_
Panthea acronyctoides				-							-	-	-		1	+	-	-	-	-	_									-	-	-	-	+	-	-	-	-	-	-	-	-	_
Panthea furcilla							1	1		1		_	_		1	_	(3 2	2 '	1		1	3		1		1						_	4	_	_	_	4				_	_
Papaipema rutila													_							_											1		_	4		1				_		_	_
Parallelia bistriaris				1						1	1																																
Peridroma saucia																			1						1	1																	
Phlogophora periculosa																																		1	1								
Phosphila turbulenta	9			1	10	0 14	1																																				
Polygrammate hebraeicum	30		9	5		6	1	1 3	1		3		2		3			3		1	1						1																
Ponometia erastrioides		1									3									Т																							
Protodeltote muscosula													1	2	4		5 46	3 4	1 15	5 1	12		19	2										\top									
Protolampra brunneicollis	:											\neg				\top										1							\neg	\top	\neg	\neg	1	\neg					
Proxenus miranda													1							†			25	6		2	1		1					\top									
Pseudeustrotia carneola	13	4		1			9	1	2	1	1		10		2			1 1	7 2	2	2		1			6	-	1	1			1	1	\top				2					
Pseudohermonassa		·							_	·	Ť	_		_	-	_		1			_					-						Ť	÷		_		_	-				_	_
bicarnea																			2			1	2			1					4												\perp
Pseudorthodes vecors													7		4		1	0 1	8 1	5 (6								3	1		_	_	4							_		
Rachiplusia ou																																		4					1				
Raphia frater	1			1				1		1					1																												
Rivula propinqualis	12		3					1	1		1				1			1			1			2		2					2												
Sideridis congermana	2														1																												
Spaelotis clandestina	18																																										
Spodoptera frugiperda																										2																	
Spodoptera ornithogalli																			1													8		2			5	2		1			1
Striacosta albicosta						1	1																																				
Sunira bicolorago																				Т									1					T									
Tricholita signata						İ														т		İ		1										Ť				\exists					

Location	Ridenor	Site 1	Site 2		Site 5	Site	Site 1	· C	Site 2	Site 4	Site 6	Site 3	2 0 0	Site 2	Site 3	Site 4	Site 5	Site 6	Site 1	Site 2	Site 3	Site 4	Site 5	Site 6	Hawns	Site 4	Site 1	Site 2	Site 3	Site 4	Site 5	Site 6	Site 1	Site 2	Site 3	Site 4	Site 5	Site 6	Site 1	Site 2	Site 3	Site 4	Site 5	Site 6	species
Date	10-Jul-18	10-Jul-18	10-Jul-18	10-Jul-18	10-Jul-18	10-Jul-18	20-Jul-18	0 0 0 0 0 0 0 0 0 0 0 0 0 0 0 0 0 0 0 0	20-Jul-18	81-Inc-02	20-Jul-18	21-Jul-18	2 2 2 2	5-Aug-18	5-Aug-18	5-Aug-18	5-Aug-18	5-Aug-18	16-Aug-18	16-Aug-18	16-Aug-18	16-Aug-18	16-Aug-18	16-Aug-18	21-Aug-18	21-Aug-18	2-Sep-18	2-Sep-18	2-Sep-18	2-Sep-18	2-Sep-18	2-Sep-18	16-Sep-18	16-Sep-18	16-Sep-18	16-Sep-18	16-Sep-18	16-Sep-18	1-Oct-18	1-Oct-18	1-Oct-18	1-Oct-18	1-Oct-18	1-Oct-18	Totals by
Worn specimens	35		8	3			1 8	8	3	16	1	11	1	2	15	5		15	10	8	66		8	3	27	18			24	2	4		3	1	1		1	3	1						320
Xestia badicollis						Т		Т										1								1		1																	3
Xestia c-nigrum/dolosa																											1				3	2	3			1		2					1		13
Xestia elimata															1				1							1							2	1	1		6	13		5	1		12	8	52
Xestia normanianus						Т		Т					Т										1						2	1	2	2					1								9
Xestia smithii																			1								1			6	4	7													19
Xestia sp.									1																							3							5						8
Nolidae	-	-			H	H	+	+	+	+	+	+	+	+	+								-	-																					
Baileya australis									1															\dashv																					1
Baileya opthalmica		8				†		5	Ť			1	\top	\top					3																										17
Baileya sp.		_	8	3						1			\top	3	1	-		1	-	1																			1						17
Meganola sp.						†		†		Ť		2	+		3																														5
Nola cilicoides						\top		\top				_	\top		2															1															4
Nola sp.									4			14		2									1																						21
Notodontidae	_	_		-	-	H	+	+	+	+	-	+	+	+	-			-					-	-		_			-			-						\vdash							
Datana spp.	25	12	0	3 3) 1	4 1	3	4	7	2	4	+	+	+-	-	-	-	_		_		_	1	_	_			_	_	_	_				_	_	\vdash	_		_				92
Dasylophia anguina	25	12	C) 3) 8	' '	4 .	3	_	2		4	+	-	4					1				2																					92
Gluphisia septentrionis	1				+	+	1	+	-	2	-	-	+	-	1					- 1	1																								4
Heterocampa biundata	- 1			+	+	+	1	+	-	+	-	-	+	+	-		-	1	-		- '		-	-					-									-	_						1
Heterocampa guttivita				+	+	+	+	+	-	+	1	-	+	+	+			-	-				-	-					-									-							1
Heterocampa obliqua	12	7	14	4 5		١.	2	+	1	1	-1	3	+	-	3																														49
Heterocampa spp.		2	- 1-	+ 0	,	-		4		+	+	3	+	4	14					12	2				1											-									45
Hyperaeschra georgica	1			1 4		+	-	+	1		+	2	+	4	2					13					-1																				14
Lochmaeus bilineata		-		_	1	+	1	+	1	+	+	11	+	+	+ -								-	-					\rightarrow							-									13
Lochmeaus manteo					1		•	1	_			-	+	+	+									_				1																	2
Macrurocampa marthesia	1	-		3		+	_	-	4	+	+	2	+	+	-									-				- 1	\rightarrow							-							-		14
Nadata gibbosa	13	1	22			1 :			12	1	+	11	+	5	24			5	1	8	1		1													-									123
Nerice bidentata	13	- 1		- '		1	_ `		14	7	+	- 1 1	+	J	24			3	-	U	1		- 1	-																\vdash					3
Notodonta scitipennis	-	-		+	+	+	+	+	+	4	+	_	+	+	1						- 1		-	-					\rightarrow							-									5
Oligocentria lignicolor						+	+	+	+	7		-	+	+				1						_																					1
Peridea angulosa			5	;			_		_	3		15		6	19	,		1	1	27				1	5																				83
Phoesia rimosa			J	,	+	+	-	+	-	J	+	10	+	1	13			<u>'</u>	-	21				-	J																				1
Schizura sp.	1	1				1	+	+	+	+	+	-	+	1										-																					3
Symmerista sp.				1	+	+	-	+	-	+	+		+	1									-	-					-							-									2
				11																																									_

Location	Ridenor	Site 1	Site 2	Site 3	Site 5	Site 6	Site 1	Site 2	Site 4	Site 6	Site 3	Site 5	Site 1	Site 2	Site 3	Site 4	Site 5	Site 6	Site 1	Site 2	Site 3	Site 4	Site 5	Site 6	Hawns	Site 4	Site 1	Site 2	Site 3	Site 4	Site 5	Site 6	Site 1	Site 2	Site 3	Site 4	Site 5	Site 6	Site 1	Site 2	Site 3	Site 4	Site 5	Site 6	species
Date	10-Jul-18	10-Jul-18	10-Jul-18	10-Jul-18	10-Jul-18	10-Jul-18	20-Jul-18	20-Jul-18	20-Jul-18	20-Jul-18	21-Jul-18		5-Aug-18		5-Aug-18	5-Aug-18	5-Aug-18	5-Aug-18	16-Aug-18	16-Aug-18	16-Aug-18	16-Aug-18	16-Aug-18		_	21-Aug-18	2-Sep-18		2-Sep-18	2-Sep-18	2-Sep-18	2-Sep-18	16-Sep-18	16-Sep-18	16-Sep-18	16-Sep-18	16-Sep-18	16-Sep-18	1-Oct-18	1-Oct-18	1-Oct-18	1-Oct-18	1-Oct-18	1-Oct-18	Totals by species
Saturniidae																																											\Box	\neg	
Actias luna	1										1										1																							\neg	3
Anisota virginiensis	1	1		1																																									3
Anisota senatoria			2	1																																									3
Antheraea polyphemus		2		2		1	1																																						6
Automeris io											1																																		1
Dryocampa rubicunda	4	3	7	2		1																																							17
Eacles imperialis				1		1			2	1	3		1		3		1																										=		13
Sesiidae																																													
Synanthedon scitula							1					-	2		2					Н																				\vdash		Н			5
Sphingidae																																													
Amorpha juglandis	5		1							1																														\square		ш			7
Ceratomia amyntor							1																																	\square		ш			1
Ceratomia catalpae											1	_																												\Box					1
Lapara bombycoides			3						1			_																												\square		ш			4
Lapara coniferarum	1			4	1	1 4	1	2		2	2	_							1			Ш	1																	\square		ш			21
Darapsa choerilus		1									_	_										Ш																		\square		ш			1
Darapsa myron					1	1	1																																						2
Hyles lineata													1																																1
Paonias excaecata	2						1	1			2				1																														7
Paratrea plebeja				H	H		1	-			-	+	-	-	-										H								_							\vdash		Н	-		1
Thyatiridae																																													
Pseudothyatira																				1			1									1													3
cymatophoroides																				'			'									'													J
Worn specimens																					1																						=		1
Uraniidae																																													
Calledapteryx dryopterate	а							1	1	4	6		10		16			10	1	2	1		2	3		1																			58
Yponomeutidae																																													
Atteva aurea	4	3		1	1	5	1		1		1	-	9		1	1		1	18	H	6		2	3	1	2	1		1	3			3	2		3		1	2			4		2	83
Specimen Totals by Trap	348085	346693	347269	346816	346577	346822	346841	346602	346740	346528	346934	346421	346887	346538	347831	346605	346571	346876	346962	347227	347192	346635	346716	346824	346810	346759	346912	346904	346896	346861	346871	347009	346943	346908	346892	346897	346924	346953	347060	347017	347015	347000	347019	347017	2E+07