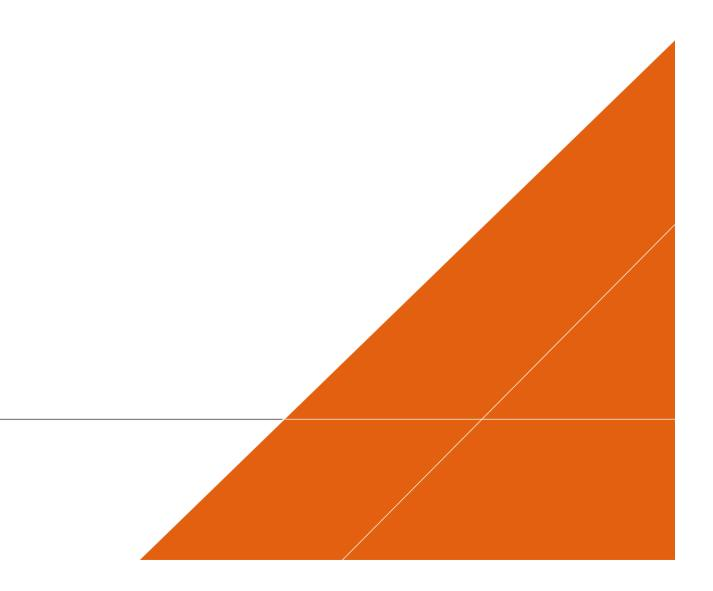


BACKGROUND RESEARCH DISCUSSION PAPER

City of Port Phillip Biodiversity Study and Action Plan

24 JULY 2020



CONTACT



FIONA SUTTON Principal Ecologist

T 03 8624 1266 E Fiona.Sutton@arcadis.com

Arcadis

Level 32 / 140 William Street Melbourne VIC 3000



BACKGROUND RESEARCH AND DISCUSSION PAPER

City of Port Phillip Biodiversity Study and Action Plan

Client: City of Port Philip

Author	Fiona Sutton, Sian Tetther and Rob Gration (EcoAerial)			
Checker	Matt Dell (dellbotany)			
Approver	Alastair Smith			
Project No	10036163			
Date	24/07/2020			
Revision Text	02 FINAL			

This report has been prepared for City of Port Phillip in accordance with the terms and conditions of appointment for the City of Port Phillip Biodiversity Study and Action Plan dated 28 August 2019. Arcadis Australia Pacific Pty Limited (ABN 76 104 485 289) cannot accept any responsibility for any use of or reliance on the contents of this report by any third party.

REVISIONS

01 17/07/2020 Draft to client	F Sutton, S
	Tetther, R A Smith Gration, M Dell
02 24/07/2020 Final version with r	ninor edits F Sutton A Smith



CONTENTS

SUMMARY	3
1 INTRODUCTION	6
1.1 Study area	6
2 METHODS	9
2.1 Data Review	9
2.1.1 Determining the year of last record	10
2.2 Consultation	-
2.3 Species attribute designations	
2.3.1 Susceptibility to threats	
2.4 Nomenclature, taxonomy and conservation status	
2.5 Limitations	
3 SPECIES DIVERSITY IN THE MUNICIPALITY	
3.1 Flora species	
3.2 Fauna species	
3.3 Fungal and protist species.	
3.3.1 Threatened fungi and protists	
4 KEYSTONE AND FLAGSHIP SPECIES	24
A 4 Keyetene energies	24
4.1 Keystone species	
4.1.1 Keystone flora	24
4.1.1 Keystone flora 4.1.2 Keystone fauna	24 25
4.1.1 Keystone flora 4.1.2 Keystone fauna 4.1.3 Keystone fungal and protist species	24 25 25
4.1.1 Keystone flora 4.1.2 Keystone fauna	24 25 25 25
 4.1.1 Keystone flora	24 25 25 25 25
 4.1.1 Keystone flora 4.1.2 Keystone fauna 4.1.3 Keystone fungal and protist species 4.2 Flagship species 4.2.1 Flagship flora 	24 25 25 25 25 28
 4.1.1 Keystone flora 4.1.2 Keystone fauna 4.1.3 Keystone fungal and protist species 4.2 Flagship species 4.2.1 Flagship flora 4.2.2 Flagship fauna 	24 25 25 25 25 28 29
 4.1.1 Keystone flora 4.1.2 Keystone fauna 4.1.3 Keystone fungal and protist species 4.2 Flagship species 4.2.1 Flagship flora 4.2.2 Flagship fauna 4.2.3 Flagship fauna 5 SUSCEPTIBILITY TO THREATENING PROCESSES 5.1 Climate Change 	24 25 25 25 25 28 29 30 30
 4.1.1 Keystone flora 4.1.2 Keystone fauna 4.1.3 Keystone fungal and protist species 4.2 Flagship species 4.2.1 Flagship flora 4.2.2 Flagship fauna 4.2.3 Flagship fungal and protist species 5 SUSCEPTIBILITY TO THREATENING PROCESSES 5.1 Climate Change 5.2 Urban development 	24 25 25 25 25 25 28 29 30 31
 4.1.1 Keystone flora 4.1.2 Keystone fauna 4.1.3 Keystone fungal and protist species 4.2 Flagship species 4.2.1 Flagship flora 4.2.2 Flagship fauna 4.2.3 Flagship fauna 5 SUSCEPTIBILITY TO THREATENING PROCESSES 5.1 Climate Change 5.2 Urban development 5.3 Management practices and policies 	24 25 25 25 25 25 28 29 30 31 31
 4.1.1 Keystone flora 4.1.2 Keystone fauna 4.1.3 Keystone fungal and protist species 4.2 Flagship species 4.2.1 Flagship flora 4.2.2 Flagship fauna 4.2.3 Flagship fungal and protist species 5 SUSCEPTIBILITY TO THREATENING PROCESSES 5.1 Climate Change 5.2 Urban development 5.3 Management practices and policies 6 DETERMINING THE LOCATION FOR ECOLGOICAL FIELD SURVEYS 	24 25 25 25 25 28 28 30 30 31 31 34
 4.1.1 Keystone flora 4.1.2 Keystone fauna 4.1.3 Keystone fungal and protist species 4.2 Flagship species 4.2.1 Flagship flora 4.2.2 Flagship fauna 4.2.3 Flagship fungal and protist species 5 SUSCEPTIBILITY TO THREATENING PROCESSES 5.1 Climate Change 5.2 Urban development 5.3 Management practices and policies 6 DETERMINING THE LOCATION FOR ECOLGOICAL FIELD SURVEYS 6.1 Terrestrial vertebrate fauna surveys 	24 25 25 25 25 28 29 30 30 31 31 34 34
4.1.1 Keystone flora 4.1.2 Keystone fauna 4.1.3 Keystone fungal and protist species 4.2 Flagship species 4.2.1 Flagship flora 4.2.2 Flagship fauna 4.2.3 Flagship fungal and protist species 5 SUSCEPTIBILITY TO THREATENING PROCESSES 5.1 Climate Change 5.2 Urban development 5.3 Management practices and policies 6 DETERMINING THE LOCATION FOR ECOLGOICAL FIELD SURVEYS 6.1 Terrestrial vertebrate fauna surveys 6.1.1 Bird surveys	24 25 25 25 25 28 29 30 30 31 31 34 34 34
 4.1.1 Keystone flora 4.1.2 Keystone fauna 4.1.3 Keystone fungal and protist species 4.2 Flagship species 4.2.1 Flagship flora 4.2.2 Flagship fauna 4.2.3 Flagship fungal and protist species 5 SUSCEPTIBILITY TO THREATENING PROCESSES 5.1 Climate Change 5.2 Urban development 5.3 Management practices and policies 6 DETERMINING THE LOCATION FOR ECOLGOICAL FIELD SURVEYS 6.1 Terrestrial vertebrate fauna surveys 	24 25 25 25 25 28 29 30 30 31 31 34 34 34
4.1.1 Keystone flora 4.1.2 Keystone fauna 4.1.3 Keystone fungal and protist species 4.2 Flagship species 4.2.1 Flagship flora 4.2.2 Flagship fauna 4.2.3 Flagship fungal and protist species 5 SUSCEPTIBILITY TO THREATENING PROCESSES 5.1 Climate Change 5.2 Urban development 5.3 Management practices and policies 6 DETERMINING THE LOCATION FOR ECOLGOICAL FIELD SURVEYS 6.1 Terrestrial vertebrate fauna surveys 6.1.1 Bird surveys	24 25 25 25 25 28 28 28 30 30 31 31 31 34 34 34 34 34



6.3 Summary of field survey priorities	36
7 REFERENCES	37

ACKNOWLEDGEMENTS

The Authors would like to thank the following people for their contributions preparing this Background Research Discussion Paper for the City of Port Phillip Biodiversity Study and Action Plan:

- Renae Walton, Amanda Banks, Greg Alcock, Jonathan (Jack) Fisher, David Hehir, City of Port Phillip
- Matt Dell, dellbotany
- April Seymore, Reiko Yamada and Neil Blake, Port Phillip EcoCenter
- Damien Connell, CityWide
- Robert Anthony, Steve Parker and David Tournier from the Boon Wurrung Foundation
- Judie Solomon and Rob Youl, BioLinks
- Gio Fitzpatrick, local naturalist
- Jo Samuel-King, Friends of Elster Creek



SUMMARY

The City of Port Phillip is a highly urbanised Council with limited remnant native vegetation persisting, primarily restricted to the foreshore and a small number of parks and reserves. However, the biodiversity values remaining are quite significant and warrant protection and enhancement for future generations.

This Background Research and Discussion Paper was prepared by Arcadis as part of a larger Biodiversity Study and Action Plan project. It presents a summary of the findings of an extensive desktop review undertaken to compile all the biodiversity records contained across a number of different platforms including online government databases, existing ecological reports and local species lists. The results of the data review were used to assist selection of the most appropriate sites and taxonomic groups to target during the field surveys.

Biodiversity of the City of Port Phillip

The following summarises species that were identified as previously recorded in or immediately adjoining the municipality:

- 1,059 flora species comprising 102 algae (most of which are marine macroalgae), 32 bryophytes (mosses and liverworts) and 920 vascular plants.
- 1,090 fauna species comprising:
 - 464 vertebrate species including 276 birds, 115 fish, nine frogs, 34 mammal (17 marine mammals) and 30 reptiles.
 - 626 invertebrate species, including 23 crustaceans, 424 invertebrates (spiders, insects, worms etc.), 52 marine invertebrates (jellyfish, worms, starfish, tunicates etc.), and 127 molluscs.
- 113 fungal species, including seven lichens
- 2 protist species of slime mould

Rare or threatened species identified included:

- Three flora and 30 fauna species listed under the *Environment Protection and Biodiversity* Conservation Act 1999
- Eight flora and 44 fauna species listed under the Flora and Fauna Guarantee Act 1988
- 20 flora and 74 fauna species classified as rare or threatened in Victoria by the Department of Environment, Land, Water and Planning.

There is a notable absence of threatened invertebrate, fungus and protist species, with none having been recorded in the municipality. This is more likely the result of a lack of listings for the less commonly studied taxonomic groups, rather than a lack of species that should be classed as rare or threatened.

Keystone species

Keystone species provide important ecological functions such as pollination, feeding resources, habitat (roosts, sand dune stability, microclimate, etc.). The most notable keystone species include Hairy Spinifex, Seagrasses, prolific and seasonally flowering canopy species, almost all invertebrates (terrestrial, freshwater and marine), the Australian Anchovy *Engraulis australis* and the pollinator Grey-headed Flying-fox *Pteropus poliocephalus*.

Many fungus and protist species also provide important ecological functions (e.g. decomposing biological material) and have important relationships with other groups of species. Of all the species in this group, one was identified during the consultation phase as keystone due to its symbiotic relationship with plants, particularly Eucalypts: *Scleroderma cepa*, a type of Puff Ball.



Flagship species

Flagship species act as nature ambassadors, icons or symbols to improve the wider community's connection with, understanding of and appreciation for the natural world.

Flagship species identified included 64 flora, 45 fauna and one fungus species. They can be categorised as:

- Characteristic Australian species that are indigenous to the region such as Eucalypts, Wattles, Banksias
- Dominant grasses such as Hairy Spinifex, Kangaroo Grass *Themeda triandra*, Spear Grass *Austrostipa* species and Wallaby Grass *Rytidosperma* species
- Other culturally or ecologically significant flora species such as Murnongs, Noon-flowers and saltmarsh species.
- The introduced Canary Island Palm *Phoenix canariensis* that has been widely planted as an iconic foreshore feature. However, to improve biodiversity values, it is not considered a species requiring further promotion in future plantings.
- Fauna such as the tourist attracting Little Penguin *Eudyptula minor* and the culturally significant Wedge-tailed Eagle *Aquila audax* and Australian Raven *Corvus coronoides,* along with some common and easily identifiable species such as the Black Swan *Cygnus atratus*, Grey Fantail *Rhipidura albiscapa* and Rakali (Water-rat) *Hydromys chrysogaster.*
- Iconic fauna species groups such as Dolphins, Whales, Shearwaters, Seagulls, Seahorses and Whiting.
- The recently recorded rare and beautiful Green-staining Coral *Ramaria abietina* a rare coral fungus that was recently recorded in Westgate Park.

Susceptibility to climate change

With the projected warming and drying of Melbourne's climate, the most vulnerable biodiversity groups to climate change impacts within the City of Port Phillip include:

- Flora and fauna species restricted to foreshore and estuarine habitats. e.g. dune vegetation communities and shorebirds
- Flora species more sensitive to prolonged dry periods
- Impacts on food resources for migratory and / or nectivorous species e.g. swift parrot.

There is little information on the likely response to climate change for most fungus and slime mould species occurring with the City of Port Phillip. Fungal growth, reproduction and distributions have changed in the last few decades, and these changes have flow on effects given the importance of fungi in decomposition, nutrient cycling, plant mycorrhizal relationships and animal food resources. However, there are many information gaps requiring further investigation.

Susceptibility to urban development

Biodiversity remaining in the municipality primarily consists of species that are more tolerant of negative impacts of urbanisation. However, some less resilient species do remain or occasionally visit. Efforts to provide safe habitats for more sensitive species could increase the biodiversity in the municipality.

At this stage there are no urban development plans known that are likely to have significant implications for biodiversity over and above the cumulative impacts on the wider ecosystem. The impacts of a high density of pet dogs and cats is of concern to biodiversity values, particularly fauna species. Cat curfews and dog access restrictions in important biodiversity sites are essential to maintain or improve ecological values.

Susceptibility to management practices and policies

There are a number of management practices and policies that could negatively impact biodiversity. These include practices such as beach grooming/combing, herbicide spraying



and pedestrian and dog access to name just a few. However, for the most part these potential threats are well managed through Council's adaptive management program where issues raised are usually promptly addressed.

A number of historic management practices and policies that can be detrimental to environmental values are still in place, community consultation has tended to decline and a number of initiatives have lapsed over the past decade. Consideration should be given to counteracting these to incite a more wholistic biodiversity management program that utilises the community's extensive natural history knowledge and results in improved biodiversity outcomes.

Determining the location of ecological field surveys

A variety of somewhat ad hoc ecological surveys have been undertaken across the municipality in the past, including surveys by ecological consultants, local naturalists and through the NatureSpot program.

Based on the location and extent of ecological data already collected, and that also underway, the surveys to be undertaken as part of the Biodiversity Study and Action Plan are recommended to occur at the following locations:

- Sandridge Foreshore and First Point (vegetation mapping)
- West beach (vegetation mapping)
- Point Ormond (vegetation mapping, fauna habitat, microbat survey)
- Elwood Teatree (vegetation mapping)
- Elwood Foreshore and Reserve (vegetation mapping, fauna habitat, microbat survey)
- MO Moran Reserve: vegetation mapping
- Port Melbourne Light Rail (vegetation mapping)
- Elwood Canal Linear Reserve, Elster Creek (vegetation mapping, microbat, amphibian and reptile surveys)
- Alma Park (vegetation mapping)
- Canterbury Forest- Middle Park (fauna habitat and microbat survey)
- St Kilda Breakwater (fauna habitat, reptile and rakali survey)
- St Kilda Botanical Gardens (fauna habitat, microbat and amphibian survey)



1 INTRODUCTION

Biodiversity values, within the City of Port Phillip are significant, albeit highly modified through urban development. As a part of our natural heritage, they are inherited from past generations, maintained in our generation and then bestowed to future generations. The City of Port Phillip is committed to improving biodiversity values across the municipality, reversing the long-term downward trajectory.

Located near the heart of Melbourne, the Council's 176 hectares of parkland and open space, which includes 11.6 km of Port Phillip Bay shoreline, are important assets for biodiversity values. However, ecological data of natural heritage values for the municipality is spread across a number of resources including a variety of different online databases, in ecological reports, in collated species lists and in the minds of many local naturalists.

Arcadis was commissioned by the City of Port Phillip to undertake a Biodiversity Study and Action Plan, which included:

- A thorough desktop review to compile all ecological data made available
- A discussion paper to identify ecological knowledge gaps that could be filled with further survey work
- Field surveys to build upon the existing ecological knowledge
- A Biodiversity Action Plan to promote, protect and enhance biodiversity values within the municipality
- Stakeholder consultation to provide input from the important stakeholders such as Council departments, contractors, Boon Wurrung Foundation, environmental organisations and local naturalists in the community.

The results of the data review have been provided to the City of Port Phillip in an Excel spreadsheet, and are discussed in this report. The aims of the data review and this Discussion Paper are to:

- Provide the City of Port Phillip with a complete list of ecological data recorded within or immediately adjoining the municipality
- Guide where future ecological field surveys should be completed as part of the next phase of the Biodiversity Study and Action Plan project
- Consider where future citizen science BioBlitz field surveys could target

The methods of assessment and results of the investigation are presented herein.

1.1 Study area

The study area includes the entire City of Port Phillip municipality, approximately 20.62 km² in size. The City of Port Phillip lies within the Port Phillip and Westernport Catchment Management Authority region and Gippsland Plain bioregion. Bioregions are used to classify the environment using a range of attributes such as climate, geomorphology, geology, soils and vegetation. The Gippsland Plain bioregion includes flat low lying coastal and alluvial plains with a gently undulating terrain dominated by sandy barrier dunes and fertile floodplains and swampy flats (DELWP 2019a).

The municipality has been highly modified due to the close proximity to Melbourne's central business district, approximately 2.5 km away. The area is mainly utilised for residential, industrial, and commercial purposes, currently limiting the diversity of species to those that have been able to withstand the highly urbanised environment. Immediately adjoining the western boundary of the Port Phillip municipality is the Port of Melbourne, a major shipping terminal that may be a source of potentially new invasive biota entering Australia via international cargo ships.



The study area does support a range of small vegetated areas and larger patches of green space such as Albert Park, J L Murphy Reserve, St Kilda Botanic Gardens, M O Moran Reserve, as well as over 11 km of foreshore. These areas of green space provide important habitat and connectivity for native flora and fauna species to persist.

The geology of the municipality is often referred to as the 'sandbelt', primarily consists of coastal dunes from the Quaternary period or older (Cenozoic period) dunes that have formed into consolidated siliclastic rocks. Other geologies exist in the municipality, though at a much smaller scale. These include Quaternary alluvium along the banks of the Yarra River, Cenozoic volcanic rocks to the north of Albert Park Lake and a small outcrop of Silurian sedimentary rock (mudstone, siltstone, sandstone and conglomerate) (GeoScience 2019).

The following climate summary is from the nearest weather station, located at Essendon Airport approximately 11 km north west of the study area (BOM 2019). The long-term (1929-2019) average annual rainfall is 585.6 mm per year, mostly falling in October and November (and December), and least in March. However, this average rainfall has reduced by 15% to an average of 498.3 mm per year in more recent years (1981-2010). The warmest month is January with an average daily maximum of 26.6°C while the coldest is July with an average daily maximum of 13.1°C.

Port Phillip Discussion Paper



Study Area and Survey Locations

Figure 1. The City of Port Phillip study area and sites recommended for further ecological investigations.






LEGEND

Local Government Area

Survey Locations

Public Open Spaces

1:30,300 at A3



8



2 METHODS

2.1 Data Review

The collation of all available ecological data took place in October and November 2019. The following sources were collected and transferred into a single ecological dataset for the municipality:

Online databases (search included the municipality area plus a 1 km buffer, completed on 7 October 2019)

- Victorian Biodiversity Atlas (VBA) (DELWP 2019b)
- Atlas of Living Australia (ALA 2019)
- Environment Protection and Biodiversity Conservation Act 1999 (EPBC Act) Protected Matters Search Tool (DoEE 2019)
- eBird Checklist for Port Phillip (downloaded on the 21 October 2019) (The Cornell Lab of Ornithology 2019)
- Birdata species list for Port Phillip Municipality (download on the 13 November 2019) (Birdlife Australia 2019)

Existing ecological reports

• Flora species list from the Foreshore Vegetation Management Plan taken in March/April 2015 (Practical Ecology 2015)

Local species lists (provided by City of Port Phillip, Port Phillip EcoCentre and Westgate Biodiversity – Bili Nursery and Landcare)

- St Kilda Botanic Gardens bird species list (City of Port Phillip 2009)
- Westgate Park bird species list (Westgate Biodiversity- Bill Nursery and Landcare 2018)
- Flora species list (Westgate Biodiversity- Bill Nursery and Landcare 2012)
- Albert Park bird species list collected by Mary Ellen Talmage (Port Phillip EcoCentre 2017)
- BioBlitz Adventure September 2018 Elsternwick Park and Elster Creek (Port Phillip EcoCentre 2018)
- Terrestrial and aquatic invertebrate species list for Elster Creek (Port Phillip EcoCentre no date)
- Vertebrate fauna species list for Elster Creek (Port Phillip EcoCentre 2015)
- Combined shoreline Shell surveys (Port Phillip EcoCentre 2019)
 - St Kilda Beach (2008-2017)
 - St Kilda Beach West (2012-2017)
 - St Kilda Pier (2011-2019)
- Bird Species Checklists compiled by Peter Parrington (Parrington 2019)
 - Westgate Park (Andrew McCutcheon and Friends of Westgate Park from March 2007)
 - Perc White Reserve (Peter Parrington from September 2018, eBird from April 2012)
 - Garden City Reserve (Peter Parrington from February 2019)
 - JL Murphy Reserve
 - 109 Light Rail (Peter Parrington from July 2018, eBird from July 2012)
 - Edwards Pk/Lagoon Reserve (eBird from December 2010 to September 2015, Peter Parrington from February 2019)



- Gasworks Park (Rob Youl and Friends of Gasworks Park from 2014)
- St Vincent's Gardens (eBird from April 2016, Rob Youl & Peter Parrington from August 2019)
- Albert Park (Mary Ellen Talmage from 1979)
- West St Kilda/Catani Gardens/ St Kilda Pier (eBird intermittently from January 1986)
- Peanut Reserve
- St Kilda Botanical Gardens (eBird from May 2006 including Andrew McCutcheon and Neil Blake '07 – '09)
- Elster Ck/ Point Ormond/ Elwood Park (Gio Fitzpatrick et al from November 2009)
- Elsternwick Park (Gio Fitzpatrick and others from November 2009)
- Ripponlea (eBird from July 2013)
- Port Phillip Foreshore (eBird)

The data sets were merged into a complete species list for the municipality with reference to the data source included.

A review of the data then took place once the sources had been combined to:

- Remove duplicate records
- Removal of terrestrial vertebrate fauna species with records older than 30 years whose habitat is unlikely to persist in the area currently
- Removal of species listed in the protected matters search tool based on potential presence habitat
- The VBA, Birdlife and ebird were the primary sources as the records have been peer reviewed
- Remove a species with insufficient taxonomic information provided such as a generic common name e.g. "skink"
- Update flora taxonomy

As the VBA search was conducted with a 1 km buffer around the municipality, all flora species recorded within the Royal Botanic Gardens were included in the original search. As many of these species are planted, and not naturalised, flora species in this area were reviewed and removed if unlikely to occur in the area naturally. As a result, 73 plant species were also removed.

2.1.1 Determining the year of last record

A year of last record was used to help in determining whether a species is still likely to occur within the study area. The year of last record was determined based on the latest year or record for each species across all data sets. For datasets with a date range (e.g. bird species lists dated as "records from 2012- 2018') the earlier date was used as the latest record. For records that did not include a date (e.g. DoEE 2019, ALA 2019, Birdlife Australia 2019) no date was included.

2.2 Consultation

Arcadis held a stakeholder consultation workshop with City of Port Phillip on 12 November 2019 to summarise the datasets included in the data review and determine if additional datasets were available that had not yet been included. The workshop was also used to discuss the flagship and keystone species, field survey types (e.g. flora, general fauna, bat, bird) and locations based on knowledge of where the largest data deficiencies were located.



This consultation session was attended by:

- Renae Walton, Amanda Banks, Jonathan (Jack) Fisher, David Hehir, Greg Alcock (City of Port Phillip)
- Damien Connell (City Wide)
- Robert Anthony, Steve Partner and David Tournier (Boon Wurrung Foundation)
- Neil Blake (Port Phillip EcoCentre)
- Jo Samuel-King (Friends of Elster Creek)
- Gio Fitzpatrick (local naturalist)
- Judi Solomon and Rob Youl (Biolinks Alliance)

2.3 Species attribute designations

Each species was assigned the following information, as relevant:

- Origin
 - Introduced (*)
 - Victorian native but populations/stands may be introduced to the Port Phillip municipality (#)
 - Uncertain (U) only applies to flora species.
 - Native/ Uncertain origin¹ fauna species (BLANK)

Table 1 Discipline and life form (plants) or guild (animals) assigned to each species recorded in the data review, Port Phillip municipality (November 2019).

Discipline	Life form/Guild
• Flora	 Algae Bryophyte (liverworts, hornworts and mosses) Epiphyte (a plant that grows on another plant) Fern Fern allies (fern like but not true ferns) Forb (herbaceous plant that in not a graminoid) Mallee tree Marine non-tufted Graminoid (graminoid refers to herbaceous plant with grass-like leaves) Non-tufted Graminoid Palm Scramble/Vine Shrub Tree Tufted Graminoid
Aquatic Fauna	 Bird Crustaceans
Aquatic invertebrates	– Fish – Frog
Marine Fauna	 Invertebrates (Spiders, worms, insects etc.) Mammals
Terrestrial Fauna	 Marine invertebrates (Jellyfish, worms, starfish, tunicates etc.) Mollusc Reptiles

¹ The origin for several groups of species is not well documented, most notably fungi, invertebrates and marine species. The origin of these has been left blank unless known to be introduced.



Discipline	Life form/Guild
• Fungi	– Fungi – Lichen
Protista	– Slime Mould

- Conservation statuses as listed under the following:
 - Commonwealth Environment Protection and Biodiversity Conservation Act 1999 (EPBC Act)
 - Critically endangered (CR)
 - Endangered (EN)
 - Vulnerable (VU)
 - Conservation Dependent (CD)
 - Victorian Flora and Fauna Guarantee Act 1988 (FFG Act)
 - Listed as Threatened (L)
 - Nominated for listing as threatened (N)
 - Rejected for listing as threatened; taxon ineligible (X)
 - Victorian rare or threatened (VROT) species as classified by the Department of Environment, Land Water and Planning (DELWP) in the advisory lists for flora (DEPI 2014), vertebrate fauna (DSE 2013) and invertebrate fauna (DSE 2009)
 - Regionally Extinct (rx)
 - Critically Endangered (cr)
 - Endangered (en)
 - Vulnerable (v)
 - Near Threatened (nt)
 - Rare ®
 - Data Deficient (dd)
 - Poorly Known (k)
- Year of last record where known
- Keystone species: species that are important for the ecological function and services they provide.
- Flagship species: iconic species that represent important cultural, ecological and amenity values of the Port Phillip municipality.

2.3.1 Susceptibility to threats

Groups of species most susceptible to the following threats were also identified:

- Climate change
- Management practices/policies
- Urban development pressure

This was undertaken based on the authors knowledge and experience of the likely impacts of the threats, a review of key literature and consultation with relevant stakeholders, notably the EcoCentre and natural resource management staff/contractors.



2.4 Nomenclature, taxonomy and conservation status

Plant taxonomy and the use of common names follow the online Victorian Biodiversity Atlas (DELWP 2019a) where possible. For fauna, common names are generally used in the text.

Where an asterisk (*) precedes a plant or animal name, it is used to indicate those which are not indigenous to Victoria. A hash (#) is used to denote a Victorian indigenous plant species that is generally accepted as not indigenous i.e. outside of its natural range where recorded within the study area.

The conservation status of species was determined using DELWP's advisory lists (DEPI 2014, DSE 2013, DSE 2009) and separately for listings under the Commonwealth EPBC Act 1999 and Victorian FFG Act.

Although there are no direct legal requirements that flow from inclusion of a species in the advisory lists, taxa assessed as rare, vulnerable or endangered in this list are considered through native vegetation planning permit approval and offset processes under Victoria's Native Vegetation Removal Regulations (DELWP 2017).

2.5 Limitations

The results of the data review are only as good as the data available from the various resources included. There is potential for errors in the dataset if the source data includes errors in the species recorded, location coordinates, etc.

For the flora dataset, it is notable that many of the plant species recorded are likely based on planted individuals that have not actually naturalised (i.e. are not recruiting naturally). For exotic species that are not native to Victoria, the implications of this limitation are relatively minor, however for Victorian native species that occur in the general region, it poses the question over the locally indigenous nature of the species. Without visiting each species record to confirm if it has naturalised, there is no way to confirm the validity of these records, thus a precautionary approach has been taken when assigning the origin of such species.

For the fauna dataset, many species lists provided only the common name. As it is often difficult to determine a species without the scientific name, an assumption was made to determine the species which were most likely. In cases where not enough information was provided i.e. a provided name was too vague/broad e.g. "skink", the species was removed from the list. Further, due to limited sources of up to date taxonomic information, not all fauna records species names could be updated to the most recent taxonomic name. Taxonomic updates were made where possible, otherwise defaulting to the name provided in the relevant data source.



3 SPECIES DIVERSITY IN THE MUNICIPALITY

A complete list of flora, fauna and fungal species recorded within the City of Port Phillip is provided in a separate spreadsheet (Attachment A). The following is a summary of the ecological data review findings.

3.1 Flora species

The results of the data review identified 1,059 flora species as previously recorded within the Port Phillip municipality. Of these, 102 are algae (most of which are marine macroalgae), 32 are bryophytes (mosses and liverworts) and 920 vascular plants (mistletoes, ferns, fern allies, forbs, shrubs, graminoids, scramblers/vines and trees).

Table 2 documents the proportional origin of these species. The vast majority of algae and bryophytes are indigenous to the municipality (98% and 88% respectively), while for vascular plants there is a much higher proportion of exotic species with 54% considered indigenous. Two species, Coast Tea-tree *Leptospermum laevigatum* and Coast Wattle *Acacia longifolia* subsp. *sophorae*, are considered indigenous along the coast but naturalised outside their natural range in areas more than about 0.5 km away. There have also been large numbers of plantings of Victorian native species in parks and residential and botanic gardens, however it is likely that many of these are not part of the original flora for the City of Port Phillip. For species with distributions that are clearly outside the municipality, these have been considered introduced, however for species that have naturally nearby distributions these have been considered as native but some stands may be alien.

Flora group	Indigenous	Indigenous but non- coastal population likely alien	Native but some stands may be alien	Introduced	Uncertain
Algae	100 (98%)	-	-	2 (2%)	-
Bryophytes	28 (88%)	-	-	4 (12%)	-
Vascular plants	494 (54%)	2 (<1%)	62 (7%)	358 (39%)	4 (<1%)

Table 2. Number of species for each origin type within the three main flora groupings.



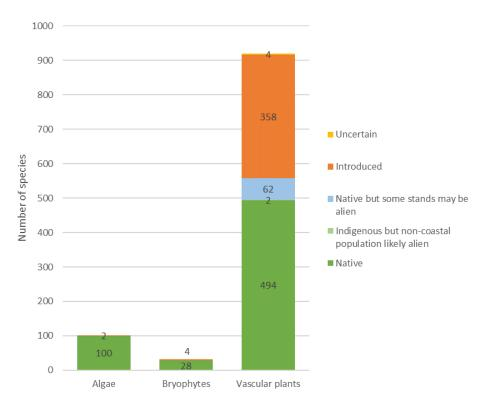


Figure 2. Origin of flora species previously recorded within the Port Philip municipality.

3.1.1 Threatened flora

Of the indigenous flora species identified in the data review, one is listed under the EPBC Act and five are listed under the FFG Act (plus one nominated species) and 16 are classified as rare or threatened in Victoria (DEPI 2014).

See Table 3 for full list of threatened flora species within the Port Phillip municipality including those that are not considered or likely to be indigenous within the study area.

Table 3 Threatened flora species within the Port Phillip Municipality

Key:	VROT en vu r k	Victorian Rare or threatened species in Victoria (DEPI 2014) Classified as Endangered in Victoria Classified as Vulnerable in Victoria Classified as Rare in Victoria Classified as Poorly known in Victoria but thought to be rare or threatened
	FFG	Victorian Flora and Fauna Guarantee Act 1988
	L	Listed as threatened under the FFG Act
	N	Nominated for listing under the FFG Act
	Х	Rejected for listing under the FFG Act
	EPBC	Commonwealth Environment Protection and Biodiversity Conservation Act 1999
	CR	Listed as Critically Endangered under the EPBC Act
	EN	Listed as Endangered under the EPBC Act
	VU	Listed as Vulnerable under the EPBC Act
	()	Species not considered indigenous to the Port Phillip municipality



Scientific Name	Common Name	VROT	FFG	EPBC	Origin	Year of last record
Acacia howittii	Sticky Wattle	®			Native but some stands may be alien	2015
Acacia uncifolia	Coast Wirildra	r				2012
Atriplex paludosa subsp. paludosa	Marsh Saltbush	®			Native but some stands may be alien	2015
Banksia spinulosa var. cunninghamii	Hairpin Banksia		Ν			2015
Callitriche umbonata	Winged Water- starwort	r	Х			1909
Carpobrotus glaucescens	Bluish Pigface	®			Native but some stands may be alien	Year not recorded
Cladium procerum	Leafy or Tall Twig Rush	r			-	2012
Comesperma polygaloides	Small Milkwort	vu	L			Year not recorded
Coprosma perpusilla	Creeping Coprosma	®			Native but some stands may be alien	Year not recorded
Coronidium gunnianum	Pale Everlasting	vu			· ·	2012
Corymbia maculata	Spotted Gum	(vu)			Native but some stands may be alien	2015
Craspedia canens	Billy Buttons	en	L			2012
Cullen tenax	Tough Scurf- pea, Emu's Foot	en	L			2012
Dianella callicarpa	Swamp Flax-lily	®			Native but some stands may be alien	1991
Eucalyptus brookeriana	Brooker's Gum	®			Native but some stands may be alien	2013
Eucalyptus crenulata	Buxton Gum	(en)	(L)	(EN)	Native but some stands may be alien	2015
Eucalyptus globulus subsp. maidenii	Maiden's Gum	®			Native but some stands may be alien	2013
Eucalyptus polybractea	Blue Mallee	®			Native but some stands may be alien	2015
Euphrasia collina subsp. muelleri	Purple Eyebright	en	L	EN		Year not recorded
Euphrasia scabra	Rough Eyebright	en	L			Year not recorded
Grevillea infecunda	Anglesea Grevillea	(vu)	(L)	(VU)	Native but some stands may be alien	Year not recorded
Heterozostera nigricaulis	Australian Grass-wrack	r				2009
Hibiscus insularis	Philip Island Hibiscus			(CR)	Introduced	Year not recorded
Kunzea leptospermoides	Yarra Burgan	k				2012
Lawrencia spicata	Salt Lawrencia	r				2012
Lotus australis	Austral Trefoil	k				2012
Malva preissiana	Australian Hollyhock	vu				2012
Melaleuca armillaris subsp. armillaris	Giant Honey- myrtle	®			Native but some stands may be alien	2016
Philydrum Ianuginosum	Woolly Waterlily	(vu)			Uncertain	2012
Ranunculus papulentus	Large River Buttercup	k				2012
Roepera billardierei	Coast Twin-leaf	r				2015



3.2 Fauna species

The results of the data review identified 1,090 fauna species as previously recorded or potential habitat occurring (for EPBC Act listed species) within the Port Phillip municipality. Of these, 464 are vertebrate species including 276 birds, 115 fish, nine frogs, 34 mammals (17 marine mammals) and 30 reptiles. Of the 626 invertebrate species, 23 are crustaceans, 52 are marine invertebrates (jellyfish, worms, starfish, tunicates etc.), 127 are molluscs and 424 are other invertebrates (spiders, insects, worms etc.).

Table 4 and Figure 3 document the number of species in each origin category for each fauna guild. The vast majority of species in each fauna guild are indigenous to the municipality, though it should be noted that the origin of species in some guilds is not well documented.

Fauna guild	Native	Native but some stands may be alien	Introduced
Vertebrates			
Birds	257		19
Fish	106	1	8
Frogs	9		
Mammals	27		7
Reptile	29		1
Invertebrates			
Crustaceans	20		3
Marine Invertebrates (jellyfish, worms, starfish, tunicates etc.)	42		10
Molluscs	117	1	9
Other invertebrates (spiders, insects, worms etc.)	406	5	13

Table 4. Number of fauna species for each origin type within the different fauna guilds.



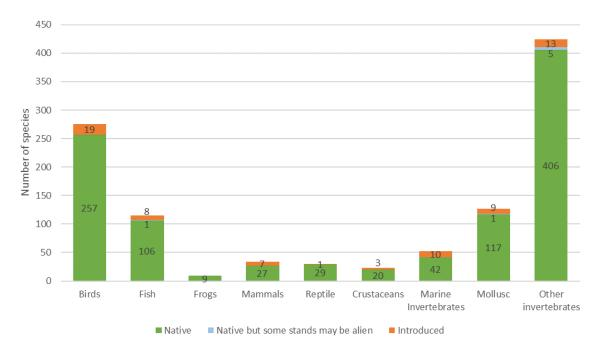


Figure 3. Origin of fauna species previously recorded within the Port Philip municipality.

3.2.1 Threatened fauna

Of the indigenous fauna species identified in the data review, 24 are listed under the EPBC Act, 43 are listed under the FFG Act and 67 are classified as threatened in Victoria (DSE 2009, 2013). These included 53 bird, five fish, two frog, eight mammal and five reptile species. See Table 5 for full list of threatened fauna species within the Port Phillip municipality.

There is a notable absence of threatened invertebrate species, with none having been recorded in the municipality. This is the unfortunate result of a bias in the process of getting species recognised as rare or threatened as it relies on input from experts and the community. There is generally less funding, fewer experts and overall less interest in many of the invertebrate taxonomic groups, and as such fewer have been listed or classified as threatened. This point is worth raising as invertebrates comprise 57% of the fauna species recorded in Port Phillip, and it is considered more likely that at least some should be considered rare or threatened.



Table 5 Threatened fauna species within the Port Phillip municipality

- Key: VROT Victorian Rare or threatened species in Victoria (DEPI 2014)
 - cr Classified as Critically Endangered in Victoria
 - en Classified as Endangered in Victoria
 - vu Classified as Vulnerable in Victoria
 - nt Classified as Near Threatened in Victoria
 - dd Classified as Data Deficient in Victoria
 - FFG Victorian Flora and Fauna Guarantee Act 1988
 - L Listed as threatened under the FFG Act
 - N Nominated for listing under the FFG Act
 - X Rejected for listing under the FFG Act
 - EPBC Commonwealth Environment Protection and Biodiversity Conservation Act 1999
 - CR Listed as Critically Endangered under the EPBC Act
 - EN Listed as Endangered under the EPBC Act
 - VU Listed as Vulnerable under the EPBC Act
 - Applies to Ardea intermedia plumifera

Λ

Year not recorded Date of record not accessible in the ALA (2019) and Birdlife Australia (2019) datasets

Life Form/Guild	Scientific Name	Common Name	VROT	FFG	EPBC	LAST RECORD
Bird	Accipiter novaehollandiae	Grey Goshawk	vu	L		2016
Bird	Actitis hypoleucos	Common Sandpiper	vu			2017
Bird	Anseranas semipalmata	Magpie Goose	nt	L		2015
Bird	Ardea intermedia	Intermediate Egret	en	L	EN ^	2015
Bird	Ardea alba modesta	Eastern Great Egret	vu	L		2018
Bird	Aythya australis	Hardhead	vu			2019
Bird	Biziura lobata	Musk Duck	vu			2019
Bird	Botaurus poiciloptilus	Australasian Bittern	en	L	EN	2015
Bird	Ceyx azureus	Azure Kingfisher	nt			2008
Bird	Chalcites osculans	Black-eared Cuckoo	nt			2015
Bird	Chlidonias hybrida	Whiskered Tern	nt			2018
Bird	Chlidonias leucopterus	White-winged Black Tern	nt			2015

Life Form/Guild	Scientific Name	Common Name	VROT	FFG	EPBC	LAST RECORD
Bird	Circus assimilis	Spotted Harrier	nt			2015
Bird	Egretta garzetta	Little Egret	en	L		2015
Bird	Falco subniger	Black Falcon	vu	L		2015
Bird	Gallinago hardwickii	Latham's Snipe	nt			2018
Bird	Geopelia cuneata	Diamond Dove	nt	L		2015
Bird	Haematopus fuliginosus	Sooty Oystercatcher	nt			2019
Bird	Haliaeetus leucogaster	White-bellied Sea-Eagle	vu	L		2015
Bird	Hirundapus caudacutus	White-throated Needletail	vu	L	VU	2015
Bird	Hydroprogne caspia	Caspian Tern	nt	L		2019
Bird	Larus pacificus	Pacific Gull	nt			2019
Bird	Lathamus discolor	Swift Parrot	en	L	CR	2018
Bird	Lewinia pectoralis	Lewin's Rail	vu	L		2015
Bird	Lophochroa leadbeateri	Major Mitchell's Cockatoo	vu	L		2015
Bird	Macronectes giganteus	Southern Giant-Petrel	vu	L	EN	1980
Bird	Ninox strenua	Powerful Owl	vu	L		2018
Bird	Numenius madagascariensis	Eastern Curlew	vu	L	CR	2015
Bird	Nycticorax caledonicus	Nankeen Night Heron	nt			2019
Bird	Oxyura australis	Blue-billed Duck	en	L		2019
Bird	Pachyptila turtur	Fairy Prion	vu			1980
Bird	Pedionomus torquatus	Plains-wanderer	cr	L	CR	1985
Bird	Pelagodroma marina	White-faced Storm-Petrel	vu			2010
Bird	Pelecanoides urinatrix	Common Diving-Petrel	nt			2012
Bird	Phalacrocorax fuscescens	Black-faced Cormorant	nt			2018
Bird	Phalacrocorax varius	Pied Cormorant	nt			2019
Bird	Phoebetria palpebrata	Light-mantled Sooty Albatross		L		1977

Life Form/Guild	Scientific Name	Common Name	VROT	FFG	EPBC	LAST RECORD
Bird	Platalea regia	Royal Spoonbill	nt			2017
Bird	Plegadis falcinellus	Glossy Ibis	nt			2018
Bird	Polytelis alexandrae	Princess Parrot			VU	2019
Bird	Porzana pusilla	Baillon's Crake	vu	L		2018
Bird	Spatula rhynchotis	Australasian Shoveler	vu			2018
Bird	Sterna striata	White-fronted Tern	nt			2015
Bird	Sternula albifrons	Little Tern	vu	L		2016
Bird	Sternula nereis	Fairy Tern	en	L	VU	2015
Bird	Stictonetta naevosa	Freckled Duck	en	L		2014
Bird	Synoicus chinensis	King Quail	en	L		2007
Bird	Thalassarche cauta	Shy Albatross	vu	L	VU	2015
Bird	Thalassarche melanophris	Black-browed Albatross	vu		VU	1978
Bird	Tringa nebularia	Common Greenshank	vu			2015
Bird	Turnix pyrrhothorax	Red-Chested Button-Quail	vu	L		2018
Bird	Turnix velox	Little Button-quail	nt			2015
Bird	Xenus cinereus	Terek Sandpiper	en	L		Year not recorded
Fish	Carcharodon carcharias	Great White Shark	vu	L	VU	2015
Fish	Maccullochella macquariensis	Trout Cod	cr	L	EN	2002
Fish	Macquaria ambigua	Golden Perch	nt	Х		2002
Fish	Nannoperca obscura	Yarra Pygmy Perch	vu	L	VU	Year not recorded
Fish	Seriolella brama	Blue Warehou			CD	Year not recorded
Frog	Litoria raniformis	Growling Grass Frog	en	L	VU	1996
Frog	Pseudophryne bibronii	Brown Toadlet	en	L		Year not recorded
Mammals	Arctocephalus pusillus doriferus	Australian Fur Seal		Х		2016
Mammals	Dasyurus viverrinus	Eastern Quoll	rx	L	EN	Year not recorded

Life Form/Guild	Scientific Name	Common Name	VROT	FFG	EPBC	LAST RECORD
Mammals	Eubalaena australis	Southern Right Whale	cr	L	EN	2006
Mammals	Megaptera novaeangliae australis	Southern Humpback Whale	vu	L	VU	2000
Mammals	Mirounga leonina	Southern Elephant Seal			VU	2001
Mammals	Ornithorhynchus anatinus	Platypus		Ν		1963
Mammals	Pteropus poliocephalus	Grey-headed Flying-fox	vu	L	VU	2018
Mammals	Tursiops australis	Burrunan Dolphin	en	L		2015
Reptiles	Chelodina longicollis	Eastern Snake-necked Turtle	dd			2015
Reptiles	Dermochelys coriacea	Leathery Turtle	cr	L	EN	Year not recorded
Reptiles	Emydura macquarii	Murray River Turtle	vu			2019
Reptiles	Pseudemoia rawlinsoni	Glossy Grass Skink	vu			1972
Reptiles	Tympanocryptis pinguicolla	Grassland Earless Dragon	cr	L	EN	1912



3.3 Fungal and protist species

The results of the data review found a total of 113 fungal (including seven lichen species) and two protists (slime moulds) are known to occur within the Port Phillip municipality.

The origin of fungal species is not well documented and often difficult to determine as many species can disperse very long distances on wind currents, event reaching the Troposphere and Stratosphere for dispersal around the globe (Smith et al 2009). Two fungal species have been identified as introduced while all other fungus, lichen and slime mould species are currently documented as native (Table 6; Figure 4).

Taxonomic groupNativeIntroducedFungi1042Lichens70Slime moulds20

Table 6. Number of native and introduced fungus, lichen and slime mould species.

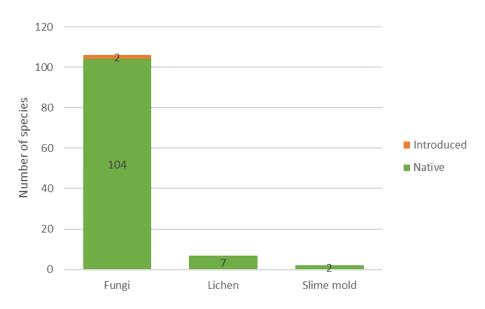


Figure 4. Origin of fungus species previously recorded within the Port Philip municipality.

3.3.1 Threatened fungi and protists

It is likely that at least some fungus or protist species occurring within the Port Phillip municipality would qualify as rare or threatened. However, like invertebrates, less research into the conservation status of these less popular taxonomic groups has been conducted, so none are yet assigned a conservation status.



4 KEYSTONE AND FLAGSHIP SPECIES

4.1 Keystone species

Keystone species provide important ecological function such as notable feeding resources, sand dune stability, or important habitat features.

4.1.1 Keystone flora

The 22 most notable keystone species include marine and terrestrial sand dune binding species such as Spinifex and Seagrasses, and prolific and seasonally flowering canopy species that provide a seasonal feeding resource, a variety of habitats for fauna and affect the microclimate surrounding them. Table 7 lists the most notable keystone species as identified by the authors and during the consultation phase.

Table 7. Keystone flora species within the Port Phillip municipality

Key:	VROT	Victorian Rare or threatened species in Victoria (DEPI 2014)
	r	Classified as Rare in Victoria

Table 7Scientific Name	Common Name	VROT	Origin	Reasoning for keystone status		
Allocasuarina verticillata	Drooping Sheoak			Habitat for many insects and bats		
Atriplex cinerea	Coast Saltbush			Dune stability		
Banksia integrifolia subsp. integrifolia	Coast Banksia			Winter flowering		
Eucalyptus camaldulensis var. camaldulensis	River Red-gum			_		
Eucalyptus cephalocarpa	Silver-leaf Stringybark					
Eucalyptus leucoxylon subsp. connata	Melbourne Yellow Gum, White Ironbark			-		
Eucalyptus leucoxylon subsp. pruinosa	Waxy Yellow-gum			_		
Eucalyptus macrorhyncha	Red Stringybark			_		
Eucalyptus melliodora	Yellow Box			Feeding and habitat		
Eucalyptus microcarpa	Grey Box					
Eucalyptus muelleriana	Yellow Stringybark	_				
Eucalyptus obliqua		-				
<i>Eucalyptus ovata</i> subsp <i>. ovata</i>	Swamp Gum					
Eucalyptus radiata subsp. radiata	Narrow-leaf Peppermint			-		
Eucalyptus viminalis subsp. pryoriana	Coast Manna-gum					
Ficus carica	Fig		Introduced	Feeding resource for		
Ficus macrophylla	Moreton Bay Fig		Introduced	Grey-headed Flying-fox		
Heterozostera nigricaulis	Australian Grass- wrack			- Seagrasses provide		
Lepilaena bilocularis	Water-Mat	r		important feeding and		
Lepilaena cylindrocarpa	Water-Mat			nursery resources for		
Ruppia megacarpa	Large-fruit Tassel			 many marine species 		
Ruppia polycarpa	Many-fruit Tassel			-		
Spinifex sericeus	Hairy Spinifex			Dune stability		
Zostera muelleri	Dwarf Grass-wrack			Seagrasses provide important feeding and nursery resources for many marine species		



4.1.2 Keystone fauna

Fauna species identified as keystone during the consultation phase include the entire suite of 626 invertebrate species (crustaceans, marine invertebrates, molluscs and other invertebrates) and the Australian Anchovy *Engraulis australis* as they are significant food resource to a wide variety of fauna in the food-web. Many are also important pollinators or decomposers. The Grey-headed Flying-fox *Pteropus poliocephalus* is also considered Keystone as it is also a significant pollinator.

Guild	Species or group	Reasoning for Keystone Status		
	Crustaceans			
la contra la contra de contra d	Marine Invertebrates (jellyfish, worms, starfish, tunicates etc.)	Invertebrates are important		
Invertebrates	Molluscs	food resources, pollinators and/or decomposers		
	Other invertebrates (spiders, insects, worms etc.)	-		
Fish	Engraulis australis	Food resource for many		
FISH	(Australian Anchovy)	species		
Manuala	Pteropus poliocephalus	Dellinetien		
Mammals	(Grey-headed Flying-fox)	Pollination		

Table 8 Keystone fauna species

4.1.3 Keystone fungal and protist species

Many fungal and protist species provide important ecological functions (e.g. decomposing biological material) and have important relationships with species. Of all the species in this group, one was identified during the consultation phase as keystone due to its symbiotic relationship with plants, particularly Eucalypts: *Scleroderma cepa*, a type of Puff Ball.

4.2 Flagship species

Flagship species act as nature ambassadors, icons or symbols to improve the wider community's connection with understanding of and appreciation for the natural world. The species selected in this task largely comprise indigenous species and include some common easy to observe species along with some culturally significant species and less common but important species.

During the consultation phase, stakeholders were asked to nominate flagship species they think characterise the Port Phillip municipality. The following lists of species identified is quite extensive but provides a good snapshot through which further refinement or selection can be made to better target the intended purpose of advertising and promotion, etc.

4.2.1 Flagship flora

Flagship flora include characteristic Australian species that are indigenous to the region such as Eucalypts, Wattles, Banksias and the dominant grasses such as Hairy Spinifex, Kangaroo



Grass *Themeda triandra*, Spear Grass *Austrostipa* species and Wallaby Grass *Rytidosperma* species. Other species considered Flagship include Murnongs, Noon-flowers and saltmarsh species due to the cultural and/or ecological value.

One introduced species is also considered to be a Flagship species: Canary Island Palm *Phoenix canariensis.* It has been widely planted as an iconic foreshore feature and highlights the current level of disconnection that much of the wider community has with local biodiversity and nature. To improve biodiversity values, it is not considered a species requiring further promotion in future plantings.

In total 64 flora species are considered flagship species (Table 9).

Scientific Name	Common Name	Origin
Acacia acinacea	Gold-dust Wattle	
Acacia brownii	Heath Wattle	
Acacia dealbata	Silver Wattle	
Acacia leprosa	Cinnamon Wattle	Native but some stands may be alien
Acacia longifolia subsp. sophorae	Coast Wattle	Indigenous but non-coastal populations likely alien
Acacia mearnsii	Black Wattle	
Acacia obliquinervia	Mountain Hickory Wattle	
Acacia oxycedrus	Spike Wattle	
Acacia paradoxa	Hedge Wattle	
Acacia provincialis	Wirildra, Swamp Wattle	
Acacia pycnantha	Golden Wattle	
Acacia stricta	Hop Wattle	
Acacia suaveolens	Sweet Wattle	
Acacia verniciflua	Varnish Wattle	
Actites megalocarpus	Dune Thistle	
Allocasuarina verticillata	Drooping Sheoak	
Atriplex cinerea	Coast Saltbush	
Austrostipa elegantissima	Elegant Spear-grass	
Austrostipa flavescens	Coast Spear-grass	
Austrostipa mollis	Supple Spear-grass	
Austrostipa nodosa	Knotty Spear-grass	
Austrostipa scabra subsp. falcata	Rough Spear-grass	
Austrostipa scabra subsp. scabra	Rough Spear-grass	
Austrostipa stipoides	Prickly Spear-grass	
Austrostipa stuposa	Quizzical Spear-grass	
Banksia integrifolia subsp. integrifolia	Coast Banksia	
Banksia marginata	Silver Banksia	
Carpobrotus modestus	Inland Noonflower, Pigface	

Table 9 Flagship flora species representing the City of Port Phillip



Scientific Name	Common Name	Origin
Carpobrotus rossii	Karkalla	
Disphyma crassifolium subsp. clavellatum	Rounded Noon-flower	
Distichlis distichophylla	Australian Salt-grass	
Eucalyptus leucoxylon subsp. connata	Melbourne Yellow Gum	
Eucalyptus leucoxylon subsp. pruinosa	Waxy Yellow-gum	
Eucalyptus macrorhyncha	Red Stringybark	
Eucalyptus melliodora	Yellow Box	
Eucalyptus microcarpa	Grey Box	
Eucalyptus muelleriana	Yellow Stringybark	
Eucalyptus obliqua	Messmate Stringybark	
Eucalyptus ovata subsp. ovata	Swamp Gum	
Eucalyptus radiata subsp. radiata	Narrow-leaf Peppermint	
Eucalyptus viminalis subsp. pryoriana	Coast Manna-gum	
Kennedia prostrata	Running Postman	
Melaleuca lanceolata	Moonah	
Microseris scapigera	Yam Daisy	
Microseris walteri	Murnong	
Phoenix canariensis	Canary Island Palm	Introduced
Poa labillardierei var. labillardierei	Common Tussock-grass	moduced
Poa morrisii	Soft Tussock-grass	
Poa poiformis var. poiformis	Coast or Blue Tussock Grass	
Poa sieberiana var. sieberiana	Grey Tussock-grass	
Rytidosperma bipartitum	Leafy Wallaby-grass	
Rytidosperma caespitosum	Common Wallaby-grass	
Rytidosperma carphoides	Short Wallaby-grass	
Rytidosperma duttonianum	Brown-black Wallaby Grass	
Rytidosperma erianthum	Hill Wallaby-grass	
Rytidosperma fulvum	Copper-awned Wallaby-grass	
Rytidosperma geniculatum	Kneed Wallaby-grass	
Rytidosperma racemosum var. racemosum	Slender Wallaby-grass	
Rytidosperma setaceum var. setaceum	Bristly Wallaby-grass	
Salicornia quinqueflora subsp. quinqueflora	Beaded Glasswort	
Spinifex sericeus	Hairy Spinifex	
Sporobolus virginicus	Salt Couch	
Tecticornia arbuscula	Shrubby Glasswort	
Zostera muelleri	Dwarf Grass-wrack	



4.2.2 Flagship fauna

Flagship fauna comprises a suite of 45 iconic species such as the tourist attracting Little Penguin *Eudyptula minor* and the culturally significant Wedge-tailed Eagle *Aquila audax* and Australian Raven *Corvus coronoides,* along with some common and easily identifiable species such as the Black Swan *Cygnus atratus,* Grey Fantail *Rhipidura albiscapa* and Rakali (Water-rat) *Hydromys chrysogaster.* They also include groups of iconic species such as Dolphins, Whales, Shearwaters, Seagulls, Seahorses and Whiting.

Table 10 lists the flagship fauna species identified by the authors and during the consultation process.

Table 10 Flagship fauna species representing the City of Port Phillip

Key: VROT Victorian Rare or threatened species in Victoria (DEPI 2014)

- cr Classified as Critically Endangered in Victoria
 - en Classified as Endangered in Victoria
- vu Classified as Vulnerable in Victoria
- nt Classified as Near Threatened in Victoria
- FFG Victorian Flora and Fauna Guarantee Act 1988
 - L Listed as threatened under the FFG Act
- EPBCCommonwealth Environment Protection and Biodiversity Conservation Act 1999CRListed as Critically Endangered under the EPBC Act
 - EN Listed as Endangered under the EPBC Act
 - VU Listed as Vulnerable under the EPBC Act

Guild	Scientific Name	Common Name	VROT	FFG	EPBC	Flagship grouping
	Corvus coronoides	Australian Raven				Cultural significance
	Cygnus atratus	Black Swan				
	Cincloramphus cruralis	Brown Songlark				
	Cereopsis novaehollandiae	Cape Barren Goose				
	Puffinus gavia	Fluttering Shearwater				Shearwaters
	Ardea alba	Great Egret	Egret			
	Rhipidura albiscapa	Grey Fantail	ntail			Migratory
	Larus dominicanus	Kelp Gull				Seagulls
Birds	Dacelo novaeguineae	Laughing Kookaburra				
	Eudyptula minor	Little Penguin				
	Corvus mellori	Little Raven				Cultural significance
	Larus pacificus	Pacific Gull	nt			Seagulls
	Falco peregrinus	Peregrine Falcon				
	Haematopus longirostris	Pied Oystercatcher				
	Ninox strenua	Powerful Owl	vu	L		
	Calidris ruficollis	Red-necked Stint				
	Myiagra cyanoleuca	Satin Flycatcher				
	Ardenna tenuirostris	Short-tailed Shearwater				Shearwaters
	Chroicocephalus novaehollandiae	Silver Gull				Seagulls



Guild	Scientific Name	Common Name	VROT	FFG	EPBC	Flagship grouping
	Puffinus grisea	Sooty Shearwater				Shearwaters
	Malurus cyaneus	Superb Fairy-wren				
Birds	Lathamus discolor	Swift Parrot	en	L	CR	
	Podargus strigoides	Tawny Frogmouth				
	Aquila audax	Wedge-tailed Eagle				Cultural significance
	Hippocampus abdominalis	Bigbelly Seahorse				Seahorses
	Haletta semifasciata	Blue Weed Whiting				Whiting
	Sillaginodes punctatus	King George Whiting				Whiting
	Neoodax balteatus	Little Weed Whiting				Whiting
	Myxus elongatus	Sand Mullet				
Fish	Mugil cephalus	Sea Mullet				
	Hippocampus breviceps	Shorthead Seahorse				Seahorses
	Chrysophrys auratus	Snapper				
	Sillago bassensis	Southern School Whiting				Whiting
	Anguilla australis	Southern Shortfin Eel				
	Stigmatopora nigra	Widebody Pipefish				
Invertebrates	Papilio anactus	Dainty Swallowtail				
(Spiders, worms, insects etc.)	Opodiphthera eucalypti	Emperor Gum Moth				
	Tursiops australis	Burrunan Dolphin	en	L		Dolphins
	Tursiops truncatus	Common Bottle-nosed dolphin				Dolphins
	Pteropus poliocephalus	Grey-headed Flying-fox	vu	L	VU	
Mammals	Tursiops aduncus	Indian Ocean Bottlenose Dolphin				Dolphins
	Hydromys chrysogaster	Rakali				
	Delphinus delphis	Short-beaked Common Dolphin				Dolphins
	Megaptera novaeangliae australis	Southern Humpback Whale	vu	vu L VU		Whales
	Eubalaena australis	Southern Right Whale	cr	L	EN	Whales

4.2.3 Flagship fungal and protist species

One flagship fungal species was identified, Green-staining Coral *Ramaria abietina*. This species is a rare and beautiful coral fungus which was recently recorded in Westgate Park (Lyn Allison, pers. comm.).

ARCADIS Design & Consult for natural and huilt accent

5 SUSCEPTIBILITY TO THREATENING PROCESSES

The following summarises the species that are most susceptible to the threatening processes of climate change, urban development and management practices and policies. It's important to remember that nearly all species can be susceptible to these threats given appropriate circumstances, however the following relates to the species or groups of species most vulnerable.

5.1 Climate Change

In 2019, climate projections for Victoria and the Greater Melbourne region were developed by CSIRO and DELWP (Clarke et al 2019a, b). According to these reports the projected climate for Melbourne will show maximum and minimum daily temperatures continuing to increase over this century (very high confidence). Meanwhile rainfall will continue to be very variable over time, with a long-term projection of continued decline in winter and spring (medium to high confidence), and autumn (low to medium confidence), but with some chance of little change. There is expected to be an increase in the intensity of extreme rainfall events, but these will remain very variable in space and time. Overall, the climate of Melbourne could be more like the current climate of Wangaratta by the 2050s.

These changes will affect the ability of species to adapt and evolve, reside within ecosystems and migrate to more suitable environments. Given the above climate projections, the biodiversity groups considered to be most vulnerable to climate change include:

- Flora and fauna species restricted to foreshore and estuarine habitats:
 - As sea levels rise, habitats available for these species will be consumed within the sea and they will unlikely be able to re-establish further inland due to the presence of existing buildings and infrastructure. These primarily include plant species that occur within the Coastal Dune Grassland, Berm Grassy Shrubland, Coastal Dune Shrubland, Coast Banksia Woodland, Coastal Alkaline Scrub, Coastal Tussock Grassland, Estuarine Wetland, Estuarine Flats Grassland and Coastal Saltmarsh EVCs.
 - Migratory birds in the East Asian Australasian Flyway (EAAF) are at particular risk of rising sea levels as a result of climate change. An Australian study found that the loss of 23% to 40% of the migratory waterbirds' main coastal feeding areas due to sea level rise would result in a 70% decline in the population (Iwamura et al, 2013).
- · Flora species more sensitive to prolonged dry periods
 - With the predicted increased prevalence and severity of droughts, species along riparian fringes and dryland areas that are currently on the edge of their dryland extent will be more vulnerable to localised extinctions. The pressures of urban development, habitat modification and weeds will hinder or completely remove the ability of these vulnerable species to migrate across the landscape into more suitable environments. However, the response of many species or groups of species remains largely unknown as research continues. It is suspected that the drying climate will be challenging for the survival of some canopy species such as River Red-gums, and will likely effect recruitment of many species, however to what extent also depends on the accessibility of these values to a natural and/or artificial water sources. Further research into specific species/communities/reserves of concern is required to best inform the future management of bushland, parks and gardens across the municipality.
- The EPBC Act listed Swift Parrot is also at particular risk. Bennett et al. (1991) undertook
 modelling that details how the current range could be reduced by up to 50% in Victoria as
 a result of increased temperatures.

There is little information on the likely response to climate change for most fungus and slime mould species occurring with the City of Port Phillip. It is known that fungal reproduction, geographic distributions, physiology and activity have changed markedly in the last few decades, through direct climate change effects on fungal growth and indirect effects on their



habitats (Bidartondo et al 2018). These will have flow on effects given the important role fungi play in terrestrial decomposition and nutrient cycling, mycorrhizal relationships with plants and food resources for many animals. However, there are many information gaps requiring further investigation.

5.2 Urban development

Urban development within the municipality has imposed a number of threatening processes to biodiversity. These include direct impacts to biodiversity such as vegetation removal and habitat modification, as well as indirect impacts associated with pressures from human activities (e.g. trampling of dune vegetation), wildlife disturbance and predation by pet dogs and cats, weed and pest animal invasions (notably foxes) and litter for example.

To highlight some examples:

- The indirect threat of off-lead dogs in areas where migratory birds forage can have direct and indirect impacts. Migratory birds need to obtain enough energy resources for their long flights to other parts of the world. The impacts of interrupted feeding and excess energy expansion fleeing from dogs can reduce their ability to make the long flights, reduce their breeding capacity and result in starvation and death.
- Although not directly related to urban development, the location of the Little Penguin colony at the St Kilda breakwater provides an excellent opportunity for Melbourne residents and interstate and international visitors to view wildlife in a natural setting close to the Central Business District. The numbers of nightly visitors viewing the penguins has increased exponentially in recent years and now puts the penguins at physical and behavioural risk (Lustig 2019).
- The increase in fox populations in urban areas poses a significant risk to much of the wildlife across the City of Port Phillip, notably Black Swans, Little Penguins, migratory birds and Rakali. Like dogs off-lead, foxes can have direct (predation) and indirect (interrupted feeding and injury) impacts to wildlife that further jeopardise their survival.

Generally, biodiversity remaining in the municipality primarily consists of species that are more tolerant of negative impacts of urbanisation. However, some less resilient species do remain or occasionally visit. Efforts to provide safe habitats for more sensitive species could increase the biodiversity in the municipality.

At this stage there are no urban development plans known that are likely to have significant implications for biodiversity over and above the cumulative impacts on the wider ecosystem. Given that there is only a very small amount of native vegetation left within the municipality, it is very important to ensure it is retained wherever possible. Development proposals that involve native vegetation removal should demonstrate that all options available to avoid and minimise impacts have been investigated and pursued before being given planning approval.

5.3 Management practices and policies

There are a number of management practices and policies that could threatened the existence of indigenous biodiversity. These include practices such as beach grooming/combing, herbicide spraying and pedestrian and dog access to name just a few.

Through consultation with various stakeholders it is pleasing to report that Council's adaptive management program ensures that serious concerns raised are proactively addressed with timely practical action from the community and local government stakeholders.

A number of historic management practices and policies that can be detrimental to environmental values are still in place. These were identified during the consultation phase and are listed in Table 11 below. Investigations into the severity of these threats and alternative options should be undertaken.



During the consultation phase of this project, it has also been reported that several initiatives, such as the Cooperative Management Advisory Committee for St Kilda breakwater, and the City of Port Phillip's Natural Heritage Charter lapsed in the current decade. Similarly, the practice of regularly inviting comment from local naturalists on open space and tree management contract specifications appears to have also declined. To make use of the local natural history knowledge within the community and improve biodiversity outcomes, strategies to enhance and protect biodiversity within the city should be based on regular dialogue with key community and government stakeholders. This has been an essential step for the development of this Background Research and Discussion Paper, and will continue to be vital as the Biodiversity Action Plan is prepared for this project.

Site	Existing & potential biodiversity values	Threats
Perc White Res	Local native planting in early 1980s has attracted native birds including seasonally migratory species	Current maintenance practices unknown and likely not considering biodiversity corridor value
Station Pier	Limited value	Harbours Northern Pacific Seastars
Pickles Street dunes	A range of local native dune plants established with potential for further extension	Human traffic into fenced area destabilising some areas
Middle Park beach	Relatively small areas of established dune vegetation	Annual 1-2mm sea level rise compounds influence of St Kilda breakwater on eroding this section of foreshore with implications for low- lying Middle Park properties.
St Kilda West sandspit	Extensive area of shallows providing foraging habitat for migratory waders	Off-leash dog beach
St Kilda harbour	Seagrasses	Paddle board hire accessing water through seagrass area just north of St Kilda Pier
St Kilda harbour	Rakali and Little Penguins	Tourism and marine recreation impacts such as recreational watercraft, marina pollution and fishing line entanglement
Point Ormond offshore	Sea grasses and offshore reef	Occasional renourishment of Elwood beach with potential for sands to be eroded and relocated northwards to cover seagrasses and reef off Point Ormond
Point Ormond and Elwood Tea- tree Res.	Established linear corridor of local native plantings provides for seasonally migratory birds.	Overgrown shrub layer eclipsing understorey and ground-layer microhabitats. Pest animals including foxes and black rats.
Urban streets	Optimum stormwater quality	Plastic litter not removed from nature strips before lawn-mowing increases microplastic pollution load to stormwaters and the Bay.

Table 11. Historic management practices and policies that threaten biodiversity values within the City of Port Phillip, as identified by the Port Phillip EcoCentre.



Site	Existing & potential biodiversity values	Threats
		Environmental weeds (Gazanias) planted in streets threaten to invade dunes.
Inland parks	Vegetation in parks potentially supports a range of birds and other fauna.	Habitat structure typically found in amenity parks favours Noisy Miners to the detriment of small to medium sized bush birds. Whole length of dead branches removed, preventing potential hollow development or nesting crook.
Urban development	Water Sensitive Urban Design (WSUD) features such as retention of permeable surfaces, providing shade, energy-efficient lighting and heating and cooling systems	Failure to implement WSUD technologies and reduce energy consumption will directly contribute to cumulative effects of climate change with negative impacts on biodiversity.

6 DETERMINING THE LOCATION FOR ECOLGOICAL FIELD SURVEYS

As part of this project, ecological field surveys are to be undertaken. These are to include vegetation surveys and terrestrial vertebrate fauna surveys in locations where the ecological values are lesser known.

A variety of somewhat ad hoc ecological surveys have been undertaken across the municipality in the past.

In addition to the past surveys, species inventories are also currently being undertaken as part of the NatureSpot program in 2019 and 2020 at:

- Te-Arai Reserve, East St Kilda
- Canterbury Forest (Canterbury Road between Fraser and Langridge Streets), Middle Park
- St Kilda Botanic Gardens, St Kilda
- Gasworks Art Park, Albert Park
- Port Melbourne Light Rail (Turner and Hester Reserves, between Bridge Street and Liardet Street), Port Melbourne
- School Park, Elwood

These data sources have been used to inform decisions on where more ecological surveys should be completed as part of this study.

6.1 Terrestrial vertebrate fauna surveys

6.1.1 Bird surveys

Bird surveys have been the most frequent and extensive form of ecological survey undertaken within the Port Phillip municipality. They have been spread across the Council with a particular focus along the foreshore, and the adjoining Westgate Park, Elsternwick Park and Royal Botanic Gardens.

Due to the extent of past bird surveys it was decided to focus on other less-surveyed vertebrate wildlife. Incidental observations of bird species will be made during the fauna surveys, the two-hectare 20-minute survey method will not be undertaken.

6.1.2 Mammal surveys

Grey-headed Flying-fox (*Pteropus poliocephalus*) surveys have regularly been undertaken at sites across the municipality and in particular at the Royal Botanic Gardens where a 'camp' for the species once existed.

Until the past year or so, microbat surveys have been relatively lacking across the municipality. A small number of Anabat detector surveys and harp trapping surveys have recently been undertaken, and more are also in progress by University of Melbourne PhD student, Julia Schiller. The focus of her study is Albert Park and Alma Park.

Other mammal records appear to primarily be incidental. Based on this, microbat surveys using Anabat acoustic recorders will be undertaken at:

- St Kilda Botanic Gardens, St Kilda
- Canterbury Forest (Canterbury Road between Fraser and Langridge Streets), Middle Park
- Elster Creek
- Elwood Canal



Further to this spotlighting, will be undertaken for Rakali at the St Kilda Breakwater.

6.1.3 Reptile and amphibian surveys

Reptile and amphibian records have been quite uncommon within the City of Port Phillip, with the Victorian Biodiversity Atlas containing just two reptile records and no frog records within the Council boundary. Additional records have been collected in the datasets provided by the EcoCentre and Frog Census app.

As such, sound recorders will be deployed for amphibian surveys at:

- St Kilda Botanic Gardens, St Kilda
- Elster Creek

An active search for reptiles will be undertaken at:

- St Kilda Botanic Gardens, St Kilda
- St Kilda Breakwater
- Elster Creek

6.2 Vegetation surveys

Relatively few vegetation surveys have been completed across the municipality, with just 22 flora surveys recorded on the VBA within the Council boundary.

In addition to these, the Foreshore and Hinterland Management Plan (Practical Ecology 2015) involved rapid surveys of 16 sites, of which six were identified as High Natural Heritage Value for their remnant indigenous flora. These included:

- Sandridge Foreshore
- First Point
- West beach
- Point Ormond
- Elwood Teatree
- Elwood Foreshore and Reserve

In addition to these, during the consultation workshop three highly modified sites were also identified as having indigenous vegetation values, primarily in the form of planted garden beds, remnant trees and/or indigenous wetland vegetation:

- The Port Melbourne Light Rail easement from Graham Street to Boundary Street.
- Elwood Canal, south of Wave Street halfway toward Foam Street artificial concrete or bluestone channel surrounded by lawn and indigenous garden beds
- Alma Park, particularly the eastern side of the train line remnant eucalypts with other planted exotic trees over lawn and generally exotic garden beds

Based on the occurrence of remnant native vegetation at the six sites identified in the Foreshore and Hinterland Management Plan, the vegetation surveys will still focus on these areas. If time permits the surveys will be extended out to the additional three highly modified sites for a rapid mapping of planted indigenous species.



6.3 Summary of field survey priorities

Table 12 lists the types of surveys to be undertake at the priority sites as part of the Port Phillip Biodiversity Study and Action Plan. Figure 1 shows the location of these sites.

Table 12. Proposed location and types of ecological field surveys to be undertaken as part of the Port Phillip Biodiversity Study and Action Plan.

Site	Vegetation assessment	Floristic quadrat assessment	Rapid veg mapping	Fauna habitat assessment	Microbat Anabat survey	Spotlighting	Sound recorders	Active reptile search
Foreshore sites	i							
Sandridge Foreshore	1	1						
First Point	1							
West Beach Dunes	✓	1						
MO Moran Reserve	✓							
Point Ormond	1	1		1	1			
Elwood Teatree	1	1						
Elwood Foreshore and Reserve	1	1		1	1			
Inland sites								
Alma Park			1					
Canterbury Forest				1	1			
Elwood Canal			1	1	1		1	
Port Melbourne Light Rail	1							
St Kilda Breakwater				1		1		1
St Kilda Botanical Gardens				1	1		1	



7 REFERENCES

Atlas of Living Australia (ALA) (2019) Atlas of Living Australia. Available at: http://www.ala.org.au

Bennett, S., Brereton, R., Mansergh, I., Berwick, S., Sandiford, K. and Wellington, C. (1991). 'The potential effect of enhanced greenhouse climate change on selected Victorian fauna.' (Department of Conservation and Environment: Melbourne).

Birdlife Australia (2019) Birdata- Species list for Port Phillip Municipality. Available at: https://birdata.birdlife.org.au/explore#map=-22.5083100_136.0786120_4

BOM (2019) Climate statistics for Australia locations. Bureau of Meteorology Available at: http://www.bom.gov.au/climate/averages/tables/cw_086282.shtml

City of Port Phillip (CoPP) St Kilda Botanic Gardens bird species list. Provided by City of Port Phillip

Clarke JM, Grose M, Thatcher M, Hernaman V, Heady C, Round V, Rafter T, Trenham C & Wilson L (2019a) Victorian Climate Projections 2019 Technical Report. (CSIRO: Melbourne).

Clarke JM, Grose M, Thatcher M, Round V & Heady C (2019b) Greater Melbourne Climate Projections 2019. (CSIRO: Melbourne).

DELWP (2017). Guidelines for the removal, destruction or lopping of native vegetation. Department of Environment, Land, Water and Planning, East Melbourne.

DELWP (2019a) Bioregions and EVC benchmarks. Department of Environment, Land, Water and Planning. Available at: https://www.environment.vic.gov.au/biodiversity/bioregions-and-evc-benchmarks

DELWP (2019b) Victorian Biodiversity Atlas. Department of Environment, Land, Water and Planning. Available at: https://vba.dse.vic.gov.au/

DEPI (2014) Advisory list of rare or threatened plants in Victoria. (Department of Environment, Land, Water and Planning (formerly Department of Environment and Primary Industries): East Melbourne)

DoEE (2019a) Protected Matters Search Tool., Department of the Environment and Energy, https://www.environment.gov.au/epbc/protected-matters-search-tool

DSE (2013) Advisory List of Threatened Vertebrate Fauna in Victoria. (Department of Environment, Land, Water and Planning (formerly Department of Sustainability and Environment): East Melbourne)

DSE (2009) Advisory List of Threatened Invertebrate Fauna in Victoria. (Department of Environment, Land, Water and Planning (formerly Department of Sustainability and Environment): East Melbourne)

GeoScience (2019) Australia and Region Surface Geology. GeoScience Australia. Available at: http://maps.ga.gov.au/interactive-maps/#/theme/minerals/map/geology

Iwamura, T., Possingham, H.P., Chade's, I., Minton, C., Murray, n.J., Rogers, I., Treml, E.A., Fuller, R.A. (2013). Migratory connectivity magnifies the consequences of habitat loss from sea-level rise for shorebird populations. Proceedings of The Royal Society B 280: 20130325. http://dx.doi.org/10.1098/rspb.2013.0325.

Lustig, D. (2019). St Kilda penguin colony has turned into a free- for- all. *The Age*, 4 Nov., Online; <u>https://www.theage.com.au/national/victoria/st-kilda-penguin-colony-has-turned-into-a-free-for-all-20191104-p5377z.html</u>.

Peter Parrington (2019) Bird Species Checklists. Provided by Peter Parrington.

Port Phillip EcoCentre (2015). Vertebrate Fauna species list for Elster Creek. Provided by the Port Phillip EcoCentre.



Port Phillip EcoCentre (2017) Albert Park bird species list- collected by Mary Ellen Talmage. Provided by the Port Phillip EcoCentre.

Port Phillip EcoCentre (2018) BioBlitz Adventure September 2018 Elsternwick Park and Elster Creek. Provided by Port Phillip EcoCentre.

Port Phillip EcoCentre (2019) Combined shoreline Shell surveys. Provided by Port Phillip EcoCentre.

Port Phillip EcoCentre (n.d.) Terrestrial and aquatic invertebrate species list for Elster Creek. Provided by Port Phillip EcoCentre.

Practical Ecology (2015) Foreshore and Hinterland Vegetation Management Plan City of Port Phillip. Unpublished report prepared for City of Port Phillip by Y Kelsall. (Practical Ecology Pty Ltd: Preston)

Smith D, Griffin D, Schuerger A (2009). Stratospheric microbiology at 20 km over the Pacific Ocean. Aerobiologia. 26. 35-46.

The Cornell Lab of Ornithology (2019) eBird Checklist- Port Phillip, Victoria, Australia. Available at: https://ebird.org

The Nature Conservancy and Resilient Melbourne (2019) Living Melbourne: Our Metropolitan Urban Forest. The Nature Conservancy and Resilient Melbourne, Melbourne

Westgate Biodiversity - Bill Nursery and Landcare (2012) Westgate Park Flora Species List. Provided by Westgate Biodiversity- Bill Nursery and Landcare.

Westgate Biodiversity - Bill Nursery and Landcare (2018) Westgate Park Bird Species List. Provided by Westgate Biodiversity- Bill Nursery and Landcare.

Bidartondo MI, Ellis C, Kauserud H, Kennedy PG, Lilleskov EA, Suz LM, Andrew C (2018) State of the World's Fungi 2018. Chapter 9. Climate change: Fungal responses and effects (Royal Botanic Gardens: Kew).