

Preprints are preliminary reports that have not undergone peer review. They should not be considered conclusive, used to inform clinical practice, or referenced by the media as validated information.

The Earliest Baltic Amber in Western Europe

Mercedes Murillo-Barroso (■ murillobarroso@ugr.es)
University of Granada
Araceli Martín Cólliga
Generalitat de Catalunya
Marcos Martinon-Torres
University of Cambridge

Article

Keywords:

Posted Date: July 18th, 2023

DOI: https://doi.org/10.21203/rs.3.rs-3133322/v1

License: (a) This work is licensed under a Creative Commons Attribution 4.0 International License. Read Full License

Version of Record: A version of this preprint was published at Scientific Reports on August 31st, 2023. See the published version at https://doi.org/10.1038/s41598-023-41293-0.

Abstract

The expansion of Baltic amber through Europe has traditionally been associated to the spread of the Bell Beaker culture during the 3rd millennium BC. In Iberia, this phenomenon is particularly noticeable in the southern half. Here we present an amber bead recovered in a Late Neolithic funerary cave (3634 – 3363 2 σ cal BC) from northeastern Iberia where more than 12 individuals had been buried. Fourier Transform Infrared Spectroscopy (FTIR) results of four samples revealed their complete resemblance with Baltic succinite reference spectra. Despite being a single bead, this finding provides the earliest evidence of the arrival of Baltic amber to the Mediterranean and Western Europe, before the Bell Beaker phenomenon and more than a millennium earlier than traditionally thought.

1. Introduction

Objects made from 'exotic' raw materials are key elements of archaeological material culture. From a production perspective, they can inform about trade and exchange, mobility and craft organisation; their consumption patterns are often connected to issues of social status, identity and gender.

Extended cultural networks were as fundamental in the past as they are in the present. Specifically, longdistance trade networks could enable privileged access to knowledge, technologies, objects and social relations. Similarly, the restricted availability of certain materials could have generated prestige and other forms of social differentiation. On the one hand, networks can facilitate association and mutual assistance in times of threat, with the social relationships established through exchange being more important than the exchanged objects themselves¹. But cooperative survival networks also trigger dependence, social debt and competition, potentially leading to social imbalances². It is therefore important to consider how long-distance trade and exotica served as symbolic resources. What impact did the former have on the movement of objects, technologies and ideologies that enabled certain people (individuals, groups or whole communities) to maintain and consolidate their social status, power and influence³? And how was long-distance trade related to other processes of aggregation, fission or factional competition in their association with social power or prestige^{4,5}?

During Late Prehistory in Europe the use of scarce and unusual raw materials (the so-called "exotica") expanded greatly. These ranged from organic resources, such as ivory, ostrich eggshell, amber or jet, to a myriad of abiotic materials, including obsidian, rock crystal, cinnabar, and the earliest metals. However, not all these resources had the same social significance nor were all distributed and circulated following the same patterns. The social value they acquired depended on several interrelated factors that varied throughout their social life, spatially and temporally depending on the specific context in which they were valued. We can distinguish three stages in which materials acquired different values⁶: at the time of their manufacture (given the particular requirements of raw materials and potentially specialised knowledge or skills); during their use (both during their useful life and when it came to discarding or depositing them in ritualised contexts); and equally importantly, at the moment of their exchange, depending on their rarity and role in local, mid- or long-distance trading networks and social relationships.

Between 3500 - 2200 BC, we observe intense interactions and trade in objects in the Western Mediterranean region, where (leaving the Atlantic façade aside), two different systems seem to have been operating^{2,7} – a reflection of the importance and dynamism of the trading networks in this area. The first system spanned the southern half of Iberia, North Africa and Sicily and involved the exchange of ostrich eggshell, ivory and Sicilian amber (simetite)^{8–10}. Sicilian amber is documented for the first time in southern Iberia and Sicily in the 4th millennium BC^{9,11–13} and is widely documented during the 3rd millennium BC, usually associated with ivory and sometimes ostrich eggshell in southern Iberia⁸. At this time we also find copper objects and Bell Beaker pottery in northwest Africa; they are assumed to have originated in Iberia and were supposedly exchanged for ivory or ostrich eggs¹⁴.

The second proposed network encompassed northeastern Iberia, southern France, Sardinia and Italy. In the northeast of the Iberian Peninsula, exchange networks with the south of France became very intensive^{15–17}. The floruit arrived with the "Sepulcros de Fosa" culture, known for its necropoleis of individual tombs, many of them with high-guality grave goods. The most highly prized autochthonous precious stone was the variscite from the Can Tintorer mines in Gavà, which was used to make necklace beads, pendants and bracelets that spread beyond northeastern Iberia through trading networks^{18,19}, as documented for example in French megaliths from the 4th millennium BC^{15,20}. Among the allochthonous carved materials, Provençal honey-coloured flint from Vaucluse (France) reached northeastern Iberia in large guantities and, although local flint was also used, the honey-coloured stone was almost exclusively reserved for burials. The Sardinian obsidian from Lipari and Pantelleria that was circulating in the Central Mediterranean reached the northwestern Mediterranean with the Chasséen²¹ and "Sepulcros de Fosa" cultures^{22,23}, between the 5th and 4th millennia BC, and North Africa, between the 6th and the 2nd millennia BC^{24,25}. It only occasionally arrived in northeastern Iberia^{22,23}, possibly alongside other products^{15,21}. In addition to polished stone tools, such as hornfels, made of local stone, we document exogenous specimens including Alpine jade, serpentinite from the Pyrenees, cinerite from Requista del Aveyron (France), and calcium amphibolite from the Pyrenees or the Alps^{15,16,21,26-28}. Turning to pottery, Chassey vessels and French decorations have been recorded in the Iberian northeast, together with square-mouthed ceramics from La Lagozza, Italy, although the latter are less abundant. The presence of allochthonous materials of diverse origins demonstrates the intense activity of the trade networks at that time, and confirms the unequal access to all these goods^{19,29-31}.

The distribution of amber in France during the Copper Age (3000 – 2200 cal BC) was mainly concentrated on the Mediterranean coast and the Paris Basin, with only scant finds in Brittany³². The few archaeological samples from this period hitherto analysed revealed a Baltic origin^{33,34}, but French amber deposits may also have been used, as documented in earlier and later periods³⁴. In the Iberian Peninsula, recent studies have allowed us to observe the fluctuations in the consumption patterns of amber both spatially and temporally. The earliest evidence of amber use dates to the Upper Palaeolithic in the north of the Peninsula, initiating a tradition of exploitation of local amber resources that would last until the Bronze Age; no Sicilian simetite has been documented to date. In the southern half of the Peninsula, the

earliest evidence of amber is documented in the Neolithic, with a strong presence of Sicilian amber, especially from the 3rd millennium BC onwards. With the exception of the Iberian northeast, amber virtually disappears from the archaeological record until the Late Bronze Age/Early Iron Age, possibly related to population movements in the Mediterranean. By then, all documented amber is already of Baltic origin, with amber from other sources, including local, disappearing from the Iberian archaeological record⁸.

In northeastern Iberia, the well-dated contexts with have so far been dated from the 2nd millennium BC onwards, although some come from collective funerary contexts with amber containing both 3rd and 2nd millennia materials. Here we present the earliest evidence of the arrival of Baltic amber on the Iberian Peninsula, dated to the middle of the 4th millennium BC. The artefacts were found in Cova del Frare (Matadepera, Barcelona) and probably arrived via the "Sepulcros de Fosa" culture trade networks, before their proposed collapse^{31,35}.

2. The archaeological context: Cova del Frare (Matadepera, Barcelona)

Cova del Frare (Matadepera, Barcelona) is 960 m above sea level, near the peak of the Sant Llorenç del Munt mountain, which is part of the Eocene conglomerates of the pre-coastal mountain range and connects the fertile lands of the pre-coastal depression to the Ebro depression (Fig. 1). The cave is part of an area well connected to its surroundings and would have been a reference point since prehistoric times, judging from the stratigraphic sequence documented during the excavations undertaken between 1977 and 1984 under the supervision of one of us (A-M)^{36,37}. The chronology covers the Early Neolithic to the Bronze Age, as confirmed by diagnostic finds and C14 dating. Subsequently the site was used more or less episodically in Iberian, Roman and medieval times.

The cave is about 70 m long (the interior half of which is inaccessible) and has three entrances that open to the south-southwest. The finds were concentrated in the corridor and around Entrance C. The main room is spacious and well-lit by the other two entrances (A and B). It has not yielded any remains, undoubtedly due to multiple excavations since the 19th century^{37–39}(Fig. 2).

An amber bead was found among the grave goods of those buried in the cave in the middle of the 4th millennium BC. The funerary level in question is an enclosed area that allows us to analyse the ritual and the taphonomic effects without contamination from other levels, given that the lower and upper levels correspond to habitation³⁹. This horizon is found below a Chalcolithic Bell Beaker level, either on sterile sediment or on remains from the Middle Post-Cardial Neolithic or Early Epicardial Neolithic, depending on the area.

Human remains (653 inventoried, 15% teeth) were widely dispersed, with the exception of four concentrations (Fig. 2). Of these, we highlight Zone 1, which yielded a concentration of long bones; Zone 3, next to the wall, with stones on top of the bones; and Zone 4, with many infant bones and the amber

bead that is the subject of this study (Figs. 3 and 4). In Zone 4, a significant reduction of materials was observed in squares 31–34, which may be related to a steep slope through which they slided after episodes of strong water seepage. Between these four areas, the few remains tended to be clustered near the walls or fallen blocks.

The first anthropological studies estimated a minimum of 16 individuals (4 male adults, 5 female adults, 1 juvenile and 6 infants). The disproportionate representation of skeletal bones, their fragmentation and dispersion, plus the presence of anthropic incisions on two ribs and an axis vertebra, is evidence of a secondary ritual. Following a first ritual treatment of the corpse in another place, a skeletal representation of the deceased would have been transferred, along with their grave goods, for deposition on the surface, as can be seen by the fact that the bones had been affected by dripping water filtering through the cave roof. At that time, or later, they would have been grouped together and protected by stones. The succession of stalagmitic plates on the sepulchral level near Entrance C demonstrates successive episodes of funerary use over time⁴⁰. The presence of two upper incisors of an individual, with symmetrical grooves in the mesial and distal faces, possibly of a ritual or aesthetic nature, performed during life and with survival, has also been highlighted⁴¹.

An updated review of the anthropological study lowers the number of individuals, but never to less than 12 (8 adults and 4 non-adults). It also observes a non-random fragmentation pattern, numerous perimortal fractures on fresh bone, incised lesions in the long bones of the extremities and other parts of the skeleton, such as coccygeal bones, etc., as well as carnivore bite marks.

It appears that complex rituals were carried out at Cova del Frare, including anthropic manipulation of fresh bones. The probable action of scavengers, and the effects of water seepage, among other taphonomic processes, are also confirmed. The cycle would have been completed with the intentional grouping of loose bones. Consequently, the original, collective and successive, funerary ritual has reached us in a secondary position as the final result of the sum of actions and processes undergone by the corpses, their grave goods and the offerings in ceremonies with food that would accompany the visit to the dead.

Most of the associated finds were highly fragmented. They included fauna (53% ovicaprines, 31% bovids, 13% suidae and 3% rabbits, as well as deer remains) together with pottery, stone and bone implements and ornaments.

The pottery includes sherds with smooth ribs and ovoid and cylindroid vessels with superimposed nipples (identified as from the Vérasan group), more vessels decorated with embossed lozenges, as well as some shapes and decorations characteristic of the "Sepulcros de Fosa" culture. The finds associated with the burials therefore reflect a transition between the Middle Neolithic of the "Sepulcros de Fosa" (4200–3300 cal BC) and the Late Neolithic of Véraza (3200 – 2200 cal BC) (Fig. 5).

The chipped stone implements include a white flake with traces of ochre, 10 local flint trapezoids, a honey-coloured flint flake from Provence, and fragments of a large "Monegros-type" flint flake from the

Ebro Valley (currently being studied by Cynthia B. González) (Fig. 5). A trapezoidal axe with a convex edge made of nephrite or amphibolite was also found²⁶. Among the awls, there were two made from *Ovis/Capra* and *Bos* sp metapodiales. Ornamental grave goods included clam shell (*Glycymeris glycymeris variabilis*) beads, two variscite beads, two bone pendants with traces of ochre, and the amber bead.

The first radiocarbon dating obtained from scattered pieces of charcoal found in the funerary level of Quadrant Y35 provided a date of 4450 ± 100 BP (MC-2297), confirming a chronological transition between the 'Sepulcros de Fosa' Culture and the Late Neolithic³⁶. To narrow down the date of the particular context where the amber bead was found, two further dates were obtained on bone (CF-Y34-C4-388 and CF-Y34-C4-373) from the same quadrant (Fig. 3). Two other samples (CF-X30-C4-134 and CF-S19-C4R-56) were obtained later by J. Gibaja, M.E. Subirà and M. Fontanals in the framework of their R&D Projects (Table 1, Fig. 6). The results converge on a higher probability for the range 3527 – 3363 cal BC (2σ) for the first three, and 3634 – 3521 cal BC (2σ) for the fourth one.

AMS Absolute dates of four samples from level C4 at Cova del Frare.									
ID	Laboratory Code	Sample	Radiocarbon age (BP)	Calibrate date (95%confidence) cal BC	Sector				
CF-Y34- C4-388	Beta - 579371	Animal bone	4690 ± 30	(63.5%) 3475 - 3371 (22.2%) 3527 - 3485 (9.8%) 3627 - 3595	4				
CF-Y34- C4-373	Beta - 530817	Human proximal phalanx	4680 ± 30	(90.9%) 3523 - 3370 (4.5%) 3623 - 3606	4				
CF-X30- C4-134	CNA 4843.1.1	Human fibula	4650 ± 30	3518 - 3393 cal BC (2 σ) (95%)	3				
CF-S19- C4R-56	SUERC-97043 (GU57066)	Human left tibia	4766 ± 22	3634 - 3521 cal BC (2 σ) (95.4%)	1				

Table 1	
MS Absolute dates of four samples from level C4 at Cova del Frare.	

The analysed amber bead is barrel-shaped, with maximum dimensions of 14 x 11 mm and a longitudinal perforation of approximately 5 mm in diameter (Fig. 4).

3. Results

The spectra obtained for the four samples are identical, showing in all cases the characteristic peaks of Class I amber, including Baltic succinite (Class Ia⁴²). These resins are based on polymers and co-polymers of labdanoid diterpenes that have a regular configuration, usually including communic acid and communol, and incorporating significant amounts of succinic acid (Fig. 7).

They can clearly be interpreted using FTIR spectroscopy. In general, they present a broad band around 3400–3450 cm⁻¹ due to the O-H stretching vibrations of the carboxylic acids and/or alcohols; two bands at 2924 cm⁻¹ and 2867 cm⁻¹ corresponding to the tensions of the alkyl groups, as well as the band at 1450 cm⁻¹ of the bending δ -CH2- and -CH3 and the peak at 1375 cm⁻¹, in this case due only to the bending of -CH3. The acidic carboxylic groups are reflected in the band at 1702 cm⁻¹ and in a strong band at 1157 cm⁻¹, which can be attributed to the stretching of the single C-O bond of the ester. Finally, the peaks at 1020 cm⁻¹ and 974 cm⁻¹ can be assigned to different C-O bonds. (Fig. 7; Table 2; Supplementary Material 1).

CF_325	CF_325b	CF_325c	s of samples an CF_325d	Reference	
				Succinite_7550	
2926	2927	2926	2926	2925	v _s (CH ₂)
2867	2868	2867	2867	2866	v _s (CH ₃)
1704	1705	1705	1704	1710	v _s (C = 0)
1569		1579	1569		
1451	1451	1451	1451	1451	δ_{as} (CH ₃) δ_{s} (CH ₂)
1378	1377	1377	1378	1376	
1228 - 1198	1225 - 1198	1224 - 1199	1226 - 1193	1250 - 1180	'Baltic shoulder'
1152	1150	1152	1153	1156	v _s (C-O)
1027	1022	1028	1027	1026	v _a (C-O)
977	981	975	977	977	

Table O

In the area of the spectrum useful for determining the origin of amber, the so-called "fingerprint" (between 1300 and 900 cm⁻¹ where the bending of CH, CO, CN, CC, etc. bonds is reflected), the samples from Cova del Frare present an intense absorption peak at 1150–1153 cm⁻¹ due to the stretching of the C-O single bond of the ester. This is preceded by a flat horizontal band between 1228 - 1193 cm⁻¹, known as the "Baltic shoulder" since the first FTIR characterisation of Baltic amber by Beck and his team⁴³⁻⁴⁵.

As can be seen in Fig. 7 and Table 2, the resemblance of Cova del Frare and the succinite spectra is almost complete. The only difference is the peak at 1569 cm⁻¹ in three of the samples from Cova del Frare, which appears as a shoulder in the fourth one and is absent in the succinite spectra. However, this peak, as well as the higher inclination of the "Baltic shoulder", can be related to weathering processes. This feature has also been observed when analysing the core and the weathered surface of

archaeological objects made on Baltic amber (Fig. 8), as well as in experimental samples heated to over 350°C⁴⁶.

Given the similarity between the four samples analysed and the characteristic Baltic succinite reference spectrum, we propose this is the origin for the material of the Cueva del Frare bead.

4. Discussion

The archaeological region of Bòbila Madurell (Sant Quirze del Vallès)-Can Gambús (Sabadell), where the Cova del Frare site is located, is the paradigmatic reference of the coastal or Vallesià group, with pit burials and a large number and wide variety of allochthonous finds¹⁹. The 49 radiocarbon dates published to date confirm that both sectors belonged to a single cemetery occupied between 4100 – 4015 cal BC and 3655 – 3560 cal BC, although the Bòbila Madurell sector (4130 – 4010/3765 – 3615 cal BC) began shortly before the Can Gambús sector (4115 – 3980/3640 – 3490 cal BC)^{30,31,35}.

In contrast, the group of stone slab tombs from inland Catalonia (Solsonià facies) is situated between 4000 and 3500 cal BC with a maximum and significant concentration of probability intervals between 3800 and 3600 cal BC (26 dates)⁴⁷ and has less allochthonous material⁴⁸.

Studies of the available radiocarbon dates estimate a chronology for the Late Neolithic of around 3435 – 3110/2595 – 2320 cal BC³⁵. They suggest a period of overlap between the first collective burials in the Late Neolithic and the last stone tombs of inland Catalonia between 3490 – 3215 and 3360 – 3120 cal BC⁴⁷. New dates show a beginning of the Late Neolithic from 3600 – 3500 cal BC³⁹.

In this paper we presented the find of a Baltic amber bead in a context dated to the Late Neolithic (3634 – 3370 cal BC). Although the use of amber in early contexts on the Iberian Peninsula is not unusual, the fact that it originated in northern Europe is completely exceptional.

In the Iberian Peninsula there are more than 160 locations with palaeontological amber outcrops^{49,50} (Fig. 1). Most of these amber deposits are Albian in age (Early Cretaceous) and only a few localities in Asturias and Catalonia date from the Late Cretaceous. Likewise, only two localities with amber from the Late Triassic Period are known, both in Alicante.

In general, the amber deposits are distributed in a strip that runs from the east to the north of the Iberian Peninsula, broadly corresponding to the coastline during the Early Cretaceous. Specifically, at a distance of about 50 km from the Cova del Frare there are various amber deposits, initially thought to be fossil amber from the conglomerates of the Sant Llorenç del Munt mountain (Fig. 1).

The amber outcrops in Catalonia are found in the Maastrichtian (into the Garumnian facies) associated with lignite deposits that have been exploited until recent times in the Pre-Pyrenees (mainly in the Figols-Vilada area and at Isona in the Tremp Basin). Amber usually appears in small amounts as tiny drops in

the greyish muddy layers and occasionally as masses up to several centimetres. No bioinclusions have been found in the samples recovered^{50,51}.

The main amber deposits – larger than those of Catalonia– are documented in the Central Asturian Depression (CAD), the Basque-Cantabrian Basin (BC) and the Maestrat Basin (MB), with well-known palaeontological amber deposits such as those of El Soplao or San Just, where specimens weighing about 1 kg have been found^{52,53}. These Iberian deposits were exploited by prehistoric communities from the Upper Palaeolithic on. The earliest archaeological pieces analysed are the Aurignacian, Gravettian and Magdalenian fragments found in caves, some of which have evident anthropogenic marks^{54,55}. These local resources continued to be used during the second half of the fourth and the first half of the third millennia BC in megalithic monuments in which Bell Beaker finds were also documented^{54,56}. The most recent context in which the exploitation of local amber has been documented is the megalithic complex of Los Lagos I (Cantabria), where the remains of amber were found in the chamber. This assemblage provided a date of UGRA575, 3270 ± 70 BP, 1731 – 1404 cal BC 2 σ^{57} (Fig. 9).

Baltic amber is currently believed to have arrived at the Iberian Peninsula much later. In the megalithic monument of Larrarte (Guipúzkoa), an amber bead was documented among predominantly Chalcolithic grave goods, with abundant stone tools, sherds of Bell Beaker and plain pottery, and discoidal lignite and stone beads⁵⁸. Unfortunately, none of the twelve buried individuals could be dated, due to a lack of collagen, and the only dates for the dolmen analysed by the Teledyne Isotopes laboratories (5810 ± 290 BP and 5070 ± 140 BP) come from two pieces of charcoal collected outside the chamber, in the mound, with the inherent problems of "old wood" and the uncertainty derived from the lack of contextual association. A safer instance is the context of the Baltic amber bead found in Burial 38 at La Almoloya (Murcia), a double burial in *pithos* of exceptional opulence⁵⁹. The male individual, 35–40 years old, is associated with a small amber bead of Baltic origin, not only the sole evidence of amber in the entire Argaric area, but also the first evidence of the arrival of Baltic amber with a definite context. The individual provided a date of 3354 ± 33 BP (1738 – 1534 cal BC).

With the exception of these two pieces, the amber beads of Baltic origin are concentrated in the northeast of the Iberian Peninsula. In this area there are seven archaeological sites with analysed pieces of Baltic origin (Fig. 9). These are the beads from Cabana del Moro de Colomera, Pedra Cabana, El Bosc, La Pera, El Garrofet, Muricecs, and Fosa del Gegant. However, most of these contexts are collective burials excavated in the early 20th century for which we do not have detailed stratigraphic or contextual information, and it is not possible to associate pieces with particular individuals. However, given the associated archaeological finds (ranging from Bell Beaker items to bronze objects with between 10 and 12% Sn and even iron or vitreous paste beads), all these cases can be considered as later than the Cova del Frare.

Against this background, the Late Neolithic (3634 – 3363 2σ cal BC) collective burial phase of the Cova del Frare provides the earliest evidence of Baltic amber in Western Europe. In the case of the northeastern Peninsula, Baltic amber use lasted throughout the Chalcolithic and Bronze Age without penetrating

interior or southern Iberia until later, during the Late Bronze/First Iron Age (with the exception of the aforementioned La Almoloya bead dated to the middle of the 2nd millennium BC). Even though being just a single bead, this finding places the occurrence of Baltic amber in Western Europe more than a millennium earlier than previously thought. Crucially, it also compels us to question the traditionally assumed link between Baltic amber and the spread of Bell Beaker culture during the 3rd Millennium BC⁶⁰.

In northern Europe, where Baltic amber occurs naturally, this raw material had been used since the Palaeolithic and Mesolithic periods, although it was during the Neolithic (4000 – 3200 BC) and up to the 3rd millennium BC that its exploitation increased considerably. At that time amber was distributed throughout the area in which the Funnel Beaker Culture (FBC) developed, spanning present-day Denmark, the Netherlands and the north of present-day Germany and Poland. It was used to make buttons with V-shaped perforations, discs, beads, pendants and some figures or beads shaped like battle axes, demonstrating the importance of the axe as symbol⁶⁰.

Amber was worked in large quantities from the Neolithic on (with more than 50,000 Neolithic amber beads documented). Thus, large deposits with amber objects have been found, such as that documented at Sortekærs Mose. Some of these deposits came to contain more than 8 kg of amber, evidencing the intense exploitation of this local raw material, which was easily accessible on the coast in the Neolithic period.

During the 3rd millennium BC, some Baltic amber beads began to appear in other European regions. Du Gardin³⁴ began to document pieces of amber from between 3000 – 2600 BC at ten French sites (Villevenard, Oyes, Charavines, Annecy, Epone, Flavacourt, Méréaucourt, Mériel, Chouilly and Ay Champagne); of those analysed, one bead from Oyes, another from Charavines and five from Layers 4 and 5 at Méréaucourt were found to be Baltic succinite. Before this paper, these constituted the earliest evidence of Baltic amber in Western Europe, despite France having local amber resources^{34,61}. Nevertheless, there is evidence of the exploitation of local resources in earlier and later times. Like in Iberia, the earliest amber ornaments in France date to the Palaeolithic. At Isturitz, 27 pieces of amber with working marks have been documented, including two pierced earrings⁶² made with local resources⁶³. The earliest amber objects documented so far in Italy date back to the end of the 4th millennium BC¹¹ although the use of local amber (simetite) is proposed for these early objects. The earliest evidence of the arrival of Baltic amber to Italy dates to 1800 cal BC^{12,64}.

Between 2600 and 2200 BC, there are 21 French sites were amber is found. The analysed beads –two from Thiré, two from Narbonne, one from Xanton-Chassenon and another from Montagnac-Montpezat–revealed a Baltic origin³⁴, while two from Narbonne remain unidentified. Unfortunately Du Gardin does not publish the spectra analysed, so we cannot compare them with other sources of amber. At this time amber also appears at the archaeological sites in the south of France closest to the Iberian Peninsula, such as Salses, Saint-Pargoire, Saint Maurice-de-Navacelles, Châteaurenard, Montpezat or Narbonne (Fig. 9). In fact, this area has the greatest concentration of amber pieces in France, with another small group in Brittany, in the Parisian basin, following the course of the River Seine, or in the Lyon area,

following the course of the River Rhône. It is also significant that, as in the Iberian Peninsula, the use of amber decreased considerably with the dawn of the Bronze Age. Between 2200 and 1800 BC, amber has only been documented at five French archaeological sites, although this increases to 19 in a second phase between 1800 and 1400 BC.

We can relate this situation to the close links between the northeast of the Iberian Peninsula and the south of France beginning in the Neolithic^{26,65–67}. Evidence for this includes the presence of Barremian-Bedoulian flint from the Vaucluse region in northeastern Iberia, as well as other exogenous materials, such as Sardinian obsidian and Alpine rocks^{23,26,68}. These connections, which become especially evident with the Vérasan group and other Late Neolithic-Chalcolithic groups who shared similar material culture, continued until at least the late 3rd millennium BC⁶⁹. The Pyrenees mountains are currently seen as a barrier constituting the dividing line between two countries. During prehistory, however, they were far from being perceived as a border, but rather as a zone of contact and interaction for social groups from at least the Early Neolithic. This became very evident in the Middle Neolithic and especially in the Late Neolithic and Chalcolithic Vérasan, a group that twinned the populations on both sides of the range³⁹.

Recent studies suggest that not all the finds in the Iberian northeast came from the same trading network, but rather from different networks resulting from contacts with various communities with a relatively distinct temporal validity^{21,23,30}. In any case, the amount of exogenous materials involved in these networks in which amber seem to have participated only occasionally, would have begun to decrease from 3655 – 3550 cal BC, suggesting the beginning of what may have been a sudden collapse of the entire network. These dates appear to coincide with profound changes in funerary practices in terms of structures, burial methods and grave goods. From that moment on, collective burials in different places – especially dolmens, hypogea and caves – succeeded previous practices^{31,35}.

5. Conclusions

In this article we presented an amber bead found in a funerary context in Cova del Frare (Barcelona) and radiocarbon dated to the Late Neolithic ($3634 - 3363 2\sigma$ cal BC). FTIR analyses and comparison to reference materials demonstrated that the amber is Baltic, and therefore was transported from northern Europe via the trade networks of the "Sepulcros de Fosa" culture, shortly before its presumed collapse^{31,35}.

These results place the arrival of Baltic amber on the Iberian Peninsula nearly a millennium earlier than previously established, and constitute the earliest evidence for this material in Western Europe. The broader context is one of close contacts between the communities of on both sides of the Pyrenees, as evidenced from the Neolithic until at least until the end of the 3rd millennium BC.

At the same time, it is interesting that the bead dates to a period where the abundance of exogenous materials begins to decrease. This makes it plausible that even earlier Baltic amber may be awaiting discovery in Western Europe.

6. Methods

Four small samples (< 0.1 g) were taken for Fourier Transform Infrared Spectroscopy (FTIR) characterisation. This was performed at the University of Granada's Centre for Scientific Instrumentation using a Jasco 6200 FTIR spectrometer coupled with an attenuated total reflectance system (ATR), making pellet preparation unnecessary. The samples were analysed 50 times in the 4000 – 400 cm-1 range with a resolution of 4 cm-1. The spectra, which are presented in infrared transmission, were processed with the Spectra Manager v2 software.

Declarations

Acknowledgements

This study has been supported by the R&D Project 'Metal y Ámbar II: Circulación de bronce y ámbar en el Sureste peninsular durante la Edad del Bronce' (PID2019-108289GB-I00/AEI/10.13039/501100011033).

The contribution of MMT was supported by funding from the European Research Council (ERC) under the European Union's Horizon 2020 research and innovation programme (Grant agreement No. 101021480, Project REVERSEACTION).

We want to thank D. Pérez L'Huiller for editing Fig. 3 and J.F. Gibaja Bao, M.E. Subirà and M. Fontanals-Colls, who kindly shared the AMS radiocarbon dates funded by their respective projects. Date CF-X30-C4-134 was obtained in the framework of the R&D Project *'Aproximación a las primeras comunidades neolíticas del NE peninsular a través de sus prácticas funerarias'* (HAR2011-23149) funded by the Spanish Ministry of Science and Innovation. IP: J. Gibaja and M.E. Subirà. Date CF-S19-C4R-56 was obtained in the framework of the R&D Project *'NEOMEDIS: Neolithic Mediterranean diet through stable Isotope analysis'*, funded in the framework of the Marie Skłodowska-Curie Fellowship (ID: 792130), IP: M. Fontanals.

Author contributions.

MMB wrote the first draft of the manuscript and conducted the analyses. All authors discussed the implication of results, wrote and revised the manuscript. AMC directed the archaeological excavation in which the amber bead was found.

Data Availability

All data generated or analysed during this study are included in this published article (and its supplementary information files).

Competing interests.

Authors declare no competing interests.

References

- 1. Mauss, M. The gift. The form and reason for exchange in archaic societies. (1954).
- 2. Broodbank, C. *The Making of the Middle Sea: A History of the Mediterranean from the Beginning to the Emergence of the Classical World* (2013).
- 3. Knapp, A.B. & Blake, E. Prehistory in the Mediterranean: Connecting and corrupting sea. In: Blake, E.; Knapp, A.B. (Eds.): *The archaeology of the Mediterranean Prehistory* (2005).
- 4. Díaz-del-Río, P.: Factionalism and Collective Labor in Copper Age Iberia. Trabajos de Prehistoria 61(2), 85–98 https://doi.org/10.3989/tp.2004.v61.i2.44 (2004).
- 5. Müller, J. From the Neolithic to the Iron Age Demography and Social Agglomeration: The Development of Centralized Control? In: M. Fernández-Götz; D. Krausse (Eds.): *Eurasia at the Dawn of History: Urbanization and Social Change* (2017).
- 6. Murillo-Barroso, M. & Montero Ruiz, I. The social value of things. Amber and copper in the Iberian Chalcolithic. In: Bartelheim, M.; Bueno Ramírez, P.; Kunst, M. (Eds.): *Key resources and socio-cultural developments in the Iberian Chalcolithic* (2017).
- Brookbank, C. & Lucarini, G. The Dynamics of Mediterranean Africa, ca. 9600–1000 bc: An Interpretative Synthesis of Knowns and Unknowns. Journal of Mediterranean Archaeology 32(2), 195–267 https://doi.org/10.1558/jma.40581 (2020).
- Murillo-Barroso, M.; Martinón-Torres, M.; Peñalver, E.; Bueno Ramírez, P.; Barroso Bermejo, R. & de Balbín Behrmann, R. Amber in pre-historic Iberia: New data and a review. PLoS ONE 13(8), 0202235. https://doi.org/10.1371/journal.pone.0202235 (2018).
- Murillo-Barroso, M. & Martinón-Torres, M. Amber sources and trade in the Prehistory of the Iberian Peninsula. European Journal of Archaeology 15(2), 187–216 https://doi.org/10.1179/1461957112Y.000000009 (2012).
- 10. Schuhmacher, T. Ivory Exchange Networks in the Chalcolithic of the Western Mediterranean. In: Bartelheim, M.; Bueno Ramírez, P.; Kunst, M. (Eds.): *Key resources and sociocultural developments in the Iberian chalcolithic* (2017).
- Cultraro, M. Evidence of amber in Bronze Age Sicily: Local sources and the Balkan-Mycenaean connection. In: Galanaki, I.; Tomas, H.; Galanakis, Y.; Laffineur, R., (Eds.): *Between the Aegean and Baltic Seas. Prehistory across Borders.* pp. 377–390. Liège: Université de Liège (2007).
- 12. Angelini, I. & Bellintani, P. The use of different amber sources in Italy during the Bronze Age: new archaeometric data. Archaeological and Anthropological Sciences 9, 673–84 https://doi.org/10.1007/s12520-016-0452-7 (2017).
- Murillo-Barroso, M.; Martínez-Sánchez, R. & Vera-Rodríguez, J.C. El ámbar de la Cueva de los Cuarenta (Priego de Córdoba, Córdoba). Trabajos de Prehistoria 75(2), 333–343 https://doi.org/10.3989/tp.2018.12219 (2018).
- 14. Harrison, R.J. & Gilman, A. Trade in the second and third millen-nia BC between the Maghreb and Iberia. In: Markotic, V. (Ed.): *Ancient Europe and the Mediterranean. Studies presented in honour of*

Hugo O. Hencken (1977).

- 15. Vaquer, J. & Léa, V. Diffusion et échanges au Néolithique en Méditerranée nord-occidentale. In Blasco, A.; Edo, M.; Villalba, M.J. (Eds.). La cova de Can Sadurní i la prehistòria de Garraf. Recull de 30 anys d'investigació (2011).
- Pétrequin, P.; Errera; M., Martín, A; Fàbregas, R. & Vaquer, J. Les haches en jades alpins pendant le V-IVè millénaires. L'exemple de l'Espagne et du Portugal dans une perspective européenne. In M. Borrell, F. Borrell, J. Bosch, X. Clop i M. Molist (Eds.), *Circulació i intercanvi de matèries, productes i idees a la Mediterrànea occidental (VII-III mil·lenni aC)*. Rubricatum. Revista del Museu de Gavà 5, 213–222 (2012).
- 17. Terradas X.; Gibaja, J.F.; Borrel, F.; Bosch, J. & Palomo, A. Des réseaux d'échanges entre les vallées du Rhône et de l'Ebre: Un point de vue du Nord-est de la Péninsule ibérique. In P. Chambon, J.F. Gibaja, G. Goude & T. Perrin (Eds.), *Le Chasséen, des Chasséens: Retour sur une culture nationale et ses parallèles, Sepulcres de Fossa, Cortaillod, Lagozza*. (2016).
- Villalba, M.J. De la mine à l'objet: Can Tintorer, un exemple de production et distribution de biens de prestige social. In Weisgerber, S. (Ed.). *Man and Mining-Mensch und Bergbau. Studies in honour of Gerd Weisgerber* (2003).
- 19. Martín Cólliga A. Les sociétés du Néolithique moyen en Catalogne et leur gestion funeraire. In: Guilaine J. (Ed): *Sépultures et sociétés. Du Néolithique à l'Histoire* (2009).
- 20. Herbaut, F. & Querré, G. La parure néolithique en variscite dans le sud de l'Armorique. Bulletin de la Société préhistorique française 101, 497–520 (2004).
- 21. Léa V. The diffusion of obsidian in the North-West Mediterranean: toward a New Model of the Chassey Culture? Journal of Mediterranean Archaeology 25(2), 147–173 https://doi.org/10.1558/jmea.v25i2.147 (2012).
- 22. Gibaja J.F. et al. New finds of obsidian blades at Neolithic sites in north-eastern Iberia. Antiquity Project Gallery, 340 (2014).
- 23. Terradas, X. et al. Neolithic diffusion of obsidian in the western Mediterranean: New data from Iberia. Journal of Archaeological Science 41, 69–78 https://doi.org/10.1016/j.jas.2013.07.023 (2014).
- 24. Tykot, R.H.; Freund, K.P. & Vianello, A. Source analysis of Prehistoric obsidian artifacts in Sicily (Italy) Using pXRF. In: Armitage, R.A. & Burton, J.H. (Eds.): *Archaeological Chemistry VIII* (2013).
- Freund, K.P., Tykot, R.H. & Vianello, A. Contextualizing the Role of Obsidian in Chalcolithic Sicily (c. 3500–2500 BC). Lithic Technology 42(1), 35–48 https://doi.org/10.1080/01977261.2017.1290335 (2017).
- 26. Vaquer, J.; Martín, A.; Pétrequin, P.; Pétrequin, A.-M.; Errera, M. Les haches alpines dans les sépultures du Néolithique moyen pyrénéen: importations et influences. In: Pétrequin, P.; Cassen, S.; Errera, M.; Klassen, L.; Sheridan, A.; Pétrequin, A.-M. (Eds.): *Jade Grandes haches alpines du Néolithique européen Ve et IVe millénaires av. J.C.* (2012).
- 27. Pétrequin, P. & Pétrequin, A.M. The production and circulation of Alpine jade axe-heads during the European Neolithic: Ethnoarchaeological bases of their interpretation. In: Biagetti, S.; Lugli, F. (Eds.):

The Intangible Elements of Culture in Ethnoarchaeological Research (2016).

- 28. Pétrequin, P.; Sheridan, A.; Gauthier, E.; Cassen, S.; Errera, M.; Klassen, L. Project JADE 2. 'Object-signs' and social interpretations of Alpine jade axeheads in the European Neolithic: theory and methodology. In: Kerig, T.; Shennan, S. (Eds.): *Connecting Networks. Characterising Contact by Measuring Lithic Exchange in the European Neolithic* (2015).
- 29. Martín Cólliga, A. & Villalba, J. Le néolithique moyen de la Catalogne. Le Néolthique du Nord-Ouest méditerranéen. In: *XXVCongrés Préhistorique Francais* (1999).
- 30. Gibaja, J. et al. Symbolism, exchange and differential grave building efforts during the Neolithic of the north-eastern Iberian Peninsula. The necropolis of Bòbila Madurell-Can Gambús 1–2: an example of unequal objects and grave goods distribution. In. Cruz, A. & Gibaja, J.F. (Edss) *Case Studies in Iberia, Romania, Turkey and Israel. Interchange in Pre- and Protohistory* (2018).
- 31. Morell B.; Gibaja, J.F.; Masclans, A. & Duboscq, S. Cronología y dinámica temporal de los contextos funerarios del NE de la Península Ibérica entre finales del V Milenio e inicios del IV Milenio cal BC. In: Gibaja, J.F.; Mozota, M.; Subirà, M.E.; Martín, A. & Masclans, A (Eds.): *Mirando a la muerte. Las prácticas funerarias durante el Neolítico en el noreste peninsular* (2022).
- 32. Du Gardin, C. La parure d'ambre à l'âge du Bronze en France. Bulletin de la Société Préhistorique Française 83(11–12), 546–588 https://doi.org/10.3406/bspf.1986.8725 (1986).
- Beck, C.W. & Bocquet, A. Découverte à Charavines (Isère) d'ambre néolithique provenant de la mer Baltique. *Comptes Rendus des séances de l'Académie des Inscriptions et Belles-Lettres* 126(4), 725– 729 https://doi.org/10.3406/crai.1982.13991 (1982).
- 34. Du Gardin, C. *La parure d'ambre au Neolithique et a l'Age du Bronze en Europe Occidentale et Nordique.* PhD Thesis. Université de Rennes (1995).
- 35. Gibaja J. F. et al. The Chronology of the Neolithic Necropolis Bòbila Maduell-Can Gambús in the Northeast Iberian Peninsula: Dating the Pit Burials Cultural Horizon and Long-Range Raw Material Exchange Networks. Radiocarbon 59 (6), 1713–1736 https://doi.org/10.1017/RDC.2017.131 (2017).
- 36. Martín Cólliga, A.; Guilaine, J. & Thommeret, J.Y. Estratigrafía y dataciones C14 del yacimiento de la 'Cova del Frare' de St Llorenç del Munt (Matadepera, Barcelona). Zephyrus XXXII-XXXII, 101–111 (1981).
- 37. Martín Cólliga, A.; Biosca, A. & Albareda, M.J. Excavacions a la cova del Frare (Matadepera, Valles Occidental). Dinàmica ecològica, seqüència cultural i cronologia absoluta, *Tribuna d'Arqueologia, Departament de Cultura de la Generalitat* 1983-84, 91–103 (1985).
- Martín Cólliga, A. Avance de los resultados obtenidos en las excavaciones de la Cova del Frare (Matadepera, Barcelona). Arrahona 10, 37–54 (1980).
- 39. Martín, A., Oms, F.X; Martínez, P. & Moya, A. Le Vérazien de Catalogne, In: J. Guilaine & M. Gandelin (Eds.) *Véraza et le Vérazien. Les fouilles des Grottes de La Valette 1963–1964* (2023).
- 40. Vives y Balmaña, E & Martín, A. Elements de reflexió sobre el ritual dels enterraments secundaris del nivell sepulcral verazià de la Cova del Frare de Sant Llorenç del Munt (Matadepera). In: *Estat de la investigació sobre el neolític a Catalunya* (1992).

- 41. Martín Cólliga, A. & Campillo, C. Premières Mutilations dentaires durant la vie dans la Préhistoire de la Péninsule ibérique: 'Cova del Frare' (Matadepera, Barcelona). L'Anthropologie 84(4), 603–207 (1980).
- Anderson, K.B.; Winans, R.E. & Botto, R.E. The Nature and Fate of Natural Resins in the Geosphere. II. Identification, Classification and Nomenclature of Resinitas. Organic Geochemistry 18(6), 829–841 https://doi.org/10.1016/0146-6380(92)90051-X (1992).
- 43. Beck, C.W.; Wilbur, E. & Meret, S. Infrared spectra and the origin of amber. Nature 201, 256–257 https://doi.org/10.1038/201256a0 (1964).
- Beck, C.W.; Wilbur, E.; Meret, S.; Kossove, D. & Kermani, K. The infrared spectra of amber and the identification of Baltic amber. Archaeometry 8, 96–109 https://doi.org/10.1111/j.1475-4754.1965.tb00896.x (1965).
- 45. Langenheim, J.H. & Beck, C.W. Infrared Spectra as a Means of Determining Botanical Sources of Amber. Science 149, 52–55 https://doi.org/10.1126/science.149.3679.52 (1965).
- 46. Murae, T.; Shimokawa, S. & Aihara, A. Pyrolytic and Spectroscopic Studies of the Diagenetic Alteration of Resinites. In: Anderson, K.B. & Crelling, J.C. (Eds.): *Amber, Resinite, and Fossil Resins* (1996).
- 47. Gibaja, J.F. et al. Tombes à dalles néolithiques (cistes et chambres) du nord-est de la péninsule Ibérique. Une vision historiographique et chronologique. Bulletin de la Société Préhistorique Française 117(2), 303–331 https://doi.org/10.3406/bspf.2020.15108 (2020).
- 48. Vaquer J.; Castany J. & Martín Cólliga A.: Le rôle du silex bédoulien du Vaucluse dans la compréhension de la chronologie et des relations culturelles du Néolithique moyen solsonien. In: Darreres investigacions al Prepirineu Lleidatà 2009–2011 (2013).
- 49. Peñalver, E. & Delclòs, X. Spanish Amber. In: Penney D. (Ed.): *Biodiversity of Fossils in Amber from the Major World Deposits* (2010).
- 50. Peñalver, E. et al. Amber in Portugal: State of the art. Cuadernos del Museo Geominero 27, 279–287 (2018).
- 51. Marmi, J. et al. The Molí del Baró-1 site, a diverse fossil assemblage from the uppermost Maastrichtian of the southern Pyrenees (north-eastern Iberia). Cretaceous Research 57, 519–539 https://doi.org/10.1016/j.cretres.2015.06.016 (2016).
- 52. Najarro, M. et al. Unusual concentration of Early Albian arthropod-bearing amber in the Basque-Cantabrian Basin (El Soplao, Cantabria, Northern Spain): Palaeoenvironmental and palaeobiological implications. Geological Acta 7(3), 363–387 https://doi.org/10.1344/105.000001443 (2009).
- 53. Peñalver, E.; Delclòs, X. & Soriano, C. A new rich amber outcrop with palaeobiological inclusions in the Lower Cretaceous of Spain. Cretaceous Research 28, 791–802 https://doi.org/10.1016/j.cretres.2006.12.004 (2007).
- 54. Álvarez Fernández, E.; Peñalver, E. & Delclòs, X. La presencia de ámbar en los yacimientos prehistóricos (del Paleolítico Superior a la Edad del Bronce) de la Cornisa Cantábrica y sus fuentes de aprovisionamiento. Zephyrus 58, 147–170 (2005).

- 55. Corchón, M.S. et al. Ressources complémentaires et mobilité dans le Magdalénien cantabrique. Nouvelles données sur les mammifères marins, les crustacés, les mollusques et les roches organogènes de la Grotte de Las Caldas (Asturies, Espagne). *L´Anthropologie* 112, 284–327 https://doi.org/10.1016/j.anthro.2008.02.008 (2008).
- 56. Zapatero P. & Murillo-Barroso M. Determinación de procedencia mediante análisis por Espectroscopía FTIR, del ámbar de una cuenta de collar del sepulcro megalítico de La Velilla (Osorno, Palencia). BSAA Arqueología LXXXIII, 71–94 https://doi.org/10.24197/ba.LXXXIII.2017.71-94 (2017).
- 57. Gutiérrez Morillo, A. Sustancias exóticas en la Prehistoria Reciente del sur de Cantabria: el ámbar de Los Lagos I (Campoo de Suso). In: Colectivo para la Ampliación de Estudios de Arqueología Prehistórica (Ed.): *25 Años de Investigaciones Sobre el Patrimonio Cultural de Cantabria* (2003).
- 58. Mujika, J.A. & Armendariz, A. Excavaciones en la estación megalítica de Murumendi (Beasain, Gipuzkoa). Munibe 43, 105–165 (1991).
- 59. Lull, V. et al. Emblems and spaces of power during the Argaric Bronze Age at La Almoloya, Murcia. *Antiquity* 95(380), 329–348 https://doi.org/10.15184/aqy.2021.8 (2021).
- 60. Czebreszuk, J. Amber on the Threshold of a World Career. In: Amber in Archaeology (2003).
- 61. Perrichot, V.; Néraudeau, D.; Nel, A. & de Ploëg, G. A reassessment of the Cretaceous amber deposits from Franceand their palaeontological significance. African Invertebrates 48(1), 213–227 (2007).
- White, R. & Normand, Ch. Early and Archaic Aurignacian Personal Ornaments from Isturitz Cave: Technological and Regional Perspectives. *Palethnologie*, 7 http://journals.openedition.org/palethnologie/789 https://doi.org/10.4000/palethnologie.789 (2015).
- 63. Rosa M. Analysis of archaeological fossil resins (2007).
- 64. Angelini, I. & Bellintani, P. Archaeological ambers from Northern Italy: An FTIR-DRIFT study of provenance by comparison with the geological amber database. Archaeometry 47(2), 441–454 https://doi.org/10.1111/j.1475-4754.2005.00212.x (2005).
- 65. Binder, D. & Courtin, J. Un point sur la circulation de l'obsidienne dans le domaine provençal. Gallia Préhistoire, 36, 310–322 https://doi.org/10.3406/galip.1994.2130 (1994).
- 66. Binder, D.; Gratuze, B. & Vaquer, J. La circulation de l'obsidienne dans le Sud de la France au Néolithique. In: Borrell, M.; Borrell, F.; Bosch, J.; Clop, X.; Molist, M. (Eds.): *Networks in the Neolithic. Exchange of Raw Materials, Products and Ideas in the Western Mediterranean (VII-III Millennium BC)* (2012).
- 67. Borrell. M.; Bosch, J.; Reyes, T. & Ribé, G. Xarxes. Els primers intercanvis fa 6000 anys (2009).
- 68. Borrell, F.; Bosch, J.; Gibaja, J.F.; Schmidt, P.; Terradas, X. The status of imported Barremian-Bedoulian flint in north-eastern Iberia during the Middle Neolithic. Insights from the variscite mines of Gavà (Barcelona). Plos One, 14 (11), e0224238. https://doi.org/10.1371/journal.pone.0224238 (2019).
- 69. Montes-Landa, J.; Murillo-Barroso, M.; Montero-Ruiz, I.; Rovira-Llorens, S.; Martinón-Torres, M. Interwoven traditions in Bell Beaker metallurgy: Approaching the social value of copper at Bauma del

Serrat del Pont (Northeast Iberia). PLoS ONE 16(8), e0255818 https://doi.org/10.1371/journal.pone.0255818 (2021).

Figures

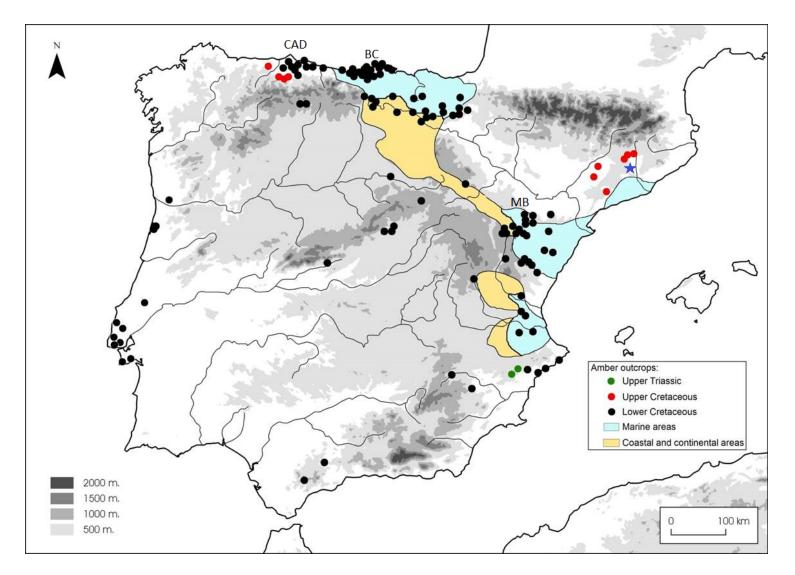
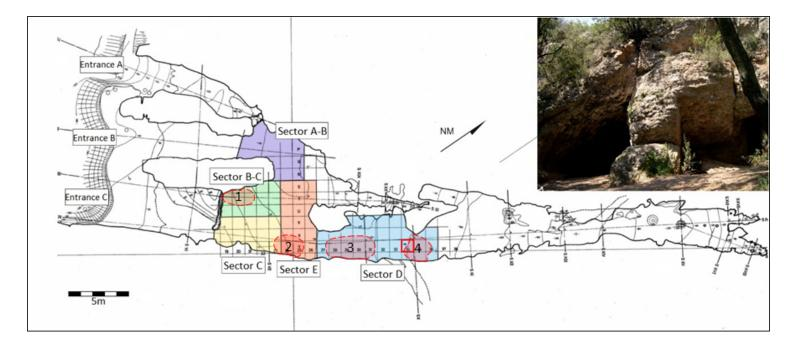
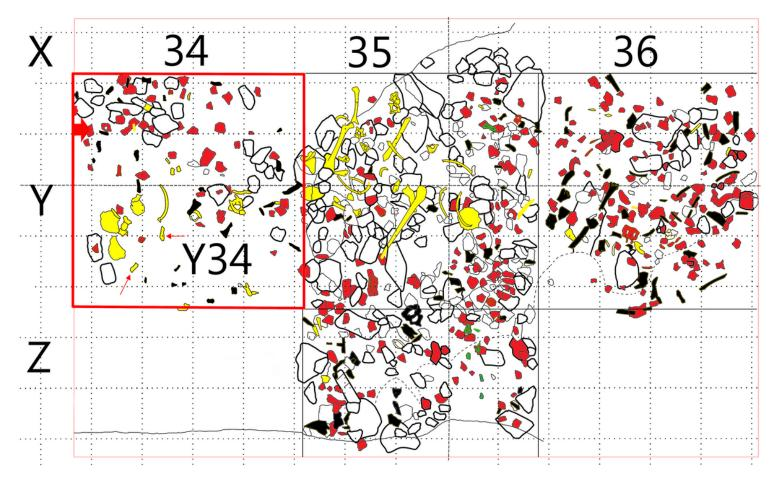


Figure 1

Location of Cova del Frare (blue star) and amber deposits in Iberia (circles).



Topography of the cave. Sectors A-B, B-C, C, D and E are shown in different colours. Zones 1-4 where bones were concentrated are indicated. Square Y34, where the amber bead was found, is highlighted in red. In the picture, blocks B and C at the entrance can be observed. Adapted from Martín et al., 2023: Fig. 1.



Plan of Level C4 with the location of the amber bead at square Y34 (thick red arrow), and the location of bone samples radiocarbon dated for this paper (thin red arrows). Squares are 1m side. Red: pottery; yellow: bones; green: flint; black: stone. Plan edited by D. Pérez L'Huiller.



1 cm

Amber bead from Cova del Frare.



Figure 5

Selection of Véraza type sherds and lithic artefacts from Cova del Frare: 2 trapezium of local flint, 1 small blade of honey-coloured flint from Provenza, and fragments of a large flint blade of 'Monegros' type from the Ebro valley (foto C. B. González).

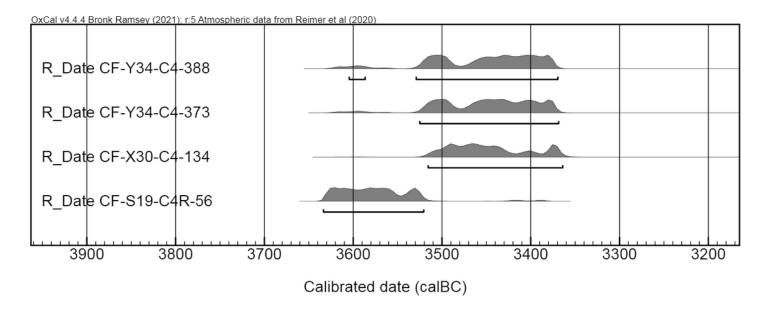
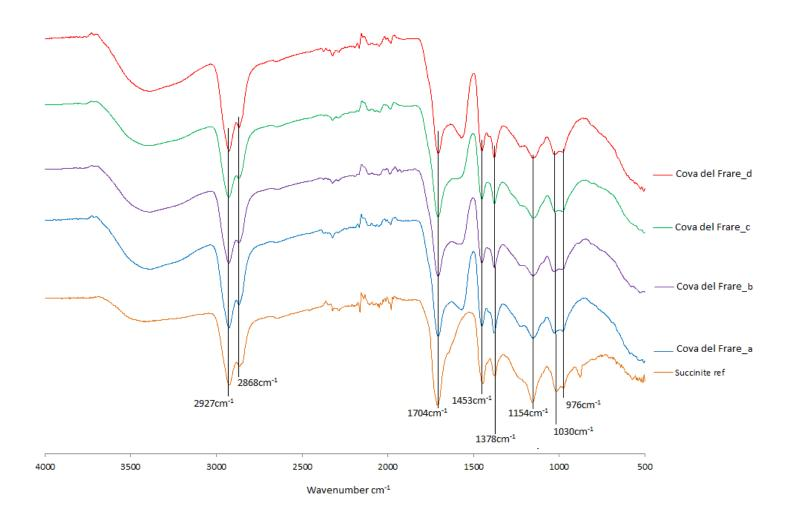
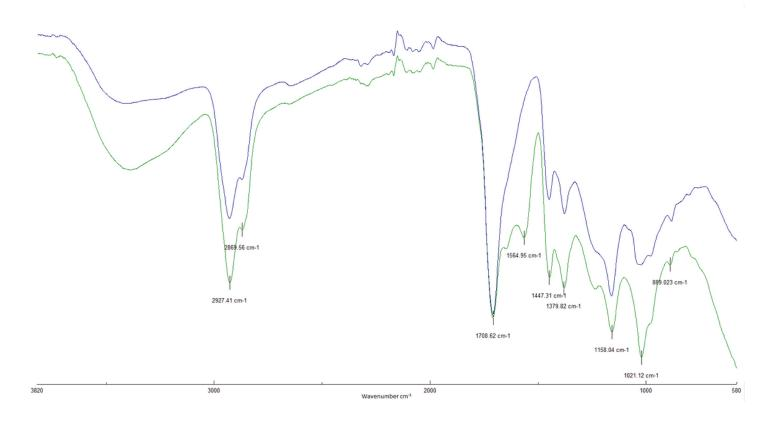


Figure 6

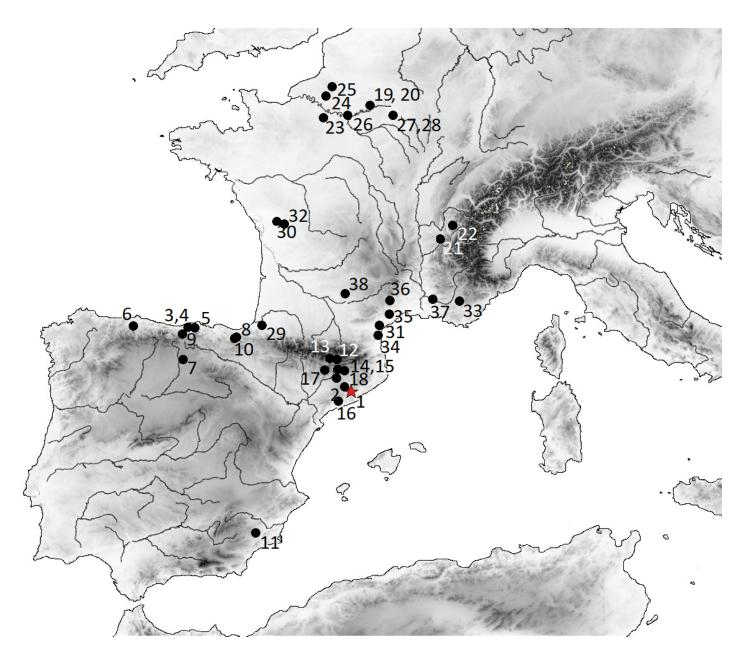
Calibrated absolute dates from Cova del Frare.



FTIR spectra of the four samples analysed from the amber bead from Cova del Frare in comparison to the reference spectra of Baltic Succinite.



FTIR spectra of Baltic amber obtained from samples extracted from the amber core (blue) of an archaeological object and the weathered surface (green). Note that the so-called 'Baltic shoulder' is not significantly affected by weathering, and is distinguishable in both spectra.



Location of all sites mentioned in the text. 1. Cova del Frare, 2. Bòbila Madurell, 3. Can Gambús, 4. El Pendo, 5. Morín, 6. La Garma A, 7. Las Caldas, 8. La Velilla, 9. 7. Trikuaizti I, 10. Los Lagos I, 11. Larrarte, 12. La Almoloya, 13. Cabana del Moro de Colomera, 14. Pedra Cabana, 15. El Bosc, 16. La Pera, 17. Cova de El Garrofet, 18. Muricecs, 19. Fossa del Gegant, 20. Villevenard, 21. Oyes, 22. Charavines, 23. Annecy, 24. Epone, 25. Flavacourt, 26. Méréaucourt, 27. Mériel, 28. Chouilly, 29. Ay Champagne, 30. Isturitz, 31. Thiré, 32. Narbonne, 33. Xanton-Chassenon, 34. Montagnac-Montpezat, 35. Salses, 36. Saint-Pargoire, 37. Saint Maurice-de-Navacelles, 38. Châteaurenard, 39. Montpezat.

Supplementary Files

This is a list of supplementary files associated with this preprint. Click to download.

• SupplementaryMaterials1.xlsx