THE STATE OF TEXAS

COUNTY OF WILLIAMSON

CITY OF ROUND ROCK

I, SARA L. WHITE, City Clerk of the City of Round Rock, Texas, do hereby certify that I am the custodian of the public records maintained by the City of Round Rock and the attached is a true and correct copy of Ordinance No. O-2014-1938, which rezones 13.009 acres of land from Districts C-2 (Local Commercial) and OF (Office) and to originally zone 58.31 acres for a total of 71.319 acres of land as Planned Unit Development (PUD) No. 98. This ordinance was approved and adopted by the City Council of the City of Round Rock at a regular meeting held on the 13th day of November 2014, and is recorded in the City Council Minute Book 60.

CERTIFIED by my hand and seal of the City of Round Rock, Texas on this 18th day of November 2014.

SARA L. WHITE, TRMC, City Clerk



ORDINANCE NO. 0-2014-1938

AN ORDINANCE AMENDING THE OFFICIAL ZONING MAP OF THE CITY OF ROUND ROCK, TEXAS ADOPTED IN SECTION 46-132(b)(1), CODE OF ORDINANCES (2010 EDITION), CITY OF ROUND ROCK, TEXAS, AND MAKING THIS AMENDMENT A PART OF THE SAID OFFICIAL ZONING MAP, TO WIT: TO REZONE 13.009 ACRES OF LAND, FROM DISTRICTS C-2 (LOCAL COMMERCIAL) AND OF (OFFICE), AND TO ORIGINALLY ZONE 58.31 ACRES, FOR A TOTAL OF 71.319 ACRES OF LAND OUT OF THE ROBERT MCNUTT SURVEY, ABSTRACT NO. 422, IN ROUND ROCK, WILLIAMSON COUNTY, TEXAS, AS PLANNED UNIT DEVELOPMENT (PUD) NO. 98; AND PROVIDING FOR A SAVINGS CLAUSE AND REPEALING CONFLICTING ORDINANCES AND RESOLUTIONS.

WHEREAS, the City of Round Rock, Texas has annexed 71.319 acres of land out of the Robert McNutt Survey, Abstract No. 422, in Round Rock, Williamson County, Texas, being more fully described in Exhibit "A" (the "Property"), attached hereto and incorporated herein, and

WHEREAS, on September 27, 2007, the City Council of the City of Round Rock, Texas, amended the Official Zoning Map so that the zoning classification of the property described in Exhibits "A" to Ordinance Nos. Z-07-09-27-14B2 and Z-07-09-27-14B3, were designated as District C-2 (Local Commercial) and as District OF (Office), respectfully, and

WHEREAS, an application has been made to the City Council of the City of Round Rock, Texas to amend the Official Zoning Map to rezone 13.009 acres of land, from District C-2 (Local Commercial) and OF (Office), and to originally zone 58.31 acres of land, for a total of 71.319 acres, so that the zoning classification of the property described in Exhibit "A" be zoned as Planned Unit Development (PUD) No. 98, and

WHEREAS, the Planning and Zoning Commission held a public hearing concerning the zoning of the Property on the 14th day of October, 2014, following lawful publication of the notice of said public hearing, and

WHEREAS, after considering the public testimony received at such hearing, the Planning and Zoning Commission has recommended that the Official Zoning Map be amended so that the Property in Exhibit "A" be zoned as Planned Unit Development (PUD) No. 98, and

WHEREAS, on the 13th day of November, 2014, after proper notification, the City Council held a public hearing on the proposed zoning, and

WHEREAS, the City Council determines that the zoning provided for herein promotes the health, safety, morals and protects and preserves the general welfare of the community, and

WHEREAS, each and every requirement set forth in Chapter 211, Sub-Chapter A., Texas Local Government Code, Sections 46-92, 46-104, and 46-106, Code of Ordinances (2010 Edition), City of Round Rock, Texas concerning public notices, hearings, and other procedural matters has been fully complied with, Now Therefore

BE IT ORDAINED BY THE CITY COUNCIL OF THE CITY OF ROUND ROCK,
TEXAS:

1.

That the City Council has hereby determined the Planned Unit Development (PUD) No. 98 meets the following goals and objectives:

- (1) The development in PUD No. 98 is equal to or superior to development that would occur under the standard ordinance requirements.
- (2) P.U.D. No. 98 is in harmony with the general purposes, goals, objectives and standards of the General Plan.
- (3) P.U.D. No. 98 does not have an undue adverse effect upon adjacent property, the character of the neighborhood, traffic conditions, parking, utilities or any other matters affecting the public health, safety and general welfare.

- (4) P.U.D. No. 98 will be adequately provisioned by essential public facilities and services including streets, parking, drainage, water, wastewater facilities, and other necessary utilities.
- (5) P.U.D. No. 98 will be constructed, arranged and maintained so as not to dominate, by scale and massing of structures, the immediate neighboring properties or interfere with their development or use in accordance with any existing zoning district.

II.

That the Official Zoning Map adopted in Section 46-132(b)(1), Code of Ordinances (2010 Edition), City of Round Rock, Texas, is hereby amended so that the zoning classification of the property described in Exhibit "A", attached hereto and incorporated herein shall be, and is hereafter designated as, Planned Unit Development (PUD) No. 98, and that the Mayor is hereby authorized and directed to enter into the Development Plan for PUD No. 98 attached hereto as Exhibit "B", which agreement shall govern the development and use of said property.

III.

- A. All ordinances, parts of ordinances, or resolutions in conflict herewith are expressly repealed.
- B. The invalidity of any section or provision of this ordinance shall not invalidate other sections or provisions thereof.
- C. The City Council hereby finds and declares that written notice of the date, hour, place and subject of the meeting at which this Ordinance was adopted was posted and that such meeting was open to the public as required by law at all times during which this Ordinance and the subject matter hereof were discussed, considered and formally acted upon, all as required by the Open Meetings Act, Chapter 551, Texas Government Code, as amended.

Alternative 1.

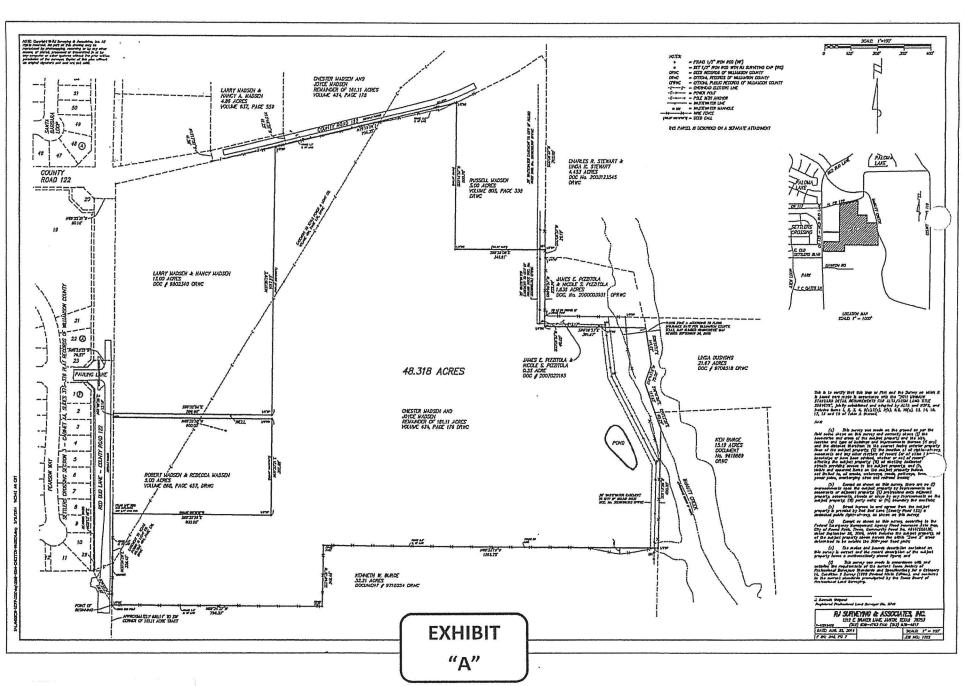
By motion duly made, seconded and passed with an affirmative vote of all the Council members present, the requirement for reading this ordinance on two separate days was dispensed with.

READ, F	PASSED,	and ADOP	TED on	first	reading	this	13th	day	of
NW-EMBE		014.							
Alternative 2.									
READ a	and APPI	ROVED on	first	reading	this	the _		day	of
	, 2	1014.							
READ, A	PPROVED	and ADOP	TED on	second	reading	this th	e	_ day	of
, 2	014.		۸.				,		
B				mi	1				
			ALANIM	CGRAV	N Mayo	r			

City of Round Rock, Texas

ATTEST:

SARA L. WHITE, City Clerk



All or parts of the text on this page was not clearly legible for satisfactory recordation.

THAT PART OF THE ROBERT McNUTT SURVEY, ABSTRACT No. 422, IN WILLIAMSON COUNTY, TEXAS, BEING A PART OF THAT 161.11 ACRE TRACT OF LAND CONVEYED TO CHESTER MADSEN AND JOYCE MADSEN BY DEED RECORDED IN VOLUME 434, PAGE 176 OF THE DEED RECORDS OF WILLIAMSON COUNTY, TEXAS, MORE PARTICULARLY DESCRIBED AS FOLLOWS:

BEGIN at a 1/2" iron rod found in the East Line of County Road 122 (also known as Red Bud Lane) the same being the Northwest Corner of that 32.21 Acre Tract conveyed to Kenneth W. Burge by deed recorded in Document No. 9716054 of the Official Records of Williamson County, Texas, (from which point the Southeast Corner of Lot 29, Block F, Settlers Crossing Section 3, according to the plat thereof recorded in Cabinet AA, Slides 375 and 376 of the Plat Records of Williamson County, Texas, bears N.26°00'34"W., 159.90 feet) said 1/2" iron rod being approximately 685.14 feet north of the Southwest Corner of that 161.11 Acre Tract conveyed to Chester Madsen by deed recorded in Volume 434, Page 176 of the Deed Records of Williamson County, Texas,

THENCE N.00°36'29"E. along the East Line of County Road 122 (also known as Red Bud Lane) a distance of 359.45 feet to a 1/2" iron rod set at the Southwest Corner of that 5.0 Acre Tract of Land conveyed to Robert Madsen and Rebecca Madsen by deed recorded In Volume 868, Page 457 of the Deed Records Of Williamson County, Texas,

THENCE S.89°32'56"E. along the South Line of said 5.0 Acre Tract a distance of 600.00 feet to a 1/2" iron rod found at the Southeast Corner of said 5.0 Acre Tract;

THENCE N.00°30'01"E. along the East Line of said 5.0 Acre Tract a distance of 362.88 feet to a 1/2" iron rod set at the Northeast Corner of said 5.0 Acre Tract;

THENCE N.89°32'56"W. along the North Line of said 5.0 Acre Tract a distance of 600.00 feet to a 3/8" iron rod found in the East Line of County Road 122 at the Northwest Corner of said 5.0 Acre Tract;

THENCE N.01°49'26"E. along the East Line of County Road 122 a distance of 15.10 feet to a 1/2" iron rod found at the Southwest Corner of that 13.00 Acre Tract conveyed to Larry Madsen and Nancy Madsen by deed recorded in Document No. 9802340 of the Official Records of Williamson County, Texas;

THENCE S.89°32'56"E. along the South Line of said 13.00 Acre Tract a distance of 599.90 feet to a 1/2" iron rod found at the Southeast Corner of said 13.00 Acre Tract;

THENCE N.00°35'29"E. along the East Line of said 13.00 Acre Tract a distance of 1017.23 feet to a 1/2" iron rod found in the South Line of County Road 122 at the Northeast Corner of said 13.00 Acre Tract;

THENCE N.76°10'28"E. along the South Line of County Road 122 a distance of 704.35 feet to a 1/2" iron rod set at the Northwest Corner of that 5.00 Acre Tract conveyed to Russell Madsen

by deed recorded in Volume 805, Page 337 of the Deed Records of Williamson County, Texas;

THENCE S.00°16'57"W. along the West Line of said 5.00 Acre Tract a distance of 550.70 feet to a 1/2" iron rod set at the Southwest Corner of said 5.00 Acre Tract;

THENCE S.89°39'08"E. along the South Line of said 5.00 Acre Tract a distance of 341.91 feet to a 1/2" iron rod found in the West Line of that 4.453 Acre Tract conveyed to Charles R. Stewart and Linda K Stewart by deed recorded in Document No. 2003123545 of the Official Public Records of Williamson County, Texas;

THENCE S.00°06'57"W. along said West Line and the East Line of said 161.11 Acre Tract a distance of 29.10 feet to a 1/2" iron rod found at the Northeast Corner of that 1.636 Acre Tract conveyed to James E. Pizzitola and Nicole S. Pizzitola by deed recorded in Document No. 2000003951 of the Official Public Records of Williamson County, Texas;

THENCE S.00°06'57"W. along the West Line of said 1.636 Acre Tract and the East Line of said 1.636 Acre Tract a distance of 222.70 feet to a 1/2" iron rod set at the Southwest Corner of said 1.636 Acre Tract and the Northwest Corner of that 0.35 Acre Tract conveyed to James E. Pizzitola and Nicole S. Pizzitola by deed recorded in Document No. 2007020165 of the Official Public Records of Williamson County, Texas;

THENCE S.00°06'57"W. along the West Line of said 0.35 Acre Tract a distance of 40.00 feet to a 1/2" iron rod set at the Southwest Corner of said 0.35 Acre Tract;

THENCE S.89°06'57"E. along said South Line (at 215.17 feet pass a 1/2" iron rod set) in all a distance of 381.67 feet to the Southeast Corner of said 0.35 Acre Tract, the East Line of said 161.11 Acre Tract, the center of McNutt Creek and the West Line of that 21.67 Acre Tract conveyed to Linda Bushong by deed recorded in Document No. 9708518 of the Official Records of Williamson County, Texas;

THENCE along the East Line of said 161.11 Acre Tract, the East Line of said 21.67 Acre Tract and the center of Mc Nutt Creek the following three courses:

- 1. S.08°51'17"E. a distance of 141.62 feet;
- 2. S.18°45'18"W. a distance of 75.05 feet;
- S.18°41'50"E. a distance of 117.83 feet to the Southeast Corner of said 21.67 Acre
 Tract and the Northwest Corner of that 15.19 Acre Tract conveyed to Ken Burge by
 deed recorded in Document No. 9618889 of the Official Records of Williamson
 County, Texas;

THENCE S.20°12'32"E. along the East Line of said 161.11 Acre Tract, the East Line of said 15.19 Acre Tract and the center of McNutt Creek; a distance of 65.29 feet;

THENCE S.01°19'28"W. along the East Line of said 161.11 Acre Tract and the East Line of said 15.19 Acre Tract a distance of 450.30 feet to a 1/2" iron rod found at the Northeast Corner

of said 32.21 Acre Tract conveyed to Kenneth Burge;

THENCE along the Northerly Line of said 32.21 Acre Tract the following three courses:

- 1. N.89°33'19"W. a distance of 1269.75 feet to a fence post;
- 2. S.00°49'06"W. a distance of 249.44 feet to a fence post;
- 3. N.89°34'27"W. a distance of 796.33 feet to the said Point of Beginning.

Containing 48.318 acres, more or less, as shown on the sketch attached.

J. Kenneth Weigand

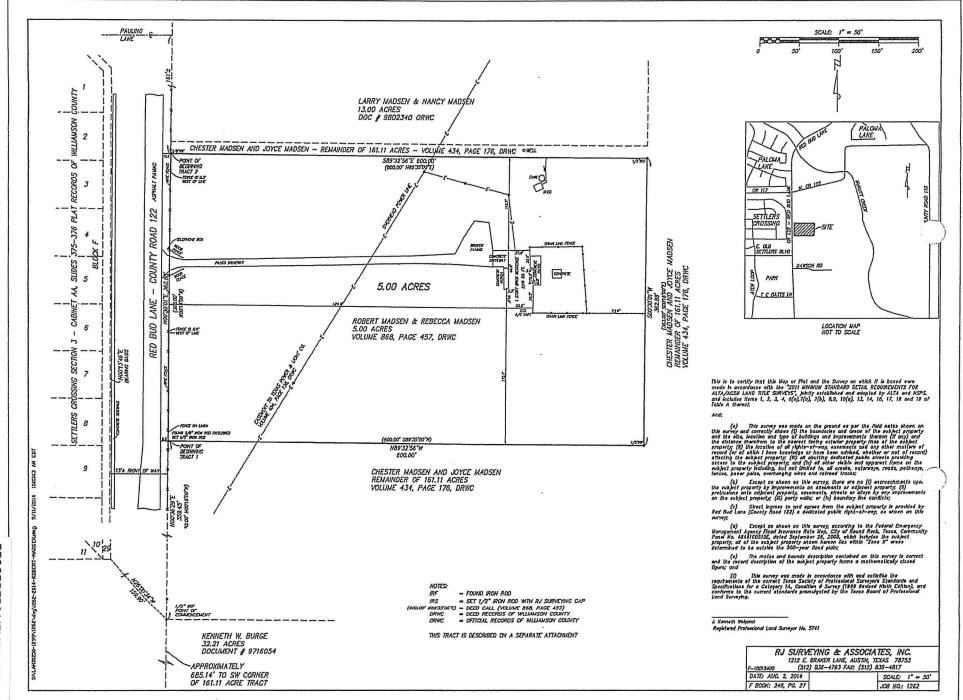
Registered Professional Land Surveyor No. 5741

State of Texas

RJ Surveying & Associates, Inc. 1212 East Braker Lane Austin, Texas 78753

F-10015400

All iron rods set have RJ Surveying caps



THAT PART OF THE ROBERT McNUTT SURVEY, ABSTRACT No. 422 IN WILLIAMSON COUNTY, TEXAS, BEING ALL OF THAT 5.0 ACRE TRACT OF LAND CONVEYED TO ROBERT MADSEN AND REBECCA MADSEN BY DEED RECORDED IN VOLUME 868, PAGE 457 OF THE DEED RECORDS OF WILLIAMSON COUNTY, TEXAS, MORE PARTICULARLY DESCRIBED AS FOLLOWS:

COMMENCE at a 1/2" iron rod found in the East Line of County Road 122 (also known as Red Bud Lane) the same being the Northwest Corner of that 32.21 Acre Tract conveyed to Kenneth W. Burge by deed recorded in Document No. 9716054 of the Official Records of Williamson County, Texas, (from which point the Southeast Corner of Lot 29, Block F, Settlers Crossing Section 3, according to the plat thereof recorded in Cabinet AA, Slides 375 and 376 of the Plat Records of Williamson County, Texas, bears N.26°00'34"W., 159.90 feet) said 1/2" iron rod being approximately 685.14 feet north of the Southwest Corner of that 161.11 Acre Tract conveyed to Chester Madsen by deed recorded in Volume 434, Page 176 of the Deed Records of Williamson County, Texas,

THENCE N.00°36'29"E. along the East Line of County Road 122 (also known as Red Bud Lane) a distance of 359.45 feet to a 1/2" iron rod set at the Southwest Corner of said 5.0 Acre Tract and the Point of Beginning;

THENCE N.00°30'01"E. along the East Line of County Road 122 and the West Line of said 5.0 Acre Tract a distance of 362.88 feet to a 3/8" iron rod found at the Northwest Corner of said 5.0 Acre Tract;

THENCE S.89°32'56"E. along the North Line of said 5.0 Acre a distance of 600.00 feet to a 1/2" iron rod set at the Northeast Corner of said 5.0 Acre Tract;

THENCE S.00°30'01"W. along the East Line of said 5.0 Acre Tract a distance of 362.88 feet to a 1/2" iron rod found at the Southeast Corner of said 5.0 Acre Tract;

THENCE N.89°32'56"W. along the South Line of said 5.0 Acre Tract a distance of 600.00 feet to the said Point of Beginning.

Containing 5.00 acres, more or less, as shown on the sketch attached.

J. Kenneth Weigand

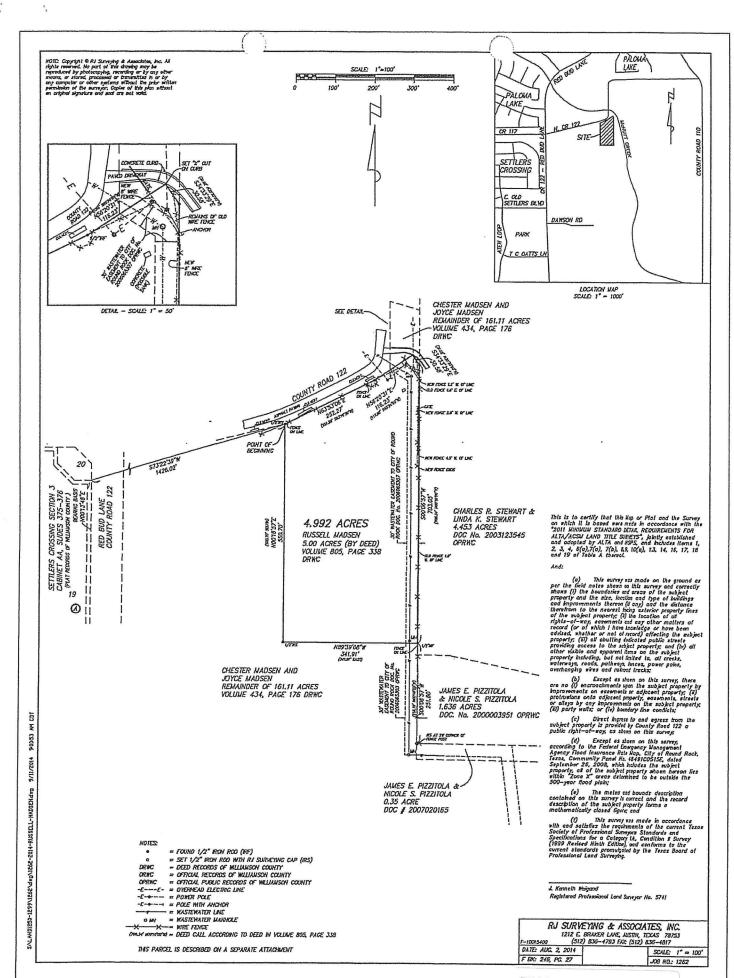
Registered Professional Land Surveyor No. 5741

State of Texas

RJ Surveying & Associates, Inc. 1212 East Braker Lane Austin, Texas 78753

F-10015400

All iron rods set have RJ Surveying caps



THAT PART OF THE ROBERT McNUTT SURVEY, ABSTRACT No. 422, IN WILLIAMSON COUNTY, TEXAS, BEING ALL OF THAT 5.00 ACRE TRACT OF LAND CONVEYED TO RUSSELL MADSEN BY DEED RECORDED IN VOLUME 805, PAGE 338 OF THE OFFICIAL RECORDS OF WILLIAMSON COUNTY, TEXAS, MORE PARTICULARLY DESCRIBED AS FOLLOWS:

BEGIN at a 1/2" iron rod set in the South Line of County Road 122 at the Northwest Corner of said 5.00 Acre Tract (from which point the Easterly Northeast Corner of Lot 1, Block A, Settlers Crossing Section 3, according to the plat thereof recorded in Cabinet AA, Slides 375 and 376 of the Plat Records of Williamson County, Texas, bears S.73°22'39"W., 1426.02 feet);

THENCE N.63°53'06"E. along the South Line of County Road 122 and the North Line of said 5.00 Acre Tract a distance of 252.27 feet to a 1/2" iron rod found;

THENCE along the North Line of said 5.00 Acre Tract the following two courses:

- 1. N.56°20'31"E. a distance of 116.23 feet to a cross cut in a concrete curb;
- S.34°33'29"E. a distance of 30.58 feet to a 1/2" iron rod found at the Easterly Northeast Corner
 of said 5.00 Acre Tract and to a point in the West Line of that 4.453 Acre Tract conveyed to
 Charles R. Stewart and Linda K. Stewart by deed recorded in Document No. 2003123545 of the
 Official Public Records of Williamson County, Texas;

THENCE S.00°06'57"W. along the East Line of said 5.00 Acre Tract and the West Line of said 4.453 Acre Tract a distance of 703.05 feet to a 1/2" iron rod found at the Southeast Corner of said 5.00 Acre Tract (from which point the Southwest Corner of that 1.636 Acre Tract conveyed to James E. Pizzitola and Nicole S. Pizzitola by deed recorded in Document No. 2000003951 of the Official Public Records of Williamson County, Texas bears S.00°06'57"W., 251.80 feet);

THENCE N.89°39'08"W. along the South Line of said 5.00 Acre Tract a distance of 341.91 feet to a 1/2" iron rod set at the Southwest Corner of said 5.00 Acre Tract;

THENCE N.00°16'57"E. along the West Line of said 5.00 Acre Tract a distance of 550.70 feet to the said Point of Beginning.

Containing 4.992 acres, more or less, as shown on the sketch attached.

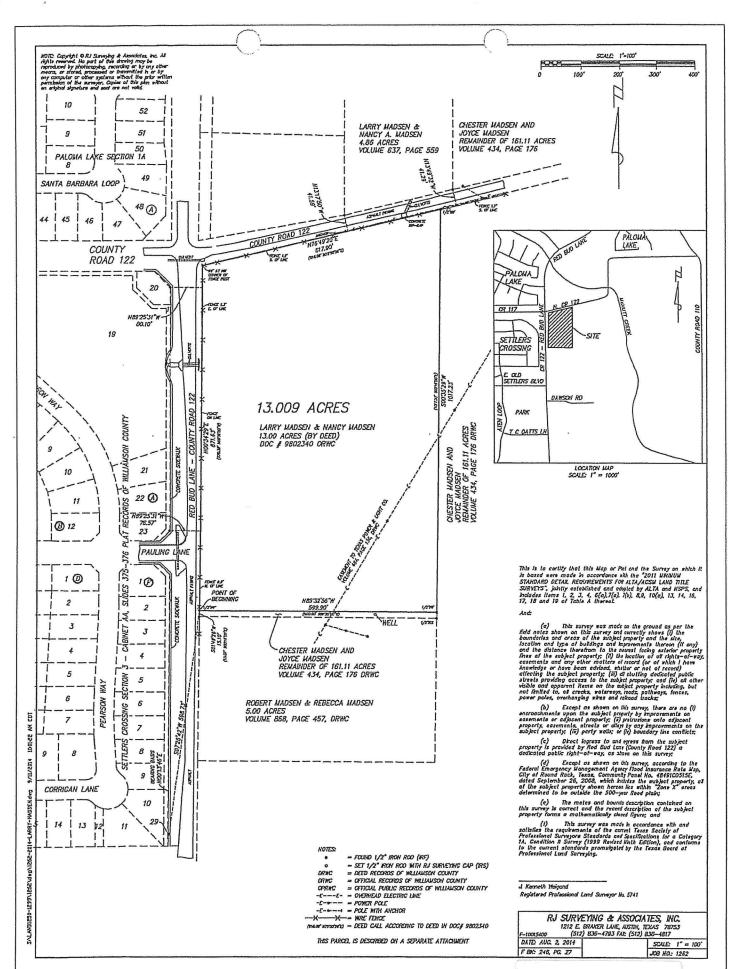
J. Kenneth Weigand

Registered Professional Land Surveyor No. 5741

State of Texas

RJ Surveying & Associates, Inc. 1212 East Braker Lane Austin, Texas 78753 F-10015400

All iron rods set have RJ Surveying caps



THAT PART OF THE ROBERT McNUTT SURVEY, ABSTRACT No. 422, IN WILLIAMSON COUNTY, TEXAS, BEING ALL OF THAT 13.00 ACRE TRACT OF LAND CONVEYED TO LARRY MADSEN AND NANCY MADSEN BY DEED RECORDED IN DOCUMENT No. 9802340 OF OFFICIAL RECORDS OF WILLIAMSON COUNTY, TEXAS, MORE PARTICULARLY DESCRIBED AS FOLLOWS:

BEGIN at a 1/2" iron rod found in the East Line of County Road 122, also known as Red Bud Lane, (from which point the Southeast Corner of Lot 29, Block F, Settlers Crossing Section 3, according to the plat thereof recorded in Cabinet AA, Slides 375 and 376 of the Plat Records of Williamson County, Texas, bears S.07°26'42"W., 598.73 feet);

THENCE N.00°34'29"E. along the East Line of County Road 122 and the West Line of said 13.00 Acre Tract a distance of 871.63 feet to a 1/2" iron rod found at the Northwest Corner of said 13.00 Acre Tract;

THENCE N.76°49'20"E. along the North Line of said 13.00 Acre Tract and the South Line of County Road 122 a distance of 617.90 feet to a 1/2" iron rod found at the Northeast Corner of said 13.00 Acre Tract;

THENCE S.00°35'29"W. along the East Line of said 13.00 Acre Tract a distance of 1017.23 feet to a 1/2" iron rod found at the Southeast Corner of said 13.00 Acre Tract;

THENCE N.89°32'56"W. along the South Line of said 13.00 Acre Tract a distance of 599.90 feet to the said Point of Beginning.

Containing 13.009 acres, more or less, as shown on the sketch attached.

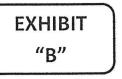
J. Kenneth Weigand

Registered Professional Land Surveyor No. 5741

State of Texas

RJ Surveying & Associates, Inc. 1212 East Braker Lane Austin, Texas 78753 F-10015400

All iron rods set have RJ Surveying caps



II.

DEVELOPMENT STANDARDS

1. DEFINITIONS

Words and terms used herein shall have their usual force and meaning, or as defined in the City of Round Rock Code of Ordinances, as amended, hereinafter referred to as "the Code," and in Section II.16.

2. PROPERTY

This Plan covers approximately 71.319 acres of land, located within the city limits of Round Rock, Texas, and more particularly described in **Exhibit "A"**.

3. PURPOSE

The purpose of this Plan is to ensure a PUD that: 1) is equal to, superior than and/or more consistent than that which would occur under the standard ordinance requirements, 2) is in harmony with the General Plan, as amended, 3) does not have an undue adverse effect upon adjacent property, the character of the neighborhood, traffic conditions, parking, utilities or any other matters affecting the public health, safety and welfare, 4) is adequately provisioned by essential public facilities and services, and 5) will be developed and maintained so as not to dominate, by scale or massing of structures, the immediate neighboring properties or interfere with their development or use.

4. APPLICABILITY OF CITY ORDINANCES

4.1. Zoning and Subdivision Ordinances

The Property shall be regulated for purposes of zoning and subdivision by this Plan. All aspects not specifically covered by this Plan shall be regulated by Chapter 36-Subdivisions and Chapter 46 - Zoning, including Section 46-136, SF-2 (Single-family - standard lot) district, and other sections of the Code, as applicable and as amended. If there is a conflict between this Plan and the Code, this Plan shall supersede the specific conflicting provisions of the Code.

4.2. Other Ordinances

All other Ordinances within the Code, as amended, shall apply to the Property, except as clearly modified by this Plan. In the event of a conflict, the terms of this Plan shall control.

5. CONCEPT PLAN AND LOT LIMITATIONS

- 5.1. This Plan, as depicted in Exhibit "B", shall serve as the Concept Plan required by Section 36-39 of the Code, as amended.
- 5.2. The Plan includes three different single family (SF) detached lot types and each lot type will be allocated as a percentage of the total number of lots contained in the Plan:
 - SF Detached Small Lot (minimum size: 5,000 square feet) a maximum of 15% of the total number of lots
 - SF Detached Large Lot (minimum size: 7,200 square feet) a minimum of 15% of the total number of lots; and the number shall be equal to or greater than the number of SF Detached - Small Lots.
 - SF Detached Standard Lot (minimum size: 6,500 square feet) a maximum of 70% of the total number of lots.

DEVELOPMENT STANDARDS

(1) Development Standards Table

	Single Family Detached – Large Lot (1)	Single Family Detached – Standard Lot (1)	Single Family Detached – Small Lot (1)	
Minimum Lot Area	7,200 s.f.	6,500 s.f.	5,000 s.f.	
Minimum Lot Width	63 ft.	53 ft.	43 ft.	
Minimum Width of Principal Building	50 ft.	40 ft.	30 ft.	
Minimum Setback from Street (R.O.W.)	25 ft.	20 ft.	20 ft.	
Minimum Garage Door Setback from Street (R.O.W.)	25 ft.	20 ft.	20 ft.	
Minimum Rear Setback	10 ft.	10 ft.	10 ft.	
Minimum Side Setback	5 ft.	5 ft.	5 ft.	
Minimum Setback for Accessory Building	5 ft. (2)	5 ft. (2)	5 ft. (2)	
Maximum Height of Principle Building	2 stories	2 stories	2 stories	
Maximum Height of Accessory Building	15 ft.	15 ft.	15 ft.	
Maximum Lot Coverage	55 percent	55 percent	55 percent	
Maximum Height of Fence within Street Yard	3 ft. (3)	3 ft. (3)	3 ft. (3)	
Maximum Height of Fence outside of Street Yard	8 ft. (3) (4)	8 ft. (3) (4)	8 ft. (3) (4)	

Special purpose lots, including but not limited to landscape lots and utility lots, may be exempted from these requirements
 Accessory buildings or structures are not permitted in any front street yard
 All fences shall provide a finished face to abutting streets.
 Fences shall not conflict with sight triangles at street intersections or obstruct views from adjacent driveways.

(2) Exterior Finish

- (a) Masonry shall be defined as stone, simulated stone, brick or a minimum of 2-step hard coat stucco.
 - (b) The exterior finish of all homes shall be a minimum of 75% masonry, excluding non-load bearing elements such as doors, windows, trim, and accents.
 - (c) The use of materials such as wood shingles, wood siding, horizontally installed cement based siding or board and batten cement based siding shall be limited to accent features.
 - (d) The front and side elevations of all homes shall be 100% masonry, with no more than 75% consisting of a minimum of 2-step hard coat stucco.
 - (e) Horizontally installed cement based siding may be used on rear elevations, except on homes that back up to collector or primary level streets. These homes shall be 100% masonry on all sides, with no more than 75% consisting of a minimum of 2-step hard coat stucco.

(3) Garage Door Treatment

- (a) Garage doors that extend more than ten (10) feet in front of the street facing elevation of the home shall incorporate an upgraded garage door. An upgraded garage door shall be defined as a metal door with the addition of at least one of the following: window panels, a faux wood garage door with decorative hardware, or a wood clad garage door.
- (b) Upgraded garage doors shall not be required for swing in, side entry garages.

(4) Lot Fencing Design Standards

(a) Lot fencing shall be constructed of the following materials: brick, stone, reinforced concrete, decorative masonry, wrought iron, tubular steel, redwood, cedar, preservative treated wood or other equivalent materials approved by the Zoning Administrator. Railroad ties are not permitted.

(5) Temporary Model Home Parking Lots

- (a) Temporary model home parking areas are permitted uses in the RES District in areas adjacent to or across the street from a model home sales office. The temporary parking areas shall be permitted for a maximum period of ten (10) years following the issuance of a site development permit for such parking area, at which time it shall be removed. Landscaping and screening will be required with the temporary parking.
- (b) There shall be no more than four (4) temporary parking area(s) at a time
- (c) Temporary parking areas shall be contained within the limits of a platted single family lot.

6. TRANSPORTATION

7.1 Traffic Impact Analysis

A Traffic Impact Analysis (TIA) was submitted and approved in conjunction with this plan. If a significant change is proposed to any land use indicated in the TIA, the Owner shall provide the City with an analysis of the effects of the change with regard to transportation impacts. If the City determines that the change in land use results in a net increase in cumulative transportation trips, the Owner shall complete an update to the TIA for approval by the City Director of Transportation Services.

7.2 Street Types

Street types will consist of Primary, Collector and Local streets. Any deviation from a standard City street section design which is requested by the Owner shall require the approval of the City Transportation Director. Primary streets shall be designed so as to prohibit on-street parking.

8. PARKS, OPEN SPACE, TRAILS AND SIDEWALK

- 8.1. Parcel E of Exhibit "B" indicates the general location and size of the park and open space within the Plan. Approximately 5.7 acres are located within Parcel E
- 8.2. A minimum of 2,000 linear feet of trails, as depicted on Exhibit "B", shall be constructed by the Owner. All trails shall be concrete and a minimum width of eight feet (8'). With the approval of the City, decomposed granite may be utilized in lieu of concrete at locations where no washout is anticipated to occur. The size and compaction of the decomposed granite at these locations shall require City approval.
- **8.3.** As depicted on **Exhibit** "B", a six foot (6') wide sidewalk shall be constructed, connecting the hike and bike trail with Redbud Lane.
- 8.4. The parks, open space and trails depicted on Exhibit "B" shall be dedicated to the City through the subdivision process, unless designated as a private amenity. Park improvements and trails will be constructed by the Owner and maintained by an owners association. Should the parks, open space and trails be designated as a private amenity, the Owner shall provide a public access easement which contains the trails.
- 8.5. The hike and bike trail and sidewalk connection to Redbud Lane shall be constructed at the same time as the construction of the residential development which either contains or is adjacent to the trail or sidewalk.

8.6. The dedication of park and open space and the construction of the hike and bike trail and sidewalk, as depicted on Exhibit "B" shall be used to meet the parkland requirement contained within Chapter 36, Article III of the Code for the Plan. No parkland fee in lieu of conveyance shall be required.

9. LANDSCAPING

- 9.1 All development areas which include turf shall utilize Drought Tolerant Turf Grasses, as defined in the Code.
- 9.2 Plant material shall be of a native and/or adapted species, including those selected from *Native and Adapted Landscape Plants, an Earth-wise Guide for Central Texas*, created by the Texas Cooperative Extension, Grow Green and the Ladybird Johnson National Wildflower Center.
- 9.3 A minimum of two (2), two-inch (2") caliper Large species trees shall be provided on all Single Family Detached lots.
- 9.4 A master community association will be established for the maintenance of landscape and irrigation areas located between the roadways and the property lines for internal projects as well as for all community signage, walls, medians, common open spaces, greenbelts, parks and detention areas.

10. CHANGES TO DEVELOPMENT PLAN

10.1 Minor Changes

Minor changes to this Plan which do not substantially and adversely change this Plan may be approved administratively, if approved in writing, by the Director of Planning and Development Services and the City Attorney.

10.2 Major Changes

All changes not permitted above shall be resubmitted following the same procedure required by the original PUD application.

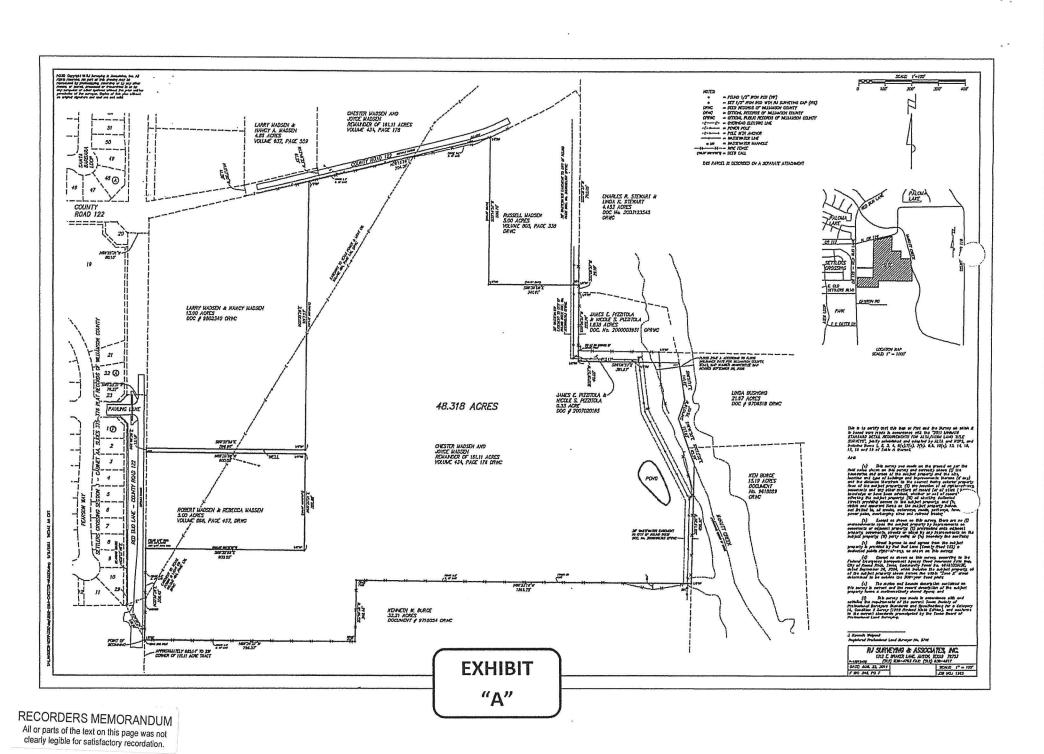
LIST OF EXHIBITS

Exhibit "A"

Survey and Legal Description

Exhibit "B"

Concept Plan



THAT PART OF THE ROBERT McNUTT SURVEY, ABSTRACT No. 422, IN WILLIAMSON COUNTY, TEXAS, BEING A PART OF THAT 161.11 ACRE TRACT OF LAND CONVEYED TO CHESTER MADSEN AND JOYCE MADSEN BY DEED RECORDED IN VOLUME 434, PAGE 176 OF THE DEED RECORDS OF WILLIAMSON COUNTY, TEXAS, MORE PARTICULARLY DESCRIBED AS FOLLOWS:

BEGIN at a 1/2" iron rod found in the East Line of County Road 122 (also known as Red Bud Lane) the same being the Northwest Corner of that 32.21 Acre Tract conveyed to Kenneth W. Burge by deed recorded in Document No. 9716054 of the Official Records of Williamson County, Texas, (from which point the Southeast Corner of Lot 29, Block F, Settlers Crossing Section 3, according to the plat thereof recorded in Cabinet AA, Slides 375 and 376 of the Plat Records of Williamson County, Texas, bears N.26°00'34"W., 159.90 feet) said 1/2" iron rod being approximately 685.14 feet north of the Southwest Corner of that 161.11 Acre Tract conveyed to Chester Madsen by deed recorded in Volume 434, Page 176 of the Deed Records of Williamson County, Texas,

THENCE N.00°36'29"E. along the East Line of County Road 122 (also known as Red Bud Lane) a distance of 359.45 feet to a 1/2" iron rod set at the Southwest Corner of that 5.0 Acre Tract of Land conveyed to Robert Madsen and Rebecca Madsen by deed recorded In Volume 868, Page 457 of the Deed Records Of Williamson County, Texas,

THENCE S.89°32'56"E. along the South Line of said 5.0 Acre Tract a distance of 600.00 feet to a 1/2" iron rod found at the Southeast Corner of said 5.0 Acre Tract;

THENCE N.00°30'01"E. along the East Line of said 5.0 Acre Tract a distance of 362.88 feet to a 1/2" iron rod set at the Northeast Corner of said 5.0 Acre Tract:

THENCE N.89°32'56"W. along the North Line of said 5.0 Acre Tract a distance of 600.00 feet to a 3/8" iron rod found in the East Line of County Road 122 at the Northwest Corner of said 5.0 Acre Tract;

THENCE N.01°49'26"E. along the East Line of County Road 122 a distance of 15.10 feet to a 1/2" iron rod found at the Southwest Corner of that 13.00 Acre Tract conveyed to Larry Madsen and Nancy Madsen by deed recorded in Document No. 9802340 of the Official Records of Williamson County, Texas;

THENCE S.89°32'56"E. along the South Line of said 13.00 Acre Tract a distance of 599.90 feet to a 1/2" iron rod found at the Southeast Corner of said 13.00 Acre Tract;

THENCE N.00°35'29"E. along the East Line of said 13.00 Acre Tract a distance of 1017.23 feet to a 1/2" iron rod found in the South Line of County Road 122 at the Northeast Corner of said 13.00 Acre Tract;

THENCE N.76°10'28"E. along the South Line of County Road 122 a distance of 704.35 feet to a 1/2" iron rod set at the Northwest Corner of that 5.00 Acre Tract conveyed to Russell Madsen

by deed recorded in Volume 805, Page 337 of the Deed Records of Williamson County, Texas;

THENCE S.00°16'57"W. along the West Line of said 5.00 Acre Tract a distance of 550.70 feet to a 1/2" iron rod set at the Southwest Corner of said 5.00 Acre Tract;

THENCE S.89°39'08"E. along the South Line of said 5.00 Acre Tract a distance of 341.91 feet to a 1/2" iron rod found in the West Line of that 4.453 Acre Tract conveyed to Charles R. Stewart and Linda K Stewart by deed recorded in Document No. 2003123545 of the Official Public Records of Williamson County, Texas;

THENCE S.00°06'57"W. along said West Line and the East Line of said 161.11 Acre Tract a distance of 29.10 feet to a 1/2" iron rod found at the Northeast Corner of that 1.636 Acre Tract conveyed to James E. Pizzitola and Nicole S. Pizzitola by deed recorded in Document No. 2000003951 of the Official Public Records of Williamson County, Texas;

THENCE S.00°06'57"W. along the West Line of said 1.636 Acre Tract and the East Line of said 1.636 Acre Tract a distance of 222.70 feet to a 1/2" iron rod set at the Southwest Corner of said 1.636 Acre Tract and the Northwest Corner of that 0.35 Acre Tract conveyed to James E. Pizzitola and Nicole S. Pizzitola by deed recorded in Document No. 2007020165 of the Official Public Records of Williamson County, Texas;

THENCE S.00°06'57"W. along the West Line of said 0.35 Acre Tract a distance of 40.00 feet to a 1/2" iron rod set at the Southwest Corner of said 0.35 Acre Tract;

THENCE S.89°06'57"E. along said South Line (at 215.17 feet pass a 1/2" iron rod set) in all a distance of 381.67 feet to the Southeast Corner of said 0.35 Acre Tract, the East Line of said 161.11 Acre Tract, the center of McNutt Creek and the West Line of that 21.67 Acre Tract conveyed to Linda Bushong by deed recorded in Document No. 9708518 of the Official Records of Williamson County, Texas;

THENCE along the East Line of said 161.11 Acre Tract, the East Line of said 21.67 Acre Tract and the center of Mc Nutt Creek the following three courses:

- 1. S.08°51'17"E. a distance of 141.62 feet;
- 2. S.18°45'18"W. a distance of 75.05 feet;
- 3. S.18°41'50"E. a distance of 117.83 feet to the Southeast Corner of said 21.67 Acre Tract and the Northwest Corner of that 15.19 Acre Tract conveyed to Ken Burge by deed recorded in Document No. 9618889 of the Official Records of Williamson County, Texas;

THENCE S.20°12'32"E. along the East Line of said 161.11 Acre Tract, the East Line of said 15.19 Acre Tract and the center of McNutt Creek; a distance of 65.29 feet;

THENCE S.01°19'28"W. along the East Line of said 161.11 Acre Tract and the East Line of said 15.19 Acre Tract a distance of 450.30 feet to a 1/2" iron rod found at the Northeast Corner

of said 32.21 Acre Tract conveyed to Kenneth Burge;

THENCE along the Northerly Line of said 32.21 Acre Tract the following three courses:

- 1. N.89°33'19"W. a distance of 1269.75 feet to a fence post;
- 2. S.00°49'06"W. a distance of 249.44 feet to a fence post;
- 3. N.89°34'27"W. a distance of 796.33 feet to the said Point of Beginning.

Containing 48.318 acres, more or less, as shown on the sketch attached.

X. Kenneth Weigand

Registered Professional Land Surveyor No. 5741

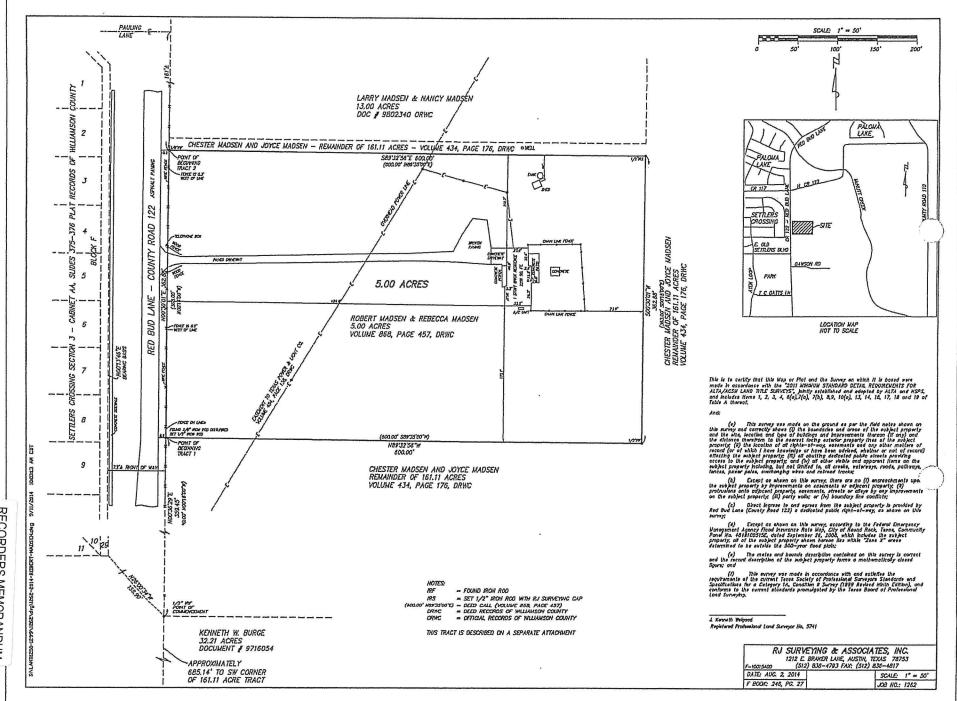
State of Texas

RJ Surveying & Associates, Inc.

1212 East Braker Lane Austin, Texas 78753

F-10015400

All iron rods set have RJ Surveying caps



THAT PART OF THE ROBERT McNUTT SURVEY, ABSTRACT No. 422 IN WILLIAMSON COUNTY, TEXAS, BEING ALL OF THAT 5.0 ACRE TRACT OF LAND CONVEYED TO ROBERT MADSEN AND REBECCA MADSEN BY DEED RECORDED IN VOLUME 868, PAGE 457 OF THE DEED RECORDS OF WILLIAMSON COUNTY, TEXAS, MORE PARTICULARLY DESCRIBED AS FOLLOWS:

COMMENCE at a 1/2" iron rod found in the East Line of County Road 122 (also known as Red Bud Lane) the same being the Northwest Corner of that 32.21 Acre Tract conveyed to Kenneth W. Burge by deed recorded in Document No. 9716054 of the Official Records of Williamson County, Texas, (from which point the Southeast Corner of Lot 29, Block F, Settlers Crossing Section 3, according to the plat thereof recorded in Cabinet AA, Slides 375 and 376 of the Plat Records of Williamson County, Texas, bears N.26°00'34"W., 159.90 feet) said 1/2" iron rod being approximately 685.14 feet north of the Southwest Corner of that 161.11 Acre Tract conveyed to Chester Madsen by deed recorded in Volume 434, Page 176 of the Deed Records of Williamson County, Texas,

THENCE N.00°36'29"E. along the East Line of County Road 122 (also known as Red Bud Lane) a distance of 359.45 feet to a 1/2" iron rod set at the Southwest Corner of said 5.0 Acre Tract and the Point of Beginning;

THENCE N.00°30'01"E. along the East Line of County Road 122 and the West Line of said 5.0 Acre Tract a distance of 362.88 feet to a 3/8" iron rod found at the Northwest Corner of said 5.0 Acre Tract;

THENCE S.89°32'56"E. along the North Line of said 5.0 Acre a distance of 600.00 feet to a 1/2" iron rod set at the Northeast Corner of said 5.0 Acre Tract;

THENCE S.00°30'01"W. along the East Line of said 5.0 Acre Tract a distance of 362.88 feet to a 1/2" iron rod found at the Southeast Corner of said 5.0 Acre Tract;

THENCE N.89°32'56"W. along the South Line of said 5.0 Acre Tract a distance of 600.00 feet to the said Point of Beginning.

Containing 5.00 acres, more or less, as shown on the sketch attached.

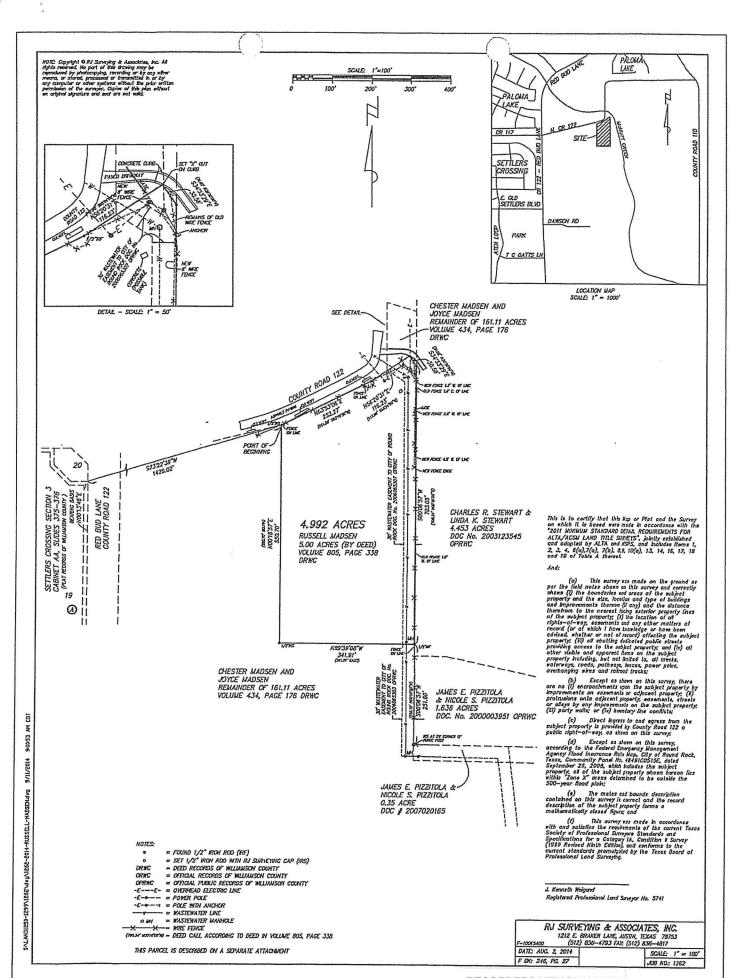
S. Kenneth Weigand

Registered Professional Land Surveyor No. 5741

State of Texas

RJ Surveying & Associates, Inc. 1212 East Braker Lane Austin, Texas 78753 F-10015400

All iron rods set have RJ Surveying caps



THAT PART OF THE ROBERT McNUTT SURVEY, ABSTRACT No. 422, IN WILLIAMSON COUNTY, TEXAS, BEING ALL OF THAT 5.00 ACRE TRACT OF LAND CONVEYED TO RUSSELL MADSEN BY DEED RECORDED IN VOLUME 805, PAGE 338 OF THE OFFICIAL RECORDS OF WILLIAMSON COUNTY, TEXAS, MORE PARTICULARLY DESCRIBED AS FOLLOWS:

BEGIN at a 1/2" iron rod set in the South Line of County Road 122 at the Northwest Corner of said 5.00 Acre Tract (from which point the Easterly Northeast Corner of Lot 1, Block A, Settlers Crossing Section 3, according to the plat thereof recorded in Cabinet AA, Slides 375 and 376 of the Plat Records of Williamson County, Texas, bears S.73°22'39"W., 1426.02 feet);

THENCE N.63°53'06"E. along the South Line of County Road 122 and the North Line of said 5.00 Acre Tract a distance of 252.27 feet to a 1/2" iron rod found;

THENCE along the North Line of said 5.00 Acre Tract the following two courses:

- 1. N.56°20'31"E. a distance of 116.23 feet to a cross cut in a concrete curb;
- S.34°33'29"E. a distance of 30.58 feet to a 1/2" iron rod found at the Easterly Northeast Corner of said 5.00 Acre Tract and to a point in the West Line of that 4.453 Acre Tract conveyed to Charles R. Stewart and Linda K. Stewart by deed recorded in Document No. 2003123545 of the Official Public Records of Williamson County, Texas;

THENCE S.00°06'57"W: along the East Line of said 5.00 Acre Tract and the West Line of said 4.453 Acre Tract a distance of 703.05 feet to a 1/2" iron rod found at the Southeast Corner of said 5.00 Acre Tract (from which point the Southwest Corner of that 1.636 Acre Tract conveyed to James E. Pizzitola and Nicole S. Pizzitola by deed recorded in Document No. 2000003951 of the Official Public Records of Williamson County, Texas bears S.00°06'57"W., 251.80 feet);

THENCE N.89°39'08"W. along the South Line of said 5.00 Acre Tract a distance of 341.91 feet to a 1/2" iron rod set at the Southwest Corner of said 5.00 Acre Tract;

THENCE N.00°16'57"E. along the West Line of said 5.00 Acre Tract a distance of 550.70 feet to the said Point of Beginning.

Containing 4.992 acres, more or less, as shown on the sketch attached.

J. Kenneth Weigand

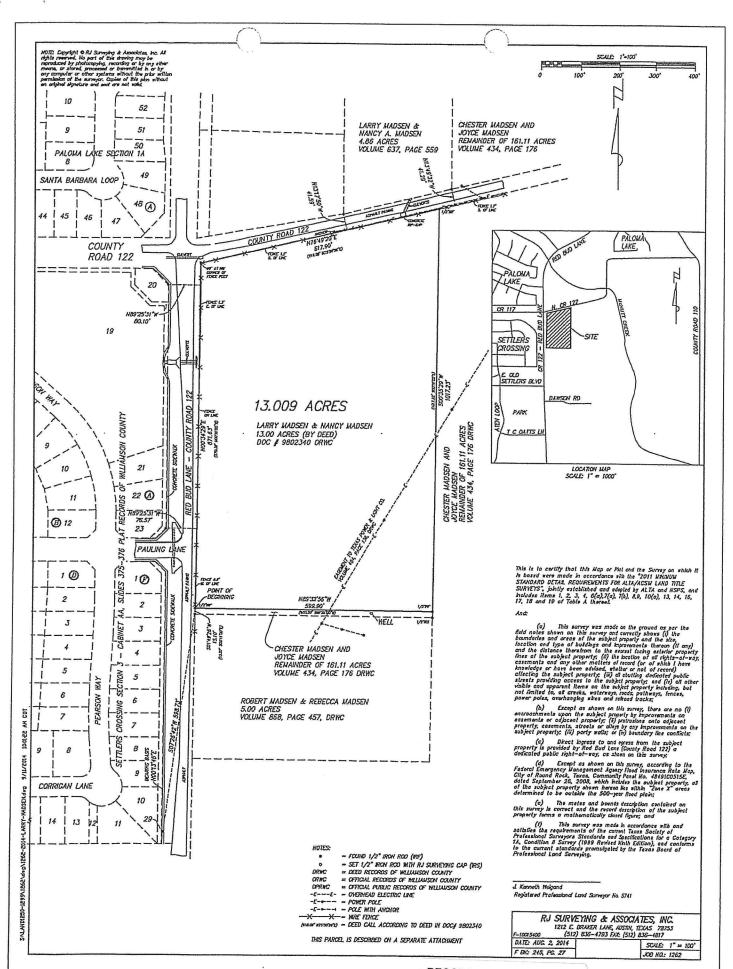
Registered Professional Land Surveyor No. 5741

State of Texas

RJ Surveying & Associates, Inc. 1212 East Braker Lane Austin, Texas 78753

F-10015400

All iron rods set have RJ Surveying caps



THAT PART OF THE ROBERT McNUTT SURVEY, ABSTRACT No. 422, IN WILLIAMSON COUNTY, TEXAS, BEING ALL OF THAT 13.00 ACRE TRACT OF LAND CONVEYED TO LARRY MADSEN AND NANCY MADSEN BY DEED RECORDED IN DOCUMENT No. 9802340 OF OFFICIAL RECORDS OF WILLIAMSON COUNTY, TEXAS, MORE PARTICULARLY DESCRIBED AS FOLLOWS:

BEGIN at a 1/2" iron rod found in the East Line of County Road 122, also known as Red Bud Lane, (from which point the Southeast Corner of Lot 29, Block F, Settlers Crossing Section 3, according to the plat thereof recorded in Cabinet AA, Slides 375 and 376 of the Plat Records of Williamson County, Texas, bears S.07°26'42"W., 598.73 feet);

THENCE N.00°34'29"E. along the East Line of County Road 122 and the West Line of said 13.00 Acre Tract a distance of 871.63 feet to a 1/2" iron rod found at the Northwest Corner of said 13.00 Acre Tract;

THENCE N.76°49'20"E. along the North Line of said 13.00 Acre Tract and the South Line of County Road 122 a distance of 617.90 feet to a 1/2" iron rod found at the Northeast Corner of said 13.00 Acre Tract;

THENCE S.00°35'29"W. along the East Line of said 13.00 Acre Tract a distance of 1017.23 feet to a 1/2" iron rod found at the Southeast Corner of said 13.00 Acre Tract;

THENCE N.89°32'56"W. along the South Line of said 13.00 Acre Tract a distance of 599.90 feet to the said Point of Beginning.

Containing 13.009 acres, more or less, as shown on the sketch attached.

J. Kenneth Weigand

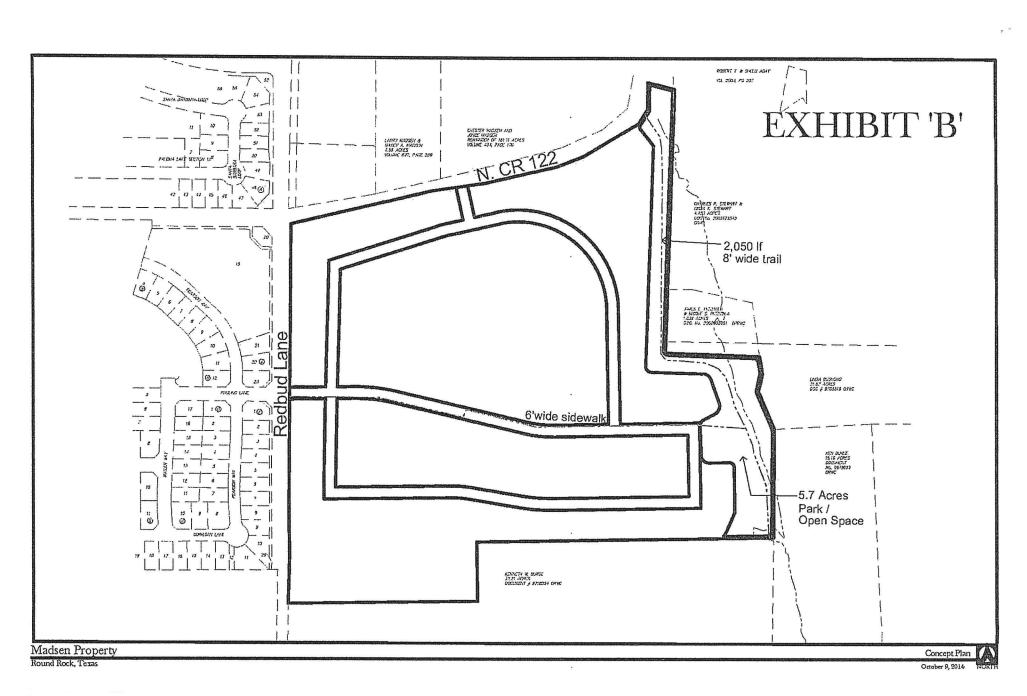
Registered Professional Land Surveyor No. 5741

State of Texas

RJ Surveying & Associates, Inc. 1212 East Braker Lane Austin, Texas 78753

F-10015400

All iron rods set have RJ Surveying caps



AFTER RECORDING, PLEASE RETURN TO:

CITY OF ROUND ROCK
ATTN: SARA WHITE, CITY CLERK
221 E. MAIN STREET
ROUND ROCK, TEXAS 78664

FILED AND RECORDED OFFICIAL PUBLIC RECORDS 2014093783



Nancy E. Rister, County Clerk
Williamson County, Texas

November 24, 2014 11:37 AM

FEE: \$185.00 CTIDWELL