
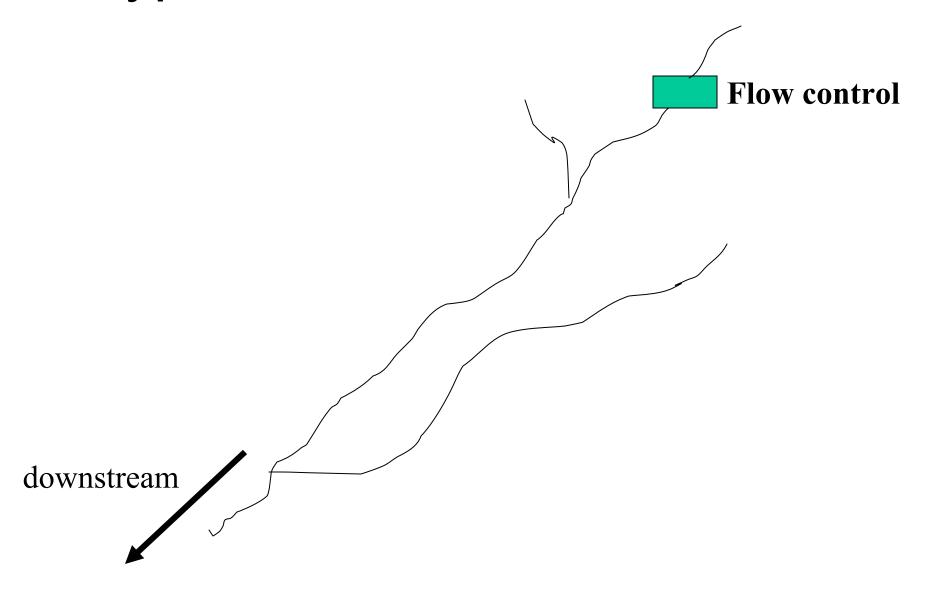


PHABSIM Study

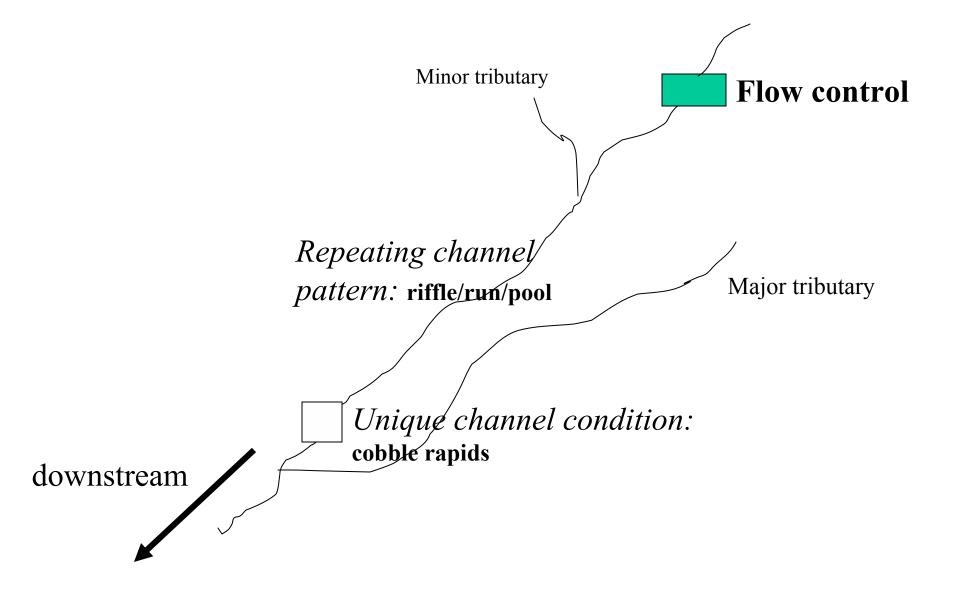
- 1. Study Planning
- 2. Locate reaches and transects
- 3. Obtain channel profile and microhabitat data
- 4. Develop hydraulic model
- 5. Input suitability rating criteria
- 6. Output suitability available at each flow increment of interest



Hypothetical flow control issue




Review physical characteristics

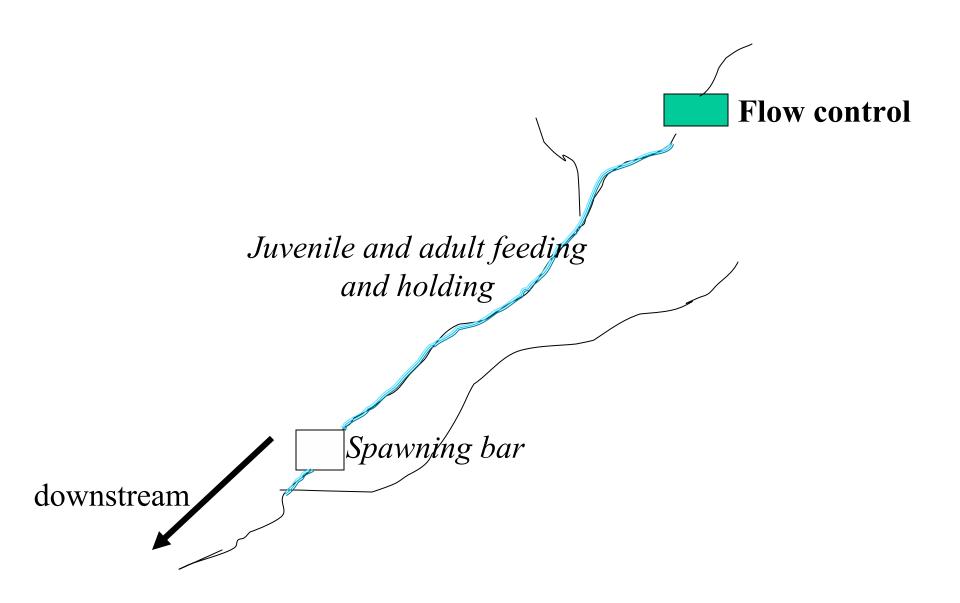


Link species/lifestages or guilds to specific mesohabitats

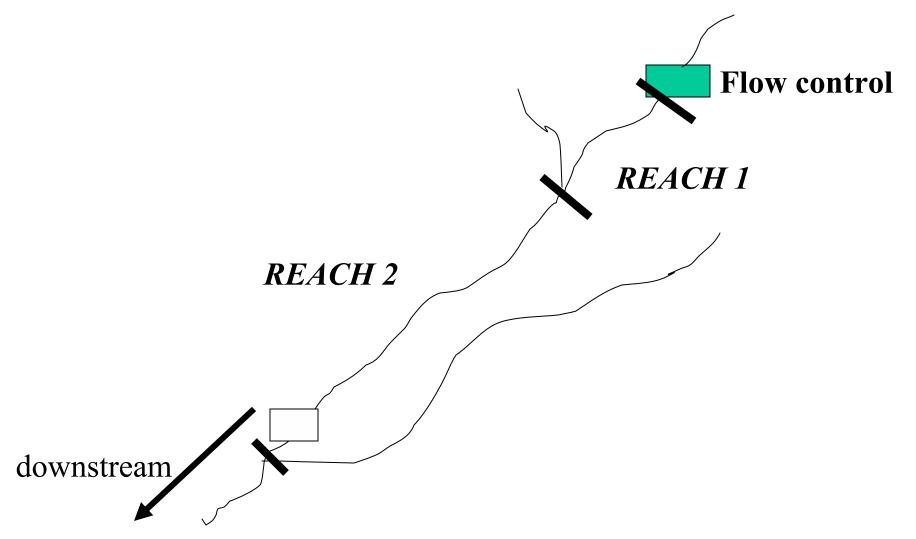




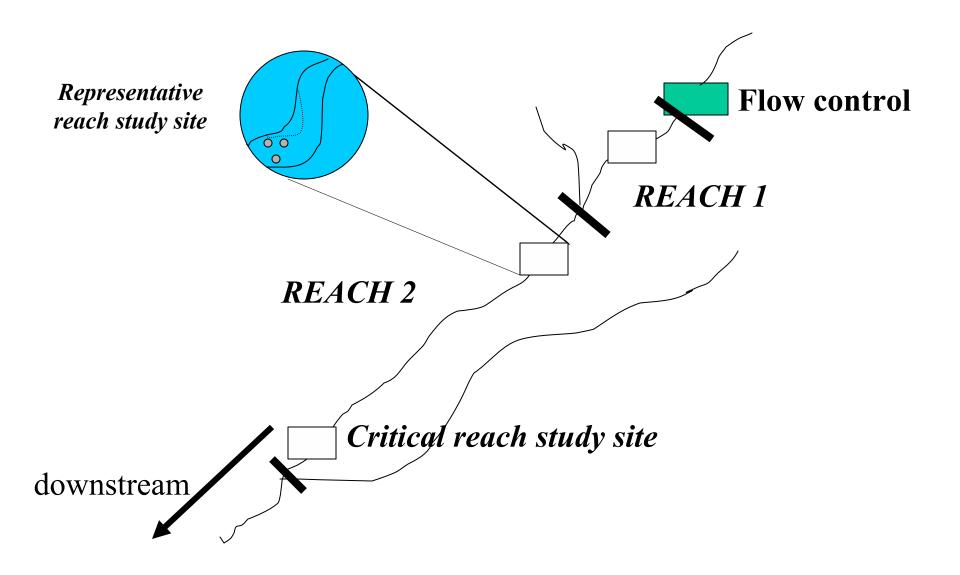
Define overall study area



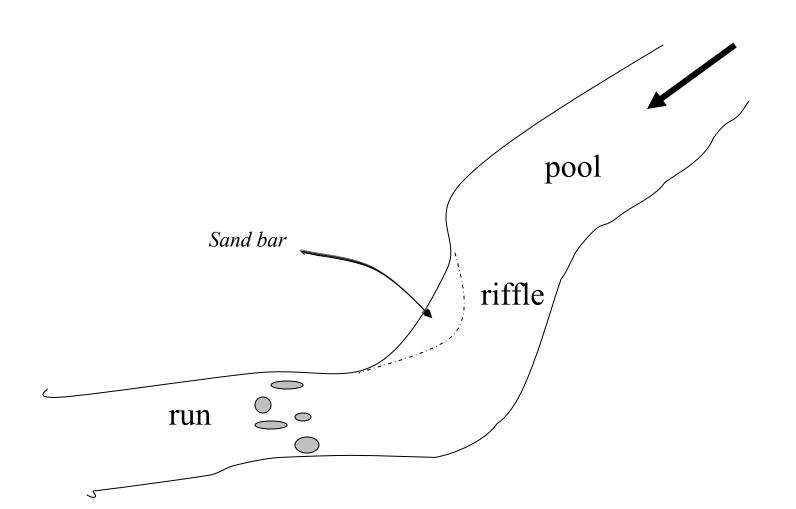
Stratify <u>reaches</u> according to physical, hydrologic and habitat use characteristics



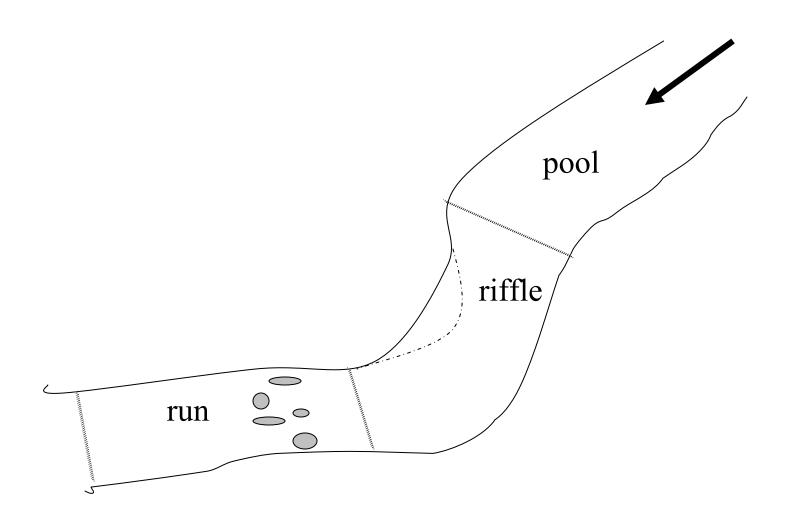
Select study sites representative of each reach



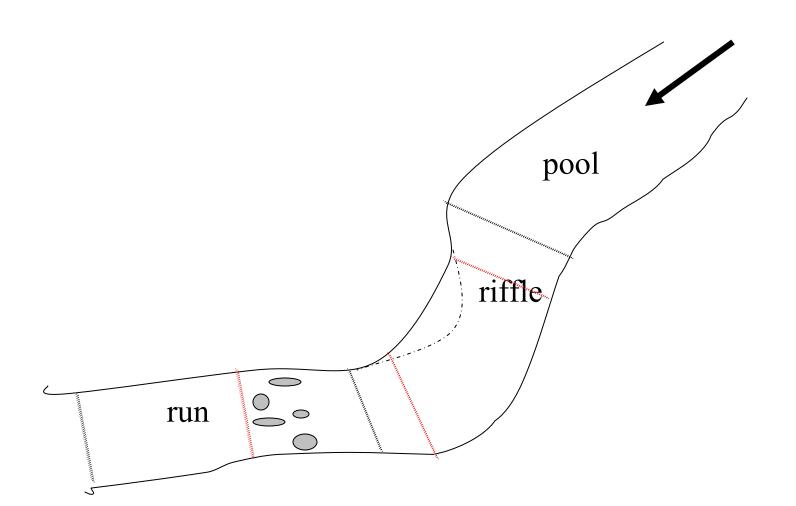
Representative Study Site



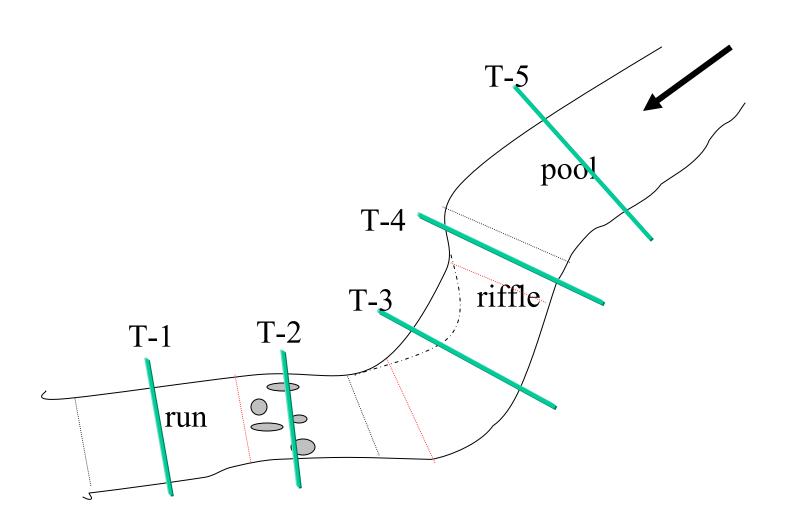
Cell Boundaries are located at breaks in habitat types



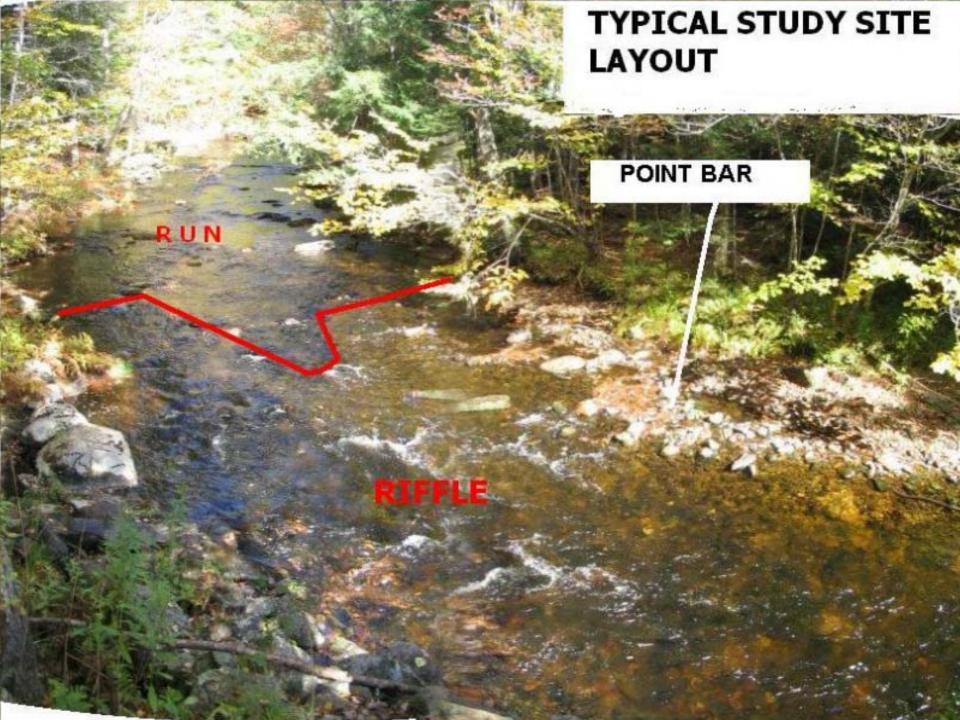
Cell Boundaries (continued)

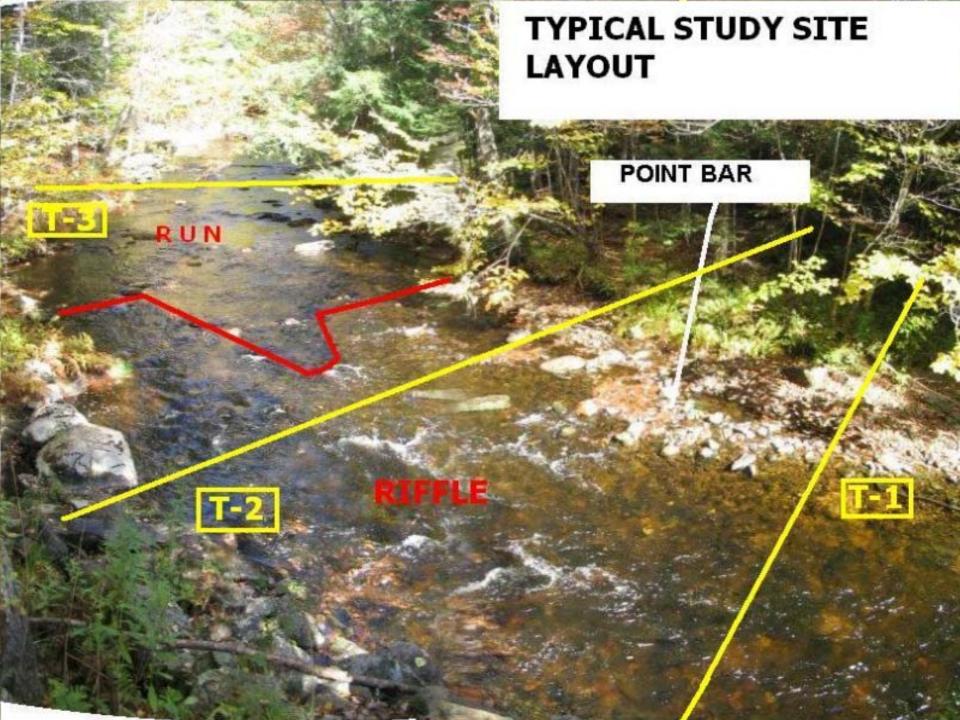


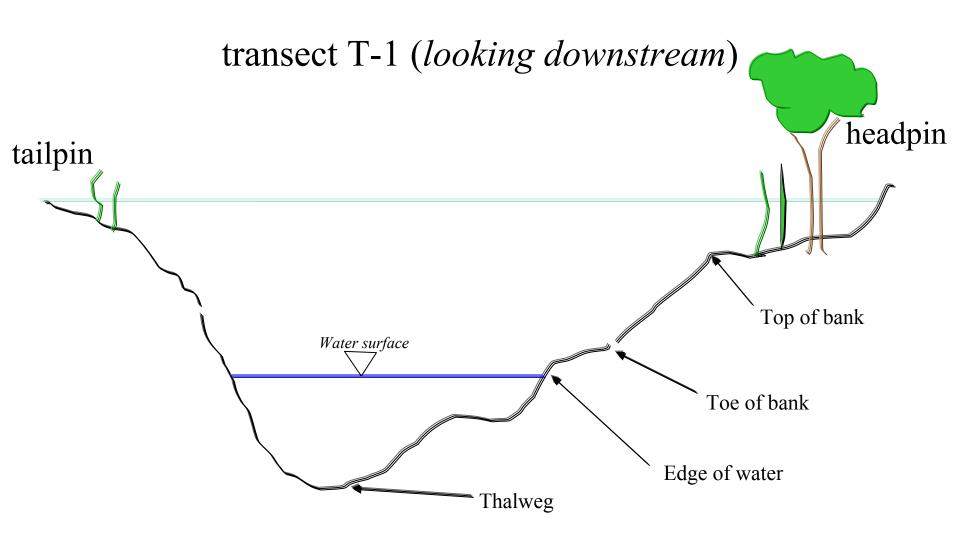
One transect is located within each longitudinal cell



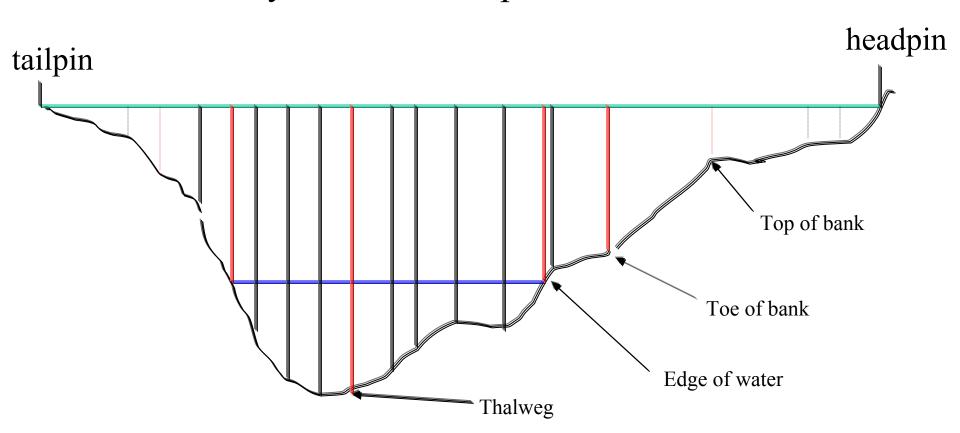




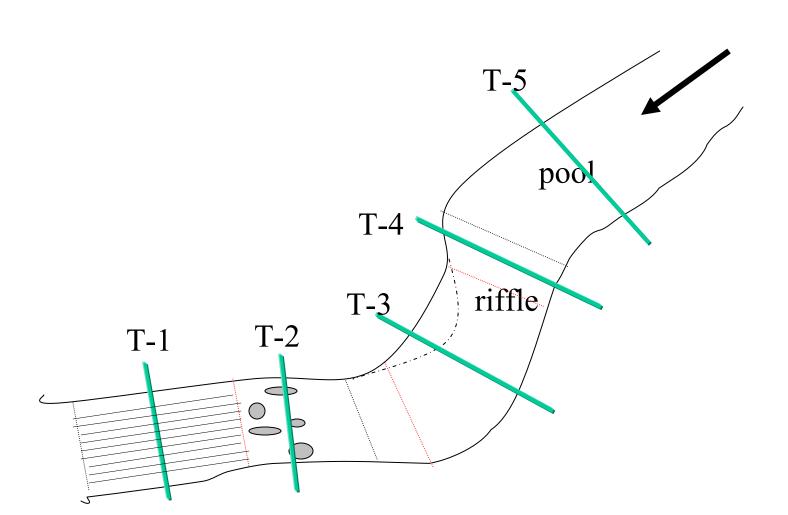




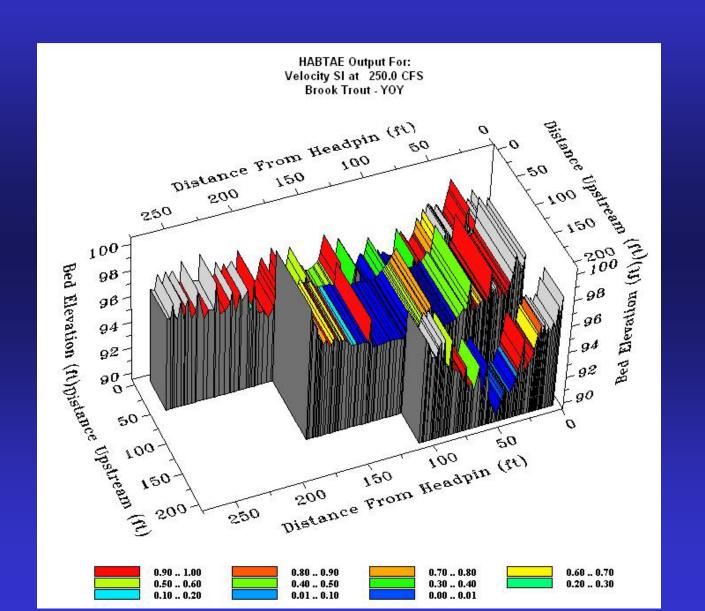
Verticals are located along each transect to capture key substrate and profile features



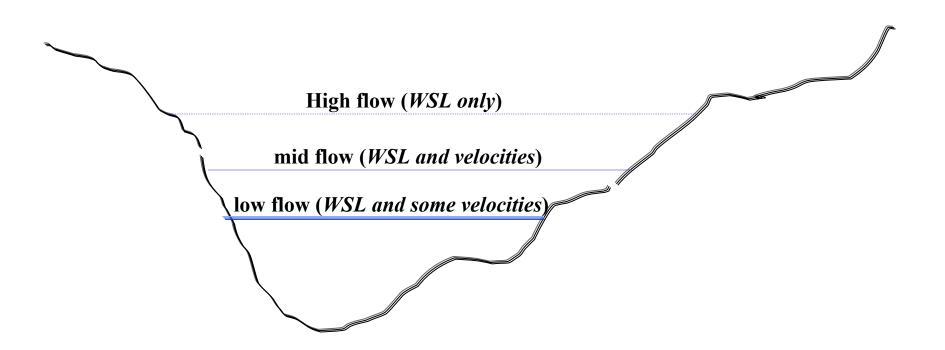
Verticals and cell boundaries act to divide each segment into a mosaic of known areas



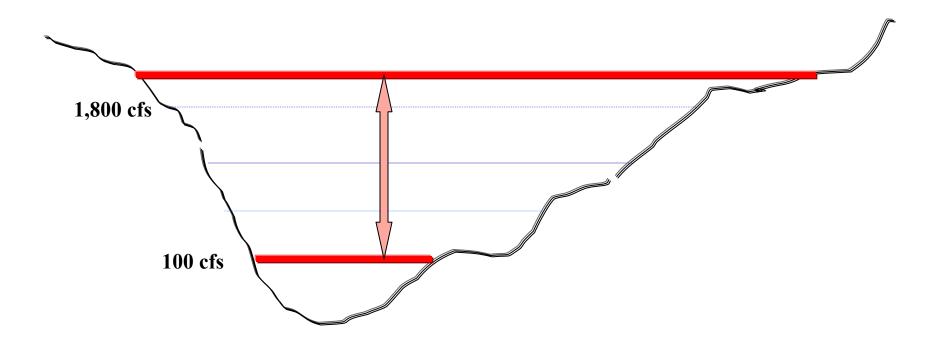
Habitat is "pixilated" into a mosaic of known dimensions

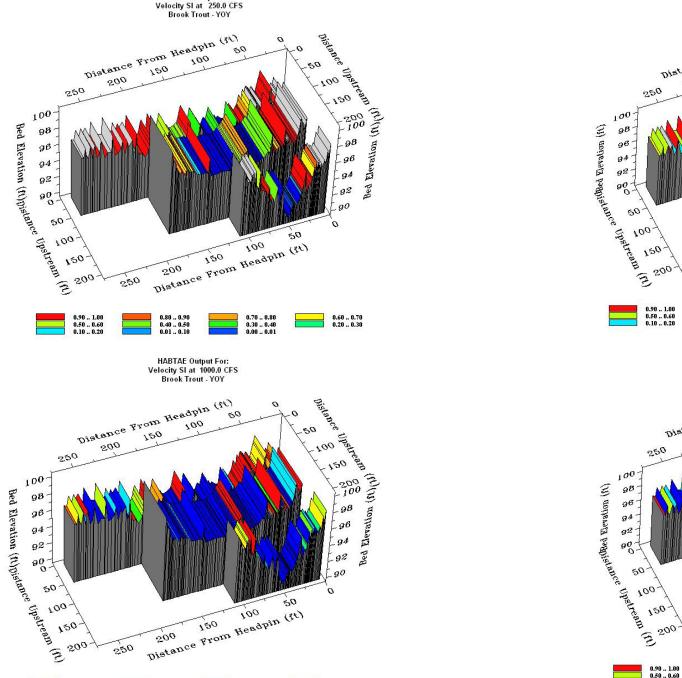


Calibration flows are gathered across the flow range of interest



This permits interpolation and extrapolation of other flows





0.60 .. 0.70

0.20 .. 0.30

0.30 .. 0.40

0.00 .. 0.01

HABTAE Output For:

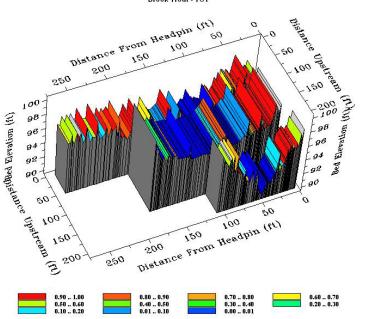
0.90 .. 1.00 0.50 .. 0.60

0.10 .. 0.20

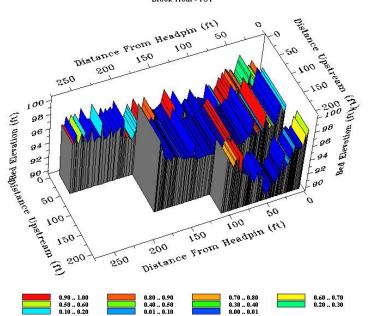
0.80 .. 0.90 0.40 .. 0.50

0.01 .. 0.10

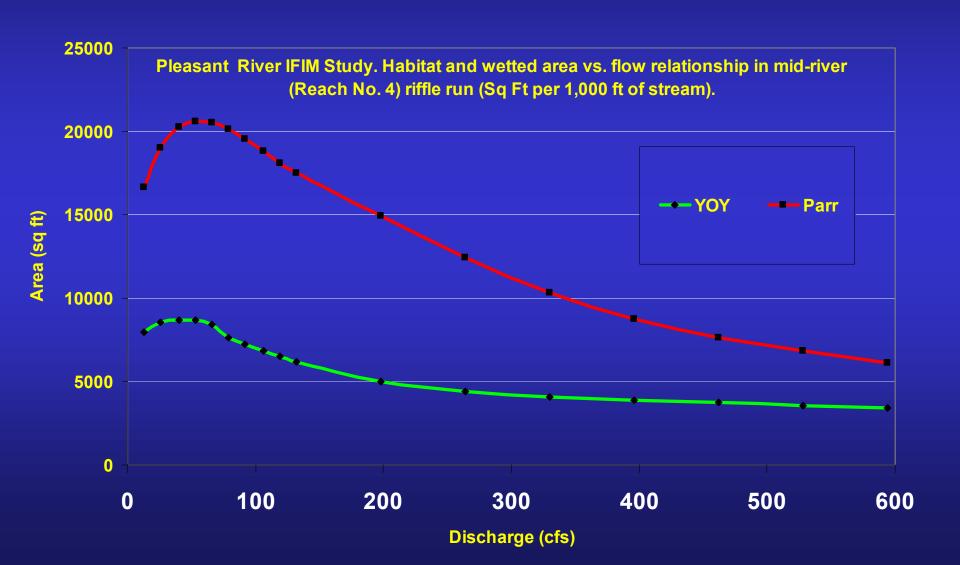
HABTAE Output For: Combined SI at 500.0 CFS Brook Trout - YOY



HABTAE Output For: Combined SI at 1500.0 CFS Brook Trout - YOY



Model output: Habitat-flow relationships for each river segment



Suggested Problem-Solving Process

Review hydrology time series

Compare habitat under existing and alternate flow scenarios

Compare <u>project operation</u> under existing and alternate flow scenarios

Assess extent to which <u>all</u> objectives are met under each flow scenario

Evaluate trade-offs

Re-run alternative scenarios

STATUS UPDATE: FRESHWATER MUSSEL RECONNAISSANCE SURVEY

Freshwater Mussel/Benthic Macroinvertebrate TWC Meeting

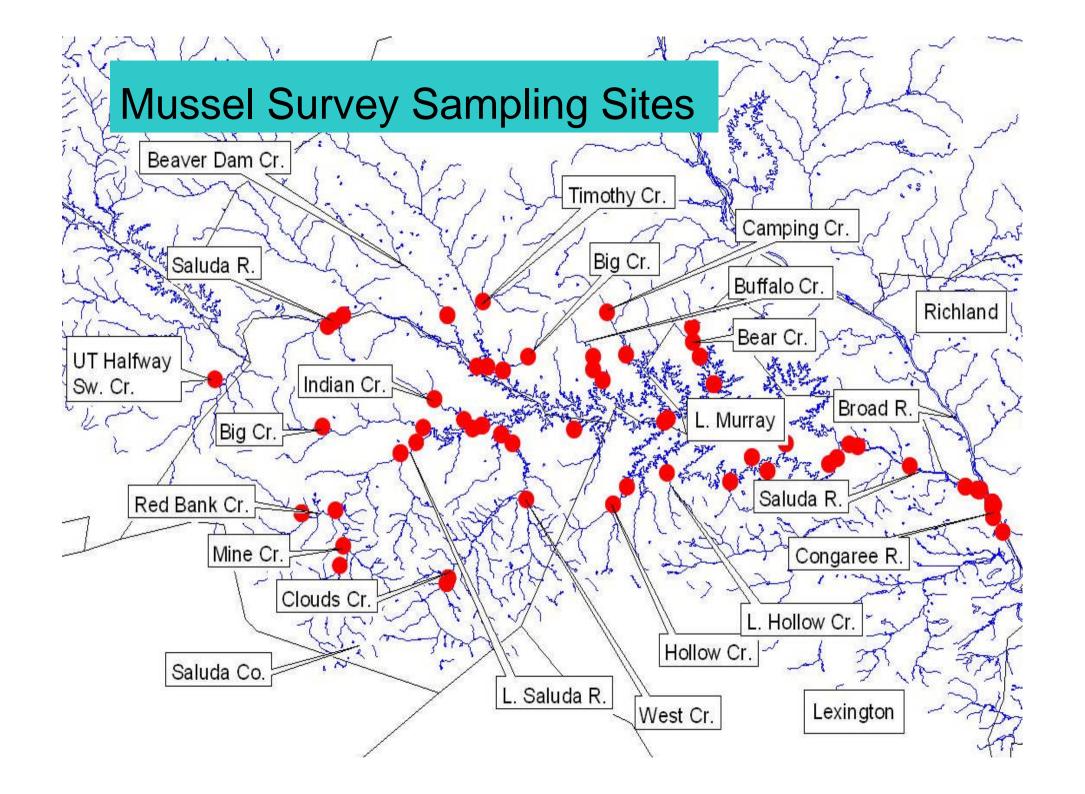
July 26, 2006

Shane Boring, Kleinschmidt Associates

















Species Documented in Study Area

			Federal	
Common Name	Species	G Rank	Status	Occurance ²
Roanoke Slabshe	ell <i>Elliptio roanoken</i>	sis G2G3	SOC	BR, CO
yellow lampmuss	el Lampsilis cariosa	G3G4	SOC	BR, CO
Carolina slabshel	ll <i>Elliptio congarae</i>	a G4	SOC	CO
Carolina Lance	Elliptio angustata	a G4	SOC	LM, LMT, BR, CO
Common Elliptio	Elliptio complana	ata G5		LM, LMT, BR, CO, S*
Variable Spike	Elliptio icterina	G4		LMT, CO
Atlantic Spike	Elliptio producta	G4		LM, LMT
Savannah Lilliput	Toxolasma pullus	s G3	SOC	LM, LMT
Eastern floater	Pyganodon cata	racta G5		LM, LMT
paper pondshell	Utterbackia imbe	ecillis G5		LM, LMT
Rayed Pink Fatm	nucket <i>Lampsilis splend</i>	ida G3	SOC	LM, CO
Eastern Creeksho	ell <i>Villosa delumbis</i>	G4		LM, LMT, BR, CO, S*
Creeper	Strophitus unduk	atus G5		S*, CO
Florida pondhorn	Uniomerus caro	linianus G4		LM, LMT
northern lance	Elliptio fisheriana	a G4		LM

¹ G1 - Critically Imperiled; G2 - Imperiled; G3 - Vulnerable; G4 - Apparently Secure; G5 - Secure

^{*} In Broad River washout area.







² BR = Broad; CO = Congaree; S = Saluda; LM = Lake Murray; LMT = Lake Murray Tributaries









Species Documented in Study Area

			Federal	
Common Name	Species	G Rank	Status	Occurance ²
Roanoke Slabshell	Elliptio roanokensis	G2G3	SOC	BR, CO
yellow lampmussel	Lampsilis cariosa	G3G4	SOC	BR, CO
Carolina slabshell	Elliptio congaraea	G4	SOC	CO
Carolina Lance	Elliptio angustata	G4	SOC	LM, LMT, BR, CO
Common Elliptio	Elliptio complanata	G5		LM, LMT, BR, CO, S*
Variable Spike	Elliptio icterina	G4		LMT, CO
Atlantic Spike	Elliptio producta	G4		LM, LMT
Savannah Lilliput	Toxolasma pullus	G3	SOC	LM, LMT
Eastern floater	Pyganodon cataracta	G5		LM, LMT
paper pondshell	Utterbackia imbecillis	G5		LM, LMT
Rayed Pink Fatmucket	Lampsilis splendida	G3	SOC	LM, CO
Eastern Creekshell	Villosa delumbis	G4		LM, LMT, BR, CO, S*
Creeper	Strophitus undulatus	G5		S*, CO
Florida pondhorn	Uniomerus carolinianus	G4		LM, LMT
northern lance	Elliptio fisheriana	G4		LM

¹ G1 - Critically Imperiled; G2 - Imperiled; G3 - Vulnerable; G4 - Apparently Secure; G5 - Secure

^{*} In Broad River washout area.







² BR = Broad; CO = Congaree; S = Saluda; LM = Lake Murray; LMT = Lake Murray Tributaries

Species Documented in Study Area

Common Name	Species	G Rank	Federal Status	Occurance ²
Roanoke Slabshell	Elliptio roanokensis	G2G3	SOC	BR, CO
yellow lampmussel	Lampsilis cariosa	G3G4	SOC	BR, CO
Carolina slabshell	Elliptio congaraea	G4	SOC	CO
Carolina Lance	Elliptio angustata	G4	SOC	LM, LMT, BR, CO
Common Elliptio	Elliptio complanata	G5		LM, LMT, BR, CO, S*
Variable Spike	Elliptio icterina	G4		LMT, CO
Atlantic Spike	Elliptio producta	G4		LM, LMT
Savannah Lilliput	Toxolasma pullus	G3	SOC	LM, LMT
Eastern floater	Pyganodon cataracta	G5		LM, LMT
paper pondshell	Utterbackia imbecillis	G5		LM, LMT
Rayed Pink Fatmucket	Lampsilis splendida	G3	SOC	LM, CO
Eastern Creekshell	Villosa delumbis	G4		LM, LMT, BR, CO, S*
Creeper	Strophitus undulatus	G5		S*, CO
Florida pondhorn	Uniomerus carolinianus	G4		LM, LMT
northern lance	Elliptio fisheriana	G4		LM

¹ G1 - Critically Imperiled; G2 - Imperiled; G3 - Vulnerable; G4 - Apparently Secure; G5 - Secure

^{*} In Broad River washout area.







² BR = Broad; CO = Congaree; S = Saluda; LM = Lake Murray; LMT = Lake Murray Tributaries

Observations

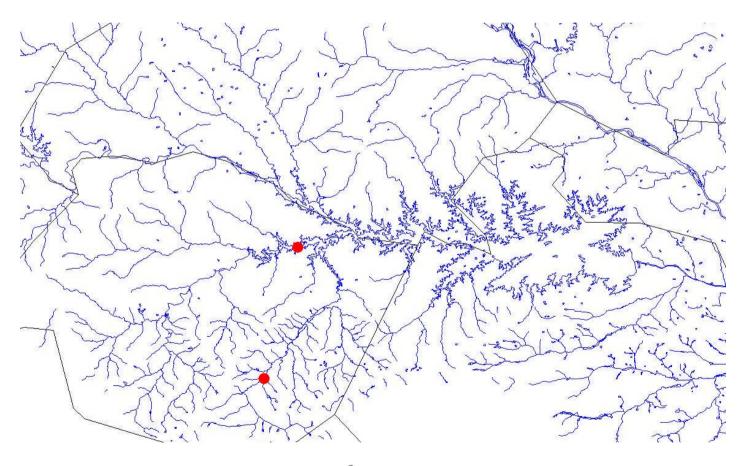
- 6 Federal Species of Concern
- L. Murray dominated by species adapted to backwater habitat (Pyganodon, Utterbackia, Uniomerus)
- T. pullus appears to occupy small area Little Saluda arm of upper lake
 - 4 shells at 2 sites







Survey stations with evidence of *Toxolasma pullus*









Observations

- Elliptio roanokensis, E. congarea, Lampsilis cariosa primarily limited to Broad and Congaree
- Elliptio roanokensis & E. congarea not found above dam or in LSR
 - Potential anadromous host
- Congaree River mussels
 - mostly distributed along Broad R. side
 - Diversity and abundance limited on Saluda side





