

THE CITY OF SAN DIEGO

REPORT TO THE PLANNING COMMISSION

DATE ISSUED:	September 17, 2015	REPORT NO. PC-15-103
ATTENTION:	Planning Commission, Agenda of September 24, 2015	
SUBJECT:	VERIZON MURRAY RIDGE - PROJECT PROCESS FOUR.	NO. 360261
OWNER/ APPLICANT:	International Church of the Foursquare Gospel dba Faith Community Church Verizon Wireless	

SUMMARY

Issue(s): Should the Planning Commission approve a wireless communication facility at 2285 Murray Ridge Road within the Serra Mesa Community Plan area?

<u>Staff Recommendation(s)</u>: Approve Conditional Use Permit No. 1535018 and Planned Development Permit No. 1535019.

<u>Community Planning Group Recommendation</u>: On November 20, 2014, the Serra Mesa Planning Group voted 9-0-0 to recommend approval of the Verizon Murray Ridge project with no conditions.

Environmental Review: This project was determined to be categorically exempt from the California Environmental Quality Act (CEQA) pursuant to Article 19 Section 15303 (New Construction) and is not pending an appeal of the environmental determination. The environmental exemption determination for this project was made on August 14, 2015, and the opportunity to appeal that determination ended **August 28, 2015**.

Fiscal Impact Statement: Verizon Wireless is the Financially Responsible Party and is responsible for the costs associated with the processing of this permit application.

Code Enforcement Impact: None.

Housing Impact Statement: Not Applicable.

BACKGROUND & DESCRIPTION

Verizon Murray Ridge is an application for a Wireless Communication Facility (WCF), consisting

of a new 30 foot tall monument tower concealing 12 panel antennas, a microwave dish and associated components with equipment located in the base of the tower. An emergency generator is proposed adjacent to the tower in a 144 square foot concrete block enclosure and Verizon is proposing to construct a new 264 square foot storage building for church use (Attachment 8).

The project is located at 2285 Murray Ridge Road in the RS-1-7 zone, within the Serra Mesa community planning area. Surrounding uses include single-unit residential to the north, east and west and Interstate-805 to the south (Attachments 1, 2 and 3).

In residential zones, on premises with a non-residential use, WCF are permitted with a CUP. This WCF is located in a residential zone, on church property with a school. The project site is located on the southern perimeter of the property adjacent to the Interstae-805 Murray Ridge Road off ramp and proposes to encroach into the side yard setback, prompting the need for a PDP, Process Four.

The WCF Regulations require that applicants use all reasonable means to conceal or minimize the visual impacts of WCF through integration, which includes the use of architecture, landscape, and siting solutions. This project has been designed to provide wireless coverage to the surrounding neighborhood and commuters along Interstate-805 in a way that is respectful of the neighborhood context. To accomplish this, Verizon is proposing a 30 foot tall monument tower designed to integrate with the church and ancillary buildings (Attachment 8 and 13). The tower will be located in a perimeter landscape strip in the church parking area, immediately above Interstate-805. An existing first generation Nextel palm tree is located in the same landscape strip and has been slated for demolition and removal. New landscape consisting of two Canary Island Pine trees and shrubs are proposed to be planted around the new facility to improve views (Attachment 13). As designed, the project qualifies as a "complete concealment" and will not include a ten year expiration.

The City's General Plan addresses Wireless Facilities in UD-A.15. The visual impact of WCFs should be minimized by concealing WCFs in existing structures, or utilizing camouflage and screening techniques to hide or blend them into the surrounding area. Facilities should be designed to be aesthetically pleasing and respectful of the neighborhood context. Equipment associated with the WCF should be located in underground vaults or unobtrusive structures. This project complies with the General Plan recommendations by locating the antennas within a new church monument structure with equipment associated with the antennas located in the base of the structure. An emergency generator is proposed to be located next to the tower in a concrete block enclosure with an adjoining 264 square foot storage enclosure to be used for church purposes. The two enclosures are designed with similar architectural detail as the monument tower.

The WCF Regulations and Council Policy 600-43 encourage wireless providers to locate WCFs away from residential and other sensitive uses by providing lower permit process levels in commercial and industrial zones. WCFs located in commercial and industrial zones are permitted with Process 1 (Staff-level) approvals, whereas WCFs located in a residential zone with a residential use are permitted with a Process 4 (Planning Commission) approval. As this particular project is located in a residential zone, with a non-residential use, a Process 3 CUP is required. This is more preferable than locating the WCF in a residential zone with a residential use, but is less preferable than locating the WCF in a commercial or industrial zone. Wireless carriers are required to provide coverage throughout their license area, which sometimes necessitates locating a WCF in a less preferable area.

Deviation:

The church property is 2.87-acres and supports several church buildings, a children's playground and a parking lot. The proposed WCF is located on the southern perimeter of the property above a Caltrans embankment leading down to the Murray Ridge off ramp from I-805 (Attachment 7). The Murray Ridge Road side of the property is considered the front, while the side along the I-805 off ramp is considered the street side yard. The project proposes to deviate from the RS-1-7 street side yard setback, which for lots greater than 50 feet in width, is calculated by multiplying the lot width by .10, which in this case results in a required setback of 29'-10". Complying with this setback would impact circulation within the parking lot, which would in turn impact the playground area. In order to have the least impact on the church, Verizon is proposing to locate their tower and associated equipment 9'-6" from the side yard property line (Attachment 13). With the exception of a very small corner of the existing church building encroaching several inches into the front yard setback, all other setbacks are in compliance.

Conclusion:

Based on the proposed design, the project complies with the WCF Regulations (LDC §141.0420) and with the exception of the street side yard setback, the RS-1-7 development regulations. The project has received support from the community planning group, and draft findings have been made in the affirmative to approve the project (Attachment 5). Therefore, Staff recommends approval of CUP No.1535018 and PDP No. 1535019.

ALTERNATIVES

- 1. Approve CUP No.1535018 and PDP No. 1535019, with modifications.
- 2. Deny CUP No.1535018 and PDP No. 1535019, if the Planning Commission makes written findings based on substantial evidence that the approval is not authorized by state or local zoning law.

Respectfully submitted,

Mike Westlake Assistant Deputy Director Development Services Department

VACCHI/KAL

Attachments:

Karen Lynch

Karen Lynch Development Project Manager Development Services Department

- 2. Community Plan Land Use Map
- 3. Project Location Map
- 4. Project Data Sheet
- 5. Draft Permit Resolution with Findings
- 6. Draft Permit with Conditions
- 7. Photo Survey
- 8. Photosimulations
- 9. Coverage Maps
- 10. Environmental Exemption
- 11. Community Planning Group Recommendation
- 12. Ownership Disclosure
- 13. Project Plans

Rev 07/15/15 pzf





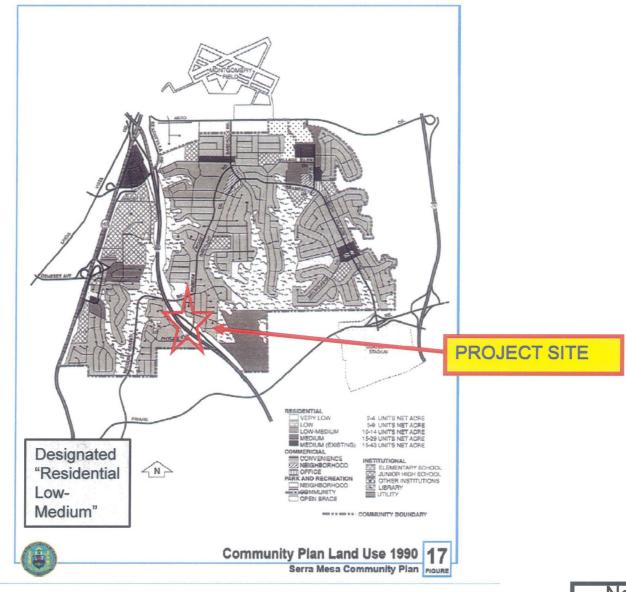
Aerial Photo

VERIZON- MURRAY RIDGE PROJECT NUMBER 360261

2285 MURRAY RIDGE ROAD



ATTACHMENT 1





SERRA MESA COMMUNITY PLAN MAP

VERIZON- MURRAY RIDGE PROJECT NUMBER 360261

2285 MURRAY RIDGE ROAD







Project Location Map VERIZON- MURRAY RIDGE PROJECT NUMBER 360261 2285 MURRAY RIDGE ROAD



ATTACHMENT 3

PROJECT DATA SHEET				
PROJECT NAME:	Verizon – Murray Ridge			
PROJECT DESCRIPTION:	Construction of a new 30-foot tall monument tower concealing 12 antennas, a microwave dish and equipment in addition to a 144 square foot enclosure for an emergency generator and a 264 square foot storage enclosure for church use.			
COMMUNITY PLAN AREA:	Serra Mesa			
DISCRETIONARY ACTIONS:	Conditional Use Permit/Planned Development Permit			
COMMUNITY PLAN LAND USE DESIGNATION:	Residential Low-Medium			
ZONE: RS-1-7 HEIGHT LIMIT: 30' FRONT SETBACK: 15' SIDE SETBACK: 23'-10'' STREET SIDE SETBACK: 29'-10'' REAR SETBACK: 13'				
ADJACENT PROPERTIES:	LAND USE DESIGNATION & ZONE	EXISTING LAND USE		
NORTH:	Residential Low- Medium; RS-1-7.	Single-Unit Residential		
SOUTH:	Caltrans ROW; RS-1-7.	Caltrans ROW		
EAST:	Residential Low- Medium; RS-1-7.	Single-Unit Residential		
WEST:	Residential Low- Medium; RS-1-7.	Single-Unit Residential		
DEVIATIONS OR VARIANCES REQUESTED:	Required street side yard setback is 29'-10' and Verizon is proposing a 9'-6" street side yard setback.			
COMMUNITY PLANNING GROUP RECOMMENDATION:	On November 20, 2014, the Serra Mesa Planning Group voted 9-0-0 to recommend approval of the Verizon – Murray Ridge project with no conditions.			

PLANNING COMMISSION RESOLUTION NO. CONDITIONAL USE PERMIT NO. 1535018 PLANNED DEVELOPMENT PERMIT NO. 1535019 VERIZON MURRAY RIDGE PROJECT NO. 360261

WHEREAS, International Church of the Foursquare Gospel dba Faith Community Church, Owner, and Verizon Wireless, Permittee, filed an application with the City of San Diego for a permit for a wireless communication facility (as described in and by reference to the approved Exhibits "A" and corresponding conditions of approval for the associated Permit No. 1535018/1535019, on portions of a 2.87-acre property;

WHEREAS, the project site is located at 2285 Murray Ridge Road in the RS-1-7 zone of the Serra Mesa Community Plan area;

WHEREAS, the project site is legally described as Parcel 1: That portion of Parcel "B" of Princess Park Estates Unit No. 7, in the City of San Diego, County of San Diego, State of California, shown on Map No. 4621, filed in the Office of the County Recorder of San Diego County, September 6, 1960, lying northeasterly of the Northeasterly Right-of-Way line of Ste Highway 11-SD-805-18.8. Parcel 2: That portion of Parcel "B" of Princess Park Estates Unit No. 7, according to Map No. 4621, filed in the Office of the County Recorder of San Diego;

WHEREAS, on September 24, 2015, the Planning Commission of the City of San Diego considered Conditional Use Permit No. 1535018 and Planned Development Permit No. 1535019, pursuant to the Land Development Code of the City of San Diego;

WHEREAS, on August 14, 2015, the City of San Diego, as Lead Agency, through the Development Services Department, made and issued an Environmental Determination that the project is exempt from the California Environmental Quality Act (CEQA) (Public Resources Code section 21000 et seq.) under CEQA Guideline Section 15303; and there was no appeal of the Environmental Determination filed within the time period provided by San Diego Municipal Code Section 112.0520;

BE IT RESOLVED by the Planning Commission of the City of San Diego as follows:

That the Planning Commission adopts the following written Findings, dated September 24, 2015.

FINDINGS:

Conditional Use Permit Approval – Section §126.0305

1. The proposed *development* will not adversely affect the applicable *land use plan;*

The City of San Diego's General Plan (UD-15) requires that the visual impact of wireless facilities be minimized by concealing wireless facilities in existing structures or using screening techniques to hide or blend them into the surrounding area. The plan also calls for these facilities

to be designed to be aesthetically pleasing and respectful of the neighborhood context. Furthermore, the plan states that equipment associated with wireless facilities be concealed from view.

This project consists of a new 30 foot tall church monument tower concealing 12 panel antennas, associated components and a 2 foot diameter microwave dish. The equipment is located in the base of the tower and an adjacent 144 square foot concrete block enclosure will conceal an emergency generator. Verizon is also proposing a 264 square foot storage building for the church. The WCF is designed to pick up on some of the architectural elements and colors of the church and ancillary buildings. It is located on the southern perimeter of the church property in a landscaped area that sits just above the I-805 Murray Ridge Road off ramp. The WCF is designed to integrate with the church property in a way that is visually compatible and it is located in such as way so as not to interfere with church operations. Based on the design of this facility, the proposed development will not adversely affect the applicable land use plan.

2. The proposed *development* will not be detrimental to the public health, safety, and welfare;

The project is located at 2285 Murray Ridge Road in the Serra Mesa Community Plan Area. The project consists of 12 panel antennas and associated components located within a new 30 foot tall church monument tower. The associated equipment is located in the base of the tower and an emergency generator is proposed within a 144 square foot concrete block enclosure.

The project was determined to be exempt from the California Environmental Quality Act (CEQA) pursuant to Section 15303 (New Construction). The conditions of approval for the project will require compliance with several operational constraints and development controls intended to assure the continued public health, safety and welfare. All proposed improvement plans associated with the project will be reviewed prior to issuance of construction permits and inspected during construction to assure the project will meet or exceed all relevant and applicable building, electrical, mechanical, plumbing and fire codes.

Additionally, the Telecommunication Act of 1996 preempts local governments from regulating the "placement, construction and modification of wireless communication facilities on the basis of the environmental effects of Radio Frequency (RF) emission to the extent that such facilities comply with the Federal Communication Commission's (FCC) standards for such emissions." A Radio Frequency Electromagnetic Fields Exposure Report demonstrating that the proposed project would be consistent with the FCC's regulations for wireless facilities has been provided. Therefore, the project would not result in any significant health or safety risks to the surrounding area within matters of the City's jurisdiction.

In conclusion, the proposed project will not be detrimental to the public health, safety and welfare.

3. The proposed *development* will comply with the regulations of the Land Development Code including any allowable deviations pursuant to the Land Development Code; and

Pursuant to the San Diego Land Development Code, wireless communication facilities are permitted in all zones citywide with the appropriate permits. Land Development Code Section

ATTACHMENT 5

141.0420 requires that WCF's be minimally visible through the use of architecture, landscape and siting solutions. Wireless communication facilities are separately regulated uses, which have limitations or require compliance with conditions in order to minimize potential impacts. The intent of the regulations is to camouflage facilities from public view. In this case, Verizon is proposing to construct a 30 foot tall church monument tower to conceal 12 panel antennas and a 2 foot diameter microwave dish with associated equipment located in the base of the tower. An emergency generator will be located in concrete block enclosure adjacent to the tower. The WCF Regulations and Council Policy 600-43 encourage wireless providers to locate WCFs away from residential and other sensitive uses by providing lower permit process levels in commercial and industrial zones. WCF located in commercial and industrial zones are permitted with Process 1 (Staff-level) approvals, whereas WCF located in a residential zone with a residential use are permitted with a Process 4 (Planning Commission) approval. As this particular project is located in a residential zone, with a non-residential use, a CUP is required. This is more preferable than locating the WCF in a residential zone.

When a lot within the RS-1-7 zone is greater than 50 feet, as this one is, the side yard setback calculations are based on a percentage of the lot width. In this case, the lot is almost 300 feet in width and the street side yard setback is calculated by multiplying the lot width by .10, resulting in a required street side yard of 29'-10". The monument tower and enclosures are proposed at 9'-6" from the street side yard property line. The proposed location, on the southern periphery of the property does not interfere with the existing church parking area or playground. The tower and ancillary enclosures are proposed to be located in a landscaped area, adjacent to the I-805 Murray Ridge Road off ramp. The purpose and intent of a PDP is to encourage imaginative and innovative planning to assure that the development will comply with the Community Plan and would be preferable to what could be achieved with strict conformance to the regulations. If the tower and associated enclosures were to be located to comply with the street side yard setback, they would impact circulation within the parking lot, which would in turn impact the playground area. In order to have the least impact on the church, Verizon is proposing to locate their tower and associated equipment 9'-6" from the side yard property line (Attachment 13). With the exception of a very small corner of the existing church building encroaching several inches into the front yard setback, all other setbacks are in compliance.

The deviation request results in a more desirable project by locating a completely concealed architecturally integrated WCF on the periphery of the church property in a landscape area that does not interfere with existing church operations allowing Verizon to provide wireless coverage to the surrounding neighborhood in a way that is aesthetically pleasing and not disruptive to the community.

Based on this analysis, the architecturally integrated design, and permits required, this project complies with the applicable regulations of the Land Development Code, including the deviations permitted with the PDP.

4. The proposed use is appropriate at the proposed location.

This WCF is proposed on a church property, zoned RS-1-7 and located on Murray Ridge Road, immediately adjacent to I-805. Verizon is proposing a 30 foot tall church monument tower and a small concrete block enclosure for an emergency generator as well as a 264 square foot

ATTACHMENT 5

enclosure for church storage purposes along the southern periphery of the church property immediately adjacent to the I-805 Murray Ridge Road off ramp. WCF are permitted throughout the City subject to the appropriate review and/or permit process. In this case, the property is zoned RS-1-7 with a church on site, which requires a Process 3 Conditional Use Permit. The design of the WCF and ancillary enclosures utilize architectural elements, textures and colors of the existing church buildings and proposes additional landscape to enhance views of the monument tower. The proposed location, in a peripheral landscape area is sited so that it does not interfere with use of the church property or circulation in the parking area. The use is appropriate at this location based on the integrated design and on-site non-residential uses.

Planned Development Permit - Section 126.0604

1. The proposed development will not adversely affect the applicable land use plan;

The City of San Diego's General Plan (UD-15) requires that the visual impact of wireless facilities be minimized by concealing wireless facilities in existing structures or using screening techniques to hide or blend them into the surrounding area. The plan also calls for these facilities to be designed to be aesthetically pleasing and respectful of the neighborhood context. Furthermore, the plan states that equipment associated with wireless facilities be concealed from view.

This project consists of a new 30 foot tall church monument tower concealing 12 panel antennas, associated components and a 2 foot diameter microwave dish. The equipment is located in the base of the tower and an adjacent 144 square foot concrete block enclosure will conceal an emergency generator. Verizon is also proposing a 264 square foot storage building for the church. The WCF is designed to pick up on some of the architectural elements and colors of the church and ancillary buildings. It is located on the southern perimeter of the church property in a landscaped area that sits just above the I-805 Murray Ridge Road off ramp. The WCF is designed to integrate with the church property in a way that is visually compatible and it is located in such as way so as not to interfere with church operations. Based on the design of this facility, the proposed development will not adversely affect the applicable land use plan.

2. The proposed development will not be detrimental to the public health, safety, and welfare;

The project is located at 2285 Murray Ridge Road in the Serra Mesa Community Plan Area. The project consists of 12 panel antennas and associated components located within a new 30 foot tall church monument tower. The associated equipment is located in the base of the tower and an emergency generator is proposed within a 144 square foot concrete block enclosure.

The project was determined to be exempt from the California Environmental Quality Act (CEQA) pursuant to Section 15303 (New Construction). The conditions of approval for the project will require compliance with several operational constraints and development controls intended to assure the continued public health, safety and welfare. All proposed improvement plans associated with the project will be reviewed prior to issuance of construction permits and inspected during construction to assure the project will meet or exceed all relevant and applicable building, electrical, mechanical, plumbing and fire codes.

Additionally, the Telecommunication Act of 1996 preempts local governments from regulating the "placement, construction and modification of wireless communication facilities on the basis of the environmental effects of Radio Frequency (RF) emission to the extent that such facilities comply with the Federal Communication Commission's (FCC) standards for such emissions." A Radio Frequency Electromagnetic Fields Exposure Report demonstrating that the proposed project would be consistent with the FCC's regulations for wireless facilities has been provided. Therefore, the project would not result in any significant health or safety risks to the surrounding area within matters of the City's jurisdiction.

In conclusion, the proposed project will not be detrimental to the public health, safety and welfare.

3. The proposed development will comply with the regulations of the Land Development Code including any proposed deviations pursuant to Section 126.0602(b)(1) that are appropriate for this location and will result in a more desirable project than would be achieved if designed in strict conformance with the development regulations of the applicable zone; and any allowable deviations that are otherwise authorized pursuant to the Land Development Code.

Pursuant to the San Diego Land Development Code, wireless communication facilities are permitted in all zones citywide with the appropriate permits. Land Development Code Section 141.0420 requires that WCF's be minimally visible through the use of architecture, landscape and siting solutions. Wireless communication facilities are separately regulated uses, which have limitations or require compliance with conditions in order to minimize potential impacts. The intent of the regulations is to camouflage facilities from public view. In this case, Verizon is proposing to construct a 30 foot tall church monument tower to conceal 12 panel antennas and a 2 foot diameter microwave dish with associated equipment located in the base of the tower. An emergency generator will be located in concrete block enclosure adjacent to the tower. The WCF Regulations and Council Policy 600-43 encourage wireless providers to locate WCFs away from residential and other sensitive uses by providing lower permit process levels in commercial and industrial zones. WCF located in commercial and industrial zones are permitted with Process 1 (Staff-level) approvals, whereas WCF located in a residential zone with a residential use are permitted with a Process 4 (Planning Commission) approval. As this particular project is located in a residential zone, with a non-residential use, a CUP is required. This is more preferable than locating the WCF in a residential zone with a residential use, but is less preferable than locating the WCF in a commercial or industrial zone.

When a lot within the RS-1-7 zone is greater than 50 feet, as this one is, the side yard setback calculations are based on a percentage of the lot width. In this case, the lot is almost 300 feet in width and the street side yard setback is calculated by multiplying the lot width by .10, resulting in a required street side yard of 29'-10". The monument tower and enclosures are proposed at 9'-6" from the street side yard property line. The proposed location, on the southern periphery of the property does not interfere with the existing church parking area or playground. The tower and ancillary enclosures are proposed to be located in a landscaped area, adjacent to the I-805 Murray Ridge Road off ramp. The purpose and intent of a PDP is to encourage imaginative and innovative planning to assure that the development will comply with the Community Plan and would be preferable to what could be achieved with strict conformance to the regulations. If the tower and associated enclosures were to be located to comply with the street side yard setback, they would impact circulation within the parking lot, which would in turn impact the playground

area. In order to have the least impact on the church, Verizon is proposing to locate their tower and associated equipment 9'-6" from the side yard property line (Attachment 13). With the exception of a very small corner of the existing church building encroaching several inches into the front yard setback, all other setbacks are in compliance.

The deviation request results in a more desirable project by locating a completely concealed architecturally integrated WCF on the periphery of the church property in a landscape area that does not interfere with existing church operations allowing Verizon to provide wireless coverage to the surrounding neighborhood in a way that is aesthetically pleasing and not disruptive to the community.

Based on this analysis, the architecturally integrated design, and permits required, this project complies with the applicable regulations of the Land Development Code, including the deviations permitted with the PDP.

BE IT FURTHER RESOLVED that, based on the findings hereinbefore adopted by the Planning Commission, Conditional Use Permit No. 1535018/Planned Development Permit No. 1535019 is hereby GRANTED by the Planning Commission to the referenced Owner/Permittee, in the form, exhibits, terms and conditions as set forth in Permit No.1535018/1535019, a copy of which is attached hereto and made a part hereof.

Karen Lynch Development Project Manager Development Services

Adopted on: September 24, 2015

SAP or WBS Number: 24004466

Modified HMD 1-26-15

RECORDING REQUESTED BY CITY OF SAN DIEGO DEVELOPMENT SERVICES PERMIT INTAKE, MAIL STATION 501

PROJECT MANAGEMENT PERMIT CLERK MAIL STATION 501

INTERNAL ORDER NUMBER: 24004466

SPACE ABOVE THIS LINE FOR RECORDER'S USE

CONDITIONAL USE PERMIT NO. 1535018 PLANNED DEVELOPMENT PERMIT NO. 1535019 VERIZON – MURRAY RIDGE PROJECT NO. 360261

This Conditional Use Permit No. 1535018/Planned Development Permit No. 1535019 is granted by the Planning Commission of the City of San Diego to International Church of the Foursquare Gospel dba Faith Community Church, Owner, and Verizon Wireless, Permittee, pursuant to San Diego Municipal Code [SDMC] section 141.0420, 126.0303 and 126.0601. The 2.87-acre site is located at 2285 Murray Ridge Road in the RS-1-7 zone(s) of the Serra Mesa. The project site is legally described as: All that certain property situated in the County of San Diego, State of California, Described as follows: Parcel 1: That portion of Parcel "B" of Princess Park Estates Unit No. 7, in the City of San Diego, County of San Diego, State of California, shown on Map No. 4621, filed in the Office of the County Recorder of San Diego County, September 6, 1960, lying northeasterly of the Northeasterly Right-of-Way line of Ste Highway 11-SD-805-18.8. Parcel 2: That portion of Parcel "B" of Princess Park Estates Unit No. 7, in the Office of the County Recorder of San Diego County, September 6, 1960, lying northeasterly of the Northeasterly Right-of-Way line of Ste Highway 11-SD-805-18.8. Parcel 2: That portion of Parcel "B" of Princess Park Estates Unit No. 7, according to Map No. 4621, filed in the Office of the County Recorder of San Diego.

PLANNING COMMISSION

Subject to the terms and conditions set forth in this Permit, permission is granted to Owner/Permittee for a wireless communication facility described and identified by size, dimension, quantity, type, and location on the approved exhibits [Exhibit "A"] dated September 24, 2015, on file in the Development Services Department.

The project shall include:

a. A 30 foot tall monument tower concealing 12 panel antennas, 18 Remote Radio Units and a 2 foot diameter microwave dish with associated equipment located in the base of the tower;

- b. A 144 square foot enclosure for a 30 kW emergency generator with a 210 gallon diesel tank;
- c. Landscaping (planting, irrigation and landscape related improvements);
- d. Public and private accessory improvements determined by the Development Services Department to be consistent with the land use and development standards for this site in accordance with the adopted community plan, the California Environmental Quality Act [CEQA] and the CEQA Guidelines, the City Engineer's requirements, zoning regulations, conditions of this Permit, and any other applicable regulations of the SDMC.

STANDARD REQUIREMENTS:

1. This permit must be utilized within thirty-six (36) months after the date on which all rights of appeal have expired. If this permit is not utilized in accordance with Chapter 12, Article 6, Division 1 of the SDMC within the 36 month period, this permit shall be void unless an Extension of Time has been granted. Any such Extension of Time must meet all SDMC requirements and applicable guidelines in effect at the time the extension is considered by the appropriate decision maker. This permit must be utilized by October 8, 2018.

2. The project complies with the Telecommunication Facility Guidelines as a Complete Concealment Facility and as a result, the permit will not contain an expiration date. It is the responsibility of the wireless carrier and owner(s) to maintain the appearance of the approved facility to condition set forth in this permit unless the site is removed and restored to its original condition. Code compliance shall be notified if the appearance or the scope of the project has changed without the approval of the City Manager.

3. No permit for the construction, occupancy, or operation of any facility or improvement described herein shall be granted, nor shall any activity authorized by this Permit be conducted on the premises until:

- a. The Owner/Permittee signs and returns the Permit to the Development Services Department, and
- b. The Permit is recorded in the Office of the San Diego County Recorder.

4. While this Permit is in effect, the subject property shall be used only for the purposes and under the terms and conditions set forth in this Permit unless otherwise authorized by the appropriate City decision maker.

5. This Permit is a covenant running with the subject property and all of the requirements and conditions of this Permit and related documents shall be binding upon the Owner/Permittee and any successor(s) in interest.

6. The continued use of this Permit shall be subject to the regulations of this and any other applicable governmental agency.

7. Issuance of this Permit by the City of San Diego does not authorize the Owner/Permittee for this Permit to violate any Federal, State or City laws, ordinances, regulations or policies including, but not limited to, the Endangered Species Act of 1973 [ESA] and any amendments thereto (16 U.S.C. § 1531 et seq.).

8. The Owner/Permittee shall secure all necessary building permits. The Owner/Permittee is informed that to secure these permits, substantial building modifications and site improvements may be required to comply with applicable building, fire, mechanical, and plumbing codes, and State and Federal disability access laws.

9. Construction plans shall be in substantial conformity to Exhibit "A." Changes, modifications, or alterations to the construction plans are prohibited unless appropriate application(s) or amendment(s) to this Permit have been granted.

10. All of the conditions contained in this Permit have been considered and were determinednecessary to make the findings required for approval of this Permit. The Permit holder is required to comply with each and every condition in order to maintain the entitlements that are granted by this Permit.

If any condition of this Permit, on a legal challenge by the Owner/Permittee of this Permit, is found or held by a court of competent jurisdiction to be invalid, unenforceable, or unreasonable, this Permit shall be void. However, in such an event, the Owner/Permittee shall have the right, by paying applicable processing fees, to bring a request for a new permit without the "invalid" conditions(s) back to the discretionary body which approved the Permit for a determination by that body as to whether all of the findings necessary for the issuance of the proposed permit can still be made in the absence of the "invalid" condition(s). Such hearing shall be a hearing de novo, and the discretionary body shall have the absolute right to approve, disapprove, or modify the proposed permit and the condition(s) contained therein.

11. The Owner/Permittee shall defend, indemnify, and hold harmless the City, its agents, officers, and employees from any and all claims, actions, proceedings, damages, judgments, or costs, including attorney's fees, against the City or its agents, officers, or employees, relating to the issuance of this permit including, but not limited to, any action to attack, set aside, void, challenge, or annul this development approval and any environmental document or decision. The City will promptly notify Owner/Permittee of any claim, action, or proceeding and, if the City should fail to cooperate fully in the defense, the Owner/Permittee shall not thereafter be responsible to defend, indemnify, and hold harmless the City or its agents, officers, and employees. The City may elect to conduct its own defense, participate in its own defense, or obtain independent legal counsel in defense of any claim related to this indemnification. In the event of such election, Owner/Permittee shall pay all of the costs related thereto, including without limitation reasonable attorney's fees and costs. In the event of a disagreement between the City and Owner/Permittee regarding litigation issues, the City shall have the authority to control the litigation and make litigation related decisions, including, but not limited to,

settlement or other disposition of the matter. However, the Owner/Permittee shall not be required to pay or perform any settlement unless such settlement is approved by Owner/Permittee.

ENGINEERING REQUIREMENTS:

12. The project proposes to export 24.5 cubic yards of material from the project site. All excavated material listed to be exported, shall be exported to a legal disposal site in accordance with the Standard Specifications for Public Works Construction (the "Green Book"), 2009 edition and Regional Supplement Amendments adopted by Regional Standards Committee.

13. The drainage system proposed for this development, as shown on the site plan, is private and subject to approval by the City Engineer.

14. The applicant shall obtain a Nonexclusive Right-of-Way Use Agreement from the City of San Diego for the proposed work in the Galahad Road and Regency Road Right-of-Way.

15. The applicant shall obtain a Public Right-of-Way use permit for the proposed work in the Galahad Road and Regency Road Right-of-Way.

16. Prior to the issuance of any construction permit, the Permittee shall enter into a Maintenance Agreement for the ongoing permanent BMP maintenance, satisfactory to the City Engineer.

17. Prior to the issuance of any construction permit, the Permittee shall incorporate any construction Best Management Practices necessary to comply with Chapter 14, Article 2, Division 1 (Grading Regulations) of the San Diego Municipal Code, into the construction plans or specifications.

18. Prior to the issuance of any construction permit the Permittee shall submit a Water Pollution Control Plan (WPCP). The WPCP shall be prepared in accordance with the guidelines in Appendix E of the City's Storm Water Standards.

LANDSCAPE REQUIREMENTS:

19. Prior to issuance of any construction permits for the telecom facility and associated structures, complete landscape and irrigation construction documents consistent with the Landscape Standards shall be submitted to the Development Services Department for approval. The construction documents shall be in substantial conformance to Exhibit 'A,' Landscape Development Plan, on file in the Office of the Development Services Department. Construction plans shall take into account a 40 sq-ft area around each tree which is unencumbered by hardscape and utilities as set forth under LDC 142.0403(b)5.

20. All required landscape shall be maintained by the Owner in a disease, weed and litter free condition at all times. Severe pruning or "topping" of trees shall not be permitted.

21. If any required landscape (including existing or new plantings, hardscape, landscape features, etc.) indicated on the approved construction document plans is damaged or removed during demolition or construction, it shall be repaired and/or replaced in kind and equivalent size per the approved documents to the satisfaction of the Development Services Department within 30 days of damage or Final Inspection.

22. Plans shall show connectivity to existing irrigation and rain sensor. The construction documents shall be in substantial conformance with Exhibit 'A,' Landscape Development Plan, on file in the Office of the Development Services Department.

23. If trees with a trunk width of 4 inches or more (measured by caliper, 4 feet above grade) are removed or significantly trimmed for the installation or operation of the wireless communication facility, then replacement trees of a similar size shall be planted to the satisfaction of the City Manager.

24. Any required planting that dies within 3 years of installation shall be replaced within 30 calendar days of plant death with the same size and species of plant material shown on the approved plan.

25. All required landscape shall be maintained in a disease, weed and litter free condition at all times. Severe pruning or "topping" of trees is not permitted unless specifically noted in this Permit.

26. An approved Water Budget shall be provided on the Landscape Construction plans and shall be in conformance with water conservation requirements of the Municipal Code Section 142.0413 for landscaped areas over 1,000 square feet.

27. Existing trees to remain on site within the area of work will be protected in place. The following protection measures will be provided:

- a) A bright yellow or orange temporary fence will be placed around existing trees at the drip line.
- b) Stockpiling, topsoil disturbance, vehicle use, and material storage of any kind is prohibited within the drip line.
- c) A tree watering schedule will be maintained and documented during construction.
- d) All damaged trees will be replaced with one of equal or greater size.

PLANNING/DESIGN REQUIREMENTS:

28. A topographical survey conforming to the provisions of the SDMC may be required if it is determined, during construction, that there may be a conflict between the building(s) under construction and a condition of this Permit or a regulation of the underlying zone. The cost of any such survey shall be borne by the Owner/Permittee.

29. All private outdoor lighting shall be shaded and adjusted to fall on the same premises where such lights are located and in accordance with the applicable regulations in the SDMC.

30. All facilities and related equipment shall be: maintained in good working order; free from trash, debris, graffiti; and designed to discourage vandalism. Any damaged equipment shall be repaired or replaced within thirty (30) calendar days of notification by the City of San Diego.

31. It is the Owner/Permittee's responsibility to notify the City within 30 days of the sale or transfer of this site to any other provider or if the site is no longer operational requiring the removal and the restoration of this site to its original condition.

32. The photosimulation(s) for the proposed project shall be printed on the building plans. This is to ensure the construction team building the project is in compliance with approved the Exhibit "A."

33. No exposed cabling is allowed for this project.

34. The approved antenna dimensions include 72" x 11.9" x 7.1" and a 2 foot diameter microwave dish, as illustrated on the Exhibit "A" dated September 24, 2015. Replacement of the antennas may occur in the future, subject to the Owner/Permittee notifying the Development Services Department prior to the replacement of the antennas and subject to the provision of providing an updated Radio Frequency (RF) report demonstrating compliance with the Federal Communication Commission's regulations in accordance with SDMC Section 141.0420(b)(1)(A) to the satisfaction of the Development Services Department.

35. The WCF shall conform to Exhibit ²⁴A" (consisting of the stamped approved plans and approved photosimulations) prior to receiving final inspection approval.

36. The accuracy and validity of the RF Compliance Report, submitted by the Permittee, shall be assured while the WCF is in operation.

37. All equipment, including transformers, emergency generators and air conditioners belonging to the Permittee shall be designed and operated consistent with the City noise ordinance. Ventilation openings shall be baffled and directed away from residential areas. Vibration resonance of operating equipment in the equipment enclosures shall be eliminated.

38. The Permittee shall place appropriate signage on the WCF as required by CAL-OSHA/FCC to the satisfaction of the Development Services Department.

39. Use of or replacement of any building façade or mechanical screen with FRP material for purposes of concealing antennas shall not result in any noticeable lines or edges in the transition to the original building. All FRP shall be painted and textured to match the original building.

INFORMATION ONLY:

• The issuance of this discretionary use permit alone does not allow the immediate commencement or continued operation of the proposed use on site. The operation allowed by this discretionary use permit may only begin or recommence after all conditions listed

on this permit are fully completed and all required ministerial permits have been issued and received final inspection.

- A "Telecom Planning Inspection" will be required prior to Final Clearance from the City's Building Inspector to ensure compliance with the approved plans, exhibits, and associated conditions. Prior to calling for your Final Inspection from your building inspection official, please contact the Project Manager listed below at (619) 446-5351 to schedule an inspection of the completed WCF. Please request the telecom inspection at least five working days ahead of the requested Final inspection.
 - Any party on whom fees, dedications, reservations, or other exactions have been imposed as conditions of approval of this Permit, may protest the imposition within ninety days of the approval of this development permit by filing a written protest with the City Clerk pursuant to California Government Code-section 66020.
 - This development may be subject to impact fees at the time of construction permit issuance.

APPROVED by the Planning Commission of the City of San Diego on September 24, 2015 by Resolution No.



ATTACHMENT 6

Permit Type/PTS Approval No.: <u>CUP No. 1535018/PDP No. 1535019</u> Date of Approval: <u>September 24, 2015</u>

AUTHENTICATED BY THE CITY OF SAN DIEGO DEVELOPMENT SERVICES DEPARTMENT

Karen Lynch Development Project Manager

NOTE: Notary acknowledgment must be attached per Civil Code section 1189 et seq.

The undersigned Owner/Permittee, by execution hereof, agrees to each and every condition of this Permit and promises to perform each and every obligation of Owner/Permittee hereunder.

International Church of the Foursqaure Gospel Owner

> NAME: TITLE:

Verizon Wireless Permittee

By

By

Harold Navarre Executive Director Network

NOTE: Notary acknowledgments must be attached per Civil Code section 1189 et seq.

ATTACHMENT 7



MURRAY RIDGE 2285 MURRAY RIDGE ROAD SAN DIEGO, CA 92123




MorganChee M&M Telecom Inc. (510) 508-9392 morgan.chee@mmtelecominc.com



SITE PLAN

0



0

ATTACHMENT 7

PAGE | 1

PHOTO SURVEY looking at the site -

1. Looking North at Site



2. Looking East at Site



(

PHOTO SURVEY looking at the site

3. Looking South at Site



4. Looking West at Site





5. Looking Northeast at Site

6. Looking Northwest at Site



(

PHOTO SURVEY looking at the site -

7. Looking Southeast at Site



8. Looking Southwest at Site



9. Looking North Away from the Site



10. Looking East Away from the Site






11. Looking South Away from the Site

12. Looking West Away from the Site







13. Looking Northeast Away from the Site

14. Looking Northwest Away from the Site





16. Looking Southwest Away from the Site

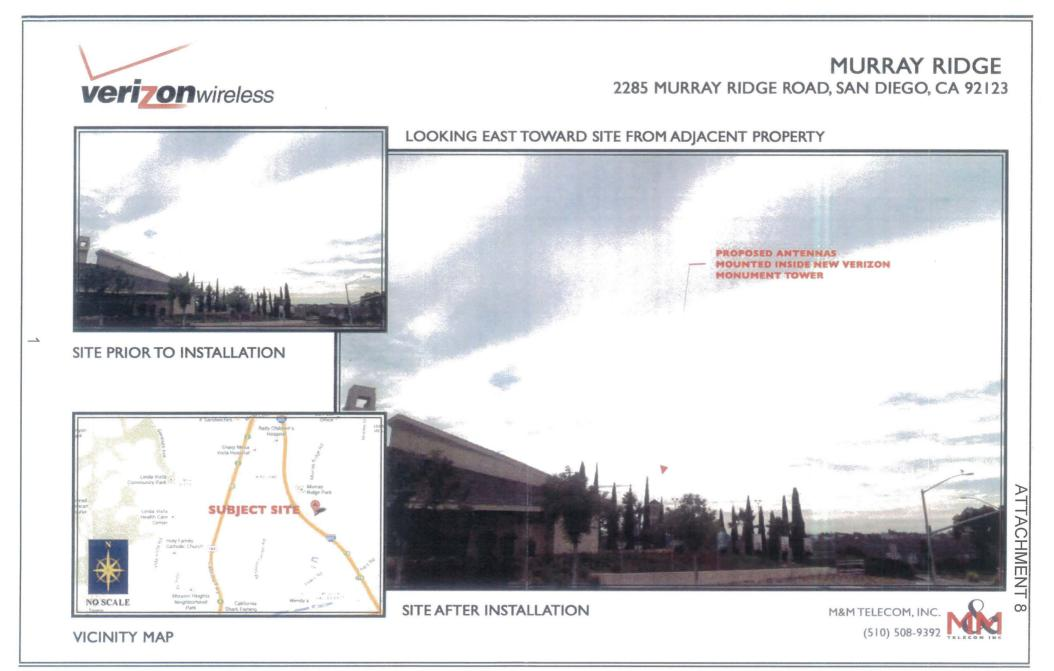


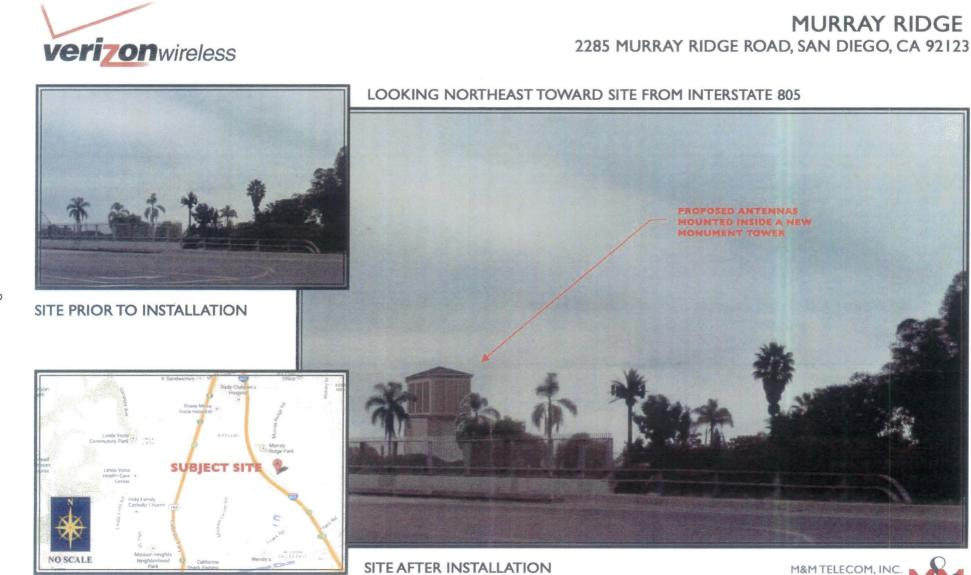


17. Ingress to Site from Murray Ridge Road

18. Egress from Site to Murray Ridge Road









ATTACHMENT

00



M&M TELECOM, INC. (510) 508-9392





VICINITY MAP

4

(510) 508-9392

MURRAY RIDGE 2285 MURRAY RIDGE ROAD SAN DIEGO, CA 92123



COVERAGE MAPS KEY

Optimal Coverage: Good in-building coverage and fast data speeds.
 Good Coverage: Good in-building coverage but poor data speeds.
 Minimal Coverage: Poor in-building coverage but some in-car coverage. Slow data transfer speeds.
 Poor Coverage: Poor in-building coverage and in-car coverage and minimal on-street coverage. Slow to minimal data transfer speeds.
 No Coverage: Lacking indoor coverage, outdoor coverage and data

transferability .

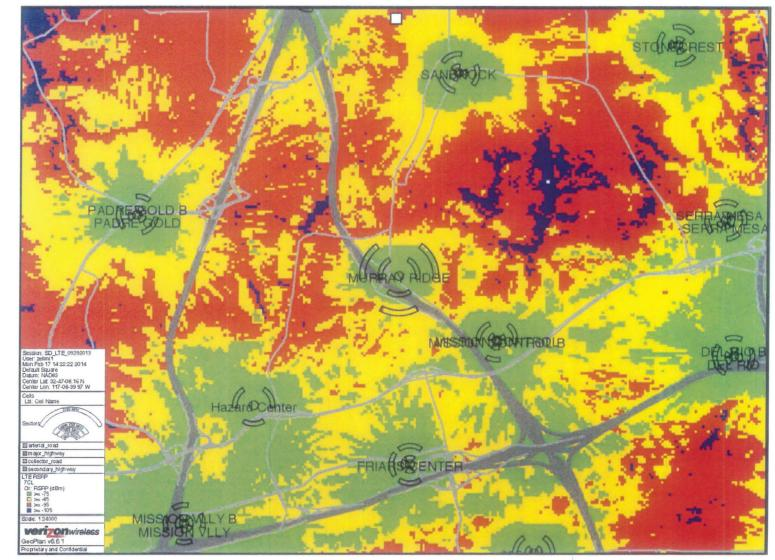
Megahertz

2100=AWS (Advanced Wireless Service) LTE, Upper 700=LTE (Long-Term Evolution), 1900=EVDO (Enhanced Voice Data Only), 850=CDMA (Code Division Multiple Access)

MURRAY RIDGE 2285 MURRAY RIDGE ROAD SAN DIEGO, CA 92123



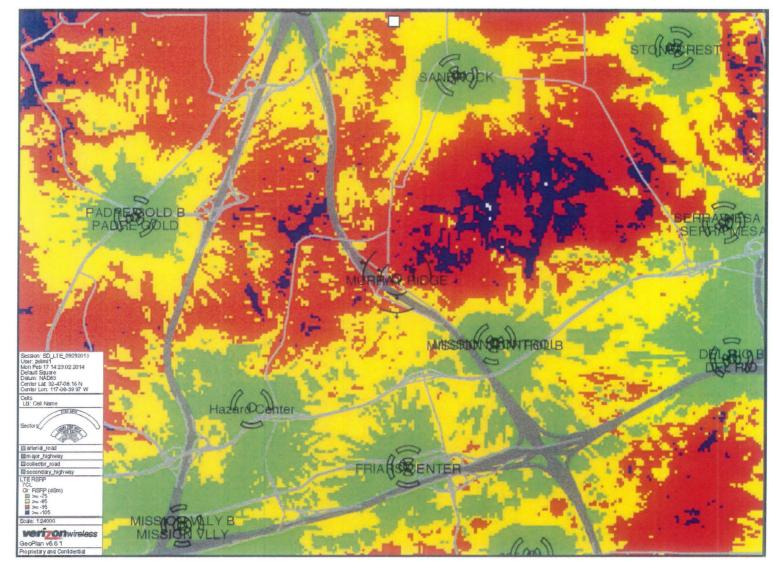
OVERALL NETWORK COVERAGE WITH MURRAY RIDGE SITE



MURRAY RIDGE 2285 MURRAY RIDGE ROAD SAN DIEGO, CA 92123



EXISTING COVERAGE WITHOUT MURRAY RIDGE SITE



ATTACHMENT 10

(Check one or both)

TO:

X RECORDER/COUNTY CLERK P.O. BOX 1750, MS A-33 1600 PACIFIC HWY, ROOM 260 SAN DIEGO, CA 92101-2422 FROM: CITY OF SAN DIEGO DEVELOPMENT SERVICES DEPARTMENT

1222 FIRST A VENUE, MS 501 SAN DIEGO, CA 92101

OFFICE OF PLANNING AND RESEARCH 1400 TENTH STREET, ROOM 121 SACRAMENTO, CA 95814

PROJECT NO .: N/A

PROJECT TITLE: Verizon Murray Ridge

PROJECT LOCATION-SPECIFIC: The project is located at 2285 Murray Ridge Road San Diego, CA 92123

PROJECT LOCATION-CITY/COUNTY: San Diego/San Diego

DESCRIPTION OF NATURE AND PURPOSE OF THE PROJECT: A Conditional Use Permit (CUP) and a Planned Development Permit (PDP) for the construction of a wireless communication facility (WCF). The project would install wireless telecommunications equipment racks and antennas inside a new 30 foot high wood framed monument tower on a concrete pad. Associated equipment will be in the base of the tower and a 144 square foot enclosure would house an emergency generator. Additionally, a 264 square foot storage unit for the church is also proposed along with minor landscaping improvements. The PDP is required for the street side setback encroachment, where 29 foot-10 inches is required and 9 feet-6 inches is being provided. The project site consists of an existing developed church compound located on a 2.66 acre site within the RS-1-7 zone. The proposed WCF would be located at an existing developed church site and is zoned RM-3-7 zone.

NAME OF PUBLIC AGENCY APPROVING PROJECT: City of San Diego

NAME OF PERSON OR AGENCY CARRYING OUT PROJECT: Verizon Wireless 15505 Sand Canyon Avenue, Irvine CA, 92168. (858) 255-1416

EXEMPT STATUS: (CHECK ONE)

- () MINISTERIAL (SEC. 21080(b)(1); 15268);
- () DECLARED EMERGENCY (SEC. 21080(b)(3); 15269(a));
- () EMERGENCY PROJECT (SEC. 21080(b)(4); 15269 (b)(c)...
- (X) CATEGORICAL EXEMPTION: SECTION 15303 (New Construction)
- () STATUTORY EXEMPTION:

<u>REASONS WHY PROJECT IS EXEMPT</u>: The City of San Diego determined that the project would qualify to be categorically exempt from CEQA pursuant to Section 15303 (New Construction) which allows for the construction of limited numbers of new, small facilities and the installation of small new equipment. Since the project is constructing accessory structures and permitting an allowable use which would not substantially increase capacity the exemption is appropriate. Furthermore, since the WCF would occur on a developed site lacking sensitive resources the exceptions listed in CEQA Section 15300.2 would not apply.

LEAD AGENCY CONTACT PERSON: JEFFREY SZYMANSKI

TELEPHONE: 619 446-5324

IF FILED BY APPLICANT:

(

- 1. ATTACH CERTIFIED DOCUMENT OF EXEMPTION FINDING.
- 2. HAS A NOTICE OF EXEMPTION BEEN FILED BY THE PUBLIC AGENCY APPROVING THE PROJECT? () YES () NO

ITALS HEREBY GERTIFIED / THAT THE CITY OF SAN DIEGO HA	AS DETERMINED THE ABOVE ACTIVITY TO BE EXEMPT FROM CEQA 8/14/2015
(1) E. C. SENIOR PLANNER	8/14/2015
-SIGNATURE/TITLE	DATE
CHECK ONE:	
(X) SIGNED BY LEAD AGENCY	DATE RECEIVED FOR FILING WITH COUNTY CLERK OR OPR:

() SIGNED BY APPLICANT





THE CITY OF SAN DIEGO

City of San Diego Development Services 1222 First Ave., MS-302 San Diego, CA 92101

Community Planning Committee Distribution Form Part 2

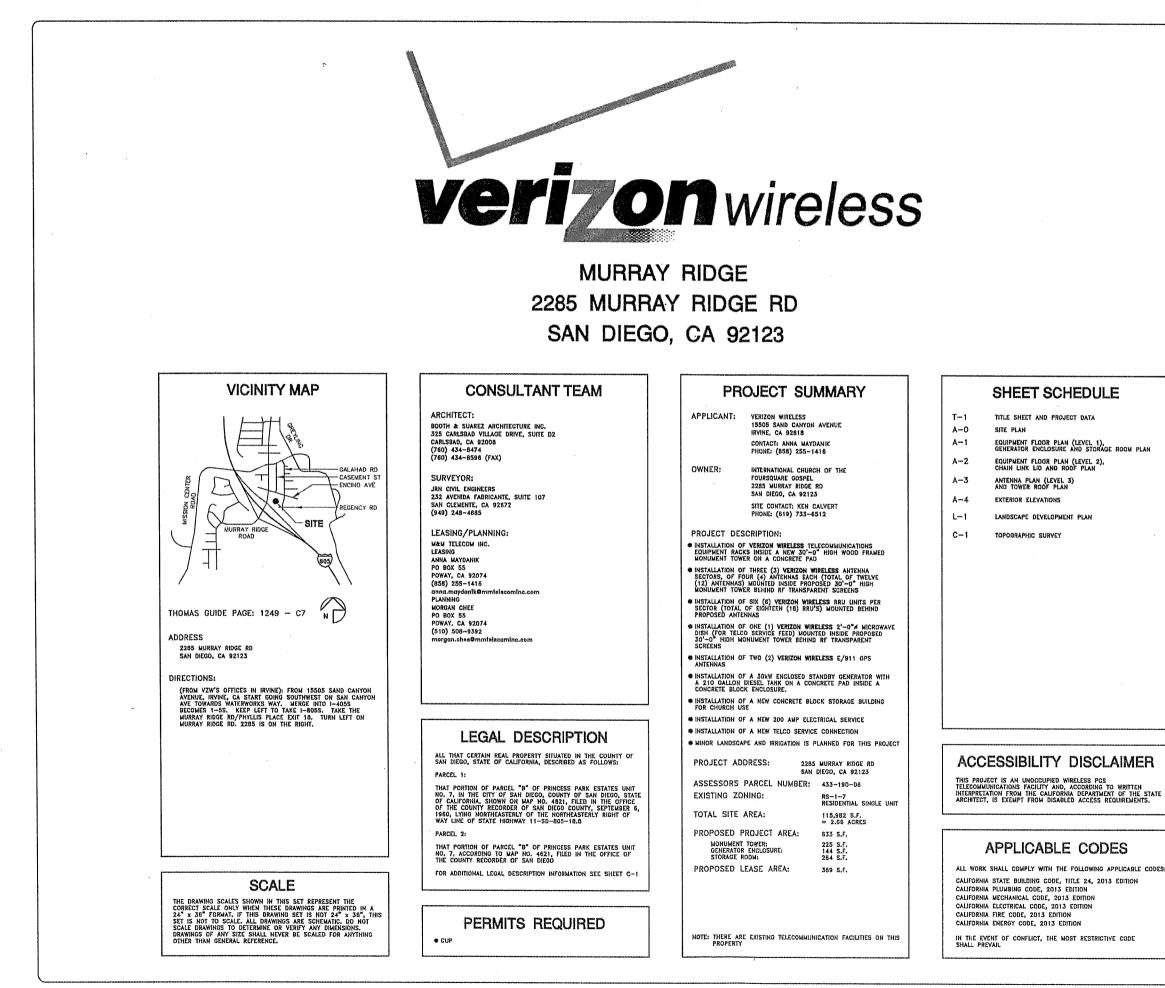
Project Name:				Project Number:		Distribution Date:	
Verizon Murray Ridge				360261		11/06/2014	
Project Scope/Location:	*****						
SERRA MESA - CUP/NDP (possibly PDP) Process 3 (eucalyptus tree supporting 12 panel antennas, 12 RRU a proposed 444 sf enclosure. A 180 sf storage unit for	s and	a 4' diame	ter mic	crowa	ave dish. Ass	ociated equipment/generator in	
Annihonet Nome					AnnitaantD	how o Number	
Applicant Name:				Applicant Phone Number:			
Project Manager:	Pho	ne Numbe	r:	Fax	Number:	E-mail Address:	
Karen Lynch	(61	9) 446-53	51	(619) 446-5245	KLynchAsh@sandiego.gov	
Committee Recommendations (To be completed for	r Initi:	al Review)	;				
X Vote to Approve		Member 9	s Yes	M	lembers No	Members Abstain	
U Vote to Approve With Conditions Listed Below		Member	s Yes			Members Abstain	
U Vote to Approve With Non-Binding Recommendations Listed Bel	ote to Approve Membe				lembers No	Members Abstain	
Uvote to Deny		Member	s Yes	es Members No Members Abstain		Members Abstain	
D No Action (Please specify, e.g., Need further inf quorum, etc.)	ion, Split	vote,]	Lack	c of	C Continued		
CONDITIONS:							
NAME: Cindy Moone					TITLE: C	hair, SMP6	
SIGNATURE: Cincly moun DATE: 11/21/14						1/21/14	
Attach Additional Pages If Necessary. Please ret Project M City of Sa Developn 1222 Firs San Dieg			unagen 1 Diego ent Ser Avenu) vices (e, M	Department S 302		
Printed on recycled paper. Visit o Upon request, this information is av							

(01-12)

	<u> </u>	ATTACHMEN	IT 12
(()) 1222 First	ent Šervices Ave., MS-302 CA 92101	Ownership Disc Sta	closure tement
		ted: 🔀 Neighborhood Use Permit 🗍 Coastal Developmen Planned Development Permit 🖾 Conditional Use Perm aiver 🗍 Land Use Plan Amendment • ☐ Other	
Project Title		Project No. For City	Use Only
Verizon Wireless Murray Ri	dge	3602	261
Project Address:			
2285 Murray Ridge Road, S	an Diego, CA 92123		
above, will be filed with the City of below the owner(s) and tenant(s) (I who have an interest in the property	e Statement, the owner(s) acknowle San Diego on the subject property f applicable) of the above reference r, recorded or otherwise, and state t	(s) dge that an application for a permit, map or other matter, as id with the intent to record an encumbrance against the prope ad property. The list must include the names and addresses he type of property interest (e.g., tenants who will benefit from ne of the property owners. Attach additional pages if neede	rty. Please list of all persons the permit, all
from the Assistant Executive Direct Development Agreement (DDA) ha Manager of any changes in owners	or of the San Diego Redevelopmen s been approved / executed by the hip during the time the application i days prior to any public hearing o the hearing process.	Agency shall be required for all project parcels for which a City Council. Note: The applicant is responsible for notify being processed or considered. Changes in ownership are the subject property. Failure to provide accurate and curr	Disposition and ing the Project to be given to
Name of Individual (type or prin	nt):	Name of Individual (type or print):	
Owner Tenant/Lessee	Redevelopment Agency	Owner Tenant/Lessee Redevelopme	ent Agency
Street Address:		Street Address:	
City/State/Zip:		City/State/Zip:	
Phone No:	Mary Mar		
	Fax No:		
Signature ;	Date:	Signature : Date:	
Name of Individual (type or pri	nt):	Name of Individual (type or print):	
Owner Tenant/Lessee	Redevelopment Agency	Gwner Tenant/Lessee Redevelopment	Agency
Street Address:		Street Address:	
City/State/Zip:		City/State/Zip:	·····
Phone No:	Fax No:	Phone No: Fax No:	· · · · · · · · · · · · · · · · · · ·
Signature :	Date:	Signature : Date:	***************************************
	281.081.081.081.081.081.081.081.081.081.0		
		·	•

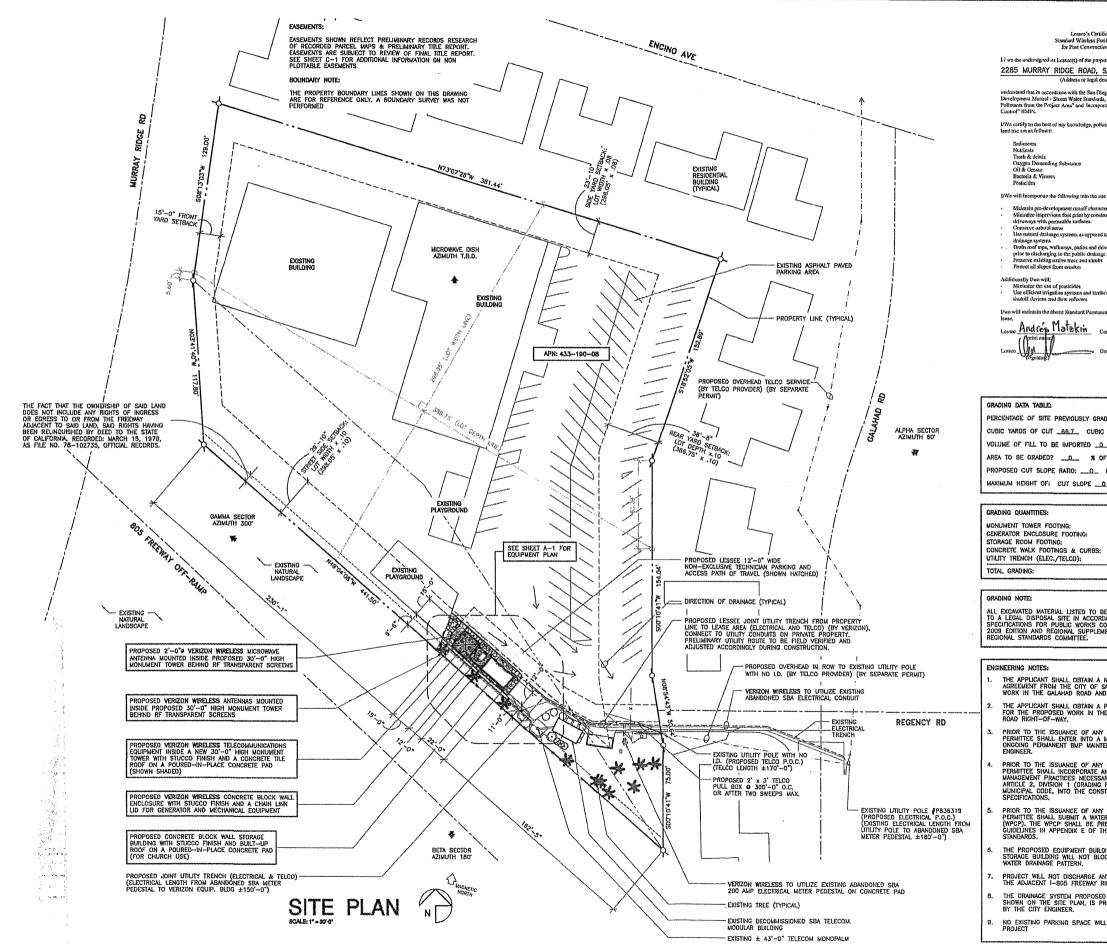
Printed on recycled paper. Visit our web site at www.sandiego.gov/development-services Upon request, this information is available in alternative formats for persons with disabilities. DS-318 (5-05)

oject Title:		ATTACHMENT 12 Project No. (For City Use Only)
Part II - To be completed when property	Is held by a corpo	oration or partnership
egal Status (please check):	······	
Corporation TLimited Liability -or-	General) What S	State? CA Corporate Identification No. C0130106
s identified above, will be filed with the City ne property. Please list below the names, therwise, and state the type of property int in a partnership who own the property). <u>A</u> <u>roperty</u> . Attach additional pages if needed, wnership during the time the application is fanager at least thirty days prior to any put information could result in a delay in the her	y of San Diego on titles and addresse erest (e.g., tenants signature is requir . Note: The applic being processed of blic hearing on the aring process.	acknowledge that an application for a permit, map or other matter. the subject property with the intent to record an encumbrance against tes of all persons who have an interest in the property, recorded or ts who will benefit from the permit, all corporate officers, and all partner red of at least one of the corporate officers or partners who own the cant is responsible for notifying the Project Manager of any changes in or considered. Changes in ownership are to be given to the Project a subject property. Failure to provide accurate and current ownership Additional pages attached Yes X No
Corporate/Partnership Name (type or prin San Diego Foursquare dba Faith Commu		Corporate/Partnership Name (type or print): International Church of the Foursquare Gospel
X: Owner T Tenant/Lessee	and announ	
Street Address: 10771 Black Mountain Road #32		Street Address: PO Box 26902
City/State/Zip: San Diego, CA 92126		City/State/Zip: Los Angeles, CA 26902
Phone No: Fa	ix No: 58 565-6726	Phone No: Fax No: 213 989-4234 213 989-4590
Name of Corporate Officer/Partner (type or prin Secretary/Treasurer		Name of Corporate Officer/Partner (type or print): Ron Thigpenn
Title (type or print): Administrative Paştor		Title (type or print): CFO
	ale: _ <u>-10-14</u> nt):	Signature : Date: Corporate/Partnership Name (type or print):
Owner X Tenant/Lessee		Owner Tenant/Lessee
Street Address: 5900 Broken Sound Parkway NW City/State/Zip:		Street Address: City/State/Zip:
Boca Raton, FL 33487-2797	11	
951 219-9701	x No:	
Name of Corporate Officer/Partner (type or prin Dan Webster	nt):	Name of Corporate Officer/Partner (type or print):
Title (type or print): Regional Site Manager		Title (type or print):
Signature : Da	ite:	Signature : Date:
Corporate/Partnership Name (type or prin	11):	Corporate/Partnership Name (type or print):
Owner Tenant/Lessee		Owner Tenant/Lessee
Street Address:		Street Address:
City/State/Zip:		City/State/Zip:
Phone No: Fa	ax No:	Phone No: Fax No:
Name of Corporate Officer/Partner (type or pri	nt):	Name of Corporate Officer/Partner (type or print):
Tille (type or print):		Title (type or print):
the Obs sthad.		



ATTACHMENT 13			
BOOTH 8			
ARCHITECTURE II INCORPORATED 325 CARLSBAD VILLAGE DAIVE, SUITE D2			
CANLSBAD, CA 98006 (760) 434-8474			
PREPARED FOR			
verizon wireless			
P.O. BOX 19707			
P.O. BOX 19707 IRVINE, CA 92623-9707 (949) 286-7000			
APPROVALS			
RE DATE			
RF DATE			
INT DATE			
EE/IN DATE			
OPS DATE			
PROJECT NAME			
2285 MURRAY RIDGE RD			
SAN DIEGO, CA 92123			
DRAWING DATES 01/20/14 90% Z0 (dn) 01/23/14 90% Z0 (se) 01/27/14 100% ZD REVISION 1 (hc) 02/18/14 100% ZD REVISION 2 (c)			
04/17/14 100% 7D REVISION 4 (1a)			
10/07/14 100X 2D REVISION 5 (ic) 10/07/14 100X 2D REVISION 7 (se)			
02/20/15 100X ZD REVISION 10 (ic) 03/03/15 100X ZD REVISION 11 (se)			
05/08/15 100% ZD REVISION 13 (se) 06/04/15 100% ZD REVISION 14 (ic) 05/12/15 100% ZD REVISION 15 (ce)			
08/21/15 100X ZD REVISION 16 (1) SHEET TITLE			
TITLE SHEET			
PROJECT DATA			
11			
Projects/verizon/13388			
5¥			
T-1			

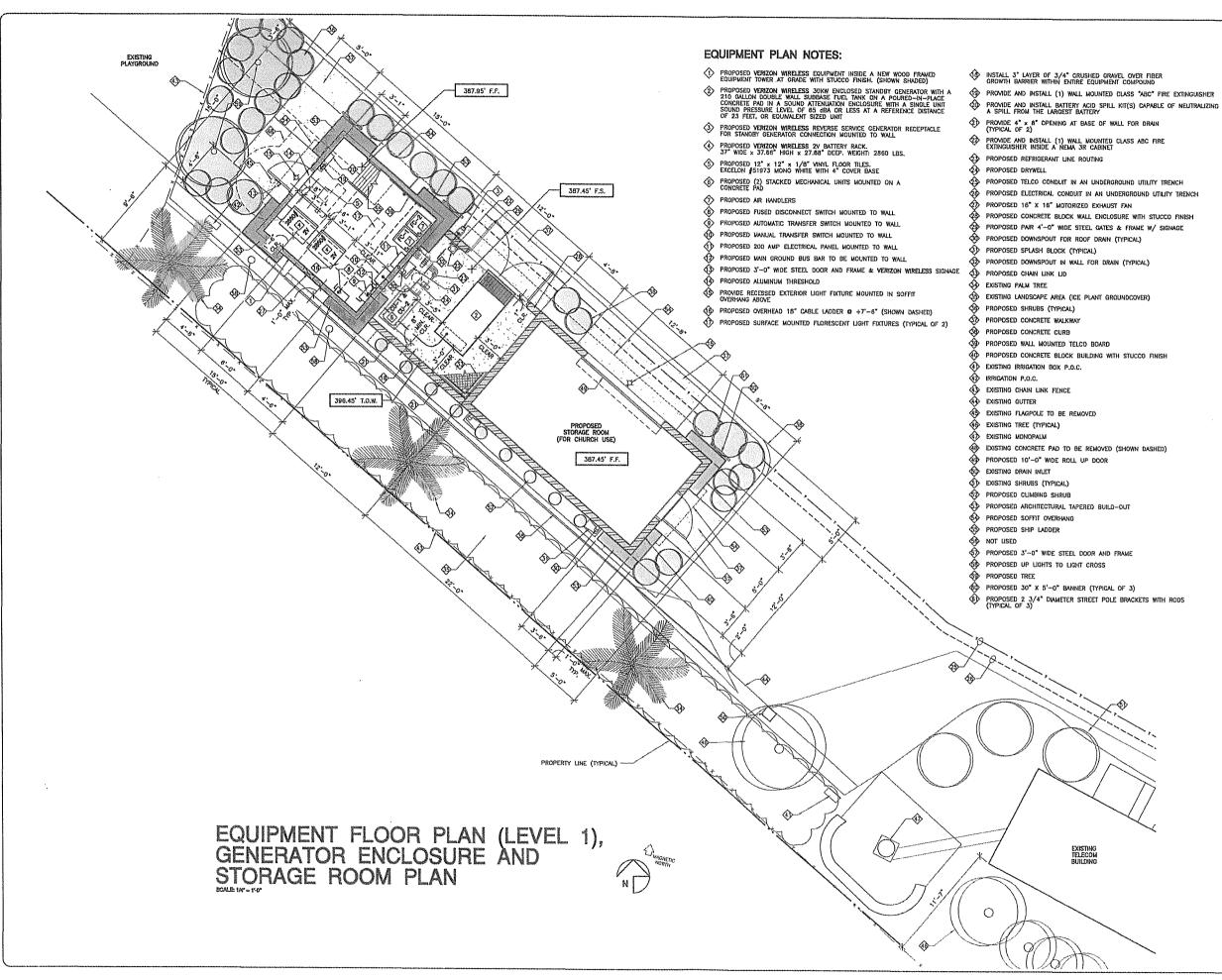
-	ł	
	"	

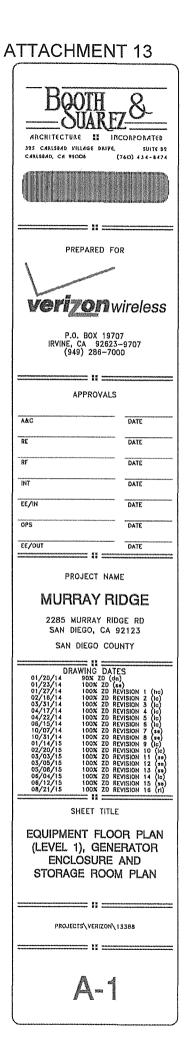


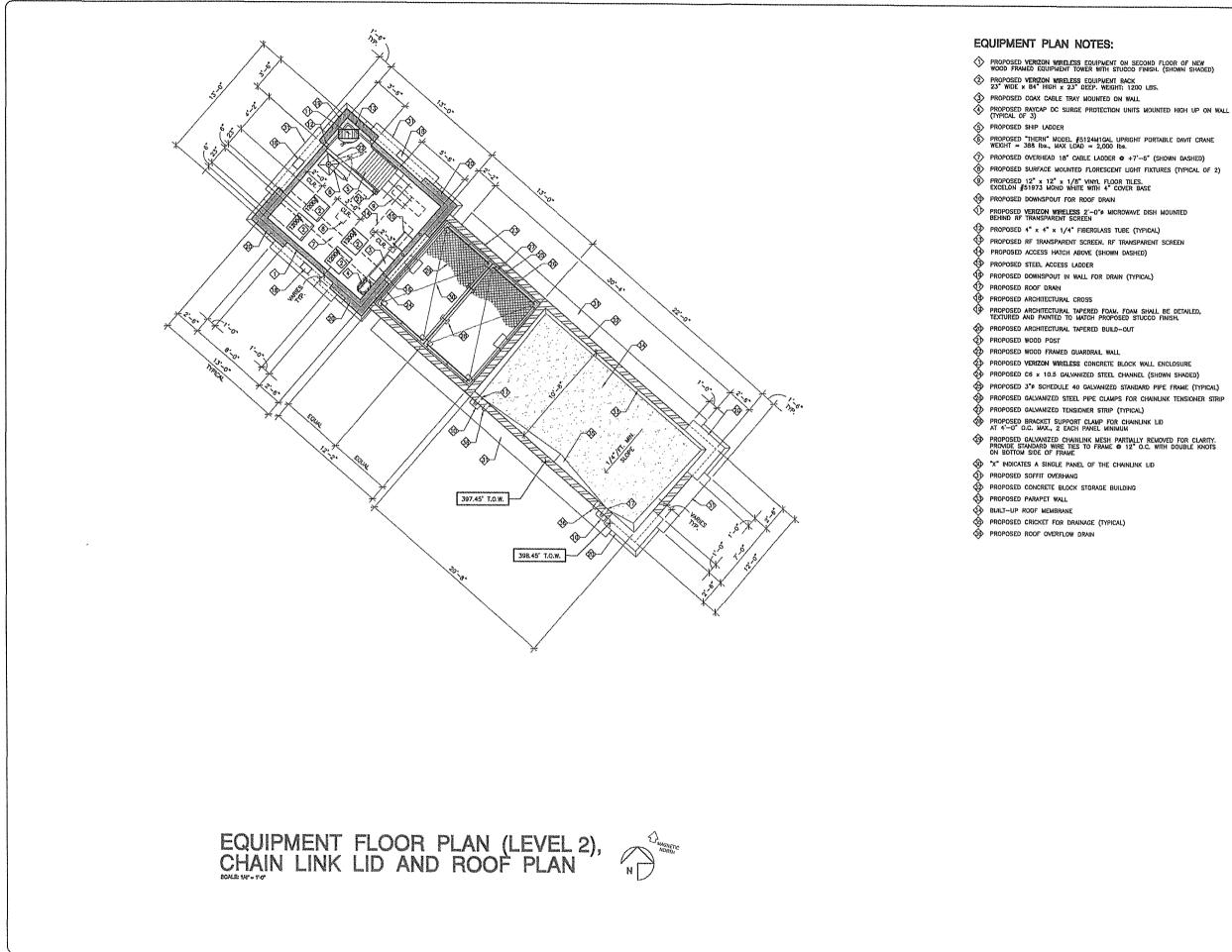
icate ility Project	
on ÀMPs etty described as	
SAN DIEGO, CA 92154, sectionism	and a second second
ign Municipal Code, Land 1, this project is centiled in "Identify ane "Site Design" and "Source	
names anticipated by the proposed	
	4
e denign ~	na page 1
erinics	1,000
netting walkwaya, pation and	60 A
to final swates or underground	
iveways into adjacent landacaping e system.	
	and been a sign
	-10-11-0
iropó design - incorporatiog tain	
en BMPs for the duration of the	al Andrewson
ompany Name Verizon Wite lass	Aller and a
7/25/14	1.000
	1014 A.
0ED0% : YARDS OF FILL _42.2_	
CU.YD EXPORTED _24.5_CU.YD_	
F SITE	
FILL SLOPE RATIO:0	
FEET: FILL SLOPE FEET	

6.7 CU. YDS. 18" DEPTH	
6.7 CU, YDS, 18° DEPTH 3.7 CU, YDS, 18° DEPTH 10.7 CU, YDS, 18° DEPTH 3.4 CU, YDS, 18° DEPTH	
6.7 CU. YDS. 18° DEPTH 3.7 CU. YDS. 18° DEPTH 10.7 CU. YDS. 18° DEPTH	
6.7 CU, YDS. 18° DEPTH 3.7 CU, YDS. 18° DEPTH 10.7 CU, YDS. 18° DEPTH 3.4 CU, YDS. 8° DEPTH 42.2 CU, YDS. 48° DEPTH	
6.7 CU, YDS. 18° DEPTH 3.7 CU, YDS. 18° DEPTH 10.7 CU, YDS. 18° DEPTH 3.4 CU, YDS. 18° DEPTH 42.2 CU, YDS. 48° DEPTH 86.7 CU, YDS.	
6.7 CU, YDS. 18° DEPTH 3.7 CU, YDS. 18° DEPTH 10.7 CU, YDS. 18° DEPTH 3.4 CU, YDS. 18° DEPTH 42.2 CU, YDS. 48° DEPTH 86.7 CU, YDS.	
6.7 CU, YDS. 18° DEPTH 3.7 CU, YDS. 18° DEPTH 10.7 CU, YDS. 18° DEPTH 3.4 CU, YDS. 8° DEPTH 42.2 CU, YDS. 48° DEPTH	
6.7 CU, YDS. 18° DEPTH 3.7 CU, YDS. 18° DEPTH 10.7 CU, YDS. 18° DEPTH 3.4 CU, YDS. 18° DEPTH 42.2 CU, YDS. 48° DEPTH 86.7 CU, YDS.	
6.7 CU, YDS, 18° DEPTH 3.7 CU, YDS, 18° DEPTH 10.7 CU, YDS, 18° DEPTH 3.4 CU, YDS, 48° DEPTH 42.2 CU, YDS, 48° DEPTH 66.7 CU, YDS, E EXPORTED, SHALL BE EXPORTED SANCE WITH THE STANDARD ONSTRUCTION (THE "GREEN BOOK"), ENT AMENDMENTS ADOPTED BY	
6.7 CU, YDS, 18° DEPTH 3.7 CU, YDS, 18° DEPTH 10.7 CU, YDS, 18° DEPTH 3.4 CU, YDS, 48° DEPTH 42.2 CU, YDS, 48° DEPTH 66.7 CU, YDS, E EXPORTED, SHALL BE EXPORTED SANCE WITH THE STANDARD ONSTRUCTION (THE "GREEN BOOK"), ENT AMENDMENTS ADOPTED BY	
6.7 CU, YDS. 18' DEPTH 3.7 CU, YDS. 18' DEPTH 10.7 CU, YDS. 18' DEPTH 10.7 CU, YDS. 18' DEPTH 3.4 CU, YDS. 48' DEPTH 42.2 CU, YDS. 48' DEPTH 66.7 CU, YDS. E EXPORTED, SHALL BE EXPORTED DANCE WITH THE STANDARD ONSTRUCTION (THE "GREEN BOOK"), ENT AMENDMENTS ADOPTED BY NONEXCLUISME RIGHT-OF-WAY USE SAN DIEGO FOR THE PROPOSED D RESENCY ROAD RIGHT-OF-WAY.	
6.7 CU, YDS. 18° DEPTH 3.7 CU, YDS. 18° DEPTH 10.7 CU, YDS. 18° DEPTH 3.4 CU, YDS. 18° DEPTH 42.2 CU, YDS. 48° DEPTH 66.7 CU, YDS. E EXPORTED, SHALL BE EXPORTED SANCE WITH THE STANDARD ONSTRUCTION (THE "GREEN BOOK"), ENT AMENDMENTS ADOPTED BY NONEXCLUSME RIGHT-OF-WAY USE SAN DIEGO FOR THE PROPOSED	
6.7 CU, YDS. 18° DEPTH 3.7 CU, YDS. 18° DEPTH 10.7 CU, YDS. 18° DEPTH 3.4 CU, YDS. 18° DEPTH 4.2.2 CU, YDS. 48° DEPTH 66.7 CU, YDS. 48° DEPTH 66.7 CU, YDS. E EXPORTED, SHALL BE EXPORTED DANCE WITH THE STANDARD ONSTRUCTION (THE "GREEN BOOK"), ENT AMENDMENTS ADOPTED BY NONEXCLUSME RIGHT-OF-WAY USE SAN DIEGO FOR THE PROPOSED D REGENCY RAD RIGHT-OF-WAY. PUBLIC RIGHT-OF-WAY USE PERMIT E GALAHAD ROAD AND REGENCY	
6.7 CU, YDS. 18' DEPTH 3.7 CU, YDS. 18' DEPTH 10.7 CU, YDS. 18' DEPTH 10.7 CU, YDS. 18' DEPTH 3.4 CU, YDS. 48' DEPTH 42.2 CU, YDS. 48' DEPTH 66.7 CU, YDS. E EXPORTED, SHALL BE EXPORTED DANCE WITH THE STANDARD ONSTRUCTION (THE "GREEN BOOK"), ENT AMENDMENTS ADOPTED BY NONEXCLUISME RIGHT-OF-WAY USE SAN DIEGO FOR THE PROPOSED D RESENCY ROAD RIGHT-OF-WAY.	
6.7 CU, YDS. 18' DEPTH 3.7 CU, YDS. 18' DEPTH 10.7 CU, YDS. 18' DEPTH 10.7 CU, YDS. 18' DEPTH 3.4 CU, YDS. 48' DEPTH 42.2 CU, YDS. 48' DEPTH 66.7 CU, YDS. E EXPORTED, SHALL BE EXPORTED DANCE WITH THE STANDARD ONSTRUCTION (THE "GREEN BOOK"), ENT AMENOMENTS ADOPTED BY NONEXCLUSME RIGHT-OF-WAY USE SAN DIEGO FOR THE PROPOSED D REGENCY ROAD RIGHT-OF-WAY. PUBLIC RIGHT-OF-WAY USE PERMIT E GALAHAD ROAD RIGHT-OF-WAY. CONSTRUCTION PERMIT, THE MANTENANCE AND REGENCY CONSTRUCTION PERMIT FOR THE ENANCE, SATISFACTORY TO THE CITY	
6.7 CU, YDS. 18' DEPTH 3.7 CU, YDS. 18' DEPTH 10.7 CU, YDS. 18' DEPTH 10.7 CU, YDS. 18' DEPTH 3.4 CU, YDS. 48' DEPTH 42.2 CU, YDS. 48' DEPTH 66.7 CU, YDS. E EXPORTED, SHALL BE EXPORTED DANCE WITH THE STANDARD ONSTRUCTION (THE "GREEN BOOK"), ENT AMENOMENTS ADOPTED BY NONEXCLUSME RIGHT-OF-WAY USE SAN DIEGO FOR THE PROPOSED D REGENCY ROAD RIGHT-OF-WAY. PUBLIC RIGHT-OF-WAY USE PERMIT E GALAHAD ROAD RIGHT-OF-WAY. CONSTRUCTION PERMIT, THE MANTENANCE AND REGENCY CONSTRUCTION PERMIT FOR THE ENANCE, SATISFACTORY TO THE CITY	
6.7 CU, YDS. 18' DEPTH 3.7 CU, YDS. 18' DEPTH 10.7 CU, YDS. 18' DEPTH 10.7 CU, YDS. 18' DEPTH 3.4 CU, YDS. 48' DEPTH 42.2 CU, YDS. 48' DEPTH 66.7 CU, YDS. E EXPORTED, SHALL BE EXPORTED DANCE WITH THE STANDARD ONSTRUCTION (THE "GREEN BOOK"), ENT AMENOMENTS ADOPTED BY NONEXCLUSME RIGHT-OF-WAY USE SAN DIEGO FOR THE PROPOSED D REGENCY ROAD RIGHT-OF-WAY. PUBLIC RIGHT-OF-WAY USE PERMIT E GALAHAD ROAD RIGHT-OF-WAY. CONSTRUCTION PERMIT, THE MANTENANCE AND REGENCY CONSTRUCTION PERMIT FOR THE ENANCE, SATISFACTORY TO THE CITY	
6.7 CU, YDS. 18° DEPTH 3.7 CU, YDS. 18° DEPTH 10.7 CU, YDS. 18° DEPTH 10.7 CU, YDS. 18° DEPTH 3.4 CU, YDS. 18° DEPTH 42.2 CU, YDS. 48° DEPTH 66.7 CU, YDS. 48° DEPTH 66° DEPT	
6.7 CU, YDS. 18° DEPTH 3.7 CU, YDS. 18° DEPTH 10.7 CU, YDS. 18° DEPTH 10.7 CU, YDS. 18° DEPTH 3.4 CU, YDS. 18° DEPTH 42.2 CU, YDS. 48° DEPTH 66.7 CU, YDS. 48° DEPTH 66° DEPT	
6.7 CU. YDS. 18° DEPTH 3.7 CU. YDS. 18° DEPTH 10.7 CU. YDS. 18° DEPTH 10.7 CU. YDS. 18° DEPTH 3.4 CU. YDS. 48° DEPTH 42.2 CU. YDS. 48° DEPTH 66.7 CU. YDS. 66.7 CU. YDS. E EXPORTED, SWALL BE EXPORTED DANCE WITH THE STANDARD ONSTRUCTION (THE "OREEN BOOK"), ENT AMENDMENTS ADOPTED BY NONEXCLUSME RIGHT-OF-WAY USE SAN DIEGO FOR THE PROPOSED BY NONEXCLUSME RIGHT-OF-WAY. PUBLIC RIGHT-OF-WAY USE PERMIT IE GALAHAD ROAD AND REGENCY CONSTRUCTION PERMIT, THE MAINTENANCE AGREEMENT FOR THE ENANCE, SATISFACTORY TO THE CITY CONSTRUCTION PERMIT, THE MAINTENANCE AGREEMENT FOR THE ENANCE, SATISFACTORY TO THE CITY CONSTRUCTION PERMIT, THE MAINTENANCE AGREEMENT FOR THE ENANCE AGREEMENT FOR THE REGULATIONS OF THE SAN DIEGO TRUCTION PLANS OR CONSTRUCTION PERMIT THE MAINTENANCE AGREEMENT FOR THE REGULATIONS OF THE SAN DIEGO TRUCTION PLANS OR CONSTRUCTION PERMIT THE MEDITION PERMIT THE MEDITION PLANS OR CONSTRUCTION PERMIT THE MEDITION PERMIT THE	
6.7 CU, YDS. 18° DEPTH 3.7 CU, YDS. 18° DEPTH 10.7 CU, YDS. 18° DEPTH 10.7 CU, YDS. 18° DEPTH 3.4 CU, YDS. 18° DEPTH 42.2 CU, YDS. 48° DEPTH 66.7 CU, YDS. 48° DEPTH 66° DEPT	
6.7 CU, YDS. 18' DEPTH 3.7 CU, YDS. 18' DEPTH 10.7 CU, YDS. 18' DEPTH 10.7 CU, YDS. 18' DEPTH 3.4 CU, YDS. 48' DEPTH 42.2 CU, YDS. 48' DEPTH 65.7 CU, YDS. E EXPORTED, SHALL BE EXPORTED DANCE WITH THE STANDARD ONSTRUCTION (THE 'GREEN BOOK'), ENT AMENDMENTS ADOPTED BY NONEXCLUSME RIGHT-OF-WAY USE SAN DIEGO FOR THE PROPOSED D REGENCY ROAD RIGHT-OF-WAY. PUBLIC RIGHT-OF-WAY USE PERMIT IE GALAHAD ROAD RIGHT-OF-WAY. CONSTRUCTION PERMIT, THE MANTENANCE AGREEMENT FOR THE ENANCE, SATISFACTORY TO THE CITY CONSTRUCTION PERMIT, THE MANTENANCE AGREEMENT FOR THE ENANCE, SATISFACTORY TO THE CITY CONSTRUCTION PERMIT, THE WY CONSTRUCTION PERMIT, THE ENANCE, SATISFACTORY TO THE CITY CONSTRUCTION PERMIT, THE WY CONSTRUCTION PERMIT, THE WY CONSTRUCTION PERMIT, THE WY CONSTRUCTION PERMIT, THE WY CONSTRUCTION PERMIT, THE E REPARED IN ACCORDANCE WITH THE REPARED IN ACCORDANCE WITH THE HE CITY'S STORM WATER NNG, GENERATOR ENCLOSURE AND NCK OR ALTER THE EXISTING STORM NY STORM WATER RUN-OFF ONTO	
6.7 CU, YDS. 18° DEPTH 3.7 CU, YDS. 18° DEPTH 10.7 CU, YDS. 18° DEPTH 10.7 CU, YDS. 18° DEPTH 3.4 CU, YDS. 18° DEPTH 4.2.2 CU, YDS. 48° DEPTH 66.7 CU, YDS. 48° DECOMPARAMENT 400 STRUCTON CHE 'GREEN BOOK'), 49° DECOMPARAMENTS ADOPTED BY 10° REGENCY RAD RIGHT-OF-WAY. 10° REGENCY RAD RIGHT-OF-WAY. 10° REGENCY RAD RIGHT-OF-WAY. 10° REGENCY RAD RIGHT-OF-WAY. CONSTRUCTION PERMIT, THE MAINTERNANCE AGREENENT FOR THE CONSTRUCTION PERMIT, THE WY COONSTRUCTION PERMIT, THE WY CONSTRUCTION PERMIT THE 18° POLLUTION PORMIT THE 18° POLLUTION CONTROL PLAN 18° POLLUTION CONTROL PLAN 18° POLLUTION PERMIT THE 18° POLLUTION CONTROL PLAN 18° CONSTRUCTION PERMIT THE 18° POLLUTION CONTROL PLAN 18° ACCORDANCE WITH THE 18° POLLUTION CONTROL PLAN 18° ACCORDANCE WITH THE 18° POLLUTION CONTROL PLAN 18° ACCORDANCE WITH THE 18° POLLUTION STORM WATER 2006, GENERATOR ENCLOSURE AND 2006 CONTROL PLAN CONTROL PLAN 18° ACCORDANCE WITH THE PROLING STORM XY STORM WATER RUN-OFF ONTO 19° ACCORDANCE WITH THE PROLED AND CONTROL PLAN 19° ACCORDA	
6.7 CU, YDS. 18° DEPTH 3.7 CU, YDS. 18° DEPTH 10.7 CU, YDS. 18° DEPTH 10.7 CU, YDS. 18° DEPTH 3.4 CU, YDS. 18° DEPTH 4.2.2 CU, YDS. 48° DEPTH 66.7 CU, YDS. 48° DECOMPARAMENT 400 STRUCTON CHE 'GREEN BOOK'), 49° DECOMPARAMENTS ADOPTED BY 10° REGENCY RAD RIGHT-OF-WAY. 10° REGENCY RAD RIGHT-OF-WAY. 10° REGENCY RAD RIGHT-OF-WAY. 10° REGENCY RAD RIGHT-OF-WAY. CONSTRUCTION PERMIT, THE MAINTERNANCE AGREENENT FOR THE CONSTRUCTION PERMIT, THE WY COONSTRUCTION PERMIT, THE WY CONSTRUCTION PERMIT THE 18° POLLUTION PORMIT THE 18° POLLUTION CONTROL PLAN 18° POLLUTION CONTROL PLAN 18° POLLUTION PERMIT THE 18° POLLUTION CONTROL PLAN 18° CONSTRUCTION PERMIT THE 18° POLLUTION CONTROL PLAN 18° ACCORDANCE WITH THE 18° POLLUTION CONTROL PLAN 18° ACCORDANCE WITH THE 18° POLLUTION CONTROL PLAN 18° ACCORDANCE WITH THE 18° POLLUTION STORM WATER 2006, GENERATOR ENCLOSURE AND 2006 CONTROL PLAN CONTROL PLAN 18° ACCORDANCE WITH THE PROLING STORM XY STORM WATER RUN-OFF ONTO 19° ACCORDANCE WITH THE PROLED AND CONTROL PLAN 19° ACCORDA	
6.7 CU, YDS. 18° DEPTH 3.7 CU, YDS. 18° DEPTH 10.7 CU, YDS. 18° DEPTH 10.7 CU, YDS. 18° DEPTH 3.4 CU, YDS. 18° DEPTH 4.2.2 CU, YDS. 48° DEPTH 66.7 CU, YDS. 48° DECOMPARAMENT 400 CONTRUCTION PERMIT, THE MANCE, SATEALEMENT, FOR THE CONSTRUCTION PERMIT, THE MANCE, SATEALORY TO THE CITY CONSTRUCTION PERMIT, THE 48° DOLUMPLY WITH CHAPTER 14, 78° DOLUMPLY WITH CHAPTER 14, 70° CONSTRUCTION PERMIT THE 80° CONSTRUCTION PERMIT	

TTACHMENT 13					
-BOOTH O					
ARCHITECTURE II INCORPORATED 325 CARISBAD VILLAGE DRIVE, SUITE D2 CARISBAD, CA 93008 (760) 434-8474					
PREPARED FOR					
verizon wireless					
P.O. BOX 19707 IRVINE, CA 92623-9707 (949) 286-7000					
APPROVALS					
A&C DATE					
RE DATE					
INT DATE					
EE/IN DATE					
OPS DATE					
EE/OUT DATE					
PROJECT NAME					
MURRAY RIDGE					
2285 MURRAY RIDGE RD					
SAN DIEGO, CA 92123 SAN DIEGO COUNTY					
DRAWING DATES					
01/20/14 50% 20 (ch) 01/23/14 100% 2D (ch) 01/23/14 100% 2D REVISION 1 (hc) 02/16/14 100% 2D REVISION 2 (lc) 02/31/14 100% 2D REVISION 3 (lc) 04/32/14 100% 2D REVISION 5 (lc) 04/22/14 100% 2D REVISION 5 (lc) 06/15/14 100% 2D REVISION 5 (lc) 10/07/14 100% 2D REVISION 5 (lc) 10/07/14 100% 2D REVISION 5 (lc) 10/31/14 100% 2D REVISION 5 (lc) 01/14/15 100% 2D REVISION 9 (lc) 02/26/15 100% 2D REVISION 9 (lc) 03/05/15 100% 2D REVISION 11 (se) 04/04/15 100% 2D REVISION 13 (se) 06/04/15 100% 2D REVISION 13 (se) 06/04/15 100% 2D REVISION 14 (lc) 06/12/15 100% 2D REVISION 15 (se) 06/21/15 100% 2D REVISION 16 (se) 06/21/21/15 100% 2D REVISION 16 (se) 06/21/21/25 10					
SHEET TITLE					
SITE PLAN					
PROJECTS\VERIZON\13388					
A-0					



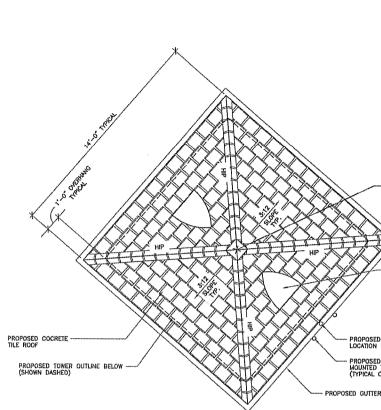




ATTACHMENT 13

BOOTH
UAREZ
ARCHITECTURE II INCORPORATED 325 CARLSBAD VILLAGE DAIVE, SUITE D2
CANLSBAD, CA 99006 (760) 434-8474
PREPARED FOR
verizon wireless
P.O. BOX 19707 IRVINE, CA 92623-9707 (949) 286-7000
APPROVALS
A&C DATE
RE DATE
RF DATE
INT DATE
EE/IN DATE OPS DATE
EE/OUT DATE
PROJECT NAME
MURRAY RIDGE
2285 MURRAY RIDGE RD SAN DIEGO, CA 92123
SAN DIEGO COUNTY
DRAWING DATES 01/20/14 90% ZD (dn)
01/23/14 100% ZD (se)
04/17/14 100% ZD REVISION 3 ((a) 04/22/14 100% ZD REVISION 5 ((a)
01/14/15 100% 20 REVISION 8 (se)
02/20/15 100% 2D REVISION 10 (1c) 03/03/15 100% 2D REVISION 11 (se)
05/04/15 100% ZD REVISION 13 (se) 06/04/15 100% ZD REVISION 14 (lc) 06/12/15 100% ZD REVISION 15 (se)
08/21/15 100X 20 REVISION 15 (r) SHEET TITLE
FOUR MENT EL OOD DI AN
EQUIPMENT FLOOR PLAN (LEVEL 2), CHAIN LINK LID AND ROOF PLAN
PROJECTS\VERIZON\13388
A-2

* iv NOCH TO ANTENNAS G1-G4 AZIMUTH 300' 20 Ś. ANTENNAS À1-A4 AZIMUTH 60° 240 20 俞 Ż 1015. 3/3 -18 2'--4" 2'-4" 2'-4* í. 7'~0* 5:10 12. \$ ANTENNAS 81--B4 AZIMUTH 180







ANTENNA PLAN NOTES:

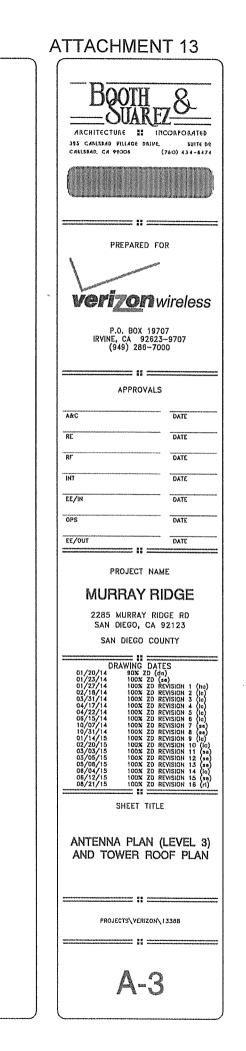
- PROPOSED VERIZON WIRELESS PANEL ANTENNAS PIPE MOUNTED BEHIND RF TRANSPARENT SCREENS, (TYP.)
- PROPOSED RAYCAP DC SURGE PROTECTION UNITS UNISTRUT MOUNTED TO STEEL PIPE COLUMN (TYPICAL OF 3)
- PROPOSED COAX CABLE TRAY MOUNTED ON WALL
- PROPOSED COAX CABLE SHROUD
- PROPOSED STACKED PAIR VERIZON WIRELESS RRU MODULES MOUNTED BEHIND ANTENNA ON MOUNTING PIPE (TYPICAL 4 RRU MODULES PER SECTOR)
- PROPOSED STACKED PAIR VERIZON WIRELESS RRU'S MOUNTED BEHIND ANTENNA ON MOUNTING PIPE (TYPICAL 2 RRU'S PER SECTOR)
- > PROPOSED COAX CABLE TRAY MOUNTED ON PVC SLEEPERS
- (8) PROPOSED UNISTRUT
- PROPOSED 4" x 4" x 1/4" FIBERGLASS TUBE (TYPICAL) PROPOSED 7'-8' HIGH RF TRANSPARENT SCREENS. RF TRANSPARENT SCREENS SHALL BE DETAILED, TEXTURED AND PAINTED TO MATCH PROPOSED STUCCO FINISH.

- PROPOSED WOOD STUD WALL
- PROPOSED STEEL ACCESS HATCH
- PROPOSED STEEL ACCESS LADDER BELOW
 (SHOWN DASHED)
- PROPOSED STEEL COLUMN (TYPICAL OF 4)

N

- DROPOSED WATERPROOF DECK
- PROPOSED FLOOR DRAIN (TYPICAL OF 2)
- PROPOSED EQUIPMENT TOWER OUTLINE BELOW (SHOW DASHED) Ð
- DROPOSED TAPERED WALL OUTLINE
- PROPOSED ARCHITECTURAL CROSS (TYP.)
- PROPOSED DECORATIVE ARCHITECTURAL FOAM (SHOWN HATCHED)(TYPICAL)

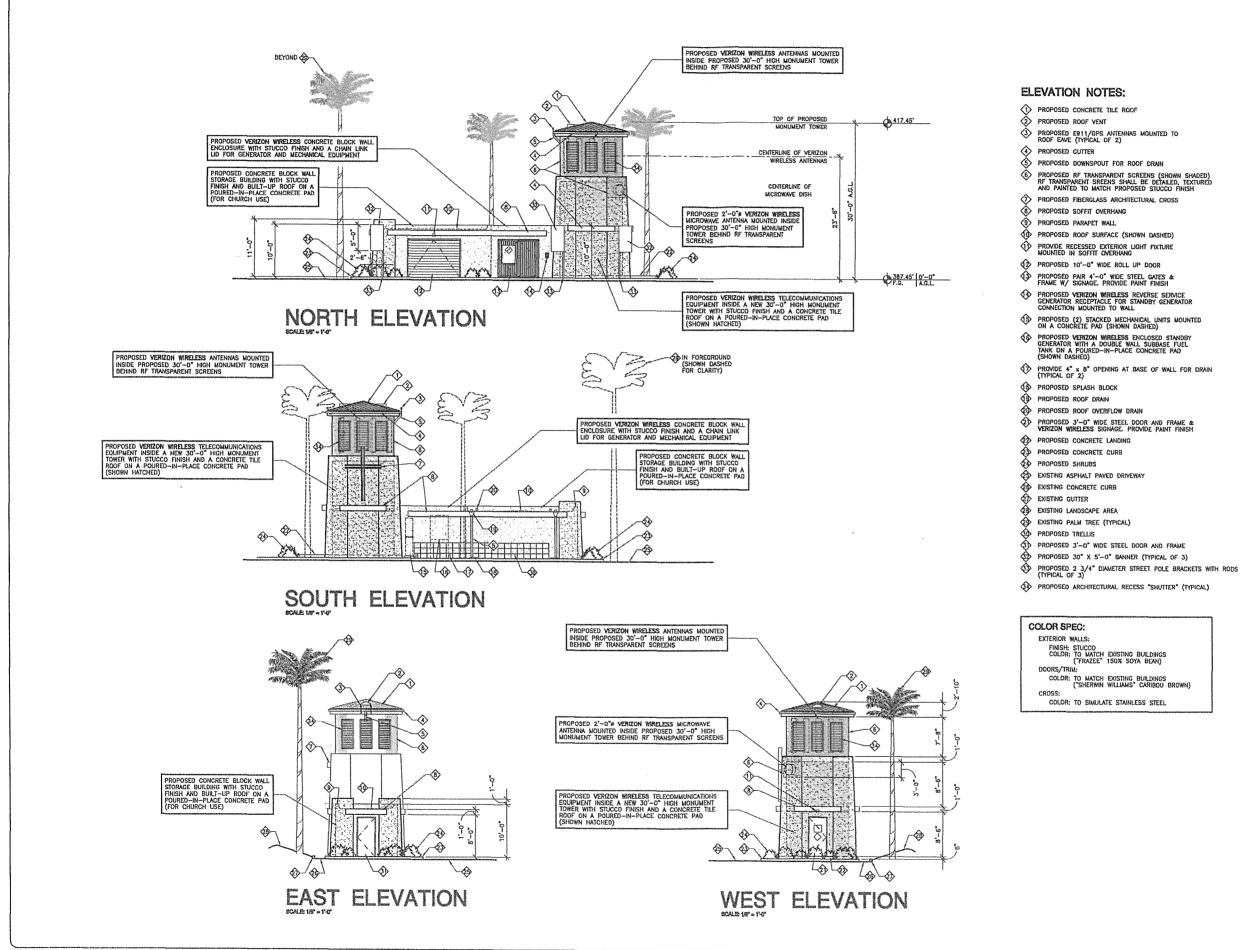
[••••••••		NTENN	A AND COAXIAL CABLE SCH	IEDULE	*****		
SECTOR ANTENNA	DIRECTION	AZIMUTH	DOWNTILT	SKEW ANGLE	SIZE	OF CABLES	COAX, CABLE LENCTH (+ / - 5')	LENCTH	COAX SIZE
ALPHA1 ALPHA2 ALPHA3 ALPHA4	NORTHEAST	60,	o,	N/A	72.0° L x 11.9° W x 7.1° D 72.0° L x 11.9° W x 7.1° D	4 COAX, 4 HYBRID + RET CABLES	5Q'-O"	6'0"	7/8*
BETA1 BETA2 BETA3 BETA4	SOUTH	180	0'	N/A	72.0° L x 11.9° W x 7.1° D 72.0° L x 11.9° W x 7.1° D	4 COAX, 4 HYBRID + RET CABLES	40'-0*	6'~0"	7/8*
саниа1 Самиа2 Самиа3 Самиа3	NORTHWEST	300'	o	N/A	72.0° L x 11.9° ¥ x 7.1° D 72.0° L x 11.9° ¥ x 7.1° D	4 COAX, 4 HYBRID + RET CABLES	50'-0"	6'0 "	7/8*
MICROV	VAVE DISH	T.B.D.		-	2"-0" DRAWETER	1	10'-0"		1 1/4"

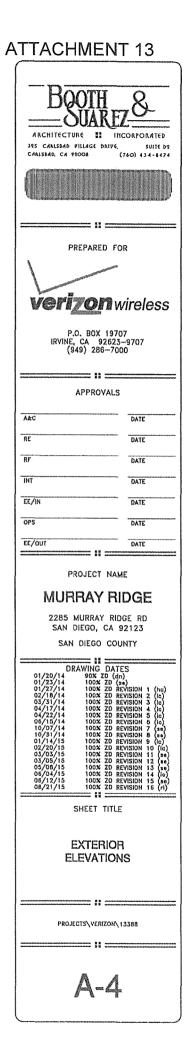


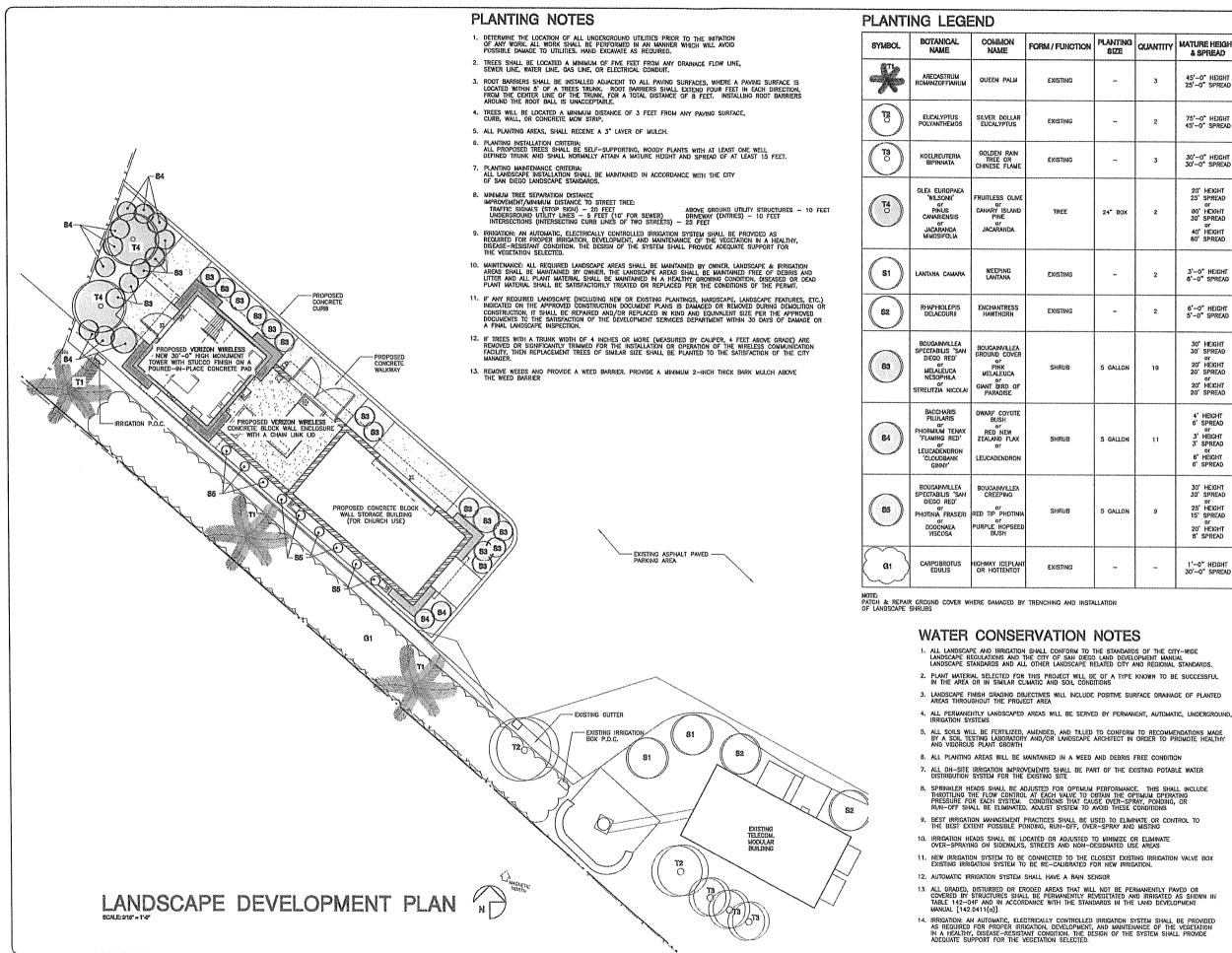
PROPOSED DOWNSPOUT - PROPOSED E911/GPS ANTENNAS MOUNTED TO ROOF EAVE (TYPICAL OF 2)

- PROPOSED ROOF VENT

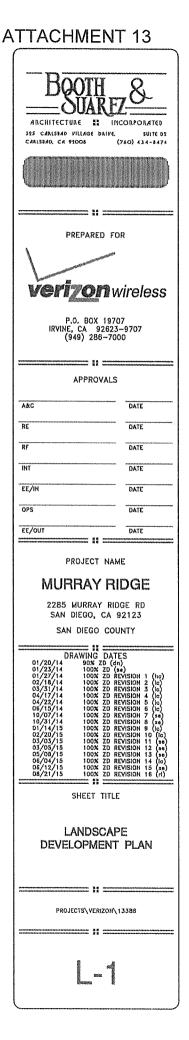
417.45' T.D.B.

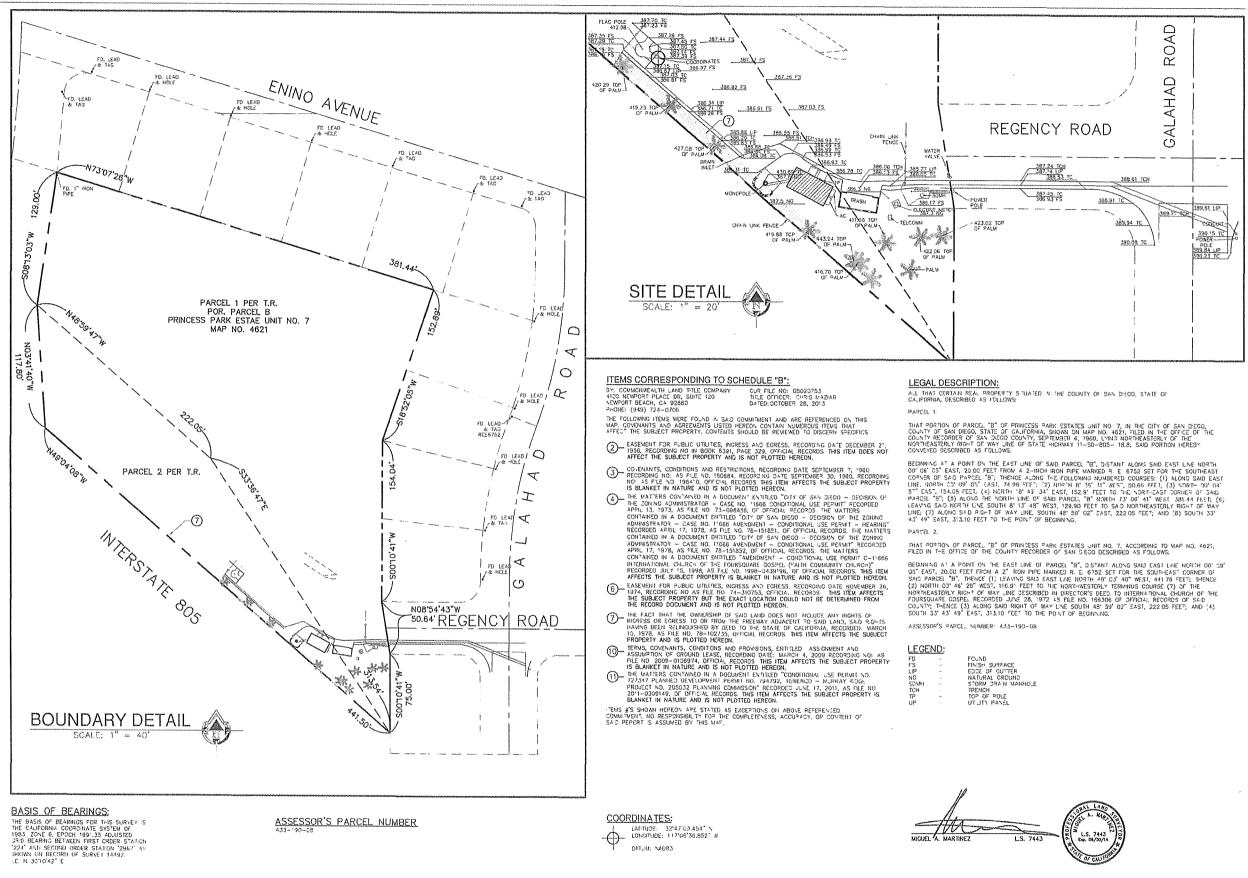






ANTING 8IZE	QUANTITY	MATURE HEIGHT
-	3	45'0" HEIGHT 25'0" SPREAD
-	2	75'0" Height 45'0" Spread
-	3	30'0" HEIGHT 30'0" SPREAD
24° BOX	2	20' HEIGHT 25' SPREAD or 80' HEIGHT 30' SPREAD or 40' HEIGHT 60' SPREAD
	2	3'0" HEIGHT 8'0" SPREAD
-	2	6'0" HEIGHT 5'0" SPREAD
GALLON	19	30' HEIGHT 30' SPREAD of 20' HEIGHT 20' SPREAD of 20' HEIGHT 20' SPREAD
GALLON	11	4' HEIGHT 6' SPREAD of 3' HEIGHT 3' SPREAD of 6' HEIGHT 6' SPREAD
GALLON	9	30' HEIGHT 30' SPREAD or 25' HEIGHT 15' SPREAD or 20' HEIGHT 8' SPREAD
•••	74	1'0" Height 30'0" Spread





DATUM STATEMENT: NOVO 29 ELEVESTICS DATE OF SURVEY:

TTACHMENT 13
BOOTH 8_ ARCHITECTURE IN PLANNING
WILLEN P. BOOTH AUCHIKCT. BODERS (SANK) AUCHITCT DO BOG ASSI CANSIED CA STOLE (1960) ()//32/4
PREPARED FOR
Verizonwireless
P.O. BOX 19707 IRVINE, CA 92623-9707 (949) 222-7000
CONSULTANT
JRN CIVIL ENGINEERS 232 AVENIDA FABRICANTE, SUITE 107 SAN CLEMENTE, CA 92672 (949) 248-4685
PROJECT NAME
MURRAY RIDGE
2285 MURRAY RIDGE ROAD SAN DIEGO, CA 92123
DRAWING DATES
SHEET TITLE
TOPOGRAPHIC SURVEY
1
C 1