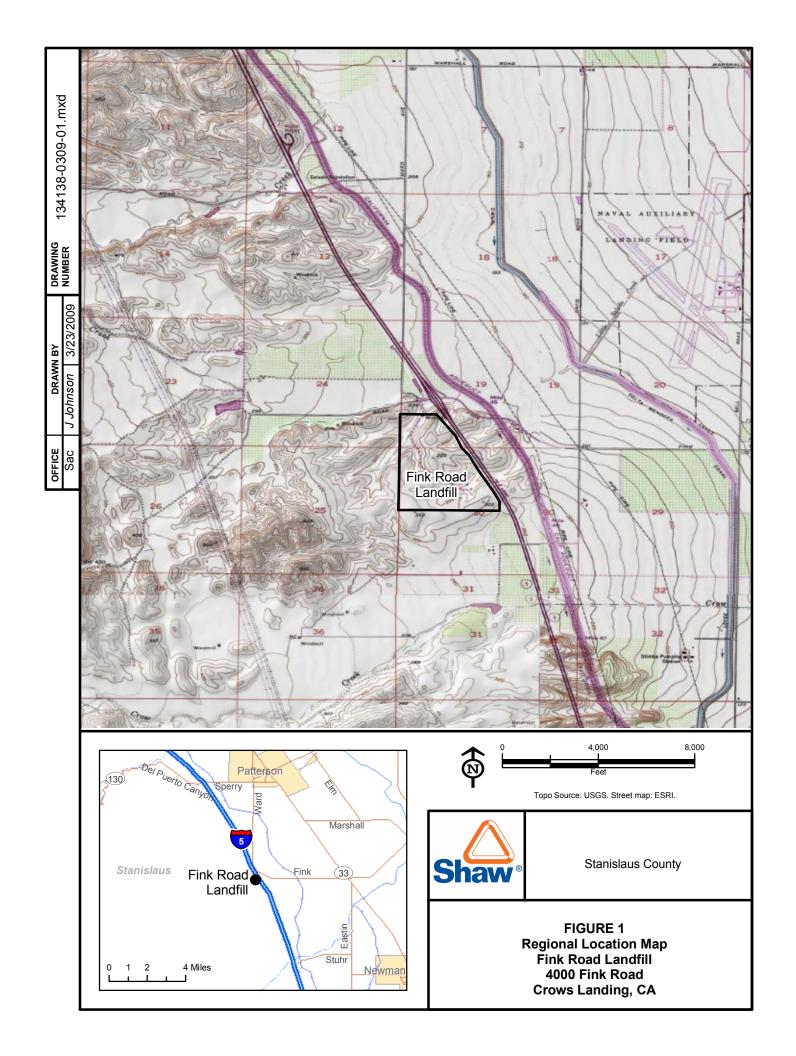
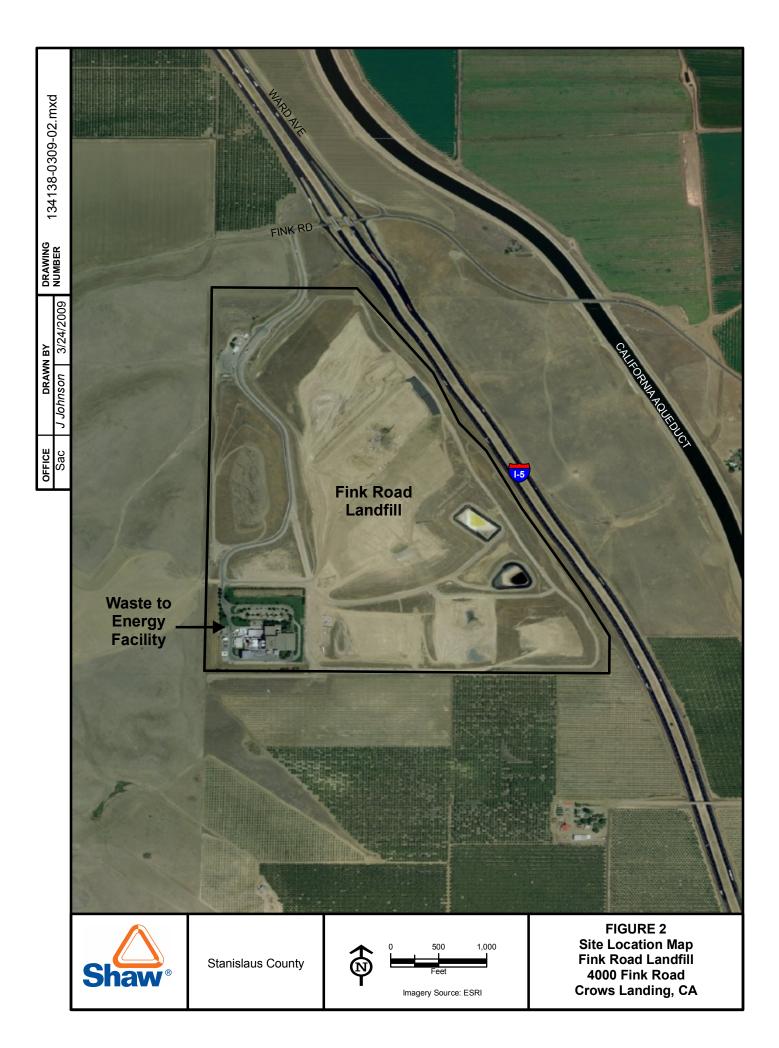
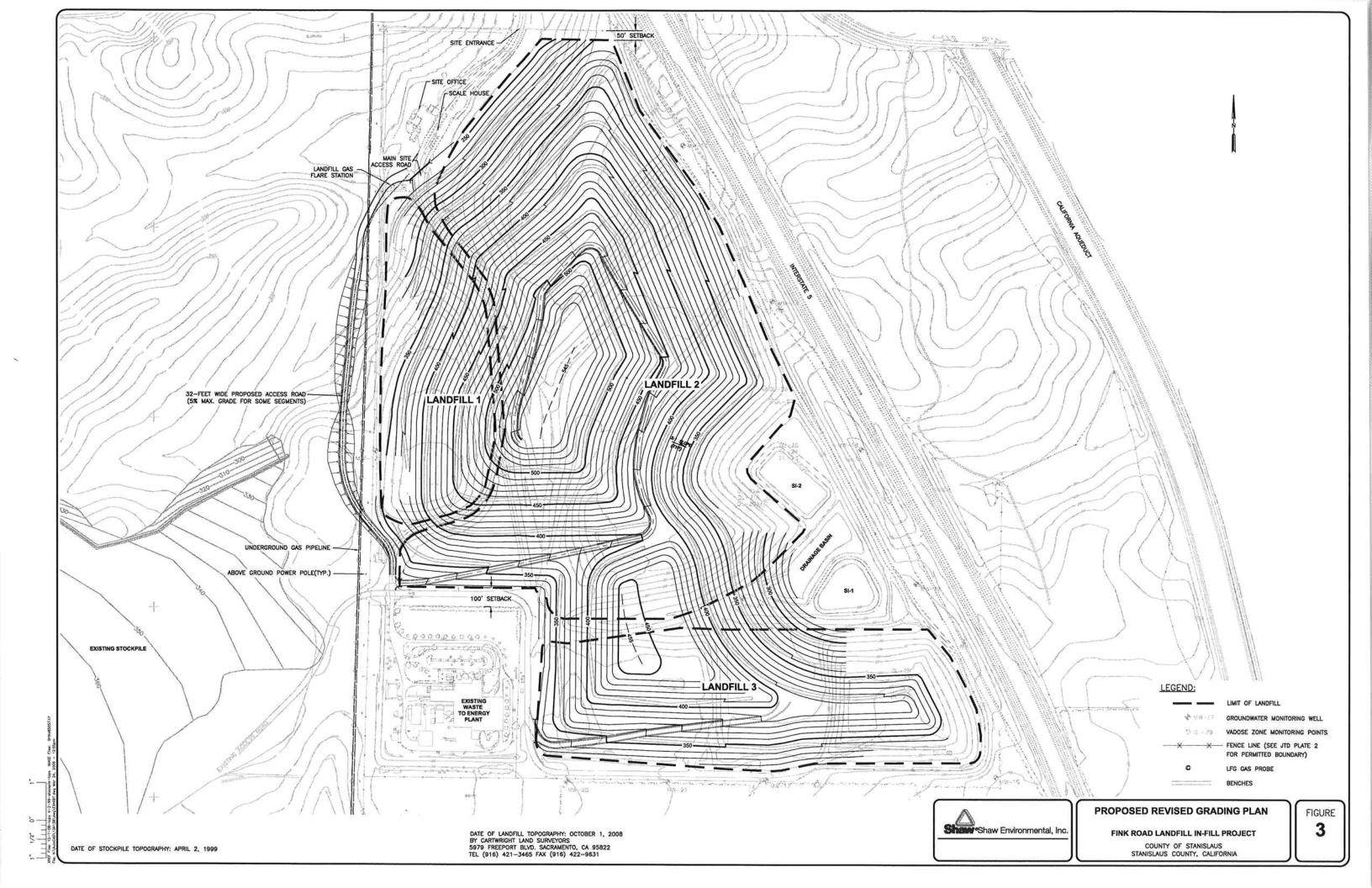
Figures







Attachment 1 Site Photographs



Photographic Documentation

Prepared by: Shaw

Location: Fink Road Landfill **Photographer:** Jody Rhoades **Photograph Date:** April 16, 2009

Photograph No. 1

View looking south from the site office along the main access road to the landfill.



Photograph No. 2

View looking south from the northwest corner of the landfill property. Landfill 1 is located on the right side of the picture and landfill 2 is located on the left side of the picture. The main access road can be seen running between Landfills1 and 2.





Photographic Documentation

Prepared by: Shaw

Location: Fink Road Landfill Photographer: Jody Rhoades Photograph Date: April 16, 2009

Photograph No. 3

View looking southeast from the northwest corner of the landfill property. Landfill 2 is located in the background of the picture.



Photograph No. 4 View of area located between landfills 2 and 3 that is proposed for fill-in.





Photographic Documentation

Prepared by: Shaw

Location: Fink Road Landfill Photographer: Jody Rhoades Photograph Date: April 16, 2009

Photograph No. 5

View of existing basins 1 and 2 looking north from landfill 3



Photograph No. 6 View of the proposed fill-in area between landfills 2 and 3.



Attachment 2 California Natural Diversity Database (CNDDB)

Special Status Plant and Animal Species Inventory

tricolored blackbird Status		Element Ranks ————————————————————————————————————	ent Code: ABPBXB0020 Other Lists
Federal: None State: None	Glo	bal: G2G3 ate: S2	CDFG Status: SC
Habitat Associations General: HIGHLY COLONIAL	SPECIES, MOST NUMBEROUS IN CEN		
Micro: REQUIRES OPEN	WATER, PROTECTED NESTING SUBST	RATE, & FORAGING AREA WITH INSE	CT PREY WITHIN A FEW KM OF THE COLONY.
Micro: REQUIRES OPEN Occurrence No. 79	WATER, PROTECTED NESTING SUBST Map Index: 11848	RATE, & FORAGING AREA WITH INSE	CT PREY WITHIN A FEW KM OF THE COLONY. — Dates Last Seen —

Trend: Unknown Quad Summary: Patterson (3712142/424B)

County Summary: Stanislaus

Lat/Long: 37.46244º / -121.17843º Township: 05S UTM: Zone-10 N4147732 E661096 Range:

Radius: 2/5 mile Mapping PrecisionNON-SPECIFIC Section: 34 Qtr: XX

Meridian: Elevation: 200 ft Symbol Type:POINT

Location: PATTERSON EXIT ON I-5, APPROX TWO MI W OF PATTERSON.

General: COLONY OF 1200 TO 1500 OBSERVED NESTING IN CATTAILS; FLEDGING STAGE OF NESTING.

Owner/Manager: UNKNOWN

Occurrence No. 80 Map Index: 11898 EO Index: 24741 **Dates Last Seen** Element: 1971-04-28 Occ Rank: Unknown Site: 1971-04-28 Origin: Natural/Native occurrence

Presence: Presumed Extant Record Last Updated: 2000-07-11 Trend: Unknown

Quad Summary: Patterson (3712142/424B)

County Summary: Stanislaus

Lat/Long: 37.42853º / -121.15326º Township: 06S UTM: Zone-10 N4144013 E663396 Range: 07E

Radius: 2/5 mile Mapping PrecisionNON-SPECIFIC Section: 12 Qtr: XX Elevation: 200 ft Symbol Type:POINT Meridian: M

Location: TWO MILES SOUTH OF PATTERSON EXIT ON I-5, ABOUT TWO MILES SW OF PATTERSON.

Location Detail: COLONY SIZE ~1 ACRE.

Ecological: HABITAT CONSISTS OF A TULE-LINED DRAINAGE DITCH ALONG FREEWAY IN NONIRRIGATED GRASSLAND. WATER 1-2 FEET DEEP.

General: COLONY OF 1250 OBSERVED NESTING IN CATTAIL/TULE HABITAT; INCUBATION STAGE OF NESTING.

Owner/Manager: UNKNOWN

Record Last Updated: 2000-07-11

urrowing owl	_		ode: ABNSB10010 Other Lists
Federal: None	S	NDDB Element Ranks Global: G4	CDFG Status: SC
State: None		State: S2	CDFG Status. 30
Habitat Ass	politions	014101 02	
		ANDS, DESERTS & SCRUBLANDS CHARACTERIZED BY L	OW-GROWING VEGETATION
		ON BURROWING MAMMALS, MOST NOTABLY, THE CALIF	
Occurrence No.	144 Map Index : 22887	7 EO Index: 19492	— Dates Last Seen —
Occ Rank:	•		Element: 1991-10-17
Origin:	Natural/Native occurrence		Site: 1991-10-17
	Presumed Extant		
Trend:	Unknown		Record Last Updated: 1993-03-24
Quad Summary:	Patterson (3712142/424B)		
County Summary:	Stanislaus		
Lat/Long:	37.47769º / -121.21112º		Township: 05S
UTM:	Zone-10 N4149369 E658172		Range: 07E
Radius:	2/5 mile	Mapping PrecisionNON-SPECIFIC	Section: 28 Qtr: NW
Elevation:	300 ft	Symbol Type:POINT	Meridian: M
Location:	DEL PUERTO CANYON ROAD, 0.75 I	MILE WEST OF I-5, 4 MILES WEST OF PATTERSON.	
Ecological:	HABITAT CONSISTS OF GRASSLAN	D WITH ROLLING HILLS (RANGELAND).	
General:	ONE INDIVIDUAL OBSERVED STAND	DING AT BURROW ENTRANCE.	
Owner/Manager:	UNKNOWN		
Occurrence No.	588 Map Index: 51393	B EO Index: 51393	— Dates Last Seen ——
Occ Rank:	None		Element: 2003-04-28
-	Natural/Native occurrence		Site : 2003-04-28
	Possibly Extirpated Unknown		Record Last Updated: 2003-05-27
	Ulikilowii		
Trena:			
	Patterson (3712142/424B)		
	,		
Quad Summary: County Summary:	,		Township: 05S
Quad Summary: County Summary: Lat/Long:	Stanislaus		Township: 05S Range: 07E
Quad Summary: County Summary: Lat/Long: UTM:	Stanislaus 37.46774º / -121.14878º	Mapping PrecisionSPECIFIC	•
Quad Summary: County Summary: Lat/Long: UTM:	Stanislaus 37.46774° / -121.14878° Zone-10 N4148371 E663707 80 meters	Mapping PrecisionSPECIFIC Symbol Type:POINT	Range: 07E
Quad Summary: County Summary: Lat/Long: UTM: Radius: Elevation:	Stanislaus 37.46774º / -121.14878º Zone-10 N4148371 E663707 80 meters 115 ft	•	Range: 07E Section: 25 Qtr: SE

General: MALE OBSERVED DELIVERING FOOD TO FEMALE AT BURROW ON 28 APR 2003.

Owner/Manager: PVT

Natural Diversity Database Fink Road Landfill In-Fill Project CNDDB Report Full Condensed Rpt

epharizonia plumosa		
big tarplant		Element Code: PDAST1C011
Status —	NDDB Element Ranks	Other Lists
Federal: None	Global: G1	CNPS List: 1B.1
State: None	State: S1.1	
Habitat Associations		
General: VALLEY AND FOOTHILL GRASSI	LAND.	
Micro: DDV IIII I C 8 DI AINC IN ANNUIAI	CDACCLAND CLAV TO CLAV LOAM COILC, LICHALL V ON	N CLODEC AND OFTEN IN DUDNED ADEAC. 45 455M

Dates Last Seen Occurrence No. 37 Map Index: 51039 EO Index: 51039 Element: 2000-10-20 Occ Rank: Poor

Origin: Natural/Native occurrence Site: 2000-10-20 Presence: Presumed Extant

Record Last Updated: 2006-11-17 Trend: Unknown

Quad Summary: Patterson (3712142/424B)

County Summary: Stanislaus

Lat/Long: 37.47698º / -121.20711º Township: 05S UTM: Zone-10 N4149296 E658529 Range: 07E

Area: Mapping PrecisionNON-SPECIFIC Section: 28 Qtr: \W

Elevation: 300 ft Symbol Type:POLYGON Meridian: M

Location: LOWER PART OF DEL PUERTO CANYON.

Location Detail: SITE MAPPED FROM T-R-S PROVIDED IN NE 1/4 OF NW 1/4 OF SECTION 28.

Ecological: NON-NATIVE ANNUAL GRASSLAND, COMPRISED OF 60% HOLOCARPHA HEERMANNII, 15% XANTHIUM STRUMARIUM, 10% HORDEUM MURINUM SSP. LEPORINUM, 10% BRASSICA SP., 5% EREMOCARPUS SETIGERUS. ~5' FROM EPHEMERAL DRAINAGE CHANNEL.

Threat: CATTLE GRAZING, PIPELINE RUNS THRU SITE, REPAIRS NEEDED. SEED COLLECTED.

General: 2 INDIVIDUALS OBSERVED IN 2000. SITE WILL BE RESEEDED IN 2001.

Owner/Manager: PVT

Occurrence No. 50 Map Index: 67023 EO Index: 67174 Dates Last Seen

Element: 2003-10-14 Occ Rank: Fair Site: 2003-10-14 Origin: Natural/Native occurrence Presence: Presumed Extant

Record Last Updated: 2006-11-09 Trend: Unknown

Quad Summary: Patterson (3712142/424B)

County Summary: Stanislaus

Lat/Long: 37.47789º / -121.21893º Township: 05S UTM: Zone-10 N4149378 E657481 Range: 07E

Radius: 80 meters Mapping PrecisionSPECIFIC Section: 29 Qtr: NE Elevation: 245 ft Symbol Type:POINT Meridian: M

Location: LOWER DEL PLIERTO CANYON 1 AIR MILE SW OF I-5.

Location Detail: 0.3 AIR MILES SE OF DEL PUERTO FIRE CONTROL STATION, ON BOTH SIDES OF DEL PUERTO ROAD.

Ecological: DEEPLY CRACKED CLAY SOILS IN ANNUAL GRASSLAND WITH LOLIUM MULTIFLORUM, HORDEUM GUSSONEANUM SSP. GUSSONEANUM,

BROMUS HORDEACEUS, EREMOCARPUS SETIGERUS, HOLOCARPHA SP

Threat: ROAD MAINTENANCE. General: 17 PLANTS OBSERVED IN 2003.

Owner/Manager: STA COUNTY, PVT

EO Index: 67175 - Dates Last Seen Occurrence No. 51 Map Index: 67024 Element: 2003-10-14 Occ Rank: Good

Site: 2003-10-14 Origin: Natural/Native occurrence Presence: Presumed Extant

Record Last Updated: 2006-11-09 Trend: Unknown

Quad Summary: Patterson (3712142/424B)

County Summary: Stanislaus

Lat/Long: 37.47503º / -121.22987º Township: 05S UTM: Zone-10 N4149043 E656520 Range: 07E

Mapping PrecisionSPECIFIC Area: 5.0 acres Section: 29 Qtr: NW Meridian: M Flevation: 310 ft Symbol Type:POLYGON

Location: LOWER DEL PUERTO CANYON, 1.5 AIR MILE SW OF I-5.

Location Detail: 0.3 AIR MILE SW OF DEL PUERTO FIRE CONTROL STATION, ON BOTH SIDES OF DEL PUERTO ROAD.

Ecological: N-FACING SLOPE ON CLAY SOILS. ANNUAL GRASSLAND WITH CARDUUS PYCNOCEPHALUS, LAGOPHYLLA RAMOSISSIMA, HORDEUM MURINUM, HIRSCHFELDIA INCANA, GRINDELIA CAMPORUM

Threat: ROAD MAINTENANCE; PLANTS ON ROAD CUT SUBJECT TO EROSION.

General: 300 PLANTS OBSERVED IN 2003. PRESTON STATES, "THIS IS A LARGE, NATURAL POPULATION THAT IS MORE LIKELY TO BE THE SOURCE FOR

THE ORIGINAL COLLECTIONS FROM DEL PUERTO CANYON.

Owner/Manager: STA COUNTY, PVT

California Department of Fish and Game Natural Diversity Database Fink Road Landfill In-Fill Project CNDDB Report Full Condensed Rpt

Blepharizonia plumosa		
big tarplant		Element Code: PDAST1C011
Status	NDDB Element Ranks	Other Lists
Federal: None	Global: G1	CNPS List: 1B.1
State: None	State: S1.1	
Habitat Associations		
General: VALLEY AND FOOTHILL GRASS	SLAND.	
Micro: DRY HILLS & PLAINS IN ANNUA	AL GRASSLAND. CLAY TO CLAY-LOAM SOILS; USUALLY O	N SLOPES AND OFTEN IN BURNED AREAS. 15-455M.

ound-leaved filaree			ement Code: PDGER01070	
Status —		NDDB Element Ranks	Other Lists	
Federal: None State: None		Global: G3 State: S3.1	CNPS List: 1B.1	
		State. 55.1		
Habitat Associations				
	DLAND, VALLEY AND FOOTH	ILL GRASSLAND.		
Micro: CLAY SOILS. 15-12	00M.			
Occurrence No. 36	Map Index: 45760	EO Index : 45760	Dates La	ast Seen -
Occ Rank: Unknown			Element:	1940-03-31
Origin: Natural/Nat	ive occurrence		Site:	1940-03-31
Presence: Presumed	Extant			
Trend: Unknown			Record Last Updated	l: 2001-09-04
Quad Summary: Patterson (3712142/424B)			
County Summary: Stanislaus				
Lat/Long: 37.46462°	/ -121.17014 ^o		Township: 05S	
UTM: Zone-10 N	4147988 E661824		Range: 07E	
Radius: 1 mile		Mapping PrecisionNON-SPECIF		Qtr: XX
Elevation:		Symbol Type:POINT	Meridian: M	
Location: 2 MILES W	EST OF PATTERSON.			
Location Details EVACT LO	CATION LINKNOWN MADDED	BY CNDDB 2 MILES WEST OF PATTERSON	ALONG SPERRY AVE	

ulanthus coulteri var. lemmonii		
Lemmon's jewelflower		Element Code: PDBRA0M0E0
Status —	NDDB Element Ranks	Other Lists
Federal: None	Global: G4T2	CNPS List: 1B.2
State: None	State: S2.2	
Habitat Associations		
General: PINYON-JUNIPER WOODLAND,	VALLEY AND FOOTHILL GRASSLAND.	
Micro: 80-1220M.		

Occurrence No. 33 Map Index: 11768 EO Index: 53732 — Dates Last Seen —

 Occ Rank:
 Unknown
 Element:
 1938-03-18

 Origin:
 Natural/Native occurrence
 Site:
 1938-03-18

 Presence:
 Presumed Extant
 1938-03-18

Trend: Unknown Record Last Updated: 2003-12-30

Quad Summary: Patterson (3712142/424B), Westley (3712152/443C)

County Summary: Stanislaus

 Lat/Long:
 37.48687° / -121.21688°
 Township:
 05S

 UTM:
 Zone-10 N4150377 E657644
 Range:
 07E

Radius: 1 mile Mapping PrecisionNON-SPECIFIC Section: 20 Qtr: E

Elevation: 500 ft Symbol Type:POINT Meridian: M

Location: MOUTH OF DEL PUERTO CANYON.

Location Detail: EXACT LOCATION UNKNOWN. MAPPED AS BEST GUESS BY CNDDB, IN THE VICINITY OF THE MOUTH OF DEL PUERTO CANYON AT THE CORRESPONDING ELEVATION PROVIDED BY HOOVER.

General: UNKNOWN NUMBER OF PLANTS SEEN IN 1935 AND 1938. NEEDS FIELDWORK. FERRIS COLLECTION FROM "PUERTO CYN" ATTRIBUTED TO

HIS SITE

Owner/Manager: UNKNOWN

Menke's cuckoo wasp		Elemen	t Code: IIHYM71050	
Status	NDI	OB Element Ranks	— Other Lists —	
Federal: None		Global: G1	CDFG Status:	
State: None		State: S1		
Habitat Associations	s ———			
General:				
Micro:				
Occurrence No. 2	Map Index: 59274	EO Index : 59310	Dates Las	t Seen
Occ Rank: Unknown			Element:	1976-05-22
Origin: Natural/N			Site:	1976-05-22
Presence: Presumed			5	
Trend: Unknown			Record Last Updated:	2007-07-25
Quad Summary: Patterson	(3712142/424B), Mt. Boardman (37121	44/425B), Copper Mtn. (3712143/425A)		
County Summary: Stanislau	S			
Lat/Long: 37.43840	o' / -121.31991°		Township: 06S	
UTM: Zone-10	N4144832 E648630		Range: 06E	
Area:		Mapping PrecisionNON-SPECIFIC	Section: 04	Qtr: XX
Elevation: 1,450 ft		Symbol Type:POLYGON	Meridian: M	
Location: DEL PUE	RTO CANYON.			
Landian Batalla INION	AN MUEDE IN DEL DITERTO CANVON	(STANISLAUS COUNTY) IT WAS COLLECTE	ED SO ALL OF CANYON WAS MAP	PED

Eremophila alpestris actia California horned lark Status Federal: None State: None	NDDB Element Ranks Global: G5T3Q State: S3	Element Code: ABPAT02011 Other Lists CDFG Status:	
———— Habitat Associations ———— General: COASTAL REGIONS CHIE	FLY FROM SONOMA CO. TO SAN DIEGO CO.	NLSO MAIN PART OF SAN JOAQUIN VALLEY & EAST TO FO	OOTHILLS
· · · · · · · · · · · · · · · · · · ·		DASTAL PLAINS, FALLOW GRAIN FIELDS, ALKALI FLATS.	
Occ Rank: Unknown Origin: Natural/Native occe Presence: Presumed Extant		dex: 18703 — Dates La Element: Site:	1993-04-13 1993-04-13
Trend: Unknown		Record Last Updated:	1996-07-30

Quad Summary: Patterson (3712142/424B)

County Summary: Stanislaus

Lat/Long: 37.38938° / -121.13114° Township: 06S UTM: Zone-10 N4139707 E665439 Range: 08E

Mapping PrecisionSPECIFIC Radius: 80 meters Section: 30 Qtr: NE Elevation: 250 ft Symbol Type:POINT Meridian:

Location: SOUTH OF PATTERSON; BETWEEN CALIFORNIA AQUEDUCT AND HWY 5; 1.1 KM SSE OF HWY 5 X FINK ROAD. Location Detail: MILEPOST 356.4 OF EXISTING NATURAL GAS PIPELINE.

Ecological: NON-NATIVE GRASSLAND.

General: 1 ADULT OBSERVED APPROX. 100 FEET WEST OF PIPELINE.

Owner/Manager: UNKNOWN

diamond-petaled California poppy Status		NDDB Element Ranks	nt Code: PDPAP0A0D0 Other Lists	
Federal: None State: None		Global: G1 State: S1.1	CNPS List: 1B.1	
Habitat Associations General: VALLEY AND FOC	THILL GRASSLAND.			
Micro: ALKALINE, CLAY	SLOPES AND FLATS. 0-	975M.		
Occurrence No. 2	Map Index: 11	768 EO Index : 21509	Dates La	ast Seen ——
Occ Rank: Unknown			Element:	1940-04-13
Origin: Natural/N	ative occurrence		Site:	1980-XX-XX
Presence: Presumed Trend: Unknown	l Extant		Record Last Updated	: 1989-08-11
Quad Summary: Patterson	(3712142/424B), Westley	(3712152/443C)		
County Summary: Stanislau	3			
Lat/Long: 37.48687	º / -121.21688º		Township: 05S	
	N4150377 E657644		Range: 07E	
Radius: 1 mile		Mapping PrecisionNON-SPECIFIC	Section: 20	Qtr: ∃
Elevation: 500 ft		Symbol Type:POINT	Meridian: M	
Location: HILL N.O.	F MOUTH OF DEL PUER	TO CANYON		

·	N TERRAIN, EITHER LEVEL OR H	DDB Element Ranks Global: G5 State: S3	ent Code: ABNKD06090 Other Lists CDFG Status:	
State: None Habitat Associations — eneral: INHABITS DRY, OPEN	I TERRAIN. EITHER LEVEL OR I	State: S3	CDFG Status:	
— Habitat Associations — eneral: INHABITS DRY, OPEN	I TERRAIN. EITHER LEVEL OR H			
eneral: INHABITS DRY, OPEN	I TERRAIN. EITHER LEVEL OR F			
·	I TERRAIN, EITHER LEVEL OR H			
Micro: PREEDING SITES LO	, :=::==:== +:::	HLLY.		
MICIO. BREEDING SITES LO	CATED ON CLIFFS. FORAGES F	FAR AFIELD, EVEN TO MARSHLANDS AND O	OCEAN SHORES.	
Occurrence No. 446	Map Index: 24870	EO Index: 6505	Dates Las	st Seen ———
Occ Rank: Excellent			Element:	1993-04-20
- C			Site:	1993-04-20
	tant		Record Last Undated:	2008-07-25
riena. Onknown				
Quad Summary: Patterson (37	12142/424B)			
ounty Summary: Stanislaus				
Lat/Long:			Township:	
UTM:			Range:	
			***************************************	Qtr:
Q	Occ Rank: Excellent Origin: Natural/Native Presence: Presumed Ex Trend: Unknown uad Summary: Patterson (37 unty Summary: Stanislaus Lat/Long: UTM: Radius: Elevation:	Occ Rank: Excellent Origin: Natural/Native occurrence Presence: Presumed Extant Trend: Unknown uuad Summary: Patterson (3712142/424B) unty Summary: Stanislaus Lat/Long: UTM: Radius: Elevation:	Occ Rank: Excellent Origin: Natural/Native occurrence Presence: Presumed Extant Trend: Unknown und Summary: Patterson (3712142/424B) unty Summary: Stanislaus Lat/Long: UTM: Radius: Mapping Precision:	Occ Rank: Excellent Element: Origin: Natural/Native occurrence Site: Presence: Presumed Extant Record Last Updated: Trend: Unknown Record Last Updated: uad Summary: Patterson (3712142/424B) unty Summary: Stanislaus Lat/Long: Township: UTM: Range: Radius: Mapping Precision: Section: Elevation: Symbol Type: Meridian:

loggerhead shrike		Elemen	t Code: ABPBR01030	
Status	NDDB EI	ement Ranks	Other Lists	
Federal: None	Globa	l: G4	CDFG Statu	s: SC
State: None	State	: S4		
Habitat Associations				
General: BROKEN WOODLANDS, SAV	ANNAH, PINYON-JUNIPER, JOS	SHUA TREE, & RIPARIAN WOODLANDS	, DESERT OASES, SCR	JB & WASHES.
Micro: PREFERS OPEN COUNTRY I	FOR HUNTING, WITH PERCHES	FOR SCANNING, AND FAIRLY DENSE	SHRUBS AND BRUSH F	OR NESTING.
Occurrence No. 15 M	ap Index: 66732	EO Index: 66880	_	Dates Last Seen ———
Occ Rank: Excellent			E	lement: 2002-05-01
Origin: Natural/Native occurr	ence			Site: 2002-05-01
Presence: Presumed Extant				
Trend: Unknown			Record Last	Updated: 2006-10-16
Quad Summary: Patterson (3712142/4	124B)			
County Summary: Stanislaus				
Lat/Long: 37.46914º / -121.173	910		Township:	05S
UTM: Zone-10 N4148484 E	E661481		Range:	07E
Radius: 80 meters		Mapping PrecisionSPECIFIC	Section:	26 Qtr : SW
Radius: 80 meters		Symbol Type:POINT	Meridian:	

Location Detail: MAPPED ACCORDING TO UTM COORDINATES GIVEN. NEST IN TUMBLEWEEDS PILED UP AGAINST FENCE.

Ecological: RUDERAL HABITAT TO WEST, AGRICULTURE EAST OF CANAL. **General:** NEST SITE. 2 ADULTS AND 5 EGGS OBSERVED ON 1 MAY 2002.

Owner/Manager: UNKNOWN

Owner/Manager: UNKNOWN

oary bat			ode: AMACC05030		
Status		DB Element Ranks	Other Lists —		
Federal: None		Global: G5	CDFG Status:		
State: None		State: S4?			
——— Habitat Associations —					
General: PREFERS OPEN HAB	BITATS OR HABITAT MOSAICS, WI	TH ACCESS TO TREES FOR COVER & OPEN A	REAS OR HABITAT ED	GES FC	R FEEDING.
Micro: ROOSTS IN DENSE F	OLIAGE OF MEDIUM TO LARGE T	REES. FEEDS PRIMARILY ON MOTHS. REQUIR	RES WATER.		
Occurrence No. 126	Map Index: 59274	EO Index: 68889			st Seen ——
Occ Rank: Unknown					XXXX-XX-XX
Origin: Natural/Native				Site:	XXXX-XX-XX
Presence: Presumed Ex Trend: Unknown	tant		Record Last Up	dated:	2007-07-25
Trend. Officiowit					
Quad Summary: Patterson (37	712142/424B), Mt. Boardman (37121	44/425B), Copper Mtn. (3712143/425A)			
County Summary: Stanislaus					
Lat/Long: 37.43840°/-	121.31991°		Township: 06	SS	
UTM: Zone-10 N41	44832 E648630		Range: 06	SE.	
Area:		Mapping PrecisionNON-SPECIFIC	Section: 04	1	Qtr: XX
Elevation: 1,450 ft		Symbol Type:POLYGON	Meridian: M		

General: MSU MR.32511-32512, 32577-32578 COLLECTED BY DONALD O. STRANEY ON UNKNOWN DATE.

an Joaquin whipsnake	Element Code: ARADB21021				
Status —	· · ·	DB Element Ranks	Other Lists		
Federal: None State: None	Global: G5T2T3 State: S2?		CDFG Status: SC		
Habitat Associations		State: 02.			
	VITH LITTLE OR NO TREE CO	VER. FOUND IN VALLEY GRASSLAND & SALTBU	SH SCRUB IN THE	SAN JOAC	IIIN VALLEY
Micro: NEEDS MAMMAL BURR			on concestiving	07114 00710	CONT VALLE 1.
Occurrence No. 23	Map Index: 42220		st Seen		
Occ Rank: Good			1	Element:	1998-07-29
Origin: Natural/Native of	ccurrence			Site:	1998-07-29
Presence: Presumed Extar	nt				
Trend: Unknown			Record Last	Updated:	2000-01-20
Quad Summary: Patterson (3712	142/424B)				
County Summary: Stanislaus					
Lat/Long: 37.46316º / -121.18364º			Township:	05S	
UTM: Zone-10 N4147803 E660634			Range:	07E	
Area:		Mapping PrecisionNON-SPECIFIC	Section:	34	Qtr: NE
Elevation: 280 ft		Symbol Type:POLYGON	Meridian:	М	
Location: DEL PUERTO (ANYON ROAD, 0.25 MILES W	EST OF I-5, WEST OF PATTERSON.			
Ecological: HABITAT SURF	OUNDING ROADWAY CONSIS	STS OF NON-NATIVE GRASSLAND.			
· ·	EATENED BY ROAD IMPROVI				

General: 1 DE
Owner/Manager: PVT

a hammondii western spadefoot			Element Code: AAABF02020		
Federal: None State: None	s ———	NDDB Element Ranks Global: G3 State: S3	Other Lists CDFG Sta	tus: SC	
	SOCIATIONS SPRIMARILY IN GRASSLAND HABITATS, POOLS ARE ESSENTIAL FOR BREEDING		FOOTHILL HARDWOOD WOODLANDS.		
Occurrence No. Occ Rank: Origin:	•	EO Index: 4214			1994-05-10 1994-05-10
Presence:	Presumed Extant Unknown		Record Las	t Updated:	2000-01-12
Quad Summary: County Summary:	Patterson (3712142/424B), Copper Mtn. (37 Stanislaus	(12143/425A)			
	37.39810° / -121.25822° Zone-10 N4140460 E654171 1,100 ft	Mapping PrecisionN0 Symbol Type:P0		07E 19	Qtr: XX
Location Detail: Ecological: Threat:	SALADO CREEK, ON THE WEST SIDE OF TADPOLES OBSERVED IN SEVERAL POO HABITAT CONSISTS OF AN EPHEMERAL WOODLAND. THREATENED BY PROPOSED DEVELOP 2+ ADULTS AND 100+ JUVENILES OBSEI PVT	DLS IN SALADO CREEK AND ADJ CREEK RUNNING THROUGH A N MENT (RESIDENTIAL AND A GOL	ACENT STOCKPONDS IN OAK FLAT V. IIXTURE OF NATIVE AND NON-NATIVE		AND, SCRUB, AND
Occurrence No. Occ Rank: Origin:	175 Map Index : 42146	EO Index: 4214	H6 —		st Seen
Trend:	Unknown Patterson (3712142/424B)		Record Las	t Updated:	2000-01-12
_	37.42947° / -121.23390° Zone-10 N4143980 E656258 1/5 mile	Mapping PrecisionN(Symbol Type:PC		07E 07	Qtr: NE
Ecological: Threat:	NORTH SIDE OF SALADO CREEK, JUST HABITAT CONSISTS OF A STOCKPOND, THREATENED BY A PROPOSED ROAD II 10+ JUVENILES OBSERVED ON 13 MAY PVT	SURROUNDED BY A MIXTURE OF MPROVEMENT PROJECT.		AND, SCRU	B, AND WOODLANI
Presence:	•	EO Index: 4214		Site:	1994-05-15
Quad Summary: County Summary:	Patterson (3712142/424B) Stanislaus				
	37.41712° / -121.18424° Zone-10 N4142694 E660679 200 ft	Mapping PrecisionN0 Symbol Type:P0		07E 15	Qtr: \\W
Location Detail: Ecological:	SALADO CREEK, ABOUT 1.5 MILES WES TADPOLES FOUND IN A POOL, AT THE V HABITAT CONSISTS OF NON-NATIVE GR THREATENED BY A PROPOSED ROAD II	VEST END OF A CHERRY ORCHA ASSLAND, WITH NUMEROUS NA	RD.	VERNAL PO	DOLS.
General: Owner/Manager:	10+ TADPOLES OBSERVED ON 15 MAY	1994.			

Taxidea taxus								
American badger ———— Status —————	NDDB Elei	ment Ranks ————	Iement Code: AMAJF04010					
Federal: None	Global:	G5	CDFG Status: SC					
State: None	State:	S4						
Habitat Associations General: MOST ABUNDANT IN DRIER OPEN STAGES OF MOST SHRUB, FOREST, AND HERBACEOUS HABITATS, WITH FRIABLE SOILS. Micro: NEED SUFFICIENT FOOD, FRIABLE SOILS & OPEN, UNCULTIVATED GROUND. PREY ON BURROWING RODENTS. DIG BURROWS.								
Occurrence No. 71	Map Index: 56586	EO Index: 56602	— Dates Last Seen ———					

Origin: Natural/Native occurrence Site: 1989-04-13

Presence: Presumed Extant

Trend: Unknown Record Last Updated: 2004-09-01

Quad Summary: Patterson (3712142/424B)

County Summary: Stanislaus

 Lat/Long:
 37.40600°/-121.17285°
 Township:
 06S

 UTM:
 Zone-10 N4141479 E661711
 Range:
 07E

Radius: 1/5 mile Mapping PrecisionNON-SPECIFIC Section: 23 Qtr: \text{VW}

Elevation: 400 ft Symbol Type:POINT Meridian: M

 $\textbf{Location:} \ \textit{VICINITY} \ \textit{OF} \ \textit{LITTLE} \ \ \textit{SALADO} \ \ \textit{CREEK} \ \ \textit{AND} \ \ \textit{POWER} \ \ \textit{TRANSMISSION} \ \ \textit{LINES}, 5 \ \ \textit{MILES} \ \ \textit{SSW} \ \ \textit{OF} \ \ \textit{PATTERSON}.$

Ecological: HABITAT CONSISTS OF WALNUT ORCHARD AND ADJACENT RUDERAL GRASSLAND.

Threat: PROPOSED FOR DEVELOPMENT.

General: 1 ADULT OBSERVED ON 2 CONSECUTIVE NOCTURNAL SURVEYS, 12-13 APR 1989.

Owner/Manager: PVT

Fink Road Landfill In-Fill Project CNDDB Report Full Condensed Rpt

Vulpes macrotis mutica San Joaquin kit fox

Element Code: AMAJA03041 Other Lists NDDB Element Ranks

Status Federal: Endangered Global: G4T2T3 **CDFG Status:**

State: Threatened State: S2S3

Habitat Associations General: ANNUAL GRASSLANDS OR GRASSY OPEN STAGES WITH SCATTERED SHRUBBY VEGETATION.

Micro: NEED LOOSE-TEXTURED SANDY SOILS FOR BURROWING, AND SUITABLE PREY BASE.

Dates Last Seen Occurrence No. 80 Map Index: 53784 EO Index: 53784

Element: 1973-10-13 Occ Rank: Unknown Site: 1973-10-13 Origin: Natural/Native occurrence

Presence: Presumed Extant Record Last Updated: 2004-01-05 Trend: Unknown

Quad Summary: Patterson (3712142/424B)

County Summary: Stanislaus

Lat/Long: 37.473640 / -121.207040 Township: 05S

UTM: Zone-10 N4148926 E658542 Range: 07E

Area: Mapping PrecisionNON-SPECIFIC Section: 28 Elevation: 400 ft Symbol Type:POLYGON Meridian: M

Location: NEAR MOUTH OF DEL PUERTO CANYON, ABOUT 3.5 MI WEST, 0.75 MI N OF PATTERSON (FROM THE INTERSECTION OF J17 & WARD AVE).

Location Detail: MAPPED ACCORDING TO T-R-S GIVEN (T5S, R7E, SE 1/4 OF NW 1/4 OF SEC 28), NOT FROM GENERAL DIRECTIONS.

Ecological: ANNUAL GRASSLAND

General: ONE INDIVIDUAL OBSERVED

Owner/Manager: UNKNOWN

EO Index: 62850 Dates Last Seen Occurrence No. 206 Map Index: 62796

Element: 2004-08-23 Occ Rank: Unknown Origin: Natural/Native occurrence Site: 2004-08-23

Presence: Presumed Extant Record Last Updated: 2005-10-06 Trend: Unknown

Quad Summary: Patterson (3712142/424B)

County Summary: Stanislaus

Lat/Long: 37.46819º / -121.185399 Township: 05S UTM: Zone-10 N4148358 E660468 Range: 07E

Mapping PrecisionNON-SPECIFIC Radius: 1/10 mile Qtr: S Section: 27 Elevation: 300 ft Symbol Type:POINT Meridian: M

Location: WEST SHOULDER OF I-5, 3 MILES DIRECTLY WEST OF PATTERSON.

Location Detail: LOCATION MAPPED ACCORDING TO UTM COORDINATES.

Ecological: WEST SIDE INTERSTATE: ANNUAL GRASSLAND W/ RELATIVELY STEEP SOUTHEAST ASPECT & AN ANIMAL PATH LEADING DOWN TO ROADWAY. EAST SIDE INTERSTATE: PATCHY GRASSLAND, ORCHARDS & AQUEDUCT. CURR/SURR LAND USE: INTERSTATE TRAFFIC,

GRAZING, ORCHARD.

Threat: MORTALITY ASSOCIATED WITH VEHICLE STRIKES.

General: 1 ADULT FEMALE FOUND DEAD ALONG ROAD ON 23 AUG 2004. LIKELY KILLED EARLY IN THE MORNING OR NIGHT BEFORE BY VEHICLE STRIKE.

Owner/Manager: UNKNOWN

EO Index: 67410 Dates Last Seen Occurrence No. 548 Map Index: 67248

Element: 1989-04-11 Occ Rank: Poor Site: 1989-04-11 Origin: Natural/Native occurrence Presence: Presumed Extant

Record Last Updated: 2006-11-28 Trend: Unknown

Quad Summary: Patterson (3712142/424B)

County Summary: Stanislaus

Lat/Long: 37.39515º / -121.15118º Township: 06S UTM: Zone-10 N4140314 E663652 Range: 07E

Radius: 80 meters Mapping PrecisionSPECIFIC Section: 24 Qtr: XX Elevation: 300 ft Symbol Type:POINT Meridian: M

Location: 0.75 MI WSW OF I-5/FINK RD INTERCHANGE.

Ecological: WALNUT ORCHARD ADJACENT TO NON-NATIVE GRASSLAND.

Threat: PROPOSED PLANNING COMMUNITY WOULD ELIMINATE ORCHARD AND ADJACENT GRASSLANDS.

General: FORAGING SITE. 1 ADULT OBSERVED DURING NOCTURNAL SUVERY ON 11 APR 1989.

Owner/Manager: PVT

Qtr: VW