FINAL DRAFT

Integrated Natural Resources Management Plan

Volunteer Training Site – Smyrna





Tennessee Army National Guard Nashville, Tennessee

September 2011

Updated and Revised by
Janie J. Becker
Conservation Biologist
Business World Management, Inc.
And
Laura Lecher
Natural Resources Manager
Tennessee Military Department

Originally prepared for and submitted to the Tennessee Military Department, Environmental Office by Kristin M. Snyder PO Box 231213 Anchorage, AK 99523

Volunteer Training Site – Smyrna Integrated Natural Resources Management Plan

Signature Page

This Integrated Natural Resources Management Plan (INRMP) meets the requirements for INRMPs listed in the Sikes Act Improvement Amendments (16 U.S.C. 670a et seq.), AR 200-3, and the "Executive Summary and Scope" within this plan. It has set appropriate and adequate guidelines for conserving and protecting the natural resources of the Volunteer Training Site at Smyrna.

APPROVING OFFICIALS:	DATE:
COL MICHAEL J. BENNETT Chief Environmental Programs Division National Guard Bureau	
MG TERRY M. HASTON The Adjutant General Tennessee National Guard	
COL DARRELL DARNBUSH Deputy Chief of Staff, Operations Tennessee Army National Guard	
LTC GARY B. HERR Training Site Commander Tennessee Army National Guard	
COL STEPHEN B. LONDON Environmental Protection Specialist	

Tennessee Army National Guard

ACRONYMS AND ABBREVIATIONS

AFB Air Force Base

AMSL Above Mean Sea Level AR Army Regulations

ARAP Aquatic Resource Alteration Permit

ARNG Army National Guard
BMP Best Management Practice

CEQ Council for Environmental Quality

CFMO Construction and Facilities Management Office

DA Department of Army
DoD Department of Defense

DoDI Department of Defense Instruction

EA Environmental Analysis

EMS Environmental Management System
ENV Environmental Office (of the TNARNG)

EO Executive Order

EPA Environmental Protection Agency

ESA Endangered Species Act

FMO Facilities Maintenance/Engineering Office (of the TNARNG)

FMP Forest Management Plan FOB Forward Operating Base

FONSI Finding of No Significant Impact
GIS Geographic Information System
GPS Global Positioning System

HQ Headquarters

ICRMP Integrated Cultural Resources Management Plan

IH In-house

INRMP Integrated Natural Resources Management Plan

IPMP Integrated Pest Management Plan

IPP Invasive Pest Plant

IRP Installation Restoration Program
 ISO International Standard Organization
 ITAM Integrated Training Area Management

LCTA Land Condition Trend Analysis (now RTLA)

METL Mission Essential Task List MOA Memorandum of Agreement

MOSQ Military Occupational Skill Qualification

MP Military Police

NCVS North Carolina Vegetation Survey
NEPA National Environmental Policy Act

NGB National Guard Bureau

NGB-ARE National Guard Bureau – Director of Environmental Programs

NGB-ARI National Guard Bureau – Director of Engineering

NGB-ART National Guard Bureau – Director of Operations, Training, and Readiness

NOAA National Oceanic and Atmospheric Administration
NRCS United States Natural Resources Conservation Service

NRHP National Register of Historic Places

O&M Operations and Maintenance POL Petroleum, Oil, and Lubricants

POTO Plans, Operations, and Training Officer (of the TNARNG)

PPK Projectile Point/Knives

REC Record of Environmental Consideration RTE Rare, Threatened, or Endangered Species SAIA Sikes Act Improvement Act of 1997

SAR Species at Risk

SHPO State Historic Preservation Office

SITE Training Site personnel (of the TNARNG)

SJA Staff Judge Advocate

SMZ Streamside Management Zone SOP Standard Operating Procedure

SPCC Spill Prevention, Control, and Countermeasure

STEP Status Tool for Environmental Program SWPPP Storm Water Pollution Prevention Plan

TA Training Area

TAG The Adjutant General

TCA Tennessee Code Annotated

TDEC Tennessee Department of Environment and Conservation

TNANG Tennessee Air National Guard
TNARNG Tennessee Army National Guard

TNC The Nature Conservancy

TNDNH Tennessee Division of natural Heritage
TN-EPPC Tennessee Exotic Pest Plant Council

TVA Tennessee Valley Authority

TWRA Tennessee Wildlife Resources Agency

UAC Urban Assault Course
USAF United States Air Force

USA-CERL United States Army Corps of Engineers Environmental Research Laboratory

USDA United States Department of Agriculture
USDC United States Department of Commerce
USDI United States Department of the Interior
USFWS United States Fish and Wildlife Service

USGS United States Geologic Service
VOC Volatile Organic Compounds
VTS-S Volunteer Training Site—Smyrna
WFMP Wildland Fire Management Plan

EXECUTIVE SUMMARY

This Revised Integrated Natural Resources Management Plan (INRMP), which is required by the Sikes Act, as amended (16 U.S.C. 670a et seq.), has been developed for use by the Tennessee Army National Guard (TNARNG) to provide guidance on the protection of natural resources at the Volunteer Training Site – Smyrna (VTS-S). The original VTS-S INRMP was implemented in 2002. As the natural resources management program developed, it was determined that the original INRMP format was not serviceable. Therefore, a revision of formatting and information was undertaken for this second iteration. Cooperating agencies were contacted 2 June 2006 and informed of the TNARNG intent to revise the INRMP for the VTS-S (Appendix C). At this time, TNARNG requested input from both the United States Fish and Wildlife Service (USFWS) state field office and from the Tennessee Wildlife Resources Agency (TWRA); no objections were raised from either organization toward the prospect of developing a complete revision of the existing INRMP. Therefore, the formal "five year review for operation and effect" was incorporated into the revision process.

The primary purpose of natural resources management at VTS-S is to support the military training mission. The purpose of this INRMP is to ensure that natural resource conservation measures and military activities on mission lands are integrated and consistent with responsible stewardship and environmental compliance. This INRMP was prepared in accordance with the Sikes Act, as amended; Army Regulation (AR) 200-1 – Environmental Protection and Enhancement; and Department of Defense Instruction (DoDI) 4715.3 – Environmental Conservation Program.

The National Environmental Policy Act (NEPA) of 1969 dictates that planners of public actions using federal monies, such as those on military installations, shall consider the environmental impacts and effects of "major federal actions." Section 1508.18 in the Council for Environmental Quality (CEQ) regulations lists the adoption of a formal Integrated Natural Resource Management Plan as a major federal action. The NEPA for this document is being tiered off the Environmental Assessment for the first addition of the VTS-S INRMP. A Record of Environmental Consideration (REC) for this revised plan is located in Appendix A. The Finding of No Significant Impact (FNSI) for the original EA can be found in Appendix B. In addition, in accordance with §670a(2) of the Sikes Act, approval of the INRMP has been noted in writing by the U.S. Fish and Wildlife Service and the Tennessee Wildlife Resources Agency (Appendix C).

The goals of this INRMP are:

- To describe the training site and its physical natural resources
- To describe the military mission, potential effects of the mission on natural resources at the training site, and options for resolving conflicts between the military mission and natural resources management
- To show the status of baseline inventories of natural and cultural resources and monitoring requirements for environmental compliance
- To present goals for the management of the site's natural resources and tasks designed to achieve those goals.
- To recommend revegetation and erosion control techniques to maintain stable soils and ensure high-quality water resources and training opportunities

• To provide management guidelines that will be effective in maintaining and improving the sustainability and biological diversity of terrestrial and wetland ecosystems on the training site, support human needs, emphasize public involvement, partnerships and adaptive management

Benefits to the military mission include improved maneuver lands and better distribution of military activities at VTS-S. This plan will enhance mission realism through more options for training as well as more intensive planning of missions. It will also enhance long-range planning efforts at VTS-S. Benefits to the environment include reduced soil erosion and vegetation loss, improvement of water-quality in wetland and riparian ecosystems, and an increase in overall knowledge of the operation of the ecosystems on VTS-S through surveys and monitoring.

This document begins with a description of the subjects: mission and facility details are outlined in Chapter Two, while specifics of the physical environment at VTS-S are presented in Chapter Three. Chapter Four addresses the management goals for VTS-S according to the resource categories specified by the Sikes Act and the projects designed to meet those goals. Chapter Five presents guidelines intended for management and training activities as they relate to natural resources protection.

The ten Appendices of this document contain supplemental material, including NEPA documentation, additional biological data, and records of the annual review process. Three detailed management plans are included as annexes to this document: the Forest Management Plan, Wildland Fire Management Plan, and the Invasive Pest Plant Control Plan. Additional management plan annexes may be developed for other activities as needed.

Table of Contents

Acronyms a	nd Abbrev	iations	i
Executive S	ıımmarv	Tations .	iii
		an Annexes	
		am 7 mileses	
List of Figure	103		٧ 1111
Chapter 1.	General I	nformation	1
		ent Philosophy	
		ilities	
	1.3.1		
	1.3.2	TNARNG	
1.4	Relevant E	Environmental Regulations	4
1.5	Environme	ental Review	4
1.6	Implement	tation and Revision	5
	1.6.1	Personnel	5
	1.6.2	Outside Assistance	
	1.6.3	Training	
	1.6.4	Funding	
	1.6.5	Priorities and Scheduling	
Chanter 2.		Site Overview	
2 1	Location	and Regional Character	11
2.1		Location, Size, General Description	
	2.1.2	Property Ownership	11
	2.1.2	Neighboring Land Ownership and Encroachment	13
	2.1.3	Demographics	
	2.1.4	Nearby Natural Areas	15
2.2		n Lictory	15
2.2	Militarra N	on History	10
2.3	Williary P	Mission	10
2.4	Facilities	No. 17/11:/:-	18
		Site Utilization	
		Training on Natural Resources	
2.7	Natural R	esources Needed to Support Military Mission	25
2.8		esources Constraints Mission/Mission Planning	
	2.8.1	Water Quality	26
	2.8.2	Noise and Encroachment Issues	
	2.8.3	Invasive Species	
	2.8.4	Forest Management	
2.9	Geograph	ic Information System (GIS) Assets	28
Chapter 3.	Physical a	and Biotic Environment	29
3.1	Climate		29
3.2	Physiogra	phy and Topography	29
	3.3.1	Geologic Formations	30
	3.3.2	Seismicity	

	3.3.3	Petroleum and Mineral Resources	32
3.4	Soils		32
	3.4.1	Soil Descriptions	32
	3.4.2	Soil Erosion Potential	35
	3.4.3	Prime Farmland	38
3.5	Water Res	ources	38
	3.5.1	Surface Water	38
	3.5.2	Ground Water	41
	3.5.3	Water Quality	43
3.6	Wetlands		46
	3.6.1	Wetlands Vegetation	
	3.6.2	Wetlands Inventory and Mapping	47
3.7	Vegetation	1	47
	3.7.1	Vegetative Cover	48
	3.7.2	Forest Management	52
	3.7.3	Invasive Pest Plants	53
3.8	Fish and V	Vildlife	54
	3.8.1	Migratory Birds	
	3.8.2	Wildlife and Game Management	55
3.9	Rare, Thre	eatened, or Endangered Species	
	3.9.1	Rare plant species at VTS-S	
	3.9.2	Rare animal species at VTS-S	56
3.10	Cultural F	Resources	58
	3.10.1	Palaeoenvironment	58
	3.10.2	Pre-European Populations	59
	3.10.3	Historic Overview	59
	3.10.4	Native American Resources	61
	3.10.5	Cultural Resources Identified on VTS-S	62
Chapter 4.	Resource	Management Goals	63
4.1	Military M	Ission Goals and Objectives	63
4.2	Natural Re	esources Goals and Objectives	63
	4.2.1	Ecosystem Management and Maintenance of Biodiversity	
	4.2.2	RTE Management	
	4.2.3	Reclamation/Mitigation	
	4.2.4	Erosion Control and Soil Conservation	67
	4.2.5	Watershed Management	
	4.2.6	Wetlands Protection	
	4.2.7	Forest Management	70
	4.2.8	Fire Management	
	4.2.9	Fish and Wildlife Management	
	4.2.10	Pest Management	73
		Long-term Vegetation Monitoring	
		Grounds Maintenance	
		Recreational Use Management	
		Environmental Hazards	
		Cultural Resources Management	
		Geographic Information Systems	
	4.2.17	Environmental Management Systems	78
4.3		esources Projects	79
	4.3.1	Survey History	
	4.3.2	Implementation of INRMP 2001-2005	

	4.3.3 Natural Resources Projects for Revised INRMP	71
Chapter 5.	Resource Protection Guidelines	87
	Training Operations	
5.2	Construction	88
	Facilities Management	
	Road Construction and Maintenance	
	Water Resources	
	Forestry and Forestland Use	
	Grassland Use	
	Pest Management	
	RTE Monitoring and Protection	
	Cultural Resources Management	
	Management Schedule	
References		101

Appendices

- A. Record of Environmental Consideration
- B. Finding of No Significant Impact
- C. Agency Correspondence
- D. Public Comment
- E. Environmental Regulations
- F. Species List
- G. Descriptions of Natural Areas located within 15 miles of VTS-S
- H. American Indian Tribes
- I. Pest Management Forms and Guidance
- J. Annual Review Documentation

Management Plan Annexes

- 1. Forest Management Plan
- 2. Prescribed Fire Plan
- 3. Invasive Pest Plant Control Plan

List of Tables	
2.1 Selected demographic data for Rutherford County, Tennessee	13
2.2 Current training area uses	
2.3 Training Site utilization, 2002-2006	23
2.4 Military training and land use activities that may cause soil or	
vegetation disturbance	24
3.1 Geologic formations of the Stones River Group	30
3.2 Soils types at VTS-S	
3.3 Soil erosion potential	
3.4 Forest product volume summary	
3.5 Rare plant and animal species found at or in the vicinity of VTS-S	
4.1 Surveys conducted at VTS-S	79
4.1 Surveys conducted at VTS-S 4.1 Project status from the 2002-2006 INRMP	80
4.2 VTS-S natural resources projects	82
5.1 Erosion control Best Management Practices (BMPs) for construction projects	89
5.2 Forestry Best Management Practices	
5.3 Natural resources calendar	98
List of Figures	
2.1 Location of VTS-Smyrna	
2.2 Local surroundings of VTS-Smyrna	
2.3 Aerial photograph of Sewart Air Force Base, 1963	
2.4 VTS- Smyrna Training Areas and facilities	
2.5 Training man-days by user at VTS-S, FY 2002-2006	
2.6 Monthly trends in total man-day usage at VTS-S, FY2002-2006	22
3.1 Topography of VTS-Smyrna	
3.2 Soil types on VTS-S	
3.3 Soil erosion potential on VTS-Smyrna	
3.4 Stones River Watershed	39
3.5 Surface water resources on the VTS-S	40
3.6 Flooding on VTS-Smyrna on 4 May 2010	
3.7 Vegetation communities on VTS-Smyrna	50

CHAPTER 1 GENERAL INFORMATION

1.1 PURPOSE

The Tennessee Army National Guard (TNARNG) maintains the Volunteer Training Site – Smyrna (VTS-S) in Rutherford County, Tennessee, for the purpose of training Tennessee National Guardsmen. The goal of TNARNG land management on this training site is to ensure that there is no net loss of training land resulting from training activities. In addition, the TNARNG hopes to enhance training potential and environmental quality to the greatest extent possible through its management practices. This Integrated Natural Resources Management Plan (INRMP) for VTS-S is the principle guiding document for TNARNG land management activities taking place on the training site. It is a revision of the original VTS-S INRMP which covered the period 2001-2006, and will remain in effect until a revision is deemed necessary.

The Sikes Act, Public Law 105-85, "Sikes Act Improvement Act of 1997," (SAIA) November 18, 1997, requires the preparation of an INRMP for those military installations containing significant natural resources and specifies the key information to be included in the Plan. The U.S. Fish and Wildlife Service (USFWS) and the Tennessee Wildlife Resources Agency (TWRA) are required to be cooperators in the process of developing the TNARNG INRMPs. The VTS-S contains 456 ac of forest land which may be subject to timber harvest through the DoD Forestry Reimbursable Program, as well as significant surface water resources as the training site abuts J. Percy Priest Lake and straddles one of the lake's tributaries Stewart Creek.

The SAIA requires a review for operation and effect no less than every five years to keep the INRMP current. Major changes require a revision be conducted while minor changes can be incorporated with an update to the existing INRMP. A revision or update will be used based on the review for operation and effect conducted jointly with the USFWS and the TWRA. The original VTS-S INRMP was implemented in 2002. In years since, the mission requirements of the TNARNG have gradually shifted, creating the need to alter some aspects of the training landscape at VTS-S. This change, in combination with the initiation of a Forest Management Plan in 2004 and the unsatisfactory nature of the original INRMP, drove an internal decision by TNARNG in 2005 to initiate a full revision of the INRMP in coordination with the cooperating agencies. The cooperating agencies were contacted when the revision process was begun and did not object to a full revision, and they have contributed to the development of the new INRMP. Thus, the formal five-year review was conducted in conjunction with the revision process, and the spirit of the interagency cooperative effort has been honored. Documentation of this cooperation is included in Appendix C.

This Revised INRMP for VTS-S will serve to guide TNARNG activities on the training site until a review finds that significant revision is necessary. The overriding goals of this plan are to minimize impact on training lands, to effectively repair damage caused by training activities, to improve the mission-specific qualities of the training lands, and to protect and enhance the ecosystem value of the training site. This is a living document which will be reviewed annually and updated as needed. Barring earlier need for substantial revision, five years following the date of implementation of this document, the USFWS, TWRA, and TNARNG will coordinate a review for operation and effect to determine whether the INRMP is functioning effectively or whether another large-scale revision is necessary.

Natural resources management is an on-going, long-term process. This and subsequent iterations of the INRMP will serve to shape the direction of that process to support the military mission of the TNARNG,

to encourage sustainable management of natural resources, and to ensure compliance with all relevant federal, state, and local laws.

1.2 MANAGEMENT PHILOSOPHY

As stated above, the primary goal of land management at VTS-S is to meet military training needs, now and in the future, while maintaining a healthy ecosystem. To ensure the ability to meet those future needs, there must be a healthy natural system in place across the training site. The goals of training and of environmental protection should not be seen as opposing. Rather, the one, a healthy environment, should support and enhance the other, training potential.

Department of Defense (DoD) Instruction 4715.3 directs that DoD land management incorporate ecosystem management, biodiversity conservation, and multiple use management. The basic principle of ecosystem management is to focus on the health of the total environment – ecosystem composition, structure, and function – rather than individual species. It is management driven by goals and designed to be adaptable: monitoring of results should lead to changes in the process if desired outcomes are not achieved. Biodiversity is short for "biological diversity," and it refers simply to the variety, distribution, and abundance of organisms in an ecosystem. Biodiversity is crucial to the stability and functioning of an ecosystem.

Multiple use management refers to the practice of integrating different purposes and end products into the management scheme for a single piece of property. Under multiple use management, the goal is to obtain such commodities as timber, wildlife, recreation, water quality, and in this case training opportunities from the same land through appropriate and integrated management.

The multiple uses for which the VTS-S is to be managed include: TNARNG training needs, maintenance of native communities and biodiversity, surface and ground water quality, conservation of soil resources, threatened and endangered species protection, and habitat quality. It is the role of this INRMP to integrate the management practices for each of these goals such that all needs can be met on a sustainable basis without compromising the health of the ecosystem or mission requirements.

1.3 RESPONSIBILITIES

1.3.1 National Guard Bureau

The National Guard Bureau is the higher headquarters for the TNARNG. The Sikes Act Coordinator in the Environmental Programs Division (NGB-ILE) is responsible for reviewing the INRMP and advising the Environmental Office before the state formally submits the plan for public review. The Environmental Directorate ensures operational readiness by sustaining environmental quality and promoting the environmental ethic and is also responsible for tracking projects, providing technical assistance, quality assurance and execution of funds.

The Installations Directorate (NGB-ILI) provides policy guidance and resources to create, sustain, and operate facilities that support the Army National Guard. The Installations Directorate coordinates proposed construction projects and provides design and construction support, as well as environmental management that is directly related to property maintenance (e.g., grounds maintenance, pest control).

1.3.2 TNARNG

The Adjutant General (TAG) of the TNARNG is directly responsible for the operation and maintenance of VTS-S, which includes implementation of this INRMP. TAG ensures that all installation land users are aware of and comply with procedures, requirements, or applicable laws and regulations that accomplish the objectives of the INRMP. TAG also ensures coordination of projects and construction between environmental, training, and engineering staffs.

TAG has an Environmental (ENV) office to provide professional expertise in the environmental arena for VTS-S and all other TNARNG properties. The conservation branch of ENV is responsible for natural and cultural resources. Natural resources, including flora, fauna, forest management, threatened and endangered species protection, riparian areas, wetlands, soils, and other features, are the focus of this plan. Cultural resources such as archaeology, historical buildings, artifact curation, and American Indian consultation are covered by the Integrated Cultural Resources Management Plan (ICRMP). The compliance branch of ENV handles the legal requirements for managing hazardous materials and waste, drinking water quality, air quality, pollution prevention, and similar tasks. The NEPA process for TNARNG is also coordinated by a branch of the ENV office. Overall, ENV is responsible for characterizing the physical and biological features of TNARNG lands, recommending appropriate management for those features, identifying compliance needs, and advising TNARNG on the best ways to comply with federal and state environmental laws and regulations. The Environmental Office also provides technical assistance to the training site personnel including: developing projects, securing permits, conducting field studies, providing Environmental Awareness materials, locating and mapping natural and cultural resources, and developing and revising management plans, to include the INRMP.

The Plans, Operations and Training Officer (POTO) has the primary responsibility of scheduling military training and ensuring safety of all personnel while training exercises are being conducted. The POTO conducts contingency planning and preparation to provide timely and appropriate military support to meet required Federal, State, and community missions. The POTO is responsible for working with the environmental office to develop a baseline of current and projected training requirements and training lands/facilities for the training site; assisting the Environmental office in determining carrying capacity for the training site by providing military usage and training data; and planning for land use based on accomplishing training requirements while minimizing negative environmental effects.

The Training Site Operations Staff (SITE) is made up of the Training Site Manager, Range Control, and civilian personnel, who work with the Environmental office to implement this plan and assure its success. The Training Site Operations Staff is familiar with all aspects of the training site, including training scheduling (and conflicts), locations of training facilities, impairments or problems with human-made structures or natural functions, and needs for improvement or maintenance of the training land. The Training Site Personnel and TNARNG Environmental staff will ensure that all INRMP and ICRMP projects are identified and executed in accordance with all laws and regulations.

The statewide Facilities Management/Engineering Office (FMO) provides a full range of financial and engineering disciplines for all facilities under the jurisdiction of the Military Department of Tennessee, including VTS-S. The FMO is responsible for master planning and ensuring that all construction projects comply with environmental regulations by consulting with the Environmental office prior to any construction by TNARNG Engineers. The FMO also provides necessary assistance with design of erosion control projects.

The Staff Judge Advocate (SJA) advises the TAG, POTO, FMO, and ENV on laws and regulations that affect training land use and environmental compliance. The joint effort of TAG, Chief of Staff, POTO, Training Site, FMO, and Environmental Office make the INRMP a living document that is updated Integrated Natural Resources Management Plan

3
VTS-Smyrna

annually. The Conservation Branch will conduct yearly meetings with the training site manager and staff, the Training Site Commander, POTO, and FMO on proposed projects and plans for the training site. Coordination for the meeting will be the responsibility of the Environmental office.

1.4 RELEVANT ENVIRONMENTAL REGULATIONS

Natural resources management at VTS-S is subject to a variety of environmental regulations, as referenced in Appendix E. In addition to state and federal law, TNARNG must abide by DoD and Army policy in its handling of the training site. Copies of relevant laws and regulations are being compiled in the TNARNG Environmental library to be more readily available for review by all personnel involved in natural resources management.

1.5 ENVIRONMENTAL REVIEW (NEPA COMPLIANCE)

The National Environmental Policy Act (NEPA) was created to identify environmental concerns with human activities and resolve them to the best degree possible at early stages of project development. The levels of NEPA are recognized:

- 1. If the proposed action meets a categorical exclusion in AR 200-2, a Record of Environmental Consideration document is prepared for the project, and the project may proceed as planned. These are the most commonly prepared documents.
- 2. An Environmental Assessment (EA) may be required when the conditions for a categorical exclusion are not met. This often happens when extensive new military exercises, major construction, or land acquisition is planned; when the planned action involves a large area, or when wetlands or endangered species may be involved. A Finding of No Significant Impact is required for the action to proceed as planned. Environmental Assessments are comprehensive documents that describe a proposed action and the alternatives to the action. A 30-day review period is provided for public comment.
- 3. If more study is needed or a Finding of No Significant Impact cannot be prepared, an Environmental Impact Statement must be written. These can be lengthy documents that require significant time to prepare.

The TNARNG uses NEPA to ensure its activities are properly planned, coordinated and documented. The TNARNG provides NEPA documentation for proposed unit projects at VTS-S that are beyond the existing level of documentation developed by the TNARNG for the training site. This additional NEPA documentation can then be used for identification of potential problems or impacts on the natural resources of the VTS-S.

An Environmental Assessment was completed for the implementation of the original iteration of the INRMP for the VTS-Smyrna (2001). Substantive changes have been minimal from that document, and so the NEPA review for the revised INRMP was a Record of Environmental Consideration tiered off the original EA. This Record and the original Finding of No Significant Impact (FNSI) are included in Appendices A and B.

1.6 IMPLEMENTATION AND REVISION

The original VTS-S INRMP was implemented in 2002. During the first years of implementation, it became apparent that the format and content of the original INRMP were not conducive to applied management and that a thorough revision of the document would be required to bring the structure and project lists more in line with actual management practices and to more accurately reflect current training needs at VTS-S. In 2006, USFWS and TWRA were contacted, informed of this decision, and given the opportunity to object or concur; there was no opposition to this proposal. TNARNG requested contributions to the revision process from both agencies. The cooperating agencies have reviewed and contributed to this new iteration (see documentation in Appendix C), thus satisfying the requirement for a joint review.

This INRMP is living document and will remain effective until a significant revision is deemed necessary. It was developed in cooperation with the USFWS Cookeville Field Office and the TWRA. Those agencies have approved the document. It was subjected to public review to satisfy the Sikes Act requirements. Public comments were reviewed by the cooperating agencies and incorporated into the final document where appropriate. Public comments are recorded in Appendix D.

During the lifetime of this INRMP, it is the responsibility of the TNARNG Environmental Office to work with the cooperating agencies to review it annually and update it to stay in step with military mission requirements and to maintain compliance with all applicable laws. USFWS, TWRA, Training Site personnel, and the Environmental Office will review the accomplishments for the year and address any issues. Documentation of this review will be maintained in Appendix J. Minor changes will be incorporated when needed into the existing document with agreement of the primary cooperators. In the event of a significant change to management practices, military use, or law, a complete revision may be deemed necessary, requiring collaboration with USFWS and GWRD to produce a new, signed version of the INRMP. Otherwise, five years following implementation of this document a full scale review for operation and effect will occur in accordance with the SAIA. A revision or update at that time will be used based on this review effort conducted jointly with the USFWS and the TWRA.

Implementation of the INRMP will be realized through the accomplishment of specific goals and objectives as measured by the completion of the projects identified in each section of this plan. Responsibility for implementation of goals and objectives has been identified and assigned to each project throughout this document. It should be noted that project implementation dates are estimated and are subject to change depending upon funding and staffing availability. The implementation schedule in Chapter 4, Table 4.3, will provide a basis for monitoring and evaluating accomplishments towards reaching the goals.

Projects identified in this Plan are reflected in the Status Tool for Environmental Program (STEP). Funding for these projects is programmed seven years out under this system.

1.6.1 Personnel

Essential to plan implementation is a balanced team of trained professionals and technical staff. Staffing sources for the natural resources program at VTS-S include:

- Permanent Staff
 - o VTS-S Training Site Manager
 - o VTS-S Range Officer
 - o VTS-S Training/Operations NCO
 - o Training Technician/Range Facility Management Support Systems (RFMSS) Operator

- o Five state-funded maintenance workers
- Environmental Branch Personnel
 - TNARNG Environmental Program Manager
 - Natural Resources Manager
 - Contract Biologist
 - Cultural Resources Manager
- Part-time Staff
 - o Training Site Detachment (4 people per weekend)
- Troop Labor during Annual or Drill Training provides benefits to the training site as well as to the troops themselves. Examples of projects executed using troop labor in the past are road leveling and grading, spreading of gravel, and hardened bivouac site construction.

1.6.2 Outside Assistance

Because it is most probable that TNARNG will not be able to hire the specialized expertise needed to achieve some of the projects within this INRMP, considerable expertise from universities, agencies, and contractors will be required to accomplish the tasks. Specific needs from other organizations external to TNARNG are indicated throughout this plan.

Agencies and organizations which may provide substantial support to TNARNG in carrying out this INRMP include:

- Tennessee Department of Environment and Conservation
- Tennessee Wildlife Resources Agency
- Tennessee Division of Forestry
- U.S. Fish and Wildlife Service. Cookeville Field Office
- U.S. Forest Service
- Natural Resources Conservation Service, Murfreesboro Office
- Tennessee State Historic Preservation Office

Universities are a key source of scientific expertise. TNARNG does not currently have any Memoranda of Understanding with local schools but is working to establish relationships with:

- University of Tennessee at Knoxville
- Middle Tennessee State University
- Tennessee Technological University

Many of the projects identified in this plan will require expertise and time beyond that available within the permanent TNARNG staff. Such projects will be contracted out to appropriate organizations or corporations and overseen by TNARNG Environmental Office Staff.

1.6.3 Training

Training received by TNARNG personnel and others participating in the management of natural resources at the training site should address practical job-oriented information, legal compliance requirements, applicable DoD/Department of Army (DA) regulations, pertinent State and local laws, and current scientific and professional standards as related to the conservation of natural resources. The following annual workshops, professional conferences, and classes are excellent means of obtaining interdisciplinary training for natural resources managers:

- NGB Conservation Workshop
- Sustainable Range Program Workshop
- Land Rehabilitation and Maintenance Conference
- Colorado State University-Center for Ecological Management of Military Lands RTLA Training
- Pesticide Application and Licensing through Tennessee Department of Agriculture
- National Military Fish and Wildlife Association Conference
- U.S. Army Corps of Engineers Wetlands Delineation Courses
- Prescribed Fire Management Course offered by The Nature Conservancy
- Locally available training through the Cooperative Extension Service, universities, professional and trade organizations, state government, and commercial businesses

1.6.4 Funding

Implementation of this INRMP is subject to the availability of annual funding. The following discussion of funding options is not a complete listing of funding sources. Funding sources are continuously changing and the individual focus, restrictions, and requirements of funding sources are volatile.

In 2005, DA created the Sustainable Range/Installations Environmental Activities Matrix to realign and clarify funding responsibilities for environmental requirements on ranges and facilities to avoid redundancy and gaps. The matrix designates that Environmental is the primary funding source for cultural resources, wetlands, endangered species, and all environmental plans. Installations are the primary funding source for soils issues (erosion), pest management, and invasive species control. Prescribed burning is a shared responsibility: Environmental funds cover planning and burning for ecosystem management and endangered species protection/management. Installations are responsible for wildfire prevention, response, and control, including fire break maintenance.

Other funding sources may be dictated by circumstance. Training funds are utilized to address issues (such as erosion) created by training activities and for range management actions designed to improve training opportunities. Planning, environmental review, and any necessary mitigation required for MILCON projects will be funded through the construction program.

Operations and Maintenance Environmental Funds:

Environmental funds are a special category of Operations and Maintenance (O&M) funds and are controlled by the Status Tool for Environmental Program (STEP) budget process. They are special in that they are restricted by the DoD solely for environmental purposes, but they are still subject to restrictions of O&M funds. Compliance with appropriate laws and regulations is the key to securing environmental funding. The program heavily favors funding high priority projects with a goal of achieving compliance with federal or state laws, especially if non-compliances are backed by Notices of Violation or other enforcement agency action.

Agriculture, Forestry, and Hunting Permit Funds:

The forestry program at VTS-S is supported by the DoD Forestry Reimbursable Program. Income from the sale of forest products is divided: the United State Army Corp of Engineers (USACE) is reimbursed for expenses accumulated in conducting the sale, 40% of the remainder is provided to the state treasury for county schools and roads, and 60% is deposited into the DoD Forestry Account. Funds from the account can be requested each year for projects directly related to forest management. Such activities that can be reimbursed include timber management, reforestation, timber stand improvement, inventories, fire protection, construction and maintenance of timber area access roads, purchase of forestry equipment, disease and insect control, planning (including compliance with laws), marking, inspections, sales preparations, personnel training, and sales.

There are no agricultural outleases at VTS-S, so funding established for the Agricultural and Grazing Outlease program is not accessed for management at the training site. Likewise, there is no hunting program on the site, and so there is no funding available from hunting permit fees for wildlife management.

Other Funding Sources:

The Legacy Resource Management Program provides assistance to DoD efforts to preserve natural and cultural resources on federal lands. Legacy projects could include regional ecosystem management initiatives, habitat preservation efforts, archaeological investigations, invasive species control, and/or flora or fauna surveys. Legacy funds are awarded on the basis of project proposals submitted to the program.

National Public Lands Day is an event that occurs once a year when volunteers come together to improve the country's largest natural resource – our public lands. These volunteers gather on a Saturday every September to help improve the public lands they use for recreation, education, and enjoyment. Consult the National Public Lands Day website for more information at http://www.npld.com and follow the link to the DoD contact listed on the Federal Agency Working Group page.

Pulling Together Initiative (PTI) provides a means for federal agencies to partner with state and local agencies, private landowners, and other interested parties in developing long-term weed management projects within the scope of an integrated pest management strategy. PTI's goals are: 1) to prevent, manage, or eradicate invasive and noxious plants through a coordinated program of public/private partnerships; and 2) to increase public awareness of the adverse impacts of invasive and noxious plants. Projects that benefit multiple species, achieve a variety of resource management objectives, and/or lead to revised management practices that reduce the causes of habitat degradation are sought. A special emphasis is placed on larger projects that demonstrate a landscape-level approach and produce lasting, broad-based results on the ground. Consult the PTI website link at http://www.dodlegacy.org/legacy/intro/guidelines.aspx for information on current grant proposal criteria.

The Federal Domestic Assistance Program 15.608 (Fish and Wildlife Management Assistance) provides technical information, advice, and assistance to Federal and State agencies and Native Americans on the conservation and management of fish and wildlife resources. Projects for grant funding must be submitted to the Regional Director of the USFWS. Cooperative programs with the State conservation agencies and military installations have included joint studies of fishery and wildlife problems of major watersheds, large reservoirs, or streams. Through the Sikes Act, the Service has established a Memorandum of Understanding with the DoD whereby fish and wildlife values are considered on military installations.

The DoD administers the grant program "Streamside Forests: Lifelines to Clean Water," a competitive grant program designed to help children and others learn about protecting resources by working with installation staff to help restore a streamside ecosystem in their own community. The DoD provides funds up to \$5,000 to military installations working in partnership with local school and/or civic organizations to purchase locally native plant material for small streamside restoration projects.

1.6.5 Priorities and Scheduling

The Environmental Quality Conservation Compliance Classes define funding priority with regard to O&M funds. All projects in classes 0, I, and II shall be funded consistent with timely execution to meet future deadlines (DODI 4715.3). The four project classes are:

<u>Class 0:</u> Recurring Natural and Cultural Resources Conservation Management Requirements – includes projects and activities needed to cover the recurring administrative, personnel, and other costs that are necessary to meet applicable compliance requirements (Federal and State laws, regulations, Presidential Executive Orders, and DoD policies) or which are in direct support of the military mission. Examples of recurring costs include:

- Manpower, training, and supplies
- Hazardous waste disposal
- Operating recycling activities
- Permits and fees
- Testing, monitoring, and/or sampling and analysis
- Reporting and record keeping
- Maintenance of environmental conservation equipment
- Compliance self-assessments

<u>Class I: Current Compliance</u> – includes projects and activities needed because an installation is currently or will be out of compliance if projects or activities are not implemented in the current program year. Examples include:

- Environmental analyses, monitoring, and studies required to assess and mitigate potential effects of the military mission on conservation resources
- Planning documents
- Baseline inventories and surveys of natural and cultural resources
- Biological assessments, surveys, or habitat protection for a specific listed species
- Mitigation to meet existing regulatory permit conditions or written agreements
- Wetlands delineation
- Efforts to achieve compliance with requirements that have deadlines that have already passed
- Initial documenting and cataloging of archaeological materials

<u>Class II: Maintenance Requirements</u> – includes those projects and activities needed that are not currently out of compliance but shall be out of compliance if projects or activities are not implemented in time to meet an established deadline beyond the current program year. Examples include:

- Compliance with future requirements that have deadlines
- Conservation and Geographic Information System mapping to be in compliance
- Efforts undertaken in accordance with non-deadline specific compliance requirements of leadership initiatives
- Wetlands enhancement, in order to achieve the Executive Order for "no net loss" or to achieve enhancement of existing degraded wetlands
- Environmental awareness and education programs for troops and the public

<u>Class III:</u> Enhancement actions, beyond compliance – includes those projects and activities that enhance conservation resources or the integrity of the installation mission, or are needed to address overall environmental goals and objectives, but are not specifically required under regulation or Executive Order and are not of an immediate nature. Examples include:

- Participation in "National Public Lands Day", an annual event where volunteers unite to improve resources on public lands
- Community outreach activities, such as "Earth Day" and "Historic Preservation Week"

• Educational and public awareness projects, such as interpretive displays, oral histories, "Watchable Wildlife" area, nature trails, wildlife checklists, and conservation teaching materials

- Restoration or enhancement of cultural or natural resources when no specific compliance requirement dictates a course or timing of action
- Management and execution of volunteer and partnership programs

CHAPTER 2 TRAINING SITE OVERVIEW

2.1 LOCATION AND REGIONAL CHARACTER

2.1.1 Location, Size, General Description

The 868-acre VTS-S is located in Rutherford County, Tennessee, and is located partially within the city limits of the town of Smyrna, approximately 22 miles southeast of Nashville, Tennessee (Figure 2.1). Main access to the training site is provided by Sam Ridley Parkway, which is easily accessible via U.S. Highway 41-70S, Interstate 24, and State Route 840. The Smyrna/Rutherford County Regional Airport is found to the west of VTS-S. The perennial waters of Stewart Creek and J. Percy Priest Lake occupy over 200 acres of the site.

2.1.2 Property Ownership

The training site consists of federally-, state-, and county-owned property. The Tennessee Army National Guard (TNARNG) is licensed to use 709.57 acres from the Nashville District and 137.15 acres from the Mobile District of the United States Army Corps of Engineers (USACE). Of significance on these properties is the USACE-established "508 line", which indicates portions of land less than 508 feet above sea level surrounding the J. Percy Priest Reservoir. Restrictions related to the 508 line as stated by a Memorandum dated October 26, 2004, issued to the TNARNG by the USACE's Mobile District are as follows:

The premises are subject to a flowage easement reserved by the Nashville District for all areas below Elevation 508 Mean Sea Level. The easement is for continued operations of J. Percy Priest project for flood control, hydroelectric power production, and recreation and provides the Corps the right to flood, the right to prohibit structures for human habitation, and that the placement or construction of any other structures requires the written permission of the Nashville District Engineer. Future construction requests by the TNG [TNARNG] in areas below the 508 contour will require an offset of fill in accordance with the Corps' fill policy. All building requests will require all first floor elevations to be constructed above Elevation 508. All construction plans below Elevation 508 must receive prior written approval by the Nashville District Engineer before construction may be initiated by the TNG [TNARNG].

Areas excluded from the Nashville District USACE license include Cannon Cemetery, located in Training Area (TA) 6 (see Figure 2.4); the former sewage treatment pond (and right of way thereto) in TA2; and Volunteer Park, a softball field complex located in the eastern portion of the Cantonment Area. While not specified in the license agreement, TNARNG has informally agreed not to use TA3 for training until mitigation options are implemented, due to the possibility of hazards remaining as a result of previous DoD landfill use. TNARNG plans to further investigate the terms of the license to determine what activities, if any, are allowed in this area.

The state-owned portion of VTS-S consists of 10.11 acres and is located within the Cantonment area. Additionally, on the western border of the training site, adjacent to airport property, the

Chapter Two Training Site Overview

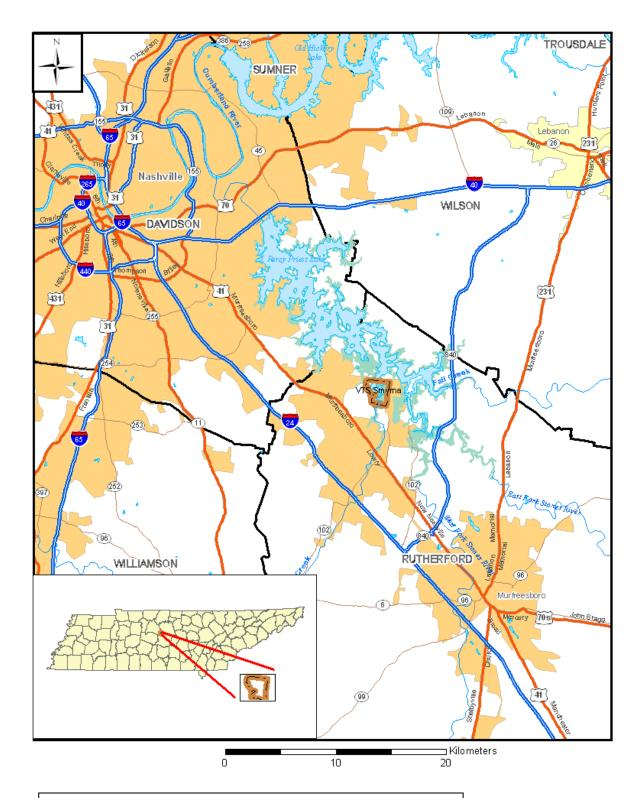


Figure 2.1: Location of the Volunteer Training Site – Smyrna

Smyrna/Rutherford County Airport Authority and the TNARNG have developed a joint use agreement for approximately 11 acres. This parcel of land contains an airplane hangar and surrounding parking areas.

2.1.3 Neighboring Land Ownership

Much of the western boundary of VTS-S lies adjacent to the Smyrna/Rutherford County Regional Airport (Figure 2.2). This facility covers over 1700 acres and serves as the reliever airport for Nashville International Airport, which is located twelve miles northeast of the site.

Smyrna Municipal Golf Course, located just south of the airport, is a municipal facility of the Town of Smyrna and boasts an 18-hole regulation golf course with a full practice facility.

Properties south and southeast of the training site are occupied by a combination of Rutherford County facilities and privately-owned residences and industrial businesses. Hales Camp is a large trailer park located just southeast of VTS-S. Bordering the site's eastern boundary, along Weakley Road, recent development has produced an area of densely-populated subdivisions, condominiums, and apartment complexes.

Volunteer Park is a 15 acre softball field and recreation area located within the boundaries of the training site on the northeastern corner of 8th Street and E Street. While the park is surrounded on all sides by VTS-S, the land on which it is located is excluded from the USACE license agreement with the TNARNG. The park is managed by the Town of Smyrna Parks and Recreation Department.

The United States Corp of Engineers owns and manages most of the property adjacent to the northern and northwestern borders of VTS-S, including J. Percy Priest Lake and a Wildlife Management Area Unit located on the lake's western shore, north of the training site. A large portion of the training site is located within the floodplain of the lake and falls at or below the 508 line, previously defined in Section 2.1.2; portions under 508 feet above sea level are under the jurisdiction of the USACE as relates to flood control measures.

2.1.4 Demographics

Total resident population for Rutherford County, in which VTS-S is located, is 228,829 (Table 2.1). Rutherford County's unemployment rate is lower than the state and national averages. Median household income is substantially greater than the state average and slightly higher than the United States average.

Table 2.1: Selected demographic data for Rutherford County, Tennessee

•	Total Resident	Median Household	% Persons Below	% Unemployment
	Population	Income	the Poverty Line	Rate
	(estimate)*	(estimate)*	(estimate)*	
Rutherford	228,829	\$48,400	11.8	3.5***
Tennessee	6,156,719	\$38,947	15.6	5.6**
United States	301,621,157	\$46,242	13.3	5.1**

*U.S. Census Bureau (2007a; 2007b) **U.S. Bureau of Labor Statistics (2007) ***TN Division of Employment Security (2007)

Chapter Two Training Site Overview

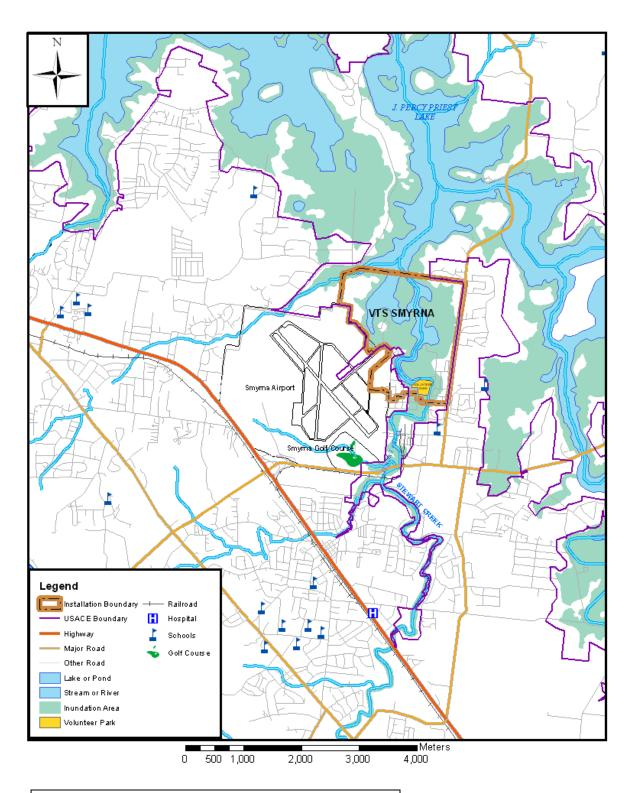


Figure 2.2: Local surroundings of VTS-Smyrna

Rutherford County has earned the designation of the second fastest growing county in Tennessee and is the 84th fastest growing county (of 3,141 counties) in the U.S.--a tribute to its solid pattern of consistent growth since the early 1980s. Rutherford County experienced a 53.5% population increase from 1990 to 2000. The population projection for 2010 is 226,778.

2.1.5 Nearby Natural Areas

Nearly 13,000 acres of natural areas are located within a 15 mile radius of VTS-S. Many of these locations support habitats representative of the conditions that were likely found on the training site prior to the human disturbances of recent centuries. Appendix G contains descriptions of these sites, which include the following:

- Cedars of Lebanon State Forest
- Long Hunter State Park
- Couchville Cedar Glade State Natural Area
- Elsie Quarterman Cedar Glade State Natural Area
- Fate Sanders Barrens State Natural Area
- Gattinger's Cedar Glade State Natural Area
- Mount View Cedar Glade State Natural Area
- Stones River Cedar Glade State Natural Area
- Sunnybell Cedar Glade State Natural Area
- Vesta Cedar Glade State Natural Area
- Vine Cedar Glade State Natural Area
- Walterhill Flood Plain State Natural Area

The largest of these are Cedars of Lebanon State Forest and Long Hunter State Park, which cover 9,420 and 2,400 acres, respectively. Most of the remaining natural areas are found on less than 200 acres and serve to protect and preserve naturally occurring limestone cedar glade communities. Cedar glades are found in open clearings and are composed of plant communities which thrive in dry, shallow, limestone-based soils. Many rare and sensitive species are endemic to cedar glades such as Tennessee coneflower (*Echinacea tennesseensis*) and Pyne's ground plum (*Astralagus bibullatus*) (see Table 3.5 for additional rare species found in local cedar glades). The Inner Central Basin, in which VTS-S is located, has the highest concentration of endemic plants throughout the range of the limestone cedar glade habitat (Quarterman 1989).

In addition to the natural areas listed above, there are approximately 10,000 acres of J. Percy Priest Reservoir-related recreation areas on USACE properties adjoining the lake near VTS-S. These sites contain picnic areas, boat ramps, campgrounds, numerous trails, and other attractions (USACE 2006).

2.2 INSTALLATION HISTORY

The training site is located in the close vicinity of transportation corridors that played significant roles in both the economic development of middle Tennessee and, later, the Civil War, including Stones River, Stewart Creek, Old Jefferson Pike, Murfreesboro Pike (known today as Old Nashville Highway), and the Nashville and Chattanooga (N&C) Railroad. The land in and around VTS-S was settled in the late 1790s, not long after the settlement of Nashville. In 2001, a historic building survey was prepared by Science Applications International Corporation (SAIC) and TRC Garrow Associates, Inc. (Cleveland et al. 2001). Much of the following history is derived from this report.

In 1804, a settlement was established at Jefferson, several miles east of the VTS-S. Remnants of an old road, possibly an early alignment of Jefferson Pike, run east to west across the site through Training Areas 2 and 6. The reservoir now floods portions of the old Pike. Murfreesboro replaced Jefferson as the Rutherford County Seat in 1812. The construction of Murfreesboro Pike, in 1831, and of the N&C Railroad, completed in 1851, greatly increased passenger and freight traffic through the area (Goodspeed Publishing Company 1887).

During the Civil War, the Stewart Creek area served as the site of several strategic military maneuvers preceding and accompanying the brief but bloody Battle of Stones River which occurred just northwest of Murfreesboro, in the winter of 1862-63. The Battle of Stones River was an extremely important event in the war as it marked the beginning of Union occupation of middle Tennessee.

A large cemetery, Cannon Cemetery, can be found in the northwestern portion of the property (see Figure 2.4) and is evidence of the Stewart Creek community, which is mentioned frequently in historical journals (Stanyard and Lane 1999). Approximately 200 gravestones are visible; many more cannot be seen as the graves have caved-in. The cemetery includes the grave of Robert Weakley, who was a Revolutionary War soldier, prominent land speculator, and judge. It is thought that VTS-S contains a large portion of what was Weakley's plantation. An 1878 map of Rutherford County shows three Weakley farmsteads located on what is now VTS-S on either side of Stewart Creek, all within Training Areas 2 and 6 (Cleveland et al. 2001).

In 1941, upon United States entry into World War II, Smyrna Army-Air Base was established to provide transition training to bomber pilots in the B-24 Liberator and the B-17 Flying Fortress. Construction on the site began in March of 1942, and the facility opened to troops on July 1 of that year. In the years immediately following the war's end, base activities were reduced, and in July 1947 the base was deactivated.

In August 1948, the base was reopened with the arrival of the 314th Troop Carrier Wing from Texas. The base was renamed Sewart Air Force Base (AFB) on March 25, 1950 after Major Alan J. Sewart, who was killed in aerial combat during World War II. In 1955, the 516th Troop Carrier was activated at Sewart AFB. It was the only helicopter group in the Air Force at that time. When C-130's were moved to the base in November 1955, it became the most versatile troop carrier base in the United States for several years (Stanyard and Lane 1999).

During the 1950s and 1960s, the military personnel and dependants stationed at the facility exceeded 10,000 persons. The 2,400-acre facility was also a significant source of employment as many civilian jobs were available on the installation. In 1965, it was announced that the Sewart AFB would be phased out over a 4.5-year period and would be completely closed by July 1970. The closure coincided with the acquisition of lands for the J. Percy Priest Dam and Reservoir by the USACE Nashville District and resulted in a severe economic blow to the local community (Town of Smyrna 2001). An aerial photograph from the USACE taken in 1963 shows that most of the site was treeless and still being actively farmed (Figure 2.3).

When the Sewart AFB closed, the USACE retained a portion of the former installation, including the Cantonment area, and the National Airport Authority retained the airfield. In 1970, the TNARNG obtained a license from the Nashville USACE to utilize 780.55 acres for education of troops and various field training purposes on a continual basis. The TNARNG is accountable to the Nashville District of the USACE for activities within the licensed area. Activities within the training site cannot conflict with the USACE operations on J. Percy Priest Lake. The remaining 67.05 acres under license from the USACE are administered by the Mobile District. Another portion of the former Sewart AFB was transferred to the State of Tennessee for operation of the Tennessee Rehabilitation Center.

Chapter Two Training Site Overview



Figure 2.3: Aerial photograph of Sewart Air Force Base prior to the creation of the J. Percy Priest Dam and Reservoir (November 11, 1963). (Courtesy of USACE, Nashville District). Current boundaries of VTS-Smyrna have been outlined

Under TNARNG management, the site has been called Smyrna Training Site, Grubbs/Kyle Training Center, and most recently, Volunteer Training Site-Smyrna. The site was dedicated as the Grubbs/Kyle Training Center in 1984, in memory of two members of the TNARNG. Captain Douglas Grubbs, of Nashville, was killed during a training mission in 1954; Major Sam Kyle, a native of Lebanon, TN, was killed in 1984, when his helicopter crashed while he was participating in a search for prison escapees (Lose and Associates 1994).

Portions of Sewart AFB, not licensed to the TNARNG, were either sold or transferred to various entities. The majority of the remaining area was the airfield, which was transferred to the Metropolitan Nashville Airport Authority. The airfield has subsequently been transferred to Rutherford County and the Town of Smyrna and is currently operated by the Rutherford County/Smyrna Airport Authority (Town of Smyrna 2001).

The remaining portions have been sold and are now privately owned. The city of Smyrna previously had a license for a large parcel of land in TA2 for sewage treatment purposes. The only residual signs of the treatment plant are access roads and a large, perennial pond (Figure 2.4). Several DoD-related landfills are located on what is now known as TA 3. These areas of the training site are currently off-limits to all training. Future reclamation of these portions of the training site is being investigated. See Section 4.2.3 for additional discussion of reclamation and mitigation efforts.

2.3 MILITARY MISSION

The TNARNG serves both state and federal missions. Both state and federal funding are provided to ensure that the Tennessee Army National Guard is constantly ready to support any mission or need requiring military personnel and equipment. When called by the Governor, the state mission supports civil authorities in the protection of life and property and the preservation of peace, order, and public safety. When called by the President in times of war and national emergency, the federal mission provides trained and equipped personnel and units capable of rapid deployment.

The VTS-Smyrna mission statement is to provide state of the art training facilities in support of total force training requirements to sustain operational readiness and exceed mission requirements. Training needs are subject to change as mission requirements dictate.

2.4 FACILITIES

VTS-S contains an extensively developed cantonment area, covering approximately 170 acres. Cantonment facilities are housed in nearly 60 buildings and include the following:

- Site headquarters
- Administrative offices
- Classroom and meeting facilities
- Two armories
- Army Aviation Support Facility #1
- Combined Support Maintenance Shop #1
- Facilities Maintenance Shop #16
- Regional Training Institute
- National Guard Bureau Visual Information Support Center
- Simulation Training Center
- Eight barracks, with 402 bed capacity
- Unaccompanied personnel housing
- Miscellaneous installation support facilities (e.g., billeting, dining hall, post exchange)

Approximately 451 acres at VTS-S are available for field training. Another 163 to 200 acres are seasonally inundated by J. Percy Priest Lake; these portions of the installation are not considered available for training use. Areas excluded from the USACE license include the former sewage treatment pond in TA2, Volunteer Park, located in the Cantonment Area, and Cannon Cemetery in TA6. Training Area 3, formerly used as a landfill, is currently off limits to training and 23 acres in the northeastern corner of the training site, in TA2, is available to foot traffic only due to the presence of numerous potentially hazardous sinkholes.

Maneuver training areas available for squad, platoon, and company field exercises are described in Table 2.2 and shown in Figure 2.4.

Table 2.2 (Current tr	aining area uses
Training	Area	Types of training conducted and training area descriptions
Area	(acres)	
1	10	Parade field—used for ceremonies and drilling
2	262	Used for dismounted training maneuvers. Contains LANDNAV course. Plan to thin cedar forests, improve roads, and use for wheeled and tracked training. Off limits to vehicles until road network completed. The northeast corner of TA2 contains numerous marked sinkholes and is off limits to vehicular traffic (boundary to be defined and clearly marked). The former sewage treatment pond is located in the southern portion of TA2. Approximately 6.3 acres, including the sludge pond and adjoining access roads are excluded from the license as issued by the USACE to the TNARNG and are off limits to all training until further notice.
3	72	Currently unused. Site of Sewart AFB landfills. This portion of the training site is currently off-limits to all training. Investigating restoration through Formerly Used Defense Sites (FUDs) funding.
4	54	Used for wheeled vehicle and dismounted maneuvers and Bradley driver training. Contains several bivouac sites, channel crossing connecting to TA5, and a POW camp. An Urban Assault Course (UAC) and an obstacle course are being planned for TA 4.
5	55	Used for wheeled vehicle and dismounted maneuvers. Contains a Virtual Convoy Operations Trainer (VCOT), a boat ramp, four mine detection pits, and an eight point land navigation course (inactive).
6	116	Used for wheeled vehicle and dismounted maneuvers; training for Bradley drivers, night driving, rail loading, and aviation swing-load maneuvers. Contains small arms firing range, an M203 grenade launcher practice range, a hand grenade practice course, bivouac sites, and an active twelve point land navigation course. Cannon Cemetery is located in the northern portion of TA 6 and is fenced off from the rest of the training area
Bldg 425		Used for a variety of classroom and simulation training activities. Contains an engagement skills trainer, WARFIGHTER simulation unit, a STAFFEX facility, Firearms Training System (FATS), and several classrooms. An Aviation Combined Arms Tactical Trainer (AVCTT) pad is located next to the building.

Chapter Two Training Site Overview

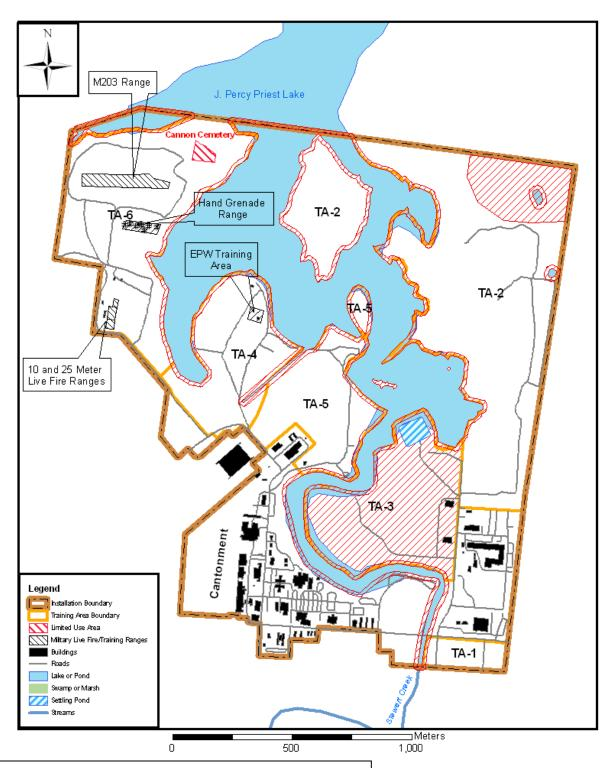


Figure 2.4: VTS-Smyrna Training Areas and Facilities

The three active berm and baffle ranges in Training Area 6 include the following:

- 25-meter Rifle Range: M-16A1, M-16A2 and M193; targets are paper silhouettes on wooden frames; 24 firing points in TA 6.
- 25-meter Pistol Range: .22 cal., .28 cal., .45 cal., and 9mm ball; targets are paper silhouettes on wooden frames; 24 firing points in TA 6.
- 10-meter M60 Machine Gun Range: M60/SAW and 7.62/5.56 ball; targets are paper silhouettes on wooden frames; 10 firing points in TA 6.

2.5 TRAINING SITE UTILIZATION

The VTS-S is the primary training facility for TNARNG units within 100 miles of the training site. The primary TNARNG/TNANG user units are:

117th RTI 2-104th Co CD1 107 AVNE 473rd HHP QM 1-115FA A 568th PSB

1-230th ACR HHC 301 Troop Command 278th ACR HHT 118th SFS SQD

168th MP HHD

In addition, a variety of non-National Guard organizations use the training site, including: the 100th Division and the 304th MP unit, both of which are Army Reserve units; 3-BCT 101st Airborne, a U.S. Army unit; as well as local gun clubs, ROTC groups, and local law enforcement units. The types of training on VTS-S in the immediate future are expected to be similar to previous years, as described below.

In recent years, use of classroom training and virtual simulation equipment at VTS-S have enhanced and expanded traditional training capabilities of the site by broadening the types of training that may be accomplished, substantially increasing training safety, and reducing training costs. Approximately sixty percent of all training at VTS-S takes place either in classrooms or in virtual training facilities.

Use of ranges and training area facilities is coordinated through the RFMSS Scheduler at VTS-S at least 30 days prior to training dates. Units request training areas based their mission requirements, and training areas are assigned on a "first come, first served basis". Before training in the field, using units' Range Officers in Charge (OIC) and Safety Officers must review the VTS-S SOP and attend a safety briefing at VTS-S Headquarters. Approximately twenty-five to thirty percent of training use at VTS-S occurs on the small arms firing ranges in TA6.

Field training exercises at VTS-S compose ten to fifteen percent of overall usage at VTS-S and involve a wide variety of activities such as tracked and wheeled vehicle operations on all military-developed roads and major trails, mounted and dismounted maneuvers, field bivouacking, mine field detection, land navigation, aviation sling load training, and weapons firing. Field exercises take place primarily in TAs 4, 5, and 6. Live fire may only occur on designated ranges within the Range Complex in TA6.

The Training Site License anticipates that no more than six tracked and 25 wheeled vehicles will be maneuvered on the training site and that a maximum of 400 troops will be in the area at a given time. If force structure changes the license will need to be reevaluated and revised in coordination with the USACE. Nashville District.

Available data on troop utilization of the VTS-S for the period spanning 2002-2006 is summarized in Table 2.3 and Figure 2.5 in man-days per year, and by indicating monthly usage trends over those years in Figures 2.6 and 2.7. Average training site usage for 2002-2006 was approximately 79,095 man-days per year.

Training site utilization data from 2002-2006 shows that 66% of all training occurs during the spring and summer months between April and September. An unusually high number of man-days were reported during April 2004. This anomaly was due to the mobilization of the 278th Army Cavalry Regiment, which affected approximately 3,000 soldiers. December is historically the slowest month of the year for training and averages approximately two percent of all annual training at VTS-S.

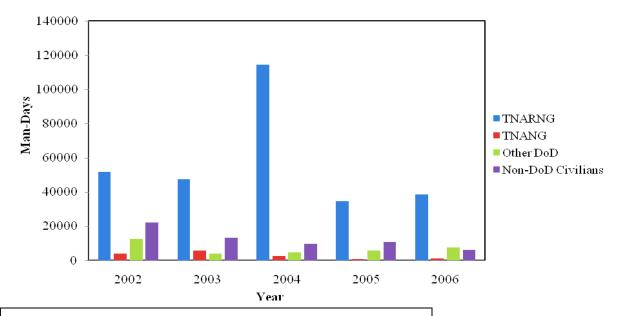


Figure 2.5: Training man-days by user at VTS-S, FY 2002-2006

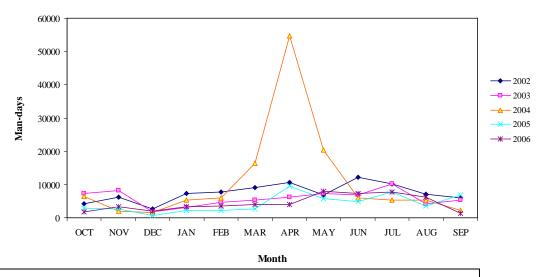


Figure 2.6: Monthly trends in total man-day usage at VTS-S, FY 2002-2006

Table 2.3: Training site utilization by National Guard, other military, and civilian users, 2002-2006.

TY2002	ОСТ	NOV	DEC	JAN	FEB	MAR	APR	MAY	JUN	JUL	AUG	SEP	TOTAL
TNARNG/TNANG	3254	2699	1514	5871	5696	4954	6299	4707	6536	4228	4375	5274	55407
Other Military	396	1765	445	386	1324	2532	714	715	1944	354	1361	110	12046
Civilian	625	1640	607	1146	651	1625	3515	1374	3798	5557	1313	535	22386
TOTALS	4275	6104	2566	7403	7671	9111	10528	6796	12278	10139	7049	5919	89839
TY2003	OCT	NOV	DEC	JAN	FEB	MAR	APR	MAY	JUN	JUL	AUG	SEP	TOTAL
TNARNG/TNANG	6224	7457	1195	2227	3815	3077	4982	5379	5264	6309	3035	4285	53249
Other Military	232	137	186	306	548	910	483	0	75	0	894	180	3951
Civilian	845	569	326	644	211	1425	826	1819	1470	3945	213	795	13088
TOTALS	7301	8163	1707	3177	4574	5412	6291	7198	6809	10254	4142	5260	70288
TY2004	OCT	NOV	DEC	JAN	FEB	MAR	APR	MAY	JUN	JUL	AUG	SEP	TOTAL
TNARNG/TNANG	4501	1272	1380	3801	4464	14748	53368	18773	3716	4687	4798	1409	116917
Other Military	859	0	0	900	750	470	279	111	243	347	300	80	4339
Civilian	1067	676	80	550	757	1112	948	1530	1970	182	197	689	9758
TOTALS	6427	1948	1460	5251	5971	16330	54595	20414	5929	5216	5295	2178	131014
TY2005	OCT	NOV	DEC	JAN	FEB	MAR	APR	MAY	JUN	JUL	AUG	SEP	TOTAL
TNARNG/TNANG	2129	1012	192	1613	1865	1937	8489	3325	2549	5531	2617	3928	35187
Other Military	458	1611	397	267	217	302	382	131	447	546	721	170	5649
Civilian	328	40	68	308	171	407	691	2264	1791	1656	287	2801	10812
TOTALS	2915	2663	657	2188	2253	2646	9562	5720	4787	7733	3625	6899	51648
TY2006	OCT	NOV	DEC	JAN	FEB	MAR	APR	MAY	JUN	JUL	AUG	SEP	TOTAL
TNARNG/TNANG	742	744	1753	2780	2781	3312	3354	6794	5901	5409	5031	769	39370
Other Military	404	2262	210	283	680	393	326	610	154	914	1034	73	7343
Civilian	556	240	110	289	88	384	402	550	1310	1476	140	428	5973
TOTALS	1702	3246	2073	3352	3549	4089	4082	7954	7365	7799	6205	1270	52686

2.6 EFFECTS OF TRAINING ON NATURAL RESOURCES

Military training can have both negative effects on and positive benefits to natural resources. Maneuver damage is by far the largest negative effect on the natural resources at VTS-S. Maneuvering heavy tracked and wheeled vehicles across even the best-suited landscapes can cause damage to vegetation and soils. For this reason, soils at the VTS-S require timely land rehabilitation efforts at appropriate intervals. Vegetation as well as soils can be damaged by regular use on areas such as trails, bivouac sites, and firing points. In addition, vehicles can be a source of invasive species propagules when relocated from other regions. Wildlife populations can also be harmed by field equipment training, small arms firing, or by mission-related wildfires.

The impact level of typical TNARNG training activities is given in Table 2.4. "Low" impact activities are those which generally will not disturb the vegetation or soil and will require no rehabilitation. "Medium" impact activities may cause some disturbance or change which may require minor rehabilitation or which may recover over time without aid. "High" impact activities typically cause significant change to the soils or vegetation of the area which will require timely attention to avoid or minimize long-term alteration of existing conditions. Some training activities may be conducted at different levels of disturbance.

Table 2.4: Military training and land use activities that may cause soil or vegetation disturbance. (Activities grayed out are not conducted on VTS-S).

Training Activities	Low Impact	Medium Impact	High Impact
Small unit infantry tactics	X		
Reconnaissance	X		
Terrain/map analysis	X		
Escape and evasion	X		
Infiltration	X		
Land navigation	X		
Patrolling	X		
Nuclear, Biological, Chemical training with	X	X	X
simulated agents			
Engineer reconnaissance	X		
Tactical bivouac occupation/displacement		X	X
Cold weather operations	X	X	X
Cover and concealment		X	
Field fortifications		X	X
Install/clear minefields			X
Construct obstacles			X
Breaching and clearing operations			X
Construct and maintain main supply routes	X	X	
Demolition training			X
Nonstandard fixed bridges		X	
Bridging and rafting operations		X	
Fording operations		X	
Mobility and countermobility			X
Weapons qualifications/familiarization		X	
Mechanized maneuvers (tracked)			X
Mechanized maneuvers (wheeled)			X
Artillery training (setup and firing)			X
Direct fire			X
Aerial operations	X		

Five basic management techniques can be used to minimize military training effects to the soil and vegetation resources: (1) limit total use; (2) redistribute use; (3) modify kinds of uses; (4) alter the behavior of use; and (5) manipulate the natural resources for increased durability. These will be discussed throughout the management plan. One example of modifying the kind of use is the use of simulators and simulations at VTS-S. Various high-technology methods have been implemented at VTS-S to provide for increased safety, better use of available space, and reduced effects of noise on natural resources by eliminating the need for live-fire in certain situations. Expanded use of simulators and better equipment can reduce maneuver damage to land and soils, while improving training realism.

Vehicle maneuvers, tracked and wheeled, have the potential to cause the greatest military related impact to the VTS-S ecosystem. Vehicles used by TNARNG range from High Mobility Multipurpose Wheeled Vehicles (HMMWVs) to Abrams tanks. Military vehicle training may involve single vehicle maneuvers up to platoon or squadron-sized elements. Soil compaction and erosion are the most probable results of vehicle maneuvers. Appropriate planning (e.g., avoiding steep slopes, highly erodible soil types, and wet soils) and preparation (gravelling of tank trails, etc.) can mitigate much substrate damage. Immediate repair of any damaged areas after training maneuvers ensures no net loss of training area.

Invasive pest plants (IPP) are one of the most immediate threats to native ecosystems in the southeastern U.S. These exotic species can reproduce prolifically and spread rampantly throughout an ecosystem, causing significant disruption to the natural system. They can be easily transported into new areas in the mud on vehicles. To minimize this threat, vehicles arriving at VTS-S must be washed thoroughly before entering the VTS-S training area.

Bivouacking has impacts similar to civilian campgrounds. Soil compaction and trampling of vegetation increase runoff rates and may lead to higher erosion. There may also be a change in vegetation composition to more damage and disturbance tolerant species. During wet conditions, vehicles may create ruts if pulled off-road. Rotation of sites and careful site selection can minimize the damage caused by bivouacking.

The greatest positive effect of the TNARNG mission on natural resources is the military presence. TNARNG land managers have instituted good land use practices such as reducing erosion and negative impacts on stream crossings and wetlands. Landscape disturbances (for example, agricultural tillage, reduction of forest and wildlife habitat for development, and much recreational vehicle damage) are avoided on VTS-S, so that natural communities are relatively undisturbed and are left to return to their natural compositions. After training, the land is evaluated by training site personnel for any damage. If repair is needed, it is initiated at that time to ensure minimal erosion or loss of training land is occurring. If impacts are substantial, training is rotated to another site until the first area has recovered and can be used again.

2.7 NATURAL RESOURCES NEEDED TO SUPPORT MILITARY MISSION

Due to the variety of units that utilize VTS-S, multiple environmental conditions are needed for training:

- Open woodland areas for bivouac
- Open fields for practice ranges and other training
- Wooded maneuver areas for foot and vehicle traffic
- Road networks for convoy training
- Pull-off points along roads
- Firing ranges
- Diverse, wooded terrain for land navigation course

According to the Training Site Manager, the current site conditions meet most training needs at VTS-S. The small size of the facility is its major limiting factor. However, some modifications to existing conditions will improve training opportunities.

The VTS-S boundary is ill-defined in many areas and accidental and/or purposeful trespass occurs regularly, posing a hazard to both training site users and the trespasser. Clearing of the fenceline and boundary will clarify the demarcation. Addition of a perimeter trail will further define the boundary, function as a firebreak, and provide access to the edges of the site for security and safety purposes.

Training Area 2 is a dense, largely unusable thicket of eastern redcedar. Reclamation of the old roadways in this area will provide training opportunities for the Bradley Training School, as well as creating a network of maintainable fire breaks.

The forest cover in TA 2 should be thinned to make off-road dismounted use of the area feasible. Thinning will also improve forest health and encourage a more diverse species assemblage. At the time that general thinning is conducted in this training area, one or two small (approximately 1 acre) sites will be cleared to provide platoon assembly areas. See Annex 1 (Forest Management Plan) for more details about planned timber harvests.

Unclear documentation and conflicting information have created confusion about the status of Training Area 3. At this time no training activities are conducted in TA 3 due to the uncertainties over allowable use. The land area is needed for training, however. When the situation is reconciled, the overstory should be thinned and existing openings should be enlarged for training purposes.

To achieve the currently desired missionscape, the VTS-Smyrna needs a cleared boundary fenceline and perimeter road, additional Bradley trails, thinning of the overstory and additional small clearings in TA 2, and access to TA 3. With these additions and modifications, the overall landscape of the VTS-Smyrna should continue to meet TNARNG training needs. Any significant change in mission will require that the missionscape be reexamined.

2.8 NATURAL RESOURCES CONSTRAINTS ON MISSION/MISSION PLANNING

Certain features of the natural environment represent constraints or potential limitations on training activities. Most significant at VTS-S are water quality, noise and encroachment issues, invasive species, and forest management activities. The challenge is to protect sensitive resources, or to promote their control in the case of invasive species, while still ensuring the full range of military training required by the mission.

Many sensitive areas can be identified prior to any training activity and incorporated into the ambiance of the activity in the form of safety, off-limits, or contaminated areas. This allows protection of the environment in conjunction with more realistic training scenarios.

2.8.1 Water quality

While the J. Percy Priest Reservoir (Figure 2.4) is used primarily to control flooding and to provide hydroelectric power, the reservoir system is widely used for recreation (e.g., fishing, boating, swimming, and camping), as well as a source of drinking water. As the current storm water drainage system directs all cantonment-originating runoff and most training area runoff directly to Stewart Creek, which flows directly into J. Percy Priest Lake, it is important that the users of VTS-S take every reasonable precaution

possible to minimize contamination of this large, municipal water source in order to comply with water quality regulations set forth by the State of Tennessee.

Materials used and stored at VTS-S, as well as at the neighboring airport and the former Sewart AFB, includes several types of fuels and oils, transmission fluids, antifreeze, various solvents, and many other hazardous materials. In addition to these chemical contaminants, erosion of soils found at VTS-S poses a serious threat to surrounding surface waters. Siltation is the primary cause of impairment for waterways in Tennessee (Price and Karesh 2002), including 303(d) listed portions of Stewart Creek and surrounding tributaries. Sedimentation of eroded materials into Stewart Creek and J. Percy Priest Lake destroys valuable wildlife habitat, reduces the intended storage volume of the reservoir, decreases water visibility, and increases water filtration costs.

2.8.2 Noise and Encroachment Issues

While VTS-S is located near relatively high populated areas, there have been no significant noise complaints at VTS-S to date. This is due primarily to the fact that the small arms range at the training site neighbors the Smyrna/Rutherford County Regional Airport, a facility with substantially greater noise concerns. The one exception to this is the presence of an approximately 135 acre research farm, managed by the Tennessee Wildlife Resources Agency located immediately west of the M203 range and northwest of the training site's small arms range. However, as this farm has no live-in residents and apparently houses office and storage only, noise complaints are not expected to become a problem.

Additional future encroachment issues at VTS-S are minimal due to the fact that nearly all surrounding land has either already been developed or is contained within the USACE-managed J. Percy Priest Lake and Wildlife Management Area.

2.8.3 Invasive Species

Large populations of several invasive species are found throughout VTS-S (see Chapter 3 and Annex 3). Most problematic of these are the extensive stands of common privet (*Ligustrum* spp.). Privet is found across the training site, in many places forming a dense understory layer that is difficult to traverse on foot and impossible to maneuver a vehicle through. Autumn olive (*Elaeagnus umbellata*), silverthorn olive (*E. pungens*), and multiflora rose (*Rosa multiflora*) also pose serious threats to native communities and impede maneuver capabilities on training areas. These shrubs form large clumps which are dense, thorny, and difficult to navigate through. Control of these and other invasive pest plants is necessary to avoid deterioration of existing training areas.

2.8.4 Forest Management

Active management of natural areas on the training site is required in order to support the training requirements of TNARNG users. The forests of VTS-S, especially the dense red cedar stands in TA2, need to be thinned to both increase available area for training maneuvers and to improve the overall health of the site's forest ecosystems. A Forest Management Plan was developed for VTS-S in 2006 (Thompson Engineering et al.; Annex A), providing a forest inventory as well as forest management prescriptions for each of the six training areas. Timber harvesting activities will be implemented following finalization of this INRMP in accordance with the plan in Annex A.

2.9 GEOGRAPHIC INFORMATION SYSTEM (GIS) ASSETS

TNARNG supports a Geographical Information (GIS) Branch which is responsible for all GPS/GIS activities in support of the CFMO-Environmental Office mission. The TNARNG CFMO GIS Branch provides secondary support of the ITAM mission as it applies to the Environmental activities. The GIS Branch provides mapping, data mining, data storage/retrieval, statistical analysis, and data modeling. As well as all data collection via GPS, surveying and research. In addition to required GIS/GPS functions the GIS Branch all provides first line Information Technology support, database development and web based publishing. Geospatial data must meet federal, DOD, Army, and NGB standards, including Federal Geographic Data Committee (FGDC) and Spatial Data Standards for Facilities, Infrastructure, and Environment (SDSFIE). All TNARNG sponsored projects will be incorporated into the TNARNG integrated Geodatabase in support of all Training Site facilities, maintained by the GIS Branch.

The GIS database includes all facilities data, ITAM data, facilities and environmental data, including but not limited to: roads, structures, infrastructure, fencing, utilities, cultural resources, and natural resources, conservation, compliance as well as topographic maps, digital elevation models (DEM), TINs, and aerial photographic coverage of all sites. All environmental projects include gathering of GIS data for inclusion within the system. Additional needs are programmed into the STEP system as they become apparent.

CHAPTER 3 PHYSICAL AND BIOTIC ENVIRONMENT

3.1 CLIMATE

Tennessee lies within the hot continental division of the humid temperate domain (Bailey 1996) and is characterized by relatively mild winters, warm summers, and generally abundant rainfall. Rutherford County, like the rest of Tennessee, is influenced by air masses from the Gulf of Mexico and is located far enough north to be frequently traversed by cold air masses from northern regions. Consequently, the county experiences large seasonal and even daily variations in temperature and humidity (True et al. 1977).

The following climatic data was obtained from the National Oceanic and Atmospheric Administration's National Climatic Data Center (2004).

Temperature: The average annual temperature for 1971-2000 was 58°F. July and August are the warmest months with average daily maximum temperatures of 89°F. January is the coldest month, with an average maximum temperature of 46°F and an average minimum temperature of 25°F.

Precipitation: Normal annual precipitation measured during the years 1971-2000 for Murfreesboro, TN, near VTS-S, was approximately 55 inches. Annual snowfall (usually between the months of November and March) average is four inches. Over most of the state, the greatest precipitation occurs in winter and early spring; fall tends to be the driest season for the state. Severe storms have been relatively infrequent in Rutherford County; however, tornados have been reported in the county. The area is too far inland to experience much damage from tropical storms. Hailstorms occur about twice a year, mostly in the spring. Heavy snowstorms are infrequent; snow in winter seldom persists for more than a few days.

The length of the growing season is linked to climate and topography. The average growing season in Rutherford County is 193 days (6.3 months). Mean spring (March through May) temperature is 57°F, with average daily temperatures of 48.3°F in March and 65.7°F in May. Fall (September through November) temperatures are slightly higher than spring temperatures, with a mean temperature of 59°F.

Relative Humidity: Throughout most days, relative humidity varies inversely with temperature and is, therefore, highest early in the morning and lowest late in the afternoon. The annual relative humidity average ranges from 60 percent in the afternoon to 85 percent in the morning. An annual variation of relative humidity also occurs; the average daily values are higher in winter and lower in spring (True et al. 1977).

Wind: The prevailing winds are southerly; however, the wind changes direction frequently. The average windspeed is about six miles per hour. Winds are usually lighter early in the morning and stronger early in the afternoon (True et al. 1977).

3.2 PHYSIOGRAPHY AND TOPOGRAPHY

Rutherford County lies within the physiographic region known as the Central Basin of Tennessee. The topography of this portion of the Central Basin is characterized by gently rolling to nearly level lands with elevations ranging from 490 to 1,352 feet above mean sea level (True et al. 1977). Land surface elevations at VTS-S generally fall between 490 and 550 feet. Site topography is generally flat to gently rolling and slopes from west to east toward Stewart Creek.

Karst topography is prevalent over much of the Central Basin, especially within the Inner Basin. Caves and sinkholes, cavities formed when groundwater dissolves portions of limestone bedrock, are two typical features of karst terrain. Six caves lie within six miles of VTS-S, most of which occur in Ridley Limestone, the formation underlying most of the training site; however, no caves are known to exist at VTS-S. A number of sinkholes are present on the grounds, with concentrations in the northeast corner of the site in Training Area 2 (TA 2). A survey of karst features on VTS-S was conducted in 2005 (Dynamic Solutions, LLC) that found eight discernable sinkholes, all of which were located in TA 2 (Figure 3.2). Of these eight, at least two represent immediate hazards to those traveling off-road in that portion of TA 2 as they have vertical openings at ground level. All documented sinkholes were marked with bright flagging and warning signs. There is potential for existing sinkholes to expand or for more sinkholes to develop as cavities created by karst activity may collapse suddenly creating visible sinkholes; therefore, monitoring of karst features should be done on a regularly scheduled basis at VTS-S.

3.3 GEOLOGY

3.3.1 Geologic Formations

The inner basin of the Central Basin is dominated by limestone formations of Ordovician age, including the formations composing the Stones River Group which are the Carters, Lebanon, Ridley, Pierce, and Murfreesboro Formations. All five of these formations are represented at VTS-S (Table 3.1).

Table 3.1 Geologic Formations of the Stones River Group

Formation	Characteristics				
Carters Limestone	Fine-grained, yellowish brown limestone; thin-bedded in upper part; thicker bedded and				
	slightly cherty with scattered mottling of magnesian limestone in lower part. Contains the				
	bentonite beds. Thickness 500 to 100 feet.				
Lebanon Limestone Thin-bedded, grey limestone with calcareous shale partings. Thickness 80 to 100 feet.					
Ridley Limestone	Thick-bedded, brownish grey limestone, fine grained with minor mottling of magnesian				
	limestone; slightly cherty. Thickness 90 to 150 feet.				
Pierce Limestone	Grey, thin-bedded limestone with shale partings. Thickness up to 25 feet.				
Murfreesboro	Thick-bedded, dark grey, fine-grained limestone; somewhat cherty in upper part.				
Limestone	Maximum exposed thickness 70 feet.				

(From Hardeman 1966)

3.3.2 Seismicity

The VTS-S is located in the outer periphery of the New Madrid Seismic Zone (NMSZ), the most seismically active zone east of the Rocky Mountains. The NMSZ has produced damaging earthquakes in the past, including at least three earthquakes estimated to have had moment magnitudes of 8.0 or greater between 1811 and 1812. According to a USGS earthquake-predicting model (USGS 2002), however, there is a one percent probability of an earthquake occurring in Rutherford County of magnitude 5.0 or greater within the next 100 years as VTS-S is located over 160 miles from the most eastern portion of the NMSZ.

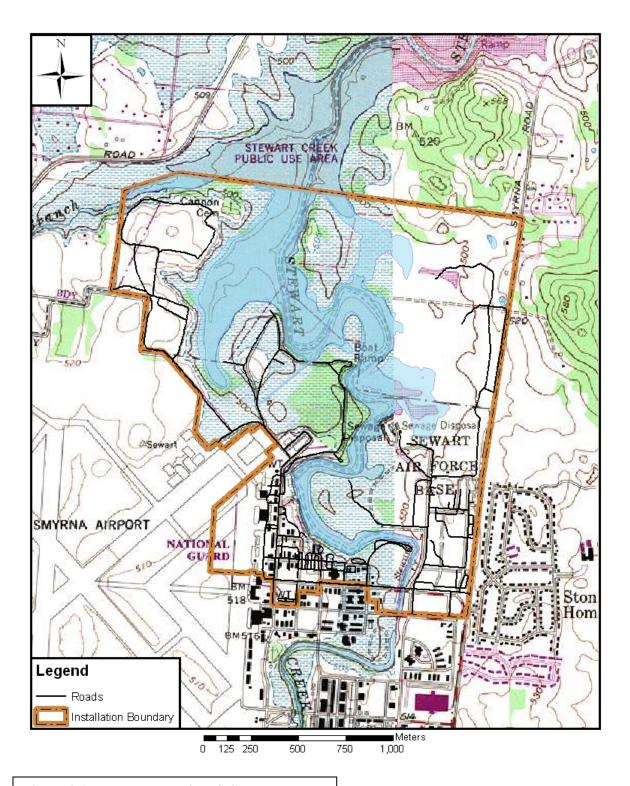


Figure 3.1: Topography of VTS-Smyrna

3.3.3 Petroleum and Mineral Resources

Rutherford County is a major producer of crushed limestone (Tennessee Division of Geology/U.S. Geological Survey 2004). No oil or gas is produced in Rutherford County. There is no commercial utilization of mineral resources on VTS-S.

3.4 SOILS

The United States Department of Agriculture Natural Resources Conservation Service (USDA-NRCS) (formerly named the Soil Conservation Service) completed a soil survey of Rutherford County in 1977 (True et al.). Descriptions of soils found on the following pages were derived from this publication. While the soils map (Figure 3.2) was compiled using the most recent data obtained from the NRCS, there are areas on VTS-S such as the landfill on TA3 and the former sewage treatment plant on TA2 (both described as Bradyville-Urban land complex) that should be reevaluated to improve accuracy and planning.

3.4.1 Soil Descriptions (from True et al. 1977)

Soils on VTS-S are mapped in two major soil associations: Rock Outcrop-Talbott-Barfield Association and Bradyville-Lomond-Talbott Association. The soil associations are generalized categories of soil series and types that occur together in a geographical location. They are named for the dominant soils present, but several other similar soils may be included. Ten soil series that occur either singly or in combination in 15 distinct map units (plus "water") were identified on VTS-S (Table 3.2 and Figure 3.2).

Parent material affects soil mineralogy, soil texture, and the internal drainage properties of soils. Soils at VTS-S are derived from weathered sandstone or limestone bedrock, creating the four primary soil components: residuum, colluvium (soil and weathered rock transported downhill by gravity), alluvium (soil and weathered rock transported by flowing water), and loess (deposits of wind-blown silt). Soils adjacent to J. Percy Priest Reservoir are susceptible to periodic flooding, tend to be poorly drained, and have slower permeability than upland soils. They become very slippery when wet and susceptible to compaction. Other properties of soils at VTS-S influencing their use and management are moderate erodibility, low soil strength, high shrink-swell potential, and high content of gravel or rocks. The majority of the soils found at VTS-S embody these characteristics.

The Armour series is found in valleys and alongside streams in the Central Basin and is comprised of well-drained, deep, loamy soils. These soils formed from deep, old alluvium and underlying clay-derived limestone. Depth to underlying bedrock may range anywhere between 30 inches and 8 feet. Slopes range from 0-5 %. It is moderately acidic and well suited for cropland, pasture, and woodland uses. When located on a slope, these soils are severely erodible.

The Arrington series consists of deep, loamy, well-drained soils found primarily in bottoms and depressions. Upper silty layers of this series may be 30 to 40 inches deep with dense, hard clay found beneath. These soils formed in recently deposited sediment washed from limestone-derived soils. Slopes range from 0-2 %. It is considered well suited for cropland, pasture, and woodland uses. Puddling and rutting may occur from wheeled and tracked equipment when the soil is wet.

The Bradyville series is generally found on upland sites and consists of deep, well-drained soils. Limestone bedrock is typically found 40 to 60 inches deep. These soils formed in a clayey residuum weathered from limestone. Slopes range from 0-12% and may erode very easily. Soils in this series

Table 3.2 Soil types on VTS-S

(Figure 3.1) Am Ar	Armour Silt Loam, 0-5 % slopes	Acres
Ar	Armour Sitt Loam, 0-5 % stopes	14.1
	Arrington Silt Loam, depressed and occasionaly flooded	9.8
BrA	Bradyville Silt Loam, 0-2 % slopes	3.1
BrB	Bradyville Silt Loam, 2-5 % slopes	47.9
BrC2	Bradyville Silt Loam, 5-12 % slopes, severely eroded	22.1
BsB3	Bradyville Silty Clay/Loam, 2-5 % slopes, severly eroded	3.8
BtC	Bradyville-Rock outcrop complex, 2-12 % slopes	25.3
Bu	Bradyville-Urban land complex	469
CuB	Cumberland Silt Loam/Clay, 2-5 % slopes, moderately to severely eroded	122.8
CuC2	Cumberland Silt Loam, 5-12 % slopes, eroded	19.7
GRC	Gladeville-Rock outcrop-Talbott Association, rollling	≤ 1.0
HcA	Harpeth Silt Loam, 0-2 % slopes	57.5
Lo	Lomand Silt Loam, 0-5 % slopes	167.4
Ly	Lynnville Silt Loam, floodplain	≤ 1.0
Pd	Pits and Dumps	29.8
	Total Soil Acreage	*992.3
W	Water	171.7

^{*} Total soil acreage may differ from the 868 acres presented in Chapter 2.1 due to the varying waterlevels of the J. Percy Priest Reservoir

cover approximately 78 acres (8%) at VTS-S. In areas with low grade, these soils are well suited for cropland and pasture uses. In steeper areas, however, rock outcrops may interfere with the use of cultivation and harvest equipment, limiting land use to pasture. Bradyville soils have very low strength and are poorly suited for most road construction.

The Bradyville-Urban land complex is found on portions of the training site that have been artificially filled and sculpted or smoothed for industrial development, paving, and landscaping using heavy machinery. In the remaining undisturbed areas, soils of the Bradyville series are dominant. Using available NRCS data, this describes the cantonment area, all of TA3, and the southern tip of TA2. Combined, this complex covers 469 (47%) acres of the training site.

The Cumberland series consists of very deep, well-drained soils that are typically found on high stream terraces and uplands. Typical depth to bedrock may range from 5 to 8 feet but can be greater. These soils were formed in alluvium and in the underlying residuum weathered from limestone. Approximately 14% of VTS-S is covered by soil in this series. Slopes range from 0-12%. This soil series is well suited to cropland, pasture, woodland, or construction. Erosion control practices are essential at higher slopes.

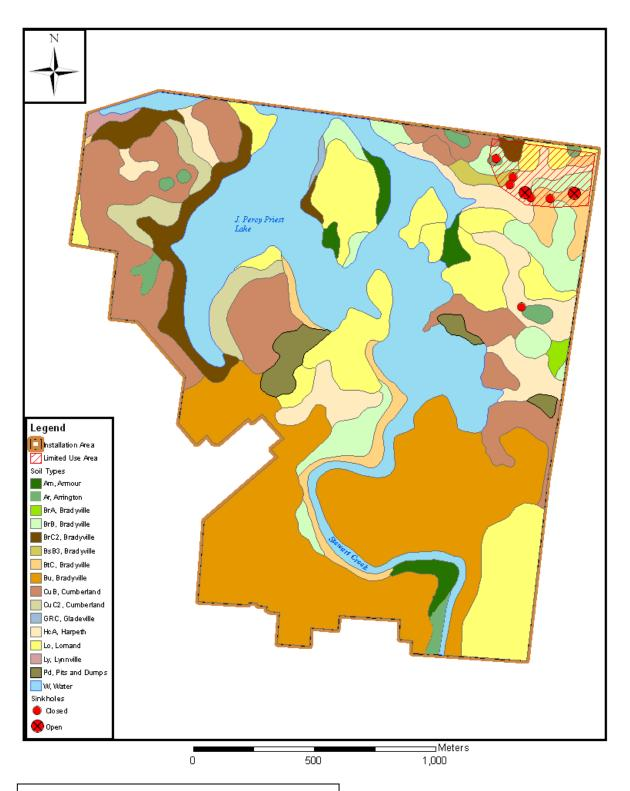


Figure 3.2: Soil Types on VTS-Smyrna

The Gladeville-Rock outcrop-Talbott Association is generally 40 percent Gladeville soils, 20 percent limestone rock outcrop, and 15 percent Talbott soils, with the remainder being a patchwork of other local soil types. Gladeville soils are thin and clayey with large outcrops of bouldery limestone. This association is often described as "gladey," implying the presence of limestone cedar glades. This land is best suited for redcedar woodlands.

The Harpeth series is mostly found in upland depressions and toe slopes at VTS-S and consists of deep, loamy, well-drained soils. These soils were formed by a thin layer of loess with limestone-derived residuum. Depth to bedrock ranges from 5 to 8 feet. Slopes range from 0-5%.

The Lomond series consists of deep, loamy, well-drained soils formed in deep alluvial deposits or in mixtures of loess and alluvial deposits. Slopes range from 0-5%. These soils are located in inland and lakeshore uplands on VTS-S. Depth to bedrock is generally less than 60 inches.

The Lynnville series is most often found in floodplains and in upland depressions. Soils consist of very deep, moderately well-drained soils. These soils formed in loamy alluvium on floodplains and, at VTS-S, are nearly level. The water holding capacity of these soils is quite high and runoff is slow. While there is only a small area at VTS-S containing these soils (NW corner of TA6), care should be taken to avoid wheeled or tracked vehicle use on them when soils are saturated.

The Pits and Dumps land type is typified by highly modified areas containing excavations, garbage dumps and open pits. At VTS-S, the areas most fitting this description may be found on TA3 where there are several old landfill sites. In its present state, this area is not to be used for training.

3.4.2 Soil Erosion Potential

Soil erosion potential, or erosivity, is of particular importance in an area that is subject to the effects of armored vehicular training. Tracked and wheeled vehicles should be used where most appropriate on the training site. It is important to consider the ability of the soil to withstand or recover from the effects of armored vehicular training. Soil erosion potential is principally influenced by rainfall (R), slope length and gradient (LS), soil texture or erodibility (K), cover protecting the soil (C), and special practices (P) such as terracing or planting on the contour. Humans control only the C and P factors. Factors R, K, and, to some extent, LS are inherent to the soils' geographic location, topography, and physical properties and are generally not influenced by humans. The Universal Soil Loss Equation (A=RxLSxKxCxP) uses these factors to estimate the average annual soil loss due to sheet and rill erosion for a specific soil with specific management. It provides an estimate of soil loss in tons per acre per year. It does not include other sources of erosion, such as gully or bank erosion.

Interpretation of the data found in the soil surveys reveals that potential for significant soil erosion (Figure 3.3) and compaction (due to clayey composition and general wetness) are the primary problems affecting the soil resources at the VTS-S site. Without proper conservation strategies in place, VTS-S could lose land appropriate for training. The erosion index (EI) shows the soils' potential for erosion over a given period of time (Table 3.3) considering the effects of rainfall, erodibility, and slope, and adjusting for differences in soil erosion tolerance.

The Bradyville and the Cumberland soil series are the most erodible soil types found at the training site (Figure 3.3 and Table 3.3). While none of the soils at VTS-Smyrna are considered "highly erodible," nearly half of the soils at VTS-S require some special consideration to minimize impact from training. Utilization of special conservation practices makes it possible to not only train on the soils at VTS-S without causing excessive damage, but also to more easily repair any damages that may be incurred.

Table 3.3 Soil erosion potential

Soil Symbol	Acreage	Slope (%)	LS Minimum	LS Maximum	T- factor	K- factor	Erosion Index (EI)	HEL Class
AmA 1	10.6	0 to 2	0.05	0.33	5	0.43	1.1-7.1	NHEL
AmB ¹	3.5	2 to 5	0.13	0.87	5	0.43	2.8-18.7	NHEL
Ar	9.8	0 to 2	0.05	0.47	5	0.37	0.9-8.7	NHEL
BrA	3.1	0 to 2	0.05	0.3	3	0.43	1.8-10.8	NHEL
BrB	47.9	2 to 5	0.13	1.1	3	0.43	4.7-39.4	PHEL
BrC2	22.1	5 to12	0.56	3.32	3	0.43	20.1-119.0	PHEL
BsB3	3.8	2 to 5	0.14	0.84	3	0.43	5.0-30.1	PHEL
BtC	25.3	2 to 12	0.13	4.02	3	0.43	4.7-144.1	PHEL
Bu	469	0 to 2	0.05	0.35	3	0.43	1.8-12.5	NHEL
CuB ²	121.7	2 to 5	0.13	1.1	5	0.37	2.4-20.4	NHEL
CvB3 ²	19.7	2 to 5	0.44	4.49	5	0.37	8.1-83.1	NHEL
CuC2	1.1	5 to 12	0.13	0.81	5	0.37	2.4-15.0	PHEL
GRC	1	2 to 15	0.13	2.27	1	0.17	5.5-96.5	PHEL
HcA	57.5	0 to 2	0.05	0.35	5	0.43	1.1-7.5	NHEL
LoA ³	101.2	0 to 2	0.05	0.35	5	0.43	1.1-7.5	NHEL
LoB ³	66.2	2 to 5	0.13	1.1	5	0.43	2.8-23.7	NHEL
Ly	1.0	0 to 2	0.05	0.3	5	0.37	0.9-5.6	NHEL
Pd	29.8	12 to 20	1.75	0.32	5	0.43	37.6-140.6	PHEL

LS = Topographic factor (length and steepness of slope)

Data obtained from SAIC 2000

HEL Class: **NHEL** = not highly erodible land; **PHEL** = potentially highly erodible land.

T = Tolerable soil loss (acres/year)

 $[\]mathbf{K} = \text{Soil erodibility factor}$

EI = Erosion Index

¹ Soil mapping units combined and represented by symbol "Am" in Figure 3.1

² Soil mapping units combined and represented by symbol "CuB" in Figure 3.1

³ Soil mapping units combined and represented by symbol "Lo" in Figure 3.1

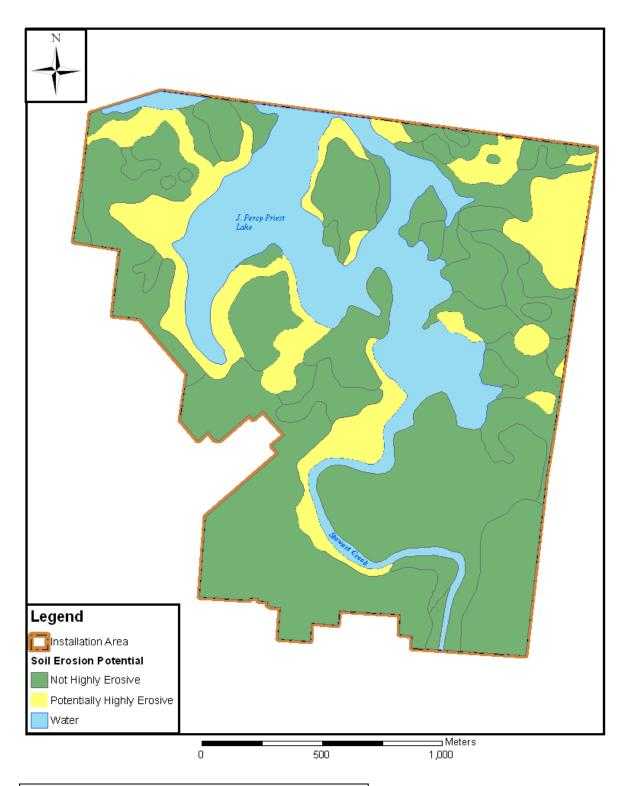


Figure 3.3: Soil erosion potential on VTS-Smyrna

3.4.3 Prime Farmland

Approximately 391 acres of the VTS-S soils are recognized as prime farmland soils; however, they are not currently managed to produce food, feed, forage, fiber, and oilseed crops. Soils were actively farmed prior to 1970 when the USACE granted TNARNG a license to use the site. The TNARNG utilizes the site for the primary purpose of military training, which takes precedence over agricultural land use at this time.

3.5 WATER RESOURCES

3.5.1 Surface Water

VTS-S is located within the Stones River Watershed (USGS Hydrologic Unit #05130203) (Figure 3.4), which includes approximately 589,440 acres (921 square miles) of land and water and ultimately drains into the Cumberland River. Perennial surface water features at VTS-S include Stewart Creek and the J. Percy Priest Reservoir (Figure 3.5).

Stewart Creek is a fourth-order stream that drains a watershed area of 44,608 acres (69.7 square miles) that encompasses crop and livestock agriculture as well as the urbanized region of Smyrna and the training site. Stewart Creek enters the VTS-S on the southeastern border, approximately 1,000 feet west of the eastern site boundary. The creek generally flows northward, but also meanders westward and eastward before merging with the J. Percy Priest Reservoir.

The J. Percy Priest Lake, into which Stewart Creek flows, is an impoundment of the Stones River covering approximately 14,200 acres (22.2 square miles). The USACE maintains the lake, which provides recreation, hydroelectric power, and flood control to surrounding areas. Water from J. Percy Priest Lake is also the primary source of drinking water for several neighboring communities. The lake's winter and summer pool levels are maintained at 480.0 and 483.0 feet above mean sea level (AMSL), respectively. The maximum pool level of the reservoir (flood-control storage level) is 504.5 feet AMSL (USACE 2006).

3.5.1.1 Drainage Systems

The Stones River watershed drains portions of Rutherford, Wilson, Cannon, and Davidson Counties before emptying into the Cumberland River in eastern Davidson County. The Cumberland River joins the Ohio River, near Paducah, Kentucky, and the Ohio flows into the Mississippi River east of Charleston, Missouri. The Mississippi River eventually drains into the Gulf of Mexico.

Storm water runoff from the installation's cantonment area flows northeast and is directed to Stewart Creek via open-flow ditches and limited sewer lines and is not treated before entering the creek. This storm drainage system was designed by the U.S. Air Force and dates from the World War II era. Drainage from the training areas flows into Stewart Creek, as well, by way of surface swales and wet weather conveyances.

Main tributaries to Stewart Creek include Rocky Fork, Olive Branch, Harris Branch, and Rock Spring Branch. All of these waterways are upstream of the portion of Stewart Creek that flows on VTS-S.

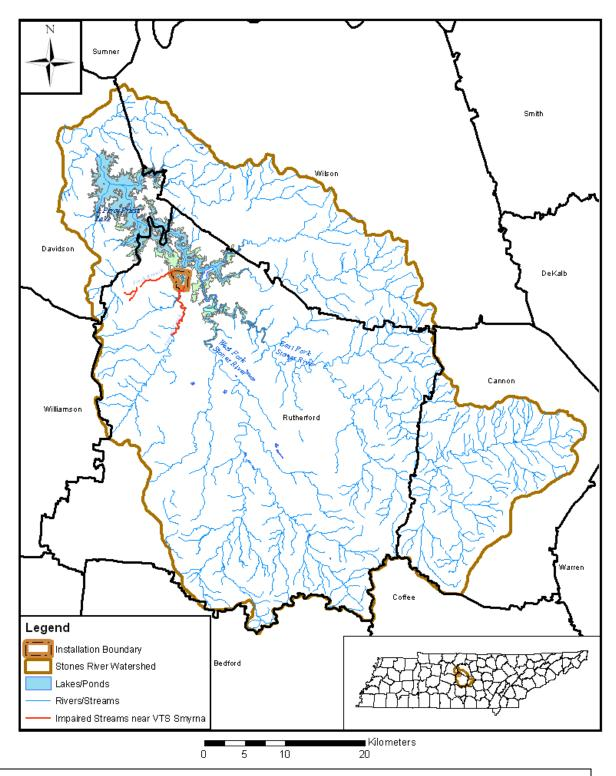
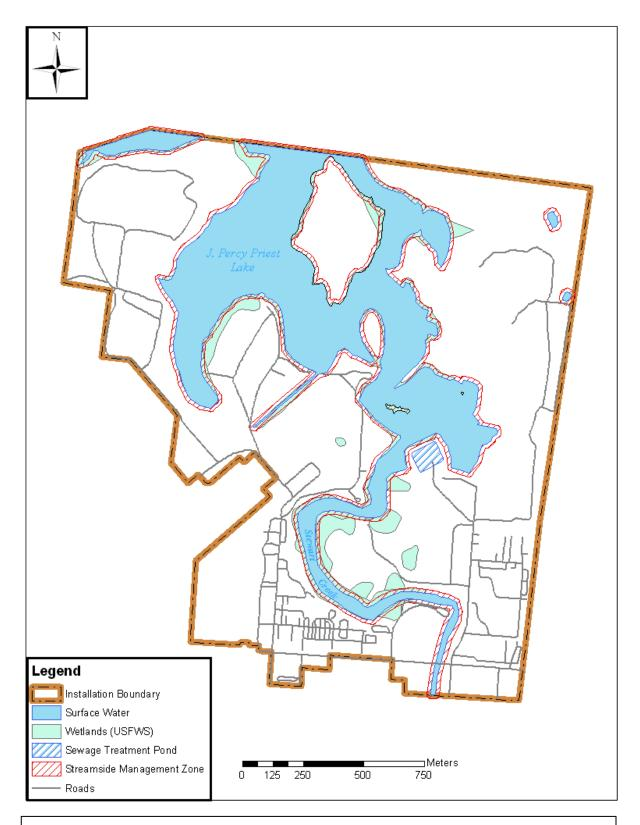


Figure 3.4: Stones River Watershed, noting impaired streams on or near VTS-Smyrna.



 $\label{eq:Figure 3.5: Surface water resources on the VTS-Smyrna. }$

3.5.1.2 Floodplains

Approximately 200 acres of the training site are inundated by J. Percy Priest Lake for at least part of the year. At winter draw-down of the lake, a significant portion of that acreage is a mudflat. Approximately 80 percent of the undeveloped areas of the training site lie within the 100-year floodplain.

According to the U.S. Federal Emergency Management Agency (2007), the area including and immediately surrounding VTS-S is located in an area of high flood risk. This designation indicates that there is a 1% chance of flooding at the training site each year, and that there is a 26% chance of onsite flooding during the next 30 years. This risk is mitigated to a certain degree by the ability of USACE engineers to lower water levels at J. Percy Priest Lake in anticipation of excessive precipitation; however, such scenarios may not always be predicted. In some cases, reservoir levels may need to be allowed to reach the maximum flood storage capacity of 504.5 feet AMSL. Restrictions are placed on construction and other land altering activities below the 508-line (508 feet AMSL; Figure 3.5) on all properties bordering J. Percy Priest Lake, including VTS-S, to allow the USACE the ability to flood this region, if necessary (see Section 2.1.2).

May 2010 Flooding: A series of unusually strong storms fed by a stationary front bringing humid, tropical air up the Mississippi River valley dropped up to 15" of rain in a two-day period (May 1-2, 2010). Over 13" was recorded in Nashville. This storm system caused record flooding in west and middle Tennessee, including the Cumberland and Tennessee Rivers. The J. Percy Priest dam was nearly overtopped during this flooding, as were other dams in the Cumberland system, and the spillway gates were opened to avoid overtopping. The peak water level recorded by the USACE for J. Percy Priest dam was 504.9' MSL (USACE 2010). As Figure 3.6 shows, much of the undeveloped portion of the VTS-S was flooded during this event. No structures were affected, however, and overall damage on the training site was minimal.

In April 2011, high water again closed several recreation areas along J. Percy Priest Lake, although there was not substantial flooding in the region. On the VTS-S, portions of the training areas were again inundated, but there was no significant damage or impact on training.

3.5.2 Ground Water

VTS-Smyrna lies above the Central Basin aquifer which consists of generally flat-lying carbonate rocks of Ordovician to Devonian age and underlies the Central Basin physiographic province. Ground water is stored in and moves through solution-enlarged vertical joints and horizontal bedding planes. Wells commonly yield 5 to 20 gallons per minute and are an important source of drinking water throughout much of the Central Basin.

The flow system in the Central Basin aquifer is generally 300 feet or less below the surface. Ground water depth at VTS-S ranges from two to three feet near Stewart Creek to as much as 40 feet at the training site's highest elevations. Ground water is recharged via the percolation of precipitation into the Central Basin aquifer. Nevertheless, some fractures and faults through the Central Basin aquifer system may allow recharge to the underlying Knox aquifer, whose upper formations can also provide substantial quantities of water to wells in the Central Basin at depths of 1000 feet or more (Brahana and Bradley 1986).



Figure 3.6: Flooding on VTS-Smyrna on 4 May 2010. Dark blue indicates known flooded areas; light blue indicates extrapolated flooding.

Ground water at VTS-S, and throughout most of the Central Basin, is rich in carbonic and other organic acids which slowly dissolves the limestone bedrock (Lose and Assoc. Inc. 1994). The resulting voids in the carbonate rock may eventually form extensive cave networks or collapse and create sinkholes or depressions on the ground's surface. Geologic features formed in such scenarios are termed "karst" topography and are found throughout Middle Tennessee. The nature of karst features allows surface and ground waters to have more direct contact and significant interactions with one another, thereby underlining the importance of responsible management of each system.

There are numerous sinkholes in the northeastern corner of the training site (see Section 3.2; Figure 3.2), each of which is individually marked and flagged. Two of these of these have small, inconspicuous openings at the surface but are deep and potentially hazardous to VTS-S personnel, contractors, or trespassers should they decide to travel into the off-road area. Access is restricted to foot traffic in these areas and training exercises are not recommended. The sinkholes have been posted to indicate restricted access, but further determination and marking of the potential use of the entire area is needed.

3.5.3 Water Quality

Stewart Creek's designated use classification, according to the Tennessee Department of Environment and Conservation (TDEC) Rule 1200-4-4, includes fish and aquatic life, recreation, irrigation, and livestock watering and wildlife. From Harris Branch to Rock Fork Creek (Figure 3.4), Stewart Creek is partially supporting of the designated uses listed above (EPA 1998, 2007). "Partially supporting" means that water quality is considered moderately impacted by pollution and that water quality criteria are exceeded with some frequency. The primary sources of contamination to Stewart Creek are siltation, suspended solids, and nitrate pollution originating from above ground and storm sewer runoff in surrounding urban and industrial areas as well as flow alteration from construction activities.

Some portions of Stewart Creek are listed on the State of Tennessee's 303(d) list for nitrate contamination and for loss of biological integrity due to siltation (TDEC 2008). This designation applies to 7 miles of Stewart Creek upstream of VTS-S and ends approximately 550 yards downstream from the southern boundary of VTS-S (EPA 2007). Several tributaries of Stewart Creek are also impaired for the same reasons, including Finch Branch, which empties into J. Percy Priest Lake just outside the most northwestern boundary of VTS-S.

3.5.3.1 Water Quality Assessments

An initial water quality assessment was conducted on the portion of Stewart Creek within the boundaries of the VTS-S during the fall (low-flow) of 1998 and the following spring (high flow) (SAIC 1999). Two stations were sampled: one upstream in Stewart Creek off the shore of TA3 and the second off the shore of TA5 where the creek widens into the reservoir.

Results from this study indicated that water quality in Stewart Creek on the VTS-S was generally good, with low concentrations of toxic metals, nutrients, anions, and fecal coliform. Inconsistent results were found for several analytes. In the December 1998 sampling, potassium, chloride, sulfate, total dissolved solids, and total organic carbon were higher than the April 1999 sampling date. Higher December concentrations were most likely due to lower flows and lower temperatures. All of the concentrations were within ranges expected to be harmless to aquatic biota. Higher concentrations of calcium, total fecal coliform, and total suspended solids were found during the April 1999 sampling period. Based on the measured parameters, the water quality at the two sites sampled is sufficient to support benthos and fish communities.

Biosurveys of the benthic macroinvertebrate communities at each sampling point were also performed during this baseline study. Results revealed that relatively few taxa and numbers of individuals occupied Integrated Natural Resources Management Plan

43
VTS-Smyrna

the waters of Stewart Creek at the time of survey. This lack of population density and diversity was attributed to low habitat availability, an intrinsic feature of many embayments, as well as potential point source discharges found upstream of the training site's surface waters. While neither of these impacts appears to be aggravated by the activities occurring at VTS-S, these results highlight the need to take extra care to avoid soil erosion, sedimentation, and imposition on Streamside Management Zones on the facility.

More recent water quality data (54 sampling events spanning 2001-2007) has been obtained from TDEC's Division of Water Pollution Control (unpublished data) at Stewart Creek sample sites 0.8 to 13.7 miles upstream from VTS-S. Mixing and backflow of waters from impoundments such as J. Percy Priest Lake into upstream tributaries make analysis of such a wide range of sampling sites necessary. During these sampling events, E. coli and fecal coliform samples were collected that exceeded 126 colony forming units per 100 ml (TDEC Water Quality Rule 1200-4-3-.03) on at least 28 out of 54 sampling events for E. coli and 27 out of 56 sampling events for coliform. Higher levels of both E. coli and coliform occurred during winter months.

Dissolved oxygen (DO) levels in water samples taken from the 2001-2007 time period noted above were within designated water quality standards during this same period of sampling. The State of Tennessee's General Water Quality Criteria states that DO levels for wadeable streams in subecoregion 71i "shall not be less than a daily average of 5.0 mg/l with a minimum DO level of 4.00 mg/l." A reading taken September 19, 2006 of 4.23 mg/l is below the required daily average of 5.0 mg/l. The available data suggests that this is the only sample taken on this day indicating a violation of the daily average of 5.0 mg/l waster quality standard. However, this appears to be a one time event; sampling data from before and after the 4.23 mg/l result were all above the 5.0 mg/l standard.

Other parameters monitored during TDEC sampling include metals such as cadmium, nickel, copper, arsenic, iron, aluminum, silver, and zinc, and nutrients including phosphorus, nitrogens and sulfate. Monitoring for these parameters indicated levels well within acceptable water quality standards.

A follow-up aquatic habitat survey was conducted in 2007-8 for the purpose of reassessing water quality and aquatic habitat quality and describing the macroinvertebrate and fish communities on VTS-S (URS 2009). Sampling was conducted at eight locations – five in the lake and three in the flowing portion of Stewart Creek – in November-December 2007 and in March 2008. Three of the sampling points were reference points located beyond the training site boundaries: two were in bays of the lake downstream of VTS-S and one was located on Stewart Creek upstream of the training site.

Water quality was found to be generally good and conducive to supporting a diverse aquatic community. Measured variables including pH, dissolved oxygen, conductivity, turbidity, nitrogen concentration (measured as total kjeldahl nitrogen), hardness, and total suspended solids were within regulatory limits at both lake and stream stations. Dissolved oxygen measurements did show substantial variation among the sampling points that suggests it is impacted by point source input from the sewage treatment plant upstream of the VTS-S.

Stream habitat was considered not impaired under the Tennessee Department of Environment and Conservation protocol for stream habitat assessment. The lake stations had poor habitat in the open water areas due to silty substrate, but the shoreline habitat was generally good.

The macroinvertebrate survey found low diversity of benthic invertebrates at both the stream and lake sampling points. Both sampling events found a much lower number of individuals and of species than in the 1999 survey. This difference may have been caused by sampling location discrepancy: the

macroinvertebrate samples in 2007-8 were collected in open water habitats which typically support less diversity than shoreline sites. Fish were abundant at both sampling periods, but diversity scores indicate that the fish community is fair to poor at all locations. The predominance of omnivorous species and low numbers of more sensitive carnivore or insectivore species were responsible for the low diversity scores; however, the results from the training site samples were consistent with the reference points from beyond the site boundaries.

These water quality studies should be repeated regularly to identify changes from previous investigations. In addition, as more thorough macroinvertebrate study is recommended to determine whether the variation between the 1999 and 2008 results is due to differing sampling efforts or degradation of the macroinvertebrate population.

3.5.3.2 Streamside Management Zones

Maintaining vegetative buffers (i.e., undisturbed woody vegetation) commonly called Streamside Management Zones (SMZs) along streams and other waterways is an extremely effective water pollution control measure. Such buffer zones filter and decrease velocities of stormwater runoff, protect banks from channel erosion by stabilizing soils, provide flood control, and help support various aquatic and streamside habitats.

The Town of Smyrna's Water Quality Buffer Zone Policy requires that a vegetation buffer zone extend a minimum of 2 times the width of the channel on either side of the channel of all perennial and intermittent stream waterways and wetlands (see Section 5.1.5 for more detail). This requirement applies to VTS-S along the banks of Stewart Creek up to its confluence with J. Percy Priest Lake. As Stewart Creek has been impounded by the J. Percy Priest Dam, the current channel width is not that of a true stream, the waterway type for which this guidance was written. Therefore, a uniform 50 foot SMZ will be demarcated and maintained along either side of the Stewart Creek shoreline at VTS-S (Figure 3.5). Similarly, the USACE requires that vegetation buffers of 50 feet be maintained along all shores of J. Percy Priest Lake. This measurement is taken from the shoreline when the lake is at summer levels. Mapping and posting of SMZs along the waterways of VTS-S was completed in 2009-10.

3.5.3.1 Water Supply

Potable water for VTS-S is supplied by the Town of Smyrna from J. Percy Priest Reservoir. The town of Smyrna can provide up to 8,000,000 gallons per day for the local community. A storage tank on the training site has the capacity to hold 500,000 gallons of water.

3.5.3.2 Wastewater Discharge

All domestic wastewater at VTS-S, as well as process wastewater produced from the CSMS, including its associated wash rack, is discharged to the Town of Smyrna sanitary sewer system. The industrial processes that generate wastewater at the AASF, CSMS, and FMS include, in part, floor cleaning, parts washing, and equipment washing at the washracks. The CSMS also has a paint booth operation that generates wastewater. Wash racks located at the FMS and the AASF are discharged to J. Percy Priest Lake through the stormwater system. Wastewater from all washracks passes through oil/water separator devices before being discharged. Industrial stormwater from AASF, CSMS, and FMS is discharged directly to Stewart Creek and/or J. Percy Priest Lake. Outside the cantonment on VTS-S, portable sanitary units are used and wastes are removed by permitted, licensed septic haulers.

The stormwater system at VTS-S is outdated and in need of modification. Particular updates needed include the installation of new water quality units into the existing drain line that serves the flight line Integrated Natural Resources Management Plan

45
VTS-Smyrna

area and installation of a new "oil stop" valve into the existing drain line from the aviation fuel farm. This would provide primary treatment to the stormwater being conveyed to Stewart Creek by reducing the amount of sediment, floatables, and free oil and grease present in the site's stormwater emissions. In addition, the total number of stormwater outfalls into J. Percy Priest Lake and Stewart Creek need to be reduced. Stormwater flows should be separated so that the industrial flows from the AASF and Shop areas are directed to one or two dedicated outfalls.

3.6 WETLANDS

To meet the definition of "jurisdictional wetland" under Section 404 of the Clean Water Act, an area must exhibit three traits: (1) hydrophytic vegetation, (2) hydric soil, and (3) wetland hydrology. Areas that are periodically wet but do not meet all three criteria are not jurisdictional wetlands subject to section 404 of the Clean Water Act. Areas that have been disturbed or that are classified as problem area wetlands, however, may not meet all three criteria due to man-induced alterations, but are still considered jurisdictional wetlands. Wetlands store water and minimize flooding. They also filter sediment, excess nutrients, and other impurities from water as it is stored. The aquatic vegetation found in wetlands protects shorelines from erosion and provides food and cover for wildlife. Wetlands provide habitat for micro- and macro-invertebrates that use or break down nutrients and contaminants.

3.6.1 Wetlands Vegetation

In 2000, SAIC conducted an inventory of wetlands at VTS-S using routine determination methods established by the USACE (U.S. Army Corps of Engineers 1987). According to this survey, approximately 1.3% (11 acres) of VTS-S is covered by potential jurisdictional wetlands, including approximately 4.6 acres of bottomland hardwood wetland, 3.9 acres of palustrine emergent wetlands, and 2.5 acres of scrub shrub wetlands. These habitats are described below; a complete list of species found at VTS-S, including scientific names, can be found in Appendix F. As the SAIC survey did not include GIS mapping of potential wetlands, the wetlands data depicted in Figure 3.5 were obtained from the National Wetland Inventory, which is managed by the USFWS and is available at: http://www.fws.gov/nwi/.

The mixed bottomland hardwood habitat type occurs in narrow to wide bands in floodplain areas along the banks of Stewart Creek and low-lying areas adjacent to the shores of the J. Percy Priest Reservoir. These sites may be frequently inundated with floodwaters during the wet season (December to April), and flooding is of sufficient duration during the growing season to create wetland conditions. These sites are dominated by mature trees and have not been significantly disturbed for many years. Dominant tree species include sycamore, boxelder, green ash, silver maple, slippery elm, bald cypress, and black willow.

Palustrine wetlands at VTS-S have formed as a result of reservoir management of the J. Percy Priest Reservoir and are found adjacent to the lake on the mainland western boundary of TA2. These areas are dominated by graminiod and herbaceous species, with a few scattered shrubs or small trees. Wetlands of this type at VTS-S have large expanses of open water, up to one meter deep, and cover at least several acres. Dominant persistent species include numerous members of the sedge, rush, and grass families, such as wool-grass, soft rush, and cattail. Other common nonpersistent herbaceous species include marsh smartweed, Pennsylvania smartweed, arrowleaf tearthumb, jewelweed, and bushy seedbox. Hydrology varies from semi-permanently to permanently flooded and is controlled by pool elevation of the lake. These sites are usually wet for extended periods (greater than one month) during the growing season.

Scrub shrub wetlands occur in floodplain areas along the shores of J. Percy Priest Lake adjacent western boundaries of TA2 and are often found in areas that have seen heavy disturbance by humans. They may Integrated Natural Resources Management Plan

46
VTS-Smyrna

represent a transitional stage of succession between a marsh and a forested wetland. Dominant species include buttonbush, silky dogwood, roughleaf dogwood, river cane, elderberry, spicebush, and saplings of many of the tree species found in the site's bottomland hardwood wetland areas. Hydrology varies from temporarily flooded to seasonally flooded, saturated, or semi-permanently flooded. These sites may be wet for brief (one to two weeks) to extended periods (greater than one month) during the growing season; some of these sites may remain saturated for much of the growing season. Scrub shrub communities are intermixed with other wetland types at VTS-S.

3.6.2 Wetlands Inventory and Mapping

Aerial photographs, visual observation, and/or photo point monitoring can be used to effectively monitor onsite wetlands to ensure that avoidance measures have been effective and to ensure that no additional rehabilitation projects are needed in the areas surrounding the wetlands. Such monitoring could be integrated into a routine site assessment performed annually.

Formal USACE wetlands delineation mapping has not yet occurred at the training site; this would more precisely describe the conditions and coverage of wetlands at VTS-S than the survey performed in 2000 and guide appropriate management practices. The wetlands inventory performed at that time assembled subjective field data to form a rough approximation of possible wetlands found at VTS-S and is not to be considered exhaustive. GIS data was not captured during that initial assessment of the training site's wetlands; therefore, detailed maps of these areas are not available at this time. A resurvey of the wetland areas was initiated in FY10; results are expected in mid-2012. This resurvey includes collection of GIS information for all wetlands on the training site.

Accurate surveys of wetland and aquatic flora, fauna, threatened and endangered species, and exotic species conducted at regularly scheduled intervals would provide valuable insight into the health of the training site's wetlands, associated waterways, and surrounding habitats. Macroinvertebrate bioassays provide data that is particularly useful when assessing the biological integrity of an aquatic setting as these animals react very quickly to environmental changes and are generally plentiful in most aquatic settings. Therefore, if there is reason to suspect change in the water quality of the training site's wetlands such as a dramatic change in water levels or contamination due to construction, natural disaster, or a hazardous chemical spill, a macroinvertebrate survey may be initiated as a precursor to recovery efforts. An analysis of macroinvertebrate populations at multiple points at VTS-S was conducted by URS in 2008 (URS 2009) and found relatively low diversity levels of benthic invertebrates in all habitats sampled.

3.7 VEGETATION

The VTS-S is part of a larger ecosystem that is known as the Interior Low Plateau Section of the Eastern Deciduous Province (Bailey 1980; McNab and Avers 1994). Prior to widespread settlement and development, the natural landscape was composed of a mosaic of interacting communities linked by hydrologic flow, nutrient cycling, fire, animal movement, and transitions between communities. The modern landscape supports islands of somewhat natural areas (with one or more communities present) within a sea of anthropogenic features such as roads, buildings, farms, and cities. Fire has probably been the principal historical disturbance, previously burning over moderate-sized areas between natural barriers with low frequency and low intensity (McNab and Avers 1994). Climatic related influences include occasional droughts and ice storms.

In recent history, the most significant impact to vegetation communities at VTS-S was caused by the impoundment of the Stones River by the J. Percy Priest Dam in 1968. This action drastically altered the hydrogeology of all surrounding areas, which directly (and in some cases, immediately) affected

vegetation adjacent to the lake by creating aquatic habitat where there were once riparian and mesic communities and converting additional mesic uplands to bottomland and riparian ecosystems.

3.7.1 Vegetative Cover

At the time of European settlement, most of VTS-S was probably covered by patches of oak-hickory forest, cedar glade, and possibly a mosaic of bluestem prairie-oak-hickory forest (USFWS 1995, Shea 1999). Approximately 43% of VTS-S is currently forested. The principal cover type is eastern redcedar, which is found in dense stands in TA2 and likely represents secondary regeneration on previously cleared farmland. Oak-dominated forests occur in some of the drier upland sites, while sugar maple, green ash, and hackberry dominate much of the more mesic forest and bottomland areas adjacent to Stewart Creek and J. Percy Priest Lake.

During a vegetation community survey completed in 2007, AMEC identified a total of 284 plant species at VTS-S [49 trees, 23 shrubs, 18 vines, and 194 herbaceous plants (see Appendix F for complete flora list)] and described 12 vegetation associations within six different natural vegetation communities. These community types include: (1) upland mixed redcedar forests, (2) closed canopy, upland redcedar woodlands, (3) open canopy, redcedar stands, (4) closed canopy, upland deciduous forest, (5) closed canopy, floodplain/bottomland hardwood forests, and (6) open field, managed grasses/herbaceous plants. The community classifications are described below and are depicted in Figure 3.7.

3.7.1.1 Upland, Mixed, *Juniperus virginiana* Forests (map unit R1, Figure 3.7)

Juniperus virginiana-Aesculus glabra Xeric Rock Woodland (R1)

This community type is most prevalent in thin, rocky soils on lakeside bluffs. The canopy is mostly small/stunted eastern redcedar and Ohio buckeye. The understory is sparse but contains poverty oat grass and blunt lobe cliff fern over rocky soil. This woodland type transitions to more mesic oak-hickory forest with shagbark hickory, scarlet oak and southern red oak being more common in the canopy.

3.7.1.2 Closed Canopy, Upland *Juniperus virginiana* Forest (map unit F1)

Juniperus virginiana – Celtis laevigata/Frangula caroliniana Forest (F1)

This forest type is found primarily on dry-mesic upland sites and occupies the largest area of any forest cover type at VTS-S. Most of this forest association occurs as dense, even-aged stands of early seral eastern redcedar and sugarberry. Based on both topographic location and the presence of occasional oak, hickory, and sugar maple in the understory, it is assumed that this association would succeed to dry-mesic oak-hickory or maple-ash-oak forest in the absence of disturbance. However, due to the relatively heavy clay soils and their water-holding capacities, portions of this forest type may naturally remain as redcedar-sugarberry-hackberry stands. This area was heavily disturbed by clearing and agricultural use for many years in the past and the historic forest type that occurred in this area may be difficult to determine.

3.7.1.3 Open Canopy, *Juniperus virginiana* Woodland (map unit C1)

Open *Juniperus virginiana* stands (C1)

These areas generally have widely spaced eastern redcedar and occur in relatively dry portions of the training site. The understory in these areas consists primarily of old field species as described under O1. Therefore, it appears that these stands are the result of past logging, clearing, and possibly farming, as well as recent training exercises, and would likely succeed to surrounding forest types in the absence of disturbance. No areas meeting general characteristics of cedar

glades or barrens were observed in these areas during the field investigation. However, some areas, particularly near the northeast corner of the training site, appear to be significantly drier than most of these stands and contain winged elm, wiry panic grass, poverty oat grass, hairy white old field aster, and patches of prickly pear cactus. While no typical indicators of glade flora were found, it is unclear if some of these areas may have historically contained cedar glade plants.

3.7.1.4 Closed Canopy, Upland Deciduous Forest (map units F2, F4, F7, and F8)

Acer saccharum-Fraxinus americana-Quercus (shumardii, rubra, falcata) Forest (F2)

This forest type occurs in the transition between mesic or bottomland forest and drier eastern redcedar or oak-hickory forest. Canopy species include sugar maple, white ash, southern red oak, northern red oak, scarlet oak, and white oak. The overall appearance of this forest type is one of a sugar maple-oak association and differs from F7 by having a larger percentage of the canopy dominated by oaks and a patchier, sparser, and less diverse herbaceous layer. The understory is relatively open with occasional patches of black snakeroot and individuals of Virginia grapefern occurring. Virginia creeper and poison ivy also occur in patches or clumps.

Variations within this forest type include areas of nearly pure stands of regenerating sugar maple. These areas have an overstory of eastern redcedar and an understory of leaf litter. Another variation occurs where this forest type transitions to bottomland, and sugarberry and American elm become more prominent.

Celtis laevigata/Symphoricarpos orbiculatus Forest (F4)

This forest type occupies the disturbed forest area generally between F1, in drier areas, and F3, in the lowlands along Percy Priest Lake. This forest type is similar to F1; however it differs by having coralberry as a dominant shrub. In fact, coralberry often represents up to 75% or more of the understory species in this forest type. The canopy is typically dense and even-aged, similar to F1, and lacks vertical stratification. However, the shrub and herbaceous layers appear more lush, dense, and diverse than in F1, with species such as wingstem, Japanese grass, butterweed, and occasional sedges occurring throughout. Japanese grass also covers large portions of the forest floor in this and other forest types in the study area.

This forest type may have historically been mesic maple-ash-oak forest because a number of areas contain sugar maple seedlings in the understory and because of the general topographic position. However, portions of this forest type may succeed to a type of bottomland forest of sugarberry and American elm.

Acer saccharum-Fraxinus americana-Carya (cordiformis,ovata)-Liriodendron tulipifera/ Symphoricarpos orbiculatus Forest (F7)

The forest type is similar to F2 but differs in having fewer oaks and more mesic species in the canopy such as tulip poplar. Other differences include a more lush and diverse herbaceous layer, including species such as green dragon, tall thimbleweed, and mayapple.

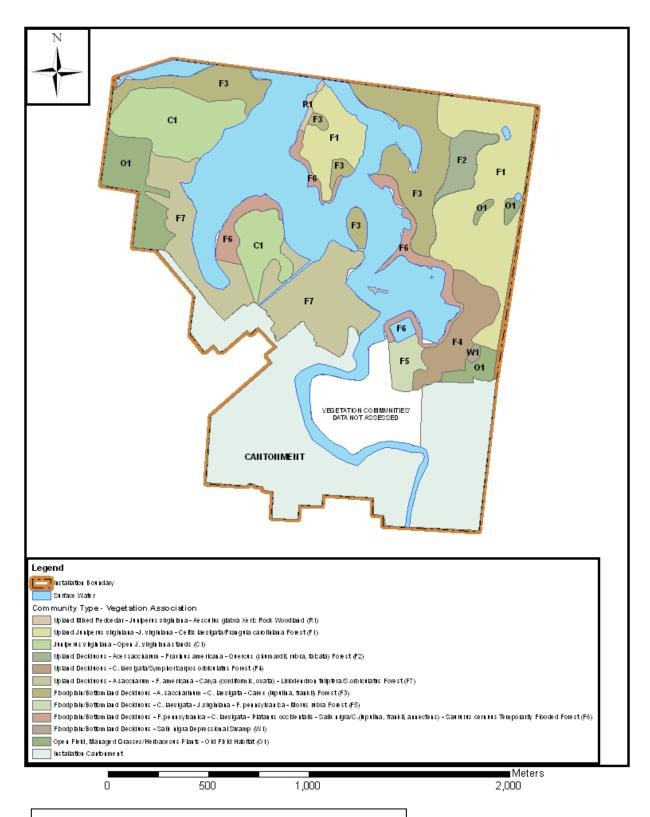


Figure 3.7: Vegetation communities on VTS-Smyrna

3.7.1.5 Closed Canopy, Floodplain/Bottomland Deciduous Forest (map units F3, F5, F6, and W1)

Acer saccharinum-Celtis laevigata-Carex (lupulina, frankii) Bottomland Forest (F3)

This forest type occurs on low, wet ground near the margin of Percy Priest Lake. Much of the area where the forest type occurs appears to be a depressional area that is at or near ordinary high water of the lake. In some areas, the canopy is dominated by nearly pure stands of silver maple, while other areas have sugarberry sharing dominance. Some stands, particularly those dominated by silver maple are very open with few shrubs and an almost continuous carpet of sedges in the ground layer. This may be the result of fairly consistent inundation or saturation in these areas that precludes the growth of other species. Coralberry occurs in areas of higher ground.

Celtis laevigata-Juniperus virginiana-Fraxinus pennsylvanica-Morus rubra Forest (F5)

This forest type is similar to F3 and occupies a similar topographic position and location on the soil moisture gradient. However, this type differs in having occasional stands of the floodplain species green ash and red mulberry. This may indicate a slightly lower elevation or wetter soil than found in types F1 and F3. Shrub and herbaceous species composition and understory density are highly similar to F3.

Fraxinus pennsylvanica- Celtis laevigata-Platanus occidentalis-Salix nigra/Carex (lupulina, frankii, annectens)-Saururus cernuus Temporarily Flooded Forest, (F6)

This association occurs in the lowest and wettest areas immediately bordering Percy Priest Lake. Dominant canopy species at the waters edge include black and green ash. In slightly drier locations there are mixed stands of sugarberry, sycamore, green ash, and boxelder. Most of these stands, particularly those at the waters edge, appear to be inundated for a good portion of the growing season. Herbaceous growth is either minimal due to the presence of dense leaf litter (areas of slightly higher ground and less light penetration) or dominated by various sedges as well as other floodplain/bottomland herbaceous species such as swamp smartweed, jewelweed, frogfruit, Virginia water horehound, and bushy seedbox. Other graminoids include green bulrush, rice cutgrass, and woodgrass. Emergent areas intermingled with black willow thickets have vegetation dominated by sedges (as described above) and occasional pure stands of lizard's tail.

Salix nigra Depressional Swamp (W1)

This forest type includes a small, isolated basin occupied by a dense stand of black willow. The understory is mostly leaf litter but contains patchy areas of false nettle, soft rush, and sedges.

3.7.1.6 Open Field, Managed Grasses/Herbaceous Plants (map unit O1)

Old Field Habitat

Old fields are areas that have been mown and maintained. These areas typically have vegetation dominated by dense stands of non-native meadow fescue. Other species include lespedeza, arrow plantain, passion flower, pokeweed, mullein, redtop, alfalfa, Johnson grass, and Canada smooth goldenrod. Native species that do occur are primarily common disturbance-oriented plants. It is likely that these areas would succeed to forest types similar to the surrounding forest if left undisturbed.

The managed grasses/herbaceous plants category includes regularly mowed lawns in the cantonment area, areas of relatively bare soil around some of the firing ranges, and other areas that are mowed or cleared on a regular basis for training purposes. The grass in these areas consists largely of fescue with a mixture of other grasses and weedy herbaceous plants. Such communities are dependent upon continued and regular human activities and maintenance;

otherwise they would be invaded by woody pioneer species. As portions of this area located in the cantonment were not included in the vegetation survey completed in 2007 (AMEC), the entirety of this habitat type is not represented in Figure 3.7.

3.7.2 Forest Management

In recent years, small areas in the forests of VTS-S have been thinned or cleared for training purposes (e.g., trails, bivouac sites); however, to date, the forests at VTS-S have no history of active management.

3.7.2.1 Forest Inventory

A forest inventory and a forest management plan (FMP) were completed in 2006 by Thompson Engineering, Forest Management Group, and Aerostar Environmental Service via a contract through the U.S. Army Corps of Engineers, Mobile District (See Annex 1). The training site was inventoried by training area, to ensure stand identification and management was compatible with other management activities on the training site. Stands were delineated through the use of aerial imagery and ground observations. Sample points were then taken in each stand (number of plots per stand was dependent on acreage of the stand) to collect the physical data needed to calculate timber volumes. The complete data for all forest stands is provided in the VTS-Smyrna FMP (Thompson Engineering et al. 2006) and includes sawtimber and pulpwood volumes (apportioned by species/species groups), dominant and codominant species, average basal area and DBH, average number of snags per acre, minimum and maximum tree ages, general health assessment, and current condition of the stand.

The forest inventory determined that a total of 456 acres of VTS-S were covered in forests in April 2005. The forest stands are typically dominated by eastern redcedar, red oaks, and other miscellaneous hardwoods such as maples and hackberries, with a substantial amount of green ash in some stands. Red oaks are codominant in some stands, as are hickory, sycamore, and black willow. Timber volumes are given in Table 3.4. The average DBH for the entire installation was calculated as 8.3 inches, and the average basal area was 56.1 square feet per acre. Most stands are 5-30 years old; although some had trees approaching 40 years in age. While some redcedar stands appear to be in the mid to early stages of succeeding into oakhickory or maple-hickory forest, others, found on poorly-drained, heavy soils, will most likely maintain current compositions. The overall health of the forest stands was classified as good in April 2005.

The forest inventory data was utilized to develop management prescriptions for each forest stand on VTS-S based on forest health and commercial timber production goals. Military requirements and goals were then incorporated into the final forest management plan for VTS-S presented in Annex 1. The forest management plan covers a ten year period and will be reviewed and revised as needed during that time in conjunction with the INRMP review process. The forest inventory should be repeated in 2015 to provide updated information for the next ten-year planning cycle.

Timber harvests will be conducted at VTS-S for the purposes of opening up needed training areas and improving forest health. Both clear-cutting and marked tree thinning practices will be used. The intensity of the thinning is dependent on two factors: 1) training mission needs and 2) prescriptions of the installation's Forest Management Plan. The initial harvesting project will be to thin the densely wooded redcedar stands in TA 2.

Table 3.4 Forest Product Volume Summary for VTS-Smyrna Based on the April 2005 Forest Inventory

Timber	Per	r Acre	Installa	tion Total
Product	Tons	Board Feet	Tons	Board Feet
Sawtimber				
Pine	1.5	178.2	685	81,348
Pole	0	0	0	0
CNS	0.1	13.6	46	6,208
Cedar	0.1	13.7	46	6,254
Red Oak	0.8	107.7	365	49,165
Hickory	0.2	19.9	91	9,084
White Oak	0.2	26.5	91	12,097
Ash	0.1	8.8	46	4,017
Poplar	0.5	53.4	228	24,377
Walnut	0.1	16.3	46	7,441
Misc. Hardwood	2.4	316.3	1,096	144,391
Pulpwood				
Pine	0	0	0	0
Hardwood	14.9	5.5	6,082	2,511

3.7.2.2 Prescribed Fire

Prescribed burning is a forest management tool used to improve wildlife habitat, reduce available fuels to minimize wildfire hazard, and control invasive pest plant species. Planned burn schedules will be determined by TNARNG as the annual workplan is developed each year; however, prescribed burning will not take place at VTS-S until substantial timber harvests occur, as many areas are currently too densely vegetated to safely conduct prescribed burns. TNARNG will coordinate training activities to avoid conflict and will also, were feasible, provide trained personnel to assist with burning activities. Future uses of prescribed fire at VTS-S are further detailed in Annex 2.

3.7.3 Invasive Pest Plants

Non-native plants have become a significant part of most ecosystems in this age of extensive international travel and trade. Many of the species brought into a new environment remain uncommon, requiring human intervention to reproduce and/or spread. Certain species, however, are invasive: they reproduce prolifically and spread rampantly throughout an ecosystem, causing significant disruption to the natural system. Because the predators and diseases of exotic species are rarely transplanted with them, the invasive pests lack natural control mechanisms. Invasive plants typically displace native species and change the species composition of a community. They can also change edaphic characteristics of the site by altering such factors as water use, shade, or flammability.

A number of invasive plant species can be found on VTS-S. A complete survey of the training site was completed in 2005 (Dynamic Solutions, LLC 2005a). Chief among the problem species are: privet (*Ligustrum* spp.), multiflora rose (*Rosa multiflora*), autumn olive (*Elaeagnus umbellata*), silver thorn olive (*Eleagnus pungens*), tree of heaven (*Ailanthus altissima*), sericea lespedeza (*Lespedeza cuneata*), Japanese honeysuckle (*Lonicera japonica*), Japanese grass (*Microstegium vimineum*), Johnson grass (*Sorghum halapense*), mimosa

(*Albizia julibrissin*), and winter creeper (*Euonymus fortunei*). All of these species are listed as "severe threats" on the Tennessee Exotic Pest Plant Council list (TN-EPPC 2004). All landowners are requested to control such plants if found growing on their property. In addition to impacting native communities and threatening rare or endangered plant species, these exotic pest plants can interfere with training activities. Privet, olives, and multiflora rose, in particular, can create dense, difficult to traverse stands which make an area unsuitable for mounted or dismounted maneuvers. Methods for managing these species will be discussed in section 4.2.10 and in Annex 3.

Complete eradication of these problem species is unlikely to be possible. In the case of small, recently established infestations – tree-of-heaven and winter creeper at VTS-S – rapid control efforts may eliminate the species from the site. For the more prevalent species, reducing their numbers and extent and limiting their impacts on native species is the goal. Control of these species is typically a combination of manual/non-chemical efforts and application of herbicides. A detailed plan of attack against these invasive pest plants is presented in Annex 3, Invasive Pest Plant Control.

3.8 FISH AND WILDLIFE

3.8.1 Migratory Birds

Migratory birds are defined in part 10, Title 50 of the U.S. Code of Federal Regulations as:

...any bird, whatever its origin and whether or not raised in captivity, which belongs to a species listed in Sec. 10.13, or which is a mutation or a hybrid of any such species, including any part, nest, or egg of any such bird, or any product, whether or not manufactured, which consists, or is composed in whole or part, of any such bird or any part, nest, or egg thereof...

and include species with at least some populations breeding in the United States and/or Canada. A list of the protected bird species is available at http://www.fws.gov/migratorybirds. Songbirds, shorebirds, and waterfowl may fall into this category, as well as birds that may be perennial residents in some areas. Attention has been placed on such a large number of species since many birds in this group are experiencing steep rates of population decline. It is DoD policy to promote and support a partnership role in the protection and conservation of migratory birds and their habitat by protecting vital habitat, enhancing biodiversity, and maintaining healthy and productive natural systems on DoD lands consistent with military mission.

In Tennessee, over 250 bird species regularly depend on the food and shelter provided by forests, thickets, and fields located throughout the state during semi-annual migrations, breeding and nesting seasons, and for some, perpetually throughout the year. A baseline survey of the birds utilizing the training site was completed in 2008 (AMEC). During this study, 144 bird species were documented using habitats found on VTS-S (see Appendix F for complete list). Of these, all but seven species are Migratory Birds as defined above. The native wild turkey (*Meleagris gallopavo*) and northern bobwhite (*Colinus virginianus*), are excluded because populations of these species are typically year-round residents of an area and do not migrate seasonally. The non-native bird species found at VTS-S, Eurasian collared dove (*Streptopelia decaocto*), rock pigeon (*Columba livia*), European starling (*Sturnus vulgaris*), house finch (*Carpodacus mexicanus*), and house sparrow (*Passer domesticus*), are excluded because their occurrences in the United States are due to either unintentional or intentional human-influenced release.

Four habitats on the property have been noted as being especially valuable to avian communities due both to species richness observed and to the "uniqueness" of the locations: the lake and stream shorelines of Integrated Natural Resources Management Plan

54

VTS-Smyrna

the installation; wetland areas found in TA2; the former sewage treatment pond in TA2; and the woodlands surrounding Cannon Cemetery in TA6, in which a great-horned owl (*Bubo virginianus*) was confirmed to have successfully fledged two young (AMEC 2008).

The Migratory Bird Treaty Act (16 U.S.C. 703-711) provides protection for migratory birds. Under the Act, willful, knowing attempts to take, kill or remove migratory birds is unlawful unless authorized by the U.S. Fish and Wildlife Service. Feathers or other parts, nests, eggs, and products made from migratory birds are also covered by the Act. Take is defined as pursuing, hunting, shooting, poisoning, wounding, killing, capturing, trapping, or collecting. Migratory bird hunting regulations, established by the U.S. Fish and Wildlife Service, allow the taking, during designated seasons, of ducks, geese, doves, rail, woodcock, and some other species. In addition, permits may be granted for various non-commercial activities involving migratory birds and some commercial activities involving captive-bred migratory birds. Misdemeanor or felony violations of the Act by individuals or organizations may result in significant fines or imprisonment.

Executive Order 13186 (10 January 2001), "Responsibilities of Federal Agencies to Protect Migratory Birds" requires each federal agency taking actions that have, or are likely to have, a measurable negative effect on migratory bird populations to develop and implement a MOU with the USFWS within two years that shall promote the conservation of migratory bird populations. If any measurable negative effects on migratory bird populations at VTS-S are identified, the TNARNG will develop a MOU with the USFWS within two years.

3.8.1.1 Wood Ducks

As a contribution to waterfowl habitat at VTS-S, a local eagle scout initiated a project building nesting boxes for wood ducks (*Aix sponsa*) and installing them along the shores of J. Percy Priest Lake. The wood duck is an uncommon to locally common summer resident of Tennessee, preferring nesting sites in naturally-occurring hollows of dead or unhealthy trees found in wooded areas located alongside marshes, streams, and lakes (Robinson 1990). Wood ducks exhibit a high rate of return to the same breeding area each year and often choose the same nesting sites for many years in a row (Kirby 1990). Egglaying begins as early as March and can extend through much of June (Goetz and Sharp 1980).

Fourteen wood duck boxes were installed early in the summer of 2004, and eleven more were installed in 2006, in the early fall. Each winter (December to February), the boxes are cleaned and inventoried for suspected types of inhabitants, estimated number of hatched eggs from the previous year, if applicable, and for box condition. Repairs and replacements are performed, when necessary. Supporting this species of migrating waterfowl helps to increase the biodiversity of the entire training site.

The 2010 wood duck box inventory found 20 boxes in functional condition; 17 contained wood duck eggs or remnants indicating a total of 139 successful hatchings. Twenty un-hatched eggs were found. One box was inhabited by a roosting eastern screech owl which was left undisturbed, and two boxes contained squirrel nesting material which was removed.

3.8.2 Wildlife and Game Management

A comprehensive mammal survey conducted by the Conservation Management Institute in 2005 detected twenty mammalian species at VTS-S including, among others: white-tailed deer (*Odocoileus virginianus*), grey fox (*Urocyon cinereoargenteus*), prairie vole (*Microtus ochrogaster*), cottontail rabbit (*Sylvilagus floridanus*), and raccoon (*Procyon lotor*) (see complete list in Appendix F). Numerous waterfowl, wild turkey, and perennial songbirds also exist in the area.

To date, no hunting has occurred at VTS-S due to the training site's relatively small size and proximity to heavily developed civilian areas; however, the USACE-managed Wildlife Management Areas bordering the training site are open to hunting during appropriate seasons.

J. Percy Priest Lake is routinely stocked by TWRA with numerous game fish species. The primary game fish found in the lake are multiple species of bass and catfish, white crappie, Asiatic carp, and bluegill (URS 2009). Fishing on VTS-S from the shores of J. Percy Priest Lake is open to TNARNG personnel and is allowed with permission from the Facility Manager or designated representative (Bldg. 609). A valid Tennessee fishing license is also required. Equipment is restricted to rod and reel or cane poles with lines (no trot lines, snag lines, or nets are allowed), and catch limits are as set forth by Tennessee State Law.

3.9 RARE, THREATENED, OR ENDANGERED SPECIES

3.9.1 Rare plant species at VTS-S

A survey for sensitive, threatened, or endangered plant species was performed by AMEC in 2006 during a vegetation community survey of VTS-S. Although no state or federally listed plant species were found during this survey, potentially suitable habitat may exist for at least some of the plants listed. The Tennessee Division of Natural Heritage (TNDNH) and the USFWS have identified four federally endangered plants, seven state endangered plants, eleven state threatened plants, and an additional seven state special concern plants found within a five mile radius of VTS-S (Table 3.5). These species predominantly occur in cedar glade and barrens habitats. Those portions of the VTS-S which might support such ecotypes have been greatly affected by both past land use history and the aggressive spread of several non-native exotic species, resulting in poor habitat quality. To date, none of these species has been found on the training site.

A survey for the Stones River bladderpod (*Lesquerella stonensis*), was conducted in the spring of 2008 (SpecPro). Stones River bladderpod was defined as a *species at risk* in a 2004 report prepared for the USFWS and DoD (NatureServe). While *species at risk* are not currently covered by the Endangered Species Act, they are considered to be critically imperiled. Taking a proactive management approach to such populations and to the habitats which support them could help to avoid federal listing and protect the species, while also ensuring that the installation's capacity for military training activities is not diminished. There are documented occurrences of Stones River bladderpod within 2 kilometers of VTS-S; however, the 2008 survey did not detect this species on the installation.

3.9.2 Rare animal species at VTS-S

According to a baseline survey of mammals, completed in 2005 (Conservation Management Institute), VTS-S is home to the meadow jumping mouse (*Zapus hudsonius*), an organism with Tennessee State status of "in need of management." TWRA defines "in need of management" as:

Any species or subspecies of nongame wildlife which the executive director of the TWRA believes should be investigated in order to develop information relating to populations, distribution, habitat needs, limiting factors, and other biological and ecological data to determine management measures necessary for their continued ability to sustain themselves successfully. This category is analogous to "Special Concern."

Table 3.5 Rare plant and animal species found at or in the vicinity of VTS-S

	SCIENTIFIC NAME	COMMON NAME	HABITAT	Federal Status ⁽¹⁾	State Status ⁽²⁾	Global Rank ⁽³⁾
	Allium stellatum	glade onion	glades	None	Е	G5
	Ammoselinum popei	Pope's sand parsley	glades	None	T	G4
	Amsonia tabernaemontana var. gattingeri	limestone bluestar	glades, barrens, and rocky banks	None	S	G53TQ
	Anemone caroliniana	Carolina anemone	cedar woodlands	None	E	G5
	Arabis hirsuta	western hairy rockcress	glades and LS bluffs	None	T	G5
	Arabis perstellata	Braun's rockcress	LS bluffs	E	E	G2
	Astragalus bibullatus	Pyne's ground-plum	glades	E	E	G1
	Astragalus tennesseensis	Tennessee milk-vetch	glades	None	S	G3
	Dalea candida	white prairie clover	barrens	None	S	G5
	Dalea foliosa	leafy prairie clover	rocky washes in glades	E	E	G2G3
	Echinacea simulata	wavy-leaf purple clover	glades and barrens	None	T	G3
	Echinacea tennesseensis	Tennessee coneflower	glades	E	E	G2
	Evolvulus nuttallianus	prairie morning glory	glades	None	S	G5
	Leavenworthia exigua var. exigua	glade-cress	glades	None	S	G4T3
	Lesquerella densipila	Duck River bladderpod	cultivated fields	None	T	G3
	Lesquerella stonensis	Stones River bladderpod	cultivated fields	None	E	G1
	Mirabilis albida	pale umbrella-wort	glades	None	T	G5
	Oenothera macrocarpa	Missouri primrose	cedar glades	None	T	G5
	Panax quinquefolius	American ginseng	rich woods	None	S-CE	G3G4
	Phlox bifida ssp. stellaria	glade cleft phlox	glades	None	T	G5?T3
	Schoenolirion croceum	yellow sunnybell	wet areas in glades	None	T	G4
	Silphium pinnatifidum	southern prairie-dock	barrens	None	T	G3Q
	Stellaria fontinalis	water stichwort	LS creek beds	None	T	G3
	Talinum calcaricum	limestone fame-flower	glades	None	S	G3
	Zanthoxylum americanum	northern prickly-ash	cedar woodlands	None	T	G5
†	Accipiter striatus	sharp-shinned hawk	open woodlands	PS	D	G5
†	Ardea alba	great egret	forested wetlands	None	D	G5
'	Chondestes grammacus	lark sparrow	grasslands, woodland	None	T	G5
		•	edges			
†	Dendroica cerulea	cerulean warbler	forested wetlands	None	D	G4
	Etheostoma microlepidum	finescale darter	swift rivers and streams	None	D	G2G3
	Gyrinophilus palleucus	Tennessee cave salamander	caves	None	T	G2G3
	Myotis grisescens	gray bat	cave-like habitats	E	E	G3
†	Sphyrapicus varius	yellow-bellied sapsucker	mixed forests	None	D	G5
,	Typhlichthys subterraneus	southern cavefish	caves	None	D	G4
†	Zapus hudsonius	meadow jumping mouse	moist grasslands	PS	D	G5

G5- very common

G2- very rare and imperiled

G4- common

[†] Documented at VTS-S

Federal status abbreviation codes:

E – Listed federally as an endangered species

PS - Partial Status (taxon which is listed in part of its range, but for which TN subspecies are not included in Federal designation.)

² State status abbreviation codes (Tennessee Department of Environment and Conservation):

⁽E) Endangered –in danger of becoming extinct in Tennessee because of (a) rarity throughout range, or (b) rarity in Tennessee

⁽T) Threatened –likely to become endangered in the immediately foreseeable future

⁽S) Species of concern, deemed in need of management (vascular and non-vascular plants)

⁽S-CE) Species of concern due to commercial exploitation

⁽**D**) Deemed in need of management (nongame animals)

Global Rank: The Division of Natural Heritage estimate of abundance on a global scale. Ranking codes are:

G1- extremely rare and critically imperiled

G3- very rare

A variety of habitats on VTS-S may support meadow jumping mice. They are known to prefer moist grasslands and other thickly vegetated areas bordering streams, ponds, or marshes. The individual captured during the 2005 survey was found approximately 200 meters from the shore of J. Percy Priest Lake in redcedar woodland habitat.

The meadow jumping mouse is federally listed as having partial status in the State of Tennessee. This indicates that the species is designated as threatened or endangered in a portion of its national range but that populations found in Tennessee have been determined to be secure at this time.

Four bird species with Tennessee State status of "in need of management" were documented on VTS-S during an avian study completed in 2008 (AMEC): great egret (*Ardea alba*), sharp-shinned hawk (*Accipiter striatus*), cerulean warbler (*Dendroica cerulea*), and yellow-bellied sapsucker (*Sphyrapicus varius*). The sharp-shinned hawk, like the meadow jumping mouse described above, is listed as having partial federal status in Tennessee; however, statewide populations appear to be currently stable.

In this most recent bird study, AMEC identified 14 additional birds with Tennessee State designations of "vulnerable", "imperiled", or "critically imperiled": pied-billed grebe (*Podilymbus podiceps*), double-crested cormorant (*Phalacrocorax auritus*), black-crowned night heron (*Nycticorax nycticorax*), blue-winged teal (*Anas discors*), Cooper's hawk (*Accipiter cooperii*), osprey (*Pandion haliaetus*), northern bobwhite (*Colinus virginianus*), American coot (*Fulica americana*), sora (*Porzana carolina*), spotted sandpiper (*Actitis macularius*), brown creeper (*Certhia americana*), winter wren (*Troglodytes troglodytes*), golden-crowned kinglet (*Regulus satrapa*), hermit thrush (*Catharus guttatus*), magnolia warbler (*Dendroica magnolia*), prairie warbler (*Dendroica discolor*), and Canada warbler (*Wilsonia canadensis*). State conservation status of all VTS-S avian species may be found in Appendix F.

The Tennessee Division of Natural Heritage and USFWS (2004) have identified additional sensitive animal species documented within a 5-mile radius of VTS-S that may occur at the training site but which have not yet been found there (Table 3.5). While gray bats may potentially use some of the waterways on the training site for foraging, none were recorded with ultrasonic detectors used during the mammal survey in 2005 (Conservation Management Institute).

3.10 CULTURAL RESOURCES

3.10.1 Palaeoenvironment

The prevalence of northern pine, spruce, and deciduous tree pollen in pollen core samples taken from Anderson Pond in White County, Tennessee, indicates that cool, moist conditions dominated on the Eastern Highland Rim ca. 23,000 B.C. (Stanyard and Lane 1999). During the late Wisconsin glacial period (ca. 17,000 to 14,300 B.C), boreal taxa of jack pine, spruce, and fir were dominant. This forest began to be replaced by a spruce-fir-deciduous forest around 14,000 B.C., when jack pines became locally extinct. Cool-temperate mixed mesophytic forest taxa became most abundant during the early Holocene epoch (ca. 10,500 and 6,000 B.C.), which coincides with the earliest human occupation of the region.

The Altithermal (Hypsithermal) warming and drying period (also referred to as the "prairie maximum"), which occurred from ca. 6,000 to 3,000 B.C., is reflected by an influx of oak, ash, and hickory pollen and a diminishing amount of mixed mesophytic forest taxa. At this time, patches of prairie intermingled with climax-aged mixed deciduous forests, while the limestone

cedar glades characteristic of the Central Basin expanded in response to increased warmth and more frequent summer droughts.

The mixed mesophytic forest achieved its present distribution in the period from ca. 4,000 to 2,000 B.C., following the Altithermal period and the onset of more moist conditions. Eventually, much of the prairie forest ecotone moved westward toward its present boundary and limestone cedar glades contracted, becoming islands within the mixed mesophytic forest.

3.10.2 Pre-European Populations

Little is known about the protohistoric populations of central Tennessee, as the sixteenth century Spanish expeditions by de Soto and Pardo seem to have been confined to the eastern portions of the state. English traders who crossed the Blue Ridge Mountains in the 1670s encountered the Overhill Cherokee. Other major tribes that are known to have inhabited the state in the seventeenth century include the Chickasaw, Creek, Yuchi, and Shawnee.

Shawnee permanent settlements were reported in the Cumberland River Valley in 1681, but were repeatedly expelled by both the Cherokee and Chickasaw (Sims 1947; Clayton 1880). It is thought that there were few permanent Native American settlements in Middle Tennessee prior to European colonization, as the land was used as hunting grounds by several tribes in the region. According to *A History of Rutherford County*, "the Indians to the south [Cherokee and Chickasaw] would not allow the Shawnees to establish permanent settlements on their hunting ground, and even fought among themselves for hunting rights." (Sims 1947).

The Chickasaws, typically residents of Northern Mississippi, claimed western Tennessee for hunting territory, but did not permanently settle large portions of the state. The Overhill Cherokee settlements in the Appalachian region are believed to represent the only sizeable American Indian settlements in Tennessee from the early eighteenth century onward.

3.10.3 Historic Overview

European Contact, Colonization, and Early Statehood

By the time English explorers began arriving in the Tennessee River valley, the Cherokee tribe had emerged as the dominant culture and had established control of a large area that included eastern Tennessee, western North Carolina, and northern Georgia (Stanyard et al. 1998). As a result of the American victory in the Revolutionary War (1775-1783), in which the Cherokee sided with the British, many of the Cherokee were driven to the southern portion of their claimed territory, into what is now northwest Georgia.

Shortly following the settlement of Nashville, some of the first permanent European settlements were established in the Rutherford County area. One of the first of these was the Stewart Creek community, which was founded in the mid-1790s and was located near the present day training site (Sims 1947; Weeks 1992). This area was likely chosen because of its location on Stewart Creek and its close proximity to the Stones River. Early land grants in the Rutherford County area were provided by North Carolina to early settlers between 1786 and 1797, several of whom settled in the vicinity of Stones River (Sims 1947). The farms and plantations of the area were established by these early pioneers, many of whom later figured prominently in the formation of Tennessee's governmental institutions and served as community leaders.

Elements of the Chickasaw, Shawnee, and Cherokee tribes frequented the Stewart Creek community on hunting and raiding trips, but there is no evidence of permanent villages in the Stewart Creek area during the colonial or territorial periods.

Davidson County (from which Rutherford County eventually emerged) was created by the North Carolina legislature in 1783 when Tennessee was a territorial extension of that state. The Stewart Creek area became part of Sumner County in 1786, then Wilson County, and finally Rutherford County (authorized by the legislature in 1803). The original county seat was located in the community of Jefferson, near present day Smyrna. In 1812, the county seat moved to a more central location that became incorporated as Murfreesboro in 1817 (Sims 1947).

Murfreesboro Pike and the Railroad

Commerce with Nashville shifted from Jefferson to Murfreesboro after the latter became the county seat of government. This move quickly led to the construction of a more direct Nashville to Murfreesboro route, then called Nashville Pike. The settlement of LaVergne, located two miles west of the VTS-S, preceded the establishment of Smyrna. Nashville Pike ran through the center of LaVergne and a mile south of Smyrna. This road is now called the Old Nashville Highway and parallels Murfreesboro Road, which was constructed in the early 1900s and is located approximately one mile northeast of the older road.

Built in 1847–1851, the Nashville and Chattanooga Railroad is one of the state's oldest railroads (Weeks 1992). This railroad served as an essential tool for the movement of vast numbers of men and tons of military supplies for both the Confederate and Union armies during the Civil War. The town of Smyrna was established along the railroad line to serve the commercial needs of plantations in the area.

One of the largest of these plantations, named Goochland, was located on some of the land now occupied by VTS-S. The only visible remnant of this plantation is the slave cemetery, preserved in the center of the cantonment area east of the guard gate. The plantation house and outbuildings were demolished by the Army in 1941, in preparation for the Smyrna Army Air Base (Weeks 1992).

Military History

During the U.S. Civil War, the movements of both Union and Confederate troops and their numerous minor skirmishes heavily impacted LaVergne, Smyrna, and Stewart Creek. LaVergne's location astride the Nashville Pike funneled thousands of troops and wagons through the area. Conflicts at LaVergne spilled over into Smyrna and up Stewart Creek to the plantations located there. The Jefferson Pike Bridge over Stewart Creek and the Nashville Pike Bridge were of considerable strategic importance for movement of men and supplies, and considerable efforts were made before, during, and after the Battle of Stones River in northwest Murfreesboro to keep the bridges from being destroyed. Union defense systems were constructed to protect the bridges and the railway from cavalry raids and to ensure speedy repairs to keep the supply lines open to the large supply depot in Nashville.

While the movement of armies and supplies continued through LaVergne and Smyrna throughout the four years of the war, the area was particularly impacted during the Stones River campaign, in northwest Murfreesboro (December and January 1862), and during the Battle of Nashville (November and December of 1864).

On December 22, 1941, in reaction to the bombing of Pearl Harbor, the United States War Department ordered construction of an air bombardment base near Nashville, Tennessee, the Smyrna Army Air Base. The selected site was established to train B-24 and B-17 pilots and crew. A crew of 6,000 men completed construction of the original 200 buildings and associated landing strips. The site, initially designated as a temporary facility, opened on July 1, 1942. After World War II, base activities were reduced and shortly afterward, in 1947, the base was deactivated until 1948 when it was reopened for use by the 314th Troop Carrier Wing. In 1950, the Smyrna Army Air Base was renamed Sewart Air Force Base (Sewart AFB), to honor Major Allen J. Sewart, Jr., who was killed during a Solomon Islands bombing mission in 1942 (Stanyard and Lane 1999).

Throughout the Korean Conflict (1950–1953), Sewart AFB supported the 314th Troop Carrier (C-119 planes); the 516th Carrier Group (H-19 helicopters, comprising the Air Force's only helicopter group); and the 513th Troop Carrier Group (C-123 Provider planes). In 1957, the base acquired the C-130 Hercules aircraft and retired its C-119 planes. The following year, the 513th Troop Carrier wing was deactivated and the 463rd wing transferred to Ardmore Air Force Base, Oklahoma. At that time, Sewart AFB was the only base in the U.S. that supported C-130 Hercules aircraft. In 1961, Sewart AFB was designated as a permanent installation and in July 1962, the United States Air Force Advanced Flying School was established under the 4442 Combat Crew Training Group.

Sewart AFB closed in 1970, at which time the site encompassed approximately 2,636 acres, including 635 units for family housing that are now privately owned. Prior to deactivation, it supported the 839th Air Division, the 64th Tactical Airlift Wing (which provided troop transport to Ft. Campbell, Kentucky), the 4442nd Combat Crew Training Wing (transferred to Dyess AFB, Texas), the 314th Combat Support Group (transferred to Blytheville, AK), and the 839th TAC Hospital (State of Tennessee Military Department 1999).

When the Sewart AFB closed, the USACE retained a portion of the former installation, including the Cantonment area, and the National Airport Authority retained the airfield. In 1970, the TNARNG obtained a license from the Nashville USACE to utilize 780.55 acres for education of troops and various field training purposes on a continual basis. The remaining 67.05 acres under license from the USACE are administered by the Mobile District. Another portion of the former Sewart AFB was transferred to the State of Tennessee for operation of the Tennessee Rehabilitation Center.

Portions of Sewart AFB, not licensed to the TNARNG, were either sold or transferred to various entities. The majority of the remaining area was the airfield, was transferred to the Metropolitan Nashville Airport Authority. The airfield has subsequently been transferred to Rutherford County and the Town of Smyrna and is currently operated by the Rutherford County/Smyrna Airport Authority (Town of Smyrna 2001).

The remaining portions have been sold and are now privately owned. The city of Smyrna previously had a license for a large parcel of land for sewage treatment purposes on TA2. The only residual signs of the treatment plant are access roads and a large, perennial pond (Figure 2.4). Several DoD-related landfills are believed to be on the site within what is now known as TA 3.

3.10.4 Native American Resources

The VTS-S is located on lands adjudicated to the Cherokee Nation. Chickasaw, Choctaw, Kaskinampo/Coushatta, and Shawnee may also have aboriginal ties to central Tennessee in the area now managed by the TNARNG at VTS-S (Riordan 1998).

- The federally-recognized Chickasaw Nation of Oklahoma is located in southern Oklahoma, with headquarters in Ada.
- Descendants of Choctaw Indians who avoided removal from Tennessee lands are federally recognized as the Jena Band of Choctaw in Louisiana and the Mississippi Band of Choctaw Indians in Mississippi. The Oklahoma Choctaw are federally recognized as the Choctaw Nation of Oklahoma.
- Federally recognized tribes of the Coushatta are the Alabama-Quassarte Tribal Town of the Creek Nation of Oklahoma, the Coushatta Tribe of Louisiana, and the Alabama-Coushatta Tribe of Texas.
- Today, the Shawnee are represented by two federally-recognized groups, the Absentee Shawnee in Oklahoma and the Eastern Shawnee in Missouri.

To date, no Native American sacred plant, animal, or mineral gathering localities are known from VTS-S; however, all archaeological sites identified during cultural resources surveys are potential Native American sacred sites. No human remains or funerary objects have been identified from VTS-S.

3.10.5 Cultural Resources Identified on VTS-S

The TNARNG is meeting Section 110 responsibilities to inventory and evaluate historic and cultural resources under its jurisdiction at VTS-S. Numerous cultural resources investigations have been conducted within the boundaries of the VTS-S. A Phase I cultural resources survey (Stanyard and Lane 1999), a Phase II archaeological survey (Barrett and Karpynec 2005), and a Historic Building Inventory (Cleveland et al. 2001) have been completed and historic property surveys are ongoing.

Six archaeological sites were discovered at VTS-S in 1978, during a reconnaissance-level shoreline survey for the USACE, Nashville District. The survey was conducted by Daniel S. Amick during the winter drawdown of J. Percy Priest Reservoir. A report of this investigation is not available; however, site descriptions were documented on official state forms and may be found in the archives of the Tennessee State Archaeology Division. All six sites examined (40RD52, 40RD53, 40RD54, 40RD55, 40RD56, and 40RD57) were prehistoric; however, their National Register of Historic Places (NRHP) eligibility status is unknown as they have yet to be formally investigated.

In 1999, Stanyard and Lane completed a Phase I archaeological survey of the VTS-S. Five previously unreported archaeological sites and nine isolated finds of prehistoric cultural material were discovered during the study. Results of this study indicate that two of the sites (40RD233 and 40RD234) were determined to exhibit significant historical findings, and therefore are eligible for listing in the NRHP. The other three (40RD231, 40RD232, and40RD235) were considiered potentially eligible. All of the nine isolated finds were determined to be ineligible for the NRHP. During the Phase II archaeological survey (Barrett and Karpynec 2005), sites 40RD231, 40RD232, and 40RD235 were determined to lack historical significance warranting further investigation or future preservation and were deemed ineligible for listing in the NRHP.

In 2001, a historic building inventory was completed at the VTS-S (Cleveland et al.). Results included the identification of 48 individual buildings within the boundaries of the VTS-S, including 10 barracks, 17 administrative/training/shop facilities, 2 buildings originally utilized as a pastry kitchen/cafeteria, 3 recreation facilities, 8 utility/storage facilities, 4 warehouses, and four hangars. Of the 48 inventoried properties at the VTS-S, 29 were constructed for military activities related to World War II. Nineteen buildings were constructed for use by Stewart AFB during the 1950s and 1960s. None were recommended eligible for the NRHP. Twenty-seven of the properties qualify for dismissal under the DoD 1986 Programmatic Agreement governing World War II-era temporary buildings. Two of the properties, although of sufficient age, have been altered over time and do not display any historical or architectural significance. The remaining 19 properties are less than 50 years of age and do not exhibit "exceptional" significance in accordance with NRHP Criteria Consideration G. Moreover, nearly all of the 48 inventoried properties have been extensively altered and modified over the years, thereby diminishing and compromising their historic integrity.

CHAPTER 4 MANAGEMENT GOALS:

GOALS, OBJECTIVES AND TASKS FOR NATURAL RESOURCES MANAGEMENT

4.1 MILITARY MISSION GOALS AND OBJECTIVES

VTS-Smyrna exists to provide a location and facilities for the training of Tennessee National Guardsmen. Ensuring the availability of mission-critical training land for now and the future is the primary objective of the VTS-Smyrna.

The following are military mission-related objectives that will be accomplished in cooperation with the natural resources management actions proposed in this INRMP:

- Clear training site boundary fenceline to meet security requirements.
- Create a boundary trail, where feasible.
- Reclaim old roadbeds in Training Area 2 for use by the Bradley training school.
- Thin TA 2 overstory and create two small (1 acre) openings for platoon assembly areas.
- Clarify accessibility and allowable use status for TA 3.
- Thin TA 3 overstory and enlarge existing opening.

4.2 NATURAL RESOURCES GOALS AND OBJECTIVES

The ultimate goal of the TNARNG natural resources program is to maintain healthy natural ecosystems while training soldiers to meet the mission requirements. Training programs and land management are both long-term, ever-changing processes, and the goals and objectives presented here are intended to guide TNARNG activities for the foreseeable future. The projects list is scheduled five to ten years out and will be updated annually as needed.

4.2.1 Ecosystem Management and Maintenance of Biodiversity

In 1994, the Office of the Under Secretary of Defense for Environmental Security issued a memordandum to all forces in the Department of Defense (DoD) to implement Ecosystem Management on DoD lands. Ecosystem management blends multiple-use needs, provides a consistent framework to manage installations, and ensures that the integrity of the system of DoD lands remains intact. DoD Instruction 4715.3, "Environmental Conservation Program", implements policy, assigns responsibilities, and prescribes procedures for the integrated management of natural and cultural resources on property under DoD control.

Ecosystems are "explicit units of the earth that include all of the organisms, along with all components of the non-living environment within its boundaries" (Ecological Society of America 1996). The aim of "ecosystem management" is to manage the land for the health of the whole rather than for constituent pieces, such as game species, timber, or rare species. Maintaining the system as a functioning whole ensure the continuing ability of that system to meet future needs.

Ecosystem management is not easily planned or measured. Many functions of an ecosystem take place on scales far larger and longer than most human activity, and the boundaries of an ecosystem are not easily defined. For the purposes of this INRMP, the property line of the training site will function as a permeable border around a series of interconnected systems (forest, grassland, riparian) which make up a

whole, which is itself a part of a larger system. Management of the training site must focus on the training site, but must take into account the activities beyond the fenceline, as well. The biological integrity of ecosystems found on VTS-S has been greatly affected by historical land uses, such as complete clearing of natural vegetation for settlement, agriculture, forestry, and military purposes; habitat fragmentation due to building roads, railroad, facilities for military training, and J. Percy Priest Lake; and disruption of historic wildfire cycles. None of the habitats currently found on the training site are regionally rare; the site has only a small area of soils suitable to the cedar glade/barrens ecotype. The extent of the shoreline along J. Percy Priest Lake and Stewart Creek does make the riparian habitat a significant community type. All of the ecosystems on the VTS-S will be managed to maintain or increase native biodiversity and to ensure that those systems continue to function fully. Long-term monitoring will be utilized to track the effectiveness of the ecosystem management and other tasks (see section 4.2.11).

Goals:

- Provide the ecosystem types needed for training.
- Maintain or improve ecosystem and habitat diversity.
- Maintain or improve species diversity.
- Protect unique communities.

Objective 1-1: Manage for mission-suitable habitats or "missionscape."

Tasks	Targets
Identify natural resources characteristics needed for training activities on VTS-S through consultation with training site manager, training site commander, units, and trainers.	1a. Missionscape statement development FY11
Determine appropriate acreage and locations for given mission habitats	1b. Missionscape plan
based on training needs and VTS-S characteristics.	development FY12
Develop and implement management actions to create, improve or	
expand mission habitats, as needed.	

Objective 1-2: Identify ecotypes present on the training site and maintain up to date information regarding those systems.

Tasks	Targets
Repeat vegetation community survey every ten years.	1c. Vegetation community PLS FY16
Repeat wetland survey using USACE formal delineation guidelines every	1d. Wetland PLS FY10 (in
ten years.	progress) and FY20
Repeat surface water quality assessment every 5 years.	1e. Surface water quality
	assessment FY14

Objective 1-3: Characterize the species composition, ecosystem health, and wildlife use of the significant habitats on VTS-S.

Tasks	Targets
Conduct a baseline survey for potential threatened and endangered	1f. Rare species PLS FY 12
species and repeat every 5 years.	and FY17
Conduct a bat survey and repeat every 5 years.	1g. Bat PLS FY 13 and FY18
Repeat bird survey every 5 years.	1h. Avian PLS FY12 and
	FY17

Conduct an insect survey.	1i. Insect PLS FY14
Repeat aquatic fauna survey, including macroinvertebrate and	1j. Aquatic fauna PLS FY14
vertebrate organisms every 5 years.	
Repeat mammal survey every 5 years.	1k. Mammal PLS FY15
Repeat herpetofauna survey every 5 years.	11. Herpetofauna PLS FY14

Objective 1-4: Develop management strategies to protect ecotypes/habitats of importance, including former barrens/cedar glade systems.

Tasks	Targets
Identify and prioritize ecotypes of significance at regional and local	1m. Map and priority list of
scales.	extant ecosystems FY12
Identify training or other threats to significant habitats.	
Determine the necessity of significant habitats to training activities, and	1n. Threat and usage details
identify alternate areas for training where feasible.	collected FY12
Develop protection plan for significant habitats	1o. Protection plan FY13
Implement measures of biodiversity at multiple scales to monitor habitat	
health (see Section 4.2.11).	

Objective 1-5: Manage for ecosystem health, wildlife, and improved habitat quality.

Tasks	Targets
Eliminate invasive exotic species where feasible (see Section 4.2.10)	
Initiate conversion to native species to restore natural vegetation communities, especially in grassland areas, where there is no conflict with military training.	 1p. Identify locations for native species restoration FY11 1q. Develop restoration plan 1r. Implement restoration plan as possible
Institute prescribed fire regime for grassland and forest management where appropriate, incorporating training site needs, nesting bird protection, and the historic fire regime (see Section 4.2.8). Implement measures of biodiversity at multiple scales to monitor habitat health (see Section 4.2.11).	

4.2.2 Rare, Threatened, and Endangered Species (RTE) Management

To date, five rare species with State status have been documented at VTS-S, meadow jumping mouse (*Zapus hudsonius*), sharp-shinned hawk (*Accipiter striatus*), great egret (*Ardea alba*), cerulean warbler (*Dendroica cerulean*), and yellow-bellied sapsucker (*Sphyrapicus varius*). All of these species have Tennessee state status of 'species in need of management'. Meadow jumping mouse and sharp-shinned hawk also have partial Federal status in the State of Tennessee, meaning that while threatened or endangered in other portions of their range, populations in Tennessee demonstrate sufficient stability that they do not warrant protection under ESA. However, in case their protected range should expand in the future, it is appropriate to further explore the extent of each population at VTS-S as well as their habitat requirements.

Such proactive planning is also the driver behind the DoD's 'species at risk' designation. Species at risk (SAR) are defined as plant and animal species that are not yet federally listed as threatened or endangered

under ESA, but that are either designated as candidates for listing or are regarded by NatureServe as critically imperiled or imperiled throughout their range. Stones River bladderpod (*Lesquerella stonensis*) is the only SAR currently on the DoD list that is likely to be found at VTS-S; however, a survey completed in 2008 (SpecPro) did not reveal any populations of this plant on the training site.

Additional information will be added if other RTE species are identified on the training site, if the status of any existing RTE should change, and/or if management protocols are developed for them.

Goals:

- Avoid conflicts between the training mission and species protection.
- Maintain native plant communities that support state and federal rare, threatened, or endangered species.
- Cooperate with the U.S. Fish and Wildlife Service and the Tennessee Wildlife Resources Agency.
- Ensure that VTS-S remains in compliance with the Endangered Species Act.

Objective 2-1: Quantify and monitor populations of state and federal RTE species of VTS-S.

Tasks	Targets
Resurvey for Stone's River bladderpod in appropriate habitats on the	2a. Bladderpod survey FY12
training site following significant shoreline disturbance events.	
Investigate extent of sharp-shinned hawk populations occurring at VTS-	2b. Sharp-shinned hawk
S, as well as habitat use and potential nesting sites.	survey FY13
Investigate extent of meadow jumping mouse populations on VTS-S as	2c. Meadow jumping mouse
well as habitat specifications.	survey FY15
Incorporate Indiana bat survey protocol into regularly scheduled bat	See target 1g
surveys.	
Perform a comprehensive survey for RTE species every 5 years.	See target 1f
Develop management plan and monitoring protocol for any new species	
identified on VTS-S, as needed.	

Objective 2-2: Identify and manage native communities currently supporting or potentially supporting RTE species.

Tasks	Targets
Integrate community information with RTE information and develop	
community-based habitat management plans and monitoring protocols	
for significant habitats, as needed.	
Control invasive pest plant species where impacting RTE habitats (see	
Section 4.2.10)	
Monitoring health of communities of interest through long-term	
vegetation monitoring program and repeat surveys (see Section 4.2.11).	

4.2.3 Reclamation/Mitigation

Reclamation and mitigation are a part of the everyday management of the training site. Guidance for minimizing and/or controlling erosion is provided in Section 5.1.2 (Table 5.1) and Section 5.1.3 (Table 5.2). These best management practices are applicable to all soil-disturbing actions on VTS-S.

Major projects of reclamation and mitigation are included under the more specific environmental topic involved (e.g., erosion control, wildlife habitat, etc.). The primary one addressed in this INRMP is the reclamation of the former landfill in TA 3.

The land on which the former sewage treatment plant and the landfill are located (in TAs 2 and 3, respectively) is off limits to all military training at this time. While the sewage treatment pond is explicitly excluded from the USACE license agreement, the site of the former landfill is not. This area covers a significant portion of the training site and could be valuable for field maneuvers. The former landfill has been determined eligible for restoration and reclamation funding through the Defense Environment Restoration Program (DERP) as a Formerly used Defense Site (FUDS). This program is managed and directed by the USACE.

It is the understanding of the ENV Office that these areas in TAs 2 and 3are to be excluded from all natural resource management activities, including, but not limited to, environmental baseline studies and timber harvests. It is impossible to adequately manage natural resources on this portion of the training site without greater understanding of the site's condition or without a clear assertion of what activities are allowed. Further investigations should be performed to determine the feasibility of reclaiming this area for training purposes and/or the need to officially exclude this area from the TNARNG license and, therefore, TNARNG responsibility.

Goals:

• Investigate restoration of unused areas on VTS-S.

Objective 3-1: Investigate TNARNG use agreements with the USACE regarding Training Area 3.

Tasks	Targets
1000	Targers
Investigate terms of license with the USACE regarding the former	
landfill in TA 3.	
Determine whether other historical documents, beyond the license, state	
conditions of TNARNG use of TA 3.	
Develop guidance for TNARNG use of TA 3.	3a. Summary document FY12

4.2.4 Erosion Control and Soil Conservation

Erosion control is an on-going issue at a facility where large wheeled and tracked vehicles are utilized on a regular basis. Erosion may lead to sedimentation of streams, damage to habitat, and surface irregularities that make training difficult or impossible. Erosion issues need to be identified and repaired as quickly as possible. Documentation of recurring problems will allow adjustment to training use to avoid such problem areas.

According to the 2005 DA Sustainable Range/Installations Environmental Activities Matrix, erosion control and repair is predominantly a facilities or range responsibility. The Environmental Office will provide survey and reporting support, technical guidance, and assistance with permits as required. Repair efforts will be funded in accordance with the matrix.

Goals:

- Keep topsoil in its place.
- Minimize the development of erosion and sedimentation problems on the training land.
- Rehabilitate existing erosion problems.
- Protect shorelines from unnecessary erosion.

Objective 4-1: Identify and rehabilitate degraded and eroding training land.

Tasks	Targets
Develop a reporting form for TNARNG soldiers and training site	4a. Form prepared FY11
personnel to report erosion problems identified during other daily	
activities.	
Install reporting form on the Environmental webpage for easy access for	4b. Form on website FY11
all personnel.	
Establish regular surveys of training areas to identify and prioritize	4c. Annual surveys beginning
degraded or eroded areas requiring rehabilitation.	FY12
Develop a system for compiling erosion reports, prioritizing projects,	4d. Tracking system FY12
and tracking project progress and budget through the ENV office.	
Repair erosion problems as identified. (Typically a facility	
responsibility).	
Develop an "erosion guide" for VTS-S that identifies areas experiencing	4e. Erosion guide FY12
repeated erosion and gives guidance in appropriate repair and	
avoidance methodology.	
Develop training for soldiers, commanders, and planners in Best	4f. BMP training module
Management Practices and their applicability to TNARNG actions.	FY13

Objective 4-2: Protect shoreline of J. Percy Priest Lake and all riparian areas from potential causes of erosion.

Tasks	Targets
Restrict all vehicular traffic, especially of large vehicles and machinery,	
along highly erodible soils at water's edge by maintaining, at minimum,	
a 50 foot riparian buffer zone (SMZ).	
Post and maintain signs identifying SMZs.	4g. Posting complete FY11 and checked biennially
Maintain SMZs during all timber harvests and other clearing activities,	
retaining all trees that exist within the buffer zone.	
Educate troops, management staff, and others on the importance of	4h. SMZ training module
SMZs, the limitations to their use, and regulatory and permitting issues	FY13
involved in riparian area activities.	
Monitor erosion at the boat ramp in TA 4 and repair as needed.	

4.2.5 Watershed Management

The riparian ecosystem, consisting of mixed bottomland hardwood wetland forests, occurs on approximately 6 percent (50 acres) of the training site along the banks of Stewart Creek and J. Percy Priest Lake. Riparian areas serve as interfaces between aquatic and terrestrial ecosystems. These communities serve as valuable wildlife habitat and corridors, promote streambank stabilization, trap sediments and nutrients, filter runoff water, and help to moderate flooding. As J. Percy Priest Reservoir is also a major source of area drinking water, it is especially important to responsibly manage its boundaries within the training site in order to maintain good water quality.

Limited military training activities occur within the riparian areas at VTS-S. For much of the year, the natural water table makes the area too wet for vehicle or troop movement. Stream fording by vehicles and foot traffic is only allowed at designated sites as permitted by the USACE.

The TNARNG will maintain riparian habitats along waterways by implementing, at minimum, a 50 foot riparian buffer zone, also known as a streamside management zone (SMZ) on either side of Stewart Creek and along the shores of J. Percy Priest Lake. Vehicular traffic in the SMZ will be kept to a minimum and authorization must be obtained from the USACE before conducting maintenance and construction activities (see Section 5.1.5 for additional guidance). Foot traffic through riparian areas is not regulated, but vehicles will be kept to established roads and trails. SMZs should remain continuous along the shores of Stewart Creek and J. Percy Priest Lake. Where wetlands are present, a 50 foot riparian buffer zone will be established and marked with Siebert stakes on all sides of the wetland.

The riparian habitat is variable in size. While the restricted-activity Streamside Management Zone is at least 50 feet on either side of the waterway, the actual riparian area typically extends much further beyond the streambank. All areas of bottomland hardwood forest should be considered to be within the riparian zone, and care should be taken to minimize impacts on water and habitat quality.

An area in the northeastern portion of Training Area 2 contains a series of karst features, some of which are open, potentially hazardous sinkholes (see Section 3.2). The nature of the area makes contamination of ground water a special concern as fissures and open sinkholes can serve as direct pathways to ground water supplies. These sinkholes are currently marked individually; however, due to their concentrated nature and varying degrees of hazard, this area will be marked off-limits to all vehicular traffic. While foot traffic will be permitted, reasonable caution is advised.

Riparian areas are particularly susceptible to invasion by exotic plant species. The Stewart Creek shoreline is heavily infested with privet (*Ligustrum* spp.) and Japanese honeysuckle (*Lonicera japonica*), while Nepalese browntop grass (*Microstegium vimineum*) carpets the lower understory throughout the training site's bottomland hardwood forests. These species drastically modify the habitat quality of the area and will require intensive efforts to control.

Goals:

- Minimize nutrient and sediment inputs from watersheds.
- Minimize non-point source pollution in watersheds through use of Best Management Practices.
- Understand the ecosystem dynamics and stressors within the watersheds.
- Retain/rehabilitate vegetative buffers on waterways.
- Incorporate watershed management concerns into training and land management planning.

Objective 5-1: Improve knowledge of existing riparian areas and their conditions.

Tasks	Targets
Vegetation community surveys and aquatic fauna surveys as noted in	
Section 4.2.1.	
Survey streams as part of regular erosion surveys as noted in Section	
4.2.4.	
Develop and implement monitoring protocol for water resources to	5a. Implement water
assess water quality across the training site and at in-flow and out-flow	monitoring FY12
points.	_
Resurvey karst features every 10 years to monitor change.	5b. Karst survey FY15

Objective 5-2: Improve buffering quality of the riparian areas.

Tasks	Targets
Perform riparian habitat assessments to identify degraded riparian	5c. Riparian habitat
corridors and prioritize restoration efforts.	assessments FY13
Restore degraded buffers with appropriate native vegetation, as needed.	
Repair erosion and sedimentation problems as identified, in accordance	
with Section 4.2.4. (Generally a Facilities responsibility).	
Control invasive species in the riparian communities to allow native	
species to re-establish (see Section 4.2.10).	
Monitor riparian ecosystems to determine effects of management	
through long-term vegetation monitoring and repeat surveys (see Section	
4.2.11).	

4.2.6 Wetlands Protection

VTS-S has approximately 6.4 acres of wetland ecosystem, the majority of which are located on the eastern shore of J. Percy Priest Lake in Training Area 2. This ecotype is of importance for its chemical and sediment filtration functions as well as providing habitat for many species. These sites at VTS-S have not been formally classified as jurisdictional wetlands as defined under Section 404 of the Clean Water Act (CWA) (see Section 3.6); however, considering their immediate proximity to J. Percy Priest Lake, a municipal water source, the wetlands at VTS-S will be treated as jurisdictional for the purposes of this INRMP. The wetlands' inland boundaries are, in all cases, either bottomland forests, regularly inundated with water, or adjacent to abrupt, rocky woodland borders, both of which habitats are unsuitable for most training exercises.

Goals:

- Minimize operational impact of the military mission on wetlands.
- Maintain functional, healthy wetlands that are resilient to minor, inadvertent encroachments and impacts.
- Manage for no net loss of wetland acreage, function, or value.

Objective 6-1: Improve knowledge of existing wetlands and their conditions.

Tasks	Targets
Wetland surveys as noted in Section 4.2.1.	
Develop protocol for and implement regularly scheduled wetland	6a. Monitoring protocol FY12
condition monitoring.	
Conduct a floristic study of wetland habitats. Significant flora will be	6b. Floristic study FY13
subject to appropriate monitoring.	
Conduct a faunal study of wetland habitats. Significant fauna will be	6c. Fauna study FY13
subject to appropriate monitoring.	

Objective 6-2: Implement and enforce effective buffers around wetlands areas.

Tasks	Targets
Post signs identifying 50' wetland buffers.	6d. Post after 2010 survey
	complete
Identify areas surrounding wetlands that require a vegetative buffer or	6e. Buffer zone vegetative
filterstrip (or repair thereto) for protection.	assessment FY13

Educate troops, management staff, and other site users on the	6f. Wetland training module
importance of wetland buffers, the limitations to their use, and	FY13
regulatory and permitting issues involved in wetland area activities.	
Visually monitor wetlands annually to ensure compliance with SMZs.	

4.2.7 Forest Management

Approximately 43 percent (373 acres) of VTS-S is covered by forest habitat composed of redcedar woodlands, a mixture of upland hardwoods and evergreens, and bottomland hardwoods. The desired future condition of the forest at VTS-S is a range of forest types and ages, approximating natural habitat conditions and provided needed training opportunities. Timber production is not a primary goal of forest management on VTS-S, but timber harvest may be an appropriate method to achieve training needs, native species restoration, and/or forest health goals.

While the current health of the forests on VTS-S is generally good, some areas of the training site (the redcedar stands in TA 2, especially) are too dense for effective training use and need to be thinned. Other areas need selective thinning in order to maintain forest health and enhance the quality of wildlife habitat.

The Forest Management Plan (FMP) for the VTS-S is found in Annex 1 to this INRMP.

Goals:

- Provide optimum forestland training opportunities for TNARNG.
- Improve forest health and wildlife habitat through appropriate forest management techniques.
- Manage for native forest species appropriate to the region.

Objective 7-1: Maintain forest inventory and other information needed for forest management planning.

<u>Tasks</u>	Targets
Repeat forest inventory every 10 years.	7a. Timber inventory FY15
Conduct planning level surveys as noted in Section 4.2.1	

Objective 7-2: Improve training areas by selected timber harvesting.

Tasks	Targets
Determine needs of TNARNG for forestland training operations at VTS-S and identify areas requiring alterations to the forest stands for training	7b. Consult with training site staff annually
purposes.	
Identify management practices to create desired training conditions, as	
needed.	
Implement timber management to support training, as needed.	
(Program projects through STEP or RPTS as appropriate.)	

Objective 7-3: Improve forest health and habitat quality across the training site.

	1 3	2
	Tasks	Targets
Identify stands requ	uiring improvement through forest inventory,	7c. Annual update of FMP
planning level surv	eys, and general observation.	
Perform timber sta	nd improvement activities IAW Annex 1.	7d. Annual timber ROA
Conduct prescribed	burning, where appropriate, to improve forest	

health and wildlife habitat, IAW Annex 2 (see Section 4.2.8).

Control invasive exotic species within the forest ecosystem IAW Annex 3 (see Section 4.2.10).

Maintain appropriate stand conditions along and around waterways with streamside management zones and best management practices.

Monitor changes to biodiversity and species composition through long-term vegetation monitoring, repeat surveys, and regular timber inventory (see Section 4.2.11).

4.2.8 Fire Management

Catastrophic wildfire is not a common threat in Middle Tennessee, but can occur. Prior to modern development, the natural ecosystems found at the current site of VTS-S depended on infrequent, low-intensity fires to maintain open forest understories and to prevent such dense, shrubby growth as is found in the redcedar stands in TA 2. Prescribed fire will be a useful forest management tool, decreasing the risk of unplanned wildfire by reducing excess fuels as well as improving the land for military training maneuvers. Use of prescribed fire will help to maintain grassland areas and may also be used to effectively manage certain pest plant species. The existing road network at VTS-S provides the basis for a firebreak system; however, creation of additional breaks will be necessary, taking special precautions around the training site's boundaries adjacent to developed areas. The Wildland Fire Management Plan for VTS-S is found in Annex 2 of this INRMP.

Goals:

- Minimize threat of wildfire to the training site.
- Utilize prescribed fire, as appropriate, to maintain training area conditions and native ecosystems.

Objective 8-1: Ensure sufficient firebreaks for protection of VTS-S resources and to prevent fire escape from the training site.

Tasks	Targets
Identify additional firebreak locations needed.	8a. Consult with TDF and
	training site FY12
Create firebreaks where needed, with consideration for erosion potential	
and 508-line. Facility responsibility.	
Develop and implement schedule of maintenance for firebreaks. Facility	
responsibility.	

Objective 8-2: Perform prescribed burning as appropriate for training and ecosystem management needs, IAW Annex 2.

Tasks	Targets
Obtain training for TNARNG personnel for prescribed burning and wildland fire fighting.	8b. Annual refresher training. Additional training opportunities as needed.
Obtain equipment for prescribed burning, as needed.	
Coordinate with the TN Division of Forestry or other organizations to	
provide a trained prescribed fire burn boss, as needed.	
Implement prescribed fire program in Annex 2 for fuel reduction,	
training area, and ecosystem management.	

Conduct postburn evaluations to monitor efficacy of prescribed fire program.

Review Wildland Fire Management plan annually and update as needed. 8c. Annual WFMP review

4.2.9 Fish and Wildlife Management

Currently, there are no specific fish and wildlife management activities conducted at VTS-S. Ecosystem management focuses on maintaining or improving the system as a whole; therefore, TNARNG policy is to manage animal species through maintenance and/or manipulation of their habitat. Appropriate treatment of the forest, grassland, and riparian ecosystems should benefit the species that utilize those habitats. However, further information about the species that are utilizing the training site will allow further enhancement of this plan for the benefit of wildlife species.

There is no hunting at VTS-S due to concerns of installation security and for the safety of the public and the soldiers. Fishing on VTS-S from the shores of J. Percy Priest Lake is open to TNARNG personnel and is allowed with permission from the Facility Manager or designated representative (Bldg. 609). A valid Tennessee fishing license is also required.

Goals:

- Limit negative impacts on wildlife or wildlife management by training activities or land management.
- Improve wildlife habitat where possible through management of native communities and use of native plant species.

Objective 9-1: Gain updated and complete data on wildlife use of VTS-S.

Tasks		Targets
Perform baseline biological surveys as	noted in Section 4.2.1.	

Objective 9-2: Manage habitats for all native species, not just game species.

Tasks	Targets
Protect and maintain native species vegetative buffers around water sources, in accordance with SMZ protocols (see Section 4.2.5).	
Install and maintain nest boxes for appropriate bird species, as possible.	9a. Annual wood duck box maintenance
Convert grassland areas to native plant species where feasible. See	
Section 4.2.1.	
Educate troops, management staff, and other site users on protection of	9b. Wildlife training module
wildlife species and habitats.	FY13

Objective 9-3: Determine the necessity/feasibility of a hunting program for VTS-S.

o Sjoot () o to be to the modes of free state of the manning program for fire st		
Tasks	Targets	
Consult with Training Office and training site personnel to determine if	9c. Hunting discussion FY11	
the military mission can be coordinated with limited public access		
hunting.		
Consult with TWRA about the potential need for additional public	9d. Consultation FY12	
hunting opportunities in Rutherford County and the suitability of VTS-S		
	9d. Consultation FY12	

to fill that need.	
Gather information about game species populations on the training site	9e. Games species population
and in the region.	counts FY13
Consult with TWRA about the carrying capacity of the training site and	
whether additional population control is needed for any game species.	

4.2.10 Pest Management

Pest Management at VTS-S is directed by the TNARNG Integrated Pest Management Plan (IPMP). Integrated pest management is "a comprehensive approach to pest control or prevention that considers various chemical, physical, and biological suppression techniques; the habitat of the pest; and the interrelationship between pest populations and the ecosystem" (Armed Forces Pest Management Board 1987).

According to DoD regulations and TNARNG policy, only DoD or State Certified Pesticide Applicators may apply any (restricted or general use) pesticide or herbicide to VTS-S property. The only exception to this rule is occasional small application of ready-made general use pesticides applied on a "self-help" basis. At this time, all chemical pest control on the VTS-S is provided by a contracted pest control company. All chemical pesticide applications must be reported to the TNARNG Pest Management Coordinator (see Appendix I for forms).

The primary natural resources aspect of pest management is the control of invasive species. Nonnative species have the potential to degrade training land at VTS-S and impact the usability of the land for training purposes. A variety of invasive pest plants are of concern at VTS-S: common privet, Japanese honeysuckle, multiflora rose, autumn olive, and thorny olive are the most prevalent. These plants can out-compete native plant species, change water and nutrient cycling, and drastically change the ecosystems in which they occur. The invasive species management plan for VTS-S is included in Annex 3.

Goals:

- Implement Integrated Pest Management according to the TNARNG Integrated Pest Management Plan (IPMP).
- Minimize the use of chemical pesticides and herbicides while achieving needed control.
- Ensure compliance with all legislation, regulations, and guidelines for pest management.
- Control animal and plant pests on the installation.

Objective 10-1: Control invasive species (IAW Executive Order 13112) to protect the natural ecosystems of the training site.

Tasks	Targets
Repeat survey to identify and map invasive pest plant infestations every 5	10a. IPP survey FY12
years.	
Implement appropriate pest plant controls IAW Annex 3.	10b. Annual implementation efforts
Monitor change in IPP infestations through long-term vegetation	
monitoring (see Section 4.2.11).	

Objective 10-2: Control invasive species for improvement of training areas.

Tasks	Targets
Identify problem plant species that may interfere with training activities	10c. Training-specific IPP
and develop control plan.	control plan FY14
Implement appropriate controls to eliminate problem plants from	
training areas. Facility or Range responsibility.	
Monitor change in IPP infestations through long-term vegetation	
monitoring (see Section 4.2.11).	

Objective 10-3: Control pest species for safety and comfort of training site users.

Tasks	Targets
Install, as feasible, and maintain bat boxes and bird nest boxes for	10d. Annual box maintenance
biological control of mosquitoes around buildings and bivouac sites.	
Regularly monitor training site for presence of imported fire ant	10e. Annual fire ant survey
infestations.	
Control pest animal populations as needed. Facility responsibility.	

4.2.11 Long-term Vegetation Monitoring

The goal of long-term monitoring is to track changes to the land resulting from training activities or other forces. In the fall of 2002, the Environmental Office established vegetation monitoring plots at three TNARNG training sites (Catoosa, Milan, and Tullahoma) following the original Land Condition Trend Analysis (LCTA) line-transect point quadrat methodology; however, plots were not established at VTS-S at that time as it was determined that the spatial design used for LCTA would not be useful at VTS-S due to the training site's small size.

A comprehensive, scientifically valid monitoring program should be developed for the VTS-S. Data collected through a vegetation monitoring program will be used to track impacts of various management activities on overall habitat health on the training site, especially in riparian systems, forest stands, and rare species habitat.

Goal:

• To use data collected from analyses of long-term vegetation plots to monitor effects of training activities and land management practices on VTS-S.

Objective 11-1: Develop and implement a vegetation monitoring program.

1 1	
Tasks	Targets
Develop vegetation monitoring protocols for VTS-S.	11a. Monitoring protocol in FY12
Establish vegetation monitoring plots.	11b. VTS-S plots in place in FY14
Resample monitoring plots as appropriate IAW monitoring p	protocol.

4.2.12 Grounds Maintenance

Environmentally and economically beneficial landscaping practices can reduce maintenance costs while also providing wildlife habitat. Planting windbreaks around buildings, establishing forest, prairie, or wildflower areas, and reducing mowing are all ways to spend dwindling maintenance dollars more wisely, educate the public about the benefits of reduced maintenance, and become better stewards of the environment.

Goals:

- Maintain an attractive, functional landscape appropriate to TNARNG needs.
- Minimize the disconnect between "maintained" and "natural" landscapes.
- Decrease the use of chemical pesticides and herbicides.

Objective 12-1: Utilize regionally native plant species for all landscaping and restoration efforts if feasible.

Tasks	Targets
Use native grasses to seed exposed soils except where the native warm	
season grass growth habit is incompatible with use (e.g., firing ranges).	
Use native shrubs, trees, and wildflowers for aesthetic plantings.	
Use native species for all reclamation plantings.	
Create a list of non-native plants to avoid and a list of native alternatives	12a. Native planting guide
and their planting requirements for landscaping purposes.	FY11

Objective 12-2: Identify areas where the "edge" between maintained and natural can be blurred and adjust grounds maintenance activities to produce a less sharp division.

adjust grounds maintenance activities to produce a less sharp division.	
Tasks	Targets
Survey the training site for appropriate boundaries between natural and	
maintained landscapes.	
Develop and implement a program to create more gradual edges.	12b. Edge conversion plan
Ensure that changes to the vegetation structure will not affect training or	FY14
safety.	

Objective 12-3: Adjust maintenance schedules for protection of specific environmental values (e.g., breeding seasons of native birds).

Tasks	Targets
Create list of values that may be impacted by grounds maintenance and	12c. List and details FY14
determine appropriate scheduling and process for their protection.	
Modify the grounds maintenance calendar in the INRMP to reflect these	12d. Calendar finalized FY14
protection efforts.	

4.2.13 Recreational Use Management

At VTS-S outdoor recreation is limited due to the primary mission of the training site and the danger is presents to public safety. Public access is restricted because of hazards related to on-going construction projects as well as to training activities: small arms firing, convoy movement, training residue (e.g., fox holes and concertina wire), and training mechanisms (e.g., moving targets). All of these are potential

hazards to outdoor recreationists on foot or in a vehicle. For this reason, public access to the training site land by road is controlled by secured gates.

Waters surrounding VTS-S, including J. Percy Priest Lake and Stewart Creek, are readily accessible by watercraft and are used for fishing, swimming, boating, and other aquatic activities. It is imperative that signs identifying VTS-S shores as restricted are clearly visible from the water and well maintained, for reasons of security, safety, and liability.

Any person entering the training site for any purpose prohibited by law or lawful regulation is trespassing. Criminal trespass is a Class C misdemeanor under Tennessee Code 39-14-405 and may be aggravated criminal trespass under TCA 39-14-406 (Class B misdemeanor) if the person knows they do not have the property owners' effective consent to do so and they intend, know, or are reckless about whether their presence will cause fear for the safety of another. Trespass may endanger the life of the person entering the training site as well as potentially endanger the lives of Tennessee Army National Guardsmen and/or interfere with training. Tennessee Recreation Use Statutes (Liability of Land Owner to Person Using Land) are found in TCA 70-7-101 to 104.

Goals:

 Take precautions to minimize conflict between training and nearby recreational activities so that such recreational use will not interfere with training or result in hazardous situations for the public or TNARNG personnel.

Objective 13-1: Identify and make known the legal public access restrictions on VTS-S.

Tasks	Targets
Identify locations on VTS-S at which access limitations may be unclear	13a. Survey FY12
or unstated, especially along the facility's shorelines.	
Post and maintain regulations and signs to inform public of site access	
limitations as needed. Facility responsibility.	

4.2.14 Environmental Hazards

It is of paramount importance to the TNARNG to ensure to the fullest extent possible the safety of all persons that access the VTS-S. This includes site personnel, soldiers, and other users of the facility, as well as members of the public that may approach the training site via Stewart Creek or J. Percy Priest Lake whether on purpose or by accident.

In addition to training-related hazards discussed in Section 4.2.13, the presence of a series of sinkholes in TA 2 (see Section 3.5.2), some with vertical openings at ground level, may pose a risk to those entering that portion of the site. The potential exists for those passing through that portion of the site to incur serious injury.

After a survey of karst features, conducted in 2005 (Dynamic Solutions), individual sinkholes were marked with signs and surveyors tape. Due to the linear nature of these karst features and the potential for new surface openings to form, this area in the northeastern portion of TA 2 has been declared off limits for all vehicular traffic. There are no restrictions to foot traffic; however, permanent signs should be installed so that the potential dangers are more apparent to those accessing this area.

Goals:

- Identify natural-occurring hazards present at VTS-S.
- Minimize risk of such hazards for TNARNG staff, soldiers, and members of the public utilizing the training facility.

Objective 14-2: Identify and make known naturally-occurring, concealed features that may present risks on VTS-S.

on v 15-5.	
Tasks	Targets
Karst feature survey every ten years to track changes in the landscape.	14a. Karst resurvey FY15
Post and maintain regulations and signs that delineate boundaries and	
use restrictions of areas with concentrated karst features. Facility	
responsibility.	

4.2.15 Cultural Resources Management

TNARNG has an approved Integrated Cultural Resources Management (ICRMP) for the VTS-S (contained within the ICRMP for the properties within Tennessee) and has conducted three consultations with 20 American Indian tribes with an interest in TNARNG properties. The ICRMP addresses cultural resources management in more detail and provides procedures to consider the effects that natural resources activities might have on cultural resources.

Natural resources management activities proposed in the INRMP that may require Section 106, Section 110, or tribal consultation include ground-disturbing activities associated with land rehabilitation and maintenance (erosion control and rehabilitation of eroded areas or trails) and forest management (timber harvests, tree planting). Some military training activities, e.g., engineering training and other ground-disturbing activities, are considering "undertakings" that must be conducted in accordance with the ICRMP. Each activity conducted in accordance with the INRMP must be coordinated through the Environmental Office's Cultural Resources Manager and the ICRMP to ensure that they will comply with all applicable federal and state cultural resources requirements.

Both of the NRHP eligible sites at VTS-S should be avoided when planning and implementing any ground disturbing activities in the immediate area. The cemetery (40RD233) should be accurately delineated by systematic probing before any such activity occurs with 200 meters of the perimeter, as it is currently defined. A secure fence should be placed around the cemetery after it has been thoroughly delineated.

The other NRHP eligible site (40RD234) is a military earthwork that was likely constructed during the Civil War. It may have been constructed during the Stone's River campaign, which played a significant role in military history. A secure fence should be placed around 40RD234 in order to protect it from deliberate or inadvertent damage. The prominent earthworks can be used to define the site's perimeter.

Goals:

- Manage cultural resources in support of the military training mission.
- Identify conflicts between cultural resources management and the training mission. Reconcile conflicts by ensuring continuance of the military mission while protecting cultural resources.
- Avoid impacts to historic, prehistoric, and archaeological resources on VTS-S in accordance with cultural resources laws and regulations.
- Maintain good relations with the American Indian tribes that have interest in TNARNG lands.

Objective 15-1: Adhere to guidelines presented in the TNARNG Integrated Cultural Resources Management Plan for VTS-S.

Objective 15-2: Ensure that potential cultural resources sites are identified and are avoided during all natural resources management activities.

Objective 15-3: Ensure that sites of prehistoric or historic significance which are encountered during natural resources management activities are properly reported, protected, and evaluated as required by state and federal regulations.

Objective 15-4: Protect cemeteries on the VTS-S in accordance with the license.

4.2.16 Geographic Information Systems

TNARNG Environmental has an extensive GIS database. It incorporates relatively complete training site information including all required SDS/FIE feature classes as required by National Guard Bureau. TNARNG GIS Branch meets or exceeds the CIP data calls required by NGB.

Goals:

- Continue to expand the information contained in the database and meet the ever growing demand to make data more readily available via interactive web applications.
- Utilize the data for training and management planning and for reporting purposes.

Objective 16-1: Maintain a constantly improving GIS.

Tasks	Targets
Identify the data layers captured and those still needed.	
Update older data layers and create new, as needed, or as information	
becomes available.	
Develop appropriate wording to be included in all Conservation	16a. Review contract wording
contracts to ensure data is collected and presented in the correct format	annually.
for the TNARNG GIS database.	

4.2.17 Environmental Management Systems (EMS)

The TNARNG Environmental Office is in the process of developing an ISO 14001 program. When completed, the environmental management system (EMS) and International Standard Organization (ISO) 14001 standard will:

- Establish a mission-focused EMS within their purview;
- Comply with Executive Order (EO) 13148, 'Greening the Government';
- Conform to ISO 14001 per Department of Army and Army National Guard policy; and,
- Provide National Guard Bureau with information regarding specific requirements for implementation.

EMS implementation will encompass the entire TNARNG installation, including VTS-S. The EMS implementation requirements apply to all installation missions, facilities, tenants, contractors, and

activities. The surrounding communities, regulators, and other interested parties will be notified of the installation's EMS efforts and encouraged to become participants in and/or contributors to the process.

4.3 NATURAL RESOURCES PROJECTS

4.3.1 Survey History

Effective management of natural resources is dependent on a solid understanding of current conditions and desired conditions. Current conditions are identified through baseline surveys which are repeated as needed as time, human use, or natural occurrence causes change in those conditions. Table 4.1 shows the planning level and other natural resources surveys which have been completed to date for the VTS-S and the anticipated date of the next repetition, if required.

Table 4.1. Surveys completed at VTS-S.

Survey	Completed	Contractor	Next
Soil Survey for Rutherford County, TN	July 1977	U.S. Soil Conservation Service	NA
Phase I Natural Resources Survey	Sept 1994	Lose and Associates, Inc.	NA
Natural Resources Aquatic Survey	Aug 1999	Science Applications	2008
		International Corporation	
Phase II Natural Resources Terrestrial Survey	March 2000	Science Applications	NA
		International Corporation	
Phase I Vegetative Communities Survey	March 2001	Environmental Resources	NA
		Management	
Karst Survey	June 2005	Dynamic Solutions, LLC	2015
Planning Level Mammal Survey	Nov 2005	Conservation Management	2015
		Institute	
Biological Survey for Invasive Species	Nov 2005	Dynamic Solutions, LLC	2010
Forest Inventory	Sept 2006	Forest Management Group	2015
Vegetation Community Survey	Jan 2007	AMEC Earth and	2017
		Environmental, Inc.	
Planning Level Avian Survey	Sept 2008	AMEC Earth and	2012
		Environmental, Inc.	
Survey for Stones River Bladderpod	April 2008	SpecPro, Inc.	2012
Aquatic Fauna Planning Level Survey and	Jan 2009	URS Corporation	2014
Surface Water Quality Assessment			
Herpetological Fauna Baseline Survey	April 2010	URS Corporation	2014
Planning Level Wetlands Survey	In progress	URS Corporation	2020

4.3.2 Implementation of INRMP 2002-2006

One function of this Revised INRMP is to review the prior INRMP for "operation and effect" in accordance with the 2004 DoD Supplemental Guidance. As noted in Section 1.6, the format of the 2002-2006 INRMP was found to be unwieldy and difficult to apply. In addition, the project lists provided in the first INRMP were not complete, relative to the extensive lists of goals and objectives outlined in that document, and the layout made it difficult to identify the objective which a given project supported. In general, the previous INRMP was found to be ineffective in guiding actual land management efforts. It is hoped that many of its weaknesses have been eliminated in this iteration of the plan.

Despite the flaws in the first INRMP, natural resources management has progressed on VTS-S during the time since its implementation: a great deal of basic information has been gathered through planning level surveys and the groundwork has been laid for a number of management actions which will be carried forward in this new INRMP. As an indicator of the current state of the program, the projects from the original INRMP have been incorporated into Table 4.2 with a description of the status of each project. Some have been fully implemented, and others are in progress. A few were sidelined for budgetary or time reasons. A number of these projects have been carried over with this revised INRMP and will be completed or implemented during the next five years (see Table 4.3).

Table 4.2: Project status from the 2002-2006 INRMP.

Project / Management Action	Status				
Conduct planning level floristics survey.	Completed 2007				
Conduct planning level mammal trapping and audio surveys.	Completed 2005				
Conduct survey of invasive exotic plants.	Completed 2005				
Monitor effects of prescribed fire through post burn	Prescribed burns have not been				
evaluations.	conducted.				
Conduct breeding and migratory bird survey.	Completed 2008				
Conduct planning level wetlands survey.	In progress				
Revegetate areas that are incapable of natural regeneration	All portions of training site carry				
with native plant materials.	appropriate vegetative cover				
Remove invasive exotic shrub species as necessary to	On-going				
provide habitat for native species.					
Convert ~100 acres dominated by successional vegetation to	Not yet conducted				
grassland to create maneuver space and to control the spread					
of invasive exotic shrub species in TA2 and TA6.					
Include training site SOP revisions in annual revisions of the	On-going				
INRMP.					
Establish a 50-foot riparian buffer zone on either side of	Completed 2009				
Stewart Creek, marking with Seibert stakes where necessary.					
Replace riparian vegetation that is impacted by	On-going				
construction/maintenance activities at a 3:1 slope.					
Use BMPs for tank trail maintenance to eliminate impacts to	On-going				
riparian areas and streams.					
Conduct planning level topographic survey.	Deemed unnecessary – data available				
	from USGS				
Investigate sinkholes and karst features on the site to ensure	Survey completed in 2005; marking in				
that a 50-foot buffer is maintained around the openings.	progress				
Conduct water quality monitoring of Stewart Creek.	Completed 2009				
Build wood duck boxes, place adjacent to emergent	Completed 2005; maintenance on-going				
wetlands, and maintain annually.					
Certify and maintain certification of pesticide applicators.	On-going				
Eradicate invasive pest plants using prescribed fire, cutting,	On-going				
and herbicidal controls.					
Update and implement pest management plan.	Completed 2010				

4.3.3 Natural Resources Projects for Revised INRMP

Many natural resources and training site improvement projects are planned for upcoming years. Most are identified in Chapter Four of this plan. Table 4.3 lists all of these projects, grouped according to management sphere (ecosystem management, endangered species, wetlands, etc.) and objective.

An estimated cost is provided for projects which are expected to involve any expenditure beyond manpower. Most of these projects have been entered into the appropriate budget system; however, implementation is subject to funding availability. The anticipated method of conducting the work is given as either contract (C) or in-house (IH). The "proponent" is identified in accordance with the Sustainable Range/Installation Environmental Activities Matrix as either Environmental (ENV) or the Facilities office. In certain cases, two entities are identified. For these projects, it is anticipated that funding will be provided by one source, but that the other proponent will provide subject matter expertise. "SITE" represents work to be done by the training site staff.

Table 4.3: VTS-S Natural Resources Projects

Management Area	Targe	ets (Objectives in blue)	Project Origin ¹	Year	Est. Cost & Method ²	Proponent ³	Status	Actual Cost			
1. Ecosystem	1-1	1-1 Manage for mission-suitable habitats or "missionscape"									
Management	1a	Missionscape statement development	N	2011	IH	ENV					
	1b	Missionscape plan development	N	2012	IH	ENV					
	1-2	Identify ecotypes present on the training site and maintain up to date information regarding those systems									
	1c	Vegetation community planning level survey every 10 years	R	2016	C \$45,000	ENV					
	1d	Wetland survey every 10 years	R	2010 2020	C \$40,000 C \$50,000	ENV	In Prog	\$42,354 sw			
	1e	Surface water quality assessment every 5 years	R	2014	C \$20,000	ENV					
	1-3	Characterize the species composition, ecosystem he					-S.				
	1f	RTE planning level survey every 10 years	N	2012	C \$40,000	ENV					
	1g	Bat baseline survey and repeat every 5 years	N	2012	C \$40,000	ENV					
				2017	C \$45,000						
	1h	Avian survey every 5 years	R	2013	C \$35,000	ENV					
				2018	C \$37,500						
	1i	Insect baseline survey	N	2014	C \$35,000	ENV					
	1j	Aquatic fauna survey every 5 years	R	2014	C \$25,000	ENV					
				2019	C \$30,000						
	1k	Mammal survey every 5 years	R	2015	C \$35,000	ENV					
	11	Herpetofauna survey every 5 years	R	2014	C \$35,000	ENV					
	1-4	Develop management strategies to protect ecotypes/habitats of importance.									
	1m	Map and priority list of extant ecosystems	N	2012	IH	ENV					
	1n	Threat and training use details	N	2012	IH	ENV					
	1o	Habitat protection plan development	N	2013	IH	ENV					
	1-5	Manage for ecosystem health, wildlife, and improve	ed habitat qı	ıality.							
	1p	Identify locations for native species restoration	N	2011	IH	ENV					
	1q	Develop restoration plan	N	2011	IH	ENV					
	1r	Implement restoration plan	N	As feasible	IH	ENV					

¹ Whether the project appeared in the earlier INRMP: N = new to this INRMP; C = carried over from previous INRMP; R = repeat of past survey.

² Probably method of conducting project: C = contract; IH = in-house. Cost is estimate only and is not guarantee of available funding.

³ Party responsible for funding and/or conduct of action: ENV = environmental office; FAC = facilities maintenance funds; SITE = training site staff.

RTE	2-1	Quantify and monitor populations of state and fe	deral RTE sp	pecies on VTS	S-S.						
Management	2a	Stone's River bladderpod survey	R	2012	IH	ENV					
C	2b	Sharp-shinned hawk survey	N	2013	C \$30,000	ENV					
	2c	Meadow jumping mouse survey	N	2015	C \$35,000	ENV					
Reclamation /	3-1	Investigate use agreements with the USACE rega	arding Traini	ng Area 3		1	<u> </u>				
Mitigation	3a	Summary document	N	2012	IH	ENV/SITE					
Erosion Control	4-1	Identify & rehabilitate degraded training lands.									
	4a	Develop erosion reporting form	N	2011	IH	ENV					
	4b	Install reporting form on ENV webpage	N	2011	IH	ENV					
	4c	Annual erosion surveys	N	2012/ Annual	IH	ENV					
	4d	Erosion report tracking system	N	2012	IH	ENV					
	4e	Develop erosion repair guide	N	2012	IH \$2,000	ENV					
	4f	BMP training module	C	2013	IH \$1,000	ENV					
	4-2	Protect J. Percy Priest Lake shoreline and riparia	_		111 41,000	21,,,					
	4g	Post signs designating SMZs	С	2011	IH \$1,000	ENV					
	4h	SMZ training module	N	2013	IH \$1,000	ENV					
Watershed	5-1	Improve knowledge of riparian areas & condition			1 + -,		I				
Management	5a	Implement water quality monitoring	С	2012 /	IH \$2,000 per	ENV					
		- 10	-	Annual	year	ED III					
	5b	Karst feature survey every 10 years	R	2015	C \$25,000	ENV					
	5-2	Improve buffering quality of riparian areas									
	5c	Riparian habitat assessments	N	2014	IH \$5,000	ENV					
	5d	Restore degraded riparian areas as needed	N	As feasible	IH	ENV					
Wetlands	6-1	Increase knowledge of wetlands & conditions.									
Protection	ба	Develop and implement wetland monitoring protocol	N	2012	IH/C \$10,000	ENV					
	6b	Wetland floristic survey	С	2013	C \$25,000	ENV					
	6c	Wetland fauna survey	С	2013	C \$25,000	ENV					
	6-2	Implement and enforce buffer areas around wetlands.									
	6d	Post signs identifying 50' buffer zones	N	2012	IH \$3,000	ENV					
	6e	Buffer zone vegetative assessment	N	2013	IH	ENV					
	6f	Wetland buffer training module	С	2013	IH \$1,000	ENV					
Forest	7-1	Maintain needed forest information.		·	•						
Management	7a	Repeat forest inventory every 10 years	R	2015	C \$25,000	ENV					
	7-2	Improve training areas via forest management	•	•	•	· '	•				
	7b	Consult with training site staff	С	Annual	IH	ENV					
	7-3	Improve forest health & habitat quality	•				•				

	7c	Review data and update forest management plan	С	Annual	IH	ENV					
	7d	Annual timber ROA and RPTS system info	С	Annual	IH	ENV					
Fire	8-1	Ensure effective firebreak system	•		•	<u> </u>					
Management	8a	ID additional firebreak locations needed	С	2012	IH	ENV					
	8-2	Implement prescribed fire program									
	8b	Annual refresher training	С	Annual	IH \$1,000 per	ENV					
					year						
	8c	Annual WFMP review/update	С	Annual	IH	ENV					
Fish & Wildlife	9-1	Gain updated and complete data on Wildlife use of	VTS-S.								
Management	9-2	Manage habitats for all native species.									
	9a	Annual wood duck box maintenance	R	Annual	IH	ENV					
	9b	Wildlife training module	С	2013	IH \$1,000	ENV					
	9-3	Determine the necessity/feasibility of a hunting pro	gram for V7	TS-S.							
	9c	Discussion with training site on the potential	N	2011	IH	ENV					
	9d	Consult with TWRA on need in region	N	2012	IH	ENV					
	9e	Game species population counts	N	2013	C \$30,000	ENV					
Pest	10-1	Control IPP for ecosystem health									
Management	10a	Invasive pest plant survey every 5 years	R	2012	C \$25,000	ENV					
				2017	C \$27,500						
	10b	Annual implementation of IPP control plan	C	Annual	IH/C \$10,000	ENV					
	10-2	Control pest species for training are improvement									
	10c	Develop training specific IPP control plan	N	2014	IH	ENV					
	10-3	Control pests for TNARNG safety & comfort.									
	10d	Install and maintain bat boxes & bird nest boxes	C	Annual	IH \$1,000	ENV					
	10e	Annual fire ant survey	N	Annual	IH	ENV/FAC					
Long-term	11-1	Develop and implement a vegetation monitoring program									
Monitoring	11a	Develop monitoring protocol	С	2012	IH/C \$10,000	ENV					
	11b	Establish vegetation monitoring plots	С	2014	IH	ENV					
Grounds	12-1	Utilize regionally native species for all planting.									
Maintenance	12a	Develop native planting guide	N	2011	IH \$500	ENV					
	12-2	2-2 Blur the "edge" between maintained and natural areas.									
	12b	Develop edge conversion plan	N	2014	IH	ENV					
	12-3	Adjust maintenance schedules to benefit environme	nt.								
	12c	Create list of values impacted by grounds	N	2014	IH	ENV					
		maintenance									
	12d	Modify maintenance calendar in INRMP	N	2014	IH	ENV					
Recreational	13-1										
Use	13a	Survey site for posting needs	N	2012	IH	ENV/SITE					
Management		Post shoreline thoroughly	N	2013	IH	FAC/SITE					

Integrated Natural Resources Management Plan VTS-Smyrna

Environmental	14-1	Identify and make known naturally-occurring, concealed features that present a risk.						
Hazards	14a	Resurvey karst features	R	2015	C \$25,000	ENV		
Cultural		Projects are defined in the TNARNG ICRMP.						
Resources								
GIS	16-1	Maintain a constantly improving GIS.						
	16a	Review contract wording	С	Annual	IH	ENV		

CHAPTER 5 RESOURCE PROTECTION GUIDELINES

The projects identified in the previous chapter are intended to improve the management and conservation of the natural resources on VTS-S. In addition to large-scale projects, however, appropriate care is necessary in the day-to-day operations and activities of the training site to ensure excessive damage is not inflicted through misuse or carelessness. The following sections provide guidance for the major activity categories occurring on VTS-S to ensure that TNARNG abides by all relevant laws and regulations, the intent of this INRMP, and good stewardship in its use and management of the training site's resources.

5.1 TRAINING OPERATIONS

VTS-S exists for the purpose of training National Guardsmen, and that training does have environmental impacts. The following guidelines should be incorporated into all training activities:

Roads and Vehicles

- Only existing roads and trails will be utilized. No new entrances will be made into any training area or range without the approval of VTS-S Range Control.
- Track vehicles are restricted to trails and hardened crossings when authorized to move between training areas.
- Vehicular use of cedar and hardwood stands is limited to roads as much as possible, except for special training areas. Bivouac sites and other training areas should be rotated to minimize impact on the soils and vegetation.
- New roads or trails will not be constructed beneath the 508 line as per USACE authority.

Plants and Animals

- Personnel will comply with State Game and Fish Laws.
- Interaction with wildlife should be avoided due to health and safety concerns.
- Do not disturb food plots, experimental exclosures, or other wildlife management equipment or facilities.
- Trees will not be cut without prior approval of the Environmental Office and the VTS Commander. Brush and small vegetation may be used for camouflage and training barricades. Upon completion of the exercise, camouflage and trail barricades will be properly policed.

Streams and Wetlands

- Streamside Management Zones (SMZs) shall be identified around all water bodies see (Figure 3.5). USACE requires that vegetation buffers of 50 feet be maintained along all shores of J. Percy Priest Lake. Perennial and intermittent streams will have an SMZ extending a minimum of 50 feet on either side of the channel. There shall be an SMZ 50 feet wide surrounding all wetland areas.
- Avoid operating vehicles in SMZs.
- Road crossings of riparian zones and streams will only be conducted at designated points.
- Spills will be immediately contained and reported according to the VTS-S Spill Prevention Control and Countermeasures (SPCC) Plan.
- Foot traffic is allowed in wetlands.
- Vehicular traffic is not allowed in wetlands except on established roads.

• There will be no dredging, filling, or dumping of material within wetland areas. Any exceptions have to be approved by the Environmental Office and required state and/or federal permits obtained before the activity takes place.

Wildfire Management

- Open burning is not allowed without a permit.
- Avoid spark-producing activities in dry weather.
- Accidental fires in training areas will be combated by the unit occupying the area, or the nearest unit to an unassigned area, immediately upon discovery.
- The discoverer of a fire will immediately notify VTS-S Range Control and his own immediate superior officer. The next higher headquarters will also be advised, and Range Control will immediately notify the TNARNG Environmental Office.
- Each succeeding commander in the chain of command will take action as appropriate to provide forces to extinguish or control fires pending arrival of fire fighting specialists.
- Prescribed fires will be initiated by trained TNARNG personnel. If the military mission requires an area of VTS-S to be burned, this information will be provided to the Natural Resources Manager so that the area can be integrated into the overall burn plan for the year. Guidelines and recommendations for using prescribed fire in forest management efforts at VTS-S may be found in Annex 2 and in the installation's Forest Management Plan (Annex 1).

5.2 CONSTRUCTION

Activities which disturb the vegetation and soil can be particularly damaging to the environment if improper methods lead to erosion and sedimentation problems. Even actions intended to improve conditions can cause damage if not handled appropriately. Construction activities routinely involve earth moving operations and are subject to the following guidelines:

- Follow the Erosion Control Best Management Practices listed in Table 5.1.
 - O Additional information on erosion control procedures is available in the Tennessee Erosion and Sediment Control Handbook (Price and Karesh 2002) available at: http://www.state.tn.us/environment/wpc/sed_ero_controlhandbook/
- Schedule and perform land rehabilitation projects as soon as possible following disturbance, allowing sufficient time for soils to recover before the area again experiences regular use. Seed during optimum seeding periods for individual species. Seeding made in fall for winter cover should be mulched.
- Use temporary erosion control methods (such as cover crops) during rainy periods to protect the soil.
- Include all necessary rehabilitation work, best management practices, and associated costs in project proposals and construction contracts and specifications.
- Only native plant species will be used for landscaping and reclamation work, wherever feasible.
 - When planting native grasses, include non-persistent grasses that act as a cover crop for the first two or three years to minimize erosion before native species become established, for example: red top, timothy, winter wheat, and grain sorghum.
- Areas that fail to establish vegetative cover will be reseeded as soon as such areas are identified and weather permits.
- Present all construction project plans to the Environmental Office for review as far in advance as possible: special permits are required when disturbing federal jurisdictional wetlands or perennial or intermittent streams and will take time to obtain.

Table 5.1: Erosion Control Best Management Practices (BMPs) for Construction Projects. Modified from the TDEC Erosion and Sediment Control Handbook (Price and Karesh 2002) http://www.state.tn.us/environment/wpc/sed_ero_controlhandbook/

1. Construction Management Measures

- a. Clearing and grubbing must be held to the minimum necessary for grading and equipment operation.
- b. Construction must be sequenced to minimize exposure time of cleared surface area. Grading activities must be avoided during periods of highly erosive rainfall.
- c. Construction must be staged or phased for larger projects. Areas of one phase must be stabilized before another phase can be initiated. Stabilization shall be accomplished by temporarily or permanently protecting the disturbed soil surface from rainfall impacts and runoff.
- d. Erosion and sediment control measures must be in place and functional before earth moving operations begin and must be properly constructed and maintained throughout the construction period.
- e. Regular maintenance is vital to the success of erosion and sediment control systems. All control measures shall be checked twice per week, 72 hours apart, before anticipated storm events, and after each rainfall. During prolonged rainfall, daily checking is necessary.
- f. Construction debris must be kept from entering any stream channel.
- g. Stockpiled soil shall be located far enough from streams or drainageways that runoff cannot carry sediment downstream.
- h. A specific individual shall be designated to be responsible for erosion and sediment controls on each project site.
- i. If the area to be disturbed is 1 acre or greater, a Tennessee Construction General Permit is required and a site-specific Storm Water Pollution Prevention Plan (SWPPP) must be developed. The Notice of Intent and SWPPP must be submitted to the State at least 30 days prior to any disturbance of the site. Land disturbing activites shall not start until written approval and Notice of Coverage is obtained from the TDEC Division of Water Pollution Control.

2. Vegetative Controls

- a. A buffer strip of vegetation at least as wide as the stream shall be left along any stream bank. Streamside buffer zones at VTS-S will be at least 50 feet on either side of the body of water.
- b. Vegetation ground cover shall not be destroyed, removed, or disturbed more than 15 calendar days prior to grading.
- c. Temporary soil stabilization with appropriate annual vegetation (e.g., annual ryegrass) shall be applied on areas that will remain unfinished for more than 30 calendar days.
- d. Permanent soil stabilization with perennial vegetation shall be applied as soon as practicable after final grading.

3. Structural Controls

a. Staked and entrenched straw bales and/or silt fence must be installed along the base of all fills and cuts, on the downhill sides of stockpiled soil, and along stream banks in cleared areas to prevent transport of sediment into streams. Straw bales and/or silt fence may be

removed at the beginning of the work day but must be replaced at the end of each work day.

- b. All surface water flowing toward the construction area shall be diverted around the construction area to reduce erosion potential, using dikes, berms, channels, or sediment traps, as necessary. Temporary diversion channels must be lined to the expected high water level and protected by non-erodible material to minimize erosion. Clean rock, log, sandbag, or straw bale check dams shall be properly constructed to slow runoff and trap sediment.
- c. Sediment basins and traps shall be properly designed according to the size of the disturbed or drainage areas. Water must be held in sediment basins until at least as clear as upstream water before it is discharged to surface waters. Water must be discharged through a pipe or lined channel so that the discharge does not cause erosion and sedimentation.
- d. Streams shall not be used as transportation routes for equipment. Crossings must be limited to one point. A stabilized pad of clean and properly sized shot rock must be used at the crossing point.
- e. All rocks shall be clean, hard rocks containing no sand, dust, or organic materials.

5.3 FACILITIES MANAGEMENT

Maintenance of an attractive, tidy facility is important; however, even activities in a heavily modified cantonment area, such as that at VTS-S, can impact the environment. Mowing, landscaping, and pesticide use in the managed landscape should be undertaken with consideration for this impact.

- Only native species will be used for landscaping and replanting purposes without clearance from the Environmental Office. Native plants are better adapted to local conditions and generally require less fertilizer and herbicide/pesticide input. Use of natives also limits the spread of invasive, exotic species.
- Consider seasonal variables (e.g., timing and quantity of average rainfall, appropriate planting season) in planning and scheduling projects.
- Consider erosion factors when choosing sites for training, construction, or management activities.
- Always include appropriate surface restoration, fertilization, and seeding (or other revegetation practice) as the final stage of any project which disturbs the soil or vegetation.
- Apply Best Management Practices (BMPs) (see Tables 5.1 and 5.2) to all TNARNG projects.
- Use mechanical and biological pest control methods wherever feasible and economical. Only apply pesticides when effective biological or mechanical control methods cannot be found or are prohibitively expensive. See TNARNG Integrated Pest Management Plan for more information.
- Pesticides and herbicides can only be applied by certified applicators and must be reported to the Pest Management Coordinator (see section 5.1.8 for more information).
- Herbicides will be utilized to control weedy vegetation in the most time- and cost-effective manner. See Table A3.2 in Annex 3 for guidance in selecting the appropriate herbicide for different types of invasive pest plants.
- Within 50 feet of Stewart Creek, J. Percy Priest Lake, wetlands, or other recognized waterway, foliar application of herbicides will be limited to those products labeled for application to water because of the risk of drift. All other herbicide applications within these SMZ areas will be made via stem treatments (cut stump, basal bark, or stem injection).
- No soil-active herbicides will be used within Streamside Management Zones (See Figure 3.5).

• Foliar treatments of pesticides will be avoided in any situation where the spray would be carried toward water.

- Removal of invasive pest plant material found within SMZs may occur but will not be done in a
 manner destructive to the stability of the streambank, waterway, or other aspect of the ecosystem
 present.
- Where creek bank vegetation is composed of more than 50% invasive species, revegetation and bank stabilization will be conducted immediately following IPP control.

5.4 ROAD CONSTRUCTION AND MAINTENANCE

Roads can be a significant source of sediment, as well as an on-going drain on funds, if poorly designed. Proper placement, design, and construction can alleviate many of the problems associated with unpaved roads, even when utilized by heavy wheeled and track vehicles. The State Forestry Best Management Practices (Table 5.2) deal largely with road construction and should be applied to all road building activities on VTS-S.

No new roads will be constructed at VTS-S below the 508-line (see Figure 3.5), the elevation at which the USACE prohibits any land alteration or construction activities. Should additional materials or excavation be needed to repair existing trails or roads that are located at or below this level, the USACE must be contacted and grant approval before initiating maintenance.

Table 5.2: Forestry Best Management Practices (also apply to construction and rehabilitation of all roads and tank trails). Modified from the Guide to Forestry Best Management Practices (Division of Forestry 2003) (http://www.state.tn.us/agriculture/pulications/forestry/BMPs.pdf)

- 1. Access Road Location. Access roads shall be designed and located to prevent sediment from entering the waters of the State as defined at Tennessee Code Annotated (T.C.A.) § 69-3-102. Methods to prevent sedimentation to streams include, but are not limited to, the following:
 - a. Minimize the amount of road to be constructed using existing roads where practical.
 - b. Locate roads as far from streams and lakes as possible and practical.
 - c. Locate roads as far as practical from streamside management zones (SMZs).
 - d. Avoid or minimize stream crossings. If crossings are necessary, an Aquatic Resources Alteration Permit will be needed and may take time to obtain. Complete design and construction plans must be submitted to the Environmental Office as far in advance as possible. Roads should cross streams as close to right angles as possible.
 - 1. When possible, locate crossings on the straightest section of streams and minimize disruption of normal stream flow.
 - 2. Design crossings such that disruption of movement of aquatic life is minimized.
 - 3. Where applicable, approaches to stream crossings should climb away from streams to minimize erosion during high water and should be graveled to prevent washing and rutting.
 - 4. Where practical, broad-based dips and wing ditch turnouts should be installed to turn water off roads before entering the stream.
 - 5. When fords are used:
 - a. Fords should be located where stream banks are low.
 - b. Fords should have a solid bottom; if not, use a pole ford or other appropriate cover. Cover should be removed after use.

- 6. When culverts are used:
 - a. Culvert size should accommodate the area to be drained.
 - b. Installation of culverts should minimize disturbance of stream channels and avoid sloughing of stream banks.
- 7. When bridges are used:
 - a. Bridges should be located across narrow points on firm soils.
 - b. Care should be taken to protect banks from sloughing when constructing and removing temporary bridges.
- e. Avoid sensitive areas that could interfere with drainage and cause soil compaction or erosion.
- **2. Access Road Construction**. Access roads shall be constructed to prevent sediment from entering the waters of the State. Methods to prevent sedimentation include, but are not limited to, the following:
 - a. To the extent possible, construct and revegetate new roads several weeks or longer in advance of logging/use.
 - b. Avoid road construction during periods of wet weather.
 - c. Construct roads on grades of 2 to 12 percent where possible. Runoff from roads should not directly discharge into a stream channel. Runoff from stream crossings should be minimized. Control runoff from roads using techniques such as varying the slope of the road, crowing, outsloping, wing ditches, sediment traps, sediment control structures, broad-based dips, rolling dips, water bars and cross drain culverts and other measures recommended by the Department of Agriculture. Steeper grades are acceptable for short distances provided additional attention is given to water control/drainage structures.
 - d. When possible, trees and brush cleared for road corridors should be pushed to the downhill side of the road to assist in trapping sediment.
 - e. Avoid excessive soil disturbance during road construction.
 - f. Revegetate exposed soil in potential problem areas (i.e., culverts, stream crossing, fill areas).
 - g. In association with wetlands:
 - 1. Design the road fill with bridges, culverts, or other drainage structures to prevent the restriction of expected flood flows.
 - 2. Remove all temporary fills in their entirety and restore the area to its original elevation.
- **3. Road Retirement.** Access roads shall be retired in such a way as to prevent sediment for entering the waters of the State. Methods to prevent sedimentation include, but are not limited to, the following:
 - a. Water bars or other drainage structures should be constructed immediately after active logging/road use has ceased. If logging will be delayed for a substantial period of time, temporary drainage and erosion control structures should be constructed.
 - b. Upon completion of logging/road use, remove temporary bridges, culverts, and pole fords; remove sediment and debris from dips, ditches, and culverts; and revegetate problem areas.
 - c. Use lime, fertilizer, mulch, and/or seed when needed to prevent soil erosion. Amounts should be based on recommendations from the Department of Agriculture or the University of Tennessee Agricultural Extension Service.
- **4. Streamside Management Zone (SMZ)** (see Section 5.1.5 below). Streamside management zones shall be designed and managed along perennial and intermittent streams, lakes, and

impoundments to prevent sediment from entering waters of the State. Methods to prevent sedimentation to streams include, but are not limited to, the following:

- a. Establish SMZs along any stream or water body where the potential exists for the movement of sediment into stream or water body, this includes waters associated with wetlands.
- b. J. Percy Priest Lake and both perennial and intermittent streams will have an SMZ extending a minimum of 50 feet on either side of the channel. In association with wetlands, SMZs will be established at least 50 feet in width along both sides of all associated streams and open water (total minimum width of 100 feet).
- c. Do not remove any trees within an SMZ if such removal would result in soil potentially getting into the stream. If trees can be harvested without risk of soil loss, maintain 50 to 75 percent of the vegetation canopy shading a perennial stream.
- d. Avoid operating any harvesting equipment or vehicles within and SMZ. Whenever possible, timber harvested within an SMZ should be pulled or winched out.

5.5 WATER RESOURCES

The water resources on VTS-S include several different ecotypes: perennial streams, the Stewart Creek embayment of J. Percy Priest Lake, riparian areas adjacent to the lake and the creek, wetlands, and the bottomland forests bordering J. Percy Priest Lake (see Figure 3.5). While the specific uses and characteristics of these sites can vary widely, they share the key factor of water and a significant role in the water cycle as well as being important habitats for many creatures. Protection of water resources is of the utmost importance, as they are habitats that can be easily damaged by accident or careless action. One of the simplest BMPs for protection of water resources is the establishment and use of Streamside Management Zones (SMZs).

SMZs shall be designed and managed along perennial and intermittent streams, lakes, and impoundments to prevent sediment from entering waters of the State. Methods to prevent sedimentation to streams include, but are not limited to, the following:

- As per the Water Quality Buffer Zone Policy of the Town of Smyrna, SMZs must be maintained 2 times the width of the channel on either side of the channel of all perennial and intermittent stream waterways. However, as Stewart Creek has been impounded by the J. Percy Priest Dam, the current channel width is not that of a true stream, the waterway type for which this guidance was written. Therefore, a continuous SMZ of 50 feet or more will be demarcated and maintained along either side of the Stewart Creek shoreline and along all shores of J. Percy Priest Lake at VTS-S.
- In association with wetlands, establish SMZs at least 50 feet in width surrounding the wetland area.
- There shall be no digging for training purposes, forest management, or construction activities within an SMZ without prior review and permission from the Environmental Office. Certain activities may require state or federal permitting prior to initiation of activity.
- Do not remove any trees within an SMZ if such removal would result in soil potentially getting into stream. If trees can be harvested without risk of soil loss, maintain, at minimum, 50 to 75 percent of the vegetation canopy shading a perennial stream.
- There shall be no stump removal or other soil grubbing activities within SMZs.
- Avoid operating any vehicles or other equipment within an SMZ.

In addition to protection of SMZs, other actions and/or limitations are essential to maintain high water quality and habitat quality:

Streams and Riparian areas

- Training is allowed in the riparian areas outside of SMZs in accordance with guidelines for forestlands. Use extra caution to avoid causing sedimentation or other contamination of the associated waterway.
- Spills will be immediately contained and reported according to the VTS-S Spill Prevention Control and Countermeasures (SPCC) Plan.
- Dumping of any substance on the training site is not allowed.
- Minimize stream crossings. If regular fording of a creek or seasonal conveyance is necessary, hardened crossings provide more protection. Contact the TNARNG Environmental Office prior to making any alterations to any stream crossing as state and/or federal permitting may be required.
- Monitor for erosion problems along stream and lake banks. Report any erosion, exposed soil, or stream bank collapse to the Environmental Office as soon as possible.
- Utilize native species for plantings to stabilize banks. Vegetative structures are preferable to riprap or concrete structures in most situations.
- Use Erosion Control BMPs during all construction and relocation of roads and during all regularly occurring maintenance activities (see Table 5.1).
- Any activity that will impact a stream or wetland must be presented to the Environmental Office well in advance of the planned action date: special permits are required when disturbing federal jurisdictional wetlands or perennial or intermittent streams, and these permits take time to obtain.

Wetlands

- Foot traffic is allowed in wetlands.
- Vehicular traffic is not allowed in wetlands except on established roads.
- Any non-foot traffic, training, or land management activity to be conducted within a wetland should be coordinated with the Environmental Office.
- There will be no dredging, filling, or dumping of any material within wetland areas. Any exceptions will have to be approved by the Environmental Office and required state and/or federal permits obtained.
- Only herbicides and pesticides labeled for wetland/surface water use will be applied within wetland boundaries (e.g., Rodeo, Aquamaster, Habitat, Accord).
- Within 50 feet of any wetland boundary, foliar application of herbicides will be limited to those products labeled for application to water because of the risk of drift. All other herbicide applications within the SMZ areas will be made via stem treatments (cut stump, basal bark, or stem injection).
- Any ground disturbing activities near wetland areas that might alter the hydrology of the system must be reviewed by the Environmental Office Conservation Branch before any work takes place.
- Implement Erosion and Sediment Controls in construction areas and maneuver areas, streambank stabilization methods, and forestry BMPs to minimize delivery of sediment and chemical pollutants to wetland areas.
- Present all construction plans to the Environmental Office for review as far in advance as possible: special permits are required when disturbing federal jurisdictional wetlands or perennial or intermittent streams and will take time to obtain.

Ground Water

• Vehicular traffic is not allowed in the sinkhole-prone region in the northeastern portion of TA 2. Integrated Natural Resources Management Plan

94

VTS-Smyrna

• Foot traffic is allowed in this area; however, conducting training exercises beyond posted signs is not recommended due to safety concerns.

• Any non-foot traffic, training, or land management activity to be conducted in this area of the training site should be coordinated with the Environmental Office.

5.6 FORESTRY AND FORESTLAND USE

TNARNG manages all forest resources on VTS-S and is responsible for maintaining the health and integrity of the forest ecosystem. Key factors in the utilization of forestlands on VTS-S are:

- Only existing roads and trails will be utilized. No new entrances will be made into any training area or range without the approval of VTS Range Control.
- Vehicular use of forest stands is limited to roads, except for special training areas (e.g., bivouac sites, designated training points).
- Bivouac sites and other forested training areas should be rotated to minimize impact on the soils
 and vegetation. Site condition should be monitored semi-annually utilizing the long-term
 vegetation monitoring protocol employed at other TNARNG training sites.
- Clearing or thinning of forest stands to improve or expand training areas will be coordinated through the TNARNG Environmental Office.
- Trees will not be cut without prior approval of the Environmental Office and the VTS Commander. Brush and small vegetation may be used for camouflage and training barricades. Upon completion of exercise, camouflage, and trail barricades will be property policed.
- Open burning is not allowed without a permit.
- Accidental fires in training areas will be combated by the unit occupying the area, or the nearest unit to an unassigned area immediately upon discovery. Contact Range Control immediately. See 5.1.1 Training Operations Guidelines for further wildfire information.
- Interaction with wildlife should be avoided due to health and safety concerns.
- Personnel using the area will comply with State Game and Fish Laws.

5.7 GRASSLAND USE

The grasslands on VTS-S are principally managed, man-made grasslands (ranges); however, they can provide valuable habitat in addition to training opportunities. In order to improve the ecosystem value of the grassland area the following guidance should be applied to training and management activities:

- Avoid use of non-native species for reseeding grassland areas. Utilize a native mix appropriate to the site and intended use. In particular, discontinue the use of KY 31 tall fescue (*Schedonorus phoenix*) and the non-native lespedezas Chinese or sericea lespedeza (*Lespedeza cuneata*), shrubby lespedeza (*L. bicolor*), and Korean or kobe lespedeza (*Kummerowia stipulacea*).
- Prescribed fire is a useful tool for maintaining grassland ecosystems. See Annex 2 for details of the VTS-S Prescribed Burn Plan.
- Existing roads and trails will be utilized whenever possible. No new entrances will be made into any training area or range without the approval of VTS Range Control.
- Avoid mowing open grasslands from April to September for the protection of nesting birds. Areas in which taller growth will not impede training should be mowed in late March and then allowed to grow until November. Where grasslands must be maintained low cut, maintain 25-50 foot buffer strips along the forest edges which will only be mown every 3-5 years.

5.8 PEST MANAGEMENT

Pest management is an important part of maintaining facilities and protecting the health and safety of personnel, as well as the integrity of natural ecosystems. TNARNG pest management activities are regulated by federal and state law and by DoD regulation. These restrictions and the management goals and guidelines for pest control on TNARNG facilities are presented in the Integrated Pest Management Plan.

- All applications of herbicide or pesticide on VTS-S must be by a State- or DOD-certified applicator.
- All applications of herbicide or pesticide must be reported to the TNARNG Pest Management Coordinator (see Appendix I for reporting forms and contact information).
- Use non-chemical control methods wherever feasible and economical. Only apply pesticides when effective biological or mechanical control methods cannot be found or are prohibitively expensive.
- Pesticides and herbicides should be applied at the time when they will be most effective against the pest in order to achieve maximum control for minimum application. See TNARNG Integrated Pest Management Plan for more information.
- Follow the Forest Service's Management Guide for Invasive Plants in Southern Forests (Miller et al. 2010) guidelines in controlling invasive plant species.
- Only native species will be used in landscaping and in reclamation work.

Contractors who apply pesticides on VTS-S must:

- Show proof of liability insurance.
- Have State commercial certification and licensing in the category or categories of work to be performed.
- Use only EPA registered pesticides or herbicides that are on the "Approved Pesticide List" for use on TNARNG sites (see Appendix I).
- Furnish TNARNG personnel with legible copies of specimen labels and the Material Safety Data Sheets of all pesticides proposed for use.
- Furnish TNARNG personnel with the information required for pest management record keeping (see Appendix I for reporting format).
- Pesticides must be mixed, stored, and disposed of in accordance with Federal, State, and local regulations and with procedures established by the TNARNG.

5.9 RTE MONITORING AND PROTECTION

Currently, there are no known federally threatened or endangered species at VTS-S. However, VTS-S is home to the meadow jumping mouse (*Zapus hudsonius*) an organism with Tennessee State status of "in need of management." Four bird species with the same state status have been documented as utilizing habitat on VTS-S: sharp-shinned hawk (*Accipiter striatus*), great egret (*Ardea alba*), cerulean warbler (*Dendroica cerulea*), and yellow-bellied sapsucker (*Sphyrapicus varius*). The presence of these species will be considered in future planning.

Guidance for the protection of any additional RTE species discovered at VTS-S will be developed as needed.

Chapter Five Management Guidelines

5.10 CULTURAL RESOURCES MANAGEMENT

The TNARNG Cultural Resources Management Policy is defined in the Integrated Cultural Resources Management Plan (ICRMP), Tennessee Facilities. The primary focus of cultural resources management is heritage stewardship. The following are key points in protection of cultural resources:

- The TNARNG will consult the Tennessee Historical Commission so that known historic, archaeological, and palaeontological sites may be avoided.
- Cannon Cemetery will be protected by fencing and left undisturbed.
- For ground disturbing undertakings (ICRMP SOP #5):
 - o Prior to any ground disturbance, contact the Cultural Resources Office to verify that the site is clear of known cultural resources.
 - O The avoidance or mitigation of adverse effects to NRHP eligible sites shall be proactively incorporated into the design and planning process rather than deferred until archaeological deposits may be discovered during actual construction.
 - O All machine-aided excavations or other earth moving projects shall be designed to avoid damage to archaeological sites or other historic properties that may be eligible for inclusion to the NRHP.
 - O Until such time as the TN-SHPO has determined an archaeological site to be ineligible or has concurred with a recommendation that an archaeological site is ineligible, any newly discovered sites will be treated as eligible and will be avoided whenever possible.
- In the event of Emergency Discovery of Archaeological Deposits (ICRMP SOP #6)
 - o Contact the Cultural Resources Office immediately. Stop all work at the site.
 - o Archaeological deposits discovered in the construction of any new undertaking shall be evaluated for their NRHP eligibility.
 - O Until such time as the TN-SHPO has determined an archaeological site to be ineligible or has concurred with a recommendation that an archaeological site is ineligible, any newly discovered sites will be treated as eligible and will be avoided whenever possible.
- Treatment of Human Remains and Funerary/Sacred Objects (ICRMP SOP #8)
 - o No Native American human remains, funerary objects, or sacred objects from VTS-S will be knowingly kept in government possession without initiating consultation.
 - o Consultation regarding the disposition of Native American human remains, funerary objects, or sacred objects shall be initiated as soon as feasible.

5.11 MANAGEMENT SCHEDULE

Seasonality is an important factor in protecting natural resources. Certain activities should only be done at certain times of the year, and other actions have a higher probability of success in some months than in others. Table 5.3 provides a calendar for essential natural resources activities for VTS-S. This calendar will be revised as new needs are identified and further information is gathered.

Table 5.3: Natural Resources Calendar for VTS-Smyrna

Issue	January	February	March	April	May	June
Weed Control			Pre-emergent weed control on gravel lots and roads	Growth regulator on lawn/range area grasses	Contact herbicide on fencelines and other points of concern	
Revegetation		Plant cool season grasses	Mow native grass plots Fertilize Plant cool season grasses	April 15 -> Plant native grass seed Fertilize Plant cool season grasses	Plant native grass seed Plant warm season grasses	Plant warm season grasses
Wetlands		Conduct photo point monitoring				
Erosion control (see Revegetation)		Erosion survey				
Wildlife	Clean out wood duck boxes; repair as needed			Don't mow nesting habitat	Don't mow nesting habitat	Don't mow nesting habitat
Invasive Spp.		Cut-stump treatments of privet, tree of heaven, mimosa, princess tree, olives, white poplar	Basal bark and/or cut stump treat multiflora rose	Basal bark and/or cut stump treat multiflora rose	Basal bark and/or cut stump treat multiflora rose	

Table 5.3, continued:

Issue	July	August	September	October	November	December
Weed Control		Contact herbicide on fencelines and other points of concern				
Revegetation	Plant warm season grasses	Plant cool season grasses Mow native grass plots	Fertilize P&K	Fertilize P&K		
Wetlands		Conduct photo point monitoring				
Erosion control		Erosion survey			Survey SMZ signs; repair, as needed	
Wildlife	Don't mow nesting habitat	Don't mow nesting habitat			Survey SMZ signs; repair, as needed	
Invasive Spp.	Cut-stump treatments of privet, tree of heaven, mimosa, princess tree, olives				Foliar treatments of honeysuckle, winter creeper, and privet on warm days	Foliar treatments of honeysuckle, winter creeper, and privet on warm days

Chapter Five Management Guidelines

This page intentionally left blank.

References and Citations

- AMEC Earth and Environmental, Inc. 2007. Vegetation community survey: Volunteer Training Site Smyrna, Rutherford County, Tennessee. Nashville, Tennessee.
- AMEC Earth and Environmental, Inc. 2008. Biological survey for birds: Volunteer Training Site-Smyrna, Rutherford County, Tennessee. Nashville, Tennessee.
- Armed Forces Pest Management Board. 1987. Installation pest management program guide. Technical Information Memorandum No. 18. 25 pp.
- Bailey, R.G. 1980. Description of the ecoregions of the United States. U.S. Department of Agriculture, Miscellaneous Publication No. 1391. 77 pp.
- Bailey, R.G. 1996. Ecosystem geography. Springer-Verlag, New York, New York. 204 pp.
- Barrett, J., and T. Karpynec. 2005. Phase II archaeological testing of sites 40RD231, 40RD232, and 40RD235 at the Tennessee Army National Guard Grubbs/Kyle Training Center, Rutherford County, Tennessee. Prepared by TRC, Inc., Nashville, Tennessee, for EDGE Group, Inc., Nashville, Tennessee.
- Brahana, J.V., and M.W. Bradley. 1986. Preliminary delineation and description of the regional aquifers of Tennessee (the Central Basin aquifer system). Water Resources Investigations Report 82-4002, prepared for the U.S. Geological Survey, Tennessee District, Nashville, Tennessee.
- Clayton, W.W. 1880. History of Davidson County, Tennessee. J. W. Lewis Publishing, Philadelphia, Pennsylvania.
- Cleveland, T., R.D. Nichols, and J. Tomberlin. 2001. Historic building inventory, Catoosa Training Center, Catoosa County, Georgia, Milan Training Center, Carroll and Gibson Counties, Tennessee, Volunteer Training Site—Smyrna, Rutherford County, Tennessee. Prepared by TRC Garrow Associates, Inc., Atlanta, Georgia for Science Applications International Corporation, Oak Ridge, Tennessee.
- Conservation Management Institute, Military Lands Division. 2005. Planning level mammal survey, Volunteer Training Site Smyrna, Tennessee Army National Guard. Virginia Polytechnic Institute, Blacksburg, Virginia.
- Dynamic Solutions, LLC. 2005a. Final biological survey report: invasive plant species for Tennessee Army National Guard Volunteer Training Site Smyrna, Rutherford County, Tennessee. Knoxville, Tennessee.
- Dynamic Solutions, LLC. 2005b. Final karst survey report, Tennessee Army National Guard Training Site Smyrna, Tennessee. Knoxville, Tennessee.
- Ecological Society of America. 1996. The report of the Ecological Society of America Committee on the Scientific Basis for Ecosystem Management.
- Environmental Protection Agency (EPA). 1998. Total Maximum Daily Loads for impaired waters in Tennessee. Available at:

- http://oaspub.epa.gov/tmdl/enviro.control?p list id=TN05130203010&p cycle=1998 (Accessed June 2007).
- Environmental Protection Agency (EPA). 2007. Stones River watershed profile. Available at: http://cfpub.epa.gov/surf/huc.cfm?huc.cfm?huc.code=05130203 (Accessed February 2007).
- Goetz, R.C., and D.W. Sharp. 1980. The effect of orientation and light intensity on utilization of artificial wood duck nest boxes. Proceedings of the Annual Conference of the Southeastern Association of Fish and Wildlife Agencies 34:591-97.
- The Goodspeed Publishing Company. 1887. A history of Tennessee from the earliest times to the present, together with an historical and a biographical sketch of Maury, Williamson, Rutherford, Wilson, Bedford and Marshall Counties. Nashville, Tennessee.
- Hardeman, W.D. 1966. Geologic map of Tennessee. Tennessee Division of Geology, Nashville, Tennessee.
- Kirby, R.E. 1990. Wood duck nonbreeding ecology: fledging to spring migration. Pp. 61-76 *In* L. H. Fredrickson et al., eds. Proceedings of the 1988 Wood Duck Symposium, St. Louis, Missouri.
- Lose and Associates, Inc. 1994. Phase I natural resource survey, Grubbs/Kyle Training Center. Prepared for the Tennessee Army National Guard. Nashville, Tennessee.
- McNab, W.H., and P.E. Avers, eds. 1994. Ecological subregions of the United States. Prepared for the U. S. Forest Service in cooperation with regional compilers and the ECOMAP team of the Forest Service. Available at: http://www.fs.fed.us/land/pubs/ecoregions/.
- Miller, J.H., S.T. Manning, and S.F. Enloe. 2010. A management guide for invasive plants in southern forests. General Technical Report SRS-131. Asheville, NC: US Department of Agriculture, Forest Service, Southern Research Station. 120 pp.
- National Oceanic and Atmospheric Administration. 2004. Climatography of the United States No. 20, 1971-2000, Station: Murfreesboro 5 N, Tennessee. National Climatic Data Center, Asheville, North Carolina. Available at: http://cdo.ncdc.noaa.gov/climatenormals/clim20/tn/406371 (Accessed January 2008).
- Natural Resources Conservation Service. 2007. The PLANTS database. National Plant Data Center, Baton Rouge, Louisiana. Available at: http://plants.usda.gov (Accessed July 2007).
- NatureServe. 2004. Species at risk on Department of Defense installations. Prepared for the U.S. Department of Defense and the U.S. Fish and Wildlife Service. Available at: https://www.denix.osd.mil/denix/Public/Library/NCR/Documents/DOD_SAR_report_FINAL.pdf.
- NatureServe. 2007. NatureServe Explorer: An online encyclopedia of life [web application]. Version 7.0. NatureServe, Arlington, Virginia. Available at: http://www.natureserve.org/explorer (Accessed June 2007).
- Price, J.C., and R. Karesh. 2002. Tennessee erosion and sediment control handbook. Tennessee Department of Environment and Conservation Division of Water Pollution Control, Nashville, Tennessee.

- Quarterman, E. 1989. Structure and dynamics of the limestone cedar glade communities in Tennessee. J. Tenn. Acad. Sci. 64:155-158.
- Riordan, J.L. 1998. U.S. Army National Guard cultural resources planning level survey—Tennessee. U.S. Army Engineer, St. Louis District, Mandatory Center of Expertise for the Curator and Management of Archaeological Collections.
- Robinson, J.C. 1990. An annotated checklist of the birds of Tennessee. University of Tennessee Press, Knoxville.
- Science Applications International Corporation. 1999. Natural resource aquatic survey at the Grubbs/Kyle Training Site, Smyrna, Tennessee. Oak Ridge, Tennessee.
- Science Applications International Corporation. 2000. Phase II natural resource terrestrial survey final report, Grubbs/Kyle Training Site, Smyrna, Tennessee. Oak Ridge, Tennessee.
- Shea, A.B. 1999. The return of native grasses to Tennessee. Tennessee Department of Environment and Conservation Division of Natural Heritage. Available at:

 http://www.tennessee.gov/environment/tn consv/archive/grass.htm (Accessed March 2008).
- Sims, C.C. 1947. A history of Rutherford County. No publisher data available, 236 pp.
- SpecPro, Inc. 2008. Targeted floristic survey for: Stones River bladderpod (*Lesquerella stonensis*) at Volunteer Training Site-Smyrna. San Antonio, Texas.
- Stanyard, W.F, and R. Lane. 1999. Phase I cultural resource survey of the Grubbs/Kyle Training Center, Rutherford County, Tennessee. Prepared by TRC Garrow Associates, Inc., Atlanta, Georgia for Science Applications International Corporation, Oak Ridge, Tennessee.
- Tennessee Department of Environment and Conservation, Division of Water Pollution Control.

 Unpublished data. Stewart Creek water quality data, 2001-2007. Tennessee Department of Environment and Conservation, Division of Water Pollution Control, Nashville, Tennessee.
- Tennessee Department of Environment and Conservation, Division of Water Pollution Control. 2007. General water quality criteria. Chapter 1200-4-4 in: Rules of Tennessee Department of Environment and Conservation, Division of Water Pollution Control, Nashville, Tennessee. Available at: http://www.state.tn.us/sos/rules/1200/1200-04/1200-04-03.pdf (Accessed February 2008).
- Tennessee Department of Environment and Conservation, Division of Water Pollution Control. 2008. Final: Year 2008 303(d) list. Tennessee Department of Environment and Conservation, Division of Water Pollution Control, Nashville, Tennessee. Available at: http://www.tennessee.gov/environment/wpc/publications/2008_303d.pdf (Accessed March 2009).
- Tennessee Division of Employment Security. 2007. Labor market analysis, May 2007 county unemployment rates. Tennessee Department of Labor and Workforce Development, Division of Employment Security, Nashville, Tennessee. Available at: http://thesource.tnui.net/ (Accessed January 2008).

References

- Tennessee Division of Forestry. 2003. Guide to forestry best management practices in Tennessee. Tennessee Department of Agriculture, Division of Forestry, Nashville, Tennessee. 50 pp.
- Tennessee Division of Geology/U.S. Geological Survey. 2004. Map of principal mineral producing localities. Available at: http://minerals.usgs.gov/minerals/pubs/state/2004/tnstmyb04.pdf (Accessed June 2007).
- Tennessee Division of Natural Heritage. 2004a. Tennessee Natural Heritage Program rare plant list. Tennessee Department of Environment and Conservation, Division of Natural Heritage, Nashville, Tennessee. Available at: http://www.state.tn.us/environment/na/pdf/plant_list.pdf (Accessed January 2007).
- Tennessee Division of Natural Heritage. 2004b. Tennessee Natural Heritage Program rare animal list. Tennessee Department of Environment and Conservation, Division of Natural Heritage, Nashville, Tennessee. Available at: http://www.state.tn.us/environment/na/pdf/animal_list_2004.pdf (Accessed January 2007).
- Tennessee Exotic Pest Plant Council. 2004. Invasive exotic pest plants in Tennessee. Nashville, Tennessee.
- Tennessee Military Department. 1999. Facilities plan for FY1999 to FY2005, Volunteer Training Site-Smyrna. On file, Tennessee Army National Guard, Nashville, Tennessee.
- Thompson Engineering, Forest Management Group, and Aerostar Environmental Services. 2006. Volunteer Training Site-Smyrna Forest Management Plan. Crystal Springs, Mississippi.
- Tippit, R. 1998. Water quality data for Stones and Harpeth River Basins. CELRN-EP-H (1110-2-1150a). Memorandum for Sherry Wang. Aquatic Resources Center, Franklin, Tennessee.
- Town of Smyrna. 2001. Official website for the town of Smyrna, Tennessee. Available at: http://www.townofsmyrna.org
- True, J.C., W.C. Jackson, E.P. Davis, C.F. Wharton, and O.G. Sprouse. 1977. Soil survey of Rutherford County, Tennessee. United States Department of Agriculture Soil Conservation Service, in Cooperation with the Univ. of Tenn. Agricultural Experiment Station.
- United States Army Corps of Engineers. 1987. Corps of Engineers wetlands delineation manual. Technical report Y-87-1. Prepared by Environmental Laboratory, Department of the Army, Waterways Experiment Station, Vicksburg, Mississippi.
- United States Army Corps of Engineers. 2006. Value to the nation: J. Percy priest "Fast Facts." Available at: http://www.vtn.iwr.usace.army.mil/recreation/reports/lake.asp?ID=195 (Accessed January 2008).
- United States Army Corps of Engineers. 2010. After Action Report. May 2010 Flood Event, Cumberland River basin. 1-3 May 2010. Great Lakes and Ohio River Division.
- United State Bureau of Labor Statistics (USDL). 2007. National and state unemployment rates. Available at: http://www.bls.gov (Accessed January 2008).

- United States Census Bureau. 2007a. National, state, and county population estimates. Available at: http://www.census.gov/popest/estimates.php (Accessed January 2008).
- United States Census Bureau. 2007b. Small income and poverty estimates. Available at: http://www.census.gov/hhes/www/saipe/ (Accessed January 2008).
- United States Federal Emergency Management Agency. 2007. Flood risk assessment. Available at: http://www.floodsmart.gov (June 2007).
- United State Fish and Wildlife Service. 1995. Strategic plan for conservation of USFWS service trust resources in the Lower Tennessee-Cumberland ecosystem. Available at: http://www.fws.gov/ltce/Ltcplan.html (Accessed March 2008).
- United States Geological Survey, Earthquake Hazards Program. 2002. Earthquake probability mapping. Available at: http://www.usgs.gov/laws/accessibility.html (Accessed February 2007).
- URS Corporation. 2009. Surface water planning level survey, Volunteer Training Site-Smyrna, Tennessee Army National Guard. Franklin, Tennessee.
- Weeks, T. 1992. Heart of Tennessee: the story and images of historic Rutherford County. Courier Printing Co., Nashville, TN, 205 pp.

APPENDIX A

Record of Environmental Consideration of the Revised Integrated Natural Resources Management Plan for the Volunteer Training Site – Smyrna Tennessee Army National Guard This page intentionally left blank.

REC

RECORD OF ENVIRONMENTAL CONSIDERATION

2011 IMPLEMENTATION Revised Integrated Natural Resources Management Plan

VTS-SMYRNA

PREPARED BY:

CFMO ENVIRONMENTAL OFFICE

PREPARED FOR:

CFMO MANAGEMENT OFFICE

15 OCTOBER 2011

ARNG RECOR	RD OF ENVIRONMENTAL CONSIDERATION	
1. PROJECT NAME:	OF ENVIRONMENTAL CONSIDERATION	
2011 INRMP IMPLEMENTATION VTS-	Smyrna	
	omyma	
2. PROJECT NUMBER:	3. DATE:	
N/A	15-Oct-11	
4. PROJECT START DATE (dd-mmm-yy): 5. PROJECT END DATE (dd-mmm-yy):	Nov 1 2011 Nov 1 2012	
6. DESCRIPTION AND LOCATION OF THE	PROPOSED ACTION:	
Location: VTS-Smyrna, Smyrna, TN De	escription: REC is for the revision of the 2001 INRMP wh	nich includes an
attached EA. There have been no significant	changes to this document, as reviewed by NGR Legal	INPMP includes all
current RTE listed species, as well as all per as well as to the SHPO and adjoining state a	tinent Section 7 information. INRMP shall be made avail.	able to all related tribes,
as well as to the SHFO and adjoining state a	gencies.	
7. CHOOSE ONE OF THE FOLLOWING:		
An existing Environmental Asse	ssment adequately covers the scope of this project.	
EA Date (dd-mmm-yy)	Conducted By:	
An existing Environmental Impa	ct Statement adequately covers the scope of this project	t.
EIS Date (dd-mmm-yy	Conducted By:	
After reviewing the screening crite	eria and completing the ARNG Environmental Checklist,	this project qualifies for
a Categorical Exclusion (select	one below).	
Categorical Exclusion Code:	3: Preparation of regulations, procedures, manuals, and other	-
occ oz or n oor App. b		
	requirements under the provisions of:	
Cite superseding law:		
B. REMARKS: No environmental issues are noted as part of	this proposed estion	annannannannannannannannannannannannann
No environmental issues are noted as part of RALPH R. HARDER	This proposed action.	ONMENTAL PROBLEM
MINIMAN MENTAL	O COURS MAY TO SEE	A 50
The state of the s	DESCAPACIONES EST.	RALPHR 2 HARDER 3
BALPHR.	Mai y on 7/ Mills	REPA S
ES HARDER S	ABIR 04/00 NIEM	j 5933 <i>ji j</i>
HARDER A MENTER TO THE PARTY OF		A COLLEGE MINISTER
- 100 m		A STATE OF THE OWNER, WHEN THE
VREP		
1 /10 0		- 1
Maddle Strong	Concurrence:	
Signature of Proponent (Requ	Approximation to the second se	Program Manager
- 1011		0 (
astolik HAI	Den (DE (HAM) REPARE CHASON	(/ hassel
Printed Name of Proponent (Re	quester) Printed Name of Er	nv. Program Manager
-15 act 261	25 Pet	2011
Date Signed		Signed

ARNG ENVIRONMENTAL CHECKLIST Enter information in the yellow shaded areas. PART A - BACKGROUND INFORMATION 1. PROJECT NAME: 2011 INRMP IMPLEMENTATION VTS-Smyrna 2. PROJECT NUMBER: 3. DATE: N/A 15-Oct-11 4. DESCRIPTION AND LOCATION OF THE PROPOSED ACTION: Location: VTS-Smyrna, Smyrna, TN Description: REC is for the revision of the 2001 INRMP, which includes an attached EA. There have been no significant changes to this document, as reviewed by NGB Legal. INRMP includes all current RTE listed species, as well as all pertinent Section 7 information. INRMP shall be made available to all related tribes, as well as to the SHPO and adjoining state agencies. 5. START DATE (dd-mmm-yy): Nov 1 2011 6. END DATE (dd-mmm-yy): Nov 1 2012 7. STATE/ORGANIZATION: TN-ARNG 8. SERVICE COMPONENT: ARNG 9. ADDRESS: 3041 Sidco Drive Nashville, TN 37204 10. PROPONENT/UNIT NAME: AGTN-CFMO Ralph Harder - Env. Engineer 11. POC: 12. PROPONENT/UNIT ADDRESS: 3041 Sidco Dr RM 314 Nashville, TN 37204 13. COMM VOICE: 615-313-0607 14. COMM FAX: 313-0766 15. DSN VOICE: 683-0607 16. DSN FAX: 683-0766 17. EMAIL: ralph.harder@tn.ngb.army.mil 18. Was the project adequately addressed in a separate environmental review? Do not include Environmental V NO Baseline Surveys (EBSs). If YES, fill out and Document Title: attach copy of the Reviewing Agency: decision document: Date of Review: (dd-mmm-yy): PART B - HISTORICAL INFORMATION 1. Is the agency undergoing, or has it undergone, legal action for NEPA issues? YES √ NO 2. Has there been previous ARNG training, construction, or similar proposals on the site? ✓ YES NO 3. Are there any known contentious environmental issues currently associated with the site? YES V NO Explain any YES answers. Construction and training have previously been conducted at this site. 4. Has the proposed type of equipment (tracked or wheeled) been operated on the site before? V YES If NO, what NEPA document covers this action? EA for Implementation of INRMP Management Plan Document Title: Provide copy of REC, FNSI, or ROD. This does Preparing Agency: **TNARNG** not include EBSs. Date (dd-mmm-yy): Sep-09 5. Describe the environmental setting, including past and present use of the site. The site has been used as an active military facility for over the past 60 years. This revision to the exisiting INRMP, will have no effect on existing environmental setting of property.

PART C	- DESCRIPTION	OF PRO	POSED PROJECTIAC	TION	
	Include a map	with the s	ite clearly marked		
1. The proposed Training Activ		Construction	n Reorganization/F	testationing	
	Repair/Rehabilitation [Lease or Li	cense Environmental Pl	ans/Surveys	
(check all that EBS Preparation					
apply): Other (Explain): INRMP F	Revision			
2. Has any related real estate action document within the last 5 years?	on been addressed in	n a separate	environmental	YES	✓ NO
If YES Document Title:			Data (dd mm)		
3. Number of acres to be disturbed	d: none		Date (dd-mmi	п-уу).	
4. How is the site Resid	ential Commerci	al 🗆 Inc	dustrial Park		
ourrently rened0		Military Train			
5. Briefly describe the surrounding	area land uses (e.g.	. undevelop	ed recreation residential e	tc):	
The site is bordered to the north by	Percy Priest Lake (recreational), to the west by the Smyrna	-Rutherford Cour	aty Airport
(commercial), and to the south and	east by light comme	erical as we	all as residential properties	- National Cour	ity Airport
	sacray ngite commit	oriodi, do We	as residential properties.		
Provide distances to ALL environ	nmentally sensitive a	reas:			
TYPE	Distance	Unit	TYPE	Distance	Unit
a. Prime/Unique Farmland	N/A		e. Wild/Scenic River	<15	miles
b. Wilderness Area/National Park	<25	miles	f. Coastal Zones	>400	miles
c. Sole-Source Aquifer	NA		g. Floodplain	<3	miles
d. Wetlands	<1	mile			1111100
PA	RT D - ENVIROI	NMENTAL	IMPACT ANALYSIS		
1. AIR					
a. Is the proposed action in a non-a	ttainment/maintenar	ice area?		YES	✓ NO
Attach a General Conformity Dete	ermination or Reco	rd of Non-A	annlicability (PONA) for M	ilitani Construct	I NO
activities in non-attainment/main	tenance areas	14 01 11011-7	Applicability (RONA) for M	mary construct	ion
			During proposed action		
 b. Will the proposed action require a 	an air emissions peri	mit,	During proposed action	YES	✓ NO
registration, license, etc?			During normal operations		
			proposed action is comple	ted YES	✓ NO
c. Will the proposed action release	objectionable odors,		During proposed action	YES	✓ NO
smoke, dust, suspended particles, o	or noxious gases into)	During normal operations		
the air?	•		proposed action is comple		✓ NO
d. Will the proposed action expose s	sensitive recentors				U NO
(threatened or endangered plants or			During proposed action	YES	✓ NO
children) to pollutants?	animais, or		During normal operations	The state of the s	
			proposed action is comple	ted YES	✓ NO
Explain any YES answers and/or pla	anned mitigation here	е.			
TRAFFIC					
2. TRAFFIC					
a. Will the proposed action result in				YES	✓ NO
o. Will the proposed action result in	the generation of or i	increase in v	vehicular traffic?	YES	✓ NO
				1100	

c. Will the proposed action use an	d/or construct		During proposed action		YES	✓ NO
unimproved roads?			During normal operation	s after	-	
E. L.: MEG			proposed action is comp	leted	YES	✓ NO
Explain any YES answers and/or papplicable).	planned mitigation here	. Include a	aircraft types, number of so	orties, ar	nd flight sc	hedules (if
3. NOISE						
			During proposed seties			
Will the proposed action result in an increase in noise			During proposed action		YES	✓ NO
levels?			During normal operation proposed action is comp		YES	✓ NO
b lothe property destination of				ietea		
b. Is the proposed action close to a	any civilian activity wher	re noise m	night affect the		YES	✓ NO
population (add any not listed in the						
(1) Residence/Home	Distance	Unit	TYPE	Dis	stance	Unit
(2) Church			(5) Library			
(3) School			(6) Wilderness Area			
(4) Hospital						
c. Will the proposed action involve	aircraft?				D ves	
			During proposed action		YES	✓ NO
d. Will the proposed action involve	night (10 pm to 7 am)		During proposed action		YES	✓ NO
operations?			During normal operations proposed action is compl			
Explain any YES answers.			proposed action is compi	eteu	YES	✓ NO
Explain any TEO answers.						
4. EARTH						
 Will the proposed action result in of soil, a permanent change in topo 	long-term disruptions,	displacen	nents, compaction, or over	covering	g YES	✓ NO
b. Will the proposed action result in	a long-term increase in	wind or	vater soil eresies es			
or off the site, after the proposed ac	ction is completed?	I WIIIG OF	vater son erosion, on		YES	✓ NO
Explain any YES answers.		-				
5. NATURAL RESOURCES						
	and the Otate IT - it - A	DNO E				
NOTE- A subject matter expert fro questions by signing the signature p	om the State/Territory A	RNG Env	ironmental Office must coi	nfirm the	e answers	to these
a. Will the proposed action change t		e of any e	opoios includina manus la	le le al a		
eptiles, amphibians, fish, trees, shr	ubs grasses crops mi	icroflora	r aquatic plants?	, DIFGS,	YES	✓ NO
Will the proposed action introduce	any non-native specie	es into the	area?		VEC	[/] 110
. Will the proposed action impact a					YES	✓ NO
hreatened, unique, rare, or endange	ered status?	at and note	or candidates for		YES	✓ NO
I. Will the proposed action create ba		igration or	movement of animals?		YES	√ NO
		The state of the s	The second secon		1 I hadd	1 1 1 1 1 1 1 1 1 1 1 1 1 1 1 1 1 1 1 1

e. Will the proposed action deteriorate, a	Iter or destroy evic	ting fish or wildlife babitato		
f. Will the proposed action deplete any no	on renewable netur	al reserves 2	YES	✓ NO
g. Will the proposed action alter, destroy,	or significantly imp	al resources?	YES	✓ NO
(wetlands, coastal zones, etc.)?	or significantly imp	act environmentally sensitive areas	YES	✓ NO
Explain any YES answers.				
6. LAND USE				
a. Will the proposed action alter the prese	ent land use of the s	site?	YES	✓ NO
property?	Military Facility			
c. Does the proposed action involve a rea	l estate action (e.g.	, purchase, lease, permit, or license)?	YES	√ NO
(1) Has an EBS been complete	ed? If YES, attach	the EBS.	YES	□ NO
Answer the following if (2) Require an increase of acro	eage/amendment to	an existing lease or license?	YES	NO
you (3) Require new purchase of a		ng federal, state, or other funds?	YES	□ NO
answered YES above: (4) Require a new lease, licens			YES	□ NO
(5) Replace or dispose of exist			YES	□ NO
7. SOLID WASTE				
a. Will the proposed action generate solid Explain a YES answer.	wastes that must be	e disposed of on or off site?	YES	✓ NO
B. HAZARDOUS WASTE				
. Will the proposed action generate hazar	dous waste?		YES	✓ NO
. Will the proposed action store and/or pre isposal of hazardous waste or materials?	epare for the	During proposed action During normal operations after proposed action is completed	YES	☑ NO
			YES	✓ NO
Does the proposed action require a perm ocumulate hazardous waste or materials a	nit to at the site?	During proposed action During normal operations after proposed action is completed	YES	✓ NO
Does the proposed action have an increa		During proposed action	YES	✓ NO
xplosion, spill, or the release of hazardous aterials (including but not limited to pestion nemicals, or radiation)?		During normal operations after proposed action is completed	YES	✓ NO
Will the proposed action require the presained personnel to handle and dispose of	ence of hazardous	During proposed action During normal operations after	YES	✓ NO
ARNG REC Form Jun 06		ns Are Obsolete	YES	250eNP

f. Will the proposed action involve the opportunity for hazardous material minimization and recycling?	During proposed action During normal operations after	YES	✓ NO
Explain any YES answers.	proposed action is completed	YES	✓ NO
Explain any TES answers.			
g. Do you have a plan describing procedures for the proper handling, storage, use, disposal, and cleanup of hazardous and/or toxic materials?	During proposed action During normal operations after proposed action is completed	✓ YES	□ NO
Explain any NO answers.			
9. WATER a. Will the proposed action change currents, course, or direction	of wotor may a section of the sectio		
a. Will the proposed action change currents, course, or direction resh waters?	of water movements in marine or	YES	☑ NO
b. Will the proposed action discharge sediments, liquids, or solid wastes into surface waters, or alter the surface water quality?	During proposed action During normal operations after proposed action is completed	YES YES	✓ NO ✓ NO
c. Will the proposed action change the quality and/or quantity of gadditions or withdrawals, or through interception of an aquifer by	round waters, either through direct	YES	✓ NO
d. Does the proposed action have the potential to accidentally spill hazardous or toxic materials in or near a body of water?	During proposed action During normal operations after proposed action is completed	YES YES	✓ NO
e. Does the proposed action have the need for a Spill Control and Countermeasure Plan, and/or Installation Spill Contingency Plan (SPCC and/or ISCP)?	During proposed action During normal operations after proposed action is completed	YES	✓ NO
Will the proposed action construct facilities or mplement actions within floodplains and/or wetlands?	During proposed action During normal operations after proposed action is completed	YES	✓ NO
. Does the proposed action require an NPDES stormwater or wa		YES YES	✓ NO ✓ NO
. Does the proposed action involve the construction of a water or ystem (oil water separators, grease traps, etc)?	wastewater treatment		✓ NO
xplain any YES answers.			

10. CULTURAL RESOURCES			
a. Does the proposed action involve an undertaking (Reference	26 CED 900 4645-3) t-		
building/structure 50 years or older?	30 CFR 800.161[y]) to a	YES	✓ NO
If YES to Question a, has an architectural inventory/evaluation by	een completed to		
determine eligibility for the National Register of Historic Places?		YES	□ NO
b. Does the proposed action involve ground disturbance? (Refer	ence: 36 CER 800 161(vl)	□ vec	✓ NO
If YES to Question b, has an archaeological inventory been com-	pleted to determine if	YES	Ŭ NO
inere are any archaeological sites present?		YES	NO
If YES to Question b, did the state contact any Federally-recogn the proposed action?	ized Tribes to comment on	YES	
c. Does the proposed action fall under any Federal or Nationwid	Drogrammatic A.	1E5	□ NO
Programmatic Comment? If YES, reference it below.	e Programmatic Agreement or	YES	✓ NO
d. Has the state contacted the SHPO for comments?		✓ YES	
e. Does the proposed action have the potential to affect any trad	itional cultural properties or sacred	YES YES	NO
sites? If YES, attach coordination with Federally-recognized Tril	pes.	YES	✓ NO
Explain any YES answers.			
SHPO will be contacted as well as all related Indian Tribes as pa	rt of this action.		
11. POPULATION			
a. Will the proposed action alter the location, distribution, density	or growth rate of the human		
population of an area?		YES	✓ NO
b. Will the proposed action affect children?	During proposed action	YES	✓ NO
Reference: Executive Order 13045	During normal operations after		
	proposed action is completed	YES	✓ NO
c. Are there any Environmental Justice issues associated with the	proposed action?	[] vee	
Reference: Executive Order 12898.	proposed action?	YES	✓ NO
c. Are there any Environmental Justice issues associated with the Reference: Executive Order 12898. Explain any YES answers.	proposed action?	YES	✓ NO
Reference: Executive Order 12898.	proposed action?	YES	✓ NO
Reference: Executive Order 12898.	e proposed action?	YES	✓ NO
Reference: Executive Order 12898.	proposed action?	YES	✓ NO
Reference: Executive Order 12898.	proposed action?	YES	✓ NO
Reference: Executive Order 12898.	proposed action?	YES	✓ NO
Reference: Executive Order 12898.	proposed action?	YES	✓ NO
Explain any YES answers.	proposed action?	YES	✓ NO
Reference: Executive Order 12898.	proposed action?	YES	✓ NO
Explain any YES answers.			✓ NO
Explain any YES answers. 12. INFRASTRUCTURE a. Will the proposed action result in the need for new systems or sutilities:		9	
Reference: Executive Order 12898. Explain any YES answers. 12. INFRASTRUCTURE a. Will the proposed action result in the need for new systems or sutilities: (1) Electrical power, fossil fuel or other (specify):		g YES	✓ NO
Explain any YES answers. 12. INFRASTRUCTURE a. Will the proposed action result in the need for new systems or sutilities: (1) Electrical power, fossil fuel or other (specify): (2) Drinking water?		9	
Reference: Executive Order 12898. Explain any YES answers. 12. INFRASTRUCTURE a. Will the proposed action result in the need for new systems or sutilities: (1) Electrical power, fossil fuel or other (specify):		g YES	✓ NO
Explain any YES answers. 12. INFRASTRUCTURE a. Will the proposed action result in the need for new systems or sutilities: (1) Electrical power, fossil fuel or other (specify): (2) Drinking water?		YES YES	✓ NO✓ NO
Reference: Executive Order 12898. Explain any YES answers. 12. INFRASTRUCTURE a. Will the proposed action result in the need for new systems or sutilities: (1) Electrical power, fossil fuel or other (specify): (2) Drinking water? (3) Wastewater treatment?		YES YES	✓ NO ✓ NO
Reference: Executive Order 12898. Explain any YES answers. 12. INFRASTRUCTURE a. Will the proposed action result in the need for new systems or sutilities: (1) Electrical power, fossil fuel or other (specify): (2) Drinking water? (3) Wastewater treatment? (4) Sewer collection system?		YES YES YES	✓ NO ✓ NO ✓ NO

Explain any YES answers.				
				/
				1
Village of the Control of the Contro				1/0
				1/1/1
				NIV
	PARTE - INN	OVATIVE READINE	SS TRAINING (IRT)	1111
	Skip th	nis portion if this is not	an IRT Project	
1. REQUESTER INFOR	MATION			
a. REQUESTER NAME:		b	TITLE:	
c. AGENCY NAME:			1 f f backers	
d. AGENCY ADDRESS:				
e. COMM VOICE:		f. COMM FAX:		110105
h. DSN FAX:			g. DSN	VOICE:
		. EMAIL:		
j. TYPE: FEDERAL	STATE	LOCAL/MUNICIPAL	YOUTH/CHARITABLE	
k SUDDODT TVDE	ENGINEER	TRANSPORTATIO	DN TECH ASSISTANCE	LOGISTICAL
k. SUPPORT TYPE REQUESTED:	COMMUNICAT	ION ADMINISTRATIV	E CEREMONIAL	PARADE
REQUESTED.	OTHER (SPECI			
A ACCIONED UNIT IN				
2. ASSIGNED UNIT INF	ORMATION (I	-illed out by assign		
a. UNIT ASSIGNED PROJEC	:T:		b. SERVICE COMP	PONENT:
c. UNIT ADDRESS:				
d. PROJECT OFFICER	RANK:	NAME:		
e. SITE VISIT DATE (dd-mmr	n-yy			
f. PROJECT ASSESSMENT (Give detailed assess	ment of project requirements. F	Review project requirements against	et the ecreening criterio in
Section 651.29 of 32 CFR Part 651.	f the project qualifies	for a Categorical Exclusion, in	dicate the Categorical Exclusion co	ode).
				Sec. 2.40
g. ESTIMATED NUMBER OF	HOURS	h. PERSONNE	L OFFICER	ENLISTED
REQUIRED TO COMPLETE F		REQUIRED:	<u>OITIOLI</u>	LALISTED

PART F - DETERMINAT	ION
a. Does the proposed action have the potential to degrade the quality of the	environment or curtail the —
diversity of the environment?	L TES 7 NO
b. Does the proposed action have the potential for cumulative impacts on er	nvironmental quality when
the effects are combined with those of other Federal/State actions, or when duration?	the action is of lengthy YES NO
c. Does the proposed action have environmental effects that will cause substhe human or natural environment, either directly or indirectly?	stantial adverse effects on YES V NO
On the basis of this initial evaluation, the following is appropriate (che	
An Environmental Baseline Survey (EBS) and a new absolute	ck one):
An Environmental Baseline Survey (EBS) and a new checklis	once the EBS is completed.
IAW 32 CFR 651 Appendix B, the proposed action qualifies for a does not require a Record of Environmental Consideration.	Categorical Exclusion (CX) that
A Record of Environmental Consideration (REC).	
An Environmental Assessment (EA).	
A Notice of Intent (NOI) to prepare an Environmental Impact S	Statement (EIS).
11/1/1/20	
Concurre Concurre	nce: 1 Plans (Assert
Signature of Proponent (Requester)	Environmental Program Manager
	Tronionnental Program Manager
Mach I Warner	(1)
Printed Name of Proponent (Requester)	HRSON CASSOR
rimed reality of Proporteric (Nequester)	Printed Name of Env. Program Manager
19 - 11	s 4-2-
	Det 25, 2011
Date Signed	Date Signed
Consumers (so and d)	
Concurrence (as needed):	
Cigardona of Land	
Signature of Landowner	Signature of Commander
Printed Name of Landowner	Printed Name of Commander
Date Signed	Data Signad
- 3.5	Date Signed
A Sa bb l d	
- Januar / moro	
Signature of Facilities Officer	Signature of Plans & Operations Officer
2 . 2 Ta - R	
DISHOP JAMES D.	
Printed Name of Facilities Officer	Delate INI.
A - 1	Printed Name of Plans & Operations Officer
25 Oct 11	
Date Signed	Data Diagraf
Sale Signed	Date Signed

APPENDIX B

Finding of No Significant Impact for the Integrated Natural Resources Management Plan, 2001, for the Volunteer Training Site – Smyrna Tennessee Army National Guard Appendix B FNSI

This page intentionally left blank.

FINDING OF NO SIGNIFICANT IMPACT (FNSI)

Implementation of an Integrated Natural Resources Management Plan for Volunteer Training Site – Smyrna

Tennessee Army National Guard

1. DESCRIPTION OF THE PROPOSED ACTION

The Tennessee Army National Guard (TNARNG) proposes to implement an Integrated Natural Resource Management Plan (INRMP) for the Volunteer Training Site – Smyrna (VTSS), Tennessee. This INRMP complies with the Sikes Act (U.S.C. § 670a et seq.) and is consistent with army policy set forth in Army Regulation (AR) 200-3, Natural Resources- Land, Forest and Wildlife Management. The INRMP will support the military mission by sustaining the productivity of natural resources. It complies with environmental laws and will help conserve and protect the site's natural resources, thereby, improving the site's relationship with the public.

2. ALTERNATIVES

The Environmental Assessment (EA) examined two alternatives to the proposed action. The preferred alternative was full implementation of the INRMP, and the other alternative was the No Action alternative. The preferred alternative implements the INRMP to the maximum extent possible and in as short a time as practical. It would fully comply with the Sikes Act and AR 200-3. Inclusion of projects listed in the INRMP would not obligate the TNARNG to complete required actions if funding were not available from federal sources. The other alternative, No Action alternative, would not implement the INRMP, and the TNARNG would continue with current methods of natural resources management at the VTSS. In accordance with regulations prompted by CEQ 43 Code of Federal Regulations (CFR), Part 1500, Section 1502.12(d), a "No Action" alternative must be considered. The No Action Alternative was considered despite the fact that implementation of such an alternative would not assure compliance with the Sikes Act or AR 200-3. Therefore, the No Action alternative is not a viable alternative to the TNARNG.

3. ANTICIPATED ENVIRONMENTAL IMPACT

The analysis of potential environmental impact is documented in a combined document and EA entitled: <u>Volunteer Training Site – Smyrna, Rutherford County, Tennessee, Final Draft Integrated Natural Resources Management Plan and Environmental Assessment.</u> Impacts to the environment were identified through gathering and comparing information from previous documents, knowledge of standard operating procedures, and analysis of existing environmental conditions.

Implementation of the preferred alternative would have no significant direct or cumulative environmental or socioeconomic impacts. Land use, water resources, vegetation, wildlife, and cultural resources will be positively impacted by implementation of the preferred alternative. Because the proposed action would not involve any

personnel relocations or require significant local goods and services, no cumulative effects on regional demographics, employment, expenditures, or services would occur. Any impact to natural resources that may result from INRMP activities would be mitigated for as part of other INRMP efforts. Because the goals and objectives of the INRMP aim to protect environmental conditions at the VTSS, no mitigation measures are necessary for the proposed action. Many of the INRMP programs themselves serve to mitigate military training impacts to natural resources.

4. **REGULATIONS**

There are no indications that implementation of this action will violate any federal, state, or local environmental laws or regulations. The proposed action would not violate the National Environmental Policy Act (42 USC § 4321 to 4370e), its regulations as promulgated by the Council on Environmental Quality (40 CFR Parts 1500-1508), Army Regulation 200-2, *Environmental Effects of Army Actions* or any other federal, state, or local environmental laws or regulations, including EO 12898 "Federal Actions to Address Environmental Justice in Minority Populations and Low-Income Populations", EO 13045 "Protection of Children from Environmental Health Risks and Safety Risks", EO 13175 "Consultation and Coordination with Indian Tribal Governments". The EA documents the status of project compliance with applicable federal environmental statutes and executive orders.

5. CONCLUSION

A careful review of the Environmental Assessment has concluded that the implementation of an Integrated Natural Resources Management Plan for the Volunteer Training Site – Smyrna, Rutherford County, Tennessee, will not have a significant effect on the quality of the natural or human environment. The requirements of the National Environmental Policy Act and the Council on Environmental Quality Regulations have been satisfied and an Environmental Impact statement (EIS) will not be prepared.

6. PUBLIC REVIEW AND COMMENT

Copies of the final document review are now available for public review and comment at the Smyrna Public Library in Smyrna, Tennessee 37167. Copies can also be obtained at Headquarters Tennessee Army National Guard, Construction and Facilities Management Office, Environmental Division, 3041 Sidco Drive, Nashville, Tennessee 37204-1502. Telephone requests should be directed to CWR Carson Chessor (Natural Resources Program Manager) at (615) 313-2624 during business hours (8:00 a.m. to 4:30 p.m. Monday through Friday).

Date	RICHARD O. MURPHY
	COL, NGB
	Chief, Environmental Program
	Division

APPENDIX C

Agency Correspondence

		1.	
Ar	pen	d1X	(

This page intentionally left blank.



June 2, 2006

U.S. Fish and Wildlife Service Tennessee Field Office 446 Neal Street Cookeville, Tennessee 38501

Dear Sir:

The Tennessee Military Department is beginning the process of revising and updating the Integrated Natural Resources Management Plan (INRMP) for the Tennessee Army National Guard (TNARNG) Volunteer Training Site – Smyrna (VTS-S) in Rutherford County, Tennessee. Army Regulation and the Sikes Act require the TNARNG to develop an INRMP for each of its training site and subject them to a complete revision every five years. The original VTS-S INRMP covered the period 2002-2006. This second edition will cover 2007-2011, and we hope to have a completed document by October 2006.

I am contacting you to inform you of this endeavor and request your agency's participation in the planning process. The USFWS and the Tennessee Wildlife Resources Agency are important cooperators in our task to appropriately manage TNARNG lands and are required signatories to the plan. I would appreciate any insight or information you can provide during the development of the plan.

VTS-S is located next to the Smyrna/Rutherford County Regional Airport in Smyrna, about 22 miles southeast of Nashville, TN. The training site occupies 858 acres on the shores of Stewart Creek and J. Percy Priest Lake. The enclosed map shows the full bounds of the training site. The land is licensed from the Army Corps of Engineers. Natural resources on VTS-S include redcedar forest on the uplands, bottomland hardwood forest along the waterways, and

areas of maintained grassland. There are no known federally listed threatened or endangered species on the training site.

Management goals for VTS-S include a timber management program (forest inventory and management plan development is currently in progress), control of invasive exotic pest plants such as privet, and restoration of native cedar glade ecosystems where appropriate and compatible with the military mission, as well as the on-going goals of protecting waterways from impacts from training or construction activities, maintaining native communities and wildlife habitat, and ensuring the continued availability of a quality environment for military training.

If you have any questions or comments, please contact me at 615-313-0669 or Laura.Lecher@tn.ngb.army.mil. As I get the initial organization of this project in hand, I hope to set up a meeting of the different cooperators to discuss our plans and goals.

Sincerely,

Laura P. Lecher Natural Resources Manager Tennessee Military Department

Enclosure



June 2, 2006

Tennessee Wildlife Resources Agency Ellington Agricultural Center P.O. Box 41489 Nashville, Tennessee 37204

Dear Sir:

The Tennessee Military Department is beginning the process of revising and updating the Integrated Natural Resources Management Plan (INRMP) for the Tennessee Army National Guard (TNARNG) Volunteer Training Site – Smyrna (VTS-S) in Rutherford County, Tennessee. Army Regulation and the Sikes Act require the TNARNG to develop an INRMP for each of its training site and subject them to a complete revision every five years. The original VTS-S INRMP covered the period 2002-2006. This second edition will cover 2007-2011, and we hope to have a completed document by October 2006.

I am contacting you to inform you of this endeavor and request your agency's participation in the planning process. The USFWS and the Tennessee Wildlife Resources Agency are important cooperators in our task to appropriately manage TNARNG lands and are required signatories to the plan. I would appreciate any insight or information you can provide during the development of the plan.

VTS-S is located next to the Smyrna/Rutherford County Regional Airport in Smyrna, about 22 miles southeast of Nashville, TN. The training site occupies 858 acres on the shores of Stewart Creek and J. Percy Priest Lake. The enclosed map shows the full bounds of the training site. The land is licensed from the Army Corps of Engineers. Natural resources on VTS-S include redcedar forest on the uplands, bottomland hardwood forest along the waterways, and areas of maintained grassland. There are no known federally listed threatened or endangered species on the training site.

Management goals for VTS-S include a timber management program (forest inventory and management plan development is currently in progress), control of invasive exotic pest plants such as privet, and restoration of native cedar glade ecosystems where appropriate and compatible with the military mission, as well as the on-going goals of protecting waterways from impacts from training or construction activities, maintaining native communities and wildlife habitat, and ensuring the continued availability of a quality environment for military training.

If you have any questions or comments, please contact me at 615-313-0669 or Laura.Lecher@tn.ngb.army.mil. As I get the initial organization of this project in hand, I hope to set up a meeting of the different cooperators to discuss our plans and goals.

Sincerely,

Laura P. Lecher Natural Resources Manager Tennessee Military Department

Enclosure



January 14, 2008

U.S. Fish and Wildlife Service Tennessee Field Office ATTN: Lee Barclay 446 Neal Street Cookeville, TN 38501

Dear Sir:

You were informed in June 2006 of the intent of the Tennessee Military Department to revise and update the Integrated Natural Resources Management Plan (INRMP) for the Tennessee Army National Guard (TNARNG) Volunteer Training Site – Smyrna (VTS-S) in Rutherford County, Tennessee, in accordance with Army Regulation and the Sikes Act.

In accordance with National Guard Bureau guidance, this letter is to alert you that the draft document is nearly complete. You should receive a copy of the complete first draft for you review in March 2008. If you wish to receive only an electronic copy of the document, please let me know. Otherwise, we will send you both an electronic copy and a paper copy for review.

Once we have received comments and suggestions on this preliminary draft, they will be incorporated into a second draft. NEPA documentation will be prepared at that time. The second draft and NEPA documents will be sent out for your review and for public review.

We apologize for the length of time it has taken us to prepare this document. I appreciate your support in this endeavor and look forward to hearing your suggestions for improving the INRMP. If you have any questions regarding this document, please contact me at 731-783-3975 or Laura.Lecher@ng.army.mil. My address is Ms. Laura Lecher, Tennessee Army National Guard, JFHQ-TN-ENV, 3041 Sidco Drive, Nashville, Tennessee 37204.

Sincerely,

Laura P. Lecher Natural Resources Manager Tennessee Military Department



January 14, 2008

Tennessee Wildlife Resources Agency Ellington Agricultural Center P.O. Box 41489 Nashville, Tennessee 37204

Dear Sir:

You were informed in June 2006 of the intent of the Tennessee Military Department to revise and update the Integrated Natural Resources Management Plan (INRMP) for the Tennessee Army National Guard (TNARNG) Volunteer Training Site – Smyrna (VTS-S) in Rutherford County, Tennessee, in accordance with Army Regulation and the Sikes Act.

In accordance with National Guard Bureau guidance, this letter is to alert you that the draft document is nearly complete. You should receive a copy of the complete first draft for you review in March 2008. If you wish to receive only an electronic copy of the document, please let me know. Otherwise, we will send you both an electronic copy and a paper copy for review.

Once we have received comments and suggestions on this preliminary draft, they will be incorporated into a second draft. NEPA documentation will be prepared at that time. The second draft and NEPA documents will be sent out for your review and for public review. I appreciate your support in this endeavor and look forward to hearing your suggestions for improving the INRMP.

We apologize for the length of time it has taken us to prepare this document. I appreciate your support in this endeavor and look forward to hearing your suggestions for improving the INRMP. If you have any questions regarding this document, please contact me at 731-783-3975 or Laura.Lecher@ng.army.mil. My address is Ms. Laura Lecher, Tennessee Army National Guard, JFHQ-TN-ENV, 3041 Sidco Drive, Nashville, Tennessee 37204.

Sincerely,

Laura P. Lecher Natural Resources Manager Tennessee Military Department



June 2, 2006

U.S. Fish and Wildlife Service Tennessee Field Office 446 Neal Street Cookeville, Tennessee 38501

Dear Sir:

The Tennessee Military Department is beginning the process of revising and updating the Integrated Natural Resources Management Plan (INRMP) for the Tennessee Army National Guard (TNARNG) Volunteer Training Site – Smyrna (VTS-S) in Rutherford County, Tennessee. Army Regulation and the Sikes Act require the TNARNG to develop an INRMP for each of its training site and subject them to a complete revision every five years. The original VTS-S INRMP covered the period 2002-2006. This second edition will cover 2007-2011, and we hope to have a completed document by October 2006.

I am contacting you to inform you of this endeavor and request your agency's participation in the planning process. The USFWS and the Tennessee Wildlife Resources Agency are important cooperators in our task to appropriately manage TNARNG lands and are required signatories to the plan. I would appreciate any insight or information you can provide during the development of the plan.

VTS-S is located next to the Smyrna/Rutherford County Regional Airport in Smyrna, about 22 miles southeast of Nashville, TN. The training site occupies 858 acres on the shores of Stewart Creek and J. Percy Priest Lake. The enclosed map shows the full bounds of the training site. The land is licensed from the Army Corps of Engineers. Natural resources on VTS-S include redcedar forest on the uplands, bottomland hardwood forest along the waterways, and areas of maintained grassland. There are no known federally listed threatened or endangered species on the training site.

Management goals for VTS-S include a timber management program (forest inventory and management plan development is currently in progress), control of invasive exotic pest plants such as privet, and restoration of native cedar glade ecosystems where appropriate and compatible with the military mission, as well as the on-going goals of protecting waterways from

impacts from training or construction activities, maintaining native communities and wildlife habitat, and ensuring the continued availability of a quality environment for military training.

If you have any questions or comments, please contact me at 615-313-0669 or Laura.Lecher@tn.ngb.army.mil. As I get the initial organization of this project in hand, I hope to set up a meeting of the different cooperators to discuss our plans and goals.

Sincerely,

Laura P. Lecher

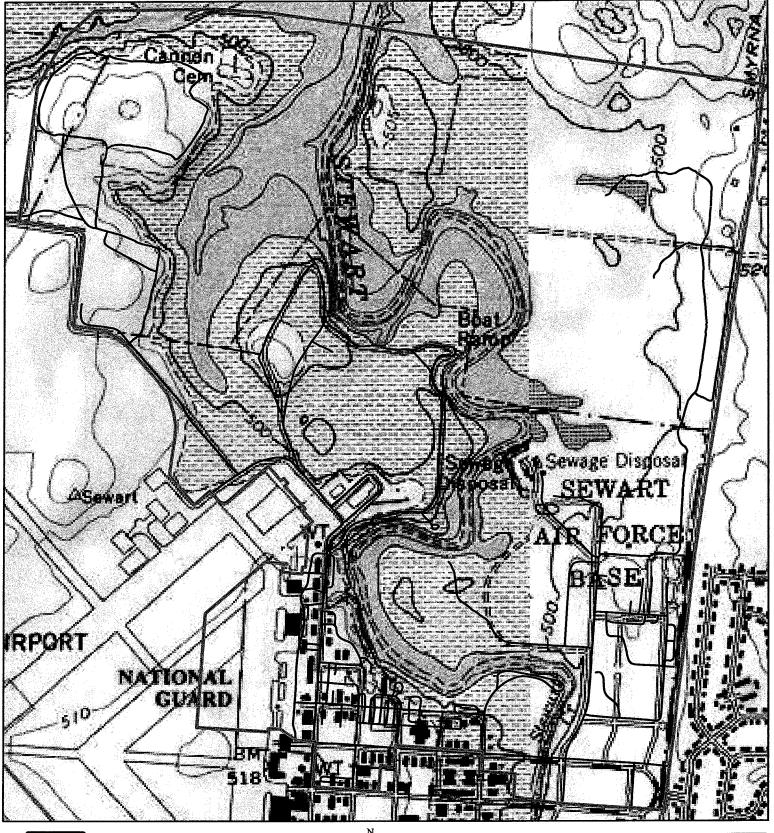
Natural Resources Manager Tennessee Military Department

Lana P. Lecher

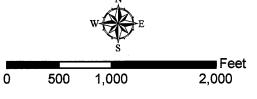
Enclosure

VTS SMYRNA

Date: 20 October 2005 Author: C. AGIN GIS Manager: C. ROBERSON Phone: 313-0605 E-Mail: Carman.Roberson@tnema.org









Road



United States Department of the Interior

FISH AND WILDLIFE SERVICE 446 Neal Street Cookeville, TN 38501

July 10, 2006

Ms. Laura P. Lecher
Natural Resources Manager
Tennessee Military Department
Office of the Adjutant General
Houston Barracks
Nashville, Tennessee 37204-1502

Re: FWS #06-FA-0927

Dear Ms. Lecher:

Thank you for your letter and enclosure of June 2, 2006, concerning the proposed revision and updating of the Integrated Natural Resources Management Plan for the Tennessee National Guard Volunteer Training Site-Smyrna (VTS-S) in Rutherford County, Tennessee. Fish and Wildlife Service biologists have reviewed the information submitted and we offer the following comments.

We currently have no records for federally listed or proposed endangered or threatened species on the VTS-S. The federally endangered Tennessee purple coneflower (*Echinacea tennesseensis*) and leafy prairie clover (*Dalea foliosa*), however, are known to occur within three miles of the VTS-S. We therefore support the proposed management objective of restoring native cedar glade habitat where it is appropriate and compatible. Successful achievement of this objective will contribute toward the recovery of these two rare native plants.

We also support the objectives of controlling exotic invasive species, protecting the waterways, and maintaining native communities and wildlife habitat on the VTS-S. Biologists from my staff may be able to provide technical assistance in your efforts if you wish.

Thank you for the opportunity to comment. Your concern for the protection of fish and wildlife resources, and endangered and threatened species, is greatly appreciated. If you have any questions, or if we can be of further assistance, please contact Jim Widlak of my staff at 931/528-6481, ext. 202.

Sincerely.

Lee A. Barclay, Ph.D

Field Supervisor



June 2, 2006

Tennessee Wildlife Resources Agency Ellington Agricultural Center P.O. Box 41489 Nashville, Tennessee 37204

Dear Sir:

The Tennessee Military Department is beginning the process of revising and updating the Integrated Natural Resources Management Plan (INRMP) for the Tennessee Army National Guard (TNARNG) Volunteer Training Site – Smyrna (VTS-S) in Rutherford County, Tennessee. Army Regulation and the Sikes Act require the TNARNG to develop an INRMP for each of its training site and subject them to a complete revision every five years. The original VTS-S INRMP covered the period 2002-2006. This second edition will cover 2007-2011, and we hope to have a completed document by October 2006.

I am contacting you to inform you of this endeavor and request your agency's participation in the planning process. The USFWS and the Tennessee Wildlife Resources Agency are important cooperators in our task to appropriately manage TNARNG lands and are required signatories to the plan. I would appreciate any insight or information you can provide during the development of the plan.

VTS-S is located next to the Smyrna/Rutherford County Regional Airport in Smyrna, about 22 miles southeast of Nashville, TN. The training site occupies 858 acres on the shores of Stewart Creek and J. Percy Priest Lake. The enclosed map shows the full bounds of the training site. The land is licensed from the Army Corps of Engineers. Natural resources on VTS-S include redcedar forest on the uplands, bottomland hardwood forest along the waterways, and areas of maintained grassland. There are no known federally listed threatened or endangered species on the training site.

Management goals for VTS-S include a timber management program (forest inventory and management plan development is currently in progress), control of invasive exotic pest plants such as privet, and restoration of native cedar glade ecosystems where appropriate and compatible with the military mission, as well as the on-going goals of protecting waterways from

impacts from training or construction activities, maintaining native communities and wildlife habitat, and ensuring the continued availability of a quality environment for military training.

If you have any questions or comments, please contact me at 615-313-0669 or Laura.Lecher@tn.ngb.army.mil. As I get the initial organization of this project in hand, I hope to set up a meeting of the different cooperators to discuss our plans and goals.

Sincerely,

Laura P. Lecher

Natural Resources Manager Tennessee Military Department

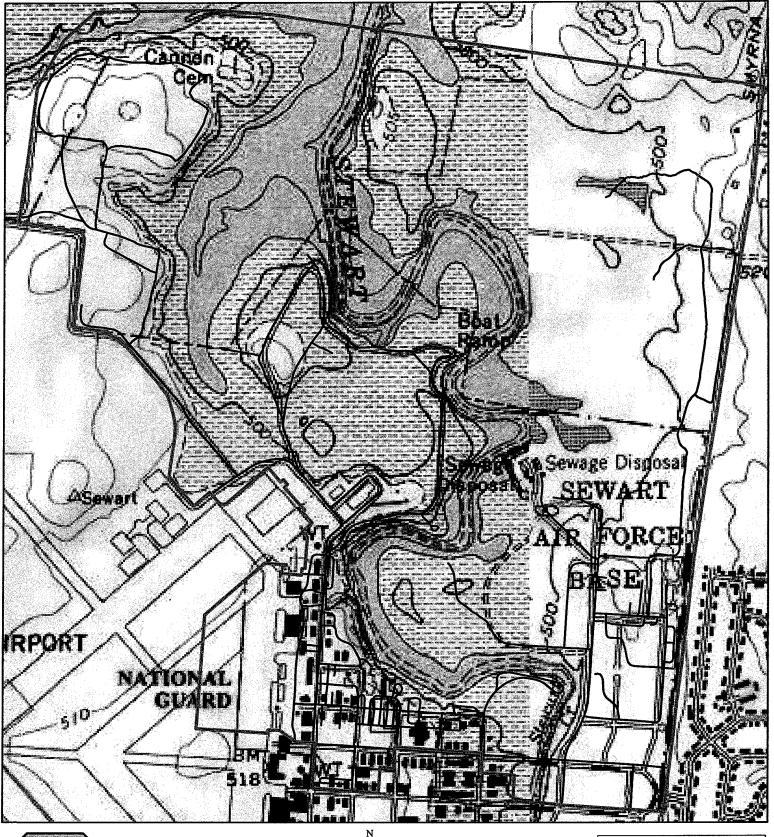
Laura PLecher

Enclosure

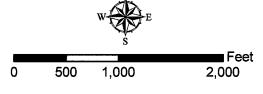
Scale: 1;11,000

VTS SMYRNA

Date: 20 October 2005 Author: C. AGIN GIS Manager: C. ROBERSON Phone: 313-0605 E-Mail: Carman.Roberson@tnema.org











January 11, 2008

U.S. Fish and Wildlife Service Tennessee Field Office ATTN: Lee Barclay 446 Neal Street Cookeville, TN 38501

Dear Mr. Barclay:

You were informed in June 2006 of the intent of the Tennessee Military Department to revise and update the Integrated Natural Resources Management Plan (INRMP) for the Tennessee Army National Guard (TNARNG) Volunteer Training Site – Smyrna (VTS-S) in Rutherford County, Tennessee, in accordance with Army Regulation and the Sikes Act.

In accordance with National Guard Bureau guidance, this letter is to alert you that the draft document is nearly complete. You should receive a copy of the complete first draft for your review in March 2008. If you wish to receive only an electronic copy of the document, please let me know. Otherwise, we will send you both an electronic copy and a paper copy for review.

Once we have received comments and suggestions on this preliminary draft, they will be incorporated into a second draft which will be submitted with its NEPA documentation to National Guard Bureau for review, and then will be sent out for public review. You will be notified of the public comment period and provided a copy of that final draft for your review as well.

We apologize for the length of time it has taken us to prepare this document. I appreciate your support in this endeavor and look forward to hearing your suggestions for improving the INRMP. If you have any questions regarding this document, please contact me at 731-783-3975 or Laura.Lecher@state.tn.us. Address correspondence to my attention at Tennessee Army National Guard, JFHQ-TN-ENV, 3041 Sidco Drive, Nashville, Tennessee 37204.

Sincerely, Qua Phohis

Laura P. Lecher

Natural Resources Manager

Tennessee Military Department



January 11, 2008

Tennessee Wildlife Resources Agency Ellington Agricultural Center P.O. Box 41489 Nashville, Tennessee 37204

Dear Sir:

You were informed in June 2006 of the intent of the Tennessee Military Department to revise and update the Integrated Natural Resources Management Plan (INRMP) for the Tennessee Army National Guard (TNARNG) Volunteer Training Site – Smyrna (VTS-S) in Rutherford County, Tennessee, in accordance with Army Regulation and the Sikes Act.

In accordance with National Guard Bureau guidance, this letter is to alert you that the draft document is nearly complete. You should receive a copy of the complete first draft for your review in March 2008. If you wish to receive only an electronic copy of the document, please let me know. Otherwise, we will send you both an electronic copy and a paper copy for review.

Once we have received comments and suggestions on this preliminary draft, they will be incorporated into a second draft which will be submitted with its NEPA documentation to National Guard Bureau for review, and then will be sent out for public review. You will be notified of the public comment period and provided a copy of that final draft for your review as well.

We apologize for the length of time it has taken us to prepare this document. I appreciate your support in this endeavor and look forward to hearing your suggestions for improving the INRMP. If you have any questions regarding this document, please contact me at 731-783-3975 or Laura.Lecher@state.tn.us. Address correspondence to my attention at Tennessee Army National Guard, JFHQ-TN-ENV, 3041 Sidco Drive, Nashville, Tennessee 37204.

Sincerely,

Laura P. Lecher

Natural Resources Manager

Tennessee Military Department



June 25, 2009

U.S. Fish and Wildlife Service Tennessee Field Office ATTN: Lee Barclay 446 Neal Street Cookeville, TN 38501

Dear Mr. Barclay:

You were informed in June 2006 of the intent of the Tennessee Military Department to revise and update the Integrated Natural Resources Management Plan (INRMP) for the Tennessee Army National Guard (TNARNG) Volunteer Training Site – Smyrna (VTS-S) in Rutherford County, Tennessee, in accordance with Army Regulation and the Sikes Act.

We had intended to have the first draft delivered to you in mid-2008; however, we fell significantly behind schedule. At this time, we anticipate delivering a draft for your review in August 2009. If you wish to receive only an electronic copy of the document, please let me know. Otherwise, we will send you both an electronic copy and a paper copy for review.

Once we have received comments and suggestions on this draft, they will be incorporated into a second draft which will be submitted with its NEPA documentation to National Guard Bureau for review, and then will be sent out for public review. You will be notified of the public comment period and provided a copy of that final draft for your review as well.

We apologize for the length of time it has taken us to prepare this document. I appreciate your support in this endeavor and look forward to hearing your suggestions for improving the INRMP. If you have any questions regarding this document, please contact me at 731-783-3975 or Laura.Lecher@tn.gov. Address correspondence to my attention at Tennessee Army National Guard, JFHQ-TN-ENV, 3041 Sidco Drive, Nashville, Tennessee 37204.

Sincerely,

Laura P. Lecher

Natural Resources Manager

Tennessee Military Department



June 25, 2009

Tennessee Wildlife Resources Agency Ellington Agricultural Center P.O. Box 41489 Nashville, Tennessee 37204

Dear Sir:

You were informed in June 2006 of the intent of the Tennessee Military Department to revise and update the Integrated Natural Resources Management Plan (INRMP) for the Tennessee Army National Guard (TNARNG) Volunteer Training Site – Smyrna (VTS-S) in Rutherford County, Tennessee, in accordance with Army Regulation and the Sikes Act.

We had intended to have the first draft delivered to you in mid-2008; however, we fell significantly behind schedule. At this time, we anticipate delivering a draft for your review in August 2009. If you wish to receive only an electronic copy of the document, please let me know. Otherwise, we will send you both an electronic copy and a paper copy for review.

Once we have received comments and suggestions on this draft, they will be incorporated into a second draft which will be submitted with its NEPA documentation to National Guard Bureau for review, and then will be sent out for public review. You will be notified of the public comment period and provided a copy of that final draft for your review as well.

We apologize for the length of time it has taken us to prepare this document. I appreciate your support in this endeavor and look forward to hearing your suggestions for improving the INRMP. If you have any questions regarding this document, please contact me at 731-783-3975 or Laura.Lecher@tn.gov. Address correspondence to my attention at Tennessee Army National Guard, JFHQ-TN-ENV, 3041 Sidco Drive, Nashville, Tennessee 37204.

Sincerely

Laura P. Lecher

Natural Resources Manager Tennessee Military Department



1 October 2009

U.S. Fish and Wildlife Service Tennessee Field Office ATTN: James Widlak 446 Neal Street Cookeville, TN 38501

Dear Mr. Widlak:

You were informed in June 2006 of the intent of the Tennessee Military Department to revise and update the Integrated Natural Resources Management Plan (INRMP) for the Tennessee Army National Guard (TNARNG) Volunteer Training Site – Smyrna (VTS-S) in Rutherford County, Tennessee, in accordance with Army Regulation and the Sikes Act.

Enclosed is the first draft of the revised INRMP and associated Environmental Assessment for your review and comment. The overall management goals have changed relatively little from the initial INRMP implemented for 2001-2005, but plans for forest management and wildland fire management have been added, and programs and projects have been updated and expanded. The format and structure of the plan have also been modified.

Once we have received comments and suggestions on this draft, they will be incorporated into a second draft which will be submitted with its NEPA documentation for public review. You will be notified of the public comment period and provided a copy of that final draft for your review as well.

We apologize for the length of time it has taken us to prepare this document. I appreciate your support in this endeavor and look forward to hearing your suggestions for improving the INRMP. If you have any questions regarding this document, please contact Laura Lecher, Natural Resources Manager, at 731-783-3975 or Laura.Lecher@tn.gov. Address correspondence to her attention at Tennessee Army National Guard, JFHQ-TN-ENV, 3041 Sidco Drive, Nashville, Tennessee 37204.

Sincerely,

Carson Chessor Environmental Program Manager Tennessee Military Department



United States Department of the Interior

FISH AND WILDLIFE SERVICE 446 Neal Street Cookeville, TN 38501

November 20, 2009

Ms. Laura Lecher Natural Resources Manager Tennessee Army National Guard JFHQ-TN-ENV 3041 Sidco Drive Nashville, Tennessee 37204-1502

Re: FWS #10-CPA-0023

Dear Ms. Lecher:

Thank you for your letter and enclosure of October 1, 2009, transmitting a draft Integrated Natural Resources Management Plan for the Tennessee Army National Guard Volunteer Training Site in Smyrna, Rutherford County, Tennessee. Fish and Wildlife Service biologists have reviewed the document and we offer the following comments.

The Integrated Natural Resources Management Plan contains descriptions of wetland resources and fish and wildlife resources present on the facility. It also describes management activities that will be implemented on the facility to maintain and enhance habitat for fish and wildlife species. Although no federally listed or proposed species have been found on the facility, the activities described in the document to manage aquatic and terrestrial habitats will protect potential endangered and threatened species habitats on the facility.

Thank you for the opportunity to comment. If you have any questions, please contact Jim Widlak of my staff at 931/528-6481, ext. 202.

Sincerely,

Mary E. Jennings Field Supervisor

Mary & Jennings



1 October 2009

Tennessee Wildlife Resources Agency Ellington Agricultural Center P.O. Box 41489 Nashville, Tennessee 37204

Dear Sir:

You were informed in June 2006 of the intent of the Tennessee Military Department to revise and update the Integrated Natural Resources Management Plan (INRMP) for the Tennessee Army National Guard (TNARNG) Volunteer Training Site – Smyrna (VTS-S) in Rutherford County, Tennessee, in accordance with Army Regulation and the Sikes Act.

Enclosed is the first draft of the revised INRMP and associated Environmental Assessment for your review and comment. The overall management goals have changed relatively little from the initial INRMP implemented for 2001-2005, but plans for forest management and wildland fire management have been added, and programs and projects have been updated and expanded. The format and structure of the plan have also been modified.

Once we have received comments and suggestions on this draft, they will be incorporated into a second draft which will be submitted with its NEPA documentation for public review. You will be notified of the public comment period and provided a copy of that final draft for your review as well.

We apologize for the length of time it has taken us to prepare this document. I appreciate your support in this endeavor and look forward to hearing your suggestions for improving the INRMP. If you have any questions regarding this document, please contact Laura Lecher, Natural Resources Manager, at 731-783-3975 or Laura.Lecher@tn.gov. Address correspondence to her attention at Tennessee Army National Guard, JFHQ-TN-ENV, 3041 Sidco Drive, Nashville, Tennessee 37204.

Sincerely,

Carson Chessor Environmental Program Manager Tennessee Military Department



MILITARY DEPARTMENT OF TENNESSEE ENVIRONMENTAL OFFICE AGTN-CFMO-EN HOUSTON BARRACKS PO BOX 41502 NASHVILLE, TENNESSEE 37204-1502

October 28, 2009

Mr. E. Patrick McIntyre, Jr. Executive Director Tennessee Historical Commission 2941 Lebanon Road Nashville, TN 37243-0442

Dear Mr. McIntyre:

In compliance with Section 106 of the National Historic Preservation Act, codified at 36 CFR 800 (Federal Register, December 12, 2000, 776980-77739), the Tennessee Army National Guard (TNARNG) requests your review of the attached submission.

Enclosed is the initial Draft of the revised Integrated Natural Resources Management Plan (INRMP) for the TNARNG Volunteer Training Site-Smyrna (VTS-S), Rutherford County, Tennessee. This is a full revision of the original INRMP, dated 2002, for this training site, with additional significant information on forest management activities, wild land fire management, and invasive species control. In addition, an Environmental Assessment (Appendix A) was prepared in accordance with the National Environmental Policy Act (NEPA) for the proposed action of implementing the revised INRMP.

After review of this document, please advise if you believe the implementation of this plan has the potential to cause any significant impact on historic structures or archaeological resources. Your comments would be appreciated no later than January 29, 2010.

Correspondence should be addressed to Ms. Laura Lecher, TNARNG, JFHQ-TN-ENV, 3041 Sidco Drive, Nashville, TN 37204-1502; or phone Laura at (731) 783-3975 or email at Laura, Lecher@tn.gov.

Sincerely,

Mike Stokes

Cultural Resources Manager Tennessee Army National Guard

Enclosure



TENNESSEE HISTORICAL COMMISSION

DEPARTMENT OF ENVIRONMENT AND CONSERVATION 2941 LEBANON ROAD NASHVILLE, TN 37243-0442 (615) 532-1550

November 16, 2009

Mr. Mike Stokes Military Department of Tennessee Environmental Office AGTN-CFMO-EN Houston Barracks Post Office Box 41502 Nashville, Tennessee 37204-1502

RE: DOD, NATURAL RESOURCES MGMT PLAN/SMYRNA, SMYRNA, RUTHERFORD COUNTY

Dear Mr. Stokes:

At your request, our office has reviewed the above-referenced Integrated Natural Resources Management Plan in accordance with regulations codified at 36 CFR 800 (Federal Register, December 12, 2000, 77698-77739). We find that the plan includes adequate provisions for meeting the Tennessee Army National Guard's responsibilities under Section 106 of the National Historic Preservation Act.

If project plans are changed or archaeological remains are discovered during facility activities, please contact this office to determine what further action, if any, will be necessary to comply with Section 106 of the National Historic Preservation Act.

Your continued cooperation is appreciated.

Michtyn, Jr.

Sincerely,

E. Patrick McIntyre, Jr. Executive Director and

State Historic Preservation Officer

EPM/jmb



1 October 2009

MEMORANDUM FOR Lisa Delmonico, Natural Resources Program Manager (East), NGB-ARE-C, 111 South George Mason Drive, Arlington, VA 22204-1382.

SUBJECT: Review of Draft Integrated Natural Resources Management Plan, Revised, and Environmental Assessment for the Volunteer Training Site – Smyrna

- 1. The Tennessee Army National Guard (TNARNG) has developed a revised Integrated Natural Resources Management Plan (INRMP) for its Volunteer Training Site Smyrna, located in Rutherford County, Tennessee, to guide environmental management for the 2010-2014 period. The INRMP was developed in collaboration with the U.S. Fish and Wildlife Service field office and the Tennessee Wildlife Resources Agency. The first draft is currently in review with both offices.
- 2. Due to the addition of forest management and wildland fire management plans, as well as more extensive invasive pest plant control measures, a new Environmental Assessment (EA) for the document was also developed. The EA is incorporated as Appendix A of the INRMP.
- 3. TNARNG hereby submits two hardcopies and one electronic copy of the Draft Integrated Natural Resources Management Plan, Revised, and the associated Environmental Assessment to NGB for review.
- 4. Point of Contact for this action is Laura Lecher, Natural Resources Manager, at 731-783-3975 or laura.lecher@ng.army.mil.

3 Encls.

Carson Chessor Environmental Program Manager Tennessee Military Department

DEPO IN A TALES OF A T

NATIONAL GUARD BUREAU

111 SOUTH GEORGE MASON DRIVE ARLINGTON VA 22204-1382

ARNG-ILE 29 Mar 11

MEMORANDUM FOR TENNESSEE ARMY NATIONAL GUARD (TNARNG) (Attn: Ms Laura Lecher), CFMO-E, 3041 Sidco Dr, Nashville, TN 37214

SUBJECT: Army National Guard (ARNG) Directorate Review of the Integrated Natural Resource Management Plan (INRMP) for the Smyrna Training Site, Tennessee

1. References:

- a. The Sikes Act (16 U.S.C 670 et seq)
- b. Handbook, Guidance on Preparing Environmental Documentation for Army National Guard Actions in Compliance with the National Environmental Policy Act of 1969, Jun 06.
- c. Memorandum, NGB-ARE, 30 NOV 06, Interim Guidance for Revisions and Updates to Existing Integrated Natural Resource Management Plans.
 - d. Army Regulation 200-1, Environmental Protection and Enhancement, Dec 07.
- 2. The ARNG Directorate staff have reviewed the referenced draft INRMP. Attached are the errata sheets containing ARNG-ILE comments. Legal review was not required for an INRMP covered by a Categorical Exclusion (CX).
- 3. The POC for this action is CPT George Leverton, Training Lands Support Officer. He can be contacted at george.leverton@us.army.mil or at 703-601-7973.

Encl Errata BETH A ERICKSON
Deputy, Environmental
Programs Division

#		wing l	ocation	in th	е			Name of NGB Reviewer	9	
Comment #	1 12		Paragraph	Paragraph Line Sentence		Comment		Office of NGB Reviewer	Action Taken by State to Address the Comment	
	1 1.3.1 2			NR MGR at NGB not responsible for staffing w/ regulators, state is, please re-write		ARE-C	Rephrased to say "The natural resources manager at NGB-ARE is responsible for reviewing the INRMP and advising the Environmental Office before the <u>state</u> formally submits the plan for public review."			
	1 1.4 4			State or Fed Needs to be stated here	L Delmonico	ARE-C	Do not understand comment both federal and state laws are compiled in Appendix E, as well as DoD and DA guidance. No change made. 200-2 was not superseded by 200-1 according to			
	1	1.5		4			200-2 is gone, now only reference 200-1. Check rest of doc too please.	L Delmonico	ARE-C	the new AR 200-1 summary page. However NEPA references changed to 32 CFR 651. NGB legal has determined no EA required. EA
	1 5			EA? Why? Couldn't you just rec off of old doc?	L Delmonico	ARE-C	removed, references changed to REC off original INRMP EA. Added concurrence letter from USFWS. No			
	1	1.6		5 1			where are contributionons from services? Not in Appendix C as referenced here.	L Delmonico	ARE-C	comments received to date from TN Wildlife Resources Agency. Will be done after NGB review and added to
	1 1.6			5 2	2		public review? Not yet, do after approved by NGB	L Delmonico	ARE-C	document as noted in text. I don't understand comment: installation doesn't
			,	8			forestry funds: state gets 40% after USACE and installation get funds. 40% of remainder, not total.	L Delmonico	ARE-C	get funds since we do not run our own timber sales.
	appendi						rmv 200-2, 350-4	L Delmonico	ARE-C	Removed 350-4. Retained AR 200-2 (see response to #5 above).
	2 2.9		2				meet gis standards incl. sdsfie, fgdc, and provide all required data to NGB for CIP	L Delmonico	ARE-C	Section 2.9 rewritten with more detail.
			4	5			all future surveys should result in useable GIS data	L Delmonico	ARE-C	See last paragraph on p.27.
	3 3.72		3.72 50			thinning - what did you do w/ timber value? All timber w/ value is fed property and should not be removed improperly.	L Delmonico	ARE-C	Project was done by training site without Environmental office awareness or approval. However, timber quality in areas thinned has been exceedingly low and sale would have brought minimal value.	
	4		63				goals, objectives, and tasks should be nexted, not separate lists. Many goals are very specific	L Delmonico	ARE-C	The goals are overarching many objectives meet several goals. It seemed inefficient to list objectives repeatedly under each goal. Therefore goals are listed once. See table 4.3 Objectives/tasks reworked. See text and table 4.3
	gene	eral					objectives should be measurable. Tasks should have timeline estimates.	L Delmonico	ARE-C	for timelines.
	gene	eral					please pull out all completed projects, grey out text, or some how more clearly mark them. Also, how to distinguish tasks that are new here vs. old INRMP. Did you include all the tasks from old INRMP to show progress? This doc should show how you have been doing, what you are still working on, and new changes. It is hard to differentiate.	L Delmonico	ARE-C	2001 INRMP project progress provided in table 4.2. Reworked table 4.3 to show future projects; they are identified as new to this INRMP, carryover from old INRMP, or repeat project.
	4		Env. Doesn't do much erosion control (task 4) be clear this is ITAM. This can here, but seems the primary focus, and should not be the case.		Env. Doesn't do much erosion control (task 4) be clear this is ITAM. This can be included here, but seems the primary focus, and should not be the case.	L Delmonico	ARE-C	Other responsible parties identified in text and table 4.3.		
	5 70			obj 5-2 task 3, here you could repair naturally occuring erosion to solve sedimentation problems, not training erosion problems or at least you must be very clear that this is not ARE bill, but ITAM project. I am glad you are aware and tracking, but this is not our lane anymore.	L Delmonico	ARE-C	Added statement identifying responsible party as maintenance on p.69.			

#		wing lo ıment:	ocation ir	the				g g	GB	
Comment #	Chapter	Section	Page	Paragraph	Line	Sentence	Comment	Name of NGB Reviewer	Office of NGB Reviewer	Action Taken by State to Address the Comment
						Need to staff with USACE districts and demonstrate their support.		ARE-C	Will be sent to USACE along with other agencies following NGB review.	
-	general A-3		,					ARE-C	Corrected signature page	
	ľ	Α-3					NOD Sign Las. Need Col Definents sig.	L Delmonico	AIL-C	Tribal consultation will be conducted following
		ı					Consultation with tribes: need 2 Xs.		ARE-C	NGB review.
							Should cultural resources be included under Section 2.8? Are there any natural resources that are of importance to tribes, for example? That might require that you consult before you do anything to them? OR, is there any other way that cultural resources (ie consultation required			Section 2.8 deals specifically with environmental concerns which might impact the mission. There are no known natural resources that are significant to the tribes. Cultural resource concerns that might impact the mission are
							prior to ground disturbance, etc.) will impact natural resources management under this plan?	K. Leahy	ARE-C	addressed in the ICRMP. No change made.
							Section 3.10 - I recommend you make an important statement in the beginning of this section that states clearly that NO work will occur that may have the potential to affect cultural resources and is defined as a federal undertaking as per 36CFR800 until the TNARNG has consulted with appropriate parties under the Section 106 process - including the TNSHPO and any federally recognized tribes that have an interest in the property. Completion of the INRMP in no way means that all consultation requirements associated with management actions described herein are completed.	K. Leahy	ARE-C	Section 3.10 is simply a description of cultural resources on site and site history. Paragraph 2 of Section 4.2.14 states that all INRMP activities will be coordinated through the TNARNG Cultural Resources Manager to ensure that all cultural requirements are met. No change made.
							In EA found in appendix - in cultural resources section 5.7 - This is not really the case as you have not yet consulted with the SHPO on a project by project basis, which would still be required prior to implementation of actions described within your INRMP. Please clarify that the consultation required as part of cultral resources compliance associated with actions described within the INRMP will occur prior to implementation. And, in the cases where the action will have an adverse effect on cultural resources, that a Memorandum of Agreement (as per regulation) will be completed.	K. Leahy	ARE-C	EA has been eliminated. In reference to the concern that consultation be done whenver needed, see response to #23 above.
							Did you consult with tribes regarding your INRMP? That should be included in the consultation letters in Appendix. Also, an MFR detailing tribal consultation should be included ie how you followed up, etc. when letters went out, if responses were received, and how the TNARNG intends to address any responses they do receive.	K. Leahy	ARE-C	Tribal consultation will be conducted following NGB review.
	3 9.2 55 1		1	1	"According to a non-exhaustive survey of mammals", Please define what this is?	Reichold	ARE-C	Rephrased to say "According to a baseline survey of mammals" "Non-exhaustive" implied that there were probably mammals on site that were missed by the survey methods utilized. However, that is an unnecessary statement as the sentence discusses an animal that was found.		
				lanad	geme	ent Pla		Reichold	ARE-C	Removed



MILITARY DEPARTMENT OF TENNESSEE Office of The Adjutant General Houston Barracks P.O. Box 41502 Nashville, Tennessee 37204-1502

26 October 2011

U.S. Fish and Wildlife Service Tennessee Field Office ATTN: James Widlak 446 Neal Street Cookeville, TN 38501

Dear Mr. Widlak:

In November 2009 your office reviewed the first draft of the revised Integrated Natural Resources Management Plan (INRMP) for the Tennessee Army National Guard (TNARNG) Volunteer Training Site – Smyrna (VTS-S) in Rutherford County, Tennessee. We appreciate your letter of support for the plan.

The final draft of the revised INRMP for VTS-S is now available. There have been no substantive changes since the first draft; although the projects table in chapter four has been modified. In addition, the National Guard Bureau legal office has determined that the Environmental Assessment (EA) from the original 2001 INRMP is sufficient for this document, and so the draft EA has been removed and replaced with a Record of Environmental Consideration tiering off that earlier EA.

The final draft of the revised INRMP for VTS-S can be accessed at http://tnmilitary.org/Environmental.html. If you have problems downloading the document, a cd version can be mailed to you. A print copy of the document is also available for review at the Smyrna Public Library, 400 Enon Springs Road West, Smyrna, TN 37167.

I request that your agency review this plan according to Section 670a(a)(2) of the Sikes Act. Please provide written comments on this Final Draft no later than 6 January 2012. This document will also be going out for public review during this time in accordance with the Sikes Act.

If you support this plan and have no alterations or additions to request, please furnish this office with a letter from your Field Supervisor stating your agency's concurrence with the document.

Correspondence should be addressed to Ms. Laura Lecher, TNARNG, JFHQ-TN-ENV, 3041 Sidco Drive, Nashville, TN 37204-1502. If you have any questions, please contact me at (731)222-5321 or email at <u>Laura.Lecher@tn.gov</u>.

Sincerely,

Laura P. Lecher Natural Resources Manager Tennessee Military Department



MILITARY DEPARTMENT OF TENNESSEE Office of The Adjutant General Houston Barracks P.O. Box 41502 Nashville, Tennessee 37204-1502

26 October 2011

Ed Carter, Executive Director Tennessee Wildlife Resources Agency Ellington Agricultural Center P.O. Box 41489 Nashville, TN 37204

Dear Mr. Carter:

In November 2009 your office was given the opportunity to review the first draft of the revised Integrated Natural Resources Management Plan (INRMP) for the Tennessee Army National Guard (TNARNG) Volunteer Training Site – Smyrna (VTS-S) in Rutherford County, Tennessee. The final draft of this document is now available.

There have been no substantive changes since the first draft; although the projects table in chapter four has been modified. In addition, the National Guard Bureau legal office has determined that the Environmental Assessment (EA) from the original 2001 INRMP is sufficient for this document, and so the draft EA has been removed and replaced with a Record of Environmental Consideration tiering off that earlier EA.

The final draft of the revised INRMP for VTS-S can be accessed at http://tnmilitary.org/Environmental.html. If you have problems downloading the document, a cd version can be mailed to you. A print copy of the document is also available for review at the Smyrna Public Library, 400 Enon Springs Road West, Smyrna, TN 37167.

I request that your agency review this plan according to Section 670a(a)(2) of the Sikes Act. Please provide written comments on this Final Draft no later than 6 January 2012. This document will also be going out for public review during this time in accordance with the Sikes Act.

If you support this plan and have no alterations or additions to request, please furnish this office with a letter stating your agency's concurrence with the document.

Correspondence should be addressed to Ms. Laura Lecher, TNARNG, JFHQ-TN-ENV, 3041 Sidco Drive, Nashville, TN 37204-1502. If you have any questions, please contact me at (731)222-5321 or email at Laura.Lecher@tn.gov.

Sincerely,

Laura P. Lecher Natural Resources Manager Tennessee Military Department



MILITARY DEPARTMENT OF TENNESSEE Office of The Adjutant General Houston Barracks P.O. Box 41502 Nashville, Tennessee 37204-1502

26 October 2011

E. Patrick McIntyre, Jr. Executive Director Tennessee Historical Commission 2941 Lebanon Road Nashville, TN 37243-0442

Dear Mr. McIntyre:

In compliance with Section 106 of the National Historic Preservation Act, codified as 36 CFR 800 (Federal Register, December 12, 2000, 776980-77739), the Tennessee Army National Guard (TNARNG) requests your review of the attached submission.

Enclosed is the Final Draft of the revised Integrated Natural Resources Management Plan (INRMP) for the TNARNG Volunteer Training Site – Smyrna (VTS-S) in Rutherford County, Tennessee. This is an update and revision of the original INRMP, dated 2001, for this training site, with added information on forest management activities, wildland fire management, and invasive species control.

You reviewed an earlier draft of this document in October 2009. There have been no substantive changes since that draft, although the projects table in chapter four has been modified.

After review of this document, please advise if you believe the implementation of this plan has the potential to cause any significant impact on historic structures or archaeological resources. Your comments would be appreciated no later than 6 January 2012.

Correspondence should be addressed to Ms. Laura Lecher, TNARNG, JFHQ-TN-ENV, 3041 Sidco Drive, Nashville, TN 37204-1502; or phone Laura at (731)222-5321 or email at Laura.Lecher@tn.gov.

Sincerely,

Carson Chessor Environmental Program Manager Tennessee Military Department Agencies contacted regarding the final review of the draft INRMP for VTS-Smyrna:

USFWS Lee Barclay, Field Supervisor

US Fish and Wildlife Service, Cookeville Field Office

446 Neal Street

Cookeville, TN 38501

TWRA Ed Carter, Executive Director

Tennessee Wildlife Resources Agency

Ellington Agricultural Center

PO Box 41489

Nashville, TN 37204

SHPO E. Patrick McIntyre, Jr.

Tennessee Historical Commission

2941 Lebanon Road

Nashville, TN 37243-0442

USACE US Army Corps of Engineers

Nashville District PO Box 1070

Nashville, TN 37202-1070

US Army Corps of Engineers

Mobile District PO Box 2288

Mobile, AL 36628-0001

EPA US Environmental Protection Agency, Region 4

Sam Nunn Atlanta Federal Center

61 Forsyth Street, SW Atlanta, GA 30303

USFS US Forest Service, Southern Region

1720 Peachtree Road, NW

Atlanta, GA 30309

NRCS Michael Hart, Area Conservationist

Natural Resources Conservation Service 315 John R. Rice Boulevard, Suite 175

Murfreesboro, TN 37129

TDEC Barry Brawley

Nashville Field Office

TN Department of Environment and Conservation

711 R.S. Gass Blvd. Nashville, TN 37216

TN Department of Environment and Conservation

Resource Management Division

7th Floor, L&C Annex 401 Church Street Nashville, TN 37243

Paul E. Davis, Director

Division of Water Pollution Control

6th Floor, L&C Annex 401 Church Street Nashville, TN 37243

TDF Steven Scott, State Forester

TN Division of Forestry

PO Box 40627 Melrose Station

Nashville, TN 37204

Airport Lois Vallance, Airport Manager

Smyrna/Rutherford County Airport Authority

278 Doug Warpoole Rd. Smyrna, TN 37167

Smyrna water Greg Upham

Storm Water Management

Town of Smyrna

315 South Lowry Street Smyrna, TN 37167-3416

.......

Tribes:

Henryetta Ellis, THPO Absentee Shawnee Tribe of Oklahoma 2025 S. Gordon Cooper Shawnee, OK 74801 Bryant Celestine, Historic Preservation Officer Alabama-Coushatta Tribe of Texas 571 State Park Road 56 Livingston, Texas 77351

Augustine Asbury, 2nd Chief/Cultural Preservation Specialist Alabama-Quassarte Tribal Town PO Box 187 Wetumka, OK 74883

Honorable Chad Smith, Principal Chief Cherokee Nation 17675 S. Muskogee Tahlequah, OK 74465

Virginia Nail, Historic Preservation Officer Chickasaw Nation PO Box 1548 Ada, OK 74821

Terry Cole, THPO Choctaw Nation of Oklahoma PO Box 1210 Durant, OK 74702-1210

Leland Thompson, THPO Coushatta Tribe of Louisiana PO Box 818 Elton, TA 70532

Russell Townsend, THPO Eastern Band of Cherokee Indians PO Box 455 Cherokee, NC 28719

Ms. Robin DuShane, Cultural Preservation Director Eastern Shawnee Tribe of Oklahoma 12705 S. 705 Road Wyandotte, OK 74370

Ms. Dana Masters, THPO Jena Band of Choctaw PO Box 14 Jena, LA 71342 Mr. Marsey Harjo, THPO Kialegee Tribal Town PO Box 332 Wetumka, OK 74883

Ted Isham, THPO Muscogee (Creek) Nation PO Box 580 Ocmulgee, OK 74447

Robert Thrower, THPO Poarch Band of Creek Indians 5811 Jack Springs Road Atmore, AL 36502-5025

Jean Ann Lambert, THPO Quapaw Tribe of Oklahoma PO Box 765 Quapaw, OK 74363-0765

Natalie Deere, THPO Seminole Nation of Oklahoma PO Box 1498 Wewoka, OK 74884

Willard S. Steele, THPO Seminole Tribe of Florida 30290 Josie Billie Highway, PMB 1004 Clewiston, FL 33440

Charles Coleman, NAGPRA Representative Thopthlocco Tribal Town Rt. 1, Box 190-A Weleetka, OK 74880

Earl J. Barbry, Jr., THPO Tunica-Biloxi Tribe of Louisiana PO Box 1589 Marksville, LA 71351

Lisa C. LaRue, Acting THPO United Keetoowah Band of Cherokee Indians in Oklahoma 2450 S. Muskogee Ave. Tahlequah, OK 74464



MILITARY DEPARTMENT OF TENNESSEE Office of The Adjutant General Houston Barracks P.O. Box 41502 Nashville, Tennessee 37204-1502

26 October 2011

•	•	•	
•	•	•	
•	•	•	
•	•	•	

Dear Sir:

This letter is to notify you of the availability for review of the final draft of the revised Integrated Natural Resources Management Plan (INRMP) for the Tennessee Army National Guard (TNARNG) Volunteer Training Site – Smyrna (VTS-S) in Rutherford County, Tennessee. This document is an update and revision of the original 1001 INRMP for the training site, with added information on forest management activities, wildland fire management, and invasive species control.

The Volunteer Training Site – Smyrna is located next to the Smyrna/Rutherford County Regional Airport in Smyrna, about 22 miles southeast of Nashville, TN. The 858 acre site is devoted to the preparation of National Guardsmen for their military training, including maneuver, range operations, equipment use, and other combat readiness training.

The training site straddles Stewart Creek and a portion of J. Percy Priest Lake. Natural resources on the VTS-S include redcedar forest on the uplands, bottomland hardwood forest along the waterways, and areas of maintained grassland. There are no known federally listed threatened or endangered species on the training site. The INRMP describes the baseline conditions of natural resources on the VTS-S and describes management programs and guidance allowing for the successful completion of the military mission while providing for the conservation of natural resources, preservation of rare and unique resources, and long-term sustainability of the training site.

The final draft of the revised INRMP for VTS-S can be accessed at http://tnmilitary.org/Environmental.html. If you have problems downloading the document, a cd version can be mailed to you. A print copy of the document is also available for review at the Smyrna Public Library, 400 Enon Springs Road West, Smyrna, TN 37167.

Please provide written comments on this Final Draft no later than 6 January 2012. This document will also be going out for public review during this time in accordance with the Sikes Act.

Correspondence should be addressed to Ms. Laura Lecher, TNARNG, JFHQ-TN-ENV, 3041 Sidco Drive, Nashville, TN 37204-1502. If you have any questions, please contact me at (731)222-5321 or email at <u>Laura.Lecher@tn.gov</u>.

Sincerely,

Laura P. Lecher Natural Resources Manager Tennessee Military Department



MILITARY DEPARTMENT OF TENNESSEE Office of The Adjutant General Houston Barracks P.O. Box 41502 Nashville, Tennessee 37204-1502

26 October 2011

•••		
•••		
•••		
•••		
Dear Sir:		

This letter is to notify you of the availability for review of the final draft of the revised Integrated Natural Resources Management Plan (INRMP) for the Tennessee Army National Guard (TNARNG) Volunteer Training Site – Smyrna (VTS-S) in Rutherford County, Tennessee. This document is an update and revision of the original 1001 INRMP for the training site, with added information on forest management activities, wildland fire management, and invasive species control.

The Volunteer Training Site – Smyrna is located next to the Smyrna/Rutherford County Regional Airport in Smyrna, about 22 miles southeast of Nashville, TN. The 858 acre site is devoted to the preparation of National Guardsmen for their military training, including maneuver, range operations, equipment use, and other combat readiness training.

The training site straddles Stewart Creek and a portion of J. Percy Priest Lake. Natural resources on the VTS-S include redcedar forest on the uplands, bottomland hardwood forest along the waterways, and areas of maintained grassland. There are no known federally listed threatened or endangered species on the training site. The INRMP describes the baseline conditions of natural resources on the VTS-S and describes management programs and guidance allowing for the successful completion of the military mission while providing for the conservation of natural resources, preservation of rare and unique resources, and long-term sustainability of the training site.

The final draft of the revised INRMP for VTS-S can be accessed at http://tnmilitary.org/Environmental.html. If you have problems downloading the document, a cd version can be mailed to you.

Please provide written comments on this Final Draft no later than 6 January 2012. This document will also be going out for public review during this time in accordance with the Sikes Act.

Correspondence should be addressed to Ms. Laura Lecher, TNARNG, JFHQ-TN-ENV, 3041 Sidco Drive, Nashville, TN 37204-1502. If you have any questions, please contact me at (731)222-5321 or email at <u>Laura.Lecher@tn.gov</u>.

Sincerely,

Laura P. Lecher Natural Resources Manager Tennessee Military Department

APPENDIX D

Public Comment

Appendix D Public Comment

APPENDIX E

Annotated Summary of Key Legislation Related to Natural Resources Management

			1.		
Αı	nt	oen	ıdı	X	н.

This page intentionally left blank.

United States Code

Sikes Act, as amended;	Authorizes military installations to carry out programs for the
16 U.S.C. 670(a) et seq.	conservation and rehabilitation of natural resources. Requires preparation
	and implementation of Integrated Natural Resources Management Plans
	for all military installations in U.S. except those lacking significant
	natural resources.
National Environmental Policy Act of	Requires Federal agencies to utilize a systematic approach when assessing
1969 (NEPA), as amended;	environmental impacts of government activities. NEPA proposes an
P.L.91-190, 42 U.S.C. 4321 et seq.	interdisciplinary approach in a decision-making process designed to
	identify unacceptable or unnecessary impacts to the environment.
Leases: Non-excess Property of	Authorizes DoD to lease to commercial enterprises Federal land that is
Military Departments, 10 U.S.C.	not currently needed for Public use. Covers agricultural outleasing
2667, as amended	programs.
Federal Land Use Policy and	Requires management of public lands to protect the quality of scientific,
Management Act,	scenic, historical, ecological, environmental, and archaeological resources
43 U.S.C. 1701-1782	and values; as well as to preserve and protect certain lands in their natural
	condition for fish and wildlife habitat. This act also requires consideration
	of commodity production such as timbering.
Clean Air Act,	This Act, as amended, is known as the Clean Air Act of 1990. The
42 U.S.C. 7401-7671q,	amendments made in 1990 established the core of the clean air program.
July 14, 1955, as amended	The primary objective is to establish Federal standards for air pollutants.
July 11, 1933, as amenaea	It is designed to improve air quality in areas of the country which do not
	meet Federal standards and to prevent
	significant deterioration in areas where air quality exceeds those
	standards.
Federal Water Pollution Control Act	The Clean Water Act is a comprehensive statute aimed at restoring and
(Clean Water Act),	maintaining the chemical, physical, and biological integrity of the nation's
33 U.S.C. 1251-1387	
33 U.S.C. 1231-1367	waters. Primary authority for the implementation and enforcement rests
	with the U.S. Environmental Protection Agency
Mississen Divitarios Ast	(USEPA).
Migratory Bird Treaty Act 16 U.S.C. 703-712	The Migratory Bird Treaty Act implements various treaties and for the
10 U.S.C. 703-712	protection of migratory birds. Under the Act, taking, killing, or possessing
F 1 1C ' A (C1072	migratory birds is unlawful.
Endangered Species Act of 1973, as	Protects threatened, endangered, and candidate species of fish, wildlife,
amended;	and plants and their designated critical habitats. Under this law, no
P.L. 93-205, 16 U.S.C.1531 et seq.	Federal action is allowed to jeopardize the continued existence of an
	endangered or threatened species. The Endangered Species Act also
	requires consultation with the USFWS and the National Marine Fisheries
	Service and the preparation of a biological assessment when such species
M. C. LIE. C. D. C. C.	are present in an area that is affected by government activities.
National Historic Preservation Act;	Requires Federal agencies to take account of the effect of any federally
16 U.S.C. 470 et seq.	assisted undertaking or licensing on any district, site, building, structure,
	or object that is included in or eligible for inclusion in the National
	Register of Historic Places (NRHP). Provides for the nomination,
	identification (through listing on the National Register), and protection of
	historical and cultural properties of significance.
Federal Noxious Weed Act of 1974; 7	The Act provides for the control and management of non-indigenous
U.S.C. 2801-2814	weeds that injure or have the potential to injure the interests of agriculture
	and commerce, wildlife resources, or the public health.
Sale of certain interests in land; logs;	Authorizes sale of forest products and reimbursement of the costs of
10 U.S.C. 2665	management of forest resources.

Federal Insecticide, Fungicide, and	Controls pesticide distribution, sale, and use. Requires
Rodenticide Act, as amended	licensing/certification for commercial applications and for sales of
(FIFRA);	pesticides.
Archaeological and Historical	Provides for the preservation of historical and archaeological data which
Preservation Act of 1974; 16 U.S.C.	might otherwise be lost or destroyed as a result of alteration of the terrain
469 et seq.	caused by any Federal construction project or federally licensed activity
	or program.
Archaeological Resources Protection	Protects archeological resources and sites on public lands and Indian
Act of 1979; (16 U.S.C. 470 et seq.)	lands.
32 CFR 22 and 229	

Federal Public Laws and Executive Orders

National Defense Authorization Act of 1989,	Amends two acts and establishes volunteer and partnership programs for natural and cultural resources management on DoD lands.
Public Law (P.L.) 101-189; Volunteer Partnership Cost-Share Program	
Defense Appropriations Act of 1991, P.L. 101-511; Legacy Resource Management Program	Establishes a program for the stewardship of biological, geophysical, cultural, and historic resources on DoD lands.
Executive Order (EO) 11988, Floodplain Management	Provides direction regarding actions of Federal agencies in floodplains, and requires permits from state and Federal review agencies for any construction within a 100-year floodplain.
EO 11990, Protection of Wetlands	Requires Federal agencies to avoid undertaking or providing assistance for new construction located in wetlands unless there is no practicable alternative, and all practicable measures to minimize harm to wetlands has been implemented.
EO 11514, Protection and Enhancement of Environmental Quality	Federal agencies shall initiate measures needed to direct their policies, plans, and programs to meet national environmental goals. They shall monitor, evaluate, and control agency activities to protect and enhance the quality of the environment.
EO 11593, Protection and Enhancement of the Cultural Environment	All Federal agencies are required to locate, identify, and record all cultural and natural resources. Cultural resources include sites of archaeological, historical, or architectural significance. Natural resources include the presence of endangered species, critical habitat, and areas of special biological significance.
EO 11990, Protection of Wetlands	Each Agency shall take action to minimize the destruction, loss, or degradation of wetlands, and to preserve and enhance the natural and beneficial values of wetlands in carrying out the agency's responsibilities.
EO 11987, Exotic Organisms	Agencies shall restrict the introduction of exotic species into the natural ecosystems on lands and waters that they administer.
EO 12088, Federal Compliance With Pollution Control Standards.	This EO delegates responsibility to the head of each executive agency for ensuring that all necessary actions are taken for the prevention, control, and abatement of environmental pollution. This order gives the Environmental Protection Agency authority to conduct reviews and inspections to monitor Federal facility compliance with pollution control standards.
EO 12898, Environmental Justice	This EO requires certain Federal agencies, including the DoD, to the greatest extent practicable permitted by law, to make environmental justice part of their missions by identifying and addressing disproportionately high and adverse health or environmental effects on minority and low-income populations.

EO 13112, Exotic and Invasive	This EO strives to prevent the introduction of invasive species and provide	
Species	for their control and to minimize the economic, ecological, and human	
	health impacts that invasive species cause.	
EO 13045, Protection of Children	This EO makes it a high priority to identify and assess environmental	
from Environmental Health and	health and safety risks that may disproportionately affect children. It also	
Safety Risks	directs agencies to ensure that policies, programs, activities, and standards	
	address such risks if identified.	
EO 13007, Indian Sacred Sites	Directs protection of Indian sacred sites Federal lands and guarantees	
	access to and ceremonial use of Indian sacred sites on Federal lands by	
	Indian religious practioners.	
EO 13175, Consultation and	Establishes requirement of and process for Nation-to-Nation consultation	
Coordination with Indian Tribal	with Indian tribal governments with regards to the development of Federal	
Governments	policies that have tribal implications.	

DoD Policy, Directives and Instructions

DoD Directive 4700.4, Natural	Requires that the ARNG implement and maintain a balanced and	
Resources Management Program	integrated program for the management of natural resources.	
DoD Directive 4715.1,	Establishes policy for protecting, preserving, and (when required)	
Environmental Security	restoring and enhancing the quality of the environment. This directive also	
	ensures that environmental factors are integrated into DoD decision-	
	making processes that may impact the environment, and are given	
	appropriate consideration along with other relevant factors.	
DoD Annotated Policy on Indian	Establishes DoD American Indian and Alaska Native Policy for	
Tribes and Alaska Natives	interacting and working with federally recognized American Indian and	
	Alaska Native governments (hereinafter referred to as "tribes"). It defines:	
	protected tribal resources, tribal rights, and Indian lands.	
DoDI 4715.03, Environmental	Implements policy, assigns responsibility, and prescribes procedures under	
Conservation Program	DoD Directive 4715.1 for the integrated management of natural and	
	cultural resources on property under DoD control.	

Army Instructions and Directives

AR 200-1, Environmental Protection	As of 28 August 2007, this document supersedes all previous iterations of
and Enhancement	AR 200-1, AR 200-3, AR 200-4, and AR 200-5. Provides policies,
	standards and procedures for the following resource areas: NEPA,
	Natural Resources Management, Cultural Resources Management,
	Natural Resource Damage Assessment (NRDA), Real Property
	Acquisition, Outgrant and Disposal Transactions, Environmental
	Agreements, Environmental Compliance Assessments, Environmental
	Quality Control Committee (EQCC), Army Environmental Training
	Program, Installation/State Environmental Training Plans, ITAM, and
	Pest Management Program
AR 350-19, The Army Sustainable	Assigns responsibilities and provides policy and guidance for managing
Range Program (superceded AR 210-	and operating U.S. Army ranges and training lands to support their long-
21)	term viability and utility to meet the National defense mission.
HQDA INRMP Policy Memorandum	Provides guidance to ensure that natural resource conservation measures
(21 March 1997), Army Goals and	and Army activities on mission land are integrated and are consistent
Implementing Guidance for Natural	with Federal stewardship requirements.
Resources Planning Level Surveys	
(PLS) and Integrated Natural	
Resources Management Plan (INRMP)	

Tennessee State Code

Tennessee Water Quality Control Act	Establishes the Tennessee Water Quality Control Board to establish
of 1977; TCA 69-3-101 et seq.	standards for various uses of the waters of the state.
Tennessee Insecticide, Fungicide, and	Controls pesticide distribution, sale, and use in Tennessee.
Rodenticide Act; TCA 43-8-101 et seq.	
Tennessee Hazardous Substances Act;	Defines, establishes regulations for the handling of, and sets penalties for
TCA 68-131-101 et seq.	the mishandling of hazardous substances in the state of Tennessee.
Tennessee Air Quality Act; TCA 68-	Establishes an Air Pollution Control Board to create and maintain rules
201-202 et seq.	and regulations for the purpose of protecting Tennessee's air quality.
Tennessee Safe Drinking Water Act of	Defines the duties and responsibilities of the Tennessee Water Quality
1983; TCA 68-221-701 et seq.	Board and the Commissioner of the Tennessee Department of
	Environment and Conservation with regards to protection of the drinking
	water supply of the state of Tennessee. Also identifies prohibited acts and
	defines penalties and legal processes for prosecuting violations thereof.
Fish and Wildlife Regulations; TCS	Establishes rules and regulations for hunting, fishing, and protection of
70-4-101	wildlife.
Nongame Species Regulations; TCA	Gives the executive director of the Tennessee Wildlife Resources Agency
70-8-104	the responsibility for establishing regulations to protect non-game species.
Tennessee Archaeological Statutes;	Establishes a state Division of Archaeology and defines its role in research
TCA 11-6-101 et seq.	on and protection of archaeological features, sites, and artifacts in the state
	of Tennessee.

APPENDIX F

Animal and Plant Species found on VTS-Smyrna

This page intentionally left blank.

VERTEBRATE SPECIES

BIRDS

BIRDS			G
Onder Franklin	C N	C 4 : C' - NT	State
Order Family GAVIFORMES – loons and divers	Common Name	Scientific Name	Conservation Status
Gaviidae (loons and divers)		Cania imman	none
PODICIPEDIFORMES – GREBES	common loon	Gavia immer	none
Podicipedidae (grebes)	mind hilled amphe	Do dilumbua no dio one	الم السمسياء ا
DELICANIECDMEC	pied-billed grebe	Podilymbus podiceps	imperiled
PELICANIFORMES – Pholography des (commonants)			
Phalacrocoradae (cormorants)	double arested cormorant	Dhalaanaaanay aynitt	us imperiled
CICONIIFORMES – herons, storks, and allies	double-crested cormorant	r natacrocorax auriti	is imperned
Ardeidae (herons, bitterns, and egrets)			
Ardeidae (nerons, bitterns, and egrets)	grant agrat	Ardea alba	imporited
	great egret	Ardea herodias	imperiled
	great blue heron green heron	Butorides virescens	apparently secure
	e e e e e e e e e e e e e e e e e e e		apparently secure
ANSEDIFODMES duels good and amore	black-crowned night heron	nycucorax nycucora	x imperiled
ANSERIFORMES – ducks, geese, and swans			
Anatidae (ducks, geese, and swans)	wood duck	Aix sponsa	cacure
		Anas acuta	secure
	northern pintail northern shoveler	Anas acuia Anas clypeata	none
	green-winged teal	Anas crecca	none
	2		none
	blue-winged teal mallard	Anas discors	imperiled
		Anas platyrhyncos	secure
	gadwall	Anas strepera	none
	Canada goose bufflehead	Branta canadensis	secure
		Bucephala albeola Chen caerulescens	none
	snow goose		none
CHARADRIIFORMES - shorebirds	hooded merganser	Lophodytes cucullatu	as none
Charadriidae (plovers)	killdeer	Ch and drive we sife no.	15 5001170
Scolopacidae (sandpipers and phalaropes		Charadrius vociferoi	is secure
Scolopacidae (sandpipers and phalaropes	spotted sandpiper	Actitis macluria	imperiled
	western sandpiper	Calidris mauri	none
	pectoral sandpiper	Calidris melanotos	none
	least sandpiper	Calidris minutilla	none
	Wilson's snipe	Gallinago delicate	none
	hooded merganser	Lophodytes cucullatu	
	American woodcock	Scolopax minor	apparently secure
	lesser yellowlegs	Tringa flavipes	none
	greater yellowlegs	Tringa melanoleuca	none
	solitary sandpiper	Tringa solitaria	none
Laridae (gulls, terns, and skimmer)	somary samapiper	Tringa somaria	none
(Build) series and diminier)	ring-billed gull	Larus delawarensis	none
	Bonaparte's gull	Larus philidelphia	none
	Caspian tern	Sterna caspia	none
		z.za caspia	******
FALCONIFORMES - diurnal birds of prey			
Cathartidae (vultures)			
((/	turkey vulture	Cathartes aura	secure
	•		
Integrated Natural Resources Management Plan			F-3

Integrated Natural Resources Management Plan VTS-Smyrna

			State
Order Family	Common Name	Scientific Name	Conservation Status
FALCONIFORMES cont'd		_	
	black vulture	Coragyps atatus	apparently secure
Againitridge (howks kites engles and fo	loons)		
Accipitridae (hawks, kites, eagles, and fal	Cooper's hawk	Accipiter cooperii	vulnerable
	sharp-shinned hawk	Accipiter striatus	vulnerable
	red-tailed hawk	Buteo jamaicensis	secure
	red-shouldered hawk	Buteo lineatus	apparently secure
	broad-winged hawk	Buteo platypterus	apparently secure
	osprey	Pandion haliaetus	vulnerable
Falconidae (falcons)	American kestrel	Falco sparverius	secure
GALLIFORMES - chicken-like birds)		
Phasianidae (quails, pheasants, and turke	northern bobwhite	Colinus virginianus	imperiled
	wild turkey	Meleagris gallopavo	secure
GRUIFORMES – (coots, cranes, and rails)	wha tarkey	meieugris guitopuvo	secure
Rallidae (rails, gallinules, and coots)			
, ,	sora	Porzana carolina	critically imperiled
	American coot	Fulica Americana	imperiled
COLUMBIFORMES - doves and pigeons Columbidae (doves and pigeons)			
	rock pigeon	Columba livia	EXOTIC
	Eurasian collared dove	Streptopelia decaocto	o EXOTIC
	mourning dove	Zenaida macroura	secure
CUCULIFORMES - cuckoos and relatives			
Cuculidae (cuckoos, roadrunners, et al.)	yellow-billed cuckoo	Coccyzus americanus	apparently secure
STRIGIFORMIS - owls	yellow-billed cuckoo	Coccyzus americanus	apparently secure
Strigidae (owls)			
Strigrams (on 2)	great horned owl	Bubo virginianus	secure
	eastern screech owl	Otus asio	secure
	barred owl	Strix varia	secure
CAPRIMULGIFORMES – nightbirds			
Caprimulgidae (goatsuckers)	. 1.1. 1	Cl. 1.1	.1
A DODIEODMES humminghinds and quifts	common nighthawk	Chordeiles minor	apparently secure
APODIFORMES – hummingbirds and swifts Apodidae (swifts)			
ripouldue (Swites)	chimney swift	Chaetura pelagic	secure
Trochilidae (hummingbirds)	,		
	ruby-throated hummingbi	rd Archilochus colubr	is secure
CORACHFORMES - kingfishers and allies			
Alcedinidae (kingfishers)	1 1, 11' (' 1	G 1 1	
DICIEODMESdrawlesses	belted kingfisher	Ceryle alcyon	secure
PICIFORMES - woodpeckers Picidae (woodpeckers)			
reduce (woodpeckers)	northern flicker	Colaptes auratus	secure
	pileated woodpecker	Dryocopus pileatus	apparently secure
	red-bellied woodpecker	Melanerpes carolinu.	
	downy woodpecker	Picoides pubescens	secure
	hairy woodpecker	Picoides villosus	apparently secure
- 1 dd	yellow-bellied sapsucker	Sphyrapicus varius	critically imperiled
PASSERIFORMES – passerines			
Tyrannidae (tyrant flycatchers	eastern wood-pewee	Contopus virens	ÇAÇIITA
	castern wood-pewee	Comopus virens	secure
Integrated Natural Resources Management Plan VTS-Smyrna			F-4

	C N	C	State
Order Family	Common Name		Conservation Status
PASSERIFORMES cont'd	Acadian flycatcher great crested flycatcher	Emoidonax virescens Myiarchus cinerascen	secure
	eastern phoebe	Sayornis phoebe	s secure secure
	eastern kingbird	Tyrnnus tyrannus	secure
Hirundinidae (swallows)	custern kingona	1 yrinus tyranius	secure
in unamade (Swanows)	barn swallow	Hirundo rustica	secure
	purple martin	Progne subis	secure
	northern rough-winged swall		ipennis secure
	tree swallow	Tachycineta bicolor	apparently secure
Corvidae (crows and jays)			
	blue jay	Cyanocitta cristata	secure
	American crow	Corvus brachyrhynch	os secure
Paridae (titmice and chickadees)	~		
	Carolina chickadee	Parus carolinensis	secure
	Tufted titmouse	Parus bicolor	secure
Sittidae (mythotobae)			
Sittidae (nuthatches)	white-breasted nuthatch	Sitta carolinensis	secure
Certhiidae (treecrepers)	wille-dieasted numaten	Sina caronnensis	secure
Certificate (trecerepers)	brown creeper	Certhia Americana	imperiled
Troglodytidae (wrens)	orown creeper		imperiica
· g · · J · · · · · · · · · · · · ·	Carolina wren	Thyrothorus ludovicia	nus secure
	house wren	Troglodytes aedon	apparently secure
	winter wren	Troglodytes troglodyte	
Polioptilidae (gnatcatchers)			
	blue-grey gnatcatcher	Polioptila caerulea	secure
Reguliidae (kinglets)			
	ruby-crowned kinglet	Regulus calendula	none
	golden-crowned kinglet	Regulus satrapa	vulnerable
Turdidae (thrushes, robins, and wheatea	rs) hermit thrush	Cathamia auttatus	imporiled
	Swainson's thrush	Catharus guttatus Catharus ustulatus	imperiled none
	wood thrush	Hylocichla mustelina	apparently secure
	eastern bluebird	Sialia sialis	secure
	American robin	Turdus migratorius	secure
Mimidae (mockingbirds and thrashers)			
(.	grey catbird	Dumetella carolinensi	is apparently secure
	northern mockingbird	Mimus polyglottos	secure
	brown thrasher	Toxostoma rufum	secure
Bombycillidae (waxwings)			
	cedar waxwing	Bombycilla cedrorum	apparently secure
Sturnidae (starlings and mynas)			
	European starling	Sturnus vulgaris	EXOTIC
Vireonidae (vireos)	11 4 4 1 1	T 7	.1
	yellow-throated vireo	Vireo flavifrons	apparently secure
	white-eyed vireo	Vireo griseus	apparently secure
	Philadelphia vireo red-eyed vireo	Vireo philadelphicus Vireo olivaceus	none
Emberizidae (warblers, sparrows, et al.)	rea-cyca viito	vireo onvaceus	secure
Subfamily Parulinae (wood-warblers)			
Subtaining 1 at unitiae (wood-wat blets)	cerulean warbler	Dendroica cerulean	vulnerable
	yellow-rumped warbler	Dendroica coronate	none
	prairie warbler	Dendroica discolor	vulnerable
	yellow-throated warbler	Dendroica dominica	apparently secure
Integrated Natural Resources Management Plan	•		F-5
THICE FAIGU TVALUFAL INCOUNCES IVIANAGEMENT PIAN			1)

don Family	Common Nama	Scientific Name Ca-	State
der Family SSERIFORMES cont'd	Common Name magnolia warbler		nservation Status ritically imperiled
ASSERT ORMES COIL U	palm warbler	Denaroica magnotia C Dendroica palmarum	• •
	chestnut-sided warbler	-	none
	yellow warbler	Dendroica petechia	apparently secure
	•	•	secure
	pine warbler	Dendroica pinus Dendroica striata	secure
	blackpoll warbler		none
	Cape May warbler	Dendroica tigrina	none
	black-throated green	Dendroica virens	secure
	common yellowthroat	Geothlypis trichas	secure
	yellow-breasted chat	Icteria virens	secure
	black and white warbler	Mniotilta varia	apparently secure
	Kentucky warbler	Oporonis formosus	apparently secure
	northern parula	Parula Americana	secure
	prothonotary warbler		apparently secure
	oven bird	-	apparently secure
	Louisiana waterthrush	Seiurus motacilla	secure
	northern waterthrush	Seiurus noveboracensis	none
	American redstart	Setophaga ruticilla	apparently secur
	orange-crowned warbler	Vermivora celata	none
	Tennessee warbler	Vermivora peregrine	none
	Nashville warbler	Vermivora ruficapilla	none
	Canada warbler	Wilsonia canadensis	vulnerable
	hooded warbler	Wilsonia citrine	apparently secur
Subfamily Thraupinae (tanagers)	1	D: 1:	
	scarlet tanager	Piranga olivacea	secure
	summer tanager	Piranga rubra	apparently secure
Subfamily Cardinalidae (cardinals, gr			
	northern cardinal	Cardinalis cardinalis	secure
	blue grosbeak	Guiraca caerlea	apparently secur
	indigo bunting	Passerina cyanea	secure
	rose-breasted grosbeak	Pheucticus ludovicianus	apparently secur
Subfamily Emberizinae (towhees, spa	, ,		
	dark-eyed junco	Junco hyemalis	secure
	song sparrow	Melospiza melodia	apparently secure
	fox sparrow	Passerella iliaca	none
	eastern towhee	Papilo erythrophthalmus	secure
	chipping sparrow	Spizella passerine	secure
	field sparrow	Spizella pusilla	apparently secur
	white-throated sparrow	Zonotrichia albicollis	none
Subfamily Icteridae (blackbirds)			
	red-winged blackbird	Agelaius phoeniceus	secure
	orchard oriole	Icterus spurious	apparently secur
	brown-headed cowbird	Molothrus ater	secure
	common grackle	Quiscalus quiscula	secure
	eastern meadowlark	Sturnella magna	secure
T			
Fringillidae (cardueline finches)		~	
Fringillidae (cardueline finches)	American goldfinch	Carduelis tristis	secure
Fringillidae (cardueline finches)	American goldfinch house finch	Carduelis tristis Carpodacus mexicanus	secure EXOTIC
Passeridae (old world sparrows)			

MAMMALS

Order	Family	Common Name	Scientific Name
DIDEL	PIMORPHIA – American marsupials Didelphidae (opossums)	Virginia opossum	Didelphis virginianus
SORIC	OMORPHIA – insectivores Soricidae (shrews)	short-tailed shrew	Blarina brevicauda
	Talipidae (desmans, moles, and relatives)	eastern mole	Scalopus aquaticus
CHIRO	PTERA – bats Vespertilionidae (evening and vesper bats	s) red bat eastern pipistrelle	Lasiurus borealis Pipistrellus subflavus
LAGO	MORPHA - hares, pikas, and rabbits Leporidae (hares and rabbits)	eastern cottontail	Sylvilagus floridanus
RODE	NTIA – rodents Cricetidae (new world rats and mice)	prairie vole common pine vole white-footed mouse hispid cotton rat	Microtus ochrogaster Microtus pinetorum Peromyscus leucopus Sigmodon hispidus
	Dipodidae (jerboas and jumping mice)	meadow jumping mouse	Zapus hudsonius
	Sciuridae (squirrels)	groundhog eastern grey squirrel fox squirrel	Marmota monax Scurius carolensis Scurius niger
CARNI	VORA – carnivores Canidae (dogs)	domestic dog coyote grey fox	Canis familiaris Canis latrans Urocyon cinereoargenteus
	Felidae (cats)	domestic cat	Felis domesticus
	Mephitidae (skunks and stink badgers)	striped skunk	Mephitis mephitis
	Procyonidae (raccoons and allies)	raccoon	Procyon lotor
	Mustelidae (weasels and allies)	mink	Mustela vison
ARTID	ACYTYLA - even-toed ungulates Cervidae (deer)	white-tailed deer	Odocoileus virginianus

FISH

Order	Family	Common Name	Scientific Name
CYPRIN	ODONTIFORMES		
	Poeciliidae (livebearers and topming	nows)	
	· ·	mosquito fish	Gambusia affinis
	Fundulidae (topminnows)		
		blackstripe topminnow	Fundulus notatus
CLUPLI	EIFORMES		
	Clupeidae (herrings and shads)		
		gizzard shad	Dorosoma cepedianum
		threadfin shad	Dorosoma pentenense
CYPRIN	VIFORMES		
	Cyprinidae (minnows)		
		stoneroller	Campostoma anomalum
		steelcolor shiner	Cyprinella whipplei
		common carp	Cyprinus carpio
		golden shiner	Notemigonus crysoleucas
		spotfin shiner	Notropis spilopterus
		bluntnose minnow	Pimephales notatus
	Catostomidae (suckers)		
		spotted sucker	Minytrema melanops
		golden redhorse	Moxostoma erythrurum
SILURII	FORMES		
	Ictaluridae (North American freshw	•	
		channel catfish	Ictalurus punctatus
		flathead catfish	Pylodictis olivaris
ANTHE	RINIFORMES		
	Anterinidae (silversides)		
		brook silverside	Labidesthes sicculus
PERCIF	ORMES		
	Centrarchidae (sunfishes)		
		rock bass	Ambloplites repestris
		redbreast sunfish	Lepomis auritus
		green sunfish	Lepomis cyanellus
		warmouth	Lepomis gulosus
		bluegill	Lepomis macrochirus
		longear sunfish	Lepomis megalotis
		redear sunfish	Lepomis microlophus
		largemouth bass	Micropterus salmoides
		white crappie	Pomoxis annularis
	Moronidae		
		white bass	Morone chrysops
	Percidae (perches)		
		fantail darter	Etheostoma flabellare
		logperch	Percina carprodes
		walleye	Stizostedion vitreum
	Sciaenidae (drums)		
		freshwater drum	Aplodinotus grunniens

AQUATIC INVERTEBRATES

Phylum	Class	Order	Family	Species
ANNELIDA (se		orms)	*	
	Clitellata			
	Subclass (Oligochaeta (ea	arthworms, night crawlers, and relatives)	
			Enchytraeidae	undetermined sp.
		Haplotaxida		_
			Naididae	Dero sp.
			77. 1 * 60 * 1	Nais sp.
			Tubificidae w.h.c.	undetermined sp.
		Dhamahahahala	Tubificidae w.o.h.c.	undetermined sp.
		Rhynchobde	maa Glossiphoniidae	Halahdalla sp
			Giossiphonnuae	Helobdella sp. Helobdella staginalis
CNIDARIA (cn	idarians)			Helobaella slaginalis
CIIDARIA (CI	Hydrozoa			
	11 y 41 0204	Hydroida (m	nedusae)	
		11, 41 0144 (11	Hydridae	Hydra sp.
				7
ARTHROPOD	A (crustacea	ans, insects, sp	iders, and relatives)	
	Crustacea	e		
		Cladocera (v	vater fleas)	
			Sididae	Sida crystalline
	Subclass (Ostracoda		undetermined spp.
	-			
	Insecta	C-1	1 41)	
		Coleoptera (undataminad an
			Dytiscidae Elmidae	undetermined sp.
			Elilidae	Ancyronyx sp. Dubiraphia sp.
				Stenelmis sp.
			Haliplidae	Peltodytes sp.
			Scirtidae	Scirtes sp.
		Diptera (true		or.
		• `	Ceratopogonidae	Alluaudonyia sp.
				Bezzia/Palpomyia gp.
				Sphaeromias sp.
			Chaoboridae	Chaoborus punctipennis
			Chironomidae	Ablabesmyia mallochi
				Chironomus sp.
				Cladopelma sp.
				Cladotanytarsus sp.
				Cryptochironomus fulvus
				Dicrotendipes lucifer
				Glyptotendtpes sp. Polypedilum halterale
				Procladius bellus
				Tanytarsus sp.
			Ephydridae	undetermined sp.
			Tipulidae	undetermined sp.
		Ephemeropt	era (mayflies)	
			Baetidae	undetermined spp.
			Caenidae	Caenis sp.
			Ephemeridae	Hexagenia limbata

Phylum	Class	Order	Family	Species
ARTHROPOL				
	Insecta	Heminters	(true bugs)	
		Hemptera	Corixidae	undetermined sp.
		Odonata (dragonflies and damselflies)	andetermined sp.
			Coenagrionidae	Enallagma sp.
			Corduliidae	Epitheca sp.
		Trichopter	ra (caddisflies)	-
			Hydropsychidae	Cheumatopsyche sp.
			Hydroptilidae	<i>Hydroptila</i> sp. <i>Orthotrichia</i> sp.
			Leptoceridae	undetermined sp.
			Polycentropodidae	Cyrnellus fraternus
	Malacos			
		Amphipod	a (amphipods)	_
			Cragonyctidae	Cragonyx sp.
			Gammaridae	Gammarus sp.
			Hyalallediae	Hyella azteca
		Isopoda (p	illbugs and sowbugs) Asellidae	7.
1.011.110.01			Ascinuae	Lirceus sp.
MOLLUSCA		(bivalves and	clams)	
		Veneroida		
			Corbiculidae	Cobicula flaminea
			Pisidiidae	Pisidium sp.
	Gastrop	oda (slugs and	l snails)	
		Basommat		
			Ancylidae	Ferrissia rivularis
			Lymnaeidae	Pseudosuccinea sp.
			Physidae	Physa sp.
			Planorbidae	Helisoma sp.
		Neotaeniog		
			Pleuroceridae	Goniobasis sp.
PLATYHELM	,	· ·		
	Turbella	ria (planariar Tricladida		
		manua	Planariidae	undetermined sp.

VASCULAR PLANTS

Family	Scientific Name	Common Name
Acanthaceae	Justicia americana	American water willow
Aceraceae	Acer negundo	boxelder
	Acer rubrum	red maple
	Acer saccharinum	silver maple
	Acer saccharum	sugar maple
Agavaceae	Yucca flaccida	weak-leaf yucca
Anacardiaceae	Rhus copallinum	winged sumac
	Rhus glabra	smooth sumac
	Toxicodendron radicans	eastern poison ivy
Apiaceae	Angelica venenosa	hairy angelica
•	Chaerophyllum tainturieri	southern chervil
	Daucus carota **	Queen Anne's lace
	Sanicula canadensis var. canadensis	Canada-sanicle
	Thaspium trifoliatum var. aureum	smooth meadow-parsnip
	Zizia aurea	golden Alexanders
Apocynaceae	Amsonia tabernaemontana	eastern bluestar
	Apocynum cannabinum	indian hemp
	Vinca minor **	lesser periwinkle
Araceae	Arisaema dracontium	green dragon
	Arisaema triphyllum	Jack in the pulpit
	Peltandra virginica	green arrow arum
Aristolochiaceae	Aristolochia serpentaria	Virginia snakeroot
Asclepiadaceae	Asclepias tuberosa ssp. tuberosa	butterfly weed
	Asclepias variegata	redring milkweed
Aspleniaceae	Asplenium platyneuron	ebony-spleenwort
	Woodsia obtusa	blunt-lobed woodsia
Asteraceae	Ageratina altissima	white snakeroot
	Ambrosia artemisiifolia var. elatior	common ragweed
	Ambrosia psilostachya	Cuman ragweed
	Antennaria neglecta	field pussytoes
	Antennaria plantaginifolia	woman's tobacco
	Bidens coronata	crowned beggars ticks
	Cirsium arvense **	Canada thistle
	Conyza canadensis	horseweed
	Coreopsis major	greater tickseed
	Coreopsis tinctoria	plains tickseed
	Erigeron annuus	eastern daisy fleabane
	Erigeron philadelphicus	Philadelphia daisy
	Erigeron strigosus	rough fleabane
	Hieracium venosum	rattlesnake weed
	Lactuca biennis	tall blue lettuce
	Leucanthemum vulgare **	oxeye daisy
	Packera aurea	golden ragwort
	Packera glabella	cressleaf groundsel
	Rudbeckia hirta	black-eyed Susan
	Rudbeckia triloba	browneyed Susan

Family	Scientific Name	Common Name
Asteraceae cont'd		
	Sericocarpus linifolius	narrowleaf whitetop aster
	Silphium spp.	rosinweed
	Smallanthus uvedalius	hairy leafcup
	Solidago altissima	late goldenrod
	Solidago canadensis var. hargeri	common goldenrod
	Tragopogon lamottei *	Jack-go-to-bed-at-noon
	Verbesina alternifolia	wingstem
	Vernonia gigantea	tall ironweed
Balsaminaceae	Impatiens capensis	spotted touch-me-not
	Impatiens pallida	pale touch-me-not
Berberidaceae	Podophyllum peltatum	mayapple
	Berberis thunbergii *	Japanese barberry
Bignoniaceae	Bignonia capreolata	crossvine
	Campsis radicans	trumpet creeper
	Catalpa speciosa	northern catalpa
Boraginaceae	Buglossoides arvensis *	corn gromwell
	Myosotis verna	spring forget-me-not
Brassicaceae	Barbarea vulgaris *	winter cress
	Capsella bursa-pastoris *	shepherd's purse
	Nasturtium officinale *	watercress
Cactaceae	Opuntia humifusa	prickly-pear cactus
Campanulaceae	Lobelia cardinalis	cardinal flower
_	Lobelia puberula	downy lobelia
	Triodanis perfoliata	clasping-leaf Venus' looking-glass
Cannabaceae	Humulus lupulus *	common hop
Caprifoliaceae	Lonicera japonica **	Japanese honeysuckle
•	Sambucus canadensis	common elderberry
	Symphoricarpos orbiculatus	coralberry
	Viburnum prunifolium	smooth blackhaw
Caryophyllaceae	Cerastium nutans var. nutans	nodding chickweed
	Dianthus armeria *	Deptford pink
	Silene virginica	fire pink
Chenopodiaceae	Chenopodium album *	lamb's quarters
Clusiaceae	Hypericum prolificum	shrubby St. Johnswort
	Hypericum punctatum	spotted St. Johnswort
Commelinaceae	Commelina communis *	Asiatic dayflower
	Commelina virginica	Virginia dayflower
Cornaceae	Cornus amomum	silky dogwood
	Cornus drummondii	rough-leaved dogwood
	Cornus florida	flowering dogwood
	Nyssa sylvatica	black tupelo
Crassulaceae	Sedum pulchellum	widow's-cross
Cupressaceae	Juniperus virginiana	eastern red cedar
-	Taxodium distichum	bald cypress
Cuscutaceae	Cuscuta compacta	compact dodder
	Cuscuta gronovii	scaldweed
Cyperaceae	Carex annectens	yellow-fruit sedge
• •	Carex cephalophora	oval-leaf sedge
		Č

Carex communis Carex flaccosperma Carex flaces floor a var. laxiflora Carex laxiflora Carex laxiflora Carex laxiflora Carex laxiflora Sallow sedge Carex laxiflora Carex flaces Carex constrain Carex floor floor Carex floor floo	Family	Scientific Name	Common Name
Carex frankii Frank's sedge Carex frankii Frank's sedge Carex frankii Frank's sedge Carex frankii Frank's sedge Carex layalifora broad looseflower sedge Carex layalifora sallow sedge Carex layalifora Frank's sedge Carex layalifora sallow sedge Carex layalifora pennsylvania sedge Carex pennsylvania pennsylvania sedge Carex retroflexa reflexed sedge Carex rosea rosy sedge Carex soparia broom sedge Carex sipada var. stipada owlfriit sedge Carex sipada var. stipada owlfriit sedge Carex tribuloides blunt broom sedge Carex sipada var. stipada fox sedge Eleocharis spp. spike rush Scirpus salvovirens dark-green bulrush Scirpus coperinus cottongrass bulrush Scirpus coperinus Scirpus coperinus Scirpus coperinus Scirpus coperinus Scirpus polyphyllus leafy bulrush Dioscoreaceae Diosparas fullonum ** Fuller's teasel Dryopteridaceae Diosparas stillonum ** Fuller's teasel Dryopteridaceae Diospyros virginiana common persimmon Elacagnaceae Elacagnus pungens ** thorny olive Elacagnus continua sumensi sedge Fabaceae Albicia julibrissin ** autumn olive Equisetaceae Equisetum hyemale scouringrush horsetail Euphorbiaeeae Equisetum hyemale scouringrush horsetail Euphorbiaeeae Equisetum hyemale scouringrush horsetail Euphorbiaeeae Equisetum hyemale scouringrush horsetail Elacagnus umbellata ** autumn olive Equisetaceae Albicia julibrissin ** mimosa Amphicarpaeae bracteata Cercis canadensis Chamaecrista fasciculata Desmodium nundiflorum Desmodium paniculatum Desmodium romalfolitim Redere a select bush-clover Lespedeza violaceae violacea Lespedeza procumbens Lespedeza violaceae violacea Sylosamhes biflora sledened ticktrefoil honeylocust Lespedeza procumbens Lespedeza violaceae violaceae violacea violace bush-clover sedened ticktrefoil honeylocust Lespedeza procumbens Lespedeza procumbens Lespedeza procumbens Lespedeza v	Cyperaceae cont'd		
Carex frankii Granks sedge Carex laziflora var. laxiflora broad looseflower sedge hop sedge Carex laziflora var. laxiflora Carex laziflora Sallow sedge Carex pennsylvanica Pennsylvania sedge reflexed sedge Carex rosea Carex rosea Carex stopata var. stipata Carex stipata var. stipata Carex tibuloides Carex ribuloides Carex ribuloides Carex ribuloides Carex ribuloides Carex vibinoidea Eleocharis spp. Scirpus arrovirens Scirpus cyperinus Scirpus cyperinus Scirpus spolyphylus Leafy bulrush Scirpus polyphylus Leafy bulrush Dioscoreaceae Dioscorea villosa Dipsacaceae Dipsacaceae Dipsacaceae Diospros virginiana Diospros virginiana Common persimmon Elacagnaceae Elacagnus pungens ** Elacagnus umbellata ** El		Carex communis	fibrousroot sedge
Carex grayi Carex laxiflora var. laxiflora Carex layulina bop sedge Carex lupulina Carex pennsylvanica Carex retroflexa Carex retroflexa Carex retroflexa Carex retroflexa Carex retroflexa Carex rosea Carex rosea Carex rosea Carex scaparia Carex sipata var. stipata Carex ribuloides Carex vulpinoidea Carex vulpinoidea Carex vulpinoidea Eleocharis spp. Scirpus arrovirens Scirpus cyperinus S		Carex flaccosperma	thin-fruit sedge
Carex laxiflora var. laxiflora Carex lupulina Carex lupulina Carex perioflexa Carex perioflexa Carex perioflexa Carex retroflexa Carex rosea Carex sipata var. stipata Carex vitylinoidea Carex vitylinoidea Eleocharis spp. Scirpus arrovirens Scirpus ophyhyllus Scirpus ophyhyllus Dioscoreaceae Dipsacaceae Dipsacaceae Dipsyros virginiana Elaeagnaceae Eleoganus umbellata ** Equisetaceae Elaeagnus pumpens ** Elaeagnus corollata Elaphorbiaceae Euphorbiaceae Euphorbia		Carex frankii	Frank's sedge
Carex lurida Carex lurida Carex pennsylvanica Pennsylvania sedge Carex retroflexa Carex rosea Carex rosea Carex rosea Carex scoparia Carex stipata var. stipata Carex tribuloides Carex vulpinoidea Carex vulpinoidea Eleocharis spp. Scirpus arrovirens Caripus cyperinus Scirpus cyperin		Carex grayi	Gray's sedge
Carex lurida Carex pensylvanica Carex persoflexa Carex retroflexa Carex scoparia Carex scoparia Carex stipata var. stipata Carex stipata var. stipata Carex tulpinoidea Eleocharis spp. Scirpus cyperinus Scirpus polyphyllus Dioscoreaceae Dioscorea villosa Dipsacaceae Dipsacaceae Dipsystechum acrostichoides Eleacgnus pungens ** Elaeagnus pungens ** Elaeagnus pungens ** Elaeagnus pungens ** Equisetaceae Elaeagnus umbellata ** Equisetaceae Elphorbiaceae Ephorbiaceae Ephorbi		Carex laxiflora var. laxiflora	broad looseflower sedge
Carex pennsylvanica Pennsylvania sedge reflexed sedge reflexed sedge reflexed sedge reflexed sedge reflexed sedge reflexed sedge rosy sedge Carex rosparia broom sedge downward ownfruit sedge blunt broom sedge downward ownfruit sedge blunt broom sedge downward ownfruit sed		Carex lupulina	hop sedge
Carex rosea rosy sedge Carex scoparia broom sedge Carex stipata var. stipata owlfruit sedge Carex tribuloides blunt broom sedge Carex tribuloides blunt broom sedge Carex tribuloides fox sedge Eleocharis spp. spike rush Scirpus arrovirens dark-green bulrush Scirpus polyphyllus leafy bulrush Scirpus polyphyllus leafy bulrush Scirpus polyphyllus leafy bulrush Scirpus polyphyllus leafy bulrush Dioscoreaceae Dioscorea villosa wild yam Dipsacaceae Dipsacus fullonum ** Fuller's teasel Dryopteridaceae Diospyros virginiana common persimmon Elaeagnaceae Elaeagnus undellata ** autumn olive Elaeagnus undellata ** autumn olive Elaeagnus undellata ** autumn olive Elaeagnus pungens ** mimosa Anaphicarpaea bracetata American hogpeanut Cercis canadensis eastern redbud Desmodium paniculatum paniceledlead ticktrefoil Desmodium nudiflorum naked-flower ticktrefoil Desmodium paniculatum paniceledlead ticktrefoil Desmodium paniculatum positeledlead ticktrefoil Desmodium paniculatum slences violet bush-clover Lespedeza virginica slender bush-clover Lespedeza virginica slender bush-clover Lespedeza virginica slender bush-clover Lespedeza virginica slender bush-clover Medicago sp. * alfalfa Melilotus officinalis ** yellow sweet-clover Medicago sp. * white clover Trifolium dubium * suckling clover		Carex lurida	sallow sedge
Carex rosea Carex stoparia Carex stipata var. stipata Carex tribuloides Carex tribuloides Carex tribuloides Eleocharis spp. Scirpus atrovirens Scirpus cyperinus Scirpus cyperinus Scirpus otyperinus Sensitive fern Fuller's teasel Sensitive fern Ochristmas fern Common persimmon Indirective fern Indoors otyperinum Indirective fern Indirective f		Carex pennsylvanica	Pennsylvania sedge
Carex sipata var. stipata owlfruit sedge Carex vibipata var. stipata owlfruit sedge Carex vulpinoidea fox sedge Eleocharis spp. spike rush Scirpus cryperinus cottongrass bulrush Scirpus cryperinus Scirpus cryperinus Scirpus cryperinus Scirpus polyphyllus leafy bulrush Dioscoreaceae Dipsacus fullonum ** Fuller's teasel Dryopteridaceae Dioscorea villosa wild yam Dipsacaceae Dipsacus fullonum ** Fuller's teasel Dryopteridaceae Diosypros virginiana common persimmon Elacagnaceae Elacagnus pungens ** thorny olive Equisetaceae Elacagnus pungens ** thorny olive Equisetaceae Equisetum hyemale scouringrush horsetail Euphorbiaceae Euphorbia corollata flowering spurge Fabaceae Albizia julibrissin ** mimosa Amphicarpaea bracteata American hogpeanut Cercis canadensis eastern redbud Cercis canadensis persandus illinoensis prairie bundleflower Desmodium nadiflorum paniculdutum panicledlead ticktrefoil Desmodium roundifolium prostrate ticktrefoil Desmodium solicacea violet bush-clover, sericea lespedeza trailing bush-clover Lespedeza violacea violet bush-clover Lespedeza violacea violet bush-clover Lespedeza virginica slender bush-clover Medicago sp. * alfalfa Melitous officinalis ** yellow sweet-clover Robinia pseudoacacia black locust Stylosanthes biflora sidebeak pencilflower Trifolium dubium * suckling clover Trifolium dubium * suckling clover Vicia sativa ssp. nigra * garden vetch Northern white oak		Carex retroflexa	reflexed sedge
Carex stipata var. stipata Carex ribiloides Carex vulpinoidea Eleocharis spp. Scirpus grovirens Scirpus cyperinus Scirpus cyperinus Scirpus polyphyllus Dioscoreaceae Dioscorea villosa Dipsacaceae Diosprove virginian Ebenaceae Eleacagnus pungens ** Eleacagnus umbellata ** Equisetaceae Equisetum hyemale Equiporbiaceae Euphorbiaceae Euphorbiaceae Euphorbiaceae Eaphorbiacoreateata Amphicarpaea bracteata Cercis canadensis Chamaecrista fasciculata Desmodium natiflorum Desmodium natiglorum Desmodium paniculatum Desmodium rotundifolium Gleditisa triacanthos Lespedeza violacea Lespedeza violacea Lespedeza violacea Lespedeza virginica Medicago sp. * Melilotus officinalis ** Neliotus offi		Carex rosea	rosy sedge
Carex tribuloides Carex vulpinoidea Eleocharis spp. Scirpus atrovirens Scirpus cyperinus Scirpus cyperinus Scirpus polyphyllus Leafy bulrush Dioscoreaceae Dioscorea villosa Dipsacaceae Dipsacaceae Dipsacus fullomum ** Polystichum acrostichoides Elaeagnaceae Elaeagnus pungens ** Elaeagnaceae Elaeagnus pungens ** Elaeagnaceae Elaeagnus pundens ** Elaeagnus pundens ** Elaeagnaceae Elaeagnus pundens ** Elaeagnus pundens ** Elaeagnus pundens ** Equisetaceae Elauforbiaceae Elaphorbia corollata Euphorbiaceae Elaphorbia carollata Euphorbiaceae Enphorbia corollata Enphorbiaceae Enphorbia corollata Desmodium nudiflorum Enpandium panicledlead ticktrefoil Desmodium rotundifolium Elaeagnus pundendens Enpedeza cuneata ** Elexpedeza protumbens Enpedeza violacea Enpedeza violacea Euphorbiaceae Enphorbiaceae Enphorbiace		Carex scoparia	broom sedge
Carex tribuloides Carex vulpinoidea Eleocharis spp. Scirpus atrovirens Scirpus cyperinus Scirpus cyperinus Scirpus polyphyllus Leafy bulrush Dioscoreaceae Dioscorea villosa Dipsacaceae Dipsacaceae Dipsacus fullomum ** Polystichum acrostichoides Elaeagnaceae Elaeagnus pungens ** Elaeagnaceae Elaeagnus pungens ** Elaeagnaceae Elaeagnus pundens ** Elaeagnus pundens ** Elaeagnaceae Elaeagnus pundens ** Elaeagnus pundens ** Elaeagnus pundens ** Equisetaceae Elauforbiaceae Elaphorbia corollata Euphorbiaceae Elaphorbia carollata Euphorbiaceae Enphorbia corollata Enphorbiaceae Enphorbia corollata Desmodium nudiflorum Enpandium panicledlead ticktrefoil Desmodium rotundifolium Elaeagnus pundendens Enpedeza cuneata ** Elexpedeza protumbens Enpedeza violacea Enpedeza violacea Euphorbiaceae Enphorbiaceae Enphorbiace		_	_
Eleocharis spp. Spike rush Scirpus atrovirens dark-green bulrush Scirpus cyperinus cottongrass bulrush Scirpus polyphyllus leafy bulrush			_
Eleocharis spp. Spike rush Scirpus atrovirens dark-green bulrush Scirpus cyperinus cottongrass bulrush Scirpus polyphyllus leafy bulrush		Carex vulpinoidea	fox sedge
Scirpus atrovirens Scirpus cyperinus Cottongrass bulrush		_	spike rush
Scirpus cyperinus Early bulrush Early bulrush		* *	
Dioscoreaceae Dioscorea villosa wild yam Dipsacaceae Dipsacus fullonum ** Fuller's teasel Dryopteridaceae Onoclea sensibilis sensitive fern Ebenaceae Diospyros virginiana common persimmon Elaeagnaceae Elaeagnus umbellata ** autumn olive Equisetaceae Equisetum hyemale scouringrush horsetail Euphorbiaceae Euphorbia corollata flowering spurge Fabaceae Amphicarpaea bracteata American hogpeanut Cercis canadensis eastern redbud Desmodium nudiflorum paritide pea Desmodium rotundifolium prostate ticktrefoil Desmodium rotundifolium prostate ticktrefoil Desmodium rotundifolium prostate ticktrefoil Desmodium trotundifolium selected violet bush-clover Lespedeza virginica slender bush-clover Lespedeza virginica slender bush-clover Medicago sp. * alfalfa Melilotus officinalis ** yellow sweet-clover Medicago sp. * white clover Trifolium repens * white clover Vicia sativa ssp. nigra * garden vetch Fagaceae Quereus alba		_	_
Dioscoreaceae Dioscorea villosa wild yam Dipsacaceaea Dipsacus fullonum ** Fuller's teasel Dryopteridaceae Onoclea sensibilis sensitive fern Polystichum acrostichoides Christmas fern Ebenaceae Diospyros virginiana common persimmon Elaeagnaceae Elaeagnus pungens ** thorny olive Equisetaceae Equisetum hyemale scouringrush horsetail Euphorbiaceae Euphorbia corollata flowering spurge Fabaceae Albizia julibrissin ** mimosa Amphicarpaea bracteata American hogpeanut Cercis canadensis eastern redbud Cercis canadensis paritidge pea Desmanthus illinoensis prairie bundleflower Desmodium nudiflorum naked-flower ticktrefoil Desmodium paniculatum panicledlead ticktrefoil Gleditsia triacanthos honeylocust Lespedeza cumeata ** Chinese bush-clover Lespedeza virginica slender bush-clover Medicago sp. * alfalfa Melilotus officinalis ** yellow sweet-clover Medicago sp. * alfalfa Melilotus officinalis ** yellow sweet-clover Robinia pseudoacacia Stylosanthes biflora sidebeak pencilflower Trifolium repens * white clover Vicia sativa ssp. nigra * white clover Vicia sativa ssp. nigra * white clover Vicia sativa ssp. nigra * garden vetch northern white oak			_
Dipsacaceae Dipsacus fullonum ** Fuller's teasel Dryopteridaceae Onoclea sensibilis sensitive fern Polystichum acrostichoides Christmas fern Common persimmon Common olive Autumn olive Autumn olive Couringrush horsetail Flowering spurge Milosering spurge Malicorateata American hogeanut American hogeanut Cercis canadensis eastern redbud partridge pea partridge pea persime bundleflower partridge pea persime bundleflower naked-flower ticktrefoil pesmodium paniculatum panicledlead ticktrefoil pesmodium rotundifolium prostrate ticktrefoil prostrate ticktrefoil pesmodium rotundifolium prostrate ticktrefoil Cleditsia triacanthos honeylocust Lespedeza cuneata ** Chinese bush-clover, sericea lespedeza trailing bush-clover Lespedeza violacea violet bush-clover Lespedeza violacea violet bush-clover Lespedeza violacea violet bush-clover Medicago sp. * alfalfa Melilotus officinalis ** yellow sweet-clover Robinia pseudoacacia black locust Stylosanthes biflora Trifolium dubium * Trifolium repens * White clover Yicia sativa ssp, nigra * White clover Yicia sativa ssp, nigra * White clover Agarden vetch northern white oak	Dioscoreaceae		-
Dryopteridaceae Onoclea sensibilis sensitive fern Polystichum acrostichoides Christmas fern Ebenaceae Diospyros virginiana common persimmon Elaeagnaceae Elaeagnus pungens ** thorny olive Elaeagnus umbellata ** autumn olive Equisetaceae Equisetum hyemale scouringrush horsetail Euphorbiaceae Euphorbia corollata flowering spurge Fabaceae Albizia julibrissin ** mimosa Amphicarpaea bracteata American hogpeanut Cercis canadensis eastern redbud Desmanthus illinoensis prairie bundleflower Desmodium nudiflorum naked-flower ticktrefoil Desmodium paniculatum paniceldead ticktrefoil Desmodium rotundifolium prostrate ticktrefoil Desmodium rotundifolium prostrate ticktrefoil Elespedeza cuneata ** Chinese bush-clover, sericea lespedeza trailing bush-clover Lespedeza violacea violet bush-clover Lespedeza virginica slender bush-clover Lespedeza virginica slender bush-clover Robinia pseudoacacia black locust Stylosanthes biflora rifolium epens * white clover Vicia sativa ssp, nigra * white clover Wicia sativa ssp, nigra * white clover Wicia sativa ssp, nigra * white clover Wicia vicia sativa ssp, nigra * white clover Wicia washes common persimmon Common persimmon thorny olive autumn olive scouringrush horsetail flowering spurge mimosa American hogpeanut eastern redbud American hogpeanut eastern redbud American hogpeanut eastern redbud partridge pea partridge pea Prairide pea Cercis candensis partridge pea American hogpeanut autum olive scouringrush horsetail flowering spurge mimosa American hogpeanut autum olive autum olive scouringrush horsetail flowering spurge mimosa American hogpeanut autum olive autum	Dipsacaceae	Dipsacus fullonum **	•
Ebenaceae Diospyros virginiana common persimmon Elaeagnaceae Elaeagnus pungens ** thorny olive Equisetaceae Equisetum hyemale scouringrush horsetail Euphorbiaceae Euphorbia corollata flowering spurge Eabaceae Albizia julibrissin ** mimosa Amphicarpaea bracteata American hogpeanut Cercis canadensis eastern redbud Chamacerista fasciculata partridge pea Desmanthus illinoensis prairie bundleflower Desmodium nudiflorum naked-flower ticktrefoil Desmodium rotundifolium prostrate ticktrefoil Desmodium rotundifolium prostrate ticktrefoil Gleditsia triacanthos honeylocust Lespedeza cuneata ** Chinese bush-clover, sericea lespedeza Lespedeza violacea violet bush-clover Lespedeza virginica slender bush-clover Medicago sp. * Melilotus officinalis ** yellow sweet-clover Robinia pseudoacacia black locust Stylosanthes biflora Trifolium repens * Vicia sativa ssp, nigra * General American persimmon Common persimmon common persimmon common persimmon common persimmon edunum olive autum oliva olivalia autum olivalia olivalia autum olivalia olivalia olival	=	-	sensitive fern
Ebenaceae Diospyros virginiana common persimmon Elaeagnaceae Elaeagnus pungens ** thorny olive Equisetaceae Equisetum hyemale scouringrush horsetail Euphorbiaceae Euphorbia corollata flowering spurge Fabaceae Albizia julibrissin ** mimosa Amphicarpaea bracteata American hogpeanut Cercis canadensis eastern redbud Chamaecrista fasciculata partridge pea Desmanthus illinoensis pariridge pea Desmodium nudiflorum naked-flower ticktrefoil Desmodium rotundifolium prostrate ticktrefoil Desmodium rotundifolium prostrate ticktrefoil Gleditsia triacanthos honeylocust Lespedeza cuneata ** Chinese bush-clover, sericea lespedeza Lespedeza violacea violet bush-clover Lespedeza virginica slender bush-clover Medicago sp. * alfalfa Melilotus officinalis ** yellow sweet-clover Robinia pseudoacacia black locust Stylosanthes biflora rifolium dubium * Stylosanthes biflora rifolium repens * Vicia sativa ssp, nigra * garden vetch Fagaceae Quercus alba	7 1	Polystichum acrostichoides	Christmas fern
Elaeagnaceae Elaeagnus pungens ** thorny olive Equisetaceae Equisetum hyemale scouringrush horsetail Euphorbiaceae Euphorbia corollata flowering spurge Fabaceae Albizia julibrissin ** mimosa Amphicarpaea bracteata American hogpeanut Cercis canadensis eastern redbud Chamaecrista fasciculata partridge pea Desmanthus illinoensis prairie bundleflower Desmodium nudiflorum naked-flower ticktrefoil Desmodium paniculatum paniceldead ticktrefoil Desmodium rotundifolium prostrate ticktrefoil Gleditsia triacanthos honeylocust Lespedeza cuneata ** Chinese bush-clover, sericea lespedeza Lespedeza violacea violet bush-clover Lespedeza virginica slender bush-clover Medicago sp. * alfalfa Melilotus officinalis ** yellow sweet-clover Robinia pseudoacacia black locust Stylosanthes biflora sidebeak pencilflower Trifolium dubium * Trifolium dubium * Trifolium repens * Vicia sativa ssp, nigra * Guercus alba Northern white oak	Ebenaceae		common persimmon
Equisetaceae Equisetum hyemale scouringrush horsetail Euphorbiaceae Euphorbia corollata flowering spurge Fabaceae Albizia julibrissin ** mimosa Amphicarpaea bracteata American hogpeanut Cercis canadensis eastern redbud Chamaecrista fasciculata partridge pea Desmanthus illinoensis prairie bundleflower Desmodium nudiflorum naked-flower ticktrefoil Desmodium paniculatum paniceldlead ticktrefoil Desmodium rotundifolium prostrate ticktrefoil Desmodium rotundifolium prostrate ticktrefoil Gleditsia triacanthos honeylocust Lespedeza cuneata ** Chinese bush-clover, sericea lespedeza trailing bush-clover Lespedeza violacea violet bush-clover Lespedeza virginica slender bush-clover Medicago sp. * alfalfa Melilotus officinalis ** yellow sweet-clover Robinia pseudoacacia black locust Stylosanthes biflora sidebeak pencilflower Trifolium repens * white clover Vicia sativa ssp, nigra * garden vetch Fagaceae Quercus alba northern white oak	Elaeagnaceae	Elaeagnus pungens **	
Euphorbiaceae Euphorbia corollata flowering spurge Fabaceae Albizia julibrissin ** mimosa Amphicarpaea bracteata American hogpeanut Cercis canadensis eastern redbud Chamaecrista fasciculata partridge pea Desmanthus illinoensis prairie bundleflower Desmodium nudiflorum naked-flower ticktrefoil Desmodium rotundifolium prostrate ticktrefoil Desmodium rotundifolium prostrate ticktrefoil Gleditsia triacanthos honeylocust Lespedeza cuneata ** Chinese bush-clover, sericea lespedeza Lespedeza violacea violet bush-clover Lespedeza virginica slender bush-clover Lespedeza virginica slender bush-clover Medicago sp. * alfalfa Melilotus officinalis ** yellow sweet-clover Robinia pseudoacacia black locust Stylosanthes biflora sidebeak pencilflower Trifolium dubium * suckling clover Trifolium repens * white clover Vicia sativa ssp, nigra * garden vetch Fagaceae Quercus alba northern white oak	•	Elaeagnus umbellata **	autumn olive
Fabaceae Albizia julibrissin ** mimosa Amphicarpaea bracteata American hogpeanut Cercis canadensis eastern redbud Chamaecrista fasciculata partridge pea Desmanthus illinoensis prairie bundleflower Desmodium nudiflorum naked-flower ticktrefoil Desmodium paniculatum panicledlead ticktrefoil Desmodium rotundifolium prostrate ticktrefoil Gleditsia triacanthos honeylocust Lespedeza cuneata ** Chinese bush-clover, sericea lespedeza Lespedeza procumbens trailing bush-clover Lespedeza violacea violet bush-clover Lespedeza virginica slender bush-clover Medicago sp. * alfalfa Melilotus officinalis ** yellow sweet-clover Robinia pseudoacacia black locust Stylosanthes biflora sidebeak pencilflower Trifolium dubium * suckling clover Trifolium repens * white clover Vicia sativa ssp, nigra * garden vetch Fagaceae	Equisetaceae	Equisetum hyemale	scouringrush horsetail
Amphicarpaea bracteata Cercis canadensis Chamaecrista fasciculata Desmanthus illinoensis Desmodium nudiflorum Desmodium paniculatum Desmodium rotundifolium Gleditsia triacanthos Lespedeza cuneata ** Chinese bush-clover, sericea lespedeza Lespedeza violacea Lespedeza violacea Violet bush-clover Medicago sp. * Melilotus officinalis ** Melilotus officinalis ** Stylosanthes biflora Trifolium dubium * Trifolium repens * Vicia sativa ssp, nigra * Quercus alba American hogpeanut eastern redbud partridge pea partidge pea partridge pea partidge partridge partridge partridge partridge partide bundlender partide	Euphorbiaceae	Euphorbia corollata	flowering spurge
Cercis canadensis Chamaecrista fasciculata Desmanthus illinoensis Desmodium nudiflorum Desmodium paniculatum Desmodium rotundifolium Desmodium rotundifolium Gleditsia triacanthos Lespedeza cuneata ** Chinese bush-clover, sericea lespedeza Lespedeza violacea Lespedeza violacea Violet bush-clover Lespedeza virolacea Selender bush-clover Medicago sp. * Melilotus officinalis ** Melilotus officinalis ** Stylosanthes biflora Trifolium dubium * Trifolium repens * Vicia sativa ssp, nigra * Passiva Stylosanthes Fagaceae Passiva sidebak pencilflower Vicia sativa ssp, nigra * garden vetch northern white oak	Fabaceae	Albizia julibrissin **	mimosa
Chamaecrista fasciculata Desmanthus illinoensis Desmodium nudiflorum Desmodium paniculatum Desmodium paniculatum Desmodium rotundifolium Prostrate ticktrefoil Cleditsia triacanthos honeylocust Lespedeza cuneata ** Chinese bush-clover, sericea lespedeza trailing bush-clover Lespedeza violacea violet bush-clover Lespedeza virginica slender bush-clover Medicago sp. * alfalfa Melilotus officinalis ** yellow sweet-clover Robinia pseudoacacia black locust Stylosanthes biflora sidebeak pencilflower Trifolium dubium * suckling clover Trifolium repens * white clover Vicia sativa ssp, nigra * garden vetch Fagaceae		Amphicarpaea bracteata	American hogpeanut
Desmanthus illinoensis prairie bundleflower Desmodium nudiflorum naked-flower ticktrefoil Desmodium paniculatum panicledlead ticktrefoil Desmodium rotundifolium prostrate ticktrefoil Gleditsia triacanthos honeylocust Lespedeza cuneata ** Chinese bush-clover, sericea lespedeza trailing bush-clover Lespedeza procumbens trailing bush-clover Lespedeza virginica slender bush-clover Lespedeza virginica slender bush-clover Medicago sp. * alfalfa Melilotus officinalis ** yellow sweet-clover Robinia pseudoacacia black locust Stylosanthes biflora sidebeak pencilflower Trifolium dubium * suckling clover Trifolium repens * white clover Vicia sativa ssp, nigra * garden vetch Fagaceae Prairie bundleflower icktrefoil naked-flower ticktrefoil panicledlead ticktrefoil		Cercis canadensis	eastern redbud
Desmodium nudiflorum naked-flower ticktrefoil Desmodium paniculatum panicellead ticktrefoil Desmodium rotundifolium prostrate ticktrefoil Gleditsia triacanthos honeylocust Lespedeza cuneata ** Chinese bush-clover, sericea lespedeza Lespedeza procumbens trailing bush-clover Lespedeza violacea violet bush-clover Lespedeza virginica slender bush-clover Medicago sp. * alfalfa Melilotus officinalis ** yellow sweet-clover Robinia pseudoacacia black locust Stylosanthes biflora sidebeak pencilflower Trifolium dubium * suckling clover Trifolium repens * white clover Vicia sativa ssp, nigra * garden vetch Fagaceae Quercus alba		Chamaecrista fasciculata	partridge pea
Desmodium paniculatum Desmodium rotundifolium Desmodium rotundifolium Gleditsia triacanthos Lespedeza cuneata ** Lespedeza procumbens Lespedeza violacea Lespedeza virginica Medicago sp. * Melilotus officinalis ** Robinia pseudoacacia Stylosanthes biflora Trifolium dubium * Trifolium repens * Vicia sativa ssp, nigra * Pagaceae Pchinese bush-clover, sericea lespedeza trailing bush-clover violet bush-clover slender bush-clover alfalfa yellow sweet-clover black locust sidebeak pencilflower suckling clover white clover yelious sativa ssp, nigra * garden vetch northern white oak		Desmanthus illinoensis	prairie bundleflower
Desmodium rotundifolium Gleditsia triacanthos Lespedeza cuneata ** Chinese bush-clover, sericea lespedeza Lespedeza procumbens Lespedeza violacea Lespedeza virginica Lespedeza virginica Medicago sp. * Melilotus officinalis ** Melilotus officinalis ** Stylosanthes biflora Trifolium dubium * Trifolium repens * Vicia sativa ssp, nigra * Prostrate ticktrefoil honeylocust Chinese bush-clover, sericea lespedeza trailing bush-clover violet bush-clover slender bush-clover alfalfa yellow sweet-clover black locust sidebeak pencilflower suckling clover white clover garden vetch northern white oak		Desmodium nudiflorum	naked-flower ticktrefoil
Gleditsia triacanthos Lespedeza cuneata ** Lespedeza procumbens Lespedeza violacea Lespedeza virginica Medicago sp. * Melilotus officinalis ** Stylosanthes biflora Trifolium dubium * Trifolium repens * Vicia sativa ssp, nigra * Fagaceae Ghinese bush-clover, sericea lespedeza trailing bush-clover slender bush-clover slender bush-clover alfalfa yellow sweet-clover black locust sidebeak pencilflower suckling clover white clover garden vetch northern white oak		Desmodium paniculatum	panicledlead ticktrefoil
Lespedeza cuneata ** Lespedeza procumbens Lespedeza violacea Lespedeza virginica Medicago sp. * Melilotus officinalis ** Stylosanthes biflora Trifolium dubium * Trifolium repens * Vicia sativa ssp, nigra * Fagaceae Chinese bush-clover, sericea lespedeza trailing bush-clover violet bush-clover slender bush-clover alfalfa yellow sweet-clover black locust sidebeak pencilflower sidebeak pencilflower white clover garden vetch northern white oak		Desmodium rotundifolium	prostrate ticktrefoil
Lespedeza procumbens Lespedeza violacea violet bush-clover Lespedeza virginica slender bush-clover Medicago sp. * alfalfa Melilotus officinalis ** yellow sweet-clover Robinia pseudoacacia black locust Stylosanthes biflora Trifolium dubium * suckling clover Trifolium repens * white clover Vicia sativa ssp, nigra * garden vetch Fagaceae Quercus alba trailing bush-clover yellowsh-clover yellowsh-clover wellowsh-clover yellow sweet-clover black locust sidebeak pencilflower suckling clover white clover garden vetch northern white oak		Gleditsia triacanthos	honeylocust
Lespedeza violacea violet bush-clover Lespedeza virginica slender bush-clover Medicago sp. * alfalfa Melilotus officinalis ** yellow sweet-clover Robinia pseudoacacia black locust Stylosanthes biflora sidebeak pencilflower Trifolium dubium * suckling clover Trifolium repens * white clover Vicia sativa ssp, nigra * garden vetch Fagaceae Quercus alba northern white oak		Lespedeza cuneata **	Chinese bush-clover, sericea lespedeza
Lespedeza virginica slender bush-clover Medicago sp. * alfalfa Melilotus officinalis ** yellow sweet-clover Robinia pseudoacacia black locust Stylosanthes biflora sidebeak pencilflower Trifolium dubium * suckling clover Trifolium repens * white clover Vicia sativa ssp, nigra * garden vetch Fagaceae Quercus alba northern white oak		Lespedeza procumbens	trailing bush-clover
Medicago sp. * alfalfa Melilotus officinalis ** yellow sweet-clover Robinia pseudoacacia black locust Stylosanthes biflora sidebeak pencilflower Trifolium dubium * suckling clover Trifolium repens * white clover Vicia sativa ssp, nigra * garden vetch Fagaceae Quercus alba		Lespedeza violacea	violet bush-clover
Melilotus officinalis ** Robinia pseudoacacia Stylosanthes biflora Trifolium dubium * Trifolium repens * Vicia sativa ssp, nigra * Quercus alba Melilotus officinalis ** yellow sweet-clover black locust sidebeak pencilflower suckling clover white clover garden vetch northern white oak		Lespedeza virginica	slender bush-clover
Robinia pseudoacacia black locust Stylosanthes biflora sidebeak pencilflower Trifolium dubium * suckling clover Trifolium repens * white clover Vicia sativa ssp, nigra * garden vetch Fagaceae Quercus alba northern white oak		Medicago sp. *	alfalfa
Stylosanthes biflora sidebeak pencilflower Trifolium dubium * suckling clover Trifolium repens * white clover Vicia sativa ssp, nigra * garden vetch Fagaceae Quercus alba northern white oak		Melilotus officinalis **	yellow sweet-clover
Trifolium dubium * suckling clover Trifolium repens * white clover Vicia sativa ssp, nigra * garden vetch Fagaceae Quercus alba northern white oak		Robinia pseudoacacia	black locust
Trifolium repens * white clover Vicia sativa ssp, nigra * garden vetch Fagaceae Quercus alba northern white oak		Stylosanthes biflora	sidebeak pencilflower
Vicia sativa ssp, nigra * garden vetch Fagaceae Quercus alba northern white oak		Trifolium dubium *	suckling clover
Fagaceae Quercus alba northern white oak		Trifolium repens *	white clover
•		Vicia sativa ssp, nigra *	
Quercus coccinea var. coccinea scarlet oak	Fagaceae	·=	
		Quercus coccinea var. coccinea	scarlet oak

Family	Scientific Name	Common Name
Fagaceae cont'd		
	Quercus falcata	southern red oak
	Quercus imbricaria	shingle oak
	Quercus macrocarpa	bur oak
	Quercus muehlenbergii	chinquapin oak
	Quercus prinus	chestnut oak
	Quercus rubra	northern red oak
	Quercus shumardii	Shumard oak
	Quercus stellata	post oak
	Quercus velutina	black oak
Geraniaceae	Geranium carolinianum	Carolina geranium
Hamamelidaceae	Liquidambar styraciflua	sweetgum
Hippocastanaceae	Aesculus glabra	Ohio buckeye
Hydrangeaceae	Philadelphus hirsutus	hairy mock-orange
Iridaceae	Belamcanda chinensis *	blackberry lily
	Sisyrinchium mucronatum	needletip blue-eyed grass
Juglandaceae	Carya alba	mockernut hickory
	Carya cordiformis	bitternut hickory
	Carya glabra	pignut hickory
	Carya ovata	shagbark hickory black walnut
Juncaceae	Juglans nigra Juncus debilis	weak rush
Juncaceae		
	Juncus diffusissimus	slim-pod rush soft rush
	Juncus effusus	
	Luzula echinata	hedgehog woodrush
т •	Juncus tenuis	poverty rush
Lamiaceae	Glechoma hederacea *	ground ivy
	Lamium amplexicaule *	henbit
	Lamium purpureum *	deadnettle
	Lycopus virginicus	Virginia water horehound
	Physostegia virginiana	obedient plant
	Prunella vulgaris *	common selfheal
	Pycnanthemum incanum	hoary mountainmint
	Pycnanthemum tenuifolium	narrowleaf mountainmint
	Salvia lyrata	lyre-leaf sage
	Stachys tenuifolia	smooth hedge nettle
·	Teucrium canadense	Canada germander
Lauraceae	Lindera benzoin	northern spicebush
	Sassafras albidum	sassafras
Liliaceae	Allium canadense var. canadense	meadow garlic
	Eythonium americanum	yellow trout lily
	Hemerocallis fulva *	orange daylily
	Maianthemum racemosum	feathery false lily of the valley
	Polygonatum biflorum	smooth Solomon's seal
	Trillium cuneatum	little sweet Betsy
	Trillium flexipes	nodding wakerobin
	Uvularia sessilifolia	sessile-leaf bellwort
Lycopodiaceae	Lycopodium dendroidium	tree groundpine
Magnoliaceae	Liriodendron tulipifera	tuliptree
Malvaceae	Hibiscus moscheutos ssp. moscheutos	crimsoneyed rose-mallow

Family	Scientific Name	Common Name
Moraceae	Maclura pomifera	Osage orange
	Morus alba *	white mulberry
	Morus rubra	red mulberry
Oleaceae	Fraxinus americana	white ash
	Fraxinus pennsylvanica	green ash
	Ligustrum sinense **	Chinese privet
	Ligustrum vulgare **	European privet
Onagraceae	Ludwigia alternifolia	seedbox
	Oenothera biennis	common evening primrose
Ophioglossaceae	Botrychium virginianum	rattlesnake fern
Orchidaceae	Goodyera pubescens	downy rattlesnake plantain
	Spiranthes vernalis	spring ladies tresses
Oxalidaceae	Oxalis stricta	upright tellow woodsorrel
	Oxalis violacea	violet woodsorrel
Passifloraceae	Passiflora incarnata	purple passion flower
	Passiflora lutea	yellow passion flower
Phytolaccaceae	Phytolacca americana	American pokeweed
Pinaceae	Pinus taeda	loblolly pine
Plantaginaceae	Plantago aristata	large bract plantain
	Plantago lanceolata *	English plantain
	Plantago major	great plantain
Platanaceae	Platanus occidentalis	American sycamore
Poaceae	Andropogon virginicus	broomsedge bluestem
	Arundinaria gigantea	giant cane
	Bromus arvensis *	field brome
	Bromus secalinus **	rye brome
	Chasmanthium latifolium	indian wood-oats
	Danthonia spicata	poverty wild oat grass
	Dichanthelium boscii	Bosc's rosette grass
	Dichanthelium commutatum	variable rosette grass
	Digitaria ciliaris	southern crabgrass
	Digitaria sanguinalis	hairy crabgrass
	Elymus riparius	riverbank wildrye
	Elymus virginicus	Virginia wildrye
	Festuca subverticillata	nodding fesque
	Glyceria striata	fowl manna grass
	Leersia orzyoides	rice cutgrass
	Lolium perenne *	perennial ryegrass
	Melica mutica	two-flower melic grass
	Microstegium vimineum **	Nepalese browntop, Japanese grass
	Panicum flexile	wiry panic grass
	Poa pratensis	Kentucky bluegrass
	Schedonorus phoenix *	tall fescue
	Schedonorus pratensis *	meadow fescue
	Sorghum halepense **	Johnson grass
Polemoniaceae	Phlox divaricata	wild blue phlox
	Polemonium reptans var. reptans	Greek valerian
Polygonaceae	Polygonum hydropiper	mild water pepper
	Polygonum hydropiperoides	swamp smartweed

Family	Scientific Name	Common Name
-	Polygonum lapathifolium	dock-leaf smartweed
	Rumex crispus *	curly dock
Portulacaceae	Claytonia virginica	Virginia springbeauty
Ranunculaceae	Actaea pachypoda	white baneberry
	Actaea racemosa	black baneberry
	Anemone virginiana	thimbleweed
	Clematis virginiana	devil's-darning needles
	Ranunculus bulbosus *	St. Anthony's turnip
	Ranunculus sardous *	hairy buttercup
	Ceanothus americanus	New Jersey tea
Rhamnaceae	Frangula caroliniana	Carolina buckthorn
Rosaceae	Agrimonia gryposepala	tall hair agrimony
	Crataegus crus-galli	cockspur hawthorne
	Crataegus mollis	downy hawthorne
	Geum canadense	white avens
	Potentilla canadensis	dwarf cinquefoil
	Potentilla simplex	oldfield cinquefoil
	Prunus americana	American plum
	Prunus serotina	black cherry
	Rosa carolina	Carolina rose
	Rosa multiflora **	rambler rose, multiflora rose
	Rubus allegheniensis	Allegheny blackberry
	Rubus argutus	saw-tooth blackberry
	Rubus flagellaris	whiplash dewberry
	Rubus occidentalis	black raspberry
	Spiraea tomentosa	steeplebush
Rubiaceae	Cephalanthus occidentalis	common buttonbush
	Diodia virginiana var. virginiana	Virginia-buttonweed
	Galium aparine	sticky-willy
	Galium circaezans var. circaezans	licorice bedstraw
	Galium pilosum var. pilosum	hairy bedstraw
	Houstonia caerulea	Quaker-ladies
	Houstonia purpurea	Venus' pride
Salicaceae	Populus alba **	white poplar
	Populus deltoides ssp. deltoides	cottonwood
	Salix caroliniana	Carolina willow
	Salix exigua	sandbar willow
	Salix nigra	black willow
Saururaceae	Saururus cernuus	lizard's-tail
Scrophulariaceae	Verbascum thapsus **	common mullein
Simaroubaceae	Ailanthus altissima **	tree of heaven
Smilacaceae	Smilax bona-nox	fringed greenbrier
	Smilax rotundifolia	horsebrier
Solanaceae	Physalis heterophylla	clammy groundcherry
	Solanum carolinense var. carolinense	Carolina horsenettle
Typhaceae	Typha latifolia	broad leaf cat tail
Ulmaceae	Celtis laevigata	sugarberry
	Celtis occidentalis	common hackberry

Family	Scientific Name	Common Name	
	Ulmus americana	American elm	
	Ulmus rubra	slippery elm	
Urticaceae	Boehmeria cylindrica	small spike false nettle	
	Pilea pumila	Canadian clearweed	
Valerianaceae	Valerianella radiata	beaked cornsalad	
Verbenaceae	Phyla nodiflora	turkey tangle fogfruit	
	Verbena simplex	narrow-leaf vervain	
	Viola pedata	bird-foot violet	
Violaceae	Viola sororia	hooded blue violet	
Vitaceae	Ampelopsis cordata	heartleaf peppervine	
	Parthenocissus quinquefolia	Virginia-creeper	
	Vitis aestivalis	summer grape	
	Vitis labrusca	fox grape	
	Vitis rotundifolia	muscadine	

^{*}Non-Native Plants
** Invasive Pest Plants

APPENDIX G

Natural Areas Near VTS-Smyrna

Appendix G Natural Areas

This page intentionally left blank.

Appendix G Natural Areas

Natural Areas within a 15 mile radius of VTS-Smyrna

Name	County	Area (acres)	Notable Features
Cedars of Lebanon State Forest	Wilson	9420	A National Natural Landmark containing two federally endangered plant species, Tennessee coneflower and leafy prairie clover. Additionally, several state-listed species are present.
Long Hunter State Park	Davidson, Rutherford	2400	Located along the eastern shores of J. Percy Priest Lake. Contains Couchville Lake, a 110 acre body of water that formed shortly after the impoundment of the reservoir when water filled underlying karst features. The park boasts cedar glades, forested areas, and a variety of recreational and educational opportunities.
Couchville Cedar Glade	Davidson, Wilson	122	Lies adjacent to the eastern boundary of Long Hunter State Park. Supports one of the largest known populations of Tennessee coneflower.
Elsie Quarterman Cedar Glade	Rutherford	185	Part of the J. Percy Priest Reservoir and is managed by both the USACE and TWRA. Named for Elsie Quarterman, a pioneering cedar glade researcher, who was a professor at Vanderbilt University.
Fate Sanders Barrens	Rutherford	230	Located on the eastern shore of J. Percy Priest Lake. Supports a diverse barrens community of grasses and plants typical of cedar glades, both of which require periodic burning for long term survival.
Gattinger's Cedar Glade	Rutherford, Wilson	57	Supports very large community of Tennessee coneflower a well as a host of other rare, cedar glade endemic species. Named for Augustin Gattinger, a well-known botanist who published the first descriptions of Tennessee coneflower and many other plant species native to Tennessee.
Mount View Cedar Glade	Davidson	9	Contains cedar glade habitat that is surrounded by intensive suburban development.
Stones River Cedar Glade	Rutherford	185	Located within the boundaries of the Stones River National Battlefield. Site of rigorous cedar glade and grassland restoration projects as well as aggressive invasive pest plant management.
Sunnybell Cedar Glade	Rutherford	36	Named for the sizable population of yellow sunnybells, a state-listed threatened plant found in calcareous washes in cedar glades, which are located on the site.

Appendix G Natural Areas

Natural Areas within a 15 mile radius of VTS-Smyrna

Name	County	Area (acres)	Notable Features
Vesta Cedar Glade	Wilson	150	Partially located within the boundaries of Cedars of Lebanon State Forest. Contains a variety of habitats including: cedar glades, barrens, and mixed cedar hardwood forests.
Vine Cedar Glade	Wilson	35	Located in the southeastern corner of Cedars of Lebanon State Forest. Supports a large population of Tennessee coneflower.
Walterhill Flood Plain	Rutherford	34	Situated in an agricultural field found on the floodplain of Stones River. Supports a large, healthy population of Stones River bladderpod, an extremely rare plant species that thrives in disturbed agricultural field habitat. Field management is the responsibility of Middle Tennessee State University's College of Agriculture.
Approxima	ate Total Acreage ¹	12863	

¹ Portions of Vesta Cedar Glade and Vine Cedar Glade are located within the perimeter of Cedars of Lebanon State Forest

APPENDIX H

American Indian Tribes Consulted by Tennessee Army National Guard

This page intentionally left blank.

Absentee Shawnee Tribe of Oklahoma

Honorable Scott Miller, Governor 2025 S. Gordon Cooper Shawnee, OK 74801 (405)275-4030 / (405)275-1922 fax Karen Kaniatobe, THPO 2025 S. Gordon Cooper Shawnee, OK 74801 (405)275-4030 x199 / (405)878-4711 fax kkaniatobe@astribe.com

Alabama-Coushatta Tribe of Texas

Honorable Ronnie Thomas, Chairman 571 State Park Rd. 56 Livingston, TX 77351 (936)563-1100 / (936)563-1139 fax Beryl Battise, THPO (Acting) 571 State Park Rd 56 Livingston, TX 77351 (936)563-1282 / (963)563-1283 Actribe.doc@actribe.org

Alabama-Quassarte Tribal Town

Honorable Tarpie Yargee, Chief 117 N. Main St P.O. Box 187 Wetumka, OK 74883 (405)452-3987 / (405)452-3968 fax Ms. Augustine Asbury, 2nd Chief/Cultural Preservation Specialist 101 E. Broadway Wetumka, OK 74883 (405)452-3881 / (405)452-3889 fax aqttcultural@yahoo.com

Cherokee Nation

Honorable Chad Smith, Principal Chief 17675 S. Muskogee P.O. Box 948 Tahlequah, OK 74465 (918)456-0671 x2466 / (918)456-6485 fax Dr. Richard L. Allen, Policy Analyst 17675 S. Muskogee P.O. Box 948 Tahlequah, OK 74465 (918)453-5466 / (918)458-5898 fax rallen@cherokee.org

Chickasaw Nation

Honorable Bill Anoatubby, Governor 520 S. Arlington, Ada, OK 74821 P.O. Box 1548, Ada, OK 74820 (580)436-2603 / (580)436-4287 fax

Ms. Gingy Nail, Historic Preservation Officer 124 South Broadway, American Building Suite 310
P.O. Box 1548, Ada, OK 74820
(580)332-8685 / (580)332-2631 fax
Gingy.nail@chickasaw.net

Choctaw Nation of Oklahoma

Honorable Gregory E. Pyle, Chief 16th and Locust St P.O. Drawer 1210 Durant, OK 74702 (580)924-8280 / (580)924-1150 fax Mr. Terry Cole, Director - Cultural Resources 16th and Locust St P.O. Drawer 1210 Durant, OK 74701 (580)924-8280 x2125 / (580)920-3102 fax tcole@choctawnation.com

Coushatta Tribe of Louisiana

Honorable Kevin Sickey, Chairman 1940 CC Bell Rd P.O. Box 818 Elton, LA 70532 (337)584-2261 / (337)584-2998 fax Mr. Leland Thompson, THPO 1940 CC Bell Road P.O. Box 818 Elton, LA 70532 (337)584-1498 / (337)584-1474 fax lthompson@coushatatribela.org

Eastern Band of Cherokee Indians

Honorable Michelle Hicks, Principal Chief 88 Council House Loop P.O. Box 455 Cherokee, NC 28719 (828)497-2771 / (828)488-2462 fax Russell Townsend, EBCI-THPO 2877 Governor's Island Road Bryson City, NC 28713 (828)554-6851 / (828)488-2462 fax russtown@nc-cherokee.com

Eastern Shawnee Tribe of Oklahoma

Honorable Glenna J. Wallace, Chief 127 W. Onieda P.O. Box 350 Seneca, MO 64865 (918)666-2435 / (918)666-2186 fax estochief@hotmail.com Ms. Robin Dushan, Cultural Preservation Office 127 W. Oneida P.O. Box 305 Seneca, MO 64865 (918)666-2435 / (918)666-2186 fax radushane@gmail.com

Jena Band of Choctaw

Honorable Christine Norris, Chief 14025 Hwy. 84 W., Trout, LA 71371 P.O. Box 14, Jena, LA 71342 (318)992-2717 / (318)992-8244 fax chief@jenachoctaw.org

Kialegee Tribal Town

Honorable Evelyn Bucktrot, Mekko 108 N. Main P.O. Box 332 Wetumka, OK 74883 (405) 452-3262 / (405) 452-3413 fax Evelyn_bucktrot@yahoo.com Mr. Marsey Harjo, THPO 108 N. Main P.O. Box 332 Wetumka, OK 74883 (405)452-5200

Mississippi Band of Choctaw Indians

Honorable Phillip Martin, Chief 101 Industrial Rd., Hwy. 16W P.O. Box 6010, Choctaw Branch Choctaw, MS 39350 (601)656-4031 / (601) 656-1606 fax Mr. Kenneth H. Carleton, THPO/Archaeologist 101 Industrial Rd., Natural Resources Bldg. P.O. Box 6257, Choctaw Branch Choctaw, MS 39350 (601)650-7316 / (601)650-7454 fax kcarleton@choctaw.org

Muscogee (Creek) Nation

Honorable A.D. Ellis, Principal Chief 1008 E. Eufaula P.O. Box 580 Okmulgee, OK 74447 (918)756-8700 / (918)758-1434 fax Ms. Joyce A. Bear, Historic Preservation Officer 1008 E. Eufaula P.O. Box 580 Okmulgee, OK 74447 (918)732-7731 / (918)758-0649 fax cultural@ocevnet.org

Poarch Band of Creek Indians

Honorable Buford Rolon, Chairman 5811 Jack Springs Road Atmore, AL 36502 (251)368-9136 / (251)368-0828 fax Mr. Robert Thrower, THPO 5811 Jack Springs Road Atmore, AL 36502 (251)368-9136, x2655 / (251)368-0834 fax rothrower@hotmail.com

Quapaw Tribe of Oklahoma

Honorable John Berrey, Chairman 5681 S. 630 Rd. P.O. Box 765 Quapaw, OK 74363 (918)542-1853 / (918)542-4694 fax Ms. Carrie V. Wilson, NAGPRA 223 E. Lafayette St Fayetteville, AR 72701 (479)442-7576 / (470)601-7991 cell (479)575-5453 fax dheghia@earthlink.net

Seminole Nation of Oklahoma

Honorable Kelly Haney, Chief Junction 270 and 56, ¼ mile East 270 P.O. Box 1498 Wewoka, OK 74884 (405)257-7200 / (405)257-7209 fax Executive1@seminolenation.com Linda Upchurch, Executive Assistant P.O. Box 1498 Wewoka, OK 74884 (405)257-7200 / (405)257-7209 fax lupchurch@seminolenation.com

Seminole Tribe of Florida

Honorable Mitchell Cypress, Chairman 6300 Stirling Rd Hollywood, FL 33024 (954)966-6300 / (954)967-3486 fax

Tina Osceola, Executive Director Ah-Tah-Thi-Ki Museum HC61-Box 21A Clewiston, FL 33440 (863)902-1113 / (863)902-1117 fax Mr. Willard Steele, THPO Ah-Tah-Thi-Ki Museum HC61-Box 21A Clewiston, FL 33440 (863)902-1113 x104 / (863)902-1117 fax wsteele@samtribe.com

Thopthlocco Tribal Town

Honorable Vernon Yarholar, Mekko Exit 227, Clearview Rd., Off I-40 P.O. Box 188 Okemah, OK 74859 (918)560-6198 / (918)560-6196 fax

Leyahna Hicks, Executive Secretary P.O. Box 188 Okemah, OK 74859 (918)560-6101 Mr. Charles Coleman, Warrior, NAGPRA Representative Rt. 1, Box 190-A Weleetka, OK 74880 (405)786-2579 / (918)693-2920 cell chascoleman@prodigy.net

Tunica-Biloxi Tribe of Louisiana

Honorable Earl Barbry, Sr., Chairman 151 Melacon Drive P.O. Box 1589 Marksville, LA 71351 (318)253-9767 / (318)253-9791 fax pfoster@tunica.org Mr. Earl Barbry, Jr., THPO P.O. Box 331 Marksville, LA 71351 (318)253-8174 / (318)253-7711 fax earlii@tunica.org

United Keetoowah Band of Cherokee Indians in Oklahoma

Honorable George Wickliffe, Chief 2450 S. Muskogee Avenue P.O. Box 746 Tahlequah, OK 74465 (918)431-1818 / (918)456-5126 fax

Lisa Stopp (918)822-1952 lstopp@ukb.org Charles Locust, Assistant Chief 2450 S. Muskogee Avenue P.O. Box 746 Tahlequah, OK 74465 (918)431-1818 Clocust@unitedkeetowahband.org

APPENDIX I

Pest Management at VTS-S:

General information

List of Approved Pesticide Chemicals for Use on VTS-S

Format for Reporting Pesticide/Herbicide Applications

GENERAL PEST MANAGEMENT INFORMATION

- Pest management activities on TNARNG properties are guided by the TNARNG Integrated Pest Management Plan.
- Only certified applicators may apply <u>any</u> herbicide or pesticide (general use or restricted use) on TNARNG facilities. Applicator must have either a DoD Pesticide Applicator Certification or a Tennessee Commercial Applicator Certification for the appropriate category of pesticide.
- All pesticide/herbicide applications made by contractor or TNARNG staff will be reported to the Pest Management Coordinator (PMC). The reporting form to be used is included in this Appendix. Contact information for the PMC is located at the bottom of the form.
- Control of pests of facilities (e.g., termites, spiders, mice) is handled through contract by the training site maintenance office. Contract exterminators may only apply the approved pesticides listed in Table I.1 for use on pest plants and Table I.2 for use on animal pests. Contract exterminators will fill out a reporting form (Figure I.1) completely for each chemical utilized on a visit. The training site will submit a copy of this form to the PMC (see bottom of reporting form for contact information). If, in the future, any VTS-S personnel should receive either DoD or state certification and apply pesticides at the facility, they should also fill out the reporting form and submit it to the PMC.
- In certain situations, a non-certified person may apply a pesticide on a self-help basis for personal protection on a job site. The following limitations apply to self-help pesticide applications:
 - > Self-help applications will include only those products listed in Table I.3. Applications of these products must be reported to the PMC annually.
 - > Self-help applications are for personal safety and comfort within the workplace and as such will be made only to small areas. Applications to an entire building or armory do not qualify as self-help. If a large portion of the facility requires treatment, a contracted pesticide applicator is needed.
 - Food preparation areas are NOT treated with self-help applications. Kitchens and related areas require professional treatment.

For more information on self-help applications, contact the PMC.

Table I.1: Herbicides for use on pest plants on Tennessee Army National Guard properties

All Vegetation (bare ground)

Arsenal Oust Round-up Ultra Dry Escort Outrider Round-up Ultra Max

Hyvar XL Reward Sahara DG Krovar IDF Round-up Pro Scythe

Pre-emergent Herbicides

Balan DF Surflan A.S Banvel-720 MSMA

Dyclomec

Selective Post-emergent (grasses) Cool Season Grasses

MSMA Plateau

Poast

Plant Growth Regulator

Cutless 50W Embark Primo

Brush & Forestry (also for use on privet & honeysuckle)

Accord Site Prep Escort Velpar L
Arsenal Oust Velpar ULW

Garlon 3A Round-up Pro Garlon 4 Tordon K

Aquatic Weeds & Algae

Aquashade Rodeo Cutrine Algaecide Sonar A.S.

Reward 2,4-D 4amine I

Mosquito (larval stage) Mosquito (adults)

Agnique MMF Aqua-Reslin

Generic formulations of identical chemical composition may be substituted for these approved pesticides.

Table I.2: Pesticides for use on pest animals on Tennessee Army National Guard properties

Mosquitoes (larvae) Mosquitoes (adults)

Agnique MMF Aqua-Reslin Altosid Bio-Mist 1.5 + 7.5

Altosid LL Fyfanon
Altosid Pellets Kontrol 4,4
Altosid XR Mosquito Beater
Bactimos Briquets Permanone 10% EC
Vectolex-CG Scourge 4+12

ULD BP-100 ULD BP-300

Fire Ants Filth Flies

AmdroFlyTek Fly BaitAvengerGolden MalrinAward Fire Ant BaitStimukil Fly Bait

Chipco Top Choice Fire Ant Bait

Maxforce Fire Ant Bait

Termites Bees & Wasps

Bora-Care Stinger

Dursban TC Wasp-Freeze PT515

Premise Termidor 80WG Termidor SC

Tim-Bor

General Arthropod control in and around buildings

Dual Choice Ant Bait Precor Plus Fogger Advance Ant Bait Gentrol PT565 Plus XLO Affront Kicker Roach Kill Borid Maxforce FG Catalyst Saga CB-80 Extra Maxforce Gel Suspend SC Maxforce Roach Bait Tempo Ultra SC Cynoff 2E DeltaDust Niban Bait Tempo 20WP ULD BP-100 DeltaGard Nylar IGR ULD BP-300 Demand CS PCO Fogger Demon EC Perma-Dust Ultracide Drax Ant Bait P.I. Contact Zero-In 797-A

Drione

Rodents (mice/rats) Squirrels

Contrac 4-the-Squirrels

Ditrac Fastrac Final Blox Talon-G

Talon-G Birds

WeatherBlok 4-the-Birds

Generic formulations of identical chemical composition may be substituted for these approved pesticides.

Table I.3: Products approved for use under the self-help program on TNARNG properties. For more information, see the Integrated Pest Management Plan or contact the Pest Management Coordinator.

Product description	Brand name examples	Active ingredient (s)
Cockroach bait station	Combat Quick Kill	Fipronil
Ant bait station	MaxForce Ant Bait	Fipronil
Ant bait	Advance Dual Choice	N-ethyl perfluorooctane sulfonamide
	Amdro Fire Ant Bait	
	Amdro Fire Ant Bait	Hydramethylnon
Aerosol insecticide	Kill Zone House & Garden	D-trans Allethrin, 0.15%, and Resmethrin, 0.2%
	Insect Killer Formula 3	
	PT 565 Plus XLO	Pyrethrin
Wasp spray	PT 515 Wasp Freeze and	pyrethrin, allethrin, d-phenothrin, or resmethrin
	Hornet Killer	
	Wasp Stopper II Plus	
Boric acid (roach killer)	Roach Kill	boric acid
Roach trap	Mr. Sticky	NA
Rodent glue trap	Victor Holdfast	NA
Spring mouse trap	NA	NA
Fly swatter	NA	NA
Indoor Fly Catcher,	NA	NA
cylindrical sticky trap		
Insect Fly Catcher,	NA	NA
sticky strips		

Appendix I Pest Management Forms

This page intentionally left blank.

Pest Control Treatment Record

(Have the contractor fill this form out or provide a printed receipt providing all information.)

Site:		Treatment Date:	
Location of Treatment:			
Type of Pest Problem:			
Indicators of Pest Problem:(What did yo	u observe and where? Num	ber of pests seen, signs of dama	ge,)
Chemical Pesticide/Herbicide Pest control contractors must be file with contract.		cial application – include copy o	of certification if not on
Pesticide/Herbicide Trade Nam	e:		-
EPA Registration Number:			
Active Ingredient(s) and % Cor	ncentration:		%
			%
			%
Quantity of Concentrate Used (if applicable):		
Quantity of Finished Pesticide	Applied:		
% Active Ingredient as Applied			
Size of Treated Area:			
Application Rate:			
Applicator Name:		Certification #	
Man Hours Used:		Category(s)	
Pest Control Company:		License #	
Maintain copies of this form of Send copies quarterly to:	TNARNG Milan Train: Attn: Laura Lecher 325 Arsenal Lane Lavinia, TN 38348		
E	1)222 5221	Or Fax: (731)222-5323	
For more information call: (73	1)222-5321 or em	nail: Laura.Lecher@tn.gov	

Figure I.1: Pest control treatment record.

APPENDIX J

Annual Review of the INRMP

Appendix J Annual Review

This page intentionally left blank.

Appendix J Annual Review

INRMP ANNUAL REPORT

То:		
From:		
Subject: Resource M	ARNG Annual Report on Implementation Status of the anagement Plan (INRMP)	Integrated Natural
Date:		

Reporting Period:

(Period report covers, i.e. 1 May 06 – 1 May 07.)

Annual Coordination Meeting: (Identify the date and attendees of annual coordination. Indicate if this correspondence will be used in lieu of 'face-to-face' meetings. Use the following headers to document review findings)

Program Overview: (Short paragraph addressing the goals and objectives of the plan, the status of the mission requirements relative to the current plan and the issue of "no net loss" to training.)

Current Implementation Status: (List all projects for the current reporting period, those completed or on-going, and those that were planned but not initiated. Also indicate if any projects were rescheduled and the proposed new timeline. If a table is already available, paste in or submit as separate sheet and reference here.)

Proposed Implementation: (List all projects and actions planned for the next reporting period. If a table is already available, paste in or submit as a separate sheet and reference here.)

Installation Personnel: (List by title natural and cultural resource management personnel involved with implementation of the INRMP.)

USFWS Regional Office Contact Information: (Enter Point of Contact and contact information.)

USFWS Field Office Contact Information: (Enter Point of Contact and contact information.)

State Fish and Game Agency Contact Information: (Enter Point of Contact and contact information as applicable. Include all agencies or division involved.)

Appendix J Annual Review

Annex 1 FOREST MANAGEMENT PLAN

TABLE OF CONTENTS

	Page
	<u>No.</u>
1.0 Introduction	A1-1
Figure A1.1: Training Areas	A1-2
2.0 Forest Inventory	A1-3
Table A1.1: Forest product volume summary	A1-4
3.0 Forest Management Guidelines	A1-4
3.1 Forest Management Objectives	A1-5
3.2 Timber Harvest Operations	A1-6
3.3 Pest Management	
3.4 Salvage of Disaster Damaged Trees	A1-7
4.0 Environmental Considerations	
4.1 Cultural Resources	A1-7
4.2 Sensitive Species	A1-8
4.3 Forestry Best Management Practices	A1-8
Table A1.2: Forestry Best Management Practices	A1-9
4.4 Monitoring and Inspections	A1-12
5.0 Management Prescriptions	
5.1 Training Area 2	
5.2 Training Area 3	A1-17
5.3 Training Area 4	A1-19
5.4 Training Area 5	
5.5 Training Area 6	A1-23
6.0 Implementation Schedule	A1-25
Table A1.3: Timber stand harvest priority	A1-25

1.0 INTRODUCTION

The forestlands of VTS-S were inventoried in 2005, and this management plan was developed based on military needs and forest health goals. It presents the recommended forest management prescriptions for the forest stands occurring within the Cantonment Area and each of the 6 training areas that comprise VTS-S (see Figure A1.1). Details of timber volumes and other stand characteristics are available in the Forest Inventory (Thompson Engineering 2006).

Individual forestry management prescriptions are provided for the forest stands occurring within each training area. The forest management prescriptions are generally focused on actions that would improve training facilities or enhance the habitat quality and health of the forestry resources on VTS-S. The use of prescribed fire is also addressed for each forest stand. Recommendations for prescribed burning

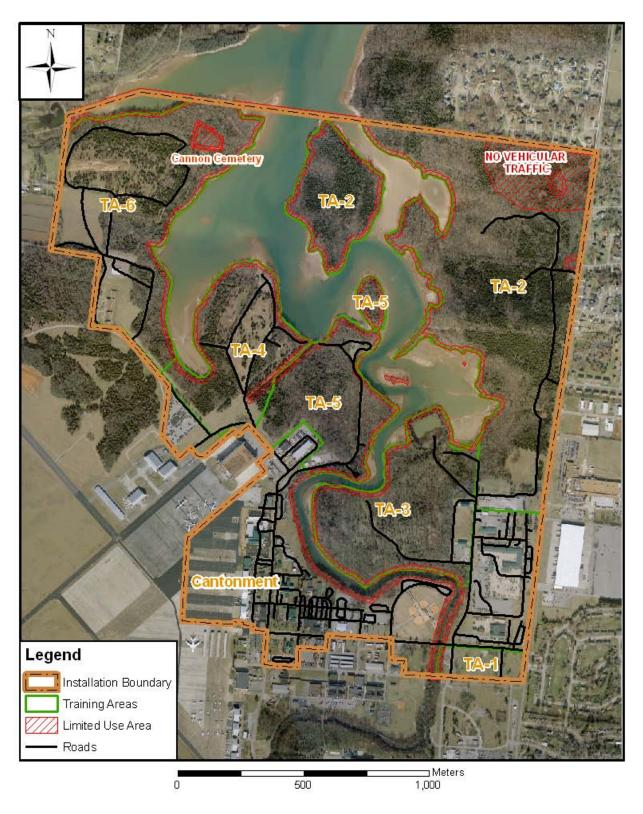


Figure A1.1: Training areas as used for forest stand delineation on the VTS-Smyrna.

are almost exclusively restricted to burns that would to reduce excessive accumulations of fuels to reduce wildfire risks and, in most cases, would be conducted infrequently on a 6-year rotation, unless otherwise specified. Annex 2 provides more details on the prescribed burning program at the VTS-S.

2.0 FOREST INVENTORY

The forest inventory for VTS-S was conducted in April 2005 by Forest Management Group, Inc., based in Hattiesburg, Mississippi. The forest inventory was developed using the established training areas and cantonment area to serve as the basic forestry management units. Figure A1.1 shows the locations of the Cantonment Area and the 6 training areas that make up the VTS-S.

The forest resources occurring within the forestry management units were inventoried. Each management unit was subdivided as appropriate into individual forest stands based on the sharing of common characteristics that served to define each stand. Among the parameters considered to delineate the forest stands were species composition, age, size, and condition. Delineation of the stands was accomplished by both the use of aerial imagery and ground observations of the different timber types and ages. A consistent forest stand numbering system was used throughout the inventory to identify each stand based on the major land features and forest types that characterized each stand.

The forest inventory provides the volumes of sawtimber (in tons and board feet) and pulpwood (in tons and cords) that was available within each stand at the time the inventory was performed in April 2005. The sawtimber is apportioned between pine, pine poles, CNS (chip-n-saw: pine timber that can yield both 2x4s and chips), spruce pine, red oak, white oak, hickory, poplar, cedar, ash, walnut, and miscellaneous hardwood (i.e., all other hardwood species that may be present). The pulpwood is apportioned between pine and hardwoods. The timber volume data is presented on both a per acre basis and as a total per stand for each product class.

The forest inventory also provides supplementary information to better understand the major characteristics of each stand. That information includes:

- Dominant and co-dominant tree species occurring within each stand
- Average basal area and DBH of trees within each stand on a per acre basis
- Average number of snags per acre; the minimum and maximum age of the trees
- A general assessment of the overall health of the stand
- An evaluation of the current condition of the stand
- General remarks on other major characteristics of the stand where appropriate and useful.

The forest inventory determined that a total of 456 acres of VTS-S was covered in forests at the time the forest inventory was conducted in April 2005. Table A1.1 presents summary volume data for the inventoried timber products on a per acre basis and for the entire installation.

The Forest Inventory also revealed that the overall average diameter at breast height (DBH) of trees on the entire installation was 8.3 inches and that the installation had an average basal area of 56.1 square feet per acre. The forest stands on VTS-S are typically dominated by eastern redcedar, red oaks, and other miscellaneous hardwoods such as maples and hackberries, with a substantial amount of green ash in some stands. Red oaks are co-dominant in some stands, as are hickory, sycamore, and black willow. Most stands were characterized by trees ranging from 5-30 years old, but some had trees approaching 40 years in age, while a few stands were dominated by very young trees. The overall health of the forest stands was observed to be good during the April 2005 Forest Inventory.

Table A1.1 Forest Product Volume Summary for VTS-Smyrna Based on the April 2005 Forest Inventory

Timbon	Per Acre		Installation Total		
Timber Product		Board		Board	
Trouuct	Tons	feet	Tons	feet	
Sawtimber					
Pine	1.5	178.2	685	81,348	
Pole	0	0	0	0	
CNS	0.1	13.6	46	6,208	
Cedar	0.1	13.7	46	6,254	
Red Oak	0.8	107.7	365	49,165	
Hickory	0.2	19.9	91	9,084	
White Oak	0.2	26.5	91	12,097	
Ash	0.1	8.8	46	4,017	
Poplar	0.5	53.4	228	24,377	
Walnut	0.1	16.3	46	7,441	
Misc. Hardwood	2.4	316.3	1,096	144,391	
Pulpwood					
Pine	0	0	0	0	
Hardwood	14.9	5.5	6,082	2,511	

Army guidance requires all installations with a forestry program to keep their forest inventories current (i.e., not older than 10 years) when such forests are essential to the mission and/or capable of commercial use. Since the existing forest inventory for VTS-S was conducted in April 2005, the forest resources should be re-inventoried no later than 2015. The inventory intensity should be appropriate at that time to reflect the planned use of the forest and for monitoring the long-term health and sustainability of the forest. In addition to determining the volume of merchantable forest products available on the installation in 2015, the inventory should be directed at evaluating the overall health and characteristics of the forest community and to assessing the effectiveness of the forest management prescriptions that have been implemented during the intervening 10-year period.

3.0 FOREST MANAGEMENT GUIDELINES

Based on the results of the 2005 forest inventory, the health of most of the VTS-S forest stands is judged to be good to excellent. However, despite the relative good health of the majority of the forest stands considered, the stem density in several of the installation's forest communities is so thick that effective military training has become extremely difficult on portions of some of the training areas (i.e., Training Areas 2, 4, and 6) and without significant thinning, the health of many of the forest stands on the installation is expected to begin exhibiting signs of decline within the next 10 years.

The Management Prescriptions section presents the recommended forestry management prescriptions developed for each forest stand occurring within the cantonment area and each of the 6 training areas that comprise VTS-S. The management recommendations are intended to improve conditions for training and

enhance forest resource quality and habitat value. All planned harvests at this time will be thinning to remove smaller trees.

In all harvest activities, pre-commercial or commercial, there will be no timber removal within 100 feet of creek or lake shorelines. A 100 ft buffer will also be maintained along property boundaries except for the 25 ft security line of site clearing required along the fence-line itself.

Generally, no more than 60 acres will be harvested in a given year. In the event that the island portion of TA 2 is harvested, the entire 70 acres (minus buffer zones) will be harvested at one time to minimize impacts on the mudflat that will have to be crossed to access the island. Stands less than 60 acres may be subdivided and harvested in multiple years if training needs dictate on-going access to a portion of the stand.

The use of prescribed fire is also addressed for each forest stand. Recommendations for prescribed burning are almost always restricted to burns that would be directed toward reducing excessive accumulations of fuels to reduce wildfire risks and would be conducted infrequently at intervals of no less than 6 years. Annex 2 should be referred to for information on the weather guidelines that should be considered when conducting such burns and for the management objectives that are to be accomplished by prescribed burning.

3.1 Forest Management Objectives

The individual forestry management recommendations were based upon a consideration of the following broad management objectives developed for the overall forest community occurring on VTS-S.

- Provide appropriate vegetation cover for training needs as determined by mission requirements.
- Maintain a healthy forest ecosystem appropriate to the region through even and uneven aged management techniques. Forest values to be protected or improved are:
 - o Soil conservation and water quality protection
 - Wildlife habitat
 - o Biodiversity
 - o Timber and forest products
- Control invasive pest plants (IPP) for the health of the forest.
- The cedar-dominated stands should be subjected to extensive thinning to reduce stem density, enhance training opportunities, reduce wildfire risks, and promote restoration of native grasses and other herbaceous plants that prefer open areas.
- Create conditions that encourage the establishment of young trees that will be available to regenerate the forest when the existing trees are removed.
- Utilize prescribed fire appropriately for each community types:
 - Prescribed fire should be applied in cedar dominated forest stands only after thinning is accomplished. Thereafter, burns should be directed toward reducing excessive accumulations of fuels to reduce wildfire risks and should be conducted at intervals of 3 years.

o Prescribed fire in bottomland hardwood stands should only be used as necessary for fuel reduction or to meet military mission needs. Harwood stands should be burned no more frequently than every 6 years.

o Stands dominated by grasslands should be burned at 1 to 2 year intervals. Monitoring should be performed at the midpoint between intervals to determine if the interval between burn events should be reduced or increased.

3.2 Timber Harvest Operations

The periodic harvest of timber is the primary measure used to manage forestry resources. The principle purpose of the forest management program on the VTS-S is to support the military mission and ecosystem management goals, while optimizing the forest resource and its associated forest products and benefits. Timber harvest decisions are not to be directed solely to generate revenue.

Timber harvests must be consistent with the military mission and comply with federal laws and policies, including avoiding adverse impacts on sensitive species and cultural resources. Prerequisites for timber harvests include the following:

- A current and approved Forest Management Plan that is normally included in an INRMP.
- National Environmental Policy Act documentation
- Comply with applicable laws
- Be a fiscally sound investment
- Capable of ecosystem sustainability
- Comply with installation safety restrictions
- Consider potential effects on significant archeological resources and historic properties.

The process for conducting a timber sale on VTS-S will start several months prior to harvest time:

- A stand-specific harvest plan will be developed in accordance with this plan (January)
- A Record of Environmental Consideration will be prepared for the harvest plan to satisfy NEPA requirements
- The harvest plan and REC will be sent to the TN SHPO for consideration (before March 1)
- The harvest plan and REC must be submitted to NGB with a Timber Report of Availability (ROA) (by May 30 prior to the fiscal year in which the harvest is planned)

3.3 Pest Management

Trees are susceptible to periodic infestations of insects and fungi that have the potential to result in serious damage to an installation's forest resources and overall landscape. This can result in the diminishment in the quality of the training landscape; economic loss of potential merchantable timber; modification of habitat conditions within the forest ecosystem that could influence wildlife populations; and an increased risk of wildfire. While such infestations are a natural phenomenon, actions may be required on occasion to prevent the spread of the infecting vector and/or remove damaged and diseased trees.

The U.S. Forest Service (USFS) is responsible for protecting forests from insects and disease in cooperation with the owners of forest lands. The DoD and the U.S. Department of Agriculture entered into a Memorandum of Agreement (MOA) in 1990 to conduct forest insect and disease suppression on lands administered by the DoD. Under the MOA, the USFS provides technical assistance and funds to

provide foliage protection, reduce specific insect and disease populations, reduce risk of artificial spread to uninfested areas, and to prevent tree mortality.

Army installations may receive funds from the USFS for forest pest suppression projects under the terms of the MOA. Installations wanting to receive pest management funding should have a biological assessment of the forest resources in questions conducted by the local USFS staff. The biological assessment should recommend the type of technical assistance required and management actions that could be pursued to address the pest problem. This could include population monitoring, surveys, biological evaluations, determination of trends and projected damage, and consideration of environmental and economic impacts. Approximately one year is required before funds are received for approved requests. The USFS funds are provided to the installations through Army channels to the proponent organizations for distribution to the appropriate installations. In the case of the TNARNG, pest management funds are received from the NGB.

3.4 Salvage of Disaster Damaged Trees

Natural weather phenomena such as tornadoes and ice storms can have a severe impact on forests. For example, large swaths of trees can be uprooted and/or their trunks broken above the ground by tornadoes, while large ice storms can create extensive alterations in the forest canopy by damaging limbs and small branches. If the damage to trees is significant and widespread, individual trees can be weakened and become more susceptible to disease and parasites in the years following the weather event. That damage can reduce growth rates and possibly even result in the death of individual trees.

If the damaged trees represent a significant economic loss or if the physical aftermath creates a safety hazard, impediment to training, or threat of insect infestation, it may prove prudent to undertake salvage operations in an attempt to recover as much of the lost volume and value of the damaged timber as possible. Salvage actions must be pursued relatively quickly following the disaster to prevent the deterioration in the quality of the damaged wood so as to recover as much economic value as possible. Even though prompt action is needed, the environmental evaluation requirements are typically not waived. In the event a salvage harvest is deemed necessary, TNARNG will coordinate with USACE to conduct the necessary environmental review and emergency harvest procedures.

4.0 ENVIRONMENTAL CONSIDERATIONS IN FOREST MANAGEMENT

All timber sales must be consistent with all applicable environmental laws and regulations. Experience has shown that cultural resources (i.e., historic and/or archaeological) and endangered and threatened species issues have the greatest potential to affect forestry management operations, including timber sales.

4.1 Cultural Resources

Forest management activities must not negatively impact cultural resources on the VTS-S. Several aspects of timber management have the potential to affect cultural resources, including timber harvest operations, site preparation and planting, and prescribed fire. Cultural resources investigations (Phase I survey in 1999 and Phase II survey in 2005) have identified two archaeological sites that are eligible for listing in the National Register of Historic Places, as well as other sites considered ineligible. These sites are identified in the TNARNG GIS system and will be incorporated into forest management planning. All efforts will be made to minimize any impacts on known cultural resources.

The known archaeological sites, whether eligible or not, will be excluded from ground-disturbing activities unless full consultation with the Tennessee State Historic Preservation Officer (SHPO) has been Integrated Natural Resources Management Plan

A1-7

VTS-Smyrna

conducted for the project. Such activities include, but are not limited to, the construction of plowed fire breaks (see Annex 2, Figure A2.1 for "no plow zones"), the use of dozers or other heavy equipment to clear stumps and logging slash, and the use of mechanical planting equipment. Cannon cemetery will be protected from damage during forestry activities by maintaining a 50 foot no-harvest buffer zone surrounding it.

This plan will be submitted for review to the Tennessee SHPO prior to implementation. In addition, the SHPO will be contacted for comments on the annual report of timber availability submitted each year for timber sale planning. Other forestry projects which have the potential to impact known cultural resources on the VTS-S will be coordinated with the SHPO as appropriate.

4.2 Sensitive Species

Chapter 3 of the INRMP contains information on sensitive species occurring or having the potential to occur on the installation based on information obtained from the Tennessee Division of Natural Heritage and on-site surveys. The VTS-S has no known resident federally listed threatened or endangered species. Two species that have been documented on the training site – the meadow jumping mouse and the sharpshinned hawk – have partial federal status, indicating that a subspecies of each taxa is designated as threatened or endangered in a portion of its national range. The populations found in Tennessee, however, do not include this subspecies and have been determined to be secure at this time. These two species are listed as deemed in need of management by the state of Tennessee. A number of other species of concern (see Table 3.5) have been documented within a 5-mile radius of VTS-S, but have not yet been observed on the facility.

Almost all of the plant species and some of the animals listed in Table 3.5 prefer cedar glade habitat. Although there is considerable cedar habitat present on VTS-S (particularly in Training Area 2), much of it is overgrown with high stem densities and considerable branching. These conditions make the habitat unsuitable for most of the sensitive species to thrive on the installation. The forest management measures described in Section 6 of this annex include actions that could be taken to improve habitat conditions for these species.

If any federally listed species are found to be regularly utilizing the VTS-S, consultation with the USFWS will be initiated to ensure that further forest management and other natural resources activities will not negatively impact the species. Efforts will also be made to protect any state-listed threatened or endangered species that may be found on the training site through coordination with the Tennessee Wildlife Resources Agency (TWRA) and the Tennessee Natural Heritage Program.

4.3 Forestry Best Management Practices

Protection of watersheds and water quality during forest management activities can be a significant concern. Forestry practices can generate nonpoint source (NPS) pollution including sediment, organic matter, pesticides, nutrients, and elevated water temperatures. Removal of or damage to vegetative cover can increase runoff and erosion. The Stewart Creek embayment of the J. Percy Priest Lake is a major landscape feature at VTS-S, with significant portions of all six training areas bordering the lake's shoreline at various locations on the installation. The entire installation drains into the embayment.

The headwaters of Stewart Creek originate upstream of VTS-S. The installation represents the most downstream portion of the drainage basin before the stream flows into J. Percy Priest Lake. The area contained in the installation represents only a small portion of the Stewart Creek Basin's total drainage area. Much of the basin upstream of VTS-S has been developed as part of the urban sprawl associated with Nashville. The installation's training areas represent the most significant remaining undeveloped Integrated Natural Resources Management Plan

A1-8

VTS-Smyrna

blocks of land in the Stewart Creek Basin and serve as a buffer between the lake's shoreline and surrounding land uses.

Forestry Best Management Practices (BMPs) have been developed to reduce the adverse effects of forest operations on ecosystems and to protect water quality. A BMP is a practice or combination of practices considered to be the most effective means of preventing or reducing the amount of pollution by nonpoint sources to a level compatible with water quality goals and protecting fish and wildlife populations and habitats. BMPs will be applied to all timber management activities on the VTS-S.

The Tennessee Division of Forestry has adopted BMPs for forestry operations to prevent the impairment of water quality in the State's streams. The Tennessee BMPs are offered as nonregulatory guidelines to be used during the construction of roads, log landings, and skid trails to minimize the environmental impact of forest management activities. The BMPs are summarized in Table A1.2 and are available in manual form at http://www.state.tn.us/agriculture/forestry/bmpmanual.html. Although the BMPs are offered as guidelines, the State of Tennessee has firm expectations that appropriate BMPs will be employed in all forestry operations. Under the Tennessee Water Quality Control Act as amended in 2000, the Tennessee Department of Environment and Conservation has the power to issue a stop work order if a timber harvesting operation is determined to pollute waters of the State because a logger failed or refused to implement BMPs.

Table A1.2: Forestry Best Management Practices for VTS-Smyrna. (From Guide to Forestry Best Management Practices in Tennessee. 2003. Tennessee Department of Agriculture, Division of Forestry.)

Forestry Practice	Activity/Resource	BMP	
Forest	Locating Roads	Use soil surveys and topographic maps to develop plan.	
Roads		Use existing roads to minimize length of road construction.	
		Locate roads as far from water bodies as possible.	
		Avoid locating roads at confluence of streams.	
		Avoid building roads in streamside management zones and sensitive areas.	
		Avoid or minimize stream crossings. When that is not possible, crossings	
		should be constructed at right angles.	
		Locate roads on upper slopes near ridge crests to promote drainage, but avoid	
		top of ridges.	
		Fit roads to topography by following natural contours and keep grade	
		between 2 and 12 percent. Avoid road sections with 0 percent grade.	
	Constructing	Complete construction several weeks in advance of use by logging traffic to	
	Roads	allow road bed time to settle.	
		Avoid construction during wet weather.	
		Construction grades on 2 to 12 percent slopes where possible. Steeper slopes	
		should be used for only short distances where adequate drainage structures are provided.	
		Runoff from roads should not directly discharge into streams.	
		Minimize runoff at stream crossings.	
		Control drainage from roads by using appropriate design techniques: varying	
		grades, crowning, outsloping, wing ditches, sediment control structures,	
		broad-based dips, water bars, water turnouts, and/or cross-drain culverts.	
		Push cleared trees and brush to downhill side of road to assist in trapping	
		sediment.	
		Maximize sunlight exposure to road surface.	
		Minimize road width, right-of-way, and stream crossings to minimize soil	

Forestry Practice	Activity/Resource	BMP
		disturbance
		Revegetate exposed soils in potential problem areas that could generate sediment.
	Road Retirement	Construct water bars or other drainage structures immediately after active logging has ceased.
		If logging will be delayed, construct temporary drainage and erosion control structures.
		Remove temporary bridges, culverts, and pole fords.
		Remove sediment and debris from dips, ditches, and culverts.
		Use mulch and/or seed with lime and fertilizer to prevent soil erosion.
Streamside	Perennial and	Streamside Management Zone (SMZ) planning should be done before
Management Zones	Intermittent Streams	beginning timber harvest. Mark SMZ boundary prior to harvest.
(SMZs)		0.477 111 111 11 111 111 111 111 111 111 1
		SMZ width will be a minimum of 50 feet between disturbed area and top bank, with 20 additional feet for each additional 10% of slope. This applies
		to both sides of the waterway.
		If trees are harvested in SMZ, maintain 50 percent canopy cover or greater.
		Do not use stream channels as roadways for equipment.
		Harvest of timber on training site's islands will be done only during winter pool.
		Avoid equipment operation within SMZ; harvested trees should be cabled or winched out.
	Ephemeral	Avoid skidding within drains during wet conditions.
	Streams or Wet	Avoid locating roads in drains except when necessary for crossings.
	Weather	Do not empty road runoff into drains.
	Conveyances	Minimize soil exposure and compaction to protect ground vegetation.
	Sensitive Areas	Avoid skidding in these areas.
		Avoid locating roads in these areas.
		Do not empty road runoff into drains.
	~ .	Minimize soil exposure and compaction to protect ground vegetation.
Stream crossings	Crossings	Avoid or minimize stream crossings. When that is not possible, crossings should be constructed at right angles.
		Locate crossings on straightest stream sections.
		Avoid locating crossings at confluence of streams.
		Design to minimize disruption of movement of aquatic life.
		Approaches should be graveled and should rise away from streams to
		minimize erosion,
		Install broad-based dips and wing ditch turnouts to turn water off roads
	Fords	Use fords for haul roads only, not for skid trails.
	rolus	Locate fords where stream banks are low.
		Fords should have a solid bottom.
		Where necessary, use gravel to establish low water crossing.
	Culverts	Permanent culverts should be sized to accommodate the area to be drained.
		Temporary culverts may be smaller, but must be removed after completion of
		logging. Install culverts in a manner that minimizes disturbance of stream. Stabilize
		fill material with riprap and/or vegetation.
		Inspect culverts periodically to ensure they are free of blockages.
		Install culverts on grade with bottom of channel to allow movement of
		aquatic life.

Forestry Practice	Activity/Resource	BMP	
Bridges		Locate bridges across narrow points of stream and on firm soils.	
		Protect banks from sloughing during construction.	
		Remove temporary bridges.	
		Do not cover bridges with soil.	
		Use temporary bridges for skid trails to prevent equipment and logs from	
		entering stream channels.	
Log	Log Landings	Locate landings outside of SMZs and away from streams and sensitive areas.	
Landings		Slope landings 2-5 percent to allow for drainage.	
		Prevent debris and fuels/lubricants from being washed by runoff into streams.	
		Re-vegetate landings after use if they pose a potential water quality problem.	
		Install drainage and sediment control structures to divert runoff.	
Skid Trails	Skid Trails	Minimize number of skid trails by using existing trails.	
		Locate skid trails on slopes 2 to 30 percent. Steeper slopes can be used for	
		short distances if water control/drainage structures are provided.	
		Runoff from skid trails should not discharge into a stream.	
		Control runoff by varying trail grade, water bars, wing ditches and/or	
		sediment control structures.	
		Prevent runoff associated with stream crossings.	
		Avoid skidding across streams, drains, and sensitive areas.	
		Use culverts or temporary crossing structures.	
		Do not use fords to skid across streams.	
		Do not operate equipment in streams.	
		Avoid skidding directly up or down hill, but follow contours or "zigzag" if	
		possible.	
		Use low ground pressure tires on skidders when available and concentrate	
		skidding as much as possible on a few primary skid trails to minimize site	
		disturbance and soil compaction.	
		After completing logging, remove temporary bridges and culverts, sediment	
		and debris from dips, ditches, and culverts, and revegetate problem areas.	
		Use mulch and/or seed with appropriate amounts of lime and fertilizer when	
		needed to prevent soil erosion.	
		Avoid ruts that risk channeling water into a stream.	
Logging	Disposition of	Trees should not be felled in or across streams.	
Debris	Debris	Pull treetops far enough from waterways to prevent them from being washed	
		in during high water.	
		Do not drag trees and tops through a stream channel.	
		Do not remove stumps and roots from stream banks.	
Servicing	Oils and fuels	Prevent oil and fuel spills. If a spill occurs, clean up all spilled materials and	
and		contaminated soils and dispose of both properly. Notify Tennessee	
Maintaining		Department of Environment and Conservation of spill incident.	
Equipment			
Site	Mechanical	Choose site preparation method that will expose and disturb as little bare soil	
Preparation as possible.		as possible.	
for Tree		Establish SMZs to minimize sediment entering streams.	
Panting		Carry out all mechanical site preparation operations and tree planting along	
		the contour of the land.	
		Slopes over 30 percent should be hand planted and should not be subjected to	
		mechanical site preparation.	
	Chemical	Favor chemical methods over mechanical methods on steep slopes and	
		erodible soils to control undesirable vegetation.	
		Follow all EPA label instructions	
	1	Never apply pesticides directly to water except when registered for	

Forestry Practice	Activity/Resource	ВМР	
Tructice		application over water.	
		Establish SMZ to minimize chemicals entering streams.	
		Avoid use of chemicals in or near sensitive areas.	
		Consider weather conditions and equipment capabilities to avoid herbicide	
		drift.	
		Calibrate spray equipment to apply chemicals uniformly and in correct	
		quantities.	
		Prevent chemical leaks from equipment and check equipment.	
		Mix and load chemicals outside of SMZs and sensitive areas.	
		Rinse spray equipment and discharge rinse water only in areas that are part of	
		the application site. Never rinse tanks or sprayers in or near streams	
		Dispose of chemical containers according to label instructions.	
Prescribed	Preparation	Locate windrows well away from drains to prevent materials from being	
Fire		washed into streams.	
		Construct fire lines on the contour in advance of prescribed burning.	
		Plow fire lines only as deep and wide as necessary to control the spread of the	
		prescribed fire and to minimize soil disturbance.	
		Construct water bars and wing ditches at appropriate intervals on firelines to	
		turn water into adjacent undisturbed areas.	
Fertilization	Application and	Determine appropriate amounts and types of fertilizer needed before	
	Clean Up	application.	
		Consider weather conditions and equipment capabilities to avoid drift into	
		SMZs.	
		Conduct all on-site fertilizer handling away from waterbodies, wells, ditches,	
		and sensitive areas.	
		Clean up and/or contain all fertilizer spills immediately.	
		Dispose of fertilizer containers and/or excess fertilizer according to	
		applicable governmental regulations and label requirements.	

4.4 Monitoring and Inspections

Monitoring is a key element in ecosystem management. Army forest managers are required to balance increasing demands for resource use, such as military training, forest product sales, biodiversity conservation, and, where applicable, recreation use of military lands. The VTS-S forestry program should be periodically monitored to: (1) assess whether or not forest management objectives are being met; and (2) detect trends in forest health and condition in response to the forest management actions proposed.

Forestry program monitoring on the VTS-S will include:

- The progress of each timber sale should be monitored to assure that the harvest is being conducted in accordance with the terms of the contract. Monitoring should be coordinated with the USACE's Mobile District if the timber sale is administered by the USACE. At the conclusion of the timber harvest, a final inspection of the site should be conducted jointly by the USACE and the TNARNG to assure the cut was conducted in accordance with the contract stipulations to allow release of the buyers' bond.
- Effective management requires feedback on the results of the management activities. The necessary assessment may be conducted specifically for the forestry program or as a part of another program area. The VTS-S forests will be monitored to assess:

> Whether the overall condition of the forest is meeting military mission requirements

- > The effects of training activities on forest resources
- Response to forest management activities
- ➤ Wildlife habitat quality
- > Influence of forest management on sensitive species
- > Impacts on cultural resources
- > Erosion problems related to timber management practices and the success of repair efforts
- Any areas affected by disease or insect infestations (particularly southern pine beetles during summer months)
- > Storm or other natural damage
- ➤ Invasive pest plant problems
- > Fuel loads on the forest floor and the risk for wildfires
- > Areas for inclusion in future timber ROAs
- The baseline forest inventory was conducted for VTS-S in 2005. Forest resources should be re-inventoried in 2015. If that work is to be accomplished by contract, adequate advance time should be allowed to prepare the scope of work and to award the contract by that timeframe. The 2015 inventory should include a specific task requiring a comparison of the forest condition in 2015 with the results of the 2005 inventory to determine the direction the installation's forest is headed; how effective management measures have been in assuring a quality forest is provided; and identifying adjustments in the long-term management goals in the installation's forest management program.

5.0 MANAGEMENT PRESCRIPTIONS

The following stand descriptions and management prescriptions are based on the 2005 forest inventory. All planned harvests will thin smaller trees to open up the stands for training purposes, to release existing dominant and subdominant trees for further growth, and to encourage germination and seedling growth for advance regeneration.

Generally, no more than 60 acres will be harvested in a given year. In the event that the island portion of TA 2 is harvested, the entire 70 acres (minus buffer zones) will be harvested at one time to minimize impacts on the mudflat that will have to be crossed to access the island. Stands less than 60 acres may be subdivided and harvested in multiple years if training needs dictate on-going access to a portion of the stand.

As the Cantonment area is heavily developed and Training Area 1 is maintained as a regularly mown grassy field, these areas are not considered further in the VTS-S forest management plan.

In all harvest activities, pre-commercial or commercial, there will be no timber removal within 100 feet of creeks or J. Percy Priest Lake. A 100' buffer will also be maintained along property boundaries except for the 25' line of site clearing required along the fence-line itself.

5.1 Training Area 2

With 217 acres on the mainland, Training Area 2 is the largest of the VTS-S's six training areas. Training Area 2 lies along much of the installation's eastern boundary and about half of the northern boundary. The western boundary of the mainland portion of the training area is formed by the shoreline of the J. Percy Priest Lake. A large island in the lake is also considered a part of Training Area 2, although it is rarely utilized for training. The island is approximately 71.3 acres in size.

Training Area 2 supports two forest stands: a bottomland hardwood dominated forest at the lower elevations bordering the lake shoreline and a cedar dominated forest in the upland areas. The cedar dominated stand has a high stem density with low branching that makes it almost impenetrable, which severely limits training activities.

A network of sinkholes has been identified in the northeastern corner of TA2; this 23 acre portion of the training area will be excluded from all timber harvests. An approximately 10-acre tract along the training area's southern boundary is maintained in an open condition for equipment training and storage.

Stand Descriptions

Stand s0201 is a 126.3-acre immature upland cedar and hardwood forest occurring on the higher upland areas on the mainland portion of the training area and covering the island as well. The stand is dominated by cedar and oak and contains a few pines. The trees range in age from 10 to 30 years. Stem density is high among the cedars, with numerous low branches. The overall health of the stand is excellent but will only decline over the next ten years without management.

Stand s0201(d) is the 71 acre continuation of the immature upland cedar and hardwood forest located on the island.

Stand s0202 is a 78.2-acre mature hardwood forest occurring at the lower elevations of the training area along the lake. The stand is dominated by red oak and miscellaneous hardwood species, with a mix of hickory, poplar, walnut, and pine. The trees range in age from 30 to 50 years. The overall health of the stand is good.

Forest Management Prescription

Stand s0201. This stand will be thinned by removing all cedar trees that are less than 16 inches in diameter at breast height (DBH). This will allow room for the remaining trees to grow and assist in training them. During the thinning operation, all hardwoods will be left regardless of size. Large portions of the stand are covered in almost pure growths of redcedar. Such areas need to be opened up to allow other species to seed in. Where a preferred hardwood seed source exists, openings may be up to 2 acres in size.

Field training should improve considerably once small cedars are thinned out, allowing for greater maneuverability and providing better sight lines. The stand will be divided into two sections to be thinned in different years in order to meet the 60 acres per year guideline.

The island portion of stand s0201 can be accessed only by watercraft during summer months. During winter drawdown of the lake, the island may be reached by crossing a mudflat that is approximately 400 to 500 feet wide. Thinning operations on this island are not a priority as it is rarely used for training exercises; however, any future timber harvests to occur on the island will be conducted during winter Integrated Natural Resources Management Plan

A1-14

VTS-Smyrna

months when lake water level is at winter pool. Skid bridges will be used to cross the mudflats. Upon completion of harvest, all materials used in construction of skid bridges must be completely removed from the crossing and carried offsite or disposed of in an appropriate manner. See Best Management Practices listed in Table A1.2 for further guidelines regarding timber harvesting in sensitive areas.

Following thinning of this stand, prescribed burning can be done once every 3 years to prevent the accumulation of highly combustible forest fuels. No burning should be attempted prior to thinning because of the extreme fire hazard associated with the dense cedar stands.

Stand s0202. This stand will be thinned from below by removing all trees that are not in the dominant or co-dominant crown class. The goal would be for tree crowns to not touch each other on at least three sides. Some of the co-dominants may be removed to allow more room for the remaining trees to grow. The stand will be divided into two sections to be thinned in different years in order to meet the 60 acres per year guideline.

Several small wetland areas occur along the shores of J. Percy Priest Lake. Trees may be harvested from these areas in accordance with the prescription; however, equipment use within the wetland will be minimized to avoid soil disturbance. Harvesting operations will occur in this stand only during winter drawdown of the lake in order to minimize impacts to soils. As with all other harvests, a 100 foot non-harvested buffer will be maintained along the shore of the lake and the property boundary.

Prescribed burning may be done every 6 years for fuel reduction if necessary. Burning should be conducted in strict accordance with the weather guidelines listed in Annex 2. No burning should be performed before the thinning is done.

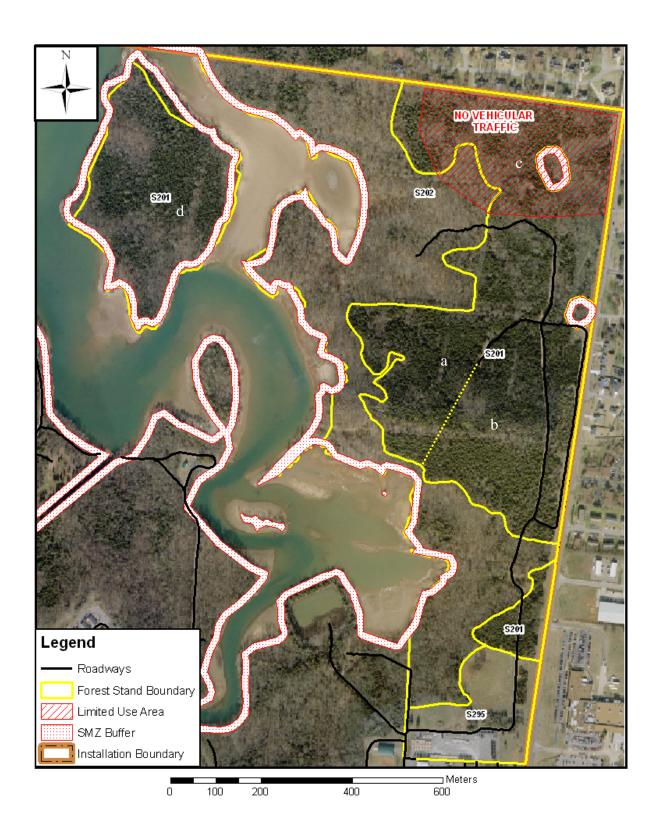


Figure A1-2: Forest stands in Training Area 2 on VTS-Smyrna.

5.2 Training Area 3

Training Area 3 is 74-acre site that is bounded on the north, west, and south by the impounded portion of Stewart Creek and on the east by Training Area 2 and an element of the cantonment area. Part of this area was used as a landfill for various types of refuse when the installation was operated as Sewart Air Force Base (AFB) by the U.S. Air Force. For the purposes of this Forest Management Plan, TA3 also contains the remains of the former AFB sewage treatment lagoon (actually in TA2). Because of these contamination issues, the TNARNG does not use this area for active training. An area totaling less than 10 acres along the training area's eastern boundary contains structures associated with the installation's cantonment area and is permanently maintained in an open condition. A single forest stand covers 68.4 acres (92 percent) of the training area.

Stand Description

Stand 01 is a 68.4-acre stand of immature bottomland hardwood forest occurring on the relatively low elevations that characterize most of the site. The stand is dominated by red oak and white oak, with a mix of hickory, poplar, walnut, and a few pines. The trees range from 10 to 25 years in age and are the result of ecological succession over the years since the site was maintained in a cleared condition by the U.S. Air Force. The overall health of the stand is excellent.

Forest Management Prescription

Stand s0301 will be thinned by removing all trees that are less than 14 inches DBH. This will allow room for the remaining trees to grow, plus aid in training. If, by following this DBH guideline, thinning would create an opening of 1 acre or greater in size, some of the trees smaller than 14 inches should be retained to maintain forest coverage of the area unless areas of this size are desired for specific training purposes.

Training Area 3 contains both bottomland hardwoods and upland redcedar woodlands. The bottomland hardwoods cover the lower elevation areas that border the J. Percy Priest Lake shoreline. The cedar woodlands occupy the higher elevation areas and are relatively dense, with numerous other woody shrubs and other hardwood species being intermingled among the cedars. The area does contain some small openings that are covered in grasses and other herbaceous plants. Although the training potential of Training Area 3 would definitely benefit from selective thinning of the cedars and other woody species and the subsequent application of prescribed fire, use of this area for training has been impeded by historic waste disposal issues that date back to the prior occupation and use of the installation by the U.S. Air Force. Until the waste-related issues are resolved, Training Area 3 will be designated as a No Burn Area. In addition, prior to conducting any prescribed burns in adjoining portions of Training Area 2 firebreaks will be constructed around known landfill sites in Training Area 3.

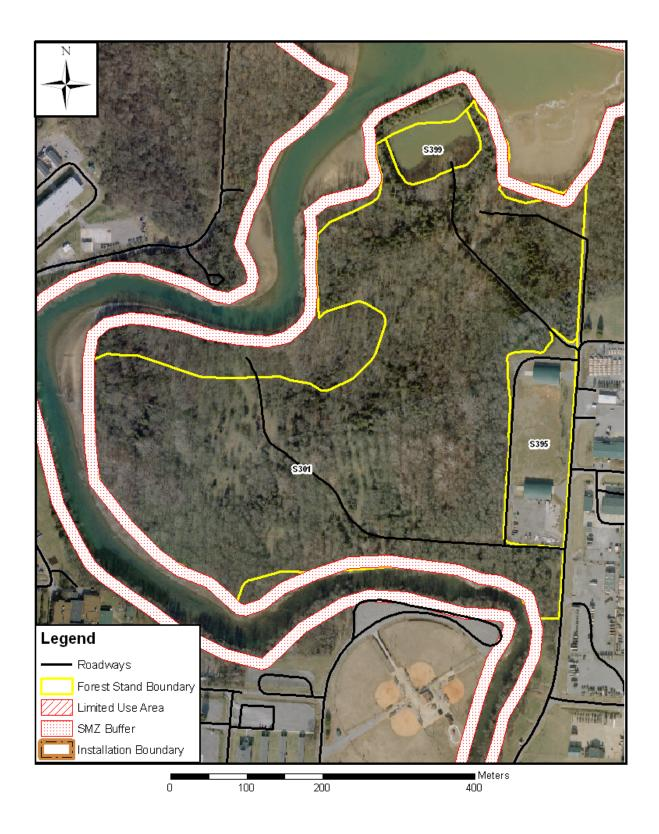


Figure A1-3: Forest stands in Training Area 3 on VTS-Smyrna.

5.3 Training Area 4

The 55 acres comprising Training Area 4 occur as broad peninsula protruding north into the waters of J. Percy Priest Lake. Smyrna Airport is located to the south, and Training Areas 5 and 6 to the east and west, respectively. The 2005 Forest Inventory determined that only one forest stand with a diverse assemblage of individual tree species occurs on the site. The interior of the training area supports a savannah-like grassland with numerous cedar trees being scattered throughout the open area. A small portion of the training area nearest to the airport is maintained in a permanent grassed condition

Stand Description

Stand s0401 consists of 42.2-acre immature upland pine and hardwood forest. The stand is dominated by red oak and white oak, with a mix of hickory, cedar, and a few pines. The site appears to have been a former open field that naturally regenerated over several decades. The trees range in age from 10 to 30 years. The hardwood species are more dominant at the lower elevations along the lake shoreline, while cedars are more abundant on the interior upland areas. Although the overall health of the stand is excellent, its condition will decline without management

Forest Management Prescription

Stand s0401 will be thinned by removing all trees that are less than 10 inches DBH. This will allow room for the remaining trees to grow, plus aid in training of the trees that are left. If following this DBH guideline would create an opening of 1 acre or greater in size, some of the trees smaller than 10 inches should be retained to maintain forest coverage of the area.

Following thinning, the frequency of prescribed burning would depend upon the primary vegetation assemblage occurring within specific portions of the training area. For example, hardwood dominated sites should be burned no frequently than every six years, cedar and cedar grassland associations every 3 years, and permanently maintained open grassed areas once a year or every other year. Prescribed burns should be conducted with the objective of preventing excessive accumulations of organic fuel loads. No burning should be attempted prior to thinning because of the extreme fire hazard associated with the dense cedar stands.

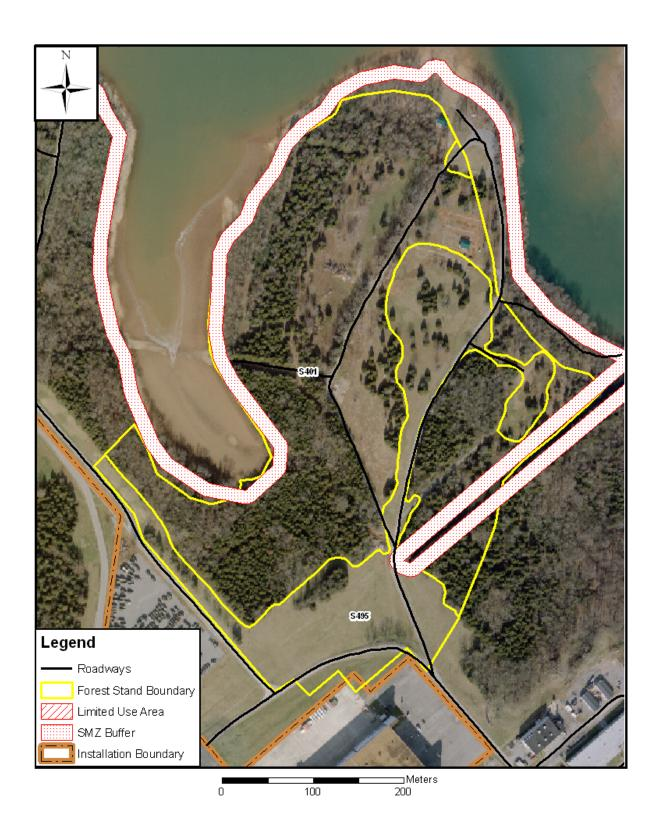


Figure A1-4: Forest stands in Training Area 4 on VTS-Smyrna.

5.4 Training Area 5

Training Area 5 is 54 acres in size. It is a peninsula that extends to the north and east into the upstream reaches of the Stewart Creek Embayment of J. Percy Priest Lake. The overall training area includes a small island that is approximately 4.4 acres in size. Almost 94% of the training area is forested and is designated as a single stand for forest management purposes. The training area is bounded to the west by Training Area 4 and to the south by a portion of the installation's cantonment area.

Stand Descriptions

Stand s0501 is a 50.6 acre mature pine and hardwood forest. The stand is dominated by pines and miscellaneous hardwoods. The hardwoods are more common at the lower elevations, while the pines are more abundant at the higher elevations on the site. The trees range in age from 10 to 35 years. The overall health of the stand is judged to be good.

Forest Management Prescription

Stand s0501 will be thinned by removing all trees that are less than 10 inches DBH. This will allow room for the remaining trees to grow, plus aid in training of the trees that are left. If following this DBH guideline would create openings of 1 acre or greater in size, some of the trees smaller than 10 inches should be retained to maintain forest coverage of the area.

This training area contains a small island just north of the boat ramp. During summer months, this island can be accessed only by watercraft. During winter drawdown of the lake, the island may be reached by crossing a mudflat that is approximately 50 feet wide. Thinning operations on this island are not a priority as it is rarely used for training exercises; however, any timber harvests to occur on the island will only occur during winter months when lake water level is at winter pool. Skid bridges will be used to cross the mudflat. Upon completion of harvest, all materials used in construction of the skid bridge must be completely removed from the crossing and carried offsite or disposed of in an appropriate manner. See Best Management Practices listed in Table A1.2 for further guidelines regarding timber harvesting in sensitive areas.

Following thinning, prescribed burning can be done once every 6 years for fuel reduction. Burning should be accomplished in strict accordance with the weather guidelines listed in the Prescribed Fire Plan (see Annex 2). This will minimize the potential for damage to the hardwoods.

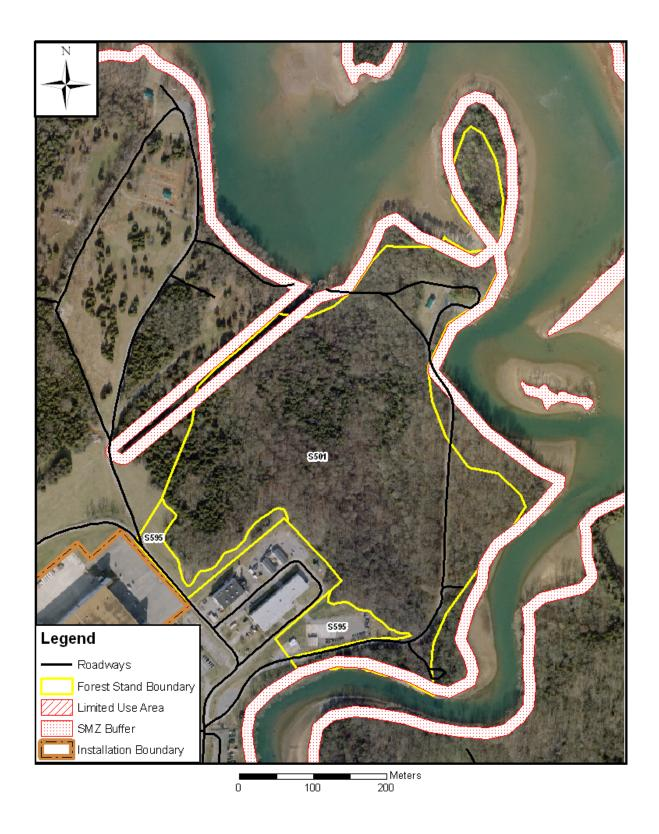


Figure A1-5: Forest stands in Training Area 5 on VTS-Smyrna.

5.5 Training Area 6

At 110 acres, Training Area 6 is the second largest of VTS-S's six training areas. Over half of the training area is bordered by J. Percy Priest Lake to the east and north. Undeveloped lands and agricultural property lie adjacent to the western boundary, while Smyrna Airport property forms the southern boundary. Two large open areas are maintained in permanently grassed conditions for training purposes. The southernmost of these open areas contain the small arms firing range and associated buildings. Although the 2005 Forest Inventory designated the forested area on TA6 to be a single stand for forestry management purposes, two principal vegetation associations actually occur within the area. The lower elevations are dominated by hardwoods, while the higher elevations are covered in open savannah-like prairie habitat within which cedar trees are abundant. The Cannon Cemetery is located on the most northern point of land extending into the lake.

Stand Description

Much of the 90.8 acres found in Stand s0601 is characterized as an immature upland pine and hardwood forest. The lower elevations within the stand are dominated by miscellaneous hardwoods, with a mix of hickory, white oak, poplar, walnut, and a few pines. The higher elevation areas support a considerable amount of cedar. The trees range in age from 10 to 50 years, with the oldest trees typically being hardwood specimens occurring along the lake shoreline. The present overall health of the stand is considered to be excellent for the hardwood component, but poor for the cedars due to over-stocking in some areas.

Forest Management Prescription

Stand s0601: The hardwood component of this stand will be left as is for the next 10 years. After the next Forest Inventory update is prepared, the management prescriptions for this stand will be reconsidered. The eastern redcedar component on approximately 25 acres will be lightly thinned to enhance the utility of the area for military training purposes and to promote the expansion of native prairie grasses.

Prescribed burning in hardwood component may be accomplished every 6 years to reduce forest fuels. Burning within the cedar component should be attempted every 3 years to inhibit the spread of cedars and other undesirable scrubby vegetation. To the extent possible, the open areas in TA6 could be burned every year. All burning should be undertaken in strict accordance with the weather guidelines listed in the Prescribed Fire Plan (see Annex 2) to minimize both damage to the hardwoods and the potential for fire to escape to off-installation lands.

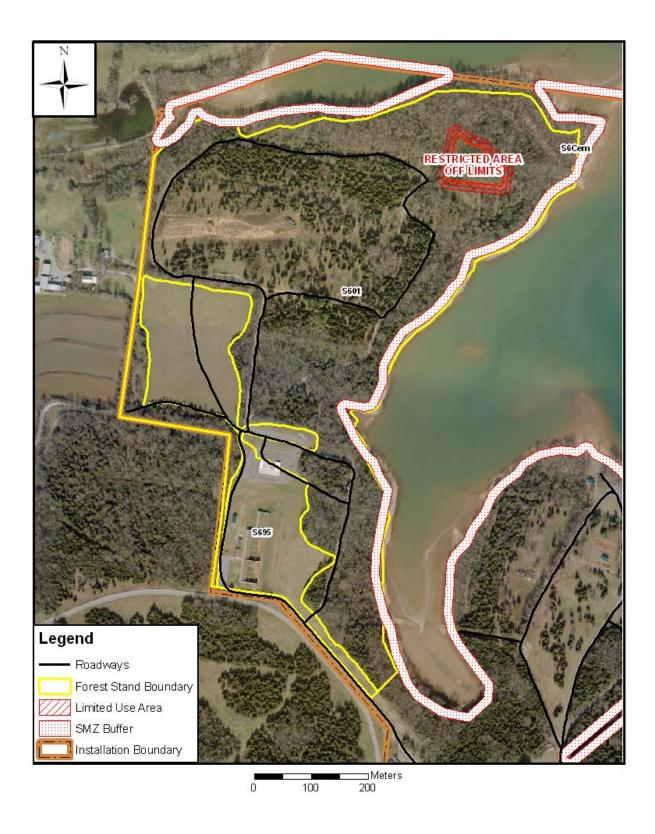


Figure A1-6: Forest stands in Training Area 6 on VTS-Smyrna.

6.0 RECOMMENDED IMPLEMENTATION SCHEDULE

A total of six individual forest stands have been designated on VTS-S, with one stand subdivided into 3 management sections. In general, the overall health of the installation's forest resources is considered to be relatively good. Despite the good health of the forest stands observed at the time the Forest Inventory was conducted in April 2005, the conditions are anticipated to decline over the next five to ten years if the stands are not thinned.

Due to the relatively young age composition of the forest associations occurring over most of the training areas, it appears that much of the installation was once maintained in cleared condition. This may have occurred prior to 1970 when the installation was managed as the Sewart AFB by the U.S. Air Force. Since the TNARNG assumed control of the installation property in 1970, the process of ecological succession has allowed forest communities to become established, and in some cases the present stem density is so thick that effective military training has become extremely difficult on portions of some of the training areas (e.g., Training Areas 2, 4, and 6). As a result, many of the forest stands are in need of thinning to improve conditions for training.

Generally, no more than 60 acres will be harvested in a given year. In the event that the island portion of TA 2 is harvested, the entire 70 acres (minus buffer zones) will be harvested at one time to minimize impacts on the mudflat that will have to be crossed to access the island. Stands less than 60 acres may be subdivided and harvested in multiple years if training needs dictate on-going access to a portion of the stand.

Table A1.3 lists stands in order of the priority of treatment for the first ten years of management. Harvests may skip a year, depending on site access, and so this list may not be completed within ten years. This schedule is subject to change based on military mission needs and updated forest inventory data. A resurvey of the VTS-S forest stands is scheduled for 2015. This plan and the harvest priority will be revised as dictated by the results of the new inventory.

Application of prescribed fire should be an important management tool in the management of VTS-S's forest resources, particularly for those areas that are dominated by thick growths of cedar. See Annex 2 for information on the individual burn units into which the forest stands are recommended to be divided, and the intervals that should be considered between burn operations for the respective units.

Table A1.3:	Timber stand	harvest prio	ority for V	ΓS-Smyrna.

Training	Stand &	Acres	Primary Management Action
Area	Section		
2	s0201(b)	32	Thin redcedar <16"
4	s0401	42	Thin <10"
5	s0501	51	Thin <10"
2	s0201(a)	35	Thin redcedar <16"
6	s0601	25	Thinning
2	s0202	78	Thin below dominant/subdominant
3	s0301	55	Thin <14"
2	s0201(d)	71	Thin redcedar <16"

ANNEX 2

WILDLAND FIRE MANAGEMENT PLAN VTS-SMYRNA

Wildland Fire Management Plan

VTS-S

Tennessee Army National Guard

Prepared By

Trenton Girard
USDA Forest Service
100 Van Morgan Drive
Golden Pond, KY. 42211

Reviewers

Laura P. Lecher, Natural Resources Manager
MAJ Andrew T. Grubb, Training Site Manager
LTC Gary Herr, Training Site Commander
COL James B. Bishop, Deputy Chief of Staff, Engineers
COL Darrell Darnbush, Deputy Chief of Staff, Operations
BG Robert A. Harris, Assistant Adjutant General

Endorsement

MC Town M. Hoston		
MG Terry M. Haston		
Adjutant General, TNARNG	Signature	Date

TABLE OF CONTENTS

1.0 Introduction	A2-6
1.1 Goals and Objectives	A2-6
1.2 Key Definitions	A2-6
1.3 Location and Physical Features	A2-7
2.0 Program Overview	A2-8
2.1 Organizational Structure and Responsibilities	A2-8
2.2 Interagency Cooperation and Mutual Agreements	A2-8
2.3 Personnel	A2-8
2.4 Available Equipment	A2-8
Table A2.1: Available Fire Equipment at VTS-S	. A2-9
2.5 Funding Requirements	. A2-10
2.6 Public Relations	. A2-10
2.7 Environmental Review	. A2-10
3.0 Safety and Emergency Operations	A2-10
3.1 Risk Assessment Process	. A2-11
Table A2.2: Fire Danger Rating	. A2-13
3.2 Personnel Training and Certification	. A2-12
3.3 Physical Fitness Standards	. A2-12
4.0 Fire Factors	. A2-13
4.1 Fire History	
4.2 Mission Considerations	
4.3 Natural and Cultural Resources Considerations	. A2-14
Figure A2.1: No-Plow/No Burn Zones on VTS-S	. A2-16
4.4 Fire Regime	A2-17
4.5 Fuel Types	
Figure A2.2: Fuel Types on VTS-S	. A2-19
5.0 Wildland Fire Control	A2-20
5.1 Suppression and Prevention	. A2-20
5.2 Detection	A2-21
5.3 Dispatch Procedures	. A2-21
5.4 Communications Plan	. A2-21
5.5 Extended Attack Procedures	A2-21
5.6 Rehabilitation Needs and Procedures	A2-21
5.7 Records, Reports, and Monitoring	. A2-21
6.0 Prescribed Fire Management	A2-22
6.1 Objectives	. A2-22
6.2 Constraints	A2-24
6.3 Smoke Management and Air Quality	A2-24
6.4 Use of Fire Breaks	. A2-27
6.5 Training and Crew Requirements	. A2-27
6.6 Burn Plans	. A2-28
6.7 Notification	. A2-28
6.8 Contingencies for an Escaped Burn	. A2-29
6.9 Monitoring	. A2-29
6.10 Prescriptions	
Table A2.3: Prescription for Grasslands, Fields, and Forest Openings	. A2-30
Table A2.4: Prescription for Eastern Redcedar Stands	
Table A2.5: Prescription for Upland Hardwoods	. A2-31
6.11 Schedule	. A2-31

Table A2.6: Approximate Burn Schedule	A2-32
Figure A2.3: Prescribed Burn Frequency	
7.0 Attachments	
7.1 Reference Materials	
7.2 Burn Plan Format	A2-35
7.3 Post Burn Evaluation Form	
7.4 After-Action Review Format	

1.0 INTRODUCTION

This Wildland Fire Management Plan (WFMP) has been developed in accordance with the 2002 Department of Army (DA) Wildland Fire Policy Guidance. It presents the standards by which the VTS-Smyrna (VTS-S) wildland fire control and prescribed burning programs will be conducted. This plan is a component of the Integrated Natural Resources Management Plan (INRMP) for the training site and is especially linked to the Forest Management Plan annex to the INRMP.

This plan shall be in compliance with:

- Army Regulation (AR) 420-90, 10 Sep 97, Fire and Emergency Services
- AR 200-1, 28 Sep 2007, Environmental Protection and Enhancement
- DOD Instruction 6055.6, 10 Oct 00, DoD Fire and Emergency Services Program
- Army Memorandum, 04 Sep 2002, Army Wildland Fire Policy Guidance

1.1 Goals and Objectives

Fire management policy for VTS-S was developed to support the following goals:

- Provide for the safety of fire crews on every wildland fire activity.
- Reduce wildfire potential on the training site and suppress undesired wildfires to protect lives, property, and natural and cultural resources in a cost-effective manner.
- Utilize prescribed fire where appropriate to maintain and improve the usability of the training site to support all aspects of the military mission.
- Utilize prescribed fire to effectively protect and enhance valuable natural resources and to implement ecosystem management goals and objectives.

1.2 Key Definitions

<u>Wildland</u>. An area in which development is essentially nonexistent, except for roads, railroads, power lines and similar transportation facilities. Structures, if any, are widely scattered.

<u>Wildland Fire</u>. Any non-structure fire occurring in the wildland that is not meeting management objectives and thus requires a suppression response.

<u>Wildland Fire Use</u>. The application of the appropriate management response to naturally-ignited wildland fires to accomplish specific resource management objectives in pre-defined designated areas outlined in the Fire Management Plan.

<u>Wildfire</u>. An unplanned, unwanted wildland fire, including unauthorized human caused fires, naturally occurring wildland fires, and escaped prescribed fires, where the objective is to put out the fire.

<u>Prescribed Fire</u>. Controlled, purposeful application of fire to wildland fuels in either their natural or modified state, under specified environmental conditions which allow the fire to be confined to a predetermined area and produce the fire behavior and fire characteristics required to attain planned fire treatment and resource management objectives.

1.3 Location and Physical Features

The VTS-S is an 868 acre training facility managed by the Tennessee Army National Guard (TNARNG). The installation is located in Rutherford County in middle Tennessee, approximately 22 miles southeast of Nashville and partially within the city limits of the Town of Smyrna. The training site contains an intensively developed cantonment area of 169 acres; six designated training areas totaling 520 acres; and approximately 180 acres of aquatic habitat associated with Stewart Creek and J. Percy Priest Lake. The exact acreage of the installation covered by water varies depending on the prevailing surface elevation of the lake.

The region surrounding VTS-S has been greatly influenced by urban sprawl originating from the growth and development of Nashville, the second largest city and the capital of Tennessee. The areas surrounding and immediately adjacent to the installation reflect the expanding residential and light industrial/commercial activities that are typical of the overall region and which create a complex and varied pattern of land uses.

The installation's southwestern and western boundaries are formed by the Smyrna/Rutherford County Regional Airport. On the east VTS-S is bounded by densely populated residential areas and light industrial/commercial development. Additional residential developments are located along the installation's northeastern boundary. The only undeveloped lands bordering the installation are located to the northwest.

Stewart Creek and J. Percy Priest Lake are the primary water features at VTS-S. Stewart Creek enters the training site along the southeastern border and flows into J. Percy Priest Lake, an impoundment of the Stones River covering approximately 14,200 acres (22.2 square miles). The lake is surrounded by 18,854 acres of associated project lands, 10,000 acres of which are devoted to wildlife management. The lake is maintained by the Nashville District of the USACE and is operated to generate hydroelectric power, provide both drinking water and flood protection, promote fish and wildlife resources, and to create recreational opportunities. Over 97% (847 acres) of VTS-S property is licensed to TNARNG by either the Nashville or Mobile District of the USACE. Under the terms of the license, military training activities on the licensed lands cannot conflict with the operation of J. Percy Priest Lake. Much of the land is subject to flooding by the lake as a part of regional flood control practices. As a result, the actual amount of lands available for training within the licensed area vary during the course of the year, depending upon the current level of the lake.

Approximately 53% (456 ac) of the training site is forested. Low-lying areas near the lake and creek are occupied by bottomland hardwoods, while the higher, inland areas are dominated by eastern redcedar woodlands which are often densely overstocked. The remainder of the training site includes a heavily developed cantonment area (169 acres) and a number of small grassland areas maintained for military training purposes. There is no unexploded ordnance on the VTS-Smyrna.

2.0 PROGRAM OVERVIEW

2.1 Organizational Structure and Responsibilities

The wildland fire program on VTS-S will operate in accordance with DA Memo (4 Sep 2002), "Army Wildland Fire Policy Guidance," and the DA "Sustainable Range/Installation Environmental Activities Matrix" (2 Sep 2005) for funding. The Adjutant General (TAG), as commander of the TNARNG, is directly responsible for the operation and maintenance of the Volunteer Training Sites, including implementation of this WFMP. TAG delegates fire-related duties among environmental and training site staffs.

The Wildland Fire Program Manager for the TNARNG is the Natural Resources Manager (NRM) in the Environmental Office. The NRM is responsible for preparing and maintaining this WFMP. The NRM also ensures that firefighters are trained to National Wildfire Coordinating Group (NWCG) Firefighter Type 2 standards, at a minimum, maintaining training records and scheduling training as needed.

VTS-S Range Control is responsible for immediate wildland fire control response on the training site. The Smyrna Fire Department is the primary responder for all non-aviation related fires at VTS-S onsite and would respond to any fires within the VTS-S. If needed, the Smyrna Airport Fire Department and the Tennessee Division of Forestry would respond. A unified command will be set up with any of the above departments and any qualified VTS-S personnel in the event that the outside agencies are called in to help control a wildland fire that is beyond the capabilities of the training site staff. The Smyrna Fire Department or the Smyrna Airport Fire Department would respond to any structural fires on the training site.

Prescribed fire activities on the VTS-S are cooperative actions conducted by training site personnel and the Environmental Office with backup support from the Tennessee Division of Forestry.

2.2 Interagency Cooperation and Mutual Aid Agreements

The Town of Smyrna Fire Department would be the first agency alerted in the case of most fire emergencies that could occur during a prescribed burn. While the Smyrna Airport Fire Department is located immediately adjacent to the VTS-S cantonment, they are primary responders only for aviation-related fires, that is, fires affecting either the airport or the AASF. Smyrna Fire Department could, however, request additional support from the Airport Fire Department, if needed. The Tennessee Division of Forestry (TDF) may also be contacted if additional assistance is needed to conduct or manage prescribed and/or wildland fires. A Memorandum of Agreement is being developed between the TNARNG and the TDF to facilitate cooperation between the two agencies for future activities including wildland fire training, the potential availability of TDF personnel to function as burn boss, and other support.

2.3 Personnel

VTS-S currently has one trained wildland firefighter (FFT2). Additional firefighters may be requested from other TNARNG facilities to aid in prescribed burning.

2.4 Available Equipment

The VTS-S maintains a cache of fire equipment for wildland fire suppression and prescribed burning (Table A2.1). In addition, personal protective equipment (PPE) conforming to National Fire Protection Act (NFPA) 1977 (Standard on Protective Clothing and Equipment for Wildland Fire Fighting) is maintained for all trained personnel on site.

Each firefighter is outfitted with:

- Nomex pants
- Nomex shirt
- Firefighting helmet
- Leather gloves
- Goggles
- Fire shelter
- Pack for gear
- Leather boots are required, but are provided by the individuals.

Table A2.1: Available fire equipment at VTS-S.

Fire rake 7 Pulaski axe 4 Shovels (long-handled) 6 Shovel (d-handled) 3 Axe 4 16" Skill chainsaw 3 Portable pressure washer (no holding capacity) 1 200 gal trailer mounted pressure washer 1 500 gal water tank + pump + 50' hose 2 10,000 gal water tanker + trailer 1 300 gal Bambi bucket (used by air support) 2 D-7 bulldozer 1 D-3 John Deere bulldozer (state-owned) 1 120-G grader 2 Gyro-track with brush grinder 1 6400 JD tractor 1 6415 JD tractor 1 T1520 New Holland tractor 1 New Holland back hoe 1 Bobcat frontend loader 1 24-C skid loader 2 MD24C 2.5 yd³ bucket loader 1 Chevy 108 4WD diesel pickup truck 5 Chevy Blazer 4WD diesel 1
Shovels (long-handled) Shovel (d-handled) Axe 4 16" Skill chainsaw 3 Portable pressure washer (no holding capacity) 200 gal trailer mounted pressure washer 1 500 gal water tank + pump + 50' hose 2 10,000 gal water tanker + trailer 1 300 gal Bambi bucket (used by air support) 2 D-7 bulldozer 1 D-3 John Deere bulldozer (state-owned) 1 120-G grader 2 Gyro-track with brush grinder 6400 JD tractor 1 6415 JD tractor 1 T1520 New Holland tractor New Holland back hoe Bobcat frontend loader 1 24-C skid loader 2 MD24C 2.5 yd³ bucket loader Chevy 108 4WD diesel pickup truck 5
Shovel (d-handled) Axe 4 16" Skill chainsaw 3 Portable pressure washer (no holding capacity) 200 gal trailer mounted pressure washer 500 gal water tank + pump + 50' hose 2 10,000 gal water tanker + trailer 300 gal Bambi bucket (used by air support) 2 D-7 bulldozer 1 D-3 John Deere bulldozer (state-owned) 1 120-G grader 2 Gyro-track with brush grinder 6400 JD tractor 1 6415 JD tractor 1 T1520 New Holland tractor New Holland back hoe Bobcat frontend loader 1 24-C skid loader 2 MD24C 2.5 yd³ bucket loader Chevy 108 4WD diesel pickup truck 5
Axe 16" Skill chainsaw 3 Portable pressure washer (no holding capacity) 1 200 gal trailer mounted pressure washer 500 gal water tank + pump + 50' hose 2 10,000 gal water tanker + trailer 300 gal Bambi bucket (used by air support) 2 D-7 bulldozer 1 D-3 John Deere bulldozer (state-owned) 1 120-G grader 2 Gyro-track with brush grinder 6400 JD tractor 1 6415 JD tractor 1 T1520 New Holland tractor New Holland back hoe Bobcat frontend loader 24-C skid loader 24-C skid loader 2 MD24C 2.5 yd³ bucket loader Chevy 108 4WD diesel pickup truck 5
Portable pressure washer (no holding capacity) 200 gal trailer mounted pressure washer 500 gal water tank + pump + 50' hose 1 300 gal Bambi bucket (used by air support) 2 D-7 bulldozer D-3 John Deere bulldozer (state-owned) 1 20-G grader Gyro-track with brush grinder 6400 JD tractor 1 400 JD tractor 1 520 New Holland tractor New Holland back hoe Bobcat frontend loader 2 4-C skid loader MD24C 2.5 yd³ bucket loader Chevy 108 4WD diesel pickup truck 1 1 200 gal water tank + pump + 50' hose 2 2 3 4 5 5 5 5 5 5 6 5 6 6 6 6 6 7 6 6 6 6 6 7 6 6 6 6
Portable pressure washer (no holding capacity) 200 gal trailer mounted pressure washer 1 500 gal water tank + pump + 50' hose 2 10,000 gal water tanker + trailer 300 gal Bambi bucket (used by air support) 2 D-7 bulldozer 1 D-3 John Deere bulldozer (state-owned) 1 120-G grader 2 Gyro-track with brush grinder 6400 JD tractor 1 T1520 New Holland tractor New Holland back hoe Bobcat frontend loader 2 MD24C 2.5 yd³ bucket loader Chevy 108 4WD diesel pickup truck 5
200 gal trailer mounted pressure washer 500 gal water tank + pump + 50' hose 1,000 gal water tanker + trailer 300 gal Bambi bucket (used by air support) 2 D-7 bulldozer 1 D-3 John Deere bulldozer (state-owned) 1 120-G grader 2 Gyro-track with brush grinder 6400 JD tractor 1 T1520 New Holland tractor New Holland back hoe Bobcat frontend loader 24-C skid loader MD24C 2.5 yd³ bucket loader Chevy 108 4WD diesel pickup truck 1
200 gal trailer mounted pressure washer 500 gal water tank + pump + 50' hose 1,000 gal water tanker + trailer 300 gal Bambi bucket (used by air support) 2 D-7 bulldozer 1 D-3 John Deere bulldozer (state-owned) 1 120-G grader 2 Gyro-track with brush grinder 6400 JD tractor 1 T1520 New Holland tractor New Holland back hoe Bobcat frontend loader 24-C skid loader MD24C 2.5 yd³ bucket loader Chevy 108 4WD diesel pickup truck 1
200 gal trailer mounted pressure washer 500 gal water tank + pump + 50' hose 1,000 gal water tanker + trailer 300 gal Bambi bucket (used by air support) 2 D-7 bulldozer 1 D-3 John Deere bulldozer (state-owned) 1 120-G grader 2 Gyro-track with brush grinder 6400 JD tractor 1 T1520 New Holland tractor New Holland back hoe Bobcat frontend loader 24-C skid loader MD24C 2.5 yd³ bucket loader Chevy 108 4WD diesel pickup truck 1
10,000 gal water tanker + trailer 300 gal Bambi bucket (used by air support) 2 D-7 bulldozer 1 D-3 John Deere bulldozer (state-owned) 120-G grader 2 Gyro-track with brush grinder 6400 JD tractor 1 T1520 New Holland tractor New Holland back hoe 1 Bobcat frontend loader 24-C skid loader 2 MD24C 2.5 yd³ bucket loader Chevy 108 4WD diesel pickup truck 1 1 1 1 1 1 1 1 1 1 1 1 1
10,000 gal water tanker + trailer 300 gal Bambi bucket (used by air support) 2 D-7 bulldozer 1 D-3 John Deere bulldozer (state-owned) 120-G grader 2 Gyro-track with brush grinder 6400 JD tractor 1 6415 JD tractor 1 T1520 New Holland tractor New Holland back hoe Bobcat frontend loader 24-C skid loader MD24C 2.5 yd³ bucket loader Chevy 108 4WD diesel pickup truck 1
D-7 bulldozer 1 D-3 John Deere bulldozer (state-owned) 1 120-G grader 2 Gyro-track with brush grinder 1 6400 JD tractor 1 T1520 New Holland tractor 1 New Holland back hoe 1 Bobcat frontend loader 1 24-C skid loader 2 MD24C 2.5 yd³ bucket loader 1 Chevy 108 4WD diesel pickup truck 5
D-3 John Deere bulldozer (state-owned) 120-G grader 2 Gyro-track with brush grinder 6400 JD tractor 1 6415 JD tractor 1 T1520 New Holland tractor New Holland back hoe 1 Bobcat frontend loader 24-C skid loader 24-C skid loader 24-C skid loader 24-C skid loader 25 MD24C 2.5 yd³ bucket loader 1 Chevy 108 4WD diesel pickup truck 5
D-3 John Deere bulldozer (state-owned) 120-G grader 2 Gyro-track with brush grinder 6400 JD tractor 1 6415 JD tractor 1 T1520 New Holland tractor New Holland back hoe 1 Bobcat frontend loader 24-C skid loader 24-C skid loader 24-C skid loader 24-C skid loader 25 MD24C 2.5 yd³ bucket loader 1 Chevy 108 4WD diesel pickup truck 5
120-G grader 2 Gyro-track with brush grinder 1 6400 JD tractor 1 6415 JD tractor 1 T1520 New Holland tractor 1 New Holland back hoe 1 Bobcat frontend loader 1 24-C skid loader 2 MD24C 2.5 yd³ bucket loader 1 Chevy 108 4WD diesel pickup truck 5
120-G grader 2 Gyro-track with brush grinder 1 6400 JD tractor 1 6415 JD tractor 1 T1520 New Holland tractor 1 New Holland back hoe 1 Bobcat frontend loader 1 24-C skid loader 2 MD24C 2.5 yd³ bucket loader 1 Chevy 108 4WD diesel pickup truck 5
Gyro-track with brush grinder 6400 JD tractor 1 6415 JD tractor 1 T1520 New Holland tractor New Holland back hoe 1 Bobcat frontend loader 24-C skid loader 24-C skid loader 24-C skid loader 20 MD24C 2.5 yd³ bucket loader 1 Chevy 108 4WD diesel pickup truck 5
6400 JD tractor 6415 JD tractor 1 T1520 New Holland tractor New Holland back hoe 1 Bobcat frontend loader 24-C skid loader 24-C skid loader 24-C skid loader 25 MD24C 2.5 yd³ bucket loader 1 Chevy 108 4WD diesel pickup truck 5
T1520 New Holland tractor New Holland back hoe Bobcat frontend loader 1 24-C skid loader 2 MD24C 2.5 yd³ bucket loader Chevy 108 4WD diesel pickup truck 5
New Holland back hoe1Bobcat frontend loader124-C skid loader2MD24C 2.5 yd³ bucket loader1Chevy 108 4WD diesel pickup truck5
Bobcat frontend loader124-C skid loader2MD24C 2.5 yd³ bucket loader1Chevy 108 4WD diesel pickup truck5
24-C skid loader2MD24C 2.5 yd³ bucket loader1Chevy 108 4WD diesel pickup truck5
MD24C 2.5 yd³ bucket loader 1 Chevy 108 4WD diesel pickup truck 5
Chevy 108 4WD diesel pickup truck 5
Chevy 108 4WD diesel pickup truck 5
Chevy Blazer 4WD diesel 1
•
6' scraper 1
6' box blade 1
10' bush hog 1
16' batwing bush hog 1
Disc harrow 1
100 gal spray tank
John Deere 6x4 Gator
John Deere 6x4 Gator

2.5 Funding Requirements

The funding responsibilities for wildland fire are defined in the DA Sustainable Range/Installation Environmental Activities Matrix (2 Sep 2005). Wildland fire expenses are primarily the responsibility of the Facilities/Real Property Division. Funding for WFMP implementation, wildland fire prevention, fuels management for hazard reduction, wildland fire suppression, prescribed burning, firebreak construction and maintenance, and other wildland fire management is an installation operations and maintenance responsibility.

Environmental funds may be utilized for prescribed burning that has a specific ecosystem management or rare, threatened, and endangered species management objective as presented in the INRMP and for wildland fire management activities conducted for the purpose of compliance with environmental laws and regulations. Forestry reserve account funds may be requested for fire-related projects that will improve forest health or timber management concerns on the facility.

The funds available will be used to continue the training of the on-site resources and maintain a cache of personal protective equipment and wildfire tools. The VTS-S personnel should use appropriate management response in all incidents which will maintain a cost efficient program.

2.6 Public Relations

When involved with any fire application, VTS-S personnel should always consult with the Smyrna Airport and should contact the Smyrna Airport Fire Department and the Smyrna Fire Department. Permits are required from both the Tennessee Department of Agriculture (TDA) Division of Forestry and from the Town of Smyrna (see Section 6.7 for additional contact information). The surrounding public should be made aware of any smoke issues that may arise and could cause any health issues.

2.7 Environmental Review

Implementation of this Integrated Wildland Fire Management Plan requires an assessment of the environmental effects as required by AR 200-2, *Environmental Effects of Army Action*, and the National Environmental Policy Act of 1969. This assessment will be completed before implementation of the plan, in conjunction with the environmental review for the Integrated Natural Resources Management Plan for the VTS-S.

3.0 SAFETY AND EMERGENCY OPERATIONS

All emergency operations go through Range Control and will be handled through the 911 dispatch. The Range Control Officer will function as the Incident Commander for small scale fire suppression. If a wildfire is beyond the capabilities of the on-site staff, Incident Command will be turned over to the Tennessee Division of Forestry or Smyrna Fire Department representative, as appropriate to the nature of the outside aid required.

The on-site Incident Commander will ensure all firefighter and public safety precautions are taken and are the highest priority in all operations. Except in the event of a threat to human life, no wildland fire situation will require placing a firefighter or equipment in extreme danger.

Before fire suppression or prescribed fire activities are initiated, the Incident Commander (or burn boss, in the case of prescribed burning) will go over the plan of operation with all personnel directly participating and ensure all personnel have at least the minimum PPE required.

All TNARNG personnel involved in wildland fire activities will receive appropriate training for their tasks (see Section 3.2). Firefighters will be issued a Fireline Handbook NWCG Handbook (3 PMS-410/NFES 0065) and the Incident Response Pocket Guide (PMS-461/NFES 1077). Each firefighter will be knowledgeable and review the 10 Standard Fire Orders and the 18 Watchout situations. No emergency situation will be approached without the proper safety mitigations in place with the use of Lookouts, Communications, Escape Routes and Safety Zones (LCES).

All safety gear will comply with NFPA 1977 Standard on Protective Clothing and Equipment for Wildland Fire Fighting. This standard specifies the minimum design, performance, testing, and certification requirements for items of wildland fire fighting protective clothing and equipment, including protective garments, helmets, gloves, footwear, goggles, chain saw protectors, and load carrying equipment.

3.1 Risk Assessment Process

Safety of TNARNG personnel, firefighters, civilians, and neighbors is of paramount importance in all wildland fire actions. Risk assessment for all emergency response situations will follow the five step process outlined below (from the Incident Response Pocket Guide PMS-461/NFES 1077). Situational awareness must be maintained throughout the changeable conditions of a wildland fire activity and reassessment conducted whenever there is a significant alteration of circumstances.

3.1.1 The Risk Management Process

Step 1. Situational Awareness

- Gather information
 - o Objective(s)
 - o Previous fire behavior
 - Communication
 - Weather forecast
 - o Who's in charge?
- Any local factors
 - Scout the fire/incident

Step 2. Hazard Assessment

- Estimate potential fire behavior hazards
 - o Look Up / Down / Around indicators
- Identify tactical hazards
 - Watch Outs
- What other safety hazards exist?
- Consider severity vs. probability

Step 3. Hazard Control

- Firefighting Orders and LCES Checklist MANDATORY
 - Anchor point
 - o Downhill checklist (if applicable)
- What other controls are necessary?

Step 4. Decision Point

- Are controls in place for identified hazards?
 - o NO: Reassess situation YES: Next question
- Are selected tactics based on expected fire behavior?
 - o NO: Reassess situation YES: Next question

- Have instructions been given and understood?
 - o NO: Reassess situation YES: Initiate action

Step 5: Evaluate

- Personnel: Low experience level with local factors?
 - o Distracted from primary tasks?
 - o Fatigue or stress reaction?
 - o Hazardous attitude?
- The Situation: What is changing?
 - o Are strategy and tactics working?

3.1.2 Prescribed Burning Risk Assessment

The above Risk Management Process will be applied during prescribed fire activities. Prescribed burning will not be conducted under any of the following conditions, as based on the Fire Weather information from National Weather Service through the Tennessee Division of Forestry webpage (http://burnsafetn.org/forecasts_links.html):

- A predicted temperature greater than 85° F
- A predicted wind speed greater than 18 mph at the 20' level
- A predicted relative humidity less than 25%
- An atmosphere with Red Flag conditions issued by TDF or USDA-FS
- Inadequate personnel or equipment available to manage the prescribed burn

3.1.3 Fire Danger Rating and Burning Index

Fire danger (Table A2.2) rating is a classification based on the Burning Index and is available from the USDA-FS Wildland Fire Assessment System (http://www.wfas.us/context/view/17/32). Fire danger rating will be routinely checked during fire season, as it provides guidance of importance both for prescribed burn activities and also for military training. Prescribed burns will generally be conducted at low fire danger rating, or occasionally moderate. Pyrotechnic devices and live fire training will be limited in accordance with the recommendations in the table below:

3.2 Personnel Training and Certification

Training will adhere to the standards set by NWCG as described in PMS-310 (http://www.nwcg.gov/pms/docs/docs.htm). All firefighters need to obtain the basic Firefighter Type 2 (FFT2) qualifications (S130/190 classes) and will need to attend an annual fireline safety refresher provided on-site or off.

The Natural Resource Manager (NRM) for TNARNG, is responsible for maintaining and tracking the training records for VTS-S personnel. The NRM will keep track of the training being offered close to the installation and inform training site personnel of its availability.

3.3 Physical Fitness Standards

Based on the conditions and terrain encountered in wildland fire situations on the VTS-S, the moderate level fitness standard is considered sufficient for TNARNG wildland firefighters. The field test will be administered by the Natural Resources Manager and/or the Environmental Program Manager according to the standards in PMS-307/NFES 1109, Work Capacity Test Administrator's Guide (2003). All TNARNG personnel with current firefighter training will be required to pass the test prior to the end of FY2009.

New personnel with fire suppression or prescribed fire duties will be tested prior to their first fire activities (unless they already have their Red Card).

Table A2.2: Fire Danger Rating.

Fire Danger	Burning	Description	Recommended Military
Rating and	Index		Considerations
Color Code	(BI)		
(1) Low	0-20	Fuels do not ignite readily from small	None.
(Green)		firebrands. Most prescribed burns are conducted	
		in this range.	
(2) Moderate	21-40	Fires are not likely to become serious and	None.
(Blue)		control is relatively easy. Fires burning in these	
		conditions generally represent the limit of	
		control for direct attack methods.	
(3) High	41-60	Fires may become serious and their control	Recommend firing pyrotechnics
(Yellow)		difficult unless they are attacked successfully	into open drums; altering firing
		while small. Machine methods are usually	times to hours with lower fire
		necessary or indirect attack should be used.	danger.
(4) Very High	61-79	Fires start easily from all causes and,	No pyrotechnics or tracer
(Orange)		immediately after ignition, spread rapidly and	rounds allowed, except with
		increase quickly in intensity. The prospects for	written authorization from
		direct control by any means are poor at this	Range Control.
		intensity.	
(5) Extreme	80+	Fires start quickly, spread furiously, and burn	No pyrotechnics or tracer
(Red)		intensely. All fires are potentially serious. The	rounds allowed.
		heat load on people within 30 feet of the fire is	
		dangerous.	

4.0 FIRE FACTORS

4.1 Fire History

No significant wildfires have occurred on the training site. All wildfires have been associated with military activities such as firing blanks or tracer rounds. Each fire has been less than one acre in size and has been extinguished by on-site staff.

4.2 Mission Considerations

The mission of the VTS-S is to support unit requirements for maneuver, range operations, equipment use, and other combat readiness training. Much of the military training that takes place at the VTS-S involves air assets, due to the proximity of the military facilities to the Smyrna Airport, or equipment maintenance as reflected in the considerable infrastructure located within the installation's cantonment area. The enclosed firing ranges on Training Area 6 are extensively used. However, field exercises are also conducted on portions of the six training areas, with most of the training activities occurring in Training Areas 4, 5, and 6. The extreme density of the cedar woodlands in Training Area 2 make this site difficult to use for training purposes. Training Area 3 is not used because of environmental contamination issues. Lastly, Training Area 1 is so small as to have limited use in training. A timber thinning program followed by the periodic application of prescribed fire would enhance the utility of Training Area 2 for both wheeled vehicle maneuvering and dismounted infantry and land navigation tactics.

This WFMP supports the military mission of the VTS-S by providing for timely wildfire response, thus minimizing training downtime and facility loss to wildfires. The prescribed burn program provides a cost effect method of maintaining and expanding open training areas such as ranges and controls fuel buildup to minimize wildfire intensity.

Potential negative impacts of the wildland fire program include smoke impacts and interruption of training activities. Care in scheduling burns to accommodate the training calendar will minimize all effects on training activities. Wildfire control downrange will require a range shutdown, which could lead to loss of training time. Smoke management will be addressed through the guidelines provided in this plan.

4.3 Natural and Cultural Resources Considerations

Fire management may have beneficial or negative impacts on both the natural and cultural resources of a site, and both can represent constraints on the fire program, especially prescribed burning.

4.3.1 <u>Cultural Resources</u>

Development of firebreaks is the greatest fire-related threat to Cultural Resources on VTS-S. No new permanent firebreaks (off existing roads and trails) will be developed without consultation with the Tennessee State Historic Preservation Officer (SHPO). Temporary plow line firebreaks may be constructed in those portions of the training site which have been surveyed and identified as free of significant archaeological or historical resources.

A Phase I archaeological survey of VTS-S conducted in 1998 identified 14 archaeological sites and four historic sites on the installation. One of the archaeological sites and all four historical sites were recommended as eligible for the National Register for Historic Places. These sites are considered "no plow" zones, and are included on Figure A2.1 with the natural resource sites that are also protected from the fire plow. Fire control in "no plow" zones will depend on existing firebreaks or methods that do not disturb the soil.

The Cannon Cemetery is located in Training Area 6. It will be protected from wildfire and prescribed burns.

4.3.2 <u>Natural Resources</u>

Water resources are the most significant natural feature on the VTS-S. Riparian forests represent over 25 percent of the total forest cover occurring in the installation and are found on either side of Stewart Creek and J. Percy Priest Lake, as well as on the two islands in TAs 2 and 5. Riparian hardwood vegetation is highly sensitive to burning. Frequent burning and/or hot fires can cause stress and damage to the trees making up this forest community.

If wildland fire were allowed to burn completely to the shoreline, potential erosion and water quality issues would be created by the removal of the ground vegetation and leaf litter that were burned. Portions of Stewart Creek upstream from the training site have been designated impaired by the Tennessee Division of Water Pollution Control and are listed as 303(d) impaired as a result of nitrate runoff and loss of biological integrity due to siltation. It is extremely important that waters adjacent to the VTS-S are protected from further contamination to avoid additional listing and to promote stream recovery. In addition, shoreline burning could create a short term aesthetic problem for the recreating public on the lake.

To minimize these concerns and potential erosion issues, all efforts will be made to protect a 50 foot buffer (also known as a Streamside Management Zone [SMZ]) from the banks of Stewart Creek and J. Percy Priest Lake. This vegetated buffer will protect water quality and provide a screen between burned areas and the lake. In a number of locations, bottomland hardwood forests border the lake. In those situations, if possible, the entire extent of the bottomland hardwood forest bordering the lake will be used as the buffer zone and will remain unburned. The SMZ is also a "no-plow zone" (Figure A2.1); if possible, firebreaks should be established further than 100 feet from the stream bank as needed.

- Erosion control on firebreaks is also a concern in order to minimize the potential for sedimentation into these water bodies. Water control structures to manage surface water movement will be installed during firebreak construction. Permanent fire lines will have water control structures maintained. Temporary firelines will be rehabilitated as soon as practicable after any fire. Existing barriers such as roads and trails will be used whenever possible to reduce the need for fire line construction and to minimize resource impacts.
- No federally listed plant species have been discovered on the VTS-S; however, populations of four federally listed endangered plants have been documented within five miles of the training site. Twenty-one additional plant species (see Section 3.9.1 of the INRMP) of concern to the Tennessee Natural Heritage Program have also been found within five miles of the VTS-S, although not on the training site property.

The life histories of these plant species suggest that occasional burning in the dormant season would be beneficial, especially in expanding open areas and controlling competitors. Most of these sensitive species prefer limestone cedar glade and/or barrens habitat, the former of which is widely prevalent in surrounding undeveloped and protected lands and which may have existed on the site of VTS-S prior to human development. If any of these species are identified in future rare species surveys on the training site, this wildland fire management plan will be reconsidered with regards to the management of the new species.

Two animals with partial federal status have been sighted at VTS-S: the meadow jumping mouse (*Zapus hudsonius*) and the sharp-shinned hawk (*Accipiter striatus*). These species are protected in a portion of their range, but the populations in Tennessee are stable and are not included under the protected designation. Both species are considered in need of management by the State of Tennessee, as are three other species documented at the site: great egret (*Ardea alba*), cerulean warbler (*Dendroica cerula*), and yellow-bellied sapsucker (*Sphyrapicus varius*); however populations of all five species appear to be stable in Tennessee at this time (NatureServe 2007). Prescribed fire should have little impact on avian populations on and around the training site. Burning can influence small mammals through habitat destruction and, less frequently, direct injury. The scheduling of prescribed burns across the training site (see Figure A2.3) is designed to ensure unimpacted habitat is maintained within close proximity of burn sites each year.

In addition, one federally listed endangered species, gray bat (*Myotis grisescens*), and four state species of concern have been found within five miles of the training site (see Section 3.9.2 of the INRMP for the complete list). As noted for local sensitive plant species, if any of these animals are found on VTS-S property, reevaluation of this plan may be necessary.

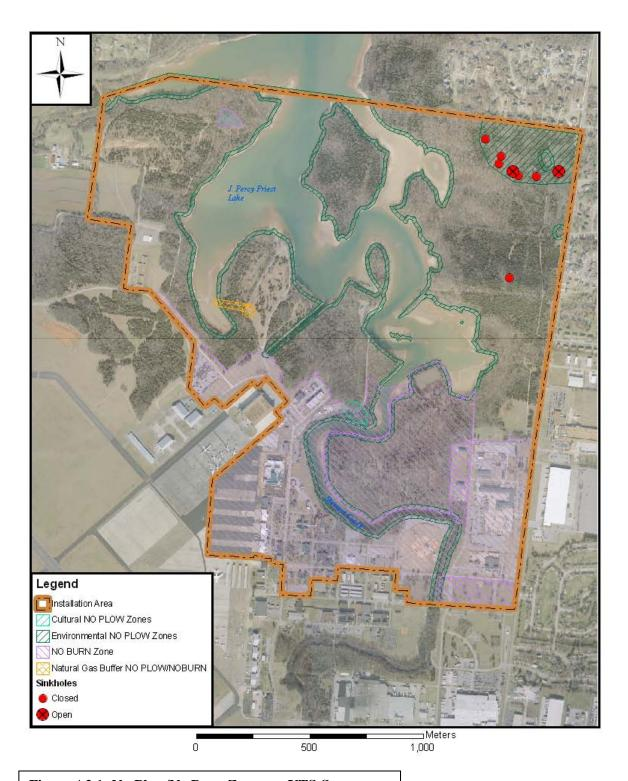


Figure A2.1: No-Plow/No Burn Zones on VTS-S

4.4 Fire Regime

The fire regime classification system is used to characterize the personality of a fire in a given vegetation type, including the frequency that the fire visits the landscape, the type of pattern created, and the ecological effects. The following natural fire regimes are arranged along a temporal gradient, from the most frequent to the least frequent fire return interval. The definitions below are from the General Technical Report, Rocky Mountain Research Station #87 (GTR-RMRS-87).

Fire Regime Frequency Effect to Dominant Vegetation:

Fire Regime I	0-35 years	Low Severity
Fire Regime II	0-35 years	Stand Replacement
Fire Regime III	35-100+ years	Mixed Severity
Fire Regime IV	35-100+ years	Stand Replacement
Fire Regime V	200+ years	Stand Replacement

Fire Regime I: Fires in the under-story fire regime generally do not kill the dominant vegetation or substantially change its structure. Approximately 80 percent or more of the above ground dominant vegetation survives fire. The under-story fire regime occurs primarily in southern pine and oak-hickory forests, including the oak-hickory forest types found at VTS-S. Fire is a natural maintenance disturbance for these types of stands, and is used to maintain and regenerate oak-hickory for timber stand improvement and wildlife stand improvement concerns.

Fire Regime II: This regime is known as the frequent replacement group. It is primarily for grasslands and shrub lands where fires typically replace greater than 75 percent of the stand. This regime covers short and tall grass ecosystems and eastern redcedar stands like those found on the VTS-S.

4.5 Fuel Types

Wildland fuels are classified by diameter:

•	less than 0.25"	1-hour fuel
•	0.25"-1"	10-hour fuel
•	1-3"	100-hour fuel
•	3-8"	1000 hour fuel

VTS-S consists of 868 aces, approximately 20% of which is developed cantonment area. Slightly more than half of the training site land is covered in either managed grasslands or with redcedar woodlands that range from dense stands with little understory vegetation to sparse savanna-like communities with significant grass cover. Bottomland hardwoods and mixed evergreen/hardwood stands generally occur on the lower elevation lands bordering the lake. The training site consists of the following fuel models (Figure A2.2).

4.5.1 Grass Group

These fuels are seen on approximately 117 acres on VTS-S. Grasses are generally associated with weeds, ferns, and other seasonal plants. During the growing season, they are green with high moisture content. They act as barriers to fire when green rather than as a carrier of fire. As the season advances, they cure and when fully mature, all but the roots will die and dry out. When dry, they have the fastest rate of spread of any fuel. The loading, however, is low and the fire will not be as intense. The intensity of these fires will be closely associated with the rate of spread. Slow moving fires in grass fuel will have very low intensity but high winds can change it to a very fast moving fire of moderate intensity. Moisture content closely follows daily weather changes. It is very sensitive to changes in humidity and wind.

- Fuel Model 1 (1-foot deep) Fire spread is governed by the fine herbaceous fuels that have cured or are nearly cured. Fires are surface fires that move rapidly through cured grass and associated material. Very little shrub or timber is present, generally less than one-third of the area. Grasslands and savanna are represented along with stubble, grass-tundra, and grass-shrub combinations that meet the above area constraint. Annual and perennial grasses are included in this fuel model.
 - => Regularly mowed lawns in the VTS-S cantonment area.
- Fuel Model 2 (timber w/grass understory) Fire spread is primarily through the fine herbaceous fuels that have cured or are nearly cured. Fires are surface fires where herbaceous matter, litter, and dead-down stemwood from the open overstory contribute to the intensity. Open shrub lands and pine stands or scrub oak stands that cover one-third to two-thirds of the area generally fit this model; such stands may include clumps of fuels that generate higher intensities and may produce firebrands.
 - => Open areas with scattered and clumped overstory trees in Training Areas 4 and 6.
- Fuel Model 3 (2.5 feet deep) Fires in this fuel are the most intense of the grass group and display high rates of spread under the influence of wind. The fire may be driven into the upper heights of the grass stand by the wind and cross over standing water. Stands are tall, averaging about 3 feet, but considerable variation may occur. Approximately one-third or more of the stand is considered dead or cured and maintains the fire.
 - => Range areas, in Training Area 6 and parts of 2, which are maintained by occasional bush-hogging.

4.5.2 Shrub Group

These fuels are frequently encountered on VTS-S and make up approximately 160 acres. Eastern redcedar can be a very volatile fuel, especially during a drought or given a significant amount of grasses under and between trees. The volume of available fuel will continue to increase until the crowns begin to close, shading out the weeds and grasses. As this occurs, a smaller percentage of the total fuel loading becomes available to most fires due to the height of the crowns and less "ladder" fuel to carry the fire into them. The fuel available to most fires will generally be the understory fuels that are on the surface.

- Fuel Model 4 (6 feet deep) Fire intensity and fast spreading fires involve the foliage and live and dead fine woody materials in the crowns of a nearly continuous secondary over-story. Besides flammable foliage, there is dead woody material in the stand that significantly contributes to the fire intensity. Heights of stands, qualifying for this model, vary with local conditions. There may be also a deep litter layer that confounds suppression efforts. Red cedar is considered in this group.
 - => Much of Training Area 2, including the small island in the lake, and a portion of Training Area 3.
- Fuel Model 6 (2.5 feet deep) Fires carry through the shrub layer where the foliage is more flammable than Fuel Model 5, but require moderate winds (>8 mi/h) at mid-flame height. Fire will drop to the ground at low wind speeds or openings in the stand. Shrubs are older, but not as tall as shrub types of Model 4, nor do they contain as much fuel as Model 4. This model covers a broad range of shrub conditions. Typical examples include intermediate stands of chamise, chaparral, oak brush, low pocosins, Alaskan spruce taiga, and shrub tundra. Cured hardwood slash can be considered.
 - => No typical stands present; timber harvest slash could result in similar fire activity.

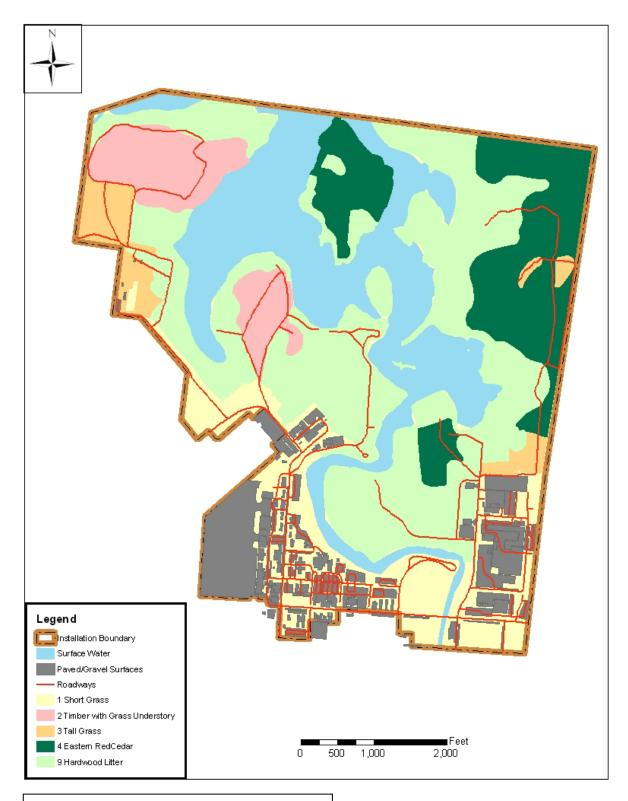


Figure A2.2: Fuel types on the VTS-S $\,$

4.5.3 Timber Litter Group

Approximately 200 acres of VTS-S is in the timber litter group. The fuel under most forest stands consists of light to moderate loading of fuel, most of which is compacted on the ground. Fuels of this type are found throughout the Piedmont and Upper Coastal Plains regions of the Southeast. In dense pine stands, the predominant fuel is the matted pine needles. In upland hardwoods, it is compacted hardwood leaves. The amount of brush will vary from almost non-existent to almost solid brush, especially if there is little over-story. This type fuel will generally consist of grasses, pine needles, deciduous shrubs, small saplings, pinecones, twigs and branches. Fires in this type fuel will generally be of low intensity and slow spreading. The surface fuel is compacted and dries out very slowly. Consequently, much of it will not be available. Shrubs and small saplings tend to be more readily available and will add to the intensity where they are present. Most fires will be of rather low intensity and easy to control except during droughts when a larger percent of the fuel will be available. Firefighters can be surprised when this happens if they are not alert because of the increased intensity and rapid spread of the fire.

- Fuel Model 9 (0.2 foot deep) Fires run through the surface litter faster than model 8 and have higher flame height. Both long-needle conifer and hardwood stands, especially the oak-hickory types, are typical. Fall fires in hardwoods are representative, but high winds will actually cause higher rates of spread than predicted because of spotting caused by rolling blowing leaves. Closed stands of long-needled pine like ponderosa, Jeffrey, and red pines or southern pine plantations are grouped in this model. Concentrations of dead-down woody material will contribute to possible torching out of trees, spotting, and crowning activity.
 - => The bottomland hardwood forests that occupy most of the shoreline of the VTS-S.

5.0 WILDLAND FIRE CONTROL

Due to its small size, the VTS-S is not subdivided into fire management zones. Wildfire in all areas outside the Cantonment (where structural firefighters would almost always be needed) will be addressed similarly with the objectives of:

- preserving firefighter and other human safety
- protecting real property
- containing all fires within the training site boundaries
- protecting significant natural and cultural resources
- suppressing or using wildland fire in accordance with military and environmental needs

5.1 Suppression and Prevention

Qualified VTS-S firefighters respond to all wildland fires on the training site. At no time will the firefighting assets be used for fighting vehicle, fuel, or structure fires without approval from the Installation Commander or the Range Officer. The Town of Smyrna Fire Department or the Smyrna Airport Fire Department will be notified if assistance is needed.

Under normal circumstances, immediate suppression will be the goal of wildland fire response on VTS-S. Occasionally, an accidental fire within an open grassland area may be allowed to burn the entirety of a range or fire unit which is due for prescribed burning in that FY.

Wildfire prevention on the VTS-S encompasses the involvement of the following activities. First, all units will be briefed prior to the start of any exercises on what the fire potential for that day will be and any restrictions on use of pyrotechnics and/or tracers. All personnel will understand how fires are reported

through range control and who will be responding that day. All firebreaks will be maintained in a functional manner. The use of prescribed burning will keep fuels loads down.

5.2 Detection

All personnel using or working on VTS-S are responsible for detecting and reporting wildfires. All wildfires must be reported to Range Control.

5.3 Dispatch Procedures

VTS-S Range Control is responsible for wildland firefighting activities on the training site. If additional support is needed, Smyrna Fire Department would be dispatched by training site personnel. The Smyrna Fire Department could then request backup from the Smyrna Airport Fire Department, if necessary. A unified command will be set up with the Fire Department and any qualified VTS-Smyrna personnel.

5.4 Communications Plan

All dispatch runs through range control; the following radio channels will be used.

- Channel 1-Repeater channel
- Channel 2- Car to Car channel (Tactical Channel)

There is cellular phone signal throughout most of VTS-S that can be used if radio traffic is heavy.

5.5 Extended Attack Procedures

If a fire cannot be contained in the first operational period, the Tennessee Division of Forestry will be requested to manage the incident.

5.6 Rehabilitation Needs and Procedures

The Natural Resource Manager (NRM) for TNARNG should evaluate all burned locations and suggest any site rehabilitation measures that may be needed. Rehabilitation costs will be the responsibility of facility maintenance budgets

5.7 Records, Reports, and Monitoring

Firefighters call in a fire report to Range Control after every fire. These fire reports should include:

- Incident name
- Date and Time
- Incident Commander
- Location
- Size in Acres
- Fuel Type
- Brief description of the events
- Documented After-Action-Review:
 - What did we set out to do (what was planned)?
 - o What actually happened?
 - Why did it happen that way?
 - What should be sustained? What can be improved?

The Range Control Officer will forward copies of these wildfire reports to the Natural Resource Manager for TNARNG who is responsible for maintaining fire records for all wildfires. The NRM will conduct a basic post-burn evaluation of the site to determine the need for rehabilitation and/or further monitoring of fire impact on natural resources.

6.0 PRESCRIBED FIRE MANAGEMENT

Prescribed fire can be used as a land management tool at VTS-S. However, because of the forest types on the installation, prescribed fire should be used selectively and under a limited set of circumstances. The sensitivity of hardwoods and eastern redcedar to fire necessitates that the burner be experienced in conducting prescribed burns in these forest communities. The following overall burning guidelines were considered in developing the prescribed fire objectives and the recommended prescribed burn program for VTS-S.

- A buffer of at least 50 feet should be maintained between areas burned and the shoreline of J. Percy Priest Lake and Stewart Creek to protect water quality and to screen burn operations from the lake. Plowed fire breaks must be further than 50 feet from the shoreline.
- If burning is done in hardwood stands, the fire should be done 2-6 days after good rainfall and when relative humidity is 40 to 50%.
- Eastern redcedar stands should not be burned until after a thinning harvest to reduce available fuel.
- Prescribed burns should be directed at reducing excessive fuel loads and should consume only the top layer of litter matter when burning under any type timber.
- Open fields should be burned clean to topsoil, but not so hot as to burn the grass roots.

6.1 Objectives

The following are the primary objectives for the prescribed burning program at VTS-S which are described in more detail below:

- Reduce fuel load and wildfire threat.
- Utilize prescribed fire, as appropriate, to create and maintain conditions as required by the military mission.
- Utilize prescribed fire, as appropriate, to aid in control of invasive plant species.
- Utilize prescribed fire, as appropriate, to aid in the regeneration of native glade and barrens communities and to improve health of forest resources on VTS-S.

6.1.1 <u>Reduce fuel load and wildfire threat.</u> Fire management activities should concentrate on preventing, managing, and controlling wildfires that originate on the installation, as well as fires that may encroach onto the installation from neighboring properties.

As eastern redcedars have thin bark and fine, flammable foliage that ignites easily, they are highly susceptible to fire. Prior to conducting prescribed burns in densely forested stands, selective thinning using mechanical methods must be accomplished to reduce the available fuel and created conditions that safely and effectively allow controlled burns. The thinning operations will be focused on creating openings and access lanes that will suit military training needs and provide appropriate spacing among the remaining trees. Lower limbs will be removed as possible to a minimum height of 4 feet above the ground to reduce the risk of uncontrolled fire that could engulf the cedar trees.

The bottomland hardwood forests should be burned on a 6-year interval to reduce fuel loads while minimizing damage to the timber. Burns should be conducted in mid-winter (December-February) under conditions that will produce the coolest fires possible. More frequent burning could damage or stress the trees, resulting in a sparse tree canopy, reduction in growth rates, diminishment of the quality of harvested timber, the outright death of affected trees, and encouragement of dense undergrowth and invasion by other woody plants that will take advantage of the increased sunlight penetration to the forest floor. Forests on the VTS-S will be monitored for degradation due to burning, and the burn frequency will be adjusted as necessary to maintain a healthy forest ecosystem.

- 6.1.2 <u>Create and maintain conditions required by the military mission.</u> The military mission at the VTS-S requires a variety of landscape conditions. The dense redcedar forests found in TA2 and portions on TA6 are currently not favorable for many aspects of the military mission and could be effectively managed by prescribed fire after thinning operations are conducted. Open areas and grasslands may be effectively managed by prescribed burning to control woody species encroachment and to rejuvenate herbaceous and graminoid species.
 - TA2 will be thinned and prescribed fire will be used to further open up the area to make it more suitable for wheeled and dismounted combat trails, land navigation training, and a Forward Operating Base (FOB) location.
 - In TA6, prescribed burning will improve maneuverability and would allow for the construction of additional combat trails.
 - Approximately 13% of the training site is composed of managed open areas and grasslands, with the largest portions found in TA6 and TA4. Although these open areas have historically been maintained by mowing or bushhogging, use of prescribed fire would minimize the required frequency of such mechanical control. In addition, fire will improve the health of the herbaceous and graminoid components of the grassland, better control woody species encroachment, and assist in controlling exotic invasive pest plant species, including common privet, sericea lespedeza, and Japanese honeysuckle.
- 6.1.3 <u>Utilize prescribed fire to aid in control of invasive plant species.</u> Prescribed fire can be effectively used in combination with mechanical and herbicidal methods to control two of the invasive species that are problematic on VTS-S: common privet and Japanese honeysuckle. Care will be taken to avoid the use of prescribed fire in those locations where fire could stimulate the spread of other invasive plant species such as Johnson grass.
- 6.1.4 Regenerate native glade and barrens communities. Ecosystems at VTS-S have been heavily manipulated over the last 200 years, primarily due to agricultural practices and military use. Fire suppression, over the same time period, has caused further declines in the structure and health of the installation's plant communities. Introducing prescribed fire could help to restore naturally-occurring communities such as cedar glades and barrens by controlling redcedar stand density, reducing accumulation of forest floor litter, and allowing the establishment of a more diverse mix of grasses and forbs.

Most plants endemic to prairie and cedar glade habitats flower and bear seeds from late summer into early fall. Therefore, prescribed fire should be applied in late spring prior to green-up in the existing savannah-like areas in Training Areas 4 and 6 and to newly thinned areas in TA2. Such a burning schedule will maintain the open conditions required for military training while encouraging a native species assemblage. Bushhogging should be avoided in these areas, if feasible, between July and September to allow flowering and maturation of seeds of the native grassland plants and to deter exotic invasive species from colonizing the opening.

6.2 Constraints

In addition to minimizing damage to the hardwood timber, prescribed fire on VTS-S must be conducted cautiously with concern for other major limitations on burning on the training site:

6.2.1 Safety hazards

There will be no burning in Training Area 2 until after mechanical thinning has been conducted and much of the biomass has been removed. Other areas that contain very dense stands will also be harvested prior to the initiation of a new fire regime (see the Forest Management Plan Annex for more information).

Controlled burns will not be used in Training Area 1, due to its location, small size, and need for a manicured, mowed appearance. Other grassed locations at VTS-S that will be excluded from prescribed burning include all lawns immediately adjacent to buildings, parking areas, and other developed areas and those sites that are routinely used to store equipment for training purposes. Controlled burns will also be restricted from Training Area 3, which is currently designated as off limits for all training activities due to its previous use as a DoD landfill prior to TNARNG management. Until restoration of these sites is complete, TA3 will be a No Burn Area (see Figure A2.2)

The northeast corner of Training Area 2 contains several sinkholes which have been mapped and posted. Any prescribed burns in this area will be initiated with a safety briefing regarding the locations of these sinkholes and appropriate actions to avoid entrapment or physical injury around them.

6.2.2 Protection of the waterways and streambank erosion prevention. Water resources are the most significant natural feature on the VTS-S, due to the immediate proximity of Stewart Creek and J. Percy Priest Lake. A 50 foot buffer (a.k.a. SMZ) will be maintained along all banks of Stewart Creek and J. Percy Priest Lake, within which neither vegetation nor soils should be disturbed. See Section 4.3.2 for additional discussion of SMZs.

Erosion control on firebreaks is also a concern in order to minimize the potential for sedimentation into these water bodies. Water control structures to manage surface water movement will be installed during firebreak construction. Permanent fire lines will have water control structures maintained. Temporary firelines will be rehabilitated as soon as practicable after any fire. Existing barriers such as roads and trails will be used whenever possible to reduce the need for fire line construction and to minimize resource impacts.

6.2.3 <u>Protection of sensitive species.</u> All prescribed fire applications should be conducted with maximum sensitivity to the biological requirements and behavioral patterns of species of special concern that have the potential to occur on VTS-S.

No federal or state-listed threatened, endangered, or sensitive plant species have been identified on the VTS-S; however, federal and state listed plants and animals have been found within five miles of the training site. These species are discussed in more detail in Section 3.9 of the INRMP and in Section 4.3.2 of this plan. Maintenance of appropriate habitat for these species is a conservation concern and will be considered in prescribed fire planning. If any of the federally listed species are identified on the VTS-S, this plan will be revised to ensure sufficient protection.

6.3 Smoke Management and Air Quality

The U.S. Environmental Protection Agency (EPA) monitors specific air quality parameters to determine if a particular area is in attainment with the National Ambient Air Quality Standards (NAAQS). The

parameters of interest are ozone, particulate matter, carbon monoxide, sulfur dioxide, nitrogen oxides, and lead. Smoke produced by wildfires contains a number of these pollutants.

The Tennessee Department of Environment and Conservation's (TDEC) Division of Air Pollution Control is responsible for protecting the State's air quality. TDEC has developed regulations governing open burning, which is defined as any burning event that generates combustion products that are emitted directly into the open atmosphere without passing through an open stack. Prescribed burns are a type of open burning; however, TDEC regulations specifically exempt prescribed open burns of forests and grasslands performed in connection with land management activities from having to receive permits issued by TDEC. As a result, TDEC places no special requirements on the conduct of prescribed burns, other than directing burners to obtain Burn Permits from the TDA Division of Forestry and complying with local burn regulations and ordinances.

As a precaution to ensure full compliance with TDEC open burn regulations, the area to be burned should be visually inspected prior to the burn to assure that no items that are prohibited from open burning have been abandoned within the site (e.g., tires, oils, paints, vinyl siding, treated wood, etc.). Should such materials be present, they should be removed prior to burning. To assist in reducing the amount of smoke generated during each burn event, the acreage burned on any given day should be selected to ensure it is of a manageable size. Of equal importance, burns should only be conducted when conditions will minimize the amount of smoke produced.

Although it is not required in order to obtain a TDF burn permit, the TDEC Division of Air Pollution Control should be contacted prior to conducting a prescribed burn to ensure that the burn site is not located within a declared Air Pollution Episode (e.g., air pollution alert, warning, or emergency). If some form of Air Pollution Episode has been declared, the prescribed burn will be postponed until conditions improve. All questions on air quality issues should be directed to the Division of Air Pollution Control (1-888-891-8332).

Atmospheric conditions should be favorable for smoke to rise into the upper air and away from smoke-sensitive areas such as highways, airports, and urban areas. There are several smoke-sensitive areas at VTS-S that will warrant consideration during the conduct of every prescribed burn:

Smyrna Airport borders VTS-S to the west and southwest. It is operational 24 hours a day and averages 250 flights each day. Landings for all aircraft are primarily made from the south on Runway 32, with take-offs occurring to the northeast on Runway 14. However, if wind conditions are not suitable, the secondary landing approach is Runway 19 from the north, with departures using Runway 1 toward the south. The orientation of the runways means that planes using Runways 1 and 19 have the potential of either taking off or landing, respectively, over portions of the VTS-S. Thus, planes using these two runways may have a greater potential to be exposed to smoke during prescribed burn events.

Although smoke generated from controlled burns has the potential to create short term problems in managing air traffic, the Smyrna Airport has indicated that it is willing to work with the TNARNG in the conduct of prescribed burns. The Smyrna Airport Manager shall be notified at least 24 hours before a prescribed burn is to be performed so that the control tower personnel can be informed of the impending burn and issue a notice to the Federal Aviation Administration Nashville Center so that all pilots planning to use the airport will be aware of the potential for smoke to influence visibility in the immediate vicinity of the airport. Due to the proximity of Smyrna Airport to the VTS-S, the Smyrna Airport Manager should also be consulted during the advance planning for each prescribed burn so that potential air traffic issues can be factored into the preparation and decision-making process for each burn event.

Roads – A number of roads and highways are located in the areas surrounding VTS-S. Traffic volumes on these roadways vary, ranging from very heavily used major highways to limited use access roads into residential subdivisions. The combined US Highway 41/State Highway 70 is the most heavily used roadway near the installation and is located approximately a quarter of a mile to the south.

Local law enforcement personnel should be informed of an impending prescribed burn so a determination can be made as to whether an officer(s) should be assigned to the area to aid in directing traffic movement in case smoke impedes visibility on the roads. Consideration should also be given to placing temporary signage during prescribed burns to inform motorists of potential smoke hazard issues.

Businesses and Residences – A diverse array of light industrial operations and businesses are
located to the south and southeast of VTS-S, with residential developments concentrated to the
north and northeast. These developments begin immediately adjacent to the installation
boundary, typically being separated by only a road or a thin strip of vegetation.

All burn activities should consider the potential effects of smoke dispersion on the residents and employees located within these areas. Preparatory to all prescribed fire operations, a news release should be provided to local media outlets serving the immediate area to assist in notifying the public of the impending burn events. Any complaints or concerns expressed by the public will be recorded on the post-burn evaluations and will be considered in the planning for subsequent burns.

J. Percy Priest Lake is a 14,200 acre reservoir operated by the USACE. The lake forms much of the northern border of the installation, with the Stewart Creek embayment winding its way through the VTS-S to the point at which its namesake stream flows into the lake. All six of the installation's training areas border the lake or stream to some extent. The lake is operated for multiple purposes, including hydroelectric power generation, flood protection, fish and wildlife resources, and recreation.

Smoke has a tendency to move down slope toward bodies of water. This is particularly true at night when air temperatures decrease and humidity is typically higher, causing the heavier air to sink to lower elevations. The problems can be intensified by the smoke mixing with fog if conditions are favorable for producing fog. These conditions can create visibility problems on the lake that adversely affect navigation and recreational activities.

Because of the intimate nature in which the lake's Stewart Creek embayment is associated with the installation lands, special emphasis shall be placed on conducting all prescribed burns so that they will be completed and all smoke production ended well before the onset of night. To the extent possible, all burns will be timed to be completed in the early afternoon. The USACE Resource Manager for the lake should be consulted during the planning of all prescribed burns and informed at least 24 hours before the conduct of each burn so the Corps will be prepared to respond to any lake management or safety issues associated with the smoke that will be generated. The Resource Manager for J. Percy Priest Lake may be contacted at (615)889-1975.

Smyrna Municipal Golf Course – The golf course, owned and operated by the City of Smyrna, is located less than a quarter of a mile southwest of the VTS-S, on the far side of the Smyrna Airport. It consists of 27 holes and a variety of associated facilities. The golf course should be informed in advance of all prescribed burns so that appropriate arrangements can be made to provide information to golf course users on the days the burns are conducted. This can be

accomplished by contacting the course Golf Pro at either (615)459-2666 or hal.loflin@townofsmyrna.org.

6.4 Use of Fire Breaks

Fire breaks can consist of established roads, logging trails, cleared lanes used for the sole purpose of controlled burns, utility rights-of-way, and watercourses. Ideally, fire breaks should be capable of supporting groundcover to guard against erosion when not being used to contain fires. Prior to the conduct of a prescribed burn, the fire breaks should be inspected to ensure that they are in the proper condition to contain the fire. Following the burn, the fire breaks should be inspected again to determine if any remedial measures are needed to prevent erosion and other problems from developing.

To ensure that fire breaks are available when needed, a regular maintenance program must be pursued to maintain the fire breaks in a cleared and open condition, with a minimum of undergrowth and low hanging limbs. The best maintenance scenario exists when the fire breaks serve dual or multiple purposes (i.e., roads, utility rights-of-way, etc.). In such situations, it is possible to distribute maintenance costs to other installation activities instead of having to assign the total costs to the prescribed fire program.

The existing road system provides the basis of the fire break network on the VTS-S. A perimeter fire break should be developed in conjunction with the security line-of-sight clearing along the boundary fence, as funds are available. Additional fire breaks will be developed to subdivide large areas, especially in training areas 2, 4, and 6 because of the high stem density of redcedar in these areas. The new breaks will be developed in conjunction with the planned timber thinning in these training areas – prior to any prescribed burning. Where possible, the fire breaks will eventually function as and be maintained as tank trails. Firebreak construction will be limited in the northeast portion of TA2 due to the presence of several sinkholes and related karst features.

Permanent firebreaks will be constructed with appropriate erosion control features to manage surface water runoff. Those not utilized as tank trails will be maintained in a grassed condition to the extent allowed by the available sunlight penetrating the forest canopy. With the exception of periodic bushhogging, the vegetative cover on these firebreaks will only be disturbed when necessary during the conduct of prescribed burns or in preventing the spread of wildfire. Temporary fire breaks will be cut, as needed, prior to prescribed burns or during wildfire control, in accordance with the no-plow zones (Figure A2.1). These fire breaks will be reclaimed and revegetated as soon as possible following the fire.

The City of Smyrna Gas Department (615/459-2553) has a large meter on their gas line that crosses a portion of TA4. A firebreak should be constructed around this utility feature and care should be exercised in conducting any prescribed burn in its vicinity. Cannon Cemetery is located in the northwestern portion of VTS-S in TA6. A firebreak should be constructed around the periphery of the cemetery, beyond the 50 buffer zone, to protect it during prescribed fire events.

There are culturally significant earthen features in TA5 that are designated No Plow zones (see Figure A2.1) and in which, no firebreaks may be constructed. These features are not sensitive to fire.

6.5 Training and Crew Requirements

Prescribed fire personnel will follow the training set forth in the PMS-310-1 (http://www.nwcg.gov/pms/docs/docs.htm). The following positions should be filled during operations:

- Prescribed Fire Crew Members (VTS-S personnel with FFT2 training)
- Prescribed Fire Burn Boss (1, 2, or 3) depending on complexity

6.6 Burn Plans

A site specific burn plan is developed for each prescribed burn on the VTS-S, containing the elements listed below. The prescribed burn plan format for the TNARNG is located in Section 7.3.

- Burn Objectives
- Acceptable weather and fuel moisture parameters Spot and General Forecast
- Required personnel and equipment resources
- Burn area map
- Smoke management plan
- Safety considerations
- Pre-burn authorization/notification checklist
- Coordination procedures
- Contingency Plan
- Evaluation and Monitoring plan

6.7 Notification

Agencies and individuals who may play a role in the prescribed burn or may be affected by the burn will be notified prior to the ignition of a prescribed fire.

- The Rutherford County office of the Tennessee Division of Forestry will be notified via the request for a Burn Permit. If additional aid is to be requested from TDA, they will be notified well in advance of the planned burn.
 - o TDA Rutherford County 800-337-3157
- The Town of Smyrna Fire Department issues burn permits for all open burning, including prescribed fire, conducted within the city limits and should be contacted at least 24 hours prior to all burns. The Smyrna Airport Fire Department is the primary responder only for aviation-related fire emergencies; however, they should also be alerted prior to any prescribed fires so that they will be prepared to act if they are called upon for assistance and so they may make preparations for potential reduced visibility on and around the airfield.

Smyrna Fire Department
 Smyrna Airport Fire Department
 615-459-6644
 615-220-8841

 Local law enforcement agencies will be notified so that they can plan for smoke-induced traffic duties, as needed.

Smyrna Police Department
 Rutherford County Sheriff Department
 Tennessee Highway Patrol District 3
 615-459-6644
 615-898-7771
 615-741-3181

The USACE Project Office for J. Percy Priest Lake, the Smyrna Airport, and Smyrna Municipal Golf Course will be contacted at least 24 hours prior to the burn so that they may make necessary notifications and preparations.

USACE JPP Office
 Smyrna Airport
 Smyrna Municipal Golf Course
 615-889-1975
 615-459-2651
 615-459-2666

• Temporary signs may be placed along Weakley Lane to inform motorists of potential visibility hazards from smoke resulting from the burn.

A news release may be utilized to inform the public if the planned burn is extensive or located close to the property line.

6.8 Contingencies for an Escaped Burn

Prior to any prescribed burn, a small test fire will be ignited to confirm that the fire will behave in the desired manner. However, if after conducting a successful test fire and igniting the main burn any of the following conditions develop, burning will be stopped and the fire will be plowed under:

- Fire behavior is erratic
- Fire is difficult to control
- Wind shifts or other unforeseen weather conditions develop
- Weather conditions move outside the prescription range
- Smoke is not dispersing as predicted
- Public road or other sensitive area becomes smoked-in
- Burn does not comply with all laws, regulations, and standards
- Large fuels are igniting and burning
- There are not enough personnel to mop-up before dark and the likelihood exists that smoke will settle in a smoke-sensitive area overnight

Under any of these conditions, Range Control will be notified that contingency actions are being taken. If the contingency actions are successful at bringing the project back within the scope of the Prescribed Fire Plan, the project may continue. If contingency actions are not successful by the end of the next burning period, then the prescribed fire will be converted to a wildfire, and TNARNG will request assistance from the Tennessee Division of Forestry.

6.9 Monitoring

Three types of post fire monitoring should be conducted to determine if fire management activities are reaching the stated objectives: post operational report, post fire effects monitoring, and burn program objective monitoring.

- 6.9.1 <u>Post operational reports</u> are an important written record of the burn, enabling future staff to learn from previous activities. They will be completed during and immediately following a prescribed fire activity to address the effectiveness of the overall burn process the plan, implementation, personnel, and effectiveness at meeting objectives. The post-operational report will include:
 - Burn unit information
 - Burn dates
 - Forecasted weather conditions
 - On-site burn day weather conditions
 - Crew assignments
 - Burn schedule
 - Fire narrative
 - Immediate post burn effects
 - Comparison of post burn effects with unit fire management objective
 - Notes and recommendations.

Within this report, several questions should be answered:

• Were the fuel conditions within plan guidelines and were guidelines appropriate?

- Did the burn stay within planned parameters?
- Were the fire lines installed as planned and were they adequate?
- Was the equipment in the plan available and appropriate?
- Did the equipment work?
- Were the crew number, training, and assignments appropriate?
- Did the crew understand what they were doing?
- Were the rate of spread and flame length as predicted in the plan?
- Were public interactions satisfactory?

To answer some of these questions, during the burn, a designated crewmember should be assigned to estimate behavior, establish benchmarks (height and distance), record rate of spread for back, flank, and head fires, record flame heights for back, flank, and head fires stratify for fuel type and topography. Post fire estimates of fire intensity (scorch height and class, char, understory burn severity, and litter consumption), should be recorded after each burn to determine if unit-specific fire management objectives were met. Permanent transacts with photo points may be established to monitor and measure tree densities and plant composition. Observations of rare species reaction to fire management will be noted.

6.9.2 <u>Fire effects monitoring</u> will be conducted via a post-burn evaluation of the physical effects of the fire. This monitoring should include data collected during and immediately following the fire, as well as during the first growing season following the fire. Parameters to be evaluated will include tree mortality, midstory kill, pine bark beetle or other pest infestation, erosion problems, and whether overall burn objectives were met. These evaluations are completed and filed with the burn plan.

6.9.3 <u>Burn program objective monitoring</u> will be conducted over a longer time scale in conjunction with the review of INRMP objectives and achievements.

6.10 Prescriptions

The prescriptions below describe the preferred environmental conditions for a burn. Some deviation from these prescriptions in response to specific objectives will be possible on the recommendation of an experienced burn boss. The general prescription for prescribed burning in the open grassland areas of VTS-S is presented in Table A2.3, for cedar stands in A2.4, and the prescription for burning the hardwood forest habitat of the training site is presented in Table A2.5.

Table A2.3. Prescription for controlled burns in grasslands, fields, and forest openings.

Stand Description:	Overstory	None to scattered trees
	Understory	Grasses and small brush
	Fuels	1, 2, 3
	Topography	Gentle rolling hills to flat
Weather Range	Surface wind (dir/speed)	North, West, South at $5 - 8$ mph
	Transport wind (dir/speed)	Greater than 5 mph
	Mixing height	Greater than 500 m
	Stagnation index	0-3 daytime
	Relative humidity	35 – 55 %
	Temperature	High 70°F
	•	Low 30°F
	Start time	9:30 am (or as soon as permit allows)

Table A2.4. Prescription for controlled burns in eastern redcedar stands.

Stand Description:	Overstory	Mainly redcedar trees
	Understory	Grasses and cedar needles
	Fuels	4, 6
	Topography	Gentle rolling hills to flat
Weather Range	Surface wind (dir/speed)	North, West, South at $5 - 8$ mph
	Transport wind (dir/speed)	Greater than 5 mph
	Mixing height	Greater than 500 m
	Stagnation index	0 – 3 daytime
	Relative humidity	30 – 45 %
	Temperature	High 80°F
		Low 30°F
	Start time	9:30 am (or as soon as permit allows)

Table A2.5. Prescription for controlled burns in hardwood stands.

Stand Description:	Overstory	Closed canopy mature hardwood stands
	Understory	Open, small areas of brush
	Fuels	8, 9
	Topography	Gentle rolling hills
Weather Range	Surface wind (dir/speed)	North, West, South at $5 - 10$ mph
	Transport wind (dir/speed)	Greater than 5 mph
	Mixing height	Greater than 500 m
	Stagnation index	0-3 daytime
	Relative humidity	40 – 55 %
	Temperature	High 70°F
	•	Low 30°F
	Start time	9:30 am (or as soon as permit allows)

6.11 Schedule

The planned prescribed fire management actions for VTS-S are presented in Table A2.6. Recommended fire frequency is depicted for all burn units in Figure A2.3. The prescribed fire management measures and their recommended frequency of occurrence are based on the objectives identified in Section 6.1 and correlate to the forest management prescriptions described in the forest management plan (Annex 1 of the INRMP).

The open grasslands of the training site will be subject to a 2 year fire rotation. Forest stands that are dominated by eastern redcedar will also be burned on a 2 year rotation, but not until after these stands have been thinned through timber harvest. The hardwood stands (generally along the shoreline) will only be burned every 6 years, and the 50 foot buffer zone along the lake or creek will not be burned at all. Table A2.6 is subject to minor changes if timber harvests are not completed on schedule.

Table A2.6: Approximate Burn Schedule.

Year	Burn Units				Total		
	2 yr rota	tion	3 yr rotation*		6 yr rota	tion	Acreage
1	4-2	5	4-5	9	2-5	71	115
	6-1	15	6-6	15			
2	5-6	1	2-2	42	6-3	22	89
	6-2	14	4-6	10			
3	4-2	5	2-3	26	5-3	11	92
	6-1	15	4-3	8			
			4-7	8			
			6-7	19			
4	5-6	1	4-5	9	6-5	21	60
	6-2	14	6-6	15			
5	4-2	5	2-2	42	5-2	34	106
	6-1	15	4-6	10			
6	5-6	1	2-3	26			66
	6-2	14	4-3	8			
			4-7	8			
			6-7	19			

^{*} Stands in the 3-yr rotation group will not be subject to prescribed burning until after stand thinning or timber harvest.

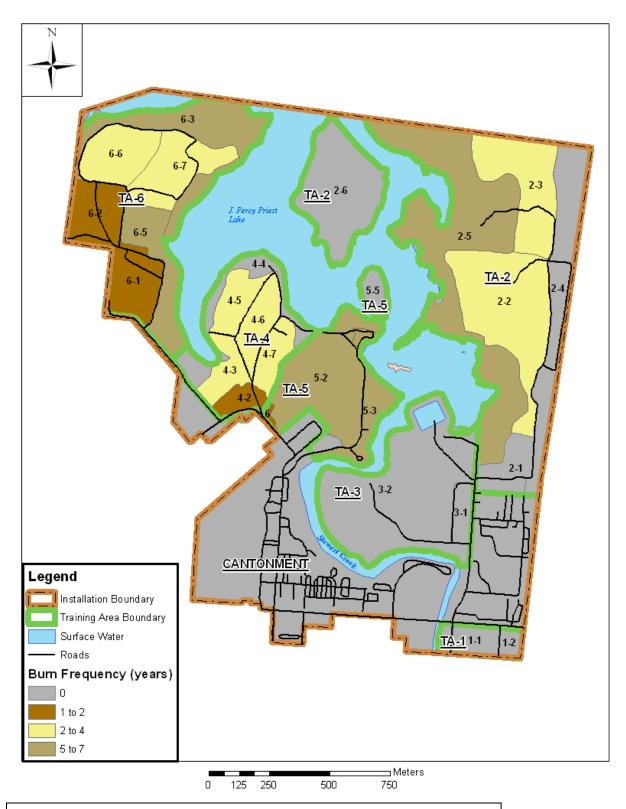


Figure A2.3: Prescribed burn frequency for burn units on VTS-S

7.0 ATTACHMENTS

7.1 Reference Materials

Department of Army Memorandum. 4 Sep 2002, Army Wildland Fire Policy Guidance.

Department of Army Memorandum. 2 Sep 2005, Sustainable Range/Installation Environmental Activities Matrix.

Interagency Prescribed Fire – Planning and Implementation Procedures Guide (July 2008). Available at http://www.nifc.gov/fire_policy/rx/rxfireguide.pdf

NFPA. 1977. Standard on Protective Clothing and Equipment for Wildland Fire Fighting (2005 edition)

NWCG Publications – available at http://www.nwcg.gov/pms/pms.htm

PMS 307, Work Capacity Test Administrator's Guide (March 2003)

PMS 310-1, Wildland Fire Qualification System Guide (January 2006)

PMS 410-1, Fireline Handbook (March 2004)

PMS 410-1, Appendix B, Fire Behavior (April 2006)

PMS 424, Prescribed Fire Complexity Rating System Guide (January 2004)

PM 461, Incident Response Pocket Guide (January 2006)

Schmidt, K.M., J.P. Menakis, C.C. Hardy, W.J. Hann, and D.L. Bunnell. 2002. Development of coarse-scale spatial data for wildland fire and fuel management. Gen. Tech. Rep. RMRS-GTR-87. USDA Forest Service, Rocky Mountain Research Station.

Stanyard, WF, R Lane. 1999. Phase I cultural resource survey of the Grubbs/Kyle Training Center, Rutherford County, Tennessee. Prepared by TRC Garrow Associates, Inc., Atlanta, Georgia through Science Applications International Corporation, Oak Ridge, Tennessee, for the Tennessee Army National Guard.

Thompson Engineering, Forest Management Group, and Aerostar Environmental Services. 2006. Volunteer Training Site – Smyrna Forest Management Plan. Prepared for the TNARNG.

Weather Information

Spot Weather Forecast, http://spot.nws.noaa.gov/cgi-bin/spot/spotmon?site=ffc
General Forecast, http://www.srh.noaa.gov/ffc/html/firewx.shtml
Middle Tennessee Fire Weather, http://www.srh.noaa.gov/bna/firewx.php

7.2 Burn Plan Format

TNARNG PRESCRIBED FIRE PLAN

Facility:		
Training Area:	Burn Unit Number/Name:	
Fuel Type:	Acres:	
Burn Permit #:		
Fire Planner(s):		
Name:		
Title:		
Signature:	Date:	
Name:		
Title:		
Signature:	Date:	
Burn Boss:		
Name:		
Title:		
Signature:	Date:	
Complexity Rating:	(Low, Moderate, High)	
Approved By:		
Signature:	Date:	

A. Pre-Burn Go/No Go Checklist

Has the area (inside and outside the unit) experience unusual drought	YES	NO
conditions or does it contain above-normal fuel loadings which were not		
considered in the prescription development? If YES, go to question below.		
If NO, continue with Section B.		
If YES, have appropriate changes been made to plans for ignition, holding,		
mop-up, and patrol? If YES, continue with Section B. If NO, stop and consult		
Fire Manager.		

В.	Prior to Crew Briefing:	C.	Crew Briefing:
	Fire Unit is as described in plan		Prescribed Fire Objectives
	Copy of burn plan is on site		Burn Unit size & boundaries
	Certified Burn Boss present; Permit obtained (#)		Burn unit hazards & safety issues Expected weather & fire behavior
	Required number personnel present, with required PPE Weather forecast obtained & within prescription; Long-range forecast checked for chance of severe weather Official & neighbor notifications complete Required equipment for holding, weather monitoring, ignition, & suppression is on-site & functioning Crew has reviewed equipment Planned ignition & containment		Organization of crew & assignments Methods of ignition, holding, mopup, communications Contact with the public; Traffic concerns Safety & medical plan Location of back-up equipment, supplies, & water Contingencies for escaped prescribed fire Contingencies for medical emergency
	methods are appropriate for current & predicted conditions		
	Planned contingencies & mop-ups are appropriate for current & predicted conditions	D.	Prior to Ignition: On-site weather and fuel conditions are within prescription & consistent
	List of emergency phone numbers are in each vehicle		with forecast Test burn conducted; fire & smoke
	Off-site contingency resources are operational and available		behavior within prescribed parameters.
Burn 1	Boss:		Date:

1. Burn Objectives				
2. Location and Physica	l Description (Attacl	n map)		
A. Site	Training	Area		
B. Size				
C. Topography / Slo	pe		-	
D. Project Boundary	y		-	
E. Complexity				
3. Vegetation / Fuels De	scription			
A. On-site Fuels				
Vegetation Types	Fuel Models	% of Unit Area	% Slope	Aspect
P Adjacent Fuels				
B. Adjacent Fuels Vegetation Types	Fuel Models	% of Unit Area	% Slope	Aspect
vegetation Types	ruei wiodels	70 of Cint Area	70 Slope	Aspect
4. Description of Uniqu	e Features			
2.				
5. Special consideration	s (fences, power poles	s,) :		
	(.,,.		

n:								
7. Fuel and Weather Prescription (acceptable ranges)								
Prescription MIN/MAX	Forecast* MIN/MAX	Test Fire	Rx Burn					
17221 (/ 1721 212	1,111,1,1111							
		+						
		+						
		+						
		+						
on(s):								
	n (acceptable ran Prescription MIN/MAX on(s):	n (acceptable ranges) Prescription Forecast* MIN/MAX MIN/MAX on(s):	n (acceptable ranges) Prescription Forecast* Test Fire					

B. Off-site Considerations:			
C. Method & Frequency for	Obtaining W	eather and Smoke Ma	nagement Information:
D. Notifications (List all agen			
Name	Date	Method Press Release	Contact Information
Public Public		Road Signs	
Tennessee Division of Forestry		Telephone	800-337-3157
Smyrna Fire Department		Telephone	615-459-6644
Smyrna Airport		Telephone	615-459-2651
Smyrna Airport Fire Department		Telephone	615-220-8841
USACE Percy Priest Lake Office		Telephone	615-889-1975
Smyrna Golf Course		Telephone	615-459-2666
Rutherford County Sheriff		Telephone	615-898-7771
Smyrna Police Department		Telephone	615-459-6644
Tennessee State Patrol		Telepone	615-741-3181
10. Ignition Plan A. Firing Methods (including	Techniques, S	Sequences, and Patterns):
B. Devices:			
C. Ignition Staffing:			

11. Holding Plan

A. General Procedures:	

B. Critical Holding Points:

C. Minimum Organization or Capabilities Needed:

12. Contingency Plan

A. Trigger Points:

B. Actions Needed:						
C. Additional Resources and Maximum Response Time:						
D. Secondary Control Lines:	D. Secondary Control Lines:					
E. Backup Water Supply:	E. Backup Water Supply:					
13. Crew Organization						
Burn Boss:						
Ignition Boss:						
o Ignition:						
o Ignition:						
Holding Boss:						
o Holding:						
Holding:						
Holding:						
Monitor:						
William .						
14. Equipment						
Equipment Item	Quantity	Source				
15. Fire Details						
Ignition Time F	ire Declared	Out				
Narrative						

7.3 Post Burn Evaluation

1.	Site	Training Area
	Burn Date	
	Evaluation Date	(immediately following burn)
	Re-evaluation Date	(follow-up as needed)
2.	Amount litter left (immediately after burn)	(inches)
3.	Understory vegetation consumed	<u>(%)</u>
4.	Scorch: % of Area with Crown Scorch	
	<1/31/3 - 2/3	2/3+
_	Any spotting / jumpovers? (immediately aft	
6.	Tree Damage (insects, disease, mortality)?_	
7.	Understory kill of undesired vegetation (%	top-killed)
8.	Any smoke management violations? (immed	liately after burn)
9.	Any escapes? (immediately after burn)	

10. Any complaints? (immediately after burn)	
11. Adverse effects?	
12. Any restoration needed?	
13. Were objectives met (results)?	
Immediate Evaluation By:	Date:
Recommendations for future evaluation:	
Follow-up Evaluation By:	Date:

7.4 After-Action Review

What did we set out to do?
What actually happened?
What actually happened?
Why did it happen?
What are we going to do next time?
what are we going to do next time:
Which activities should be sustained?
XX/l4 b- 2
What can be improved?

ANNEX 3

INVASIVE PEST PLANT CONTROL VTS-SMYRNA

TABLE OF CONTENTS

	Page <u>No.</u>
1.0 Introduction	A3-3
1.1 Background	A3-3
1.2 Objectives	A3-4
1.3 Species Targeted for Suppression	A3-4
Table A3.1	A3-5
2.0 Control Plan	A3-5
2.1 Small Infestations	
2.2 Extensive Infestations	A3-6
2.2.1 Silver thorn and autumn olive	A3-6
2.2.2 Privet	A3-7
2.2.3 Japanese grass	
2.2.4 Japanese honeysuckle	A3-8
2.2.5 Open areas complex	A3-8
2.3 Environmental Precautions	A3-8
2.4 Personal Protective Equipment	A3-9
2.5 Treatment Methods	A3-9
2.6 Herbicides	A3-10
Table A3.2: Herbicide concentrations for use on VTS-Smyrna invasive pe	est plants .A3-10
3.0 Detailed Plant Species List and Prescription	A3-11

1.0 INTRODUCTION

1.1 Background

As in most other regions of the world today, VTS-Smyrna suffers from infestations of invasive exotic pest plants. These pest species are causing significant changes to the natural vegetation communities and wildlife found on the site which, in turn, impacts the suitability and sustainability of the facility for military mission training. They are pervasively found in open areas along roadsides, streambanks, and other clearings as well as in the densely shaded understories of forested training areas.

Invasive exotic pest plants are species that evolved in other regions of the world but have become established in a new area where the lack of natural predators, diseases, and other controls allows them to thrive The primary problem species at VTS-S include privet (*Ligustrum vulgare* and *L. sinense*), Japanese honeysuckle (*Lonicera japonica*), multiflora rose (*Rosa multiflora*), autumn olive (*Elaeagnus umbellata*), silver thorn olive (*E.* pungens), sericea lespedeza (*Lespedeza cuneata*), mimosa (*Albizia julibrissin*), Japanese Grass (*Microstegium vimineum*), Johnson grass (*Sorghum halepense*), and tree of heaven (*Ailanthus altissima*). Sparse infestations of Fuller's teasel (*Dipsacus fullonum*), wooly mullein (*Verbascum thapsus*), winter creeper (*Euonymus fortunei*), and white poplar (*Populus alba*) exist on VTS-S but can be eradicated with prompt application of mechanical and/or chemical controls.

This annex provides more detailed information on each of these problem species, including recommended methods of control. It also outlines the plan of attack for controlling these species on the training site, to be Integrated Natural Resources Management Plan

A3-3

VTS-Smyrna

implemented as funding allows. It is important to note that complete eradication of widespread invasive plant species is nearly impossible and is cost-prohibitive. Small, confined occurrences may be completely eliminated by prompt, decisive action; however, with well-established populations (e.g., the privet and Japanese grass on VTS-S) the only feasible goal is to contain and thin the infestation and hopefully prevent it from spreading further. Both eradication and control will take multiple years of repeated treatment to achieve.

The control plan on VTS-S will be a two-tiered approach: first, small occurrences (white poplar, tree-of-heaven, mimosa, winter creeper, wooly mullein, Canada thistle, Fuller's teasel) will be identified and treated on a training area-by-training area basis, and second, the larger infestations (privet, honeysuckle, Nepal grass, etc.) will be treated on a species basis in manageable sections. The spatial occurrence of the invasive species is described in more detail below. Control methods will typically use a combination of mechanical (cutting, pulling, mowing) and chemical (herbicide) means.

1.2 Objectives

The objective of this plan is to provide effective control of invasive exotic pest plants on the VTS-S, limiting the areas infected by exotics and allowing the native vegetation communities to reestablish themselves.

Factors guiding the eradication program:

- Eradication and suppression efforts will be coordinated and scheduled to avoid interference with training events
- There should be no detrimental environmental impact resulting from this control effort
- Limited vegetation removal may occur but will not be done in a manner destructive to the stability of the lake, stream bank, or the ecosystem present. Only herbicides labeled for application to water will be applied within 100 feet of any recognized waterway.
- Small or new infestations should be treated with the intent of complete eradication.

1.3 Species Targeted for Suppression

Invasive plant species are successful invaders because they generally grow rapidly, create large amounts of seed, and are thus positioned ecologically to exploit the greater amount of light found on the edges of man-made and natural openings as well as all disturbed areas. In this case the invasive species are adept at exploiting available light and space in the edges of roads and other breaks and openings in the forest canopy. The roads and openings of the forested and woodland portion of the VTS-S have provided many places for invasive plant species to seed into and dominate.

The Tennessee Exotic Pest Plant Council (TN-EPPC) has also developed a list of invasive plants and ranked them according to the threat that they pose. TN-EPPC recommends that Rank 1 and Rank 2 species be controlled and managed in the early stages of detection when possible. The classification of each invasive plant species observed at VTS-S is noted in the list below. Abundance of the invasive species in the aggregation was coded Dominant, greater than 50%, Present, 10 to 50 %, and Sparse, less than 10%.

Table A3.1 is a summary of the invasive species observed at the VTS-S site during the 2005 invasive species survey. It is organized alphabetically by species observed.

Table A3.1: Invasive exotic plant species observed on VTS-Smyrna (from Dynamic Solutions 2005).

	Common	TEPPC	
Scientific Name	Name	Ranking	Abundance at VTS-S
Ailanthus altissima	tree-of-heaven	Rank 1:	Present in TA-6, TA-2, TA-5, and TA-4 along
		Severe Threat	roads, perimeter boundaries, and increasingly
			in the understory.
Albizia julibrissin	mimosa	Rank 1:	Present in TA-1, TA-2, TA-4, and TA-6
		Severe Threat	generally in edges of roads and openings.
Cirsium arvense	Canada thistle	Rank 2:	Sparsely throughout VTS-S.
		Significant Threat	
Dipsacus fullonum	Fuller's teasel	Rank 2:	Sparsely in isolated location in TA-4.
		Significant Threat	
Elaeagnus pungens	silver thorn	Rank 1:	Present in edges of TA-2 and pervasively
	olive	Severe Threat	present in TA-4, TA-5, & TA-6.
Elaeagnus umbellata	autumn olive	Rank 1:	Present in edges of TA-2 and pervasively
		Severe Threat	present in TA-4, TA-5, & TA-6.
Euonymus fortunei	winter creeper	Rank 1:	Present in ornamental plantings and along
		Severe Threat	Stewart Creek in the cantonment and sparsely
			in the under story of TA-5.
Lespedeza cuneata	sericea	Rank 1:	Dominant in open grassy and open wooded
	lespedeza	Severe Threat	areas and along roads.
Ligustrum sinense	privet	Rank 1:	Pervasively present in edges and understory of
&/or Ligustrum		Severe Threat	TA-2, TA-4, TA-5, and TA-6.
vulgare			
Lonicera japonica	Japanese	Rank 1:	Present in edges and understory of TA-2, TA-
	honeysuckle	Severe Threat	4, TA-5, and TA-6.
Microstegium	Japanese grass;	Rank 1:	Dominant as shaded understory of all training
vimineum	microstegium	Severe Threat	areas.
Populus alba	white poplar	Rank 2:	Sparsely in one isolated population in TA-2.
		Significant Threat	
Rosa multiflora	multiflora rose	Rank 1:	Present in all training areas.
		Severe Threat	
Sorghum halepense	Johnson Grass	Rank 1:	Pervasively present in open sunny areas of all
		Severe Threat	training areas and lawns of cantonment.
Verbascum thapsus	wooly mullein	Rank 2:	Sparsely in isolated population in TA-6.
		Significant Threat	

2.0 CONTROL PLAN

2.1 Small Infestations

The several small infestations of white poplar, winter creeper, Fuller's teasel, wooly mullein, tree-of- heaven, and mimosa will be treated first, with the goal of complete eradication of these species on VTS-S.

White poplar occurs at VTS-S in a population at the south end of Training Area 2 (TA2). Large trees will be treated with Garlon 3A via either the cut stump method or by basal bark application. Both methods are effective throughout the year, as long as the ground is not frozen. Small trees and sprouts will be treated in the summer with a foliar application of glyphosate. Individual, isolated saplings may be effectively removed by hand pulling, as long as the entire root is extracted.

Winter creeper occurs in a few locations in the cantonment, around ornamental landscape trees and within the vegetative buffer along Stewart Creek and J. Percy Priest Lake. Effective control of this species should be achieved by initial hand cutting in August followed by foliar application of Garlon 4 in the winter. This will be repeated annually for several years. Cutting the vine to the ground prior to spraying will minimize fruit and seed development.

Fuller's teasel has been found in one isolated location just west of the entrance gate to Training Area 4. Hand or spade pulling is the most practical removal method for such a small population as this. Mowing the plants to the ground in early summer prior to flowering may also be an effective means of control.

Wooly mullein is found along road edges and Cannon Cemetery in Training Area 6. It will be treated by hand pulling in early spring (March – May). Plants will be bagged for disposal and, as mullein seed germination requires bare ground, the areas in which it is occurring will be sown with an appropriate native grass and forb seed mixture. These areas will be scouted and treated annually for several years until the seed bank is exhausted.

Tree-of-heaven and mimosa will be treated at the same time. A crew will travel the road system of the training site during the late summer or mid-winter and treat all individuals of these species that they encounter, and as documented in the 2005 survey. Tree-of-heaven has previously been found in TAs 2, 4, 5, and 6, while mimosa has been documented in TAs 1, 2, 4, and 6. Both species are generally found along roads and streambanks, in open areas, and along cleared property boundary lines. Large trees will be stem-injected or felled and the stump treated with Garlon 3A. Saplings will be basal-bark treated with Garlon 4. The following summer, a crew will return to treat all sprouts and seedling with a foliar spray of Garlon 4.

2.2 Extensive Infestations

A number of invasive species have become thoroughly established on the VTS-S and are unlikely to ever be completely removed. The goal of this program is to bring those infestations under control, reducing the numbers of exotic plants, rehabilitating native communities that have been affected, and limiting further spread of the invasives. The principle species falling under this category are privet, silver thorn and autumn olive, Japanese grass, Japanese honeysuckle, multiflora rose, and an open-areas combination of sericea lespedeza and Johnson grass.

For each of these species, the control effort will be intensive and require several years of effort. It would be most efficient to have a firm commitment of manpower and funding for at least 3 years' work prior to initiating any control efforts. A single year of effort without follow-up will have little long-term impact on the invasive species and will represent wasted effort and money.

In addition to the control efforts, it will be necessary to be prepared with a plan for reestablishing native vegetation once the invasives have been cleared. Native species restoration plans will be developed individually for areas requiring such. Restoration efforts will utilize all native species and will involve a minimum of soil disturbance.

2.2.1 Silver thorn and autumn olive

Both silver thorn and autumn olive are found pervasively throughout the training site, absent only from the cantonment and TA1. The two species are commonly found together at the facility, at times dominating open woodlands. Populations are found with greater size and density as one moves east to west across the site; that is, olives are much more prevalent in TA6 than in TA4, and in TA4 than in TAs 5 or 2. Control, therefore, will begin in TA2 and proceed westward with efforts directed at roadsides, open areas, and forest boundaries. For infestations with large quantities of low-growing leaves, a foliar spray of Arsenal AC will be applied. If stems

are too tall for this method to be effective either basal bark application of Garlon 4 or cut stump treatments of Arsenal AC would be more appropriate. This effort should be conducted in mid winter. The following summer, a return visit will be made to treated areas to foliar spray sprouts with Arsenal AC. See Table A3.2 for the herbicide concentrations to be used for each method.

2.2.2 Privet

Privet occurs pervasively in every training area on VTS-S and in the cantonment. It is found within a wide range of environmental conditions: from sunny, shallow-soiled streambanks to densely shaded cedar woodlands to open fields and roadsides. While open areas tend to yield larger, fuller privet plants, extremely dense populations of smaller plants are also present in the forest understory of all training areas. As roadsides and streambanks are generally easier to access, efforts to control privet will begin in these areas. Control will begin along the banks of Stewart Creek and J. Percy Priest Lake and then along all major roads within the training sites. Additional control efforts will focus on forest openings in the training areas. Individual plants less than 5" dbh will be treated with a basal bark spray of Garlon 4. Larger stems will be cut and immediately stump treated with Arsenal AC. This process will be repeated in manageable chunks starting with the Stewart Creek shoreline in the cantonment, working around the edges of the lake, and then moving inland to treat roadways and clearings within the training areas. This effort should be conducted in mid winter. The following late summer, a return visit will be made to treated areas to foliar spray sprouts with Arsenal AC. See Table A3.2 for the herbicide concentrations to be used for each method.

The same program will need to be repeated each winter for several years.

If there are areas of infestation in which little to no desirable vegetation remains, and that are at least 50 feet from any shoreline, the gyrotrack or similar equipment may be used to mow down the privet while leaving any other trees and shrubs standing, as possible. This should be conducted in summer when the ground is dry but before seed set. This will be followed up in the fall with broadcast foliar application of Arsenal AC to the sprouts.

2.2.3 Japanese grass

Japanese grass occurs in low-lying, shaded areas throughout VTS-S. It dominates the understory in all bottomland forests and along partly to densely shaded roadsides. It does not appear to be as pervasive in areas regularly inundated by the lake. Management will be concentrated along roadsides and shorelines where sunlight is greater and competition from other plants suppresses population densities.

Treatment will consist of foliar application of herbicide; the type used will depend on the surrounding vegetation. Glyphosate will be used where there is little desirable vegetation mixed with the Japanese grass. Sethoxydim, a grass selective herbicide, will be applied in locations where native herbaceous vegetation is still present. Treatment will be made in early June, with a second application in late July of the same year to ensure complete kill. Care will be taken to avoid drift onto the waterways (e.g., using a coarse spray, not conducting control activities near water on windy days). Sites will be inspected the following June for new germination. Complete removal will require several years to exhaust the seedbank.

Areas that are accessible and also sufficiently dry may be treated without chemicals by mowing in August. This method requires careful timing to remove the flowers before seed set but late enough to negate the possibility of new flower development. This method will also require several years of repeat treatments to exhaust the seedbank.

Areas that were heavily infested with Japanese grass will need to be reseeded or planted with native species to minimize the available space for re-invasion.

2.2.4 Japanese honeysuckle

Japanese honeysuckle is also present throughout the training site. It is found in all light regimes; however, populations are typically denser along forest edges, where more light is available. The first stage of control will be to treat infestations along roads and streambanks. Foliar spray with Garlon 3A will be conducted in the late fall. Care will be taken to avoid drift onto the waterways (e.g., using a coarse spray, not conducting control activities near water on windy days). Areas will be checked the following summer to determine the need for retreatment with the same prescription.

2.2.5 Open areas complex

Most open fields and roadsides around the training site are infested with some combination of sericea lespedeza, Johnson grass, and Canada thistle. Control of these species will be undertaken in combination with an effort to restore native grasses where feasible on the training site. Small arms ranges and lawns are typically not appropriate locations for native warm season grasses, due to their tall growth form. Such areas will be maintained with the existing mixtures of fescue, bermudagrass, crabgrass, and similar species. Canada thistle will be spot treated with glyphosate or Garlon when found in these areas.

Less manicured open areas (e.g., the open fields surrounding the small arms range and the M203 range, both in TA6) may be treated for invasive pest plants in preparation for reseeding native warm season grasses. A mixture of glyphosate and imazapic applied in the spring, followed by prescribed burning should control the fescue sufficiently so that native warm season grasses may be seeded and successfully established in these fields.

2.3 Environmental Precautions

VTS-S is bisected by the connected waters of Stewart Creek and J. Percy Priest Lake, the latter of which serves as a municipal drinking water source for numerous communities in the area. Protecting stream habitat from both chemical pollutants and sedimentation is of utmost importance.

- There will be no herbicide applications to water unless the chemical is labeled for aquatic use
- Within 25 feet of water, only stem treatments will be used to minimize risk of drift
- Foliar treatments will be avoided in any situation where the spray would be carried toward water
- At all times, care will be taken to minimize pesticide drift to desirable vegetation
- Where possible, dead vegetation will be left standing on the creek banks
- There will be no stump removal on creek banks
- Where creek bank vegetation is composed of more than 50% invasive species, revegetation and bank stabilization will be conducted immediately following IPP control

All label requirements will be followed, as will state and DoD pesticide regulations. Only state or DoD certified applicators will apply herbicides for IPP control. Non-certified personnel may help with non-chemical aspects of control, but will be briefed on pesticide safety prior to initiating work.

Due to the presence of Air Force Base-era landfills on Training Area 3, this parcel is designated as a restricted use area and is off limits to training and all other TNARNG activities. For this reason, Training Area 3 was omitted from the Invasive Plant Species Survey conducted in 2005, from which much of the baseline data for this plan was derived, as well as from the most recent Vegetation Community Survey (AMEC 2007). Therefore, little data is available regarding the extent of invasive pest plants in this training area. While pest plant issues on TA3 are most likely the same or very similar to those in all other regions of the VTS-S, control efforts will not be initiated until the status of this area has been revised by the U.S. Army Corps of Engineers. Integrated Natural Resources Management Plan

A3-8

VTS-Smyrna

2.4 Personal Protective Equipment (PPE)

Personnel who handle and/or apply pesticides are required to wear personal protective equipment and clothing designated on the herbicide label IAW the Federal Insecticide, Fungicide, and Rodenticide Act (40 CFR 162), Occupational Safety and Health Standards (29 CFR 1910), and DOD Directive 4150.7. Such protective devices include masks, respirators, gloves, goggles, and protective clothing necessary for the pest management operations being conducted and the pesticides used.

2.5 Treatment Methods

Cut stump

The cut stump method is a method used for trees and woody shrubs greater than 5" dbh. The tree is cut down, leaving a stump 2 to 6 inches high (excessive stump height can limit the effectiveness of this method). The appropriate herbicide solution is applied to the outer 20% of the freshly cut stump within a few minutes, if possible. (After 2 hours, a basal bark treatment with penetrant will have to be applied.) Apply the appropriate herbicide solution to the outer 20% of the stump's cut surface. All stems coming from the base or roots of the plant should be cut and treated at the same time.

The cut stump method is most effective when the plant is actively growing but not during the first flush of spring growth. Therefore, cut stump treatments may be initiated in late April to early May and continue through the summer. Cut stump can also be applied during the dormant season.

Stem injection

Stem injection is another method for use on large trees and shrubs. Incision cuts are made downward into the stem, and herbicide is applied into the cut. With hard to control species, the cuts should completely frill the stem. There is less physical effort required for this method as opposed to completely cutting down the tree, but it leaves a dead snag standing, which may be beneficial or not depending on the situation.

Like cut stump, stem injection is most effective in late winter or throughout the summer. It should not be utilized during the heavy spring sap flow.

Basal bark spray

The basal bark method is a recommended method for controlling young trees with smooth bark (generally individuals under 5" dbh). A 6 to 12 inch band of herbicide is applied around the circumference of the tree trunk approximately one foot above ground level. The width of the sprayed band depends on the size of the tree and the species' susceptibility to the herbicide. Ester formulations are most effective due to their ability to readily pass through tree bark. Esters are volatile and care must be taken to follow the label – avoid ester formulations on hot days because vapor drift can injure nontarget plants. A chemical penetrant should be included in the herbicide mixture.

Basal bark applications are usually made in late winter and early spring, when leaves do not interfere with trunk access. This method is effective during the summer, but much more difficult.

Foliar spray

The foliar spray method can be used for all target species not in close proximity to environmentally sensitive areas. This method is most effective in areas where there is a low density of desirable vegetation. Care must be taken to use appropriate spray equipment with sufficient droplet size to minimize drift to nontarget plants. Handheld sprayers can only treat plants up to about 6' in height. Leaves should be wet thoroughly but not to the

point that herbicide runs off and impacts non-target species. Air temperature should be above 65 F to ensure absorption of herbicides.

Foliar sprays should not be used on windy days. Care must be taken to minimize threat to surrounding nontarget vegetation and other sensitive sites (riparian areas).

The foliar spray method only works when the plant has full or near full leaf cover and is most effective from mid-summer to late fall, depending on the target species' life cycle. Evergreen or semi-evergreen species like privet and honeysuckle can be treated in the late fall to winter, as well, as long as they retain a significant portion of their leaf cover.

2.6 Herbicides

Table A3.2 reflects the recommended herbicide and standard concentration to use per plant species and the primary method of control. These recommendations must be corroborated with the concentrations approved on each product label. **The label is the law.**

Table A3.2: Herbicide concentrations for use on VTS-S invasive pest plants.

Species	Season	Method	Chemical	Concentration	Additive
Canada thistle	July	Foliar/Mowing	Glyphosate	2%	Surfactant
Japanese	Late fall	Foliar	Garlon 3A	5%	Surfactant
honeysuckle					
Japanese grass	June & July	Foliar	Glyphosate	2%	Surfactant
	June & July	Foliar	Sethoxydim	Label	
Mimosa	Fall/winter	Cut stump	Garlon 3A	Label	
	Fall/winter	Basal bark	Garlon 4	20%	Basal oil + penetrant
	Summer	Sprout – Foliar	Garlon 4	2%	Surfactant
Multiflora rose	Summer	Sprout-Foliar	Garlon 3A	Label	
	Summer/Fall	Basal bark	Garlon 4	20%	Basal oil + penetrant
Olives	Summer	Foliar	Arsenal AC	1%	Surfactant
	Mid	Basal bark	Garlon 4	20%	Basal oil + penetrant
	winter/summer				
	Fall/winter	Cut stump	Glyphosate	20%	Surfactant
Princess tree	Fall/winter	Cut stump	Glyphosate	Label	
	Fall/winter	Basal bark	Garlon 4	20%	Basal oil + penetrant
	Summer	Sprout – Foliar	Garlon 4	2%	Surfactant
Privet	Fall/winter	Cut stump	Arsenal AC	10%	Surfactant
	Fall/winter	Basal bark	Garlon 4	20%	Basal oil + penetrant
	Summer	Sprout – Foliar	Arsenal AC	1%	Surfactant
Tree-of-heaven	Fall/winter	Cut stump	Garlon 3A	Label	
	Fall/winter	Basal bark	Garlon 4	20%	Basal oil + penetrant
	Summer	Sprout – Foliar	Garlon 4	2%	Surfactant
White poplar	Summer	Foliar	Glyphosate	2%	Surfactant
• •	Fall/winter	Cut stump	Garlon 3A	Label	
	Fall/winter	Basal bark	Garlon 4	Label	
Winter creeper	August	Hand cut	N/A	N/A	N/A
•	Winter	Foliar	Garlon 4	2%	Surfactant

3.0 DETAILED PLANT SPECIES LIST AND PRESCRIPTION

Ailanthus altissima (tree of heaven)

Description: Tree of heaven is a rapidly growing small tree but can reach up to 80 feet in height and 6 feet in diameter. It has pinnately compound leaves that are 1-4 feet in length with 10-41

leaflets. Tree of heaven resembles the sumacs and hickories, but is easily recognized by the glandular, notched base on each leaflet. It is extremely tolerant of poor soil conditions and has been known to grow even in cement cracks. It cannot grow in heavily shaded conditions but thrives in disturbed forests or edges. Dense clonal thickets displace native species and can rapidly take over fields and meadows.

- Extent of the Infestation: Population rapidly increasing at VTS-S. Occurs frequently along roadsides and forest edges in TA-6, with small populations observed in TA-2 along the edge near the eastern boundary fence and scattered populations in TAs 4 and 5.
- Specific Control Prescription: Small trees may be effectively controlled by hand pulling. Pulling may be done any season. Moist soil facilitates pulling.



During growing season, re-inspect pulled sites in 30 days for regrowth from unpulled roots. Larger trees should be cut at the stump during the growing season. Treat the cut stump

immediately with Garlon 3A applying a 2% solution of herbicide and water to the cut stump, making sure to cover the outer 20% of the stump. As a follow-up when and if stump sprouting occurs, apply Garlon 4 in a 2% solution of herbicide and water plus a 0.5% non-ionic surfactant to thoroughly wet all leaves. Use a low pressure and coarse spray pattern to reduce spray drift damage to non-target species.

Present in		
Training Areas		
2	4	
5		

Albizia julibrissin (mimosa)

• <u>Description:</u> Mimosa is a small tree that is 10 to 50 feet in height, often having multiple trunks. It

has delicate looking bi-pinnately compound leaves that resemble ferns. Mimosa has very showy, pink flowers that are fragrant, giving way to small, flat bean-pod like fruits. Mimosa invades any type of disturbed habitat. It is commonly found in old fields, stream banks, and roadsides. Once established, mimosa is difficult to control due to the long-lived seeds and its ability to resprout vigorously.

- Extent of the Infestation: Mimosa occurs sparsely along riparian zone of Stewart Creek and along edges and roads in TAs 1, 2, 4, and 6.
- Specific Control Prescription: Small trees may be effectively controlled by hand pulling any time of year. Areas where pulling has been done should be re-inspected during the growing season after 30 days to look for sprouts.



Larger trees should be cut at the stump. Treat the cut stump immediately with Garlon 3A

applying a 25% solution of herbicide and water to the cut stump making sure to cover the outer 20% of the stump.

As a follow-up when and if stump sprouting occurs, apply Garlon 4 in a 2% solution of herbicide and water plus a surfactant to thoroughly wet all leaves. Use a low pressure and coarse spray pattern to reduce spray drift damage to non-target species.

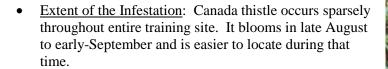
Present in	
Training Areas	
1	2
4	6



Cirsium arvense (Canada thistle)

• <u>Description:</u> Canada thistle is a tall, erect, spiny herbaceous plant that grows to 4 feet tall. It has

an extensive creeping rootstock. The leaves are lance-shaped, irregularly lobed with very prickly margins. The stems are ridged and hairy. The flowers are purple to white and can be up to .5 inch in diameter. The small seeds, called achenes, are 1 to 1.5 inches long and have a feathery structure attached to the base, which lets them float through the air. Canada thistle can invade a variety of open habitats including prairies, savannas, fields, pastures, wet meadows, and open forests. It forms dense stands, which can shade out and displace native vegetation. Once established it spreads rapidly and is difficult to remove.



 Specific Control Prescription: Canada thistle control can be achieved through hand cutting, mowing, and controlled burning, and chemical means, depending on

the level of infestation and the type of area being managed. Due to its perennial nature, entire plants must be killed in order to prevent regrowth from rootstock. Hand cutting of individual plants or mowing of larger infestations should be conducted prior to seed set and must be repeated until the starch reserves in the roots are exhausted. Because early season burning of Canada thistle can stimulate its growth and flowering, controlled burns should be carried out late in the growing season for best effect.

In natural areas where Canada thistle is interspersed with desirable native plants, targeted application of glyphosate may be effective. For extensive infestations in disturbed areas with little desirable vegetation, broad application of this type herbicide may be the most effective method. Repeated applications are usually necessary due to the long life of seeds stored in the soil.

Present in	
Training Areas	
1	2
3	4
5 6	
Cantonment	



Dipsacus fullonum (Fuller's Teasel)

• <u>Description:</u> Fuller's Teasel grows as a basal rosette of leaves for a minimum of one year, then sends up a flowering stalk and dies after flowering. During the rosette stage, leaves are oval or oblong.

Leaves may be "hairy" in older rosettes. Common teasel blooms from June through October. Flowering plants have large, oblong, opposite, sessile leaves that form cups (the cups may hold water) and are prickly. Stems also are prickly. Teasel's unique flower head makes the plant easy to identify when blooming. Flowers are small and packed into dense, oval-shaped heads at the tip of the flowering stems and usually have purple flowers. Flowering stems may reach six to seven feet in height. A single teasel plant can produce more than 2,000 seeds. Teasel grows in open

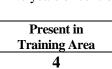


sunny habitats. It sometimes occurs in high quality prairies, savannas, seeps and sedge meadows, though roadsides, dumps and heavily disturbed areas are its most common habitats.

• Extent of the Infestation: One isolated population of teasel occurs to the west of the entrance gate to TA-4.

• Specific Control Prescription: For small populations such as this one, mechanical methods work quite well. Young rosettes can be dug up using a dandelion digger. Just as in digging up dandelions, as much of the teasel root needs to be dug up as possible. Once the rosettes get large, it is difficult to dig the roots up without damaging the area around the plant. Very small seedlings can be pulled up by hand when the soil is moist.

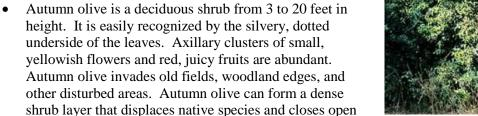
Flowering plants can be cut before seed set slightly below ground level. Bag and dispose of burn all seed heads. Cutting off the flowering stalks just at flowering time will usually prevent resprouting from the root crown. Cutting flowering stalks prior to flowering should be avoided since the plants will resprout and flower again. A later inspection should be performed to catch any root crowns that do resprout. It may take three to five years of control efforts to exhaust the seed stock.



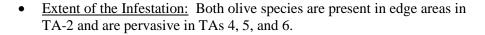
Elaeagnus pungens and Elaeagnus umbellata (silver thorn olive and autumn olive)

Description: Silver thorn olive is a dense evergreen shrub that has invaded natural areas

throughout the southeastern United States. The shrub is often multi-stemmed. Short, sharp shoots give it a thorny appearance. The alternate leaves are oval to elliptical in shape with irregular wavy margins and silvery surfaces. The axillary clusters of small, white to brown flowers give way to small, red fruit that are dotted with small brown scales. Closely resembles autumn olive. A high shade tolerance allows thorny olive to invade both in open areas as well as under forest canopies. The seeds are dispersed by animals, giving this plant the potential for rapid spread.



areas. This species has been widely planted for wildlife habitat, mine reclamation, and shelterbelts since its introduction to America in 1830.



Specific Control Prescription: Small plants may be may be effectively controlled by hand pulling any season. Seedlings are best pulled after a rain when the soil is loose. The entire root must be removed since broken fragments may re-sprout. These species are likely to require mechanical

assistance in pulling with tools once they are larger than approximately .25 inches at the root

collar.

Larger or un-pullable plants require cutting at ground level with saws. Cutting is most effective when trees have begun to flower to prevent seed production. Cutting is an initial control measure, and success will require either an herbicidal control or repeated cutting of resprouting. Cutting during winter and follow-up spraying of resulting tender sprouts in spring and mid-summer is likely to provide effective control.

Treat the cut stump immediately with glyphosate applying a 20% solution of herbicide and water

Present in Training Areas	
2	g Areas 4
5	6

to the cut stump making sure to cover the outer 20% of the stump. As a follow-up when and if stump sprouting occurs, apply Arsenal AC in a 1% solution of herbicide and water plus a 0.5% non-ionic surfactant to thoroughly wet all leaves. Dispose of all plant parts in bags or by burning.

Euonymus fortunei (winter creeper)

• <u>Description:</u> Winter creeper, also known as climbing euonymus, is an evergreen, clinging vine. It can form a dense groundcover or shrub to 3 feet in height, or climb 40-70 foot high vertical surfaces with

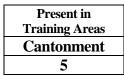
the aid of aerial roots. Dark green, shiny, egg-shaped leaves, from 1 - 2 1/2 inches long, with toothed margins and silvery veins, occur in pairs along the stems. Stems are narrow, minutely warty, and have abundant rootlets or trailing roots. Clusters of inconspicuous green-white flowers are produced on a long stalk from June to July and are followed in the autumn by pinkish to red capsules that split open to expose seeds adorned with a fleshy orange seed coat, or aril.



• Extent of the Infestation: There are populations of this species in the cantonment: two concentrated occurrences serving as ground cover at the bases of landscape trees in the cantonment and occasional infestations are present within the vegetative buffer maintained along Stewart Creek and J. Percy Priest Lake. Occasional populations of winter creeper may also be found in TA 5 and, in some cases, may actually be large enough to pose a threat to timber species.

• Specific Control Prescription: For small populations, individual vines should be pulled up by the roots

and removed from the area. Follow-up during the winter with an application of 2% Garlon 4. A squirt bottle may be used for spot treatment or individual stumps can be painted by hand using a sponge applicator. Treatment should be in late winter when most native vegetation is dormant and prior to the emergence of spring wildflowers.





Lespedeza cuneata (sericea lespedeza)

• <u>Description</u>: Sericea lespedeza is an upright semi-woody forb, 3 to 6 feet in height with one to many slender stems. It has thin, alternate, abundant, three-parted leaves. Flowers are small and

whitish-yellow. It is an extremely aggressive invader of open areas, out competing native vegetation. Once it is established is very difficult to remove due to the seed bank, which can remain viable for decades. Native to Asia and introduced into the Unites States in the late 1800s, sericea lespedeza has been widely planted for wildlife habitat, erosion control, and mine reclamation.

Extent of the Infestation: This lespedeza is ubiquitous at VTS-S in open and grassy areas with full sun. Upon close inspection of closely mowed turf areas, it serves as an important component of the mowed "grassy" areas. It is likely that it may have been planted for its erosion control and wildlife habitat benefits. This species is currently recommended by the Tennessee Wildlife Resources Agency under certain conditions for those uses.



• <u>Specific Control Prescription:</u> The best control of lespedeza combines both mechanical and chemical treatments. Hand pulling is impractical due to its extensive perennial root system, but mowing plants at the flower bud stage for two to three consecutive years can significantly reduce

the vigor of stands as well as control further spread. Mowing followed by an herbicide treatment is likely the most effective option for the successful control.

The herbicides triclopyr, clopyralid, and glyphosate are known to control this lespedeza. Herbicide should be applied in early to midsummer, during the flower bud stage. A 2% triclopyr solution or a 0.5% clopyralid solution is effective at control during the vegetative stage prior to branching or during flowering. Note that lespedeza and Johnson grass were observed to be growing together and any treatment of one will harm or benefit the other, so plan accordingly.

Present in	
Training Areas	
1	2
3	4
5	6
Cantonment	



Ligustrum sinense &/or Ligustrum vulgare (privet)

• <u>Description:</u> Privet is a thick, semi-evergreen shrub to 30 feet in height. Trunks usually occur as multiple stems with many long, leafy branches attached at near right angles. Leaves are opposite,

oval and .5 to 1.5 inches long. White flowers are very abundant and occur at the end of branches in clusters. Fruits ripen to a dark purple to black color and persist into winter. Although several species occur they are hard to distinguish. It commonly forms dense thickets in fields or in the understory of forests. It shades and outcompetes many native species and, once established, is very difficult to remove.



- Extent of the Infestation: Privet is found pervasively throughout the entire training site. It occurs in all settings with better growth and larger plants found where sunlight is more available.
- Specific Control Prescription: Privet is mostly evergreen in Tennessee and thus can be identified and treated at any time during the year. Small plants may be may be effectively controlled by hand pulling. Plants should be pulled as soon as they are large enough to grasp, but prior to seed production. Seedlings are best pulled after a rain when the soil is loose. The entire root must be removed since broken fragments may re-sprout. Smaller privets are usually easy to pull; larger individuals are likely to require mechanical assistance in pulling.

Mowing or other mechanical reduction of plant mass is effective for providing safer spraying access but is not an effective control by itself. Foliar Spraying can be effective for large thickets of privet where risk to non-target species is minimal. Timing applications for late fall or early spring when many native species are dormant will help minimize damage to non-target species. Generally foliar herbicides offer better control in warmer weather, as plants are growing faster, but privet keeps its leaves which can make it easier to locate when most other plants do not have leaves. To spray, apply a 2% solution of Garlon 4 to thoroughly wet all leaves. Use a low pressure and coarse spray pattern to reduce spray-drift damage to non-target species.



Larger or unpullable plants require cutting at ground level with saws. Cutting is most effective when plants have begun to flower to prevent seed production. Cutting is an initial control measure, and success will require either an herbicidal control or repeated cutting of re-sprouting.

Present in	
Training Areas	
1	2
3	4
5	6
Cantonment	

Treat the cut stump immediately with Arsenal AC applying a 10% solution of herbicide and water to the cut stump making sure to cover the outer 20% of the stump. As a follow-up when and if stump sprouting occurs, apply Garlon 4 in a 2% solution of herbicide and water plus a 0.5% non-ionic surfactant to thoroughly wet all leaves. Use a low pressure and coarse spray pattern to reduce spray drift damage to non-target species.

Lonicera japonica (Japanese honeysuckle)

• <u>Description:</u> Japanese honeysuckle is a perennial vine that climbs by twisting its stems around vertical structures, including limbs and trunks of shrubs and small trees. Leaves are oblong to oval, sometimes lobed, have short stalks, and occur in pairs along the stem. In Tennessee,

Japanese honeysuckle leaves often remain attached through the winter. Flowers are tubular, with five fused petals, white to pink, turning yellow with age, very fragrant, and occur in pairs along the stem at leaf junctures. Stems and leaves are sometimes covered with fine, soft hairs. Japanese honeysuckle blooms from late April through July and sometimes into October. Small black fruits are produced in autumn, each containing 2-3 oval to oblong, dark brown seeds about 1/4 inch across.



- Extent of the Infestation: Japanese honeysuckle occurs throughout the training site. It is present across all light regimes and is more dominant in edges where more sunlight is available.
- <u>Specific Control Prescription:</u> Mowing and fire are effective at reducing the aboveground mass of plant material, but require herbicide follow-up for effective control of honeysuckle.

Foliar spraying with triclopyr herbicides is very effective for controlling Japanese honeysuckle. Timing applications for late fall or early spring when many native species are dormant will help minimize damage to nontarget species. Generally foliar herbicides offer better control in warmer weather, as plants are growing faster, but honeysuckle keeps its leaves which can make it easier to locate when most other plants don not have leaves. To spray, apply a 5% solution of Garlon 4 plus a 0.5% nonionic surfactant to thoroughly wet all leaves.

Larger or unpullable plants require cutting at ground level with saws. Cutting is most effective when plants have begun to flower to prevent seed production. Re-sprouting



is common after treatment. Cutting is an initial control measure, and success will require either an herbicidal control or repeated cutting of re-sprouting.

Treat the cut stump immediately with Garlon 3A applying a 20% solution of herbicide and water to the cut stump making sure to cover the outer 20% of the stump. As a follow-up when and if

Present in	
Training Areas	
1	2
3	4
5	6
Cantonment	

stump sprouting occurs, apply Garlon 4 in a 5% solution to thoroughly wet all leaves. Use a low pressure and coarse spray pattern to reduce spray drift damage to non-target species.

Microstegium vimineum (Japanese grass, Nepalese brown top)

• <u>Description:</u> Japanese grass, also known as Nepalese brown top and other names is an annual

plant. It has a sprawling habit and grows slowly through the summer months, ultimately reaching heights of 2 to 3 1/2 ft. (6-10 dm.). The leaves are pale green, lance-shaped, asymmetrical, 1-3 in. (3-8 cm.) long, and have a distinctive shiny midrib. Slender stalks of tiny flowers are produced in late summer (August - September). The fruits or achenes mature soon after flowering and the plant dies back completely by late fall. It forms a dense carpet that chokes out other species and maintains an abundant seedbank.



 Extent of the Infestation: Microstegium dominates shaded road edges and wooded understories in all training areas. It occurs ubiquitously in shaded, moist soils, but is not

present in areas near the lake that are subject to inundation. It will grow well in full sun, but appears to have difficulty competing with other invasives under those conditions.

• <u>Specific Control Prescription</u>: Mow plants as close to the ground as possible using a weedeater or similar grass-cutting tool. Treatments should be made when plants are in flower and before seeds are produced. Treatments made earlier may result in plants producing new seed heads in the axils of lower leaves.

Herbicide treatments should be made late in the growing season but before the plants set seed. Treatments made earlier in the growing season may allow a second cohort of plants to produce seeds. Apply a 2% solution of glyphosate to thoroughly wet all foliage. Do not spray to the point of runoff. Ambient air temperature should be above 65°F to ensure translocation of the herbicide to the roots. Do not apply if rainfall is expected within two hours following application. Additional treatments are likely to be necessary to exhaust the supply of seed in the soil.

An alternative chemical treatment is to use grass selective sethoxydim or clethodim. Apply a 1.5% solution of sethoxydim and water plus 1% non-phytotoxic vegetable-based oil to all foliage on a spray-to-wet basis. Do not spray to the point of runoff. Ambient air temperature should be above 65°F. Do not apply if rainfall is expected within one hour following application.

Present in	
Training Areas	
1	2
3	4
5	6
Cantonment	

Populus alba (white poplar)

• <u>Description</u>: White poplar is a tree that, at maturity, may reach 70 feet or more in height and 2 feet in diameter. The smooth, greenish-white bark becomes dark and rough with age. Young green or brown twigs are coated with dense, woolly hair, especially near the tip. A cross-section of the stem reveals five-pointed, star-shaped pith. The 2 to 5-inch long leaves are oval to maple-leaf in shape with 3-5 broad teeth or lobes, and are dark green above and covered with dense white hair below. Male and female flowers

are borne in catkins on separate trees and appear in March and April. The small seeds are adorned with cottony fluff that is easily blown by

the wind in late spring.

- Extent of the Infestation: An isolated population is present adjacent to the large gravel parking area on the south end of TA-2.
- Specific Control Prescription: White poplar can be controlled using a variety of physical and chemical controls. Removal of seedlings and young plants by hand will help prevent further spread or establishment. Plants should be pulled as soon as they are large enough to grasp. The entire root system of these pulled plants, or as much of it as possible, should be removed to prevent resprout from fragments. Hand removal of plants is best achieved after a rain, when the soil is loose.



Trees of any size may be felled by cutting at ground level with power or manual saws. Because resprouts are common after cutting, this process may need to be repeated many times until the reserves of the tree are exhausted. Girdling, which kills the tree by severing tissues that conduct water and sugars, also may be effective for large trees, especially if accompanied by application of a systemic herbicide to the cut area. A hatchet or saw is used to make a cut through the bark encircling the base of the tree, approximately six inches above the ground and deep into the bark. Girdling will kill the parent tree but may require follow-up cutting or treatment of sprouts with an herbicide.

Chemical control of white poplar seedlings and small trees has been achieved by applying a 2% solution of glyphosate to the foliage until the leaves are thoroughly wet. Use of low pressure and a coarse spray with large droplet size will reduce spray drift and damage to non-target plants.

The cut stump herbicidal method should be considered when treating individual trees or where the presence of desirable species precludes the

use of foliar herbicides. Stump treatments can be made at any time of year as long as the ground is not frozen. After cutting the tree near ground level, a 25% solution of Garlon 3A is applied to the stump by spray bottle or brush, making sure to cover the outer 20% of the stump. Basal bark herbicidal treatment is also effective throughout the year, as long as the ground is not frozen, and does not require cutting of the tree. A mixture of 25% Garlon 4 and 75% horticultural oil is applied to the bark

Present in
Training Area
Cantonment

in a wide band around the base of the tree to a height of 12-15 inches from the ground. Spray until run-off is just noticeable at the ground line, but not running off-site.

Rosa multiflora (multiflora rose)

• <u>Description:</u> Multiflora rose is a thorny, perennial shrub with arching stems (canes), and leaves divided into five to eleven sharply toothed leaflets. The base of each leaf stalk bears a pair of fringed bracts. Beginning in May or June, clusters of showy, fragrant, white to pink flowers

appear, each about an inch across. Small bright red fruits, or rose hips, develop during the summer, becoming leathery, and remain on the plant through the winter.

- Extent of the Infestation: Multiflora rose occurs in all training areas but is not widespread or dominant like privet. Where it occurs, this plant thrives under sunny conditions.
- Specific Control Prescription: Mowing/Cutting is appropriate for small initial populations or environmentally sensitive areas where herbicides cannot be used. Repeated mowing or cutting will control the spread of multiflora rose but will not eradicate it. Stems should be cut at least once per growing season as close to ground level as possible. Hand cutting of established clumps is difficult and time consuming due to the long arching stems and prolific thorns.



Three methods using herbicides are practical for different plant situations. The foliar spray method should be considered for large thickets of multi-flora rose where risk to non-target species is minimal. Air temperature should be above 65°F to ensure absorption of herbicides. Apply Garlon 3A in concentration recommended on product label. Use a low pressure and coarse spray pattern to reduce spray drift damage to non-target species.

The cut stump method should be considered when treating individual bushes or where the presence of desirable species precludes foliar application. This treatment remains effective at low temperatures as long as the ground is not frozen. Horizontally cut multiflora rose stems at or near ground level. Immediately apply a 20% solution of Garlon 4 to the cut stump making sure to cover the entire surface.

The basal bark method is effective throughout the year as long as the ground is not frozen. Apply a mixture of 20% Garlon 4 and 75%

	Present in	
	Training Areas	
	1	2
	3	4
	5	6
ſ	Cantonment	

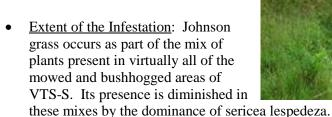
horticultural oil to the basal parts of the shrub to a height of 30-38 cm (12-15 in) from the ground.

Thorough wetting is necessary for good control; spray until run-off is noticeable at the ground line.

Sorghum halepense (Johnson grass)

• <u>Description:</u> Johnson grass grows as tall as six feet and is a rhizomatous perennial grass that invades open areas throughout the United States. The two-foot long, lanceolate leaves are arranged alternately along a stout, hairless, somewhat upward branching stem. Flowers occur in a

loose, spreading, purplish panicle. Johnson grass is adapted to a wide variety of habitats including open forests, old fields, ditches, and wetlands. It spreads aggressively and can form dense colonies, displacing native vegetation and restricting tree seedling establishment.





• Specific Control Prescription: Johnson grass reproduces through rhizomes and seeds. It cannot be controlled simply by mowing or cutting. It is recommended that mowing followed by herbicide treatment, several times during the growing season for several seasons. Repeated applications of 1% glyphosate, taking care to thoroughly wet all leaves, will be necessary to control Johnson grass.

Present in	
Training Areas	
1	2
3	4
5	6
Cantonment	

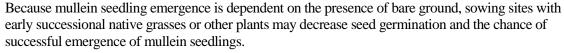


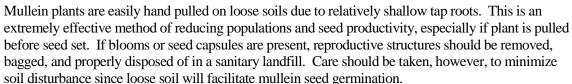
Verbascum thapsus (Wooly mullein)

• <u>Description:</u> Wooly or common mullein is a biennial most commonly found in sites that have

experienced disturbance. First year mullein plants are low-growing rosettes of bluish gray-green, felt-like leaves that range from 4-12 inches in length and 1-5 inches in width. Mature flowering plants are produced the second year, and grow to 5 to 10 feet in height, including the conspicuous flowering stalk. The five-petaled yellow flowers are arranged in a leafy spike and bloom a few at a time from June-August. Leaves alternate along the flowering stalks and are much larger toward the base of the plant. The tiny seeds are pitted and rough with wavy ridges and deep grooves and can germinate after lying dormant in the soil for several decades.

- Extent of the Infestation: A population of woolly mullein was observed along the road edges in TA-6 north of the firing range during the July, 2005 data collection. These plants had been bushhogged and were not found during a late-August 2005 visit to VTS-S.
- <u>Specific Control Prescription:</u> Common mullein can be very difficult to eradicate. There are a variety of management methods available, depending on the particular situation.





For situations where hand-pulling of plants is not practical or safe, for example, on very steep slopes where hand pulling is dangerous or would cause significant soil disturbance, herbicidal control is an effective option. Apply a 2% solution of glyphosate, using a tank or backpack sprayer to thoroughly cover all leaves. Do not apply so heavily that the herbicide drips off the leaf surface.

