Texte



Risk assessment for the Fildes Peninsula and Ardley Island, and development of management plans for their designation as Specially Protected or Specially Managed Areas

Umwelt Bundes Amt

ENVIRONMENTAL RESEARCH OF THE FEDERAL MINISTRY OF THE ENVIRONMENT, NATURE CONSERVATION AND NUCLEAR SAFETY

Research Report 203 13 124 UBA-FB 001155e



Risk assessment for the Fildes Peninsula and Ardley Island, and development of management plans for their designation as Specially Protected or Specially Managed Areas

by

Dr. Hans-Ulrich Peter Dipl.-Biol. Christina Buesser Dipl.-Geogr. Osama Mustafa Dr. Simone Pfeiffer

Polar and Bird Ecology Group Institute of Ecology, Friedrich Schiller University Jena

On behalf of the Federal Environment Agency

This Publication is also available as Download under http://www.umweltbundesamt.de

The contents of this publication do not necessarily reflect the official opinions.

Publisher:Federal Environment Agency (Umweltbundesamt)
P.O.B. 14 06
06813 Dessau-Roβlau
Tel.: +49-340-2103-0
Telefax: +49-340-2103 2285
Internet: http://www.umweltbundesamt.deEdited by:Section I 3.5
Fritz Hertel
Dessau-Roβlau, May 2008

Report Cover Sheet

1. Report No.	2.		3.
UBA-FB			
4. Report Title Risk assessment for the Fildes Peninsu plans for their designation as specially p			of management
5. Author(s), Family Name(s), First N	ame(s)	8. Report Date	
Dr. Peter, Hans-Ulrich, DiplBiol. Bues		December 2007	
DiplGeogr. Mustafa, Osama, Dr. Pfeif			
		9. Publication Da	ate
6. Performing Organisation (Name, A	\ddress)		
Institute of Ecology		10. UFOPLAN - I	No.
Friedrich Schiller University Jena		203 13 124	
Dornburger Strasse 159		11. No. of Pages	
D-07743 Jena		344 pp. + 147 pp.	
		12. No. of Refere	
		310 + 23 in apper	
		13. No. of Tables	
7. Sponsoring Agency (Name, Addre	ss)	37 + 11 in append	
Umweltbundesamt		14. No. of Figure	
P.O. Box 14 06		211 + 38 in apper	ndices
D-06813 Dessau-Roßlau			
15. Supplementary Notes			
 16. Abstract Fildes Peninsula, as the logistical ce Antarctica) has an airport and a high different interests overlap in the region places of geological and historical value. The aim of this study was to create a and environmental problems in the Fild included land use, infrastructure, con (including organic waste and oil contar spatial distribution of land, air and sea and fauna, and interviews of the staff and their views on environmental educa. There then follows a risk analysis of the Region. This focuses on the divergent is protection, science, logistics and tourist suggestions are made for reducing con designation as an Antarctic Specially M plan is put forward (as a framework for CEP). As an alternative a Maxwell Bay needed in that case. 17. Keywords Antarctica, Ardley Island, ASMA, behave Fildes Peninsula, indicators, human action and the staff. 	density of resear science, conserva e, station operation scientific basis for les Region using bi struction, the distr nination), gaseous traffic. Also includ at all stations in the ation and protection e dangers facing all nterests of nature of m. Based on currer flict. The best solut lanaged Area (ASM discussion in the Ir ASMA is considered	ch stations and fi ition of flora and fa s, transport logistic the quantification otic and other data ibution and mana emissions, noise, ed were fossil occ e region as to thein measures. that is of value in conservation and e at management pra- ion for co-ordination (A), for which a dra- nternational Workin ed, though further r	eld huts. Various auna, protection of cs and tourism. of human activity a. Aspects studied agement of waste and temporal and currence, the flora ir leisure activities the Fildes environmental actices, additional on would be aft management ng Group of the research is
management plan, monitoring, penguin 18. Price 19.	is, science seadifus	s, seals, tourism	
13.		20.	

II. Contents

I.	Report cover sheet	ii
II.	Contents	iii
III.	List of abbreviations	viii
IV.	Place names used	X
V.	List of figures	xvii
VI.	List of tables	XXV
1.	Introduction	1
1.1.	Background to the proposal	1
1.2.	Aims and content of the proposal	2
1.3.	Previous research in the region	3
1.4.	International and national collaboration	4
2.	Study area	6
2.1.	Location of the study area	6
2.2.	Relief	8
2.3.	Geology	9
2.3.1.	Geological overview of King George Island and Fildes Peninsula	9
2.3.2.	Fossil find locations on the Fildes Peninsula	12
2.4.	Geomorphology	13
2.4.1.	Glacier	13
2.4.2.	Permafrost	14
2.4.3.	Freezing and thawing dynamics	15
2.4.3.1.	Cryoturbation	15
2.4.3.2.	Solifluction	16
2.4.4.	Weathering	17
2.4.4.1.	Physical weathering	17
2.4.4.2.	Chemical weathering	19
2.4.4.3.	Biogenic weathering	19
2.4.5.	Coasts	19
2.4.6.	Valley forms	21
2.5.	Climate	22
2.5.1.	Climate of the Fildes Region	22
2.5.2.	Meteorological conditions during the project field work	23
2.6.	Water bodies	24
2.6.1.	Lakes	24
2.6.2.	Running water	26
3.	Materials and methodology	27
3.1.	Environmental situation – terrestrial	27
3.1.1.	History of the research stations	27
3.1.2.	Waste distribution and management	27
3.1.3.	Discharge of organic material	28
3.1.4.	Fuel storage	29
3.1.5.	Oil pollution	29
3.1.6.	Gaseous emissions from diesel generators	29
3.1.7.	Gaseous emissions from vehicles	29
3.1.8.	Noise sources	30
3.1.9.	Land consumption by research stations	30
3.1.10.	Field hut use	30

3.1.12.Use of road network3.1.13.3.1.13.Tracks other than the official road network3.1.14.3.1.14.Winter use3.1.15.3.1.15.Air traffic3.1.16.3.1.16.Ship and boat traffic3.1.17.3.1.17.Construction of the Russian church3.1.17.	30 31 31 32 32 34 36 36 36 36 36 37 37 37
3.1.13.Tracks other than the official road network3.1.14.Winter use3.1.15.Air traffic3.1.16.Ship and boat traffic3.1.17.Construction of the Russian church	31 32 32 34 36 36 36 36 37 37
3.1.14.Winter use3.1.15.Air traffic3.1.16.Ship and boat traffic3.1.17.Construction of the Russian church	32 32 34 36 36 36 36 37 37
3.1.15.Air traffic3.1.16.Ship and boat traffic3.1.17.Construction of the Russian church	32 34 36 36 36 36 37 37
3.1.16.Ship and boat traffic3.1.17.Construction of the Russian church	34 36 36 36 36 37 37
3.1.17. Construction of the Russian church	36 36 36 36 37 37
	36 36 36 37 37
	36 36 37 37
	36 37 37
	37 37
8	37
	37
	38
	38
	38
	41
The second secon	43
	47
	47
	48
1 2	49
<u> </u>	5 0
	51
	51
	51
	52
6	56
	56
	60
	64
	67
6 6	72
	75
	75
	78
	80
	81
	81
	85
	89
	00
	04
	06
	09
	12
	12
	17

4 2 1 6 2	published statistics	110
4.2.16.3.	Tourist flight activities	119
4.2.16.4.	Helicopter landings other than at normal landing places or the airport	122
4.2.16.5.	Flight movements over the ASPA Ardley Island and over the Fildes Strait	122
4.2.17.	Ship and zodiac movements in Maxwell Bay	125
4.2.17.1.	Ships	125
4.2.17.2.	Landing boats and ships' tenders	130
4.2.17.3.	Zodiacs	131
4.2.17.4.	Example of an activity peak in Maxwell Bay	134
4.2.18.	Construction of the Russian church	135
4.2.18.1.	Description of area	135
4.2.18.2.	Chronological overview of the construction process	136
4.2.18.3.	Environmental effects of the construction of the church	138
4.2.19.	Airport extension	139
4.2.19.1.	Environmental effects of the airport extension	140
4.3.	Environmental situation - coastal	148
4.3.1.	Discharge of waste water	148
4.3.1.1.	Discharge of waste water into Maxwell Bay	148
4.3.1.2.	Waste water treatment by stations	149
4.3.2.	Coastal waste accumulation	152
4.3.3.	Gaseous emissions from station boats and zodiacs	152
4.4.	Geology	158
4.4.1.	Palaeontology	158
4.4.1.1.	Recording fossils	158
4.4.1.2.	Fossiliferous regions	162
4.4.1.3.	Palaeobotanical interpretation and its scientific importance (after	169
т.т.1.5.	Poole, 2005)	107
4.4.2.	Importance of beach ridges on Fildes Peninsula and Ardley Island	170
4.4.3.	Lakes	173
4.5.	Flora and fauna	177
4.5.1.	Penguins (<i>Pygoscelis</i> spp.)	177
4.5.2.	Southern Giant Petrel (<i>Macronectes giganteus</i>)	184
4.5.3.	Cape Petrel (<i>Daption capense</i>)	188
4.5.4.	Storm Petrels (<i>Oceanites oceanicus</i> and <i>Fregetta tropica</i>)	191
4.5.5.	Snowy Sheathbill (<i>Chionis alba</i>)	193
4.5.6.	Skuas (<i>Catharacta</i> spp.)	196
4.5.7.	Kelp Gull (<i>Larus dominicanus</i>)	199
4.5.8.	Antarctic Tern (<i>Sterna vittata</i>)	201
4.5.9.	Potential breeding birds, visitors and transients	201
4.5.10.	Investigation of sea bird behaviour and physiology	203
4.5.11.	Seals	212
4.5.12.	Diptera (Insecta)	228
4.5.12.	Vegetation	228
4.5.13.1.		229
4.5.13.1.	Vegetation survey of lichens and mosses	229
	Vegetation of Dart Island and Two Summit Island	
4.5.13.3.	Flowering plants of the Fildes Region	237
	Damage to vegetation	241
4.5.15.	Introduced species	245

4.6. Tourist activity on King George Island 253 4.6.1. Tourist activity on King George Island 253 4.6.2. Tourist activity in the Fildes Region 254 4.6.2.1. Spectrum of tourist activities 254 4.6.2.2. Marathon 256 4.6.3. Influence of tourist activity 260 4.6.3. Effects in the Fildes Region 261 4.6.4. Visitor management 262 4.7. Opinion survey to station members 263 5. Risk analysis of the Fildes Region 271 5.1. Presentation and evaluation of the values 271 5.2.1. Research operations 276 5.2.1.1. Research operations 276 5.2.1.2. Traffic 277 5.2.1.3. Introduction of alien species 278 5.2.1.4. Scientific activities 278 5.2.1.5. Visitors 281 5.2.1.6. Cumulative effects 284 5.2.1.7. Summary of current and future dangers 282 6.1. Previous management 291 <th>4.5.16.</th> <th>Effects of scientific work on flora and fauna</th> <th>250</th>	4.5.16.	Effects of scientific work on flora and fauna	250
4.6.1.Tourist activity on King George Island2534.6.2.Tourist activity in the Fildes Region2544.6.2.1.Spectrum of tourist activities2544.6.2.2.Marathon2564.6.3.1.Influence of tourist activity2604.6.3.1.Effects in the Fildes Region2614.6.4.Visitor management2624.6.7.Opinion survey to station members2635.Risk analysis of the Fildes Region2715.1.Presentation and evaluation of the values2715.2.Risk analysis2755.2.1.Sources of anthropogenic disturbance and their effects2765.2.1.2.Traffic2775.2.1.3.Introduction of alien species2785.2.1.4.Scientific activities2785.2.1.5.Visitors2815.2.1.6.Cumulative effects2845.2.1.7.Summary of current and future dangers2856.Management of the Fildes Region2916.1.Previous management2926.1.3.Nature conservation2936.1.4.Science management2946.1.5.Visitor management2946.1.6.Cumulative Effects2956.2.1.1.Research station operation2966.2.1.1.Waste management2946.1.5.Visitor management2946.1.6.Cumulative Effects2956.2.1.7.Sunsagement2946.1.6.Cum	4.6.	Tourist activity	253
4.6.2.Tourist activity in the Fildes Region2544.6.2.1.Spectrum of tourist activities2564.6.2.3.Use of space by visitors2594.6.3.Influence of tourist activity2604.6.3.1.Effects in the Fildes Region2614.6.4.Visitor management2624.7.Opinion surevy to station members2635. Risk analysis of the Fildes Region 2715.1.Presentation and evaluation of the values2715.2.Risk analysis of the fildes Region2765.2.1.Sources of anthropogenic disturbance and their effects2765.2.1.1.Research operations2765.2.1.2.Traffic2775.2.1.3.Introduction of alien species2785.2.1.4.Scientific activities2785.2.1.5.Visitors2815.2.1.6.Cumulative effects2856.Management of the Fildes Region2916.1.Previous management2926.1.3.Nature conservation2916.1.4.Science management2946.1.5.Visitor management2946.1.6.Cumulative Effects2956.2.1.1.Wastewater treatment2966.2.1.1.Wastewater treatment2976.2.2.Management on the local environment2986.2.1.3.Building construction and dismantling2976.2.1.4.Wastewater treatment2986.2.1.5.Information on the loc	4.6.1.		
4.6.2.1.Spectrum of tourist activities2544.6.2.2.Marathon2564.6.2.3.Use of space by visitors2594.6.3.Influence of tourist activity2604.6.3.1.Effects in the Fildes Region2614.6.4.Visitor management2624.7.Opinion surevy to station members2635.Risk analysis of the Fildes Region2715.1.Presentation and evaluation of the values2715.2.Risk analysis of the Fildes Region2765.2.1.1.Research operations2765.2.1.2.Traffic2775.2.1.3.Introduction of alien species2785.2.1.4.Scientific activities2785.2.1.5.Visitors2815.2.1.6.Cumulative effects2845.2.1.7.Summary of current and future dangers2856.Management of the Fildes Region2916.1.1.Previous management2926.1.3.Nature conservation2936.1.4.Science management2946.1.5.Visitor management2946.1.6.Cumulative Effects2956.2.1.1Waste management2976.2.1.2.Traffic management2946.1.4.Science management2946.1.5.Visitor management2976.2.1.4.Wastewater treatment2986.2.1.1.Waste management2976.2.2.1.1.Wastewater treatment298 <t< td=""><td>4.6.2.</td><td></td><td></td></t<>	4.6.2.		
4.6.2.2.Marathon2564.6.2.3.Use of space by visitors2594.6.3.Influence of tourist activity2604.6.3.1.Effects in the Fildes Region2614.6.4.Visitor management2624.7.Opinion surevy to station members2635.Risk analysis of the Fildes Region2715.1.Presentation and evaluation of the values2765.2.1.Sources of anthropogenic disturbance and their effects2765.2.1.1.Research operations2775.2.1.2.Traffic2775.2.1.3.Introduction of alien species2785.2.1.4.Scientific activities2785.2.1.5.Visitors2845.2.1.7.Summary of current and future dangers2856.Management of the Fildes Region2916.1.1.Research station operation2916.1.2.Traffic management2926.1.3.Nature conservation2936.1.4.Science management2946.1.5.Visitor management2946.1.6.Cumulative Effects2956.2.1.1.Waste management2976.2.1.2.Traffic management2976.2.1.3.Building construction and dismantling2976.2.1.4.Wastewater treatment2986.2.2.Taffic management2986.2.1.4.Wastewater treatment2986.2.2.1.5.Information on the local environment2986.2	4.6.2.1.		254
4.6.2.3.Use of space by visitors2594.6.3.Influence of tourist activity2604.6.3.1.Effects in the Fildes Region2614.6.4.Visitor management2624.7.Opinion surevy to station members2635.Risk analysis of the Fildes Region2715.1.Presentation and evaluation of the values2715.2.Risk analysis of the Fildes Region2715.2.Surces of anthropogenic disturbance and their effects2765.2.1.1.Research operations2765.2.1.2.Traffic2775.2.1.3.Introduction of alien species2785.2.1.4.Scientific activities2785.2.1.5.Visitors2815.2.1.6.Cumulative effects2845.2.1.7.Summary of current and future dangers2856.Management of the Fildes Region2916.1.Previous management2916.1.1.Research station operation2926.1.2.Traffic management2946.1.5.Visitor management2956.2.Management of proposals2956.2.Management oporation2976.2.1.1.Research station operation2976.2.1.2.Prevent oil pollution2976.2.1.3.Building construction and dismantling2976.2.1.4.Waste management2986.2.2.Traffic management2986.2.1.3.Building construction and dismantling<	4.6.2.2.	•	
4.6.3.Influence of tourist activity2604.6.3.Effects in the Fildes Region2614.6.4.Visitor management2624.7.Opinion surery to station members2635.Risk analysis of the Fildes Region2715.1.Presentation and evaluation of the values2715.2.Risk analysis2755.2.1.Sources of anthropogenic disturbance and their effects2765.2.1.2.Traffic2775.2.1.3.Introduction of alien species2785.2.1.4.Scientific activities2785.2.1.5.Visitors2815.2.1.6.Cumulative effects2845.2.1.7.Summary of current and future dangers2856.Management2916.1.1.Research station operation2916.1.2.Traffic management2926.1.3.Nature conservation2936.1.4.Science management2946.1.5.Visitor management2946.1.6.Cumulative Effects2956.2.1.1.Research station operation2936.1.4.Science management2946.1.5.Visitor management2976.2.1.1.Waste management2976.2.1.2.Prevent oil pollution2976.2.1.3.Building construction and dismantling2976.2.1.4.Waste water treatment2986.2.1.5.Information on the local environment2986.2.1.4.Waste wa		Use of space by visitors	
4.6.3.1.Effects in the Fildes Region2614.6.4.Visitor management2624.7.Opinion surevy to station members2635.Risk analysis of the Fildes Region2715.1.Presentation and evaluation of the values2715.2.Risk analysis2755.2.1.Sources of anthropogenic disturbance and their effects2765.2.1.2.Traffic2775.2.1.3.Introduction of alien species2785.2.1.4.Scientific activities2785.2.1.5.Visitors2815.2.1.6.Cumulative effects2845.2.1.7.Summary of current and future dangers2856.Management2916.1.1.Previous management2916.1.2.Traffic management2926.1.3.Nature conservation2936.1.4.Science management2946.1.5.Visitor management2946.1.6.Cumulative Effects2956.2.1.1.Research station operation2956.2.1.2.Prevent oil pollution2976.2.1.3.Building construction and dismantling2976.2.1.4.Waster treatment2986.2.2.Traffic management2986.2.3.Information on the local environment2986.2.4.1.Waster treatment2996.2.5.2.Air argoport2986.2.6.3.Nature conservation2996.2.7.4.Aira protection299			
4.6.4.Visitor management2624.7.Opinion survey to station members2635.Risk analysis of the Fildes Region2715.1.Presentation and evaluation of the values2715.2.Risk analysis2755.2.1.Sources of anthropogenic disturbance and their effects2765.2.1.1.Research operations2775.2.1.2.Traffic2775.2.1.3.Introduction of alien species2785.2.1.4.Scientific activities2785.2.1.5.Visitors2815.2.1.6.Cumulative effects2845.2.1.7.Summary of current and future dangers2856.Management of the Fildes Region2916.1.1.Research station operation2916.1.2.Traffic management2926.1.3.Nature conservation2936.1.4.Science management2946.1.5.Visitor management2946.1.6.Cumulative Effects2956.2.Management proposals2956.2.1.1.Waste management2976.2.1.2.Prevent oil pollution2976.2.1.3.Building construction and dismantling2976.2.1.4.Wastewater treatment2986.2.2.Traffic management2986.2.2.Air traffic2996.2.3.1.Hostewater treatment2986.2.2.Air traffic2996.2.3.Nature conservation299 <td< td=""><td>4.6.3.1.</td><td></td><td></td></td<>	4.6.3.1.		
4.7.Opinion survey to station members2635.Risk analysis of the Fildes Region27115.1.Presentation and evaluation of the values2715.2.Risk analysis2755.2.1.Sources of anthropogenic disturbance and their effects2765.2.1.2.Traffic2775.2.1.3.Introduction of alien species2785.2.1.4.Scientific activities2785.2.1.5.Visitors2815.2.1.6.Cumulative effects2845.2.1.7.Summary of current and future dangers2856.Management of the Fildes Region2916.1.Previous management2916.1.1.Research station operation2916.1.2.Traffic management2926.1.3.Nature conservation2936.1.4.Science management2946.1.5.Visitor management2946.1.6.Cumulative effects2956.2.1.1.Waste management2946.1.6.Cumulative effects2956.2.1.1.Waste management2946.1.6.Cumulative effects2956.2.1.1.Waste management2946.2.2.Management proposals2956.2.1.3.Building construction and dismantling2976.2.1.4.Wastewater treatment2986.2.2.2.Air traffic2996.2.3.1.Land transport2986.2.2.2.Air traffic2996.2.3.1.	4.6.4.	· · ·	262
5. Risk analysis of the Fildes Region 271 5.1. Presentation and evaluation of the values 271 5.2. Risk analysis 275 5.2.1. Sources of anthropogenic disturbance and their effects 276 5.2.1.1. Research operations 276 5.2.1.2. Traffic 2777 5.2.1.3. Introduction of alien species 278 5.2.1.4. Scientific activities 278 5.2.1.5. Visitors 281 5.2.1.6. Cumulative effects 284 5.2.1.7. Summary of current and future dangers 285 6. Management of the Fildes Region 291 6.1. Previous management 291 6.1.1. Research station operation 291 6.1.2. Traffic management 292 6.1.3. Nature conservation 293 6.1.4. Science management 294 6.1.5. Visitor management 294 6.1.6. Cumulative Effects 295 6.2.1. Research station operation 297 6.2.1.2.	4.7.		
5.1.Presentation and evaluation of the values2715.2.Risk analysis2755.2.1.Sources of anthropogenic disturbance and their effects2765.2.1.1.Research operations2765.2.1.2.Traffic2775.2.1.3.Introduction of alien species2785.2.1.4.Scientific activities2785.2.1.5.Visitors2815.2.1.6.Cumulative effects2845.2.1.7.Summary of current and future dangers2856.Management of the Fildes Region2916.1.1.Previous management2916.1.2.Traffic management2926.1.3.Nature conservation2936.1.4.Science management2946.1.5.Visitor management2946.1.6.Cumulative Effects2956.2.Management2946.1.6.Cumulative Effects2956.2.Management2976.2.1.1.Waste management2976.2.1.2.Prevent oil pollution2976.2.1.3.Building construction and dismantling2976.2.1.4.Waste water treatment2986.2.2.Taffic management2986.2.2.1.Land transport2986.2.2.2.Air traffic2996.2.3.3.Flora3006.2.3.4.Introduction of alien species3006.2.3.5.Fossils3016.2.4.Science management301<	5.		271
5.2.Risk analysis2755.2.1.Sources of anthropogenic disturbance and their effects2765.2.1.1.Research operations2765.2.1.2.Traffic27775.2.1.3.Introduction of alien species2785.2.1.4.Scientific activities2785.2.1.5.Visitors2815.2.1.6.Cumulative effects2845.2.1.7.Summary of current and future dangers2856.Management of the Fildes Region2916.1.Previous management2916.1.2.Traffic management2926.1.3.Nature conservation2936.1.4.Science management2946.1.5.Visitor management2946.1.6.Cumulative Effects2956.2.Management proposals2956.2.Management proposals2976.2.1.1.Waste management2976.2.1.2.Prevent oil pollution2976.2.1.3.Building construction and dismantling2976.2.1.4.Wastewater treatment2986.2.2.Traffic management2986.2.2.Air traffic2996.2.3.Ship & boat traffic2996.2.3.Ship & boat traffic2996.2.3.Forsils3006.2.3.Flora3006.2.4.Science management3016.2.4.Science management301	5.1.		
5.2.1.Sources of anthropogenic disturbance and their effects2765.2.1.1.Research operations2765.2.1.2.Traffic2775.2.1.3.Introduction of alien species2785.2.1.4.Scientific activities2785.2.1.5.Visitors2815.2.1.6.Cumulative effects2845.2.1.7.Summary of current and future dangers2856.Management of the Fildes Region2916.1.Previous management2916.1.1.Research station operation2916.1.2.Traffic management2926.1.3.Nature conservation2946.1.4.Science management2946.1.5.Visitor management2946.1.6.Cumulative Effects2956.2.Management proposals2956.2.1.Research station operation2966.2.1.1.Waste management2976.2.1.2.Prevent oil pollution2976.2.1.3.Building construction and dismantling2976.2.1.4.Wastewater treatment2986.2.2.Traffic management2986.2.2.Air traffic2996.2.3.Ship & boat traffic2996.2.3.Ship & boat traffic2996.2.3.Flora3006.2.3.Flora3006.2.3.4.Introduction of alien species3006.2.3.5.Fossils30016.2.4.Science management301 <td>5.2.</td> <td></td> <td>275</td>	5.2.		275
5.2.1.1.Research operations2765.2.1.2.Traffic2775.2.1.3.Introduction of alien species2785.2.1.4.Scientific activities2785.2.1.5.Visitors2815.2.1.6.Cumulative effects2845.2.1.7.Summary of current and future dangers2856.Management of the Fildes Region2916.1.Previous management2916.1.1.Research station operation2916.1.2.Traffic management2926.1.3.Nature conservation2946.1.4.Science management2946.1.5.Visitor management2946.1.6.Cumulative Effects2956.2.Management proposals2956.2.1.Research station operation2976.2.1.2.Prevent oil pollution2976.2.1.3.Building construction and dismantling2976.2.1.4.Waste water treatment2986.2.2.Tarffic management2986.2.2.3.Ship & boat tarffic2996.2.3.4.Land transport2996.2.3.5.Fossils3006.2.3.4.Introduction of alien species3006.2.3.4.Introduction of alien species3006.2.3.5.Fossils30016.2.4.Science management301	5.2.1.		
5.2.1.2.Traffic2775.2.1.3.Introduction of alien species2785.2.1.4.Scientific activities2785.2.1.5.Visitors2815.2.1.6.Cumulative effects2845.2.1.7.Summary of current and future dangers2856.Management of the Fildes Region2916.1.Previous management2916.1.1.Research station operation2916.1.2.Traffic management2926.1.3.Nature conservation2936.1.4.Science management2946.1.5.Visitor management2946.1.6.Cumulative Effects2956.2.1Research station operation2956.2.1.Research station operation2966.2.1.1.Waste management2976.2.1.2.Prevent oil pollution2976.2.1.3.Building construction and dismantling2976.2.1.4.Wastewater treatment2986.2.2.Traffic management2986.2.1.4.Wastewater treatment2986.2.2.Traffic management2986.2.2.Air traffic2996.3.3.Nature conservation2996.2.3.1.Area protection2996.2.3.2.Flora3006.2.3.3.Flora3006.2.3.4.Introduction of alien species3006.2.3.5.Fossils30016.2.4.Science management301	5.2.1.1.		
5.2.1.3.Introduction of alien species2785.2.1.4.Scientific activities2785.2.1.5.Visitors2815.2.1.6.Cumulative effects2845.2.1.7.Summary of current and future dangers2856.Management of the Fildes Region2916.1.Previous management2916.1.1.Research station operation2916.1.2.Traffic management2926.1.3.Nature conservation2936.1.4.Science management2946.1.5.Visitor management2946.1.6.Cumulative Effects2956.2.Management proposals2956.2.1.Research station operation2966.2.1.1.Waste management2976.2.1.2.Prevent oil pollution2976.2.1.3.Building construction and dismantling2976.2.1.4.Wastewater treatment2986.2.2.Traffic management2986.2.2.Air traffic2996.2.3.Ship & boat traffic2996.2.3.Nature conservation2996.2.3.Flora3006.2.3.5.Fossils3016.2.4.Science management3016.2.5.Fossils3016.2.6.Science management301	5.2.1.2.	•	277
5.2.1.4.Scientific activities2785.2.1.5.Visitors2815.2.1.6.Cumulative effects2845.2.1.7.Summary of current and future dangers2856.Management of the Fildes Region2916.1.Previous management2916.1.1.Research station operation2916.1.2.Traffic management2926.1.3.Nature conservation2936.1.4.Science management2946.1.5.Visitor management2946.1.6.Cumulative Effects2956.2.1.Research station operation2966.2.1.Research station operation2976.2.1.Research station operation2966.2.1.Waste management2976.2.1.1.Waste management2976.2.1.2.Prevent oil pollution2976.2.1.3.Building construction and dismantling2976.2.1.4.Wastewater treatment2986.2.2.2.Traffic management2986.2.2.1.Land transport2986.2.2.2.Air traffic2996.2.3.3.Ship & boat traffic2996.2.3.4.Introduction of alien species3006.2.3.5.Fossils3016.2.4.Science management3016.2.4.Science management301			
5.2.1.5. Visitors 281 5.2.1.6. Cumulative effects 284 5.2.1.7. Summary of current and future dangers 285 6. Management of the Fildes Region 291 6.1. Previous management 291 6.1.1. Research station operation 291 6.1.2. Traffic management 292 6.1.3. Nature conservation 293 6.1.4. Science management 294 6.1.5. Visitor management 294 6.1.6. Cumulative Effects 295 6.2. Management proposals 295 6.2.1. Research station operation 296 6.2.1.1. Waste management 297 6.2.1.2. Prevent oil pollution 297 6.2.1.3. Building construction and dismantling 297 6.2.1.4. Wastewater treatment 298 6.2.2.1. Information on the local environment 298 6.2.2.2. Air traffic 299 6.2.3. Nature conservation 299 6.2.2.1. Land transport		•	
5.2.1.6.Cumulative effects2845.2.1.7.Summary of current and future dangers2856.Management of the Fildes Region2916.1.Previous management2916.1.1.Research station operation2916.1.2.Traffic management2926.1.3.Nature conservation2936.1.4.Science management2946.1.5.Visitor management2946.1.6.Cumulative Effects2956.2.Management proposals2956.2.1.Research station operation2966.2.1.1.Waste management2976.2.1.2.Prevent oil pollution2976.2.1.3.Building construction and dismantling2976.2.1.4.Wastewater treatment2986.2.2.2.Arit traffic2996.2.2.3.Ship & boat traffic2996.2.3.1.Area protection2996.2.3.2.Fauna3006.2.3.3.Flora3006.2.3.4.Introduction of alien species3006.2.3.5.Fossils3016.2.4.Science management301	5.2.1.5.		
5.2.1.7.Summary of current and future dangers2856.Management of the Fildes Region2916.1.Previous management2916.1.1.Research station operation2916.1.2.Traffic management2926.1.3.Nature conservation2936.1.4.Science management2946.1.5.Visitor management2946.1.6.Cumulative Effects2956.2.Management proposals2956.2.1.Research station operation2966.2.1.1.Waste management2976.2.1.2.Prevent oil pollution2976.2.1.3.Building construction and dismantling2976.2.1.4.Wastewater treatment2986.2.2.Traffic management2986.2.2.Information on the local environment2986.2.2.1.Land transport2996.2.3.Ship & boat traffic2996.2.3.Nature conservation2996.2.3.Flora3006.2.3.Flora3006.2.3.Flora3006.2.3.4.Introduction of alien species3006.2.3.5.Fossils3016.2.4.Science management301		Cumulative effects	
6.Management of the Fildes Region2916.1.Previous management2916.1.1.Research station operation2916.1.2.Traffic management2926.1.3.Nature conservation2936.1.4.Science management2946.1.5.Visitor management2946.1.6.Cumulative Effects2956.2.Management proposals2956.2.1.Research station operation2966.2.1.1.Waste management2976.2.1.2.Prevent oil pollution2976.2.1.3.Building construction and dismantling2976.2.1.4.Wastewater treatment2986.2.2.Traffic management2986.2.2.1.Land transport2986.2.2.Air traffic2996.2.3.1.Area protection2996.2.2.2.Air traffic2996.2.3.3.Flora3006.2.3.4.Introduction of alien species3006.2.3.5.Fossils3016.2.4.Science management301	5.2.1.7.	Summary of current and future dangers	
6.1.Previous management2916.1.1.Research station operation2916.1.2.Traffic management2926.1.3.Nature conservation2936.1.4.Science management2946.1.5.Visitor management2946.1.6.Cumulative Effects2956.2.Management proposals2956.2.1.Research station operation2966.2.1.1.Waste management2976.2.1.2.Prevent oil pollution2976.2.1.3.Building construction and dismantling2976.2.1.4.Wastewater treatment2986.2.2.Traffic management2986.2.2.Air traffic2996.2.2.Air traffic2996.2.2.Air traffic2996.2.3.1.Land transport2986.2.2.2.Air traffic2996.2.3.3.Nature conservation2996.2.3.4.Introduction of alien species3006.2.3.5.Fossils3016.2.4.Science management301			
6.1.1.Research station operation2916.1.2.Traffic management2926.1.3.Nature conservation2936.1.4.Science management2946.1.5.Visitor management2946.1.6.Cumulative Effects2956.2.Management proposals2956.2.1.Research station operation2966.2.1.1.Waste management2976.2.1.2.Prevent oil pollution2976.2.1.3.Building construction and dismantling2976.2.1.4.Wastewater treatment2986.2.2.Information on the local environment2986.2.2.1.Land transport2986.2.2.2.Air traffic2996.2.3.Ship & boat traffic2996.2.3.Nature conservation2996.2.3.Ship & boat traffic2996.2.3.Flora3006.2.3.Flora3006.2.3.Flora3006.2.4.Introduction of alien species3016.2.4.Science management301	6.1.	<u>v</u>	
6.1.2.Traffic management2926.1.3.Nature conservation2936.1.4.Science management2946.1.5.Visitor management2946.1.6.Cumulative Effects2956.2.Management proposals2956.2.1.Research station operation2966.2.1.1.Waste management2976.2.1.2.Prevent oil pollution2976.2.1.3.Building construction and dismantling2976.2.1.4.Wastewater treatment2986.2.2.Information on the local environment2986.2.2.1.Land transport2986.2.2.2.Air traffic2996.2.3.Ship & boat traffic2996.2.3.Nature conservation2996.2.3.Flora3006.2.3.1.Area protection2996.2.3.5.Flora3006.2.4.Science management301			
6.1.3.Nature conservation2936.1.4.Science management2946.1.5.Visitor management2946.1.6.Cumulative Effects2956.2.Management proposals2956.2.1.Research station operation2966.2.1.1.Waste management2976.2.1.2.Prevent oil pollution2976.2.1.3.Building construction and dismantling2976.2.1.4.Wastewater treatment2986.2.2.Information on the local environment2986.2.2.Traffic management2986.2.2.Air traffic2996.2.3.Ship & boat traffic2996.2.3.Nature conservation2996.2.3.Fauna3006.2.3.Flora3006.2.3.4.Introduction of alien species3006.2.3.5.Fossils3016.2.4.Science management301	6.1.2.	•	
6.1.5.Visitor management2946.1.6.Cumulative Effects2956.2.Management proposals2956.2.1.Research station operation2966.2.1.1.Waste management2976.2.1.2.Prevent oil pollution2976.2.1.3.Building construction and dismantling2976.2.1.4.Wastewater treatment2986.2.1.5.Information on the local environment2986.2.2.Traffic management2986.2.2.Air traffic2996.2.2.Air traffic2996.2.2.Ship & boat traffic2996.2.3.Nature conservation2996.2.3.Fauna3006.2.3.Flora3006.2.3.4.Introduction of alien species3006.2.3.5.Fossils3016.2.4.Science management301	6.1.3.	•	293
6.1.5.Visitor management2946.1.6.Cumulative Effects2956.2.Management proposals2956.2.1.Research station operation2966.2.1.1.Waste management2976.2.1.2.Prevent oil pollution2976.2.1.3.Building construction and dismantling2976.2.1.4.Wastewater treatment2986.2.1.5.Information on the local environment2986.2.2.Traffic management2986.2.2.Air traffic2996.2.2.Air traffic2996.2.2.Air traffic2996.2.3.Ship & boat traffic2996.2.3.Nature conservation2996.2.3.Flora3006.2.3.3.Flora3006.2.3.4.Introduction of alien species3006.2.3.5.Fossils3016.2.4.Science management301	6.1.4.	Science management	294
6.1.6.Cumulative Effects2956.2.Management proposals2956.2.1.Research station operation2966.2.1.1.Waste management2976.2.1.2.Prevent oil pollution2976.2.1.3.Building construction and dismantling2976.2.1.4.Wastewater treatment2986.2.1.5.Information on the local environment2986.2.2.Traffic management2986.2.2.Air traffic2986.2.2.Air traffic2996.2.3.Ship & boat traffic2996.2.3.Nature conservation2996.2.3.Fauna3006.2.3.4.Introduction of alien species3006.2.3.5.Fossils3016.2.4.Science management301	6.1.5.		294
6.2.1.Research station operation2966.2.1.1.Waste management2976.2.1.2.Prevent oil pollution2976.2.1.3.Building construction and dismantling2976.2.1.4.Wastewater treatment2986.2.1.5.Information on the local environment2986.2.2.Traffic management2986.2.2.1.Land transport2986.2.2.2.Air traffic2996.2.3.3.Ship & boat traffic2996.2.3.1.Area protection2996.2.3.2.Fauna3006.2.3.3.Flora3006.2.3.4.Introduction of alien species3006.2.3.5.Fossils3016.2.4.Science management301	6.1.6.		295
6.2.1.Research station operation2966.2.1.1.Waste management2976.2.1.2.Prevent oil pollution2976.2.1.3.Building construction and dismantling2976.2.1.4.Wastewater treatment2986.2.1.5.Information on the local environment2986.2.2.Traffic management2986.2.2.1.Land transport2986.2.2.2.Air traffic2996.2.3.3.Ship & boat traffic2996.2.3.1.Area protection2996.2.3.2.Fauna3006.2.3.3.Flora3006.2.3.4.Introduction of alien species3006.2.3.5.Fossils3016.2.4.Science management301	6.2.	Management proposals	295
6.2.1.1.Waste management2976.2.1.2.Prevent oil pollution2976.2.1.3.Building construction and dismantling2976.2.1.4.Wastewater treatment2986.2.1.5.Information on the local environment2986.2.2.Traffic management2986.2.2.1.Land transport2986.2.2.2.Air traffic2996.2.3.3.Ship & boat traffic2996.2.3.1.Area protection2996.2.3.2.Fauna3006.2.3.3.Flora3006.2.3.4.Introduction of alien species3006.2.3.5.Fossils3016.2.4.Science management301	6.2.1.		296
6.2.1.3.Building construction and dismantling2976.2.1.4.Wastewater treatment2986.2.1.5.Information on the local environment2986.2.2.Traffic management2986.2.2.1.Land transport2986.2.2.2.Air traffic2996.2.2.3.Ship & boat traffic2996.2.3.1.Area protection2996.2.3.2.Fauna3006.2.3.3.Flora3006.2.3.4.Introduction of alien species3006.2.3.5.Fossils3016.2.4.Science management301	6.2.1.1.	-	297
6.2.1.4.Wastewater treatment2986.2.1.5.Information on the local environment2986.2.2.Traffic management2986.2.2.1.Land transport2986.2.2.2.Air traffic2996.2.2.3.Ship & boat traffic2996.2.3.Nature conservation2996.2.3.1.Area protection2996.2.3.2.Fauna3006.2.3.3.Flora3006.2.3.4.Introduction of alien species3006.2.3.5.Fossils3016.2.4.Science management301	6.2.1.2.	Prevent oil pollution	297
6.2.1.5.Information on the local environment2986.2.2.Traffic management2986.2.2.1.Land transport2986.2.2.2.Air traffic2996.2.2.3.Ship & boat traffic2996.2.3.Nature conservation2996.2.3.1.Area protection2996.2.3.2.Fauna3006.2.3.3.Flora3006.2.3.4.Introduction of alien species3016.2.4.Science management301	6.2.1.3.	Building construction and dismantling	297
6.2.2. Traffic management 298 6.2.2.1. Land transport 298 6.2.2.2. Air traffic 299 6.2.2.3. Ship & boat traffic 299 6.2.3. Nature conservation 299 6.2.3.1. Area protection 299 6.2.3.2. Fauna 300 6.2.3.3. Flora 300 6.2.3.4. Introduction of alien species 300 6.2.3.5. Fossils 301 6.2.4. Science management 301	6.2.1.4.	Wastewater treatment	298
6.2.2.1. Land transport 298 6.2.2.2. Air traffic 299 6.2.2.3. Ship & boat traffic 299 6.2.3. Nature conservation 299 6.2.3.1. Area protection 299 6.2.3.2. Fauna 300 6.2.3.3. Flora 300 6.2.3.4. Introduction of alien species 300 6.2.3.5. Fossils 301 6.2.4. Science management 301	6.2.1.5.	Information on the local environment	298
6.2.2.2. Air traffic 299 6.2.2.3. Ship & boat traffic 299 6.2.3. Nature conservation 299 6.2.3.1. Area protection 299 6.2.3.2. Fauna 300 6.2.3.3. Flora 300 6.2.3.4. Introduction of alien species 300 6.2.3.5. Fossils 301 6.2.4. Science management 301	6.2.2.	Traffic management	298
6.2.2.3. Ship & boat traffic 299 6.2.3. Nature conservation 299 6.2.3.1. Area protection 299 6.2.3.2. Fauna 300 6.2.3.3. Flora 300 6.2.3.4. Introduction of alien species 300 6.2.3.5. Fossils 301 6.2.4. Science management 301	6.2.2.1.	Land transport	298
6.2.3. Nature conservation 299 6.2.3.1. Area protection 299 6.2.3.2. Fauna 300 6.2.3.3. Flora 300 6.2.3.4. Introduction of alien species 300 6.2.3.5. Fossils 301 6.2.4. Science management 301	6.2.2.2.	Air traffic	299
6.2.3.1. Area protection 299 6.2.3.2. Fauna 300 6.2.3.3. Flora 300 6.2.3.4. Introduction of alien species 300 6.2.3.5. Fossils 301 6.2.4. Science management 301	6.2.2.3.	Ship & boat traffic	299
6.2.3.2. Fauna 300 6.2.3.3. Flora 300 6.2.3.4. Introduction of alien species 300 6.2.3.5. Fossils 301 6.2.4. Science management 301	6.2.3.	Nature conservation	299
6.2.3.3. Flora 300 6.2.3.4. Introduction of alien species 300 6.2.3.5. Fossils 301 6.2.4. Science management 301	6.2.3.1.	Area protection	299
6.2.3.4.Introduction of alien species3006.2.3.5.Fossils3016.2.4.Science management301	6.2.3.2.	Fauna	300
6.2.3.5.Fossils3016.2.4.Science management301	6.2.3.3.	Flora	300
6.2.3.5.Fossils3016.2.4.Science management301	6.2.3.4.	Introduction of alien species	300
6.2.4.Science management301		•	

6.2.6.	Cumulative effects	305
6.2.7.	Establishing a managing group	305
6.2.8.	Zoning	306
6.3.	Possible modules of an ASMA "Fildes Region" Management Plan	308
7.	Unanswered questions and research needs	309
8.	Summary	312
9.	Bibliography	314
10.	Publications related to this project	338
Appendix 1	Plant species occurring in the study area	
Appendix 2	Photographs documenting the classification of plant assemblages in	
	relation to the biotope survey	
Appendix 3	List of the plant samples deposited in herbaria	
Appendix 4	Fildes Peninsula – questionnaire to station members	
Appendix 5	Management Plan	
Appendix 6	Alternative management approaches for the Fildes Region	
Appendix	Final Report I. Poole, 2005: Anatomical and morphological	
7 a & b	assessment of plant macrofossils from King George Island,	
	Antarctica	
Appendix	Fildes Region-related ATCM-Information and Working Papers,	
8 a-e	including those from Germany between 2004 and 2007	

III. List of abbreviations

AAD	Australian Antarctic Division	
AARI	Arctic and Antarctic Research Institute (Russia)	
ACAP	Agreement on the Conservation of Albatrosses and Petrels	
AFIM	Antarctic Flight Information Manual	
ASMA	Antarctic Specially Managed Area (Besonderes Antarktisches Verwaltungsgebiet)	
ASOC	Antarctic and Southern Ocean Coalition	
ASPA	Antarctic Specially Protected Area (Besonderes Antarktisches Schutzgebiet)	
ASTI	Area of Special Tourist Interest	
ATCM	Antarctic Treaty Consultative Meeting (Konsultativtreffen der Antarktis- Vertragsstaaten)	
ATCP	Antarctic Treaty Consultative Party	
ATS	Antarctic Treaty System	
AWI	The Alfred Wegener Institute for Polar and Marine Research, Bremerhaven	
AUG	Gesetz zur Ausführung des Umweltschutzprotokolls vom 4. Oktober 1991 zum Antarktis-Vertrag (Umweltschutzprotokoll-Ausführungsgesetz)	
BAS	British Antarctic Survey, Cambridge, UK	
BBS	Bird Biology Subcommittee of the Working Group of Biology in SCAR	
Bonn Convention	Convention on the Conservation of Migratory Species of Wild Animals	
BP	Breeding pairs	
\mathbf{BP}^1	Years before present / Years before 1950	
Capuerto	Capitanía de Puerto de Bahía Fildes de la Marina de Chile	
CCAMLR	Convention on the Conservation of Antarctic Marine Living Resources	
CEE	Comprehensive Environmental Evaluation	
CEMP	CCAMLR Ecosystem Monitoring Programme	
CEP	Committee for Environmental Protection	
COMNAP	Council of Managers of National Antarctic Programs	
CONAEIA	Comité Nacional para la Evaluación de Impacto Ambiental en la Antártica, Chile	
CONAMA	Comisión Nacional del Medio Ambiente, Chile	
DGAC	Dirección General de Aeronáutica Civil	
EP	Protocol on Environmental Protection to the Antarctic Treaty	

Fuerza Aérea de Chile
Geographic Information System
Geographic Positioning System
Historical Sites and Monuments
International Association of Antarctic Tour Operators
Instituto Antártico Uruguayo
Important Bird Area
Initial Environmental Evaluation
Instituto Antártico Chileno
International Polar Year
World Conservation Union
King George Island, South Shetland Islands, Antarctica
SCAR King George Island GIS Project
Long Term Ecological Research (Site or Programme)
International Convention for the Prevention of Marine Pollution from Ships
Non-governmental Organisation
National Science Foundation, USA
Russian Antarctic Expedition
Standing Committee on Antarctic Logistics and Operations
Scientific Committee on Antarctic Research
SCAR Group of Experts on Birds
Specially Protected Area
Scott Polar Research Institute, Cambridge, UK
South Shetland Islands (Südshetland-Inseln)
Site of Special Scientific Interest
Federal Environmental Agency, Dessau, Germany (Umweltbundesamt, Dessau)
World Tourism Organisation

IV. Place names used

In order to avoid ambiguity of use, the following report uses the place names listed in the SCAR Antarctic Composite Gazetteer SCARCGA (http://www3.pnra.it/SCAR_GAZE). If a place was not listed in the Gazetteer it was given an original name. Descriptions of places were also taken from SCARCGA, where available (in italics). Positional information for the locations named is taken from the SCAR KGIS project (www.kgis.scar.org/mapviewer).

Name	Description (in italics if from SCARCGA)	SCARCGA Ref. No.
Admiralty Bay	Irregular bay, 5 mi wide at its entrance between Demay Point and Martins Head, indenting the S coast of King George Island for 10 mi in the South Shetland Islands. The name appears on a map of 1822 by Capt. George Powell, a British sealer, and is now established in international usage.	86
Ardley Island Ardley Isthmus = Ardley-Isthmus	Island on W side of Maxwell Bay, King George Island. Charted by Discovery Investigations in 1935; named Ardley Peninsula after Lieut. Richard Arthur Blyth Ardley, RNR (1906-42), of Discovery II (GBR chart 1935 & gaz. 1955). Shown to be an island by FIDASE air photography, 1956; renamed Ardley Island (GBR gaz. 1960). Island 1 mi long, lying in Maxwell Bay close off the SW end of King George Island, in the South Shetland Islands. Charted as a peninsula in 1935 by DI personnel of the Discovery II and named for Lt. R.A.B. Ardley, RNR, officer on the ship in 1929-31 and 1931-33. Air photos have since shown that the feature is an island. Connection between the Fildes Peninsula and Ardley Island, passable at low tide	478
Barton Peninsula	Peninsula on NE side of Maxwell Bay, King George Island, South Shetland Islands. Photographed from the air by FIDASE in 1956-57 and named after Colin Munroe Barton (b.1934), FIDS geologist, 1959-61, who worked in the area (GBR gaz.1964).	965
Biologenbach	A stream flowing through Biologenbucht	1344
Biologenbucht	A bay on the west coast south of Gemel Peaks	1345
Biologensee	A lake near the beach in Biologenbucht	
Bransfield Strait	Strait separating South Shetland Islands from Trinity Peninsula and the Joinville Island group. Discovered but thought to be a gulf in Jan. 1820 by Edward Bransfield, Master, RN (1785-1852), commanding HM hired brig Williams for her Antarctic voyage of 1819-20 to survey the South Shetland Islands; discoverer of Trinity Peninsula, the first part of continental Antarctica to be seen by man; subsequently charted by early sealers [1820]; Bransfields Strait (GBR map 1825); Bransfield Strait (GBR chart.1839; GBR gaz.1955).	1762

Name	Description (in italics if from SCARCGA)	SCARCGA Ref. No.
Co. Basaltos	Volcanic plug on the south eastern edge of the Davies Heights (101 m above sea level)	
Collins Glacier = Collins- Gletscher	Part of the King George Island ice cap bordering the Fildes Peninsula on the north	
Coppermine Peninsula	Rugged peninsula 1 mi long, located between Carlota Cove and Coppermine Cove at the W end of Robert Island, South Shetland Islands. The name was proposed by UK-APC in 1971. It derives from Coppermine Cove to the S, a name in use since the 1820s.	2967
Dart Island	The largest of several small islands lying in the W entrance to Fildes Strait in the South Shetland Islands. This island and the two islands to the E and S of it were first surveyed and named collectively 70 Islets by DI personnel on the Discovery II in 1934-35, because at least two of them were reported to be 70 ft high. The name was rejected by the UK- APC in 1961 and a new name substituted for the largest island in the group. Dart Island is named for the British sealing vessel Dart from London, which visited the South Shetland Islands in about 1823.	3337
Davies Heights	An elevated area, roughly elliptical in form and 1 mi long, rising to 150 m in north-central Fildes Peninsula, King George Island. The feature has steep sides and an undulating top which rise 60 m above the surrounding plain. Named by the UK-APC for Robert E.S. Davies, BAS geologist who worked in this area, 1975-76.	3374
Deception Island	Ring-shaped island 8 mi in diameter, with a narrow entrance into a central landlocked harbour (a drowned breached crater), lying nearly 10 mi S of Livingston Island, in the South Shetland Islands. The name dates back to at least 1821 and is now established in international usage.	3457
Diomedea Island	Small island lying in Ardley Cove, Fildes Peninsula, King George Island. The SovAE called the feature Ostrov Albatros or Albatross Island in 1968, but the English form duplicates a name in the Bay of Isles. To avoid confusion, the UK-APC recommended a new name in 1979; Diomedea is the generic name for several species of albatross.	3659
Drake Passage	The stretch of sea between Tierra del Fuego and the Antarctic Peninsula bordering the Fildes Peninsula on the west	3862
Esther Nunatak	Nunatak lying 2 mi SW of Brimstone Peak in the NE part of King George Island, South Shetland Islands. Charted and named by DI personnel on the Discovery II in 1937 probably from association with nearby Esther Harbor.	4353
Exotic Point	Point on the SW side of Fildes Peninsula, King George Island, forming the S entrance point to Geographers Cove. The approved name is a translation of the Russian "Mys Ekzoticheskiy" applied by SovAE geologists in 1968. The	4409

Name	Description (in italics if from SCARCGA)	SCARCGA Ref. No.
	name presumably refers to the different nature of the rocks	
1241 1	from those adjoining the point.	4507
Fildes	Peninsula 4.5 mi long, forming the SW extremity of King	4587
(Peninsula)	George Island, in the South Shetland Islands. Named from	
	association with nearby Fildes Strait by the UK-APC in 1960.	
Fildes Peninsula	The area including the Fildes Peninsula and the associated	
Region	islands; Ardley, Diomedia, Geologists, Two Summit, and	
= Fildes Region	all islands of the Fildes Strait and on the west coast of the Fildes Peninsula	
Fildog Stroit		1590
Fildes Strait	Strait which extends in a general E-W direction between King Course Island and Nelson Island in the South	4589
	King George Island and Nelson Island, in the South Shetland Islands. This strait has been known to sealers in	
	the area since about 1822, but at that time it appeared on	
	the charts as Field s Strait. Probably named for Robert	
	Fildes, a British sealer of that period.	
Flat Top	Small, flat-topped peninsula 1 mi N of the SW extremity of	4692
Peninsula	King George Island, South Shetland Islands. The peninsula	7072
1 chinisula	was named on a chart based upon a survey by DI personnel	
	of the Discovery II during 1935.	
Fossil Hill	A hill north east of the Südpassage	17014
Gemel Peaks	Two peaks 1.3 mi NE of Horatio Stump on Fildes	5212
	Peninsula, King George Island, in the South Shetland	0212
	Islands. Charted and named Twin Peak or Twin Peaks by	
	DI personnel on the Discovery II in 1935. To avoid	
	duplication, this name was rejected by the UK-APC in 1960	
	and a new name substituted. "Gemel" means twin.	
Geographers	A cove between Flat Top Peninsula and Exotic Point on the	5238
Cove	SW side of Fildes Peninsula, King George Island. The	
	approved name is a translation of the Russian "Bukhta	
	Geografov" (geographers bay), applied in 1968 following	
	SovAE surveys from nearby Bellingshausen Station.	
Geologists Island	An island, 0.25 mi long, lying S of Ardley Island in the	5243
	entrance of Hydrographers Cove, Fildes Peninsula, King	
	George Island. The approved name is a translation of the	
	Russian Ostrov Geologov (geologists island), applied in	
	1968 following SovAE surveys from Bellingshausen Station.	
Greenwich	Island 15 mi long and from 0.5 to 6 mi wide, lying between	5662
Island	Robert and Livingston Islands, in the South Shetland	
	Islands. The name dates back to at least 1821 and is now	
	established in international usage.	
Halfthree Point	Point forming the SE end of Fildes Peninsula, King George	5890
	Island, in the South Shetland Islands. Charted and named	
TT (* C)	by DI personnel on the Discovery II in 1935.	6 7 01
Horatio Stump	Flat-topped hill, 165 m, lying immediately E of Flat Top	6591
	Peninsula at the SW end of King George Island, South	
	Shetland Islands. Named by the UK-APC in 1960 for the	
	sealing vessel Horatio (Capt. Weeks) from London, which	

Name	Description (in italics if from SCARCGA)	SCARCGA Ref. No.
	visited the South Shetland Islands in 1820/21.	
Hydrographers	A cove between the SW side of Ardley Island and Fildes	6825
Cove	Peninsula, King George Island. The approved name is a	
= Hydrographen-	translation of the Russian "Bukhta Gidrografov"	
bucht	(hydrographers bay), applied in 1968 following SovAE surveys from Bellingshausen Station.	
Jardine Peak	Peak, 285 m, standing 1 mi SW of Point Thomas on the W side of Admiralty Bay, King George Island, in the South Shetland Islands. Named by the UK-APC in 1960 for D. Jardine of FIDS, geologist at Admiralty Bay in 1949, who travelled extensively on King George Island.	/073
King George Island	Island 43 mi long and 16 mi wide at its broadest part, lying E of Nelson Island in the South Shetland Islands. Named about 1820 for the then reigning sovereign of England.	7527
Kitezh Lake	A lake 0.3 mi long near the centre of Fildes Peninsula, King George Island. The largest of many lakes on the peninsula, it has been used as a reservoir by the SovAE Bellingshausen Station and the Chilean Rodolfo Marsh Station. The name is adapted from the Russian "Ozero Kitezh" used in a 1973 geographical report by L.S. Govorukha and I.M. Simonov. Named after Kitezh, an ancient Russian city of legendary fame.	7587
Lago Uruguay	Place from where the drinking water for the Artigas Station is taken.	15226
Laguna Bayo	Lake 150 m west of the airport hanger	
Laguna	Lake between Laguna Las Estrellas and Long Lake	
Hydrografos		
Laguna Las Estrellas	Lake 300 m east of the buildings of Villa Las Estrellas	
Laguna Tern	Lake 100 m southwest of the Chinese fuel tanks	
Livingston Island	Island 38 mi long and from 2 to 20 mi wide, lying between Greenwich and Snow Islands in the South Shetland Islands. This island was known to sealers as early as 1820, and the name Livingston has been well established in international usage for over 100 years.	8548
Long Lake	Narrow lake, 0.1 mi long, near the head of Hydrographers Cove, Fildes Peninsula, King George Island. The name is a translation of the Russian "Ozero Dlinnoye" (long lake) in a report by L.S. Govorukha and I.M. Simonov, 1973, following SovAE surveys on the island. Acceptance of the translated form in this instance avoids a duplication of the name Dlinnoye Lake in Schirmacher Hills.	8607
Maxwell Bay	Bay 10 mi long, lying between King George Island and Nelson Island, in the South Shetland Islands. The main entrance to the bay is at the SE side and is wide open; Fildes Strait on the NW side is encumbered by rocks and is only navigable by boats. The name Maxwells Straits was given to this bay and to Fildes Strait by British sealing	9188

Name	Description (in italics if from SCARCGA) captain James Weddell in 1822-24, for Lt. Francis Maxwell who served with Weddell in 1813-14. The name was altered and limited to the feature here described by the UK-APC in 1960.	SCARCGA Ref. No.
Meseta la Cruz	A hill south east of the Chilean research station	
Nebles Point Neftebasa	Point forming the W side of the entrance to Collins Harbor in the SW part of King George Island, South Shetland Islands. On his chart of 1825, James Weddell, Master, RN, applied the name Nebles Harbour to Collins Harbor, or possibly to an anchorage close N of Ardley Island; the detail of this part of his map cannot be interpreted with certainty. Nebles Point was given by the UK-APC in 1960 in order to preserve Weddell' s naming in the area. The point lies between the two possible positions of his name. Coastal area in Rocky Cove where a number of fuel tanks stand (SCARCGA 12273)	10121
Nelson Island	Island 12 mi long and 7 mi wide, lying SW of King George	10143
Insel Nelson	Island in the South Shetland Islands. The name dates back to at least 1821 and is now established in international usage.	10145
Nordpassage	Passage between Davies Heights and the Collins Glacier	10358
Nordwestplatt- form	Lowland to the north and east of Davies Heights	10362
Petrel Lake	A lake lying W of Hydrographers Cove on Fildes Peninsula, King George Island. The lake was included in SovAE surveys from Bellingshausen Station from 1968 and was called "Ozero Albatros" by L.S. Govorukha and I.M. Simonov, 1973; later called "Ozero Burevestnik" (petrel lake) in a report by I.M. Simonov, 1975. The US-ACAN has approved the translated form of the latter name as recommended by the UK-APC in 1979.	11183
Point Hennequin	Point forming the E side of the entrance to Martel and Mackellar Inlets, on the E side of Admiralty Bay, King George Island, in the South Shetland Islands. Named by the FrAE under Charcot, who surveyed Admiralty Bay in 1909.	6260
Porebski Cove	Cove north of West Foreland, Joannes Paulus II Coast. Named in honour of Dr Szczepan Porebski, geologist, member of the Polish Antarctic Expedition 1980/81 to King George Island.	5387
Potter Peninsula	Low ice-free peninsula between Potter Cove and Stranger Point in SW King George Island, South Shetland Islands. Named "Península Potter" in association with the cove by Chilean geologists Roberto Araya and Francisco Hervé, 1966, following field work at Potter Cove. The English form of the name has been approved.	11525
Rio Madera	Valley extending from the south-east edge of the Davies Heights north of Co. Basaltos to Maxwell Bay. The stream flowing through it is the Holzbach (SCARCGA 6546).	

Name	Description (in italics if from SCARCGA)	SCARCGA Ref. No.
Rip Point	Point on Nelson Island forming the S side of the E entrance	12167
	to Fildes Strait, in the South Shetland Islands. The name	
	appears on a British Admiralty chart showing the results of	
	a survey by DI personnel on the Discovery II in 1935.	
Robert Island	Island 11 mi long and 8 mi wide, lying between Nelson and	12209
	Greenwich Islands in the South Shetland Islands. The name	
	dates back to at least 1821 and is now established in	
C - 1. * 66 - 1 1.	international usage.	10014
Schiffsbach	A stream flowing past Artigas research station on the south east into Maxwell Bay	12814
Skuabucht	Bay on the north west coast between Punta Winkel and Punta Escobar	13455
South Shetland Islands	A group of more than twenty islands and islets lying northward of Antarctic Peninsula and extending about 280 mi from Smith Island and Snow Island in the WSW to Elephant Island and Clarence Island in the ENE The islands were sighted by Capt. William Smith of the brig Williams in February 1819 while cruising close to the northern edge of the islands. The name "New South Britain" was used briefly, but was soon changed to South Shetland Islands. The name is now established international usage.	13740
Stansbury Peninsula	An ice-free peninsula on the N coast of Nelson Island between Edgell Bay and Fildes Strait, in the South Shetland Islands. Named by the UK-APC following BAS geological work, 1975-76, after Michael J. Stansbury, FIDS meteorologist at Grytviken, 1958-59, and Base Leader at Admiralty Bay, 1959-60. A later Polish Antarctic Expedition called this feature "Wzgórze Helikoptera" or "Helicopter Hills" in reference to successful helicopter landings in the 1980-81 season.	13931
Südberge	Upland south of the Südpassage	14200
Südpassage	Lowland area between hills that leads from the east to the west coasts in the southern Fildes Peninsula	14203
Suffield Point	The SW entrance point of Norma Cove, Fildes Peninsula, King George Island, in the South Shetland Islands.	14207
Three Brothers Hill	Conspicuous hill, 210 m, which is the remnant neck of an extinct volcano situated at the E side of Potter Cove, King George Island, in the South Shetland Islands. The name was used by Scottish geologist David Ferguson in a 1921 report based upon his investigations of King George Island in 1913-14, but may reflect an earlier naming by whalers. The name may be suggestive of the appearance of the feature which consists of two higher summits and one which is lower.	14658
Trinkwassersee	Lake in the western area of the Bellingshausen research station that is fed from Kitezh Lake.	
Two Summit	Small island marked by two prominent summits, lying at the	15138
Island	E entrance to Fildes Strait in the South Shetland Islands. It	

Name	Description	SCARCGA
	(in italics if from SCARCGA)	Ref. No.
	was named Two Hummock Island by DI personnel	
	following their survey in 1935, but this name has been	
	rejected because of probable confusion with Two Hummock	
	Island in the N entrance to Gerlache Strait. Two Summit	
	Island, equally descriptive of the feature, was recommended	
	by the UK-APC in 1954.	
Valle Grande	Valley leading to Biologenbucht	
Valle Klotz	A valley in the north-west of Fildes Peninsula draining	
	from the Collins Glacier to Drake Passage	
Weaver	Small peninsula between Collins Harbor and Marian Cove,	15803
Peninsula	Maxwell Bay, King George Island, terminating in North	
	Spit. Named by the UK-APC in 1977 after Stephen D.	
	Weaver, geologist, University of Birmingham, with the BAS	
	party in this area in 1975.	
Windbach	Stream through the Südpassage	16129
Zentralpassage	Lowland area coasts between the Südbergen and Davies	16474
- 0	Heights leading from the east to the west coasts	

V. List of figures

2.11	King George Island and the Fildes Peninsula	б
2.12	The positions and names of the Fildes Region places named in the text	7
2.31	Map of the geological structure of King George Island and the neighbouring Nelson Island on the southwest (after Birkenmajer 1989)	9
2.32	Geological map of the Fildes Peninsula (Smellie et al., 1984)	12
2.41	Dead ice in the end moraine of the Collins Glacier (photo: Mustafa)	13
2.42	Tephra bands from the volcanic eruptions of Deception Island are widely distributed in the glaciers of the South Shetland Islands, as here on Nelson Island (photo: Buesser)	14
2.43	Permafrost obstructs drainage, making a swamp of the active layer (photo: Mustafa)	15
2.44	Cryoturbation produces frost patterning of (a) rings on level ground and (b) bands on slopes (photo: Mustafa)	16
2.45	Solifluction lobe on the south slope of Davies Heights (photo: Mustafa)	17
2.46	Frost-wedged stone of ~0.6 m diameter (photo: Mustafa)	18
2.47	The central west coast of the Fildes Peninsula showing cliffs and bays cut into the platform at 40 m. The stacks and skerries offshore indicate the extent of the wave-cut platform (photo: Mustafa)	20
2.48	Dune formation on the windy west coast (photo: Mustafa)	21
2.51	Monthly average temperature and precipitation at Bellingshausen station 1969 – 2005 from January (1) to December (12) (AARI, 2006)	22
2.61	East side of Kitezh Lake at (a) the beginning and (b) the end of snow melt period (photos: Mustafa)	24
2.62	Lakes and running water of the Fildes Region according to the SCAR KGIS database	25
2.63	Temporary stream in its dry state (photo: Wilbert)	26
3.41	GPS mapping of Gentoo Penguin nesting aggregations on Ardley Island (photo: Buesser)	39
3.42	Numbering of the bays on Fildes Peninsula and Ardley Island as the basis for seal counts	42
3.43	Mapping a group of Elephant Seals using GPS (photo: Nordt)	43
3.44	Overview of the Fildes Region area covered by the vegetation survey of the 2004/05 and 2005/06 field seasons. Red indicates the areas surveyed and green the occurrence of vegetation in these areas.	46
4.11	Location of the research stations on King George Island	52
4.12	Chinese station Great Wall in the southern Fildes Peninsula (photo: Buesser)	53
4.13	Chilean stations Frei and Escudero in foreground (in part) with Russian station Bellingshausen behind (photo: Buesser)	53
4.14	Uruguayan station Artigas on the Fildes Peninsula (photo: Buesser)	54
4.15	Overview of research stations and field huts of the Fildes Region	55
4.16	Numbers of people working in the research stations on Fildes Peninsula	56
4.21	Waste storage areas mapped on the Fildes Peninsula and Ardley Island	57
4.22	Proportion of total waste storage areas by originating station	58
4.23	An active waste deposit near a station, March 2004 (photo: Buesser)	59
4.24	Waste distribution in the Fildes Region	60
4.25	Detailed overview of areas heavily littered with waste in the central	61

	Fildes Region	
4.26	Number of waste finds with the material found at each site	62
4.27	Disposal method and origin of waste according to type of material	63
4.28	Typical remnants of human food found (a) domestic animal bone with	67
	clear cut end (b) sheep jawbone (photos: Buesser)	
4.29	Distribution of human food remains in the Fildes Region	68
4.210	Causes of the distribution of human food remains in the Fildes Region	69
4.211	Frequency distribution of distances between finds of biological waste and the nearest research station	70
4.212	Brown Skuas feeding in station grounds (a) at biological waste containers of Great Wall (photo: Buesser) (b) being fed in Bellingshausen (photo Bellinghausen station)	72
4.213	Neftebasa - large oil tank farm (photo: Buesser)	73
4.214	Oil pollution mapped on the Fildes Region during the course of the investigation	76
4.215	Examples of oil pollution: a – lost drum at Kitezh Lake, b – oil puddle under a hose (photos: Buesser)	77
4.216	Measures taken after severe oil spill, a – oil boom in Maxwell Bay, b - removal of oil-soaked snow by station staff (photos: Bellinghausen station)	80
4.217	Annual fuel consumption for power generation by diesel generators in research stations of the Fildes Peninsula (source: Station staff)	81
4.218	Temporary and permanent sources of noise in the Fildes Region, presented according to their position, their type, and frequency of operation. The extent of the noise-affected areas is based on the survey of station grounds and traffic during the field study periods 2003/04 and 2004/05 (Secs. 4.2.10. & 4.2.16.).	83
4.219	Land consumption for buildings in the Fildes Region (cf. Sec. 3.1.9.)	86
4.220	The most heavily built-up parts of the Fildes Region, the research stations Artigas (above left), Great Wall (above right), and Bellingshausen/Frei (below)	87
4.221	Land consumption for buildings in the Fildes Region by owner	88
4.222	Typical stilt construction as displayed by the main building Bellingshausen station (photo: Buesser)	89
4.223	Argentinean refuge hut "Ballve" at right of picture (photo: Buesser)	90
4.224	Chilean field hut "Refugio Ripamonti" (photo: Buesser)	91
4.225	The Chilean field hut complex "Base Ripamonti" in foreground, "Refugio Ballve" in background (photo: Buesser)	92
4.226	Field hut "Rambo" in March 2004 (photo: Buesser)	93
4.227	Site of the field hut "Rambo" after dismantling, remains of the foundations can be seen in the foreground (photo: Buesser)	94
4.228	Plaque at the site of the dismantled hut "Rambo" (photo: Buesser)	95
4.229	Russian field hut "Priroda" (photo: Buesser)	96
4.230	Monthly distribution of visits to the "Priroda" hut 1998-2006	96
4.231	Pattern of visits to "Priroda" field hut through the year, October 1998 – February 2006	97
4.232	Disused huts near "Neftebasa" (photos: Buesser)	98
4.233	Disintegrating huts: a – north of Kitzeh Lake, b – in Biologenbucht (photos: Buesser)	99
	Severely damaged containers on the east coast of the Fildes Peninsula,	99

	a – container near the Ardley Isthmus, b – container south of Great Wall station (photos: Buesser)	
4.235	Network of main routes in the Fildes Region	101
4.236	Marked routes are also used by tracked vehicles (photo: Buesser)	102
4.237	Muddy stretches develop in road dips as the snow thaws. These are difficult to drive through and must often be driven around (photo: Buesser).	102
4.238	Important sections of the road network are cleared of snow if necessary. The way marking is then of particular importance. (photo: Mustafa)	103
4.239	Reasons for journeys between research stations	104
4.240	Proportions of journeys by origin and purpose with numbers of journeys for each research station	105
4.241	Permanent and periodic forms of land use in the Fildes Region	107
4.242	The heavily damaged main routes ("frequent traffic" category) are marked with snow poles (right of picture) (photo: Buesser)	108
4.243	Occasional tracks outside the main routes ("limited traffic" category) (photo: Mustafa)	108
4.244	Use of space by snowmobiles and tracked vehicles on the Fildes Peninsula (pers. comm. O. Sakharov); light blue shading represents areas dominated by snowmobiles	111
4.245	Flight activity by helicopters, small and large airplanes over the Fildes Peninsula and Ardley Island in summer 2003/04 (thin lines: estimated flight routes, thick lines: routes determined by Rangefinder GPS)	112
4.246	Flight activity by helicopters, small and large airplanes over the Fildes Peninsula and Ardley Island in summer 2004/05 (thin lines: estimated flight routes, thick lines: routes determined by Rangefinder GPS)	113
4.247	Flight activity by helicopters, small and large airplanes over the Fildes Peninsula and Ardley Island in summer 2005/06 (thin lines: estimated flight routes, thick lines: routes determined by Rangefinder GPS)	114
4.248	Number of days with flight activity in the Fildes Region, by aircraft type, between 10 December and 26 February (shading: proportion of station aircrafts, including station-based DAP helicopter)	115
4.249	Number of overflights observed over the Fildes Region, between 10 December and 26 February (shading: proportion of station aircrafts, including station-based DAP helicopter)	116
4.250	Number of overflights observed over the Fildes Peninsula and Ardley Island between 20 December and 20 January (data 2000/01 – 2002/03: S. Pfeiffer)	117
4.251	Flight movements at the airport Teniente Marsh between 1997 and 2005 divided according operators nationality (source: DGAC)	118
4.252	Number of Chilean passengers at Teniente Marsh between 1999 and 2005 (source: DGAC)	119
4.253	Sightseeing overflights of the Fildes Peninsula in December 2001 (photo: Peter)	121
4.254	Number of observed instances of flights of Ardley Island which broke the minimum altitude (610 m) and minimum horizontal distance (460 m) from the island laid down by Resolution 2 (2004) XVII ATCM	123
4.255	Measured infringements in summer 2005/06 of the altitude and horizontal distance limits for Ardley Island laid down by Resolution 2	124

	(2004) XVII ATCM (within yellow shaded area)	
4.256	Low-altitude Hercules overflights in January 2006, a – over the Fildes	125
1.2. 50	Strait, and $b - Ardley$ Island; height above the penguin colonies	125
	70 - 90 m (photos: Buesser)	
4.257	Patterns of spatial use of the inner Maxwell Bay by ships of different	126
	types anchoring or lying to in the summer seasons 2003/04, 2004/05	120
	and 2005/06	
4.258	Number of cruise ships entering Antarctic Peninsula waters (source:	128
	www.iaato.org)	
4.259	Number of ship arrivals in Maxwell Bay by type of ship	129
4.260	Landing boats of (a) Bellingshausen station and (b) the supply ship	130
1.2. 00	"Oscar Viel" (photos: Buesser)	150
4.261	Means of transport between stations – inflatable boats of zodiac type	132
1.2. 01	(photo: Buesser)	152
4.262	Frequency of zodiac use by origin. The category "ship" includes all the	134
	subsequent categories	101
4.263	Concentration of shipping in Maxwell Bay on 15.01.2006 (photo:	135
	Pfeiffer)	100
4.264	Location of the Russian Orthodox church erected in 2003/04	137
4.265	Russian Orthodox church erected in 2003/04 in the grounds of the	139
	Russian station Bellingshausen (photo: Buesser)	107
4.266	General overview of the areas affected by airport extension	141
	construction work. The newly-constructed parking area for aircraft is	
	situated south of the runway (shown here as the largest filling area)	
4.267	Detailed view of the areas affected by airport extension construction	142
	work to the south of the Chilean station Frei	1.2
4.268	Trackway laid to quarry No. 3, on the right of the picture a partly	143
	destroyed storm petrel breeding habitat (photo: Peter)	
4.269	Quarry No. 3 with lichen growing on the storm petrel breeding ground	144
	(photo: Peter)	
4.270	Worked-out quarry No. 2 with the partly destroyed storm petrel	146
	breeding ground (photo: Buesser)	
4.271	Vegetation south of Frei station destroyed by material extraction	147
	(photo: Buesser)	
4.272	Tracks of diggers and all-terrain vehicles southwest of the newly built	147
	airplane park, in the foreground a destroyed moss bed (photo: Buesser)	
4.31	Overview of waste water discharges by research stations, permanent	149
	and temporary waters, and water courses of the Fildes Peninsula and	
	Ardley Island	
4.32	Waste water discharge into the sea near Frei station, recognisable by a	151
	reduction of surface tension (photo: December 2004, Buesser)	
4.33	Exposed by low tide, Great Wall's waste water discharge pipe (photo:	152
	December 2004, Buesser)	
4.34	Frequency of different materials amongst the total amount washed up	153
	on the beach	
4.35	Young Elephant Seal with stranded marine debris (photo: Buesser)	154
4.36	Elephant Seal with a neck wound caused by fishing line (photo:	155
	Buesser)	
4.41	Fossiliferous regions and sites of fossil finds	159
4.42	Impression of a bird footprint (scale 100 mm, photo: Grunewald)	160

4.44 4.45 4.46	Impressions of plant remains (photo: Grunewald)	1/1
		161
116	Silicified wood (photo: Grunewald)	161
	Eastern part of Fossil Hill (photo: Grunewald)	163
4.47	Find locality A7-01 (photo: Grunewald)	163
4.48	Find area Rio Madera (photo: Grunewald)	164
4.49	Rich find locality near to the road (photo: Grunewald)	164
4.410	Pieces of silicified wood in front of Escudero station (photo: Grunewald)	165
4.411	Internal structures in silicified wood (photo: Grunewald)	166
4.412	View from the edge of the glacier towards the southwest (photo: Grunewald)	167
4.413	Find location at the edge of the glacier (A7-27) (photo: Grunewald)	168
4.414	Beach ridge complex on the southwest coast of Ardley Island (photo: Mustafa)	171
4.415	Hydrogeological map of the eastern Südpassage with beach ridge complex at the mouth of the valley (after Flügel, 1990)	172
4.416	Test pit for construction material in the beach ridge complex, eastern Südpassage (photo: Buesser)	173
4.417	Lake at the beginning of the thaw (photo: Mustafa)	174
4.418	Lakes, their use as sources of drinking water, and the potential threats	176
4.419	Drinking water extraction from Lago Uruguay (photo: Mustafa)	177
4.51	Chinstrap, Gentoo and Adélie Penguins, birds breeding in the study area (photo: Peter)	177
4.52	Numbers of breeding pairs of Chinstrap, Gentoo and Adélie Penguins on Ardley Island over the last 35 years	178
4.53	Changes in the spatial extent of penguin colonies on Ardley Island	180
4.54	Distribution of colonies of <i>Pygoscelis</i> penguin species on Ardley Island in 1985/86 and during the study period 2003/04 - 2005/06 (GPS measurements). The survey of 2003/04 was carried out on the basis of the 1985/86 data set. To this was then added, in brown, on the basis of arial photographs and manual surveys, every group of nests in which Adelié Penguins had bred.	181
4.55	Location of penguin colonies on Ardley Island (<i>Pygoscelis papua</i> , <i>P. adeliae</i> and <i>P. antarctica</i>) and on the Drake Coast of Fildes Peninsula (exclusively <i>P. antarctica</i> , indicated by arrows)	183
4.56	Southern Giant Petrels (<i>Macronectes giganteus</i>) on the nest (photo: Peter)	184
4.57	Number of breeding pairs (occupied nests) of Southern Giant Petrels in 1984/85 as well as 2003/04, 2004/05 and 2005/06	185
4.58	Breeding success of Southern Giant Petrel in the years 2003-04, 2004/05 and 2005/06 drawn from the numbers of young in the nest in February each year compared to data from the 1980s. The zones N, S, SE and E refer to the information in Tab. 4.52.	187
4.59	Sudden fly-off provoked in Southern Giant Petrels by low altitude overflights by Hercules in the Fildes Strait area (photo: Peter)	188
4.510	Cape Petrel (<i>Daption capense</i>) on the nest (photo: Peter)	188
4.511	Breeding colonies of Cape Petrels in the years 2003/04, 2004/05 and 2005/06	190

	Black-bellied Storm Petrel (<i>Fregetta tropica</i>) breeding areas in the Fildes Region	
4.513	Snowy Sheathbill (<i>Chionis alba</i> , photo: Peter)	193
4.513	Sightings and known breeding places of <i>Chionis alba</i> in the summers	193
	2003/04 to 2005/06	
4.515	Brown Skua (<i>Catharacta a. lonnbergi</i> , left) and South Polar Skua (<i>Catharacta maccormicki</i> , right, photos: Peter)	196
4.516	Numbers of skua breeding pairs on the Fildes Peninsula and Ardley Island in the years 1980/81 to 2005/06	197
4.517	Distribution of skua nests in the Fildes Re zgion during the four years of the study	198
4.518	Kelp Gull (<i>Larus dominicanus</i> , photo: Peter)	199
4.519	Colonies and single nests of Kelp Gull in the summers 2003/04, 2004/05 and 2005/06	200
4.520	Antarctic Tern (<i>Sterna vittata</i> , (photo: Peter)	201
4.521	Breeding localities of Antarctic Tern in the summers 2000/01 to 2005/06	202
4.522	Blue-eyed Shag (<i>Phalachrocorax atriceps</i>), a bird that rarely breeds in the study area (photo: Peter)	203
4.523	An immature Emperor Penguin (<i>Aptenodytes forsteri</i>), a visiting bird in the study area (photo: Peter)	204
4.524	Moulting Macaroni Penguin (Eudyptes chrysolophus, photo: Buesser)	205
4.525	Southern Fulmar (Fulmarus glacialoides, photo: Bellinghausen station)	205
4.526	White-rumped Sandpiper (Calidris fuscicollis, photo: Peter)	206
4.527	Snow Petrel (Pagodroma nivea ,photo: Froehlich)	207
4.528	Cattle Egret (Bubulcus ibis ,photo: Buesser)	207
4.529	Observations of potential breeding and visiting birds in the 2003/04 season	209
4.530	Observations of potential breeding and visiting birds in the 2004/05 season	210
4.531	Observations of potential breeding and visiting birds in the 2005/06 season	211
4.532	Overview of all breeding birds (both colonially and singly breeding) in the 2005/06 season	212
4.533	Southern Elephant Seal haul-out in the Drake Coast area (photo: Peter)	218
4.534	Fur Seal family in the Drake Coast area near the refuge hut "Priroda" (photo: Peter)	219
4.535	Crabeater Seal and a few Fur Seals and Weddell Seals in Hydrographers Cove (photo: Bellinghausen station)	220
4.536	The Leopard Seal is the rarest species of seal in the study area (photo: Pfeiffer).	220
4.537	Newborn Weddell Seal and mother in Hydrographers Cove (photo: Froehlich)	221
4.538а-с	Number of Elephant Seals and Fur Seals at haul-outs	222-224
4.539a,b	Positions of Elephant Seal haul-outs with > 10 individuals in the summer 2004/05 and 2005/06	225-226
4.540	Positions of seal pupping localities on the Fildes Peninsula between 2002 and 2006 (the size of the circles is proportional to the number of newborns)	227
4.541	All 105 lakes of the Fildes Region showing those colonised by the	228

	chironomid Parochlus steinenii]
4.542	Occurrence of fungi of the genus <i>Omphalina</i> on the Fildes Peninsula	220
4.342	(photo: Buesser)	229
4.543	Vegetation map of the Fildes Region as located by GPS in the field	230
4.345	seasons 2004/05 and 2005/06. The individual patches are characterised	250
	by a major genus from the plant association in the legend.	
4.544	Vegetation map of Ardley Island. The legend lists the dominant genera	231
4.344	of the plant associations, by which the individual patches were	231
	categorised and their positions mapped by GPS in 2004/05.	
4.545	Vegetation map of the central Fildes Peninsula mapped by GPS in	232
4.545	2004/05 and 2005/06. Individual patches are each characterised by a	232
	major genus from the plant associations listed in the legend.	
4.546	Vegetation on frost-patterned ground in the Fildes Region (photo:	233
4.340	Buesser)	255
4.547	Detail of the southwestern part of King George Island with the	234
4.347	neighbouring Dart Island and Two Summit Island in the Fildes Strait	234
4.548	Western part of Dart Island (photo: Pfeiffer)	234
4.549	Typical occurrence of plants on Dart Island. Sanionia uncinata	234
4.349	associated with Deschampsia antarctica, Syntrichia princeps and	233
	Polytrichastrum alpinum (photo: Pfeiffer)	
4.550	Polytrichastrum alpinum (piloto: Frence) Polytrichastrum alpinum, Sanionia uncinata and Prasiola crispa in a	235
4.330	Southern Giant Petrel nesting area (photo: Pfeiffer)	255
4.551	Species association on rocky areas involving the genera <i>Caloplaca</i> ,	236
н. <i>ЭЭ</i> 1	<i>Xanthoria, Haematomma</i> and other crustose lichens (photo: Pfeiffer)	250
4.552	Western part of Two Summit Island. In the foreground, groups of	236
1.51 52	Southern Giant Petrel nests and extensive <i>Prasiola crispa</i> patches.	250
	Moss-carpets occur in protected, flatter areas. Scree slopes are	
	dominated by <i>Usnea</i> communities (photo: Pfeiffer)	
4.553	Distribution and density of <i>Deschampsia antarctica</i> individuals in the	238
	Fildes Region, plotted in 1984/85 by Gebauer et al. 1987	
4.554	Distribution and density of <i>Deschampsia antarctica</i> individuals in the	239
	Fildes Region, plotted in 2000/01 by Gerighausen et al, 2003	
4.555	Distribution and density of <i>Deschampsia antarctica</i> individuals in the	240
	Fildes Region, plotted in 2004/05 and 2005/06 as part of this study	
4.556	Colobanthus quitensis is probably represented by only a single	241
	individual in the Fildes Region. (photo: Buesser)	
4.557	Fresh footprint damage in moss, Fildes Peninsula (photo: Buesser)	243
4.558	Tracks, possibly several years old, made by tracked vehicles in moss,	243
	Fildes Peninsula (photo: Buesser)	
4.559	New tracks of all-terrain and tracked vehicles in moss, Valle Klotz,	244
	Fildes Peninsula (photo: Buesser)	
4.560	Pedestrian and vehicle tracks in the grounds of the Russian station	244
	Bellingshausen (photo: Sakharov)	
4.561	Damage to vegetation cover by Fur Seals during moulting on the Fildes	245
	Peninsula (photo: Buesser)	
4.562	Dead rat found on the Fildes Peninsula 2003/04, probably brought in	247
	with timber imported from Russia for the building of the Russian	
	church in the grounds of Bellingshausen station (photo: Buesser)	
4.563	Alien grass species in the grounds of the Chinese station Great Wall	247
	(Photo: Buesser)	

4.564	<i>Deschampsia</i> sp. in the grounds of the Chinese station Great Wall (February 2006, diameter of lens cap 72 mm, photo: Buesser)	248
4.565	A second alien grass species in the grounds of the Chinese station Great Wall (February 2006, diameter of lens cap 72 mm, photo: Buesser)	248
4.566	Unidentified grass species in the grounds of the Chinese station Great Wall (February 2006, diameter of lens cap 72 mm, photo: Pfeiffer)	249
4.567	Removal of an alien grass species from the grounds of the Chinese station Great Wall (February 2006, photo: Pfeiffer)	249
4.568	Penguin research on Ardley Island: (a) Chilean and German scientists weighing a Gentoo Penguin chick, (b) Chilean scientists attaching a flipper band to a penguin (photos: Pfeiffer)	251
4.569	Vegetation survey by researchers on the project (Photo: Pfeiffer)	251
4.570	Number of days when there were scientific visitors on Ardley Island during the summer months (not including Chilean scientists from INACH)	252
4.61	Tourist landing sites on King George Island with the maximum and minimum figures for visitor landings during the last 10 years (ship-based tourism 1995/96 to 2005/06, source: www.iaato.org,)	254
4.62	Preparation of the course on the day before the marathon on the Fildes Peninsula. Red tags mark the distances (white arrows, photo: Buesser)	256
4.63	Course of the marathon on the Fildes Peninsula in February 2005	257
4.64	Start of the marathon in the Russian station Bellingshausen, Fildes Peninsula, February 2005 (photo: Buesser)	258
4.65	Marathon runners on the track between the Chinese and the Chilean Stations, Fildes Peninsula, February 2005 (photo: Buesser)	258
4.66	Use of space by people on foot in the Fildes Region as represented by the <i>visitor index</i>	259
4.71	Proportion of the personnel from each station who responded to the questionnaire $(n = 216)$	264
4.72	Reasons given for stays in the Antarctic ($n = 211$, including multiple answers, 82 % of those responding gave one or two reasons)	266
4.73	Presentation of the interests of station personnel and of what they have already learned from reading about various themes specific to the Antarctic ($n = 214$)	266
4.74	Proportional representation of station personnel's free time activities other than those in their own stations $(n = 206)$	267
4.75	Temporal distribution of four possible types of free time activity by station personnel outside the grounds of their own stations $(n = 216)$	268
5.11	Remnants of a wrecked ship on the beach south west of the Uruguayan station Artigas (Photograph: Buesser)	272
5.21	The influence of human activity on breeding birds in the Fildes Region. Investigated (filled) and suspected (open). Factors are categorised by their strength of their action (red = "high", yellow = "intermediate", green = "limited"; expanded from Pfeiffer, 2005)	280
5.22	Spatial distribution of sea birds and seals in the Fildes Region as represented by the wildlife index	282
5.23	Spatial distribution of areas of potential conflict produced by combining the visitor pressure (visitor index) and the occurrence of seals and sea birds (wildlife index) in the Fildes Region	283
5.24	Percentage distribution of ship-days, presence of one or more ships in	285

	Maxwell Bay, categorised by their major purpose (1 = research, $2 = \text{logistic}$, $3 = \text{tourism}$, $4 = \text{security}$); (total n = 157 ship-days; 35 in 79 days of observation in 2003/04, 55 days in 2005/05 and 67 days in 2005/06)	
6.21	Map with a proposed visitor zone, landing sites, access routes, sights, and known former camp sites of the Fildes Region	303
7.11	Possible boundaries of a Maxwell Bay ASMA	311

VI. List of tables

1.31	Previous stays by project members in the Fildes Region before the start of the project; A – Ardley Island, B – Russian station Bellingshausen, G - Chinese station Great Wall	3
2.31	Vulcanite stratigraphy in the South Shetland Islands from the Upper Cretaceous to the Lower Tertiary (Smellie et al., 1984)	10
2.32	Stratiographically the rocks of the Fildes Peninsula belong to the Fildes Formation which is further divided into three sections (Smellie et al., 1984).	11
2.51	Monthly averages (for December, January, February) of selected climatic parameters during the project's field work as measured at Bellingshausen station (AARI, 2006) with comparison of these with the long-term mean and extreme values for 1968/69 to 2005/06. Values in blue are higher, and red values lower, than the long-term mean.Values in bold lie outside the rms errors or the standard deviation.	23
3.41	Classification of the vegetation of the Fildes Region by using the plant sociology scheme of "subformations" with subsidiary "associations" and "sociations" following Ochyra (1998) and Lindsay (1971)	44
3.71	Weighting factors used in calculating the faunal index (the differentiation of seals into those breeding and those moulting hair or skin is based on their condition in the period December to March).	50
4.11	Stations on King George Island (source: <u>http://www.comnap.aq/facilities</u>)	51
4.21	List of measurements of noise levels from anthropogenic sources in bird colonies in the Fildes Region (noise level measuring instrument: Volcraft 322, data from Pfeiffer (2005) on windless days, Beaufort scale < 2)	85
4.22	Number of journeys per route	106
4.22 4.23	Number of journeys per route Land use categories as proportions for the Fildes Peninsula and Ardley Island	106 109
4.23	Number of journeys per route Land use categories as proportions for the Fildes Peninsula and Ardley Island Overview of the increasing number of flights over the Fildes Peninsula between 20 December and 20 January of the years 2000/01 to 2005/06	109 117
4.23	Number of journeys per route Land use categories as proportions for the Fildes Peninsula and Ardley Island Overview of the increasing number of flights over the Fildes Peninsula	109
4.23	Number of journeys per route Land use categories as proportions for the Fildes Peninsula and Ardley Island Overview of the increasing number of flights over the Fildes Peninsula between 20 December and 20 January of the years 2000/01 to 2005/06 Development of air tourism by the company "Aerovías DAP" between Punta Arenas and KGI (with Beechcraft King Air A100 and Dash-7 aircraft). Comparison of IAATO information with data from the project	109 117
4.23 4.24 4.25	Number of journeys per route Land use categories as proportions for the Fildes Peninsula and Ardley Island Overview of the increasing number of flights over the Fildes Peninsula between 20 December and 20 January of the years 2000/01 to 2005/06 Development of air tourism by the company "Aerovías DAP" between Punta Arenas and KGI (with Beechcraft King Air A100 and Dash-7 aircraft). Comparison of IAATO information with data from the project (non-tourist flights bracketed) Overflights of the Antarctic Peninsula by jet aircraft and observations of overflights of the Fildes Region Number of ships recorded in Maxwell Bay during the study period (10 Dec. to 26 Feb.), in parentheses the total number of ships of each different type	109 117 120
4.23 4.24 4.25 4.26 4.27 4.28	Number of journeys per route Land use categories as proportions for the Fildes Peninsula and Ardley Island Overview of the increasing number of flights over the Fildes Peninsula between 20 December and 20 January of the years 2000/01 to 2005/06 Development of air tourism by the company "Aerovías DAP" between Punta Arenas and KGI (with Beechcraft King Air A100 and Dash-7 aircraft). Comparison of IAATO information with data from the project (non-tourist flights bracketed) Overflights of the Antarctic Peninsula by jet aircraft and observations of overflights of the Fildes Region Number of ships recorded in Maxwell Bay during the study period (10 Dec. to 26 Feb.), in parentheses the total number of ships of each different type Number of days on which landing boats and ships' tenders were in use categorised by boat operator	109 117 120 121 127 131
 4.23 4.24 4.25 4.26 4.27 4.28 4.29 	Number of journeys per route Land use categories as proportions for the Fildes Peninsula and Ardley Island Overview of the increasing number of flights over the Fildes Peninsula between 20 December and 20 January of the years 2000/01 to 2005/06 Development of air tourism by the company "Aerovías DAP" between Punta Arenas and KGI (with Beechcraft King Air A100 and Dash-7 aircraft). Comparison of IAATO information with data from the project (non-tourist flights bracketed) Overflights of the Antarctic Peninsula by jet aircraft and observations of overflights of the Fildes Region Number of ships recorded in Maxwell Bay during the study period (10 Dec. to 26 Feb.), in parentheses the total number of ships of each different type Number of days on which landing boats and ships' tenders were in use categorised by boat operator Number of days on which station zodiacs were in use categorised by station of origin	109 117 120 121 127
4.23 4.24 4.25 4.26 4.27 4.28	Number of journeys per route Land use categories as proportions for the Fildes Peninsula and Ardley Island Overview of the increasing number of flights over the Fildes Peninsula between 20 December and 20 January of the years 2000/01 to 2005/06 Development of air tourism by the company "Aerovías DAP" between Punta Arenas and KGI (with Beechcraft King Air A100 and Dash-7 aircraft). Comparison of IAATO information with data from the project (non-tourist flights bracketed) Overflights of the Antarctic Peninsula by jet aircraft and observations of overflights of the Fildes Region Number of ships recorded in Maxwell Bay during the study period (10 Dec. to 26 Feb.), in parentheses the total number of ships of each different type Number of days on which landing boats and ships' tenders were in use categorised by boat operator Number of days on which station zodiacs were in use categorised by	109 117 120 121 127 131
 4.23 4.24 4.25 4.26 4.27 4.28 4.29 4.210 4.211 	Number of journeys per route Land use categories as proportions for the Fildes Peninsula and Ardley Island Overview of the increasing number of flights over the Fildes Peninsula between 20 December and 20 January of the years 2000/01 to 2005/06 Development of air tourism by the company "Aerovías DAP" between Punta Arenas and KGI (with Beechcraft King Air A100 and Dash-7 aircraft). Comparison of IAATO information with data from the project (non-tourist flights bracketed) Overflights of the Antarctic Peninsula by jet aircraft and observations of overflights of the Fildes Region Number of ships recorded in Maxwell Bay during the study period (10 Dec. to 26 Feb.), in parentheses the total number of ships of each different type Number of days on which landing boats and ships' tenders were in use categorised by boat operator Number of days on which station zodiacs were in use categorised by station of origin Total use of land during construction of the airport extension derived from area measurements by GPS Estimated number of storm petrel breeding pairs before the extraction of building material	109 117 120 121 121 127 131 133 140 146
 4.23 4.24 4.25 4.26 4.27 4.28 4.29 4.210 	Number of journeys per route Land use categories as proportions for the Fildes Peninsula and Ardley Island Overview of the increasing number of flights over the Fildes Peninsula between 20 December and 20 January of the years 2000/01 to 2005/06 Development of air tourism by the company "Aerovías DAP" between Punta Arenas and KGI (with Beechcraft King Air A100 and Dash-7 aircraft). Comparison of IAATO information with data from the project (non-tourist flights bracketed) Overflights of the Antarctic Peninsula by jet aircraft and observations of overflights of the Fildes Region Number of ships recorded in Maxwell Bay during the study period (10 Dec. to 26 Feb.), in parentheses the total number of ships of each different type Number of days on which landing boats and ships' tenders were in use categorised by boat operator Number of days on which station zodiacs were in use categorised by station of origin Total use of land during construction of the airport extension derived from area measurements by GPS Estimated number of storm petrel breeding pairs before the extraction of	109 117 120 121 121 127 131 133 140

4.41	Lakes used as sources of drinking water for the stations	175					
4.51	Overview of penguin breeding success on Ardley Island	182					
4.52	Number of juvenile Southern Giant Petrel in the nest, February 2004-06 in the Fildes Region (see also Fig. 4.57)						
4.53	Number of breeding areas of Wilson's Storm Petrel (<i>O. oceanicus</i>) and Black-bellied Storm Petrel (<i>F. tropica</i>) categorised by estimated number of breeding pairs						
4.54	List of all bird species recorded in the Fildes Region (<i>cf.</i> Rauschert et al. 1987; Peter et al. 1988; Nadler & Mix 1989; Lange & Naumann 1989)						
4.55	Effects of human activity on the heart rate (physiology) and behave of Southern Giant Petrels and skuas (Brown and South Polar combined) in the Fildes Region compared with the effects of natural stressors (interactions with predators and conspecifics) (classification $1 =$ "low", 2 = "medium", $3 =$ "strong"). The reactions of breeding birds from areas of both low and high human activity are presented. Results for samples of fewer than five birds are bracketed. (from Pfeiffer, 2005)	214					
4.56	Results of the monthly seal counts on the Fildes Peninsula and Ardley Island in January/February 2004	216					
4.57	Results of the monthly seal counts on the Fildes Peninsula and Ardley Island from December 2004 to March 2005	216					
4.58	Results of the monthly seal counts on the Fildes Peninsula and Ardley Island from December 2005 to March 2006	217					
4.59	Results of the monthly seal counts on the Fildes Peninsula and Ardley Island from April to October 2006	217					
4.61	Consequences of tourist activity in general and specifically for the Fildes Region	262					
4.71	Demographic and other parameters of the personnel from stations on the Fildes Peninsula who took part in the questionnaire	265					
4.72	Results of the enquiry questionnaire on various aspects of management. Trends were tested by chi-squared test of the values obtained against the expectation of 50 % in each direction (with combination of the categories "disagree" and "strongly disagree" and the categories "agree" and "strongly agree". Values in bold are significantly different from expected at $p < 0.05$.	269					
5.11	Estimation of the assets to be protected of the Fildes Region on the basis of the values available. Value or importance for the Antarctic categorised as $1 = \text{``low''}, 2 = \text{``medium''}, 3 = \text{``high}$	273					
5.12	Matrix of assets to be protected and values for the Fildes Region in terms of Antarctic-wide quality criteria. Value categorised as $1 = \text{``low''}$, $2 = \text{``medium''}$, $3 = \text{``high''}$ (after SCAR, 2001)	274					
5.21	Ranking of the potential risks posed by current human activities in the Fildes Region	287					
5.22	Estimation of the environmental risks in the Fildes Region with the inclusion of both natural and anthropogenic influences as well as the risks to be expected in the future in the absence of additional management measures. Increased future environmental risks are given in red. (<i>cf.</i> Jezek & Tipton-Everett, 1995)	288-289					

1. Introduction

1.1. Background to the proposal

The Antarctic Continent and the Southern Ocean are unique in their biological, geological and hydrological properties. This uniqueness was recognised by several states who, in 1959, signed the Antarctic Treaty. The protection afforded to the Antarctic flora and fauna, and to sites of special scientific interest, has been fundamental to maintaining the wilderness value of the Antarctic and for work in ecosystems largely unaffected by human activities. Likewise fundamental has been the implementation of active environmental protection measures in areas of human use (see Antarctic Treaty, EP, AUG <u>http://www.umweltbundesamt.de/antarktis/</u>).

The Antarctic Peninsula and the surrounding island groups contain much of the Antarctic's richness in terrestrial animals and plants (*e.g.* Convey, 2001). In consequence, therefore, many Treaty Parties have strong scientific interests in this area. At the same time, this region is the most heavily used by tourists in Antarctica. The reasons for this intense human activity (scientific, logistic, and tourist) lie in; (1) the region's nearness to South America, *i.e.* good accessibility, (2) the mild climate compared to other regions, (3) the relatively high biodiversity, (4) the limited amount of pack ice during the summer months and (5) the concentration of research stations consequent on these factors.

King George Island, the largest island of the South Shetland Archipelago, carries a particularly high density of research stations and field huts. This is particularly so of the south and southwest of the island. Those on the Fildes Peninsula are the Chilean "Profesor Julio Escudero" and "Presidente Eduardo Frei Montalva" stations, the Chinese "Great Wall Station", Russian "Bellingshausen", and Uruguayan "Base Científica Antártica Artigas". The Chilean airport is also in this area. In consequence, the logistic activities of the entire region are concentrated in this locality. During the summer months, about 250 station personnel are active on the Fildes Peninsula and the surrounding islands (hence forward "Fildes Region"). Research is not confined to the protected areas ASPA No. 125 and ASPA No. 150 but takes place predominantly in the vicinity of the research stations. Scientific fieldwork, station operation, and the transport of people and cargo thus frequently occur at the same time and in the same space. In addition, station personnel, international delegations and tourists visit the research stations and sites of natural interest, and large-scale events, such as marathons, also take place.

The Fildes Region is also home to protected species and special species communities. There are, in addition, sites of particular geological and historical value. The co-occurrence of these features and the heavy human activity in the Region leads to conflicts of interest between research, logistics, and tourism on the one hand, and environmental protection and nature conservation on the other. The monitoring (largely limited to counting the number of breeding pairs of particular bird species) and management implemented so far, have not been commensurate with the complexity of human activity in the Fildes Region.

1.2. Aims and content of the proposal

The aims of this study are to determine the scientific base lines for the biotic and abiotic parameters of the area and to quantify the human activity and the environmental problems of the region. The results of the study will feed into a risk analysis from which proposals will be made for the necessary management measures.

The area of the investigation is described (Sec. 2.) and the methods used follow in detail. All the data assembled in the study is presented (Sec. 3.). The use of the area and the temporal pattern of infrastructure use and construction activities are documented. The occurrence of waste, organic waste and oil contamination is mapped and the results of an enquiry into current waste management by the research stations are presented. The study also included estimation of the noise and gas emissions in both terrestrial and marine environments. The spatio-temporal pattern of land, air and sea traffic was also observed, and measured in detail, for the first time in the Fildes Region. The searches undertaken revealed new fossil exposures and these are detailed along with, in addition, the importance of beach ridges in the region. The distribution and abundance of animals and plants in the region are presented in detail (Sec. 4.5.) and compared with previous studies in order to reveal population changes. Individual sub-sections indicate the extent of the effects of human activities on the animals and plants of the region. An enquiry among research station personnel revealed new information about their free-time activities and about their attitudes to environmental education and environmental protection measures in the region. The data produced by the study are discussed (Sec. 5.) within the framework of an analysis of the risks posed to the values of the Fildes Region by the various potential threats. The analysis focuses on the different interests of nature- and environmental-protection, science, logistics and tourism. Additional proposals are made, based on current management, for the reduction of conflicts between these interests (Sec. 6). The final section consists of a proposal for a management plan for an "Antarctic Specially Managed Area" (ASMA). This proposal might function as a framework for future discussions of the International Working Group of the CEP.

1.3. Previous research in the region

Researchers of the Polar and Bird Ecology Group have been working regularly on King George Island since 1983. These investigations have not only taken place during the summer but in winter too (Tab. 1.3.-1). They concentrated on the ecology of the birds, seals, and vegetation of the Fildes Region, directly and in relation to the anthropogenic influences of intensive station operations, transport and scientific activity.

During the 1980s, German scientists were able to collect base line data before, and during the early stages of, the increase of anthropogenic influence to current levels (Bannasch & Odening, 1981; Bannasch et al., 1984; Lorenz, 1984; Peter et al., 1986; Gebauer et al., 1987; Rauschert et al., 1987; Kaiser et al., 1988; Mönke & Bick, 1988; Peter et al., 1988a, b; Nadler & Mix, 1989; Peter et al., 1989; Kaiser et al., 1990; Peter et al., 1990; Lange & Naumann, 1990; Peter et al., 1991; Kaiser 1995). This information provides an important comparison with the current level of threat. Then, after the return of the last members of the 1990 expedition, a long-term research programme of the Vertebrate Research group (FWF) of the Tierpark Berlin was finished on King George Island as part of the restructuring of the GDR Academy of Sciences. Thereafter, as far as German scientists are concerned, various studies and practical work have been carried out in the research area as well as Diploma and PhD programmes under the direction of H.-U. Peter (Tab. 1.3.-1, Welcker & Peter, 1999; Welcker, 2000; Pfeiffer et al., 2001; Hahn et al., 2003; Pfeiffer 2005). In summer 2000/01, during a student excursion, it was possible to start large-scale GIS-based collection of data on the fauna and flora (Quellmalz 2001, Peter et al., 2001a, b; Peter et al., 2002a, b; Wang & Peter, 2002a, b; Gerighausen et al., 2003).

	1983/85	93/94	94/95	96/97	98/99	99/00	00/01	01/02	02/03
C. Buesser							G, B	G	
O. Mustafa							В		
HU. Peter	В	A, B	А	В	В		В	В	
S. Pfeiffer							G	A, B, G	В
K. Reinhardt		A, B							
M. Ritz								G	
J. Welcker					В	В			В
H. Wemhoff				В					

Tab. 1.3.-1: Previous stays by project members in the Fildes Region before the start of the project; A - Ardley Island, B - Russian station Bellingshausen, G - Chinese station Great Wall

Between 1999 and 2002, research was carried out on the South Shetland Islands under a research and development plan of the UBA (FKZ 29819 159 UFO-Plan 1998) (Pfeiffer & Peter, 2003). Not only were basic data and environmental indicators obtained during this project but concrete suggestions were also made for the development of management plans covering areas used by tourists.

Some environmental studies had previously been carried out for the Fildes Region (*e.g.* Krzyszowska, 1993; Chupin, 1997; Li & Li, 1997; Zhao & Xu, 2000).

On Ardley Island extensive behavioural, eco-physiological and demographic studies have been conducted on all three of the penguin species locally present (*e.g.* Müller-Schwarze & Müller-Schwarze, 1975; Leyton & Valencia, 1983; Valencia & Sallaberry, 1983; Yanez et al., 1984; Sallaberry et al., 1987; Shuford & Spear, 1988; Ulbricht & Zippel, 1994; Wilson et al., 1998; Wilson et al., 1999; Soave et al., 2000). However, scientific field work in the study area also covered other animal species, and botanical, marine, and geological themes (*e.g.* Krylov, 1968; Covacevich & Lamperein, 1970, 1972; Simonov, 1973; Guzmán & Redon, 1981; Covacevich & Rich, 1982; Kamenev, 1987; Andreev, 1988, 1989; Fensterseifer et al., 1988; Mäusbacher, 1991; Novoatti, 1993; Shen, 1994a; Hu, 1997; Chen & Ahti, 1999; Huang et al., 1999; Zhao & Li, 1999; Jiang et al., 2000; Smykla et al., 2005).

Basic topographical data were already available in the KGIS project databank and have been made available for multidisciplinary use (Vogt et al., 2004).

1.4. International and national collaboration

Germany informed the community of Antarctic Treaty Parties about the aims and content of the current research project as early as 2004 (ATCM, 2004e) and reported their progress in the following year (ATCM, 2005g). Additional publications followed in the immediately subsequent years (*cf.* ATCM, 2006j, ATCM 2007c, d – see also Appendix 8 a-e).

Over the decades, intensive scientific co-operation has occurred locally on the Fildes Peninsula because of the high density of research stations. On Ardley Island particularly, scientists of several nations have carried out research on the penguin colonies.

We have worked closely with José Valencia in the context of a co-operation agreement with INACH (DLR-Project CHL 01/016), and over the last two years we have also worked with Maria José Rosello and Alejandro Simeone. We exchanged relevant data on the size and distribution of colonies and breeding success.

From the 1980s to the present day we have co-operated closely with the Russian Arctic and Antarctic Institutes and the Russian Antarctic Expedition, mainly at the logistical level (Victor Pomelov, Maria Gavrilo). In this connection we should especially like to thank the long-serving head of the Russian Bellingshausen Station, Oleg Sakharov, who accommodated us in his station and without whom many things would not have been possible, including the scientific workshop in Bellingshausen in late January/early February 2006.

We have, furthermore, worked together with Russian scientists from various institutes (Igor Chupin, Museum Barnaul, and Mikhail Andreev, Russian Academy of Sciences, Komarov Institute, St. Petersburg).

Ron Lewis-Smith (British Antarctic Survey, Cambridge) assisted in identifying lichens and introduced plant species. Ji Hee Kim (Korea Polar Research Institute) gave us the benefit of her experience of the surroundings of King Sejong Station and supported us in learning methods to map vegetation distribution.

We co-operated with the Second Oceanographic Institute, Hangzhou, China (Zipan Wang, in co-operation with Xiaoping Pang) within the framework of a BMBF-DLR Project.

We have been in close contact with our Polish colleague from Krakow (Ryszard Ochyra) regarding the identification of mosses.

Within Germany we recognise the excellent collaboration with the UBA (Fritz Hertel and Heike Herata, further Antje Neumann and Michaela Mayer, both formerly of the UBA), as well as collaboration with the members of the research support committee, who made very constructive suggestions (e.g. by Hartwig Gernandt, AWI). Of the committee members we should especially like to mention also Steffen Vogt, leader of the SCAR KGIS project, with whom we have worked very closely.

In addition, AWI Bremerhaven supplied us, as always, with polar clothing and was also partly responsible for organising the transport logistics.

Joachim Zündorf, Herbarium Haussknecht, Jena, was kind enough to undertake the identification of the plant material we had collected.

Last but not least we thank our colleagues Anne Froehlich, Uwe Grunewald, Steffen Hahn, Tiemo Kahl, Markus Ritz and Elke Wolska-Böhm for their support in the field and in preparing data.

2. Study area

2.1. Location of the study area

The Fildes Peninsula, as well as Ardley Island off its shores, are situated southwest of King George Island (Fig. 2.1.-1). KGI is the largest of the South Shetland Islands, measuring approx. 1,400 km². The South Shetland Islands stretch from the southwest to the northeast between $61^{\circ}00'$ and $63^{\circ}30'$ S, and between $63^{\circ}00'$ and $54^{\circ}00'$ W. They lie parallel to the coast of the Antarctic Peninsula at a distance of ~120 km. The group of islands is separated from the coast by the Bransfield Strait (Mäusbacher, 1991), which is up to 2,000 m deep.

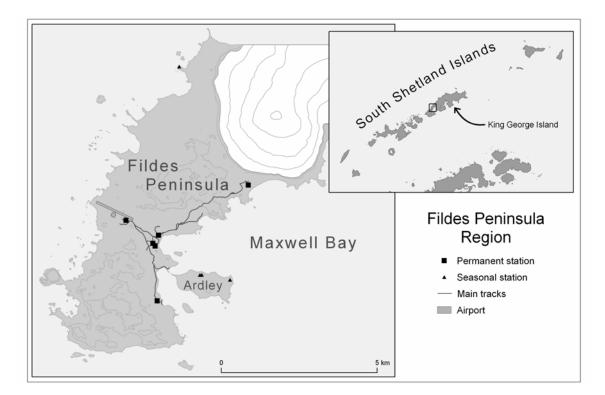


Fig. 2.1.-1: King George Island and the Fildes Peninsula

In common with the other larger islands of the South Shetlands, King George Island is almost completely glaciated. Ice covers more than 92 % of the island's surface. The highest point on the island, 705 m above sea level, is also covered in ice (Braun & Hock, 2004).

The approximately 29 km² Fildes Peninsula is the largest ice-free area of the island. It is situated at latitude $62^{\circ}08'$ to $62^{\circ}14'S$ and longitude $59^{\circ}02'$ to $58^{\circ}51'W$. Ardley Island is 1.2 km² and lies off the southeast coast of the Fildes Peninsula. At low tide the island

may be reached on foot from the Fildes Peninsula via an isthmus ~ 400 m long. The Fildes Peninsula is bordered to the northeast by the Collins Glacier, to the north and west by the Drake Passage, to the southeast by Maxwell Bay – an extension of the Bransfield Strait, and to the south by the Fildes Strait. This strait is only 400 m wide and bounded on the further side by Nelson Island (Fig. 2.1.-2).

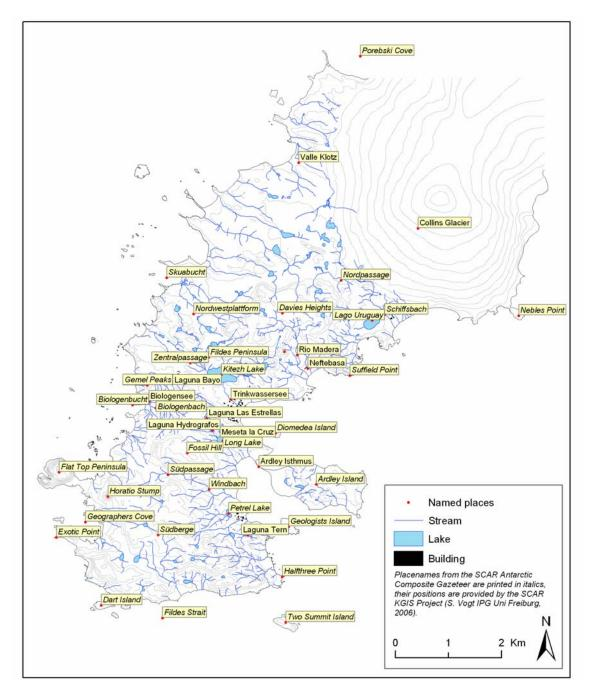


Fig. 2.1.-2: The Fildes Region, positions and names of localities mentioned in the text

2.2. Relief

The underwater topography of the Fildes Peninsula coasts is very asymmetrical. Whereas the west coast abutting the Drake Passage adjoins an extensive, flat wave-cut platform in water just a few meters deep, the seabed of Maxwell Bay falls steeply away from the east coast, down to a depth of 300 m at the entrance to the bay (Mäusbacher, 1991; *cf.* V: place names used).

The terrestrial relief of the Fildes Peninsula is very varied and, according to Mäusbacher (1991), can be divided into the following large areas:

- The *Südberge* reach heights of between 80 and 165 m. Horatio Stump, 165 m high and situated in the west of this section, is the highest elevation of the Peninsula. The watershed lies fairly far to the west, so that most valleys are orientated towards Maxwell Bay or Fildes Strait.
- The *Davies Heights* also have elevations of between 80 and just 160 m. However, in contrast to the Südberge, elevations over 120 m cover a larger proportion of the surface. A very marked step can be seen on all sides.
- The *Zentralpassage* connects the west and east coasts at a height of 30 m at most, between the Südberge and the Davies Heights. The largest lake of the island, Kitezh Lake, is in this area. Its catchment ends just ~50 m from the west coast, while the trough-like continuation of Biologenbucht runs almost parallel to it almost as far as the east coast.
- The *Nordwestplattform* is 30 to 40 m high. It is cut, particularly in the northern part, by several valleys running in a westerly direction. Between these valleys, the platform usually reaches right to the sea where it forms a coastline of cliffs of up to 40 m in height.
- The *Nordpassage* lies between the Collins Glacier and Davies Heights, with elevations of up to 40 m. Lago Uruguay, the second-largest lake of the island, is in this area. This area is responsible for the drainage of the southwestern part of the Collins Glacier.
- *Ardley Island* mainly has altitudes of 20 to 40 m. The crest of a hill in the central part of the island is the only place where an altitude of just over 60 m is reached.

2.3. Geology

2.3.1. Geological overview of King George Island and Fildes Peninsula

King George Island and neighbouring Nelson Island are made up of different tectonic blocks, through which three extensive longitudinal faults run north-east to south-west, together with a number of minor transverse faults which run north to south and north-west to south-east (Fig. 2.3.-1). One of the smaller northwest to southeast transversal faults lies in the Fildes Strait between the two islands (Fig. 2.3.-2).

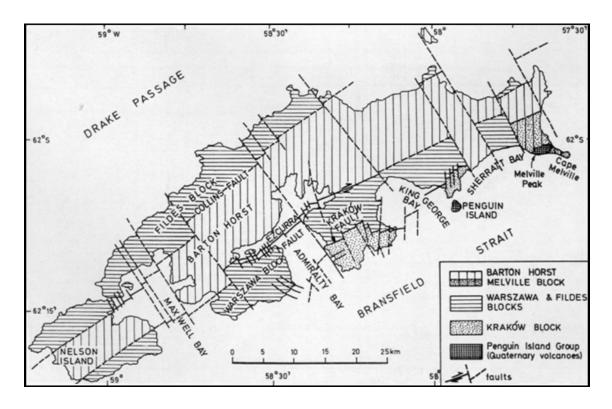


Fig. 2.3.-1: Map of the geological structure of King George Island and the neighbouring Nelson Island on the southwest (after Birkenmajer, 1989)

The Fildes block to the north is down-faulted in relation to the neighbouring Barton horst and is bordered by the Collins fault, a probable strike-slip fault. The Barton horst in turn has on its southern border the right lateral Ezcurra fault zone and the Warzawa block, likewise down-faulted. Next to this is the Kraków fault zone, which lies furthest south and represents a normal fault. The Kraków fault zone separates the Warzawa block from the Kraków block (Birkenmajer, 1989).

The significant differences in the nature of the rocks lead to the conclusion that largescale dislocation has taken place. All three of the larger blocks (Fildes block, Barton horst and Warzawa block) continue to the southwest on the islands Nelson, Robert, Greenwich and Livingston (Birkenmajer, 1989).

Due to the current heavy glaciation, little is known about the geological connections between the individual stratigraphic sequences on King George Island. The geological outcrops on King George Island currently accessible and the accessible sites on the other South Shetland Islands consist of rocks from the late Cretaceous to the early Tertiary period (Smellie et al., 1984).

Unit	Location	Type area	Major lithological	Age
			characteristics	
Hennequin	King George Island,	Point	Fine-grained and glassy	Early Tertiary
Formation	mainly east of	Hennequin,	hypersthene-augite-	(Eocene –
	Admiralty Bay	King George	andesites; rare basaltic	Oligocene)
		Island	andesites and dacites	
Fildes	Mainly King George	Fildes	Weathered olivine-	Early Tertiary
Formation	Island, west of	Peninsula,	basalts and basaltic	(Palaeocene -
	Admiralty Bay; also	King George	andesites; rare	Eocene)
	Stansbury Peninsula	Island	pyroxene-andesites and	
	and other outcrops on		dacites	
	eastern Nelson Island			
Coppermine	North-eastern	Coppermine	Usually fresh olivine-	Late
Formation	Livingston Island to	Peninsula,	basalt lavas; rare	Cretaceous
	Robert Island;	Robert Island	basaltic andesites and	
	possibly includes		pyroxene-andesites;	
	some of the outcrops		multiple intrusions	
	of altered volcanic			
	rocks on southern			
	Robert and Greenwich			
	islands			

Tab. 2.3-1: Vulcanite stratigraphy of the South Shetland Islands from the Upper Cretaceous to the Lower Tertiary (Smellie et al., 1984)

The major part of the visible rock strata and outcrops on King George Island are situated along the bays on the southern part of the island, in particular Admiralty Bay and Maxwell Bay (Birkenmajer, 1989). The rocks in this area are thus divided lithologically (after Smellie et al., 1984) into three units (Tab. 2.3.-1).

As Smellie et al. (1984) reported, there was volcanic activity in several places on King George Island at more or less the same time during the Early Tertiary. As a result of this activity, the stratigraphy on King George Island is characterised mainly by various volcanic and volcani-clastic deposits (Tab. 2.3.-2). A few plugs remain from this early volcanic activity. These are distributed over the whole island, for example at Three

Brothers Hill, Jardine Peak and Esther Nunatak. The plugs Flat Top and the Gemel Peaks represent former centres of eruption within the Fildes Peninsula (Smellie et al., 1984).

The southern part of the Fildes Peninsula is marked morphologically by varied elevations. Some of these elevations are plugs and they represent relics of the volcanic activity in the area, particularly during the Tertiary. The most striking elevations of the Fildes Peninsula – Flat Top and Horatio Stump, also belong to this category.

Tab. 2.3.-2: Stratigraphically the rocks of the Fildes Peninsula belong to the Fildes Formation, which is further divided into three sections. (from Smellie et al., 1984)

Member	Description	Field Relationships		
Upper	Fine-grained aphyric and micro-	Top of sequence not exposed;		
Member	porphyric andesite and dacite lavas	conformably overlies the middle		
		member		
Middle	Mainly volcaniclastic rocks (locally	Base of sequence not exposed; down-		
Member	plant-bearing) with few basalt and	faulted against the lower member		
	basaltic andesite lavas			
Lower	Coarsely porphyritic basalt and basaltic	Neither base nor top of sequence		
Member	andesite lavas interbedded with laterally	exposed		
	impersistent volcaniclastic rocks (some			
	with plant fossils)			

As can be seen on the geological map (Fig. 2.3.-2; Smellie et al. 1984), the southern part of the Fildes Peninsula is principally covered by basaltic lavas, while the north is covered by basaltic lavas and smaller andesite and dacite lavas. As reported by Smellie et al. (1984), the rock samples studied are 60 million (Paleozoic) to 31 million years old (Eocene/Oligocene).

There is a series of proposals from different work groups (for example Smellie et al., 1984; Shen, 1994b; Hunt, 2001) regarding the stratigraphy of the Fildes Peninsula. In this report the stratigraphy of Smellie et al. (1984) is used, in which the rocks of the Fildes Peninsula are divided into three categories. According to this stratigraphy, the rocks are from the Early Tertiary and gradually become more recent moving from southwest to northeast.

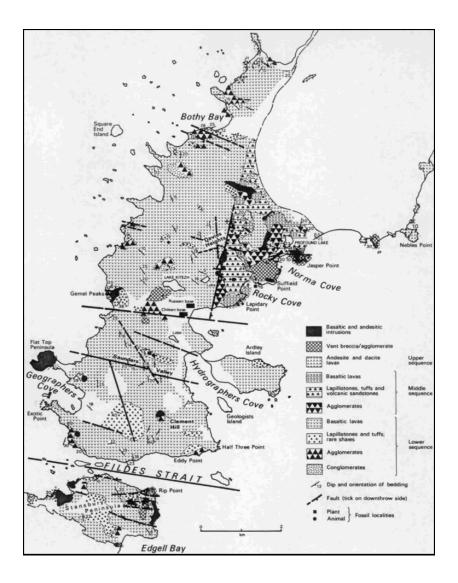


Fig. 2.3.-2: Geological map of the Fildes Peninsula (Smellie et al., 1984)

2.3.2. Fossil-rich regions on the Fildes Peninsula

In 1966 two particularly fossil-rich areas of the Fildes Peninsula were placed under protection, initially as SPA, later as SSSI and most recently as ASPA. The ASPA No. 125 "Fildes Peninsula" lies within the following co-ordinates (http://www.cep.aq/apa/aspa/sites/aspa125/summary.html):

Northern territory: North: 62°10'50" S; South: 62°11'28" S; East: 58°55'27" W; West: 58°56'38" W Southern territory: North: 62°12'30" S; South: 62°13'30" S; East: 58°57'11" W; West: 58°59'32" W The designation of the two protected geological areas was justified by finds of unique fossil bird footprints and because of the existence of exposures of representative sequences of Tertiary stratigraphy. Most fossils, however, are remains of wood or plants, embedded in sediments in a variety of ways (*cf.* also Torres 2001). According to Poole (2005), King George Island has been one of the most important areas for palaeobotanical finds in the Antarctic for more than a century, as the fossil plants there represent the most complete set of terrestrial data in the Antarctic. The fossils are therefore of great significance in understanding the composition and dynamics of a unique palaeological fauna and environment at such a southerly latitude (Poole et al., 2001).

2.4. Geomorphology

2.4.1. Glacier

Fildes Peninsula is bordered in the north by an extension of the Collins Glacier. The glacier, 1,250 km² in area, currently covers about 92 % of the surface of King George Island (Braun & Hock, 2004). Under the effects of climate change this glacier too is diminishing in size and melting more and more (Park, et al., 1998; Simoes et al., 1999; Braun & Goßmann, 2002).

One of the clearly visible signs of this deglaciation is the melting dead ice detached from the glacier and slowly decaying, which in some places is visible in the moraines that surround the glacier (Fig. 2.4.-1).



Fig. 2.4.-1: Dead ice in the end moraine of the Collins Glacier (photo: Mustafa)

An interesting detail is the fact that black tephra layers can often be seen on ice faces of the Collins Glacier. These originate from the volcanic eruptions on Deception Island at the end of the 1960s (Fig. 2.4.-2).



Fig. 2.4.-2: Tephra bands from the volcanic eruptions of Deception Island are widely distributed in the glaciers of the South Shetland Islands, as here on Nelson Island (photo: Buesser)

There are, in addition, a large number of perennial firn banks on the Fildes Peninsula. These are situated in particularly well-shaded areas with a lot of snowfall and snow cover all the year round. However, they show no evidence of flow structures.

2.4.2. Permafrost

It was fairly easy to demonstrate the existence of permafrost in the course of field work. The depth to which your boots sink in shows the extent of the summer thaw (active layer). In spite of the relatively high average annual temperature of between -2 and -3°C, there is continuous permafrost present on the Fildes Peninsula (Blümel, 1999). The oceanic, wet, cold summers with little sunshine are put forward as a cause for this. The depth of the summer active layer is from 0.2 to 1.2 m, depending on the local exposure and plant cover. The impermeability of the ground below the surface, due to the permafrost, prevents meltwater and precipitation from flowing into the groundwater. The high water saturation of the active layer that thus results could be detected throughout the research area (Fig. 2.4.-3). However, some of these "swamps" suddenly dry out completely within a few days. It is possible that the permafrost had completely thawed in these places, allowing the blocked water to drain away.



Fig. 2.4.-3: Permafrost obstructs drainage, making a swamp of the active layer (photo: Mustafa)

2.4.3. Freezing and thawing dynamics

2.4.3.1. Cryoturbation

Cryoturbation is the movement or sorting of ground material as a consequence of frequent alternation of freezing and thawing (Blümel, 1999). The resulting frost patterning is widespread in the Fildes Region. It takes many forms ranging from stone rings over a meter in diameter to fine-grained patterns of a few tens of millimetres. The steeper the slope the more linear the patterns become, forming stripes of sorted stones or in fine-grain material (Fig. 2.4.-4a & b). The drainage is a decisive factor for the occurrence of frost pattering because the driving force of cryoturbation is the alteration in volume that water undergoes during the freeze-thaw cycle. In water-saturated valleys, therefore, it was possible to find stone rings of large diameter containing particle sizes of a few hundred millimeter. On relatively dry hilltops, however, there are patterns of only a few centimetres extent in fine-grained material. Other factors that might affect freeze-thaw patterning are the distribution of particle sizes in the substrate, freezing frequency, the depth of the active layer, and amplitude of temperature change (Blümel, 1999).



Fig. 2.4.-4a & b: Cryoturbation produces frost patterning of (a) rings on level ground and (b) bands on slopes (photos: Mustafa)

We can only make rough estimates of the time needed for the formation of frost pattern structures. A maximum formation time of 5,500 years is estimated for the large ring formation of large sized blocks such as those found in the immediate foreland of the Collins icecap in the Nordpassage area (Mäusbacher, 1991). At that time, 5,500 years ago, the ice had only just melted from this area, one of the most recently deglaciated parts of the region. Working from this maximum value, the actual formation time could be significantly shorter. It is possible, for example, to detect fine-scale patterning on aggregate material dumped by humans. These patterns must be, at most, 30 - 40 years old because the area has been occupied by humans for no longer than this short time. We also observed that tyre tracks and footprints on some "striped" slopes disappeared after just one winter. Jeong (2006) carried out C14 dating on Fildes, Barton and Weaver Peninsulas and found a positive correlation between the diameters of stone rings and their age. A sample near the glacier gave an age of 1,880 BP¹, while two samples taken further south indicated ages of 2,570 and 1,420 BP¹. These ages should, however, be seen as minimum values.

2.4.3.2. Solifluction

Blümel (1999) described solifluction as the "movement caused by gravity or by freezethaw cycles in loose substrate or the products of weathering on surfaces steeper than 2° ". Permafrost is not an essential precondition for solifluction. He distinguished solifluction caused by freezing and thawing, turf-creep solifluction and needle ice solifluction.

Freezing and thawing solifluction is a particularly common phenomenon in the Fildes Region, due to its climatic situation (Sec. 2.5.). This is shown by the formation of stone

and rock-flour stripes on a majority of slopes. Solifluction lobes are also widely distributed in the region (Fig. 2.4.-5).



Fig. 2.4.-5: Solifluction lobe on the south slope of Davies Heights (photo: Mustafa)

2.4.4. Weathering

2.4.4.1. Physical weathering

The various forms of physical weathering are the most important factors in the erosion and decomposition of stone in the Antarctic. In the study area under research, weathering by frost and insolation are the most important forms. This is because of the high humidity, frequent temperature changes, and frequent freezing and thawing, as well as the high albedo of the mainly dark-coloured rocks. Hydration and salt wedging also contribute to the decomposition of stone.

a) Frost wedging

Where liquid water can enter cracks in rocks and then later freeze when temperatures fall, the greater volume of the ice (compared to that of water) exerts pressure on the rock. This widens the crack so that yet more water can enter during the next thaw, and the crack is then further widened during the next frost. Ultimately, after numerous repetitions of this cycle, the crack is widened sufficiently for the rock to split at that point (Ahnert, 1996).

The very frequent freezing and thawing in the South Shetland Islands, combined with the particularly high humidity (Sec. 2.5.) lead to very intensive frost weathering. Remains of stone blocks with diameters of up to one meter could thus be found, which had been completely shattered into fragments of around some centimeter so. These pieces lay so closely on top of and next to one another that the original shape and size of the rock could easily be recognised. The fact that these pieces had not moved indicated that the stones must have broken up over a relatively short period of time (Fig. 2.4.-6).



Fig. 2.4.-6: Frost-wedged stone of ~0.6 m diameter (photo: Mustafa)

b) Insolation

Most rocks do not conduct heat well. Temperature changes at the surface thus travel further into the stone only very slowly. Therefore, if the surface of the rock is strongly heated by the sun (insolation) or cooled, it can lead to considerable stresses within the rock. These stresses cause microscopic fissures in the rock, which gradually lead to the rock shattering. They also provide more places for frost weathering to occur. The intensity of weathering by insolation depends mainly on the frequency of the temperature changes and their magnitude. As the South Shetland Islands are relatively far from the Pole, compared to continental Antarctica, the frequency of temperature changes on the islands is comparatively high. However, the magnitude of the changes is clearly more limited under maritime conditions than on the Antarctic continent. As the deciding factor with insolation weathering is the rock surface temperature rather than the air temperature, the fact that rocks in the region are overwhelmingly dark in colour means that very big temperature changes can occur rapidly (Blümel, 1999).

2.4.4.2. Chemical weathering

Compared with the weathering dynamics in the dry cold of continental Antarctica, a relatively high level of chemical weathering occurs in the maritime Antarctic. The reasons for this contrast are the Peninsula's "mild oceanic cold climate summer temperatures above zero and high summer humidity due to rain, sleet and fog" (Blümel, 1999), as well as the petrography of the exposed rock. The limited depth of the active layer of the permafrost also means that a lot of water is available. Browning due to the liberation of iron, and conversion to soil by loamification, are the most important chemical weathering processes in the study area. Typical of polar regions is the high degree of cryoturbation mixing of the upper soil. If this ceases, however, the soils can be colonised by vegetation, leading to localised humus accumulation (*cf.* Barsch et al., 1985; Blümel, 1986, 1999).

2.4.4.3. Biogenic weathering

In the maritime climate of the South Shetland Islands lichen are the main agents of biogenic weathering. These are important in the degradation of solid, homogeneous rocks with a smooth surface that resist other forms of weathering. Probably because the lichen produce rhizoids and hyphae, the rock surface is, in the main, weathered hydrolytically. This takes place particularly where there are microscopic fissures, boundaries between different kinds of minerals, fissures or other inhomogeneities. This can gradually create a "lichenogenic" weathered crust a few millimetres thick, made up of mineral fragments, mineral residues and pedogenic iron. Realignments of crystal lattices through hydrolysis and oxidation, and consequent increases in the volume they occupy, is presumably the cause of 'desquamation' by lichens. In this process, where colonised by lichens, stone plates a few millimetres thick bulge and break off as a result of an increase in volume. The newly-formed fracture surfaces are colonised in their turn or, due to their rougher surface and newly-formed structure of fine cracks, present areas susceptible to weathering by frost and sun (Blümel, 1986, 1999).

2.4.5. Coasts

The coast of the Fildes Peninsula is made up of a mixture of steep cliffs and bays filled with rock debris and scree (Fig. 2.4.-7). The cliffs are the direct link between the isostatically raised 40 m platform (Barsch & Mäusbacher, 1986) and the sea. The bays

lie mostly at the ends of the valleys cut into the 40 m platform and often contain several successive beach ridges (Sec. 4.4.2.). In particularly sheltered sections, forms characteristic of a graded shore line can be seen. A particularly clear example of this is the nehrung that connects Ardley Island with Fildes at low tide.

Along the Drake Passage the existing coast is formed by an active abrasion platform about 1 km wide with near-vertical cliffs and off-shore stacks and islands. Barsch et al. (1985) describe its creation as a "cryogenic, marine formation process" (Fig. 2.4.-7).

In some sections of the west coast of the Fildes Peninsula which are exposed to the wind, there is the formation of dunes on the beaches (Fig. 2.4.-8).



Fig. 2.4.-7: The central west coast of the Fildes Peninsula showing cliffs and bays cut into the platform at 40 m. The stacks and skerries offshore indicate the extent of the wave-cut platform (photo: Mustafa).



Fig. 2.4.-8: Dune formation on the windy west coast (photo: Mustafa)

2.4.6. Valley forms

Valleys formed on the Fildes Peninsula mostly follow post-glacial meltwater channels left by the Collins icecap. Typical for the region are the broad, flat valley bottoms, often with braided channels. Only in the northwest do a few young valleys cut into the 40 m platform. These do not yet have an even profile because the vertical erosion consequent on post-glacial isostatic rebound begins at the seaward end of the valley and is as yet incomplete. It has begun relatively recently and progresses very slowly because the fluvial activity is low (flow rates are slow because the snow melts slowly and regularly). As well as U-shaped valleys and trough valleys, there are also flat-floored V-shaped valleys and others that have nearly vertical sides and a flat floor containing a misfit stream. There are also occasional ravines (Barsch et al., 1985).

2.5. Climate

2.5.1. Climate of the Fildes Region

The South Shetland Islands, and with it King George Island, lie in the centre of the area of influence of the southern hemisphere polar front. The position of the islands in the middle of the ocean is also a cause of their maritime climate. As a result the islands are marked by frequent and rapid weather changes, with mild temperatures and high precipitation levels by Antarctic standards, together with strong winds predominantly from the west. Under the Köppen climate classification, the islands have an ET climate in which some average monthly temperatures lie in the range 0 - 10 °C (Barsch et al., 1985).

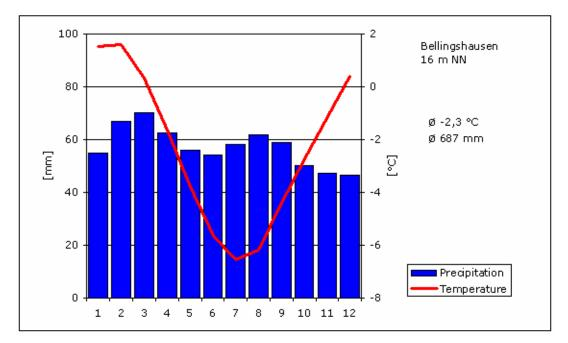


Fig. 2.5.-1: Monthly average temperature and precipitation at Bellingshausen Station from 1969 – 2005 presented as January (1) to December (12) (after AARI, 2006)

Scientists at the Russian Bellingshausen Station have carried out regular meteorological measurements and recorded the data since 1968. By Antarctic standards this is a long data series and allows us to make statements about the local climatic conditions and, to a limited extent, about climate trends in the maritime Antarctic. Data published by AARI show an average temperature of -2.3 °C and average precipitation of 687.4 mm for the years 1969 to 2005 (AARI, 2006; Fig. 2.5.-1). Wind speeds, which are high throughout the year, reach their highest levels from March to October. The yearly average here is 7.34 m/s.

The global climate changes of the last years and decades are expressed at Bellingshausen Station mainly in an increase in air temperature during the summer months (December – February). Turner et al. (2005) thus record a rise of 0.3 ± 0.2 °C for every 10 years over the period 1969 to 2000.

2.5.2. Meteorological conditions during the project field work

The weather during field work varied at times markedly from the long-term mean values (Tab. 2.5.-1a-d). Thus the low temperature and precipitation, especially in December, were mainly responsible for long-lasting snow cover during the 2003/04 season. In contrast the 2004/05 season was marked by above-average precipitation. There were strong winds in December and February, whereas January was remarkably calm and cloudy. During the 2005/06 season there was very little cloud and limited precipitation during parts of December and January. Air temperatures in January and February were extraordinarily high by local standards, while wind speeds during the whole season, but especially in January, were very low.

Tab. 2.5.-1a-d: Monthly averages (January, February, December) of selected climatic parameters during the project field work as measured at Bellingshausen station (AARI, 2006) with comparison of these with the long-term mean and extreme values for 1968/69 to 2005/05. Values in blue are higher than the long-term average, those in red are below average, and those in bold lie outside the rms error or the standard deviation.

Year	I	II	XII
2006	2.7	2.4	-
2005	1.3	1.9	0.0
2004	1.1	1.5	0.3
2003	-	-	-1.3
Mean	1.6	1.6	0.4
Min	0.1	0.3	-1.3
Max	2.8	2.7	1.8
RMS	0.6	0.6	0.6
			C1

a:	Air	temperature	$[^{\circ}C]$	
----	-----	-------------	---------------	--

Jahr	I	II	XII
2006	5.3	6.6	-
2005	5.2	8.2	6.4
2004	6.0	5.9	7.4
2003	-	-	6.3
Mittel	6.4	6.9	6.6
Min	5.2	5.2	4.2
Max	8.2	8.2	8.8
RMS	0.7	0.7	0.8

c: Wind speed [m/s]

I	II	XII
35.2	80.0	-
55.5	79.8	23.3
66.4	38.0	67.4
-	-	21.8
54.5	67.2	46.6
13.5	22.7	16.1
133.8	120.1	83.7
26.1	18.0	16.8
	55.5 66.4 - 54.5 13.5 133.8	35.2 80.0 55.5 79.8 66.4 38.0 - - 54.5 67.2 13.5 22.7 133.8 120.1

b: Precipitation [mm]

Jahr	I	II	XII
2006	8.3	9.5	-
2005	9.6	8.9	8.8
2004	9.3	9.4	9.1
2003	-	-	9.2
Mittel	9.2	9.1	9.2
Min	7.5	7.5	8.5
Max	9.8	9.8	9.8
RMS	0.4	0.5	0.3
d. Clauda[1/10]			

d: Clouds[1/10]

2.6. Water bodies

2.6.1. Lakes

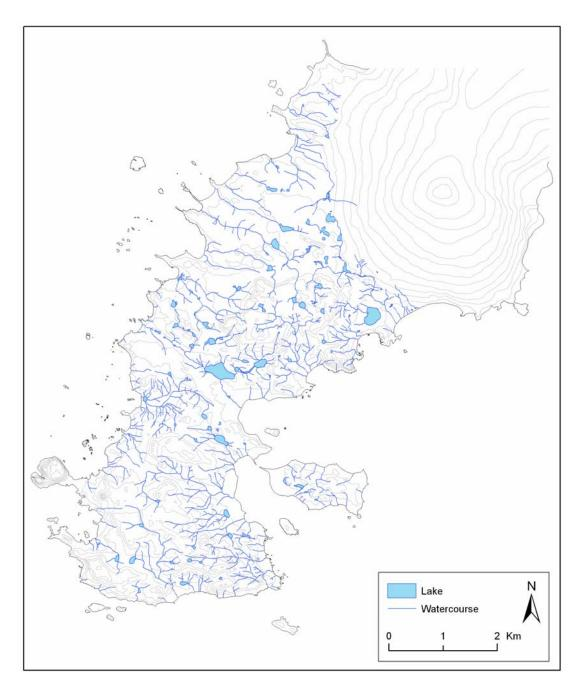
There are a large number of lakes in the ice-free part of the Fildes Peninsula including Ardley Island. These are only free from ice during the short summer months and are fed principally by flows of meltwater from the snow cover (Fig. 2.6.-1a & b). Some lakes in the northernmost part of Fildes are also fed by meltwater from the Collins Glacier. Rain (Sec. 2.5.) and meltwater from the active layer of the permafrost also contribute to the maintenance of water levels in the lakes. In contrast, groundwater plays only a subordinate role (Flügel, 1990). The lake water levels in the area are highly dynamic on several different time scales. Thus the water levels of the lakes, which are fed to a great extent by meltwater, are controlled as much by the daily rhythms of the weather in the summer months as by the amount of snow during the winter and autumn months or the long-term melting of the glaciers (Barsch et al., 1985).



Fig. 2.6.-1a & b: East side of Kitezh Lake at (a) the beginning and (b) the end of snow melt period (photos: Mustafa)

Lakes in glacier forefields are especially dynamic due to the melting of the glacier. Melting ice embedded in moraine material causes water-filled hollows without outflows and kettle holes. Ice-dammed lakes may appear and disappear. These processes are responsible for the fact that slightly different results are produced by different surveys. Thus the SCAR KGIS database (Vogt et al., 2004) records 109 lakes on Fildes Peninsula and four on Ardley Island (Fig. 2.6.-2). However, our own surveys, carried out during the mapping of *Parochlus steinenii* occurrence (Sec. 4.5.12.), yielded a total of 101 lakes for Fildes and four for Ardley Island.

Lake water level is considerably influenced both by the dynamics of the water inflow and the discharge. It is thus at its most stable if there are glaciers or permanent firm



fields in the catchment, and also when there is an outlet that functions as an overflow. A typical example of such a situation is Kitezh Lake in the Central Passage.

Fig. 2.6.-2: Lakes and running water of the Fildes Region according to the SCAR KGIS database

2.6.2. Running water

The Fildes Region has a dense network of active streams. Most of these are short streams, often periodic, few of which reach more than one kilometre in length. The water level is strongly dependent on the weather and is controlled most by the snowmelt. According to data from the SCAR KGIS project (Fig. 2.6.-2) the total length of the waterway network is 154.3 km. Typical for periglacial areas is the large number of short streams, often only a few meters long that flow only during the melting period fed from a small snowfield (Fig. 2.6.-3). The cause of this phenomenon is, as already described (Sec. 2.6.1.), the strong influence of the snowmelt as a result of the limited water storage capacity of the sub-surface periglacial soil. Only waterways whose sources include a lake with a stable water level have a steadier summer flow, though this flow more or less comes to a standstill throughout the area in winter.



Fig. 2.6.-3: Temporary stream in its dry state (photo: Wilbert)

3. Material and methods

3.1. Environmental situation - terrestrial

In addition to our own data gathering on the terrestrial environmental situation, we also used data made available to us from various research stations. Where data was gathered in station grounds it was with the permission of the person or persons responsible for the station concerned.

3.1.1. History of the research stations

Information on the number of people at the Frei and Escudero stations was obtained in part from available COMNAP information. All other data were obtained by questioning the individual station leaders.

3.1.2. Waste distribution and management

The presence of large quantities of human-produced waste is the result of the long history of human presence on the Fildes Peninsula. As this waste is not limited to the immediate surroundings of the stations and the field huts but is also spread widely and can be found in distant areas, we undertook a comprehensive survey of waste in the 2003/04 and 2004/05 field seasons. Only the station grounds themselves were excluded from mapping.

All human-produced waste was systematically recorded, from single objects of at least the size of a hand to extensive waste deposits. As well as recording the coordinates using GPS (Garmin 72) and classifying the materials found (metal, wood, plastic, glass, toxic materials, and biodegradable waste), the objects were roughly described. Objects such as batteries, full and empty containers of oil, paint and various chemicals – for example cleaning agents containing chlorine – were classified as toxic materials as they can potentially pollute and damage the surrounding area. In addition, we determined in each case the disposal method (storing, burning, burying), the origin (marine debris, windblown, or from building collapse and dereliction) and, as far as possible, the polluter. The finds were only classified as recent if it was clear that the material had only been in the area for a short time. If we found both old and new objects at a site the new find was rated more highly and that particular site was classified as recent. Several objects found close together were categorised as a single find. Particularly striking, recent or potentially hazardous finds, or those that were already producing local pollution, were photographed.

If the spread of waste was found to be too substantial for individual recording, for example when large quantities of waste were spread thickly over an area, this sector was mapped as a polygon using GPS (Novatel smart antennaTM) and classified as a waste-covered area.

In the past, waste from stations was normally disposed of at storage areas in the immediate vicinity of the station, using the method that was usual for the time, *i.e.* dumped, buried or incinerated in the open. During the last decade most waste dumps have been cleared away. In some cases, areas have been covered with soil and levelled. However, there are still clear traces on the surface that bear witness to the historical and, to some extent, current use of the areas for the disposal of waste from stations through storing, burning or burying. In mapping the waste, we strove for a comprehensive description of these areas. All recognisable waste deposits were pinpointed using GPS (Novatel smart antennaTM) and classified, which based on questioning of people familiar with the area, reviewing of available photographs, and identifying of waste characteristic of particular stations.

However, changes to the earth's surface due to effects such as naturally occurring cryoturbation of the permafrost or deliberate soil disturbance in order to cover particular areas, can blur previously visible signs of waste disposal. This can occur to such an extent that we cannot claim to have made a complete record of all areas used for waste deposit.

All information as to current waste management at stations on the Fildes Peninsula were obtained by questioning well-informed station members, visiting facilities for waste collection and treatment, and observing daily activities.

3.1.3. Discharge of organic material

In the 2004/05 season, in order to quantify the terrestrial occurrence of organic material on the Fildes Peninsula, we systematically checked for remnants of human food all the breeding territories of skuas (*Catharacta antarctica lonnbergi* and *C. maccormicki*). Similarly, we also checked all accessible nests and feeding areas of Kelp Gulls (*Larus dominicanus*). This was an extension of our previously completed waste mapping exercise (Sec. 3.1.2.). The mapping was carried out extensively in the research area and included not only current but also older, unused, nests and feeding areas. All finds designated as organic waste, as long as they were at least 20 m apart, were located by GPS and classified according to age and origin. Only obviously fresh anthropogenic food remnants were categorised as recent as it was not possible to determine the age of other remnants.

Data from earlier and current studies were included in order to complete the mapping. In these studies, qualitative investigations of skua nutrition, indigestible food remains were collected from nests. Information about skua chicks observed regurgitating anthropogenic food, was also taken into account. Comparative data from the years 2000/01 to 2002/03 from the surroundings of the Chinese station were made available by the Chinese biologist Zipan Wang. These data included no details about age.

In order to show the radius within which organic station waste is spread by skuas and gulls, GPS coordinates were used to calculate the distances from the individual finds to the nearest station. In doing this all stations or parts of stations with their own food supplies or kitchens (Escudero, Marine Station Capuerto, airport hotel) were included separately for skuas, as it is possible for skuas to obtain kitchen waste from these places.

3.1.4. Fuel storage

Complementary to various published inspection reports of the Antarctic Treaty Parties (ATCM, 1999a, 2001a, 2005a), we collected information on the fuel storage facilities on the Fildes Peninsula. Details of fuel use by the stations were obtained by asking well-informed station members.

3.1.5. Oil pollution

In order to record current contamination of the Fildes Peninsula and Ardley Island by liquid hydrocarbons, all visible traces of oil pollution of the soil or water surface were mapped and located using GPS in all three field seasons. In addition, wherever possible, all recognisable instances of contamination within the stations were recorded. However, as the questionable practice of quickly covering contaminated surfaces with gravel or sand is still very common, the mapping we carried out can in no way present a full picture of the extent of contamination in the area under investigation. For a comprehensive investigation of the extent of oil pollution it would be necessary to analyse soil samples and this would have exceeded the technical and financial resources available. Thus the map is limited to visible contamination. No distinction was made between contamination by diesel, petrol or by lubricants.

3.1.6. Gaseous emissions from diesel generators

As no precise information could be obtained about the volumes of gaseous emissions, the quantities of fuel used by the various stations to generate energy were compared with each other. This only allowed a weighting of the volumes of emissions produced by the stations' diesel generators.

3.1.7. Gaseous emissions from vehicles

Information about fuel consumption and exhaust emission by the stations' own vehicles was not available for every station. For this reason no statement can be made as to the precise amounts/volumes of gaseous emissions by motor vehicles. A comparison of the volumes of emissions could be made, however, based on the number of vehicles at each station and their frequency of use.

3.1.8. Noise sources

Permanent and temporary sources of noise emissions were recorded spatially and categorised according to their frequency. Diesel generators were classified as permanent noise sources and land-, water- and air traffic as temporary sources. Tracked vehicles were used until the snow had melted from the roads and thereafter trucks and four-wheel-drive vehicles were used until the end of the summer season. As roads, paths and flight routes were used with different frequencies, we introduced the categories "rare" and "frequent".

3.1.9. Land consumption by research stations

Data on the buildings of the Fildes Region were assembled from several sources. The basic information was drawn from the SCAR KGIS project database (Vogt et al., 2004). These data were partly ground-truthed during the study. Alterations could be substantiated partly by reference to the stations' own maps (CACSM, 2005) or from our own survey.

The extent of research station grounds was determined on the basis of two criteria. The first of these was the area covered by station buildings and the other the area around the buildings regularly used during station operations. However, it is difficult in some cases to determine boundaries exactly, particularly when parts of the station grounds are currently no longer in use.

3.1.10. Field hut use

To obtain current information about the field huts on the Fildes Peninsula and Ardley Island their current condition and usage patterns were examined in depth. This information was supplemented by enquiries to station personnel and scientists, examination of a hut register that was available, internet searches, technical reports by people overwintering, and reports presented at international meetings. All the available information was collated and evaluated.

3.1.11. Road network between the stations, airport and buildings (huts)

The pattern of main routes comprising the road network on the Fildes Peninsula was obtained from the database on track distribution (Sec. 3.1.13.). Linear data was digitized from the polygon data on the category "frequent traffic" held in this database. Solely

where sensible mapping of tracks was impossible because of the intensive and varied usage, the main routes were digitized from SCAR KGIS project data for station grounds (Vogt et al., 2004).

3.1.12. Use of road network

The usage of the inter-station road network was compiled representatively for a season. From December 2003 until March 2004 all observed motor vehicle movements between stations were recorded. Return journeys were counted as single movements. Wherever possible, the specific purpose of each movement was also recorded. Journeys without known purpose, and a few journeys where the purpose was known but of rare occurrence, were combined under the heading of "various journeys".

Traffic movements between Bellingshausen, Escudero and Frei station that are immediately neighboured and not clearly separated, were not taken into account. They were excluded because they do not involve use of space outside the station grounds.

Continuous observation of the entire network was impossible given the restricted resources available. The number of journeys reported is therefore only a minimum value. It nevertheless allows evaluation of road network use on the Fildes Peninsula.

3.1.13. Tracks other than the official road network

The positions of trackways were determined using single frequency 12-channel-(D) GPS receivers (Novatel smart antennaTM). Trackways frequently have a difficult geometry, in particular by being many kilometres in length but only a few meters wide. It was therefore necessary to maximise the accuracy of the positioning measurements in order to avoid negative area. Differential GPS was therefore used with the corrections made against the German Antarctic Receiving Station O'Higgins (63°19' S, 57°54' W).

For field measurements the areas used by vehicles were walked around with a rucksack-mounted GPS. The device recorded its position every second and stored the rawdata as a series of points. The tracks were divided into three categories:

- "Frequent traffic" (heavily used track in more or less daily use)
- "Occasional traffic" (clearly used track, repeatedly used)
- "Limited traffic" (single tracks, without regular traffic)

Islands of track categories within a delineated area of another category were specifically marked. It was then possible for them to be excised from the larger areas later. This procedure was also applied to islands of the category "no traffic".

In preparation for post-processing, the raw data had to be converted from CMC format into the DGPS-compatible Rinex format using the CMC2RNX software. The post-processing of the raw data with the correction data was carried out with Novatel SoftSurv software. The coordinates derived for the individual points were imported into ArcGIS and there converted into linear and later to polygonal datsets. Correction for outliers was undertaken manually. Overlapping polygons were removed using geoprocessing (clipping).

The track mapping indirectly represents the frequency of vehicle traffic. It has to be recognised, however, that the resistance of the substrate and its regeneration capacity influences the intensity of track marks. Tracks on slopes with strong cryoturbation disappear, for example, orders of magnitude more rapidly than those on moss-covered flat ground. Likewise, traffic on coarse beach material leaves hardly any tracks at all.

3.1.14. Winter use

Winter activities on the Fildes Peninsula could not be recorded directly and were therefore obtained by enquiry amongst overwintering station personnel. An overview of land use by motor sleds (*e.g.* snowmobile type) and tracked vehicles was obtained in collaboration with experienced overwintering personnel.

3.1.15. Air traffic

The Fildes Peninsula plays a key role as the logistic centre for the Antarctic because of its geographic position and the opportunities provided by the Chilean airport Teniente Marsh. Also important, in addition to the take off and landing possibilities are the Fildes-based meteorological and rescue services for air traffic around the Antarctic Peninsula and west Antarctica (*e.g.* Rothera, Patriot Hills). Information from Chilean airport personnel revealed that all aircraft overflying this area at high altitude receive regular radio support from the control tower at Teniente Marsh from personnel of DGAC, the Chilean air traffic authority. All take-offs and landings on Fildes are visual with occasional support from radio and navigation lights. Flight operations are therefore all heavily weather dependent. All additional information relevant to air traffic can be obtained from AFIM (COMNAP, 1991).

A systematic survey of all flights over the region was carried out during the course of the study because no information about the intensity of flights in the region was available from the airport control tower. The survey only covered those flights within relevant horizontal or vertical distances of theFildes Region. Particular attention was paid to flights over Ardley Island because of the island's protected status as ASPA No. 150.

As much information as possible was collected for each individual overflight including date, time, route, height, the aircraft, its type, its origin, and whether the flight was a landing or take off. The craft types were categorised as large (large jets,

Hercules C-130) and small (with only one exception, twin-engined airplanes such as Dash-7, Twin Otter). Helicopter types were only distinguished to allow better identification because they were predominantly twin motor types (BO-105, Bell 212, Lynx Mk3).

If a suitable observation point was in reach, flight altitudes were measured by Rangefinder GPS combination or were estimated. The flight routes were additionally sketched on a map and later digitized. These data were supplemented by information on the altitude and closeness of flights from scientists working on Ardley Island.

The data on overflights from three to the study period preceding seasons made possible a comparison of flight activities during the period 20 December to 20 January over six successive years.

These values are however minimum values because the records are derived exclusively from our own observations of flight movements. From our knowledge of the true number of take-offs and landings, it was possible to assess the error caused by unobserved overflights at less than 10 %. The largest proportion of these was occasioned by the very high mobility of helicopters. It is likely therefore that the ship-board helicopters of the "Xuelong" and the "Endurance" are under-represented. This is because their flights occurred largely over the southern part of the Fildes Peninsula and the south coast of Ardley Island and were less visible to the observers.

Definite categorisation of flights according to their function and purpose (tourism, freight or personnel transport) was only possible for clearly tourist flights. This was because the majority of the flights carry a certain number of passengers at the same time as freight, according to the capacity of the craft. In contrast to the situation with sea traffic in Maxwell Bay (Sec. 4.2.15.) only limited data on the number of passengers carried by air could be obtained by enquiries locally. The statistics published by the Chilean air traffic authority DGAC were therefore used as the basis for statements on the development of air traffic.

Because the data collection periods of the three field seasons were not identical, the following results refer to the periods of 79 days between 10 December and 26 February for which observations were available for all three seasons. This permitted better comparability of the collected data since weather is particularly important at the beginning and the end of the Antarctic summer.

In addition to the observers sketching flight lines on the maps they carried with them, highly precise measurements were made by Rangefinder GPS combination (Mustafa et al., 2005). This, together with an applet developed by D. Bertges (Bertges Vermessungstechnik), made it possible to determine the absolute co-ordinates of any object from any convenient viewpoint. It was applied particularly to objects that were

difficult to reach or which were moving (such as ships or aircraft). This system combines a single frequency 12 channel GPS receiver (Novatel smart antennaTM) with a laser range finder. The system further contains a digital compass and an inclinometer. In 2003/04 and 2004/05 the laser range finder used was a Leica VectorTM Aero which permits measurements within a range of up to 4,000 m with an accuracy of \pm 3 m. In 2005/06 a Vectronix VectorTM 21 was used that has a greater range, up to 10,000 m, with an accuracy of \pm 5 m. The absolute position of the observer, as given by GPS, and the relative position of the object, given by the range finder, were combined in a field-hardened pocket computer (Panasonic Toughbook CF-P1). The combination was carried out with an applet for the mapping package ArcPadTM (ESRI) developed during the course of this study or with the data logging software NmeaLog (Bertges Vermessungstechnik). Measurements can be made with this system even when no GPS satellites can be received so long as the coordinates of the observer's position are known.

This system can make measurements at four-second intervals. However, its effective range is dependent on visibility. Snow, rain, or fog greatly reduce the range or even prevent measurements entirely.

3.1.16. Ship and boat traffic

In view of the particular logistical significance of the Fildes Peninsula, Maxwell Bay is very often a stopping place for all kinds of ships. The aim of observing shipping in the area of the bay relevant to the Fildes Peninsula was to make an exact record of all shipping movements. The area that we observed corresponds to the part of Maxwell Bay that lies in front of the research stations King Sejong (South Korea), Artigas (Uruguay), Bellingshausen (Russia), Frei (Chile) and Great Wall (China). The Chilean naval station Capuerto routinely collects data on ship arrivals. As these data differed by up to 40 % from our own observations, as far as the number of ships was concerned, we made our own independent records. In addition to arrival and departure times we obtained information, as far as was possible, on the reason for each ship's presence, the numbers of crew members and tourists, *etc.* To gain an impression of the spatial use of Maxwell Bay by ships, the ship anchorages or other stopping places were precisely located with the aid of Rangefinder GPS combination.

As part of our records, we categorised the types of ships according to each ship's primary purpose in the Antarctic. This primary function can, however, contradict the actual reason for a ship visiting Maxwell Bay. This is because the majority of ships that arrive there have a number of different purposes, such as bringing supplies to stations, transporting people and materials, research tasks, and landing or picking up tourists. As

an example, some cruise ships provide support for the transport of scientists or of supplies to stations and are then even chartered for these purposes by national Antarctic programmes (*e.g.* ATCM, 2004a). Supply ships also carry out research tasks and research ships supply tasks, while others offer tourists the possibility of travelling on them as a way of providing the national programme with financial support. The information provided by the operator of each ship was therefore decisive for a correct classification of the ships.

In addition, various sources were used (*e.g.* COMNAP, IAATO) to obtain information on the ice-classes of ships or any strengthening they had undergone in order to operate in ice as this represents an important safety factor.

As a rule there is a lack of reliable information from national operators on the number of ships operating in the Antarctic. We thus chose, as an example, the cruise ship type, very often present in the region, in order to show the possible trend of numbers operating in the Antarctic Peninsula region. To this end we drew on statistics published by IAATO for the years 1996/97 to 2006/07 (http://www.iaato.org; ATCM 2007a). Motor and other yachts were not included as during the period of observation these vessels were recorded with greatly varying accuracy. These data were supplemented by ships that we observed ourselves that did not appear in the statistics.

As well as ships, landing boats belonging to stations or to ships are also active in Maxwell Bay. These operate irregularly and are overwhelmingly used to transport large loads, rarely to transport people. These trips were also recorded. A further specific category are ships boats, known as SMBs (survey motor boats), belonging to the British research ship "HMS Endurance", which were used for scientific purposes in 2004/05 and 2005/06.

Inflatable boats of the zodiac type or of similar construction are frequently used for short journeys at sea. They are used to transport people and small amounts of freight between stations and ships, or to take scientists to their workplaces in the region. Zodiacs are also occasionally used for outings by station staff, for example to go fishing. To simplify matters the name "zodiac" will be used below to include boats of similar type.

The use of these inflatable boats within the relevant area of Maxwell Bay was recorded as far as was possible. The use of zodiacs and who the people were who were operating them could usually be discovered through observation and by enquiry.

In order to be able to compare the summer ship and zodiac traffic in Maxwell Bay, even though the recording periods differed between the three field seasons, the results given refer to the period between 10 December and 26 February, in which observations were made in all three seasons.

3.1.17. Construction of the Russian church

The construction of a church in the grounds of the Russian station Bellingshausen (ATCM, 2004b) was observed and documented from the beginning. Additional information was obtained by questioning station members. We decided not to make a separate GPS mapping of the areas affected by the construction work as these areas were mainly in the station grounds or immediately adjacent to it and it was also an area of land that was strongly degraded by waste disposal and vehicle tracks. This contamination had already been recorded during the mapping of waste dumping/storing sites (Secs. 4.2.2. & 4.2.12.).

3.1.18. Construction of the airport extension

Before building work started on the extension to the airport, to create a parking area for aircraft, we evaluated all information published by the Chilean authority responsible, the "Comisión Nacional del Medio Ambiente" (CONAMA), dealing with the approval process (http://www.e-seia.cl/portal/busquedas/antarticos.php). The basis for this was the Initial Environmental Evaluation prepared for this project by the applicants, the "Dirección Regional de Aeropuertos (DAP), XII Región de Magallanes y Antártica Chilena" and "Ministerio de Obras Públicas (MOP)".

After completion of all construction work except that on the airport, all areas affected by machinery were mapped. The areas were positioned using GPS (Novatel smart antennaTM) and the data model "Polygon" (see above). The boundaries of such areas were judged by eye when topographical reasons (such as particularly steep slopes) prevented GPS mapping. This method was resorted to only rare occasions however. In addition to the survey of the area affected, it was also noted whether the damage was the result of the removal, filling, or moving of material. Also evaluated was the depth or the height of the previous ground surface. Anything else noticed was also recorded, such as the storing of scrap or damage to vegetation. Included in this survey were only those large areas clearly affected by construction. Not included were the numerous small trenches and fillings arising from probing in large parts of the area.

3.2. Environmental situation - coastal

3.2.1. Waste water discharge into Maxwell Bay

Waste water produced from research stations is, in all cases, discharged into the sea. There are differences between the stations in the amount of waste water produced as well as in the apparent degree of pollution of the water. The pollution differences reflect the differences between stations in the technical standards of waste water management. The amount of waste water discharged to Maxwell Bay was not quantified during this study but can be derived approximately by consideration of the amount of water used. The daily use of water per person in the stations was estimated based on the water use reported by the station leaders or other qualified personnel together with the number of people working in the stations (Sec. 4.1.1.). The changes in the number of station personnel between the four summer months and the eight winter months were taken into account.

3.2.2. Mapping waste on the shores of Maxwell Bay and Drake coast

A separate examination of the waste along the coast of Maxwell Bay and of the Drake Coast was not carried out because all accessible parts had already been included in the mapping of anthropogenic waste (Secs. 3.1.2. & 4.2.2.). Nevertheless, the country or region of origin of the waste was assessed on the basis of any discernible writing on it and this origin recorded. Exact quantification of the amount of waste was beyond the capacities of this study. The mapping was supplemented by observations along the coast and enquiries relevant to this area.

3.2.3. Gaseous emissions from research station boats and zodiacs

The gaseous emissions or exhaust production by research station boats and zodiacs could not be assessed because fuel use is not quantified in all stations. The frequency of boat use was therefore taken as a basis for comparison. The number and engine capacities of the craft at each station are given in complementation.

3.3. Geology

3.3.1. Palaeontology

The palaeontological investigations of the project were carried out during the 2003/04 summer season. The entire region was searched for locations where fossils could be found. A particular focus were already known and well examined locations drawn from existing studies (Shen, 1994a, b; Hunt, 2001). No samples were taken directly from the outcrops. All the samples collected were loose rocks that had been redeposited from their original location. The distances between the outcrop and the find were very varied and ranged from less than a meter to distances that were impossible to determine. The individual localities were fixed by GPS (Garmin 72).

3.3.2. Lakes

Indirect information was used to judge the possible threats to lakes. The clear presence, for example, of an oil film or waste on, or in, the water was taken as an indication of pollution. Quantitative statements were therefore not possible on the level of pollution risk or of contamination.

The SCAR KGIS project database provided geometric base data for the survey (Vogt et al., 2004). We produced our own database of the positions of the various lakes during the 2004/05 season. The lakes were categorised on the basis of their shoreline morphology, the occurrence of vegetation, and of cyanobacterial mats at the water's edge. The categories were; periodic lakes, perennial lakes, or perennial lakes with highly variable water levels (Hahn & Reinhardt, 2006). The differences between the SCAR KGIS data and our own reflect the dynamic nature of periglacial regions. The snow melt and active layer dynamics of these areas are likely to produce a large number of periodic and changeable lakes.

The locations of water extraction points were determined by asking members of the research stations concerned.

3.4. Fauna and flora

3.4.1. Breeding and visiting birds

In each of the three field seasons the breeding birds of the Fildes Region were comprehensively and systematically mapped with the help of GPS (Garmin 72). In parallel, all sightings and finds of visiting, transient and potentially breeding birds were collected and mapped.

The mapping and checks extended over almost the whole of the summer season because the beginning and duration of breeding are very different depending on species. The survey was carried out on single nests (skuas: *Catharacta antarctica lonnbergi, Catharacta maccormicki, C. a. lonnbergi x C. maccormicki*: in collaboration with M. Ritz, A. Froehlich (2003/04 – 2005/06), Z. Wang (2003/04) and I. Chupin (2004/05); Snowy Sheathbill *Chionis alba*), those breeding in colonies (Southern Giant Petrel - *Macronectes giganteus*, Cape Petrel - *Daption capense*) or those that breeding both singly and in colonies (Antarctic Tern - *Sterna vittata* and Kelp Gull - *Larus dominicanus*: in collaboration with I. Chupin (2004/05)). In order not to disturb excessively colonies of Antarctic Terns or of Kelp Gulls, a detailed search for nests was avoided. The minimal number of nests was therefore derived from the number of adult birds that attacked or that gave warning calls. Because of the very frequent nest loss and changes of breeding place specific to Antarctic Tern (*cf.* Kaiser et al., 1988) the survey

of breeding places lasted the whole of the summer season. It is therefore not possible to derive the exact breeding population of the Fildes Region from the number of breeding pairs reported.

Apart from this, the breeding success (number of surviving chicks/number of breeding pairs) was also determined for both skua species and mixed pairs, the Southern Giant Petrel, and for the penguins (*Pygoscelis* spp.) on Ardley Island.



Fig. 3.4.-1: GPS mapping of Gentoo Penguin nesting aggregations on Ardley Island (photo: Buesser)

There are long-term data available for the penguins on Ardley Island (Peter et al., 2006). During the last three years the number of breeding pairs (in December) and the number of chicks in creches (end of January to February) has been assessed annually partly in collaboration with Chilean scientists. The colony on Ardley Island was therefore subdivided into distinguishable groups that were then precisely mapped using GPS (Novatel smart antennaTM, Fig. 3.4.-1). The number of occupied nests (= number of breeding pairs) was then counted. For comparative purposes, previously unanalysed aerial photos and hand-drawn sketches from the 1980s were drawn upon (Mustafa et al., 2005). Additional data are also available on the number of breeding pairs for the small penguin colonies on the Drake Passage coast of Fildes Peninsula.

Particular attention was dedicated to the population of storm petrels (Wilson's Storm Petrel *Oceanites oceanicus* and Black-bellied Storm Petrel *Fregetta tropica*) because

these species were adversely affected by the extension of the airport. Only a rough assessment of the breeding population of these species was previously available. The particular nesting habits of these storm petrels, which occur sympatrically in the region required a greater effort to map their breeding places since these species breed in natural cavities, preferably under stones in scree slopes or in small cracks in cliffs (Roberts, 1940).

To avoid the severe predation by skuas in the region (Hahn & Quillfeldt, 1998) during the breeding season from December to March, these species return to their breeding colonies only after dusk. Then, in or at the burrows, and only there, they call their partners in a characteristic way or else vocally defend their occupied burrows (Beck & Brown, 1972). Calling is therefore highest at the beginning of the breeding period (Hahn, 2000) even though, in contrast, Storm Petrels are usually silent in flight (Warham, 1990).

The secretive life of these storm petrels leads to great difficulty in detecting their nests. Therefore, the nocturnal calls of these birds were used as a certain sign of breeding and a means of locating their nest burrows. We wanted to obtain the most exact information about storm petrel distribution on the Fildes Peninsula and Ardley Island. We therefore systematically surveyed the entire study area at night. The nest locations were detected under suitable weather conditions just after twilight. On calm, quiet nights the storm petrel calls could easily be exactly localised and, because of their species specific characteristics (Bretagnolle, 1989; Bretagnolle & Robisson, 1991), easily assigned to the correct species.

Surveying was carried out on a total of 24 nights between 23:00 and 03:00 in December, January and February during the study period. The advantage of the night survey using the nocturnal calls was that the birds were not disturbed at their nests. storm petrels are known to be relatively sensitive to disturbance to which they can react by desertion and by abandoning their brood (Warham, 1990).

Detection of the birds during the day (*e.g.* from calls from the breeding burrow, or noting repeated approach flights towards the same place) is unusual because of heavy predation by skuas. These signs were therefore only used as a supplement to the results of the nocturnal survey. Because of the large size of the research area, the considerable dependence of the survey on the weather conditions and on the tides in some cases, as well as on safety grounds, many areas could not be surveyed more than once. Consequently, the exact numbers of breeding pairs could not be determined and they were consequently evaluated by categories chosen as follows:

< 10; 10 – 100; > 100 breeding pairs (BP)

Small, easily delimited areas marked by calling by lone breeders were localised as single points with GPS (Garmin 72). Larger breeding colonies were drawn on maps and later digitalised as polygons with the help of the ArcGIS program.

Some poorly accessible or inaccessible coast sections, as well as the offshore islands of Diomedea, Geologists, Dart, and Two Summit could not be surveyed by night. The islands, on the basis of our knowledge of the habitat structure, certainly provide breeding sites for storm petrels. This was substantiated by observations carried out during the day. The number of breeding pairs in these areas was therefore estimated on the basis of the local habitat type and the experience gained during the Fildes Peninsula survey.

3.4.2 Seal populations

Monthly counts of seals were carried out during all three field seasons along the entire coast of the Fildes Peninsula and Ardley Island. Whenever possible, the entire coastline was checked on a single day (for counting schedules Sec. 4.5.11.). The basis of the counts was the existing division of the coast into clearly differentiated bays in a way that facilitated counts. The same scheme was also used in the 1980s by GDR scientists (Fig. 3.4.-2).

In the 2004/05 season the counts were undertaken with the co-operation of the Russian biologist I. Chupin who also provided his counts from March 2005. In addition, counts by A. Froehlich took place every 14 days between April and October during the winter of 2006.

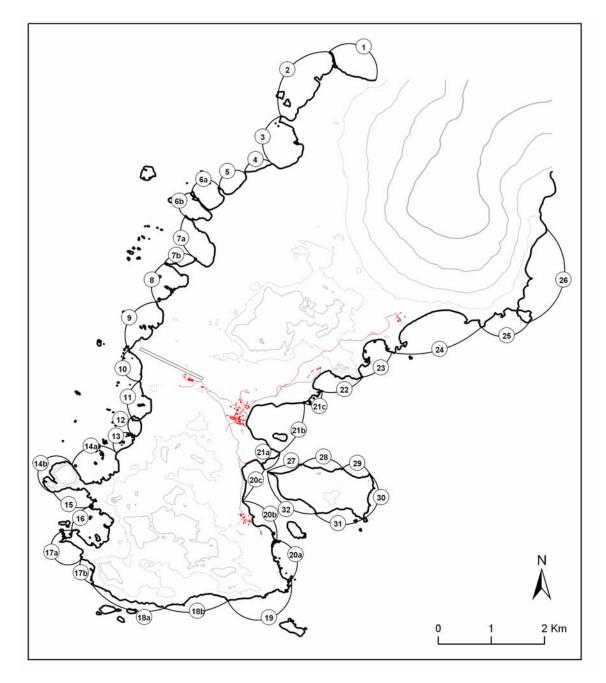


Fig. 3.4.-2: Numbering of the bays on Fildes Peninsula and Ardley Island as the basis for seal counts

In addition to the counts, and in order to cover sections along the Fildes Peninsula and Ardley Island coasts that are sensitive to disturbance, all groups of > 10 resting Elephant Seals (*Mirounga leonina*) were mapped with the help of GPS (Fig. 3.4.-3).

We paid particular attention to the pupping beaches. Only the Antarctic Fur Seals (*Arctocephalus gazella*) pup in summer (December). However, the Weddell Seals

(*Leptonychotes weddelli*) and Leopard Seals (*Hydrurga leptonyx*) pup in September and October and the Southern Elephant Seals in October, *i.e.* not during our stay in the Region. Therefore, apart from occasional observations of young Fur Seals during the summer seal counts, our examination of pupping places depends predominantly on the support of overwintering research station personnel or scientists (A. Petrov, O. Sakharov, A. Froehlich). Only the highest numbers of pups of each species noted in repeated visits to bays during the breeding season were taken note of. These figures were included in the geographic presentation as totals for the three years.



Fig. 3.4.-3: Mapping a group of Elephant Seals using GPS (photo: Nordt)

3.4.3. Vegetation survey

The vegetation survey was carried out during the 2004/05 and 2005/06 seasons although it was started only after the snow had thawed over large areas. Initially the whole study area was traversed in order to choose a suitable classification scheme for the vegetation. No single standard procedure for vegetation surveys in the Antarctic was found in a preparatory search of the literature. Therefore we recorded the main species or the genera of mosses and lichens. Because it was impossible to identify species precisely on site without involving experts therefore categorisation was carried out along the lines of the dominant species system of Ochyra (1998) and Lindsay (1971) (Tab. 3.4.-1). Tab. 3.4.-1 Classification of the vegetation of the Fildes Region by using the plant sociology scheme of "subformations" with subsidiary "associations" and "sociations" following Ochyra (1998) and Lindsay (1971)

Subformation		Association		Sociation		
1	flowering plants	А	Deschampsia antarctica			
2	crustose lichens	А	Caloplaca - Xanthoria sp.	A1	with many mosses	
		В	Placopsis contortuplicata			
		С	Turgidosculum complicatulum			
		D	Rhizocarpon geographicum			
3	foliose lichens and cushion mosses	d cushion		A1	Usnea sp.	
				A2	Usnea sp. + Himantormia sp.	
				A3	Andreaea sp.	
				A4	Andreaea sp. + Ochrolechia	
				A5	frigida Himantoria sp.	
				A6	<i>Usnea</i> sp. + various other species	
		В	Polytrichastrum alpinum			
		С	Andreaea, Psoroma sp.			
		D	Conostomum magellanicum			
		Е	Turgidosculum complicatulum +			
4	Peat-forming	А	crustose lichens Chorisodontium aciphyllum	A1	Chorisodontium aciphyllum	
т	mosses	11	Chorisouonitain aciphytiain	111		
			- Polytrichastrum alpinum	A2	both	
				A3	Polytrichastrum alpinum	
				A4	<i>Chorisodontium aciphyllum</i> + <i>Sanionia</i> sp.	
5	Moss carpet	А	Warnstorfia, Brachythecium	A1	scree with crustose lichens	
	standing	В	Sanionia sp.	B1	(+ Andreaea) scree with crustose lichens (+ Andreaea)	
			Sanionia sp.	B2	+3c	
		С	Syntrichia princeps			
6	Cushion mosses	А	Sanionia sp.	A1	scree with crustose lichens	
	flowing	В	Bryum sp.	B1	(+ Andreaea) scree with crustose lichens (+ Andreaea)	
		С	Syntrichia sp.	C1	scree with crustose lichens	
		D	Warnstorfia, Brachythecium	D1	(+ <i>Andreaea</i>) scree with crustose lichens	
					(+ Andreaea)	

Photographic documentation of the vegetation classification is given in Appendix 2. It was particularly difficult to identify the dominant species of mosses and lichens when they occurred in species mixtures or when identification of a species was not possible in the field. In such cases, samples were taken (in total 55 mixed species samples) and these were identified by experts (see Appendix 3). The Russian lichen expert Mikhail Andreev identified some of the samples on site.

Because the study site was so large, it required a simple, rapid, but still relatively exact survey method. A minimum size limit was therefore imposed of 10 m^2 for single patches or of several patches close together (< 5 m apart).

The individual vegetation patches were recorded with GPS-12-channel/L1 receivers (Novatel smart antennaTM) connected, for data storage, to a Panasonic Handheld Toughbook CF-P1. The data logging software ESRI ArcPad facilitated the conversion of the measurement data into the ESRI format used for the project. Even so, some limited incompatibilities were encountered between these applications from the same manufacturers. These predominantly related to the transfer of attributes. The data model "Polygon" was applied to ensure an adequate presentation of the vegetation units. The following attributes were defined: serial number, main genus, subformation, association, cover, and sample number, photograph number. A note field was also included predominantly to hold other genera and species, but also additional notes. The specific measurements were made by walking around the patches with a GPS receiver. Only very exceptionally was the mapping carried out visually and was the case only if the vegetation would be otherwise severely damaged or if the patch edges were inaccessible because of their position (*e.g.* exposed steep slopes).

Survey work was initially carried out with this method. It was therefore not possible to estimate in advance how long it would take to cover the entire study area. Ardley Island and the most heavily used areas were surveyed, therefore, so as to capture the complete range of plant cover and disturbance severity (Fig. 3.4.-4):

- Uruguayan research station Artigas and eastwards to Nebles Point
- Area around the Russian research station Bellingshausen as far as the station's diesel tanks (~1.5 km north of the station itself)
- Chilean airport and its surroundings
- West coast southward of the airport as far as Flat Top
- Chilean research stations Frei and Escudero and southwards as far as the Chinese station
- Chinese research station Great Wall as far as Half Three Point.

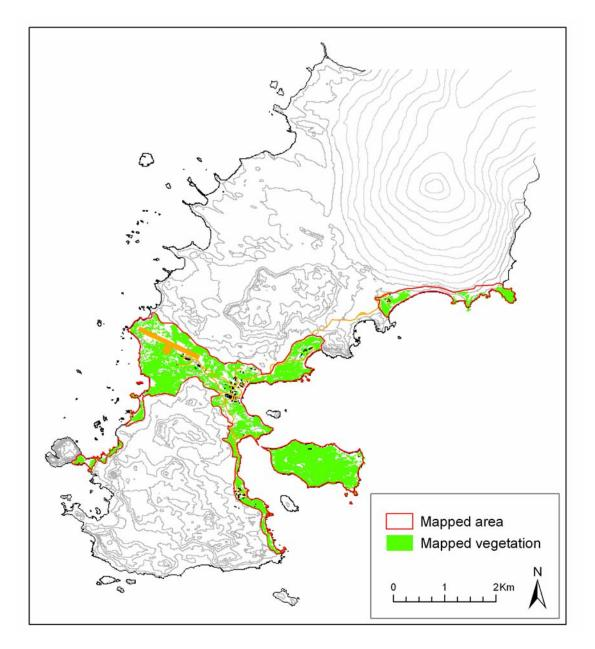


Fig. 3.4.-4: Overview of the Fildes Region area covered by the vegetation survey in 2004/05 and 2005/06. The red border shows the investigated areas, green shading the occurrence of vegetation in these areas.

As not all areas of the Fildes Region could be surveyed intensively (Fig. 3.4.-4) additional botanical descriptions were made for Dart Island and Two Summit Island. Thus, the vegetation characteristics on Dart and Two Summit islands were documented in February 2006 during counts of the Southern Giant Petrel. Intensive survey of these islands was not undertaken, however, because persistent disturbance of the birds had to

be avoided. Furthermore, long stays on the islands were prevented because of the poor weather conditions prevailing at that time. Dart and Two Summit are situated in the Fildes Strait south of the Fildes Peninsula ($62^{\circ}14^{\prime}$ S, $59^{\circ}01^{\prime}$ W and $62^{\circ}14^{\prime}$ S, $58^{\circ}57^{\prime}$ W; Fig. 4.5.-47).

Deschampsia antarctica was additionally surveyed in some parts of the research area. The size of each colony, defined as an isolated clump or patch of the grass, was assigned to one of five categories ($< 0.01 \text{ m}^2$; 0.1 m^2 ; 10 m^2 ; $> 100 \text{ m}^2$).

A full species catalogue was drawn up for the flowering plants, lichens, mosses and liverworts by searching the literature and by enquiries to herbaria (see Appendix 1).

3.5. Tourist activities

3.5.1. Use of space by visitors

In order to determine space use by visitors we processed a *visitor index* (*bi*) on the basis of the data we had collected. The study area was divided into a raster grid of 500×500 m cells. We documented the number of visitors (*z*) and the number of visits (*e*) for each cell for the entire study area. Studies on the influence of the visitor group size and frequency of visits on the strength of animal reactions have shown the importance of both these variables (*e.g.* Burger et al., 1995; Carney & Sydeman, 1999; Birke 2002; Beale, 2005). The aim was therefore to develop an index for tourist activity that gave equal weight to both variables. This was achieved by introducing a weighting factor (*k*) derived as the quotient of the arithmetic average of both variables (1). The following formula was thus applied to each raster cell under ESRI ArcGIS:

$$k = \frac{z}{\overline{e}}$$
(1)

$$bi = \frac{z}{k} + e$$
(2)

$$bi = visitor index$$

$$e = total number of visits$$

$$k = weighting factor$$

Because human activities are concentrated in the vicinity of the research stations it was often difficult to separate clearly visitor activity from station operations. Nevertheless, the distribution of visitors reflects in essentials the observed pattern of pedestrian use of the trackways (with the exception of scientists) despite the incompleteness and the slight under-representation of distant areas.

However, there were no complete data available to us on the length of stay in the sites concerned or on what exactly the visitors did there.

3.6. Opinion survey to station members

An anonymous enquiry among research station members (personnel and scientists) of all the states represented on the Fildes Peninsula was undertaken during the three field seasons. The enquiry was designed to discover the knowledge station members had of environmental topics, their recreational behaviour, and their attitudes to a range of guidelines and measures for the protection of the flora and fauna. A questionnaire was developed (see Appendix 4), translated into Chinese, English, German, Russian and Spanish, and distributed.

Distribution was undertaken by station leaders, a procedure that meant that station members could not query any question directly with its originators. It is therefore not surprising that in 79 of the 216 questionnaires returned one or more questions were answered incompletely or not at all.

Two variables were compared in contingency tables (likelihood ratio chi-squared test for categorical data). In order to carry out a trend analysis of the questions on personal attitudes the categories "strongly disagree" and "disagree" were combined, as were "strongly agree" and "agree". These values were then tested by the chi-squared test against the values expected under the null hypothesis of no trend of 50 % disagree and 50 % agree.

3.7. Risk analysis

An index was constructed to illustrate the spatial distribution of potential conflicts between visitors and the local fauna. This index was composed of the *visitor index* (Sec. 3.5.) and a *faunal index* and evaluates the potential conflict between visitors on foot and wildlife.

The faunal index was derived by considering together the bird breeding localities, seal pupping, and seal haul outs determined during the three field seasons. The numbers of breeding pairs of birds, young seals born the previous summer, and resting seals, for each species and season were assigned to raster cells (Sec. 2.2.6.). To accommodate the high intra-seasonal variation in the numbers of individuals using seal haul-outs, the maximum values were used for each bay and each season. The raster dataset for each species was then averaged over the three seasons and weighted to reflect breeding and protection status (Tab. 3.7.-1). Summing the resulting data produced the *faunal index* (fi) (3):

$$fi = \sum_{x=1}^{y} \left(p_x \cdot n_x \right) \tag{3}$$

fi = faunal index p = weighting factor (0.5 - resting location, 1 - breeding or pupping ground, 2 - protected breedingbird)<math>n = number of breeding, pupping, and resting locations averaged over seasonx = species y = species numbers

We developed an index of conflict potential in order to carry out a spatial analysis of the potential effects of visitor traffic on the fauna of the Fildes Region. The *conflict potential* kp (4) is then derived as the product of the *faunal* (3) and the *visitor* (2) *indices*.

$$kp = fi \cdot bi \tag{4}$$

$$kp = conflict potential$$

Tab. 3.7.-1: Weighting factors using in calculating the faunal index (the differentiation between reproducing seal species and those moulting skin or fur refers to their condition in the period December to March).

Breeding species	Moulting species	Threatened species (IUCN)	
factor 1	factor 0.5	factor 2	
Adélie Penguin	Weddell Seal	Southern Giant Petrel	
Pygoscelis adeliae	Leptonychotes weddelli	Macronectes giganteus	
Chinstrap Penguin	Leopard Seal		
P. antarctica	Hydrurga leptonyx		
Gentoo Penguin	Crabeater Seal		
Р. рариа	Lobodon carcinophagus		
Kelp Gull	Southern Elephant Seal		
Larus dominicanus	Mirounga leonina		
Brown Skua			
Catharacta antarctica lonnbergi			
South Polar Skua			
C. maccormicki			
Antarctic Tern			
Sterna vittata			
Wilson's Storm Petrel			
Oceanites oceanicus			
Black-bellied Storm Petrel			
Fregetta tropica			
Cape Petrel			
Daption capensis			
Snowy Sheathbill			
Chionis alba			
Antarctic Fur Seal			
Arctocephalus gazella			

3.8. Mapping

All the thematic maps presented in this report were prepared on the basis of the UTM projection (Zone 21E) unless stated otherwise. Topographical base lines (*e.g.* heights and coastlines) were derived from databases made available either by the SCAR KGIS project (Vogt et al., 2004) or by SCAR's Antarctic Digital Database (ADD) (www.add.scar.org). The spatial data was managed and processed, and the maps were produced, using the software ArcGIS produced by the company ESRI.

4. Results and discussion

4.1. History of research stations

4.1.1. Research stations on King George Island

King George Island belongs to the South Shetland Islands and lies on the northwestern side of the Antarctic Peninsula (~1,200 km south of the southern tip of South America). Because a large proportion of it is free of ice, it has the greatest density of research stations in the Antarctic (Tab. 4.1.-1; Fig. 4.1.-1). The Chilean airport in the southwest of the island is the logistics centre for the transport of goods and people. In addition to local land and helicopter traffic between them, the stations are also supplied by ships discharging on the south side of the island and most frequently in Admiralty Bay and Maxwell Bay.

Nation	Name of station	Situated	Operational since	Туре
Argentina	Jubany	Potter Peninsula 62°14.27' S, 058°39.87' W	1982	year round
Arg/D/Nl	Dallmann	Potter Peninsula 62°14.27' S 058°39.87' W	1994	seasonal
Brazil	Comandante Ferraz	Keller Peninsula 62°05.00' S 058°23.47' W	1984	year round
Chile	Escudero	Fildes Peninsula 62°12.07' S 058°57.75' W	1994	year round
Chile	Frei	Fildes Peninsula 62°12.00' S 058°57.85' W	1969	year round
China	Great Wall	Fildes Peninsula 62°12.98' S 058°57.73' W	1985	year round
Korea	King Sejong	Barton Peninsula 62°13.40' S 058°47.35' W	1988	year round
Peru	Machu Picchu	Crepín Point 62°05.49' S 058°28.27' W	1989	seasonal
Poland	Arctowski	Arctowski Cove 62°09.57' S 058°28.25' W	1977	year round
Russia	Bellingshausen	Fildes Peninsula 62°11.78' S 058°57.65' W	1968	year round
Uruguay	Artigas	Fildes Peninsula 62°11.07'S 058°54.15'W	1984	year round

Tab. 4.1.-1: Research stations on King George Island (source: http://www.comnap.aq/facilities)

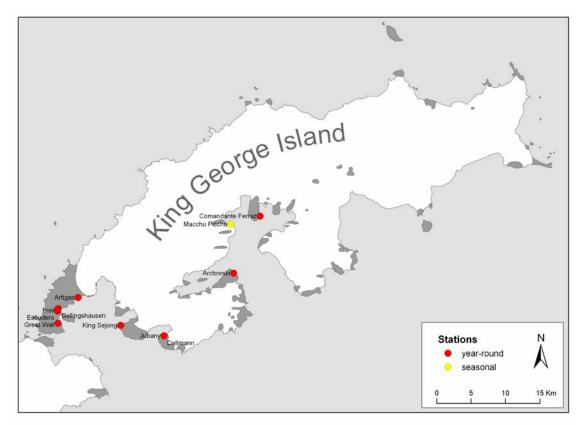


Fig. 4.1.-1: Location of the research stations on King George Island

4.1.2. Research stations of the Fildes Region

All the research stations on the Fildes Peninsula are staffed year-round (Figs. 4.1.-2 to 4.1.-4), although the numbers of personnel vary according to season (see Figs. 4.1.-5 & 4.1.-6). The Chilean Presidente Eduardo Frei Montalva research station has the largest population which includes naval and airport personnel and their families.

During the 2003/04 summer season \sim 254 people lived and worked on Fildes, and 108 in winter 2004. The figure for summer 2004/05 was 247 and for winter 2005 a total of 82, while the corresponding figures reported for summer 2005/06 were 241 and 95 for winter 2006.



Fig. 4.1.-2: Chinese station Great Wall in the southern Fildes Peninsula (photo: Buesser)



Fig. 4.1.-3: Chilean stations Frei and Escudero in foreground (in part) with Russian station Bellingshausen behind (photo: Buesser)



Fig. 4.1.-4: Uruguayan station Artigas on the Fildes Peninsula (photo: Buesser)

In support of the implementation of guidelines on environmental protection in the Antarctic, there have been repeated international inspections of the research stations during the last few decades. These inspections under Article VII of the Anarctic Treaty and Article 14 of the EP have been carried out by representatives of different Antarctic Treaty Parties (1975 – 2006: six inspections of Artigas, 11 of Bellingshausen, seven of Frei/Marsh and seven of Great Wall; ATCM, 2002a, 2005a, 2007b).

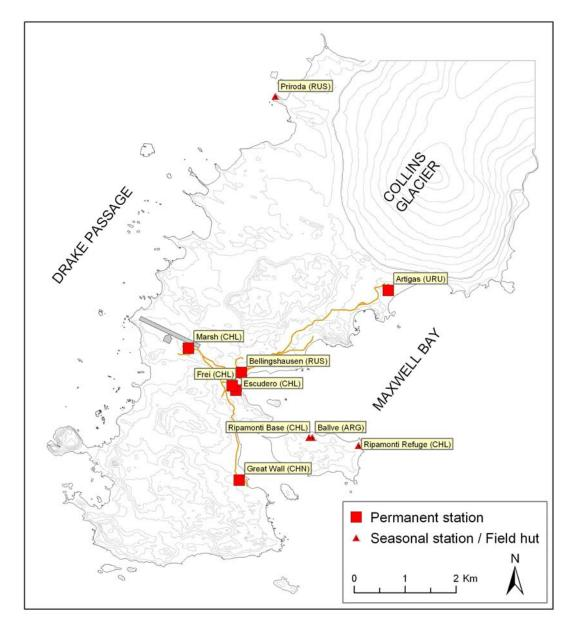


Fig. 4.1.-5: Overview of research stations and field huts of the Fildes Region

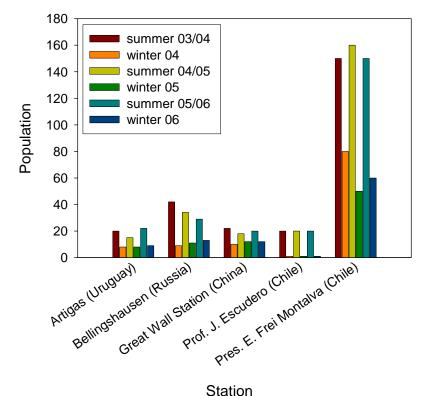


Fig. 4.1.-6: Numbers of people working in the research stations on Fildes Peninsula

4.2. Environmental situation - terrestrial

4.2.1. Old waste dumps and storage areas

During the waste survey 42 areas of diverse size, totalling 40,525 m², were detected on the Fildes Peninsula and Ardley Island, where waste was disposed of. Waste was disposed of by dumping or storing (in ~95 % of the total area), burying (~5 %) or burning (< 1 %).

The majority of waste storage sites were concentrated around the research stations Great Wall, Bellingshausen, and Frei, and around the airport (Fig. 4.2.-1). In addition there were two small sites near Artigas and near the Ripamonti/Ballve complex of huts on Ardley Island (Lange & Naumann, 1989), as well as a few at the Neftebasa storage tanks. There is also, as a particular exception, a collection of waste in the furthest southwest of the peninsula. However, this is not research station waste but a great mass of wood, numerous buoys, and the remains of fishing nets. This marine debris was collected together from the locality by J. Pavliček, who runs the private Czech station "Overnational Ecobase Nelson" on the neighbouring Nelson Island.

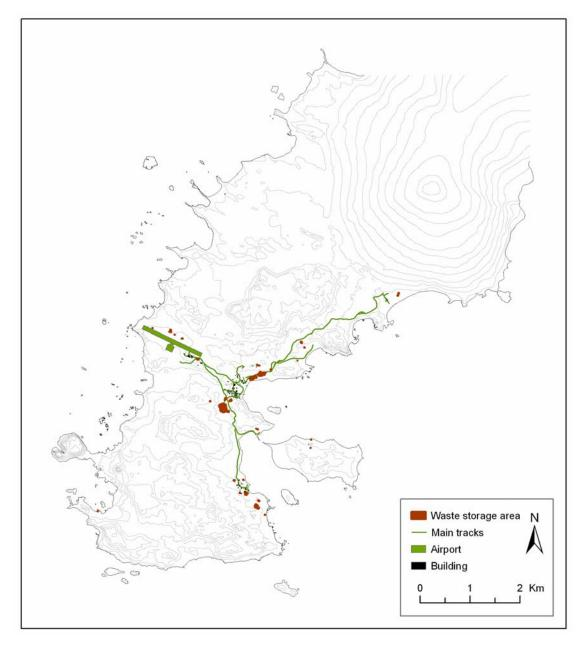


Fig. 4.2.-1: Waste storage areas mapped on the Fildes Peninsula and Ardley Island

The largest number of waste storage areas derived from the Chilean station Frei, in accordance with the age and size of the station (Fig. areas). Widespread fillings of earth and stones, and large amounts of waste are visible south of this station near Long Lake where, in the past, station waste has been dumped, partly into lakes, and then covered up (Tin & Roura, 2004). Some of these storage sites were disturbed during the 2004/05 season as a result of aggregate extraction connected with airport extension construction work. This exposed large masses of waste that had been buried for years (Sec. 4.2.17.).

In addition, according to old reports, waste from the Chilean station is believed to have been buried on either side of the runway, as well as underneath it, in the 1980s (Lange & Naumann, 1989). Several old and current waste storage areas were noted near the airport and the airstrip.

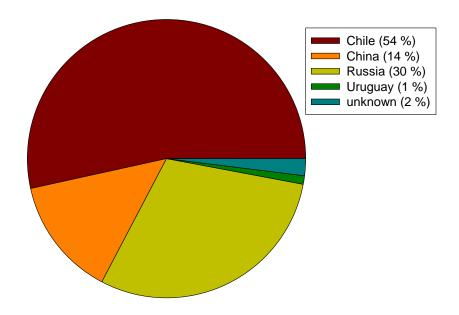


Fig. 4.2.-2: Proportion of total waste storage areas by originating station

The remains of numerous large deposits were visible east and north of Bellingshausen, the Russian station, which were partially covered with earth during the 1990s. These are now increasingly exposed as a result of cryoturbation (Sec. 2.4.3.1.). Old waste storage areas are likewise recognisable around Great Wall, the Chinese station. One of these areas, with a large amount of glass, battery remains, and full medicine bottles lying around, was covered over with earth during the period of the study (Sec. 4.2.3.). Furthermore, within the station grounds, scrap derived from station construction was dug up again while, at the same time, bits of recently dismantled buildings were being buried. Two small waste storage areas with very limited traces on the surface were found in close proximity to the Uruguayan station Artigas and were assigned to that station.

The vast majority of waste areas are old, *i.e.* used in the past, up until the 1990s, for getting rid of waste. However, six small areas (\sim 3 % of the total area) were identified as active and used by Frei and Great Wall station for the deposit of waste. In addition,

despite all the prohibitions on burning station waste in the open that have been implemented since the 1990s (Para. 2, Art. 3, Annex III, EP), a new fire area was detected in January 2006. This was located in the middle of a thick moss carpet (Sec. 4.2.3.).

A third of the waste storage areas, that including the three active sites make up ~ 90 % of the total, include remains of hazardous material such as batteries, solvents or chlorine-containing cleaners (*e.g.* a currently active site north of the runway) (Fig. 4.2.-3). Here, in addition to waste of all kinds, large quantities of hazardous materials in the form of spray paints, paint tins, and empty sulphuric acid and solvent containers have been deposited.

Numerous traces of past waste disposal methods remain visible in the Region, despite various successful efforts to improve the waste situation on the Fildes Peninsula such as, for example, the removal of large quantities of scrap on the initiative of the NGO "Mission Antarctica" (ATCM, 2002c).



Fig. 4.2.-3: An active waste deposit near a station, March 2004 (photo: Buesser)

Not all of the waste storage areas could be included in the survey because of two practices. The first of these is the frequent covering of waste with earth already mentioned, and the second is the earlier common practice of dumping waste in the sea (Mönke & Bick, 1988). Despite these omissions, the results presented here demonstrate waste contamination of parts of the Fildes Peninsula. Discovery of several active waste

storage sites and of an incinerator site demonstrate, furthermore, that research stations continue to dispose of waste, including hazardous and poisonous material, inappropriately; or at least to store it in a dump site (Sec. 4.2.3.). This is despite the existence of regulations against such practices in EP Annex III.

4.2.2. Waste distribution

The wide-ranging waste survey of the Fildes Peninsula and Ardley Island located 2,620 individual items outside the station grounds (Fig. 4.2.-4).

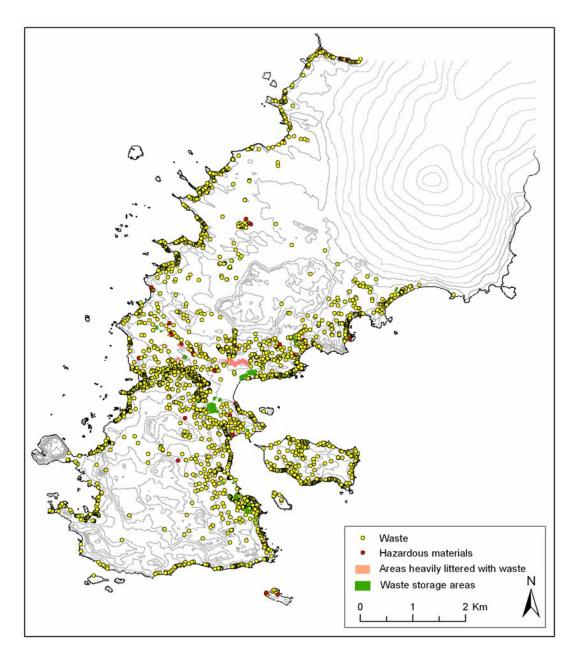


Fig. 4.2.-4: Waste distribution in the Fildes Region

The survey results make very clear that waste is wide-spread on the Fildes Peninsula and Ardley Island. They nevertheless also make it obvious that waste is concentrated around the research stations and in coastal areas. Likewise, most objects classified as hazardous were also detected in these areas (Fig. 4.2.-4).

The majority of waste storage sites detected were in the immediate grounds of the stations (Sec. 4.2.3.). Also entirely within this area were five further areas with exceptionally high waste densities, those qualifying for definition as areas heavily littered with waste (Fig. 4.2.-5).

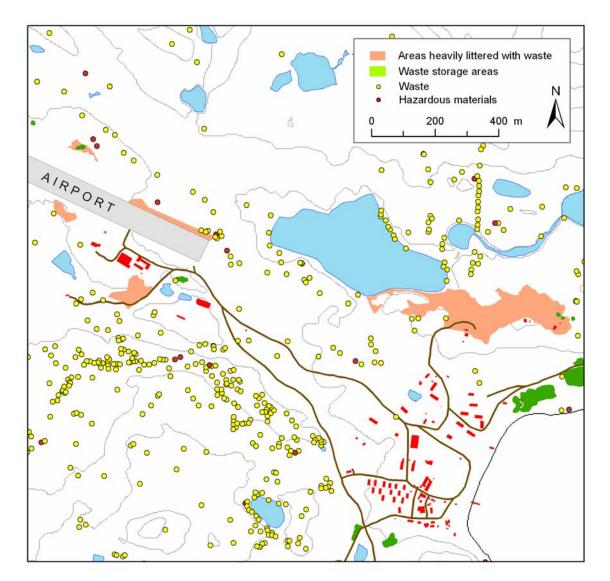


Fig. 4.2.-5: Detailed overview of areas heavily littered with waste in the central Fildes Region

Very often several items of different materials were found at each single locality. The commonest material was wood, at 1,327 sites (~51 % of all sites) (Fig. 4.2.-6), followed by plastic (~39 %), metal (~15 %) and biological materials (~12 %). Clearly less often found were glass (bottles and glass shards) and hazardous materials such as solvent, oil containers and bottles of chlorine-containing cleaners.

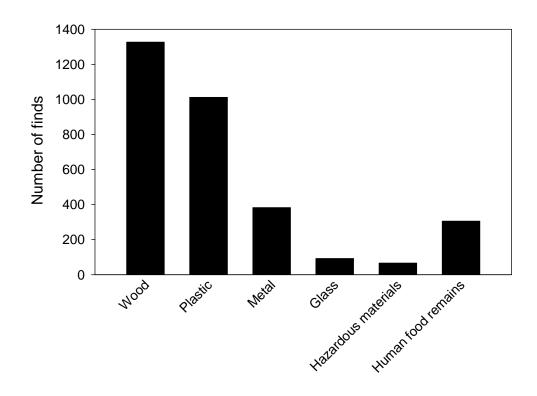


Fig. 4.2.-6: Number of waste finds with the material found at each site

The main cause of waste spread, responsible for ~ 38 % of items, was the casting on shore of marine debris. This category is treated separately (Sec. 4.3.2.) because it is not the result of the direct influence of human activity in the study area and only affects the immediate coastal areas of the Fildes Peninsula and Ardley Island. Depositing, *i.e.* actively taking objects into open terrain, with ~ 31 %, was a further main factor in the spread of waste in the Region. Also of great importance (16 %), given the strong winds that frequently sweep the area, is waste being drifted or blown around. About 10 % of waste finds had been moved by skuas or gulls. These were almost entirely anthropogenic organic items which, because of their importance, are analysed further elsewhere (Sec. 4.2.4.). From time to time, skuas carry the strangest items to their nests such as white billiard balls (similarity with penguin eggs!), tennis balls, wire, bits of plastic, and so on. An additional means by which anthropogenic materials enter the

environment is the disintegration of facilities or buildings such as defunct scientific installations, field huts, or containers (Sec. 4.2.11.7.). However, only ~ 3 % of the waste found originated from this source. Buried, or burned, waste was a minor source apart from the waste storage sites located, overwhelmingly, near research stations.

The origin and the means of disposal for the waste found are presented in Fig. 4.2.-7. Deposited waste is predominantly metal, glass and hazardous materials, whereas wood and plastics enter the area overwhelmingly as stranded marine debris.

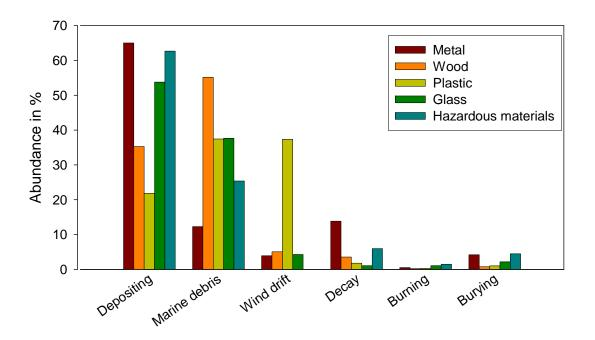


Fig. 4.2.-7: Disposal method and origin of waste according to the type of material (n = 2,620)

Plastic was very frequently washed up on the beach *e.g.* as plastic bottles, whereas large amounts of polythene and polystyrene are evidently carried by the wind. In this respect, it should be realised that the proportion of polystyrene and polythene (generally classified as plastic) is likely to be underestimated. This is because it may be carried by the wind into highly inaccessible places and places difficult to observe and can accumulate in exposed cliffs and heavily fragmented rocks. These are precisely the places preferred by storm petrels as breeding sites.

Particularly evident during the course of the survey were the large quantities of alcohol bottles, some of which had obviously been simply thrown away in the open. It can be accepted therefore that excursions by research station personnel are also a way in which waste enters the environment.

The disintegration of markings, pipes, measuring and experimental equipment has also resulted, and in part still results, in considerable amounts of metal, wood, plastic, and also some hazardous substances, entering the environment. This is particularly so in the immediate vicinity of the research stations of Frei and Bellingshausen. This also applies to the two dilapidated huts in the neighbourhood from which large quantities of waste derive.

At a total of 67 localities hazardous items were encountered that could have caused pollution because of the fuel, lubricants, battery acids, and similar materials that they contained. Most of the hazardous materials were found in the vicinity of stations but similar items, *e.g.* a lorry battery and a refrigerator, were also found in remote locations. The danger of oil contamination is represented by the numerous metal and plastic oil and fuel drums found in the open environment. Such drums were found at 33 localities and, at exactly 50 % of the total, made up the greatest proportion of all hazardous items. Only 1 % of the items found could be identified as clearly of recent origin. Thus, although exact dating was not possible, the condition of most items suggested that they were old. The wide distribution of waste in the Fildes Peninsula and Ardley Island can therefore be accepted as being the result of waste management methods used in the past.

4.2.3. Current waste management

Over the last few years many improvements have been made to waste management procedures after decades of, to some extent, unsafe handling of station waste (Tin & Roura, 2004). Thus, as a general rule, waste is no longer incinerated in the open or stored outside the buildings. Exceptions to this rule are the current waste storage sites (Sec. 4.2.1.), the depositing of waste material from demolished buildings (see below) and an open-air waste incineration site in the 2005/06 season. Furthermore, great value is placed on the separation of the accumulated waste in all stations of the Fildes Peninsula. Separate and distinctly labelled containers for glass, metal, plastic, paper/cardboard and other waste materials are to be found in all buildings. The waste is dealt with in buildings designed for this purpose by specially trained staff who are also responsible for the process of waste incineration. With exception of Escudero station, flammable, non-toxic waste such as paper, cardboard and organic material is burned after moisture has been removed from the waste using a press or similar device. The waste is incinerated at regular intervals and whenever necessary in special incinerators designed for this purpose. The burning of the waste is normally documented using a detailed incineration protocol. The incinerators are powered by diesel; the resulting ash is removed and disposed of in the countries of origin. The quantity, type and composition of the gases and particles that are emitted by the plants in spite of their integrated filters are unknown. The incineration often causes a clearly detectable smell. Where necessary, glass and metal are reduced to small pieces, compressed, and as in the case of ash, used oil, batteries and toxic substances, returned to their countries of origin annually or every two years. Altogether the current waste management of stations in the Fildes Region is of a relatively high standard. Discrepancies are found as a result of differences in national standards, for example in the level of technology of the waste incinerator and of the filter system installed. To some extent there are still deficiencies in the handling of organic station waste (Sec. 4.2.4.). Moreover large amounts of polystyrene are brought in as packaging material, which not infrequently get out into the open and is blown by the wind to areas far away from the station (Sec. 4.2.2.).

In the past an effort was made in all stations to clear away waste lying in the grounds. As a result the exterior appearance of the station grounds has considerably improved in comparison with the condition reported after numerous inspections carried out by representatives of the Antarctic Treaty Parties (Tin & Roura, 2004; ATCM, 2005a). Several waste collection drives were carried out by the Great Wall and Frei stations during the investigation period.

The current waste management of each station will now be individually described, insofar as it varies from the usual procedures on the Fildes Peninsula (Sec. 4.2.3.1.) or has special characteristics.

a) Artigas

In the station grounds of Artigas there was a storage area, in close proximity to the generator station and surrounded by a small earth bank, where old pipes, foundations and large pieces of wood were stored. As only heavy material was stored there, there was no danger of the wind spreading the waste outside the storage site.

Plastic waste is not burned but compressed and returned to Uruguay by ship. Station personnel informed us that, in order to reduce the amount of packaging waste, a large proportion of foodstuffs are delivered in reusable plastic crates. During construction of a new building in the 2005/06 season strict measures were taken to make sure that no packaging or building material got into the surrounding area. In addition, in February 2006 Lago Uruguay, a source of drinking water, was cleared of scrap metal that had got into the lake partly as a result of a pump fire the previous year.

Once a year, near the end of March, Uruguayan station members monitor marine debris according to CCAMLR standards. The amount of washed up marine debris (ATCM,

2006e) is estimated along three sections of the Drake coast and the beach sections are checked for injured or oil-contaminated animals.

b) Bellingshausen

As a result of past waste management practices, a considerable number of small items of waste such as shards, wire, and the like, are spread around within the grounds of the station, whose removal would require a disproportionately high effort. Moreover, numerous remains of old measuring stations, pipes and cables, markings and huts are to be found near the station, which, due to progressive decomposition, act as an additional source of anthropogenic material that enters the surrounding area (Secs. 4.2.2. & 4.2.11.7.).

c) Escudero

The Escudero Station operates independently from Frei Station and possesses its own waste system that is based on the complete return transport of all the accumulated waste of the station. There is no waste incineration or waste transport to Frei Station. All accumulated waste is separated into different materials (glass, plastic, paper/cardboard, aluminium, other metals, wood and residual waste), packed and stored. Together with batteries, materials containing heavy metals and accumulated used oil or lubricants, the waste thus collected is transported by sea to Chile where it is disposed of. In the 2005/06 season the Ripamonti field station was partially dismantled and a field container was broken up (Sec. 4.2.11.7.). This put a stop to materials coming loose and being released into the surrounding area, a problem that had already been noticed to some degree.

d) Frei

Since the Frei station is, with the exception of fuel delivery, completely supplied by air, all accumulated station waste that is not incinerated is returned to Chile by airplane. Waste from the Capuerto naval base is added to the waste system at Frei Station. In the 2003/04 season, a new building for waste incineration was constructed in the northeastern part of the station. Here a modern double chamber incinerator was built to satisfy the needs of the 80 - 120 occupants of Frei, the biggest station on Fildes.

e) Great Wall

In 2003/04 materials resulting from a building demolition were open stored in the station grounds until their removal by ship in the following season. Because of the defective fastening down of insulating material, a considerable amount of polystyrene

and plastic sheeting was dispersed by the wind. This blew into the immediate surroundings as well as much further away. Skuas also spread foam rubber insulation from water pipes. On the other hand there were many waste collecting campaigns in the station grounds and in the immediate surroundings during the study period, which, however, did not include more distant areas where material from the station had demonstrably also spread.

Diverse waste management strategies were also recorded in the handling of old waste dumps and storage areas. On the one hand a section of beach in the station grounds was excavated in 2003/04 to remove scrap that was there. Through this procedure, moss-grown surfaces were damaged. On the other hand, shortly afterwards, remains of the old generator building that was demolished in 2002 were buried at their original location. Additionally, in February 2004, an old waste dump to the south of the station and close to a lake, on the surface of which could be seen large amounts of glass and remains of batteries and medicines, was covered over and levelled with material from an adjacent slope. The then station leader told us that this was done in order to protect skuas that were nesting nearby. A future excavation and evacuation of hazardous materials is planned.

4.2.4. Discharge of organic material

By means of a systematic mapping of anthropogenic food remains, including data from earlier and parallel studies of skuas, a total of 306 places were recorded where there were anthropogenic food remains. The findings were predominantly bones with clear signs of having been cut (Fig. 4.2.-8a), for example sheep bones (Fig. 4.2.-8b), and occasionally vegetable food remains like peach stones or corncobs. These were very often found by skua nests or feeding grounds because these birds regurgitate such indigestible food in the form of pellets.



Fig. 4.2.-8a & b: Typical remnants of human food found (a) domestic animal bone with evident cut end (b) sheep jawbone (photos: Buesser)

As indigestible food remains such as bones and pellets do not break down for many years, Figure 4.2.-9 represents an up-to-date snapshot of the spatial distribution of anthropogenic food remains resulting from the introduction of organic waste from stations over many years. Clearly noticeable is that the majority of finds are concentrated in areas near to stations (Fig. 4.2.-9).

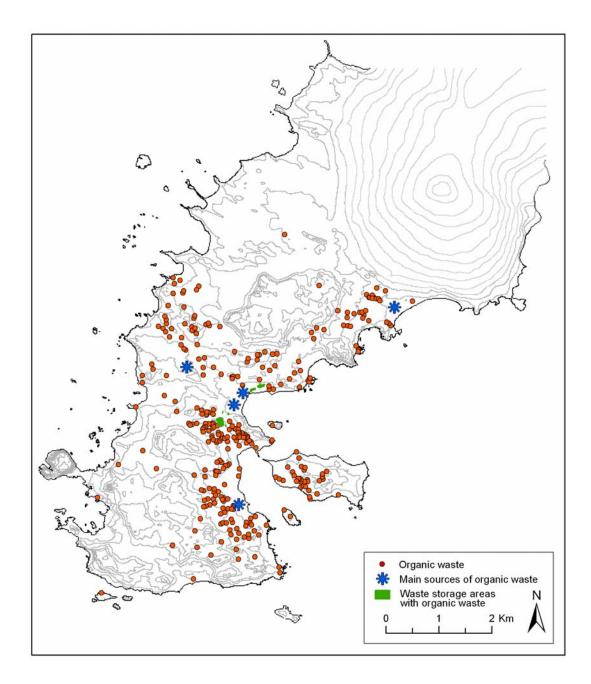


Fig. 4.2.-9: Distribution of anthropogenic food remains in the Fildes Region

It was shown that Skuas (~77 %) and Kelp Gulls (~10 %) feeding in and around stations and taking food to their nesting or feeding areas are the main cause of the spread of anthropogenic food on the Fildes Peninsula (Fig. 4.2.-10). Only a secondary role (~6 %) is played by people directly depositing organic waste from stations in the station grounds (Sec. 4.2.1.) or even in places far removed from the stations (Sec. 4.2.2.), such as field huts and barbecue and picnic areas. These latter places are often to be found in scenically attractive places and are to a certain extent regularly used by station personnel. In about 6 % of places where food remains were found, it was not discernible whether the food remains were left by people or brought by skuas or gulls.

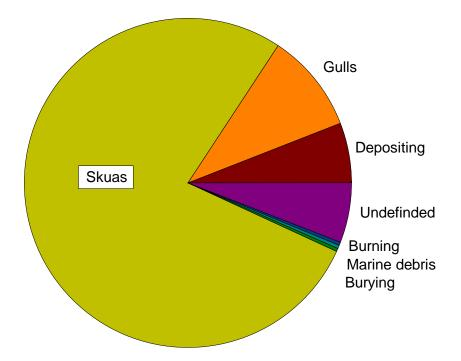
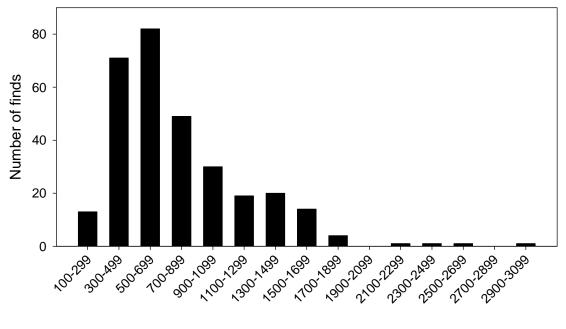


Fig. 4.2.-10: Causes of the distribution of human food remains in the Fildes Region expressed as proportions

This type of data recording (Sec. 3.1.3.) does not allow us to reach quantitative conclusions about the frequency with which station waste is used as a resource by skuas or gulls. It only allows us to make statements to a limited extent about the precise time when this resource is used. However, in approximately 3 % of finds fresh anthropogenic food remains were detected. This supports the view that birds currently have access to anthropogenic food or food remains in the form of station waste.

It is rarely possible to work out the origin of the anthropogenic food from the type of find. This was only possible in the case of remains of station-specific foodstuffs that could be identified without any doubt. Because the degree of the use of this nutritional

resource depends strongly on its accessibility or on distance from the stations (Wang & Norman, 1993), determining the distance of a find from the nearest station can provide a valuable hint as to its origin. The frequency distribution of distances between biological waste finds and the nearest station (Fig. 4.2.-11) clearly indicates that most finds were located between 100 m and \sim 2,000 m from the nearest station (Fig. 4.2.-11). The median distance between finds of biological waste and the nearest station was 788 m (minimum, 100 m; maximum, 3,079 m). This is partly due to finds of anthropogenic food remains in waste storage sites near stations (Sec. 4.2.1.) but particularly due to the fact that skuas mainly search for food within a limited radius around their own territory. For this reason the distances between the locations of the finds and the stations indicate the sources of the food.



Distance in m

Fig. 4.2.-11: Frequency distribution of distances between finds of biological waste and the nearest research station

In the central sector of the Fildes Peninsula, determination of distance (Fig. 4.2.-11) is only of limited use in pinpointing the origins of biological waste finds because there are several potential sources of organic station waste within a very small area (Bellingshausen, Frei, Escudero, Capuerto, airport). After adding together all these sources approximately 52 % of biological waste finds can be said to have come from this area. Due to the comparatively isolated position of the stations Artigas (12 %) and

Great Wall (37 %) and the fact that the maximum distance was approximately 3000 m, the causal relationship between the places where food remains are found and the distance to the station is made especially clear. Despite definite overlap with the grounds of Frei and Bellingshausen stations in the region of Meseta la Cruz, a remarkably large number of anthropogenic food remains can be attributed to the Great Wall station (Fig. 4.2.-9).

In recent years a number of studies have been carried out into skua nutrition in this area both by us and by Chinese colleagues. In these studies all food remains were removed from the nests at least once every season. Much of the organic waste found has therefore accumulated since then and clearly indicates that anthropogenic food remains are currently plentiful and widespread.

The results of the mapping of biological waste and the observations of skua's foraging behaviour in station grounds demonstrate that skuas and gulls living in the region of the Fildes Peninsula and Ardley Island still use the remains of human food as a food resource. The potential they have to do this, together with the extent of the spread of organic waste from stations into the environment, depend strongly on current waste management of the stations (Sec. 4.2.3.) as well as on the behaviour of station members. As opposed to practice in the past, in all stations organic waste is nowadays normally inaccessible to birds, being stored either in closed rooms or in locked containers outdoors. During the study period exceptions to this rule were observed at the Chinese Great Wall station several times. The observations ranged from temporarily open waste bins containing kitchen waste (Fig. 4.2.-12a), to finds of foods such as uncooked rice and beans in the sea due to an incident during the unloading of the supply ship in December 2004. When workers abruptly stopped unloading cargo, numerous skuas and Kelp Gulls were able to get hold of large quantities of food meant for the station from the rain-drenched cardboard boxes left on the pier. Days later skuas were still observed and recorded feeding on large pieces of meat. Moreover, strong winds blew into areas long distances away, a lot of cardboard, polystyrene and foam material that doubtless originated from this source (Sec. 4.2.2.).

In addition to the accessibility of station waste, active feeding by birds plays an important role in spreading organic materials (ATCM, 2001a, b). Thus there are one or more pairs of marked brown skuas at all stations of the Fildes Peninsula, which to some extent have been considered "station pets" for years and are fed regularly (Fig. 4.2.-12b). Fresh remains of station foods are correspondingly frequently found by their nests. In the same way this tradition of feeding is reflected in the behaviour of these individuals, as they actively defend the station grounds as their feeding territory against conspecifics.

The winter feeding of Sheathbills (*Chionis alba*) is also common up to the present day. For this reason large numbers of these birds spend the winter at the stations (pers. comm. H.-U. Peter, A. Froehlich).



Fig. 4.2.-12a & b: Brown Skuas feeding in station grounds (a) in biological waste containers of Great Wall (photo: Buesser) (b) being fed in Bellingshausen (photo: Bellingshausen Station)

4.2.5. Fuel storage and measures to prevent oil contamination

Due to its geographical location and the existence of the Chilean airport, as well as a number of stations, the Fildes Peninsula has an important function as a logistic node for the whole region of the Antarctic Peninsula. Accordingly, large quantities of fuel are needed there.

Oil pollution is one of the greatest environmental dangers in the Antarctic region (ATCM, 1999a). Potential risks originate mainly from the transfer of fuel from supply ships to storage tanks, transport within the station and between stations, leaks in tanks or pipelines, as well as to a lesser extent from the cleaning of tanks. The danger of oil pollution clearly increases with the number of fuel transfers between the supply ship, different tanks and the final destination where the fuel is used for energy production. According to EP agreements (Article 15), each station must have a contingency plan that should prevent any environmental damage in the case of an accident e.g. involving oil. The measures that have been planned and the available means to avoid and contain oil disasters are various. They range from raised edges to the tank basins through floating oil booms (known from Artigas and Bellingshausen), to the availability of oil-absorbing textiles (known from Bellingshausen) and chemicals that bind or break down oil (known from Great Wall and Artigas stations). In addition, Argentinean and Chilean ships carry out regular exercises in the context of a combined patrol to contain a possible oil slick with the help of oil booms. These booms were also used in the case of

an oil disaster in December 2005 (Sec. 4.2.6.). Various maintenance jobs were carried out during the study period on the diesel tanks in all stations, in which, at least, rust was removed from the tanks and they were painted with anticorrosive paint.

Power generation at the stations is exclusively by diesel generators, which cause the greatest consumption of fuel, together with the use of airplanes and helicopters. Depending on the amount of fuel consumption each station possesses one or more fuel stores inside or at the edge of the station grounds. Due to the permafrost, all diesel pipelines, as well as water and waste-water disposal pipes, run above ground.



Fig. 4.2.-13: Neftebasa – large oil tank farm (photo: Buesser)

A special case is the large fuel store "Neftebasa", built in 1970/71 and in 1988/89 extended by three new tanks (Lange & Naumann, 1989; ATCM, 2005a). This is located northeast of Bellingshausen Station and was used to supply fuel to the Soviet Antarctic whaling and fishing fleet (Fig. 4.2.-13). All nine of the large tanks are single-walled. They are interconnected by permanent pipelines and three of them are each of 150,000 litre capacity and the remaining six are each of 250,000 litres. At present only two tanks are still being used for fuel storage by Bellingshausen and Artigas stations. There is considerable oil pollution in the area around the tanks (Sec. 4.2.6.). Moreover, in the past waste was buried in close proximity to the tanks (Sec. 4.2.2.). In the near future the dismantling and disposal of the tanks is planned, with the help of a NGO

("Inspire!"), staff members of which were involved in the 2002 clean-up campaign at Bellingshausen (pers. comm. G. Evans).

Fuel consumption differs between stations and depends on the number of buildings and facilities to be supplied with energy, as well as the size of the station's own fleet of vehicles. In the following sections descriptions of fuel consumption and any logistical peculiarities of the stations will be presented.

a) Artigas

The total diesel consumption of the station Artigas adds up to approximately 170,000 litres per year. Every year a Uruguayan supply ship brings in the amount of diesel fuel needed. The fuel is pumped ashore along a floating pipeline into one of the huge storage tanks of Neftebasa leased from Bellingshausen station. After fuel transfer, the pipeline is blown clear by compressed air and left near the tanks or at the beach. Afterwards the diesel is transported by land to the station and filled into the station's five holding tanks whose total capacity is 120,000 litres. These tanks are located right next to the generator house and are set in sealed basins. This transport of fuel in a tank trailer pulled by a tractor or tracked vehicle makes up a great deal of the traffic on the roads between Neftebasa and Artigas (Sec. 4.2.13.). Depending on need, further transport of diesel to refill the tanks takes place.

b) Bellingshausen

At Bellingshausen diesel is supplied in the same way as for Artigas but at intervals of 2-3 years and by a Russian supply ship. The transport of diesel to the station is been carried out by tracked vehicle pulling a tank trailer or by tank lorry. This has led to repeated oil contamination of parts of the road and to very frequent use of this particular stretch (Secs. 4.2.6. & 4.2.13.).

The station's storage tanks have been renewed recently and stand on a concrete foundation with a raised rim (in tank basins). According to the station leader, \sim 120,000 litres a year are used for power generation and about 2,000 litres in the station's vehicles and boats.

c) Escudero

Because Escudero station operates for only around two months a year (January and February), fuel consumption is only about 12,000 litres, clearly less than other stations of the Fildes Peninsula. About 200 litres of diesel might be needed in addition for vehicles, as well as about 125 litres for the zodiac and for pump operation. The fuel supply for Escudero comes by sea in plastic oil drums of 200 litres each. These,

immediately after landing, are transported from the beach to the station grounds where they are emptied into a holding tank (30,000 litres capacity) using an electric pump. Adjacent to this large tank are two much smaller ones that are connected to the generator one after the other.

d) Frei

The station is supplied with the required fuel annually by sea. Oil supply to Frei is particular, however, in that transfer from ship to station is by a conduit on the seabed. The seaward manifold of this conduit is located in the immediate vicinity of Diomedea Island. In this station there are additional tanks at other locations. These are built on concrete foundations and connected to each other by underground pipelines. In addition, a huge tank is located half way between the airport and the station. As well as the fuel already mentioned, a considerable quantity of aviation fuel is brought in using a helicopter and stored at the airport. Frei's total fuel demand amounts to about one million litres of diesel a year (without the fuel for the aircrafts). On top of this, Frei consumes 5,000 - 6,000 litres of other fuel through vehicle use. The fuel consumption of Capuerto zodiacs was cited as less than 200 litres a year.

e) Great Wall

Great Wall's storage consists of eight diesel tanks, each of 50,000 litre capacity, located south of the station. Further smaller tanks are located near the generator house. The diesel is transported from the main tanks to the station along rubber pipes and by tanker. It is then pumped into the holding tank and later fed through into the generator house. Several inspections of the rubber pipes have shown that oil is left in them after use (Sec. 4.2.6.). The annual consumption of fuel by Great Wall was estimated at about 70,000 litres of diesel.

4.2.6. Oil Contamination

4.2.6.1. Oil contamination outside stations

The majority of cases of oil contamination outside the station grounds were along the road network connecting the stations of Fildes Peninsula with each other (Fig. 4.2.-14). These consisted of numerous, mostly small, contaminated areas.

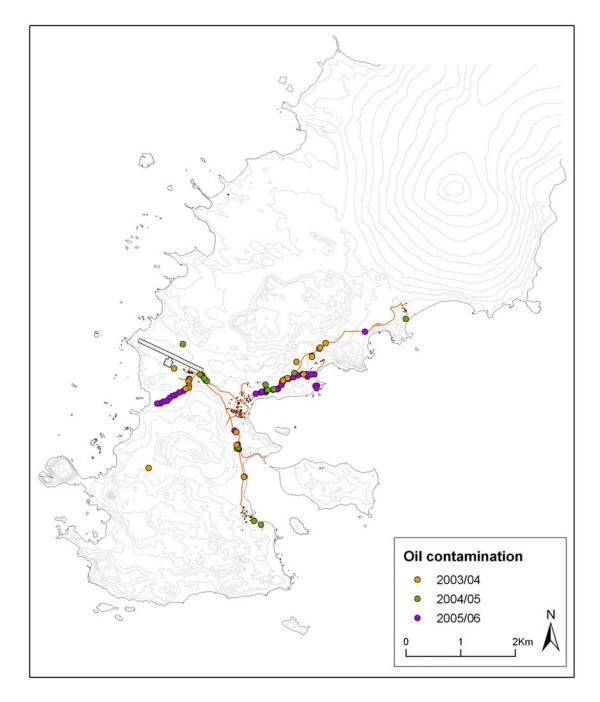


Fig. 4.2.-14: Oil pollution mapped on the Fildes Region during the course of the investigation

Only a few oil patches were detected on the road between the Frei and Great Wall stations. In contrast, the entire road between the Russian station Bellingshausen and the Neftebasa tank farm must be classified as permanently polluted. This could clearly be seen by the heavy oil film on the surface of numerous meltwater puddles and snowmelt

streams. The principal cause of the oil contamination was frequently occurring oil loss from the tank lorry, tractors pulling oil tanks, or from the tank trailers themselves.

An additional major cause of contamination was located in the immediate area of the Neftebasa tank farm. There were several traces of oil here on pipelines and hoses that had arisen from the transfer of fuel between the supply ship and the main storage tanks. Outside the road network only a few patches of superficial oil contamination were detected, the majority of them produced by oil drums "lost" in the area (Fig. 4.2.-15a). An example of this was an oil drum found in the 2004/05 season in the stream by the airport runway, a stream that flows into the nearby Kitezh Lake which is the source of drinking water for Frei and Bellingshausen station. Because small quantities of oil were leaking from this drum the station commandant responsible was immediately notified. Moreover, a vehicle was found buried northeast of Bellingshausen station from which small quantities of oil leaked. The vehicle had apparently been buried many years before.

Larger patches of contamination were caused principally by problems with pipelines or hoses that, for example, after fuel transfer, were stored on the beach for a long time with many kinks in and in damaged conditions so that oil could leak out into the environment (Fig. 4.2.-15b).



Fig. 4.2.-15a & b: Examples of oil pollution – left: lost barrel at Kitezh Lake; right: oil spot under pipes (photos: Buesser)

Further occurrences of oil contamination were detected in connection with the extension of the Chilean airport in the 2004/05 season (Sec. 4.2.19.). These were indicated by definite oil films on meltwater puddles at a quarrying site and at a depot for construction vehicles.

An anomalous example of oil pollution was the continual discharge of a considerable quantity of oil into Biologenbucht. This was identified by the permanent oil film, present in all three study seasons, on a brook originating immediately behind the buildings of the Chilean airport and flowing down hill in a north-south direction (Fig. 4.2.-14). This brook likewise transported wastewater from the airport hotel, perceptible through its smell and colour. The exact source of the oil discharge could not be found. It could be from an active leak in the airport oil tanks or pipelines, but it could also be oil continuously filtering out from soil already heavily contaminated. This last possibility is supported by the large number of reports since 1987/88 that have documented the regular severe contamination of the soil around the airport (Lange & Naumann, 1989; Krzyszowska, 1993; Tin & Roura, 2004). As a result of this continual oil contamination, the Biologenbach running further to the south frequently carried a film of oil. Moreover the soil along the course of the brook, and at its mouth, gives the appearance of being soaked with oil.

4.2.6.2. Oil contamination within station grounds

It is not possible to come to any definite conclusion about the real degree of soil contamination by oil within station grounds. This is because of the common practice, still prevalent, of rapidly covering oil spills with gravel or sand, and the absence of chemical analyses of the soil. The station grounds and the holding tank zones must be considered as chronically polluted due to the long human presence in the area and decades of inadequately managed fuel transfer and storage (Tin & Roura, 2004).

Conformable with this view is that evidence of oil contamination was found in all stations of the Fildes Peninsula with the exception of the Uruguayan station Artigas. Small oil spots or oil-covered puddles were recorded around the Chilean station Frei, including the naval base Capuerto, and the scientific station Escudero whose fuel is supplied entirely through Frei station. They occurred predominantly at the diesel tanks nearest Maxwell Bay and in front of the communal buildings. No currently occurring major oil pollution was recorded in the grounds of the Chilean station during the study period except for that at the airport noted above.

In contrast, several current and, to a certain extent, large contaminated locations were noted, observed by us, and documented, inside Great Wall and Bellingshausen stations. There was, for example, a pipe burst at Great Wall during fuel transfer between ship and the holding tanks near the beach in December 2004 (pers. comm. Z. Wang). This polluted a large area of the beach to the south of the station. Furthermore, inattention led to a disaster in 2003 while transferring diesel to the generator building when a huge quantity of fuel poured into the soil (pers. comm. Z. Wang). Two substances were

spread on both areas that are intended to make the oil safe by catalysis (Sec. 4.2.5.). Despite this measure, in December 2003, the pollution at the generator house was clearly perceptible and the emergent meltwater carried an evident oil film. In the 2003/04 season, therefore, these areas were extensively covered with sand and gravel. Throughout the period of the investigation a regularly appearing oil film was detected on the streambed running through the grounds of Bellingshausen. This originated in an earlier disaster in the area of the diesel tanks near the generator house (pers. comm. O. Sakharov). Rain and melting snow washes the oil out of the heavily contaminated soil into the brook and thus into the sea. More recently, in the winter months of 2005, a leak in a pipe hidden under the snow passed unnoticed and, over an undetermined time, allowed the escape of a huge amount of diesel, estimated at 1000 litres (pers. comm. O. Sakharov). It was eventually noticed only at the beginning of December 2005 as the snow began to melt. Members of the adjacent Chilean naval base informed the Argentinean patrol ship "Suboficial Castillo" which was then nearby. The crew of this ship erected a barrier boom as soon as they arrived in Maxwell Bay on the 03 December 2005 (Fig. 4.2.-16a). This scenario has been regularly practised within the scope of the combined Chilean-Argentinean Antarctic naval patrol (Patrulla Antártica Naval Combinada – PANC) since 1998. The boom is intended to prevent the spread of oil slicks on the sea surface. It was unknown, though, how successful the measure might be in preventing the slick reaching the sea. By the time members of the University of Jena arrived at the site on 10 December 2005, the ship had already left the bay again after completing the work. But an oil film was still observable on the sea surface in the immediate vicinity of the brook mouth, as water from the melting snow was still carrying diesel into the sea. One of the measures carried out by Bellingshausen personnel to limit the effects of the disaster, was to remove the remaining oil soaked snow in the course of December 2005 (Fig. 4.2.-16b). This snow was loaded into tanks where the diesel separated from the meltwater (pers. comm. O. Sakharov). The fuel was then removed into drums and the water, having been cleaned in this way, was discharged again into the stream. Additionally on 29.12.2005, an attempt was made to burn off the diesel on the soil surface, a procedure that produced enormous clouds of smoke.



Fig. 4.2.-16a & b: Measures taken after a severe oil spill (a) oil boom at Maxwell Bay (b) removal of the oil impregnated snow by members of the station (photos: Bellingshausen)

Despite the methodical restrictions arising from the absence of soil chemistry analyses, the findings reported here sufficiently demonstrate the extent of oil pollution still persisting. This pollution is caused by insufficient care of the station's vehicles and, above all, from mistakes or lack of preparation when handling fuel.

4.2.7. Gaseous emissions from diesel generators

The diesel generators the stations use for power generation cause considerable quantities of gaseous emissions in the Fildes Peninsula, which, however, could not be quantified despite interviews carried out with station personnel. Thus to compare the quantity of emissions expected from each of the stations, their individual use of fuel was examined (Sec. 4.2.5.). This revealed that Frei, on average, produces that greatest amount of gaseous pollutants due to its large size and correspondingly large consumption of fuel (Fig. 4.2.-17) with Artigas and Bellingshausen being the next highest emitters. It remains uncertain whether the relatively low fuel use of Great Wall station, which is less than would be expected for its size, is due to the specifications of the modern diesel generators they have installed. At Escudero station, because it operates just two months a year, the fuel use for power generation and thus the quantity of gasses produced is clearly less than for the rest of the stations.

A more precise comparison should include the generators' technical specifications as various factors such as construction type, performance, hours of operation, maintenance, filter systems, *etc.*, play a decisive role in determining the type and the volume of gaseous emissions.

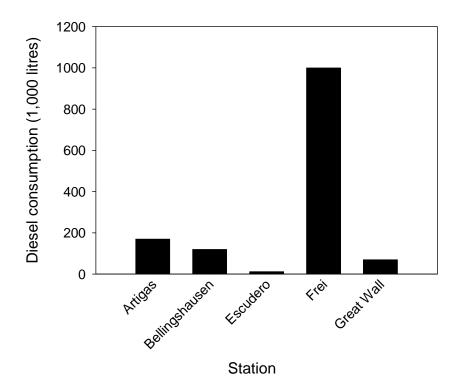


Fig. 4.2.-17: Annual fuel consumption for power generation by diesel generators in research stations of the Fildes Peninsula (source: station personnel)

4.2.8. Gaseous emissions from vehicles

Due to the considerable size of the station's own vehicle fleet and the numerous daily trips between the station and the airport it can be assumed that Frei is, proportionally, the biggest producer of exhaust gasses. It must be taken into account that in the description of road network use (Sec. 4.2.13.) the stretch between Frei and the airport had to be ignored for methodical reasons. Nevertheless, Chilean vehicles drive along this portion of road several times a day.

In the season 2004/05, additional emissions were caused by the fleet of heavy construction vehicles imported to extend the airport (Sec. 4.2.-19). Bellingshausen and Great Wall stations have medium-sized fleets compared with the stations as a whole, and these fleets contain some heavy-duty machines that are relatively frequently used. The lowest use of vehicles observed was by Artigas station.

4.2.9. Noise sources

The study area contained several different noise sources but these were constant in neither time nor space (Fig. 4.2.-18). These sources, due to their loudness, can sometimes disturb or harm human beings and animals. Noise is defined as audible

sound that can damage health (<u>http://www.baua.de/</u>) in the form of, amongst others, the sound of machinery and disturbing speech noises. The effects of noise manifest themselves in people in the form of hearing damage and negative influences on the body's physiological and psychological regulatory mechanisms. This can raise the amounts of stress hormones, constrict the peripheral blood vessels and, in the long run, increase the risk of diseases of the heart, the circulation and the digestive system (<u>http://www.baua.de</u>).

All the stations of the Fildes Region possess their own diesel generator building which represents a permanent noise source due to the continuous power generation. In the generator rooms noises around 100 dB(A) have been detected (measured at the Russian station in January 2006). Noise as loud as this harms the health of people exposed to it without protection (87 dB(A) over 8 h is the maximum exposure, EG noise guidelines 2003/10/EG).

Outside the generator houses < 70 dB(A) were recorded. Skuas and storm petrels, the breeding birds nearest to the station, breed every year over 50 m away from the generator houses. We supposed that the animals tolerate the noise and are not physically damaged by it.

During 2002 and 2003, Pfeiffer (2005) measured the volume of several anthropogenic noises, both occasional and frequent, at Southern Giant Petrel and skua nesting sites (Tab. 4.2.-1). The anthropogenic noises were up to 40 dB(A) louder than the background noises registered just before and just after the measurement (30 - 100 dB(A)). Disturbance of the animals cannot be excluded (Richardson et al., 1995).

Air traffic caused the loudest and, in comparison with other areas of the Antarctic, most frequent noise (Sec. 4.2.16.). Helicopters are normally louder than airplanes and Hercules airplanes are louder than small machines such as the Twin Otter or King Air (Tab. 4.2.-1). Noise at take off and in climb is frequently louder than that produced by level flight, descending or landing (Richardson et al., 1995).

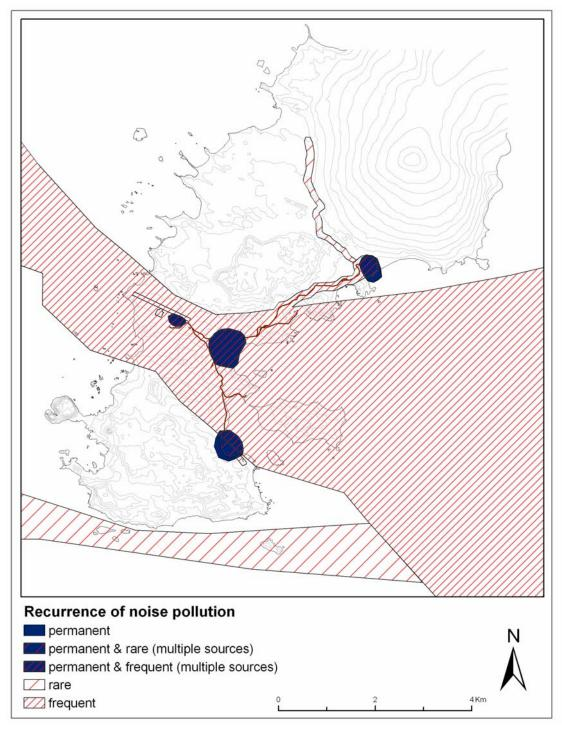


Fig. 4.2.-18: Temporary and permanent sources of noise in the Fildes Region, presented according to their position, their type, and frequency of operation. The spatial dimensions of the noise areas are derived from mapping station grounds and traffic in the field work periods 2003/04 and 2004/05 (compare Sec. 4.2.10. & 4.2.16.).

Animals might habituate to flights if they always followed fixed routes and there are specific air lanes over Fildes, fixed by the airport. Nevertheless, flights outside these routes were repeatedly observed that might be more startling for the animals (Fig. 4.2.-18, Sec. 4.2.16.).

Investigations of Southern Giant Petrel and skua behaviour in the study area showed that a smaller proportion of birds became nervous in response to regular air traffic than did to natural stressors (interactions with predators and conspecifics) (Pfeiffer, 2005). The heartbeat rate of Southern Giant Petrel breeding on the north side of Ardley Island (< 600 m from the main air lane, A_{high} , Tab. 4.2.-1) increased only slightly in response to aircraft in level flight. Their heart rate increased dramatically, in contrast, in response to loud take-off and landing manoeuvres as well as to flights outside the main flight route (Pfeiffer, 2005).

Air traffic in the Fildes Region began with the construction of the airport in 1980. The construction of the Chinese station in 1985 also used helicopters to transport materials. Peter et al. (1991) demonstrated behavioural changes and brood losses in Southern Giant Petrels as a direct consequence of the air traffic. Nowadays all areas with little human activity are distant from the main flight routes but sometimes aircraft fly over the Fildes Strait at less than 300 m. Helicopter and Hercules C-130 pilots particularly are given to practising their skills several times per season in low level flights over land or along the coast. Disturbance of the Southern Giant Petrels or even brood loss on Dart and Two Summit Island as a consequence of these actions cannot be excluded.

Normal road traffic (transport of people and material, Sec. 4.2.13.) presents a range of noise sources of different intensity depending on the type of vehicle. The few birds (particularly skuas and terns) that bree

d < 50 m from roads can apparently tolerate the occasional or sometimes frequent traffic, as alternative breeding habitats are available to them.

All ships and boats in Maxwell Bay produce noise above and under water (details of underwater noise in Richardson et al. 1995). The noise sources concerned are, for example, propeller rotation, engines, pumps, generators and compressors.

Studies on the behavioural reactions of fishes and sea mammals to the noise (*e.g.* Myrberg, 1990, Richardson et al. 1995) have shown that they stop feeding, or interrupt resting periods or social interactions and show more frequent vigilance and flight behaviour. Seals, for example, move from their resting places on land and seek protection in the water. At sea, seals and whales dive or swim away from the source of disturbance. Many, if not all, sea mammals can tolerate persistent human sources of noise to a certain degree. Habituation effects have been observed in studies, but also, in a few cases, sensitisation (Richardson et al. 1995).

Tab. 4.2.-1: List of measurements of noise levels from anthropogenic sources in bird colonies in the Fildes Region (noise level measuring instrument: Volcraft 322, data from Pfeiffer (2005) on windless days, Beaufort scale < 2)

Object	Distance of the measurement location to noise source (in m)	n	Noise in dB(A) average ± S.D. max. min.		
Hercules C-130	500 - 1000	32	73.2 ± 7.14	98.4	60.1
Helicopter	500 - 1000	41	76.9 ± 8.91	90.2	57.0
Small airplane	500 - 1000	5	58.9 ± 6.15	62.7	48.1
Tracked vehicle	50	1		77.4	
Zodiac	50 - 100	2	81.4 ± 9.90	88.4	74.4
People talking	10 - 30	3	61.4 ± 4.41	66.0	57.2
Bird calls as reference	1 - 50	10	65.4 ± 14.56	102.0	50.0

4.2.10. Land consumption by research stations

At the end of the 2005/06 season there were 159 constructions in the Fildes Region (Fig. 4.2.-19). These include buildings, and fuel stores, as well as fixed containers and large equipment housings. Not included are free-standing aerial arrays, flagpoles, and similar installations that do not occupy appreciable amounts of land.

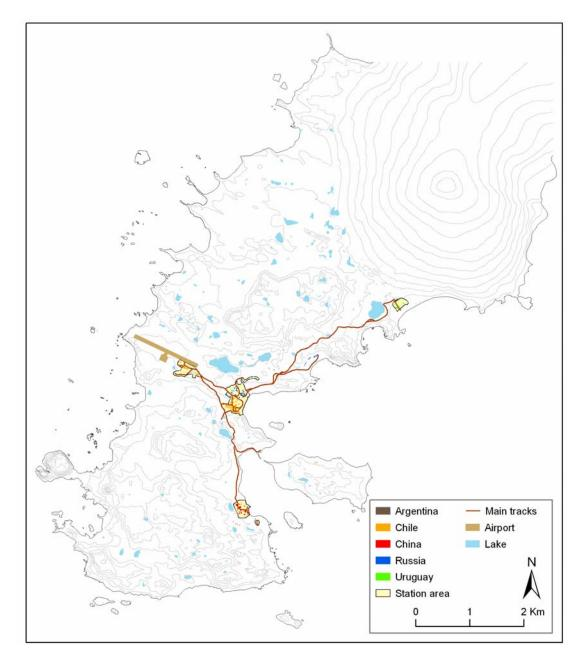


Fig. 4.2.-19: Land consumption for buildings in the Fildes Region (cf. Sec. 3.1.9.)

Chile, with Frei and Escudero stations, the airport, the "Ripamonti" complex of field huts and the research laboratory LARC (Fig. 4.2.-20), is responsible for 75, or nearly half, of these constructions. The Russian station Bellingshausen comprises 39 buildings including the large fuel store Neftebasa and three field huts, of which only "Priroda" in the far north is still in operation (Sec. 4.2.11.). The Chinese Great Wall station consists of 32 buildings, including a few laboratory buildings nearby and an unused container on

the beach approximately 1 km south of the actual station (Sec. 4.2.11.). Eleven buildings belong to the Uruguayan station Artigas. Argentina possesses two huts in the "Ballve" refuge on Ardley Island (Sec. 4.2.11.).

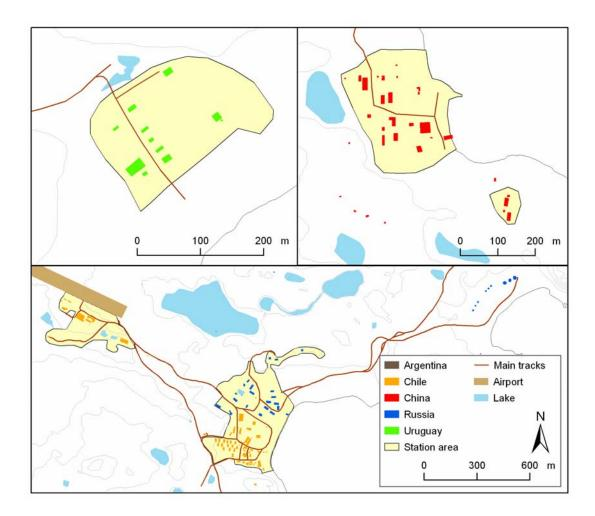


Fig. 4.2.-20: Most heavily built-up parts of the Fildes Region, the research stations Artigas (top left), Great Wall (top right) and the stations of Bellingshausen and Frei (bottom)

The areas of constructions in the Fildes Region can vary greatly, from $2 - 3 \text{ m}^2$ for a toolshed to 1,000 m² for the airport hangar. For this reason the surface areas for which the various nations are responsible are represented in Fig. 4.2.-21. Here, too, Chile has the largest share: 10,180 m², which is more than half of the total surface area of 19,350 m² that has been built on.

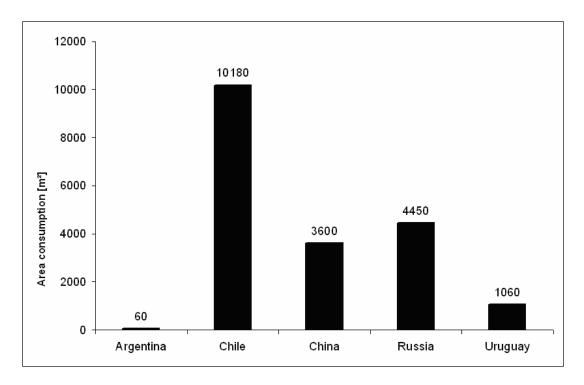


Fig. 4.2.-21: Land consumption for buildings in the Fildes Region by owner

Station buildings and grounds cover $403,900 \text{ m}^2$, which is 1.34 % of the total land surface of the study area. About half of this area, $202,200 \text{ m}^2$, is in the central area, comprising Bellingshausen, Frei and Escudero stations. The airport covers further $85,000 \text{ m}^2$. The Chinese station Great Wall takes up $77,200 \text{ m}^2$, including a piece of land on the southern edge of the station, where it has its own fuel tanks. Artigas Station covers $39,500 \text{ m}^2$.

The construction method in the study area is, in the main, appropriate to the periglacial conditions (Andersland & Ladanyi, 2003). One aspect of this, as in other terrestrial Antarctic and Arctic regions is, above all, the technique of building on stilts (Fig. 4.2.-22). Buildings are set on stilts made of metal and/or concrete instead of normal foundations, to avoid contact between the building and the ground. The purpose of this is, above all, to prevent the ground being warmed up by heated buildings and thus avoid thawing out the frozen ground below the surface or sinking into the summer active layer. Construction on stilts also reduces the drifting of snow against the buildings. Most buildings in the study area are built on stilts, although in some cases the stilts are covered and thus not visible. Building on stilts also significantly reduces the problem of soil sealing. This construction method furthermore leaves few traces on the ground after the building has been removed (see, as an example, the Brazilian field hut

"Rambo"). The situation is similar for some storage buildings or hangars, which are not built on stilts but whose floors are not, or scarcely, sealed.

During the study period from 2003/04 to 2005/06 few new buildings were put up. The most significant of these are the two-storey residential and research building at the Uruguayan station Artigas and two new buildings for waste water treatment and waste incineration at the Chilean station Frei.



Fig. 4.2.-22: Typical stilt construction as displayed by the main buildings of Bellingshausen Station (photo: Buesser)

4.2.11. Field hut use

In the Fildes Peninsula and Ardley Island region, four field huts with overnight accommodation for 2 - 4 people are actively maintained. The use made of these huts varies greatly. These refuges serve primarily to accommodate scientists but they are also used to some extent by visitors from surrounding stations. The current frequency of use of the huts therefore varies a great deal.

In addition to the refuges that are in use, there are a number of unused huts and containers, of which two were recently taken apart and removed due to their advanced state of dilapidation (see below).

With the exception of the hut complex "Base Ripamonti" and the refuge "Ripamonti" on Ardley Island, none of the field huts has its own energy or water supply, or field toilet, so that resulting sewage is disposed of in the surrounding area. In contrast to the normal practice in the past of sinking waste in the open sea (Mönke & Bick, 1988), waste that is produced in the refuges is nowadays collected and taken back to the stations.

The field huts can be reached on foot, by vehicle or by zodiac, depending on the distance from the stations and the nature of the coast. No helicopter flights to the field huts or landings nearby were observed during the study period.

a) "Ballve" (Argentina)

The Argentinean refuge "Refugio Naval Teniente Ballve" on Ardley Island is the oldest hut in the Fildes Region and is in close proximity to "Base Ripamonti". "Ballve" was erected as early as 1953/54 at the same time as the Argentinean station "Teniente Jubany" on Potter Peninsula and consists of a well-equipped wooden living hut and a refuge hut (Fig. 4.2.-23), both of which are in good condition. Eight large gas canisters are stored just next to the refuge hut. For a number of years now the field hut has no longer been used by scientists, but only by a few visitors from neighbouring stations, for example radio amateurs. However, at the end of January 2006, following the refurbishment of the Ardley lighthouse by Argentinean navy personnel, "Ballve" was also comprehensively refurbished and given a new coat of paint.



Fig. 4.2.-23: Argentinean refuge hut "Ballve" (photo: Buesser)

As the refuge hut is always open and contains good emergency equipment, it was of particular importance recently when there was an accident with a zodiac and its passengers were able to take refuge in the hut (pers. comm. A. Contreras, O. Sakharov).

b) "Refugio Julio Ripamonti" (Chile)

In the 1980/81 season GDR scientists living at Bellingshausen and Soviet station members built a hut on the north-eastern point of Ardley Island, in the middle of the

penguin colony (Fig. 4.2.-24). This hut was the base every year for penguin studies. From 1990 it was under the control of the Alfred Wegener Institute but in 1997 was officially handed over to Chile (INACH) (source: http://www.inach.cl/antartica/territorio/bases_chi/ripamonti.htm). Despite being so far away, it belongs to the field hut complex "Base Ripamonti", 1 km to the west (Fig. 4.2.-25).



Fig. 4.2.-24: Chilean field hut "Refugio Ripamonti" (photo: Buesser)

The Ripamonti hut can only be reached on foot over the Ardley isthmus or by zodiac. In previous years scientists occasionally used it during the day and, on rare occasions, overnight. The refuge contains a gas heater and there is a field toilet outside. Towards the end of the 2004/05 season the large quantities of metal and wood pieces, numerous corroded gas canisters and empty paint and oil containers, which had been stored next to the hut for some time, were completely removed. In February 2006 a photovoltaic array consisting of four panels with a capacity of 320 W was installed on the north-eastern side of the hut. This will provide a permanent energy supply, which will improve conditions for scientists working there in the summer (source: http://www.inach.cl/noticias/energia.htm).

c) "Base Julio Ripamonti" (Chile)

The field station, built first as a hut by the Chilean airforce (FACH) in 1982/83, was extended in 1987 when three containers for living and working in were set up. In 1986 the field station on Ardley Island was handed over to the Chilean Antarctic Institute (INACH) and it was given its current name in 2000. Up to its partial dismantling in 2005/06 it consisted of a metal container complex containing four modules – one residential, one sanitary, one laboratory and one combined laboratory/workshop (Fig. 4.2.-25, Source: http://www.inach.cl/antartica/territorio/bases_chi/ripamonti.htm).



Fig. 4.2.-25: In the foreground the Chilean field hut complex "Base Ripamonti", in the background "Refugio Ballve" (photo: Buesser)

Until the 2004/05 season scientists lived at the field station over a period of several weeks during the summer and principally used it as a base for penguin studies. There was a gas heater to heat the living and working quarters. As a rule water was obtained with the help of a pump from a lake that was located at a higher level, to the south of the complex of huts. In its last years of use, however, because of technical problems, water for drinking and other purposes had to be brought from Escudero Station, together with food and any other items needed. Accumulated waste was taken back to Escudero. Clearly visible signs of an old waste storage site at the beach adjacent to the field station indicate that waste was at least temporarily deposited there.

For a number of years now zodiacs have been used to transport everything to "Ripamonti", although a little-used track eroded by traffic connects "Ripamonti" field station with the Fildes Peninsula via the Ardley isthmus.

The container complex was partially dismantled in January/February 2006 because the buildings were becoming increasingly dilapidated due to serious damp inside. Only the residential module was repaired and a toilet was added (RAPAL, 2006). All material resulting from this work was transported by zodiac to Escudero station and from there it was taken by ship to Punta Arenas, Chile.

d) "Padre Balduino Rambo" (Brazil)

The Brazilian refuge "Padre Balduíno Rambo" (Fig. 4.2.-26) was erected in the 1985/86 season in the shore area of the Drake coast of Fildes Peninsula. It provided good service for a number of seasons to members of Brazilian Antarctic expeditions working in the area (ATCM, 2005b). After just three years, however, wear and tear and penetration by damp had already severely reduced the hut's usefulness and it was not used after 1990. When inspected in January 2004 the field hut was in a very bad state of repair. From information provided by station members we know that the hut, during the winter months, was occasionally the destination for short visits by people travelling by skidoo.



Fig. 4.2.-26: Brazilian field hut "Rambo" in March 2004 (photo: Buesser)

After receiving technical reports from previous Antarctic operations, the Brazilian government decided in 2004 to dismantle the field hut in the 2004/05 summer season

(ATCM, 2005b). Following a Brazilian inspection on 19.11.2004 it was decided that the conditions were appropriate for the hut to be dismantled and preparatory work began on 01.12.2004, starting with the removal of the interior furnishings. The hut was taken apart and the material taken away on 07.12.2004. One week later the site of the hut was given a final check during the course of an inspection.

The demolition involved more than 10 helicopter flights over the Fildes Peninsula to the supply ship "Ary Rongel", anchored in Maxwell Bay (pers. comm. M. Ritz, M. Kopp). The helicopter usually landed on a gravel embankment or used a freight net to take on loads directly, without landing. The flying height was estimated at more than 200 m but definitely less than 500 m. No signs of disquiet were observed amongst the skuas nesting nearby.

At the site of the hut there were still remains of foundations, consisting of steel girders and concrete sunk into the soil, which could not be removed without extensive excavations due to the frozen ground and thus remained at the site (Fig. 4.2.-27, (ATCM, 2005b). A memorial plaque was later put up at the site of the former field hut (Fig. 4.2.-28).



Fig. 4.2.-27: Site of the field hut "Rambo" after dismantling, remains of the foundations can be seen in the foreground (photo: Buesser)

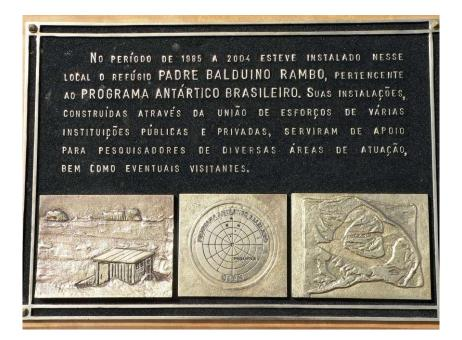


Fig. 4.2.-28: Plaque at the site of the dismantled hut "Rambo" (photo: Buesser)

e) "Priroda" (Russia)

The newest field hut and the one furthest away from the stations is the Russian field hut "Priroda" (Fig. 4.2.-29). It was erected in 1986/87 in the far northwest of the Fildes Peninsula on the Drake coast, at the foot of a steep cliff. During the study period the hut was mainly supplied by individual scientists on foot who visited the hut fairly frequently (including scientists from the University of Jena). Since January 2005 the hut has been equipped with a small wood-burning stove which is mainly fuelled with driftwood.

Because of its very attractive location, the "Priroda" field hut is a frequent goal for outings by station members. Visits are made on foot, with tracked vehicles, trucks or four-wheel-drive vehicles, and in winter also by skidoo. As the hut is relatively far from the stations, the majority of visitors prefer to travel by motor vehicle, as evidenced by the vehicle tracks, some of them very deep, which can be seen in the area (Sec. 4.2.14.). It was noticeable that during the study period the frequency of visits using motor vehicles increased, despite the station members being repeatedly informed about the consequences for the vulnerable vegetation in the area.

Another potential problem of "Priroda" visits is the high number of Southern Giant Petrels breeding in the area, as these birds can react very strongly to anthropogenic disturbance (Sec. 4.5.2.).



Fig. 4.2.-29: Russian field hut "Priroda" (photo: Buesser)

The frequency of use of the hut can be estimated by the number of entries in the log book. From the first entries on 23.10.1998 to the last check of the visitors' log book on 20.2.2006, a total of 103 entries were made. Of these, 82% were in the summer months of December to March (Fig. 4.2.-30).

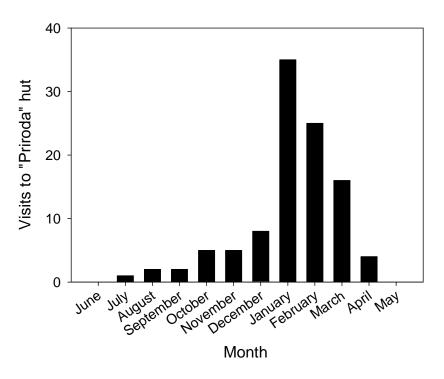


Fig. 4.2.-30: Monthly visits to the "Priroda" hut 1998 to 2006

From the information given in the visitors' log book one can conclude that there were at least 226 visitors and nine overnight stays during this period. Scientists were, however, the main users of the field hut with 44 known overnight stays. Tourists have been visiting "Priroda" at least since 2003/04 as part of an itinerary lasting several days offered by the Chilean company "Aerovías DAP". This travel programme occurred once per season specifically for the University of Pennsylvania and comprised guided walks and camping in various parts of the Fildes Peninsula, and also in the immediate vicinity of the "Priroda" hut. This was the largest group to visit, with around 30 people each time. Nothing is known about visits by tourists arriving by air or by ship.

In spite of variations in the frequency of visits, the total results showed neither an increase nor a decrease in "Priroda" visits (Fig. 4.2.-31). To what extent this reflects the very individual behaviour as regards entries in the log book or how much it reflects the real situation, remains an open question.

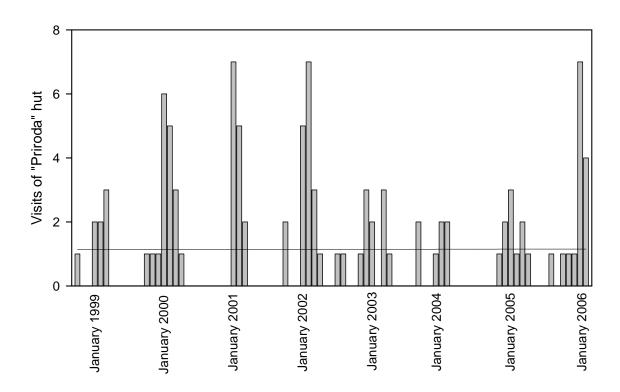


Fig. 4.2.-31: Patterns of visits to "Priroda" field hut through the year, October 1998 - February 2006

f) Unused field huts and containers

As well as the field huts that are in use there are a number of unused or decaying huts of Russian origin. Two huts that are still intact are located near the beach at the large fuel

store "Neftebasa" north of Bellingshausen (Fig. 4.2.-32a & b). They no longer fulfil their original function as refuge huts for station members working nearby, because as far as we know, all work in this region lasts a very short time and the neighbouring stations can be reached very quickly. There were many traces of contamination by oil and paint around the two Neftebasa huts.



Fig. 4.2.-32a & b: Disused huts near "Neftebasa" (photos: Buesser)

Approximately 1 km north of the Russian station Bellingshausen there is another hut, already falling into ruin. Numerous pieces of the wooden outer wall covering are already spread around the area (Fig. 4.2.-33a). The hut's previous function is not known.

In the 1970s Russian scientists built a field hut for observing seals \sim 1 km south of the runway on the shore of the southern Biologenbucht (Fig. 4.2.-33b). By the beginning of the 1980s the hut was already in very bad condition and since then it has not been refurbished. In the hut and in the immediate surroundings there is still a considerable amount of foam and wood. The latter represent a danger to seals because of the many nails sticking out of the wood, as the seals frequently come to this part of the beach and to the area where the hut is (Fig. 4.2.-33b).

A container positioned a number of years ago by the Chilean Antarctic Institute (INACH) as an ionosphere station had not been used for scientific purposes for a long time. At the time of examination it was already so badly damaged by weather that large pieces of the sheet metal outer cladding had been blown away, in some cases over large distances (Fig. 4.2.-34a).



Fig. 4.2.-33a & b: Disintegrating huts (a) north of Kitezh Lake (b) in the Biologenbucht (photos: Buesser)

In February 2006 this container was completely dismantled by INACH staff and transported back to Chile for disposal (RAPAL, 2006).

Nothing is known about the previous function of a Chinese container on the beach south of Great Wall Station (Fig. 4.2.-34b). It has been standing open for some time and there is burnt wood and waste inside and in the immediate surroundings.



Fig. 4.2.-34a & b: Severely damaged containers on the east coast of the Fildes Peninsula (a) container near the Ardley Isthmus (b) container south of Great Wall (photos: Buesser)

German scientists (Erfurt & Grimm, 1990) described in an expedition report an unused observation hut at Nebles Point, which was clearly identified as being of GDR origin on the basis of items of equipment found there. In the last few years no vestiges of this hut could be found. It is, however, unclear when it was built and by whom.

4.2.12. Road network

The stations on Fildes Peninsula are connected by a network of roads approximately 13.4 km in length (Figs. 4.2.-35 & 4.2.-36). The centre of this network is the station complex of Bellingshausen/Frei/Escudero. The longest stretch of road, which measures about 4 km, runs from the centre in a northeasterly direction to Artigas station. In the southern part of this stretch there is a fork, which runs about 900 m to the large fuel store Neftebasa. Going south, the centre is connected to Great Wall station by a stretch of road about 2 km long, from which an approximately 700 m stretch leads eastwards to the Ardley Isthmus. The airport is reached from the centre via two stretches of road, each about 1 km long.

There are no surfaced roads on Fildes, only gravel roads whose foundations have been repaired to some extent using gravel and other materials. In some places, however, loose material and small pieces of rock have been cleared away to create enough space for vehicles. These are usually stretches of a few meters in length. The width of the roads mostly varies between 5 and 10 m.

The stretches of road between the centre (Bellingshausen/Frei/ Escudero) and Artigas Station are marked with bamboo poles and the area between the centre and Great Wall station is marked with metal poles.

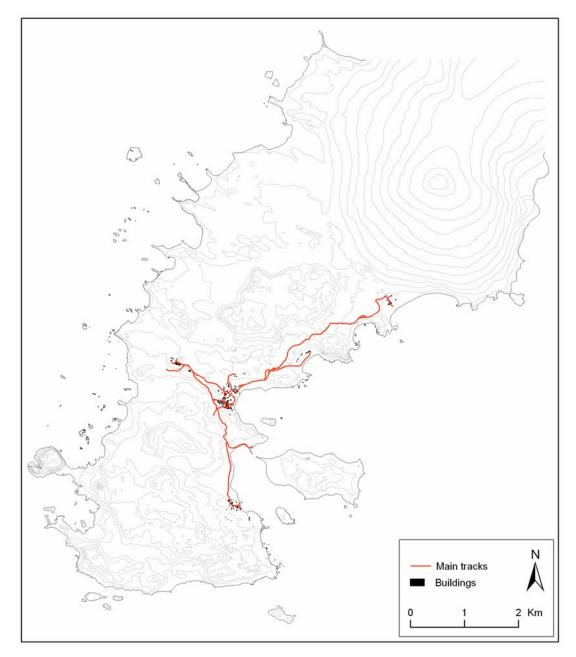


Fig. 4.2.-35: Road network of the Fildes Region



Fig. 4.2.-36: Marked routes are also used by tracked vehicles (photo: Buesser)




Fig. 4.2.-37: Muddy stretches develop in road dips as the snow thaws. These are difficult to drive through and must often be driven around (photo: Buesser)

This makes it considerably easier to find the way, especially in winter and when the summer traffic begins after the snow has melted in spring (Fig. 4.2.-36 & Fig. 4.2.-38).

The markings thus ensure that routes remain the same for years. Drivers only go around particularly muddy patches at the time of the most rapid thaw (Fig. 4.2.-37), with the result that these places are noticeably wider than the usual normal stretches of road. In some places alternative routes are marked for this purpose, which are also contained in the dataset for the main roads. The markings also serve to guide winter motor vehicles as parts of the roads become covered in snowdrifts. In some key spots snow clearing equipment is used when necessary so that vehicles can use the roads. This is particularly true for the route from the centre to the airport, which is kept open all year round, but also for the mountainous stretch of the northern part of the route from the centre to Great Wall station (Fig. 4.2.-38).



Fig. 4.2.-38: Important sections of the road network are cleared of snow if necessary. The way marking is then of particular importance (photo: Mustafa)

During construction work to extend the airport in the 2004/05 season (Sec. 4.2.19.) some stretches of the road network were widened to make enough room for two trucks to pass each other. This mainly affected the southern stretch from the centre to the airport, where what was in the main loose material was cleared from a stretch a few hundred meters long and the foundations of the road repeatedly consolidated. Parts of the road were also widened on the northern stretch to the airport. Thus, in the area of the Chilean fuel tanks, pieces of rock up to one meter in thickness were removed. This affected to a certain degree areas where lichens were growing.

4.2.13. Use of the road network

Each station has its own fleet of vehicles. These fleets vary in size and consist of a wide variety of vehicles, such as snowmobiles (skidoos), four-wheel-drive and tracked vehicles, trucks, tractors, caterpillar tracked vehicles, and cranes, which are used for all sorts of tasks inside and outside the stations. Especially in the Antarctic summer logistical, scientific and tourist activities result in heavy use of the available road network by motor vehicles.

As an example for one season, in the observation period from 11.12.2003 to 24.03.2004, a total of 179 return trips were counted on the road network between the stations. The real number must significantly exceed this total as there is frequently very busy traffic between the Chilean station Frei and the airport. Vehicles from Frei station in particular are thus clearly under-represented.

The primary purpose of the journey, for example transporting people or cargo, could be noted in about 70 % of the trips counted. As only one journey was recorded that was purely related to tourist activity, this was listed under the category "Various". Figure 4.2.-39 shows the most important reasons for journeys on the available road network.

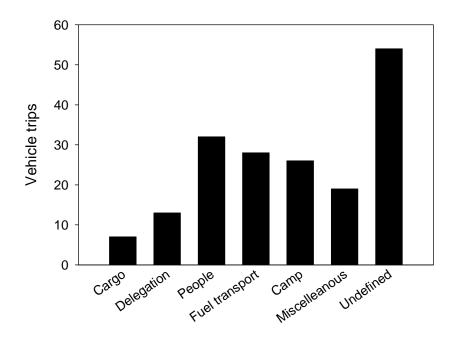


Fig. 4.2.-39: Reasons for journeys between research stations

Transport of people and fuel made up the bulk of journeys with a known purpose. Journeys related to the project run by "Coca Cola" and "Inspire!" in February 2004, which involved a tent camp for more than 40 participants set up for a number of days near the Neftebasa large fuel store, were an exceptional feature and were thus recorded separately. These journeys were made up of a mixture of tourism and transport of station staff and cargo and, for Bellingshausen station, they accounted for the largest number of journeys after those for fuel transport. Within a short time, large amounts of materials for this project were transported to Neftebasa and back, together with workers to put up and take down the tents.

The purposes of the different journeys are listed according to station (Fig. 4.2.-40).

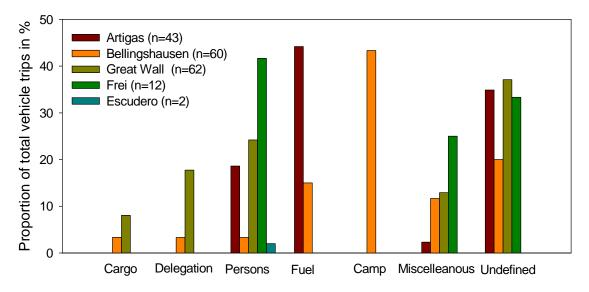


Fig. 4.2.-40: Proportion of journeys by origin and purpose with numbers of journeys per station

In order to demonstrate the large variation in the volume of traffic possible on particular stretches of road, the road network was divided into five sections (Fig. 4.2.-35, Tab. 4.2.-2). It is noticeable that sections 2, 3 and 4, which connect the stations, are used very much to the same degree (Tab. 4.2.-2). Section 1 is somewhat less travelled on. Only a few trips to the Ardley Isthmus were recorded, to fetch stranded ice, or gravel for building use. In contrast to the following years, there were no journeys by motor vehicle to Ardley Island during the 2003/04 season.

No.	Route section	Number of journeys
1	Artigas – Neftebasa	60
2	Neftebasa – Bellingshausen/Frei	80
3	Bellingshausen/Frei – turnoff to Ardley Island	79
4	Turnoff to Ardley Island – Great Wall	82
5	Turnoff to Ardley Island – crossover Ardley	8

Tab. 4.2.-2: Number of journeys per route

The transport of fuel from the Neftebasa store to Artigas accounted for a large share of the traffic on section 1 (Artigas – Neftebasa), with one-third of all journeys that took place on this stretch of road. The heaviest use of section 2 (Neftebasa – Bellingshausen/Frei), with 44 %, involved the transport of fuel, material for the tent camp and workers from Bellingshausen.

As a rule, drivers kept to the existing roads in the 2003/04 season, *i.e.* hardly any new tracks of vehicles were noted outside of the official road network (Sec. 4.2.14.).

In the 2004/05 season, in the context of the airport extension, large parts of the road network were widened and reinforced (Sec. 4.2.19.). This caused not only a noticeably greater use of the road network on Fildes, but also resulted in a large number of new tracks from tyres off the official roads. In addition, the number of tourist-related trips rose.

Due to increasing tourism and the steadily growing number of station vehicles, traffic between the stations will continue to increase. If drivers keep precisely to the existing road network and if certain stretches of road are better maintained than in the past, for example by drainage work, vehicle traffic will probably have no greater effects than could previously have been expected on vegetation or nesting birds on the Fildes Peninsula.

4.2.14. Vehicle tracks

Overland traffic in the study area mainly follows the marked main routes between stations. However, many tracks can be seen outside these areas. Areas that have been driven on are a problem in Antarctic regions as vegetation takes a long time to regenerate after it has been destroyed (Campbell et al., 1998; Fig. 4.5.-58).

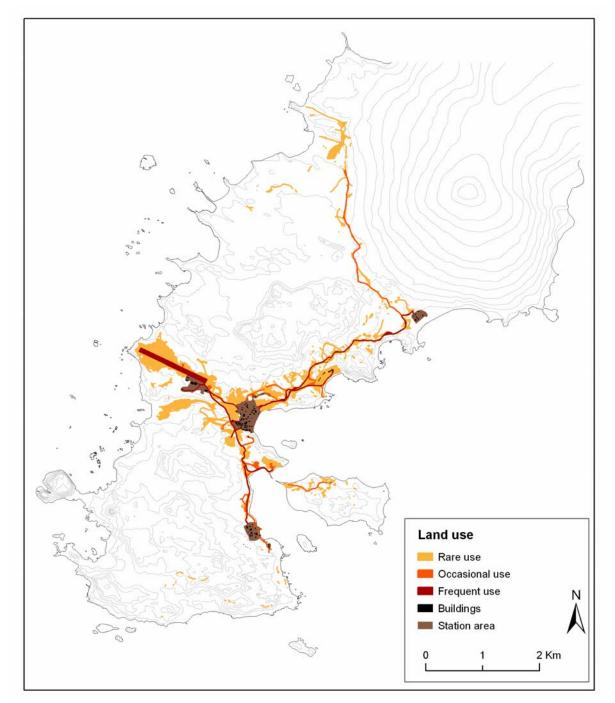


Fig. 4.2.-41: Permanent and periodic forms of land use in the Fildes Region

The mapping of vehicle tracks on Fildes and Ardley Island during the 2003/04 season showed that tracks outside the marked main roads were not isolated events, but that they affected large areas. Although most of these tracks are located inside a corridor of ~250 m beyond the main roads (Fig. 4.2.-42), there are also a series of significant

exceptions to this (Fig. 4.2.-43). These include in particular the tracks that come from the direction of Artigas station and lead through the Nordpassage to the Russian field hut "Priroda" (Fig. 4.2.-41).



Fig. 4.2.-42: Heavily used main routes ("frequent traffic" category) are marked with snow poles (right of picture) (photo: Buesser)



Fig. 4.2.-43: Occasional tracks outside the main routes ("limited traffic" category) (photo: Mustafa)

On Ardley Island there are also a series of tracks which are grouped mainly around a road to the "Ripamonti" and "Ballve" field huts in the northwest of the island. This road is hardly used nowadays as the logistics for these huts are usually handled by zodiacs (Sec. 4.2.11.). A fairly large number of tracks can also be found in the Biologenbucht (Fig. 4.2.-41). The reasons for this traffic are probably more to do with leisure activities.

Category of use	Area (m ²)	Proportion (%)	
Limited use	1,169,875	3.89	
Occasional use	71,728	0.24	
Frequent use (excluding runway)	70,363	0.23	
Runway	97,552	0.33	
Station grounds	403,856	1.34	
Total area used by vehicles	1,813,374	6.03	
Total area Fildes + Ardley	30,092,384	100	

Tab. 4.2.-3: Land use categories as proportions for the Fildes Peninsula and Ardley Island

The total area used for overland travel (including station grounds) on Fildes Peninsula and Ardley Island corresponds to 6.03 % of the total land area. The shares of surface area for the different categories of use presented in Tab. 4.2.-3 show that traffic is rare on by far the largest part of the area affected by traffic (3.89 %). However, as vegetation is often destroyed the first time an area is driven over, adverse pressure could be considerably reduced by concentrating traffic on the main roads that are already frequently driven on.

4.2.15. Winter use

From reports by station staff who stay over the winter we know that outdoor activities are normally very limited during the winter months due to the weather conditions. There are occasional outings and visits between stations, which are usually carried out using motor vehicles. Every station on the Fildes Peninsula has at its disposal a range of vehicles for winter transport, consisting of at least one snowmobile (for example of the skidoo type) and one or more tracked vehicles. These are either used all year round (Artigas) or, when conditions are suitable, replaced during the summer season by four-wheel-drive vehicles (Bellingshausen, Frei, Great Wall).

In collaboration with overwintering station staff it was possible to get an overview of the areas typically used by vehicles during the winter (Fig. 4.2.-44, based on information from O. Sakharov). This makes it clear that people occasionally drive by snowmobile to the plateau west of Davies Heights, the area where the "Priroda" field

hut is situated as well as three easily accessible valleys south of the runway. The difficult topography prevents visits to the high plateaux and the mountainous parts of the Fildes Peninsula. The Collins glacier, north of Artigas research station, is likewise a favourite destination of winter excursions. Ardley Island is not driven to using winter vehicles, according to station personnel. The road network linking the stations (Sec. 4.2.12.) is obviously heavily frequented by tracked vehicles and snowmobiles. These routes are marked by tall poles. Away from this network of roads there should be no damage to the vegetation provided the snow depth is sufficient. Exceptions to this can arise, nevertheless, at exposed places and when there is strong drifting. However, engine noise and the close approach of visitors present a potential threat to seals at pupping places and haul-outs on the coast (Sec. 4.5.11.). At the end of the winter they similarly threaten returning breeding birds.

A further aspect of winter on the Fildes Peninsula is winter sports. A ski-lift was erected as early October 1989, located on the southern edge of the Davies Heights (Erfurt & Grimm 1990). It is unknown how long this was in use but only traces are now recognisable. There is currently a ski-lift immediately south of Frei that is used for winter sports (skiing and snowboarding) by station members.

In addition to the general reduction of station activity in the winter, there is also less ship and boat traffic in Maxwell Bay. Outside the summer season such traffic is hindered by thick shore ice and, later in the height of winter, by persistent ice covering the entire bay.

There are also definitely fewer flights to and from Fildes Peninsula between April and October. This affects both supplies as well as tourist flights because the Chilean company "Aerovías DAP" runs tourist offers only between November and March. For the last few years, the Uruguayan Antarctic Institute (IAU) has offered tourists the possibility of visiting the Artigas research station and this form of station tourism also takes place in the winter months. These visits last for some days and with locally knowledgeable guides. They make use of the supply flights that take place several times each year (~20-30 tourists accommodated per flight).

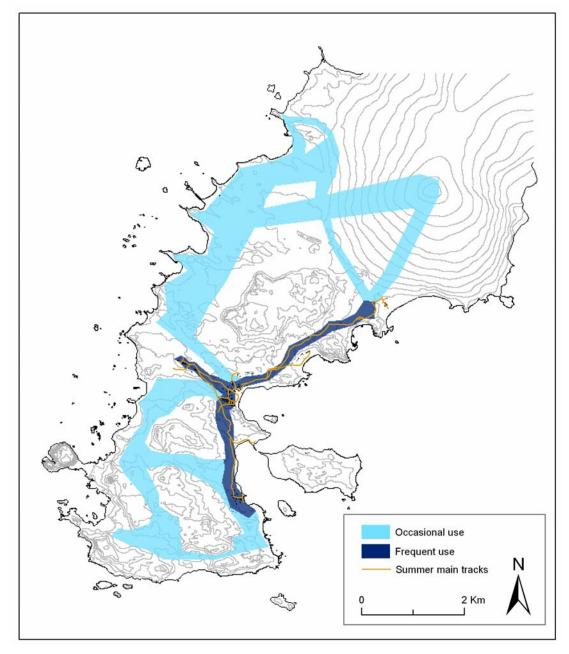


Fig. 4.2.-44: Use of space by snowmobiles and tracked vehicles on the Fildes Peninsula (pers. comm. O. Sakharov); light blue shading represents areas dominated by snowmobiles

4.2.16. Flight movements in the Fildes Region

4.2.16.1. Flight statistics

There are regular flight movements in the Fildes Region. These flights occur almost daily and range from single take-offs or landings by large or small airplanes to groups of more than 50 helicopter flights a day between ship and station during unloading operations. Most of the flights take place in the central part of Fildes Peninsula, including Ardley Island, and an overview of the air routes in this area is given in Figs. 4.2.-45 to 4.2.-47. These routes were measured by Rangefinder GPS combination or estimated.

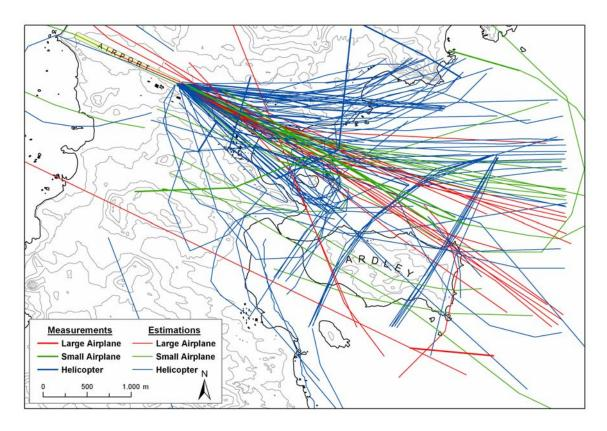


Fig. 4.2.-45: Flight activity by helicopters, small and large airplanes over the Fildes Peninsula and Ardley Island in summer 2003/04 (thin lines: estimated air lanes; thick lines: air lanes mapped by combined Rangefinder GPS)

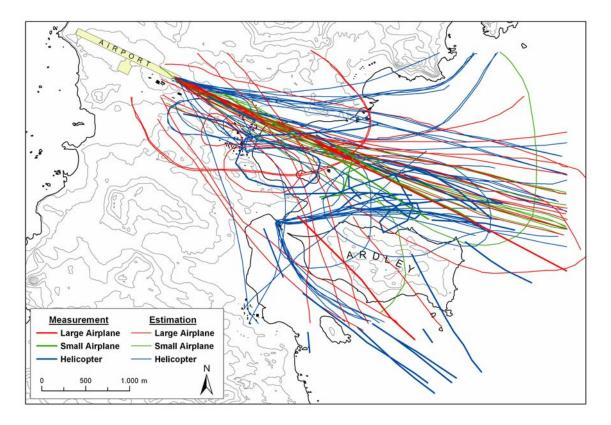


Fig. 4.2.-46: Flight activity by helicopters, small and heavy airplanes over the Fildes Peninsula and Ardley Island in summer 2004/05 (thin lines: estimated air lanes; thick lines: air lanes mapped by combined Rangefinder GPS)

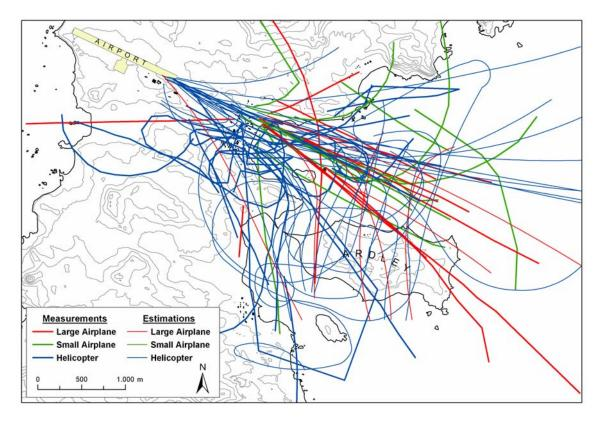


Fig. 4.2.-47: Flight activity by helicopters, small and large airplanes over the Fildes Peninsula and Ardley Island in summer 2005/06 (thin lines: estimated air lanes; thick lines: air lanes mapped by combined Rangefinder GPS)

Flight plans are affected substantially by the prevailing weather conditions, since landing on the Fildes Peninsula is only possible in good visibility. In consequence, as was observed several times, aircraft may wait a considerable time for a landing possibility i.e. a cloud window. This was particularly so for large transport aircraft of the Hercules C-130 type, coming from Chile. They frequently had to circle for up to an hour over the Fildes Peninsula and Ardley Island before visibility was good enough for them to land or, if not, they had to return to Punta Arenas. In contrast, small airplanes, all but a few exceptions twin-engined e.g. Twin Otter, Beechcraft King Air A100 or Dash-7, cannot carry enough fuel to return to the airport they started from. If they have passed the "point of no return", when they are closer to Fildes than to their origin, they cannot wait for a suitable landing opportunity.

There were altogether 79 observation days in the Fildes Region during the study period, 10 December -26 February in the seasons 2003/04 - 2005/06. Overflights by helicopters or airplanes were recorded on between 61 % and 76 % of these observation days. After a rise in the number of days with flight activity (flight days) of the individual aircraft in the 2004/05 season a slight decrease was detected in the following season (Fig. 4.2.-48). Helicopters and machines of the Hercules C-130 and passenger jet types flew over the Fildes Region somewhat more rarely. There was a slight increase, however, in the proportion of flights made by light aircraft over the three seasons. Passenger jets flew over the study area on four days in the seasons 2003/04 and 2004/05, but only on one day in the following season (Fig. 4.2.-48).

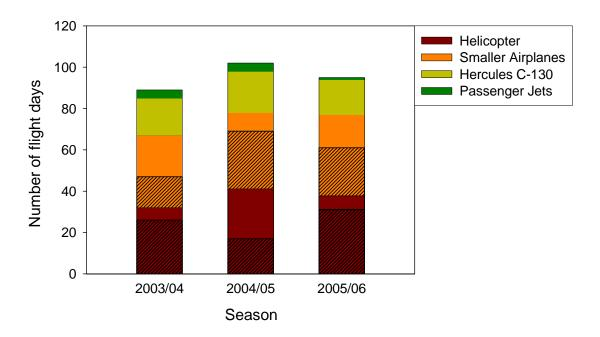


Fig. 4.2.-48: Number of days with flight activity in the Fildes Region, by aircraft type, between 10 December and 26 February (shading: proportion of station aircrafts, including station-based DAP helicopter)

Frei station has a helicopter as well as an airplane of the Twin Otter type. Both were regularly used during the observation period as was also a helicopter belonging to the tourism company "Aerovías DAP", which was based in Frei station during the study period. Yet another helicopter came from the Peruvian station Machu Picchu in Admiralty Bay, KGI, but this was not used, however, during the seasons 2004/05 and 2005/06. Accordingly, frequent flight activity was recorded of station helicopters (Frei, Machu Picchu) or less of the station-based helicopter DAP (Fig. 4.2.-48). Between 1992/93 and 2001/02 Artigas station likewise possessed a helicopter, the frequent low-altitude flights of which are assumed to be a possible cause of the decline of the Southern Giant Petrel colony on Nebles Point (Sec. 4.5.2.).

In contrast to the relatively constant total number of flight days, the total number of helicopter and airplane overflights noted during the observation period (10 December to 16 February) rose by ~47 % to 759 overflights in the 2005/06 season from 515 in the 2003/04 season (Fig. 4.2.-49). The most noticeable rise was in helicopter activity, which increased by two-thirds within two years. Overflights by smaller aircraft increased steadily, while the number of Hercules overflights dropped back to the 2003/04 season level in the 2005/06 season following a rise during 2004/05. Overflights by passenger jets were relatively rarely observed (Fig. 4.2.-49).

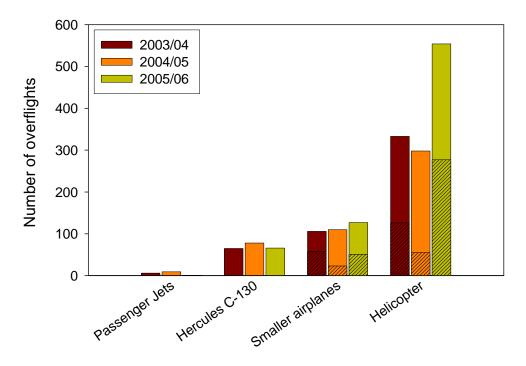


Fig. 4.2.-49: Number of overflights observed over the Fildes Region, between 10 December and 26 February (shading: proportion of station aircrafts, including station-based DAP helicopter)

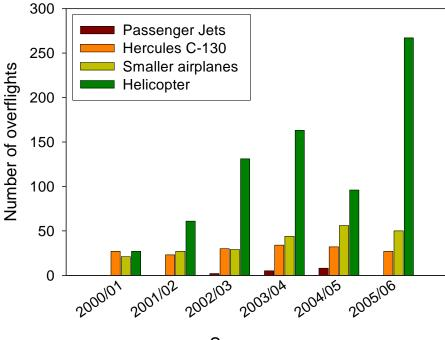
It is clear (Fig. 4.2.-49) that overflights by research station aircraft play an important role since they make up 20 - 55 % of all overflights by small airplanes. Research station aircraft make up a similarly high percentage (31 - 50 % of total helicopter overflights) of overflights in the 'helicopter' category, these machines being used very frequently for transportation of the most diverse kinds. Overflights by the DAP helicopter (during the study period based in the Frei station) were clearly less and amounted 5 - 7 % of the total helicopter overflights (Fig. 4.2.-49)

4.2.16.2. Comparison of results with data from previous years and with published statistics

Data is available for flight activity in the seasons 2000/01 to 2005/06 for the time window 20 December to 20 January in which a majority of logistics and tourism activities takes place. These data show, in a comparison over the long term, an increase in both the proportion of days on which flights occurred and the numbers of overflights of the Fildes Region (Tab. 4.2.-4). This derives in particular from a steep rise in helicopter and small airplane activity, while the number of Hercules C-130 overflights rose only slightly (Fig. 4.2.-50).

Tab. 4.2.-4: Overview of the increasing number of flights over the Fildes Peninsula between 20 December and 20 January of the years 2000/01 to 2005/06

Season	2000/01	2001/02	2002/03	2003/04	2004/05	2005/06
Flight days (%)	66	63	72	60	78	78
Total overflights	75	111	192	248	195	347



Season

Fig. 4.2.-50: Number of overflights observed over the Fildes Peninsula and Ardley Island between 20 December and 20 January (data 2000/01 – 2002/03: S. Pfeiffer)

A long-term comparison of the data published by the Chilean aviation authority DGAC (http://www.dgac.cl/portal/page?_pageid=238,82589&_dad=portal&_schema=PORTA L) shows a clear decreasing trend year on year since 2002 in flight movements at the Teniente Marsh airport (Fig. 4.2.-51). This development was not confirmed by our results solely on the summer air traffic. The observation period included only the period between 10 December and 26 February, this means, nevertheless, that it covered very well the period of highest flight activity in the Fildes Region. Very few flights take place outside the summer.

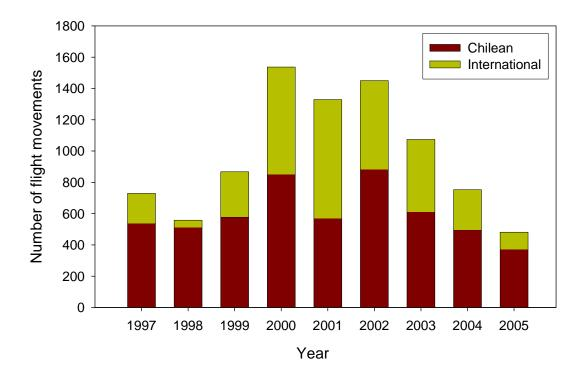


Fig. 4.2.-51: Flight movements at the airport Teniente Marsh between 1997 and 2005, divided according to the nationality (source: DGAC)

There are obvious differences between years in the number of the passengers carried (Fig. 4.2.-52). The data that we obtained for 2003 also differ from those contained in the information from Frei station. This gives rise to a discrepancy that we are unable to explain between the data collected on site and those published in the internet.

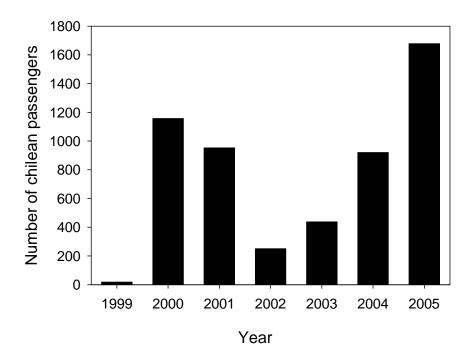


Fig. 4.2.-52: Number of Chilean passengers at Teniente Marsh between 1999 and 2005 (source: DGAC)

4.2.16.3. Tourist flight activities

A substantial proportion of the overflights of the Fildes Region by small airplanes results from the tourism activities of the Chilean enterprise "Aerovías DAP". IAATO information indicates a six-fold increase in the number of tourists (Tab. 4.2.-5), either in the context of the one or two-day schedules offered by DAP or through aerial transfer of passengers from yachts, motor yachts or ships (Sec. 4.2.17.1.). There is a mismatch between the figures published by DAP to IAATO and those we collected, on the number of flights between Punta Arenas and King George Island. This remains despite our care in accounting for non-tourist flights such as medical evacuations and supply services. Nothing is known about the causes of this discrepancy. Nevertheless, there is a clear increasing trend, not only in the number of passengers flying in but also in the number of tourism related landings on KGI.

As already mentioned, flights by the DAP helicopter, for tourist but frequently also for logistic purposes (*e.g.* transport of scientists), made a subordinate contribution to total activity compared to the helicopters operated by the research stations.

Season	Passenger numbers*	Number of DAP flights*	Number of DAP flights (project data)
2002/03	126	no information	-
2003/04	398	19	23 (3) ¹⁾
2004/05	657	29	35 (3) ²⁾
2005/06	862	20	33 (2) ³⁾
2006/07	704	40	-

Tab. 4.2.-5: Development of air tourism by the company "Aerovías DAP" between Punta Arenas and KGI (using Beechcraft King air A100 and Dash-7 aircraft). Comparison of IAATO information with data from the project (in parentheses: non-tourist flights)

 $1)\ 10.12.2003 - 24.03.2004$

2) 04.12.2004 - 04.03.2005

3) 10.12.2005 - 26.02.2006

* ATCM, 2004a, 2005c, 2006b, 2007a

In addition to the tourism-motivated DAP flights a new form of tourism has been established in the Uruguayan station Artigas in recent years. Up to 30 tourists a time come in with the Hercules C-130 supply flights, stay in the station for a few days and then leave by plane. The supply flights take place several times a year including in the wintertime.

Air tourism is further represented in the context of individual adventure tourism. Examples of this form are an intermediate landing in January 2005 made by a private helicopter on the way to the South Pole or the arrival of a single-engined airplane in February 2006.

For several years various airlines have offered tourist flights over the Antarctic (Fig. 4.2.-3). The Chilean "LAN airlines" (IAATO member since 2003/04) offers sightseeing overflights by Boeing 737-200 with a capacity of 60 passengers that cover the Antarctic Peninsula. Depending on the weather and the visibility these flights traverse the islands King George, Nelson, Robert, Greenwich, Livingston and Deception (all South Shetland Islands) or combine King George Island and parts of the Antarctic Peninsula, including flights over the Weddell Sea (*e.g.* ATCM, 2005c).



Fig. 4.2.-53: Sightseeing flight over the Fildes Peninsula in December 2001 (photo: Peter)

Over the last three seasons, according to IAATO information, there was a decrease of around a third in overflights and in the number of passengers carried in this way (Tab. 4.2.-6). In agreement with this pattern only one overflight was recorded in the 2005/06 season by us. In contrast, in the 2004/05 season there were numerous jet overflights of the Fildes Region. These occasioned a total of six extremely low-altitude flights (\sim 150 – 300 m by Rangefinder GPS combination) on all four days on which jet flights were recorded. These flights were observed over the centre of the Fildes Peninsula above the research stations Frei and Bellingshausen.

Tab. 4.2.-6: Overflights by jet aircraft of the Antarctic Peninsula and observations of overflights of the Fildes Region

Season	Number of flights to the Antarctic Peninsula (passenger numbers)	Days on which jets were observed in the Fildes Region	Overflights of the Fildes Region
2003/04	13 (679) ¹⁾	4	6
2004/05	9 (462) ²⁾	4	9
2005/06	9 (450) ³⁾	1	1
2006/07	8 (360) ⁴⁾	no information	no information

1) ATCM, 2004a

2) ATCM, 2005c

3) ATCM, 2006b

4) ATCM, 2007a

4.2.16.4. Helicopter landings other than at the airport or at normal landing places

With exception of Bellingshausen and Escudero, all stations possess a hardened and marked helicopter landing pad within the station grounds. However, several landings by helicopters were observed other than on the normal landing pads at the station or the airport. These exclude the landings during the disassembly of the field hut "Rambo", landings that must be regarded as a logistical necessity and which left hardly any traces (Sec. 4.2.11.-5). Thus, in the 2003/04 season, a supply ship helicopter landed twice on the Meseta la Cruz, a hill thickly populated by skuas south of Frei station. A further remarkable observation was the one or two short landings by a station helicopter on the summit of "Flat Top" on the Drake coast. It was probably the same helicopter that landed near to Nebles Point, in the 2004/05 season, probably for sightseeing (pers. comm. I. Chupin). This is a breeding area for several bird species, including the Southern Giant Petrel, a species listed as near threatened by the IUCN (Sec. 4.5.2.). A special case is represented by a private helicopter on its way to the South Pole (mentioned above). On 6.1.2005, in the vicinity of the "Priroda" hut, this machine landed next to a group of tourists on the glacier, in order to ask the way to the nearby Argentine station "Jubany".

4.2.16.5. Flight movements over Ardley Island ASPA and over the Fildes Strait

The old management plan for Ardley Island (ASPA No. 150) states that helicopters should not fly over the island below 300 m from the ground. In the current revision of the management plan by the CEP-ICG, a vertical distance of 450 – 1,000 m is suggested depending on the type of aircraft (ATCM, 2005e, 2006f). Recently, a recommendation has come from the community of Antarctic Treaty Parties that there should be minimum distances of 610 m (vertical) and 460 m (horizontal) from colonies of breeding birds and from seal aggregations (Resolution 2 (2004), XXVII ATCM).

Considering Ardley Island, we recorded numerous low-altitude flights under 610 m (Figs. 4.2.-54 & 4.2.-55). Thus, in the 2003/04 season a supply ship helicopter was twice observed flying low over both the Southern Giant Petrel and the penguin colony on Ardley Island. An altitude of scarcely 38 m was measured with Rangefinder GPS combination on both occasions.

Both large and small airplanes also flew over Ardley Island in each observation season. In contrast to helicopters, however, these are subject to restrictions in their ability to change height or direction because of their particular flight characteristics (*cf.* AFIM).

The minimum distances and minimum flight altitudes (according to Resolution 2 (2004), XXVII ATCM) are supposed to protect breeding birds in particular from disturbances and thus from damaging effects (lower breeding success *etc.*). The data

show that flights regularly transgress the minimum distances laid down, so that negative effects are probably not avoided. The yellow zone (Fig. 4.2.-55) represents the area where no flights should be below 460 m according to Resolution 2 (2004) XXVII ATCM. The routes of flight movements of various aircraft as measured by Rangefinder GPS combination for the 2005/06 season are also represented. The flight movements in bold occurred within the vertical distance of 610 m. It is evident (Fig. 4.2.-55) that in the time covered nearly all flights recorded in the 460 m horizontal restriction zone were likewise less than 610 m from the ground.

Airplanes usually land against the wind on Fildes, which often compels them to fly over the Peninsula first in order to head for the runway from the other direction (from the southwest). The AFIM recommends that aircraft overflying from west to east should circle around to the south. Airplanes thus occasionally approach Ardley Island very closely or even fly low over the island (Fig. 4.2.-55).

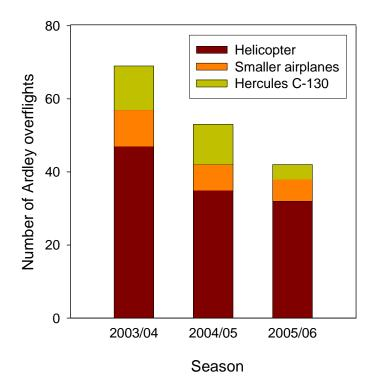


Fig. 4.2.-54: Observed incidences of flights below the altitude (610 m) or horizontal distance (460 m) for Ardley Island set out in Resolution 2 (2004) XVII ATCM

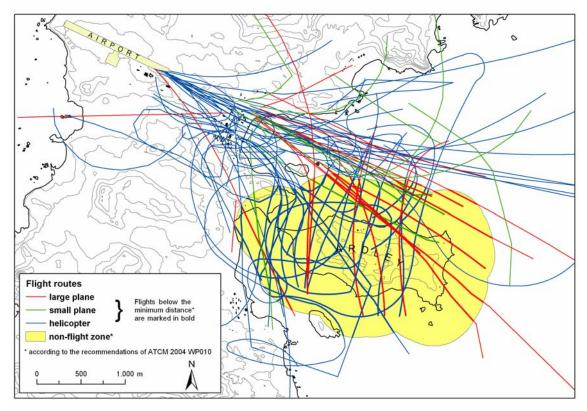


Fig. 4.2.-55: Course of flights over Ardley Island in summer 2005/06 below the altitude (610 m) or horizontal distance (460 m) set out in Resolution 2 (2004) XVII ATCM (in yellow area)

For the same reason airplanes, particularly of Hercules C-130 type, also often overfly the Fildes Strait at low altitude (Fig. 4.2.-56a), which raises problems because of the numerous Southern Giant Petrel colonies (Sec. 4.5.2.). Such low-altitude flights by Hercules C-130 observed were linked particularly with repetitive approach flights or training flights. The lowest altitude, 89 m, was measured by Rangefinder GPS combination in the season 2003/04 directly over the islands of the Fildes Strait.

In addition, isolated overflights at low altitude without an obvious reason were observed. An example of this was a Hercules in the 2005/06 season. This, after take off, flew at only 70 - 90 m (Rangefinder GPS combination measurement) over the northeast point of Ardley Island and thus over the penguin colony there (Fig. 4.2.-56b) then, shortly afterwards, turned northward.



Fig. 4.2.-56a & b: Low altitude Hercules flights (a) over Fildes Strait, January 2006 (b) Ardley Island, January 2006; flight altitude over penguin colony ~70 - 90 m (photos: Buesser)

It is noteworthy that there was a clear decrease during the three observation seasons in the number of flights over Ardley Island and Fildes Strait (Fig. 4.2.-54). It is possible that this is connected with a growing knowledge on Fildes of the work of the project reported here, and with an increasing awareness of the presence of observers who were recording all flight movements. This may possibly have raised the consciousness of individual pilots that they should adhere to the minimum flight altitudes.

4.2.17. Ship and zodiac movements in Maxwell Bay

The purposeful collection of data on shipping in Maxwell Bay supplies a comprehensive picture of the how often ships and other craft frequent this area and how they use the space.

4.2.17.1. Ships

The locations determined for ships at anchor or lying to clearly show that the focus of spatial use lies within the western range of Maxwell Bay, north of Ardley Island (Fig. 4.2.-57). That is, ships occurred most frequently in the area of the bay directly in front of Frei and Bellingshausen research stations. There were very few near Artigas and Great Wall and then almost entirely for supply purposes. A single cruise ship visited the more southerly part of Maxwell Bay in February 2005 in order to land tourists near the Chinese station Great Wall.

A total of 41 different ships and yachts were recorded during the study period (10 December to 26 February of all three years). More than half of these ships were designed specifically for trips into polar regions or at least had hull and screw

strengthened against ice which represents an important safety factor in this region. Thus \sim 59 % carried ice class certification (usually following the Finnish-Swedish categorisation, source: <u>http://sea.helcom.fi/</u>) or were strengthened against ice.

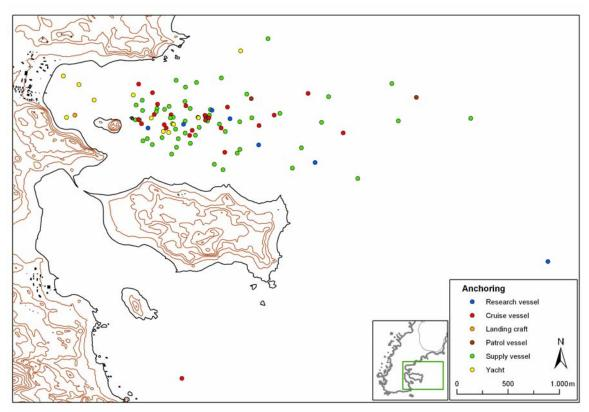


Fig. 4.2.-57: Patterns of spatial use of the inner Maxwell Bay by ships of different types anchoring or lying to in the summer seasons 2003/04, 2004/05 and 2005/06

Only two patrol ships and two research ships had no obvious special adjustments for polar waters and for five further ships (among them two cruise ships), as well as eight yachts and motor yachts, no appropriate information was available. All remaining 15 cruise ships fell into high ice classes (*e.g.* 1A, 1A1 super) up to ice-breaker standards. This is often due to the origin of the ships, which were often originally designed for and employed as research ships in polar waters.

The tourism companies that operate all these ships, and among them also an operator of large motor yachts, possess full IAATO membership (source: http://www.iaato.org/company_descriptions.html). With one exception, all the cruise ships observed in Maxwell Bay belonged to the class with fewer than 200 passengers in the IAATO classification. A single ship headed of the category of 200 – 500 passengers once headed for Bellingshausen but landed no passengers on the Fildes Peninsula. Maxwell Bay was, however, entered only by ships of small and medium size. The

largest ship observed in the locality was the Chinese research vessel "Xuelong" with a length of 167 m.

Within the study period an evident increase was noted in the number of ships heading for Maxwell Bay (Tab. 4.2.-7). This was dominated by the various cruise ships, which entered the bay for the most diverse reasons (landing or picking up tourists, transporting scientists, or to supply the research stations).

Tab. 4.2.-7: Number of ships recorded in Maxwell Bay during the study period (10 Dec. to 26 Feb.), in parentheses the total number of ships of each different type

Type of ship	2003/04	2004/05	2005/06
Yacht (8)	3	2	3
Cruise ship (17)	8	10	12
Research ship (9)	2	4	6
Supply ship (5)	4	3	5
Patrol ship (2)	0	1	2
Summe (41)	17	20	28

The observed increase in ships entering Maxwell Bay agrees with a trend for shipping that can be generally recognised in the Antarctic. Thus, as an example, the number of cruise ships entering the Antarctic Peninsula region has also been increasing continually (Fig. 4.2.-58).

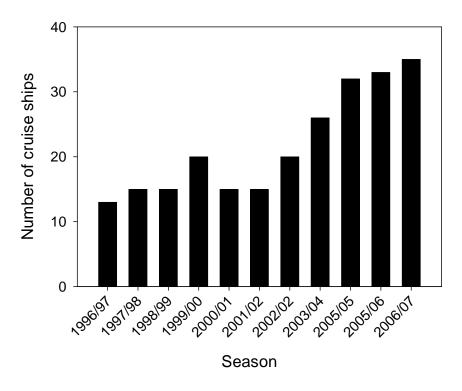


Fig. 4.2.-58: Number of cruise ships entering Antarctic Peninsula waters (source: <u>www.iaato.org</u>; ATCM 2007a)

With the increasing number of ships operating in the Fildes Region, the number of ship arrivals and the approach frequency also clearly grew during the study period (Fig. 4.2.-59). The largest number of arrivals was contributed by relatively few supply ships, followed by cruise ships and research ships.

Furthermore, the proportion of ship days, *i.e.* days with at least a ship in the bay, rose strongly from 44 % of the 79 observation days of the study period (10 December – 26 February) in 2003/04 to over 70 % in 2004/05 and 85 % in the 2005/06 season. The duration of ship stopovers ranged between short stops of less than one hour for transporting people or freight and stays of several days with extensive unloading work (research ship "Xuelong": 10 days) or passenger transfer by air (the large luxury motor yacht "Giant 1": 11 days). The majority of the ships (~67 %), predominantly the cruise ships, however, still left the bay on day of arrival. The average duration rose during the investigation period from 1.2 days in the 2003/04 season to over 1.7 in 2004/05 and 1.8 days in 2005/06.

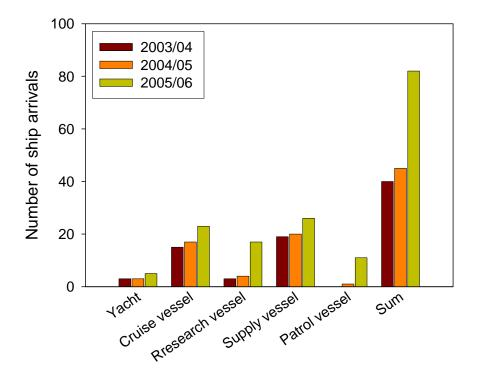


Fig. 4.2.-59: Number of ship arrivals in Maxwell Bay by type of ship

The high frequency of shipping in Maxwell Bay demonstrated is clearly connected with the rapid accessibility of South America by air. Because of this ships head for the Fildes Peninsula for logistical operations involving supplying ships and research stations in the Antarctic Peninsula and in the case of emergencies. During the study period up to five evacuations through Teniente Marsh airport occurred in each season of people from cruise ships and yachts on the basis of the international agreement EMER between IAATO and the Chilean airline "Aerovías DAP" (*e.g.* ATCM, 2004a & d, 2005c, 2006a).

In addition to the arrivals of scientists and delegations, who travel on by ship, there is a further phenomenon of ship-air transfer. This is when passengers arriving on ships then leave by air, and arrivals by air leave by ship, a new aspect of air and sea traffic in the region. This form of passenger exchange, involving the cruise ships "Grigoriy Mikheev", "Aleksey Maryshev" and "DAP Mares" as well as the airline "Aerovías DAP", took place for the first time in 2003/04 and occurred increasingly from 2004/05 (ATCM, 2004a, 2005c, 2006a, 2007a). The number of passengers transported in this way rose from 37 in the 2003/04 season (1 flight or passenger exchange) to 130

(4 flights) in 2004/05 and 174 (6 flights) in the 2005/06 season. This trend looks set to continue in the future (2006/07: 211 passengers, 7 flights).

4.2.17.2. Landing boats and ships' tenders

Landing boats or ships' tenders are regularly utilised to transport large loads in Maxwell Bay (Tab. 4.2.-8). These may belong either to the stations themselves or to ships (stations: Bellingshausen; Fig. 4.2.-60a, King Sejong; ships: "Oscar Viel"; Fig. 4.2.-60b, "Xuelong", "Artigas", "James Clark Ross", "Endurance"). On occasion, these boats are also used to transport passengers, *e.g.* for sightseeing trips with delegations.



Fig. 4.2.-60a & b: Boats of (a) Bellingshausen Station and (b) the supply ship "Oscar Viel" (photos: Buesser)

Extra boats were in use for scientific purposes during the 2004/05 and 2005/06 seasons. In addition to a zodiac, boats of the British research ship "HMS Endurance" were involved in a bathymetric survey of Maxwell Bay using a multi-beam echo sounder. For the same reason, a field camp was set up with helicopter support on the Ardley Isthmus. The camp was occupied for one period of 11 days (2004/05) and another of 7 (2005/06). For the purpose of the measurements one or two ship's boats operated from the camp throughout Maxwell Bay supported by the mother ship from time to time.

Boot operator	2003/04	2004/05	2005/06
Station boats			
Bellingshausen	14	2	0
King Sejong *	-	0	1
Ship boats			
"Artigas"	0	0	1
"Endurance"			
2004/05: 1 Tender	0	4	6
2005/06: 2 Tender			
"James Clark Ross"	0	1	0
"Oscar Viel"	3	4	2
"Xuelong" **	0	? **	0
Total days of boat operation	17	>11	10

Tab. 4.2.-8: Number of days on which landing boats and ship's tenders were in use categorised by boat operator

This station has had a boat only since the 2004/05 season.

** Poor observability of this part of Maxwell Bay prevented detection of the operation frequency of boats from the Chinese ice-breaker "Xuelong" used to supply Great Wall station. Estimated maximum days of operation: 10.

The use of landing boats and ships' tenders is strongly dependent on the logistic need (e.g. transport of freight for specific seasonal construction projects by stations) and on the prevailing weather conditions. Because of this variability, only limited conclusions can be drawn from the data on boat use presented.

4.2.17.3. Zodiacs

Zodiacs were used frequently throughout the entire investigation period for local transport of people and goods (Fig. 4.2.-61).

Within the study period there was a strong rise in the frequency of zodiac use, *i.e.* in the number of days on which zodiacs were in use as a proportion of the 79 observation days of observation (10 December – 26 February). The initial figure of 61 % rose to 92 %, *i.e.* in the 2005/06 season at least one zodiac was in use almost every day. There was, however, a distinct difference in usage between zodiacs belonging to ships and those belonging to the stations. This makes it impossible to compare directly the frequency of use by each category. Ship zodiacs tended to shuttle many times a day between the ship and the shore but to do so only on few days in the season. Station zodiacs tend to make a few journeys to different destinations each day but on more days. However, an increase in use was demonstrated for both categories. It should be noted that here zodiac

traffic is strongly weather dependent, and that the very calm weather in 2005/06 season, especially in January, allowed zodiac use unusually often.



Fig. 4.2.-61: Means of transport between stations – inflatable boats of zodiac type (photo: Buesser)

All stations of the Fildes Peninsula as well as several neighbouring stations on King George Island used zodiacs for person or freight transport in the Maxwell Bay area. Large differences existed in the frequency of their zodiac use, which is represented by the number of journey days (Tab. 4.2.-9). It is evident that zodiacs were most frequently employed at Bellingshausen and Escudero stations, which was due predominantly to necessary logistic support of numerous scientific projects (including this one). Thus, scientists active at these stations during the summer frequently visited Ardley Island, for example, by zodiac. Land access to this island is over a causeway only open at low tide and, in addition, the island possesses protected status (ASPA No. 150). Therefore, all-terrain vehicles should not, in the main, be used to reach its field huts (Sec. 4.2.11.). Furthermore, zodiacs were employed in the 2005/06 season during the dismantling of the "Ripamonti" field hut complex. They took the necessary tools and personnel between Escudero and Ardley Island as well as transporting back all the resulting debris (Sec. 4.2.11.4.). Numerous zodiac trips also took place between the stations King Sejong and Bellingshausen because the Korean personnel arrive on and leave the Fildes Peninsula entirely via the airport. Zodiac trips to the Korean station are also necessitated because it regularly receives various supplies by air. During the 2005/06 summer, a

zodiac from the Spanish research ship "Hesperides" was detached to Escudero for a long period and was frequently used in support of scientific diving exercises.

With the increase of ship traffic during the study period (see below) ship's zodiacs were also more frequently used. Their frequency of use, however, always stayed below that of station zodiacs (Fig. 4.2.-62).

If ships and yachts employed zodiacs, they were often in continuous use, particularly in unloading supply ships or landing cruise passengers. Only in one case was a tour by tourists observed without a landing. Otherwise zodiacs usually brought the passengers directly to research stations. The evident rise in the use of yacht zodiacs in 2005/06 results from the presence of the large luxury motor yacht "Giant 1". This vessel twice anchored in Maxwell Bay to wait for passengers arriving by airplanes. Furthermore, in the 2005/06 season, and in contrast to previous years, zodiacs of Argentine and Chilean patrol ships were employed for frequent visits to research stations by the naval crews.

Zodiac operator	2003/04	2004/05	2005/06
Artigas	0	1	2
Arctowksy (Admiralty Bay, KGI)	0	1	0
Bellingshausen	8	26	35
Capuerto/Frei	4	7	11
Escudero	22	24	34
Great Wall	8	7	3
"Hesperides" *	0	0	15
Jubany (Potter Cove, KGI)	2	2	6
King Sejong (Marian Cove, KGI)	8	20	21
Total days of operation of station's zodiacs	36	50	61

Tab. 4.2.-9: Number of days on which station zodiacs were in use categorised by station of origin

* evaluated as belonging to Escudero research station as detached to the station for several weeks for scientific reasons

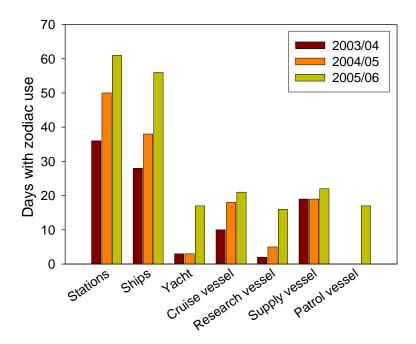


Fig. 4.2.-62: Frequency of zodiac use by origin. The category ships includes all the following categories.

4.2.17.4. Example of an activity peak in Maxwell Bay

An extraordinary example of an accumulation of different activities was recorded in the 2005/06 season. On 15.01.2006, favoured by optimal weather conditions, a total of six ships were present in Maxwell Bay (Fig. 4.2.-63). These comprised one large motor yacht as well as three supply ships and two research vessels. There was consequently heavy boat traffic as zodiacs and landing boats shuttled between these ships and the Bellingshausen and Frei stations for the entire day either unloading large amounts of freight or to land or to embark large numbers of people. From the early morning, at five-minute intervals, there was always at least one, usually two, and maximally four, zodiacs under way at the same time. On this day we estimated that there were over 300 trips before the transport of freight and passengers finally ceased.



Fig. 4.2.-63: Concentration of shipping in Maxwell Bay on 15.01.2006 (photo: Pfeiffer)

At the same time, flight activity was very high and we observed three helicopters in action, flights of three smaller airplanes and a Hercules C-130 (Sec. 4.2.16.). This accumulation of flights and ship operations provoked a similar variety of operations ashore. These included unloading and transport, in part with heavy vehicles, as well as numerous visits to research stations and their localities by ship crews and tourists.

4.2.18. Construction of the Russian church

4.2.18.1. Description of area

In the 2001/02 season an architectural team under contract selected a hill on the northern edge of the grounds of the Russian station Bellingshausen as the future location for a wooden Russian-Orthodox church (Fig. 4.2.-64, ATCM, 2004b). This was a rocky area partly overgrown with *Usnea* spp. lichens, next to an already existing old building. On the southeast side of this hill breed occasional pairs of both species of storm petrels occurring in the area, Wilson's Storm Petrel (*Oceanites oceanicus*) and Black-bellied Storm Petrel (*Fregetta tropica*). Two pairs of Brown Skua (*Catharacta antarctica lonnbergi*) breed in the immediate vicinity.

Even before construction started the chosen locality was already severely affected by human activity. Waste of all kinds from the research station had been deposited over a large area, burned and, in some cases, buried (Sec. 4.2.1.). Furthermore, the area was marked by innumerable tracks caused by heavy vehicles (Sec. 4.2.14.).

4.2.18.2. Chronological overview of the construction process

After the Russian Antarctic expedition (ATCM, 2004b), responsible for this activity, had prepared an Initial Environmental Evaluation (IEE), and given permission for the building work, the building material for the church was imported directly from Russia and delivered at the beginning of December 2003 by the chartered cruise ship "Akademik Sergey Vavilov".

After the material was landed it was transported to the site along an existing track and stored temporarily nearby. Although the track had certainly been in existence for a long time, it had to be stabilised several times during church construction because of the muddy subsoil and the frequent journeys over it. Stabilisation took the form of covering the track with a thick layer of shingle removed from the beach about 300 m away.

Construction started immediately on the arrival of 10 Russian craftsmen and engineers on 17.12.2003 who flew in via Punta Arenas, Chile. All the wooden components were prefabricated and were assembled on site. They consisted of debarked timber from Siberian pine and larch (ATCM, 2004b). As in usual in Russia, the joints between the timbers were sealed with Siberian moss, *Hylocomium splendens* (det. Herbarium Haussknecht Jena). There was no chemical treatment of the building material at any time. Construction was completed on 14.02.2004 and the church was consecrated on the day after. The ceremony took place in the presence of a 25-strong Russian delegation consisting of high-ranking church representatives, sponsors, a camera team, and additional guests from neighbouring stations.

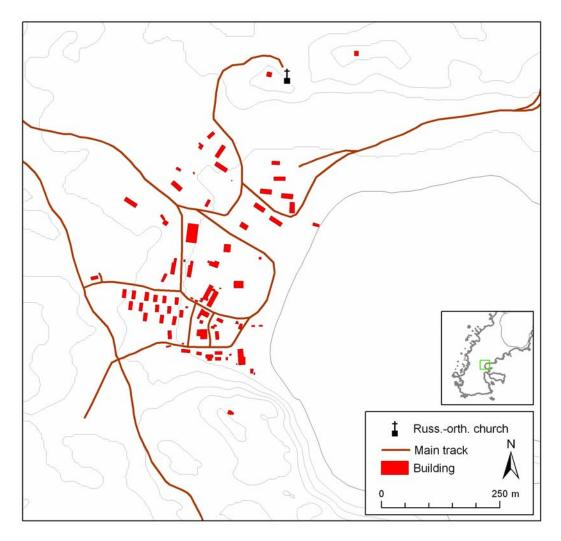


Fig. 4.2.-64: Location of the Russian Orthodox church erected in 2003/04

The immediate surroundings of the church were levelled and stabilised with gravel during and after the end of construction. A footpath to the church was also created by bringing gravel on site but this path only begins half-way to the church and so does not guide visitors all the way from the station. Since March 2004 the building has been illuminated by searchlights at night.

Even within the first two years of its existence, moisture has penetrated the church to a considerable extent. This is because of the predominantly maritime climate of King George Island with its continual high wind speeds and simultaneous high humidity. In the 2005/06 season therefore a group of five craftsmen, all of whom had worked on the construction of the church, arrived to carry out remedial work. The church was surrounded by scaffolding and wrapped in polythene sheeting for a period of several

weeks during the drying process. The joints in the construction were resealed using a material recommended for log cabins.

4.2.18.3. Environmental effects of the construction of the church

The direct environmental impact of church construction between December 2002 and February 2004 was essentially limited to vehicle tracks due to material transport and footprint damage around the construction site. These affected an area that was already severely degraded. There were also a few cases of packing material, e.g. plastic sheeting, being blown around by the wind. In addition, the construction resulted in the formation of several footpaths between the station, the church, and the home of the station priest, and in more intensive use of existing paths. This extensive network of paths, which is particularly intricate in its lower reaches, traverses an area covered with patches of thick moss and through the breeding territory of a pair of Brown Skuas. This pair has been breeding in the immediate vicinity of the station for a long time and is fed by station personnel (Sec. 4.2.4.). Both members of the pair are therefore completely accustomed to the presence of people and only become agitated when a close approach is made to the nest. To prevent the birds being agitated, and to direct pedestrians on their way to the church around the nest, scientists from Jena University marked the immediate nest area with a ring of poles at a suitable distance. The Bellingshausen personnel were informed of this action.

More serious than the direct effects of constructing the church is the possible colonisation and establishment of the mosses brought in to caulk joints in the building, which could considerably affect the ecosystem. Although there have been no signs of this happening so far, this potential threat should continue to be monitored in the future. To better direct pedestrian traffic between the station and the church, and so to limit treading damage, a footpath should be clearly marked out in the near future.

The Russian church has proven to be an attractive destination for visitors whether they arrive by ship or by air, as well as for personnel from neighbouring stations (Fig. 4.2.-65). However, there are so far no indications of an increase in the frequency of visits to the Fildes Peninsula by cruise ships for purely tourist reasons (Sec. 4.2.17.1.). It can be assumed that it is more likely that the church is a welcome additional object of interest in a visit that would have taken place anyway.



Fig. 4.2.-65: Russian Orthodox church erected in 2003/04 in the grounds of the Russian station Bellingshausen (photo: Buesser)

4.2.19. Airport extension

A hard runway ("Aerodromo Teniente Marsh") was constructed in 1980 on the Fildes Peninsula for inter- and intra-continental flights in order to transport cargo, station personnel and visitors to and from the research stations of the South Shetland Islands and the Antarctic Peninsula. At 1,292 m long and 45 m wide, the runway can accommodate large cargo planes of the Hercules C-130 type as well as various types of small airplanes such as DC-3, Twin Otter, Dash-7, and Beechcraft King Air A100. As take off and landing must be carried out visually or with occasional radio assistance use of the airport is extremely weather dependent. Due to the maritime climate predominating on King George Island the proportion of days with suitable weather, *i.e.* with good enough visibility for landing, is restricted to estimated 75 % of days in summer. The number of landings possible had also been restricted until recently by the lack of a parking zone for large aircraft already on the ground. To remedy these difficulties, therefore, a parking zone sufficient for two large airplanes was constructed in the 2004/05 season.

The airport extension project was called 'Normalización Área de Estacionamiento de Aeronaves y Pista de Aterrizaje "Aeródromo Teniente Marsh", XII Región de Magallanes y Antártica Chilena'. All the details, including the IEE, of this project are described under: <u>http://www.e-seia.cl/portal/busquedas/antarticos.php</u>.

4.2.19.1. Environmental effects of the airport extension

According to various people present locally, building activities started around 01.12.2004. The removal of material for a bank of earth for the parking zone remained restricted to the two areas named in the above mentioned IEE for only a short time. The building site supervision knew very little about environmentally sensitive areas due to inadequate information on the occurrence of local flora and fauna in the IEE. A further search for appropriate areas for material extraction was made in December and January, as could be seen by the numerous new digger tracks and test pits in the area south of the Chilean station. The rock dynamiting and crushing in the vicinity of quarry No. 1 (Fig. 4.2.-66) that had been planned as a means of obtaining material was avoided throughout the construction period.

As stated by the building site manager, both quarries were in no way sufficient for the needs of construction with a yield of in total 5,000 m³ compared to the total requirement of 50 - 70,000 m³. This was because, in these quarries, only very small quantities of material could be extracted without using explosives due to the immediately neighbouring rocks. Extraction was therefore extended immediately after the start of building to areas outside the two quarries planned and described in the IEE.

The area affected by mining and transferring of material was determined by cartography as shown in Tab. 4.2.-10 and corresponds with the division of areas shown in Fig. 4.2.-66. Overall a total area of 8.36 ha was affected between December 2004 and February 2005 by the building of the airport extension.

Type of construction activity		Area affected - m ²	remarks
Material filling	ng	22,748	
of which	Parking	21,526	
Material mov	/ed	3604	
Extraction		57,279	
of which	Quarry No. 1	3799	
	Quarry No. 2	704	
	Quarry No. 3	15,709	Relatively low in relation to
			the height and steepness of
			the quarry

Tab. 4.2.-10: Total use of land during construction of the airport extension derived from area measurements by GPS

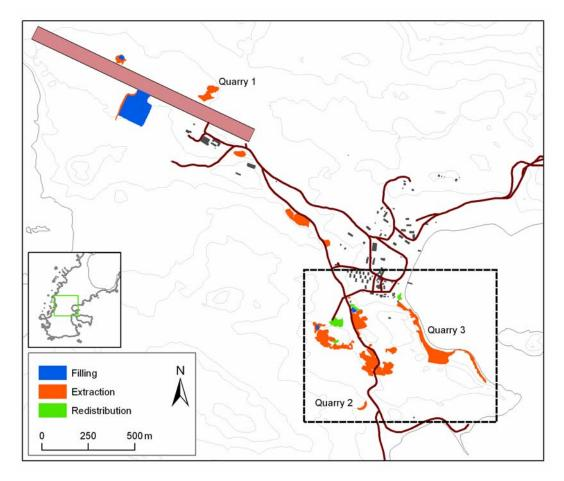


Fig. 4.2.-66: General overview of the areas affected by airport extension construction work. The newly-constructed parking area for aircraft is situated south of the runway (shown here as the largest filling area)

The main focus of material extraction clearly lay in the area to the south, southeast and southwest of the Chilean station Frei (Figs. 4.2.-66 & 67). From the beginning of December onwards, on both sides of the road from Frei to Great Wall, large masses of soil and loose rocks were removed. The area to the west of the road has suffered severe disturbance and been without vegetation for a long time, and used to be a place for waste disposal (Sec. 4.2.1.). Large quantities of scrap metal and waste were unearthed here, which were not removed as a result of the lack of responsibility of the building site supervision.

In the area east of the road there were numerous breeding territories of Brown Skuas and South Polar Skuas in whose direct vicinity intensive extraction was carried out with heavy equipment. Areas with denser vegetation were partly spared extraction, but vegetation was harmed there too by the digging of test pits and because construction vehicles drove over it.

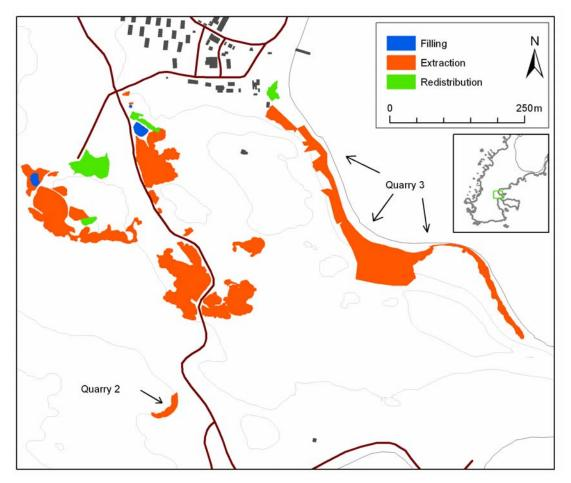


Fig. 4.2.-67: Detailed view of the areas affected by airport extension construction work to the south of the Chilean station Frei

The addition to the Chilean airport of a parking area for large aircraft of the Hercules C-130 type in December 2004 and January 2005 led to extensive construction activity near the Chilean station Frei. As early as 05.12.2004, *i.e.* shortly after building began, preparatory measures were observed in the southern beach area of Maxwell Bay. Here cliff areas close to the shore, which were inhabited by storm petrels (Wilson's Storm Petrel, Black-bellied Storm Petrel (Fig. 4.2.-67), were destroyed and removed by heavy equipment (pneumatic hammer equipped digger) in order to create an access route to the eastern section of the beach for construction vehicles. In this coastal section large scale removal of building materials was carried out from 11.01.2005 onwards. The existing, comparatively dense, moss and lichen vegetation was severely damaged by construction

vehicles and removal of material during the construction of the marked-out route (Fig. 4.2.-68). Extensive destruction of the neighbouring densely lichen covered storm petrel breeding areas was avoided through a positive discussion on site with the construction site manager on 20.01.2006 (Fig. 4.2.-69).



Fig. 4.2.-68: Trackway laid to quarry No. 3, on the right the partly destroyed storm petrel breeding ground (photo: Peter)

In January 2005 several test pits were dug near the Chinese station Great Wall in order to examine the grain size of the loose rock. These were approximately 300 m west of the location indicated on the map on a beach ridge overgrown with lichen (Sec. 4.4.2.). At another meeting with the construction site manager, it was pointed out that the extraction was located in the southern section of the zone protected as ASPA No. 125. This was followed by jointly viewing alternative sites for obtaining material, none of which, according to the construction site manager, could be used for various reasons. Consequently, material extraction, using stone crushing among other techniques, was intensified in the southern coastal section of Maxwell Bay whereby, according to the agreement, the areas with dense vegetation and breeding colonies of storm petrels were left untouched (Fig. 4.2.-69).



Fig. 4.2.-69: Quarry No. 3 with lichen growing on the storm petrel breeding ground (photo: Peter)

The existing roads between the quarries and the airport were badly affected from the beginning of construction because of the wet weather and their high frequency of use by heavy construction vehicles. These sections of road were therefore greatly widened and repeatedly reinforced (Sec. 4.2.12.).

Contamination of the topsoil with oil was caused in various areas by the activities in connection with the extension of the airport (Sec. 4.2.6.1.). Contamination of the area in the form of an oil film on melt-water puddles and melt-water drainage flow was noticed at the first inspection on 05.12.2004 of the worked-out and abandoned quarry No. 2.

No negative effects of the airport extension could be determined on the breeding success of the nesting skuas, since it was not possible to prove a connection between the building activities and the loss of chicks that occurred. These seemed to tolerate the digging and the frequent lorry traffic in the immediate vicinity of their territory.

In contrast, the two storm petrel species present were significantly negatively influenced in several areas (Figs. 4.2.-68 to 70). Three areas inhabited at the time by storm petrels were directly affected by habitat destruction when coarse scree, a suitable breeding habitat for these burrow breeders, was carried away. Apart from quarries No. 1 & 2, described in the relevant IEE, this also affected the southern shore of Maxwell Bay near the Chilean naval base Capuerto (Fig. 4.2.-66), where the extracted material was finally spread.

The direct destruction of breeding areas occurred before, during and to some extent also after the egg-laying period, which varies greatly from year to year and can last for more than a month (Quillfeldt, 2001; Buesser et al., 2004). The possible consequences for the breeding pairs affected, which are, however, difficult to evaluate, range from a complete failure of the breeding season, through disruption of egg-laying and destruction of the clutch, to delayed egg-laying in the most favourable situation.

All seabirds of the order Procellariiformes (tube noses), and thus also the storm petrel family (Hydrobatidae) lay a single egg per breeding period. This egg is very large in proportion to the bird's body. In *Oceanites oceanicus* its weight is ~28 % of the adult bird's body mass (Beck & Brown, 1972; Warham, 1990) and in *Fregetta tropica* it is ~27 % (Hahn, 1998). For this reason birds invest in the production of another egg only in exceptional cases and probably only in a situation where food is plentiful (Beck & Brown, 1972; Warham, 1990). However, this represents a considerable additional investment for the adult bird and the second egg is significantly lighter, and thus the chick that hatches out of it is smaller. It has not been determined whether or not these chicks from a second egg really have a chance of surviving (Warham, 1990). Chicks hatched later always grow more slowly in comparison with those hatched earlier (Quillfeldt & Peter, 2000) and attain a lower maximum weight during their growth up to the stage where they can fly. As a result these chicks are less well-developed and have lower fat reserves when they fly away, which means that they are less likely to survive (Warham, 1990; Quillfeldt & Peter, 2000).

As storm petrels, like all Procellariiformes, are strongly philopatric, *i.e.* faithful to their breeding ground (Beck & Brown, 1972; Warham, 1990; Quillfeldt, 2001), the destruction of nest burrows forces these consistently monogamous birds (Quillfeldt et al., 2001) to search and compete for suitable and unoccupied burrows and, in some cases, for new partners. However, there are relatively few areas in the Fildes Region with suitable breeding habitats due to the nature of the terrain (Fig. 4.5.-12).

In quarry No. 2, particularly, significantly lower calling activity was detected during a nocturnal survey in comparison with a similar time the previous year (Fig. 4.2.-70). It is not possible to give an exact number of breeding pairs affected because the monitoring method (Sec. 3.4.1.) is based on the amount of calling detected in nocturnal surveys of the breeding habitats. This method does not allow exact quantification of the number of breeding pairs. According to the estimates, however, about 50 - 100 breeding pairs of storm petrels were affected by the construction activities (Tab. 4.2.-11.).



Fig. 4.2.-70: Worked-out quarry No. 2 with the partly destroyed storm petrel breeding ground (photo: Buesser)

Breeding area	Wilson's Storm Petrel	Black-bellied Storm Petrel
Quarry No.1 (surveyed)	50 - 100	< 10
Quarry No. 2 (judged on the characteristics of the ground)	< 10	< 10
Coastal area (Capuerto, surveyed)	50 - 100	50 - 100

In several areas the local vegetation was also harmed by material extraction (Figs. 4.2.-69 to 72) and by the driving of construction vehicles elsewhere than on the existing roads (Fig. 4.2.-72).



Fig. 4.2.-71: Vegetation south of Frei station destroyed by material extraction (photo: Buesser)



Fig. 4.2.-72: Tracks of diggers and all-terrain vehicles southwest of the newly-built airplane park. In the foreground a destroyed moss bed (photo: Buesser)

4.3. Environmental situation - coastal

4.3.1. Discharge of waste water

4.3.1.1. Discharge of waste water into Maxwell Bay

All the stations of the Fildes Peninsula obtain their drinking and domestic water from the meltwater lakes near the station. Depending on demand, the water is led through a pumping system and insulated pipes to the stations and is stored in water tanks and usually chlorinated or heat-treated before use.

The waste water produced by the stations, with the exception of that from Bellingshausen station, is discharged into Maxwell Bay through pipes by the shortest route after treating or cleaning (Fig. 4.3.-1). The exact amount of wastewater discharged daily could only be established for the Chilean stations. According to the staff of the station Escudero it amounts to about 6,000 litres. In the station Frei, including the naval base Capuerto, the wastewater amounts to 60,000 litres, of which 4 % come from the airport complex Teniente Marsh with the adjoining hotel (Hostería) (source: http://www.e-seia.cl/portal/antarticos/archivos/ant_61.doc).

The amount of wastewater from the stations depends on the number of people living and working in them. From the given water use of the individual stations, the quantity of waste water can therefore be estimated and compared (Tab. 4.3.-1).

Station	Water use in litre / person / day (summer + winter)	Number of station members summer / winter
Artigas	150	19 / 8
Bellingshausen	85	35 / 11
Escudero	200 ¹⁾	20 / 1
Frei (incl. Capuerto)	130	153 / 95
Great Wall	300	20 / 11
Total		247 / 126

Tab. 4.3.-1: Water use and station populations

1) Station only open for two months in the summer

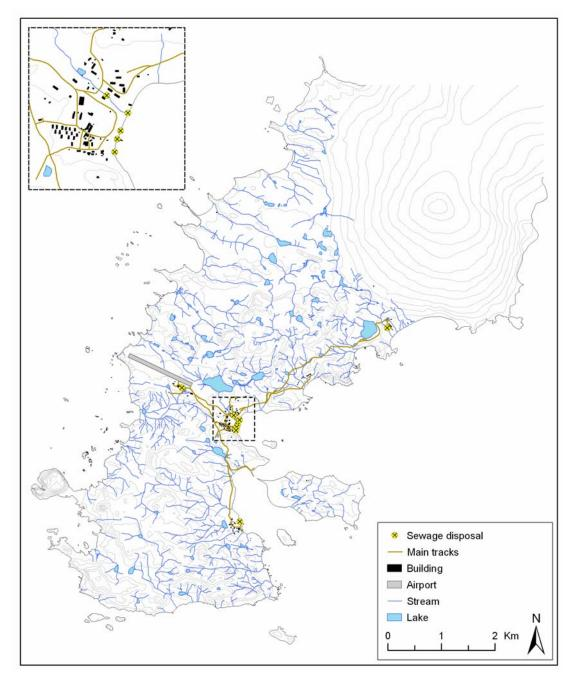


Fig. 4.3.-1: Overview of waste water discharges by research stations, permanent and temporary waters, and water courses of the Fildes Peninsula and Ardley Island

4.3.1.2. Waste water treatment by stations

a) Artigas

In the station Artigas, each of the six residential buildings has a fresh water tank and also a cesspit, which works on the sedimentation principle. The accumulated waste

water is, in addition, treated chemically once a month. After the solid waste has fallen to the bottom of the tank, the rest of the cleaned water (which is odourless according to the station staff) is discharged into the neighbouring Schiffsbach, which flows into the sea after a short distance. Every two years the remaining sewage sludge is taken to Uruguay by ship.

Noteworthy at this station are the signs posted everywhere asking people to save water.

b) Bellingshausen

The station Bellingshausen is the only one where the drinking water is not chlorinated or heat-treated. In addition to their fresh water tank, all the residential buildings also have a waste water tank, which is regularly pumped empty and discharged directly into the adjoining brook. Waste water treatment is not carried out here. The water resulting from compressing and drying of kitchen waste is also discharged directly into the brook.

c) Escudero

The Chilean scientific station Escudero has a water and wastewater system that is independent of Frei station. The station's waste water is cleaned in a heated compact system that uses an activated filter bed. The treatment is based on three steps, carried out in physically separated areas: 1) primary sedimentation, 2) an aerated biofilter based on bacterial activity and 3) final purification through secondary sedimentation. The waste water is discharged into Maxwell Bay below sea level.

d) Frei

The wastewater of the station Frei has so far been purified by the precipitation principle, without any further treatment apart from adding an unspecified fat decomposing substance. The solids accumulated in the water purification process are transported to Chile by air and disposed of appropriately there. The purified water is discharged into Maxwell Bay below sea level. As a consequence of the large number of residents in the station and the resulting large amount of waste water discharged, obvious traces of waste water can often be seen at the location of the discharge, because the discharge reduces the surface tension of the sea water (Fig. 4.3.-2).



Fig. 4.3.-2: Waste water discharge into the sea near Frei Station, recognisable by a reduction of surface tension (photo: December 2004, Buesser)

In the season of 2005/06 a new building was erected in the grounds of the station, in which in March 2006 a modern biological waste water treatment plant was put into operation (source: <u>http://www.e-seia.cl/portal/antarticos/archivos/ant_61.doc</u>). This plant works with the Tohá system, which incorporates two purification steps. In a first step the waste water enters a heated, aerobic biofilter, consisting of a humus layer, microorganisms and earthworms of the appropriate species, which decompose the organic material. Afterwards the cleaned water is decontaminated by UV radiation in order to destroy still existing bacteria and is then discharged into the sea. All solids resulting from using the new plant are transported to Chile, however, according to the description of the system no sewage sludge in the conventional sense is produced any more.

The Chilean naval base Capuerto, which has been occupied all year-round since 2005/06, is fully connected to the fresh and waste water system of Frei. In contrast the Chilean airport complex Teniente Marsh including the Hotel (Hostería) (which is thoroughly incorporated into the infrastructure of the station Frei) uses a small neighbouring lake for the drinking and domestic water needed. Even though the waste water produced is generally fed into the system of Frei station, the disposal of waste water (which also periodically contains oil) into a nearby stream could be seen regularly at the back of the hotel building (Sec. 4.2.6.1.).

e) Great Wall

In the station Great Wall the waste water produced is purified in a chemical waste water treatment plant and additionally treated with sodium hypochlorite (NaOCl). The sewage sludge is burned in the waste incinerating plant. The discharge of the waste water is carried out below the sewage plant in the beach area in front of the station. The endpiece of the waste water pipe is exposed at low tide (Fig. 4.3.-3). During the period of investigation the water was usually dull-grey and smelled noticeably of washing-up liquid.



Fig. 4.3.-3: Exposed by low tide, Great Wall's waste water discharge pipe (photo: December 2003, Buesser)

4.3.2. Coastal waste accumulation

The high level of waste pollution on the coasts of the Fildes Peninsula and Ardley Island is apparent on the basis of the results of the systematic waste survey. Nearly all beach areas showed a very high density of waste, many beach sections were downright littered with all kinds of marine debris. Marine debris constituted, with 991 sites where waste was found (~37 % of the total of number of waste sites found), the main visible source of anthropogenic materials in the investigation area (Sec. 4.2.2.). Wood was found on over 74 % of the mapped sites and was therefore the most frequently detected form of waste (Fig. 4.3.-4). Finds of natural driftwood, however, were negligibly small with only four stranded trees. On the basis of different characteristics of some of the wooden marine debris it is presumed that they might be historical remains of ships. On the other hand, numerous, recently used boxes, crates and large amounts of timber were found.

Objects of plastic or glass as well as hazardous materials (*e.g.* oil cans, fuel barrels) were very often found and together formed a large part of the total marine debris (Fig. 4.3.-4).

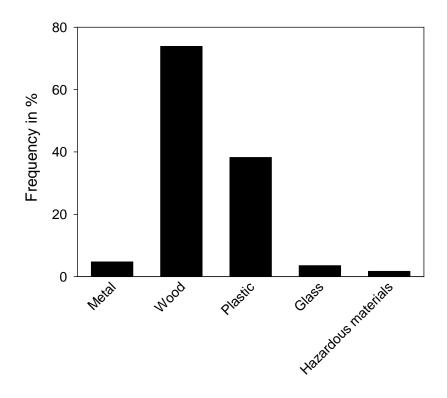


Fig. 4.3.-4: Frequency of different materials amongst the total amount washed up on the beach

Particularly striking were the large number of buoys found (23 items made of plastic, polystyrene foam or metal), different floating objects, fishing-nets and -ropes, plastic cans (volumes up to 25 litres, partly filled with *e.g.* wood glue, solvents, etc.), packaging material and rubber gloves. These finds were most probably marine debris from fishing boats. These results correspond with the data of the annual marine debris survey, which has been conducted according to CCAMLR standards by the staff of the Uruguayan station since the year 2000 (ATCM, 2006e; Sec. 4.2.3.).



Fig. 4.3.-5: Young Elephant Seal with stranded marine debris (Photo: Buesser)

A direct connection between shipping traffic in Maxwell Bay and stranded waste or marine debris (in the form of ship arrivals and marine debris finds at the same time) could not be made during the period of investigation. One observation was reported, however, which points towards such a causal connection. On 2 or 3 February 2002 a large amount of insulating-foam-like plastic material of very similar form and size was washed up on the east coast of Fildes and Maxwell Bay. Its origin remained unknown (pers. comm. J. Pavliček, "Overnational Ecobase Nelson"). In the following year this plastic material was also washed up for the first time on Drake coast and has, since then, turned up on nearly all beach sections.

In January 2006 a young Elephant Seal (*Mirounga leonina*) was found on Drake coast with a deep wound on its throat, caused by a tight plastic loop (Fig. 4.3.-6). It seemed to be a fishing-line, such as the ones used in long-line fishing. The loop was removed immediately and the seal was not seen again on following days. Moreover a hook used in long-line fishing was found in a skua nest in December 2004. Both finds are typical examples of the indirect influence of fishing on sea mammals and birds in the southern polar seas and the South Atlantic.

The amount of marine debris of anthropogenic origin is relatively low in the Antarctic and Sub-Antarctic compared with the rest of the globe. This is because of the relative absence of shipping in the Antarctic and the effective oceanographic barrier of the Antarctic circumpolar current. Nevertheless, the amount of marine debris is continuously on the increase (Walker et al., 1997; Edyvane et al., 2004).



Fig. 4.3.-6: Elephant Seal with a neck wound caused by fishing line (Photo: Buesser)

Therefore a standardised method for monitoring anthropogenic marine debris was developed in the framework of CCAMLR. This method is currently regularly used during monitoring by different national Antarctic programmes (*e.g.* Uruguay, Chile, Great Britain, etc.). Very few investigations exist so far of the amount of marine debris in the area of the Antarctic Peninsula and especially the South Shetland Islands (Torres, 2000; Convey et al., 2002; ATCM, 2006e). Even though a quantitative comparison of the marine debris findings with other coastal regions cannot be made in this study (for methodological reasons) the results clearly show a dense marine debris spread on the coasts of the Fildes Peninsula and Ardley Island.

Since floating or stranded wood is harmless as a rule, it is generally ignored in marine debris studies. In contrast, the world-wide marine drifting of plastic waste holds a very high risk of injury for marine mammals (Fig. 4.3.-6). The high amount of marine debris caused by fishing has been shown many times (Jones, 1995; Torres, 2000; Convey et al., 2002; Otley & Ingham, 2003). Many reports have been published on seals caught in plastic mesh, drifting or washed up packaging material, nets and fishing-lines (*e.g.* in

scientific reports from CCAMLR, Croxall et al., 1990; Arnould & Croxall, 1995; Hucke-Gaete et al., 1997; Derraik, 2002; Hofmeyr et al., 2006). Sea birds are additionally at risk when using plastic material for nest building (*e.g.* Torres & D., 2000) or by picking it up from the surface and swallowing it (*e.g.* Rothstein, 1973; Pettit et al., 1981; van Franeker & Bell, 1988; Slip et al., 1990; Huin & Croxall 1996; Copello & Quintana, 2003; Auman et al., 2004). Moreover, potentially invasive species "aboard" drifting objects can reach distant areas (Barnes, 2002; review in Derraik, 2002). A relevant example of successful colonisation of marine debris and drifting by several species has already been shown for the area of the Antarctic Peninsula (Adelaide Island, 68° S) (Barnes & Fraser, 2003). Colonisation of a strip of plastic was documented for at least 10 different species of the groups Porifera, Annelida, Cnidaria and Mollusca. On the basis of the size of some of the individuals, colonisation could be assumed to have occurred more than a year earlier. It has so far, however, not been possible to prove successful colonisation of marine debris by exotic species.

The increasing implementation of different agreements for the protection of the seas (*e.g.* EP, MARPOL) has led to some detectable improvements. Several studies have shown that the number of plastic packaging cords, which were cut in pieces to reduce the risk of injury or suffocation for seals, has risen considerably (Arnould & Croxall, 1995; Walker et al., 1997). This can significantly reduce the risk of injury or asphyxiation for seals.

In the region of the Fildes Peninsula and Ardley Island, the area-wide removal of marine debris is not advisable due to the often very difficult access to most of the coastal sections. Removal with the help of vehicles would probably cause more damage than leaving the waste on the beach. Salvaging waste by boat is only possible in the area on the east coast of Fildes, as sailing on the Fildes Strait, and especially on the west coast, poses a very high safety risk because of extremely difficult currents and mooring conditions. Alerting station staff to the dangers for seals of getting caught in plastic loops or nets could lead to a possible reduction of this special risk. Staff could collect and make safe dangerous objects that they might encounter on the excursions to the coasts that they make anyway.

4.3.3. Gaseous emissions from station boats and zodiacs

Gaseous emissions by station boats and zodiacs are considerably lower than those from vehicles because of the lower fuel use. Their emissions are therefore considerably lower than those caused by power generation and vehicle use.

On the basis of the investigated frequency of use, the boats of Bellingshausen station produce the highest rate of emissions (Secs. 4.2.17.2. & 4.2.17.3.), followed by those of

Escudero. Lower emissions are to be expected from the stations Artigas, Great Wall and Frei/Capuerto, which only rarely use zodiacs (Tab. 4.3.-2). Additional sources of emissions are the numerous ships heading for Maxwell Bay as well as their zodiacs and boats.

Station	Number of boats and zodiacs(engine power in UK horse power)	remarks
Artigas	2 zodiacs (20 + 40hp)	
Bellingshausen	2 zodiacs (25 hp), 1 landing boat (?)	
Escudero	1 zodiac (40 hp)	125 litres in 2 months (including pump operation)
Frei/Capuerto	2 zodiacs (2 x 55 hp)	< 200 litre in 4 months (including all-terrain vehicle)
Great Wall	2 zodiacs	

Tab. 4.3.-2: Use of station zodiacs and boats in the Fildes Region

4.4. Geology

4.4.1. Palaeontology

4.4.1.1. Recording fossils

During the 2003/04 season, 41 fossil localities were surveyed (Fig. 4.4.-1). A locality's productivity is represented by the size of the circle and the colour of the symbol indicates the estimation of the outcrop quality of the respective site condition. Based on our own findings and those of other groups, six large fossiliferous regions were defined. Fossils were found in four of them in the current study and 199 samples were collected.

Established regions from the literature that yielded no additional discoveries were also represented. The boundaries taken from the ASPA No. 125 management plan clearly do not match the true position of the fossil localities. The reason for this seems to be the lack of a properly defined geodetic datum. In Fig. 4.4.-1 the WGS 84 datum was used, as in all other figures although at the time of the managements plan's designation, the WGS 84 datum did not exist in any form. A redefinition of the boundaries of the ASPA No. 125 is therefore an urgent necessity.

The samples consisting of plant material were by far the most abundant and were transferred to Ms I. Poole of the National Herbarium of the Netherlands (Utrecht University) for paleobotanical analysis. Her detailed results are included as appendix 7a & b (Poole, 2005). Two of the samples contained bird tracks (Fig. 4.4.-2).

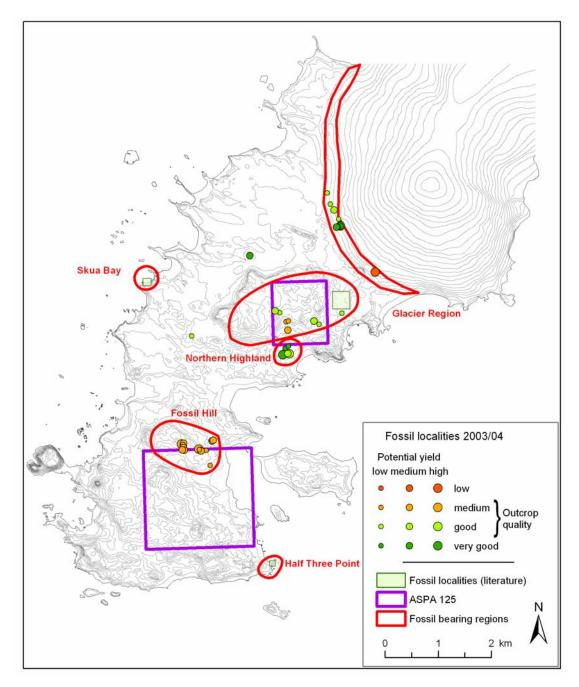


Fig. 4.4.-1: Fossiliferous regions and sites of fossil finds (boundaries of the ASPA No. 125 differing to the actual management plan due to the WGS 84 datum used here)



Fig. 4.4.-2: Impression of a bird footprint (photo: Grunewald)



Fig. 4.4.-3: Carbonised plant remains (scale 10 cm, photo: Grunewald)



Fig. 4.4.-4: Impressions of plant remains (photo: Grunewald)



Fig. 4.4.-5: Silicified wood (photo: Grunewald)

Fossil embedding occurred in different ways. Trace fossils, like the previously mentioned bird tracks, are preserved in fine-grained sediments. In contrast, the fossil preservation of plants and woody tissue is due to the presence of cellulose-based, resistant structural materials. Carbonisation results when, before complete decay, oxygen and water are excluded due to sedimentary layering (Beurlen & Lichter, 1986). Such carbonised wood remains were found at a few locations on the Fildes Peninsula (Fig. 4.4.-3).

When plants and plant fragments become embedded in fine-grained sediments they are protected from rapid decomposition. In this scenario, casts of leaves and branches are so well preserved that many fine details are still recognisable (Fig. 4.4.-4, Beurlen & Lichter, 1986). Furthermore, petrified tree trunks of trees and wood fragments occurred in the study area (Fig. 4.4.-5). In the case of the mineralisation (silification), silicate containing (SiO₂) hydrothermal solutions fill up the empty spaces. Each molecule of the cellulose is replaced by silica, and the wood remains become petrified.

4.4.1.2. Fossiliferous regions

a) Fossil Hill

The Fossil Hill area (Fig. 4.4.-1) is probably the best known fossil exposure of the Fildes Peninsula and the one with the largest number of species represented. The region of Fossil Hill represents uplands in the southern part of the Fildes Peninsula and reaches a height of 130 m (a.s.l.) (eastern part in Fig. 4.4.-6). A total of 16 sites in this area yielded different kinds of fossils. One of the primary localities is A7-01 (Fig. 4.4.-7). Fossil Hill is composed of different layers of tuff deposits (Hunt, 2001). As in the uplands of the Davies Heights, it consists primarily of the remains of former Tertiary flora. These are mainly imprints of silicified wood and plant remains embedded in the layers of the pyroclastic deposits. Carbonised plant remains were also found nearby.

The most important finds are high quality imprints of bird tracks (Fig. 4.4.-2). Such fossils are well known from this area (Covacevich & Lamperein, 1970, 1972; Covacevich & Rich, 1982; Jianjun & Shuonan, 1994). However, they remain rare and have so far only been found here.



Fig. 4.4.-6: Eastern part of Fossil Hill (photo: Grunewald)




Fig. 4.4.-7: Find locality A7-01 (photo: Grunewald)

b) Holzbachtal (Valley Rio Madera of Poole, 2005)

The southeast end of the Davies Heights is defined by a volcanic plug (the solidified lava filling the chimney of a former volcanic centre), Co. Basaltos (101 m above sea level). The Holzbach valley lies about 400 m east of Co. Basaltos and 200 m west of the

Russian station's fuel storage yard, on the road between the Bellingshausen (Russia) and Artigas (Uruguay) stations (Figs. 4.4.-8 & 9).



Fig. 4.4.-8: Find region Holzbach (photo: Grunewald)



Fig. 4.4.-9: Rich find locatity near to the road (photo: Grunewald)

Fossilised wood and plant remains were found in this valley as well as in its northeast extension. These remains were embedded in sediments with a fine-grained matrix. The irregularly embedded fossil flora was found both on the upper and lower surface of rock

fragments. Therefore, it is assumed that the fossil localities resulted from fluvial deposits of fine-grained sediments. Since the finds consisted only of individual parts of fossil plants (twigs, a few leaves), the kinetic energy of the stream depositing the fine-grained sediment is assumed to have been high.

c) Glacier Region (the Glacier or Glacier Rim of Poole, 2005)

The entire region in front of the Collins glacier (Fig. 4.4.-1) represents a potential locality for the discovery of mineralised wood. Specimens were, and continue to be, liberated as a result of glacial melting and are left in the resulting moraine. The largest piece found during the current field work is ~300 mm long. Other groups additionally report specimens of up to 400 mm length (Poole et al., 2001). In the Chilean station Escudero, specimens from this area with a length of over 500 mm are on display (Fig. 4.4.-10).



Fig. 4.4.-10: Pieces of silicified wood in front of Escudero Station (photo: Grunewald)

Despite the mineralisation process, anatomical structures (*e.g.* grain) in the wood are still easily recognisable in some specimens (Fig. 4.4.-11).



Fig.4.4.-11: Internal structures in silicified wood (photo: Grunewald)

In addition, impressions of fossilised plants (branches, rarely leaves) were found in the glacier region at three different sites. Two of these (A7-16, A7-17) are located directly in the glacier range. There numerous plant remains were found embedded in fine-grained sediments in the middle of the sedimentary debris of a moraine deposit (Fig. 4.4.-12). Some of the plant remains also showed characteristics of carbonisation. The third site (A7-27) is an outcrop at the edge of the glacier (Fig. 4.4.-13). Numerous plant specimens also embedded in fine-grained sediments were found there.




Fig. 4.4.-12: View from the edge of the glacier towards the southwest (photo: Grunewald)

d) Davies Heights (Northern Plateau of Poole, 2005)

There are also numerous fossil sites in the eastern part of the Davies Heights (Figs. 4.4.-1 & 4.4.-12). Plant fossils were discovered in a total of nine areas in this region. These finds consisted mainly of wood and leaf imprints as well as several pieces of mineralised wood. Only a few of the samples were more than 100 mm long. The colour of the specimens ranged from light-beige, grey to dark grey.

An additional fossil locality lies between the northeast edge of the Davies Heights and Lago Uruguay (Fig. 4.4.-12). The fossils lie in a pale-white to brownish tuff sediment. They consisted of badly preserved angiosperm, fern and conifer leaves (Hunt, 2001). No fossils were recovered from this site during the fieldwork described here.



Fig. 4.4.-13: Find location at the edge of the glacier (A7-27) (photo: Grunewald)

e) Half Three Point

Half Three Point site lies on the southeast coast of Fildes Peninsula. So far, this area has only been examined by Chinese paleobotanists. It represents the first site on the Fildes Peninsula where fossils from the Cretaceous period have been found (Shen, 1994b, Dutra & Batten, 2000). The layers in which the fossilised plant remains are located have a total depth of approximately four meters and are composed of dark grey tuff of different grain sizes. Between the finely laminated layers are thin seams of coal (Dutra & Batten, 2000).

During the current investigation, this area was surveyed but not thoroughly examined for fossils in order not to disturb the courtship behaviour of the local bird colonies. Shen (1994a) and Dutra & Batten (2000) reported lists of the mega- and micro-fossils that were located here.

f) Skuabucht

The Skuabucht area is located on the west coast of Fildes Peninsula. According to Dutra & Batten (2000) the outcrops of Skuabucht represent the best geological sequences from the Upper Cretaceous of the Fildes Peninsula. This locality was identified during various expeditions of the Brazilian Antarctic program PROANTAR (Fensterseifer et al., 1988). The base of the tuff layers in which the plant fossils lie is located about 20 m above sea level. Remains of ferns are almost the only megafossils present. They display a special kind of fossil preservation in which the fern fronds are completely replaced by

amorphous, green chlorite. Thus, the external morphology of the leaves is reproduced to the finest detail (Dutra & Batten, 2000).

This site was not found during the fieldwork of the current investigation. The types and characteristics of plant fossils that occur were described by Dutra & Batten (2000).

<u>4.4.1.3. Palaeobotanical interpretation and its scientific importance (from Poole, 2005 – see appendix 7a & b)</u>

Fossil Hill represented the most yielding fossiliferous area with nearly 90 specimens collected from 16 sublocalities. This is not surprising considering that Fossil Hill is probably one of the most fossiliferous localities on King George Island. The material is composed of propagules, leaves, leafy shoots, coalified axes and silicified wood with taxa affiliated to conifers, dicotyledonous angiosperms, ferns, possible Equisetum, and bryophytes. Representatives of these taxa have already been recorded by previous workers in this area but this study provides further evidence for the fossiliferous nature of this locality. The potential of finding well preserved plant material from this locality is very high. This locality should be considered to be of high scientific interest.

The Holzbachtal (Valley Rio Madera), not known for its organically preserved material, yielded the best preserved leaf material with anacardiaceous/proteaceous and sapindaceous affinities. Other coniferous and fern leaf material along with some propagules were also recorded. Wood was absent. The findings of this 2003/4 field season highlights show the importance of continued collecting at localities where previous expeditions have not found interesting material. The potential of finding well-preserved plant material at this locality is relatively high and this site should be considered to be of (moderate to) high scientific value.

No leaf material was found in the Glacier Region but podocarpaceous wood and bark, from unknown taxa, were found. This is an important locality for fossil wood material with the potential of finding well-preserved material is very high. Glacier Region should be considered to be of high scientific interest.

At the Davies Heights there is a relatively high potential of finding good quality angiosperm and conifer wood material amongst the poorly preserved material. One eucryphiaceous piece of angiosperm has been recorded. Leaf material was limited and only leafy shoots of coniferous and ?bryophyte origins were recorded. This locality should be considered to be of moderate (to high) scientific interest.

The addition of more material, particularly both from previously relatively unexplored and well-studied localities, testifies to the palaeobotanical richness of Fildes Peninsula and its importance to understanding past biodiversity and ecosystem dynamics of Antarctica. Hunt (2000), in conclusion to his intensive study of the fossils from King George Island, also concluded that the there is a great potential for further palaeobotanical research on King George Island both at existing sites, especially in light of the melting of ice-margins revealing new fossiliferous material, and under studied sites. Along with the much needed geochronological and stratigraphic studies, to determine the precise age and relationships of the various Tertiary palaeofloras, any future rigorous, yet selective, studies of the macro (and micro) fossils on King George Island will greatly enhance our understanding of an environment with no modern analogue today.

4.4.2. Importance of beach ridges on Fildes Peninsula and Ardley Island

This section describes the scientific importance of beach ridges as evidence for why they should be preserved. They are currently threatened because they are attractive sources of construction material.

As in other parts of the world, fossil beach ridges in the Antarctic are of great importance for the study of the regional and global paleoclimate (Berkman et al., 1998). As evidence of the complicated interrelation between isostatic uplift and eustatic sea level fluctuations, the ridges are important clues for the reconstruction of the Quaternary ice-age of the Antarctic Peninsula and its surroundings. Full clarification in this region remains to be achieved (Bluemel, 1999). Recent tectonic plate activity adds a further, more interesting, influence on land uplift in the South Shetland Island region.

Beach ridges on Fildes Peninsula and Ardley Island, particularly in the bays, are often found in well-formed parallel sequences, the youngest nearest the sea, the oldest sometimes several hundred meters in the interior (Fig. 4.4.-14). These sequences, so far, have only been studied with random sampling methods (Barsch et al., 1985; Maeusbacher, 1991). This has already demonstrated their scientific potential that is due to, among other reasons, their clear morphological development and the presence of datable material.

A particularly well developed system of beach ridges is located on Fildes Peninsula in the extended valley of the eastern exit of the Südpassage (Fig. 4.4.-15). Barsch et al., 1985 identified 10 beach ridges whose hypsometric classification covers all designated sand bar systems of Maxwell Bay (Riegel-, Mittel- and Strandsystem as well as recent and subrecent storm tide ridges).



Fig. 4.4.-14: Beach ridge complex on the southwest coast of Ardley Island (photo: Mustafa)

Because of its clear development, the highest and thus oldest ridge is particularly striking. It is long enough to close off the entire valley leaving a passage only a few meters wide through which the Windbach drains the hinterland. This convenient configuration was used repeatedly for hydrologic research (Flügel, 1985, 1990). This was also the origin of what is currently the only absolute dating of the ridge complex. As a starting point, an age of $6,600 \pm 70$ years BP¹⁾ was determined by C¹⁴ dating. These initial results suggest that thorough, systematic examination of the ridge complex in the eastern Südpassage in the future will yield interesting insights into the history of Quaternary land uplift and sea level fluctuations. In addition to this, paleobiological and ecological studies seem feasible because the age of the individual terraces can be clearly differentiated (Emslie & McDaniel, 2002).

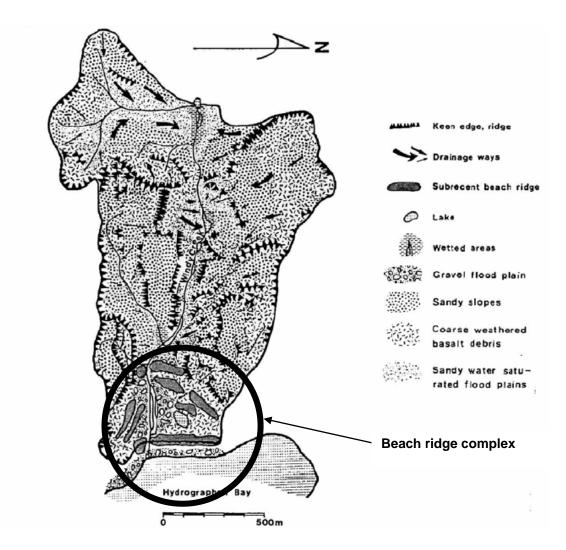


Fig. 4.4.-15: Hydrogeological map of the eastern Südpassage with beach ridge complex at the mouth of the valley (after Flügel, 1990)

The threat to the beach ridges as an object of scientific research is above all due to the suitability of these sites for the extraction of construction material. During surveying before airport construction started in January 2005, samples from the above mentioned ridge complex were taken (Fig. 4.4.-16). After the discussion on 20.01.2005 mentioned in Sec. 4.2.19., further removal of aggregate was decided against.



Fig. 4.4.-16: Test pit for construction material in the beach ridge complex, eastern Südpassage (photo: Buesser)

4.4.3. Lakes

The exact number of lakes recorded for the study area varies slightly (as described in Sec. 2.6.1.). While the KGIS data includes 113 lakes, our survey showed 105. Of those, 41 were perennial with a constant water level, 32 were permanent but had a varying water level, and 32 were temporary lakes.

The value of the fresh water lakes in the area as an asset to be protected derives from the following roles they play:

- Drinking water supply for scientific stations

- Habitat for aquatic species (e.g. Branchynecta gainii)
- Oviposition site and larval habitat for terrestrial species (e.g. Parochlus steinenii)

- Scientific value as sediment archives (Mäusbacher, 1991)



Fig. 4.4.-17: Lake at the beginning of the thaw (photo: Mustafa)

Since no hydrochemical analysis was performed as part of the current project, threats to the lakes can only be determined on the basis of external characteristics. The clearest indication of contamination of lakes is the presence of waste. Particularly affected here are Long Lake and Laguna Hydrografos, as well as two, smaller, unnamed lakes between them, as a result of a former landfill lying close by (Sec. 4.2.1.). This site is also referred to in a report by Tin & Roura (2004), which mentions one lake filled with waste. Lakes can be affected not only by direct proximity to waste storage areas, but also because waste transported by wind tends to accumulate in them. Lakes in particular danger here are those near the stations with large grounds. Kitezh Lake, Laguna Las Estrellas, and Biologensee deserve special mention due to the considerable amount of waste to be found on their banks.

Another serious threat to the lakes takes the form of oil pollution. For example, Biologensee was contaminated by the oil spill in Biologenbucht (Sec. 4.2.6.1.). Traces of oil pollution were also found in the water of Laguna Bayo 150 m west of the airfield hangar, in the lake 70 m southeast of the airfield buildings, and in Laguna Tern not far from the Chinese tanks. A small amount, at least, of fuel wound up in Kitezh Lake from the barrels described in Sec. 4.2.6.1. The extent of the danger of oil contamination of the lakes is illustrated by an incident involving an unnoticed leakage from oil lines of the

Bellingshausen station during the winter of 2005 (Sec. 4.2.6.2.). An estimated 1,000 litres of diesel contaminated the soil even at a distance of only ~20 m from the lake supplying drinking water to Bellingshausen and Frei stations. The risk of contamination of the lake was due to the close proximity and the small difference in elevation between the contaminating site and the lake.

The contamination of lakes due to waste water was proven only in one case. Waste water from the airport hotel was released into the same stream responsible for the oil pollution of Biologenbucht and thus Biologensee (Sec. 4.3.1.2.).

Several lakes (Tab. 4.4.-1.) are used as a source of fresh water for the operation of stations (*e.g.* Figs. 4.4.-18 & 19). Little is known about the effects of extracting water from these lakes, just as little is known about the practice of the Great Wall station of introducing hot water to melt the winter sea-ice.

Station	ion Source of drinking water	
Artigas	Lago Uruguay	
Bellingshausen	Drinking water Lake (fed from Kitezh Lake)	
Escudero	Laguna Las Estrellas	
Frei	Drinking water Lake (fed from Kitezh Lake)	
Frei (airport)	Unnamed lake 70m south east of the airport buildings	
Great Wall	Petrel Lake	

Tab. 4.4.-1: Lakes used as sources of drinking water for the stations

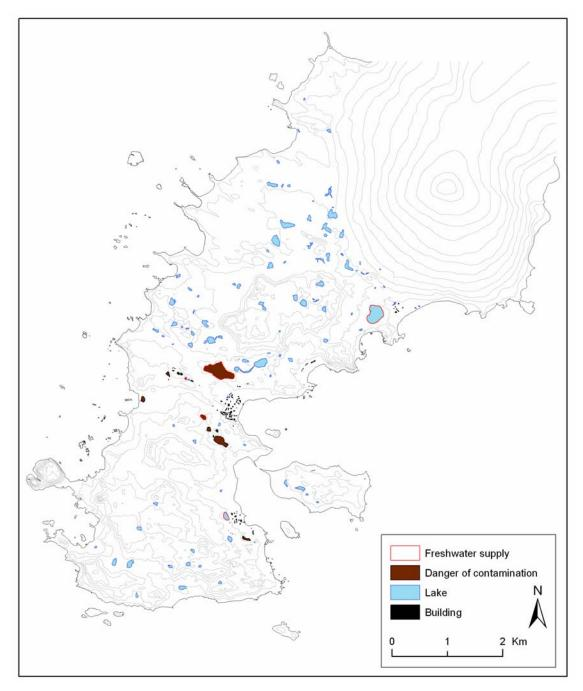


Fig. 4.4.-18: Lakes, their use as sources of drinking water, and the potential threat



Fig. 4.4.-19: Drinking water extraction from Lago Uruguay (photo: Mustafa)

4.5. Flora and fauna

4.5.1. Penguins (Pygoscelis spp.)

Three breeding penguin species occur in the study area: the Chinstrap Penguin (*Pygoscelis antarctica*), the Adélie Penguin (*P. adeliae*) and the Gentoo Penguin (*P. papua*). Visitors and vagrant bird species including the Macaroni Penguin (*Eudyptes chrysolophus*), the King Penguin (*Aptenodytes patagonicus*) and the Emperor Penguin (*Aptenodytes forsteri*) have also been detected (Sec. 4.5.9.).



Fig. 4.5.-1: Chinstrap, Gentoo and Adélie Penguins are breeding birds in the study area (photos: Peter)

The centre of the penguin breeding grounds within the investigation area lies on Ardley Island. The number of breeding pairs (Fig. 4.5.-2) and reproductive success (Tab. 4.5.-1) were determined during the investigation period, partly in collaboration with Chilean and Russian colleagues. Since the corresponding data from previous years are also available, long-term trends can be discussed.

The Chinstrap Penguin population had reached its highest numbers on Ardley Island at the end of the 1970s with over 200 breeding pairs (BP). Their numbers decreased following the construction of the neighbouring airfield, with a rise in the number of visitors and an increase in scientific activities, which not only caused disturbance but also the annual removal of several adults from the colony (Peter et al., 1988a, 1989). These direct human causes are superimposed on (supra-)regional warming effects, which are probably also responsible for losses in neighbouring breeding populations. The number fell to 9 BP in 2005/06, the lowest point since data collection began.

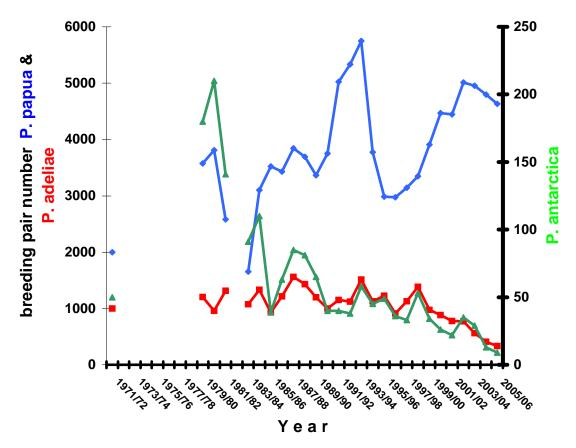


Fig. 4.5.-2: Numbers of breeding pairs of Chinstrap, Gentoo and Adélie Penguins on Ardley Island over the last 35 years

Gentoo Penguins exhibit strongly fluctuating breeding populations with a generally positive trend. The BP numbers varied between 1,656 (1983/84) and 5,746 (1993/94). Similar population trends were also observed at other locations (Woehler et al., 2001), where apart from a highly variable recruitment rate (*i.e.*, return rate of sexually mature young birds), less faithfulness to local breeding grounds compared to other species of penguin also comes into question as a cause.

The third *Pygoscelis* species, the Adélie Penguin, has shown a decreasing tendency for more than 10 years in a row. In 1993/94, 1,516 BP were counted, while in the last season only 334 BP were present. This decrease reflects the general trend in the Antarctic Peninsula range. The Adélie Penguin can be regarded as an indicator species for the variability of the physical and biological environment (Woehler et al., 2001).

Thus, the populations of numerous colonies in the west coast range of the Antarctic Peninsula have decreased. This trend can be linked to climate change in this region. Two processes must be contrasted, which have on the one side regional and on the other side local effects (Smith et al., 2003). The change in sea ice conditions, *i.e.* the spatial and temporal ice distribution and thickness, give us an explanation for the change in population density on a regional scale. Since the middle of the 20^{th} century, the average winter temperature of the western range of the Antarctic Peninsula has increased by nearly 6°C, resulting in a reduction of ice coverage. The sea ice is the winter habitat of the Adélie Penguin, but the rise in temperature has an impact on the seasonal pattern of krill development and thus also on the availability of the main food source of the Adélie Penguin (Smith et al., 2003).

Figs. 4.5.-3 and 4.5.-4 show the distribution of the colonies of the three *Pygoscelis* species on Ardley Island, supplemented by data for the northeast part of the investigation area for 1985/86, which are based on aerial photographs.

Surprisingly, changes in the number of breeding pairs do not seem to correlate directly with the spatial expansion of nesting groups. The growth of the colonies when compared to years with small numbers of Gentoo Penguin breeding pairs (1989/90) and years with high numbers (1993/94) varied only slightly (Fig. 4.5.-4.). For example the total number of penguins decreased from 1993/94 to 2004/05 by 30 %, while the territorial expansion of the colonies increased by 15 %. Even considering the possible experimental bias due to the application of different mapping techniques (GPS, remote sensing, and hand mapping), these results contradict expectations.

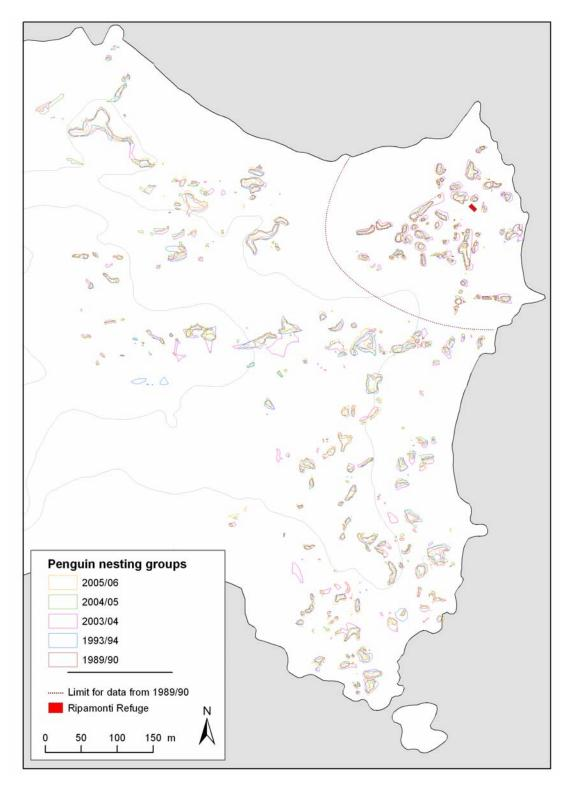


Fig. 4.5.-3: Changes in the spatial extent of penguin colonies on Ardley Island

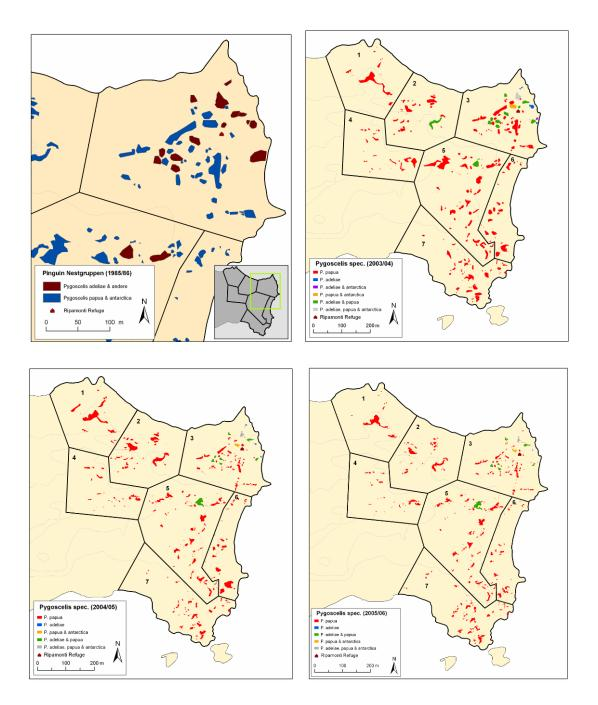


Fig. 4.5.-4 a-d: Distribution of *Pygoscelis* penguin species on Ardley Island in 1985/86 and during the study period 2003/04 - 2005/06 (GPS measurements). The 1985/86 data are based on geometric data from the 2003/04 survey; on the basis of aerial photographs and surveys on the ground groups of nests are marked in brown only where Adélie Penguins bred.

There are large variations in the breeding success (measured as the ratio of young birds at the end of the crèche stage to the number of breeding pairs) of the penguins on Ardley Island (Tab. 4.5.-1). The lowest breeding success was that of the Chinstrap

Penguin. There was complete brood loss following the heavy snow of the winter and late spring of 2003/04. In the 1980s it was established that breeding success was lower on Ardley Island than in colonies on the Drake side of the Fildes Peninsula (Peter et al., 1988a). It can only be guessed whether, in addition to a higher probability of disturbance, there are effects from competition with other penguin species or differences in the availability of food within Maxwell Bay (when compared with the open Drake Passage).

Season	P. antarctica	P. adeliae	Р. рариа
1994/95	0,76	1,15	1,45
1995/96	1,12	1,16	1,44
1996/97	0,92	1,05	1,24
1997/98	0,91	1,28	1,36
1998/99	0,60	1,17	1,35
1999/00	0,91	1,04	-
2000/01	1,15	1,46	1,35
2001/02	1,36	1,20	1,19
2002/03	0,97	1,04	1,32
2003/04	0,00	1,24	1,26
2004/05	1,54	1,25	1,34
2005/06	0,56	0,94	1,43

Tab. 4.5.-1: Overview of penguin breeding success on Ardley Island

Further colonies of Chinstrap Penguins were mapped in the research area outside Ardley Island. These live on the Drake side of the peninsula or on small offshore islands. It was estimated that there were a total of at least 200 breeding pairs in these colonies, some of which are inaccessible (Fig. 4.5.-5).

Although the total number of breeding Chinstrap Penguins has hardly altered compared with the 1980s, the size of individual colonies has changed. The number of breeding pairs on Exotic Point has decreased every year and finally, in the 2005/06 season, no breeding penguins at all were found.

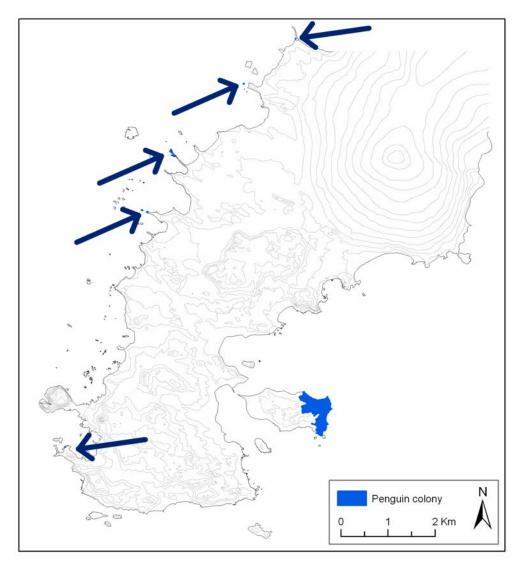


Fig. 4.5.-5: Location of penguin colonies (*Pygoscelis papua*, *P. adeliae* and *P. antarctica*) on Ardley Island and on the Drake Coast of Fildes Peninsula (exclusively *P. antarctica*, indicated by arrows)

Chinstrap Penguins are much more numerous outside the study area, on the islands off Nelson Island on the Drake side. Thus there were estimated to be more than 35,000 BP on the islands between Fildes Strait and Withen Island (including this island), that is to say southwest of the research area (Peter et al., 1988a).

4.5.2. Southern Giant Petrel (*Macronectes giganteus*)

The total population of the Southern Giant Petrel, which has a circumpolar distribution, (Fig. 4.5.-6) has fallen to around 30,000 BP in the last 25 years. This species, which is currently categorised as "near threatened" under IUCN criteria and considered to be especially sensitive to human disturbance, was accorded particular attention in the research presented here (Sec. 5.1. and Pfeiffer, 2005).



Fig. 4.5.-6: Southern Giant Petrels (Macronectes giganteus) on the nest (photo: Peter)

The numbers of breeding pairs in the three years under research have been tabulated (Fig. 4.5.-7). As a comparison, the numbers of breeding pairs from the 1984/85 season (Peter et al., 1989), are given. This was immediately before the construction of the Chinese and Uruguayan stations, and the increase in intensity of air traffic.

Between 2003/04 and 2005/06 the number of breeding pairs rose from 297 through 327 to 342. One must take into account here that as a rule these data could only be obtained in December, which is up to two months after laying. Thus, at this time the first nests had been abandoned. We tried to assess the status of the nest (occupied or old) by looking at the condition of the nest and eggshell remains found there.

The BP number is nearly identical to that in the 1980s (339 in the 1984/85 season), after the numbers dropped by up to 50 % in the 1990s (Chupin, 1997).

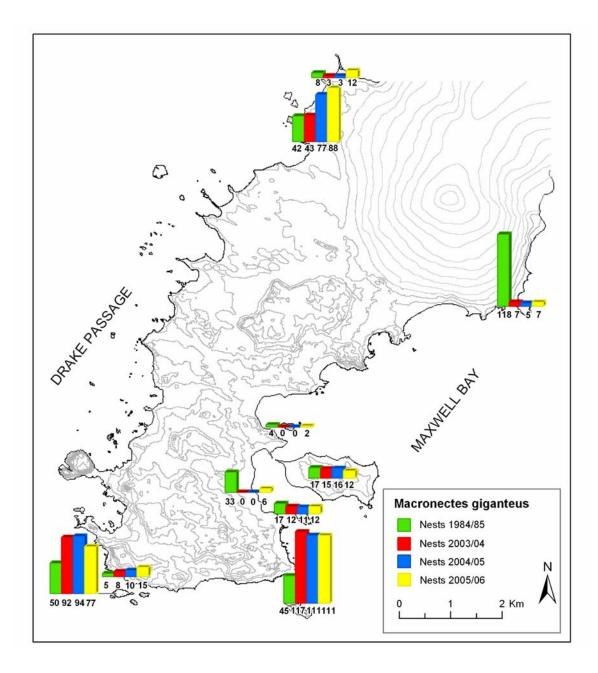


Fig. 4.5.-7: Number of breeding pairs (occupied nests) of Southern Giant Petrels in 1984/85 as well as 2003/04, 2004/05 and 2005/06

Southern Giant Petrel breeding places has been displaced from Nebles Point in the far east of the study area and the surroundings of the Chinese station to the Dart Island and Two Summit Island areas. At Nebles Point there are now, at most, 7 BP instead of 118 and at the surroundings of the Chinese station now a maximum of 6 BP instead of 33. The Dart Island numbers, in contrast, have grown to a maximum of 94 BP instead of 50

and Two Summit numbers to a maximum of 117 instead of 45 (Fig. 4.5.-7). This displacement can also be detected because of ringing returns from old birds ringed in the 1980s on Nebles Point. The causes for the almost total disappearance of breeding pairs from the Great Wall colony (partly located within the grounds of the present station) can be found in the intensive helicopter and visitor traffic, in particular that during the construction of the station. The decline at Nebles Point is contemporary with the stationing of a helicopter at the neighbouring Artigas station at the end of the 1980s. The abandoned breeding sites at Nebles Point are today only partly suitable for use as many nest hollows have become overgrown with *Deschampsia antarctica* and as a result the stones needed for nest-building can no longer be reached.

However, the number of breeding pairs is only **one** single criterion that can be taken into consideration as a measure of human influence. Breeding success is also decisive (in this case, the number of fledglings in February in relation to the number of nests present at the start of the season – *cf.* Tab. 4.5.-2). This can be evaluated not only in connection with visitor activity and air traffic (Secs. 4.6. & 4.2.16.). It also depends on natural factors such as predatory pressure from skuas – which may be increased by human disturbance and by birds leaving the nest temporarily – and the total supply of food during the breeding period. We did not carry out our own investigations into this last point. Long-line fishing is also seen as a significant cause for increased mortality in Southern Giant Petrels (Nel et al., 2002).

Region	Zone	2004	2005	2006
Bay 1	Ν	1	3	3
Bay 2/3 (Priroda)	Ν	37	19	15
Nebles Point	Е	0	1	1
Diomedea Island	Е	0	0	2
Ardley Island	Е	3	2	9
Geologists Island	Е	0	2	10
Great Wall	Е	0	0	0
Two Summit Island	SE	46	60	86
Dart Island	S	17	5	23
Fildes Strait	S	6	7	11

Tab. 4.5.-2: Number of juvenile Southern Giant Petrel in the nest, February 2004-06 in the Fildes Region (Zones defined in Fig. 4.5.-7)

Breeding success in the four years of this investigation in several zones of the region (Fig. 4.5.-8) has shown lower success in the most recent three years than in the investigated area during the 1980s. What is striking is the high degree of variability, not only between the different years of research, but also between the different zones. Special events such as extremely low-flying aircraft outside the normal flight path to the airport, which cause birds to take flight (Fig. 4.5.-9), and low-flying helicopters, appear to play a significant role, although no general tendencies can be discerned over the investigation period.

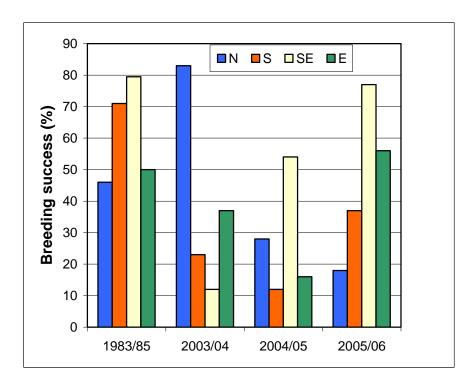


Fig. 4.5.-8: Breeding success of Southern Giant Petrel in the years 2003/04, 2004/05 and 2005/06, drawn from the numbers of young in the nest in February each year, compared to data from the 1980s. The zones N, S, SE and E relate to the data in Tab. 4.5.-2.




Fig. 4.5.-9: Sudden fly-off provoked in Southern Giant Petrels by low altitude overflights by Hercules in the Fildes Strait area (photo: Peter)

4.5.3. Cape Petrel (Daption capense)



Fig. 4.5.-10: Cape Petrel (*Daption capense*) on the nest (photo: Peter)

The Cape Petrel (Fig. 4.5.-10) has circumpolar distribution and is one of the species that commonly breeds on King George Island. The breeding sites of this cliff breeder are not

always visible, so that variations in numbers of breeding pairs and absences of individual breeding sites in specific years could be a result of methodology.

The total number of breeding pairs is estimated to be at least 500 and in the three seasons we counted 323 (2003), 437 (2004) and 449 (2006) (Fig. 4.5.-11a-c). The colonies on the distant islands of the Drake side of Fildes Peninsula were not taken into consideration. As the breeding sites on the northern, western and south-western sides of Flat Top, the largest breeding site in the research area, are only partly visible and can thus only be accurately counted to a limited extent, the numbers of breeding pairs there have also been underestimated. The same situation obtains on Heidelberg Island.

If one examines the records of the last 25 years, the number of breeding pairs appears to have risen from a maximum of 300 in the 1980s (Peter et al., 1989) to 1,500 in the 1990s (Soave et al., 2000) before falling again to at least 500. There can be many causes, although direct anthropogenic disturbances are unlikely to be a factor given the location of the breeding sites.

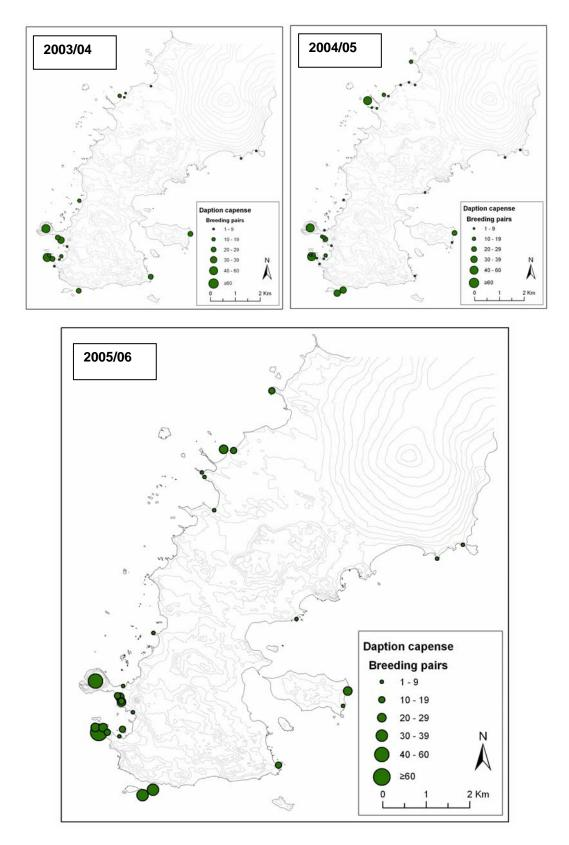


Fig. 4.5.-11a-c: Breeding colonies of Cape Petrels in the years (a) 2003/04, (b) 2004/05 and (c) 2005/06

4.5.4. Storm Petrels (Oceanites oceanicus and Fregetta tropica)

By means of systematic mapping of storm petrel breeding sites, using their night-time calling activity to identify them, a total of 235 current breeding sites of the Wilson's Storm Petrel (*Oceanites oceanicus*) and of the Black-bellied Storm Petrels (*Fregetta tropica*) were recorded. The areas recorded are to some extent very variable in size and are distributed over the whole area of the Fildes Peninsula and Ardley Island, with the exception of a few structurally poor sections with few suitable burrows (Fig. 4.5.-12).

Depending on area size and number of breeding pairs, the breeding sites were either manually mapped as polygons or recorded by GPS as a point. There are thus 151 larger areas, against 84 areas measured as points, with fewer than 10 breeding pairs, according to estimates.

Breeding activity by both storm petrels species was noted in the majority of the mapped breeding sites (40%), while in 36% of the areas only *F. tropica* was recorded and in 24% only *O. oceanicus*, although this last species is clearly more abundant (Tab. 4.5.-3). One possible explanation for this, based on our own experience, is that the calls of *F. tropica* can be heard more clearly and from a greater distance, so that this species is over-represented in the records.

For this reason the maps produced cannot be directly interpreted for each species. Because both storm petrel species in the area breed sympatrically and have very similar requirements for their breeding habitats, breeding activity of one species can indicate the presence of both species. The expected greater abundance of *O. oceanicus* in the region was demonstrated as more areas with high numbers of breeding pairs were clearly recorded (Tab. 4.5.-3).

Estimated number of breeding pairs in the regions studied	O. oceanicus	F. tropica
0	57	84
<10	119	117
10 - 100	54	34
> 100	6	0
Estimated breeding population of the Fildes Region	3500 - 5000	500 - 1000

Tab. 4.5.-3: Number of breeding areas of Wilson's Storm Petrel (*O. oceanicus*) and Blackbellied Storm Petrel (*F. tropica*) categorised by estimated number of breeding pairs

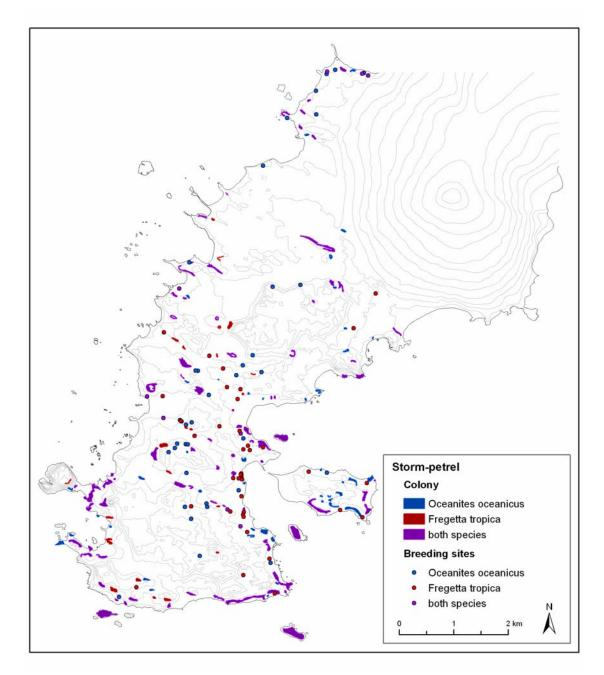


Fig. 4.5.-12: Distribution of Wilson's Storm Petrel (*Oceanites oceanicus*) and Black-bellied Storm Petrel (*Fregetta tropica*) breeding areas in the Fildes Region

Evidence of breeding activity obtained during the daytime, to supplement the night-time survey, showed that the chosen method of acoustic localisation allows a relatively high level of precision. Barely 8 % of the registered sectors were covered during the day. These were always very small areas or areas used only by single breeding pairs. Thus it cannot be ruled out that some of the smaller breeding sites were not recorded at all if no

calling activity was noticed, for whatever reason, while mapping was being carried out, or if other signs of use as a breeding site were lacking.

There have been several studies of storm petrels in the region in the past (Bannasch & Odening, 1981; Roby et al., 1986; Peter et al., 1988a; Lange & Naumann, 1989; Nadler & Mix, 1989; Soave et al., 2000; Calvar & Fontana, 2001). Most of them were of very limited extent and they did not all use the same methods. It is thus probable that they always noticeably underestimated the numbers of breeding pairs of both species. This report presents the first comprehensive record, covering the whole area, of these species on the Fildes Peninsula and Ardley Island, with estimates of the breeding populations.

4.5.5. Snowy Sheathbill (Chionis alba)



Fig. 4.5.-13: Snowy Sheathbill (Chionis alba, photo: Peter)

Sheathbills (Fig. 4.5.-13) breed regularly in the maritime Antarctic region. They prefer to breed in coastal areas at the edge of penguin colonies or, more rarely, near other colony breeders. During the breeding period they feed on the eggs and dead chicks of penguins in particular, as well as washed up marine invertebrates and seaweed. Carrion is also an important part of their diet and they eat seal placentas at the start of the season. In winter they normally leave the area and overwinter in the Falkland Islands and on the coasts of South America. Antarctic stations provide sheathbills with food in winter too (Secs. 4.2.4. & 5.2.), so that the number of birds that stay in the area is increasing, also encouraged by the more frequent mild winters. In April/May and September/October large numbers of birds migrate through the region, up to a

maximum of 129 individuals counted on the same day (Peter et al., 1988b, 1989). In contrast, the number is much lower in summer. In the last three years there were seldom more than 10 adult birds that stayed in the area under research.

The breeding sites of the sheathbill in the Fildes Region are limited to the south-western point (Exotic Point and southeast of it, Fig. 4.5.-14). There was only one breeding pair in the years 2003/04 and three in 2004/05. No brood could be found in this area in 2005/06. This is probably linked to the disappearance of the neighbouring Chinstrap Penguin colony. Regular appearances in the area of the bays 11/12 (Sec. 3.4.2.) and especially on the inaccessible islands outside the research area leads to the supposition that there are more broods in this area. As the nests are made in crevices in cliffs or between rocks, it is not possible to obtain evidence of a breeding site from any great distance.

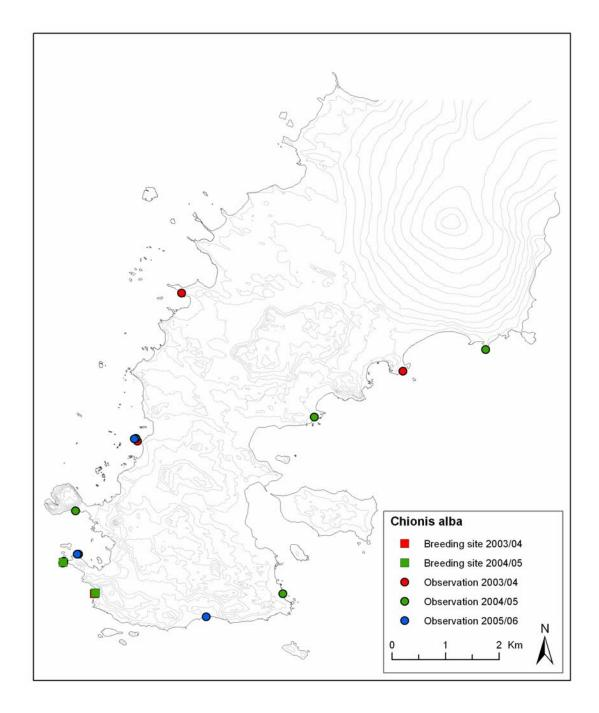


Fig. 4.5.-14: Sightings and known breeding places of Chionis alba in the summers 2003/4 to 2005/06

It is noteworthy that sheathbills have failed as breeding birds in the penguin colonies on Ardley Island. These colonies are particularly frequented by skuas, which drive out the Sheathbill as they compete for food.

4.5.6. Skuas (*Catharacta spp.*)



Fig. 4.5.-15a & b: (a) Brown Skua (*Catharacta a. lonnbergi*) and (b) South Polar Skua (*Catharacta maccormicki*, photos: Peter)

In the 2003/04 season 31 pairs of Brown Skuas (Catharacta antarctica lonnbergi), 132 pairs of South Polar Skuas (Catharacta maccormicki), and nine hybrid pairs (C. a. lonnbergi x C. maccormicki) were mapped in the Fildes Region (Fig. 4.5.-15a & b). There was a definite reduction in the numbers of breeding pairs from previous years, especially in the Brown Skuas and the hybrid pairs (Fig. 4.5.-16 & 17a - d). One cause was the extremely long duration of snow in the season 2003/2004, until January 2004, which prevented a large number of pairs on Fildes Peninsula from breeding. In the following two years the number of breeding pairs of skuas, with a total of around 350 BP, reached its highest level during the last 25 years (cf. also Peter et al., 1990). This rising trend is due, in particular, to the increase in numbers of South Polar Skuas; in 2005/06 there were 232 breeding pairs (pers. comm. M. Ritz) in the region. In this context it can be expected that changes in ice cover and the temperature of the sea surface, caused by rapid climate change, as well as changes in the marine food chain, will have consequences not only for breeding success (Hahn et al., 2007), but also on the numbers of breeding pairs in the future. Brown Skuas obtain food overwhelmingly from terrestrial sources, especially birds and dead seals. Because of the high density of stations on Fildes Peninsula, anthropogenic sources of food also play a role (Secs. 4.2.4. & 5.2.; Peter et al., 1988c; Peter 1995). This brings with it not only the danger of introducing diseases such as avian cholera, but also the possibility that nestling development will be adversely affected by food that is not typical for skuas (Peter et al., 2002 a, b).

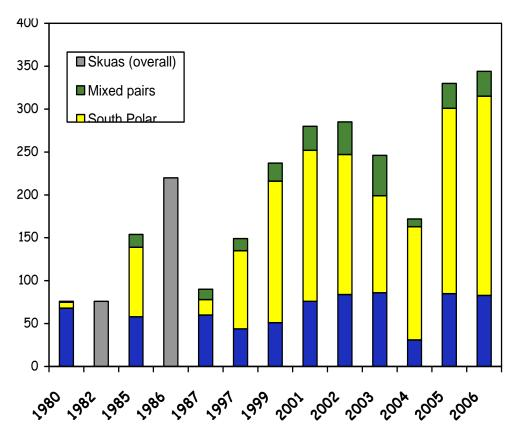


Fig. 4.5.-16: Numbers of skua breeding pairs on the Fildes Peninsula and Ardley Island in the years 1980/81 to 2005/06

In the 2005/06 season the total breeding success rate of both skua species (Brown Skua: 0.51 juv/BP; South Polar Skua: 0.71 juv/BP) was compared with that of breeding pairs near the stations and in areas that are frequently visited. These success rates did not vary significantly, although it must be noted that the samples of skuas near stations and of frequently-visited skua nests are small (pers. comm. M. Ritz).

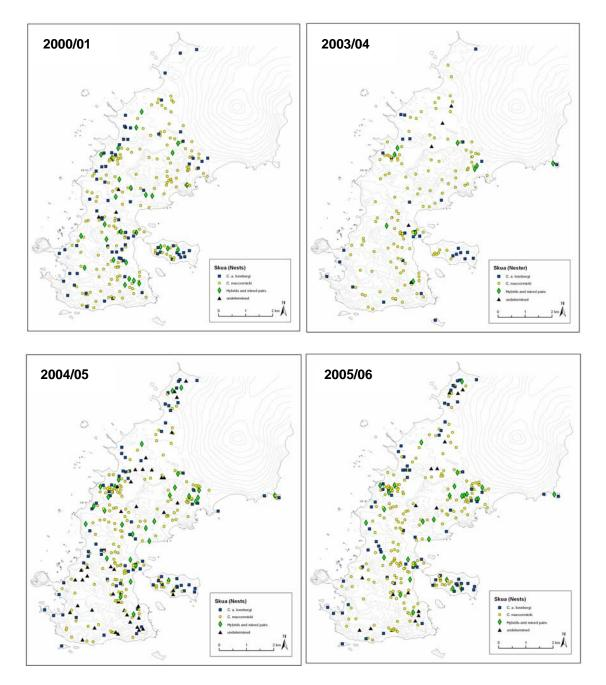


Fig. 4.5.-17a-d: Distribution of skua nests in the Fildes Region in the four years of the study



4.5.7. Kelp Gull (Larus dominicanus)

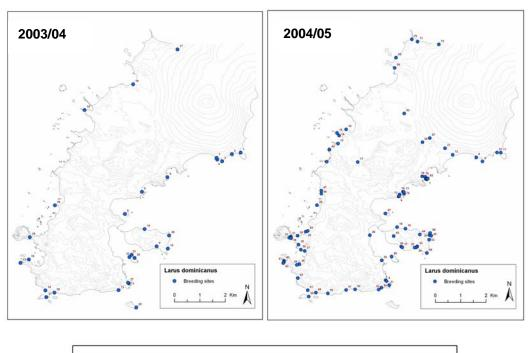
Fig. 4.5.-18: Kelp Gull (*Larus dominicanus*, photo: Peter)

Kelp Gulls are distributed on all continents in the southern hemisphere (Fig. 4.5.-18). In the Antarctic they breed in the Antarctic Peninsula region and on the maritime Antarctic and Sub-Antarctic islands. They prefer to nest in coastal areas.

Attempts to map this relatively early breeding species were considerably hampered in the 2003/04 season as large amounts of snow in December made parts of the coast inaccessible, so that it was impossible to count birds (Fig. 4.5.-19a-c). Records for the 2003/04 season are thus incomplete. A total of 142 occupied nests or pairs were counted in 2004/05. The total population in this season was just over 150 BP, while in the following summer 2005/06 it was lower, at 120 pairs or nests counted. The population of this species can be considered to be stable compared to previous years.

In the 1980s, biologists working at the Bellingshausen station put the number of breeding pairs on Fildes Peninsula and Ardley Island in 1984/85 at between a minimum of 62 and a maximum of 180 (Peter et al.,1988a). For the second half of the 1990s the only data for breeding pairs on Fildes Peninsula are 136 for 1995/96 (Soave et al., 2000) and 146 in 1998/99 and 153 in 1999/2000 (Welcker, 2000).

It is noteworthy that inland breeding sites have only been found in the last 10 years, whereas in the 1980s the birds chose almost exclusively areas near the coast for breeding.



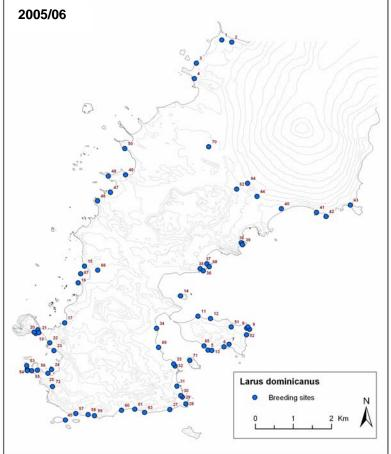


Fig. 4.5.-19a-c: Colonies and single nests of Kelp Gull in the summers 2003/04, 2004/05 and 2005/06

4.5.8. Antarctic Tern (Sterna vittata)



Fig. 4.5.-20: Antarctic Tern (Sterna vittata, photo: Peter)

The Antarctic Tern, which is present in the area (Fig. 4.5.-20) breeds from October to March. Depending on the duration of snow and on breeding success during the season, different breeding sites are used in the course of the summer. Even though not all breeding sites could be mapped, because some were inaccessible, this trend towards changing breeding site is shown, for example, using a comparison of data from the 2003/04 and the 2004/05 seasons (Fig. 4.5.-21a-d). The total breeding population in the region in the 2003/04 season was lower than 100 pairs, whereas in the 2000/01 season it was more than 200 BP (Fig. 4.5.-21a-d). In contrast to the summer of 2003/04, when there was a lot of snow, the number of breeding pairs on Fildes Peninsula and Ardley Island rose to around 700 BP in the summer of 2004/05 and stood at around 400 - 450 BP in the summer of 2005/06 (Fig. 4.5.-21a-d).

During the last 26 years, the highest numbers for Fildes Peninsula (including Nebles Point) and Ardley Island were close to 900 BP in the summer of 1984/85 (Peter et al., 1988a; Kaiser et al., 1988a), while in 1986/87, comparable to 2003/04, only 170 BP were counted (Mönke & Bick, 1988).

Comparisons of breeding site distributions in the research area over the years makes noticeable that the colony at the eastern side of Nebles Point, which contained about 300 BP in a most restricted area in 1984/85, no longer exists (Kaiser 1995). This is also the case, to some degree, with the colony on Horatio Stump, which is not occupied every year.

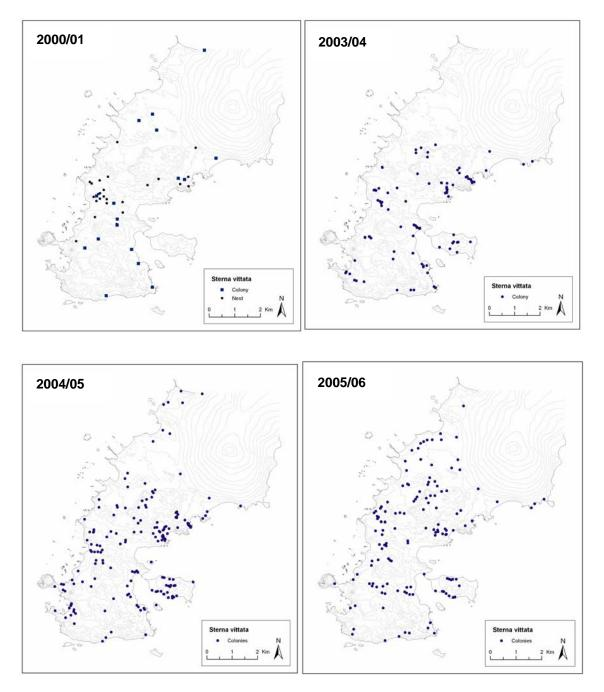


Fig. 4.5.-21 a-d: Breeding localities of Antarctic Tern in the summers 2000/01 - 2005/06

The colonies to the north of the runway turned out to be stable. In this area, breeding places near the lakes and temporary waterways in particular were used. It cannot be established to what extent these areas are still influenced today by air traffic and also by visitor activity, as could be demonstrated in the 1980s with the help of detailed investigations into breeding success (Peter et al., 1989). Anthropogenic disturbance,

which leads to temporary abandonment of nests or even in some cases of the colony, makes it much more probable that eggs or chicks can be caught by skuas or Kelp Gulls. In order to minimise the effects of disturbance on this very sensitive species, we did not carry out a new detailed study of breeding success.



4.5.9. Potential breeding birds, visitors and transients

Fig. 4.5.-22: Blue-eyed Shag (*Phalachrocorax atriceps*), a bird that rarely breeds in the study area (photo: Peter)

The Blue-eyed Shag (*Phalacrocorax atriceps*, Fig. 4.5.-22), a potential breeding bird on the small offshore islands, was regularly observed in the region as a non-breeder with up to 14 individuals in one place (Figs. 4.5.-29 to 31). It was not possible to provide evidence of breeding activity as the islands could not be reached during the investigation period. There is evidence of breeding activity for this species in the Maxwell Bay area, amongst others for Potter Peninsula, Barton Peninsula and Duthoit Point. For the Fildes Region there were only nest finds in two years (1979/80, 1986/87) on Ardley Island or on an island offshore (Bannasch & Odening, 1981; Mönke & Bick, 1988). In addition, Peter et al. (1988a) said that they suspected breeding activity on an island on the Drake side of Fildes Peninsula in 1983/84.

All of the other species presented in Tab. 4.5.-5 are regular or occasional visitors in the region (Figs. 4.5.-29 to 31 summarise the occurrences of all additional species).

We should like to draw attention to observations of a number of King Penguins (*Aptenodytes patagonicus*) on 31.12.2004, on 08.01.2005 (found dead) and on 16.02.2006, a species that had rarely been observed in earlier years: 03.-17.02.1988 (Lange & Naumann, 1989a), 1989/90 (Erfurt & Grimm, 1990) or on 28.12.2000 on the north-west coast of Fildes Peninsula (Quellmalz et al., 2001).

There were also observations during the investigation period of a sub-adult Emperor Penguin (*Aptenodytes forsteri*), on 06.01.2004 and on 22.02.2004 as well as on 11.01.2006 to at least 26.01.2006. Emperor Penguins, both immature and adult, are observed nearly every year (for example Mönke & Bick, 1988; Peter et al., 1988a; Lange & Naumann, 1989a; Erfurt & Grimm, 1990; Quellmalz et al., 2001), although the nearest known breeding sites in the Antarctic Peninsula region are several hundred kilometres away (Coria & Montalti, 2000).



Fig. 4.5.-23: An immature Emperor Penguin (*Aptenodytes forsteri*), a visiting bird in the study area (photo: Peter)

As an example of another penguin species, individual Macaroni Penguins (*Eudyptes chrysolophus*) were observed from 16.02. to at least 25.02.2005 and during the following summer on 13.12.2005 (Fig. 4.5.-24). This species has been regularly recorded over past years, especially in the penguin colony on Ardley Island. These were either moulting birds or potential breeding birds that built nests as solitary birds (Mönke & Bick, 1988; Peter et al., 1988a; Lange & Naumann, 1989; Erfurt & Grimm, 1990).



Fig. 4.5.-24: Moulting Macaroni Penguin (photo: Buesser)

In addition there have been several observations of Arctic Tern (*Sterna paradisea*): on 22.12.2003: two individuals, 25.12.2004 & 28.12.2004: one on each occasion, 14.12.2005: 28 individuals, 23.12.2005: 35 individuals.



Fig. 4.5.-25: Southern Fulmar (Fulmarus glacialoides, photo: Bellingshausen Station)

From November 2004 to January 2005 a group of eight White-rumped Sandpiper (*Calidris fuscicollis*) stayed on the north coast of Ardley Island (Fig. 4.5.-26). This species had already been observed several times in the 1980s (*e.g.* Rauschert et al., 1987; Nadler & Mix, 1989).



Fig. 4.5.-26: White-rumped Sandpiper (*Calidris fuscicollis*, photo: Peter)

Particularly noteworthy is the observation of Light-mantled Sooty Albatross (*Phoebetria palpebrata*), which were seen during January 2005 in occasional synchronised flight (courtship!) and sitting on Flat Top. This observation is not the first of its kind on Flat Top; this is particularly remarkable as King George Island is far from the nearest breeding site (South Georgia).

Southern Fulmar (*Fulmarus glacialoides*, Fig. 4.5.-25), Snow Petrel (*Pagodroma nivea*, Fig. 4.5.-27) and Antarctic Petrel (*Thalassoica antarctica*) rarely stay in the region or can rarely be regularly observed outside the breeding season. For the first two species there is photographic evidence obtained by the overwintering team of Bellingshausen station from the years 2004 and 2006, as well as finds of dead birds from the subsequent summer months.

Cattle Egret (*Bubulcus ibis*, Fig. 4.5.-28) must be becoming more frequent as accidental visitors because dead birds are being found increasingly often. In the research period there were a maximum of 10 in the summer of 2004/05, which were found starved to death due to the lack of appropriate food. The first observations from the South Shetlands region were made as early as the 1970s and 1980s (Peter et al. 1988a; Kaiser et al., 1988b).

Further species that were also observed in the past can be found in the general overview in Tab. 4.5.-4. The distribution of all breeding bird species in the Fildes Region in 2005/06 appears in Fig. 4.5.-32. This makes it clear that there are concentrations of seabirds on the coasts in particular, and especially on Ardley Island, while the areas at higher altitude in the north and south, as well as the Nordwestplattform to some extent, are characterised by a lower density of breeding pairs.



Fig. 4.5.-27: Snow Petrel (Pagodroma nivea, photo: Froehlich)



Fig. 4.5.-28: Cattle Egret (Bubulcus ibis, photo: Buesser)

Breeding bird				
Visitor				

Tab. 4.5.-4: List of all bird species recorded in the Fildes Region (*cf.* also Rauschert et al., 1987; Peter et al. 1988a; Nadler & Mix 1989; Lange & Naumann, 1990)

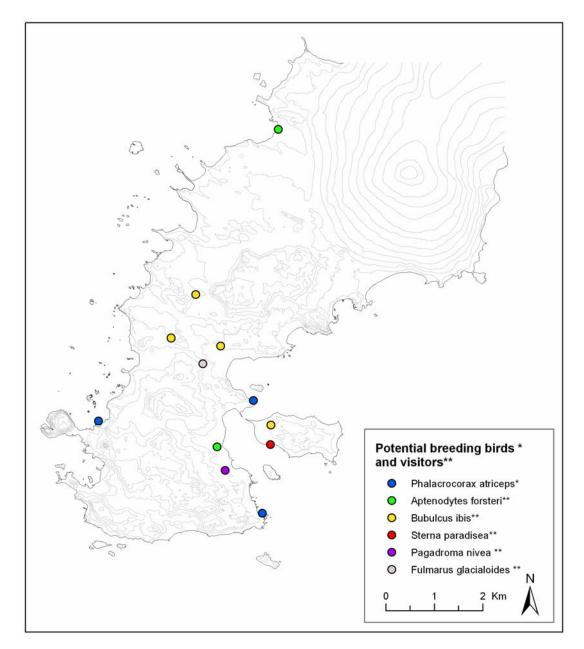


Fig. 4.5.-29: Observations of potential breeding and visiting birds in the 2003/04 season

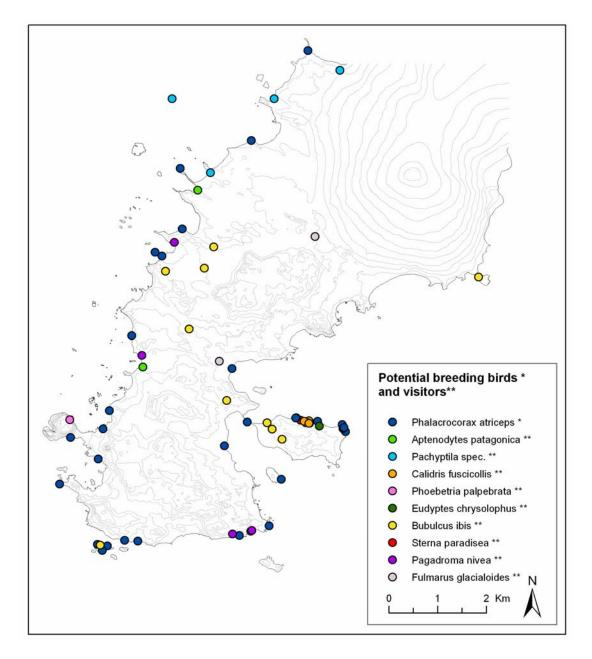


Fig. 4.5.-30: Observations of potential breeding and visiting birds in the 2004/05 season

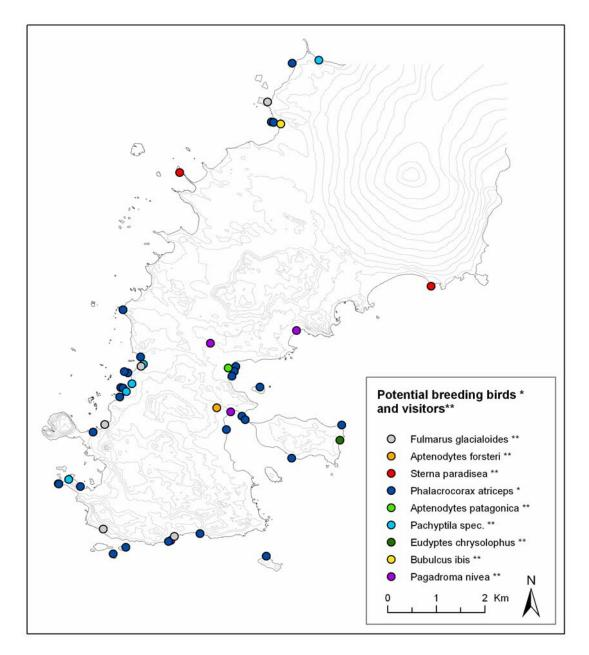


Fig. 4.5.-31: Observations of potential breeding and visiting birds in the 2005/06 season

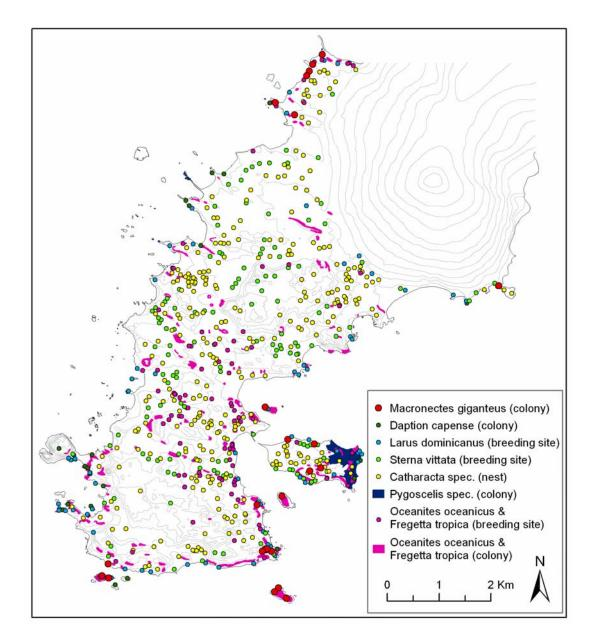


Fig. 4.5.-32: Overview of breeding birds (both colonially and singly breeding) in the 2005/06 season

4.5.10. Investigations of seabird behaviour and physiology

Every individual receives stimuli (for example visual, acoustic and tactile) from their environment in different ways according to their individual condition and species-specific receptor system. The effects of human activities (such as scientific work, tourism or traffic) can be estimated from behavioural changes in animals. Various models have been developed relating to stress, fear and predator-prey behaviour in order to predict the behavioural reactions of animals to different stimuli (for example Cannon, 1929; Selye, 1952; Archer, 1976; Ydenberg & Dill, 1986; Toates, 1995; Gill et al., 1996; Lima, 1998). However, an activity does not always have to be experienced by an animal as a disturbance, that is to say as something negative. An animal's reactions can also be weak, and thus not measurable, or even positive, because the human activity is not interpreted as being dangerous or because the animal has already got used to it (Liddle, 1997).

In the Antarctic and Sub-Antarctic behavioural studies concerning human activity are mainly concentrated on penguins (*e.g.* Wilson et al., 1991; Davis, 1995; Nimon et al., 1995; Giese & Riddle, 1999; Holmes et al., 2006). Hannah Point on Livingston Island is frequently visited by tourists. On the seaward portion of the peninsula, Chinstrap and Gentoo Penguins on their way to or from the water encounter tourists. Birds were observed to stop for a short time then either continue on their way or get out of the way of the people (Pfeiffer & Peter, 2003). If people came closer than 5 m, the majority of penguins reacted by briefly fleeing or by freezing. On the narrow path to the colonies the penguins frequently avoided tourists and chose rocky areas on either side of the path, which were less easy to walk on. Wilson et al. (1991) also reported on the influence of visitors on the route chosen by penguins, whereby the penguins continued to use the alternative paths for a considerable time after the tourists had left. On snow-covered paths the progress of the penguins can be particularly hampered by the deep tracks left by visitors.

In addition to behavioural changes, heart rate changes have been put forward as a physiological means of measuring possible disturbance of animals by human activities (for example Gebauer et al., 1989; Culik et al., 1990; Nimon et al., 1996; Salwicka & Stonehouse, 2000; Weimerskirch et al., 2002).

Between 2000 and 2003, ethological and physiological reactions of Southern Giant Petrels and skuas to these human activities in the Fildes Region were studied and the findings are briefly described below (Pfeiffer, 2005).

The seabird breeding sites in the Fildes Region are visited regularly by scientists who count birds and, after catching adult or young birds, carry out measurements on individual animals. Tourists, station members and scientists in transit also visit breeding colonies less regularly, though they usually remain on specific paths so that they observe the animals from a distance of 5 - 100 m. The animals are also exposed to frequent air, shipping and land traffic, as well as the noises associated with station activities. The difference between scientific and tourist visits was simulated by means of standardised nest visits at set distances of 0 - 100 m (Pfeiffer 2005). The nest visits were carried out at breeding sites that were usually exposed either to limited or high levels of human activity, in order to determine the effects of habituation.

In addition, Pfeiffer (2005) noted the reactions of the animals to overflights by airplanes and helicopters in the area at the time of the study. The important aspect here was the difference between flights following main routes and flights that followed seldom-used routes unknown to the birds. Sounds of helicopters flying were also played to the animals in order to test their reactions to flight noises separately.

The results of the study showed that scientists triggered the strongest reactions when they checked nests. However, unguided station members and tourists away from paths caused an increase in flight and defensive behaviour (see Tab. 4.5.-5). The reactions of birds varied according to each individual's degree of habituation to people. In areas of high human activity fewer animals took flight when nests were visited and they also defended their nesting sites less fiercely. The increase in the heart rate was relatively small compared to that of animals that were visited in areas with infrequent human activity. There was short-term habituation to visits in all the Southern Giant Petrel breeding sites studied. This was expressed by the fact that heart rates diminished on repeat visits.

Tab. 4.5.-5: Effects of human activity on the physiology (as heart rate) and behaviour of Southern Giant Petrels and skuas (Brown and South Polar Skua combined) in the Fildes Region compared with the effects of natural stressors (such as interactions with predators and conspecifics). The classifications are: 1 = ``low'', 2 = ``medium'', 3 = ``high effects''; and they refer to the reactions of breeding birds in areas of high or of low human activity. Figures for data from sample sizes < 5 are given in brackets. (from Pfeiffer, 2005)

(Potential) Stressors	Scientific visits	Tourist visits	Regular air traffic	Irregular air traffic	Tourist visits and air					
511 65501 5			ti airic	trainc	traffic					
Nesting Southern Giant Petrels in areas with high levels of human activity										
Effect on										
physiology	3	2	1	2	(3)					
behaviour	3	2	1	2	3					
Ne	sting Southern Gia	nt Petrels in a	reas with low le	vels of human ac	ctivity					
Effect on										
physiology	3	3	2	2	(3)					
behaviour	3	2	1	(2)	(3)					
	Nesting skua	s in areas with	high levels of h	uman activity						
Effect on										
physiology	3	3	2	2	(3)					
behaviour	2	1	1	2	1					
Nesting skuas in areas with low levels of human activity										
Effect on	Ĭ		¥							
physiology	3	3	3	2	(3)					
behaviour	3	2	1	(2)	(2)					

Southern Giant Petrels and skuas reacted less strongly to regular air traffic than to irregular flights. Flights that were low or that came from unpredictable directions caused changes in behaviour in "sensitive" individuals.

There are reports and experiments on the effects of air traffic on animals in other parts of the Antarctic and Sub-Antarctic, which reveal a wide spectrum of reactions in the different species (ATCM, 2001d). Whereas overflights by Hercules aircraft at a height of 300 m caused no changes in the behaviour of Adélie Penguins (Taylor & Wilson, 1990), adult birds and chicks of this species fled from helicopter overflights (Culik et al., 1990). Adult Emperor Penguins and their chicks also behavioural changes to some extent in response to air traffic (Kooyman & Mullins, 1990; Stone et al., 2003). The body temperature of adult and young birds also increased in response to overflights, leading to the assumption that there were additional energetic costs for the individuals (Regel & Pütz, 1995). Giese & Riddle (1999) observed behavioural reactions by King Penguin chicks to air traffic. All chicks that were observed demonstrated increased vigilance and the majority of the animals started to walk or run away. There have even been reports of mass panic and multiple deaths of adults and chicks of the same species as a result of overflights (Cooper et al., 1994).

A second parameter for quantifying stress reactions, which is used increasingly often, is a rise in hormone levels. When under threat, animals produce increased amounts of glucocorticosteroid. This hormone can be detected in their blood and excreta (*e.g.* Silverin, 1998; Wingfield et al., 1998; Buchanan, 2000).

The influence of human activities have also been studied by hormone analyses in the Fildes Region (Pfeiffer, 2005). The glucocorticosteroid values for breeding Brown Skua and South Polar Skua did not rise significantly with increases in the duration of visit length. Brown Skua chicks that developed in regions with little human activity reacted more strongly to visits than those in areas where human activity was more frequent. Handling the chicks resulted in higher hormone values than in chicks that were simply watched. No elevated hormone values were detected in skua droppings after repeated overflights (Pfeiffer 2005). It can not be ruled out that nevertheless the birds though showed stress reactions to air traffic which was detectable.

4.5.11. Seals

Seals are among the keystone organisms of the Antarctic food web. They come on shore, or onto the onshore pack ice to moult, rest or reproduce. The occurrence of five of the six Antarctic seal species in the area was determined during the study period, *i.e.* the Southern Elephant Seal (*Mirounga leonina*), the Antarctic Fur Seal (*Arctocephalus gazella*), Weddell Seal (*Leptonychotes weddelli*), Crabeater Seal (*Lobodon carcinophagus*) and Leopard Seal (*Hydrurga leptonyx*).

On the Fildes Peninsula there are pupping places of four of the five species recorded as occurring. On these species we have not only our own investigations to hand (Peter et al., 1988a; Peter et al., 1989), but also studies by Russian (Krylov, 1972; Simonov, 1973; Popov & Krylov, 1977), Chilean and East German scientists (Bannasch & Odening, 1981; Bannasch et al., 1984).

Species	06.01.2004	05.02.2004
Southern Elephant Seal	650	623
Antarctic Fur Seal	19	1226
Weddell Seal	101	25
Crabeater Seal	5	0
Leopard Seal	0	0

Tab. 4.5.-6: Results of the monthly seal counts on the Fildes Peninsula and Ardley Island in January/February 2004

Tab. 4.5.-7: Results of the monthly seal counts on the Fildes Peninsula and Ardley Island from December 2004 to March 2005

Species	20.12.2004	21.01.2005	21.02.2005	20./21.03.2005
Southern Elephant Seal	362	622	476	123
Antarctic Fur Seal	6	164	144	505
Weddell Seal	102	92	45	14
Crabeater Seal	3	0	2	0
Leopard Seal	0	1	0	0

Species	18.12.2005	15.01.2006	13.02.2006		
Southern Elephant Seal	701	841	582		
Antarctic Fur Seal	12	7	637		
Weddell Seal	70	45	5		
Crabeater Seal	0	2	0		
Leopard Seal	0	1	0		

Tab. 4.5.-8: Results of the monthly seal counts on the Fildes Peninsula and Ardley Island from December 2005 to March 2006

Tab. 4.5.-9: Results of the monthly seal counts on the Fildes Peninsula and Ardley Island from April to October 2006 (Source: A. Froehlich)

Species	15. 04.	30. 04.	15. 05.	30. 05.	15. 06.	30. 06.	15. 07.	30. 07.	15. 08.	30. 08.	13. 09.	29. 09.	15. 10.	30. 10.
Southern Elephant Seal	187	189	96	118	65	39	16	9	2	0	2	1	52	112
Antarctic Fur Seal	106	11	0	2	14	32	13	67	58	15	2	6	16	38
Weddell Seal	12	13	8	4	7	5	5	20	48	26	67	82	111	83
Crabeater Seal	2	1	3	0	1	1	0	6	3	19	80	418	621	220
Leopard Seal	2	1	0	0	1	0	0	5	1	1	3	5	3	2

The Fildes Peninsula, in particular the northern and central portions of the Drake coast, is used by the Elephant Seal for moulting over the entire summer (Fig. 4.5.-33). Their number peaked in January of each year with 622 to 841 (Fig. 4.5.-8 & 9). These are, however, only about 45 % of the numbers of individuals counted in the summer months during the 1980s (Rauschert et al., 1987; Peter et al., 1988a; Lange & Naumann, 1989). Whether these decreases are to be attributed thereby to human disturbances or natural fluctuations, cannot be identified with any precision.



Fig. 4.5.-33: Elephant Seal haul-outs in the Drake Coast area (photo: Peter)

During the monthly seal counts, all aggregations of Elephant Seals > 10 individuals were mapped using GPS (Fig. 4.5.-39a & b). Thus, in the 2004/05 season for example, up to 133 animals were located at each of 26 haul-outs where they were spending the summer moult. All these locations were on the west coast of the Fildes Peninsula.

In terms of the number of newborn pups, the Elephant Seal is the second most numerous in the area, after the Weddell Seal (Fig. 4.5.-40). Except for a few exceptions, births of Elephant Seal pups were restricted to the north and northwest part of Fildes Peninsula. A maximum of 47 newborn pups were counted at the end of October 2006. The number of newborns has varied greatly between years recently in comparison to the 1980s (9 - 55: Rauschert et al., 1987; Peter et al., 1988a; Nadler & Mix, 1989).

Antarctic Fur Seals first appear after the breeding period, *i.e.* at the end of the summer, and are more abundant on the Fildes Peninsula coasts, although scarce on the east coast (Fig. 4.5.-38a to c). The nearest large pupping places are about 15 km north of the peninsula on Stigant Point (Peter et al., 1989). Particularly remarkable are the differences between years. The January figures in the three years of the study varied from 7 to 164, in February by much more, between 144 and 1,226 animals (Tabs. 4.5.-7 to 9), whereas during the 1980s the number of individuals ranged from 61 to 481 (Peter et al., 1988a; Lange & Naumann, 1989). The population on Fildes Peninsula appears to be increasing as well.

The winter counts show that the species only leaves the Region for a short time (Tab. 4.5.-10). Depending on ice conditions, it is almost always possible to see Fur Seals.

Fur Seal pupping grounds were only rediscovered in the 1970s, on King George Island (Stigant Point) (Peter et al., 1989). Fur Seals pupping on Fildes Peninsula is, however, still exceptional (Fig. 4.5.-40) and the first birth was detected in December 1986 (Mönke & Bick 1988). During the study period, occasional Fur Seals were born in the stretch between Bay 2 and Bay 3 near "Priroda" hut and in the area of Bay 5 (Figs. 4.5.-34 & 3.4.-2).



Fig. 4.5.-34: Fur Seal family in the Drake Coast area near the refuge hut "Priroda" (photo: Peter)

Crabeater Seals, as a species associated with ice, are only exceptionally observed in the summer (Tab. 4.5.-7 to 4.5.-10). They occur at the end of the winter in the bays, in particular in Maxwell Bay, provided that there is sufficient pack ice. The only recent count comes from winter/spring 2006, when a maximum of 621 Crabeater Seals was counted (Tab. 4.5.-10). In the previous year, the number seems to have been still larger, as photos from this period show (Fig. 4.5.-35). Although in the winter Crabeater Seals are the most frequent species in the area, no newborn have been observed in recent years.

Leopard Seal were rarely observed in the summer, but small numbers of individuals occur regularly in the winter in the study area (Tabs. 4.5.-7 to 4.5.-10, Fig. 4.5.-36). Because penguins are part of their diet it is not especially remarkable therefore that they are observed particularly within the range of the penguin colonies around Ardley Island. Births of this species were recorded only in the south part of Fildes Peninsula at the end of the winter (Fig. 4.5.-40).



Fig. 4.5.-35: Crabeater Seal and a few Fur Seals and Weddell Seals in Hydrographers Cove (19.09.2006, photo: Bellingshausen)



Fig. 4.5.-36: The Leopard Seal is the rarest species of seal in the study area (photo: Pfeiffer)

Weddell Seals are most numerous during the pupping season in September/October. Their numbers decrease continually over the summer (max. something over 100 animals) and reach their minimum in the winter. Starting at the end of July, the numbers rise again (Tab. 4.5.-7 to 4.5.-10). Concentrations were detected particularly in the summer in the north around Bays 1 & 2 (*cf.* Fig. 3.4.-2), in Fildes Strait and in Bay 20. Weddell Seal pupping grounds are limited to the south part of the peninsula, but births took place not only in the Maxwell Bay area, but also in the Drake coast area (Fig. 4.5.-37). This situation is different in comparison to that at the beginning of the 1980s. Then, just in Bay 20, a maximum of 155 births was determined from August to October (Rauschert et al., 1987; Peter et al., 1988a; Nadler & Mix, 1989). Apart from changes in ice conditions, proximity to Great Wall station and the consequent increased visitor traffic are possibly responsible for this displacement and reduction of the total number.



Fig. 4.5.-37: Newborn Weddell Seal and mother in Hydrographers Cove (photo: Fröhlich)

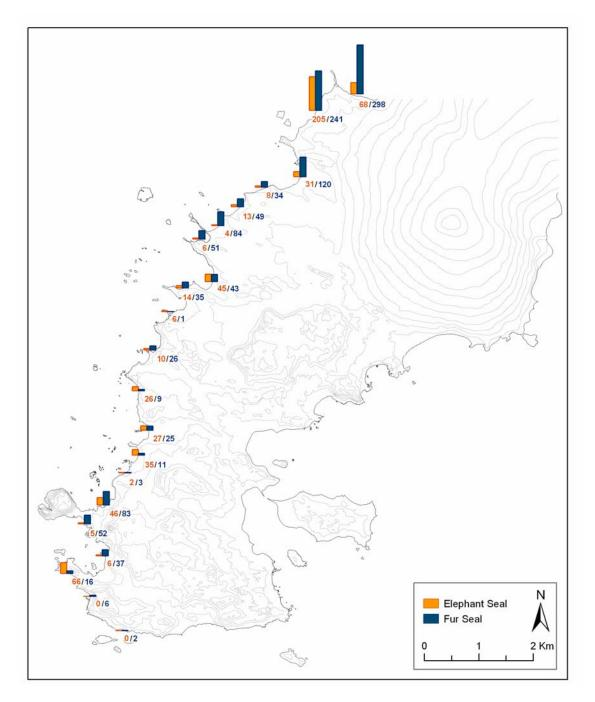


Fig. 4.5.-38a: Number of Elephant Seals and Fur Seals at haul-outs (numbers per bay 05.02.2004)

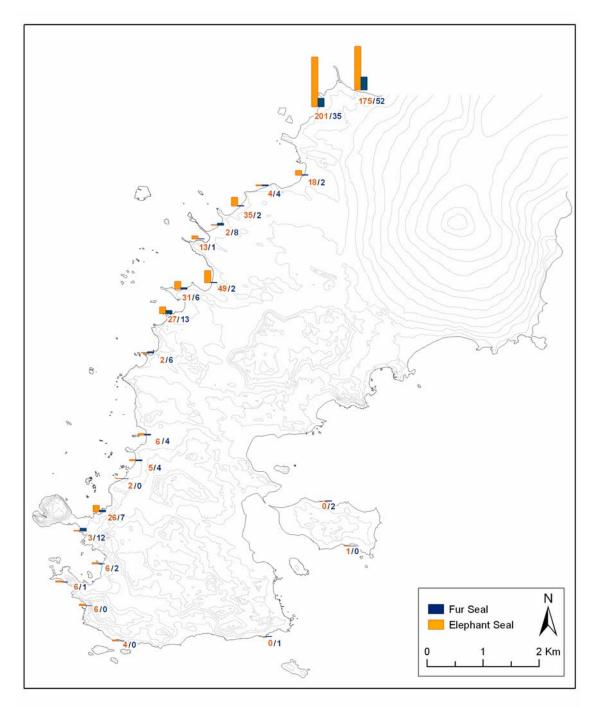


Fig. 4.5.-38b: Number of Elephant Seals and Fur Seals at haul-outs (numbers per bay 21.02.2005)

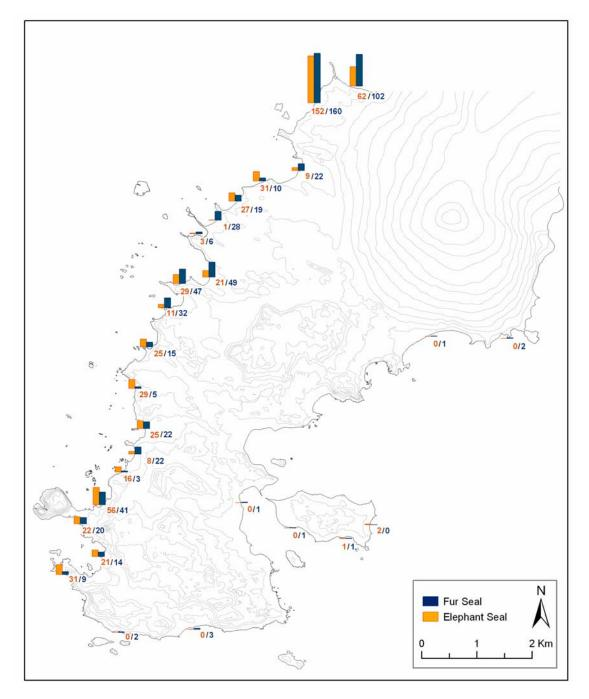


Fig. 4.5.-38c: Number of Elephant Seals and Fur Seals at haul-outs (numbers per bay 13.02.2006)

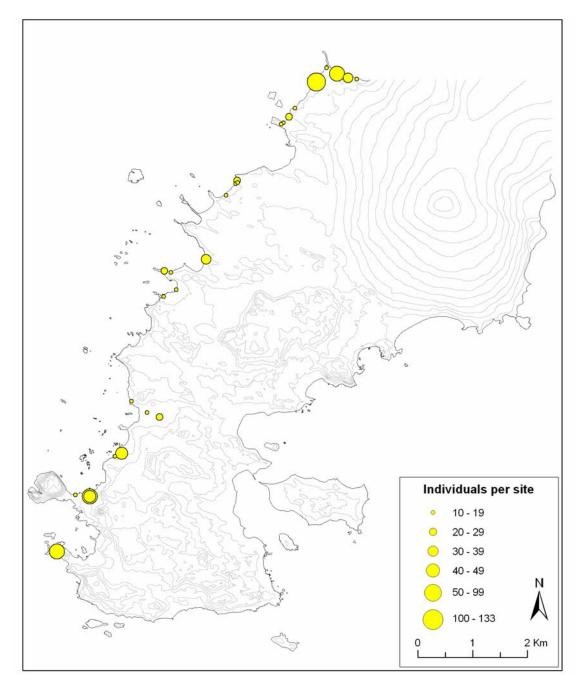


Fig. 4.5.-39a: Positions of Elephant Seals haul-outs with > 10 individuals in the summer of 2004/05

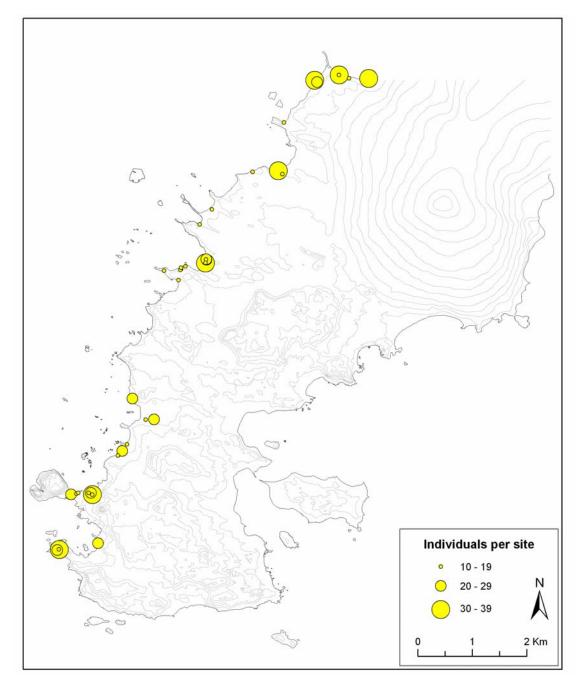


Fig. 4.5.-39b: Positions of Elephant Seal haul-outs with > 10 individuals in the summer of 2005/06

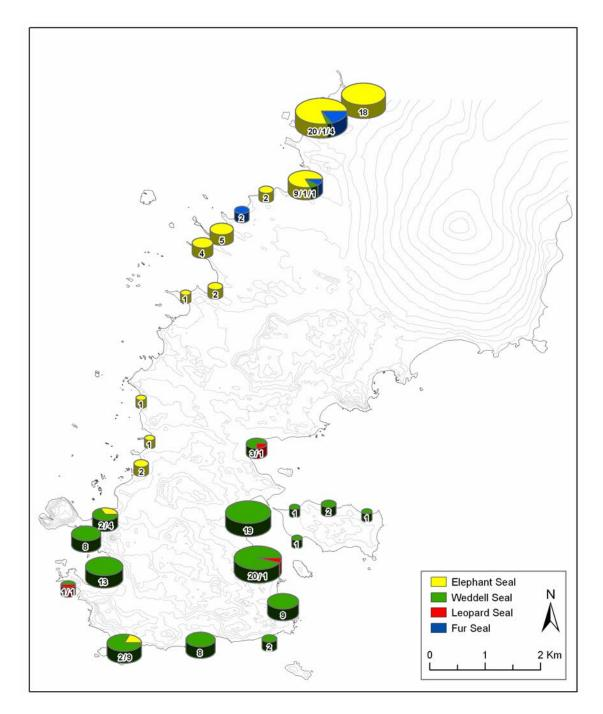


Fig. 4.5.-40: Positions of seal pupping localities on the Fildes Peninsula between 2002 and 2006 (for each individual bay, size of circle increases with the number of newborns)

4.5.12. Diptera (Insecta)

Hahn & Reinhardt (2006) examined the lakes of the Fildes Region for occurrences of the chironomid species *Parochlus steinenii* (Fig. 4.5.-41). They demonstrated that settlement of lakes by this species was independent of lake altitude. It seemed, however, to need ice-free areas in the winter for the survival of the poorly frost-resistant larvae and eggs. Lakes with variable water level were settled rarely or not at all by these midges since there the danger of drying out is high. They therefore occur particularly in permanent lakes with stable water level.

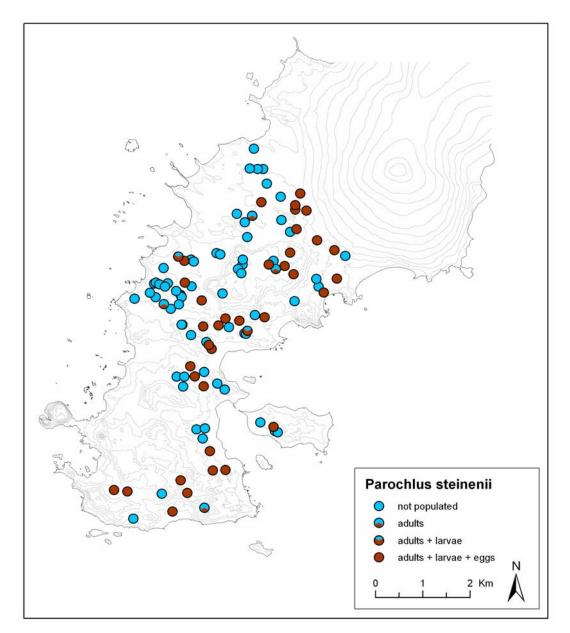


Fig. 4.5.-41: All 105 lakes of the Fildes Region showing those colonised by the chironomid *Parochlus steinenii*

Reproductive success depended on the occurrence of medium size stones along the lakeshore for oviposition. Counts in 2005 of the midges in three particular lakes gave average densities of 88 individuals/cm² \pm 55.0 on the Fildes Peninsula and 31 ind/cm² \pm 3.9 on Ardley Island (Hahn & Reinhardt, 2006). The maximum density was 151 ind/cm². The shorter duration of ice cover accompanying global warming and higher lake water temperatures will presumably lead to an increase in the amount of suitable habitat, ice-free areas in the winter. This, in turn, will lead to increased numbers and to shorter development times as well.

4.5.13. Vegetation

4.5.13.1. Vegetation survey of lichen and mosses

The vegetation of the west Antarctic consists of species-rich, cryptogamic tundra. The higher plants are represented by only two species, *Deschampsia antarctica* and *Colobanthus quitensis*, in the west Antarctic. Of the nearly 400 lichen and ~100 moss species described for the Antarctic (see *e.g.* Inoue, 1993; Ochyra, 1998; Øvstedal & Lewis Smith, 2001; Olech, 2004), 174 spp. of lichen and 40 spp. of moss occur in the Fildes Region (see Appendices 1 to 3). Fungi were also found in the study area (Fig. 4.5.-42). The vegetation distribution is affected by climate and weather (thawing and freezing frequency, temperature, and water availability), soil conditions and the occurrence of other plant and animal species. In addition, species occurrence is also affected by human activities such as construction of buildings, ground contamination by oil and waste, as well as visitor and land traffic.



Fig. 4.5.-42: Occurrence of fungi of the genus *Omphalina* on the Fildes Peninsula (photo: Buesser)

Large-scale vegetation surveying was carried out for the first time in the Fildes Region in order to determine differences in ground cover and the location of vulnerable areas. A total of 7,239 individual areas of vegetation were mapped (in 2004/05 - 3,009 and in 2005/06 - 4,230 separate areas), which cover a total of 5.4 km² (Fig. 4.5.-43).

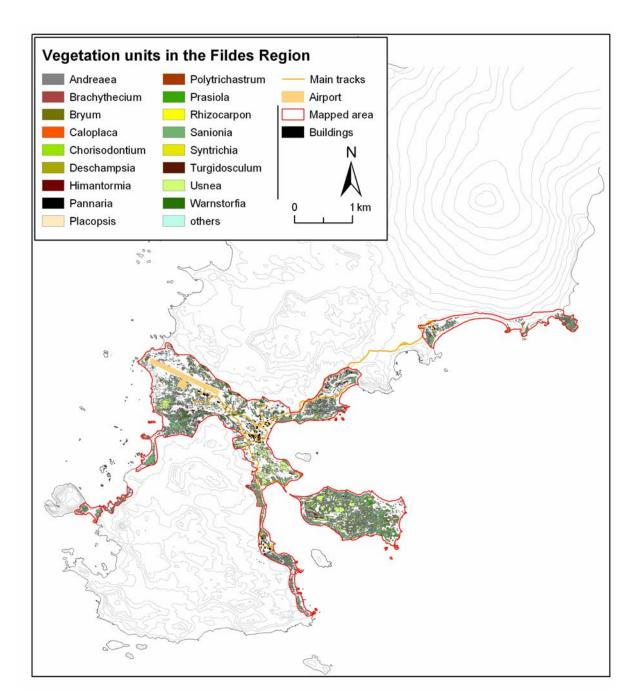


Fig. 4.5.-43: Vegetation map of the Fildes Region. The legend lists the dominant genera of the plant associations, by which the individual patches were categorised and their positions mapped by GPS in the 2004/05 and 2005/06 field seasons.

Ardley Island shows a comparatively dense and well-developed vegetation cover (Fig. 4.5.-44), that consists, particularly in the central eastern area, of large patches of moss containing many species (Fig. 4.5.-45). In the northeast and the east of the island are penguin colonies (Sec. 4.5.1.), which hinder vegetation development due to the large quantities of excrement and the compaction of the soil by the penguins' feet. The green alga *Prasiola crispa* occurs particularly frequently in eutrophic areas with high values of organic nitrogen. *Usnea* spp. dominate large areas of the windy hills.

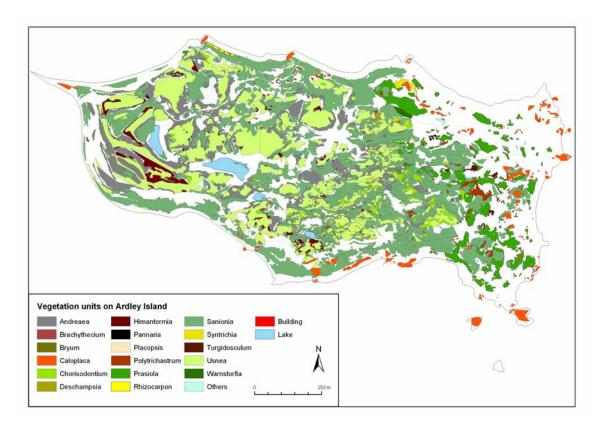


Fig. 4.5.-44: Vegetation map of Ardley Island. The legend lists the dominant genera of the plant associations, by which the individual patches were categorised and their positions mapped by GPS in 2004/05

In comparison to Ardley Island, the Fildes Peninsula is less closely covered with vegetation. There are however parts where the degree of cover is high such as Biologenbucht south of the airport and Nebles Point. The first of these contains several brooks and temporary standing waters, along which spread extensive moss carpets. Since this area is frequently visited, footstep damage is more probable than in other natural interest areas near stations. However, because the thawed permafrost soil is so soft it makes walking difficult, particularly in the flatter areas. Trampled paths

consequently become established every year and these are then also frequently used by tourist group leaders.

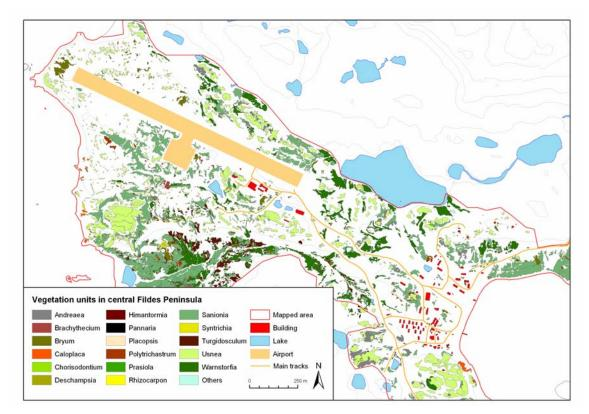


Fig. 4.5.-45: Vegetation map of the central Fildes Peninsula mapped by GPS in 2004/05 and 2005/06. Individual patches are each characterised by a major genus from the plant associations listed in the legend.

Research station grounds themselves have little vegetation cover because of the damage caused by driving and walking and because of the soil pollution. Plants grow to any degree only in protected spots.

In the damper sinks of frost-patterned soils mosses are the predominant vegetation. Only limited establishment of lichens and moss is possible, however, in areas with continual soil movement caused by freezing and thawing (Fig. 4.5.-46).



Fig. 4.5.-46: Vegetation on frost-patterned ground in the Fildes Region (photo: Buesser)

4.5.13.2. Vegetation of Dart Island and Two Summit Island

Dart Island has relatively high plant cover with ~70 % in comparison to the Fildes Peninsula (*cf.* Figs. 4.5.-47 to 4.5.-49). *Sanionia uncinata* dominates in association with *Deschampsia antarctica, Syntrichia princeps, Polytrichastrum alpinum* and the alga *Prasiola crispa* (see Figs. 4.5.-49 and 4.5.-50). Cliffs near the Dart Island coast are covered by Caloplaca association (Fig. 4.5.-51), smaller, more central, ranges in contrast by stands of Usnea.

Two Summit Island with its two distinct peaks is floristically fundamentally different from Dart Island (Fig. 4.5.-48 and 4.5.-52). The degree of cover here is much less and the *Usnea* association marks the scree slopes and the summits of the hills. Where the Southern Giant Petrel breeds, *Prasiola crispa* is dominant. Only within protected places in the beach transition zone are there larger areas of moss with *Sanionia uncinata*.

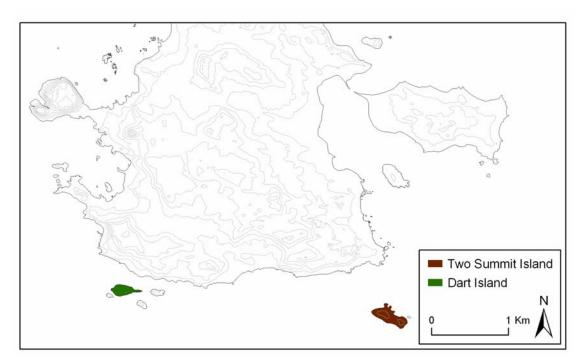


Fig. 4.5.-47: Detail of the southwestern part of King George Island with the neighbouring Dart Island and Two Summit Island in the Fildes Strait



Fig. 4.5.-48: Western part of Dart Island (photo: Pfeiffer)



Fig. 4.5.-49: Typical occurrence of plants on Dart Island. *Sanionia uncinata* associated with *Deschampsia antarctica*, *Syntrichia princeps* and *Polytrichastrum alpinum* (photo: Pfeiffer)



Fig. 4.5.-50: *Polytrichastrum alpinum*, *Sanionia uncinata* and *Prasiola crispa* in a Southern Giant Petrel nesting area (photo: Pfeiffer)



Fig. 4.5.-51: Species association on rocky areas involving the genera *Caloplaca*, *Xanthoria* and *Haematomma* and other crustose lichens (photo: Pfeiffer)



Fig. 4.5.-52: Western part of Two Summit Island: in the foreground groups of nesting Southern Giant Petrels with large patches of *Prasiola crispa*. Moss carpets are found in sheltered, fairly level areas. Scree slopes are dominated by *Usnea* communities (photo: Pfeiffer).

4.5.13.3. Flowering plants of the Fildes Region

Global climate change shows up particularly in the maritime Antarctic as a rise in temperature and UV radiation as well as changes in water availability (Adamson & Adamson, 1992; Hovenden & Seppelt, 1995b). In consequence, new areas develop near the coast for settlement by naturally arriving and introduced species (Lewis Smith, 1993; Hovenden & Seppelt, 1995b; Hovenden & Seppelt, 1995a; for introductions Sec. 4.5.15.). Rises in the number of individuals and the number of populations of *Colobanthus* and *Deschampsia* were already documented along the Antarctic Peninsula in the 1990s (Lewis-Smith, 1990, 1994; Fowbert & Smith, 1994; Grobe et al., 1997).

An increase in *Deschampsia antarctica* has also been detected in the Fildes Region. Gebauer et al. (1987) in 1984/85 found only small, very isolated, patches of *Deschampsia* at locations on Fildes Peninsula and Ardley Island with the exception of a large patch on Nebles Point in the east of the area (Fig. 4.5.-53). A second count by Gerighausen et al. (2003) showed that there had already been a clear increase in *Deschampsia* by the 2000/01 season. Areas already colonised had become larger and the species had also colonised new areas of the Fildes Region (Fig. 4.5.-54). *Deschampsia* patches were counted a third time in the context of the vegetation survey undertaken in this study and revealed that the area colonised had increased again in the region (Fig. 4.5.-55). The different methodologies used do not allow any exact quantitative comparison, because the error of estimation increases with the size of the area occupied.

Colobanthus quitensis is known on the Fildes Peninsula from only a single refuge (Fig. 4.5.-56). Why this species colonises less well is unknown. However, the nearest larger populations occur far to the east of King George Island, which possibly points to unfavourable growth conditions on the western weather side.

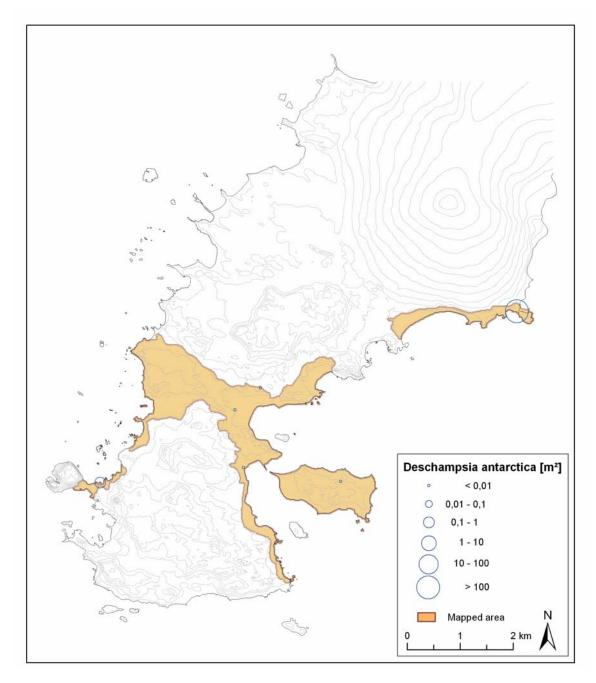


Fig. 4.5.-53: Distribution and density of *Deschampsia antarctica* individuals in the Fildes Region, plotted in 1984/85 by Gebauer et al. (1987)

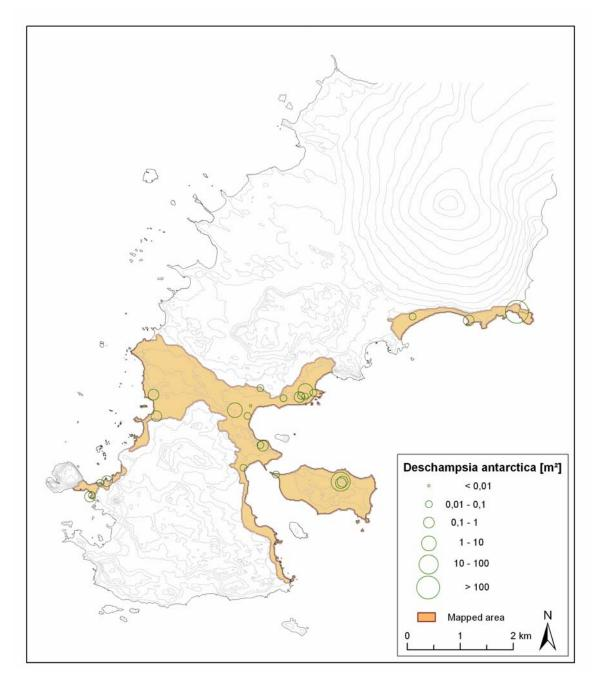


Fig. 4.5.-54: Distribution and density of *Deschampsia antarctica* individuals in the Fildes Region, plotted in 2000/01 by Gerighausen et al. (2003)

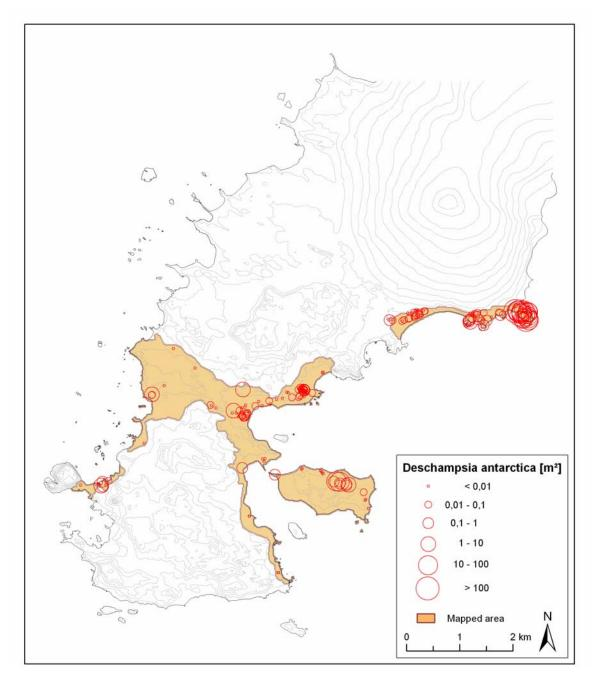


Fig. 4.5.-55: Distribution and density of *Deschampsia antarctica* individuals in the Fildes Region, plotted in 2004/05 and 2005/06 as part of this study



Fig. 4.5.-56: *Colobanthus quitensis* is probably represented by only a single individual in the Fildes Region (photo: Buesser).

4.5.14. Damage to vegetation

Human activities in the Antarctic usually entail a decrease in the degree of cover by the local vegetation as result of direct damage by walking, driving or soil pollution and as a result of the disturbance of potentially suitable habitat for colonisation in these areas. All these influences are visible in the study area (Figs. 4.5.-57 to 4.5.-59, Secs. 4.2.14., 4.2.1 to 4.2.3 & 4.2.6.).

The tracks of feet or of wheels can remain evident for years due to the short season for vegetation and the slow growth of the plants. How long tracks may remain can only be determined with any exactitude, however, if the area concerned had been surveyed earlier without finding tracks. In research station grounds paths and wheel tracks are visible over wide areas (Olech, 1996; Campbell et al., 1998; Fig. 4.5.-60). The low degree of vegetation cover in station grounds (Sec. 4.5.13.) does mean, however, that there is relatively low potential for damage.

During scientific investigations specifically of vegetation, such as plant studies and mapping, stepping on the vegetation cannot be avoided in areas with high plant cover. The caused damage may reach from single trampling of larger areas during mapping activities to frequent trampling of particular smaller sites of intensive studies.

Trampling on vegetation is forbidden to visitors, however, experience shows that it is the moss and flowering plants that are most often regarded as vegetation rather than the lichens and algae. Damage cannot therefore be excluded. Visitors however concentrate in particular areas and may thus represent a more limited potential for damage than does scientific work.

Damage caused by walking on vegetation was examined on Cuverville Island (De Leeuw 1994). In a small-scale experiment on *Prasiola crispa*, de Leeuw tested footprint damage by penguins and visitors by fencing off patches of vegetation. No significant differences were found in the occurrence of the plant species on plots walked on compared to those protected. A second experiment on anthropogenic footprint damage was carried out over five weeks on seven patches, three with 10-30 cm soil depth and four with 5-15 cm, on which grew peat-forming mosses (mainly *Polytrichum alpestre*; De Leeuw 1994). Selected places in the patches were trodden on every two days either once, or 10, 20 or 50 times. Sample measurements for characterising the damage were taken of plant length as well as of the extent of dead plant parts and of soil compaction immediately after treatment, after two weeks, and after five weeks.

All patches showed negative effects, even those with the low intensity treatment. Footprints were visible in the moss as soon as treatment started and, as expected, the greatest damage was provoked by 50 footsteps per unit area. Even after two weeks, of the 10 to 50 step treatments many plants were still pressed into the ground and these did not recover. Moss dislodged by the treatment had already dried out and died. In patches with small soil depth the damage to the vegetation was weaker than in those with more soil.

Mosses are probably more sensitive in this respect than lichens. Nevertheless, parts can also be broken off lichens when they are in a dry condition or whole foliose lichens torn from the ground and blown away by the wind.



Fig. 4.5.-57: Fresh footprint damage in moss, Fildes Peninsula (photo: Buesser)



Fig. 4.5.-58: Tracks, possibly several years old, made by tracked vehicles in moss, Fildes Peninsula (photo: Buesser)



Fig. 4.5.-59: New tracks of all-terrain and tracked vehicles in moss, Valle Klotz, Fildes Peninsula (photo: Buesser)




Fig. 4.5.-60: Pedestrian and vehicle tracks in the grounds of the Russian station Bellingshausen (photo: Sakharov)

Seals also negatively affect plant growth. Fur Seals during the moult between December and May, in particular, like to lie on flat vegetation-covered areas near the beach (Fig. 4.5.-61). Skuas and gulls use plants as nesting material and uproot the lichens and mosses from around their nests.



Fig. 4.5.-61: Damage to vegetation cover by Fur Seals during moulting on the Fildes Peninsula (photo: Buesser)

4.5.15. Introduced species

The introduction and propagation of alien plant and animal species (neophyta and neozoa) due to human activities is a world-wide threat to biodiversity. Particularly susceptible are islands, the species composition of which can changed radically (*e.g.* D'Antonio & Dudley, 1995; Ruiz et al., 2000; Frenot et al., 2001; Courchamp et al., 2003).

Despite the isolation of the Antarctic, alien species are intentionally as well as unintentionally introduced to the continent and the surrounding islands (Frenot et al., 2005). Of the Sub-Antarctic islands only two (Pingouins and McDonald Island) can validly be considered as in their original botanical state. On all others alien species occur, totalling more than 100 different vascular plants from the families Poaceae, Asteraceae, Brassicaceae and Juncaceae, some of which have spread widely (Frenot et al., 2005).

From the early voyages of discovery until the end of the 1960s, domestic animals were held as food for expeditions and members of the first research stations and fed with imported fodder (Lewis Smith, 1996). House plants, and food plants such as tomatoes,

are still present in parts of the stations and in greenhouses. Plants were often also introduced in order to investigate their survivability, sown or planted in the open but usually removed at the end of the experiments. In the maritime Antarctic particularly, the ability of additional flowering plants of several species to become established has been demonstrated in a number of experiments (Lewis Smith, 1996). Grass species, such as *Poa annua* and *Poa trivialis*, have survived in the Antarctic, and marine animals such as the crab Hyas araneus can also evidently survive on occasion (Frenot et al., 2005; Hughes et al., 2005; ATCM, 2006d). Vertebrates (small mammals, birds), invertebrates, plants and microorganisms have also been introduced unintentionally into the Antarctic. Soil material from outside the region *e.g.* earth in which alien plants have been transported, or earth residues on shoes, vehicles and building material, have been imported without being checked at all (Kappen, 1993; Lewis Smith, 1996; Olech, 1996). The danger of the introduction of terrestrial microorganisms to the Antarctic is recognised (e.g. Lewis Smith, 1996; Frenot et al., 2005), but their influence on local species communities remains to be quantified. Ships can transport marine algae or other marine organisms over long distances (Carlton & Hodder, 1995; Clayton et al., 1997; Lewis et al., 2003) and it is also possible to imagine the transport of microorganisms on marine debris from the shipping and fishery industries (Stranded materials, Sec. 4.2.2.) (Barnes, 2002; Barnes & Fraser, 2003).

Due to the harsh climate of the Antarctic, alien species colonise and spread more slowly than on the Sub-Antarctic islands (Hänel & Chown, 1998; AAD, 2005). Increasing climate warming could, however, add to the as yet limited effects on local faunas and floras. The further opening of the Antarctic for scientific and tourist activities will also probably lead to an increase in introductions of alien species (ATCM, 2005d).

The Fildes Region itself exhibits a high risk potential in this connection due to the intensive station and visitor activity. Tourists from ships with IAATO membership clean their footwear and disinfect them before landing. This is not the case, however, for air passengers or the personnel of supply and patrol ships. Organisms can be transferred during unloading, as happened in the 2003/04 season with the import of a rat, which was found dead after few weeks in the area (Fig. 4.5.-62).

Individual specimens of several grass species have established themselves in the grounds of the Chinese and Russian stations (Figs. 4.5.-63 to 4.5.-67). The identity of these grasses is unclear because of contradictory determinations by specialists from the University of Jena Herbarium and those from BAS Cambridge: *Deschampsia* sp. versus a *Poa* sp. that might have been *Poa annua*. All plants found classified as alien species were removed by the authors on 10.02.2006. However, further colonisation cannot be

excluded because they had already flowered and seeds could therefore be present in the soil.



Fig. 4.5.-62: Dead rat found on the Fildes Peninsula 2003/04, possibly brought in with timber from Russia for the building of the Russian church in the grounds of the Russian Station (photo: Buesser)



Fig. 4.5.-63: Alien grass species in the grounds of the Chinese station Great Wall (February 2006, photo: Pfeiffer)



Fig. 4.5.-64: *Deschampsia* sp. in the grounds of the Chinese station Great Wall (February 2006, diameter of lens cap 72 mm, photo: Buesser)



Fig. 4.5.-65: An additional alien grass species in the grounds of the Chinese station Great Wall (February 2006, photo: Peter)



Fig. 4.5.-66: Unidentified grass species in the grounds of the Chinese station Great Wall (February 2006, diameter of lens cap 72 mm, photo: Pfeiffer)



Fig. 4.5.-67: Removal of an alien grass species from the grounds of the Chinese station Great Wall (February 2006, photo: Pfeiffer)

4.5.16. Effects of scientific work on the flora and fauna

The Antarctic offers scientists a unique field laboratory. Furthermore, in accordance with the Antarctic Treaty, research is a privileged activity in the Antarctic. Simultaneously, however, the comprehensive protection of the Antarctic environment and dependent and associated ecosystems, which is also an objective of the German legislation (AUG) derived from the EP, imposes a general duty of obtaining a permit for all Antarctic activities. To a certain extent, it is thus possible to constantly adjust the standards to be applied to the data acquisition methods used in the light of increasing understanding of ethical practice and environmental protection. Standardised monitoring methods and "best practise" have, in fact, taken place through CCAMLR and SCAR. Their effect, however, is very much dependent on the individual attitude of the scientists.

Scientists use the Fildes Region very differently according to their main research orientation. The spectrum covers everything from regular coverage of the entire area (e.g. seabird and seal counts), over intensive work in particular localities (e.g. investigations of specific sub-populations of animal and plant species, geological phenomena, glacier studies), to work in existing infrastructure (e.g. laboratories). These differences lead to differences in the use individual scientists make of the existing road network and natural areas. Trampled paths to measuring equipment (such as meteorological devices, GPS installations, and laboratories) are limited to research station grounds. Away from the stations and the track network, isolated footprints are visible particularly on vegetation and on damper ground but only some of these can be ascribed to scientific work. It can, in fact, be assumed that scientists as a group comparatively little impair the Antarctic biota. This is because they usually (1) enter their research areas on foot alone or in small groups, (2) optimally match their investigations with the prevailing weather conditions and (3) are in many cases aware of the potential threats and the applicable behavioural guidelines. The impairment, as far as it goes, amounts to disruption of the soil or of vegetation and the disturbance of animals. This is, in our experience, true mainly of the (field) biologists.

There have been numerous investigations of the effects of scientific work in the Antarctic and Sub-Antarctic (*e.g.* Wilson et al., 1989; Wilson et al., 1990; Young, 1990; Peter et al., 1991; Nimon et al., 1995; Wilson & Culik, 1995; Giese, 1996; Van den Brink & Pigott, 1996; Campbell et al., 1998; Carstens et al., 1999; Micol & Jouventin, 2001; Gauthier-Clerc et al., 2004; Martín et al., 2004; Frenot et al., 2005; Pfeiffer, 2005). All fieldwork represents a direct intervention in the Antarctic ecosystem and causes mild to severe disturbance of natural systems over short or long periods. Particularly in work with vertebrates it has become evident that the behaviour and the

physiology of individuals can be strongly affected by parameters such as visit duration, visit frequency, intensity and duration of contact, and extent to which devices are attached to the animal or installed in the breeding or resting place.



Fig. 4.5.-68: a & b: Penguin research on Ardley Island: (a) Chilean and German scientists weighing a Gentoo Penguin chick, (b) Chilean scientists attaching a flipper band to a penguin (photos: Pfeiffer)



Fig. 4.5.-69: Vegetation survey by researchers on the project (photo: Pfeiffer)

There are no statistics from the Fildes Peninsula on the spatial and temporal behaviour of scientists. On Ardley Island, however, due to its ASPA status, work and visits are registered by INACH staff (INACH, unpublished visitor lists). Since the Chilean scientists haven't been present in the area the entire season, we carried out our own counts of scientists who stayed on Ardley Island (Fig. 4.5.-70). The northeast of Ardley Island is the area most frequently visited by scientists and this is where the penguin colonies are (in Fig. 4.5.-70 "Pinguinera"). Visits to all other parts of Ardley Island (in Fig. 4.5.-70 "remaining part of Ardley Island") change in frequency depending on the research questions current at the time. In January 2005 there were a large number of visitor days because that was the year in which we surveyed the vegetation of Ardley Island. One thing that should be striven for is the unification and collation of the different scientist and visitor statistics available for the Fildes Region. This would make possible better estimates of the pressure exerted by scientists and fauna.

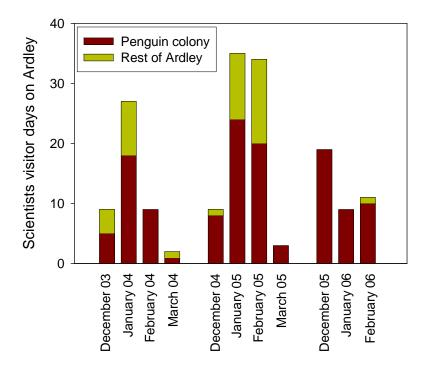


Fig. 4.5.-70: Number of days when there were scientific visitors on Ardley Island during the summer months (not including Chilean scientists from INACH)

Coordination of scientific work in the study area is limited at the moment to personal communication between scientists of neighbouring specialities in order to clarify plans in similar research fields and to avoid potential conflicts.

There have been repeated cases in the past in which planned research on animal populations by scientists from different countries lead to spatial and temporal overlapping (authors' personal experiences). These interferences have produced unfavourable effects, particularly with long-term studies such as sea bird monitoring, not only on the individuals themselves but also on the degree to which data derived from divergent recording methods can be combined and evaluated. Cumulative effects are difficult to assess, however, since most research work is separated in time and space.

4.6. Tourist activity

4.6.1. Tourist activity on King George Island

Visitors are drawn to the Antarctic by its uniqueness, remoteness and natural beauty. Tourism occurs predominately in the southern hemisphere summer, between November and March. The most frequently visited part of the Antarctic is the Antarctic Peninsula and its associated island groups (87 % of all landings and 96 % of all IAATO-registered visitors, 2005/06; www.iaato.org).

King George Island offers several possibilities for visiting tourists because of the large number of research stations. Tourists arrive by ship or by air and visits are concentrated around research stations of different nations or in natural areas with diverse flora and fauna, in particular around 12 landing sites and three of the bays (Fig. 4.6.-1; <u>www.iaato.org</u>, statistics). The Polish station Arctowski in Admiralty Bay permits large tourist groups to land (up to 100 passengers on shore at the same time, landing in several groups is also possible). This landing is thus chosen preferentially by ships carrying 200-500 passengers. In the 2005/06 summer, at least 18,087 tourists were present in the King George Island Region. Of this number, at least 8,606 visitors landed and spent some time on shore (<u>www.iaato.org</u>; ATCM 2002b).

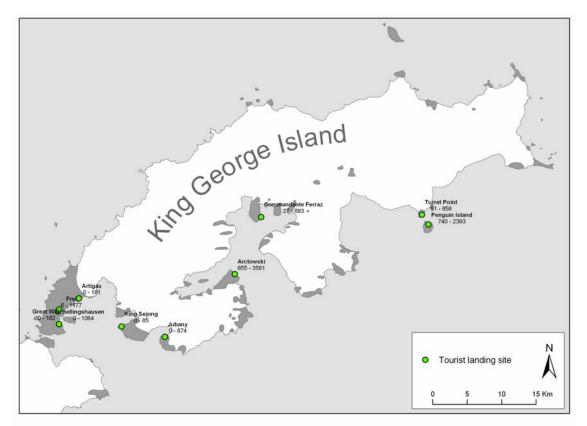


Fig. 4.6.-1: Tourist landing sites on King George Island with the maximum and minimum figures for annual visitor landings during the last 10 years (ship-based tourism, <u>www.iaato.org</u>, 1995/96 to 2005/06)

4.6.2. Tourist activities in the Fildes Region

4.6.2.1. Spectrum of tourist activities

Tourism in the Fildes Region (under which term various visitor and free-time activities are subsumed) has been a mixture of local excursions by station personnel, tourists arriving by airplane or ship, and visiting delegations and transient scientists ever since the building of the research stations in the late 1960s. We therefore defined a visitor in this study as someone belonging to one of the following groupings:

- *Tourists* (including passengers and crew of ships and airplanes), who undertook activities in the study area such as landings, overnight stays, trips in inflatable boats or flights.

- *Station members, i.e.* scientists and station personnel who, in their spare time, worked in the area or visited it. Their activities consisted of walks, trips ashore, trips on the sea (fishing) or in round flights. This group also includes transient members of other research stations who stayed for periods of a few hours or days.

- *Official delegations*, groups of politicians, bureaucrats, or similar people that visited stations in the study area and also undertook trips into the surroundings.

The leisure activities of station members have long remained undocumented. These people live in the study area for anything from a few weeks to two years and also spend their spare time there (Sec. 4.7.). Thus it is not always possible clearly to separate the purely work and the purely leisure time activities of station members. Tourist themes have already been covered in previous sections. Thus, the statistics for the Priroda hut (Sec. 4.2.11.) refer predominantly to overnight stays by scientists but also include visits and overnighting by station personnel visiting the hut in their free time. Free time activities of personnel also play a role in the winter use of the Region (Sec. 4.2.15.) and in traffic (*e.g.* tourist flights Sec. 4.2.14.3.).

Station members can, in this respect, have the same potentially harmful effects as any other tourists and may disturb or damage the abiotic or biotic environment (Headland, 1994; Riffenburgh, 1998). We have thus, in the current study, attempted to investigate the spatial and temporal leisure behaviour of station members.

Tourist enterprises with and without IAATO membership visit the region in order to show their customers the research stations and the concentrations of birds and seals. Tourist numbers in the region have further increased due to the recently introduced "fly and sail" cruises to the Fildes Peninsula using the Chilean airport, and the possibility that now exists of evacuating seriously ill or injured people through this airport (ATCM, 2006f). Also characteristic of the region's tourism is the use of the Chilean, Russian and Uruguayan stations for the overnight accommodation of tourists (ATCM, 2006i).

The private tourist enterprise "Aerovías DAP" (DAP) flies into the region with small airplanes (*e.g.* King Air, Dash 7) for stays of one to several days. These tourists stay overnight in the Chilean airport hotel (Hostería), in station accommodation or tents.

LAN airlines offers overflights of the Antarctic Peninsula by Boeing 737-200 and the routes of these flights in the South Shetland Islands vary depending upon weather conditions (ATCM, 2006i). Tourist air traffic is described in detail elsewhere (Sec. 4.2.16.3.). Helicopter operations in the study area were largely logistic rather than for tourist purposes. There have been, however, isolated tourist flights with helicopters from the airport and from supply ships. DAP has flown tourists into the Fildes Region using light aircraft and from 2003/04, DAP has also operated a helicopter for local flights.

Ship tourism has clearly varied over recent years (Sec. 4.2.17., <u>www.iaato.org</u>). These changes were caused, according to numerous reports from lecturers and expedition leaders, by the absence of attractive landscape paired with the clearly visible human

influence in the area. Just in the last two years, however, the tourist value of the Fildes Region has been increased. This is particularly the result of improved waste management, additional tourist attractions (building of a church) and extended transportation logistics (airport development, fly-sail cruises, and medical evacuation). Apart from classical nature tourism, with short visits to areas of natural interest, independent travellers have organised mountain tours, glacier hiking and a hot-air balloon flight in the region. Marathon races have already taken place on Fildes Peninsula several times and, as an example, the run of 2005 is described in the next section.

4.6.2.2. Marathon

Marathon races have been organised for several years on the Fildes Peninsula by the company "Antarctica Marathon & Half-Marathon". In the 2004/05 season an event was offered and staged and run successfully on 26 February 2005 under favourable weather conditions.



Fig. 4.6.-2: Preparation of the course on the day before the marathon on the Fildes Peninsula. Red tags mark the distances (white arrows, photo: Buesser)

The planned course was marked out by the supervisors the day before the event with red pennants marking the edge of the course (Fig. 4.6.-2). The total length of the course was just 10.5 km and the marathon was therefore run as several circuits of the course. Start

and finish were in the Russian station, where changing facilities were also provided. The course lay mostly on the network of tracks between the Chinese and Uruguayan stations but also included a stretch on the Collins glacier up to \sim 500 m.

The marathon participants were brought to the region by the ships "Akademik Ioffe" and "Akademik Sergej Vavilov" which anchored for one night in Maxwell Bay before the run.

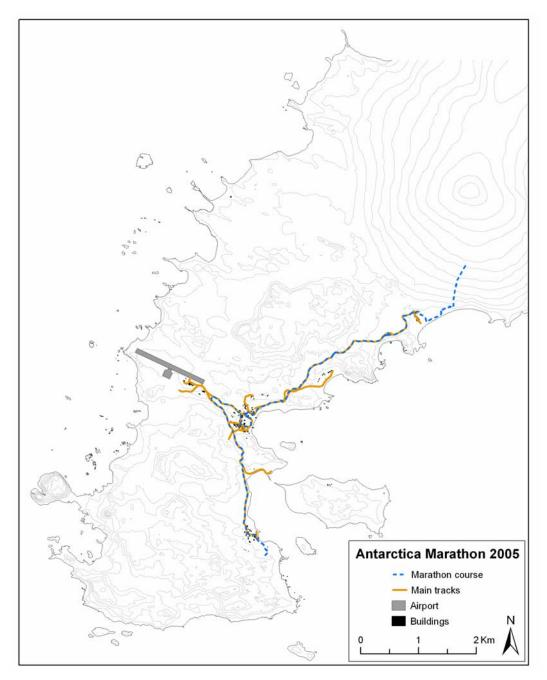


Fig. 4.6.-3: Course of the marathon on the Fildes Peninsula, February 2005

All the marathon activities took place on 26.02.2005 between 7:30 and 18:30. The participants divided into two groups, 176 people who ran the full marathon and 36 who completed the half-marathon. Altogether 72 women and 147 men took part and they included six Chileans and a Russian from the local research stations. The participants were between 23 and 77 years old and of 14 nations. All participants adhered to the marked route and therefore there were no negative influences on the environment caused by going onto vegetation or disturbing breeding birds. After the marathon closed no pennants or other articles were left behind along the course.



Fig. 4.6.-4: Start of the marathon in the Russian station Bellingshausen, Fildes Peninsula, February 2005 (photo: Buesser)



Fig. 4.6.-5: Marathon runners on the track between the Chinese and the Chilean stations, Fildes Peninsula, February 2005 (photo: Buesser)

4.6.2.3. Use of space by visitors

The investigation of space use behaviour by visitors in all terrestrial areas of the Fildes Region demonstrated a concentration in and around the station grounds, on the official roads, and in the areas of attractive fauna and flora preferred by visitors (Fig. 4.6.-6). The results from the questionnaire given to station personnel (Sec. 4.7.) and from our own observations confirmed the preferential use of the existing track network and the rarity of hikes "willy nilly" across the landscape.

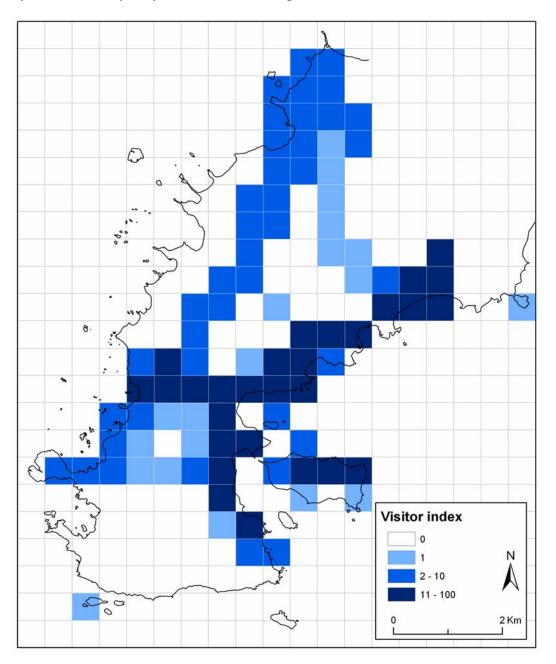


Fig. 4.6.-6: Use of space by people on foot in the Fildes Region as represented by the visitor index

Station members most frequently go for short walks on the beach in the vicinity of their own stations, and this leads to high values of the visitor index along the east coast (Fig. 4.6.-6). Ardley Island is a popular goal because of the penguin colonies along the tourist zone at the north beach. The west coast of Fildes Peninsula offers vegetation-rich bays with seal haul outs and an attractive backdrop of steep coastal cliffs. The isolated high values of use around the Russian field hut "Priroda" results from the several routes that lead to this hut. Visitors walk either along the west side of the Peninsula from the airport towards the northeast or use the established track from the Uruguayan station, parallel to the glacier, in a northwesterly direction (see Fig. 4.6.-6).

Visitors climbed on the glacier only during the marathon. Station members also only infrequently walk on the glacier, as the danger of accident is considerable because of the large crevasses in the summer.

4.6.3. Influence of tourist activities

Knight & Cole (1995) developed a conceptual framework to classify the impact of tourism activities on flora and fauna. An initial section results from interactions with animals and plants. Humans may kill individual organisms by hunting, fishing, or simply by just treading on things. However, watching animals, hiking, and boating, can also be enormously disturbing for animals even if they do not remove any animals from their habitat (Knight and Cole, 1995). A further section probes whether animal reactions to tourist activities are direct or indirect. Direct reactions point to behavioural changes (also Sec. 4.5.10.), for instance, longer flight patterns or interrupted foraging by birds. Physiological changes, too, combined with stress, can have a negative impact on reproduction and individual's very survival. These direct effects can result in changes to the distribution, numbers and diversity of species (see also Sec. 4.5.). Among the indirect consequences of tourism is that viewing the groups of animals can attract predators. Thus startled parents can abandon their young or visitors can disrupt a penguin nursery making it easier for predators to pounce.

Only in the past 10 years have a number of studies made on the impact of visitors to the Antarctic and Sub-Antarctic. These have concerned themselves with quantifying disruption (above all to birds), the short- and long-term effect of tourism on populations, and with effective management. Studies on Antarctic penguins in particular have revealed the effects of human activities on populations (*e.g.* Woehler et al., 1994; Fraser & Patterson, 1997), in colonies (Nimon & Stonehouse, 1995; Stonehouse & Crosbie, 1995; Cobley & Shears, 1999), and on individuals (*e.g.* Culik & Wilson, 1995). There were differences between places and between species but also similarities depending on

previous experience of human activity, the strength of the stimulus and the distance of the animals from the stimulus. In recent years other seabirds have been increasingly investigated (Weimerskirch et al., 2002; Martin et al., 2004; Harris, 2005; Holmes et al., 2005; Pfeiffer, 2005; de Villiers et al., 2005; de Villiers et al., 2006).

4.6.3.1. Effects in the Fildes Region

Observed and conjectured effects are presented in the following specifically for the Fildes Region (Tab. 4.6.-1, see also Harris, 1991a, b; Pfeiffer & Peter, 2003).

Tourists travel by ship and plane to the Fildes Region. To some extent changing weather conditions can lead to dangerous situations that could result locally in environmental catastrophe (plane crash or shipping accident). In the area under study there have already been several ship and boat emergencies but so far no tourists have been involved. Unproven, but suspected, is the leakage of small quantities of oil from cruise ships, yachts and their zodiacs and effluent into the marine ecosystem of Maxwell Bay.

Whale watching from ships or small boats is rare in the region but when it occurs it can disturb marine mammals. Direct contact, with the possibility of injury (ATCM, 1999b) and behavioural changes among animals were observed only outside the Fildes Region (Richardson et al., 1995; Williams et al., 2006).

Studies have shown that visits to the breeding and nesting grounds of seabirds and seals in the region, as well as low-flying helicopters and planes, increase heart rate and cause behavioural changes in Southern Giant Petrels and skuas (Pfeiffer, 2005; Sec. 4.5.10.). We assume also that tourism has had effects on individuals and populations of other species (Sec. 4.5.). However, these were not explicitly examined.

Due to slow growth rates, vegetation was not investigated in the context of tourist activities (Sec. 4.5.14.). The unintentional introduction of foreign species was examined in greater depth (Sec. 4.5.15.). The expected growth of tourism in the region, especially in the context of coordinated air and shipping schedules, increases the risk of introducing non-indigenous organisms.

It is known from various on-site accounts and observations over past decades that fossil and mineral deposits in the Fildes Peninsula have been visited, and collected from, not only for scientific surveys.

All visitor activities on land can adversely affect fauna and flora, historical values, and scientific/logistical activity (Sec. 5.2.). The various tourist, scientific and logistical activities in the Fildes Region overlap to some degree in time and space (Sec. 5.2.1.6.).

Impacts on	Results/Effects (general)	Impacts in the Fildes Region			
Ecosystem (marine)	• pollution	Oil films often seen Rare (once in last 10 years)			
	shipping accidentsanchor damage to the ocean floor	Damage possible (Sec. 4.2.17.)			
Ecosystem,	• disturbance of fauna by visitors, landings, air traffic etc.	Study of visitor and air traffic (Pfeiffer, 2005)			
Communities Species	• effects on habitats and micro-environment, for instance	Effects not studied			
Habitats	 introducing foreign species disturbance to marine organisms - <i>e.g.</i> noise of motors and vessels 	Effects not studied			
Atmosphere	 air pollution from aviation and shipping noise (human and technical) 	Not studied Noise frequent from station operation and traffic Sec. 4.2.9.			
Habitat, Communities (Soil/Vegetation)	 damage to vegetation from vehicles trampling of native species	Many old and new vehicle tracks Sec. 4.2.14. Damaged by walking			
	• introducing of foreign species	Sec. 4.5.14. Alien grass species detected Sec. 4. 5.15.			
Landscapes	 damage or disturbance to natural scenery introduction of foreign materials collections of natural objects 	New infrastructure by constructions Sec. 4.2.18.			
	 visual impact, including graffiti, waste, damage to historical sites 	Mineral/fossil collecting Waste chart see survey Secs. 4.2.1. & 4.2.2.			
Science and logistics	 disruption to scientific schedules using scientific materials diversion of station personnel to greet and 	Visitor tours change schedules Using station personnel, partial hospitality for tourists but as a			
	 urversion of station personner to greet and accompany tourists using resources for tourist hospitality 	response to gifts of foodstuffs			

Tab. 4.6.-1: Consequences of tourist activity in general and specifically for the Fildes Region

4.6.4. Visitor management

Concerns about the potential damage caused by tourist activity reflect the desire to protect the Antarctic and above all to preserve its wilderness character and allow scientific work to proceed undisturbed. In the definition of EP to the Antarctic Treaty, the continent is a "natural reserve devoted to peace and science". However tourism, along with scientific programmes as well as NGO activities, are recognised in the Antarctic as peaceful forms of use.

Temporal constraints on scientific and logistical work due to tourism are nevertheless unavoidable. Unforeseen changes to traffic and visitor numbers as a result of rescheduled programmes, emergencies on board ship with passengers having to be flown out in consequence, have partly inhibited exact forward planning. Scientists repeatedly act as guides to tourists on Ardley Island and on the stations. In addition, station personnel have been used as guides, a duty only to be called upon in exceptional circumstances according to the catalogue of activities. Since tourist visits are also seen as welcome diversions for station personnel, they are approved of in most cases (questionnaire to personnel, Sec. 4.7.). Disruption by tourism at open-air sites of scientific work is not known to us.

Since tourist numbers have exceeded the number of scientists and logistical personnel working in the Antarctic in recent years, limiting tourism and the need for more regulatory tools are increasingly under discussion (*e.g.* ATCM, 2002b, 2003, 2006a, b; ATCM from: Recommendation IV-27 (Santiago, 1966) to Resolution 2 (2006) – ATCM XXIX, Edinburgh). Current tourist-related themes focus on reducing the cumulative effects (ATCM, 2006g & h). Certain site-specific guidelines and zone markers are used by IAATO and Treaty Parties as a basis for a solution (ATCM, 2003b).

Before leaving for their first tour of duty in the Antarctic, in most countries station members are instructed in what to do and how to behave to minimise negative impacts on the environment. However, the information and materials provided to tourists on the spot, and the control mechanisms applied locally, are incomplete. In consequence, recommended minimum distances may often not be observed (Riffenburgh, 1998; and this study). Guided tours by scientists and scientific lectures in the stations are suitable means of raising visitor awareness of environmental issues (our observations). Detailed suggestions for improving visitor management are given in Secs. 6.2.5. to 6.2.8. and in Appendix 5.

4.7. Opinion survey to station members

The questionnaire form presented above (Sec. 3.6.) was voluntarily completed by 216 station members in all local stations of the Fildes Region. Station members include both station personnel and scientists at the station. Station size is also reflected in the proportion of those who participated (Fig. 4.7.-1).

In the first field study 2003/4, 39 station members (17 from Chinese, 22 from Russian stations) completed the questionnaire. Taking part in 2004/5 were 52 members of the Chilean stations Escudero and Frei, 17 Chinese, 11 Russians and 10 Uruguayans. In the final survey all Chilean stations took part for the first time – that is, in addition to Frei and the research unit Escudero, questionnaires were sent to the naval station. This resulted in the large number of Chilean participants in relation to personnel from other stations of the Fildes Peninsula.

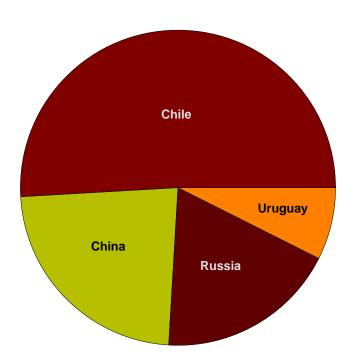


Fig. 4.7.-1: Proportion of the personnel from each station who responded to the questionnaire (n = 216)

Thus all local stations took part in the opinion poll and thanks to the high response (> 80 % participation in all stations, except for ~40 % in Frei) representative results could be computed.

Tab. 4.7.-1 shows the gender and age breakdown, the proportion of scientists to station personnel and the duration of the participants' tours of duty. As in other regions of the Antarctic, the proportion of women is relatively small. The majority of station personnel are aged between 25 and 44. Composition of personnel draws on civilian and military sources, carrying out various technical and administrative tasks. One fifth of station members are scientists. The number of those working in Antarctica for the first time is remarkable (Tab. 4.7.-1).

Category		% proportions of sample			
		(<i>n</i> = 216			
Gender	Male	94.9			
	Female	5.1			
Age	15 – 24	4.2			
	25 - 34	43.1			
	35 – 44	29.2			
	45 – 54	17.1			
	55 - 64	2.8			
	> 64	0.9			
	Not known	2.7			
Occupation	Scientist	20.4			
	Station personnel	75.5			
	Not known	4.1			
First time in Antarctica		61.1			
Several tours		39.9			
Already overwintered		19.9			
Worked in several stations		19.4			
Means of arrival	By plane	80.6			
	By boat	19.4			

Tab. 4.7.-1: Demographic and other parameters of the personnel from stations on the Fildes Peninsula who took part in the questionnaire

Some 62 % of those surveyed said they were there because they wished to visit such a special place as Antarctica. Other considerations were better pay compared with the home countries and carrying out special projects, especially scientific ones (Fig. 4.7.-2).

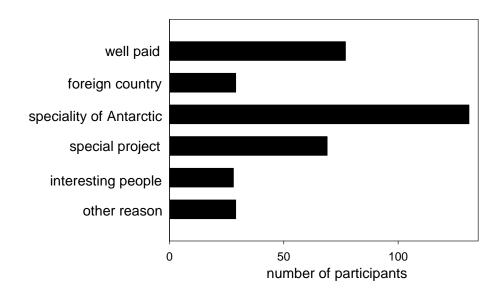


Fig. 4.7.-2: Reasons given for stays in the Antarctic (n = 211, more than one answer in some cases, 82 % of those questioned gave one or two reasons)

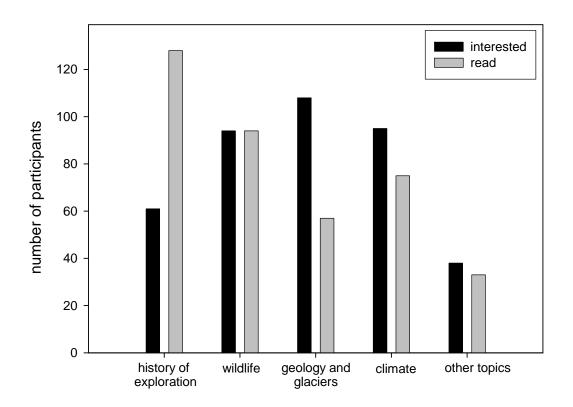


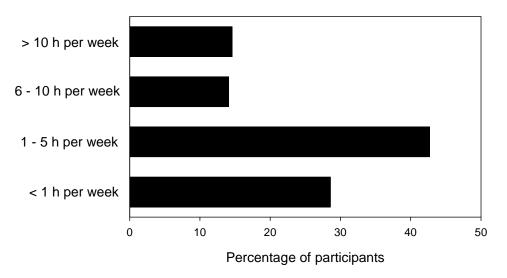
Fig. 4.7.-3: Presentation of the interests of station personnel and of what they have already learned from reading about various themes specific to the Antarctic (n = 214)

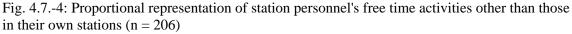
The majority of station personnel surveyed were interested in Antarctic phenomena such as animals and plants, climate and history, and were correspondingly informed (total 71.8 %, in Fig. 4.7.-3 divided into individual aspects). In particular, the old hands who had been back repeatedly had acquired far more specialist knowledge compared with the newcomers (likelihood ratio chi-square test: $X^2 = 18.4$; p < 0.001; n = 214). The scientists were somewhat 'better read' than the station personnel ($X^2 = 8.77$; p = 0.012; n = 214).

Some 71 % of station members surveyed spent up to five hours a week of their leisure time outside the station. Almost one third spent more than six hours outside their own station (Fig. 4.7.-4).

The majority said that in their leisure hours they went walking, either occasionally or invariably with others (n = 182; 52 % with others; 3.8 % always alone; 44 % with others or alone).

Answers to queries about the frequency and nature of leisure activity underscore the importance of natural spaces near stations (Fig. 4.7.-5). Over 75 % said that during their free time they at least once a week spent time outside the station watching animals, going for walks or visiting other stations. Beaches were visited most frequently, followed by animal watching and the chance to visit other stations. On their walks the majority always (37.8 %, n = 150) or mostly (49.4 %) stayed on official roads and paths.





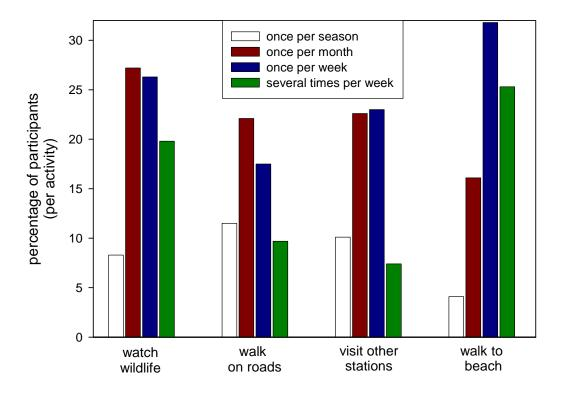


Fig. 4.7.-5: Temporal distribution of four possible types of free time activity by station personnel other than those in the immediate area of their own stations (n = 216)

The results of the survey of station members in respect of their ideas and recommendations regarding various management issues in the Fildes Region are summarised in Tab. 4.7.-2. A clear majority considered behavioural rules for periods spent outside the stations to be necessary. Clear too was the rejection of unlimited use of natural spaces by station members and the agreement to the selection of certain animal groups to photograph and observe at close range. Definitely approved were guidance of station members on Fildes Peninsula and Ardley Island (apart from the existing infrastructure connecting the stations), displaying informative material in the stations, and setting up displays highlighting the Antarctic's variety of species and local environmental concerns. A majority was also in favour of marking the more attractive nature trails for visitors. Although providing special privileges for station members as opposed to tourists received some support, the majority rejected the suggestions put forward (reducing minimum distance to the animals, permission to collect small souvenirs in nature, identification of areas for angling). A higher proportion of neutral answers were given to questions on tourism. Thus an equal number of respondents were

for and against increasing tourist events and the provision of tourist accommodation in the stations (Fig. 4.7.-2).

Tab. 4.7.-2: Results of the enquiry questionnaire on various aspects of management. The number of respondents in the categories "strongly disagree" and "disagree" are combined as are the numbers in the categories "strongly agree" and "agree". The trends are analysed by chi-square test on the results against the expected values if there is no trend (50 % disagree, 50 % agree) and results significant at p < 0.05 are emphasised.

Statement	% of sample disagree	% of sample agree	X ² value	p - value
No need for behavioural rules for station personnel outside stations	81.0	14.8	98.79	0.000
Personnel should be free to go into all areas	66.2	30.6	28.37	0.000
Station personnel should be allowed to visit some animal groups to photograph and observe at closer range	59.7	37.5	10.97	0.002
On Fildes Peninsula marked paths should lead to areas with interesting animals, plants and landscapes	34.7	52.3	7.68	0.007
Information boards should inform on species present and environmental problems	11.6	77.8	105.95	0.000
Personnel on Fildes Peninsula should be guided when they leave official paths	23.1	57.4	31.47	0.000
All visitors to Ardley Island should be given an introduction to indigenous flora and fauna	5.6	86.6	153.89	0.000
Informative material on local species and environmental problems should be displayed in the station	4.2	92.1	173.56	0.000
Behavioural rules for personnel should differ from those in force for tourists (3 examples follow)	33.8	41.2	1.58	0.23
Example 1: personnel should be permitted to view animals from less than 5 m	49.5	33.8	6.42	0.015
Example 2: personnel should be allowed to take small souvenirs of their stay in Antarctica from nature	57.4	25.0	27.53	0.000
Example 3: there should be official angling sites for personnel in the surrounding area of Fildes Peninsula	53.2	26.4	19.56	0.000
More tourists should visit the stations	42.6	24.5	10.49	0.002
Events such as marathon runs should happen more often	34.3	24.5	3.47	0.07
Tourists should be allowed to overnight in the station when there is sufficient room	34.3	36.6	0.16	0.73

Some 70 % of station members surveyed know with national guidelines for visitors to the Antarctic, and 82 % were afforded the opportunity to participate in presentations on behavioural guidelines on approaching animals and plants in the Antarctic. Almost all of those surveyed (98 %) were in favour of on-the-spot talks, in the Antarctic, by scientists on the region's flora and fauna.

High participation in the survey means that for the first time a body of opinion representative of Fildes Peninsula members is available, and this can and should be incorporated into future management projections. Although station members spend several months in Antarctica, little interest was expressed in less restrictive behavioural guidelines in nature for them as opposed to tourists.

The high proportion of newcomers among station personnel is of special significance for future management decisions especially in view of the fact that these people lack experience in dealing with Antarctic conditions. A majority favoured providing information in the stations, setting up informative displays near stations, and presentations by scientists on flora and fauna and local environmental issues. Thus basic information on the fragility of nature could be provided at relatively little expense jointly with the instruction already provided to all station members. Favoured too were guided tours by biologists in addition to the existing framework of the management plan for the ASPA No. 150.

Half of those present on repeated tours of duty were overwintering, which should sharpen the focus on human activity throughout the winter. Whereas negative impacts of human activity on flora and fauna – for instance, travelling overland and visiting animal groups – are less severe due to snowfall between March and October, they should nevertheless feature in the body of informative material provided.

The survey's findings on the temporal and spatial aspects of station members' leisure activities underscored the importance of providing natural space near stations and maintaining it properly. The direction that should be taken in forward management planning can be gleaned from opinions expressed regarding the inclusion of oft-frequented beaches and animal groupings in the zoning system, the creation/marking of recommended nature trails and the need to observe and, if necessary, curtail tourist visits.

5. Risk Analysis for the Fildes Region

5.1. Identifying and Evaluating the Protection Targets

Evaluating whether a locality deserves protection requires the identification of values and environmental goals. By values is meant an assessment of the importance of the locality for human needs and by environmental goals is meant a description of the desired environmental conditions.

Article 3, Annex V of the Protocol on Environmental Protection to the Antarctic Treaty (hereafter "Protocol") contains guidelines for designating an "Antarctic Specially Protected Area" (ASPA). When seeking to assess whether an area merits protection, a clear definition is required of which values are to be protected in the Antarctic. These values are listed in Annex V, Art. 3(1), of the Protocol, and include the environmental, scientific, historical, aesthetic and wilderness characteristics of the area. The *Environmental value* describes whether an area contains physical, chemical or biological features that are either unique to or representative of the Antarctic environment (see SCAR, 2001). If the area contains geological, geomorphological, palaeontological or biological features of scientific value. This value is already widely protected by the ASPA instrument. *Historical value* is given by features or objects relating to occurrences, experiences, and places that have been important for human activities in the Antarctic. So far the historic values aroused relatively little scientific interest (ATCM 2007e).

Aesthetic value arises when visitors experience the area as attractive and appealing. *Wilderness value* of an area is indicated by the absence of human traces. In addition, in recent years *tourism value* has attracted increased interest. This value could be quantified by the number of tourist attractions, accessibility, and by the costs associated with visits. The area is worthy of protection if it is considered to contain or represent one or more example of the values listed.

The environmental value of the Fildes Region arises primarily from the occurrence there of special biological communities (assemblages of animal and plant species, especially on Ardley Island, Sec. 4.5.), near threatened species such as the Southern Giant Petrel (Sec. 4.5.) and the occurrence of fossils. The environmental value of the region is also reflected in its selection as an Important Bird Area (IBA), the designation of which is currently being discussed by SCAR-GEB and BirdLife International. In addition to the locality already protected under ASPA No. 125, there are also other fossil locations in the region (Sec. 4.4.). Scientific value can also be demonstrated by the considerable number of international research programmes in the region.

Several long-term studies commenced with the founding of the research stations. These studies include the monitoring of selected seabird species (Sec. 4.5.), collection of meteorological data by AARI, atmospheric measurements by INACH and environmental analyses by IAU. These and other middle- and long-term field research projects require intensive cooperation between scientists working in the region in order to minimise spatial and temporal conflicts between researchers. Historical value is indicated by the identification of two historical monuments (HSM Nos. 50 and 52). In addition to these sites, remnants of a wrecked ship have been found on Suffield Point in Maxwell Bay. These lie on the beach in front of the Uruguayan Station Artigas (ATCM, 2004c; Fig. 5.1.-1).



Fig. 5.1.-1: Remnants of a wrecked ship on the beach south west of the Uruguayan station Artigas (Photograph: Buesser)

Attractive wilderness landscapes can be found far away from the research stations, particularly in the coastal areas of the study area. The greatest visitor activity is concentrated, however, at a few easily accessible bays and viewing points (Secs. 4.2.15., 4.5.10. & 4.6.). Tourism in the region is predominantly focused on visiting research stations and on visiting the penguin colonies on Ardley Island. The knowledge of station personnel is developed through specialist talks by scientists on site. In addition, school children can learn more about the Antarctic over the internet

through an environmental education project funded by Coca Cola and established in the Russian station.

We have combined the values available for the Fildes Region and assessed them as "limited", "intermediate", or "high" in comparison with other Antarctic localities (Tab. 5.1.-1).

Tab. 5.1.-1: Estimation of protection worthiness of the Fildes Region on the basis of available values. Value or importance for the Antarctic categorised as 1 = ``low'', 2 = ``medium'', 3 = ``high''

Value category	Special values in the region	Ranking
Environment & nature	Threatened bird species and species-rich plant and animal communities (particularly on Ardley Island), occurrence of fossils	2
Scientific	Research over the whole area but particularly in ASPA No. 150, several programmes of various nations	3
Historical	HSM Nos. 50 and 52, old ship wreck	1
Aesthetic	Windswept and precipitous west coast compared to the gentler east coast	2
Tourism/ Environmental education	Research stations, sea bird colonies, informational presentations for station personnel, development of an educational product for schools	2
Wilderness	Coastal areas far from the research stations and Ardley Island largely pristine	2

The rating of the environmental value arises from both and the relatively large number of sea bird species and from the occurrence of fossils. Thirteen of the maritime Antarctic's 17 bird species breed in the region. We nevertheless assess the environmental value as "intermediate" because the region contains no conspicuously large sea bird colonies that would merit protection (Tab. 5.1.-1).

The scientific value is "high" because the natural features of the locality provide opportunities for a wide range of studies; zoological, botanical, glaciological, palaeontological, geological and geomorphological. This variety of possibilities was one of the reasons for siting four research stations on the Fildes Peninsula whereby intensive knowledge transfer and international cooperation are stimulated.

Despite of the existence of two HSMs in the area the historical value has attracted scarcely any attention as yet and so is categorised as "low".

A more detailed way of assessing whether a locality should be protected is to assign a scale of values to each asset to be protected, *i.e.* to specify categories of protection and evaluate these in terms of particular quality (SCAR, 2001).

We therefore evaluated the importance of the region's assets to be protected by the following quality criteria: "representative character", "ecological importance", "diversity", "science and monitoring" and also "tourist appeal" (Tab. 5.1.-2).

Quality criteria	Representative character	Ecological Diversity importance		Science & monitoring	Tourist appeal	
Assets to be protected						
Ecosystems	1	1	1	2	1	
Species communities	3	2	1	2	3	
Species	3	3	2	3	2	
Habitats	1	1	1	1	1	
Geological structures	2		2	2	1	
Landscape	1		1	1	1	
History	1			1	1	
Wilderness	1	2	1	2	2	
Aesthetic	2				2	

Tab. 5.1.-2: Matrix of assets to be protected and values for the Fildes Region in terms of Antarctic-wide quality criteria. Value categorised as 1 = ``low'', 2 = ``medium'', 3 = ``high'' (after SCAR, 2001)

Highly representative, for example, are the mixed colonies of the three *Pygoscelis* species and the species rich carpets of plants on Ardley Island which are both special species communities. Likewise highly representative, are the many colonies of Southern Giant Petrel (a near threatened species) on smaller islands in the region (Tab. 5.1.-2). These special communities are also of interest to scientists and visitors. However, in comparison to other Antarctic regions, the region does not have particularly exceptional habitats, ecosystems or landscapes. The history of the region is of comparatively limited scientific interest. Neither is the history incorporated into museums or brochures as is the case for other representative areas of the Antarctic.

5.2. Risk Analysis

The signing of the Protocol in Madrid (EP) in 1991 and its incorporation into national law (e.g. AUG in Germany since 1998 into force) arised decisive progress in producing guidelines to minimise the potentially negative impacts of human activities on the Antarctic environment.

The uniqueness and the sensitivity of the Antarctic ecosystem result from three particular causes. The first is its relatively simple structure (*e.g.* Lewis-Smith, 1990; Convey, 2006b), and its consequently smaller capacity to buffer disturbances compared to many-layered ecosystems (Hempel, 1985). The second cause is the special adaptations of Antarctic organisms to the conditions under which they live (Convey, 2006a), adaptations that to a degree restrict the flexibility of their responses to anthropogenic disturbance (Arntz & Gallardo, 1994). And the third is the slow rate of matter cycling due to the low temperatures (Clarke, 1990) and the frequent scarcity of liquid water (Kennedy, 1993).

The Protocol requires all signatory parties to evaluate the environmental stress caused by scientific, logistic, and tourism in the issues for which they are responsible. In an environmental impact assessment, the outcomes of such activities are classified into three categories depending on the nature of their suspected effects. The lowest category (1) covers activities with less than a minor or transitory impact, (2) covers activities with minor and transitory impact, and (3) those whose impact is more than minor and transitory (Protocol, Art. 8(1)). Carrying out an IEE in category (2) or a CEE in category (3) provides greater clarity for planned human activities and a more precise evaluation of the risks, in case of CEE even with international participation.

Analysing the risks of anthropogenic threats to Antarctic areas and their assets to be protected can strengthen or weaken the need for their protection. It is consequently necessary to identify not only the current but also the potential threats. The simple presence of important value categories does not necessarily lead to an area being given protection. The effect of human activities on different values depends on the intensity, duration and extent of the activities. When unacceptable and unquantifiable risks exist, management shall include specific counter measures and protection strategies (SCAR, 2001).

The main aim of this project was the preparation of scientific data on the assets to be protected and on the intensity of human activity. The threat analysis is based on this data and interprets it in the form of a risk evaluation. This evaluation is, in turn, a prerequisite for establishing the need for management measures. A threat analysis is defined as a process of qualitatively and quantitatively evaluating risks (Suter, 1993), *e.g.* the risk of damage to flora and fauna by diverse human activities. Such an analysis

compares the human influences to the other background risks to which flora and fauna are exposed. Ideally this should involve calculations and models containing uncertainty parameters (such as those relating to variation in phenotype, demography, spatial distribution, and environmental conditions). However, there is often too little data available for determining the complex relationships between natural and human influences. Local and regional evaluation is made possible, however, by using indicators and comparisons between localities suffering different disturbance intensities. The results of all counts and observations of animals and plants, and their spatial and temporal patterns are presented (Sec. 4.) along with assessments of human activity. It is, of course, difficult to quantify exactly the effects of human activities on individuals and populations because activities act in different ways. We consequently use the predictability, frequency and intensity of activities to determine the effects of disturbance on animals or of damage to vegetation by construction, visits or vehicles.

5.2.1. Sources of anthropogenic disturbance and their effects

5.2.1.1. Research stations

During the last 50 years several research stations and field huts have been built in the Fildes Region and subsequently extended (Sec. 4.1.). The direct consequences of this have been land occupancy, noise and intense human activity (Sec. 4.2.) which have caused brood losses and shifts in the location of sea bird colonies (Secs. 4.5.1., 4.5.2. & 4.5.4.). Further consequences have included changes in the ground characteristics (*e.g.* compaction, heavy metal contamination, amongst others; see Sheppard et al., 1994; Zhao & Xu, 2000) and in plant communities (*e.g.* Adamson & Seppelt, 1990; Green & Nichols, 1995; Lewis-Smith, 1996; Zhao & Xu, 2000). Continual use of these areas impedes regeneration processes.

At the beginning of the study there were still open waste storage sites around the stations and these produced severe ground contamination (Secs. 4.2.1. & 4.2.2.). And at many stations organic kitchen waste is still available for skuas and gulls (Sec. 4.2.4.). Use of this food resource may not only reduce chick growth and survival but also carries a high risk of introducing disease into local populations (Hemmings, 1990; Wang & Norman, 1993; Wang et al., 1996; Reinhardt et al., 2000; ATCM, 2001a). Oil contamination was detectable in places in station grounds and along roads and tracks and was particularly concentrated around the fuel depots (Sec. 4.2.5.). However, the effects of such local contamination on the flora and fauna were not investigated in this study. Extensive pollution with oil can produce severe consequences for the surrounding flora and fauna (Sec. 4.2.6.).

The influence of station activities on coastal ecosystems in the Fildes Region is still very insufficiently investigated and the intensity of the local effects of waste water and waste is unknown (Sec. 4.2.).

Large scale construction on Fildes Peninsula was indeed preceded by IEEs (building of a church, Sec. 4.2.18., and of the runway, Sec. 4.2.19.). Nevertheless, in both cases, the attention actually given to environmental protection during construction was insufficient.

The multiplicity of human activities at the stations also presents varied future dangers to the surrounding flora and fauna. Further station extension would have particularly negative consequences because they would affect previously undisturbed and uncontaminated land.

5.2.1.2. Traffic

The use of vehicles in the area poses no great danger so long as they stay on the existing roads and tracks. However, new routes are continually being formed such as that in Valle Klotz, south of "Priroda" hut, where enormous damage has been inflicted on the local vegetation, particularly in the last two years (Sec. 4.5.14.).

In the course of the study, air traffic was recorded on up to 76 % of days on which observations took place, *i.e.* aircraft are frequently used for logistic operations in the study area (Sec. 4.2.16.). Air traffic in breeding areas can elicit anti-predator behaviour because Antarctic predators of terrestrial prey frequently attack from the air. Therefore, strong physiological reactions or even behavioural alteration can be expected in seabirds when aeroplanes or helicopters deviate from the main flight paths and operate over breeding areas (Sec. 4.5.10.).

The amount of shipping in the area increased continuously during the study period with shipping recorded on 44 % of days when observations were made in 2003/04 but 85 % of observation days in 2005/06 (Sec. 4.2.17.). This increase also raises the risk of breakdowns and accidents even though safety standards for ships in the Antarctic have been raised through national legislation and international agreement. Particularly to emphasise in this respect is MARPOL, the International Agreement on the Prevention of Marine Pollution by Ships. Ships are relatively environmentally friendly compared other forms of transport because they use relatively little fuel compared to their load capacity. So far, CO_2 emissions from ship and boat engines have been minor relating the number of ships with the used shipping area (Enss et al., 1999). However, the number of ships will no doubt increase because climate warming has already led to a shorter period of sea ice cover in Maxwell Bay. Ships and boats (including zodiacs) can therefore be used for a greater part of the year.

5.2.1.3. Introduction of alien species

The danger of alien species spreading in the Antarctic is high because human activities are increasing and there is a high concentration of sea birds occupying Antarctic and sub-Antarctic ice-free areas (*e.g.* Woehler et al., 2001). Both humans and birds travel between different regions that may be several thousand kilometres apart and so facilitate the importation of foreign species. The second factor is that a large proportion of Antarctic species are endemic (*e.g.* Greenslade, 1995; Andrássy, 1998; Ochyra, 1998; Øvstedal & Lewis-Smith, 2001), even if the total number of species is relatively low, and have low competitive ability against invasive species.

So far, non-native animal and plant species have not been able to survive for long or have been quickly removed from the region (Sec. 4.5.15.). Effects on the local macro-flora and fauna to date have therefore been unimportant. However, ship, air, and land transport offer numerous opportunities for the entry of alien species because of the variety of tourist and logistic activity in the region. It must be assumed, therefore that there will be an increase in introductions of animals and plants (*e.g.* grasses) from outside the area.

5.2.1.4. Scientific activities

The wide range of scientific work in the study area has varied negative effects on the assets to be protected. Scientific field work has been carried out over practically the entire Fildes Region and presents the greatest potential for conflict with nature conservation. Such field work ranges from visits to breeding and moulting areas lasting only a few minutes to stays of several weeks in the middle of sea bird colonies on Ardley Island. The available field huts are therefore often intensively used by scientists. Transport of equipment and scientist to the work areas as well as the removal of waste is usually carried out according to the relevant guidelines (EP, ASPA No. 150 management plan).

The danger of disrupting or damaging the flora and fauna is increasingly taken into account during scientific research. Non-invasive methods are increasingly applied (CCAMLR and SCAR guidelines). For all German activities permits according to AUG must be applied for in advance. These licenses can limit what is permissible and thus have a protective effect. Penguin marking has been reduced considerably (recommendations of the SCAR Group of Experts on Birds) since research demonstrated the negative effects of wing tags (Froget et al., 1998; Jackson & Wilson, 2002; Gauthier-Clerc et al., 2004). Alternative marking methods include transponders although with the disadvantage that penguins marked in this way cannot be visually recognised.

Field work can cause limited to severe disturbance of individuals, local populations or ecosystems over short or long periods. Special investigations of the effects of human activity in Fildes Region sea birds revealed different responses in different species. Chinstrap Penguin numbers were already in decline during the 1970s and 1980s possibility as a result of human activity (Sec. 4.5.1.). This decline was not present in Gentoo Penguins. The similar decline in Adélie Penguins is more probably the result of global warming than of human activity per se because the numbers of breeding pairs declined simultaneously in colonies at several locations all along the Antarctic Peninsula. Intense human activity did, however, induce Southern Giant Petrel to transfer their breeding places to isolated islands several decades ago (Sec. 4.5.2.). However, current visits by researchers to colonies of this species can still lead to increased nest predation by skuas and so continue to have negative effects on local populations. Because where they breed, Cape Petrel, Wilson's Storm Petrel, and Black-bellied Storm Petrel have remained largely undisturbed. However, construction work destroyed some storm petrel nesting sites (Sec. 4.5.4.). The effect of human proximity on the occurrence of Snowy Sheathbills during the winter seems to be zero, or even positive (cf. Sec. 4.5.5.). Skua and gull numbers also appear to be little affected by human activity although reactions by individuals to visitors and to air traffic have been observed. Thus, more important in determining breeding success are natural factors such as food availability and major weather variation. Skuas in the area have been intensively studied by scientists for many years without there being any negative effects of this research on the breeding population (Sec. 4.5.6.). The number of breeding terns experience severe annual fluctuations but it is unclear how far these are influenced by human activities (Sec. 4.5.8.).

Pfeiffer (2005) compiled an overview of the complex effects on sea birds of human activities in the study area (Fig. 5.2.-1). Potential stressors for the animals are changes in the breeding areas because of construction work and waste disposal as well as visual and acoustic irritation caused by visitors, shipping and air traffic. How much effect these potential stressors have is reflected by the changes in the animals' habitat, behaviour and physiology. The size of these effects can be measured in terms of the number of breeding pairs, breeding success, and by physiological and behavioural investigations of the animals.

We have assessed the extent of the effects of human activity on sea birds in the Fildes Region in categories from "low" to "high" (Fig. 5.2.-1) on the basis of information from the literature and from our own research (*cf.* Sec. 4.). In recent years, the greatest dangers to sea birds have been scientific and tourist visits to breeding areas. These visits have been more frequent, more intense and covered wider areas than other possible

stressors such as over flights by helicopters and aeroplanes or habitat alteration during construction. Human activities primarily affect the birds' behaviour. Nest defence or escape behaviour have high energetic costs for the parent birds but also involve the disruption of resting and feeding periods during chick rearing (alteration of the time budget). When visits cause parent birds to leave their nests, the resulting increased predation risk and cooling of the brood can reduce the survival chances of the offspring. Occasionally, when disturbance is prolonged, these processes can lead to brood loss. The construction of the runway changed storm petrel breeding habitat over a small area and lead to the birds leaving this area. Nevertheless, these effects were more limited in duration and extent in comparison to those of human activity and occurred only once.

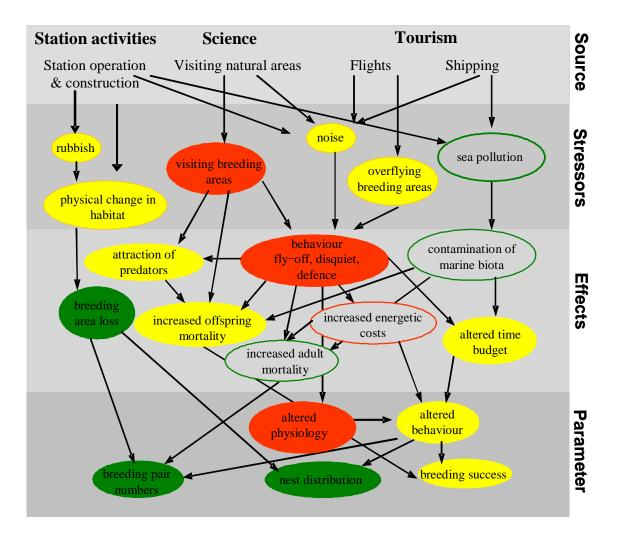


Fig. 5.2.-1: The influence of human activity on breeding birds in the Fildes Region. Investigated (filled) and suspected (open). Factors are categorised by their strength of their action (red = "high", yellow = "intermediate", green = "limited"; expanded from Pfeiffer, 2005)

5.2.1.5. Visitors

The use of the area by visitors does not pose any great danger for Antarctic assets to be protected as long as the only existing routes are used and visitor numbers remain within tolerable limits. Tourist activities in the study area have, however, resulted in some visitors approaching animals more closely than the minimum recommended distances. They have also led to visitors walking on vegetation (see also Secs. 4.5.10., 4.5.14. & 4.6.).

In order to estimate the potential spatial conflicts between the fauna and visitors an index was created from the faunal data collected (Fig. 5.2.-2). This index was then combined in a GIS (see Fig. 5.2.-3) with the visitor pressure index (from Sec. 4.6.).

This combination of indices shows greater potential for conflict in specific areas compared to others in the region. These are, for example, on Ardley Island, along roads and tracks, and near the research stations. Also included are popular visitor destinations along the west coast. The analysis indicates in particular that all visitor activity on the east side of Ardley Island where there are large penguin colonies should be confined to the narrow tourist zone. Entry to the rest of this area should be restricted to scientists.

Visitors also use numerous unmarked tracks that are not part of the official road network. The high variability in the use of these tracks, and tourists straying from them, exposes animals to unpredictable visits. Such unpredictable visits have a high conflict potential.

The concept combined air and sea tourism (Fly and Sail cruises) introduced in the region in 2003 is likely to be taken up by further tour companies in the future. It must be expected therefore that the interchange of passengers from cruise ships will increase. This will increase the visitor pressure in the area because passengers will be have to stay longer when their return trip is delayed by bad weather.

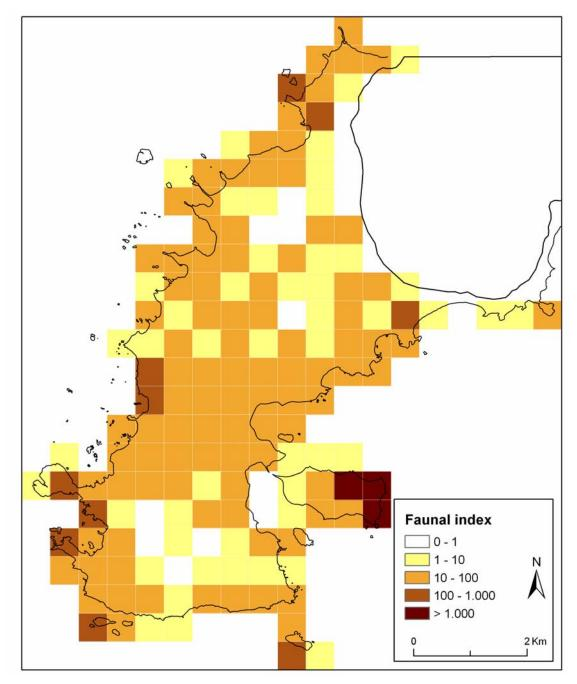


Fig. 5.2.-2: Spatial distribution of sea birds and seals in the Fildes Region indicated by the *faunal index*

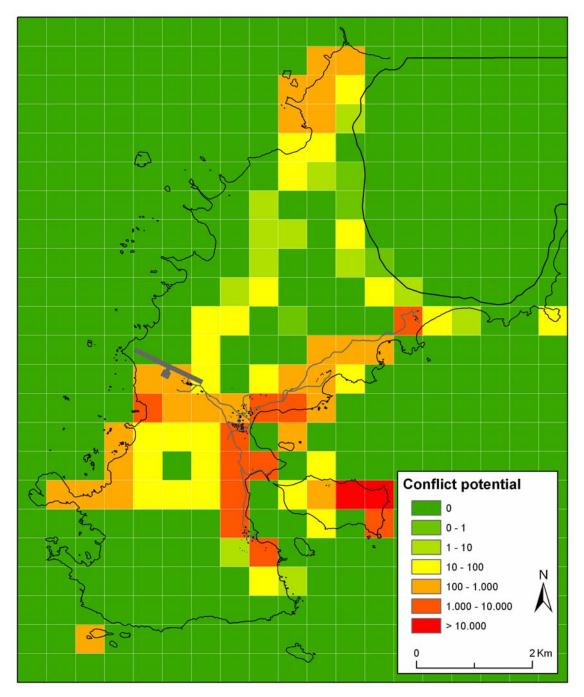


Fig. 5.2.-3: Spatial distribution of the areas of potential conflict as created by the combination of the visitor activity (visitor pressure index) and the occurrence of sea birds and seals (faunal index) in the Fildes Region (for the method of calculation see Sec. 3.5.)

There is no problem with simply visiting geological localities and the sites of fossil finds (Sec. 4.4.). The threat begins with their destruction with hammers, crowbars, and other tools, and the removal of specimens as has been documented in the area of Fossil Hill. The observed collection of fossils (and minerals) for non-scientific and also for commercial ends constitutes not only environmental damage but also, and even more so, the loss of scientific material.

Tourism in the region has not yet developed to the point where it alone represents a threat for the assets to be protected. Nevertheless, the concentration on specific nature areas by both scientists and visitors exerts direct, indirect and cumulative harm on the flora and fauna of the region. (Secs. 4.5.10. & 4.6.).

5.2.1.6. Cumulative effects

In the Fildes Region, scientific, logistic and tourist activities acting simultaneously and in combination can produce combined effects without easily distinguishable causes. An examination of the cumulative effects is therefore absolutely necessary (*cf.* also ATCM, 2006c). These effects have increased along with the continuing increase over recent years in, particularly, logistical and tourism activities in the region. This increase in cumulative effects was particularly obvious in the 2005/06 season.

This increase is made clear by considering the shipping traffic as an example (*e.g.* Sec. 4.2.17.). There has been a clear increase in the number of days when ships with different main purposes (research, logistics, tourism, and naval; Fig. 5.2.-4) were simultaneously present. During the first two field seasons there was rarely more than one ship in the bay. In the 2005/06 season, however, not only was there a greater number of ships entering the bay but they also tended to stay longer. Likewise there was a parallel increase in the simultaneous presence of different types of shipping. This had knock-on effects on land-side use of space (*i.e.* logistical activities at the research stations with or without helicopter traffic, visits to research stations and nature areas or, as the case might be, scientific research at sea).

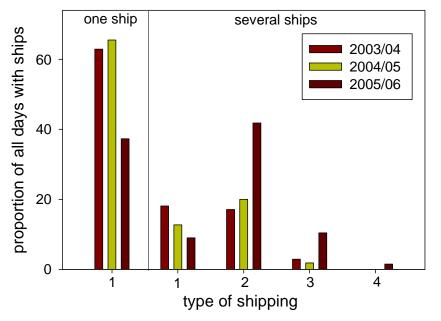


Fig. 5.2.-4: Presence of one or more ships in Maxwell Bay categorised by type of shipping expressed as a percentage of the total number of days when ships were present (the four use categories are: 1 = research, 2 = logistics, 3 = tourism and 4 = naval) (Total n = 157 days ships present; 35 of 79 days of observation in 2003/04, 55 days in 2004/05 and 67 days in 2005/06)

Pfeiffer (2005) showed that some sea bird colonies such as, for example, groups of nesting Southern Giant Petrels and of skuas and the penguin colonies in the northern part of Ardley Island were visited by scientists and visitors, and also in some cases experienced overflights by helicopters and aeroplanes at the same time.

5.2.1.7. Summarised consideration of current and future threats

Our summary of the potential environmental threats posed by human activities is presented in Table 5.2.-1. Construction, for example, had effects ranging from short-term disturbance to irreversible damage to flora and fauna. It was therefore assigned a medium to high threat potential. Gaseous emissions occur only locally, continuously from the generators but only intermittently from air, sea, and land traffic. They have not yet caused any detectable environmental damage. We therefore estimate their threat potential as limited.

The rapidity with which human activity can cause environmental damage we can infer from the available data (Tab. 5.2.-1). There is a sliding scale of damaging effects depending on the nature of the human activity and of the organism affected. Driving over vegetation only once is sufficient to provoke visible damage to the plants. Likewise, a single low altitude overflight by a helicopter raises the heart rate of a breeding bird, but it is only potentially damaging if, for example, the total number of heart rate increases has negative effects on the survival of the adult bird or of its brood. In contrast, the amount of fish currently taken by research station personnel is so small that it is unlikely to have any adverse effects on fish populations.

What we know about the effects of human activities on plant and animal population abundances varies greatly between activity types especially in respect of the comparison with natural factors. We have therefore included this as supplementary information in our tabulated ranking of current activities (Tab. 5.2.-1). The division into "insufficient" and "sufficient" takes into consideration the data collected during the current study and evidence from the associated investigation of the literature (Sec. 4.). Construction of research stations, for example, has been posited as the factor responsible for shifts of breeding area by Southern Giant Petrel (Sec. 4.5.2.). However, no research has ever been carried out at the time of construction that would allow detailed conclusions to be drawn about its effects on the behaviour of breeding birds. There has also never been as yet sufficient investigation of the possible introduction of alien species in building material.

The studies on air traffic effects (Sec. 4.5.10.) are, however, sufficient to support the designation of minimum altitudes for minimising disturbance to sea birds and seals (Harris, 2005 or Resolution 2 (2004) XXVII ATCM). The proposed minimum absolute altitude for flights (~610 m = 2000 feet; ATCM, 2006g) would also be sufficient to minimise the detrimental effects of air traffic in the Fildes Region.

The collection of fossils and minerals certainly entails a loss of material. It does not, however, cause any great potential threat for the flora and fauna except for possible treading damage to the vegetation. The categorisation "mid-term" recognises, however, that repeated visits produce "footprints" *i.e.* compacted soils and areas of dislodged stones.

High potential threats in the Fildes Region are posed in some cases by research stations activities as well as by traffic and visitors in natural areas. Because, in these areas, the environmental damage is immediately obvious, it is necessary that the implementation of existing guidelines is continually examined and additional measures discussed. Future research projects in the region must take greater account of the effects of station construction, of uncontrolled spread of waste and organic substances, and of disruption of the marine ecosystem by ship and boat traffic, and by waste water discharges.

The spatial and temporal extent of the environmental effects of various factors in the region, *i.e.* of human activities such as research station operation, visits to natural areas, air traffic, and shipping are presented (Tab. 5.2.-2). The estimation of the current environmental risks, and those to be expected in the future, are based on the results of

the present study (*cf.* Sec. 4.). Where the study provided no empirical data, the evaluation is based on the subjective evaluation of the authors and their expert knowledge.

Human activity	Threat potential for flora and fauna	Time scale of the environmental damage	Research effort on natural processes and human influences	
Station construction	medium to high	immediate	insufficient	
Waste distribution	low to medium	immediate	sufficient in part	
Discharge of organic substances	medium	mid-term	sufficient in part	
Oil contamination	medium to high	immediate	insufficient	
Gaseous emissions	low	long-term	sufficient	
Use of field huts	low to medium	mid-term	sufficient	
Vehicle tracks & road use	medium to high	immediate	sufficient	
Air traffic	low to high	immediate	sufficient	
Ship & boat traffic	low to medium	mid-term	insufficient	
Waste water discharge	low to medium	immediate	insufficient	
Visiting animal assemblages	medium to high	immediate	sufficient in part	
Treading/driving on vegetation	medium to high	immediate	sufficient	
Fishing	low	none	sufficient	
Fossil and mineral collection	low	mid-term	sufficient	
Cumulative effects	medium to high	immediate	insufficient	

Tab. 5.2.-1: Ranking of the threat potential of current human activities in the Fildes Region

Tab. 5.2.-2: Estimation of the environmental risks in the Fildes Region taking into account natural and anthropogenic influences. The future risks are assessed assuming additional management measures are not implemented and expected increased risks are given in red (*cf.* Jezek & Tipton-Everett, 1995).

	Current Environmental Risk				Expected Future Environmental Risk			
Influence factors Parameter	Station operation & construction	Visiting nature areas	Air traffic	Ship & boat traffic	Station operation & construction	Visiting nature areas	Air traffic	Ship traffic
Extent of changes (% of resource)	moderate	moderate	moderate- significant	low	moderate	moderate- significant	moderate- significant	moderate
Affected area	< 5 %	20 % frequently, 80 % of the region seldom	25 %	< 10 %	< 5 %	more extensive, more frequent	25 %	< 10 %
Duration	operation continuous, construction transitory	transitory	transitory	transitory	operation continuous, construction transitory	longer	transitory	transitory
Activity frequency (Summer)	continuous	daily or weekly depending on area	daily, weekly only in bad weather	daily, weekly only in bad weather	continuous	more frequent	more frequent	more frequent
Biotic & abiotic characteristics & processes of the area	threatened	threatened	potentially threatened	potentially threatened	threatened	threatened	threatened	threatened
Influence of the activities	direct and cumulative	direct and cumulative	direct and cumulative	direct and cumulative	direct and cumulative	direct and cumulative	direct and cumulative	direct and cumulative

	Cı	Current Environmental Risk			Expected Future Environmental Risk			
Influence factors Parameter	Station operation & construction	Visiting nature areas	Air traffic	Ship & boat traffic	Station operation & construction	Visiting nature areas	Air traffic	Ship traffic
Temporal and spatial character of human activity influences	predictable, in part intense	unpre- dictable, intense if near breeding places	predictable on main routes, unpre- dictable, intense if on new routes	predictable, less intense	predictable, in part intense	more intense	more intense	predictable, less intense
Speed of return to original condition or equilibrium after disruption	slow	quick-slow	quick/slow	slow	slow	quick-slow	quick-slow	slow
Potential of modifying natural processes (climate etc.)	unlikely	unlikely	unlikely	unlikely	unlikely	unlikely	unlikely	unlikely
Population variation (yearly, seasonally)	long & short term change	long & short term change	long & short term change	unknown	long & short term change	long & short term change	long & short term change	?
Natural variation compared to the influence of human activities	greater	greater	greater	unknown	greater	smaller	greater	?
System buffering capacity	low	strong	strong	unknown	low	less	less	?

The environmental risk of research station operation and current construction is categorised as of extent "moderate" (*cf.* Tab. 5.2.-2). Research stations occupy only a small part of the region. In these areas the occurrence of animals and plants is already more limited than in the surrounding natural areas and a return to their original state after station demolition will be extremely slow. We have also categorised as "moderate" the future risk from station operation and construction because these activities are controlled to some extent by the existing guidelines. New construction and renovations are envisaged as taking place only in the current station areas. Nevertheless the risk of damage to the soil should be taken into account even in areas with few animals or little plant cover. At the same time, the concurrent demolition of disused buildings will reduce the risk of environmental damage. Research stations regularly update their facilities and develop their capacities but currently are seen as probably not needing to extend in area for reasons of scientific necessity.

In contrast, we expect an increase in the environmental risk due to the continual rise in air traffic and in visitor numbers so long as there are still no designated flight and visitor zones. Whether visitors and air traffic would really lower population abundances of seals and sea birds is difficult to judge because habituation may occur (Acero & Aguirre, 1994; Culik & Wilson, 1995; Cobley & Shears, 1999; Nisbet, 2000; Otley, 2005; Pfeiffer, 2005).

In addition to the disturbance of seabirds and seals, visitor activity also has the potential for an intensive or long-lasting negative impact on the soil and vegetation.

Although visitors and air traffic have not been shown to reduce populations in previous years, such effects cannot be ruled out in the future if visitor numbers and air traffic increase further. However, further changes are possible as a result of climate change (cf. Sec. 4.5.1.). However, it is possible that increasing human activity might reduce the buffering capacity of the system *i.e.* that there might be less time available in which animals can rest and feed undisturbed. These are times that normally compensate for disturbance.

The intensive scientific and logistical activity planned for International Polar Year 2007/08 and increasing tourist numbers will probably strengthen the negative environmental and cumulative effects in the region if no additional management measures are implemented (Tab. 5.2.-2).

6. Management of the Fildes Region

6.1. Previous management

Ever since the Antarctic Treaty system came into existence, the signatory Parties have laid down numerous environmental protection regulations and negotiated several international agreements. These include, for example, Agreed Measures for the Conservation of Antarctic Fauna and Flora, Convention on the Conservation of Antarctic Seals, CCAMLR, Convention on the Regulation of Antarctic Mineral Resource Activities, EP). As the number of agreements grew, so did the number of instruments for the protection of species and areas.

6.1.1. Research station operation

According to Annex III of the Protocol Art. 1, all disused installations should be completely removed provided they have no status as Historic Sites and Monuments. In accordance with this requirement, some of the disused field huts in the study area have already been dismantled (Sec. 4.2.11.).

Even if not entirely sufficient, the early environmental management and monitoring programmes (e.g. environmental surveillance around Artigas Station) reduced negative effects to some degree or else indicated particular problems.

Open waste storage areas are indeed now the exception as demanded jointly by the Antarctic Treaty Parties (Annex III of the Protocol Art. 3,) but hazardous materials are nevertheless still occasionally stored in the open (Sec. 4.2.3.). Large-scale collections of scrap and waste have already taken place at Frei and Bellinghausen and, although extremely demanding of time and money, achieved considerable success in reducing the amount of waste lying in the open (ATCM, 1999).

As CCAMLR surveys indicate, marine debris that contaminate the coasts originate largely from fisheries. The danger of injury to marine mammals by this material is a particularly persistent problem. The CCAMLR commission published strengthened recommendations or regulations that cite the ecological reasons for avoiding jettisoning waste at sea and describing the correct handling of waste

(http://www.ccamlr.org/pu/E/e_pubs/am/p6.htm#3.5Application, see also MARPOL).

The improved waste management reduced the availability of anthropogenic food material to certain bird species (Tin & Roura, 2004). In spite of this, active feeding of birds and the open storage of some kitchen waste is still to be seen at research stations in the Fildes Region.

When there have been major pollution incidents in the study area various damage control measures have been invoked. In the case of oil pollution these measures include barrier booms in the water, the application of special compounds (Sec. 4.2.6.), the

removal of contaminated snow and soil, covering with gravel and sand, as well as burning off. Nevertheless, the insufficiency of contingency plans, especially those for large-scale spills, have been emphasised repeatedly during inspections (ATCM, 1999, 2005) but have not yet been appropriately modified.

The introduction of improved technology in the research stations as, for example, the new generators at Great Wall and Frei, has made it possible to reduce noise and gas emissions.

Risk assessment for plant construction activities are in the form of IEEs carried out by the relevant national authorities. The work can be modified on site if it is realised that environmental damage is occurring.

6.1.2. Traffic management

Every year since 1991, COMNAP has brought out an updated Antarctic Flight Information Manual (AFIM). AFIM contains detailed information on all Antarctic landing places for fixed wing and rotary wing aircraft, orientation aids, meteorological services and communication frequencies. ASPA No. 150 includes a ban on flights below an altitude of 300 m over Ardley Island in its management plan. Disturbance of bird colonies by low flying helicopters has been pointed out repeatedly (*e.g.* ATCM, 1999; Pfeiffer, 2005) but, even so, excessively low flights were observed during the current study (Sec. 4.2.16.). Various guidelines on minimum altitudes for overflights, minimum horizontal distances, landing rights, and operational intensity have been discussed for many years (Harris, 2001). These guidelines were established differently by different Treaty Parties but have recently been standardised (Resolution 2 (2004) XXVII ATCM). The guidelines for flights in the neighbourhood of bird concentrations were also included in AFIM Appendix 7 but are not always followed by pilots (*cf.* Sec. 4.2.16.).

All parties to the treaty commit themselves to minimising environmental threats, accidents and pollution, and to offering mutual assistance in the event of such occurrences, in order to restrict damage (*e.g.* by oil spills) to the marine ecosystem to a minimum (Annex IV, EP Art. 6(1) and Art. 3). This commitment also produces legal requirements for estimating the risks of voyages in the Antarctic, the prevention of accidents and the minimisation of the damaging consequences of accidents. Repairs can be carried out in the nearest harbours of South America and New Zealand.

Accidents or pollution incidents related to shipping that come to light are regularly reported at the annual meetings of ATCM (ATCM, 1999b) and IAATO. The limited number of accidents indicates the high safety standards of the ships, the successful

application of guidelines and contingency plans based on national and international rulings, for example permitting procedures, as well as decisions by IAATO. There are very limited possibilities of minimising damage or removing contaminants after oil spills in Antarctic waters (Enss et al., 1999). Damage avoidance is therefore the first priority. Contingency plans are activated in cases of damage (Annex IV of the EP Art. 12,). The Chilean and Argentinean navies run alternate patrols during the summer months with their ocean-going tugs (ATF Lautaro, ATF Leucotón, Aviso ARA Suboficial Castillo). These ships cover the area of sea between the South Shetlands and the Antarctic Peninsula in order to provide help in cases of ship breakdown or oil spill. In addition, new regulations on waste water discharge by ships were approved recently

(Resolution 3 (2006) - ATCM XXIX, Edinburgh). The extent to which these are already being implemented or observed is not known at present.

6.1.3. Nature conservation

The placement of parts of the Fildes Peninsula (ASPA No. 125) and of Ardley Island (ASPA No. 150) under protection creates long-term regional protection (habitat protection, biotope protection) by limiting human activities to urgently needed scientific research work. The Southern Giant Petrel breeding in the study area are protected under international agreements such as ACAP and the Bonn Convention. It is together with the Gentoo Penguin listed as "near threatened" on the Red List of the IUCN.

Several investigations of recent years have pointed out the risks of alien species ever becoming established in the Antarctic (see Curry et al., 2005; ATCM, 2005, 2006c). The Protocol commits the Treaty Parties to preventing the introduction of non-native species to the Treaty Area (Annex II Art. 4 EP). The effects of introducing foreign species are described in CCAMLR Art. II. Visitors to the Antarctic are covered by IAATO guidelines for cleaning clothing and footwear and for avoiding introducing alien species and diseases. These guidelines are applied on all visiting ships. Current requirements, prohibitions and behavioural guidelines are also laid out in Germany's advice to Antarctic visitors

(http://www.umweltbundesamt.de/antarktis/archiv/antarktis.pdf). Sections on preventing and minimising the introduction of non-native species also occur in additional international agreements including the Convention on Biological Diversity, UN Agreement on maritime Law, and the Ballast water Agreement.

6.1.4. Science management

Scientists themselves carry the obligation of checking for negative effects of their work and minimising them in the best possible way. The greater their experience of scientists, the higher the probability that habituation effects are produced in vertebrates by repeated work. For example, the time required for nest checks can be minimised with a well-planned sequence of observational and measuring steps. The yardstick for environmentally friendly science is the application of standardised and recognised methods such as those applied in this study for counting the number of breeding pairs of penguin (*e.g.* CCAMLR Ecosystem Monitoring Program, Standard Methods 2004). Where a suitable viewing point exists overlooking a colony, counts of individuals can also be made without disturbing the birds on the nest.

Inspections have repeatedly stressed (ATCM, 1999, 2005) the need to avoid duplication of scientific investigations, several groups working in the same area, or working on the same species. They also frequently call for more and stronger cooperation in research work. None of these things have yet been implemented satisfactorily. This, to some extent, is due to language barriers. Not all research station leaders or scientists speak English which hinders communication. Furthermore, the necessity for such coordination is not universally recognised and therefore no regular international meetings are organised in the Fildes Region, either by the scientists themselves or through the local officials (ATCM, 1999, 2005). In recent years, however, we have noticed an increase in the number of informal meetings of scientists interested in cooperation and in joint leisure activities.

To what extent the King George Island Science Coordination Group, as an Action Group of the Standing Scientific Group on Physical Sciences (SSG-PS), will be able to contribute to the coordination of scientific activities on King George Island, could not be established from the activities carried out so far.

6.1.5. Visitor management

In recent years specific management measures have been applied to the increasing numbers of visitors to Antarctica. These include the better coordination of visits. detailed statistics, a limit on the number of visits to research stations each season, and the implementation of site-specific guidelines (www.iaato.org, Resolution 2 (2006) -XXIX ATCM Edinburgh). The potential dangers for animal and plant species of movements and landings by visitors can be significantly shipping reduced by the IAATO guidelines (http://www.iaato.org/docs/wildlife guide 03.pdf) and the ATCP guidelines for visitors. Maintaining minimum distances between visitors and animals, prohibition of walking on vegetation and threatened soils, and a ban on bringing in or collecting materials are effective against specific dangers. These guidelines also apply to research station personnel in their free time but the control mechanisms are less marked for them than for commercial tourists.

6.1.6. Cumulative effects

An inspection report more than 15 years ago (ATCM, 1999) described the occurrence of cumulative effects in the study region. However, the study and the reduction of such effects is still in its early stages (Morgan, 1998; Glasson et al., 1999; Petts, 1999). A working group set up by the CEP is currently occupied with drawing up suggested guidelines (ATCM, 2006c).

6.2. Management proposals

The data collected during this project demonstrate an increase in human activity in the Fildes Region during the last three years. In the near future, the planned international cooperative projects will result in increased field and laboratory research in the region, particularly as a consequence of IPY 2007/08. These will necessitate logistic support on land as well as from air and sea traffic. The communications infrastructure is already highly developed (mobile phone networks, internet, marine radio) in order for the Fildes Peninsula to be developed as a regional command centre for search and rescue. The conversion and extension of research stations will continue so that technical standards can be maintained. Tourist numbers will increase further because tourist activities in the Antarctic have not yet reached their limits in terms of ship capacity or available landing places. The increase will be stimulated by the growing knowledge about the Antarctic, the greater choice of forms of travel, and the wide variety of things to do (from walks in natural environments to extreme sports). This is probably just as valid for the Fildes Region.

Management measures currently in place are thus insufficient to reduce environmental damage to the point where there is only transitory damage to animals and plants and only limited influence on population size. The greater the temporal and spatial extent of human activities become the less effective are the existing ground rules. This is because they are limited to specific aspects of the problem and rarely take a view encompassing more than individual research stations. It is desirable, particularly in a region where so many nationalities are present, to develop a new working philosophy, internationally binding in the spirit of IPY. This cooperation should prioritise on-site knowledge transfer and exchange of know-how above all in science, transport and active environmental protection.

Below we present a number of management proposals and points of view that might inform future discussions. These proposals derive from the experience of the authors and on methods already applied in other areas (*e.g.* those with ASMA status).

6.2.1. Research station operation

In recent years there has been both renovation and demolition of stations and field huts in the Fildes Region (Secs. 4.1.2 & 4.2.11.). This has not led to much change in the number of station inhabitants but increasing numbers of tourists have been given accommodation in stations for stays of a few days to several weeks. There might be changes to station facilities therefore if in the future the guests have to be offered more services. It is thus necessary to record the additional use of food, energy, *etc.* in order to track the tourist-related changes in station operation.

Because research stations accommodate people of more than one nationality, communication is decisive for improving the quality of life and of working conditions. The removal of language barriers would clearly facilitate organisation and cooperation in scientific, logistical and tourist activities by:

- promoting local information exchange and cooperation between scientists and station personnel on site;
- raising the efficiency of resource use between stations in logistical operations and during emergencies;
- improving understanding of different cultures.

There should therefore be active support for exchanges between station members of different nationalities. This could take the form of organised meetings between research station leaders, scientific groups, doctors, technicians *etc.*, which would promote the exchange of information and joint research on particular themes. Also worthy of support from the different parties are mutual invitations to sporting events and to joint festivities between stations. These have in the past increased interest and understanding between the nations represented in the region.

Technical progress in the Fildes Region has been particularly rapid in recent years. The considerable feeling of security provided by an extensive infrastructure, runways, marine radio, and the communications network should not mask the real dangers of sudden weather changes, cold and isolation. To prevent these dangers being underestimated all station personnel, particularly new arrivals, should receive precise guidance.

To regulate gas emissions from stationary diesel motors, research stations should never fall below their current national fuel and emissions standards. They should strive to minimise exhaust gasses by applying appropriate technical solutions. Station noise should be reduced by improving technology and sound insulation.

There have been occasional outbreaks of fire in station buildings in the past and thus greater attention should be given to fire prevention. Appropriate measures in this respect would be the use of detectors and more frequent checks of danger areas.

6.2.1.1. Waste management

Significant reductions in the amount of debris and dangerous materials can be made by the annual collections of waste undertaken by research stations around their buildings. Further useful reductions could be made if these actions were implemented more extensively around the stations. Areas with waste problems and individual locations of dangerous material are pinpointed by the GIS data collected by the current project. These data can be used for the more rapid location of these sites.

Efforts should be made to restrict the availability to birds of anthropogenic food at the research stations. This is particularly important as a means of preventing the introduction of disease into Antarctic breeding birds but also useful because of the potential influence on breeding success and on chick growth. Therefore, the recommended measures (ATCM, 2001a & 2001b) should be quickly and consistently implemented by all research stations. These measures include not depositing biological waste outside buildings and strongly discouraging feeding birds around stations.

6.2.1.2. Preventing oil pollution

Avoiding contamination through escapes of oil is of the highest priority and therefore regular checks and repairs should be carried out of fuel tanks, hoses, pipes, and of vehicles. Standardising the contingency plans of individual stations could allow more efficient use of resources. Research into biodegradation has shown promising results with *Pseudomonas* strains (Stallwood et al., 2005). Greater cooperation between stations in the case of oil contamination could allow available resources to be used more rapidly and thus minimise damage.

6.2.1.3. Building construction and dismantling

Construction and demolition usually take place during the summer months when work and transport conditions are optimal (Secs. 4.2.18. & 4.2.19.). The flora and fauna would be spared much disruption and harm, however, if these activities took place outside the breeding and growing seasons, as in the dismantling of "Rambo" (Sec. 4.2.11.). As construction projects in the past have shown, the use of land for excavation and material storage, as well as the extension of the track network, frequently greatly exceeds that specified in the respective IEE. More attention should therefore be paid to the discussion of alternatives that use less land and that have less potential to cause disturbance.

No building materials should be used if they might cause environmental damage in the Antarctic. Material lying in the open can be blown away by the gales that occur and thus widely distributed (Sec. 4.2.3.). Consequently, more attention should be given to securing building materials stored outside.

6.2.1.4. Wastewater treatment

Waste water treatment systems in the Fildes Region are still very varied (Sec. 4.2.1.), and it is therefore desirable that the most environmentally friendly method is identified and applied across the board. Particularly necessary are joint efforts by the locally represented nations to reduce the pollution caused by the discharge of waste water into Maxwell Bay.

6.2.1.5. Information on the local environment

Station personnel working in the Fildes Region for the first time should be directed to take part in courses during their orientation period after arrival. These courses are provided by the national stations and give instruction in the environmental protection measures used locally. This could be carried out using brochures, information leaflets and posters made available in the research stations in appropriate languages. They would provide information about sensitive areas, special animals and plant species, and geological features, as well as about specific guidelines. Alternatively, presentations could be made by experienced station leaders or scientists in connection with visits to particular localities. The present study offers a large amount of information that could be combined into a presentation for distribution in several languages.

6.2.2. Traffic management

6.2.2.1. Land transport

The number of vehicles in operation on the Fildes Peninsula will probably not alter in the future. However, it is possible that they will be used more frequently because logistical operations on the Fildes Peninsula frequently involve land transport. Motorised visits to nature areas, *e.g.* the field hut "Priroda", if necessary at all, should be made only on existing, vegetation-free tracks.

Current national maximum emissions should not be exceeded in order to minimise exhaust emissions from vehicles. Lower noise emissions are also expected with more modern vehicles.

6.2.2.2. Air traffic

The existing Antarctic air traffic guidelines (Sec. 6.1.2.) should be observed more consistently, particularly in regard to bird colonies and seal haul-outs. Maps of the present breeding and seal resting places derived from the current project could be made available to flight controllers and pilots. It is also possible to envisage using this data to designate fixed flight corridors in support of AFIM which might also be connected with facility zones. Low overflights outside the major routes should be prohibited generally because they have been shown to disturb the local fauna (Secs. 4.5.2. & 4.5.10.).

6.2.2.3. Ship & boat traffic

Complete statistics should be compiled for the ship traffic in Maxwell Bay, *i.e.* including all types of ships and boats. Greater control over ship movements in the bay might be exercised by a single coordination base recognised by all (currently the Chilean navy). A coordination according to time and position would counter the growing risk of accidents arising from the high density of boats and ships.

6.2.3. Nature conservation

6.2.3.1. Area protection

In addition to the previously designated protection areas ASPA No. 125 and No. 150, a further zoning of the Fildes Region could allow specific implementation of special guidelines on biotope and habitat protection in the context of an ASMA management plan. The zoning proposal in this report (Sec. 6.2.8.) is not limited to terrestrial areas but also includes surrounding parts of the sea up to 0.25 nautical miles from the coast. The proposal thus supports current efforts to designate marine protected areas or protected areas of the sea (Annex V of the Protocol, see also cooperation between CEP and CCAMLR). The desired buffer effect (Annex V) for the terrestrial areas is thus to some extent taken into account in the ASMA proposal for the Fildes Region (Sec. 6.3., Appendix 5) as well as in the separate discussion of an ASMA for the whole of Maxwell Bay (Sec. 7.).

6.2.3.2. Fauna

Existing protection of Antarctic sea bird species could be strengthened by including it in the world-wide network of "Important Bird Areas" (IBA). IBAs are designated by BirdLife International and are therefore in no way a category of the system of Antarctic Treaties. In consequence they have neither any legally binding character nor can measures be applied to them. Nevertheless, designation as an IBA supports the identification of an area as being worthy of protection. Discussion of which areas might, in principle, appropriately be selected took place during the two most recent meetings of the SCAR Group of Experts on Birds (Jena 2002 and Texel 2004). Because these birds need the sea for feeding and habitat, marine protected areas should also be integrated into this concept. It has been suggested that a possible protection area would be Admiralty Bay and the south western part of King George Island (the Fildes Peninsula up to and including Potter Cove). Data collection and practical implementation of IBAs has still not taken place in the Antarctic.

Particular attention should be paid to the large breeding colonies of Southern Giant Petrel on Two Summit and Dart Island. Putting these islands under the protection of an IBA, or as part of one, would be an active contribution to the protection of this near threatened species even though this category of protected area is not currently legally binding.

6.2.3.3. Flora

Driving and walking on vegetated areas continues to be a problem because of the great number of stations and the associated high level of activity. Journeys should always be restricted to the most essential and leaving the existing routes prohibited in order to minimise vegetation damage. Outside the station area, large groups of people should avoid vegetated areas and use only established paths.

6.2.3.4. Introduction of alien species

Experts are currently active in developing strategies to avoid the introduction of and the dispersal of non-native species. They are also working to determine the main routes of entry and to evaluate methods for studies of the risks involved. The key points of current management should be precautions, observations and active counter measures against the occurrence of foreign species (ATCM, 2006c). The prevailing absence of knowledge on the lower plants, invertebrates, and microorganisms, necessitate further coordinated studies on the Antarctic continent, Antarctic islands and the surrounding sea (Frenot et al., 2005).

Conceivable concrete precautionary measures include disinfection of (construction) materials, intended for import into the region and thorough boot washing before entering the area for both scientists as well as tourists. They might also include installing footbaths of disinfectant for newly arriving passengers at the airport.

6.2.3.5. Fossils

Collecting fossils for non-scientific purposes is not allowed by the terms of the ASPA No. 125 Management Plan and new arrivals should be made aware of this fact. However, there is still free access to the geologically interesting localities of the Fildes Peninsula because, in contrast to ASPA No. 150 where scientists and visitors report at the Chilean station, no such possibility exists at ASPA No. 125. There is thus no access control at this site. Stronger protection measures at known fossil (and mineral) exposures should thus be discussed in the course of the current revision of the ASPA No. 125 management plan, along with the inclusion of the locations detailed in Sec. 4.4.1.2.

6.2.4. Science management

Station leaders should support frequent meetings between scientists of the different stations to promote agreement on planned field work and to limit duplication of scientific projects during the field season. In addition, close cooperation in joint projects should be striven for.

Most stations members have expressed a wish for popular scientific presentations on current research (Sec. 4.7.). These would showcase scientific work taking place in the area and could potentially raise environmental consciousness and thereby also improve adherence to the guidelines by scientists and non-scientists alike.

Because scientific and monitoring information is a prerequisite of effective management in the region, the following studies should be initiated if they have not already taken place:

- monitoring the spatio-temporal extent of human impacts (land use, waste management, vehicle tracks *etc.*);
- studies that support the development of action- and contingency plans;
- investigation of changes in biodiversity;
- recording non-native species;
- regular counts of selected sea bird and seal species and reports on their breeding success;
- studies on the colonisation of glacier forelands by animals and plants.

Cooperation agreements and accords designed to avoid duplications should be made before the field season starts by the appropriate scientific institutions of the Treaty Parties.

6.2.5. Visitor management

The main tasks for future management of visitors are (1) better guidance of visitors towards the interesting areas and sights of the region, (2) the introduction and implementation of locally appropriate guidelines for visitors, and (3) better collation of statistics to support active management measures.

Re: (1) Better tourist guidance can be achieved by:

- specifically designating as "visitor zone" those areas that are already frequently visited in the context of a zoning system (Fig. 6.2.-1 & Sec. 6.2.8.) that will better meet visitor demands (easily accessible bird colonies and seal beaches, insights into station life);
- the designation within the existing network of special hiking routes or nature trails to attractive areas within the existing road network;
- extending and marking routes to the church at the Russian station in order to minimise damage caused by walking on vegetation and the disturbance of breeding skuas;
- making available information material in stations in the form of brochures and in visitor areas as information boards (Example Fig. 6.2.-1).

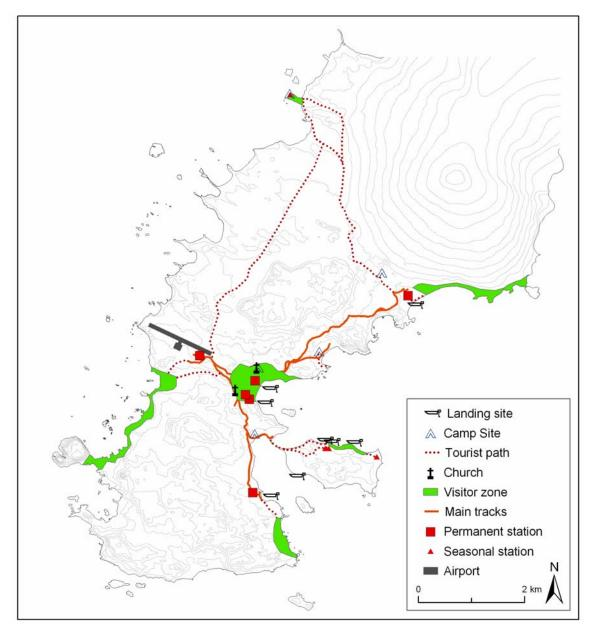


Fig. 6.2.-1: Map with a proposed visitor zone, landing sites, access routes, sights, and known former camp sites of the Fildes Region

Re (2) Introduction of locally applicable guidelines

Locally appropriate guidelines provide information on the local flora, fauna, and geological specialities. They indicate temporal and spatial problems that can be countered by zoning, and by limiting tourist numbers or access times. Local information should be available to tourist guides and to station personnel accompanying tourists. Tourist guides and station personnel should also, of course, know the areas.

These guidelines could be developed with the help of the data collected in this project. The guidelines should be in accordance with the locality specific visitor guidelines already developed for other tourist areas in the west-Antarctic (*e.g.* the visitor site guidelines recently decided for 12 landing sites frequently used for tourists from cruise ships (ATCM, 2006g, i).

The guidelines should be on display in all stations and be prepared in various forms in order to inform visitors in advance in an appealing way.

Re (3) Better collation of tourist statistics

A complete record of visitors is necessary in order to improve the record of tourist activity in the Fildes Region. Arrivals and departures of visitors can very easily be checked using airline and ship passenger manifests. An amalgamation of the various current visitor statistics of IAATO, the Chilean and Uruguayan navies, and the airport, would give a realistic picture of the actual movements of tourists in the area. Visitor numbers should continue to be passed on to IAATO and this should encourage travel companies not yet members of IAATO to contribute information. Arrivals of delegations and visitors independently of travel companies should be documented and publicised by the stations (*e.g.* as part of an annual report). The creation of a joint statistical record could, for example, be one of the tasks of the management group, which could be established within the framework of an ASMA administration (Sec. 6.2.7.).

In contrast to guided tourist groups, the majority of the visitors to the region move about without guides. It might be useful therefore to establish a central point of arrival as has been implemented successfully elsewhere (*e.g.* the wardens on the Falkland Islands, Otley, 2005). This position would be staffed by a single person in the summer months that would not only document visitor numbers and frequency broken down by area, but also inform visitors about tourist attractions and behavioural guidelines.

The development of future strategies for this changing tourism industry is currently being driven forward (Amelung & Lamers, 2005). In the last two years, meetings of experts have led to a catalogue of possible scenarios for the development of tourism in the Antarctic and possible management approaches, which could be applied to the region. A visit to the Fildes Region is planned for 2007/08 in order to make a practical evaluation of the theoretical formulations, which are as yet unpublished.

6.2.6. Cumulative effects

Due to the large number of scientific activities in the IPY 2007/08, cooperation projects that have been agreed beforehand should be comprehensively planned on site with regard to when and where they are to be carried out, in order to reduce cumulative effects. Overlapping of human activities can be very efficiently limited by zoning. Guiding visitors into specially designed visitors' zones and concentrating logistical activities in designated facility zones creates more efficient environmental and nature protection, and allows scientific work free from disturbances in the remaining areas (Sec. 6.2.8.). Zoning is currently being used successfully in the Antarctic in areas frequented by tourists as well as in ASMAs. It could also be practised in the Fildes Region.

In the case of shipping traffic, there will in future also be overlaps in time and space between scientific, logistical and tourist activities in Maxwell Bay. Improved communication, *e.g.* in the form of supervision by the Chilean navy, could make it possible to monitor the simultaneous anchoring of several ships and, where necessary, control it.

The main problem in evaluating cumulative effects is the failure to collate information about different activities.

6.2.7. Establishing a management group

The establishment of a management group could make it possible to bring together information in a way that has hitherto been lacking. Station leaders, scientists and people responsible for environmental protection could meet on site at the start of the summer season. They would use these occasions to reach agreements on planned activities and how to monitor them as well as on possible conflicts. Possible tasks of the management group could be:

- an exchange of information regarding planned activities ahead of the field season and a meeting at the start of the field season in order to reach detailed agreements on activities in the Fildes Region. The agreements should be divided into three categories: logistical station activities, traffic, tourists, and research; and aim to ensure that these activities do not disrupt each other or negatively affect each other or the environment (especially the assets to be protected) in any way.
- making and keeping records of all planned activities (e.g. scientific projects in the region through SCAR, construction plans at the stations, flight plans and shipping plans of IAATO members);

- encouraging meetings between individual scientists on site who are engaged in similar projects and could cause cumulative effects;
- encouraging meetings between station leaders to organise emergency drills, waste collection drives *etc.*;
- making available informational material (brochures, posters, *etc*) about the biological, geological, scientific, logistical, historical and tourist specialities of the region;
- collating tourist statistics;
- the development and implementation of a monitoring programme for the Fildes Region specifically for the investigation of the cumulative effects of human activity;
- supervising the implementation of the management plan and helping to revise it when necessary.

6.2.8. Zoning

Art. 5 (3f), Annex V of the Protocol states that proposed management plans shall include, as appropriate, zoning of the area so that certain activities can be prohibited, restricted or managed, in order to achieve the desired goals.

Harris (1994) describes a zoning system for the Antarctic, which can reduce the potential for conflict arising from the cumulative effects of scientific, logistical and tourist activities on the environment and on other assets to be protected. He proposed a division of an area into six types, which can be applied to ASPA and ASMA: restricted access zone, sensitive zone, scientific zone, tourist zone, facility zone and historical zone. Drawing on this outline we suggest the following zoning for the Fildes Region whose extent and spatial structure is detailed in the proposed management plan (Appendix 5):

• Facility zones

These zones include the areas of all research stations, the airport, the official road network and current infrastructure. They should also cover areas marked by intensive air and sea traffic. All logistical activities can take place in these zones as long as they ensure the safety of people and of the environment.

• Visitor zones

Visitor zones (since, in addition to tourists, station personnel also visit nature areas in their free time) offer easily accessible attractions in safe surroundings. They ensure the protection of the flora and fauna through the brevity of the visits

and their lack of potential to disturb. In the Fildes Region the preferred visitor zones are the stations themselves, the edge of a penguin colony on Ardley Island and, in addition, the attractive coastal areas and seal haul-outs near the stations.

• Sensitive zones

These comprise zones marked by the presence of threatened species or by a large number of species. Human activity should be minimised in these zones. In the Fildes Region inclusion in this type of zone would expose several small breeding colonies of the Southern Giant Petrel which is considered to be especially sensitive to human disturbance and some extensive areas of vegetation to a lowered risk of disturbance and damage.

• Restricted access zones

These zones cover areas with high environmental value whose protection would be guaranteed by preventing human activity. Two Summit Island and Dart Island support large colonies of the near threatened Southern Giant Petrel. Access permission would be granted only for important scientific and monitoring purposes.

Wilderness zones

This type would include all the remaining areas within the boundaries of a possible ASMA in the Fildes Region. To preserve their wilderness character, no kind of infrastructure should be created in these zones. Research, environmental monitoring, and management activities would be permitted however.

It appears unnecessary to define scientific zones (areas which are reserved to scientific investigations or to activities supporting research) because scientific research takes place in all parts of the Fildes Region and significant areas are already protected by their ASPA status.

The detailed zoning suggested by the authors can be found in Map 3 of Appendix 5.

6.3. Possible modules of an ASMA "Fildes Region" management plan

According to Arts 4, 5 and 6, Annex V of the Protocol, "Antarctic Specially Management Areas" (ASMA) may be proposed. This applies to areas in which numerous human activities take place simultaneously and where planning and cooperation is desirable to avoid possible conflicts and environmental impacts (*cf.* Annex V of the Protocol Art. 4(1)). The Fildes Region meets these criteria because a multiplicity of scientific, logistical and tourist activities take place there due to the high density of research stations (details in Secs. 4. & 5.2.1.). The conflicts of interest that already exist between human activities and their negative effects on the environment show that the management is insufficient. The planning and coordination of management tasks needs to be strengthened in order to improve the situation because an increase in scientific, logistical and tourist activities is to be expected. Designation of an ASMA appears to the authors to be the most suitable means of managing the area and also to reduce cumulative impacts on the environment (Annex V of the Protocol Art 4(2)). The existing ASPAs No. 125 and No. 150 could thus be included in the ASMA (Annex V of the Protocol 4(4)).

Therefore, the current project included a proposal for a management plan for a possible Fildes Region ASMA is provided (see Appendix 5). The proposal contains recommendations for separate codes of conduct for (1) the proposed facility zones, (2) for scientific research, and (3) for visitors to the region. These codes are derived from the results of the current project and from the existing codes of conduct for the Deception Island ASMA. They are intended to contribute to the reduction of the cumulative detrimental environmental effects caused by station operation, science, logistics and tourism. They would contribute to the preservation of assets to be protected of the region by substantially reducing the potential danger to the flora and fauna whilst at the same time maintaining special rules for planned activities in the facility zones and for scientists and visitors. A description of possible alternatives to this proposal can be found as "Alternative Management Approaches" (see Appendix 6).

7. Unanswered questions and research needs

1) Assuming that the political process of discussing a Fildes Region ASMA in the corresponding international working group and at ATCM/CEP meetings will extend over many years to come, important real changes occurring in the region every southern summer should be noted so that they can form part of the discussions. Data collection for this report ended in February 2006, although supplementary counts of seals continued until October 2006.

Of particular value are the results of current long-term monitoring programmes, which are important for assessing changes in reproduction rates *etc.*, whether as a result of anthropogenic or of natural causes. Especially important are the numbers of breeding pairs and the breeding success of specific bird species such as the Southern Giant Petrel, a near threatened and sensitive species in the whole of the region, and the penguins on Ardley Island.

2) In developing and designating management plans checks on their success should be incorporated early in the process. These should cover not only the species mentioned in 1) but also more intensive – in terms of time and personnel – biological monitoring (breeding pair numbers of birds, seal resting and birthing sites, plant growth as well as changes relating to traffic, waste, tourism *etc.*). For this purpose a number of people are necessary in 3-5 year intervals.

3) The questionnaire given to station members revealed a keen interest in informative material on the local flora and fauna, on exceptional features of the Fildes Region and on environmental issues. In response to this the report authors plan to prepare a brochure on these topics for distribution in appropriate languages among the stations of the Fildes Region. At the same time, information sheets and posters could be issued summarising the brochure, and also presentations on CDs with a similar content. Producing DVDs with similar material is also possible.

Information sheets or signs showing recommended tracks and the location of fragile areas in the most frequented spots would greatly assist in directing the flow of tourist traffic.

4) In the Fildes Region there is a need for further research in areas that could not be covered by the project now completed. In question here is

- the marine area nearby the stations (analysis of chemical and biological water quality, invertebrate fauna, algae flora),

- continuing to map vegetation using the same methods to facilitate larger scale analyses (including air surveys),

- detailed analyses of the relative impact of natural and anthropogenic factors on breeding pair numbers and breeding success of seabirds facilitating better monitoring and understanding of fluctuations,

- monitoring of shifts in seal resting areas (also in areas outside the Fildes Region) compared with natural variations in their numbers,

- detailed documentation of non-native species,

- study of colonisation by flora and fauna in areas which are released by the melting glacier,
- study of new fossil occurrences in areas which are released by the melting glacier,
- mapping and evaluation of remaining evidence of human activities from the time of seal hunting.

5) A **Maxwell Bay ASMA** (Fig. 7.1.-1) is being considered as a further option by Treaty Parties involved in the discussion.

Such an ASMA would not only have the advantage (similar to neighbouring Admiralty Bay) of a geographical and functionally distinct region being included in the system but also that of increasing the number of stations and Treaty Parties directly concerned or involved in the discussion process. These include the Republic of Korea with station King Sejong on Barton, Argentina, the Netherlands and Germany with Jubany/Dallmann on Potter, and Brazil with Refugio Astronomo Cruls on Nelson.

An increase in the area designated would automatically create additional research needs not only for the areas Potter and Barton, which are close to stations, but also for the ice-free areas on Nelson Island (Duthoit, Stansbury, Ruin Point and O'Cain Point).

The planned research work would at the same time contribute to the data collection for the designation as "Important Bird Area" (IBA) by BirdLife International, supported by the SCAR Group of Experts on Birds (*cf.* http://www.birds.scar.org/activities/index.html).

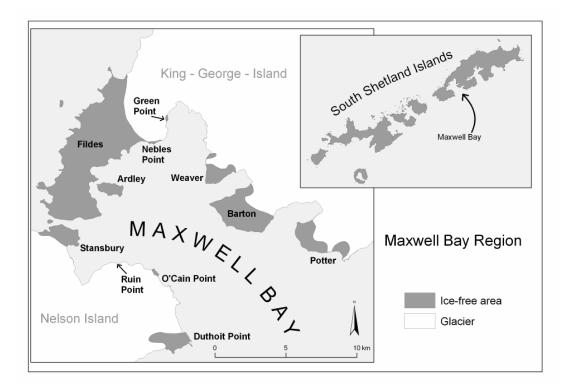


Fig. 7.1.-1: Boundaries of a possible Maxwell Bay ASMA

8. Summary

Fildes Peninsula, logistical centre of King George Island (South Shetland Islands, Antarctica), has an airport and a high density of research stations (Chilean stations "Profesor Julio Escudero" and "Presidente Eduardo Frei Montalva", Chinese "Great Wall Station", Russian station "Bellingshausen" and Uruguayan station "Base Científica Antártica Artigas") and several field huts. There are two reserves in the area, namely Antarctic Specially Protected Area (ASPA) No. 125 "Fildes Peninsula" and ASPA No. 150 "Ardley Island". Different interests like scientific research, conservation of flora and fauna, protection of places of geological and historical value, station operations, transport logistics and tourism overlap in the region. The aim of this study was to create a scientific basis for the quantification of human activities and environmental problems in the Fildes Region using biotic and other data. Field work was carried out during three austral summers between December 2003 and February 2006. Main focus of the analysis of the environmental situation onshore was the mapping of ancient waste dumps and current waste disposal. More than 2,600 sites mainly in the vicinity of stations and along the coast were detected. Besides, current waste management including organic wastes and measures to prevent oil contamination were recorded. Noise and gaseous emissions were investigated as well. The analysis of land use due to any kind of construction showed that 159 buildings cover approximately 1.9 ha. The total area used by stations is about 40 ha. The stations are connected by a network of roads approximately 13.4 km in length. Almost 6 % of the total land area of the Fildes Region is affected by vehicle traffic, mainly used for transporting people and fuel. Monitoring of air traffic showed an increase of overflights in total, particularly by helicopters. Special attention was paid to low overflights above bird colonies which may have negative effects. During the study period a significant increase of ship traffic (cruise, research, supply, patrol vessels and yachts) in the Maxwell Bay was recorded. The environmental effects of two important construction projects (Russian church, parking zone of the airport) were analysed in detail. Additionally, the environmental situation along the coast, the occurrence of fossils also beyond ASPA No. 125 as well as lakes and beach ridges of the area were recorded. The survey of fauna and flora represented another main aspect. The distribution of breeding colonies, breeding pair numbers and the breeding success of Chinstrap, Gentoo and Adélie Penguins, Southern Giant Petrel as well as other species (Cape Petrel, Wilson's Storm Petrel, Black-bellied Storm Petrel, Brown Skua, South Polar Skua, Kelp Gull, Antarctic Tern, Snowy Sheathbill) were scrutinized considering natural and anthropogenic influencing factors. Distribution maps were compiled for all breeding bird species but also for guest birds as

well as for transients and vagrants. In total 31 bird species were recorded. Monthly seal counts during the summer showed that Antarctic Fur Seals and Southern Elephant Seals are the most abundant species in the study area, followed by Weddell Seals, Leopard Seals and Crabeater Seals. The latter are to be seen often on sea ice during the winter months. Parochlus steinenii was the only midge species to be recorded for all 105 lakes in the Fildes Region. A vegetation mapping was carried out for the first time in the Fildes Region using GPS and covering 5.4 km² of the area. Additionally, in continuation of the studies of 1984 and 2001 an increase in the occurrence of Deschampsia antarctica was documented. Furthermore, the members of all stations in the area were questioned about their leisure behaviour and their opinion on environmental education and protection measures. Another topic is the risk analysis of dangers to all the area's assets to be protected. The risk analysis focuses on the diverse interests of nature conservation and environmental protection, scientific research and logistics as well as tourism. Station operation, traffic, scientific activities and thereby resulting risks of introducing alien species in the region, tourism as well as visitors' behaviour were identified as main anthropogenic impact and risk sources. If additional management measures are not taken the expected risk of negative impacts of human activities on fauna and flora and on natural processes of the ecosystem will certainly be higher than at present. Based on current management practices, additional suggestions are made for coordinating activities and reducing conflicts. Designating Fildes Region as an Antarctic Specially Managed Area (ASMA), for which a draft management plan is put forward (as a framework for discussion in the International Working Group of the Committee for Environmental Protection (CEP) of the Antarctic Treaty Parties) is considered to be the best way to improve the current situation and to implement effective management measures. This draft includes a proposal for zoning the area in Facility Zones, Visitor Zones, Sensitive Zones, Restricted Zones and Wilderness Zones. Additionally, it includes Codes of Conduct for Facility Zones, for scientific research and for visitors. Regarding open questions and research needs it is vital to continue environmental monitoring and to compile information material. Intensive research need exists for the "Maxwell Bay ASMA" proposed alternatively to the "Fildes Peninsula Region ASMA" due to its larger expansion.

9. Bibliography

- AARI: Federal Program "World Ocean", Subprogram "Antarctic Research and Investigation", Russian Antarcic Expedition (2006), Arctic and Antarctic Research Institute (AARI).
- Acero, J. M. & Aguirre, C. A.: A Monitoring Research Plan for Tourism in Antarctica. Annals of Tourism Research 21 (1994), 295-302.
- Adamson, E. & Seppelt, R. D.: A comparison of airborne alkaline pollution damage in selected lichens and mosses at Casey station, Wilkes Land, Antarctica. In: K. R. Kerry, G. Hempel. Antarctic Ecosystems: Ecological Change and Conservation (1990) Springer Verlag, Berlin, 347-353.
- Adamson, H. & Adamson, E.: Possible effects of global climate change on Antarctic terrestrial vegetation. In: P. Quilty. Impact of Climate Change on Antarctica (1992), 52-62.
- Ahnert, F.: Einführung in die Geomorphologie (1996), Stuttgart: Verlag E. Ulmer
- Amelung, B. & Lamers, M.: The Future of Antarctic Tourism: Exploring the Implications of Complexity. (2005), 22. Polar Meeting Jena.
- Andersland, O. B. & Ladanyi, B.: Frozen Ground Engineering (2003), John Wiley and Sons.
- Andrássy, I.: Nematodes in the sixth continent. Journal of Nematode Morphology and Systematics 1 (1998), 107-186.
- Andreev, M. P.: Lichens of the Fildes Peninsula, King George Island, Antarctic. Novosti Sistematiki Nizshikh Rastenii 25 (1988), 111-118.
- Andreev, M. P.: Lichens in the vicinity of Bellingshausen Station, King George Island. Polar Geography and Geology 13 (1989), 42-45.
- Archer, T.: The organisation of aggression and fear in vertebrates. In: P. P. G. Baleson,P. Klopter. Perspectives in Ethology (1976), Plenum Press, New York, 231-298
- Arnould, J. P. Y. & Croxall, J. P.: Trends in Entanglement of Antarctic Fur Seals (Arctocephalus gazella) in Man-Made Debris at South Georgia. Marine Pollution Bulletin 30 (1995), 707-712.
- Arntz, W. E. & Gallardo, V. A.: Antarctic Benthos: Present position and future prospects. In: G. Hempel. Antarctic Science (1994) Springer Verlag, Heidelberg, 243-277.
- ATCM: Report of a Joint Inspection under Article VII of the Antarctic Treaty, Antarctic Treaty Inspection Programme: January 1999 (1999a), Lima, Submitted by United Kingdom and Germany, WP23.

- ATCM: An Assessment of Environmental Emergencies Arising from Activities in Antarctica (1999b), Lima, Submitted by COMNAP, WP16.
- ATCM: The Inspection Conducted in Accordance with Article VII of the Antarctic Treaty and Article XIV of the Protocol Under Auspices of the United States Department of State (2001a), Sankt Petersburg, Submitted by United States, IP17.
- ATCM: Report on the open-ended Intersessional Contact Group on Diseases of Antarctic Wildlife, Report 1 - Review and Risk Assessment (2001b), Sankt Petersburg, Submitted by Australia, WP10.
- ATCM: Report on the open-ended Intersessional Contact Group on Diseases of Antarctic Wildlife, Report 2 - Practical Measures to diminish risk (draft) (2001c), Sankt Petersburg, Submitted by Australia, WP11.
- ATCM: Review on Guidelines for the Operation of Aircraft near Concentrations of Birds in Antarctica (2001d), Sankt Petersburg, Harris, Colin M.: 1-9, IP39.
- ATCM: Antarctic Treaty Inspections (2002a), Warsaw, Submitted by Australia, WP34.
- ATCM: Regulating Antarctic Tourism (2002b), Warsaw, Submitted by ASOC, IP83.
- ATCM: Results of the waste disposal project at Bellingshausen Station (2002c), Warsaw, Submitted by Russia, IP16.
- ATCM: Final Report from the Intersessional Contact Group on Cumulative Environmental Impacts (2003a), Madrid, Submitted by the United States of America, WP6.
- ATCM: Site Specific Guidelines 2003 in the Antarctic Peninsula Further Addressing Potential Cumulative Impacts (2003b), Madrid, Submitted by IAATO, IP72.
- ATCM: IAATO Overview of Antarctic Tourism 2003-2004 Antarctic Season (2004a), Cape Town, Submitted by IAATO, IP63.
- ATCM: Orthodox temple in the Antarctic (2004b), Cape Town, Submitted by the Russian Federation, IP45.
- ATCM: Relevamiento de restos historicos del naufragio de Pta. Suffield, Bahia Maxwell, Isla Rey Jorge (Isla 25 de Mayo), en relacion a la resolucion 5 (2001), (2004c). Cape Town, Submitted by Uruguay, IP107.
- ATCM: Report of the International Association of Antarctica Tour Operators 2003-2004 (2004d), Cape Town, Submitted by IAATO, IP68.
- ATCM: Research Project "Risk assessment for the Fildes Peninsula and Ardley Island and the development of management plans for designation as Antarctic Specially Protected or Managed Areas" (2004e) Cape Town, Submitted by Germany, IP5.

- ATCM: Report of Joint Inspections under Article VII of the Antarctic Treaty and Article 14 of the Environmental Protocol (2005a), Stockholm, Submitted by Australia, Peru and United Kingdom, WP32.
- ATCM: Environmental Impact Assessment on the Padre Balduíno Refuge's Dismantlement Brazil (2005b), Stockholm, Submitted by Brazil, IP6.
- ATCM: IAATO Overview of Antarctic Tourism 2004-2005 Antarctic Season (2005c), Stockholm, Submitted by IAATO, IP82.
- ATCM: Measures to address the unintentional introduction and spread of non-native biota and disease to the Antarctic Treaty Area (2005d), Stockholm, Submitted by Australia, WP28.
- ATCM: Revision of Management Plan for Antarctic Specially Protected Area No. 150 Ardley Island (2005e), Stockholm, Submitted by Chile, WP 37.
- ATCM: IAATO Overview of Antarctic Tourism 2004-2005 Antarctic Season, revised (2005f), Stockholm, Submitted by IAATO, IP82.
- ATCM: Progress Report on the Research Project "Risk assessment for Fildes Peninsula and Ardley Island and the development of management plans for designation as Antarctic Specially Protected or Managed Areas" (2005g) Stockholm, Submitted by Germany, IP16.
- ATCM: IAATO Overview of Antarctic Tourism 2005-2006 Antarctic Season (2006a), Edinburgh, Submitted by IAATO, IP86.
- ATCM: Land-Based Tourism and the Development of Land-based Tourism Infrastructure in Antarctica: An IAATO Perspective (2006b), Edinburgh, Submitted by IAATO, IP85.
- ATCM: Methodologies for Assessing Cumulative Impacts: A Progress Report (2006c), Edinburgh, Submitted by New Zealand, IP80.
- ATCM: Non-native Species in the Antarctic. Report of a Workshop (2006d), Edinburgh, Submitted by New Zealand, WP13.
- ATCM: Relevamiento de Desechos Marinos en la Costa Septentrional de la Base Científica Antártica Artigas (BCAA) en la Isla Rey Jorge / 25 de Mayo. Contribución a la Efectivización del Anexo IV "Prevención de la Contaminación Marina" del Protocolo (2006e), Edinburgh, Submitted by Uruguay, IP107.
- ATCM: Revision of Management Plan for Antarctic Specially Protected Area No. 150 Ardley Island (2006f), Edinburgh, Submitted by Chile, WP 30.
- ATCM: Report of the CEP Intersessional Contact Group on Site Guidelines for Visitors to Antarctica (2006g), Edinburgh, Submitted by United Kingdom, WP1.
- ATCM: Strategic Issues posed by Commercial Tourism in the Antarctic Treaty Area (2006h), Edinburgh, Submitted by ASOC, IP120.

- ATCM: Brief Update on the Antarctic Peninsula Landing Site Visits and Site Guidelines (2006i), Edinburgh, Submitted by IAATO, IP66.
- ATCM: "Possibilities for environmental management of Fildes Peninsula and Ardley Island" Proposal to establish an intersessional contact group (2006j) Edinburgh, submitted by Brazil, China, Germany, Korea and Russia, WP 22.
- ATCM: IAATO Overview of Antarctic Tourism 2006-2007 Antarctic Season (2007a), New Delhi, Submitted by IAATO, IP11
- ATCM: United States Report of Inspection (2007b), New Delhi, Submitted by the United States, IP10
- ATCM: Progress Report on the Discussion of the International Working Group about Possibilities for Environmental Management of Fildes Peninsula and Ardley Island (2007c), New Delhi, Submitted by Germany, Chile, IP 22, rev. 1.
- ATCM: Possible Modules of a "Fildes Peninsula region" ASMA Management Plan (2007d), New Delhi, Submitted by Germany, IP 112.
- ATCM: Historic Sites on the Northern Coast of Fildes Peninsula, King George Island (South Shetland Group) (2007e), New Delhi, Submitted by Chile, IP 127.
- Auman, H. J., Woehler, E. J., Riddle, M. J. & Burton, H.: First evidence of ingestion of plastic debris by seabirds at sub-Antarctic Heard Island. Marine Ornithology 32 (2004), 105-106.
- AAD Australian Antarctic Division. Heard Island and McDonald Islands Marine Reserve Management Plan. Kingston: Commonwealth of Australia (2005).
- Bannasch, R., Feiler, K. & Rauschert, M.: Fortsetzung der biologischen Untersuchungen im Gebiet der sowjetischen Antarktisstation Bellingshausen. Geod. Geoph. Veröff. R 1 11 (1984), 3-37.
- Bannasch, R. & Odening, K.: Zoologische Untersuchungen im Gebiet der sowjetischen Antarktisstation "Bellingshausen". Geod. Geoph. Veröff. R. I 8 (1981), 4-19.
- Barnes, D. K. A.: Biodiversity Invasions by marine life on plastic debris. Nature 416 (2002), 808-809.
- Barnes, D. K. A. & Fraser, K. P. P.: Rafting by five phyla on man-made flotsam in the Southern Ocean. Marine Ecology Progress Series 262 (2003), 289-291.
- Barsch, D., Blümel, W.-D., Flügel, W.-A., Mäusbacher, R., Stäblein, G. & Zick, W.: Untersuchungen zum Periglazial auf der König-Georg-Insel Südshetlandinseln/Antarctica. Berichte zur Polarforschung 24 (1985), 75.
- Barsch, D. & Mäusbacher, R.: New Data on the Relief Development of the South Shetland-Islands, Antarctica. Interdisciplinary Science Reviews 11 (1986), 211-218.

- Beale, C. M & Monaghan, P.: Modelling the effects of limiting the number of visitors on failure rates of seabird nests. Conservation Biology 19 (2005), 2015-2019.
- Beck, J. R. & Brown, D. W.: The biology of Wilson's Storm petrel, Oceanites oceanicus (Kuhl), at Signy Island, South Orkney Islands. British Antarctic Survey Scientific Reports 69 (1972), 1-54.
- Berkman, P. A., Andrews, J. T., Bjorck, S., Colhoun, E. A., Emslie, S. D., Goodwin, I. D., Hall, B. L., Hart, C. P., Hirakawa, K., Igarashi, A., Ingolfsson, O., Lopez-Martinez, J., Lyons, W. B., Mabin, M. C. G., Quilty, P. G., Taviani, M. & Yoshida, Y.: Circum-Antarctic coastal environmental shifts during the Late Quaternary reflected by emerged marine deposits. Antarctic Science 10 (1998), 345-362.
- Beurlen, K. & Lichter, G.: Versteinerungen (1986), Mosaik-Verlag.
- Birke, L.: Effects of browse, human visitors and noise on the behaviour of captive orang utans. Animal Welfare 11 (2002), 189-202.
- Birkenmajer, K.: King George Island. In: I. W. D. Dalziel, K. Birkenmajer, V. A. Ramos, C. Mpodozis, M. R. A. Thomson. Tectonics of the Scotia Arc, Antarctica. Field Trip Guidebook T 180; 28th International Geological Congress: Washington DC (1989), American Geophysical Union, 114-127.
- Blümel, W. D.: Beobachtungen zur Verwitterung an vulkanischen Festgesteinen von King George Island (S-Shetlands/W-Antarktis). Zeitschrift für Geomorphologie N. F., Suppl. Bd. 61 (1986), 39-54.
- Blümel, W.-D.: Physische Geographie der Polargebiete (1999), Teubner Borntraeger, Stuttgart.
- Braun, M. & Goßmann, H.: Glacial changes in the area of Admiralty Bay and Potter Cove, King George Island, Antarctica. In: M. Beyer, M. Boelter. GeoEcology of Terrestrial Antarctic Oases (2002) Springer Verlag, Berlin-Heidelberg, 75-89.
- Braun, M. & Hock, R.: Spatially distributed surface energy balance and ablation modelling on the ice cap of King George Island (Antarctica). Global and Planetary Change 42 (2004), 45-58.
- Bretagnolle, V.: Calls of Wilson's Stormpetrel, function individual and sexual recognitions and geographic variations. Behaviour 111 (1989), 98-112.
- Bretagnolle, V. & Robisson, P.: Species-specific recognition in birds: an experimental investigation of Wilson's storm-petrel (Procellariiforms, Hydrobatidae) by means of digitalized signals. Canadian Journal of Zoology 69 (1991), 1669-1673
- Buchanan, K. L.: Stress and the evolution of condition-dependent signals. Trends in Ecology and Evolution 15 (2000), 156-160.

- Buesser, C., Kahles, A. & Quillfeldt, P.: Breeding success and chick provisioning in Wilsons storm-petrels *Oceanites oceanicus* over seven years: frequent failures due to food shortage and entombment. Polar Biology 27 (2004), 613-622.
- Burger, J., Goldfeld, M. & Niles, L. J.: Ecotourism and Brids in Coastal New-Jersey -Contrasting Responses of Birds, Tourists, and Managers. Environmental Conservation 22 (1995), 56-65.
- CACSM: Antarctic Great Wall Station of China (2005), Wuhan, Chinese Antarctic Center of Surveying and Mapping Wuhan University.
- Calvar, M. & Fontana, N.: Relevamiento ornitológico de aves marinas migratorias en las islas Shetland del Sur: Monitoreo y anillamiento de una colonia de petrel del Wilson (*Oceanites oceanicus*), Boletín de Actividades Científicas 1998-2000, Instituto Antártico Uruguayo (2001).
- Campbell, I. B., Claridge, G. G. C. & Balks, M. R.: Short- and long-term impacts of human disturbances on snow-free surfaces in Antarctica. Polar Record 34 (1998), 15-24.
- Cannon, W.B.: Bodily Changes in Pain, Hunger, Fear and Rage (1929), Boston, Branford.
- Carlton, J. T. & Hodder, J.: Biogeography and dispersal of coastal marine organisms: experimental studies on a replica of a 16th-century sailing vessel. Marine Biology 121 (1995), 721-730.
- Carney, K. M. & Sydeman, W. J.: A Review of Human Disturbance Effects on Nesting Colonial Waterbirds. Waterbirds 22 (1999), 68-79.
- Carstens, M., Süfke, L., Borkowitz, B., v. Juterzenka, K., Hanssen, H., Zimmermann, C., Böhmer, T. & Spindler, M.: Nutzung der Erkenntnisse der marinen Ökosystemforschung für die Antarktis-Umweltschutzaufgaben nach dem AUG. (1999), UBA-FB 99-113, Institut für Polarökologie, Christian-Albrechts-Universität Kiel.
- Chen, J.-B. & Ahti, T.: Lichens from Ardley Island and Fildes Peninsula in King George Island, Antarctica. II. The genus Cladonia. Mycosystema 18 (1999) 1-8.
- Chupin, I.: Human Impact and breeding success in Southern Giant Petrel *Macronectes* giganteus on King George Island (South Shetland Islands). Korean Journal of Polar Research 8 (1997), 113-116.
- Clarke, A.: Temperature and Evolution: Southern Ocean Cooling and the Antarctic Marine Fauna. In: K. R. Kerry, G. Hempel. Antarctic ecosystems: ecological change and conservation (1990), Springer Verlag, Berlin, 9-22.
- Clayton, M. N., Wiencke, C. & Klöser, H.: New records of temperate and sub-Antarctic marine benthic macroalgae from Antarctica. Polar Biology 17 (1997), 141-149.

- Cobley, N. D. & Shears, J. R. Breeding performance of gentoo penguins (*Pygoscelis papua*) at a colony exposed to high levels of human disturbance. Polar Biology 21 (1999), 355-360.
- COMNAP: Antarctic Flight Information Manual (1991), COMNAP.
- Convey, P.: Terrestrial ecosystem responses to climate changes in the Antarctic. In: G.R. Walther, C. A. Burga, P. J. Edwards. "Fingerprints" of climate change: adapted behaviour and shifting species ranges (2001), Kluiwer Academic/Plenum Publishers, New York, 17-42.
- Convey, P.: Adaptation and evolution. In: B. Riffenburgh. Encyclopedia of the Antarctic (2006a), Routledge Taylor & Francis Group, New York, 1-5.
- Convey, P.: Ecosystem functioning. In: B. Riffenburgh. Encyclopedia of the Antarctic (2006b), Routledge Taylor & Francis Group, New York, 371-372.
- Convey, P., Barnes, D. K. A. & Morton, A.: Debris accumulation on oceanic island shores of the Scotia Arc, Antarctica. Polar Biology 25 (2002), 612-617.
- Cooper, J., Avenant, N. L. & Lafite, P. W.: Airdrops and king penguins: a potential conservation problem at sub-Antarctic Marion Island. Polar Record 30 (1994), 277-282.
- Copello, S. & Quintana, F.: Marine debris ingestion by Southern Giant Petrels and its potential relationships with fisheries in the Southern Atlantic Ocean. Marine Pollution Bulletin 46 (2003), 1513-1515.
- Coria, N. & Montalti, D.: A newly discovered breeding colony of Emperor Penguins Aptenodytes forsteri. Marine Ornithology 28 (2000), 119-120.
- Courchamp, F., Charpuis, J.-L. & Pascal, M.: Mammal invaders on islands: impact, control and control impact. Biological Reviews 78 (2003) 347-383.
- Covacevich, V. & Lamperein, C.: Hallazgo de icnitas en Peninsula Fildes, Isla Rey Jorge, Archipielago shetland del Sur, Antartica. Ser. Cient. Inst. Antárt. Chil. 1 (1970), 55-74.
- Covacevich, V. & Lamperein, C.: Ichnites from Fildes Peninsula, King George Island, South Shetland Islands. In: R.J. Adie. Antarctic geology and geophysics (1972), 71-74.
- Covacevich, V. & Rich, P.V.: New bird ichnites from Fildes Peninsula, King George Island, West Antarctica. In: C. Craddock. Antarctic Geoscience (1982), The University of Wisconsin, Madison, 245-254.
- Cressford, G. & Dingwall, P.R.: Research on shipborne tourism to the Ross Sea region and the New Zealand sub-Antarctic islands. Polar Record 34 (1998), 99-106.

- Crosbie, K.: Monitoring and management of tourist landing sites in the Maritime Antarctic (1998), Scott Polar Research Institute. Cambridge, University of Cambridge: 252.
- Croxall, J. P., Rodwell, S. & Boyd, I. L.: Entanglement in Man-Made Debris of Antarctic Fur Seals at Bird Island, South Georgia. Marine Mammal Science 6 (1990), 221-233.
- Culik, B., Adelung, D. & Woakes, A. J.: The effect of disturbance on the heart rate and behaviour of Adélie Penguins (*Pygoscelis adeliae*) during the breeding season.In: K. R. Kerry, G. Hempel. Antarctic Ecosystems. Ecological Change and Conservation (1990) Springer Verlag, Berlin, 177-182.
- Culik, B. M. & Wilson, R. P.: Penguins disturbed by tourists. Nature 376 (1995), 301-302.
- Curry, C. H., McCarthy, J. S., Darragh, H. M., Wake, R. A., Churchill, S. E., Robins, A. M. & Lowen, R. J.: Identification of an agent suitable for disinfecting boots of visitors to the Antarctic. Polar Record 41 (2005), 39-45.
- D'Antonio, C.M. & Dudley, T. L.: Biological invasions as agents of change on islands versus mainlands. In: P. M. Vitousek, L. L. Loope, H. Adsersen. Islands. Biological Diversity and Ecosystem Function (1995), Springer Verlag, Berlin, 103-121.
- Davis, P. B.: Antarctic visitor behaviour: are guidelines enough? Polar Record 31 (1995), 327-334.
- de Leeuw, C.: Tourism in Antarctica and its impact on vegetation (1994), Arctic Centre, University of Groningen. Groningen.
- de Villiers, M., Bause, M., Giese, M. & Fourie, A.: Hardly hard-hearted: heart rate responses of incubating Northern Giant Petrels (Macronectes halli) to human disturbance on sub-Antarctic Marion Island Polar Biology - Short Note 29 (2006), 717.
- de Villiers, M.S., Cooper, J. & Ryan, P.G.: Individual variability of behavioural responses by Wandering Albatrosses (*Diomdea exulans*) to human disturbance. Polar Biology 28 (2005) 255-260.
- del Hoyo, J., Elliott, A. & Sargatal, J.: Family Hydrobatidae (storm-petrels). In: Handbook of the Birds of the World (1992), Lynx Edicions, Barcelona.
- Derraik, J. G. B.: The pollution of the marine environment by plastic debris: a review. Marine Pollution Bulletin 44 (2002), 842-852.
- Dutra, T. L. & Batten, D. J.: Upper Cretaceous floras of King George Island, West Antarctica, and their palaeoenvironmental and phytogeographic implications. Cretaceous Research 21 (2000), 181-209.

- Edyvane, K. S., Dalgetty, A., Hone, P. W., Higham, J. S. & Wace, N. M.: Long-term marine litter monitoring in the remote great Australian Bight, South Australia. Marine Pollution Bulletin 48 (2004), 1060-1075.
- Emslie, S. D. & McDaniel, J. D.: Adélie penguin diet and climate change during the middle to late Holocene in northern Marguerite Bay, Antarctic Peninsula. Polar Biology 25 (2002) 222-229.
- Enß, D., Knoop, H. G., Brune, E. & Kohnen, H.: Gebietsspezifische Anforderungen an einen umweltverträglichen Seeverkehr in der Antarktis unter besonderer Berücksichtigung der Empfindlichkeit dieses Ökosystems Band I (1999), Umweltbundesamt FKZ 296 25 634. Berlin.
- Erfurt, J. & Grimm, H.: Expeditionsbericht der 2. DDR-Antarktisexpedition, Überwinterungsteilnehmer an der 34. Sowjetischen Antarktisexpedition, Station "Bellingshausen" (1990), Berlin.
- Fensterseifer, H. C., Soliani jr., E., Hansen, M. A. F. & Troian, F. L.: Geología e estratigrafía da associação de rochas do sector centro-norte da Península Fildes, Ilha Rei George, Shetland do Sul, Antártica. Ser. Cient. Inst. Antárt. Chil. 38 (1988), 29-43.
- Flügel, W.-A.: Hydrological and hydrochemical investigations of arctic and antarctic drainage basins underlaying by continuous permafrost. Beiträge zur Hydrologie Sonderheft 5.1 (1985), 111-126.
- Flügel, W.-A.: Water Balance and Discharge Simulation of an Oceanic Antarctic Catchment on King George Island, Antarctic Peninsula. Beiträge zur Hydrologie 11 (1990), 29-52.
- Fowbert, J. A. & Smith, R. I. L.: Rapid increase in native vascular plants in the Argentine Islands, Antarctic Peninsula Arctic and Alpine Research 26 (1994), 290-296.
- Fraser, W. R. & Patterson, D. L.: Human disturbance and long-term changes in Adelie penguin populations: a natural experiment at Palmer Station, Antarctic Peninsula. In: B. Battaglia. Antarctic Communities, Species, Structure and Survival (1997), University Press, Cambridge, 445-452.
- Frenot, Y., Chown, S. L., Whinam, J., Selkirk, P. M., Convey, P., Skotnicki, M. & Bergstrom, D. M.: Biological invasions in the Antarctic: extent, impacts and implications. Biological Reviews 80 (2005), 45-72.
- Frenot, Y., Gloaguen, J. C., Masse, L. & Lebouvier, M.: Human activities, ecosystem disturbance and plant invasions in subantarctic Crozet, Kerguelen and Amsterdam Islands. Biological Conservation 101 (2001), 33-50.

- Froget, G., Gautier-Clerc, M., Le Maho, Y. & Handrich, Y.: Is Penguin banding harmless? Polar Biology 20 (1998), 409-413.
- Gauthier-Clerc, M., Gendner, J.-P., Ribic, C. A., Fraser, W. R., Woehler, E. J., Descamps, S., Gilly, C., Bohec, C. L. & Maho, Y. L.: Long-term effects of flipper bands on penguins. Proc. R. Soc. Lond. Ser. B. (2004).
- Gebauer, A., Kaiser, M. & Peter, H.-U.: Der Einfluß der Vigilanz und verschiedener Erregungszustände auf die Herzrate brütender Antarktisseeschwalben. Der Falke 36 (1989), 331-137.
- Gebauer, A., Peter, H.-U. & Kaiser, M.: Floristisch-ökologische Untersuchungen in der Antarktis - dargestellt am Beispiel der Verbreitung von *Deschampsia antarctica* DESV. im Bereich von Fildes Peninsula / King George Island (South Shetland Islands). Wissenschaftliche Zeitschrift Universität Jena, Naturwissenschaftliche Reihe 36 (1987), 505-515.
- Gerighausen, U., Bräutigam, K., Mustafa, O. & Peter, H.-U.: Expansion of Antarctic vascular plants on an Antarctic island a consequence of climate change? In:
 A. H. L. Huiskes, W. W. C. Gieskes, J. Rozema. : Antarctic Biology in a Global Context (2003), Backhuys Publishers, Leiden, 79-83.
- Giese, M.: Effects of human activity on Adelie penguin *Pygoscelis adeliae* breeding success. Biological Conservation 75 (1996), 157-164.
- Giese, M.: Guidelines for people approaching breeding groups of Adelie penguins (*Pygoscelis adeliae*). Polar Record 34 (1998), 287-292.
- Giese, M. & Riddle, M.: Disturbance of emperor penguin *Aptenodytes forsteri* chicks by helicopters. Polar Biology 22 (1999), 366-371.
- Gill, J. A., Sutherland, W. J. & Watkinson, A. R.: A method to quantify the effects of human disturbance on animal populations. Journal of Applied Ecology 33 (1996), 786-792.
- Glasson, J., Chadwick, A. & Therive, R.: Introduction to Environmental Impact Assessment (1999), Oxford. Routledge.
- Green, G. & Nichols, P. D.: Hydrocarbons and sterols in marine sediments and soils at Davis Station, Antarctica: a survey for human-derived contaminants. Antarctic Science 7 (1995), 137-144.
- Greenslade, P.: Collembola from the Scotia Arc and Antarctic Peninsula including descriptions of two new species and notes on biogeography. Polskie Pismo Entomologieczne 64 (1995), 305-319.
- Grobe, C. W., Ruhland, C. T. & Day, T. A.: A new population of the vascular plant Colobanthus quitensis (Kunth) Bartl. near Arthur Harbor, Antarctic: Correlating

recruitment with warmer summer temperatures. Arctic and Alpine Research 29 (1997), 217-221.

- Guzmán, G. & Redon, J.: Los líquenes do Península Ardley y zonas adyacentes, Isla Rey Jorge, Antártica Occidental. Ser. Cient. Inst. Antárt. Chil. 27 (1981), 19-37
- Hahn, S.: Food and chick feeding of blackbellied stormpetrel (*Fregetta tropica*) at King George Island, South Shetlands. Polar Biology 19 (1998), 354-357.
- Hahn, S.: The Timing of Activity of Blackbellied Storm-Petrels at a High Latitude Colony. Emu 100 (2000), 155-150.
- Hahn, S. & Quillfeldt, P.: Different predation pressures on two Antarctic stormpetrel species. Berichte zur Polarforschung 299 (1998), 285-289.
- Hahn, S. & Reinhardt, K.: Habitat preference and reproductive traits in the Antarctic midge *Parochlus steinenii* (Diptera: Chironomidae). Antarctic Science 18 (2006), 175-181.
- Hahn, S., Reinhardt, K., Ritz, M. S., Janicke, T., Montalti, D. & Peter, H.-U.: Oceanographic and climatic factors differentially affect reproduction performance of Antarctic skuas. Marine Ecology Progress Series 334 (2007): 287–297.
- Hahn, S., Ritz, M. S. & Peter, H.-U.: Living in mixed pairs Better for fitness? A study in Skuas. In: A. H. L. Huiskes, W. W. C. Gieskes, J. Rozema et al. Antarctic Biology in a Global Context (2003), Backhuys Publishers, Leiden, 229-233.
- Hahn, S., Peter, H.-U., Quillfeldt, P. & Reinhardt, K.: Population estimates of the birds of Potter Peninsula. Berichte zur Polarforschung (1998) 299, 174-191.
- Hänel, C. & Chown, S.: An Introductory Guide to the Marion and Prince Edward Island Special Nature Reserves (1998), Department of Zoology and Entomology. Pretoria.
- Harris, C. M.: Environmental effects of human activities on King George Island, South Shetland Islands, Antarctica. Polar Record 27, (1991a), 193-204.
- Harris, C. M.: Environmental management on King George Island, South Shetland Islands, Antarctica. Polar Record 27 (1991b), 313-324.
- Harris, C. M.: Standardisation of zones within specially protected and managed areas under the Antarctic Environmental Protocol. Polar Record 30 (1994), 283-86.
- Harris, C. M.: Aircraft operations near concentrations of birds in Antarctica: The development of practical guidelines. Biological Conservation 125 (2005), 309-322.
- Harris, C. M.: Ed. Wildlife Awareness Manual: Antarctic Peninsula, South Shetland Islands, South Orkney Islands (2006), Wildlife Information Publication No. 1.

Environmental Research & Assessment, Cambridge, Prepared by the UK Foreign & Commonwealth Office and HMS Endurance.

- Headland, R. K.: Historical development of Antarctic tourism. Annals of Tourism Research 21 (1994), 269-280.
- Hemmings, A. D.: Human Impacts and Ecological Constraints on Skuas. In: K.R. Kerry, G. Hempel. Antarctic Ecosystems - Ecological Change and Conservation (1990), Springer Verlag, Berlin, 224-230.
- Hempel, G.: On the biology of polar seas, particularly the Southern Ocean. Marine biology of polar regions and effects of stress on marine organisms. J. S. Gray and M. E. Christiansen. Chichester, John Wiley & Sons Ltd. (1985), 3-33.
- Hofmeyr, G. J. G., Bester, M. N., Kirkman, S. P., Lydersen, C. & Kovacs, K. M.: Entanglement of Antarctic fur seals at Bouvetoya, Southern Ocean. Marine Pollution Bulletin 52 (2006), 1077-1080.
- Holmes, N., Giese, M. & Kriwokena, L. K.: Testing the minimum approach distance guidelines for incubating Royal penguins *Eudyptes schlegeli*. Biological Conservation 126 (2005), 339-350.
- Holmes, N. D., Giese, M., Achurch, H., Robinson, S. & Kriwoken, L.K.: Behaviour and breeding success of gentoo penguins Pygoscelis papua in areas of low and high human activity. Polar Biology 29 (2006), 399-412.
- Hovenden, M. J. & Seppelt, R. D.: Exposure and nutrients as delimiters of lichen communities in continental Antarctica. Lichenologist 27 (1995a), 505-515.
- Hovenden, M. J. & Seppelt, R. D.: Uptake of water from the atmosphere by lichens in continental Antarctica. Symbiosis 18 (1995b), 111-118.
- Hu, S.-S.: Vegetation types, community species diversity and conservation of southern Fildes Peninsula (King George Island, South Shetland Islands), Antarctic. Acta Botanica Sinica 39 (1997), 957-971.
- Huang, F.-P., Wu, B.-L., Xu, R.-M. & Jiang, N.-Q.: Studies on the population ecology of the limpet *Nacella concinna* in the intertidal zone of Fildes Peninsula, Antarctica - variation of population density in summer and vertical distribution. Oceanologia et Limnologia Sinica (1999).
- Hucke-Gaete, R., Torres, R. & Vallejos, V.: Entanglement of Antarctic fur seals, Arctocephalus gazella, in marine debris at Cape Shirreff and San Telmo Islets, Livingston Island, Antarctica: 1988-1997 (1997), Hobart, Australia: 1-20.
- Hughes, K. A., Walsh, S., Convey, P., Richards, S. & Bergstrom, D. M.: Alien fly populations established at two Antarctic research stations. Polar Biology 28 (2005), 568-570.

- Huin, N. & Croxall, J. P.: Fishing gear, oil and marine debris associated with seabirds at Bird Island, South Georgia, during 1993/1994. Marine Ornithology 24 (1996).
- Hunt, R.J.: Biodiversity and palaeoecological significance of Tertiary fossil floras from King George Island, West Antarctica (2001), University of Leeds. PhD Thesis.
- IAATO: Antarctic Tourism: What are the limits? (2001), World Tourism Convention, Hobart.
- Inoue, M.: Floristic notes on lichens in the Fildes Peninsula of King George Island and Harmony Cove of Nelson Island, South Shetland Islands, the Antarctic. Polar Biology 6 (1993), 106-120.
- Jackson, S. & Wilson, R. P.: The potential costs of flipper-bands to penguins. Functional Ecology Technical Report 16 (2002), 141-148.
- Jeong, G.Y.: Radiocarbon ages of sorted circles on King George Island, South Shetland Islands, West Antarctica. Antarctic Science 18 (2006), 265-270.
- Jezek, K.C. & Tipton-Everett, L.: Managing the Antarctic environment: from observations to policy (1995), Byrd Polar Research Center. Ohio.
- Jiang, N.-Q., Shen, J., Xu, R.-M., Huang, F.-P. & Wu, B.-L.: Studies on population ecology of the limpet Nacella concinna in the intertidal zone of Fildes Peninsula, Antarctic - spatial distribution patterns. Oceanologia et Limnologia Sinica 31 (2000), 511-517.
- Jianjun, L. & Shuonan, Z.: New Materials of bird ichnites from Fildes Peninsula, King George Island of Antarctica and their biogeographic significance. In: Y. Shen. Stratigraphy and palaeontology of Fildes Peninsula, King George Island (1994), 246-249.
- Jones, M.M.: Fishing Debris in the Australian Marine-Environment. Marine Pollution Bulletin 30 (1995), 25-33.
- Kaiser, M.: Untersuchungen zur Biologie und Ökologie der Antarktisseeschwalbe (*Sterna vittata*) während der Brutzeit auf King George Island. (1995) PhD Thesis, Berlin.
- Kaiser, M., Peter, H.-U. & Gebauer, A.: Zum Bruterfolg und einigen Gelegeparametern der Antarktisseeschwalbe, Sterna vittata (GMELIN, 1789) auf King George Island. Beitr. Vogelkd. 34 (1988a), 317-340.
- Kaiser, M., Peter, H.-U. & Gebauer, A.: Kuhreiher Ardeola ibis (L.) in der Antarktis. Beitr Vogelkd 34 (1988b), 202-203.
- Kaiser, M., Gebauer, A. & Peter, H.-U.: Thermoregulation in the Antarctic Tern, Sterna vittata (Gmelin, 1789), Geod. Geoph. Veröff. R. I 16 (1990), 429.
- Kamenev, V. M. The avifauna of the Fildes Peninsula, King George Island, South Shetland Islands: Polar Geography & Geology 11 (1987), 202-209. [Originally

published in Russian in 1987 in Infomatsionnyy byulleten' Sovetskoy antarkticheskogy ekspeditsii 109, 72-80.

- Kappen, L.: Lichens in the Antarctic Region. In: E. I. Friedman. Antarctic Microbiology (1993), Liss, Inc., Wiley, 433-490.
- Kennedy, K.A.D.: Water as a Limiting Factor in the Antarctic Terrestrial Environment: A Biogeographical Synthesis. Arctic and Alpine Research, 25 (4),1993): 308-315.
- Knight, R. L. & Cole, D. N.: Factors that influence wildlife responses to recreationists. In: R. L. Knight, K. J. Gutzwiller. Wildlife and Recreationists: Coexistence Through Management and Research (1995), Island Press, Washington DC, USA, 71-79.
- Kooyman, G. L. & Mullins, J. L.: Ross Sea Emperor Penguin breeding populations estimated by aerial photography. In: K. R. Kerry, G. Hempel. Antarctic ecosystems: ecological change and conservation (1990), Springer-Verlag, Berlin, 169-176.
- Krylov, V. I.: Morskie mlekopitajuscie i pticy v rajonie Stancii Bellingshausen [Mammals and seabirds in the vicinity of Bellingshausen station]. Inf. Biull. Sov. Antarkt. Eksp. 71 (1968), 68-70.
- Krylov, V. I.: Nekotorye svedenja po biologii antarkticeskogo tjulenei. Bjull. Sov.Antarkt.Eksped 83 (1972), 80-86.
- Krzyszowska, A.: Human impact around polar stations on Fildes Peninsula (King George Island, Antarctica) (1993), XX Polar Symposium, Lublin.
- Lange, U. & Naumann, J.: Expeditionsbericht der 1. DDR-Antarktisexpedition, Überwinterungsteilnehmer an der 33. Sowjetischen Antarktisexpedition Station Bellingshausen 1987-1989, Teil I & II (1989).
- Lange, U. & Naumann, J.: Weitere Erstnachweise von Vogelarten im Südwesten von King George Island (Südshetland-Inseln, Antarktis). Beitr. Vogelkd. 36, (1990), 165-170.
- Lewis-Smith, R. I.: Signy Island as a Paradigm of Biological and Environmental Change in Antarctic Terrestrial Ecosystems. In: K. R. Kerry, G. Hempel. Antarctic Ecosystems: Ecological Change and Conservation (1990), Springer Verlag, Berlin, 32-50.
- Lewis-Smith, R. I.: The role of bryophyte propagule banks in primary succession: case study of an Antarctic fellfield soil. In: J. Miles, D. W. H. Walton. Primary succession on land (1993), Blackwell, Oxford, 55-77.
- Lewis-Smith, R. I.: Vascular plants as bioindicators of regional warming in Antarctica. Oecologia 99 (1994), 322-328.

- Lewis-Smith, R. I.: Introducted plants in Antarctica: potential impacts and conservation issues. Biological Conservation 76 (1996) 135-146.
- Lewis, P. N., Hewitt, C. L., Riddle, M. & McMinn, A.: Marine introductions in the Southern Ocean: an unrecognised hazard to biodiversity. Marine Pollution Bulletin 46 (2003), 213-223.
- Leyton, C. V. & Valencia, J.: Gonadal Modifications in 3 Penguin Species During the Breeding-Season in Ardley Island, Chilean-Antartica. Archivos De Biologia Y Medicina Experimentales 16 (1983), R165-R165.
- Li, J. X. & Li, T. J.: Primary theory and method on environmental impact assessment in Great Wall Station area, Antarctica. Chinese Journal of Polar Research 9 (1997), 308-318.
- Liddle, M.: Recreation ecology the ecological impact of outdoor recreation and ecotourism (1997), Chapman & Hall, London.
- Lima, S. L.: Stress and decision making under the risk of predation: recent developments for behavioral, reproductive, and ecological perspectives. Advances in the Study of Behavior 27 (1998), 215-290.
- Lindsay, D. C.: Vegetation of the South Shetland Islands. British Antarctic Survey Bulletin 25 (1971), 59-83.
- Lorenz, H.: Reisebericht Teil 2. Wissenschaftlicher Bericht über die Teilnahme an der 28. Sowjetischen Antarktisexpedition, (1984), Berlin, Potsdam.
- Martín, J., de Neve, L., Fargallo, J. A., Polo, V. & Soler, M.: Factors affecting the escape behaviour of juvenile chinstrap penguins, *Pygoscelis antarctica*, in response to human disturbance. Polar Biology 27 (2004), 775-781.
- Mäusbacher, R.: Die jungquartäre Relief- und Klimageschichte im Bereich der Fildeshalbinsel Süd-Shetland-Inseln, Antarktis (1991), Geographisches Institut der Universität Heidelberg.
- Micol, T. & Jouventin, P.: Long-term population trends in seven Antarctic seabirds at Pointe Geologie (Terre Adelie). Human impact compared with environmental change. Polar Biology 24 (2001), 175-185.
- Mönke, R. & Bick, A.: Fachlicher Bericht über die Teilnahme der DDR-Biologengruppe an der 31. Sowjetischen Antarktisexpedition (SAE), Station "Bellingshausen", King-George-Island (Südshetland Inseln/Antarktis) (1988), Berlin, Potsdam.
- Morgan, R. K.: Environmental Impact Assessment: A Methodological Approach (1998), Springer Verlag, New York.

- Müller-Schwarze, D. & Müller-Schwarze, C.: A survey of twenty-four rookeries of pygoscelid penguins in the Antarctic Peninsula region. In: B. Stonehouse. The biology of penguins (1975), London, 309-320.
- Mustafa, O., Bertges, D., Bertges, M. & Peter, H.-U.: Environmental monitoring in the Antarctic by using a Rangefinder-GPS-System for positioning of distant and fast moving objects. Terra Nostra 2005/3 (2005), 108-109.
- Myrberg, A. A. J.: The effects of man-made noise on the behaviour of marine animals. Environment International 16 (1990), 575-586.
- Nadler, T. & Mix, H.: Fachlicher Bericht über die Teilnahme der DDR-Biologengruppe an der 32. Sowjetischen Antarktisexpedition, Station Bellingshausen, King George Island, Südshetland-Inseln. unveröffentl. Ber. (1989).
- Naveen, R.: Human Activity and Disturbance: Building an Antarctic Site Inventory. In:
 R. Ross, E. Hofmann, L. Quet. Foundations for Ecosystem Research in the Western Antarctic Peninsula Region (1996), American Geophysical Union, Washington, 389-400.
- Nel, D., Ryan, P. G., Crawford, R. J. M., Cooper, J. & Huyser, O. A.: Population trends of albatrosses and petrels at sub-Antarctic Marion Island Polar Biology 25 (2002), 81-89.
- Nimon, A. J., Schroter, R. C. & Oxenham, R. K. C.: Artificial Eggs: Measuring Heart Rate and Effects of Disturbance in Nesting Penguins. Physiology & Behavior 60 (1996), 1019-1022.
- Nimon, A. J., Schroter, R. C. & Stonehouse, B.: Heart rate of disturbed penguins. Nature 374 (1995), 415.
- Nimon, A. J. & Stonehouse, B.: Penguin responses to humans in Antarctica: some issues and problems in determining disturbance caused by visitors. In: P. Dann, I. Norman, P. Reilly. The Penguins (1995), Surrey Beatty & Sons, Chipping Norton, 420-439.
- Nisbet, I. C. T. Disturbance, Habituation, and Management of Waterbird Colonies. Waterbirds 23 (2000), 312-332.
- Novoatti, R.: Birds and mammals of Ardley Island, South Shetland Islands. Polar Record 11 (1993), 338f.
- Ochyra, R.: The moss flora of King George Island Antarctica (1998), Cracow: W. Szafer Institute of Botany, Polish Academy of Sciences.
- Olech, M.: Human impact on terrestrial ecosystems in West Antarctica. Proc. NIPR Symp. Polar Biology 9 (1996), 299-306.
- Olech, M.: Lichens of King George Island, Antarctica (2004), Krakow: The institute of botany of the Jagiellonian University.

- Otley, H. & Ingham, R.: Marine debris surveys at Volunteer Beach, Falkland Islands, during the summer of 2001/02. Marine Pollution Bulletin 46 (2003), 1534-1539.
- Otley, H.: Nature-based tourism: experiences at the Volunteer Point penguin colony in the Falkland Islands. Marine Ornithology 33 (2005), 181-187.
- Øvstedal, D. O. & Lewis-Smith, R. I.: Lichens of Antarctica and South Georgia A Guide to their Identification and Ecology (2001), Cambridge: Cambridge University Press.
- Park, B. K., Chang, S. K., Yoon, H. I. & Chung, H.: Recent retreat of ice cliffs, King George Island, South Shetland Islands, Antarctic Peninsula. In: Annals of Glaciology, Vol 27 (1998), Int Glaciological Soc, Cambridge, 633-635.
- Peter, H.-U.: Von der Nahrungsökologie zur Artbildung bei Raubmöwen.In: Hempel, I. & G.(ed) Biologie der Polarmeere. Gustav Fischer-Verlag Jena (1995), 316-321.
- Peter, H.-U., Bannasch, R., Bick, A., Gebauer, A., Kaiser, M., Mönke, R. & Zippel, D.: Bestand und Reproduktion ausgewählter antarktischer Vögel und Robben im Südwestteil von King George Island. Wiss. Ztschr. Friedrich-Schiller-Univ. Jena, Naturwiss. R. 38 (1989), 647-659.
- Peter, H.-U., Braun, S., Buesser, C., Gerighausen, U., Gonzales, J., Gutsell, J., Kahl, T., Mustafa, O., Pfeiffer, S., Valencia, J. & Wang, Z.: Human impacts on Fildes Peninsula, King George Island, South Shetland Islands (2001a), Amsterdam, VIII SCAR International Biology Symposium 27.8.-1.9.
- Peter, H.-U., Buesser, C., Mustafa, O., Pfeiffer, S. & Ritz, M.: Assessment of seabird breeding parameters towards the management of the Fildes Peninsula, King George Island, Antarctica (2006), 24th International Ornithological Congress. Hamburg.
- Peter, H.-U., Kaiser, M. & Gebauer, A.: Reisebericht Teil 2, Wissenschaftliche Ergebnisse der Teilnahme an der 29. Sowjetischen Antarktisexpedition Überwinterungsgruppe, Station Bellingshausen 21.11.1983-18.05.1985 (1986), Berlin, Potsdam.
- Peter, H.-U., Kaiser, M. & Gebauer, A.: Untersuchungen an Vögeln und Robben auf King George Island (South Shetland Islands, Antarktis). Geodätische und geophysikalische Veröffentlichungen Reihe 1 (1988a), 1-127.
- Peter, H.-U., Kaiser, M., Gebauer, A. & Zippel, D.: Zur Dynamik der Winterbestände des Weißgesicht-Scheidenschnabels (*Chionis alba*) auf King George Island (South Shetland Islands). Beitr Vogelkd 34 (1988b), 205-220.
- Peter, H.-U., Bannasch, R., Bick, A., Gebauer, A., Kaiser, M., Mönke, R. & Zippel, D.: Effects on anthropogenic influences on abundance and reproduction of Antarctic

birds and seals in the southern parts of King George Island (1988c), Fifth SCAR Symposium on Antarctic Biology.

- Peter, H.-U., Kaiser, M. & Gebauer, A.: Ecological studies in the southern giant petrel Macronectes giganteus on southwestern parts of King George Island. Geod. Geoph. Veröff. R. I 16 (1990a), 387-399.
- Peter, H.-U., Kaiser, M. & Gebauer, A.: Ecological and morphological investigations on South Polar Skuas (*Catharacta maccormicki*) and Brown Skuas (*Catharacta lonnbergi*) on Fildes Peninsula, King George Island, South Shetland Islands. Zool. Jb. Syst. 117 (1990b), 201-218.
- Peter, H.-U., Kaiser, M. & Gebauer, A.: Breeding Ecology of the Southern Giant Petrels *Macronectes giganteus* on King George Island (South Shetland Islands, Antarctic). Zoologisches Jahrbuch Systematik 118 (1991), 465-477.
- Peter, H.-U., Pfeiffer, S., Vetter, W. & Wang, Z.: Nachweis anthropogener Einflüsse im Bereich von Fildes Peninsula, King George Island. Terra Nostra 1 (2001b), 52-53.
- Peter, H.-U., Braun, S., Buesser, C., Gonzales Soto, J., Pfeiffer, S. & Wang, Z.: Brown skuas and Antarctic station activities at Fildes Peninsula, King George Island, South Shetland Islands (2002a), Poster at the XXIII. International Ornithological Congress Bejing.
- Peter, H.-U., Braun, S., Buesser, C., Gonzales Soto, J., Pfeiffer, S. & Wang, Z.: Verbreitung, Populations- und Nahrungsökologie der Skuas (*Catharacta* spec.) auf Fildes Peninsula und Ardley Island (King George Island, South Shetland Islands, Antarktis). Journal für Ornithologie 143 (2002b), 248-249.
- Pettit, T. N., Grant, G. S. & Whittow, G. C.: Ingestion of Plastics by Laysan Albatross. Auk 98 (1981), 839-841.
- Petts, J.: Handbook of Environmental Impact Assessment Vol II. (1999), Blackwell Publishing.
- Pfeiffer, S.: Effects of Human Activities of Southern Giant Petrels and Skuas in the Antarctic (2005) Ecology Institute, University of Jena, PhD Thesis.
- Pfeiffer, S. & Peter, H.-U.: Umsetzung des Umweltschutzprotokoll-Ausführungsgesetzes (AUG), Teilvorhaben 3: Bestandsaufnahme und Managementpläne für zwei touristisch genutzte Gebiete der Antarktis (2003), Umweltbundesamt. Berlin.
- Pfeiffer, S., Peter, H.-U. & Hüppop, O.: Auswirkungen anthropogener Störungen auf Skuas der Nord und Südshetlands. Journal für Ornithologie 43 (2001) 122.
- Poole, I.: Anatomical and Morphological Assessment of Plant Macrofossils from King George Island, Antarctica (2005).

- Poole, I., Hunt, R. J. & Cantrill, D. J.: A fossil wood flora from King George Island: Ecological implications for an Antarctic Eocene vegetation. Annals of Botany 88 (2001), 33-54.
- Popov, L. P. & Krylov, V. J.: Materilay po biologii morskovo leoprada rajona Juznych Shetlandskich ostrovov. Inform. Bjull. Sov. Antarkt. Eksped. 96 (1977), 26-29.
- Quellmalz, A., Brückner, A., Gutsell, J. & Peter, H.-U.: Zur Avifauna des SW-Teils von King George Island, Süd Shetland Inseln, im Südsommer 2000/2001 (2001), Institut für Ökologie, unveröffentlicher Expeditionsbericht. Jena.
- Quillfeldt, P.: Variation in breeding success in Wilson's storm petrels: influence of environmental factors. Antarctic Science 13 (2001), 400-409.
- Quillfeldt, P. & Peter, H.-U.: Provisioning and growth in chicks of Wilson's stormpetrels (*Oceanites oceanicus*) on King George Island, South Shetland Islands. Polar Biology 23 (2000), 817-824.
- RAPAL: Cumplimiento por parte del INACH al Anexo III del Protocolo al Tratado Antártico Sobre Protección del Medio Ambiente (2006), Punta Arenas, Chile. Submitted by Chile.
- Rauschert, M., Zippel, D. & Gruner, M.: Reisebericht Teil 2. Fachlicher Bericht über die Teilnahme der Biologengruppe der DDR an der 30. Sowjetischen Antarktisexpedition (SAE), Station "Bellingshausen", King George Island (Südshetlandinseln/Antarktis) (1987), unveröffentl. Ber. Berlin, Potsdam.
- Regel, J. & Pütz, K.: Effect of human disturbance on body temperature and energy expenditure in penguins. Polar Biology 18 (1995), 246-253.
- Reinhardt, K., Hahn, S., Peter, H.-U. & Wemhoff, H.: A review of diets of southern hemisphere skuas. Marine Ornithology 28 (2000), 7-19.
- Richardson, W. J., Greene, C. R. J. & Malme, C. I. Marine mammals and noise (1995), London: Academic Press. 576.
- Riffenburgh, B.: Impacts on the Antarctic environment: tourism vs government programmes. Polar Record 34 (1998) 193-196.
- Roberts, B.: The life cycle of Wilson's Petrel *Oceanites oceanicus* (Kuhl). British Graham Land Expedition Scientific Report 1 (1940) 141-194.
- Roby, D. D., Sallaberry, M. & Brink, K.L.: Notes on Petrels (*Procellariiformes*) breeding on Ardley Island, South Shetland Islands. Ser. Cient. Inst. Antárt. Chil. 34 (1986), 67-72.
- Rothstein, S.I.: Plastic particle pollution of the surface of the Atlantic Ocean: evidence from a seabird. Condor 75 (1973), 344-366.
- Ruiz, G.M., Rawlings, T.K., Dobbs, F.C., Drake, L.A., Mullady, T., Huq, A. & Colwell,R.: Global spread of microorganisms by ships. Nature 408 (2000), 49-50.

- Sallaberry, M., Valencia, J., Pincheira, B. & Lazzaro, H.: Resultados del programma chileno de anillado de aves antarticas: recapturas en las islas Shetland del Sur [Results of the Chilean Antarctic Seabird banding program: recovery data from the South Shetland Islands]. Ser. Cient. Inst. Antárt. Chil. 36 (1987), 157-165.
- Salwicka, K. & Stonehouse, B.: Visual monitoring of heartbeat and respiration in Antarctic seals. Polish Polar Research 21 (2000), 189-197.
- SCAR: Resolution 1 (2000) Guidelines for Implementation of the Framework for Protected Areas set forth in Article 2, Annex V of the Environmental Protocol. SCAR Bulletin 140 (2001), 6-15.
- Selye, H.: The Story of the Adaptation Syndrome (1952), Montreal: Acta.
- Shen, Y.: Ed. Stratigraphy and palaeontology of Fildes Peninsula, King George Island (1994a), State Antarctic Committee Monograph.
- Shen, Y.: Subdivision and correlation of Cretaceous to Paleogene volcano-sedimentary sequence from Fildes Peninsula, King George Island, Antarctica. In: Y. Shen. Stratigraphy and palaeontology of Fildes Peninsula, King George Island (1994b), 1-36.
- Sheppard, D. S., Campbell I. B., Claridge, G. G. C. & Deely, J. M.: Contamination of soil about Vanda Station, Antarctica (1994), Inst. Geol. Nuclear Science.
- Shuford, W. D. & Spear, L. B.: Surveys of breeding chinstrap penguins in the South Shetland Islands, Antarctica. Br. Antarct. Surv. Bull. 81 (1988), 19-30.
- Silverin, B.: Stress responses in birds. Poult. Avian Biol. Rev. 9 (1998), 153-168.
- Simoes, J.C., Bremer, U.F., Aquino, F.E. & Ferron, F.A.: Morphology and variations of glacial drainage basins in the King George Island ice field, Antarctica. In: Annals of Glaciology, Vol 29 (1999), Int Glaciological Soc, Cambridge, 220-224.
- Simonov, I.M.: Zivotnyj mir poluostrova Fajlds [The wildlife of Fildes Peninsula]. Trudy arkt. y antarkt. naucno-issled. Inst., Leningrad 318 (1973), 183-192.
- Slip, D. J., Green, K. & Woehler, E. J.: Ingestion of anthropogenic articles by seabirds at Macquarie Island. Marine Ornithology 18 (1990) 74-77.
- Smellie, J. L., Pankhurst, R. J., Thomson, M. R. A. & Davies, R. E. S.: The Geology of the South Shetland Islands: VI. Stratigraphy, Geochemistry and Evolution. British Antarctic Survey Scientific Reports 87 (1984), 1-85.
- Smith, R. C., Fraser, W. R. & Stammerjohn, S.: Climate variability and ecological response of the marine ecosystem in the Western Antarctic Peninsula (WAP) region. In: D. Greenland, D. G. Goodin, R. C. Smith. Climatic variability and ecosystem response at long-term ecological research sites (2003), Oxford University Press, Oxford, 158-173.

- Smykla, J., Szarek-Gwiazda, E. & Krzewicka, B.: Trace elements in the lichens Usnea aurantiago-atra and Usnea antarctica from the vicinity of Uruguay's Artigas research station on King George Island, Maritime Antarctic. Polish Botanical Studies 19 (2005), 49-57.
- Soave, G. E., Coria, N. R., Montalti, D. & Curtosi, A.: Breeding flying birds in the region of the Fildes Peninsula, King George Island, South Shetland Islands, Antarctica, 1995/96. Marine Ornithology 28 (2000), 37-40.
- Stallwood, B., Shears, J., Williams, P. A. & Hughes, K. A.: Low temperature bioremediation of oil-contaminated soil using biostimulation and bioaugmentation with a *Pseudomonas* sp. from maritime Antarctica. Journal of Applied Microbiology 99 (2005), 794-802.
- Stone, R., Ridout, M. & Shears, J.: Unpublished data from observations on the effects of helicopter overflights on the behaviour of king penguins (*Aptenodytes patagonicus*) at South Georgia, South Atlantic (2003), British Antarctic Survey. Cambridge.
- Stonehouse, B. & Crosbie, K.: Tourist impacts and management in the Antarctic Peninsula area. In: M. E. Johnston, C. M. Hall. Polar Tourism (1995), Wiley, West Sussex, 217-234.
- Suter, G.W.: Ecological Risk Assessment (1993), Lewis Publishers, Boca Raton, Fla.
- Taylor, R. H. & Wilson, P. R.: Recent increase and southern expansion of Adélie penguin populations in the Ross sea, Antarctica, related to climate warming. New Zealand Journal of Ecology 14 (1990), 25-29.
- Thomson, R.B.: Effects of Human Disturbance on an Adélie Penguin Rookery and Measures of Control. In: G.A. Llano. Adaptations within Antarctic Ecosystems (1977), Smithsonian Institution, Washington, 1177-1180.
- Tin, T. & Roura, R.: Environmental Reports of Fildes Peninsula, 1988-1997: Benchmarks for Environmental Management (2004), Antarctic and Southern Ocean Coalition, 13.
- Toates, F. Stress: Conceptual and Biological Aspects (1995), John Wiley and Sons, New York.
- Torres, D.: Survey experience on marine debris at Cape Shirreff, Livingston Island, Antarctica (2000), International Conference on Marine Debris, Honolulu, Hawaii.
- Torres, T.: Palinoflora y Macroflora de la Península Fiides, Isla Rey Jorge, Islas Shetland del Sur, Antártica. Monografia Numero Especial Serie Científica INACH (2001).

- Turner, J., Colwell, S. R., Marshall, G. J., Lachlan-Cope, T. A., Carleton, A. M., Jones,P. D., Lagun, V., Reid, P. A. & Iagovkina, S.: Antarctic climate change during the last 50 years. International Journal of Climatology 25 (2005), 279-294.
- Ulbricht, J. & Zippel, D.: Delayed Laying and Prolonged Fasting in Adelie Penguins Pygoscelis-Adeliae. Polar Biology 14 (1994), 215-217.
- Valencia, J. & Sallaberry, M.: Censo de pingüinos en Isla Ardley (Shetland del Sur) [The number of penguins at Ardley Island (South Shetlands)]. Ser. Cient. Inst. Antárt. Chil. 30 (1983), 93-96.
- Van den Brink, N. W. & Pigott, K.: Effects of sampling blood and uropygial oil on breeding success of Antarctic birds. Journal of Field Ornithology 67 (1996), 623-629.
- van Franeker, J. A. & Bell, P. J.: Plastic ingestion by petrels breeding in Antarctica. Marine Pollution Bulletin 19 (1988) 672-674.
- Vogt, S., Braun, M. & Jaña, R.: The King George Island Geographic Information System Project. Pesquisa Antártica Brasileira 4 (2004) 183-186.
- Walker, T. R., Reid, K., Arnould, J. P. Y. & Croxall, J. P.: Marine debris surveys at Bird Island, South Georgia 1990-1995. Marine Pollution Bulletin 34 (1997) 61-65.
- Wang, Z. & Norman, F. I.: Foods of the South Polar Skua Catharacta maccormicki in the eastern Larsemann Hills, Princess Elizabeth Land, East Antarctica. Polar Biology 13 (1993), 255-262.
- Wang, Z., Norman, F. I., Burgess, J. S., Ward, S. J., Spate, A. P. & Carson, C. J.: Human influences on breeding of south polar skuas in the eastern Larsemann Hills, Princess Elizabeth Land, East Antarctica. Polar Record 32 (1996), 43-50.
- Wang, Z. & Peter, H.-U.: Comparison on ecology of skua populations at Great Wall Station and Zhonshan Station. Chinese Journal of Polar Research 14 (2002a), 83-92.
- Wang, Z. & Peter, H.-U.: Strategy of Nesting and territory of the skuas near Great Wall Station at King George Island, Antarctica. Journal of Natural Science Advance 12 (2002b), 34-39.
- Warham, J.: The Petrels Their Ecology and Breeding Systems (1990), Academic Press, London.
- Weimerskirch, H., Shaffer, S.A., Mabille, G., Martin, J., Boutard, O. & Rouanet, J. L.: Heart rate and energy expenditure of incubating wandering albatrosses: Basal levels, natural variation, and the effects of human disturbance. Journal of Experimental Biology 205 (2002), 475-483

- Welcker, J.: Untersuchungen zum Geschlechterverhältnis junger Dominikanermöwen Larus dominicanus (Lichtenstein 1823) (2000), Dipl.-Arbeit Institut für Ökologie. Jena, Friedrich-Schiller-Universität.
- Welcker, J. & Peter, H.-U.: Breeding distribution and breeding success in the Kelp gull (Larus dominicanus) on Fildes Peninsula, King Georg Island. The Ring 21 (1999), 196.
- Williams, R., Lusseau, D. & Hammond, P. S.: Estimating relative energetic costs of human disturbance to killer whales (Orcinus orca). Biological Conservation 133 (2006), 301-311.
- Wilson, K.-J., Taylor, R. H. & Barton, K. J.: The impact of man on Adélie Penguins at Cape Hallett, Antarctica. In: K. R. Kerry, G. Hempel. Antarctic Ecosystems. Ecological Change and Conservation (1990) Springer Verlag, Berlin.
- Wilson, R. P. & al.: To think or swim: does it really cost penguins more to waddle? Journal of Avian Biology 30 (1999), 221-224.
- Wilson, R. P., Alvarrez, B., Latorre, L., Adelung, D., Culik, B. & Bannasch, R.: The movements of gentoo penguins *Pygoscelis papua* from Ardley Island, Antarctica. Polar Biology 19 (1998), 407-413.
- Wilson, R. P., Coria, N. R., Spairani, H. J., Adelung, D. & Culik, B.: Human-induced behaviour in Adélie penguins *Pygoscelis adeliae*. Polar Biology 10 (1989), 77-80.
- Wilson, R. P., Culik, B., Danfeld, R. & Adelung, D.: People in Antarctica how much do Adelie Penguins *Pygoscelis adeliae* care? Polar Biology 11 (1991), 363-370.
- Wilson, R. P. & Culik, B. M.: Energy studies of free-living seabirds: Do injections of doubly-labeled water affect Gentoo Penguin behavior? Journal of Field Ornithology 66 (1995), 484-491.
- Wingfield, J. C., Maney, D. L., Breuner, C. W., Jacobs, J. D., Lynn, S., Ramenofsky,M. & Richardson, R. D.: Ecological bases of hormone-behavior interactions: The "emergency life history stage". American Zoologist 38 (1998), 191-206.
- Woehler, E. J., Cooper, J., Croxall, J. P., Fraser, W. R., Kooyman, G. L., Miller, G. D.,
 Nel, D. C., Patterson, D. L., Peter, H.-U., Ribic, C. A., Salwicka, K.,
 Trivelpiece, W. Z. & Weimerskirch, H.: A statistical assessment of the status and trends of Antarctic and Subantarctic seabirds (2001), SCAR BBS.
- Woehler, E. J., Penny, R. L., Creet, S. M. & Burton, H. R.: Impacts of human visitors on breeding success and long-term population trends in Adélie Penguins at Casey, Antarctica. Polar Biology 14 (1994), 269-274.
- Yanez, J., Nunez, H., Valencia, J. & Schlatter, R. P.: Aumento de las poblaciones de pingüinos pigoscelidos en isla Ardley, Shetland del Sur [Increase in population

size of pygescelid penguins at Ardley Island, South Shetlands.]. Ser. Cient. Inst. Antárt. Chil. 31 (1984), 97-101.

- Ydenberg, R. C. & Dill, L. M.: The economics of fleeing from predators. Advances in the Study of Behavior 16 (1986), 229-249.
- Young, E. C.: Long-Term Stability and Human Impact in Antarctic Skuas and Adelie Penguins. In: K. R. Kerry, G. Hempel. Antarctic Ecosystems. Ecological Change and Conservation (1990), Springer Verlag, Heidelberg, 231-236.
- Zhao, Y. & Li, R. Q.: C-14 dating of moss peat banks in Fildes Peninsula, Antarctica. Chinese Science Bulletin 44 (1999), 1817-1819.
- Zhao, Y. & Xu, C.-H.: Human impacts on the terrestrial ecosystem of Fildes Peninsula of King George Island. Antarctica. Journal of Environmental Science 12 (2000), 12-17.

10. Publications related to this project

Paper

Buesser, C., Grunewald, U., Kahl, T., Mustafa, O., Pfeiffer, S. & Peter, H.-U.: Environmental data and human activities on Fildes Peninsula and Ardley. Terra Nostra 2005/03 (2005), 32-33.

Hahn, S. & Peter, H.-U.: Habitat selection and reproduction of the Antarctic midge *Parochlus steinenii* at King George Island. Terra Nostra 2005/03 (2005), 59.

Hahn, S. & Peter, H.-U.: Spatial distribution and reproduction parameters of the Antarctic midge *Parochlus steinenii* at King George Island. SCAR Conference, International SCAR Biology Symposium, Curitiba, Brazil (2005), 188.

Hahn, S. & Reinhardt, K.: Habitat preference and reproductive traits of the Antarctic midge *Parochlus steinenii* (Diptera; Chironomidae). Antarctic Science 18 (2) (2006), 175-181.

Mustafa, O., Bassin. M., Chupin, I., Flores, M., Godoy, C., Peter, H.-U., Pfeiffer, S. Rosello, M. J. & Valencia, J.: Changes in the spatial distribution of a 3-species penguin rookery at Ardley Island (South Shetland Islands), SCAR Conference, International SCAR Biology Symposium, Curitiba, Brazil (2005), 220.

Mustafa, O., Chupin, I., Peter, H.-U., Pfeiffer, S &. Rosello, M. J.: Bestandsentwicklung und Koloniegrößen bei Zügel-, Adelie- und Eselspinguinen auf Ardley Island, Südshetlandinseln, Antarktis. 138. Jahresversammlung der Deutschen Ornithologen-Gesellschaft, Stuttgart (2005).

Mustafa, O., Bertges, D., Bertges, M. & Peter, H.-U.: Environmental monitoring in the Antarctic by using a Rangefinder-GPS-System for positioning of distant and fast moving objects. Terra Nostra 2005/03 (2005), 108-109.

Mustafa, O., Buesser, C., Pfeiffer, S. & Peter, H.-U.: Mapping of traffic activities on Fildes Peninsula and Ardley Island – methods and results. Terra Nostra 2005/03 (2005), 108.

Peter, H.-U., Buesser, C., Mustafa, O. & Pfeiffer, S.): Biological data and risk assessment (Fildes Peninsula and Ardley Island). Terra Nostra 2005/03 (2005), 118-119.

Peter, H.-U., Buesser, C., Mustafa, O. & Pfeiffer, S.: Risk assessment for Fildes Peninsula and Ardley Island and the development of management plans for designation as Antarctic Specially Protected or Managed Areas. Terra Nostra 2005/03 (2005),119-120.

Peter, H.-U., Buesser, C., Froehlich, A., Grunewald, U., Kahl, T.,. Mustafa, O., Pfeiffer, S. & Ritz, M.: Human impact and survey of indicator species on Fildes Peninsula and Ardley Island (King George Island, South Shetland Islands). Terra Nostra 2004/4 (2004), 135.

Peter, H.-U., Buesser, C., Froehlich, A., Mustafa, O., Pfeiffer, S., Ritz, M., Valencia, J. & Wang, Z.: Antarktische Seevögel und Managementpläne für Fildes Peninsula und Ardley Island (King George Island, South Shetland Islands). 137. Tagung der Deutschen Ornithologen-Gesellschaft Kiel, Oktober 2004, Tagungsband (2004), 107.

Peter, H.-U., Buesser, C., Mustafa O., Pfeiffer S., & Ritz, M. (2006): Assessment of seabird breeding parameters towards the management of the Fildes Peninsula, King George Island, Antarctica. Journal of Ornithology 147 suppl. (2006), 228.

Peter, H.-U.: Die Vogelwelt der Polarregionen und ihre Gefährdung. In: J. L.Lozan (ed): Warnsignale aus den Polarregionen (2006), Hamburg, 140-146.

Pfeiffer, S., Buesser, C., Mustafa, O. & Peter, H.-U.: Tourism Growth and Proposed Management Solutions in the Fildes Peninsula Region (King George Island, Antarctica). Tourism in Marine Environments (2007), in press.

Pfeiffer, S. & Peter, H.-U.: Effect of visitors and air traffic on skuas and southern giant petrels in the south-western part of King George Island, South Shetland Islands (2004). Terra Nostra 2004/4 (2004), 139.

Pfeiffer, S. & H.-U. Peter. Von Verhaltensstudien an Seevögeln zu Managementvorschlägen – Fallstudie auf der Fildes Halbinsel, King George Island,

Antarktis. 137. Jahresversammlung der Deutschen Ornithologen-Gesellschaft, Kiel, Oktober 2004, Tagungsband (2004), 108.

Pfeiffer, S., Boehm, E., Buesser, C., Chupin, I., Flores, M., Godoy, C., Mustafa, O. & Peter, H.-U.: Risk Assessment of ASPA 150 Ardley Island (King George Island, South Shetlands). Terra Nostra 2005/03 (2005), 121.

Pfeiffer, S., Buesser, C., Mustafa, O. & Peter, H.-U.: Management plan drafts for the southwestern part of King George Island. Terra Nostra 2005/03 (2005), 120.

Pfeiffer, S. (2005): Effects of Human Activities on Southern Giant Petrels and Skuas in the Antarctic. PhD Thesis (2005) Ecology Institute, University of Jena – <u>http://www.db-thueringen.de/dissOnline/FSU_Jena_Pfeiffer_Simone</u>.

Pfeiffer, S. & Peter, H.-U.: Effects of human activities on Southern Giant Petrels and skuas in the Antarctic. Journal of Ornithology 147 suppl. (2006), 229.

Poster

Hahn, S. & Peter, H.-U.: Habitat selection and reproduction of the Antarctic midge *Parochlus steinenii* at King George Island (2005). SCAR Conference, International SCAR Biology Symposium, Curitiba, Brazil.

Hahn, S. & Peter, H.-U.: Habitat selection and reproduction of the Antarctic midge *Parochlus steinenii* at King George Island (2005), 22nd International Polar Meeting, Jena.

Mustafa, O., Bassin, M., Chupin, I., Flores, M., Godoy, C., Peter, H.-U., Pfeiffer, S., Rosello, M. J. & Valencia, J.: Changes in the special distribution of a 3-species penguin rookery at Ardley Island (South Shetland Islands) (2005), SCAR Conference, International SCAR Biology Symposium, Curitiba, Brazil.

Mustafa, O., Bertges, D., Bertges, M. & Peter, H.-U: Environmental monitoring in the Antarctic by using a Rangefinder-GPS-System for positioning of distant and fast moving objects. (2005), 22nd International Polar Meeting, Jena.

Mustafa, O., Chupin, I., Peter, H.-U., Pfeiffer, S. & Rosello, M. J.: Bestandesentwicklung und Koloniegrößen bei Zügel-, Adelie- und Eselspinguinen auf Ardley Island, Südshetlandinseln, Antarktis (2005), 138. Jahresversammlung der Deutschen Ornithologen-Gesellschaft, Stuttgart.

Peter, H.-U., Buesser, C., Mustafa, O., Pfeiffer, S., Ritz, M.: Assessment of seabird breeding parameters towards the management of the Fildes Peninsula, King George Island, Antarctica (2006), 24th International Ornithological Congress, Hamburg.

Peter, H.-U., Buesser C., Mustafa, O. & Pfeiffer, S: Risk assessment for Fildes Peninsula and Ardley Island and the development of management plans for designation as Antarctic Specially Protected or Managed Areas . (2005), 22nd International Polar Meeting, Jena.

Peter, H.-U., Buesser, C., Froehlich, A., Grunewald, U., Kahl, T., Mustafa, O., Pfeiffer, S. & Ritz, M.: Human impact and survey of indicator species on Fildes Peninsula and Ardley Island (King George Island, South Shetland Islands) (2004), XXVIII SCAR Open Science Conference, Bremen.

Peter, H.-U., Buesser, C., Froehlich, A., Grunewald, U., Kahl, T., Mustafa, O., Pfeiffer, S & Ritz, M.: Human impact and survey of indicator species on Fildes Peninsula and Ardley Island (King George Island, South Shetland Islands) (2005), Texas Workshop.

Pfeiffer, S., Möstl,, E., Muchar-Schulz, A. & Peter, H.-U.: Effects of disturbance on two Antarctic seabird species - analysis of faecal hormones (2003), 4. EOU conference, Chemnitz.

Pfeiffer, S. & H.-U. Peter: Effect of visitors and air traffic on skuas and southern giant petrels in the south-western part of King George Island, South Shetland Island (2004), XXVIII SCAR Open Science Meeting, Bremen.

Pfeiffer, S. & Peter, H.-U.: Von Verhaltensstudien an Seevögeln zu Managementvorschlägen – Fallstudie auf der Fildes Halbinsel, King George Island (2004), Antarktis. 137. Jahresversammlung der Deutschen Ornithologen-Gesellschaft, Kiel.

Pfeiffer, S. & H.-U. Peter: Effect of visitors and air traffic on skuas and southern giant petrels in the south-western part of King George Island, South Shetland Islands (2005), Texas Workshop.

Pfeiffer, S., Böhm, E., Buesser, C., Chupin, I., Flores, M., Godoy, C., Mustafa, O. & Peter, H.-U.: Risk Assessment of ASPA 150 Ardley Island (King George Island, South Shetlands) (2005), 22nd International Polar Meeting, Jena.

Pfeiffer, S. & Peter, H.-U.: Effects of human activities on Southern Giant Petrels and skuas in the Antarctic (2006), 24th International Ornithological Congress, Hamburg.

Talks:

Buesser, C., Grunewald, U., Kahl, T., Mustafa, O., Pfeiffer, S. & Peter, H.-U.: Environmental data and human activities on the Fildes Peninsula and Ardley Island. Workshop 'Possibilities for Environmental Management of Fildes Peninsula and Ardley Island' (2006), Bellingshausen Station, King George Island, Antarctic.

Buesser, C., Froehlich, A., Mustafa, O., Pfeiffer, S., Ritz, M. & Peter, H.-U.: Fildes Peninsula and Ardley Island, South Shetland Islands, Antarctica – Survey and managements proposals for an area with multiple use (2006), III international Scientific Conference "Scientific investigations in Antarctica", Kiev.

Buesser, C., Grunewald, U., Kahl, T., Mustafa, O., Pfeiffer, S. & Peter, H.-U.: Environmental data and human activities on Fildes Peninsula and Ardley (2005), 22nd International Polar Meeting, Jena.

Mustafa, O., Buesser, C., Pfeiffer, S. & Peter, H.-U.: Mapping of traffic activities on Fildes Peninsula and Ardley Island – methods and results (2005), 22nd International Polar Meeting, Jena.

Mustafa, O., Buesser, C., Grunewald, U., Peter, H.-U., & Pfeiffer, S.: Valuable Physical Evidence from the Fildes Peninsua and Ardley Island. Workshop 'Possibilities for Environmental Management of Fildes Peninsula and Ardley Island' (2006), Bellingshausen Station, King George Island, Antarctic.

Mustafa, O., Buesser, C., Peter, H.-U., & Pfeiffer, S.: Mapping of traffic activities on Fildes Peninsula and Ardley Island – methods and results. Workshop 'Possibilities for Environmental Management of Fildes Peninsula and Ardley Island' (2006) Bellingshausen Station, King George Island, Antarctic.

Peter, H.-U., Buesser, C., Froehlich, A., Hahn ,S., Mustafa, O., Pfeiffer, S. & Ritz, M.: Fauna of the Fildes Peninsula and Ardley Island. Workshop 'Possibilities for Environmental Management of Fildes Peninsula and Ardley Island' (2006), Bellingshausen Station, King George Island, Antarctic.

Peter, H.-U. (2005): Risk assessment for Fildes Peninsula and Ardley Island and the development of management plans for designation as Antarctic Specially Protected or Managed Areas – a short introduction (2005) 22nd International Polar Meeting, Jena.

Peter, H.-U., Buesser, C., Mustafa, O. & Pfeiffer, S.: Biological data from Fildes Peninsula and Ardley Island (2005), 22nd International Polar Meeting, Jena.

Peter, H.-U., Buesser, C., Chupin, I., Janicke, T., Kahles, A., Pfeiffer S., Prieto S., Ritz, M., Wang, Z. & Welcker, J.: Mortalität von Skua- und Sturmschwalben-Küken in der Antarktis (2003), 21. Internationale Polartagung Kiel.

Peter, H.-U.: Risk assessment for the Fildes Peninsula and Ardley Island and the development of management plans for designations of Antarctic Specially Protected or Managed Areas (2004), Meeting of the SCAR-Standing Scientific Group on Life Science, Group of Experts on Birds, TEXEL/NL.

Peter, H.-U., Buesser, C., Mustafa, O. & Pfeiffer, S.: Risk assessment for Fildes Peninsula and Ardley Island and possible elements of a draft management plan for designation as Antarctic Specially Protected or Managed Areas- an introduction. Workshop 'Possibilities for Environmental Management of Fildes Peninsula and Ardley Island' (2006), Bellingshausen Station, King George Island, Antarctic.

Peter, H.-U., Buesser, C., Froehlich, A., Mustafa, O., Pfeiffer, S., Ritz, M., Valencia, J. & Wang, Z.: Antarktische Seevögel und Managementpläne für Fildes Peninsula und Ardley Island (King George Island, South Shetland Islands) (2004), Tagung der Deutschen Ornithologen-Gesellschaft, Kiel.

Peter, H.-U., Buesser, C., Froehlich, A., Mustafa, O., Pfeiffer, S. & Ritz, M.: Antarctic seabirds and seals and management of human activities at the Fildes Peninsula, King George Island (2006), SCAR Open Science Conference Hobart, Australia.

Peter, H.-U., Buesser, C., Froehlich A., Mustafa, O., Pfeiffer, S. & Ritz, M.: Biological data, risk assessment and the development of management ideas for Fildes Peninsula and Ardley Island (2006), 13. International Symposium on Polar Sciences KOPRI, Incheon, Korea.

Peter, H.-U., Buesser, C., Mustafa, O. & Pfeiffer, S.: Environmental impact assessment on Fildes Peninsula (2006), Workshop China-Germany Partnership in Polar Science, Guilin, China.

Pfeiffer, S., Möstl E., Kuchar-Schulz, A. & H.-U. Peter: Nachweis von Störungen an zwei Seevogelarten in der Antarktis durch Hormonanalyse der Kotproben (2003), 136. Jahresversammlung der Deutschen Ornithologen-Gesellschaft, Halberstadt.

Pfeiffer, S., Buesser, C., Mustafa, O. & Peter, H.-U. (2005): Risk assessment and possible elements of draft management plan for the southwestern part of King George Island (2005), 22nd International Polar Meeting, Jena.

Pfeiffer, S., Boehm, E., Buesser, C., Mustafa, O. & Peter, H.-U.: Vegetation studies. Workshop 'Possibilities for Environmental Management of Fildes Peninsula and Ardley Island' (2006), Bellingshausen Station, King George Island, Antarctic.

Pfeiffer, S., Buesser, C., Mustafa, O. & Peter, H.-U.: Modules for designing Fildes Peninsula and Ardley Island as an Antarctic specially managed area (ASMA), discussion of possible alternatives. Workshop 'Possibilities for Environmental Management of Fildes Peninsula and Ardley Island' (2006), Bellingshausen Station, King George Island, Antarctic.

Pfeiffer, S.: Environmental risk assessment and questionnaire. Workshop 'Possibilities for Environmental Management of Fildes Peninsula and Ardley Island' (2006), Bellingshausen Station, King George Island, Antarctic.

Appendix 1: Plant species occurring in the study area

Tah	1.	Vascular	nlante	of the	Fildes	Region
Tab.	1.	vasculat	plants	or the	Flues	Region

Vascular plants	Fildes Peninsula	Ardley Island
Colobanthus quitensis (Kunth) Bartl	+	
Deschampsia antarctica Desv.	+	+

Tab. 2: Lichen species in the study area

*endemic in the Antarctic and Sub-Antarctic Regions. Sources: 1 = British Antarctic Survey Herbarium; 2 = Ochyra, 1998; 3 = Guzmán & Redon F., 1981; 4 = Chen & Ahti, 1999; 5 = Mikhail Andreev (Andreev, 1988; Andreev, 1989 & nonpublished data: 6 = Olech, 2004; 7 = Inoue, 1993.

	Fildes	Ardley	Fildes
Lichen species	Peninsula	Island	Region
*Acarospora convoluta Darb.	1	1	5
*Acarospora macrocyclos Vain.	1, 3, 6	6	5
Amandinea augusta (Vain.) Søchting & Øvstedal (Buellia augusta Vain.)	1,6		5
Amandinea coniops (Wahlenb.) M. Choisy ex Scheid. (Buellia coniops (Wahlenb.) Th. Fr.)	1, 3, 6	1	5
Amandinea latemarginata (Darb.) Søchting & Øvstedal		6	
* <i>Amandinea petermannii</i> (Hue) Matzer, Mayrh. & Scheidegger (<i>Rinodina petermannii</i> (Hue) Darb., R. convoluta D. C. Linds.)	1, 3	1, 6	5
Amandinea punctata (Hoffm.) Coppins & Scheid. (Buellia punctata (Hoffm.) A. Massal.)	1,6		5
Arthrorhaphis citrinella (Ach.) Poelt	6	6	
Aspicilia atroviolacea (Flotow in Nyl.) Hue	1	1	
*Bacidia stipata M. Lamb	1	1,6	5
Bellemerea alpina (Sommerf.) Clauz. & Roux	1		
Bryoria chalybeiformis (L.) Brodo & D. Hawksw.	1, 3		5
*Buellia anisomera Vain.	1, 3	6	5
*Buellia cladocarpiza Lamb	3		
Buellia aff. darbishirei I. M. Lamb		6	
*Buellia granulosa (Darb.) Dodge	1, 3	6	5
*Buellia latemarginata Darb.	3		
*Buellia melanostola (Hue) Darb.	3		
Buellia papillata (Sommerf.) Tuck	1		5
*Buellia perlata (Hue) Darb.	3		
*Buellia russa (Hue) Darb.	1, 3, 6	1	5
*Buellia subpedicellata (Hue) Darb.	3		
Caloplaca ammiospila (Ach.) Oliv. (Caloplaca nigrescens	1,6		5
Golubk. & Savicz, Caloplaca cinnamomea (Th. Fr.) Oliv.)			
Caloplaca athallina Darb.			5
Caloplaca austroshetlandica (Zahlbr.) Olech & Sochting	1		
*Caloplaca cirrochrooides (Vain.) Zahlbr.	1,6	1	5
<i>Caloplaca citrina</i> (Hoffm.) Th. Fr. (Pyrenodesmia mawsonii C. W. Dodge)	1,6		5

		1	-
Caloplaca flavorubescens (Huds.) J. R. Laundon (Caloplaca			5
aurantiaca (Lightf.) Th. Fr.)			
*Caloplaca iomma Olech & Sochting	1	(
Caloplaca johnstonii (C. W. Dodge) Søchting & Olech	6	6	
Caloplaca jungermanniae (Wahl.) Th. Fr.	1		
Caloplaca lucens (Nyl.) Zahlbr.	1	1	
*Caloplaca millegrana (Müll. Arg.) Zahlbr.	1	1	
Caloplaca phaeocarpella (Nyl.) Zahlbr.	1		_
Caloplaca regalis (Vain.) Zahlbr.	1, 3	1,6	5
Caloplaca saxicola (Hoffm.) Nordin (Caloplaca murorum			5
(Hoffm.) Th. Fr.)			_
Caloplaca sublobulata (Nyl.) Zahlbr.	1, 3, 6	1,6	5
Caloplaca tetraspora (Nyl.) Oliv.	1,6		5
Caloplaca tiroliensis Zahlbr.	1,6		
*Candelariella flava (Dodge & Baker) Castello & Nimis	1,6	6	5
(Protoblastenia flava C. W. Dodge & G. E. Baker,			
Protoblastenia citrina C. W. Dodge, Candelariella			
antarctica Filson, Candelariella hallettensis (J. S. Murray)			
Øvstedal, Protoblastenia hallettensis (J. S. Murray) C. W.			
Dodge, Lecidea (Biatora) hallettensis J. S. Murray)			-
Candelariella vitellina (Hoffm.) Müll. Arg.	1,6	1,6	5
*Carbonea assentiens (Nyl.) Hertel	1,6	6	5
Carbonea vorticosa (Flk.) Hertel	1		5
Catillaria contristans (Nyl.) Zahlbr.	6		5
*Catillaria corymbosa (Hue) M. Lamb	1, 3		5
Cetraria aculeata (Schreb.) Fr.	1,6	6	5
Cladonia borealis Stenroos	4,6	1	5
Cladonia carneola (Fr.) Fr. Lich. Eur.		4	
Cladonia chlorophaea (Flörke ex Sommerf.) Sprengel	1	4, 6	5
Cladonia coccifera (L.) Willd.	1		
Cladonia cornuta (L.) Hoffm.	4	4	
Cladonia deformis (L.) Hoffm.	4	4	
Cladonia fimbriata (L.) Fr.	4,6		5
Cladonia furcata (Huds.) Schrad.	1		
Cladonia gracilis ssp. elongata (L.) Willd.; (Jacq.) Vain	1, 6		4, 5
emend Ahti			
Cladonia novochlorophaea (Sipman) Brodo & Ahti		4	
Cladonia pocillum (Ach.) O.J. Rich.	1		
Cladonia pyxidata (L.) Hoffm.	4	4	
Cladonia sarmentosa (Hooker & Taylor) Dodge	4	4	
Cladonia cf. weymouthii Wilson ex Archer	3	4	5
Coelopogon epiphorellus (Nyl. in Crombie) Brusse &	1,6	6	5
Kärnefelt (Cetraria epiphorella (Nyl.) Du Rietz,			
Cornicularia epiphorella (Nyl.) Du Rietz).			
Collema ceraniscum Nyl.			5
Cystocoleus ebeneus (Dillwyn) Thwaites	1, 3, 6		5
Dermatocarpon polyphyllizum (Nyl.) Blomb. & Forssell			7
Dermalocarpon polyphyllizum (Nyl.) Biolind. & Folssen			
Fuscidea asbolodes (Nyl.) Hertel & V. Wirth	6		5
Fuscidea asbolodes (Nyl.) Hertel & V. Wirth	6		5 5
	6		
Fuscidea asbolodes (Nyl.) Hertel & V. Wirth Fuscidea mollis (Wahlenb.) V. Wirth & Vězda		1,6	

*Huea cerussata (Hue) Dodge & Baker (Blastenia cerussata	1,6	6	5
Darb., Blastenia austroshetlandica Zahlbr., Caloplaca			
austroshetlandica (Zahlbr.) Olech & Søchting).			
Huea coralligera (Hue) C. W. Dodge & G. E. Baker	6		5
(Blastenia coralligera (Hue) Darb., Caloplaca coralligera			
(Hue) Zahlbr.).			
Huea grisea (Vain.) M. Lamb.	1		
Hypogymnia lugubris (Pers.) Krog.	1,6		5
Lecania brialmontii (Vain.) Zahlbr.		6	5
Lecania gerlachei (Vain.) Darb		6	5
Lecania glauca Øvstedal & Søchting	6	6	
Lecania siplei Dodge	1	1	5
*Lecanora alutacea Hue	1	1	5
Lecanora dispersa (Pers.) Sommerf.	1		5
Lecanora epibryon (Ach.) Ach.			5
*Lecanora expectans Darb.	1		5
Lecanora flotowiana Spreng.		6	
Lecanora hagenii Ach. (Lecanora behringii Nyl.)		0	5
Lecanora intricata (Ach.) Ach.	6		5
Lecanora leptacinodes (Vain.) Dodge	1		
Lecanora parmelinoides Lumbsch.	1		
*Lecanora physciella (Darb.) Hertel (Lecidea physciella	1,6		5
Darb.)	1, 0		5
,	1.6	6	57
Lecanora polytropa (Hoffm.) Rabenh.	1,6	0	5,7 5
Lecanora symmicta (Ach.) Ach. (Biatora symmictera (Nyl.)			5
Räsänen).			5
Lecanora umbrina (Ach.) A. Massal.			5
Lecanora varia (Hoffm.) Ach.		(5
Lecidea atrobrunnea (Ramond ex Lam. & DC.) Schaer.	1	6	5
Lecidea cancriformis Dodge & Baker	1		5
Lecidea lapicida (Ach.) Ach.	1		5
Lecidea tessellata Flörke			5
Lecidella carpathica Koerb.	1		
Lecidella elaeochroma (Ach.) M. Choisy	1		5
Lecidella euphorea (Flörke) Hertel			5
Lecidella stigmatea (Ach.) Hertel & Leuckert	1		5
Lecidella sublapicida (C. Knight) Hertel	1,6		5
Lepraria caesioalba (B. de Lesd.) Laundon	1		
Lepraria incana (L.) Ach. (Lepraria aeruginosa (Wigg.)			5
Sm.)			
Lepraria neglecta (Nyl.) Lettau			5
Leproloma membranaceum (Dicks.) Vain. (Lepraria			5
membranacea (Dicks.) Vain.)			
*Leptogium puberulum Hue	1, 3, 6	6	5
Massalongia carnosa (Dicks.) Koerb.	1,6	6	5
Megaspora verrucosa (Ach.) Hafellner & Wirth	1,6		5
Micarea lignaria (Ach.) Hedl. (Bacidia lignaria (Ach.)	· · · · ·		5
Lettau)			-
Micarea melaena (Ach.) Hedl.			5
Microglaena antarctica Lamb	3		
Ochrolechia frigida (Sw.) Lynge	1, 3, 6	1,6	5
Ochrolechia parella (L.) Massal. (Ochrolechia antarctica	1, 3, 6	1,0	5,7
Semenenia parena (D.) massai. (Semenenia analenta	1, 3, 0		5,7

Pannaria austro-orcadensis Øvstedal 6 5 Panaria hookeri (Bortes Sm.) Nyl. 1 5 Parmelia saxatilis (L.) Ach. 1, 6 5 Parmelia saxatilis (L.) Ach. 1, 6 5 Pertusaria corallophora Vain. 1, 6 5 Pertusaria pseudoculata Ovstedal 6 6 Pertusaria coesia (Hoffm.) Fürmt. 1, 3, 6 1, 6 5 Physcia caesia (Hoffm.) Fürmt. 1, 3, 6 6 5 Physcia caesia (Hoffm.) Fürnt. 1, 3, 6 5 7 Placialium lachneoides (Breuss) Breuss (Catapyrenium 5 5 Palacopsis contortuplicata M. Lamb 6 7 Placopsis parellina (Nyl.) I. M. Lamb 6 7 Polida austroshetlandica Hertel 1 5 Porpidia custroshetlandica Hertel 1 5 Porpidia custroshetlandica Hertel & Knoph 5 5 Protoparmelia toricata Poelt & Vezda 1 6 5 Pseudosagedia chlorotica (Ach.) Hafellner & Kalb (Porina chlorotica (Ach.) Müll. Arg.) 5 5 Protoparmelia oricata Poelt & Vezda 1 5 5	(Müll. Arg.) Darb., Ochrolechia deceptionis (Hue) Darb.)			
Panaria caespitosa P. M. Jørg.65Panaria kookeri (Borr.ex Sm.) Nyl.15Parmelia saxilis (L.) Ach.1, 65*Pertusaria corallophora Vain.1, 65Pertusaria corallophora Vain.1, 65Pertusaria corallophora Vain.1, 65Pertusaria coxillolen Nyl.66Pertusaria coxillolen Nyl.66Pertusaria excludens Nyl.65Physica dubia (Hoffm). Lettau55Physica dubia (Hoffm). Lettau55Placinium lachneoides (Breuss) Breuss (Catapyrenium lachneoides O. Breuss)67Placopsis contortuplicata M. Lamb67Poeltida perusta (Nyl.). I. M. Lamb67Poeltida perusta (Nyl.). Hertel & Hafellner (Lecidea Porpidia custulata (Ach.) Hertel & Knoph5Propidia custroshetlandica Hertel15Porpidia custroshetlandica Hertel15Porpidia custroshetlandica (Ach.) Hafellner & Kalb (Porina chlorotica (Ach.) Mill. Arg.)5Pseudophebe pubescens (L.) Choisy1, 65Pseudosagedia chlorotica (Ach.) Hafellner & Kalb (Porina chlorotica (Ach.) Mill. Arg.5Psoroma immomeum Malme65Rhizocarpon geographicum (L) DC.1, 3, 65, 7Rhizocarpon geographicum (L.) DC.1, 3, 65Rhizocarpon geographicum (L) DC.1, 35Rhizoplaca assilophora (Vain.) Redon15Rhizoplaca assilophora (Vain.) Redon15Rhizoplaca		(5
Panaria hookeri (Borr.ex Sm.) Nyl.15Parmelia saxatilis (L.) Ach.1, 65Pertusaria corallophora Vain.1, 65Pertusaria epibryon Redon11Pertusaria epibryon Redon11Pertusaria epibryon Redon11Pertusaria excludens Nyl.66Physcia caesia (Hoffm.) Fürmt.1, 3, 61, 6Physcia dubia (Hoffm.) Fürmt.1, 3, 65Physcia caesia (Hoffm.) Lettau5Placidium lachneoides (Breuss) Breuss (Catapyrenium5lachneoides (Breuss) Breuss (Catapyrenium5Placopsis contortuplicata M. Lamb6Polecitide a perusta (Nyl.) I. M. Lamb6Poletidea perusta (Nyl.) Hertel & Hafellner (Lecidea7perusta Nyl.)Poloblastia gothica Th. Fr.6*Porpidia austroshetlandica Hertel15Poriota crustulata (Ach.) Hateller & Kalb (Porina5Chlorotica (Ach.) Mäll. Arg.)5Psoroma cinnamomeum Malme6Psoroma hypnorum (Vabl) Gray1, 65.Rhizocarpon grave (Florke) Arnold6Shizocarpon grave (Glorke) Arnold6Shizocarpon grave (Ichk) Arnold6Shizocarpon grave (Ichk) Arnold6Stretocaurpon grave (Ichk) Arnold1 <td></td> <td></td> <td></td> <td></td>				
Parmelia saxatilis (L.) Ach.1, 65*Pertusaria corallophora Vain.1, 65Pertusaria corallophora Vain.11Pertusaria excludens Nyl.61Pertusaria pseudoculata Øvstedal61Physcia dabia (Hoffm.) Furr.1, 3, 61, 6Spyscia caesia (Hoffm.) Lettau5Physcia dabia (Hoffm.) Lettau5Physcia dabia (Hoffm.) Lettau5Placidium lachneoides (Breuss) Breuss (Catapyrenium5lachneoides O. Breuss)1Placopsis contortuplicata M. Lamb6Politidea perusta (Nyl.) Hertel & Hafellner (Lecidea7pensita Nyl.)7Polyblastia gothica Th. Fr.6*Porpidia cursulata (Ach.) Hertel & Knoph5Protoparmelia loricata Poelt & Vezda1Pseudephebe pubescens (L.) Choisy1, 6Soroma cinnamomeum Malme6Posoroma cinnamomeum Malme6Posoroma cinnamomeum Malme6Posoroma cinnamomeum Malme5Rhizocarpon badioatrum (Flörke ex Spreng.) Th. Fr.6Shizocarpon geographicum (L.) DC.1, 3, 65Rhizocarpon geographicum (L.) DC.1, 3, 65Rhizocarpon geographicum (L.) DC.1, 65Rhizocarpon geographicum (L.) DC.1, 36Shizocarpon geographicum (L.) DC.1, 36Shizocarpon geographicum (L.) DC.1, 35Shizocarpon geographicum (L.) DC.1, 35Shizocarpon geographicum (L.) DC.1, 35 </td <td></td> <td></td> <td></td> <td></td>				
*Pertusaria corallophora Vain. 1, 6 5 Pertusaria epibryon Redon 1				
Pertusaria epibryon Redon 1 Pertusaria excludens Nyl. 6 Pertusaria pseudoculata Øvstedal 6 Physcia caesia (Hoffm.) Fürnr. 1, 3, 6 1, 6 Physcia dubia (Hoffm.) Fürnr. 1, 3, 6 5 Physcia dubia (Hoffm.) Lettau 5 Placidium Iachneoides (Breuss) Breuss (Catapyrenium 5 lachneoides O. Breuss) 5 Placopsis contortupficata M. Lamb 1, 3, 6 5, 7 Placopsis parellina (Nyl.) I. M. Lamb 6 7 Politida perusta (Nyl.) Hertel & Hafellner (Lecidea 7 7 Porbidia austroshetlandica Hertel 1 5 Porpidia crustulata (Ach.) Hertel & Knoph 5 5 Protoparmelia loricata Poelt & Vezda 1 5 Prosona cinnamomeum Malme 6 7 Psoroma hypnorum (Vahl) Gray 1, 6 1, 6 5 Psoroma hypnorum (Vahl) Gray 1, 6 1, 6 5 Protoparmelia loricata Poelt & Vezda 1 7 5 Psoroma hypnorum (Vahl) Gray 1, 6 1, 6 5				
Pertusaria excludens Nyl.6Pertusaria pseudoculata Øvstedal6Physica caesia (Hoffm.) Furr.1, 3, 61, 6Physica dubia (Hoffm.) Lettau5Physica dubia (Hoffm.) Lettau5Placidium lachneoides (Breuss) Breuss (Catapyrenium5lachneoides O. Breuss)5Placidium lachneoides (Breuss) Breuss (Catapyrenium5lachneoides O. Breuss)7Placopsis contortupficata M. Lamb6Politida perusta (Nyl.) Hertel & Hafellner (Lecidea7perusta Nyl.)6Politida perusta (Ach.) Hertel & Knoph5Porpidia crustulata (Ach.) Hertel & Knoph5Propidia crustulata (Ach.) Hertel & Kalb (Porima5chlorotica (Ach.) Mull. Arg.)6Psoroma cinnamomeum Malme6Psoroma hypnorum (Vahl) Gray1, 6Psoroma bypnorum (Vahl) Gray1, 6Rhizocarpon geographicum (L.) DC.1, 3, 6Rhizocarpon grande (Flörke) Arnold6Shizocarpon grande (Flörke) Arnold6Shizocarpon grande (Flörke) Arnold1Sindinia archaea (Ach.) Arnold1Rinodina olivaceobrum and Dodge & Baker (Rinodina6Shizocarpon grande (Hub.) Krb.1, 35Sphaerophorus globosus (Huds.) Vain.1, 36Stereocaulon antarcticum Vain.11Stereocaulon antarcticum Vain. <td< td=""><td></td><td>1,6</td><td></td><td>5</td></td<>		1,6		5
Pertusaria pseudoculara Øvstedal6Physicia caesia (Hoffm.) Furn.1, 3, 65Physicia caesia (Hoffm.) Lettau5Physicia muscigena (Ach.) Poelt1, 3, 66S.7Placidium lachneoides (Breuss) Breuss (Catapyrenium5lachneoides O. Breuss)65Placopsis contortuplicata M. Lamb67Placopsis contortuplicata M. Lamb67Policolidea perusta (Nyl.) Hertel & Hafellner (Lecidea7perusta Nyl.)95Polyslastia gothica Th. Fr.65Porpidia austroshetlandica Hertel15Portoparmelia loricata Poelt & Vezda15Protoparmelia loricata Poelt & Vezda15Pseudephebe pubescens (L.) Choisy1, 65Psoroma cinnamomeum Malme65Posoroma cinnamomeum Malme65Phizocarpon geographicum (L.) DC.1, 3, 66Rhizocarpon disportum (Naeg.) Müll. Arg.55Rhizocarpon graphicum (L.) DC.1, 3, 66Rhizocarpon graphicum (Lu.) Dc.1, 61, 6*Rhizola archaea (Ach.) Amold15Rinodina archaea (Ach.) Müll. Arg.5Rinodina archaea (Ach.) Müll. Arg.5Rhizocarpon graphicum (Lu.) Dc.1, 3, 66Shizocarpon graphicum (Lu.) Dc.1, 3, 65Rhizocarpon graphologa (Vain.) Redon15Rinodina archaea (Ach.) Amold15Rinodina archaea (Ach.) Müll. Arg.15		Í		
Physcia caesia (Hoffm.) Fürnr.1, 3, 61, 65Physcia dubia (Hoffm.) Lettau5Physconia muscigena (Ach.) Poelt1, 3, 65, 7Placidium lachneoides (Breuss) Breuss (Catapyrenium lachneoides O. Breuss)5Placopsis contortuplicata M. Lamb1, 3, 65, 7Placopsis parellina (Nyl.) I. M. Lamb67Polyblastia gothica Th. Fr.67Polyblastia gothica Th. Fr.67Porpidia custroshetlandica Hertel15Portoparmelia loricata Poelt & Vezda17Pseudephebe pubescens (L.) Choisy1, 65Pseudophebe pubescens (L.) Choisy1, 65Psoroma cinnamomeum Malme67Posorana cinnamomeum Malme67Phizocarpon disportum (Nakl) Gray1, 61, 6Psoroma cinnamomeum Malme65Rhizocarpon disportum (Nacl) MC.1, 3, 66Shizocarpon agraphicum (L.) DC.1, 3, 65Rhizocarpon grasolum (Mac) Mall. Arg.15Rhizocarpon grissolum (Lu) DDC.1, 65Rhizocarpon grissolum (Lu) DDC.1, 65Rhizocarpon grissolum (Lu) DDC.1, 65Rhizocarpon grissolum (Ram.) Leuckert & Poelt65Rhizocarpon grissolum (Lu) DDC.1, 65Rhizocarpon grissolum (Lu) DDC.1, 65Rhizocarpon grissolum (Lu) DC.1, 65Rhizocarpon grissolum (Lu) DC.1, 65Rhizocarpon grissolum (Lu) DC.1, 6<				
Physicia dubia (Hoffm.) Lettau 5 Physicia dubia (Hoffm.) Lettau 1, 3, 6 5 Placidium lachneoides (Breuss) Breuss (Catapyrenium 5 Iachneoides O. Breuss) 1, 3, 6 5 Placopsis contortuplicata M. Lamb 6 7 Poletidea perusta (Nyl.) Hertel & Hafellner (Lecidea 7 perusta Nyl.) 6 7 Poltidia austroshetlandica Hertel 1 5 Porpidia crustulata (Ach.) Hertel & Knoph 5 Protoparmelia loricata Poelt & Vezda 1 5 Protoparmelia loricata Ocht.) Hafellner & Kalb (Porina 5 Pseudosagedia chlorotica (Ach.) Hafellner & Kalb (Porina 5 Psoroma hypnorum (Vahl) Gray 1, 6 1, 6 Psaroand hypnorum (Vahl) Gray 1, 6 5, 7 Rhizocarpon disporum (Naeg.) Mull. Arg. 5 5 Rhizocarpon grande (Flörke) Arnold 6 5 Rhizocarpon grande (Flörke) Arnold 6 5 Rhizocarpon grande (Flörke) Arnold 1 5 Rhizocarpon grande (Flörke) Arnold 1 5 Rhizocarpon graseolum (Hue) Darb. 1 5 <				-
Physeconia muscigena (Ach.) Poelt 1, 3, 6 6 5, 7 Placcidium lachneoides (Breuss) Breuss (Catapyrenium lachneoides O. Breuss) 5 Placopsis contortuplicata M. Lamb 1, 3, 6 5 Placopsis contortuplicata M. Lamb 6 7 Placopsis contortuplicata M. Lamb 6 7 Postilidea perusta (Nyl.) Hertel & Hafellner (Lecidea perusta Nyl.) 7 Polyblastis gothica Th. Fr. 6 7 Porpidia custroshetlandica Hertel 1 5 Portoparmelia loricata Poelt & Vezda 1 7 Pseudephebe pubsecens (L.) Choisy 1, 6 5 Psoroma cinnamomeum Malme 6 7 Psoroma hypnorum (Vahl) Gray 1, 6 1, 6 5 Rhizocarpon badioatrum (Flörke ex Spreng.) Th. Fr. 6 6 7 Rhizocarpon geographicum (L.) DC. 1, 3, 6 5 5 Rhizocarpon geographicum (L.) DC. 1, 3, 6 5 5 Rhizocarpon geographicum (L.) Dato. 1, 6 5 5 Rhizocarpon geographicum (L.) Nato. 1 5 5 Rhizocarpon geographicum (L.) Dato. 1, 3, 6 5<		1, 3, 6	1,6	
Placidium lachneoides (Breuss) Breuss (Catapyrenium lachneoides O. Breuss) 5 Placopsis contortuplicata M. Lamb 1, 3, 6 5, 7 Placopsis parellina (Nyl.) I. M. Lamb 6 7 Porbidia perusta (Nyl.) Hertel & Hafellner (Lecidea perusta Nyl.) 7 7 Polyblastia gothica Th. Fr. 6 7 *Porpidia austroshetlandica Hertel 1 5 Porpidia custroshetlandica Hertel 1 5 Pseudophebe pubescens (L.) Choisy 1, 6 5 Pseudosagedia chlorotica (Ach.) Hafellner & Kalb (Porina chlorotica (Ach.) Müll. Arg.) 5 Psoroma cinnamomeum Malme 6 7 Psoroma hypnorum (Vahl) Gray 1, 6 1, 6 5 Psoroma hypnorum (Vahl) Gray 1, 6 5 7 Rhizocarpon geographicum (L.) DC 1, 3, 6 6 5 Rhizocarpon geographicum (L.) DC 1, 3, 6 5 5 Rhizocarpon geographicum (L.) DC 1, 3, 6 5 5 Rhizocarpon grande (Flörke) Arnold 6 5 5 Rhizocarpon grande (Nul). Müll. Arg. 1 5 5 Rhizoplaca melanophthalma (Ram.) Leuckert & Poelt				-
lachneoides O. Breuss)Image: Content of the second sec		1, 3, 6	6	,
Placopsis contortuplicata M. Lamb 1, 3, 6 5, 7 Placopsis parellina (Nyl.) I. M. Lamb 6 7 Poletidea perusta (Nyl.) Hertel & Hafellner (Lecidea 7 perusta Nyl.) 7 Polyblastia gothica Th. Fr. 6 *Porpidia austroshetlandica Hertel 1 5 Protoparmelia loricata Poelt & Vezda 1 7 Pseudephebe pubescens (L.) Choisy 1, 6 5 Pseudophebe pubescens (L.) Choisy 1, 6 5 Psoroma cinnamomeum Malme 6 6 Psoroma hypnorum (Vahl) Gray 1, 6 1, 6 5 Rhizocarpon disporum (Naeg.) Müll. Arg. 5 5 7 Rhizocarpon graphicum (L.) DC. 1, 3, 6 6 5 Rhizocarpon grapabelum (Hue) Darb. 1 5 7 *Rhizoplaca aspidophora (Vain.) Redon 1, 6 1, 6 5 Rinodina auricae (Ach.) Arnold 6 5 5 Rinodina olivaceobrumnea Dodge & Baker (Rinodina achaea (Ach.) Arnold 1 5 Rinodina auricaea (Mahlenb.) Körb. 1, 3 6 5 Sphaerophorus globosus (Huds.) Vain.				5
Placopsis parellina (Nyl.) I. M. Lamb 6 Poelidea perusta (Nyl.) Hertel & Hafellner (Lecidea 7 perusta Nyl.) 7 Polyblastia gothica Th. Fr. 6 *Porpidia austroshetlandica Hertel 1 5 Porpidia custroshetlandica Hertel 1 5 Protoparmelia loricata Poelt & Vezda 1 5 Pseudephebe pubescens (L.) Choisy 1,6 5 Pseudosagedia chlorotica (Ach.) Hafellner & Kalb (Porina 5 chlorotica (Ach.) Müll. Arg.) 7 Psoroma cinnamomeum Malme 6 5 Psoroma hypnorum (Vahl) Gray 1,6 1,6 5 Rhizocarpon disporum (Naeg.) Müll. Arg. 5 5 Rhizocarpon geographicum (L.) DC. 1,3,6 6 5 Rhizocarpon grawde (Flörke) Arnold 6 5 5 Rhizocarpon grave (Mun.) Redon 1,6 1,6 5 Rhizocarpon grave (Ach.) Arnold 1 5 5 Rinodina archaea (Ach.) Arnold 1 5 5 Rhizocarpon grave (Mull. Arg. 1 5 5 Rhizocarpon grave (Mull. Arg.) <td< td=""><td></td><td></td><td></td><td></td></td<>				
Poeltidea perusta (Nyl.) Hertel & Hafellner (Lecidea 7 perusta Nyl.) 6 Polyblastia gothica Th. Fr. 6 *Porpidia austroshetlandica Hertel 1 Protoparmelia loricata Poelt & Vezda 1 Pseudosagedia chlorotica (Ach.) Hartel & Knoph 5 Protoparmelia loricata Poelt & Vezda 1 Pseudosagedia chlorotica (Ach.) Hafellner & Kalb (Porina 5 chlorotica (Ach.) Müll. Arg.) 5 Psoroma cinnamomeum Malme 6 Psoroma disporum (Vahl) Gray 1, 6 1, 6 Rhizocarpon badioatrum (Flörke ex Spreng.) Th. Fr. 6 5 Rhizocarpon geographicum (L.) DC. 1, 3, 6 6 5 Rhizocarpon graseolum (Hue) Darb. 1 * * *Rhizoplaca aspidophora (Vain.) Redon 1, 6 1, 6 5 Rinodina archaea (Ach.) Arnold 1 5 Rinodina archaea (Ach.) Arnold				5, 7
perusta Nyl.)6Polyblastia gothica Th. Fr.6*Porpidia austroshetlandica Hertel1Porpidia custusulata (Ach.) Hertel & Knoph5Protoparmelia loricata Poelt & Vezda1Pseudephebe pubescens (L.) Choisy1, 6Pseudosagedia chlorotica (Ach.) Hafellner & Kalb (Porina chlorotica (Ach.) Müll. Arg.)5Psoroma cinnamomeum Malme6Psoroma cinnamomeum Malme6Psoroma cinnamomeum Malme6Psoroma cinnamomeum Malme6Psoroma cinnamomeum Malme5Rhizocarpon badioatrum (Flörke ex Spreng.) Th. Fr.6Rhizocarpon bagorum (Naeg.) Müll. Arg.5Rhizocarpon geographicum (L.) DC.1, 3, 6Rhizocarpon geographicum (L.) DC.1, 3, 6Rhizocarpon grande (Flörke) Arnold6Shizocarpon grande (Flörke) Arnold1*Rhizoplaca aspidophora (Vain.) Redon1, 6Rinodina archaea (Ach.) Arnold1Sinodina olivaceobrunnea Dodge & Baker (Rinodina archaeoides H. Magn.).5Rinodina urifacea (Wahlenb.) Körb.1, 35Sphaerophorus globosus (Huds.) Vain.1, 3, 61, 6Stereocaulon alpinum Laur.11Stereocaulon alpinum Laur.1, 65Tephonolea atra (Huds.) Hafellner ex Kalb. (Lecanora atra)1, 35Thennolecania gerlachei (Vain.) Gyelnik11Thamolecania gerlachei (Vain.) Gyelnik11Thenella antarctica M. Lamb)55Stereocaulon alpinum Laur.55 </td <td></td> <td>6</td> <td></td> <td></td>		6		
Polyblastia gothica Th. Fr.6*Porpidia austroshetlandica Hertel15Porpidia crustulata (Ach.) Hertel & Knoph5Protoparmelia loricata Poelt & Vezda1Pseudephebe pubescens (L.) Choisy1, 6Pseudosagedia chlorotica (Ach.) Hafellner & Kalb (Porina chlorotica (Ach.) Müll. Arg.)5Psoroma cinnamomeum Malme6Psoroma cinnamomeum Malme6Psoroma hypnorum (Vahl) Gray1, 6Ramalina terebrata Hook. & Tayl.1, 3Rhizocarpon badioatrum (Flörke ex Spreng.) Th. Fr.6Rhizocarpon geographicum (L.) DC.1, 3, 6Rhizocarpon grande (Flörke) Arnold6Shizocarpon griesolum (Hue) Darb.1*Rhizoplaca aspidophora (Vain.) Redon1, 6Rhizocarbon geographicum (L.) DC.1, 6Rhizocarpon griesolum (Hue) Darb.1*Rhizoplaca aspidophora (Vain.) Redon1, 6Sinodina archaea (Ach.) Arnold1Sinodina archaea (Ach.) Arnold1Rinomina peloleuca (Nyl.) Müll. Arg.1Sinodina turfacea (Wahlenb.) Körb.1, 3Sphaerophorus globosus (Huds.) Vain.1, 3Sitereocaulon alpinum Laur.1, 6Stereocaulon alpinum Laur.1, 6Stereocaulon alpinum Laur.1, 6Tephromela atra (Huds.) Hafellner ex Kalb. (Lecanora atra)1, 3Stereocaulon glabrum (Müll. Arg.) Vain.1, 6Thannolecania gerlachei (Vain.) Gyelnik1Thannolecania gerlachei (Vain.) Gyelnik1Thannolecania brialmontii (Vain.) Gyelnik1 <td></td> <td></td> <td></td> <td>7</td>				7
*Porpidia austroshetlandica Hertel 1 5 Porpidia crustulata (Ach.) Hertel & Knoph 5 Protoparmelia loricata Poelt & Vezda 1 Pseudephebe pubescens (L.) Choisy 1, 6 Pseudosagedia chlorotica (Ach.) Hafellner & Kalb (Porina chlorotica (Ach.) Müll. Arg.) 5 Psoroma cinnamomeum Malme 6 Psoroma cinnamomeum Malme 6 Psoroma cinnamomeum Malme 6 Psoroma cinnamomeum Malme 6 Psoroma hypnorum (Vahl) Gray 1, 6 Rhizocarpon badioatrum (Flörke ex Spreng.) Th. Fr. 6 Rhizocarpon geographicum (L.) DC. 1, 3, 6 5 Rhizocarpon grande (Flörke) Arnold 6 5 Rhizocarpon grande (Flörke) Arnold 6 5 Rhizocarpon grande (Flörke) Arnold 1 5 Rindina archaea (Ach.) Arnold 1 5 Rinodina archaea (Ach.) Arnold 1 5 Rinodina archaea (Ach.) Arnold 1 5 Rinodina archaea (Nel.) Nail. Arg. 1 5 Rinodina archaea (Nel.) Müll. Arg. 1 5 Rinodina archaea (Nel.) Müll. Arg. 1 5				L
Porpidia crustulata (Ach.) Hertel & Knoph5Protoparmelia loricata Poelt & Vezda1Pseudophebe pubescens (L.) Choisy1, 6Pseudosagedia chlorotica (Ach.) Hafellner & Kalb (Porina chlorotica (Ach.) Müll. Arg.)5Psoroma cinnamomeum Malme6Psoroma cinnamomeum Malme6Psoroma hypnorum (Vahl) Gray1, 6Psoroma hypnorum (Vahl) Gray1, 6Rhizocarpon badioatrum (Flörke ex Spreng.) Th. Fr.6Rhizocarpon disporum (Naeg.) Müll. Arg.5Rhizocarpon geographicum (L.) DC.1, 3, 6Rhizocarpon grande (Flörke) Arnold6Shizocarpon grande (Flörke) Arnold6Shizocarpon grande (Riorke ex Spreng.) Th. Fr.6Rhizocarpon grande (Riorke ex Spreng.) Th. Fr.6Rhizocarpon grande (Riorke ex Spreng.) Th. Fr.6Shizocarpon grande (Riorke ex Spreng.) Th. Fr.6Shizocarpon grande (Riorke) Arnold6Starpolaca aspidophora (Vain.) Redon1, 6*Rhizoplaca aspidophora (Vain.) Redon1, 6Sinodina archaea (Ach.) Arnold1Sinodina olivaceobrunnea Dodge & Baker (Rinodina archaeoides H. Magn.).6Rinomina peloleuca (Nyl.) Müll. Arg.1Sitaurothele gelida (Hook. F. & Taylor) I. M. Lamb6Stereocaulon alpinum Laur.1, 35Stereocaulon glabrum (Müll. Arg.) Vain.1, 35Thamnolecania brialmontii (Vain.) Gyelnik11Thamnolecania brialmontii (Vain.) Gyelnik11Thamnolecania brialmontii (Vain.) Gyelnik1 <td></td> <td>6</td> <td></td> <td></td>		6		
Protoparmelia loricata Poelt & Vezda1Pseudephebe pubescens (L.) Choisy1, 65Pseudosagedia chlorotica (Ach.) Hafellner & Kalb (Porina chlorotica (Ach.) Müll. Arg.)5Psoroma cinnamomeum Malme6Psoroma hypnorum (Vahl) Gray1, 61, 6Psoroma hypnorum (Vahl) Gray1, 31, 6Ramalina terebrata Hook. & Tayl.1, 31, 6Rhizocarpon badioatrum (Flörke ex Spreng.) Th. Fr.6Rhizocarpon geographicum (L.) DC.1, 3, 66Rhizocarpon grande (Flörke) Arnold65Rhizocarpon grande (Flörke) Arnold65Rhizocarpon griseolum (Hue) Darb.1**Rhizoplaca anelanophthalma (Ram.) Leuckert & Poelt65Rinodina archaea (Ach.) Arnold15Rinodina archaea (Ach.) Arnold15Rinodina archaea (Ach.) Arnold15Sphaerophorus globosus (Huds.) Vain.1, 36Sphaerophorus globosus (Huds.) Vain.1, 36Stereocaulon altarcticum Vain.11Stereocaulon glabrum (Müll. Arg.) Vain.1, 35Thennolecania gerlachei (Vain.) Gyelnik11Thamnolecania gerlachei (Vain.) Gyelnik11Thamolecania gerlachei (Vain.) Gyelnik11Thamolecania gerlachei (Vain.) Gyelnik11Thelenella antarctica (M. Lamb) Eriksson (Microglaena15Thamolecania gerlachei (Vain.) Gyelnik11Thamolecania brialmontii (Vain.) Gyelnik11 <td>*</td> <td>1</td> <td></td> <td>5</td>	*	1		5
Pseudephebe pubescens (L.) Choisy1, 65Pseudephebe pubescens (L.) Choisy1, 65Pseudesagedia chlorotica (Ach.) Hafellner & Kalb (Porina chlorotica (Ach.) Müll. Arg.)5Psoroma cinnamomeum Malme6Psoroma cinnamomeum Malme6Psoroma hypnorum (Vahl) Gray1, 61, 6Samalina terebrata Hook. & Tayl.1, 31, 6Rhizocarpon badioatrum (Flörke ex Spreng.) Th. Fr.6Rhizocarpon disporum (Naeg.) Müll. Arg.5Rhizocarpon geographicum (L.) DC.1, 3, 66Rhizocarpon griseolum (Hue) Darb.1*Rhizoplaca aspidophora (Vain.) Redon1, 61, 6*Rhizoplaca aspidophora (Vain.) Redon1, 61, 6Rinodina archaea (Ach.) Arnold15Rinodina olivaceobrunnea Dodge & Baker (Rinodina archaeoides H. Magn.).6Rinodina turfacea (Wahlenb.) Körb.1, 35Sphaerophorus globosus (Huds.) Vain.1, 3, 61, 6Stereocaulon alpinum Laur.1, 36Stereocaulon alpinum Laur.1, 36Stereocaulon glabrum (Müll. Arg.) Vain.1, 35Thamolecania brialmontii (Vain.) Gyelnik11Thamolecania brialmontii (Vain.) Gyelnik11Thamolecania brialmontii (Vain.) Gyelnik11Streeocaulon glabrum (Müll. Lamb)55Theneella antarctica (M. Lamb) Eriksson (Microglaena antarctica M. Lamb.)5	Porpidia crustulata (Ach.) Hertel & Knoph			5
Pseudosagedia chlorotica (Ach.) Hafellner & Kalb (Porina chlorotica (Ach.) Müll. Arg.)5Psoroma cinnamomeum Malme6Psoroma kypnorum (Vahl) Gray1, 61, 31, 6Ramalina terebrata Hook. & Tayl.1, 3Rhizocarpon badioatrum (Flörke ex Spreng.) Th. Fr.6Rhizocarpon geographicum (L) DC.1, 3, 6Rhizocarpon geographicum (L) DC.1, 3, 6Rhizocarpon grande (Flörke) Arnold6S6Rhizocarpon griseolum (Hue) Darb.1*Rhizoplaca aspidophora (Vain.) Redon1, 61, 65Rinodina archaea (Ach.) Arnold115Rinodina archaea (Ach.) Arnold1S5Rinodina urivaceobrunnea Dodge & Baker (Rinodina archaeoides H. Magn.).6Rinomina peloleuca (Nyl.) Müll. Arg.1, 3Rinomina peloleuca (Nyl.) Müll. Arg.1, 3Sphaerophorus globosus (Huds.) Vain.1, 31, 36Stereocaulon alpinum Laur.1, 3Stereocaulon alpinum Laur.1, 3Stereocaulon glabrum (Müll. Arg.) Vain.1, 6Tehromela atra (Huds.) Hafellner ex Kalb. (Lecanora atra)1, 3Thamnolecania gerlachei (Vain.) Gyelnik111Thamnolecania gerlachei (Vain.) Gyelnik111*Thelenella antarctica (M. Lamb) Eriksson (Microglaena antarctica M. Lamb.)5*Thelenella mawsonii (Dodge) Mayrh. & McCarthy1, 65	Protoparmelia loricata Poelt & Vezda	1		
chlorotica (Ach.) Müll. Arg.)Image: Section of the secti		1,6		5
Psoroma cinnamomeum Malme6Psoroma hypnorum (Vahl) Gray1, 61, 6Psoroma hypnorum (Vahl) Gray1, 31, 65Ramalina terebrata Hook. & Tayl.1, 31, 65, 7Rhizocarpon badioatrum (Flörke ex Spreng.) Th. Fr.66Rhizocarpon disporum (Naeg.) Müll. Arg.5Rhizocarpon geographicum (L.) DC.1, 3, 66Sizocarpon geographicum (L.) DC.1, 3, 66Shizocarpon grande (Flörke) Arnold65Rhizocarpon griseolum (Hue) Darb.1-*Rhizoplaca aspidophora (Vain.) Redon1, 61, 6Sinodina archaea (Ach.) Arnold15Rinodina archaea (Ach.) Arnold15Rinodina olivaceobrunnea Dodge & Baker (Rinodina archaeoides H. Magn.).61, 6Rinodina turfacea (Wahlenb.) Körb.1, 35Sphaerophorus globosus (Huds.) Vain.1, 3, 61, 65, 7Staurothele gelida (Hook. F. & Taylor) I. M. Lamb65Stereocaulon alpinum Laur.1, 355Sphaerophorus glabrum (Müll. Arg.) Vain.1, 355Tephromela atra (Huds.) Hafellner ex Kalb. (Lecanora atra)1, 35Tephromela atra (Huds.) Hafellner ex Kalb. (Lecanora atra)1, 35Thamnolecania gerlachei (Vain.) Gyelnik11*Thelenella antarctica (M. Lamb) Eriksson (Microglaena antarctica M. Lamb.)5*Thelenella mawsonii (Dodge) Mayrh. & McCarthy1, 65				5
Psoroma hypnorum (Vahl) Gray1, 61, 65Ramalina terebrata Hook. & Tayl.1, 31, 65, 7Rhizocarpon badioatrum (Flörke ex Spreng.) Th. Fr.66Rhizocarpon disporum (Naeg.) Müll. Arg.5Rhizocarpon geographicum (L.) DC.1, 3, 66Sentizocarpon grande (Flörke) Arnold65Rhizocarpon griseolum (Hue) Darb.1**Rhizoplaca aspidophora (Vain.) Redon1, 61, 6*Rhizoplaca aspidophora (Vain.) Redon1, 65Rinodina archaea (Ach.) Arnold15Rinodina archaea (Ach.) Arnold15Rinodina olivaceobrunnea Dodge & Baker (Rinodina archaeoides H. Magn.).15Rinodina turfacea (Wallenb.) Körb.1, 35Sphaerophorus globosus (Huds.) Vain.1, 3, 65, 7Staurothele gelida (Hook. F. & Taylor) I. M. Lamb65Stereocaulon alpinum Laur.11Stereocaulon alpinum (Müll. Arg.) Vain.1, 35Tephromela atra (Huds.) Hafellner ex Kalb. (Lecanora atra)1, 35Thamnolecania gerlachei (Vain.) Gyelnik11*Thelenella antarctica (M. Lamb) Eriksson (Microglaena antarctica M. Lamb.)5*Thelenella mawsonii (Dodge) Mayrh. & McCarthy1, 65	chlorotica (Ach.) Müll. Arg.)			
Ramalina terebrata Hook, & Tayl.1,31,65,7Rhizocarpon badioatrum (Flörke ex Spreng.) Th. Fr.6Rhizocarpon disporum (Naeg.) Müll. Arg.5Rhizocarpon disporum (L.) DC.1,3,66Strizocarpon geographicum (L.) DC.1,3,66Rhizocarpon geographicum (Hue) Darb.1*Rhizoplaca aspidophora (Vain.) Redon1,61,6*Rhizoplaca aspidophora (Vain.) Redon1,65Rinodina archaea (Ach.) Arnold15Rinodina archaea (Ach.) Arnold15Rinodina olivaceobrunnea Dodge & Baker (Rinodina archaeoides H. Magn.).61,6Rinodina turfacea (Nyl.) Müll. Arg.15Sphaerophorus globosus (Huds.) Vain.1,35Sphaerophorus globosus (Huds.) Vain.1,36Stereocaulon alpinum Laur.1,36Stereocaulon alpinum Laur.1,65Tephromela atra (Huds.) Hafellner ex Kalb. (Lecanora atra)1,35Thamolecania gerlachei (Vain.) Gyelnik11*Thelenella antarctica (M. Lamb) Eriksson (Microglaena antarctica M. Lamb.)5	Psoroma cinnamomeum Malme	6		
Rhizocarpon badioatrum (Flörke ex Spreng.) Th. Fr.6Rhizocarpon disporum (Naeg.) Müll. Arg.5Rhizocarpon geographicum (L.) DC.1, 3, 6Rhizocarpon geographicum (Lu) DC.1, 3, 6Rhizocarpon grande (Flörke) Arnold6S5Rhizocarpon griseolum (Hue) Darb.1*Rhizoplaca aspidophora (Vain.) Redon1, 61, 65Rhizoplaca melanophthalma (Ram.) Leuckert & Poelt665Rinodina archaea (Ach.) Arnold115Rinodina olivaceobrunnea Dodge & Baker (Rinodina archaeoides H. Magn.).6Rinomina peloleuca (Nyl.) Müll. Arg.1Sphaerophorus globosus (Huds.) Vain.1, 3, 61, 3, 65Stereocaulon alpinum Laur.1, 3Stereocaulon alpinum Laur.1, 655Thamnolecania brialmontii (Vain.) Gyelnik111*Thelenella antarctica (M. Lamb) Eriksson (Microglaena antarctica M. Lamb.)5*Thelenella mawsonii (Dodge) Mayrh. & McCarthy1, 6*Thelenella mawsonii (Dodge) Mayrh. & McCarthy1, 6	Psoroma hypnorum (Vahl) Gray	1,6	1,6	5
Rhizocarpon disporum (Naeg.) Müll. Arg.5Rhizocarpon geographicum (L.) DC.1, 3, 66Rhizocarpon geographicum (L.) DC.1, 3, 66Rhizocarpon grande (Flörke) Arnold65Rhizoplaca aspidophora (Vain.) Redon1, 61, 6*Rhizoplaca melanophthalma (Ram.) Leuckert & Poelt66Sinodina archaea (Ach.) Arnold15Rinodina archaea (Ach.) Arnold15Rinodina olivaceobrunnea Dodge & Baker (Rinodina61, 6archaeoides H. Magn.).15Rinodina turfacea (Wahlenb.) Körb.1, 35Sphaerophorus globosus (Huds.) Vain.1, 3, 61, 6Stereocaulon alpinum Laur.1, 36Stereocaulon alpinum Laur.1, 65Tephromela atra (Huds.) Hafellner ex Kalb. (Lecanora atra)1, 35Thamnolecania gerlachei (Vain.) Gyelnik11*Thelenella antarctica (M. Lamb) Eriksson (Microglaena15*Thelenella mawsonii (Dodge) Mayrh. & McCarthy1, 65	Ramalina terebrata Hook. & Tayl.	1, 3	1,6	5, 7
Rhizocarpon geographicum (L.) DC.1, 3, 665Rhizocarpon grande (Flörke) Arnold65Rhizocarpon griseolum (Hue) Darb.1*Rhizoplaca aspidophora (Vain.) Redon1, 61, 6Shizoplaca melanophthalma (Ram.) Leuckert & Poelt66G5Rinodina archaea (Ach.) Arnold15Rinodina olivaceobrunnea Dodge & Baker (Rinodina61, 6archaeoides H. Magn.).5Rinodina turfacea (Wyl.) Müll. Arg.15Rinodina turfacea (Wahlenb.) Körb.1, 35Sphaerophorus globosus (Huds.) Vain.1, 3, 61, 6Stereocaulon alpinum Laur.1, 36Stereocaulon alpinum Laur.1, 65Tephromela atra (Huds.) Hafellner ex Kalb. (Lecanora atra)1, 35Thamnolecania brialmontii (Vain.) Gyelnik11*Thelenella antarctica (M. Lamb) Eriksson (Microglaena antarctica M. Lamb.)5*Thelenella mawsonii (Dodge) Mayrh. & McCarthy1, 65	Rhizocarpon badioatrum (Flörke ex Spreng.) Th. Fr.	6		
Rhizocarpon grande (Flörke) Arnold65Rhizocarpon griseolum (Hue) Darb.1*Rhizoplaca aspidophora (Vain.) Redon1, 61, 6*Rhizoplaca aspidophora (Vain.) Redon1, 61, 6Staticoplaca melanophthalma (Ram.) Leuckert & Poelt666565Rinodina archaea (Ach.) Arnold15Rinodina olivaceobrunnea Dodge & Baker (Rinodina61, 6archaeoides H. Magn.).15Rinodina turfacea (Wallenb.) Körb.1, 35Sphaerophorus globosus (Huds.) Vain.1, 3, 61, 6Stereocaulon alpinum Laur.1, 36Stereocaulon alpinum Laur.1, 65Tephromela atra (Huds.) Hafellner ex Kalb. (Lecanora atra)1, 35Thamnolecania gerlachei (Vain.) Gyelnik11*Thelenella antarctica (M. Lamb) Eriksson (Microglaena15*Thelenella mawsonii (Dodge) Mayrh. & McCarthy1, 65	Rhizocarpon disporum (Naeg.) Müll. Arg.			5
Rhizocarpon griseolum (Hue) Darb.1*Rhizoplaca aspidophora (Vain.) Redon1, 61, 6Shizoplaca aspidophora (Vain.) Redon1, 61, 6Shizoplaca melanophthalma (Ram.) Leuckert & Poelt66Sinodina archaea (Ach.) Arnold15Rinodina olivaceobrunnea Dodge & Baker (Rinodina61, 6archaeoides H. Magn.).61, 6Rinomina peloleuca (Nyl.) Müll. Arg.15Rinodina turfacea (Wahlenb.) Körb.1, 35Sphaerophorus globosus (Huds.) Vain.1, 3, 61, 6Stereocaulon alpinum Laur.1, 36Stereocaulon alpinum Laur.1, 35Stereocaulon glabrum (Müll. Arg.) Vain.1, 65Tephromela atra (Huds.) Hafellner ex Kalb. (Lecanora atra)1, 35Thamnolecania brialmontii (Vain.) Gyelnik11*Thelenella antarctica (M. Lamb) Eriksson (Microglaena15*Thelenella mawsonii (Dodge) Mayrh. & McCarthy1, 65	Rhizocarpon geographicum (L.) DC.	1, 3, 6	6	5
*Rhizoplaca aspidophora (Vain.) Redon1, 61, 65Rhizoplaca melanophthalma (Ram.) Leuckert & Poelt665Rinodina archaea (Ach.) Arnold15Rinodina olivaceobrunnea Dodge & Baker (Rinodina61, 65archaeoides H. Magn.).61, 65Rinomina peloleuca (Nyl.) Müll. Arg.15Rinodina turfacea (Wahlenb.) Körb.1, 35Sphaerophorus globosus (Huds.) Vain.1, 3, 61, 65, 7Staurothele gelida (Hook. F. & Taylor) I. M. Lamb65Stereocaulon alpinum Laur.1, 365Stereocaulon glabrum (Müll. Arg.) Vain.1, 655Tephromela atra (Huds.) Hafellner ex Kalb. (Lecanora atra)1, 35Thamnolecania gerlachei (Vain.) Gyelnik111*Thelenella antarctica (M. Lamb) Eriksson (Microglaena antarctica M. Lamb.)55*Thelenella mawsonii (Dodge) Mayrh. & McCarthy1, 65	Rhizocarpon grande (Flörke) Arnold	6		5
Rhizoplaca melanophthalma (Ram.) Leuckert & Poelt665Rinodina archaea (Ach.) Arnold15Rinodina olivaceobrunnea Dodge & Baker (Rinodina61, 65archaeoides H. Magn.).61, 65Rinomina peloleuca (Nyl.) Müll. Arg.15Rinodina turfacea (Wahlenb.) Körb.1, 35Sphaerophorus globosus (Huds.) Vain.1, 3, 61, 65, 7Staurothele gelida (Hook. F. & Taylor) I. M. Lamb65Stereocaulon alpinum Laur.1, 365Stereocaulon glabrum (Müll. Arg.) Vain.1, 655Tephromela atra (Huds.) Hafellner ex Kalb. (Lecanora atra)1, 35Thamnolecania gerlachei (Vain.) Gyelnik111*Thelenella antarctica (M. Lamb) Eriksson (Microglaena antarctica M. Lamb.)55*Thelenella mawsonii (Dodge) Mayrh. & McCarthy1, 65	Rhizocarpon griseolum (Hue) Darb.	1		
Rinodina archaea (Ach.) Arnold15Rinodina olivaceobrunnea Dodge & Baker (Rinodina archaeoides H. Magn.).61, 65Rinomina peloleuca (Nyl.) Müll. Arg.15Rinodina turfacea (Wahlenb.) Körb.1, 35Sphaerophorus globosus (Huds.) Vain.1, 3, 61, 65, 7Staurothele gelida (Hook. F. & Taylor) I. M. Lamb65Stereocaulon alpinum Laur.1, 365Stereocaulon antarcticum Vain.111Stereocaulon glabrum (Müll. Arg.) Vain.1, 655Tephromela atra (Huds.) Hafellner ex Kalb. (Lecanora atra)1, 35Thamnolecania gerlachei (Vain.) Gyelnik111*Thelenella antarctica (M. Lamb) Eriksson (Microglaena antarctica M. Lamb.)55*Thelenella mawsonii (Dodge) Mayrh. & McCarthy1, 65	*Rhizoplaca aspidophora (Vain.) Redon	1,6	1,6	5
Rinodina olivaceobrunnea Dodge & Baker (Rinodina61, 65archaeoides H. Magn.).Rinomina peloleuca (Nyl.) Müll. Arg.15Rinodina turfacea (Wahlenb.) Körb.1, 35Sphaerophorus globosus (Huds.) Vain.1, 3, 61, 65, 7Staurothele gelida (Hook. F. & Taylor) I. M. Lamb65Stereocaulon alpinum Laur.1, 365Stereocaulon antarcticum Vain.111Stereocaulon glabrum (Müll. Arg.) Vain.1, 65Tephromela atra (Huds.) Hafellner ex Kalb. (Lecanora atra)1, 35Thamnolecania gerlachei (Vain.) Gyelnik11*Thelenella antarctica (M. Lamb) Eriksson (Microglaena antarctica M. Lamb.)5*Thelenella mawsonii (Dodge) Mayrh. & McCarthy1, 65	Rhizoplaca melanophthalma (Ram.) Leuckert & Poelt	6	6	5
archaeoides H. Magn.).1Rinomina peloleuca (Nyl.) Müll. Arg.1Rinodina turfacea (Wahlenb.) Körb.1, 3Sphaerophorus globosus (Huds.) Vain.1, 3, 6Sphaerophorus globosus (Huds.) Vain.1, 3, 6Staurothele gelida (Hook. F. & Taylor) I. M. Lamb6Stereocaulon alpinum Laur.1, 3Stereocaulon antarcticum Vain.1Stereocaulon glabrum (Müll. Arg.) Vain.1, 6Stereocaulon glabrum (Müll. Arg.) Vain.1, 6Tephromela atra (Huds.) Hafellner ex Kalb. (Lecanora atra)1, 3Thamnolecania gerlachei (Vain.) Gyelnik111*Thelenella antarctica (M. Lamb) Eriksson (Microglaena antarctica M. Lamb.)5*Thelenella mawsonii (Dodge) Mayrh. & McCarthy1, 6	Rinodina archaea (Ach.) Arnold	1		5
Rinomina peloleuca (Nyl.) Müll. Arg.15Rinodina turfacea (Wahlenb.) Körb.1, 35Sphaerophorus globosus (Huds.) Vain.1, 3, 61, 65, 7Staurothele gelida (Hook. F. & Taylor) I. M. Lamb6-Stereocaulon alpinum Laur.1, 365Stereocaulon antarcticum Vain.111Stereocaulon glabrum (Müll. Arg.) Vain.1, 65Tephromela atra (Huds.) Hafellner ex Kalb. (Lecanora atra)1, 35Thamnolecania brialmontii (Vain.) Gyelnik11*Thelenella antarctica (M. Lamb) Eriksson (Microglaena antarctica M. Lamb.)5*Thelenella mawsonii (Dodge) Mayrh. & McCarthy1, 65	Rinodina olivaceobrunnea Dodge & Baker (Rinodina	6	1,6	5
Rinomina peloleuca (Nyl.) Müll. Arg.15Rinodina turfacea (Wahlenb.) Körb.1, 35Sphaerophorus globosus (Huds.) Vain.1, 3, 61, 65, 7Staurothele gelida (Hook. F. & Taylor) I. M. Lamb6-Stereocaulon alpinum Laur.1, 365Stereocaulon antarcticum Vain.111Stereocaulon glabrum (Müll. Arg.) Vain.1, 65Tephromela atra (Huds.) Hafellner ex Kalb. (Lecanora atra)1, 35Thamnolecania brialmontii (Vain.) Gyelnik11*Thelenella antarctica (M. Lamb) Eriksson (Microglaena antarctica M. Lamb.)5*Thelenella mawsonii (Dodge) Mayrh. & McCarthy1, 65	archaeoides H. Magn.).			
Rinodina turfacea (Wahlenb.) Körb.1, 35Sphaerophorus globosus (Huds.) Vain.1, 3, 61, 65, 7Staurothele gelida (Hook. F. & Taylor) I. M. Lamb6Stereocaulon alpinum Laur.1, 365Stereocaulon antarcticum Vain.111Stereocaulon glabrum (Müll. Arg.) Vain.1, 65Tephromela atra (Huds.) Hafellner ex Kalb. (Lecanora atra)1, 35Thamnolecania brialmontii (Vain.) Gyelnik11*Thelenella antarctica (M. Lamb) Eriksson (Microglaena antarctica M. Lamb.)5*Thelenella mawsonii (Dodge) Mayrh. & McCarthy1, 65		1		
Staurothele gelida (Hook. F. & Taylor) I. M. Lamb6Stereocaulon alpinum Laur.1, 36Stereocaulon antarcticum Vain.11Stereocaulon glabrum (Müll. Arg.) Vain.1, 65Tephromela atra (Huds.) Hafellner ex Kalb. (Lecanora atra)1, 35Thamnolecania brialmontii (Vain.) Gyelnik11Thamnolecania gerlachei (Vain.) Gyelnik11*Thelenella antarctica (M. Lamb) Eriksson (Microglaena antarctica M. Lamb.)5*Thelenella mawsonii (Dodge) Mayrh. & McCarthy1, 65		1, 3		5
Staurothele gelida (Hook, F. & Taylor) I. M. Lamb6Stereocaulon alpinum Laur.1, 36Stereocaulon antarcticum Vain.11Stereocaulon glabrum (Müll. Arg.) Vain.1, 65Tephromela atra (Huds.) Hafellner ex Kalb. (Lecanora atra)1, 35Thamnolecania brialmontii (Vain.) Gyelnik11Thamnolecania gerlachei (Vain.) Gyelnik11*Thelenella antarctica (M. Lamb) Eriksson (Microglaena antarctica M. Lamb.)5*Thelenella mawsonii (Dodge) Mayrh. & McCarthy1, 65	Sphaerophorus globosus (Huds.) Vain.	1, 3, 6	1,6	5,7
Stereocaulon alpinum Laur.1,365Stereocaulon antarcticum Vain.11Stereocaulon glabrum (Müll. Arg.) Vain.1,65Tephromela atra (Huds.) Hafellner ex Kalb. (Lecanora atra)1,35Thamnolecania brialmontii (Vain.) Gyelnik11Thamnolecania gerlachei (Vain.) Gyelnik11*Thelenella antarctica (M. Lamb) Eriksson (Microglaena antarctica M. Lamb.)5*Thelenella mawsonii (Dodge) Mayrh. & McCarthy1,65		6		
Stereocaulon antarcticum Vain.11Stereocaulon glabrum (Müll. Arg.) Vain.1, 65Tephromela atra (Huds.) Hafellner ex Kalb. (Lecanora atra)1, 35Thamnolecania brialmontii (Vain.) Gyelnik11Thamnolecania gerlachei (Vain.) Gyelnik11*Thelenella antarctica (M. Lamb) Eriksson (Microglaena antarctica M. Lamb.)5*Thelenella mawsonii (Dodge) Mayrh. & McCarthy1, 65		1, 3	6	5
Stereocaulon glabrum (Müll. Arg.) Vain.1, 65Tephromela atra (Huds.) Hafellner ex Kalb. (Lecanora atra)1, 35Thamnolecania brialmontii (Vain.) Gyelnik11Thamnolecania gerlachei (Vain.) Gyelnik11*Thelenella antarctica (M. Lamb) Eriksson (Microglaena antarctica M. Lamb.)5*Thelenella mawsonii (Dodge) Mayrh. & McCarthy1, 65			1	
Tephromela atra (Huds.) Hafellner ex Kalb. (Lecanora atra)1, 35Thamnolecania brialmontii (Vain.) Gyelnik11Thamnolecania gerlachei (Vain.) Gyelnik11*Thelenella antarctica (M. Lamb) Eriksson (Microglaena antarctica M. Lamb.)5*Thelenella mawsonii (Dodge) Mayrh. & McCarthy1, 65		1,6		5
Thamnolecania brialmontii (Vain.) Gyelnik11Thamnolecania gerlachei (Vain.) Gyelnik11*Thelenella antarctica (M. Lamb) Eriksson (Microglaena antarctica M. Lamb.)15*Thelenella mawsonii (Dodge) Mayrh. & McCarthy1, 65		· · · · · · · · · · · · · · · · · · ·		
Thamnolecania gerlachei (Vain.) Gyelnik11*Thelenella antarctica (M. Lamb) Eriksson (Microglaena antarctica M. Lamb.)15*Thelenella mawsonii (Dodge) Mayrh. & McCarthy1, 65		,	1	
*Thelenella antarctica (M. Lamb) Eriksson (Microglaena antarctica M. Lamb.) 1 5 *Thelenella mawsonii (Dodge) Mayrh. & McCarthy 1, 6 5		-		
antarctica M. Lamb.)*Thelenella mawsonii (Dodge) Mayrh. & McCarthy1, 65			-	5
*Thelenella mawsonii (Dodge) Mayrh. & McCarthy 1, 6 5		-		-
		1.6		5
	Thelocarpon cyaneum Olech & Alstrup	6		

Thelocarpon laureri (Flot.) Nyl.			5
Tremolecia atrata (Ach.) Hertel	1,6		5
<i>Turgidosculum complicatulum</i> (Nyl.) J. Kohlm. & E.	3,6	6	5, 7
Kohlm. (Mastodia tesselata (Hook. f. & Harvey) Hook. f. &			
Harvey).			
*Umbilicaria antarctica Frey & Lamb	1, 3	1	5
Umbilicaria decussata (Vill.) Zahlbr.			5
Umbilicaria umbilicarioides (B. Stein) Krog & Swinscow	1		5
(Umbilicaria propagulifera (Vain.) Llano).			
Usnea antarctica Du Rietz	1, 3, 6	6	5, 7
Usnea aurantiaco-atra (Jacq.) Bory	1, 3, 6	6	5,7
Verrucaria ceuthocarpa Wahlenb.	1, 3		5
*Verrucaria elaeoplaca Vain.	1, 3		5
Verrucaria maura Wahlenb.	3	6	5
*Verrucaria psychrophila M. Lamb.	1, 3	1	5
Verrucaria siplei Dodge	1		
*Verrucaria tesselatula Nyl.	3		5
Xanthoria candelaria (L.) Th. Fr.	1, 3	1,6	5,7
Xanthoria elegans (Link.) Th. Fr.	3		5

Tab. 3: Moss species in the study area

* endemic in the Antarctic and Sub-Antarctic Regions. Sources: 1 = British Antarctic Survey Herbarium List, 2 = Ochyra, 1998

Moss species	Fildes	Ardley
	Peninsula	Island
Andreaea depressinervis Card.	2	2
*Andreaea gainii var. gainii Card.	1, 2	
Andreaea regularis Müll. Hal. in Neum.	2	2
Bartramia patens Brid.	2	2
Brachythecium austrosalebrosum (C. Muell.) Kindb.	1, 2	1
Bryum orbiculatifolium Card. & Broth.	1, 2	2
Bryum pallescens Schleich. ex Schwägr.	1	2
Bryum pseudotriquetrum (Hedw.) Gaertn.	1, 2	2
Campylium polygamum (B.S.G.) Lange & C. Jens.	1, 2	
Ceratodon purpureus (Hedw.) Brid.	1, 2	1
Chorisodontium aciphyllum (Hook. f. & Wils.) Broth.	1, 2	2
Conostomum magellanicum Sull.	2	
Dicranoweisia brevipes (Müll. Hal. in Neum.) Card.	2	
Dicranoweisia crispula (Hedw.) Milde		2
Dicranoweisia dryptodontoides (C. Muell.) Broth.	1	
*Didymodon gelidus Card.	2	
Districhium capillaceum (Hedw.) B., S. & G.	2	
Ditrichum hyalinum (Mitt.) Kuntze	1, 2	1,2
Holodontium strictum (Hook. f. & Wils.) Ochyra	1, 2	
Hypnum revolutum (Mitt.) Lindb.	1, 2	
Kiaeria pumila (Mitt.) Ochyra	1	1
Meesia uliginosa Hedw.	1, 2	2
Orthotheciella varia (Hedw.) Ochyra		2
Pohlia cruda (Hedw.) Lindb.		2
Pohlia nutans (Hedw.) Lindb.	2	2

	-	
Polytrichastrum alpinum (Hedw.) G.L. Smith	1, 2	1, 2
Polytrichum juniperinum Hedw.	2	2
Polytrichum piliferum	2	
Polytrichum strictum Brid.		2
Racomitrium sudeticum (Funck) Bruch & Schimp.	1, 2	
Sanionia georgico-uncinata (Muell. Hal.) Ochyra &	1, 2	1, 2
Hedenas		
Sanionia uncinata (Hedw.) Loeske	1, 2	1, 2
*Schistidium antarctici (Card.) L. Savic. & Smirn.	1, 2	
Schistidium rivulare (Brid.) Podp.	2	
Schistidium urnulaceum (Müll. Hal. in Neum.) B. G.	2	
Bell.		
Syntrichia filaris (C. Muell. in Neum.) Zand.	1, 2	2
Syntrichia princeps (De Not.) Mitt.	1, 2	2
Syntrichia saxicola (Card.) Zand.	1, 2	2
*Warnstorfia laculosa (Müll. Hal.) Ochyra & Matteri		2
Warnstorfia sarmentosa (Wahlenb.) Heden.	1, 2	1, 2

Tab. 4: List of the liverworts in the Fildes Region (Source: British Antarctic Survey Herbarium List)

Liverwort species	Fildes Peninsula	Ardley Island
Herzogobryum teres (Carringt. & Pears.) Grolle	+	
Lophozia excisa (Dicks.) Dum.	+	+
Pachyglossa dissitifolia Herz. & Grolle	+	

Appendix 2: Photographs documenting the classification of plant assemblages in relation to the biotope survey



Survey of areas $>5 \text{ m}^2$ with respect to the classification (Sec. 2.2.5.3., photo: Pfeiffer)



Survey of areas of vegetation on steep slopes in the study area (photo: Pfeiffer)



Ardley Island, greatest vegetation cover in the study area (photo: Pfeiffer)



Small scale mosaics of different species complicated the task of assigning areas to classification groups (photo: Pfeiffer)



Classification 1a Deschampsia antarctica (subformation flowering plants, photo: Pfeiffer)



Classification 2a Caloplaca sp. (subformation crustose lichens, photo: Pfeiffer)



Classification 2a Caloplaca sp. (subformation crustose lichens, photo: Pfeiffer)



Classification 2a1 Caloplaca regalis, Haematomma erythromma, Usnea sp., Caloplaca sublobulata, Xanthoria elegans, Physcia caesia (subformation crustose lichens, photo: Pfeiffer)



Classification 2b Placopsis contortuplicata (subformation crustose lichens, photo: Pfeiffer)



Classification 2c Turgidosculum complicatulum (subformation crustose lichens, photo: Pfeiffer)



Classification 2d Rhizocarpon geographicum (subformation crustose lichens, photo: Buesser)



Classification 3a2 Usnea - Himantormia (subformation foliose lichens and cushion mosses, photo: Pfeiffer)



Classification 3a3 Andreaea (subformation foliose lichens and cushion mosses, photo: Pfeiffer)



Classification 3a4 Andreaea+Ochrolechia frigida (subformation foliose lichens and cushion mosses, photo: Pfeiffer)



Classification 3a5 *Himantormia* sp. (subformation foliose lichens and cushion mosses, photo: Pfeiffer)



Classification 3a6 Usnea aurantiaco-atra, Usnea antarctica, Polytrichastrum alpinum, Phaerophorus globosus, Stereocaulon alpinum (subformation foliose lichens and cushion mosses, photo: Pfeiffer)



Classification 3b *Polytrichastrum alpinum* occasionally with *Ochrolechia frigida* (subformation foliose lichens and cushion mosses, photo: Pfeiffer)



Classification 4a1 *Chorisodontium aciphyllum* (subformation peat forming mosses) and *Sanionia* spp. separately calculated in the vegetation survey (photo: Pfeiffer)



Classification 4a3 Polytrichastrum alpinum (subformation peat forming mosses, photo: Pfeiffer)



Classification 5b Sanionia uncinata (subformation carpet mosses, photo: Pfeiffer)



Classification 5b1 Sanionia uncinata + crustose lichens on scree and possibly Andreaea (subformation carpet mosses, photo: Pfeiffer)



Classification 5c Syntrichia princeps (subformation carpet mosses, photo: Pfeiffer)



Classification 6d Warnstorfia sp. (subformation cushion mosses, photo: Pfeiffer)



Classification 7a Prasiola crispa (subformation algae, photo: Pfeiffer

Appendix 3 List of the plant samples deposited in herbaria

Sample number	Sample collection	Sample taken at	Easting (UTM)	Northing (UTM)	Species	
	date					
O54 2	18.01.05	Fildes Peninsula			Warnstorfia sarmentosa	
O54_3	18.01.05	Fildes Peninsula			Sanionia uncinata	
O54_4	18.01.05	Fildes Peninsula			Bryum pseudotriquetrum	
B61_2	19.01.05	Fildes Peninsula	397082	3101710	Bryum confusum	
B96 2	20.01.05	Fildes Peninsula	398019	3101366	Warnstorfia sarmentosa	
B96_3	20.01.05	Fildes Peninsula	398019	3101366	Bryum pallescens Warnstorfia sarmentosa	
B100_2	20.01.05	Fildes Peninsula	398027	3101375	Syntrichia filaris Sanionia uncinata	
B103_2	20.01.05	Fildes Peninsula	398113	3101368	Kiaeria pumila Bryum pseudotriquetrum	
B103 3	20.01.05	Fildes Peninsula	398113	3101368	Andreaea regularis	
B114 2	20.01.05	Fildes Peninsula	398247	3101153	Sanionia uncinata	
B114 3	20.01.05	Fildes Peninsula	398247	3101153	Andreaea regularis	
B120_2	21.01.05	Fildes Peninsula	397828	3101312	Sanionia uncinata Polytrichatrum alpinum	
0112_2	21.01.05	Fildes Peninsula	397865	3101246	Warnstorfia sarmentosa Sanionia uncinata	
0116 2	21.01.05	Fildes Peninsula	397893	3101043	Bryum confusum	
B161_3	22.01.05	Ardley Island	398844	3100754	Polytrichatrum alpinum Pachyglossa dissitifolia	
0173_4	22.01.05	Ardley Island	399000	3100545	Polytrichatrum alpinum Cephaloziella varians	
B203 3	24.01.05	Ardley Island	399046	3100993	Kiaeria pumila	
B203_4	24.01.05	Ardley Island	399046	3100993	Andreaea regularis Sanionia uncinata	
O261 2	25.01.05	Ardley Island	399460	3100918	Bryum pseudotriquetrum	
B277 2	27.01.05	Ardley Island	399145	3100709	Andreaea regularis	
O363_2	28.01.05	Fildes Peninsula	397929	3102532	Warnstorfia sarmentosa	

0.0 (0.0						
O363_3	28.01.05	Fildes Peninsula	397929	3102532	Syntrichia filaris	
O363_4	28.01.05	Fildes Peninsula	397929	3102532	Bryum pseudotriquetrum	
					Sanionia uncinata	
O364_2	28.01.05	Fildes Peninsula	397977	3102536	Campylium polygamum	
B377_4	01.02.05	Ardley Island	399522	3100930	Brachythecium austrosalebrosum	
B377_5	01.02.05	Ardley Island	399522	3100930	Syntrichia princeps	
B435_4	02.02.05	Ardley Island	399504	3100677	Conostomum magellanicum	
O526_2	03.02.05	Ardley Island	399719	3100863	Polytrichastrum alpinum	
					Sanionia uncinata	
O527_2	03.02.05	Ardley Island	399747	3100863	Bryum confusum	
O527_3	03.02.05	Ardley Island	399747	3100863	Syntrichia filaris	
O528_2	03.02.05	Ardley Island	399789	3100901	Syntrichia princeps	
B533_6	03.02.05	Ardley Island	400279	3100552	Schistidium antarctici	
O588_4	05.02.05	Fildes Peninsula	397864	3100759	Sanionia uncinata	
O588_5	05.02.05	Fildes Peninsula	397864	3100759	Syntrichia filaris	-
B606 2	07.02.05	Ardley Island	399644	3100801	Syntrichia saxicola	
B608_3	07.02.05	Ardley Island	399647	3100793	Syntrichia saxicola	
B616 2	07.02.05	Ardley Island	399698	3100791	Sanionia uncinata	
B616_3	07.02.05	Ardley Island	399698	3100791	Syntrichia filaris	
B616 4	07.02.05	Ardley Island	399698	3100791	Brachythecium austrosalebrosum	
_					Syntrichia princeps	
B631_2	07.02.05	Ardley Island	400074	3100661	Sanionia uncinata	
B631 3	07.02.05	Ardley Island	400074	3100661	Warnstorfia fontinaliopsis	
B725 2	13.02.05	Fildes Peninsula	397964	3102007	Meesia uliginosa	
0749 2	14.02.05	Fildes Peninsula	397765	3102083	Ceratodon purpureus	
B821 2	15.02.05	Fildes Peninsula	396817	3102661	Brachythecium austrosalebrosum	-
B821 3	15.02.05	Fildes Peninsula	396817	3102661	Bryum confusum	
B861 4	16.02.05	Ardley Island	399718	3100643	Chorisodontium aciphyllum	
B861 5	16.02.05	Ardley Island	399718	3100643	Andreaea depressinervis	
B866_4	16.02.05	Ardley Island	399697	3100668	Andreaea regularis	
B907_3	17.02.05	Ardley Island	399547	3100493	Andreaea regularis	
B907 4	17.02.05	Ardley Island	399547	3100493	Andreaea regularis	
B934 2	18.02.05	Fildes Peninsula	398439	3102262	Sanionia uncinata	
-					Bartramia patens	
B934 3	18.02.05	Fildes Peninsula	398439	3102262	Brachythecium austrosalebrosum	

B934_4	18.02.05	Fildes Peninsula	398439	3102262	Campylium polygamum	T	
B906_3	17.02.05	Ardley Island	399553	3100530	Andreaea regularis		
1	23.12.05	Beach east of			Ceratodon purpureus (Hedw.) Brid.		
		Artigas					Kommentar: Übersetzung
2	23.12.05	Beach east of			Bryum archangelicum Bruch &		korrekt?
		Artigas			Schimp. (= B. amblyodon Müll.Hal.)		
3	23.12.05	Beach east of			Ceratodon purpureus (Hedw.) Brid.		
		Artigas			Pertusaria epibryon		
					Ochrolechia frigida		
					Lepraria sp.		
					Psoroma sp.		
					Leptogium puberulum		
4	23.12.05	East of Artigas,			Andreaea gainii Cardot		
		Glacier moraine					
5	23.12.05	East of Artigas,			Bartramia patens Brid. (A),		
		Glacier moraine			Ceratodon purpureus (Hedw.) Brid.		
					(B) Sanionia uncinata (Hedw.)		
					Loeske (C)	-	
7	26.12.05	West of airport			Syntrichia magellanica (Mont.) R.H.Zander		
					<i>Bryum pseudotriquetrum</i> (Hedw.)		
					P.Gaertn., B.Mey. & Scherb.		
8	02.01.06	Between			Psoroma hypnorum	-	
0	02.01.00	Bellingshausen and			1 soroma nyphorum		
		Bulk tank farm					
		West of Punta					
		Lapidario					
		Neftebasa					
9	03.01.06	Neftebasa			Pannaria austro-orcadensis	†	
-	00.01.00	Tieneousu			Pannaria caespitosa		
					Catillaria contristans		
					Psoroma hypnorum		
					Leptogium puberlum		
					Lepraris sp.		
10	04.01.06	Neftebasa			Pannaria austro-orcadensis	1	
10	04.01.06	Neftebasa					

			Catillaria contristans
			Psoroma hypnorum
11	04.01.06	Neftebasa	Pannaria caespitosa
			Catillaria contristans
14	06.01.06	Biologenbucht	Warnstorfia sarmentosa (Wahlenb.)
			Hedenäs (A)
			Cephaloziella varians (Gottsche)
			Steph.
15	07.01.06	Great Wall	Ochrolechia frigida
16	07.01.06	Great Wall	Pannaria caespitosa
19	11.01.06	Scree slope, Bay in	Bartramia patens Brid. (A)
		front of Flat Top	Bryum archangelicum Bruch &
			Schimp. (B)
20	12.01.06	Biologenbucht	Campylium polygamum (Schimp.)
			C.E.O.Jensen (A)
			Brachythecium austrosalebrosum
			(Müll.Hal.) Kindb. (B)
21	12.01.06	Biologenbucht	Syntrichia saxicola (Cardot)
			R.H.Zander
			Cetapyrenium lachneoides
			Leptogium puberulum
22	12.01.06	Biologenbucht	Syntrichia saxicola (Cardot)
		_	R.H.Zander (A),
			Pohlia cruda (Hedw.) Lindb. (B)
			Ditrichum hyalinum (Mitt.) Kuntze
			Cetapyrenium lachneoides
			Pertusaria epibrium
23	10.02.06	Great Wall	Deschampsia spec.
24	10.02.06	Great Wall	Poa cf. annua

Appendix 4: Fildes Peninsula – questionnaire to station members

This survey is conducted by scientists at Jena University and Germany's Federal Environment Agency to assemble data on station personnel and the activities that interest them on the Fildes Peninsula. These German scientists are carrying out a 3-year monitoring study covering the distribution flora and fauna and the impact of human activity on the Fildes Peninsula and surrounding islands. By answering the following questions you will be supporting this research project and contributing to the protection of the environment in the world around your station. Many thanks.

Answers remain anonymous.

First tell us a little about yourself that will help us better to categorise the answers.				
Gender:		Male	Female	
Age:	< 15	15-24	25-34	
	35-44	45-54	55-64	> 64

How often have you worked in the Antarctic?

How many times have you overwintered in the Antarctic

This is my first time	This is my 2nd time	3-5 times			
6-10 times	> 10 times				
Have you also worked in an	Yes No				
How did you travel to this station?					
By air	by research vessel	by supply ship			
By cruise vessel	Name:				

1. What made you decide to work in the Antarctic? (multiple choice)

□ The work is well-paid.

□ I wanted to work abroad for a while.

- □ I wanted to go to Antarctica because it is a special place (*e.g.* in respect of nature).
- □ I'm working on a special project in the Antarctic.
- **I** wanted to work where I could meet people from other countries.
- □ Other reason:

2. Have you read or would you be interested in reading about Antarctica?				
	read already	interested	not interested	
History of discovery				
Flora and fauna				
Geology and glaciers				
Climate				
Other:				

Now we would like to know how you spend you leisure time outside the station.

3. How many leisure hours do you spend outside the station?

 $\Box < 1 \text{ hour per week} \qquad 1-5 \text{ hours per week}$

 $\Box \quad 6-10 \text{ hours per week} > 10 \text{ hours per week}$

4. Do you walk then....? alone in groups both

5. Where and to what extent do you spend your free time?	Once every season	Once a month	Once a week	Several times a week
Going to watch animals				
Going for a walk (in the direction of another station)				
Going to another station (<i>e.g.</i> to make a phone call)				
Going to the beach				

- 6. Do you stay on roads and paths on your walks? always mostly rarely
- 7. Please tell us to what extent you agree with these statements.

Statement	% of sample	% of sample	X^2 value	p - value
	reject	agree		
No need for behavioural rules for station personnel outside stations				
Personnel should be free to go into all areas				
Station personnel should be allowed to visit some animal groups to photograph and observe at closer range				
On Fildes marked paths should lead to areas with interesting animals, plants and landscapes				
Information boards should inform on species present and environmental problems				
Personnel on Fildes should be guided when they leave official paths				
All visitors to Ardley Island should be given an introduction to indigenous flora and fauna				
Informative material on local species and environmental problems should be displayed in the station				
Behavioural rules for personnel should differ from those in force for tourists (3 examples follow)				
Example 1: personnel should be permitted to view animals from less than 5 m				
Example 2: personnel should be allowed to take small souvenirs of their stay in Antarctica from nature				
Example 3: there should be official angling sites for personnel in the area surrounding Fildes				
More tourists should visit the station				
Events such as marathon runs should happen more often				
Tourists should be allowed to overnight in the station when there is enough room				

- 8. Are you aware of the national guidelines for visitors to Antarctica? Yes No
- 9. Did you have an opportunity to attend a lecture on behavioural guidelines on approaching animals and plants in Antarctica? Yes No
- 10. Would you like to learn more about the flora and fauna from scientists working in the region? Yes No

Thank you for answering the questions.

Appendix 5: Possible Modules of a Management Plan for Antarctic Specially Managed Area No. ***, Fildes Peninsula Region, South Shetland Islands

Preamble

The Fildes Peninsula and Ardley Island (King George Island, South Shetlands, Maritime Antarctic) are intensively used for scientific, logistic and tourism-related activities by several nations. This multitude of activities obviously affects the environment in that area and often leads to conflicts of interest between nature conservation, science, logistics and tourism.

In response to these conflicts, a research project commissioned by the German Federal Environment Agency has been conducted since 2003 on the Fildes Peninsula, Ardley Island and associated small islands (the Fildes Peninsula Region, hereafter Region). This project is designed to provide data for a full evaluation of the role and structure of a possible broad-scale management system which could supplement the existing protection provided by ASPAs to parts of the Region.

Germany carried out this project for a number of reasons. One is that German scientists have been regularly present in the Region since 1979. Their activities have been focused particularly on the collection of environmental and biological information. Furthermore, the project can be seen as a result of the joint United Kingdom and Germany Inspection Programme conducted in the Antarctic Peninsula area in January, 1999. This Inspection produced the recommendation that "... consideration could be given towards further enhancing cooperation for example in logistic support, consistency in waste management procedures and a critical examination of scientific programmes to optimise productivity and minimise duplication". A second inspection was conducted in February 2005 by the United Kingdom, Australia and Peru (XXVIII ATCM, WP 32, Stockholm 2005). This inspection covered the Bellingshausen and Great Wall research stations which lie close to each other near Maxwell Bay in the Region. The team found relatively little co-operation on science between these stations and no consistent or focused approach to monitoring. The team welcomed the initial consultations that had been made, and the baseline surveys then underway, carried out with the aim of proposing the Region as an Antarctic Specially Managed Area.

The following text includes "Possible Modules of a 'Fildes Peninsula Region' ASMA" in order to stimulate discussion of a management system. These modules are not the only ones possible and the authors are likewise aware that the proposal is incomplete. There are, of course, several different possible management approaches and, as well as the proposed modules, all practicable options should be discussed. It should also be emphasised that the development of a management plan can be achieved only in close co-operation with all the Antarctic Treaty signatories represented in the area.

Please note that the proposal has been elaborated according to the "Guide for the preparation of Management Plans for Antarctic Specially Protected Areas" and geared to the structure of the Deception Island Management Package.

Table of Contents

Introduction

- 1. Description of Values
- 2. Aims and Objectives
- 3. Management Activities
- 4. Period of Designation
- 5. Description of the Area
- i. Geographical Co-ordinates, Boundary Markers, and Natural Features
- ii. Structures within the Area
- 6. Protected Areas and Managed Zones within the ASMA
- i. Protected Areas and Historical Monuments
- ii. Managed Zones within the Area
- 7. Code of Conduct
- i. Access to and movement within the Area
- ii. Activities allowed in the Area
- iii. Installation, modification, or removal of structures
- iv. Reporting requirements
- 8. Maps
- 9. Supporting documents
- Appendix 1: Management Plan for ASPA No. 150 Ardley Island
- Appendix 2: Management Plan for ASPA No. 125 Fildes Peninsula
- Appendix 3: Code of Conduct for Facility Zones
- Appendix 4: Code of Conduct of Scientific Research
- Appendix 5: Code of Conduct for Visitors

Introduction

The Fildes Peninsula, Ardley Island and adjacent small islands (hereafter "Region") forms the south-western part of King George Island, one of the South Shetland Islands in the Maritime Antarctic. The Region is a large ice-free area with important natural, scientific, educational, aesthetic, wilderness and historical values.

The Region is intensively used for scientific, logistic and tourism-related activities and, during the years since 1968, seven nations (Argentina, Brazil, Chile, China, German Democratic Republic, Russia, and Uruguay) established research stations and field huts there. In addition, in 1980 Chile built a hard runway capable of handling intercontinental and intracontinental flights for transporting cargo, station personnel, and visitors. Supply, research and tourist vessels frequently anchor in Maxwell Bay.

Scientific programs underway in the Region include several atmospheric, glacial, geological and biological investigations. Due to its high species diversity, Ardley Island has been designated as an Antarctic Specially Protected Area (ASPA, formerly SSSI) that includes a visitor zone for station personnel and tourists. Two fossil-rich geological sites are also designated as an ASPA although this designation ceases on 31 December 2010.

Ship-based tourism occurs on a regular basis and combined air and ship tourism is currently developing. There are frequent over flights. Sporting competitions (*e.g.* marathon), glacier climbing, camping and diving have taken place in recent years, illustrating the diverse spectrum of non-governmental activities in the area.

Human activities occurring during the breeding and moulting seasons of birds or seals produce conflicts of interest between nature conservation, science, logistics and tourism. The designation of the area as an Antarctic Specially Managed Area (ASMA) offers an integrated strategy to manage these conflicts and to minimise the impact of diverse human activities.

1. Description of Values

The Region has important natural, scientific, educational, aesthetic, wilderness and historical values.

i. Natural Value

This large ice-free area contains diverse fauna and flora as well as special geological features, such as fossils and Tertiary rock strata. This peninsula and neighbouring islands (Ardley, Geologists, Two Summit, Dart and Diomedea) are breeding sites for thirteen species of seabirds and three species of seals. Of special interest are the large breeding colonies of Southern giant petrels, Gentoo penguins, skuas and storm petrels. Ardley Island has a varied vegetation particular to the Region of lichen and moss.

ii. Scientific Value

The Region is of great interest for science and several nations exploit the easy access to ice-free areas. The local fauna and flora offers unrivalled opportunities of gaining an understanding of adaptation to extreme environments. In addition, the more than 30 years of research in the Region has produced several long-term sets of environmental data including meteorological and biological observations. Unique international scientific co-operation has developed, particularly in relation to seabird censuses and behavioural and physiological studies on penguins, skuas and petrels. Likewise, international field research is run in parallel by botanists, marine biologists, microbiologists, geologists, glaciologists, oceanographers, physicists and meteorologists. The concentration of stations offers a platform for communication and interdisciplinary approaches.

iii. Educational Value

The Region is a peep hole into the Antarctic ecosystem. The airport offers the opportunity to fly in visitors for a few hours or days to receive a first impression of the Antarctic. Visitors have the opportunity to watch wildlife, to visit research stations and to experience international cooperation in science and logistics.

INSPIRE (formerly Mission Antarctica) initiated an environmental programme in 2001. Large amounts of scrap from the Russian Station Bellingshausen were removed in a three-year project. In parallel, an education programme was run with international pupils, teachers and sponsors to enhance interest and increase funding for further activities in the locality.

iv. Aesthetic Value

The Region offers a wide spectrum of habitats and landscapes ranging from small wildlife hotspots to large glaciers, quiet inlets, and volcanic rock formations. The west coast of the Fildes Peninsula faces the winds and strong surges of the Drake Passage, while on the east there are the calm waters of Maxwell Bay. The narrow Fildes Strait, with its strong currents around small islands, allows stupendous views towards the Drake Passage, Maxwell Bay and the glacier on Nelson Island.

v. Historic Value

The sheltered waters of Maxwell Bay offered a relatively easy landing place for early explorers, *whalers and sealers, and some traces remain*. Near Suffield Point, Fildes Peninsula (62°11′12″S, 58° 54′02″W), a dry-stone wall enclosing three sides of an area roughly 2.40 by 2.40m was described close to the cliff (Lewis-Smith & Simpson, 1987). Stehberg (1983) excavated this site and found a small iron pot 'of European origin'. Also at Suffield Point, the remnants of a wreaked ship still lie in the water and at the beach

near the Uruguayan station in Maxwell Bay. The remains are probably from a sailing ship built in the second half of the 19th century. A detailed description was given by Uruguay to CEP VII (XXVII ATCM/IP 107).

Furthermore, two historical sites have been designated and marked in the Area (Nos. 50 and 52 in the list of Historic Sites and Monuments, http://www.cep.aq/apa/hsm/sites/). There is a plaque on a sea cliff south-west of the Chilean and Russian stations. This commemorates the landing in February 1976 of the first Polish Antarctic maritime research expedition which involved the research vessel Professor Siedlecki, the trawler Tazar and their crews. There is also a monolith erected to commemorate the establishment on 20 February 1985 of the Chinese Great Wall Station by the First Chinese Antarctic Research Expedition.

2. Aims and Objectives

This plan aims to apply current information and best practice approaches to facilitate the orderly management of conflicting interests in the Region. The management plan could minimise the negative effects of human activities on natural values and scientific work. The diverse and intensive use of the Region is expected to continue and increase in the near future.

For these reasons, the objectives of the management plan are:

- to improve co-operation and co-ordination of activities between Antarctic Treaty Parties operating in the Region;
- to solve existing and avert potential conflicts of interest between logistic, scientific, and tourist activities;

This could also include:

- reduce unnecessary degradation of natural values by human disturbances;
- state how the protected values of the Region or of each zone of the Region are to be conserved;
- support the use of aircraft, watercraft and land vehicles in a way that minimises environmental impacts;
- increase the efficiency of scientific and logistic operations caused by more intensive co-operation and co-ordination;
- promote the environmentally compatible dismantling and removal of unused infrastructure (buildings, roads etc.);
- avoid further construction of all kinds except for scientific purposes;
- protect sensitive sites within the Region (*e.g.* breeding and resting sites of birds and seals);
- manage tourism and improve environmental education within the Region;
- minimise the risk of introducing into the Region of alien plants, animals and microbes.

3. Management Activities

To achieve the aims and objectives of this Management Plan, the following management activities could be undertaken in the Region:

- A Fildes Peninsula Region Management Group could be established to
 - oversee the co-ordination of activities;
 - facilitate communication between those working in, or visiting;
 - maintain a record of all activities;
 - disseminate information and educational material on the significance of the Region to those visiting, or working there;
 - monitor the site to investigate cumulative impacts;
 - oversee the implementation of the Management Plan and revise it when necessary.
- A general *Fildes Peninsula Region Code of Conduct*, supplemented by *Codes of Conduct for Facilities Zones* (Appendix 3), *Codes of Conduct for Scientific Research* (Appendix 4) and *Codes of Conduct for Visitors* (Appendix 5) could be used to guide and control activities within the Region.
- National Antarctic Programmes operating within the Region could ensure that their personnel are briefed on, and are aware of, the requirements of the Management Plan and supplemental documents.
- Tour operators visiting the Region could ensure that their staff, crew and passengers are briefed on, and are aware of, the requirements of the Management Plan and supplemental documents.
- Signs and markers could be erected where necessary and appropriate to show the boundaries of ASPAs, and other zones. They would need to be informative and unobtrusive. They would also have to be secured and maintained in good condition and removed when no longer necessary.
- Contingency plans for stations emergencies, oil spills and other accidents with possible significant negative impacts on the environment could be harmonised. They could be made available for station personnel and visitors in the Antarctic Treaty languages (English, French, Russian and Spanish).
- Copies of the Management Plan and supplementing documents and maps could be made available for station personnel and visitors in the Antarctic Treaty languages (English, French, Russian and Spanish).

• The management options required for adjacent marine areas could be identified and evaluated.

4. Period of Designation

The ASMA could be designated for an indefinite period of time.

5. Description of the Area

i. Geographical Co-ordinates, Boundary Markers and Natural Features

General description

The ASMA proposed comprises the land of the Fildes Peninsula and adjacent islands plus the sea along the coast of this land area extending 0.25 nautical mile (~ 460 m) seaward. This area lies approximately within the range $62^{\circ}08'16''S - 62^{\circ}14'26''S$, $58^{\circ}50'36''W - 58^{\circ}02'45''W$. The marine areas are included following the guidance of the "Working Paper on Guidelines for the Operation of Aircraft near Concentrations of Birds in Antarctica" (XXVII ATCM, WP 010, Cape Town 2004).

The Region is bounded on the northwest by the Drake site in Potrebski Cove and on the north east by a point 0.25 nautical mile east of Nebles Point in Maxwell Bay. The southern border would be the Fildes Strait including all islands north of Nelson Island. The most westerly point would lie ¹/₄ nautical mile westwards of Flat Top Peninsula. This could, furthermore, include ASPA No. 125 and ASPA No. 150.

The total area of the proposed ASMA would be 63km². Of the terrestrial part of this area about 20% is currently covered by the Collins Glacier.

The suggested name of this ASAM is the Fildes Peninsula Region ASAM.

Geology and geomorphology

The western part of King George Island is volcanic rock of early Tertiary origin (45-60 Ma, Smellie et al., 1984). Two stratigraphic sequences are distinguished – the Fildes and the Hennequin formation. The Fildes Formation is characterised by weathered olivine-basalts and basaltic andesites, rare pyroxene-andesites and dacites. Flat Top, Horatio Stump and Gemel Peaks are volcanic plugs and represent former volcanic centres on the Fildes Peninsula. The northern part of the Peninsula is formed by the Davies Heights (80-160m a.s.l.) above sea level. The southern part is characterised by various elevations and hills. In this part Horatio Stump is the highest point of the Fildes Peninsula (166.60 m a.s.l.).

Climate

The area belongs to the cold climate region of the maritime Antarctic. Meteorological data of the Russian Station Bellingshausen (http://south.aari.nw.ru/default_en.html) show comparatively high precipitation (~700mm per year) and strong westerly winds. Cyclones with speeds exceeding 100km/hour are typical. Mean temperatures vary between 1.5°C in summer (January/February) and -6.5°C in winter (July/August). Snowmelt starts by the end of October. During winter the surrounding waters are covered with fast sea ice but the duration of ice cover varies greatly between years.

Fauna

Thirteen species of seabirds breed in the Region. In 2004/05 our counts indicated over 5000 pairs of penguins breeding on Ardley Island: Adelie (Pygoscelis adeliae, 409 breeding pairs), Chinstrap (P. antarctica, 13) and Gentoo (P. papua, 4798). The largest breeding sites of Southern giant petrels (Macronectes giganteus) can be found on Dart and Two Summit Island and, with several small colonies, the total population in the Region amounts to ~330 breeding pairs. Brown and South Polar skuas (Catharacta antarctica lonnbergi ~80 breeding pairs and C. maccormicki ~220 breeding pairs) live sympatrically in loose colonies and sometimes hybridise (about 30 mixed pairs). Kelp gulls (Larus dominicanus), Antarctic terns (Sterna vittata), and Cape petrels (Daption capensis) breed along the rocky coast line in groups ranging from single nests to medium-sized colonies. Wilson's storm petrels and Black-bellied storm petrel (Oceanites oceanicus and Fregetta tropica) breed on scree further inland in colonies of several hundred to a thousand pairs. Sheathbills (Chionis alba) breed in the southwest part of the Fildes Peninsula. Blue-eyed shags (Phalacrocorax atriceps) have been breeding in the Region in recent years and could have nests on inaccessible islands or rocks.

Several species visit the Region more or less frequently (South Georgia pintail (*Anas georgica*), Emperor penguin (*Aptenodytes forsteri*) and King penguin (*A. patagonicus*), Cattle egret (*Bubulcus ibis*), White-rumped sandpiper (*Calidris fuscicollis*), Blacknecked swan (*Cygnus melanocoryphus*), Wandering albatross (*Diomedea exulans*), Black-browed albatross (*Diomedea melanophris*), Macaroni penguin (*Eudyptes chrysolophus*), Southern fulmar (*Fulmarus glacialoides*), Blue petrel (*Halobaena caerulea*), prions (*Pachyptila* spp.), Snow petrel (*Pagodroma nivea*), Light-mantled sooty albatross (*Diomedeira palpabrata*), Soft-plumaged Petrel (*Pterodroma mollis*), Pomerine skua (*Stercorarius pomarinus*), Arctic tern (*Sterna paradisaea*) and Antarctic petrel (*Thalassoica antarctica*)).

In the summer months more than 600 Elephant seals (*Mirounga leonina*) and up to 1200 Antarctic fur seals (*Arctocephalus gazella*) rest and moult in the Region. Furthermore, about 100 Weddell seals (*Leptonychotes weddelli*) and a few Crabeaters (*Lobodon carcinophagus*) and Leopard seals (*Hydrurga leptonyx*) visit the coast at regular

intervals. In recent years, Crabeater, Elephant, Fur, Leopard and Weddell seals have also been breeding on the Fildes Peninsula.

Flora

The amount and type of terrestrial vegetation depends on relief, soil moisture content, and the degree of soil enrichment from birds and seals. The Region is home to two flowering plants - Antarctic hair grass (*Deschampsia antarctica*) and Antarctic pearlwort (*Colobanthus quitensis*). Some areas, especially Ardley Island, are densely covered densely by moss carpets. A total of about 175 lichen and 40 moss species have been identified in the Region. Two alien angiosperm species, a grass in the genus *Deschampsia* and one in *Poa* have become established.

ii. Infrastructure in the Region

Existing permanent structures

Buildings and other infrastructure elements have been constructed in the Region by Argentina, Brazil, Chile, China, the former GDR, Russia and Uruguay although a few have since been dismantled and removed.

List of existing research stations and field huts on the Fildes Peninsula and their capacity (data
from Council of Managers of National Antarctic Programmes COMNAP and the King George
Island GIS Project).

operating	name of station	location	opened	population	
nation	or <i>field hut</i>		in	summer	winter
Argentina	Ballve	62°12′36′′S	1954	4	-
		58°56′03′′W			
Chile	Professor Julio Escudero	62°12′05 ′′S	1994	20	-
		58°57′45′′W			
	Presidente Eduardo Frei	62°12′03 ′′S	1969	150	80
		58°57′45′′W			
	Teniente Rodolfo Marsh	62°11′37′′S	1982	_	-
	airport	58°58′49′′W			
	Refugio Ripamonti	62°12′42′′S	1981	3	-
	(former GDR hut)	58°55′01′′W			
	Base Julio Ripamonti	62°12′36′′S	1994	3	_
	1	58°56′06′′W			
China	Great Wall	62°13′01′′S	1985	40	14
		58°57′43′′W			
Russia	Bellingshausen	62°11′54′′S	1968	38	25
		58°57′34′′W			
	Priroda	62°08′59′′S	1987	2	-
		58°56′39′′W			
Uruguay	Artigas	62°11'05´´S	1984	60	9
· ·	-	58°54'13′′W			

Minor and semi-permanent structures

- Light house on Ardley Island erected by Argentina (at Punta Faro, 62°12'37''S, 58°55'35''W)
- Chilean Laboratory (INACH), Laboratorio Radiacion Cosmica, (62°12′08′′S, 58°57′43′′W)
- Fuel tanks of the Russian Station Bellingshausen (62°11′34′′S, 58°56′06′′W)
- Russian hut near tanks (62°11′47′′S, 58°56′09′′W)
- Memorial cross south west of Frei Station (62°12′08′′S, 58°57′37′′W)
- Wooden beacon near highest point on Ardley Island (62°12′52′′S, 58°55′53′′W)
- Wooden beacon south west of Frei Station (62°12′19′′S, 58°57′17′′W)
- Wooden beacon at Point Christian (62°11′55′′S, 58°56′57′′W)
- Memorial stone on the former position of the Brazilian field hut "Rambo" (62°09'55''S, 58°57'56''W)

6. Protected Areas and Managed Zones within the ASMA

i. Protected Areas, Historic Sites and Monuments

Within the proposed ASMA, two areas are designated as ASPAs and two as HSMs. In addition, there is a ship wreck that should probably be listed eventually as a HSM.

- ASPA No. 125 comprising two geologically interesting sites on the Fildes Peninsula (62°10′50′′ 62°11′28′′S, 58°55′27′′ -58°56′38′′W, and 62°12′30′′ 62°13′30′′S, 58°57′11′′ 58°59′32′′W)
- ASPA No. 150 comprising Ardley Island (62°12′30′′ 62°13′06′′S, 58°54′53′′ 58°57′09′′W)
- HSM No. 50 plaque on a cliff south-west of the Chilean station Frei to commemorate the Polish research vessel 'Professor Siedlecki' and trawler 'Tazar'
- HSM No. 52 monolith in the Chinese Station Great Wall to commemorate the foundation of the station
- Ship wreck in Maxwell Bay (62°11′12′′S, 58°54′02′′W; IP107, ATCM XXVII, Cape Town)

ii. Managed Zones within the Area

The aim of zoning is to protect the natural and cultural features of the Region by defining suitable areas for the different kinds of activity. The proposed plan divides the ASMA into five types of zone (areas with threatened species, vegetation, sensitive geological features etc.) and defines the kind and amount of human activity appropriate to each. The five kinds of zone are Facility Zones, Restricted access Zones, Sensitive Zones, Visitor Zones and Wilderness Zones (see Map 3). The following zoning system is suggested:

Facility Zones

These zones provide suitable locations in which access and support operations can be conducted and permanent facilities located. These zones should thus incorporate all research stations, the airport, official roads, and all other kinds of infrastructure. Some sea areas and air space should also be included to accommodate the air and sea traffic of the Region. Special management guidelines should be applied in these zones to ensure environmental and human safety (see Map 3 and Appendix 3).

Visitor Zones

These zones provide appropriate management of low-impact, short-term, land-based visitor activities in the Region. They help balance the need to protect nature while, at the same time, maximising visitor experience and enjoyment. These zones can be safely accessed and offer a range of attractions in close proximity. There is already one *Visitor Zone* in ASPA No. 150 near the penguin rookery in the northern part of Ardley Island. Further *Visitor Zones*, including recommended walking routes or foot paths, could be established near the Russian hut "Priroda", the Chilean and Russian stations, the western coast between the airport and Flat Top Hill, along the beach south of the Chinese station, and east of the Uruguayan station towards Nebles Point (Map 3, see Appendix 6).

Sensitive Zones

These would include places of special biological interest such as patches of dense vegetation, sites occupied by medium-sized breeding groups of Southern giant petrels, or other seabird and seal sites. This classification would ensure that visitors were aware of the vunerability of species at these sites. Human activities should be minimised in these zones and permanent facilities should not be installed.

Possible Sensitive Zones (see Map 3) are:

- Geologists Island (northern part): breeding site of Southern giant petrels
- South Fildes opposite Dart Island: breeding site of Southern giant petrels
- East of the Russian hut "Priroda": breeding site of Southern giant petrels
- Nebles Point: breeding site of Southern giant petrels
- dense vegetation
- Northwest corner of Ardley Island: breeding site of Southern giant petrels

Restricted Zones

These comprise areas of natural value that are highly sensitive to damage by human activities. In these areas it is desirable that human disturbance is kept to the absolute minimum. Two Summit Island and Dart Island could be defined as *Restricted Zones* (see Map 3), because large numbers of Southern Giant petrels (IUCN red species list,

category 'Vulnerable') breed on these islands. Human visits to these colonies should be prevented because they would cause nesting birds to fly off the nest and this in turn could allow increased predation on eggs and chicks. Landing helicopters on these islands should also be prevented, a practice that might interest helicopter operators if tourism increases further. The prevention should extend to helicopter sightseeing as this could also threaten the birds. Zoning as restricted would aid in minimising such problems. To maintain the undisturbed state of areas so zoned, only very important scientific research and unavoidable management activity should be allowed.

Wilderness Zones

These would cover all areas within the ASMA not classified as Facility Zones, Restricted Zones, Sensitive Zones or Visitor Zones. Management of human activities should aim to maintain the quality of a relatively undisturbed wilderness. Establishing permanent facilities should therefore not be permitted in these zones but scientific research, environmental monitoring and management activities should be allowed.

7. Code of Conduct

The general management and operational requirements are stated in the following. Additional guidelines are given in the Appendices.

i. Access to and movement within the Region

Access to the Region is possible by sea and air. Vessels enter Maxwell Bay and anchor within about a hundred meters of the research stations. Zodiacs and other boats transport people and cargo to the main landing sites in front of the stations. Air access is usually through the Chilean airport which is capable of taking large and small fixedwing machines as well as helicopters. It is the operational centre for a large number of stations in the South Shetland area. Therefore, there are frequent transfers of station personnel, visitors and cargo not only to the research stations of the Fildes Peninsula but also to vessels in Maxwell Bay that supply stations in other regions. Regulation of this traffic requires the designated of specific landing sites for planes and helicopters. Landing at other sites in the Region should be only permitted when supporting scientific investigations. All land traffic and pedestrian movement within the Region should be undertaken in such a way as to minimize damage to vegetated ground and to soils. There should be no extension of the road network between the stations and field huts except for scientific purposes. Foot paths for people working in or visiting the area are already established in the Facility zones and Visitor zones but should be kept to a minimum in all other zones.

ii. Activities that may be conducted in the Region

These activities could include scientific research, logistic operations in support of science, management, visitor activity and education. Science is not restricted at any site but in restricted zones it should be allowed only if absolutely necessary. ASPAs guarantee that science should interfere little with other activities. All other activities should be conducted within the designated zones with logistics being concentrated in facility zones, and visits and education mainly being carried out in visitor zones. This separation of activities reduces cumulative effects on the environment and protects the values of the area.

All human activities in the Region should take place in such a way as to minimize detrimental effects on the environmental. Collection and removal of material endogenous to the Region is only to be permitted for scientific, management or educational purposes.

iii. Installation, modification or removal of structures

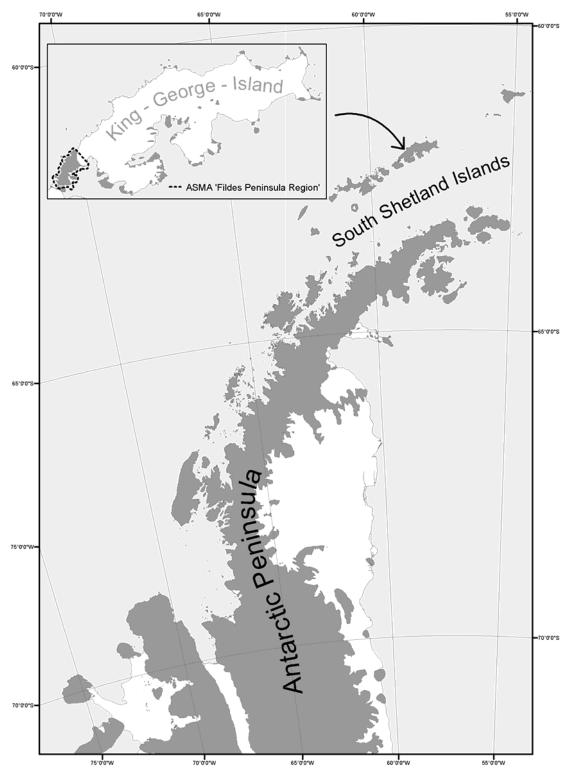
Special care has to be taken when installing, modifying or removing infrastructure from any site in the Region. Disturbance of wildlife, movement of soil, noise and pollution should be kept to a minimum. No infrastructure should be permanently installed outside the facility Zones. Environmental impact assessments are essential before any new installation and should be considered by the Region's Management Group.

Field camps for scientific purposes can be set up temporarily in small areas but require the permission of national authorities. A few sites within visitor zones could be used as campsites for tourists but special attention needs to be given to minimising their impact on the environment. Campsites should be located as far away as practicable from wildlife, lakes, streambeds and long-term experiments, to avoid damaging or contaminating them. Individuals or groups should bring sufficient equipment to ensure safety.

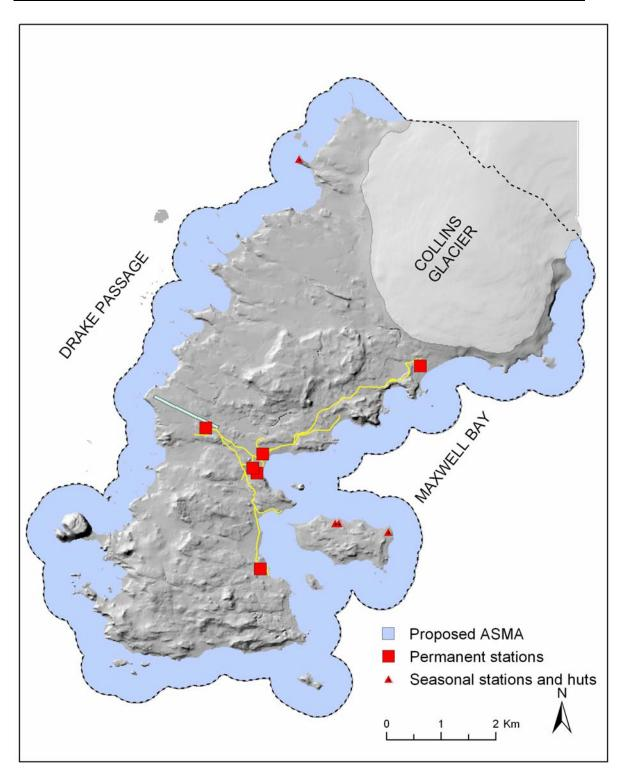
iv. Reporting requirements

Reports of activities in the Region should be coordinated and maintained by the Management Group in order to facilitate science and minimise cumulative effects. Inspection visits should occur frequently and reports on these visits should be considered in order further to reduce detrimental human effects on the environment. Any incidents in which protected values of the Region are damaged need to be reported to the Management Group. Tour operators should report their visits to authorities in the stations that want to be visited and to IAATO.

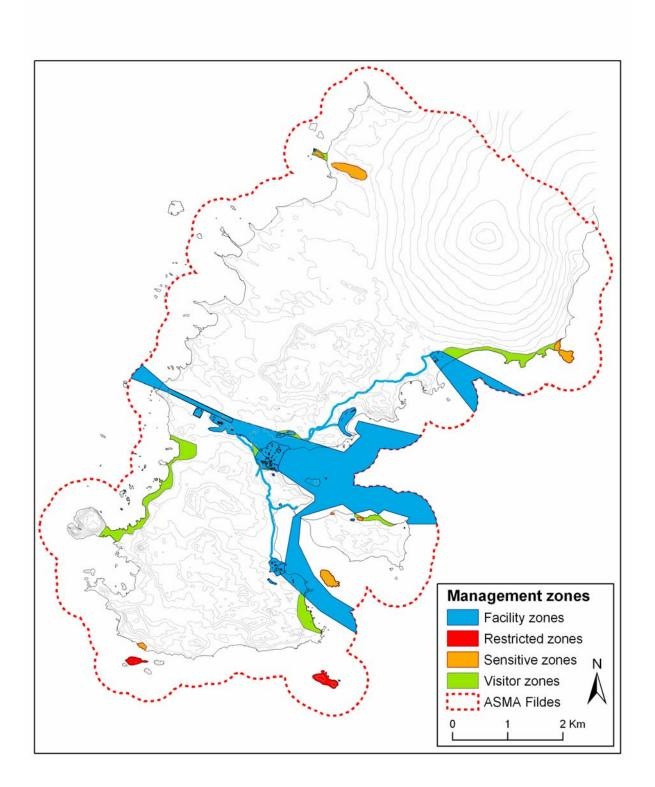
<u>8. Maps</u>



Map 1: The Fildes Peninsula Region ASMA No. *** located on King George Island, South Shetland Islands, Antarctica.



Map 2: The Fildes Peninsula Region ASMA No.***



Map 3: Proposed zones within the Fildes Peninsula Region ASMA. All areas inside the proposed ASMA that are not classified as one four zone types listed are classified as Wilderness zone.

9. Supporting Documents

- Management Plan for ASPA No. 150 Ardley Island (Appendix 1)
- Management Plan for ASPA No. 125 Fildes Peninsula (Appendix 2)
- Code of Conduct for the Facilities Zones (Appendix 3)
- Code of Conduct of Scientific Research (Appendix 4)
- Code of Conduct for Visitors (Appendix 5)

Appendix 1: Management Plan for ASPA No. 150 – Ardley Island

Ardley Island (62°13' S; 58°56' W) was designated as Site of Special Interest (SSSI) No. 33 through Recommendation XVI-2 in 1991. Chile proposed the designation due to the island's diverse community of birds and terrestrial plants. It since been renamed as Antarctic Specially Protected Area No. 150. The Area is used primarily for intensive research, but also includes a visitor zone. The Area's management plan is currently under revision (ATCM, 2006).

Appendix 2: Management Plan for ASPA No. 125 – Fildes Peninsula

The 'Antarctic Specially Protected Area' No. 125 (former SPA No. 12 at ATCM IV, Santiago, 1966, redesignated SSSI No. 5 at ATCM VIII, Oslo, 1975) has been designated in order to protect two geologically important sites with unique fossil *ichnolites* and outcrops of Tertiary strata which, in part, are easily accessible (http://www.cep.aq/apa/aspa/sites/aspa125/summary.html).

A scientific survey of fossils in 2003/2004 revealed, apart from the known sites, new fossil localities in the Region. These findings should be taken into account during the revision of ASPA No. 125.

Appendix 3: Code of Conduct for the Facility Zones

1. Introduction

The Fildes Peninsula Region ASMA contains Facility zones which include P. Frei and Escudero Stations (Chile), Great Wall Station (China), Bellingshausen Station (Russia) and Artigas Station (Uruguay) and the Chilean airport. It also includes infrastructure outside stations (all field huts, fuel tanks, lakes connected with pipelines for water supply), main roads, and beach areas used for logistic operations. Activities within these zones are to be undertaken according to the following Code of Conduct the aims of which are to:

- assure the health and safety of station personnel and visitors;
- facilitate scientific investigation in the Region by establishing and maintaining supportive infrastructure;
- protect the natural, scientific and cultural values of the Facilities Zone.

A copy of the complete Fildes Peninsula Region ASMA Management Package will be kept at the Chilean, Chinese, Russian and Uruguayan Stations where relevant maps and

information posters about the ASMA will also be available. The Station Leader or the Station Environmental Officer should brief station personnel on arrival about environmental management in the field, the location of protected areas, and the provisions of the ASMA Management Plan. Visitors should be made aware of the content of this Code of Conduct before arriving at the stations.

2. Station operation, construction and removal

2.1. Waste Management

Waste management should be included in the planning of all activities at the Chilean, Chinese, Russian and Uruguayan Stations. The detailed instructions are given in Annex III of the Environmental Protocol. Hazardous material should be removed from the Antarctic Treaty Area. Regular cleaning of rubbish from station grounds and surrounding areas reduces its dispersal into the environment by wind or birds. Cooperation between stations in clean-ups can increase their efficiency. Historical waste sites that cause adverse impacts should be cleaned up as soon as possible.

2.2. Use of water

Water sources need to be separated from any handling or disposal of wastes, fuel or other chemicals. Regular tests of water quality and routine cleaning of water holding tanks are necessary. Used station water should not be disposed of into the environment without treatment. Filter systems need to comply with current standards.

2.3. Generation of power

Regular inspections and modernisation of generators is required to reduce emissions and fuel leaks. Solar and wind power should be used as much as possible to minimize fuel demand.

2.4. Handling of fuel

The regular inspection of fuel storage facilities, supply pipe lines, pumps, reels and other fuel handling equipment is of high priority. Storage areas should be secured by sitting them a safe distance from living quarters and from electrical supplies. In order to avoid incidences of fuel spills, *e.g.* during fuel transfer, all measures must be considered. Any spills must be treated immediately with sufficient equipment (according to Oil Spill Contingency Plans in each station) with all available help by other stations on site. Station personnel should undergo regular emergency training.

2.5. Prevention of fire

Flammable substances need to be appropriately labelled. Fire fighting equipment should be available at dangerous sites like fuel stores and vehicle parks. Regular checks of electricity cables reduce the risk of short circuits.

2.6. Construction and removal of infrastructure

An Environmental Impact Assessment should be undertaken before any construction or removal of buildings according to Annex I of the Environmental Protocol. To avoid detrimental effects on the surrounding environment, station areas should not be further extended.

3. Traffic management

3.1. Land traffic

Vehicles should only be used around and between the stations when necessary. The existing road network should not be enlarged without a clear scientific or logistic purpose. Appropriate facilities must be provided for secure refuelling and servicing of vehicles. Any wildlife disturbance, vegetation damage, or interference with scientific work should be avoided.

3.2. Air traffic

Aircraft will generally take off from and land at the Chilean airport but the helicopter pads at the Chilean, Chinese and Uruguayan Stations can also be used where there is an operation reason. All air traffic should be conducted within the facility zones avoiding all other zones within the ASMA boundary. Special care should be taken when flying over land to reduce potential negative impacts on wildlife. Special guidelines should be followed as stated in the management plan of ASPA No. 150 and adopted ATCM recommendations (see also Harris 2006).

3.3. Sea traffic

Small boat and zodiac use should be restricted to the marine parts of the facility zones and only in support of scientific, logistic and tourist operations. All boats need to be operated by more than one person and be equipped with life jackets and VHF radios. Weather conditions need to be suitable to reduce the risk of accidents. For safety a second boat can be used or stay on stand-by for immediate support in an emergency.

4. Field excursions

The Station Leader or the Station Environmental Officer will brief field parties on environmental management in the field, the location of protected areas, and the provisions of the ASMA Management Plan. All waste from field parties, except for human waste (faeces, urine and gray water) will be returned to the stations for safe disposal. All field parties will be equipped with VHF radios.

5. Protected Areas

ASPA No. 125 and 150 are located in the Region. Station members will be made aware of the location of these areas and the restrictions on access to them. Information about the ASPAs including the management plans will be displayed in all stations.

6. Flora and fauna

Any activity involving the removal or harmful interference with native flora or fauna (Annex II to the Environmental Protocol) is prohibited unless authorised by a permit issued by the appropriate authority. Minimum approach distances to birds or seals should be followed to reduce disturbance. Scientists and visitors should take care near wildlife particularly in the breeding and moulting seasons. Birds are not to be fed on station food. Food wastes should be hidden to prevent scavenging by birds. The introduction of non-native species should be avoided by cleaning clothes, boots and equipment before entering the Region.

7. Visitors

Any visits to the Chilean, Chinese, Russian and Uruguayan stations should be arranged by informing the station leaders of the planned activity. Contacts are made via VHF Marine Channel 16. Station Leaders will co-ordinate visits to stations with Expedition Leaders. Visitors will be informed about the principles of this Code of Conduct and the ASMA Management Plan. They should follow visitor guidelines (Recommendation XVIII – 1, IAATO). The station leaders will appoint guides to present station-specific information. These guides should speak a language understood by the visitors.

Appendix 4: Code of Conduct of Scientific Research

Scientific investigations have priority among human activities in the Antarctic. Science activities in the Region include research on the fauna and flora, on fossils, climate, glaciers, streams, lakes, soils, and local geology and geomorphology. The following guidelines for scientific conduct seek to reduce the environmentally detrimental impact of research in the Region. Standard procedures recommended by the SCAR Code of Conduct for the Use of Animals for Scientific Purposes in Antarctica should be applied by all scientists.

1. Sampling and experimental sites

All sampling equipment should be clean before being brought into the field. The location of sampling sites should be recorded. No specimens of any kind, including fossils, should be displaced or collected except for scientific and associated educational purposes. Avoid leaving markers (*e.g.* flags) and other equipment for more than one season without marking them clearly with the event number and duration of the project.

2. Scientific installations

For scientific installations (*e.g.* meteorological stations, geographical installations) take care of the following:

- Installations should be located carefully, should be easily removable when required, and properly secured at all times to avoid dispersal by strong winds.
- All installations in the Region should be clearly identified by country, name of the principal investigator, and year of installation.
- Installations should be as energy-efficient as possible and use renewable energy sources wherever practicable.
- Installations should pose minimal risk of harmful impacts on the environment.
- Geographic locations of installations should be recorded.

3. Terrestrial fauna und flora

Handling, sampling or removal of Antarctic fauna and flora should be kept to the minimum necessary. Field campaigns should be planned carefully to reduce disturbance to a minimum. Movement between working sites should be conducted to minimise harmful interference with wildlife.

4. Streams

The geographic location of study plots and instrumentation should be documented. Limit the number of tracer and manipulative experiments. Whenever possible, use modelling approaches to extend the application of experimental results to other sites. Establish specific sites for biomass sampling and document geographic locations, sampling extent, and frequency. Limit biomass sample size to that required for the planned analyses and archiving.

5. Lakes

The area and extent of scientific study plots on lakes should be documented. Areas that have been used for sampling or accessing the lake should be reused to the greatest extent possible. To avoid cross contamination, samplers or other instruments used in one lake should be thoroughly cleaned (sterilize if possible) before their reuse in a different lake.

<u>6. Sea</u>

Provide adequate training for research divers and support teams so that impacts to the marine environment are minimised. Use technological developments that mitigate the environmental impacts of diving.

7. Soils

Restore disturbed surfaces as closely as possible to their natural state after completing your work. Excavate the smallest amounts of soil possible. Excavations should be backfilled to approximate the original contours. Limit use of mechanical equipment (*e.g.* Cobra drills, soil augers).

8. Glaciers

Take special security measure working on glaciers. If stakes or other markers are placed on a glacier, use the minimum number of stakes required to meet the needs of the research. When the research is finished remove all materials – wood, metal, and sensors embedded in the ice to minimize contamination. Avoid the use of chemicals and chemical solutions on the ice.

Appendix 5: Code of Conduct for Visitors

This code of conduct has been produced for all visitors to the Region including commercial tour operators (IAATO and non-IAATO members), private expeditions, and delegations of National Antarctic Programs when undertaking recreational visits.

There are a few sites in the Fildes Peninsula Region which may generally be visited: all facility zones, the Russian hut "Priroda", coastal sites south of the airport towards Flat Top Hill, east of the Uruguayan Station towards Nebles Point, the specified area on Ardley Island, and the beach south of the Chinese station (see Map 3). Visits to the stations are only permitted by prior agreement with the station leaders. Visits to other sites in the Region are discouraged.

The following general guidelines apply to all the above sites visited in the Region:

- Visits are to be undertaken in line with the Management Plan for the Fildes Peninsula Region ASMA ***, with Recommendation XVIII –1, and with IAATO visitor guidelines.
- All visits should be conducted in a way to reduce any risk to human safety.
- Vessels approaching Maxwell Bay must announce their planned activities via VHF Marine Channel 16 to the appropriate stations.
- Expedition Leaders from cruise ships and captains of other vessels in Maxwell Bay should wherever practicable contact local authorities to arrange positioning in the anchorage and landing procedures.
- For commercial cruise operators, no more than 100 passengers may be ashore at a site at any time, accompanied by a minimum of one member of the expedition staff for every 20 passengers. For Ardley Island special requirements need to be considered.
- In order to prevent biological introductions, carefully wash boots and clean clothes and equipment before landing.

- Maintain stated minimum approach distances from birds and seals which will reduce disturbance.
- Do not walk on vegetation. Walking on the alga *Prasiola crispa* (associated with penguin colonies) is permissible as it will not cause it any adverse disturbance.
- Do not take biological or geological souvenirs or disturb artefacts.
- If there is marked path or zone, do not leave it.
- Do not leave any litter.
- Do not write or draw graffiti on any man-made structure or natural surface.
- Do not touch or disturb any types of scientific instruments or markers.
- Do not enter any field hut if not permitted.
- Station leaders should be asked about site-specific guidelines.

Appendix 6: Alternative Management Approaches for the Fildes Peninsula Region

The following possible alternative approaches to conduct management activities in the Area could be considered for discussion within the international framework:

- 1. Zoning system without ASMA designation
- 2. Extension of ASPA 125
- 3. Special guidelines on station activities, science and tourism
- 4. Maxwell Bay ASMA
- 5. No changes in the current system

1. Zoning system without ASMA designation

A Zoning System without ASMA designation could contribute to protecting the Area in a non-legally binding way.

Between 2001 and 2003, studies of the effect of human activities (visits, air traffic) on Southern giant petrels *Macronectes giganteus* have been conducted on the Fildes Peninsula and the surrounding islands (Pfeiffer, 2005). It was shown that the birds became habituated to human activities in breeding sites that are frequently visited (near the Ripamonti base on Ardley Island). However, breeding birds on remote islands like Geologists, Two Summit or Dart Island reacted strongly with heart-rate increases and behavioural changes to visitors and air traffic. In several cases, human activities caused a loss of eggs or chicks and fly-off of many breeders and non-breeders. Therefore, a zoning system might be recommended to protect the breeding sites. *Restricted* and *Sensitive Zones* could be established to manage access to the Southern giant petrel colonies (Harris 1994). For example, Two Summit Island and Dart Island could be classified as *Restricted Zones*, and Geologists Island as well as breeding sites on the Fildes Peninsula and Ardley Island as *Sensitive Zones*. However, as these are clearly defined areas and there is only one management objective, it would not be essential to designate these sites as an 'Antarctic Specially Managed Area'.

If the spatial distribution of other seabirds and vegetation were also considered, a larger number of sites could be included as *Sensitive Zones*.

2. Extension of ASPA No. 125

In the first instance, competence for such an approach would lie with Chile as the original designator of this ASPA.

The 'Antarctic Specially Protected Area' No. 125 on the Fildes Peninsula was designated in 1981 in order to protect two geologically important sites. A scientific

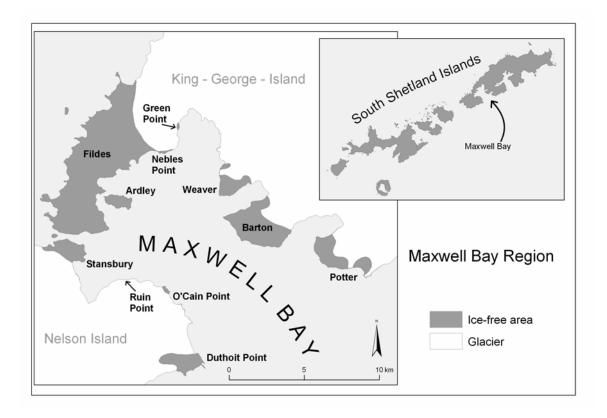
survey of fossils in 2003/2004 revealed, apart from the known sites, new fossil localities on the peninsula. These findings should be included in the revision of this ASPA currently being undertaken by Chile. If the area were extended accordingly (south site further southwards, north site to the north), consideration could be given to incorporating other management objectives (protection of bird or seal breeding sites, extensive vegetation patches).

3. Special guidelines concerning tourism, station activities, and science

Guidelines are a common instrument to provide direction in a non-legally binding way. In recent ATCMs, site-specific guidelines have been intensively discussed. For a number of frequently visited sites, site guidelines have already been applied by IAATO. A considerable database now exists on the extent of human activities on the Fildes Peninsula and the surrounding islands. *This database allows the identification of particular risks and threats*. Therefore, specific guidelines for visitors, and also for station personnel and scientists, could be established to increase the temporal and spatial protection of natural values. Additionally, air traffic guidelines could be updated according to new ATCM recommendations.

4. Maxwell Bay ASMA

Maxwell Bay is surrounded by a number of ice-free areas holding important seabird breeding sites and other natural values. It is a centre of scientific, logistic and tourist operations. The designation of an ASMA including the Fildes, Weaver, Barton and Potter peninsulas of King George Island, the northern part of Nelson (Stansbury Peninsula, Ruin, O'Cain and Duthoit Point – northeastern part of Nelson Island) and all islands inside the bay would involve all active nations in an integrated management approach (see Map 1). This approach is to be considered as a sensible additional step after designation of Fildes Peninsula Region ASAM. Collecting and evaluating data on environmental parameters and human activities, including their impact, is a necessary requirement before applying this approach.



Map 1. Maxwell Bay Region, South Shetland Islands, Antarctic.

5. No changes in the current system

Although the least favourable option, all existing ASPA boundaries could be kept, and no further management activities would be discussed, if parties agree that no additional protection measures are necessary. However, data collected in recent years suggest the need to update the management of human activities in the Region. *It is especially necessary to consider the continuing increase in* science, logistics and tourism in the Region and the uncertainties attending the future development of these diverse activities.

Anatomical and Morphological Assessment of Plant Macrofossils from King George Island, Antarctica

Author:	Imogen Poole
Address:	G3, Eiteren 99, 3401 PS, IJsselstein, The Netherlands
Email:	i.poole@geo.uu.nl / ivanbergenpoole@yahoo.co.uk
Telephone:	00 31 30 2535068 / 6884513

Date: 8th February 2005

Contents

1. Introduction	3
2. Materials and Methods	4
3. Results	5
4. Discussion	7
4.1 Leaf material	7
4.1.1 Fossil Hill	7
4.1.2 Valley Rio Madera	9
4.1.3 Glacier	9
4.1.4 Northern Plateau 1	10
4.2 Wood material 1	10
4.2.1 Fossil Hill 1	10
4.2.2 Valley Rio Madera1	11
4.2.3 Glacier 1	11
4.2.4 Northern Plateau 1	12
4.3 Fertile material 1	13
5. Conclusion 1	13
6. References 1	4
7. Appendix I	

8. Appendix II

1. Introduction

Fossil floras play an integral role in reconstructing the biodiversity and ecology of high latitude forests during the geological past (Hunt and Poole 2003). In recent years macrofossils, namely leaves and wood, have been found in great abundance from the Late Cretaceous to Tertiary fossiliferous strata of the Antarctic Peninsula. To the north of the Peninsula lie the South Shetland Islands at approximately 62°S (approximately coincident with that in the early Tertiary; Lawver *et al.*, 1992; Figure 1). King George Island is the largest island in the South Shetland volcanic arc, which developed as part of the late Triassic to Recent Andean-West Antarctic subducting margin (McCarron and Larter 1998). On King George Island arc-volcanism is expressed by a volcanic sequence up to 3500m thick (Birkenmajer et al. 1991) associated plant-bearing sediments. King George Island has been one of the main foci for Antarctic palaeobotany for over a century since the plant fossils provide the most complete Palaeogene terrestrial record in Antarctica and are essential for understanding the dynamics and composition of an unique southern high latitude palaeoenvironment and vegetation (e.g. Hunt 2000, Poole et al. 2001).

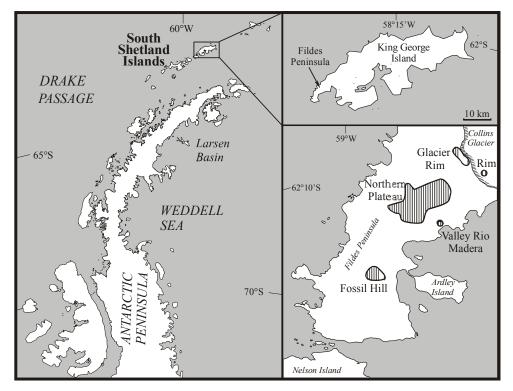


Figure 1: Map showing the location of the South Shetland Islands in relation to the Antarctic Peninsula (left); Fildes Peninsula on King George Island (top right); and the approximate position of the collecting localities on Fildes Peninsula (bottom right). [Map adapted from Hunt and Poole (2003) with information courtesy of Uwe Grunewald].

The traditional school of thought suggests that the vegetation declined in diversity through the Tertiary due to climate cooling and glaciation. However, more recent studies

(e.g. Hunt 2000, Poole et al. 2001, Hunt and Poole 2003) found that vegetation dynamics, as a result of ecological (volcanically-induced) disturbance, was a causal factor for vegetation changes through the Tertiary superimposed upon a backdrop of climate deterioration rather than simply as a result of climate change alone. High diversity floras may represent climax vegetation whereas low diversity, *Nothofagus* dominated floras may represent a successional flora following volcanic disturbance - a scenario similar to that seen in the Valdivian region of Chile today (Poole et al 2001). Therefore it is not surprising that many scientific expeditions, from e.g. China, Poland, South America and Britain, have focused (and still continue to do so) on collecting fossil plants from King George Island.

During the austral summer of 2003-2004 further collections of Tertiary (Eocene) plant macrofossils were made by Uwe Grunewald (Jena, Germany) from four main localities on Fildes Peninsula namely Fossil Hill, Glacier region, Northern Plateau and Valley Rio Madera (Figure 1) which were subdivided into a total of 35 sublocalities (Appendix I). No geological or lithological information for the localities was supplied. Fossil Hill was originally dated as Miocene in age (Orlando 1964) but later corrected to Paleocene-middle Eocene (Romero 1978), then ?late Paleocene-early Eocene (Troncoso) and more recently Ar/Ar dating has shown the volcanic sequences to be Middle Eocene (Hunt 2000). The other localities on Fildes Peninsula are all considered Middle Eocene in age (Hunt 2000) with Valley Rio Madera and Northern Plateau¹ (Rocky Cove) flora and the contemporaneous Glacier flora (Collins Glacier) considered to be relatively younger than the Fossil Hill flora (Shen 1999).

The material collected was then sent to Utrecht for assessment. Samples included impressions and carbonised compressions of small diameter axes, leaves and fertile appendages of angiosperms, gymnosperms and ferns. Petrified (silicified) wood samples of angiosperms and gymnosperms were also present. Initial examinations undertaken for the Progress report included preliminary categorisation of the material based on the quality of preservation. Further analysis has now been undertaken using light microscopy.

2. Materials and Methods

In total c.200 slabs consisting of 100 samples, with compressed axes, 64 samples with leaves, 55 samples of petrified wood, 5 samples with leafy shoots, 3 samples with fertile appendages, 3 samples with propagules, were provided (Appendix II). Slabs with organs (leaf, axis, leafy shoot etc) were recorded once and not every leaf and axis counted.

¹Problems were encountered when trying to link the relevant Northern Plateau sublocalities (see Appendix I) with those collection sites of Hunt (2000). Although Hunt indicates equivalent sites on his maps (compare his Figures 2.1 and 2.2) from which he has collected botanical specimens (his Appendix I, Table 1.1) it appears that no name has been given to these sites located inland of Rocky Cove. Therefore it is assumed here that these sublocalities form the north-north westerly extreme of the Rocky Cove locality.

Leaf impression material was studied by light microscopy. Ordinary light microscopial examination of the leaf specimens revealed no cuticular remains except for one specimen (A7-01.09)(see Appendix I). Descriptive terminology is based on the Manual of Leaf Architecture (Leaf Architecture Working Group 1999). The leaf morphotypes were grouped in a hierarchical fashion based on characteristics of margin type and leaf venation wherever possible and preliminary assessment follows the classification of King George Island leaf material by Hunt (2001) as a reference.

Wood samples were studied with a hand lens and categorised according to their relative degree of preservation. Quality of preservation determined whether a specimen would be sectioned and in how many planes. Fourteen specimens were selected for sectioning in transverse- (TS), radial longitudinal- (RLS) and tangential longitudinal- (TLS) sections. Specimens that exhibited poorer quality preservation were selected for transverse sectioning initially and only if the transverse section revealed potentially good quality preservation were they further sectioned in the longitudinal plane. Some material was not sectioned due to their very poor quality of preservation as determined from studies with hand lens and binocular microscope. Sectioning followed standardised techniques employed for petrified fossil material (e.g. Haas and Rowe 1999). Identifications were made using published and unpublished literature of Poole and co-workers (e.g. Falcon-Lang and Cantrill 2000; Poole 2002; Poole and Barnes 2004; Poole and Cantrill 2001; Poole and Gottwald 2001; Poole and Francis 1999, 2000; Poole et al. 2003, 2001, 2000a,b,c).

Samples with carbonised remains of leaf fragments and/or axes, and organic debris have been noted but have not been subject to further analyses.

3. Results

After initial examination the samples were described and quantitatively recorded (Appendix II). From Figure 2 it is obvious that the majority of the material is comprised of small axes and fragments thereof, remains of leaves and petrified wood. Interestingly fertile appendages, propagules and leafy shoots are also present but in much smaller quantities. Since slabs with organs (leaf, axis, leafy shoot etc) rather than the individual organs themselves were recorded, this provides an under-representation of the abundance of leaves and axes present in the study. Attempts have been made to macerate coaly material from King George Island in the hope of finding preserved anatomy such as cuticles, which would aid identification of any leaf remains. However this has not been successful (Zhou and Li 1994). All samples were described wherever possible and the information summarised in Appendix II.

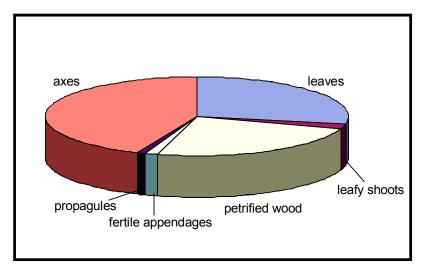


Figure 2: showing the relative proportions of the samples originating from King George Island.

Leaf fossils are preserved as impression or compressions (± mineralisation). Leaves are preserved as fragmentary remains. The floras comprise angiosperm, conifer, fern and possible bryophyte remains. Angiospermic taxonomic comparisons based on leaf floras require venation patterns, leaf morphotype and ideally cuticle remains. However, much of the material described here are fragments often with no venation patterns and neither clear outline of leaf morphology nor cuticles. Without cuticles, identification has to rely on physiognomic characters of leaf venation with many leaves exhibiting conservative morphologies that occur in a broad range of families. In short the botanical affinity of the leaves has been difficult to assess, a problem compounded by the lack of a well-described Tertiary database for floras from the Antarctic Peninsula region. Therefore the PhD thesis of Hunt (2000) has been used as a reference as this work includes a compilation of the largest and most diverse assemblage of Tertiary leaf morphotypes found from King George Island.

Wood identification relies on the petrifaction of cell lumen. Processes that disturb a faithful infill of the original plant material, and disrupt the petrified anatomy, can occur (i) prepetrifaction such as attack from fungi and animals (e.g. termites on land, boring bivales in the sea), post burial compression; and/or (ii) post petrifaction such as the growth of minerals. The material studied here showed evidence of both pre-petrifaction attack (Figure 3) and petrifaction disruption (Figure 4) rendering the material difficult to identify. Most of the petrified material originated from the Glacier and Northern Plateau sites.




Figure 3: Preservational problems frequently encountered in the petrified wood material sampled from King George Island - predepositional attack by organisms disrupt anatomical structures needed for identification.

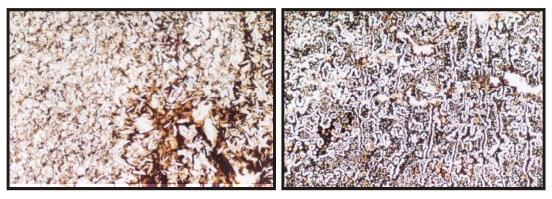


Figure 4: Preservational problems frequently encountered in the petrified wood material sampled from King George Island - mineral growth disrupts cells and fine anatomical structures required for identification.

4. Discussion

From Figure 2 and Appendix II it is obvious that there is an abundance of axes and leaves in the samples provided. The samples were derived from different sedimentological settings (information not provided), which seem to have affected the preservation of the material. Some of the samples have been subject to diagenesis, which is not surprising considering the postulated volcanic environment on King George Island during the early Tertiary (Poole et al. 2001).

4.1 Leaf material

4.1.1. Fossil Hill

Fossil Hill (on Fildes Peninsula) is one of the main palaeobotanical outcrops on King George Island and the stratigraphic units represent a development of lacustrine conditions following major volcanism-related debris flow deposition (Hunt 2000). Numerous plant fossils can be found at this locality mainly impressions characterised by thick, non-entire, pinnately veined leaves with semicraspedodromous venation of the *Monimiophyllum antarcticum* morphotype, palmately lobed leaves with actinodromous venation of the *Sterculia*-type and

entire margined leaves with actinodromous ventaion of the *Dicotylophyllum dusenii* morphotype (Birkenmajer and Zastawniak 1988, 1989). Conifers are represented by araucariaceous, podocarpaceous and cupressaceous morphotypes (Orlando 1964, Czajkowski and Rösler 1986, Troncoso 1984, Hunt 2000).

From the angiosperm leaf material collected during 2003-4 season there is evidence for three types of *Dicotylophyllum* sp.: (i) morphotype with an entire margined leaf similar in shape to the *Dicotylophyllum* type [illustrated by Birkenmajer and Zastawniak (1989) and (Morphotype 1.7 of Hunt (2000) and the *Pentaneurum dusenii* type illustrated by Li (1994)]. However the actinodromous venation, which characterises one of the *Dicotylophyllum* morphotypes, is only clear in A7-06.05 and relatively less distinguishable in A7-06.07; (ii) the second '*Dicotylophyllum*' morphotype (A7-02.01, A7-02.30 and by default A7-02.28) appears very similar to (i) but the venation is pinnate rather than actinodromous; (iii) Specimen A7-06.05 represents a third specimen of the *Dicotylophyllum* morphotype distinct in that it appears (?tri)lobed with a toothed margin and with three ?actinodromous primary veins. Superficial similarity lies with Morphotype 1.1 of Hunt (2000) but this type has a non-toothed margin. Trilobed lamina morphology with triple actinodromous triple branching primaries define these leaves as another species of *Dicotylophyllum* (Birkenmajer and Zastawniak 1989, Hunt 2000).

Possible nothofagaceous specimens are also represented: (i) A7-06.06 with strong subopposite venation, ?toothed margin and ?convex base with leaf trace (cf. Hunt 2000, Li and Shen 1990, Li 1994) [although it cannot be excluded that this specimen might be a leaflet of another morphotype (e.g. Morphotype 2.1 of Hunt 2000) although the size would indicate otherwise]; and (ii) A7-02-01 with greatest similarity to the *Nothofagus* morphotypes of Hunt (2000).

Other angiospermous leaves include a possible complete leaf(let) of the 'Sapindus' type (A7-21.03) with its lobed margin and pinnate venation and a fragment of leaf with possible paliactinodromous venation suggests similarity to the *Sterculiaphyllum* morphotype of Dutra and Batten (2000) but their material was found in Upper Cretaceous sequences of King George Island and the material here is thought to be Eocene. Therefore it is recommended that further investigation might include this specimen. *?Lauriphyllum nordenskjoeldii* (c.f. Morphotype 1.11 of Hunt; Dusén 1908) might be represented by the two juxtaposed specimens on A7-12-01. Morphotype cf. *Lomatia* (Proteaceae) characterised by the pinnatisect dissection of the lamina may be represented by one of the leaves on A7-02.26 and A7-02.27. Specimens on A7-02.29 and A7-01.04 may represent a further three morphotypes [c.f. Morphotypes 2.14 and 2.25, and 2.19 of Hunt (2000)].

Conifers are represented by morphotypes resembling podocarpaceous and cupressaceous conifers. The podocarpaceous morphotypes are characterised by elongate

8

leaves with a strong midrib (e.g. A7-01.06), the cupressoid conifer by a leafy shoot (A7-20.01) with oppositely paired scale leaves and phyllocladaceous fossils by flattened axes, or possibe phylloclades (e.g. A7-19.01).

Ferns are represented by gleicheniaceous (Hunt 2000) and possible dicksoniaceous types. Greatest similarity of the 'dicksoniaceous' ferns lies with those illustrated by Dutra and Batten (2000) yet no ferns of this type were recorded by Hunt (2000). Possible bryophytes, represented by a small leafy axis (A7-02.06), are also present. The leaf flora suggests a multistratal vegetation with bryophytes and ferns forming the lower strata with angiosperms and conifers making up the higher canopy. Although the material is scanty, evidence for podocarpaceous and nothofagaceous plants is of interest because the two genera are usually regarded as leading elements of the Late Cretaceous-early Tertiary floras of the Southern Hemisphere (Dettmann 1989, Truswell 1989, Zhou and Haomin 1994).

Evidence from marginal and non-marginal feeding traces indicate that trace-forming animal organisms (arthropods) also formed an important element of the ecology of the southern high latitudes.

4.1.2 Valley Rio Madera

Very little organic material has been found preserved in this location (R. Hunt pers. comm.). Fragmentary angiosperm leaves and rare seeds have been are recorded from previous expedition (Hunt 2000; Appendix I). Therefore it is of great interest that from the total material sampled from Fildes Peninsula during the 2003/4 field season the best preserved leaf fossils, A7-09.01, its probable counterpart A7-09.07, and A7-09.06, were found in this locality (Figure 5). Because of the excellent preservation, assessment has been somewhat easier for these fossils: A7-09.01 and A7-09.07 with their distinctive margin and apex are probably a leaflet of the pinnately compound '*Sapindus*' (sapindaceous) leaf.

A7-09.06 is distinct by its well-preserved acuminate apex and serrate margin. Unfortunately only the apical part of the leaf has been preserved and identification based on all characters not possible. However greatest similarity lies with the *Dicotyphyllum*, (possibly proteaceous) and *Rhoophyllum* (anacardiaceous) (Li 1994).

Other leaf material consists of conifers, such as possible phylloclades (A7-09.08) of *Phyllocladus*, and ferns.

4.1.3 Glacier

No leaf material was found at this locality during the 2003/4 field season. This is somewhat surprising as Hunt records in-situ fragmentary leaf fossils (Appendix I).




Figure 5: Specimens A7-09.06 (left) and A7-09.07 (right) with a 10 euro cent coin for scale to further illustrate the excellent preservation of leaf material found to the west of Valley Rio Madera

4.1.4 Northern Plateau

Relatively little material was found at this locality with the majority being coalified axes and a few leaves including a possible leafy coniferous shoot and an leafy axis of a ?bryophyte. Although Hunt (2000) records fragmentary leaf material from this area no further mention is made of it in his thesis suggesting that the material was of poor quality.

4.2 Wood material

Sceptics have suggested that a wood flora does not accurately represent the parent vegetation. However, Poole, Silman and van Bergen (unpublished data in Poole and van Bergen in press) showed a statistically highly significant representation of the local vegetation when wood samples were identified to family or genus level indicating that although not necessarily complete wood floras certainly complement and supplement data derived from other organ floras such that fossil wood alone goes a long way to providing a good representation of the vegetation from which it was derived. In light of this the above discussion exemplifies how important it is to sample all (macro)fossils from all localities to obtain a complete understanding of the palaeoenvironment.

4.2.1 Fossil Hill

This site yielded one piece of very poorly preserved petrified wood (A7-18-01) and abundant carbonised/coalified compressions of once woody axes (Appendix I). The petrified wood showed no indication of being well enough preserved to be taxonomically identified and was therefore not sectioned. Compression material had no anatomy preserved thus preventing any taxonomic identification. One impression showed similarity to the axis of the sphenopsid *Equisetum*, a taxon known to have been growing in Antarctica at this time. However there were no nodes or laterals which would have confirmed identification. Two other compression/impression fossils were reminiscent of a conifer and a bryophyte axes but these remain to be confirmed. Interestingly, one piece of coalified material (not sectioned) showed the distinctive anatomy in transverse section associated with the nothofageous morphotype, *Nothofagoxylon corrugatus* (Poole et al. 2001, Poole 2002). No wood material has previously been recorded from this locality (Hunt 2000; Appendix I).

4.2.2 Valley Rio Madera

Woody material collected from this locality was disappointing in that it was predominantly carbonised axes which could not be identified due to the lack of anatomy and external morphology. However, previous thorough collections of plant material from this locality made by Hunt (2000) did not record the presence of wood material.

4.2.3 Glacier

The collections of Hunt (2000) record fragments of silicified wood, abundant large fragments of well-preserved wood and partially silicifed wood from this locality (Appendix I). Therefore it is not surprising that the majority of the petrified wood material collected during the 2003/4 field season from Glacier Rim included some of the largest and better preserved specimens. One piece had anatomy preserved enabling a tentative identification to the morphotaxon *Podocarpoxylon* (Figure 6).

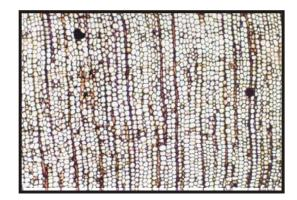


Figure 6: Specimen A7-28.02, TS of *Podocarpoxylon* wood illustrating the potentially well preserved anatomy in petrified conifer wood material found at Glacier Rim.

Alongside the petrified material compression of small axes were also sampled. This latter material had no anatomy or external morphology preserved and thus prevented taxonomic identification. The petrified material was sectioned and shown to include both angiosperms and conifer. However the preservation of this material was such that no further

taxonomic identification was possible. There were also two pieces of possible petrified bark. Very little work has been undertaken on modern bark anatomy (relative to anatomical studies of wood) yet bark material is occasionally found preserved in fossil floras. This highlights a potentially new and informative area of study providing further information on the habit of plants, such as fire tolerance. Since silicified wood and possible bark material has been found preserved at this location both during this field season and the one undertaken in 1999 by Hunt it would be desirable to undertake more intensive selective collections from this locality.

The majority of the other specimens comprise coalified fragments of axes with no anatomical preservation. However one specimen (A7-16.03, A7-17.06) has a distorted appearance with similarity to the tundra plants such as the habit exhibited by the magellanic *Nothofagus* and the Arctic willow (*Salix*). Another specimen (A7-27.07) exhibits possible bore holes.

4.2.4 Northern Plateau

'Woody' material from this locality consisted of silicified fragments but when sectioned no anatomy could be determined in many of the specimens and thus the material could not be identified. It is likely that these 'woody' pieces have an inorganic origin. Several pieces were of interest and could be identified to angiosperm and conifer. The longitudinal sections, needed to enable finer systematic identification, were preserved such that for many specimens no further taxonomic assessment could be made.

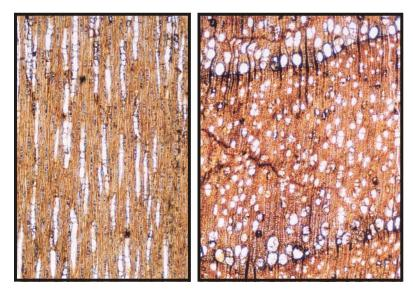


Figure 7: Specimen A7-32.01, *Eucryphiaceoxylon eucryphioides*, illustrating the potentially well preserved anatomy in petrified wood material found at Glacier.

One piece of angiosperm wood with good anatomical preservation enabling identification to *Eucryphiaceoxylon eucryphioides* (Figure 7) was collected - this taxa has been described from King George Island by Poole et al. (2001). Hunt (2000) also records silicified wood from this area of Fildes Peninsula but does not comment on the quality of preservation.

4.3 Fertile Material

Publications concerning the reproductive material from King George Island are relatively limited although fertile material is not uncommon (cf. Hunt 2000). The collection undertaken in 2003-4 included a number of possible reproductive/fertile material. Valley Rio Madera yielded possible propagules (A7-09.08) and a ?fertile organ with terminal papillae (A7-08.03). At Fossil Hill possible fertile organ reminiscent of Fertile Organ sp. 2 of Hunt (2000) was found exhibiting similarities with the cupules of the Fagaceae and Nothofagaceae (Hunt 2000).

5. Conclusions

The most abundant collections were made from Fossil Hill (Appendix I) with nearly 90 specimens from 16 sublocalities sent for examination. This is not surprising considering that Fossil Hill is probably one of the most fossiliferous localities on King George Island. The material is composed of propagules, leaves, leafy shoots, coalified axes and silicified wood with taxa affiliated to conifers, dicotyledonous angiosperms, ferns, possible *Equisetum*, and bryophytes. Representatives of these taxa have already been recorded by previous workers in this area but this study provides further evidence for the fossiliferous nature of this locality. The potential of finding well preserved plant material from this locality is very high. This locality should be considered to be of high scientific interest.

Valley Rio Madera, not known for its organically preserved material, yielded the best preserved leaf material with anacardiaceous/proteaceous and sapindaceous affinities. Other coniferous and fern leaf material along with some propagules were also recorded. Wood was absent. The findings of this 2003/4 field season highlights the importance of continued collecting at localities where previous expeditions have not found interesting material. The potential of finding well-preserved plant material at this locality is relatively high and this site should be considered to be of (moderate to) high scientific value.

No leaf material was found at Glacier but podocarpaceous wood and bark, from unknown taxa, were found. This is an important locality for fossil wood material with the potential of finding well-preserved material is very high. Glacier should be considered to be of high scientific interest. At Northern Plateau there is a relatively high potential of finding good quality angiosperm and conifer wood material amongst the poorly preserved material. One eucryphiaceous piece of angiosperm has been recorded. Leaf material was limited and only leafy shoots of coniferous and ?bryophte origins were recorded. This locality should be considered to be of moderate (to high) scientific interest.

The addition of more material, particularly both from previously relatively unexplored and well-studied localities, testifies to the palaeobotanical richness of Fildes Peninsula on King George Island area and its importance to understanding past biodivesity and ecosystem dynamics of Antarctica. Hunt (2000), in conclusion to his intensive study of the fossils from King George Island, also concluded that the there is a great potential for further palaeobotanical research on King George Island both at existing sites, especially in light of the retreat of ice-margins revealing new fossiliferous material, and under studied sites. Along with the much needed geochronological and stratigraphic studies, to detemine the precise age and relationships of the various Tertiary palaeofloras, any future rigorous, yet selective, studies of the macro (and micro) fossils on King George Island will greatly enhance our understanding of an environment with no modern analogue today.

6. References

- Birkenmajer K., Francalanci L., Peccerillo A. 1991. Petrological and geochemical constraints on the genesis of Mesozoic-Cenozoic magmatism of King George Island, South Shetland Islands (West Antarctica). Antarctic Science 3, 293-308.
- Birkenmajer K., Zastawniak E. 1988. Late Cretaceous-Early Neogene vegetation history of the Antarctic Peninsula Sector. Gondwana break-up and Tertiary glaciations: *Bulletin of the Polish Academy of Sciences, Earth Sciences* 37, 63-88.
- Birkenmajer K., Zastawniak E. 1989. Late Cretaceous-Early Tertiary floras of King George Island, West Antarctica: their stratigraphic distribution and palaeoclimatic significance. *In Crame*, J. A., (ed.) *Origins and evolution of the Antarctic biota*. Geological Society Special Publications No 47: London, Geological Society, 17-26.
- Czajkowski S., Rösler O. 1986. Plantas fosseis da Peninsula Fildes; Ilha Rei Jorge (Shetlands do Sul); Morfografia das impressoes foliares. *Anais Academia Brasileira de Ciencias Supplemento* 58, 99-110.
- Dettmann M.E. 1989. Antarctica: Cretaceous cradle of austral emperate rainforests? *In* Crame J.A. (ed.) *Origins and evolution of the Antarctic biota*. Geological Society Special Publications No. 47. pp. 89-107.
- Dusén P. 1908. Über die Tertiäre Flora der Magellansländer. Wissenschaftliche Ergebnisse der Schwedischen Expedition nach den Magellansländern 1895-1897, 1, 87-107 241-248.
- Dutra T., Batten D. 2000. Upper Cretaceous floras of King George Island, West Antarctica and their palaeoenvironmental and phytogeographic implications. *Cretaceous Research*. 21, 181-209.
- Falcon-Lang, H.J., Cantrill, D.J. 2000. Cretaceous (Late Albian) Coniferales of Alexander Island, Antarctica. 1: Wood taxonomy: a quantitative approach. *Review of Palaeobotany and Palynology* 111, 1-17.
- Haas H., Rowe, N.P. 1999. Thin sections and wafering. In: T.P. Jones and N.P. Rowe (eds.), *Fossil Plants and Spores: modern techniques.* Geological Society, London, pp. 76-81.
- Hunt R.H. 2001. Biodiversity and palaeoecology of Tertiary fossil floras in Antarctica [Ph.D. thesis]: University of Leeds, 400 p.
- Hunt R.J., Poole I. 2003. Revising Paleogene West Antarctic climate and vegetation history in light of new data from King George Island. *In* S.L. Wing, P.D. Gingerich, B. Schmitz and E. Thomas (eds). *Causes and Consequences of Globally Warm Climates in the Early Paleogene*. Geological Society of America Special Paper 369, 395-412.

- Lawver L.A., Gahagan L.M., Coffin M.F. 1992. The development of paleoseaways around Antarctica: *Antarctic Research Series* 56, 7-30.
- Leaf Architecture Working Group. 1999. *Manual of leaf architecture morphological description and categorization of dicotyledonous and net-veined monocotyledonous angiosperms*: Washington D.C, Smithsonian Institution, 67p.
- Li H. 1994. Early Tertiary Fossil Hill flora from Fildes Peninsula of King George Island, Antarctica. In Y. Shen (ed.) Antarctica State Antarctic Committee Monograph 3 Stratigraphy and Palaeontology of Fildes Peninsula, King George Island, pp 173-189.
- Li H. Shen Y. 1990. A preliminary study of Fossil Hill flora from Fildes Peninsula of King George Island, Antarctica. *Acta Palaeontological Sinica* 29, 147-153.
- McCarron J.J., Larter R.D. 1998. Late Cretaceous to early Tertiary subduction history of the Antarctic Peninsula: *Journal of the Geological Society, London* 155, 255-268.
- Poole I. 2002. Systematics of Cretaceous and Tertiary *Nothofagoxylon*: Implications for Southern Hemisphere biogeography and evolution of the Nothofagaceae. *Australian Systematic Botany* 15, 247-276.
- Poole I., Barnes R. 2004. Wood anatomy of *Eucryphia jinksii* and *Eucryphia wilkei* (Eucryphiaceae): two narrow endemics from Queensland, Australia. *Australian Journal of Botany* 52, 739-745.
- Poole I., van Bergen P.F. in press. Physiognomic and chemical characters in wood as palaeoclimate proxies. *International Journal of Plant Ecology*
- Poole I., Cantrill D.J. 2001. Fossil woods from Williams Point Beds, Livingston Island, Antarctica: a Late Cretaceous southern high latitude flora. *Palaeontology* 44, 1081-1112.
- Poole I, Francis J.E. 1999. The first record of fossil atherospermataceous wood from the upper Cretaceous of Antarctica. *Review of Palaeobotany and Palynology* 107, 97-107.
- Poole I., Francis J.E. 2000. The first record of fossil wood of Winteraceae from the Upper Cretaceous of Antarctica. *Annals of Botany* 85, 307-315.
- Poole I., Gottwald H. 2001. Monimiaceae *sensu lato*, an element of Gondwanan polar forests: Evidence from the Late Cretaceous-early Tertiary wood flora of Antarctica. *Australian Systematic Botany* 14, 207-230.
- Poole I., Cantrill D.J., Hayes P., Francis J.E. 2000a. The fossil record of Cunoniaceae: new evidence from Late Cretaceous wood of Antarctica. *Review of Palaeobotany and Palynology* 111, 127-144.
- Poole I., Gottwald H., Francis J.E. 2000b. Illiciaceae, an element of Gondwanan polar forests? Late Cretaceous and Early Tertiary woods of Antarctica. *Annals of Botany* 86, 421-432.
- Poole I., Hunt R.J., Cantrill D.J. 2001. A fossil wood flora from King George Island: ecological implications for an Antarctic Eocene vegetation. *Annals of Botany* 88, 33-54.
- Poole I., Mennega A.M.W., Cantrill D.J. 2003. Valdivian ecosystems in the late Cretaceous and early Tertiary of Antarctica as evidenced from fossil wood. *Review of Palaeobotany and Palynology*124, 9-27
- Poole I., Richter H., Francis J.E. 2000c. Gondwanan origins for Sassafras (Lauraceae)? evidence from Late Cretaceous fossil wood of Antarctica. International Association of Wood Anatomists Journal 21, 463-475.
- Romero E.J. 1978. Paleoecológia y paleofitografia de las tafofloras del Cenafitico de Argentina y àreas vecinas. *Ameghiniana* 15, 209-227.
- Troncoso A. 1986. Nuevas organo-especies en la tafoflora Terciaria inferior de peninsula Fildes, isla Rey Jorge, *Antartica. Serie Cîentifica Instituto Àntartico Chileno* 34, 23-46
- Truswell E.M. 1989. Cretaceous and Tertiary egetation of Antarctica: a palynological perspective. *In* Taylor TN and Taylor EL (eds) *Antarctic Paleobiology*. Springer-Verlag, New York, pp. 71-88.
- Zhou Z., Li H. 1990. Early Tertiary gymnosperms from Fildes Peninsula, King George Island. In Y. Shen (ed.) Antarctica State Antarctic Committee Monograph 3 Stratigraphy and Palaeontology of Fildes Peninsula, King George Island, pp 191-221.
- Zhou Z., Li H. 1994a. Some Late Cretaceous plants from King George Island. *In* Y. Shen (ed.) *Antarctica State Antarctic Committee Monograph 3 Stratigraphy and Palaeontology of Fildes Peninsula, King George Island*, pp 85-96.
- Zhou Z., Li H. 1994b. Early Tertiary ferns from Fildes Peninsula, King George Island, Antarctica. In Y. Shen (ed.) Antarctica State Antarctic Committee Monograph 3 Stratigraphy and Palaeontology of Fildes Peninsula, King George Island, pp 133-171.

Locality 2003/4 season	sublocalities	material	Equivalent locality 1999 BAS season*	sublocalities	material
. Fossil Hill	A7-01; A7-02; A7-03; A7-04;	rare ?fertile organs,	Fossil Hill	P.3030	occasional leaf material
	A7-05; A7-06; A7-10; A7-12;	abundant carbonised axes,		P.3032	abundant carbonised leaves
	A7-18; A7-19; A7-20; A7-21;	compressions and impressions of		P.3034	scattered leaf impressions
	A7-37	fragmentary leaves		P.3036	rare leaf material
. Valley Rio Madera	Valley Rio Madera: A7-08; A7-22	fragments of leaves and axes	Rocky Cove	P.3029	fragmentary angiosperm leaves and rare seeds
		for all and a for the formula data		P.3035	rare leaf material
	west of Valley Rio Madera:	few, well preserved leaf material,			
	A7-09; A7-24	impressions and compressions			
		of leaf material, coalified/carbonised			
		axes	_		
. Glacier	Glacier Rim: A7-13, A7-38, A7-39, A-40;	silicified wood, rare coalified axes,	Collins Glacier	P.3019	fragments of silicified wood
	A7-26, A7-27, A7-28, A7-29	no leaves		P.3023	abundant large fragments of well preserved wood
				P.3025	in-situ fragmentary leaf fossils, and partially silicified wood
	Glacier: A7-16, A7-17	coalified axes, very rare ?scales		P.3020	poorly preserved fossil wood and stems
. Northern Plateau	Northern Plateau: A7-14, A7-15; A7-30,	coalified axes, silicified wood,	Rocky Cove	P.3018	silicified wood
	A7-31, A7-32, A7-33; A7-34, A7-35	leaves and leaf fragments		P.3026	fragmentary wood and leaf material
				P.3033	rare silicified wood
	Laguna Nevada, north of Northern	silicified material resembling wood			
	Plateau: A7-25	externally			

8. Appendix II: Summary of the King George Island specimens collected during the 2003/4 field season

Specimen number	locality	fossilisation	fossil type	notes	systematic Identity * <u>M</u> orphotype numbers of Hunt 2001
A7-01.01	Fossil Hill	impressions	?organic	inorganic, but possibly had an organic origin (e.g. leaf, twig lying perpendicular to the direction of flow) but no organic preservation prevents further determination	
A7-01.03	Fossil Hill	impressions (negative)	propagules	possible propagules comprising infill with cast of external morphology preserved. Other propagules probably occupied the depressions seen on the surface	e cf. *Isolated seed sp. 6 & 7
A7-01.04	Fossil Hill	impression	?leaf	leaf fragment of notophyllous leaf (or small microphyll), leaf margin serrate, midrib present	angiosperm; cf. *M2.19
A7-01.04	Fossil Hill	cast with	propagule	3-d casts of the internal structure of two propagules with possible remains of original outer organic material in the	?angiosperm
711 01.00		impression	propuguie	impression (depression) on the rock surface; groove present on one and ridge present on the second possibly indicating attachment of two nutlets	
A7-01.06	Fossil Hill	impression (cast)	?organic		
A7-01.09	Fossil Hill	compression	leaf	and mineralisation of ?leaf with longitudinal ridge (?midrib) and evidence for epidermal anatomy present	conifer; cf. *?Podocarpus sp. 1 *?Podocarpus sp. 2
A7-01.10	Fossil Hill	impression	axis	possible axis, no organic remains, 25mm diameter and 130mm length, no anatomical preservation	
A7-01.10	Fossil Hill	cast with	axis	cast of axis 35mm in length by 7mm in width, no anatomical peservation	
A7-01.11	1 03511 1111	impression	axis	icasi of axis Sonin in rengul by mini in widu, no anatonical peservation	
A7-01.12	Fossil Hill	impression	axis	axis with longitudinal striations. 30mm diameter by >110mm length, no anatomical preserved	
A7-01.12 A7-01.14	Fossil Hill		leaf		
A7-01.14 A7-01.15		impression		leaf with serrate margin, no venation, >40mm in length by >7mm width	?angiosperm
AI-UI.15	Fossil Hill	impression	propagule	(depressions, unknown) possible propagule with groove visible	
47.00.01	Esseil Lill	immenelenc	leevee	Above loof from manufa	
A7-02.01	Fossil Hill	impressions	leaves	three leaf fragments:	****
				i. microphyll with clear midrib and alternate venation	angiosperm; *M2.48 Nothofagus sp.
				ii. linear microphyll with entire margin ?alternate venation and possible insect damage (trace feeder)	angiosperm; cf. *M1.7
				iii. microphyll with no margin preserved but clear brochidodromous venation	angiosperm
A7-02.03	Fossil Hill	impressions	leaves, axes	leaf fragments including:	
				i. ?notophyll with strong primary and secondary venetion, no margin or apex, possible present of gall and insect damage	angiosperm
				ii. ?shoot	conifer
A7-02.04	Fossil Hill	impressions	leaves	?palmately lobed notophyll with prominent primary veins and ?alternate secondary venetion	angiosperm; cf. *M1.1
A7-02.05	Fossil Hill	impressions	leaves	entire margined microphyll, secondary veins not clear	angiosperm; cf.*M1.11 ?Lauriphyllum nordenskjoeldii
A7-02.06	Fossil Hill	impressions	leaves, axes	?leaves and axes; comprising:	
				i. small leafy axis of 3mm in length	?bryophyte
				ii. possible axis with leaf(let)s	
A7-02.07	Fossil Hill	compressions	axes	carbonised axes up to 15mm diameter and 40mm in length; no anatomy preserved	
A7-02.08	Fossil Hill	compression	axes	coalified fragments of axes	
A7-02.09	Fossil Hill	impressions	leaves	lamina at least 25mm in length, bipinnate, primary rachis of unknown width and pinnae arrangement unknown, pinnules	fern; some similarity to *Fern sp. 7 and Gleicheniaceae c
		inproceience	100100	opposite to subopposite, overlapping, convex basally and flattened apically	Cantrill (1998, 2000)
A7-02.10	Fossil Hill	impressions	leaves	fragment of nannophyllous leaves with entire margin, strong midrib	Sanam (1999), 2000/
/// 02.10	1 000111111	Impressions	104700	i. one with and ?cordate base, venation apparent to upper edge of fragment ?pinnate	angiosperm;
				ii. leafy shoot <2mm diameter by 10mm length, with ?paired scale leaves	conifer; ?Cupressaceae
A7-02.11	Fossil Hill	compression	axis	coalified axis >55mm diameter by indeterminable length	
A7-02.11	Fossil Hill	compressions	axes	fragment of probable axis/axes with longitudinal striations, no anatomical preservation	
A7-02.12 A7-02.13	Fossil Hill	impressions	leaf	fragment of minutely serrated microphyll with strong midrib and alternate secondary venation, cordate (or lobate)	angiosperm
A7-02.13 A7-02.14	Fossil Hill	impressions	twig	branched axis	?conifer
			?axis ?leaf	coalified organ with longitudinal striations, probable axis	
A7-02.15	Fossil Hill	compression			?Equisetum but no node to clarify
A7-02.16-23		compressions	axes, leaf	8 pieces, see below	of Dada service on Zhao 0 Li 4004-
A7-02.16	Fossil Hill	impressions	leaf	>15mm length by 2mm width, with prominent midrib, entire margin, linear with ?acuminate tip	cf. Podocarpus sp. Zhou & Li 1994a
A7-02.17	Fossil Hill	compression	axis	coalified axis fragment 15mm width by 60mm length	?bryophyte
	Fossil Hill	compression	?fertile organ	8mm in length by 2mm in width with rounded base and ?elongate valves	similar to Fertile Organ sp. 2 of Hunt 2001
A7-02.18		compressions	axes	coalified axis/es fragments, no anatomical detail	
A7-02.18 A7-02.19	Fossil Hill		axis	?coalified curved axis >15mm width by >45mm length; no anatomical preservation	
A7-02.18 A7-02.19 A7-02.20	Fossil Hill	compression			
A7-02.18 A7-02.19 A7-02.20 A7-02.21	Fossil Hill Fossil Hill	impression	axis	axis with obvious linear striations, 45mm length by 10mm width, possible node present with lateral appendage	?Equisetum
A7-02.18 A7-02.19 A7-02.20 A7-02.21 A7-02.22	Fossil Hill Fossil Hill Fossil Hill		axis axis	small fragment of axis; no anatomical detail	
A7-02.18 A7-02.19 A7-02.20 A7-02.21 A7-02.22 A7-02.23	Fossil Hill Fossil Hill Fossil Hill Fossil Hill	impression	axis		1
A7-02.18 A7-02.19 A7-02.20 A7-02.21 A7-02.22	Fossil Hill Fossil Hill Fossil Hill	impression compression	axis axis	small fragment of axis; no anatomical detail	
A7-02.18 A7-02.19 A7-02.20 A7-02.21 A7-02.22 A7-02.23	Fossil Hill Fossil Hill Fossil Hill Fossil Hill	impression compression compression	axis axis leaf	small fragment of axis; no anatomical detail microphyll with prominent primary vein, alternately arranged secondary veins, margin toothed	

A7-02.27 Fossil Hill impressions leaves fragments of three leaf types: i. incrophyli with atong pinnalisesct dissection of the lamina, ?serate margin i. incrophyli with atong pinnalisesct dissection of the lamina, ?serate margin A7-02.28 Fossil Hill impressions leaf [counterpart of A7-02.30] A7-02.29 Fossil Hill impressions leaf [counterpart of A7-02.30] A7-02.29 Fossil Hill impressions leaf [counterpart of A7-02.30] Impressions leaf [counterpart of A7-02.30] minothyli with create margin, minothyni with and scurrent base A7-02.30 Fossil Hill impressions leaf [counterpart of A7-02.30] minothyli with create margin, minothyni with create margin, minothyni with create margin, minothyni and score venation A7-02.31 Fossil Hill impressions leaf [counterpart of A7-02.30] minothyli with create margin, minothyni with create margin and some venation A7-02.32 Fossil Hill impressions leaf leaf fragments with denate margin and some venation A7-03.31 Fossil Hill impression leaf leaf leaf fragment with prominent midrib A7-04.01 Fossil Hill impression	angiosperm conifer; cf. * <i>Podocarpus</i> sp. 1 angiosperm angiosperm; cf. *M2.4 <i>Lomatia</i> sp. angiosperm; *M1.7 conifer cf. *? <i>Podocarpus</i> sp.1 & *? <i>Podocarpus</i> sp.2 angiosperm cf. *M2.25 angiosperm cf. *M2.14 angiosperm angiosperm angiosperm conifer; cf. * <i>Podocarpus</i> sp. 1
I. Inear microphyll with entire margined and prominent midtb iimicrophyll with storag pinnatised dissection of the lamina, "serate margin A7-02.28 Fossil Hill impressions leaf counterpart of A7-02 30 microphyll with entire margin, distinct midrb and decurrent base A7-02.29 Fossil Hill impressions leaf fagments including imicrophyll with entire margin, distinct midrb and decurrent base A7-02.29 Fossil Hill impressions leaf stap midrb and secondary veins preserved iimicrophyll with renate margin, midrb and secondary veins preserved iii.microphyll with venation, no margin A7-02.30 Fossil Hill impressions leaf leaf fragments including: iimicrophyll with renate margin and some venation iii.microphyll with entire margin distinct midrb and decurrent base A7-02.31 Fossil Hill impressions leaf leaf fragments including: iimarcophyll with renate margin name fragments including: iii.microphyll with clear margin and some venation A7-02.32 Fossil Hill impressions leaf inser microphyll with clear margin A7-02.33 Fossil Hill impression ?axis ?axis A7-03.01 Fossil Hill <t< td=""><td>argin angiosperm angiosperm; cf. *M2.4 <i>Lomatia</i> sp. angiosperm; *M1.7 conifer cf. *?<i>Podocarpus</i> sp.1 & *?<i>Podocarpus</i> sp.2 angiosperm cf. *M2.25 angiosperm cf. *M2.14 angiosperm angiosperm; *M1.7 angiosperm conifer; cf. *<i>Podocarpus</i> sp. 1</td></t<>	argin angiosperm angiosperm; cf. *M2.4 <i>Lomatia</i> sp. angiosperm; *M1.7 conifer cf. *? <i>Podocarpus</i> sp.1 & *? <i>Podocarpus</i> sp.2 angiosperm cf. *M2.25 angiosperm cf. *M2.14 angiosperm angiosperm; *M1.7 angiosperm conifer; cf. * <i>Podocarpus</i> sp. 1
ii. microphyll with at least 3 ?primary veins branching from common point, secondary venAtion, no mi iii. microphyll with at least 3 ?primary veins branching from common point, secondary venAtion, no mi iii. microphyll with at least 3 ?primary veins branching from common point, secondary veins branching and decurrent base A7-02.29 Fossil Hill impressions leaves teaf fragments including: I. linear nanophyll with crime margined, midth, high length.width ratio II. microphyll with create margin, midth bad secondary veins preserved II. linear nanophyll with creation and ?dentate margin A7-02.30 Fossil Hill impressions leaf [counterpart of A7-02.2] microphyll with venation, and argin A7-02.31 Fossil Hill impressions leaf [counterpart of A7-02.2] microphyll with venation and ?dentate margin A7-02.32 Fossil Hill impressions leaf [counterpart of A7-02.2] microphyll with entire margin. A7-02.32 Fossil Hill impressions leaf [linear microphyll with entire margin and some venation II. ?basal portion of microphyll with entire margin II. ?basal portion of microphyll with dear midth and some secondary and higher order veins, ?lobed A7-02.32 Fossil Hill impressions leaf [linear microphyll with entire margin A7-03.01 Fossil Hill impression ?axis A7-04.01 Fossil Hill impression ?axis A7-04.03 Fossil Hill impression ?axis A7-04.03 Fossil Hill impression ?axis A7-04.04 Fossil Hill impression ?axis A7-04.05 Fossil Hill impression ?axis A7-05.01 Fossil Hill impression ?axis A7-05.01 Fossil Hill impression ?axis A7-05.01 Fossil Hill impression ?axis A7-05.01 Fossil Hill impression axis cathonised arge woody axis >r2mm diameter and >285mm length A7-05.03 Fossil Hill impression axis cathonised compression over a for axis, ?5mm length and 3mm diameter A7-05.04 Fossil Hill impression axis cathonised compression over a for axis, ?5mm diameter and >285mm length A7-05.05 Fossil Hill impression axis cathonised compression axis cathonised secondary axis -72mm diameter and >285mm length, no anatomy preserved A7-0	argin angiosperm angiosperm; cf. *M2.4 <i>Lomatia</i> sp. angiosperm; *M1.7 conifer cf. *? <i>Podocarpus</i> sp.1 & *? <i>Podocarpus</i> sp.2 angiosperm cf. *M2.25 angiosperm cf. *M2.14 angiosperm angiosperm; *M1.7 angiosperm conifer; cf. * <i>Podocarpus</i> sp. 1
III. microphyll with strong pinnatisect dissection of the lamina, ?serrate margin A7-02.28 Fossil Hill impressions leaf Counterpart of A7-02.29 Fossil Hill impressions leaf A7-02.29 Fossil Hill impressions leaves leaf fragments including: I. linear nannophyll with centere margin, dinting and secondary veins preserved iii. part of larger microphyll with venation and 7dentate margin A7-02.30 Fossil Hill impressions leaf leagren microphyll with venation and 7dentate margin A7-02.31 Fossil Hill impressions leaf leaf fragments including: li. narnophyll with centure margin, distinct midnb and decurrent base A7-02.32 Fossil Hill impressions leaf leaf fragments including: I. nannophyllmicrophyll with centure margin, distinct midnb and decurrent base li. nannophyllmicrophyll with centure margin, distinct midnb and decurrent base A7-02.32 Fossil Hill impressions leaf Incar microphyll with centure margin, distinct midnb and decurrent base leaf fragment with prominent microphyll with centure margin, distinct midnb and decurrent base A7-02.33 Fossil Hill impressions leaf A7-02.34 Fossil Hill i	angiosperm; cf. *M2.4 <i>Lomatia</i> sp. angiosperm; *M1.7 conifer cf. *? <i>Podocarpus</i> sp.1 & *? <i>Podocarpus</i> sp.2 angiosperm cf. *M2.25 angiosperm angiosperm angiosperm angiosperm conifer; cf. * <i>Podocarpus</i> sp. 1
A7-02.28 Fossil Hill impressions leaf [counterpart of A7-02.30] microphyll with entire margin, distinct midrib and decurrent base A7-02.29 Fossil Hill impressions leaves leaf fragments including:	angiosperm; *M1.7 conifer cf. *? <i>Podocarpus</i> sp.1 & *? <i>Podocarpus</i> sp.2 angiosperm cf. *M2.25 angiosperm cf. *M2.14 angiosperm angiosperm; *M1.7 angiosperm angiosperm conifer; cf. * <i>Podocarpus</i> sp. 1
A7-02.29 Fossil Hill impressions leaves leaf fragments including: i. linear nannophyll with centate margin, midrib and secondary veins preserved ii. part of larger microphyll with venation and ?dentate margin A7-02.20 Fossil Hill impressions leaf [counterpart of A7-02.28] microphyll with venation and ?dentate margin A7-02.31 Fossil Hill impressions leaf [counterpart of A7-02.28] microphyll with dentate margin A7-02.32 Fossil Hill impressions leaf [counterpart of A7-02.28] microphyll with dentate margin A7-02.31 Fossil Hill impressions leaf linear microphyll with dentate margin microphyll with dentate margin A7-02.32 Fossil Hill impressions leaf fragments including: . A7-02.33 Fossil Hill impression ?axis ?axis ?axis A7-03.01 Fossil Hill impression ?axis axis cast of ?axis, >5mm length and 3mm diameter A7-04.02 Fossil Hill cast axis cast of ?axis, >5mm length and 3mm diameter A7-04.03 Fossil Hill impression axis cast of ?axis, >5mm length and	conifer cf. *? <i>Podocarpus</i> sp.1 & *? <i>Podocarpus</i> sp.2 angiosperm cf. *M2.25 angiosperm angiosperm angiosperm; *M1.7 angiosperm angiosperm conifer; cf. * <i>Podocarpus</i> sp. 1
i. linear nanophyll with entire margined, midrib, high length.width ratio ii. microphyll with venation margin A7-02.30 Fossil Hill impressions leaf Counterpart of A7-02.21 fossil Hill impressions leaf Icad farger microphyll with venation and ?dentate margin A7-02.31 Fossil Hill impressions leaf Icad farger microphyll with venation and ?dentate margin A7-02.32 Fossil Hill impressions leaf Impressions leaf Impressions leaf Impressions leaf Impressions leaf Impressions leaf Impression ?axis A7-02.31 Fossil Hill Impression ?axis A7-03.01 Fossil Hill Impression ?axis A7-04.01 Fossil Hill Impressions ?axis A7-04.02 Fossil Hill Impression ?axis A7-04.03 Fossil Hill Impression ?axis Carbonised Compress	angiosperm cf. *M2.25 angiosperm cf. *M2.14 angiosperm angiosperm; *M1.7 angiosperm angiosperm conifer; cf. * <i>Podocarpus</i> sp. 1
ii. microphyll with create margin, midrib and secondary veins preserved iii. part of larger microphyll with venation, no margin iv. part of larger microphyll with venation, no margin A7-02.31 A7-02.30 Fossil Hill impressions leaf Icountepart of A7-02.28] microphyll with entire margin, distinct midrib and decurrent base in annophyll with dentate margin and some venation i. annophyll with dentate margin and some venation ii. 2basal portion of microphyll with dentate margin A7-02.32 Fossil Hill impressions leaf A7-02.33 Fossil Hill impressions leaf A7-03.01 Fossil Hill impression ?axis A7-03.02 Fossil Hill impression ?axis A7-04.03 Fossil Hill impression ?axis A7-04.04 Fossil Hill impression ?axis A7-04.05 Fossil Hill cast axis cast of ?axis, >5mm length and 3mm diameter A7-04.01 Fossil Hill impression ?axis axis 12mm diameter by 110mm length with possible more or less spherical branch scar c. 7mm diameter A7-05.01 Fossil Hill impression axis ccathonised large woody axis >72mm diameter and >265mm length A7-05.04 Fossil Hill impression axis	angiosperm cf. *M2.25 angiosperm cf. *M2.14 angiosperm angiosperm; *M1.7 angiosperm angiosperm conifer; cf. * <i>Podocarpus</i> sp. 1
iii. part of larger microphyll with venation, no margin A7-02.30 Fossil Hill impressions leaf A7-02.31 Fossil Hill impressions leaf A7-02.31 Fossil Hill impressions leaf A7-02.31 Fossil Hill impressions leaf A7-02.32 Fossil Hill impressions leaf A7-02.33 Fossil Hill impressions leaf A7-02.33 Fossil Hill impressions leaf A7-03.01 Fossil Hill impression ?axis A7-03.02 Fossil Hill impression ?axis A7-04.01 Fossil Hill impression ?axis A7-04.03 Fossil Hill impression ?axis A7-04.03 Fossil Hill impression ?axis A7-04.04 Fossil Hill impression ?axis A7-04.05 Fossil Hill impression ?axis A7-04.04 Fossil Hill impression ?axis A7-04.05 Fossil Hill impression ?axis A7-05.01 Fossil Hill im	angiosperm cf. *M2.14 angiosperm angiosperm; *M1.7 angiosperm angiosperm conifer; cf. * <i>Podocarpus</i> sp. 1
iii. part of larger microphyll with venation, no margin A7-02.30 Fossil Hill impressions leaf A7-02.31 Fossil Hill impressions leaf A7-02.31 Fossil Hill impressions leaf A7-02.31 Fossil Hill impressions leaf A7-02.32 Fossil Hill impressions leaf A7-02.33 Fossil Hill impressions leaf A7-02.33 Fossil Hill impressions leaf A7-03.01 Fossil Hill impression ?axis A7-03.02 Fossil Hill impression ?axis A7-04.01 Fossil Hill impression ?axis A7-04.03 Fossil Hill impression ?axis A7-04.03 Fossil Hill impression ?axis A7-04.04 Fossil Hill impression ?axis A7-04.05 Fossil Hill impression ?axis A7-04.04 Fossil Hill impression ?axis A7-04.05 Fossil Hill impression ?axis A7-05.01 Fossil Hill im	angiosperm cf. *M2.14 angiosperm angiosperm; *M1.7 angiosperm angiosperm conifer; cf. * <i>Podocarpus</i> sp. 1
A7-02.30 Fossil Hill impressions leaf [counterpart of A7-02.28] microphyll with entire margin, distinct midrib and decurrent base A7-02.31 Fossil Hill impressions leaf leaf fragments including: i. nanophyll with dentate margin and some venation ii.?basal portion of microphyll with dear midrib and some secondary and higher order veins, ?lobed A7-02.32 Fossil Hill impressions leaf linear microphyll with dentate margin and some venation ii.?basal portion of microphyll with dear midrib and some secondary and higher order veins, ?lobed A7-02.33 Fossil Hill impressions leaf linear microphyll with dentate margin A7-02.33 Fossil Hill impression ?axis A7-03.01 Fossil Hill impression ?axis A7-04.02 Fossil Hill impression ?axis A7-04.01 Fossil Hill impression ?axis A7-04.02 Fossil Hill impression ?axis A7-04.03 Fossil Hill impression axis A7-05.01 Fossil Hill impression axis A7-05.02 Fossil Hill impression axis A7-05.03 Fossil Hill impression	angiosperm angiosperm; *M1.7 angiosperm angiosperm conifer; cf. * <i>Podocarpus</i> sp. 1
A7-02.30 Fossil Hill impressions leaf [counterpart of A7-02.28] microphyll with entire margin, distinct midrib and decurrent base A7-02.31 Fossil Hill impressions leaf leaf ragments including; i. nannophyllmicrophyll with dentate margin and some venation ii.?basal portion of microphyll with dentate margin and some venation iii.?basal portion of microphyll with dentate margin and some venation iii.?basal portion of microphyll with dentate margin A7-02.33 Fossil Hill impressions leaf linear microphyll with dentate margin in ear microphyll with of urther venation, margin not preserved A7-02.33 Fossil Hill impression ?axis A7-03.02 Fossil Hill impression ?axis A7-04.03 Fossil Hill cast axis cast of ?axis, >5mm length and 3mm diameter A7-04.03 Fossil Hill impression ?axis axis 12mm diameter by 110mm length with possible more or less spherical branch scar c. 7mm diameter A7-04.03 Fossil Hill impression axis carbonised large woody axis >72mm diameter and >265mm length A7-05.01 Fossil Hill impression axis carbonised compression over cast of axis, 55 mm diameter by >130mm length, no anatomical preservation A7-05.03 Fossil Hill impression axis <td>angiosperm; *M1.7 angiosperm angiosperm conifer; cf. *<i>Podocarpus</i> sp. 1</td>	angiosperm; *M1.7 angiosperm angiosperm conifer; cf. * <i>Podocarpus</i> sp. 1
A7-02.31 Fossil Hill impressions leaf leaf fragments including: i. nannophyllmicrophyll with dentate margin and some venation ii.?basal portion of microphyll with clear midrb and some secondary and higher order veins, ?lobed A7-02.32 Fossil Hill impressions leaf linear microphyll with entire margin A7-02.33 Fossil Hill impressions leaf ?leaf fragment with prominent midrib but no further venation, margin not preserved A7-02.31 Fossil Hill impression ?axis A7-03.02 Fossil Hill impression ?axis A7-04.03 Fossil Hill cast axis A7-04.04 Fossil Hill cast ?axis A7-04.05 Fossil Hill impression ?axis A7-05.01 Fossil Hill impression axis carbonised large woody axis >72mm diameter and >265mm length A7-05.01 Fossil Hill compression axis carbonised compression over cast of axis, 55 mm diameter by >130mm length, no anatomical preservation A7-05.04 Fossil Hill impression axis carbonised compression over cast of axis, 55 mm diameter by >130mm length A7-05.05 Fossil Hill compression axis carbonised	angiosperm angiosperm conifer; cf. * <i>Podocarpus</i> sp. 1
A7-02.32 Fossil Hill impressions leaf linear microphyll with dentate margin and some secondary and higher order veins, ?lobed A7-02.33 Fossil Hill impressions leaf ?leaf fragment with prominent midrib but no further venation, margin not preserved A7-03.01 Fossil Hill impression ?axis A7-04.01 Fossil Hill impression ?axis A7-04.01 Fossil Hill impression ?axis A7-04.02 Fossil Hill impression ?axis A7-04.03 Fossil Hill impression ?axis A7-04.04 Fossil Hill impression ?axis A7-04.05 Fossil Hill impression ?axis A7-05.01 Fossil Hill impression axis carbonised large woody axis >72mm diameter A7-05.03 Fossil Hill impression axis carbonised large woody axis >52mm diameter and >265mm length A7-05.04 Fossil Hill impression axis coalified curvilinear axis, 55mm diameter and >265mm diameter by >130mm length, no anatomical preservation A7-05.05 Fossil Hill impression axis coalified curvilinear axis, 15mm diameter and >90mm in leng	angiosperm conifer; cf. * <i>Podocarpus</i> sp. 1
ii. 2basal portion of microphyll with clear midrib and some secondary and higher order veins, ?lobed A7-02.32 Fossil Hill impressions leaf linear microphyll with entire margin A7-02.33 Fossil Hill impressions leaf ?leaf fragment with prominent midrib but no further venation, margin not preserved A7-03.01 Fossil Hill impression ?axis A7-04.02 Fossil Hill impression ?axis A7-04.03 Fossil Hill cast axis cast of ?axis, >5mm length and 3mm diameter A7-04.03 Fossil Hill impressions ?axis cast of ?axis, >5mm length and 3mm diameter A7-04.03 Fossil Hill impressions axis cast of ?axis, >5mm length and 3mm diameter A7-05.01 Fossil Hill impression axis castoof ?axis, some length with possible more or less spherical branch scar c. 7mm diameter A7-05.02 Fossil Hill impression axis carbonised large woody axis >72mm diameter and >265mm length A7-05.04 Fossil Hill compression, cast axis carbonised compression over cast of axis, 55 mm diameter by >130mm length, no anatomical preservation A7-05.03 Fossil Hill compression axis <td>angiosperm conifer; cf. *<i>Podocarpus</i> sp. 1</td>	angiosperm conifer; cf. * <i>Podocarpus</i> sp. 1
A7-02.32 Fossil Hill impressions leaf linear microphyll with entire margin A7-02.33 Fossil Hill impressions leaf ?leaf fragment with prominent midrib but no further venation, margin not preserved A7-03.01 Fossil Hill impression ?axis A7-03.02 Fossil Hill impression ?axis A7-04.01 Fossil Hill cast axis A7-04.02 Fossil Hill cast axis A7-04.03 Fossil Hill impressions ?axis A7-04.04 Fossil Hill impressions ?axis A7-04.05 Fossil Hill impressions ?axis A7-04.06 Fossil Hill impression ?axis A7-05.07 Fossil Hill impression axis Carbonised large woody axis >72mm diameter and >265mm length Ar-05.02 Fossil Hill A7-05.03 Fossil Hill impression axis carbonised large woody axis >72mm diameter and >265mm length A7-05.04 Fossil Hill impression axis carbonised compression over cast of axis, 55 mm diameter by >130mm length, no anatomical preservation A7-05.04	conifer; cf. *Podocarpus sp. 1
A7-02.33 Fossil Hill impressions leaf ?leaf fragment with prominent midrib but no further venation, margin not preserved A7-03.01 Fossil Hill impression ?axis A7-03.02 Fossil Hill impression ?axis A7-04.01 Fossil Hill cast axis cast of ?axis, >5mm length and 3mm diameter A7-04.02 Fossil Hill impressions ?axis axis cast of ?axis, >5mm length and 3mm diameter A7-04.03 Fossil Hill impressions ?axis axis cast of ?axis, >5mm length and 3mm diameter A7-04.03 Fossil Hill impressions ?axis axis 10mm length with possible more or less spherical branch scar c. 7mm diameter A7-05.01 Fossil Hill impression axis carbonised large woody axis >72mm diameter by >130mm length, no anatomical preservation A7-05.02 Fossil Hill compression, cast axis coablified woody axis, >60mm diameter and >265mm length A7-05.04 Fossil Hill impression axis coablified woody axis, 560mm diameter and >90mm in length, no anatomical preservation A7-05.03 Fossil Hill impression axis coablified curvilinear axis, 15mm diameter and	
A7-03.01 Fossil Hill impression ?axis A7-03.02 Fossil Hill impression ?axis A7-03.02 Fossil Hill cast axis cast of ?axis, >5mm length and 3mm diameter A7-04.01 Fossil Hill impressions ?axis axis cast of ?axis, >5mm length and 3mm diameter A7-04.02 Fossil Hill impressions ?axis axis cast of ?axis, >5mm length and 3mm diameter A7-04.02 Fossil Hill impressions ?axis axis cast of ?axis, >5mm length with possible more or less spherical branch scar c. 7mm diameter A7-04.03 Fossil Hill impression axis carbonised large woody axis >72mm diameter and >265mm length A7-05.04 Fossil Hill compression axis carbonised compression over cast of axis, 55 mm diameter by >130mm length, no anatomical preservation A7-05.04 Fossil Hill impression axis coalified woody axis; >60mm diameter and >90mm in length with branch and possible terminal (?fertile) lobe appendage A7-05.05 Fossil Hill compression axis axis coalified curvilinear axis; 15mm diameter by >125mm in length; no anatomy preserved A7-06.06 Fossil Hill carbonised<	
A7-03.02 Fossil Hill impression ?axis A7-04.01 Fossil Hill cast axis cast of ?axis, >5mm length and 3mm diameter A7-04.02 Fossil Hill impressions ?axis axis 12mm diameter by 110mm length with possible more or less spherical branch scar c. 7mm diameter A7-04.03 Fossil Hill impressions axis A7-05.01 Fossil Hill impression, cast axis A7-05.02 Fossil Hill compression, cast axis Casting carbonised large woody axis >72mm diameter and >265mm length A7-05.02 Fossil Hill compression, cast axis Casting carbonised compression over cast of axis, 55 mm diameter by >130mm length, no anatomical preservation A7-05.03 Fossil Hill impression axis Coalified curvilinear axis; 15mm diameter and >90mm in length no anatomical preservation A7-05.05 Fossil Hill compression axis A7-06.06 Fossil Hill carbonised wood ca. 15 pieces (< 5cm); one piece is woody twig of a dicotyledonous angiosperm with growth rings, vessels and preserved; corrugated growth rings; other pieces may have similar twigs but not as clear.	
A7-03.02 Fossil Hill impression ?axis A7-04.02 Fossil Hill cast axis cast of ?axis, >5mm length and 3mm diameter A7-04.02 Fossil Hill impressions ?axis axis 12mm diameter by 110mm length with possible more or less spherical branch scar c. 7mm diameter A7-04.03 Fossil Hill impressions axis A7-05.01 Fossil Hill impression, cast axis Carbonised large woody axis >72mm diameter and >265mm length Ar-05.02 A7-05.02 Fossil Hill compression, cast axis Carbonised large woody axis >72mm diameter and >265mm length Ar-05.03 A7-05.03 Fossil Hill compression axis Carbonised large woody axis >72mm diameter and >205mm length Ar-05.04 A7-05.04 Fossil Hill impression axis Cast of ?axis, >50mm diameter and >200mm in length antonical preservation A7-05.05 Fossil Hill compression axis A7-05.06 Fossil Hill carbonised wood ca.15 pieces (< 5cm); one piece is woody twig of a dicotyledonous angiosperm with growth rings, vessels and preserved; corrugated growth rings; other pieces may have similar twigs but not as clear.	
A7-04.01 Fossil Hill cast axis cast of ?axis, >5mm length and 3mm diameter A7-04.02 Fossil Hill impressions ?axis axis 12mm diameter by 110mm length with possible more or less spherical branch scar c. 7mm diameter A7-04.03 Fossil Hill impressions axis A7-04.03 Fossil Hill impression axis A7-05.01 Fossil Hill impression axis Carbonised large woody axis >72mm diameter and >265mm length antomical preservation A7-05.02 Fossil Hill compression axis Carbonised large woody axis >60mm diameter and >265mm length antomical preservation A7-05.02 Fossil Hill impression axis Carbonised compression over cast of axis, 55 mm diameter by >130mm length, no anatomical preservation A7-05.03 Fossil Hill impression axis Coalified woody axis, >60mm diameter and >90mm in length ant ant bommel and 150mm length A7-05.04 Fossil Hill compression axis A7-05.05 Fossil Hill compression axis axis A7-06.06 Fossil Hill compression axis axis axi	
A7-04.02 Fossil Hill impressions ?axis axis 12mm diameter by 110mm length with possible more or less spherical branch scar c. 7mm diameter A7-04.03 Fossil Hill impressions axis A7-05.01 Fossil Hill impression axis A7-05.02 Fossil Hill compression, cast axis A7-05.03 Fossil Hill compression, cast axis Calified woody axis; >60mm diameter and 150mm length no anatomical preservation A7-05.04 Fossil Hill impression axis Calified urody axis; >60mm diameter and >20mm in length no anatomical preservation A7-05.05 Fossil Hill impression axis calified urody axis; >60mm diameter and >90mm in length with branch and possible terminal (?fertile) lobe appendage A7-05.05 Fossil Hill compression axis A7-05.06 Fossil Hill carbonised wood ca. 15 piecce (< 5cm); one piece is woody twig of a dicotyledonous anglosperm with growth rings, vessels and preserved; corrugated growth rings; other piecces may have similar twigs but not as clear.	
A7-04.03 Fossil Hill impressions axis A7-05.01 Fossil Hill impression axis A7-05.02 Fossil Hill compression, cast axis A7-05.03 Fossil Hill compression axis Coalified woody axis; >60mm diameter and >265mm length A7-05.03 Fossil Hill impression A7-05.04 Fossil Hill impression A7-05.05 Fossil Hill impression A7-05.06 Fossil Hill compression A7-05.07 Fossil Hill compression A7-05.08 Fossil Hill impression A7-05.09 Fossil Hill compression A7-05.06 Fossil Hill compression A7-05.06 Fossil Hill carbonised A7-06.01 Fossil Hill compression A7-06.01 Fossil Hill compression A7-06.02 Fossil Hill compression A7-06.01 Fossil Hill compression A7-06.02 Fossil Hill compression A7-06.03 Fossil Hill compression A7-	
A7-05.01 Fossil Hill impression axis carbonised large woody axis >72mm diameter and >265mm length A7-05.02 Fossil Hill compression, cast axis carbonised compression over cast of axis, 55 mm diameter by >130mm length, no anatomical preservation A7-05.03 Fossil Hill impression axis coalified woody axis, >60mm diameter and 150mm length A7-05.04 Fossil Hill impression axis coalified curvilinear axis; 15mm diameter and >90mm in length with branch and possible terminal (?fertile) lobe appendage A7-05.05 Fossil Hill compression axis axis axis measuring >40mm diameter by >125mm in length; no anatomy preserved A7-05.06 Fossil Hill carbonised wood ca. 15 pieces (< 5cm); one piece is woody twig of a dicotyledonous angiosperm with growth rings, vessels and preserved; corrugated growth rings; other pieces may have similar twigs but not as clear.	
A7-05.02 Fossil Hill compression, cast axis carbonised compression over cast of axis, 55 mm diameter by >130mm length, no anatomical preservation A7-05.03 Fossil Hill impression axis coalified woody axis; >60mm diameter and 150mm length A7-05.04 Fossil Hill impression axis coalified woody axis; >60mm diameter and >90mm in length with branch and possible terminal (?fertile) lobe appendage A7-05.05 Fossil Hill compression axis axis measuring >40mm diameter by >125mm in length; no anatomy preserved A7-05.06 Fossil Hill carbonised wood ca. 15 pieces (< 5cm); one piece is woody twig of a dicotyledonous angiosperm with growth rings, vessels and preserved; corrugated growth rings; other pieces may have similar twigs but not as clear.	
A7-05.02 Fossil Hill compression, cast axis carbonised compression over cast of axis, 55 mm diameter by >130mm length, no anatomical preservation A7-05.03 Fossil Hill impression axis coalified woody axis; >60mm diameter and 150mm length A7-05.04 Fossil Hill impression axis coalified woody axis; >60mm diameter and >90mm in length with branch and possible terminal (?fertile) lobe appendage A7-05.05 Fossil Hill compression axis axis measuring >40mm diameter by >125mm in length; no anatomy preserved A7-05.06 Fossil Hill carbonised wood ca. 15 pieces (< 5cm); one piece is woody twig of a dicotyledonous angiosperm with growth rings, vessels and preserved; corrugated growth rings; other pieces may have similar twigs but not as clear.	
A7-05.03 Fossil Hill impression axis coalified woody axis; >60mm diameter and 150mm length A7-05.04 Fossil Hill impression axis coalified curvilinear axis; 15mm diameter and >90mm in length with branch and possible terminal (?fertile) lobe appendage A7-05.05 Fossil Hill compression axis axis measuring >40mm diameter by >125mm in length; no anatomy preserved A7-05.06 Fossil Hill carbonised wood ca. 15 pieces (< 5cm); one piece is woody twig of a dicotyledonous angiosperm with growth rings, vessels and preserved; corrugated growth rings; other pieces may have similar twigs but not as clear.	
A7-05.04 Fossil Hill impression axis coalified curvilinear axis; 15mm diameter and >90mm in length with branch and possible terminal (?fertile) lobe appendage A7-05.05 Fossil Hill compression axis axis measuring >40mm diameter by >125mm in length; no anatomy preserved A7-05.06 Fossil Hill carbonised wood ca. 15 pieces (< 5cm); one piece is woody twig of a dicotyledonous angiosperm with growth rings, vessels and preserved; corrugated growth rings; other pieces may have similar twigs but not as clear.	
appendage A7-05.05 Fossil Hill compression axis axis measuring >40mm diameter by >125mm in length; no anatomy preserved A7-05.06 Fossil Hill carbonised wood ca. 15 pieces (< 5cm); one piece is woody twig of a dicotyledonous angiosperm with growth rings, vessels and preserved; corrugated growth rings; other pieces may have similar twigs but not as clear.	
A7-05.05 Fossil Hill compression axis axis measuring >40mm diameter by >125mm in length; no anatomy preserved A7-05.06 Fossil Hill carbonised wood ca. 15 pieces (< 5cm); one piece is woody twig of a dicotyledonous angiosperm with growth rings, vessels and preserved; corrugated growth rings; other pieces may have similar twigs but not as clear.	d
A7-05.06 Fossil Hill carbonised wood ca. 15 pieces (< 5cm); one piece is woody twig of a dicotyledonous angiosperm with growth rings, vessels and preserved; corrugated growth rings; other pieces may have similar twigs but not as clear.	-
A7-06.01 Fossil Hill compression leaf entire margined, straight leaf(let) with longitudinal groove, 12mm length by 4 mm in width, ?from a leafy shoot r preserved A7-06.02 Fossil Hill cast ?axis ?cast of ?axis A7-06.03 Fossil Hill compression axis and mineral infill of a leafy shoot	?pith ?Nothofagaceae
A7-06.02 Fossil Hill cast ?axis ?cast of ?axis A7-06.03 Fossil Hill compression axis and mineral infill of a leafy shoot	
A7-06.02 Fossil Hill cast ?axis ?cast of ?axis A7-06.03 Fossil Hill compression axis and mineral infill of a leafy shoot	ot so well conifer; ? <i>Podocarpus</i>
A7-06.03 Fossil Hill compression axis and mineral infill of a leafy shoot	•
A7.06.04 Easeil Hill compression avec carbonised avia 6mm diameter by 40mm length; on reverse asthenised impression of avia 9mm diameter by 9	conifer
A7-06.04 Fossil Hill compression axes carbonised axis 6mm diameter by 40mm length; on reverse carbonised impression of axis 2mm diameter by 2	mm length,
no anatomical preservation	
A7-06.05 Fossil Hill impressions leaf rock sample broken, two leaf fragments including:	angiosperm; cf. *M1.1 Dicotylophyllum sp.
i. toothed margined, lobed, ?microphyll with possibly 3 suprabasal actinodromous veins and opposite secondar	ies
ii. entire margined ?microphyll with actinodromous primaries and ?craspedodromous secondaries	angiosperm; cf. Dicotylophyllum sp.
A7-06.06 Fossil Hill impressions leaf microphyll with prominent primary vein and alternate to subopposite secondary veins, toothed margin with poss trace and reaction tissue	sible leaf angiosperm; cf. Nothofagus spp.; cf. *M2.1
A7-06.07 Fossil Hill impressions leaf lanceolate microphyll with entire margin and ?actinodromous venation	angiosperm; cf *M1.7 Dicotylophyllum sp.
A7-06.08 Fossil Hill compression axis carbonised axis 6mm diameter by 27mm length, no anatomical preservation	
A7-08.01 Valley Rio Madera compression axis carbonised axis 10mm diameter and 30 mm length, no anatomical preservation	
A7-08.02 Valley Rio Madera compression axis carbonised axis <20mm length by 3mm diameter, no anatomical preservation	
A7-08.03 Valley Rio Madera compression axes, ?fertile organ fragmented axes; ?fertile organ c. 8mm by 6mm, more or less spherical with terminal ?papillae	-
A7-08.04 Valley Rio Madera compression axes coalified axes, no anatomy preserved	 ?fertile organ
A7-08.06 Valley Rio Madera compression axis coalified axis fragment, 4mm wide by 13mm in length, no anatomy preserved	 ?fertile organ
A7-08.07 Valley Rio Madera impression axes axes; i. c. 200mm in length by 10mm width with ?node; ii. shorter, narrower, nodeless axis	 ?fertile organ
A7-08.08 Valley Rio Madera compression axes two axes <35mm length and 2mm diameter, no anatomical preservation although presence of longitudinal groups are served to a serve and the server and the serv	 ?fertile organ
on one axis is reminiscent of that seen in a coniferous needle	 ?fertile organ
A7-08.09 Valley Rio Madera compression axis, ?leaf leaf fragments including:	 ?fertile organ

				i. axes, 35mm length by 1mm diameter, no anatomical preservation	
				ii. ?leaf fragment 10mm length by 2mm diameter with longitudinal groove and?inrolled margins	?coniferous
A7-08.10	Valley Rio Madera	impression	axes, leaves	fragments of leaves and axes including one pinnate lamina with pronounced rachis, alternate to subopposite pinnae	fem
A7-08.11	Valley Rio Madera	compression	axes, ?leaves	fragments of axes and ?leaves	
A7-09.01	west of Valley Rio Madera	compressions	axis, leaves	coalified axes and leaf fragments including:	
				i. part of microphyllous leaf with prominent midrib, pinnately lobed margin	angiosperm; 'Sapindus' type
A7-09.02	west of Valley Rio Madera	impressions	axes, leaves	fragments of axes and ?leaves; main axis <80mm length and <0.5mm diameter, no anatomical preservation	
A7-09.03	west of Valley Rio Madera	compressions	axes, ?leaf	fragments of axes, no anatomical preservation; linear nannophyllous ?leaf fragment with prominent midrib	
A7-09.04	west of Valley Rio Madera	impressions	axes, leaves	coalified ?branched ?leafy axis, total length >90mm, axis diameter <6mm diameter, ?leaves up to 5mm diameter and upto 30mm length	?fern
A7-09.05	west of Valley Rio Madera	compressions	axes	coalified axes, up to 8mm in length and 13mm wide, no anatomy preserved	
A7-09.06	west of Valley Rio Madera	compressions	leaves	apical region of a leaf with acuminate (caudate) apex, serrate margin	cf. Rhoophyllum (Li 1994)
A7-09.07	west of Valley Rio Madera	impressions	axis, leaves	counterpart to A7-09-01	angiosperm; 'Sapindus' type
A7-09.08	west of Valley Rio Madera	compressions	axes, leaves,	fragments of leaves and axes; leaf with lobes, subopposite with no venation; ?propagule.	?conifer
		·	?propagule	 i. part and counterpart of a phylloclades, alternately arranged, spatulate with flattened apex, lobed ii. part and counterpart of ?seed iii. ?cone scale or ?leaf scale 	conifer; ? <i>Phyllocladus</i> ?conifer
A7-09.09	west of Valley Rio Madera	comproceione	axes, leaves	fragments of axes, some axes branched, one with seemingly terminal pair of leaves; leaf fragments:	Conner
AI-05.05	west of valley filo madera	compressions	axes, icaves	 i. leaf fragment with crenate margin and ?sagittate base with prominent midrib, <20mm length by 10mm width, no venation)
				resent	
				ii. leaf fragment with distinctly lobed margin, 8mm length by 4mm in width	?fern
				iii. leaf fragment with distinct network of veins although no margin preserved	
A7-09.10	west of Valley Rio Madera	compressions	axes, leaves	small fragments of ?leaves and axes, one axis branched	-
A7-09.11	west of Valley Rio Madera	compressions	axes, leaves	fragments of two pinnate laminae with alternate-subopposite pinnules	fern
A7-09.12	west of Valley Rio Madera	compressions	axes, ?leaves	carbonaceous wood axes	
A7-09.13	west of Valley Rio Madera	compressions	axes, leaves	i. coalified axes, 27mm wide by 33mm length	
				ii. axis c. 1mm wide by 11 mm length, branched; fragments of ?leaves	
47.40.04	Example 100				Orașilar
A7-10.01 A7-10.02	Fossil Hill Fossil Hill	impressions	axis leaf	branching axis 30mm length by 3mm width leaf fragment (indicated) with clear primary, secondary and tertiary venation, no margin to aid identification	?conifer
A7-10.02	Fossil Hill	impressions impressions	leaf	microphyll fragment with branching ?midrib; initially thought to be ?counterpart of A7-10.02	angiosperm angiosperm; cf. ?*M2.6
10.00	1 000111111	Impressions			
A7-12.01	Fossil Hill	impressions	axis, leaves	axis with little anatomical detail; leaf fragments including:	
				i. ?entire margined microphyll with clear midrib and ?pinnate venation	angiosperm; cf. *M1.11 ?Lauriphyllum nordenskjoeldii
				ii. ?entire margined microphyll larger than i clear midrib and ?pinnate venation	angiosperm; cf. *M1.11 ?Lauriphyllum nordenskjoeldii
A7-12.02	Fossil Hill	impressions	axes, leaves	leaf fragments of entire margined leaves 5mm at base x >25mm in length; ?no venation other than midrib; branched axis	
A7-12.03	Fossil Hill	impressions/	axes, leaves	mainly impressions of axes and leaf fragments; one ?leafy shoot, 15mm diameter and 200 mm length, heavily mineralised	?conifer
A7-12.04	Fossil Hill	compressions impressions			
A7-12.04 A7-12.05	Fossil Hill	impressions	axes, leaves axis, leaves	leaf fragments, ?one large leaf	?angiosperm
AI-12.05	1 033111111	Impressions	axis, icaves		angiosperm
A7-13.01	Glacier Rim	silicified	trunk wood	sectioned TS	angiosperm; woody dicot
A7-13.02	Glacier Rim	silicified	sliver of wood	sectioned TS, RLS, TLS	conifer
A7-13.03	Glacier Rim	silicified	sliver of wood	6mm x >60mm, no growth rings, ?branch/trunk origin, compressed; sectioned TS	?bark
A7-13.04	Glacier Rim	silicified	wood	<10mm x 70mm, ?growth rings, branch/trunk origin; compressed; sectioned TS	?bark
A7-13.05	Glacier Rim	silicified	sliver of wood	from inner portion of branch/trunk, 4mm x 25mm, possible growth rings; sectioned TS, RLS	angiosperm; woody dicot
A7-13.06 A7-13.07	Glacier Rim Glacier Rim	silicified silicified	wood wood	possibly branched axis, 170mm x 75 mm; sectioned TS sectioned TS	angiosperm; woody dicot angiosperm; woody dicot
A7-13.07 A7-13.08	Glacier Rim	silicified	wood	sectioned TS	angiosperm; woody dicot angiosperm; woody dicot
A7-13.09	Glacier Rim	silicified	wood	17mm x 72mm, branch origin, no growth rings; sectioned TS	angiosperm; woody dicot
A7-13.10	Glacier Rim	silicified	sliver of wood	2mm x 27mm, no growth rings, branch/trunk origin; sectioned TS	angiosperm; woody dicot
A7-13.11	Glacier Rim	silicified	wood	compressed wood, 20mm x 72mm, no growth rings obvious; unknown organ origin; sectioned TS	angiosperm; woody dicot
A7-13.12	Glacier Rim	silicified	wood	compressed, 40mm x 60mm, ?growth rings, branch/trunk origins;	
A7-14.01	New Blackson	allialfied	and a second sec	sectioned TS, RLS, TLS	
A7-14.01 A7-14.02	Norther Plateau Norther Plateau	silicified silicified	wood	750mm x 510mm, growth rings present, branch/trunk origin; sectioned TS	conifer

A7-15.01	Norther Plateau	silicified	wood	61mm x 56mm, growth rings present, branch/trunk origin; sectioned TS, RLS, TLS	angiosperm
47 40 04	Clasier			analifiad aven and hiftensting	
A7-16.01	Glacier Glacier	compression	axes	coalified axes; one bifircating coalified axes up to 5mm diameter and 60mm length, no anatomical preservation	
A7-16.02 A7-16.03	Glacier	compression compressions	axes axes	coalified fragments of axes including:	
A7-10.03	Glaciel	compressions	axes	i. 4mm diameter and 25 mmm in length	-
				ii. more woody, c. 30 mm length and 2 mm diameter, distorted	
A7-16.04	Glacier	compression	axes	coalified fragments of axes; 2-5.5 cm in length; one branched	
A7-16.05	Glacier	compressions	axes	coalified axes <5mm width and 55mm length, one is branched	-
A7-16.06	Glacier	impressions	axes	coalified axes; one branched and measures 4mm diameter by 45 mm in length	
AI-10.00	Glacici	Impressions	8703	coalified axes, one branched and measures similar diameter by so min in length	
A7-17.01	Glacier	compression	axis	coalified axis c. 125mm length and 13mm diameter; no anatomy preserved	
A7-17.02	Glacier	compression	axis	axis with some silicification, 5mm x 100mm, no anatomy preserved	-
A7-17.03	Glacier	compression	axis	coalified axis; one ?scale	?conifer
A7-17.04	Glacier	compressions	axes	i. coalified axis with some mineral growth; possibly branched; measuring 16mm diameter by 90 mm in length	
				ii. axis possibly with some silicification also mineral growth c. 18mm diameter by 90mm in length	
A7-17.05	Glacier	compression	axes	coalified fragments of axes; up to 10mm diameter by 35mm in length	-
A7-17.06	Glacier	cast, compression	axes	axes including:	-
		(silicified)		i. coalified ?axis	
		· · · ·		ii. silicifed axes with carbonised layer of woody twig 10mm diameter by 75mm length	
A7-17.07	Glacier	compression	axes	coalified axes: no anatomy preserved	
A7-17.08	Glacier	compression	axis	coalified axes; possibly with local silicification; 12mm diameter by 52 mm in length; possibly branched	
A7-17.09	Glacier	compression	axes	large axis 82mm in length by 10mm width; no anatomical preservation	-
A7-17.10	Glacier	compression	axes	coalified axes up to 40mm length and 8mm diameter, no anatomical preservation	-
		· · · · · · · · · · · · · · · · · · ·			
A7-18.01	Fossil Hill	silification	wood	not sectioned	
A7-19.01	Fossil Hill	impressions/	axes, leaves	organic debris comprised predominantly of compressions of leaf and axes fragments including:	
				i. phylloclades	conifer; ?Phyllocladus
A7-19.02	Fossil Hill	impressions	axes, leaves	fragments of axes and fronds including:	fern
				i.phylloclades	conifer; ?Phyllocladus
				i. pinnate lamina with ?subopposite pinnae and entire margins	fern
A7-19.03	Fossil Hill	impressions	axis, leaves	leaf fragments and axes:	
		·		i. lamina with rachis and possibly 4 primary pinnae, up to 10 cm in length, alternately arranged	fern
				ii. basal fragment of ?notophyll with ?palinactinodromous primary veins and	cf. Sterculiaephyllum Dutra & Batten 2000; cf. Dicotylophyllum
					sp. 4 Zastawniak 1994
A7-19.04	Fossil Hill	impressions	axis, leaves	fragment of pinnate lamina with no pinnules observed	?fern
A7-19.05	Fossil Hill	compression	leaves	carbonised axis, 15mm in width, possibly branched, no anatomical preservation; other narrower, 2mm, axes of similar	-
		•		type, some branched; on reverse:	
				i. leafy shoot 45mm in length with leaves c. 5mm in length	conifer
				ii. bipinnate lamina <35mm length and 13mm width with prominent rachis and opposite pinnae	?fern
A7-20.01	Fossil Hill	compression	axes, leaves	large slab of organic debris comprised predominantly of compressions of leaf and axes fragments from low velocity	fern; cf. *Fern sp. 7; possible conifer ?*Cupressoid sp.1
				depositional setting. Good palynological potential. Leaves probably from a variety of different taxa; main "complete" leaves	3
				are probably fern pinnules.	
A7-20.02	Fossil Hill	compression	axes, leaves	organic debris comprised of small axes and fragments of leaves from low velocity depositional setting. Good palynological	
				sample. Leaf fragments include:	
	Fossil Hill			i. lobed lamina with ?opposite secondary venation up to c. 20mm in length and 5mm width	fern; ?dicksoniaceous (cf. Dutra & Batten 2000)
A7-20.03	Fossil Hill	impression	axes, leaves	leaf and axes fragments including three possible frond fragments from different taxa:	
				i. lamina with lobed pinnae	fern; ?dicksoniaceous (cf. Dutra & Batten 2000)
A7-20-04 A	Fossil Hill	impression	axes, leaves	fragments of leaves and axes including lobed nannophyll	?angiosperm cf. *M1.4
A7-20.04 B	Fossil Hill	impression	axes, leaves	fragments of leaves and axes including fragment of lamina	fern
A7-21.01	Fossil Hill	compression	axes, leaves	small pieces of fragments of axes and leaves from a low velocity depositional setting. May provide good palynological	
		•		samples.	
				i. frond with dichotomous branching, lobed margin 8 mm length by 7 mm diameter	fern
A7-21.02	Fossil Hill	compression	axes, leaves	carbonised organic debris comprising leaf and axis fragments from low velocity lake or similar; good palynological potentia	II
A7-21.03	Fossil Hill	compression	axes, leaves	organic debris comprised predominantly of compressions of leaf and axes fragments including:	
				i. lamina with alternately lobed pinnae/leaflets	?fern

				ii. ?leaflet	angiosperm: cf. 'Sapindus'
A7-22.01	Valley Rio Madera	compression, cast		?cast of axes; axis fragment; no anatomical preservation	
A7-22.02	Valley Rio Madera	impression	axis	coalified impression of fragment of branched axis >15mm diameter	
A7-22.03	Valley Rio Madera	impression	axis	coalified impression of axis, 15mm width by 75mm length, no anatomical preservation	
A7-22.04	Valley Rio Madera	impression	axis, leaf	pinnate lamina with alternate pinnae	?fern; cf. *Fern sp. 7
A7-22.05	Valley Rio Madera	compression	axes, ?fertile organ	carbonaceous axes up to 20mm diameter, length indeterminable; oval ?fertile organ c. 4mm length and 2mm width, heavil carbonised with obvious basal portion	y
A7-22.06	Valley Rio Madera	compression	axis	compressed piece of carbonised wood - no anatomy distinguishable with the hand lens	
A7-24.01	west of Valley Rio Madera	compression and	axis	carbonised impression of axis 53mm length and 16mm diameter	
A7-25.01	Laguna Nevada	silicified	?wood	sectioned TS	?inorganic
A7-25.02	Laguna Nevada	silicified	?wood	sectioned TS	?inorganic
A7-25.03	Laguna Nevada	silicified	?wood	sectioned TS	?inorganic
A7-25.04	Laguna Nevada	silicified	?wood	sectioned TS	?inorganic
A7-25.05	Laguna Nevada	silicified	? wood	sectioned TS	?inorganic
	•				
A7-26.01	Glacier Rim	silicified	wood	compressed piece of wood, 17mm x 25mm; organ unknown; sectioned TS	
A7-26.02	Glacier Rim	silicified	wood	30mm x 32mm, compressed, organ of origin unknown, growth rings absent; sectioned TS	
A7-27.01	Glacier Rim	compression, cast	axis	coalified cast/compression of thin sliver of a branched axis measuring 20 mm diameter and >45mm in length, no anatomical preservation	-
A7-27.02	Glacier Rim	silicified	?wood	sectioned TS	conifer
A7-27.03	Glacier Rim	impressions	coalified axes		
A7-27.04	Glacier Rim	silicified	axis	silicified axis 7mm diameter by 30 mm length, possibly coniferous from longitudinal fracture but no anatomy to confirm	
A7-27.05	Glacier Rim	silicified	wood	40mm x 35mm, possibly bored, no growth rings, unknown organ of origin; sectioned TS, RLS, TLS	conifer
A7-27.06	Glacier Rim	silicified	wood	sectioned TS	conifer
A7-27.07	Glacier Rim	silicified	wood	sectioned TS	conifer
1 - 00 01	<u> </u>				
A7-28.01	Glacier Rim	silicified	wood	sectioned TS	conifer
A7-28.02	Glacier Rim	silicified	wood	sectioned TS, TLS, RLS	?Podocarpoxylon
A7-30.01	Northern Plateau	compressions	axes, ?leaves	coalified fragments of axes; up to 12mm diameter and 75mm length; some ?branched; ?leaf fragments	
A7-30.02	Northern Plateau	compressions	axes, ?leaf fragments	coalified fragments of axes up to 15mm in diameter; one axis 20mm in diameter and c. 12 cm in length; no anatomy preserved	-
A7-30.03	Northern Plateau	compression	axes, ?leaf fragments		
A7-31.01	Northern Plateau	compression	axis, leaves	possible leafy axis of ?conifer, some leaflets preserved with midribs and secondaries	
A7-31.02	Northern Plateau	impressions	axes, leaves	small fragments of coalified nannophyllous leaves and axes; including i. leafy axes 13mm length and 0.75 mm diameter with linear lanceolate leaves up to 4mm long and 0.5mm diameter with	?bryophyte
				midrib	
				ii. leaves entire margined, linear, obvious midrib.	
A7-32.01	Northern Plateau	silicified	wood	sectioned TS, RLS, TLS	Eucryphiaceoxylon eucryphioides
A7-33.01	Northern Plateau	???			
170101					
A7-34.01	Northern Plateau	silicified	wood	40mm x >260mm, branch/trunk, no growth rings; sectioned TS, RLS, TLS	angiosperm; woody dicot
A7-34.02 A7-34.03	Northern Plateau	silicified	wood	sectioned TS coalified ?basal trunk	angiosperm; woody dicot
A7-34.03 A7-34.04	Northern Plateau Northern Plateau	compression silicified/coalified	wood	coalified / basal trunk <10mm x 30mm, no growth rings, organ of origin unknown; sectioned TS	
A7-34.04 A7-34.05	Northern Plateau	silicified/coalified	sliver of wood	< rule origin organ unknown, no growth rings, 35 mm x 30 mm; sectioned TS	 ?angiosperm; woody dicot
A1-34.03	Northern Flateau	silonicu/coaineu		ongin organ anatown, no growar ningo, oo ninn x oo ninn, oodi0160 To	
A7-35.01	Northern Plateau	silicified	wood	sectioned TS, RLS, TLS	conifer
A7-35.02	Northern Plateau	silicified	wood	branch/trunk origins, growth rings present, 50mm x 55mm	
A7-35.03	Northern Plateau	silicified	sliver of wood	sectioned TS	
A7-35.04	Northern Plateau	silicified	sliver of wood	sectioned TL, RLS	conifer
A7-35.05	Northern Plateau	silicified	sliver of wood	sectioned TS, RLS, TLS	conifer

A7-37.01	Fossil Hill	impressions	axes	axes, no anatomical preservation	
A7-37.02	Fossil Hill	impressions	leaf	entire margined, ?lobed leaf with prominent midrib, no venation	angiosperm
A7-37.03	Fossil Hill	impressions	leaf	possible leaf with a strong midrib; no further venation determinable	
A7-38.01	Glacier Rim	silicified	wood	sectioned TS, RLS, TLS	angiosperm; woody dicot
A7-38.02	Glacier Rim	silicified	wood	175 mm x 40 mm; not sectioned	
A7-38.03	Glacier Rim	silicified	wood	unknown origin, 17mm x 45mm; sectioned TS	angiosperm; woody dicot
A7-38.04	Glacier Rim	silicified	sliver of wood	4mm x 60mm, organ of origin unknown; sectioned TS	angiosperm; woody dicot
A7-38.05	Glacier Rim	silicified	sliver of wood	from inner portion of branch/trunk, 6mm x 75mm; not sectioned	
A7-39.01	Glacier Rim	silicified	trunk wood	sectioned TS, RLS, TLS	angiosperm; woody dicot
A7-39.02	Glacier Rim	silicified	wood	sectioned TS, RLS, TLS	angiosperm; woody dicot
A7-39.03	Glacier Rim	silicified	wood	20mm x 75mm, compressed, no growth rings, organ of origin ?branch/trunk; sectioned TS	conifer
A7-39.04	Glacier Rim	silicified	?wood	sectioned TS	
A7-40.01	Glacier Rim	silicified	wood	from large branch/trunk, 43mm x 55mm; gowth rings present; not sectioned	
A7-40.02	Glacier Rim	silicified	sliver of wood	10mm x <60mm, ?growth rings, branch/trunk origin; sectioned TS	angiosperm; woody dicot
A7-40.03	Glacier Rim	silicified	wood	sectioned TS	angiosperm; woody dicot
A7-40.04	Glacier Rim	silicified	sliver of wood	2mm x 45mm, no growth rings, inner portion of branch/trunk; sectioned TS	angiosperm; woody dicot
A7-40.05	Glacier Rim	silicified	sliver of wood	sectioned TS, RLS, TLS	?angiosperm; woody dicot

Appendix 8 a

XXVII ATCM Information Paper IP 005

Agenda Item: CEP 4 g GERMANY Original: English



Information Paper

Submitted by Germany

Research Project "Risk assessment for the Fildes Peninsula and Ardley

Island and the development of management plans for designation as

Antarctic

Specially Protected or Managed Areas"

1. Introduction

The Fildes Peninsula and Ardley Island, in the south-western part of King George Island, are intensively used for scientific, logistic and tourism-related activities. Since 1968, six nations (Argentina, Brazil, Chile, China, Russia and Uruguay) have constructed research stations and field huts in the area. In 1980, Chile additionally built a hard runway for inter- and intra-continental flights of Hercules C-130 and smaller aircraft, in order to transport cargo, station personnel, and visitors to and from stations in the region of the South Shetland Islands and the Antarctic Peninsula. Supply, research and tourist vessels anchor frequently in Maxwell Bay.

Scientific programmes include various atmospheric, glacial, geological and biological investigations. Studies on the fauna especially involve the life history of birds, such as penguins, skuas, Southern Giant Petrels, Wilson's Storm Petrels and their interactions with humans. Due to its high species diversity, Ardley Island has been designated as an Antarctic Specially Protected Area (ASPA No. 150) for intensive research, but also includes a visitor zone for station personnel and tourists. A geological site with rich fossil deposits on Fildes Peninsula forms a second ASPA (No. 125). Ship-based tourism and overflights occur on a regular basis, and a combination of air and ship-based tourism continues developing. Marathons, glacier climbing, camping and diving activities have all taken place in recent years, illustrating the diverse spectrum of nongovernmental activities in the area, which will certainly continue increasing. Such human activities occur in the breeding and moulting period of birds and seals, leading to a conflict of interest between nature conservation, science, logistics and tourism. Although there have been environmental monitoring and impact studies in the past, current data are still insufficient to propose specific recommendations for integrated management of these diverse interests. A current German research project commissioned by the Umweltbundesamt (the German Federal Environmental Agency) aims to provide the substantial body of data necessary to fully evaluate the role and structure of a possible broad-scale management system which could supplement the existing regime of protection of ASPAs. Such an area-wide system would act to minimise hazards resulting from the cumulative effects of diverse human activities in the area.

This three-year research project is currently being carried out by Dr. Hans-Ulrich Peter and others at the Institute of Ecology, University of Jena, Germany.

The project depends to a large extent on successful cooperation between scientists and the memberstates represented on Fildes Peninsula. Currently_German, Chilean, Chinese, and Russian scientists are already co-operating in the collection of biological and environmental information on Fildes Peninsula and Ardley Island. This kind of cooperation should be extended, further consultations should take place before at the end a draft of a **management plan** for **Antarctic Specially Protected** or **Managed Areas** could be prepared. Therefore Germany will appreciate active support and cooperation by other states, especially those concerned by this project.

The following summary of the project is submitted for general information.

2. Summary of the Research Plan

2.1. Background

More than 20 years of ecological research work carried out by German, Chilean, Chinese, and Russian scientists on Fildes Peninsula ($62^{\circ}12'$ S, $58^{\circ}58'$ W, area about 20 km²) and Ardley Island ($62^{\circ}13'$ S, $58^{\circ}56'$ W, see Fig. 1) has provided an extensive data pool of long-term seabird monitoring, life history studies, GIS mapping of geographical, geological and biological features, and some environmental monitoring. The project will for the first time integrate all relevant data in a consistent and complete way for comparison with new data.

To evaluate what aspects of the study area are worth managing, **protection categories** will be combined with **quality criteria** (e.g. ecological importance, diversity, special features, stability or the degree of interference in the area). An **environmental risk**

assessment will include the documentation of possible **impacts** and their intensity on a spatial and temporal scale. Besides all human activities, **natural processes**, **the biological variability and viability as well as** the **urgency for protection** will be discussed.

2.2. Data collection

Between 2003/04 and 2005/06, a survey will be carried out covering the environmental situation on land and in the coastal parts of Fildes Peninsula and Ardley Island, the frequency and distribution of fauna and flora, and the impact of station logistics (including helicopters, planes, and ships), research, and tourism on indicator species. Additionally, station members will be interviewed about their views of environmental management in the area.

Environmental situation on land and in the coastal zones

Besides the information collected within COMNAP, there is still a need for more quantitative data on human impact on the environment of Fildes Peninsula and Ardley Island. Therefore, historical and actual waste grounds and present **waste management** techniques will be documented in detail. The entry of organic material into the area will be registered.

There is a special interest in the **spatial and temporal use of the roads, paths**, and lanes outside the official network, by scientists and station personnel. Major construction work in stations will be documented and possible adverse effects discussed. **Flight activities** by airplanes and helicopters will be recorded over the next three field seasons. Similar information will be collected for all **ship movements** in the Maxwell Bay, and also zodiac and boat use for short transport operations will be recorded.

Frequency and distribution of fauna and flora on land and in the coastal areas

All **bird breeding sites** of penguins, skuas, Kelp Gulls, Antarctic Terns, Southern Giant Petrels, Sheathbills, cormorants, Cape Petrels and storm petrels will be mapped, using GPS and GIS. Additionally, **counts at seal resting and breeding sites** will be carried out. **Vegetation** will be **mapped**, concentrating on the two flowering plants *Deschampsia antarctica* and *Colobanthus quitensis*, the main lichen and moss communities as well as introduced plant species.

Impact of station logistic, research, and visits on indicator species

Changes in breeding pair numbers, breeding success and the **distribution** of selected bird species in areas of human activity can be used for the impact assessment. There already exists a useful body of data for penguins, skuas, and Southern Giant Petrels, showing considerable population fluctuations in certain breeding sites partly caused by human impact. Especially, disturbed giant petrels changed their breeding sites to areas of low human activity. However, environmental parameters like variable food availability and weather conditions are also in need of assessment in relation to human impacts.

For the establishment of minimum distances to be kept by humans in order to avoid disturbing breeding or resting sites, **behavioural changes** of animals (e.g. escape behaviour, aggression levels, reduced resting time due to human disturbance) are considered as very important indicators. Additionally, **physiological data**, such as heart

rate and hormone level changes, can be used for the analysis. Animals living close to frequent human activities will have partly modified their behaviour through habituation, but it has still to be estimated to what extent this has happened. Studies have been carried out on Southern Giant Petrels and skuas in areas with different human disturbance levels on Fildes Peninsula and Ardley Island, and results will be included in the assessment.

The **impact on vegetation** by pedestrians and vehicles can also be seen in different parts of the study area but have not so far been systematically documented. Other potential impacts on the environment include damage to important geological and geomorphologic features.

As field ecologists have spent a relatively long time studying the wildlife of the area, the intensity of **research activities** will be spatially and temporally **assessed**. Visiting activities from scientists and station staff in their leisure time should also be considered.

Impact of tourism on indicator species on land and in coastal areas

Information on tourism, such as **numbers, temporal and spatial distribution of tourists** on land, and their diversity of activities are essential factors for the environmental risk assessment. Pros and cons will be assessed in the light of further development of the tourism in the region.

Interviews

The presence of stations and scientific groups from different nations on Fildes Peninsula and Ardley Island results, for most activities, in international co-operation in logistic and science activities. All stations consist of both members with short- and long-term experience in Antarctic and many of the station staff have repeatedly visited the study area, and are thus aware of changes in the environment and station management. **Interviews about individual knowledge and perception of the environmental situation** could facilitate management recommendations that are supported by a large number of the people working and living on Fildes Peninsula and Ardley Island all the year round.

2.3. Data management

All spatial and temporal data will be stored in **databases of ArcGIS**. GIS layers will include topographical information from the King George Island GIS Project (KGIS), Chinese research work and German updates. Maps of fauna and flora will be constructed for the first time for the whole study area, showing selected bird species breeding sites, seal sites, and vegetation cover. The extent of human activities will be shown in maps of waste deposits, transportation, visitation and impact levels. Sites protected already and new 'sensitive' parts of the study area will be described, with all necessary site-specific information.

2.4. Use of data sets

During the project the following proposals will be discussed:

Prognoses

According to the actual data sets of station use, tourist development, and human activity on Fildes Peninsula and Ardley Island, prognoses for **future developments** will be presented.

Recommendations of suitable monitoring mechanisms

A regular and comprehensive monitoring of indicator parameters should be established. Particularly, areas with cumulative effects from different human activities such as scientific and logistic work near stations, tourism and aircraft use need to be looked at in greater detail. It might be useful to form a **co-ordination group** consisting of station leaders, experts on logistics and scientists based on Fildes Peninsula and Ardley Island, taking responsibility for all monitoring and management activities in the area. This group could be supervised by an Intercessional Contact Group within the framework of the CEP.

Guidelines for logistic operations

Guidelines on flight routes and heights for aeroplanes and helicopters are in need of revision, in co-operation with the active Parties to the Protocol of Environment Protection to the Antarctic Treaty. If necessary, guidelines for **shipping** operations could also be discussed. Recommendations for **land vehicle use** and maintenance of roads and paths could be developed.

2.5. Workshop

The project needs an intensive co-operation of all nations based at Fildes Peninsula and Ardley Island during the data analysis and decision making process. Therefore, a **workshop** is planned to be held at the end of the final field season in 2006 **to integrate all national parties** for the presentation of the results and the discussion of necessary management steps.

2.6. Management plans for the designation of ASPAs or ASMAs

Based on the data collected during the project, the necessity for increased management in the study area will be assessed. Existing conflicts of interest between station operations, scientific work, tourism and environmental protection could possibly be minimised or avoided by designing Antarctic Specially Protected or Managed Areas on Fildes Peninsula and Ardley Island. According to Art. 5 (3) of Annex V of the Environmental Protocol to the Antarctic Treaty, the designation requires the **proposal of management plans**.

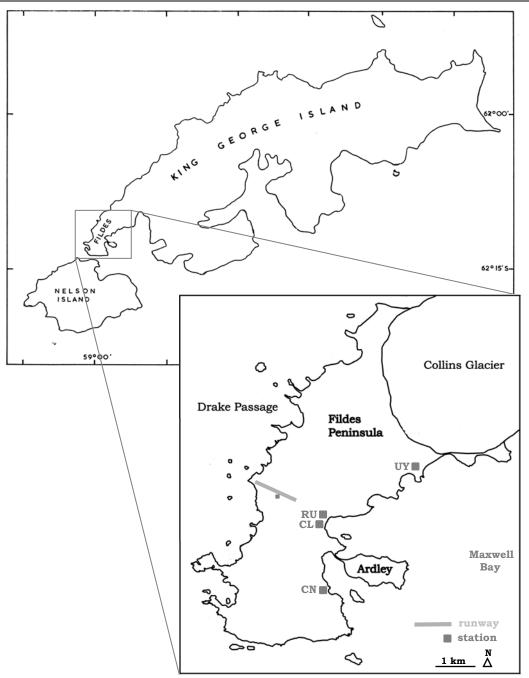


Figure 1. Map of King George Island with the Fildes Peninsula and Ardley Island.

Appendix 8 b



Progress Report on the Research Project

"Risk assessment for Fildes Peninsula and Ardley Island and the development of management plans for designation as Antarctic Specially Protected or Managed Areas"

Submitted by Germany

1. Introduction

At CEP VII Germany introduced IP 005, "Research Project "Risk assessment for the Fildes Peninsula and Ardley Island and the development of management plans for designation as Antarctic Specially Protected or Managed Areas"" at the south-western part of King-George Island. It summarised the progress of an ongoing three-year project to provide data to fully evaluate the role and structure of a possible broad-scale management system on Fildes Peninsula and Ardley Island. The project is being carried out by scientists of the Polar and Bird Ecology Group at the Institute of Ecology, University of Jena, Germany.

Furthermore, the project can be seen as a result of the joint Inspection programme conducted by the United Kingdom and Germany in the Antarctic Peninsula area during

January, 1999. As pointed out in WP 23 / XXIII ATCM under chapter "General remarks and conclusions", lit. ix "Concentration of facilities: King George Island" the problems at Maxwell Bay were already recognized and described as "unique in Antarctica". Therefore the recommendation was given that "In this respect consideration could be given towards further enhancing co-operation for example in logistic support, consistency in waste management procedures and a critical examination of scientific programmes to optimise productivity and minimise duplication.".

With this paper Germany presents a further progress report which includes a **summary** of the activities carried out during the last two field seasons (2003/2004 and 2004/2005) and which gives an overview of planned activities at the next season.

2. Update

2.1. Environmental Information

The following assessments have been carried out during the last two field seasons to record the spatial and temporal extent of human activities:

The **historical and actual waste grounds** of Fildes Peninsula and Ardley Island were mapped between December and March in each season (**figure 1** consists of a distribution of different kinds of waste in the area). In this context hazardous material, large quantities of wood, plastic and metal and other objects were found not only close to human infrastructure but also further afield. Stranded material was most common, followed by deposits and wind-drifted material. The majority of waste was classified as originating from earlier years. Furthermore, actual oil leakage and entry of organic material were documented. The mapping of waste ground included the assessment of present management techniques at all stations on site.

Major construction activities were noted. These included for instance the establishment of a church by Russia in 2003/04 or the construction of an aircraft parking area at the existing runway on Fildes Peninsula by Chile in 2004/2005. This involved also the establishment of new vehicle and pedestrian lanes. As a consequence of these activities local environmental impacts on vegetation, breeding habitats and behaviour of birds were recorded.

Most **land**, air and sea traffic around the Fildes Peninsula was assessed for the first time during both field seasons by measuring frequencies and localities. This assessment included:

- The registering of road traffic between and in the stations. Road traffic consisted of heavy vehicles used for fuel and cargo transports or construction work as well as cars used by station personnel and visitors. Whereas land traffic occurred, during summer, on a daily basis on existing roads between stations, off-road drives have been recorded very seldom.
- The registering of air-traffic routes and altitudes of aeroplanes. In this activity, flights of aeroplanes such as Hercules C-130, Twin Otter, Beechcraft Kingair, Dash 7 and helicopters of various types were documented (for an example of helicopter flights in 2003/2004, please note **figure 2**). Among other things, some aircraft over-flights of

ASPA 150 *Ardley Island* were observed below the altitude of 300 m. The Management Plan of ASPA 150 states that "... Helicopter should not land on or overfly this island below 300m altitude. Aircraft landing at and taking off from Teniente Marsh airfield should avoid overflying the island. ...".

• Furthermore, information about most **ship movements** in Maxwell Bay was collected. During each summer season more than fifty entrances of supply, tourist, research and military ships and yachts were recorded. Supply vessels made up the majority of entrances to the bay, followed by tourist vessels.

2.2. Biological Information

Bird breeding sites of penguins, skuas, Antarctic terns, kelp gulls, southern giant petrels, sheathbills, cape petrels and storm petrels were mapped each season by using GPS/GIS (**figure 3** shows a preliminary summary of these sites mapped in season 2004/2005). Of particular interest were changes in breeding pair numbers, breeding success and the distribution of selected bird species in relation to near-by human activities.

Furthermore, summer counts at **seal resting sites** were carried out, and winter station personnel of the Russian base collected records of **seal breeding sites**.

In 2004/05, a vegetation mapping was initiated to assign sensitive areas on Fildes Peninsula and Ardley Island. According to a literature review, dominant flowering plants, moss and lichen associations have been used for the classification. This work has been supported by Korean plant specialists from King Sejong Station.

2.3. Other Information

In 2003/04, a **peninsula-wide survey of geological-paleontological sites** was conducted to update published fossil data and look for a possible adjustment of the boundary of the existing ASPA 125.

As announced in IP 005/CEP VII, a **questionnaire** was distributed among the station personnel (technical and scientific staff) of the Chilean, Chinese, Russian and Uruguayan Station. The participants responded very positive to this activity. This survey assessed individual knowledge of environmental issues in the Antarctic, the spatial and temporal land use outside the stations during free time especially in terms of wildlife visits. Of interest were opinions on existing or hypothetical scenarios of future leisure and tourist activities in the area that could have or have potential negative impacts on fauna and flora. Furthermore it was looked into improvements of presenting scientific and environmental information to station members by brochures or lectures on side.

All spatial and temporal data were stored in **databases of ArcGIS**. The data sets include topographical information gathered **in co-operation with the King George Island GIS Project** (an international co-operation project under German leadership, <u>http://www.geographie.uni-freiburg.de/ipg/forschung/ap3/kgis/</u>). Biological and environmental data with detailed auxiliary information will be the major new contribution to existing data sets.

2.4. Scientific Co-operation

From the beginning, it was pointed out that the success of this project will depend to a large extent on the co-operation between scientists and other representatives of the Antarctic Treaty Parties on site. Therefore co-operation between the Parties plays an important role in the whole project.

First of all, as already mentioned above, a survey of individual perception and knowledge of local environmental issues carried out among station members was supported by all participants of the survey working on Fildes Peninsula and Ardley Island.

Furthermore, the active field work co-operation was supported by scientists of Chile, Russia and the Republic of Korea. This support was an essential contribution for an effective census of breeding and resting bird and seal populations. In addition, the project was introduced to Chinese and Uruguayan station personnel.

At the same time with these activities in the south-western part of King George Island, the Brazilian Antarctic Programme carried out similar assessment and management work in ASMA 1 in Admiralty Bay, King George Island. This work was jointed with the present research project for an active information exchange and ongoing discussions about monitoring criteria and practise.

2.5 Scientific Liaison in the field

During the last CEP-Meeting several members expressed their support for, and indicated that they would willingly assist Germany in this project (see paragraphs 180 and 181 of the CEP VII Final Report). On this basis it was agreed informally to establish a liaison group consisting of those members who are represented with stations or field huts on Fildes Peninsula and Ardley Island or in the near neighbourhood of these areas. It was agreed that the objectives of this liaison group should be to exchange information on the progress of the project and to involve all members who are willing to assist Germany in this project.

The following terms of reference for the work of this liaison group were adopted:

- 1. Exchange information of activities in the areas and of the progression of the project.
- 2. Identify those members who have an interest to participate in and assist the research project and / or who carry out similar research projects
- 3. Involve them specifically in the research project. This may mean cooperation
 - a) between the German scientists and station leaders on site
 - b) with scientists of similar projects.

Other forms of co-operation could also be discussed.

- 4. Discuss and comment the circulated drafts of Management Plans, Guidelines and Codes of Conduct.
- 5. Finalize and submit a "Fildes Peninsula and Ardley Island Antarctic Specially Managed Area (ASMA) Management Package" to CEP IX (2006).

Currently, there are fifteen participants of eight Antarctic Treaty Parties in that coordination group. IAATO and ASOC are joining it as well. It should be underlined that this liaison group is an informal group which aims to ensure and improve the necessary exchange of information and co-ordination during the research project and at an early stage of the development of proposals for the intended management measures. The group will not anticipate or replace an Intercessional Contact Group which should be established, according to the rules of the CEP, after presentation of a draft Management Package at CEP IX (see in detail under item 4).

3. Planned Field Work Activities in 2005/06

3.1. Environmental Information

Regarding the drafting of the management package, all relevant assessments of waste and fossil sites have been finished. Nevertheless, the documentation of actual environmental impacts will be continued also in 2005/2006. This shall ensure that the data will provide an adequate basis for the development of the upcoming management measures.

The same applies to the documentation of land, sea and air traffic as well as to the assessment of environmental impacts caused by further construction activities on Fildes Peninsula. Although, the main data necessary for the development of appropriate management measures have been collected, this work will continue also in the next summer season in order to achieve a more comprehensive and substantive baseline.

3.2. Biological Information

Also, in the season 2005/06, bird breeding sites especially penguins, skuas, southern giant petrels and storm petrels will be monitored by using GPS and GIS. This monitoring will occur in close co-operation with scientists from on-site stations. Furthermore, the breeding success of selected species will be recorded within the long-term monitoring programmes. The census work according to the "standards methods" of the "CCAMLR Ecosystem Monitoring Program" will continue, independently of the development of appropriate management and protection measures, in order to obtain long-term data sets for the analysis of human impacts. In addition, counts at seal resting sites will be continued in order to gain information on inter-annual variation. The German researchers will complete the vegetation mapping on Fildes Peninsula in co-operation with scientists of the Republic of Korea.

3.3. Other Information

Last but not least, the interviews with station personnel and scientists will be continued to obtain a broader picture of the environmental needs on site. In this framework, the main work will be concentrated on new station members and visitors.

4. Further Steps Regarding the Development of a Proposal for a Management Package

The intended development of proposals for new management measures and for the review of the existing regime on Fildes Peninsula and Ardley Island can only take place

in close co-operation with all Parties represented in that area. This co-operation includes not only joint work and exchange of information between scientists, station leaders and personnel on site, but also a common and agreed approach of the represented Parties and their responsible representatives in the CEP. To ensure such a co-ordination and cooperation the following steps are intended:

A) First of all, the GPS/GIS data on waste, fossil, wildlife breeding and resting sites, the spatial and temporal extent of human activities and the questionnaires will be analysed (especially in terms of important management consequences). The results will be the basis for an environmental risk assessment in order to develop a proposal for the management package. In doing so it will be considered that several CEP-representatives recommended during the presentation of the project to take the "Deception Island Antarctic Specially Managed Area (ASMA) Management Package" (presented by Argentina, Chile, Norway, Spain, United Kingdom and United Stated as WP 013 at CEP VII) as a model for the development of an accordingly Management Package for Fildes Peninsula because of a lot of similarities, especially regarding the involvement of several Antarctic Treaty Parties represented in the area. Therefore, the proposal for such a package for Fildes Peninsula will include the following items:

a) Establishment of a new Antarctic Specially Managed Area

Fildes Peninsula and Ardley Island have become areas with increasingly diverse human activities in recent decades. To avoid or reduce the risk of interference and minimise environmental impacts, planning and co-ordination of the existing and future activities could be strengthened by a designation as an ASMA. The area should comprise the whole of Fildes Peninsula and Ardley Island and should furthermore include small islands in the vicinity of the peninsula which hold important seabird concentrations.

b) Revision of Antarctic Specially Protected Areas

The existing ASPA 150 *Ardley Island* and ASPA 125 *Fildes Peninsula* are currently under protection but require a revision of their management plans before December 2005 (according to Measure 3, XXIV ATCM 2001). In this context the research project could provide an useful contribution in order to achieve the implementation of this Measure. New scientific data also suggest that ASPA 125 should be extended.

c) Establishment of a Zoning System

Similar, as in the McMurdo Dry Valleys management plan, a zoning system could be included in the management package for Fildes Peninsula and the surrounding islands. This could support specific management measures by restricting or reducing access to sensitive wildlife concentrations and could facilitate logistic and management activities within station areas.

d) Code of Conduct

The Code of Conduct will outline all management activities within the ASMA. It will give detailed information on the access to the area, activities, installations, waste management, scientific practise and environmental issues.

e) Guidelines for Visitors and Station Personnel

The high number of stations and the growing tourism activities within the Fildes Peninsula region require a revision of control mechanisms. Recommendations of spatial and temporal area use could help to minimize cumulative effects on wildlife. The results of the interviews of station members and visitors will be incorporated into these guidelines.

f) Long-term Monitoring Activities

As announced in IP 005/CEP VII, the scientific data sets obtained from this project will be analysed to give prognoses for future human developments in the Fildes Peninsula region. A regular and comprehensive monitoring of set indicators will be required to assess anthropogenic activities and their impacts on the local ecosystem in the long term.

g) Air, Sea and Land Traffic Recommendations

Recommendations for flight routes and heights for aeroplanes and helicopters should be revised under consideration of recent scientific investigation in wildlife concentrations. If necessary, further recommendations for shipping operations could also be developed. Furthermore, recommendations on land vehicle use and maintenance of roads and paths should be discussed.

B) Thereafter, a workshop about "Human impact on terrestrial habitats in the Antarctic" will be held at the 22nd International Polar Conference in Jena, September 2005.

This workshop aims to join Antarctic scientists and station operators to discuss actual human impacts of logistics, science, and tourism on Antarctic fauna, flora and terrestrial ecosystems. Workshop participants will present varies methodological approaches and results of recent environmental impact assessments. Current management practise and possible advances will be discussed. Within the workshop the results of this project will also be presented and discussed. For further information please visit the webpage http://www.uni-jena.de/22nd_International_Polar_Meeting-lang-en.html.

C) As a third step, the proposal for a draft management package will be distributed among co-ordination group members and other involved representatives of Antarctic Treaty Parties. A discussion of this draft will take place via e-mail, firstly.

D) Following this discussion a workshop will be held on Fildes Peninsula, presumably in February 2006. The aim of this workshop is to ensure intensive co-operation during the data analysis and decision making process involving all Antarctic Treaty Parties represented at Fildes Peninsula and Ardley Island. During this workshop the environmental risk assessment, carried out in the present research project, will be presented. All participants will be invited to discuss the draft management package. It is intended to finalize it in order to submit it to CEP IX.

5. Announced Time Schedule

07 - 09/2005	Development of a proposal for a draft management package based on the analysis of field work data from 2003/2004 and 2004/2005
09/2005	Workshop in Jena
11/2005 - 01/2006	Circulation of the proposal for a draft management package and call for comments
12/2005 - 02/2006	Third field work period
02/2006	Workshop on Fildes Peninsula, King George Island
04/05/2006	Submission of the draft management package for consideration by CEP IX

Attachments: Fildes Peninsula – Figure 1. atcm28_att070.pdf Fildes Peninsula – Figure 2. atcm28_att071.pdf Fildes Peninsula – Figure 3. atcm28_att072.pdf

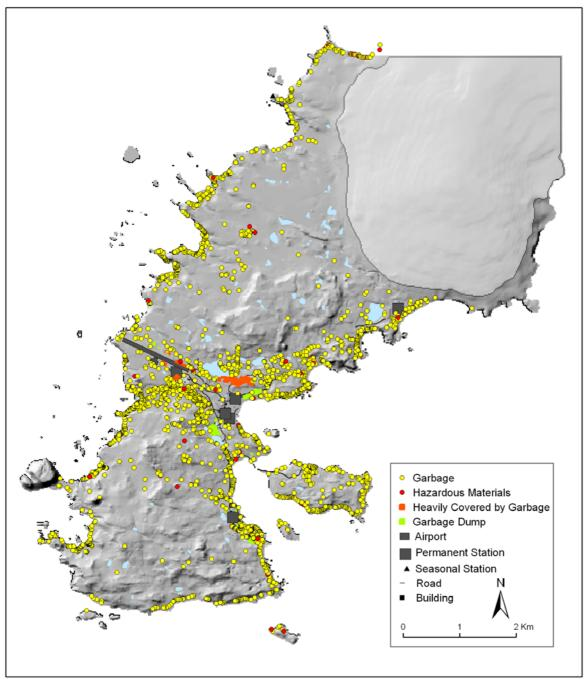


Figure 1. Waste assessment on the Fildes Peninsula and Ardley Island carried out between 2003 and 2005 (2379 locations).

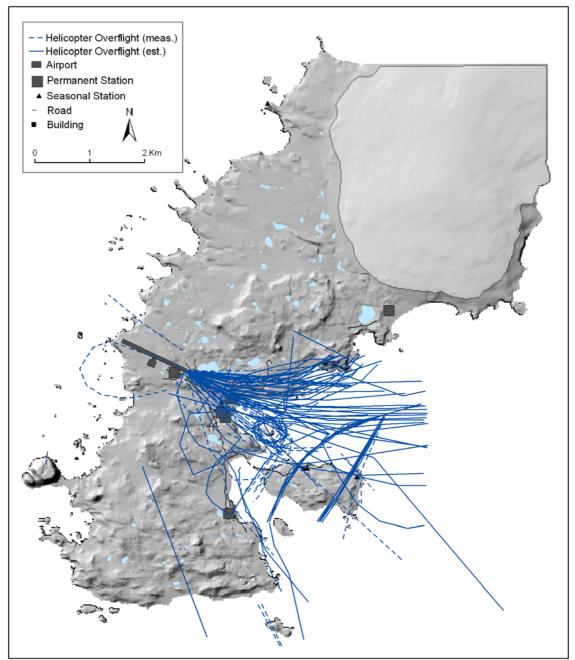


Figure 2. Assessment of helicopter over-flight activities in 2003/04 using a Range Finder GPS system. Measurements were taken from different positions on the Fildes Peninsula and Ardley Island and aircraft flight routes were followed as long as possible (measured: at least two data points per flight, estimated: less than two measurements taken).

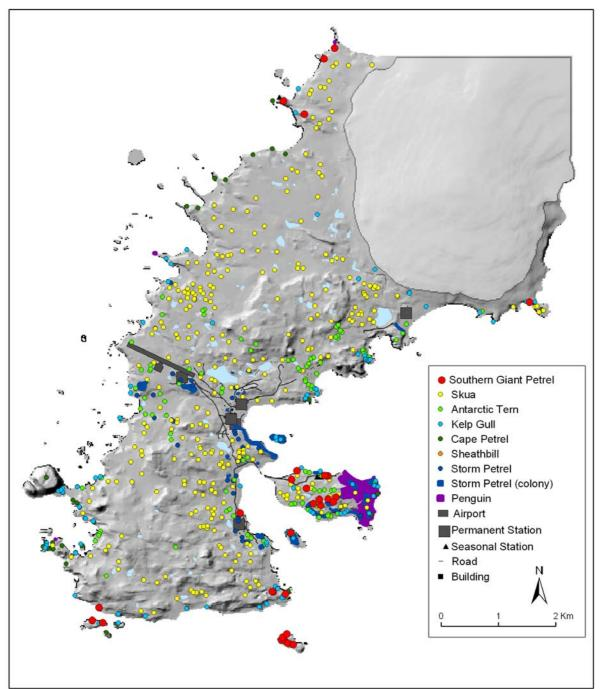


Figure 3. Preliminary summary of bird breeding sites on the Fildes Peninsula and Ardley Island. Graphic represents 1. Southern Giant Petrels *Macronectes giganteus* colonies, subcolonies or single nests, 2. Brown, South Polar Skuas and mixed pair nests (*Catharacta antarctica lonnbergi, C. maccormicki*), 3. Antarctic Terns *Sterna vittata* colonies, 4. Kelp Gulls *Larus dominicanus* colonies and single nests, 5. Cape Petrels *Daption capense* colonies, 6. Sheathbills *Chionis alba* nests, 7. Wilson's and Black-bellied Storm Petrel nests and colonies (*Oceanites oceanicus, Fregetta tropica*) so far mapped only in station surroundings, 8. Adélie, Chinstrap and Gentoo penguins colonies (*Pygoscelis adeliae, P. antarctica, P. papua*).

Appendix 8 c



WP 22

Agenda Item:CEP 7Presented by:Brazil,
China,
Germany,
Korea
Republic
of, Russian
Federation
Original:

"Possibilities for environmental management of Fildes Peninsula and Ardley Island". Proposal to establish an intersessional contact group

"Possibilities for environmental management of Fildes Peninsula and Ardley Island"

Proposal to establish an intersessional contact group

submitted by

Brazil, China, Germany, Korea and Russia

Introduction

At CEP VII Germany introduced IP 005, "Research Project 'Risk assessment for the Fildes Peninsula and Ardley Island and the development of management plans for designation as Antarctic Specially Protected or Managed Areas'". This paper described a three-year research project (2003 – 2006) to provide data to fully evaluate the role and structure of a possible broadscale management system on Fildes Peninsula and Ardley Island. The project has been carried out by scientists of the Polar and Bird Ecology Group at the Institute of Ecology, University of Jena, Germany. Several CEP members expressed their support for the proposal, and indicated that they would willingly assist Germany in the project.

At CEP VIII Germany introduced IP 016, "Progress Report on the Research Project "Risk assessment for Fildes Peninsula and Ardley Island and the development of management plans for designation as Antarctic Specially Protected or Managed Areas"". This paper provided an update on the project, noting the excellent co-operation of other Parties in the area through an informal co-ordination group. Germany also indicated its intent to submit a draft ASMA plan for consideration at CEP IX.

At ATCM XXVIII, "Germany agreed that prior to tabling a draft Management Plan for Fildes Peninsula and Ardley Island (King George Island) and following a proposal by Chile an International Working Group should be established, composed of those Parties with stations and/or huts in the area, Parties with an interest in the area as well as Observers to the Antarctic Treaty. This group will discuss the issues related to the Draft Management Plan. With this purpose, Germany will carry out two international workshops, one in September 2005 and another one in January/February 2006, in order to convene the participants on this issue" (Final Report of ATCM XXVIII, para. 90).

Both workshops mentioned in the preceding paragraph have been carried out. The first took place at the University of Jena (Germany) in September 2005, where participants appreciated the work undertaken and expressed support for the intention to develop effective management tools for the region. The outcome of the workshop is summarized in *Appendix 1* to this Working Paper. The following deals with the second workshop.

1. The King George Island Workshop

1.1 General

The second workshop was convened by the Federal Environmental Agency and the Federal Ministry of the Environment of Germany, from 30 January to 3 February 2006. It was hosted by the Russian Arctic and Antarctic Research Institute, St Petersburg, Russia, at Bellingshausen

Station on King George Island, which provided excellent facilities. All participants appreciated the hospitality and the agreeable atmosphere of the meeting.

Transport was generously supported by Norwegian, Chilean and US Antarctic tour operators. Their assistance as well as the personal engagement of individuals within these companies contributed to a great extent to the success of the workshop.

The workshop was attended by government representatives, scientists, and station leaders of eight Antarctic Treaty Parties, as well as representatives of ASOC and IAATO and other non-governmental organizations.

1.2 Main Findings and Recommendations

At the workshop, possible management approaches for the Fildes Peninsula Region (including Fildes Peninsula, Ardley Island and other adjacent smaller islands) were discussed; among others a Fildes Region ASMA, a zoning system without ASMA designation, the extension of ASPA Nr. 125, special guidelines for station activities, science and tourism, the possibility of a Maxwell Bay ASMA and as well the option of no changes in the current system.

There was general agreement among all participants that:

- the Fildes Peninsula Region needs a multiple use management system and
- <u>an ASMA for the Fildes Peninsula Region</u> would provide the most comprehensive approach for managing the area.

It was recommended that further discussion on such a management system should include all Parties with stations and/or huts in the area, Parties with an interest in the area as well as Experts and Observers to the Antarctic Treaty.

The findings of the workshop, the list of the participants and the work programme are attached as *Appendix 2* to this Working Paper.

2. Conclusion

In order to formalize the discussion process on a management system for the Fildes Peninsula Region, a single **Intersessional Contact Group** should be established by the CEP. This group should collect management concepts of various Parties on a broad basis, and should discuss possible management approaches that will include among others, visitor guidelines as a practical tool, and the possibility of designing the Fildes Peninsula Region as an ASMA. For this Intersessional Contact Group the following **Terms of Reference** are proposed:

- 1) Discuss the future preparation of a draft Management Plan, for the possible designation of the Fildes Peninsula Region as an ASMA considering any revision of Management Plans for the ASPAs involved (No. 125 and 150).
- 2) Consider in its work in particular the findings of the King George Island Workshop.
- 3) Examine in cooperation with CCAMLR the possibility to include marine components in the referred Management Plan.
- 4) Consider the possibility to set up an integrated web based information system in order to allow for input of all scientific, tourist and logistic activities in the Fildes Peninsula Region, and to this end cooperate with SCAR, IAATO and COMNAP.
- 5) Submit an advance report of the mentioned discussion about the preparation of the draft Management Plan to CEP X."

Outcome of the Workshop 'Human impact on terrestrial habitats in the Antarctic' held at the 22nd International Polar Meeting

23 September 2005, Jena, Germany

The workshop joined researchers from twelve nations currently working on human impact studies in the Antarctic and sub-Antarctic. It offered a platform for a comprehensive and profound meeting of experts on current human impacts in the Antarctic and sub-Antarctic.

After a brief opening address by a representative of the Federal Foreign Office, Germany 18 presentations were given and discussed in the course of one day (see program below).

Peter Convey gave a research overview regarding alien terrestrial organisms in the Antarctic. Although few impacts are visible in the environment, there is a strong lack of basic survey and monitoring data. He stated an urgent need for the establishment of monitoring programs and measures to mitigate the risk of introduction of such organisms by the movement of people and cargo. Kevin Hughes presented results from responses of Antarctic soil micro-organisms to oil contamination. Microcosm experiments showed that oil degradation increased to the greatest extent with a treatment combination of bioaugmentation and biostimulation.

Enn Kaup summarised studies of sewage flow and waste dispersal into Antarctic lakes between the 1970s and 90s. Impacts were evident in the vicinity of stations including increases in salinity and nutrient levels. In recent years, research and environmental monitoring activities of the Russian Antarctic Expedition focussed on these and other human impacts which Maria Gavrilo outlined in the workshop.

After Michaela Mayer had given a special overview of the development of tourism in Arctic and Antarctic, three speakers reported on human impacts on the sub-Antarctic islands. Sally Poncet provided an insight into the monitoring program for the South Georgian Islands Albatross and Prion where interactions between visitors, fur seals and wandering albatrosses are evident. Marienne de Villiers summarised a variety of human impacts and presented current management activities to reduce or eliminate them on the Prince Edward Islands. Finally, experimental and observational disturbance studies on penguins of Macquarie Island were undertaken and presented by Nick Holmes.

Then, several presentations followed dealing with studies being conducted on King George Island. Rolf Weber informed about the Brazilian research network for assessing impacts around Ferraz Station in Admiralty Bay. This large multidisciplinary study runs since 2002, joining 15 research groups. A Chinese-German co-operation project on the impacts of station food and garbage on skuas at the Fildes Peninsula was presented by Wang Zipan. Preceding the vegetation mapping on the Fildes Peninsula in 2003/04, South Korean researchers produced a GPS/GIS-map for the vegetation around King Sejong Station on Barton Peninsula – an overview was given by Ji Hee Kim. Dmitry Vlasov reported results of a survey on fungi conducted on the Fildes Peninsula, Ardley and Nelson Island that covered rock, soil and building material.

To open the last session of the workshop, Rod Downie provided an insight into the development of the ASMA management package of Deception Island. This package was the result of an intensive international co-operation over several years. In the Fildes Peninsula Region, a similar approach could be used. The German research project 'Risk assessment for the Fildes Peninsula and Ardley Island and the development of management plans for designation as Antarctic Specially Protected or Managed Areas' was presented by Hans-Ulrich Peter, Osama Mustafa, Christina Büsser and Simone Pfeiffer. In a final podium discussion, preliminary results of the research project, a risk assessment and management ideas for the Fildes Peninsula were discussed constructively. The participants strongly appreciated the work undertaken and supported the intention to continue with the research and to develop an effective management of the region.

Workshop Program

08:30 - 08:45	Opening of the workshop, introduction
08:45 - 09:05	<i>Peter Convey, Cambridge/UK:</i> How vulnerable are Antarctic terrestrial ecosystems to biological invasions?
09:05 - 09:25	<i>Kevin Hughes & Bethan Stallwood, Cambridge, Bangor/UK:</i> Oil spills in Antarctic terrestrial environments – the impact on soil microorganisms
09:25 – 09:45	<i>Enn Kaup, Tallinn/Estonia:</i> Human impacts in catchments and lakes of Schirmacher, Thala and Larsemann oases
09:45 - 10:15	Coffee break
10:15 - 10:35	<i>Maria Gavrilo & Victor Pomelov, St.Petersburg/Russia:</i> Environmental activities of the Russian Antarctic Expedition
10:35 - 10:55	Sally Poncet, Falkland Islands (Islas Malvinas): Albatross and Prion Islands, South Georgia: a management challenge
10:55 – 11:15	Michaela Mayer, Bremen/Germany: Environmental impacts of Polar tourism
11:15 – 11:35	Marienne De Villiers & John Cooper, Cape Town/South Africa: Human impacts at the sub-Antarctic Prince Edward Islands
11:35 – 11:55	Nick Holmes & Melissa Giese, Hobart, Kingston/Australia: Investigating the variation in penguin responses to human activity on Macquarie Island
11:55 – 13:30	Lunch break
13:30 – 14:00	Rolf Weber, Cristina Engel Alvarez, Antonio Batista, Martin Sander et al., São Paulo, Vitória, Santa Cruz do Sul, Rio de Janeiro, Rio Grande do Sul, Porto Alegre, Viçosa/Brazil: Environmental assessment in the vicinity of Cmte. Ferraz Station (Brasil), Admiralty Bay, King George Island – Concepts and achievements in an integrated methodology

14:00 – 14:15	Wang Zipan, Hans-Ulrich Peter & Anne Froehlich, Shanghai/China Jena/Germany: Impacts of station garbage on the diet of Antarctic Skuas on Fildes Peninsula of King George Island
14:15 – 14:35	Ji Hee Kim & Hosung Chung, Ansan/Korea: A baseline survey for long-term monitoring of terrestrial vegetation around King Sejong Station, King George Island
14:35 – 14:55	Dmitry Vlasov & Vycheslav Krylenkov, St. Petersburg/Russia: Mycobiota of the Antarctic Polar Stations area on the King George Island
14:55 - 15:15	<i>Rod Downie, Cambridge/UK:</i> Deception Island- a trailblazer in Antarctic site management
15:15 – 15:45	Coffee Break
15:45 – 15:50	<i>Hans-Ulrich Peter, Jena/Germany:</i> Risk assessment for Fildes Peninsula and Ardley Island and the development of management plans for designation as Antarctic Specially Protected or Managed Areas – a short introduction
15:50 – 16:10	Osama Mustafa, Christina Büsser, Simone Pfeiffer & Hans- Ulrich Peter, Jena/Germany: Mapping of traffic activities on Fildes Peninsula and Ardley Island – methods and results
16:10 - 16:30	Christina Büßer, Uwe Grunewald, Tiemo Kahl, Osama Mustafa, Simone Pfeiffer & Hans-Ulrich Peter, Jena/Germany: Environmental data and human activities on Fildes Peninsula and Ardley Island
16:30 – 16:45	Hans-Ulrich Peter, Christina Büsser, Osama Mustafa & Simone Pfeiffer, Jena/Germany: Biological data and risk assessment (Fildes Peninsula and Ardley Island)
16:45 – 17:10	Simone Pfeiffer, Christina Büsser, Osama Mustafa & Hans- Ulrich Peter, Jena/Germany: Possible elements of a drafts Management plan for the south- western part of King George Island
17:10 - 18:00	Discussion and conclusions

Appendix 2

Workshop

"Possibilities for Environmental Management of Fildes Peninsula and Ardley Island"

3 February 2006

Findings

- (1) There was general agreement among all participants that the Fildes Peninsula Region (including Fildes Peninsula, Ardley Island and other adjacent smaller islands) needs a multiple use management system.
- (2) There was also a consensus amongst participants that an ASMA for the Fildes Peninsula Region would provide the most comprehensive approach for managing the area.
- (3) Some participants suggested that from their point of view it would be better to have a 'step by step approach', namely to start with the development of guidelines, followed by a zoning system and finally by a Management Plan for a Fildes Peninsula Region ASMA.
- (4) Some participants suggested a Maxwell Bay ASMA would provide a more comprehensive ecosystem approach in order to include the marine components.
- (5) The Management Plan for the Fildes Peninsula Region could be incorporated into a future Maxwell Bay Management Plan if appropriate.
- (6) It was noted that further ASPAs in the Fildes Peninsula Region may be needed. Results of recent scientific research could be reflected in the revision of existing ASPAs.
- (7) From a practical point of view, there was strong support to have information readily available at stations in order to provide information to visitors, station residents and to coordinate activities. This information should also be used for educational purposes prior to arrival.
- (8) In addition, it was suggested that an integrated web based information system would allow for input of all scientific, tourist and logistical activities in the Fildes Peninsula Region.
- (9) Some participants stressed the lack of implementation of already existing guidelines and recommendations within the Antarctic Treaty System.
- (10) Concerns were raised that not all parties present in this area were represented in the discussions at the workshop. The participants would welcome the participation of all parties with stations or huts in the Fildes Peninsula Region in the discussion process.

Recommendations from the workshop

- Participants were asked to provide their governments with the findings of this workshop. Interested parties will jointly table a paper to the next ATCM containing the summary and the recommendations of this workshop.
- A Working Paper will be the appropriate input to achieve a decision by the CEP to establish an International Working Group.
- According to Paragraph 86 of the Final ATCM XXVIII Report "this International Working Group should be composed by those parties with stations and huts in the area, parties with interests in the area as well as observers to the Antarctic Treaty".
- Further workshops may be necessary. An earlier consideration of Chile, as a country with one of the largest and long-date installations in King George Island, to host a workshop on the projected Fildes Peninsula Region ASMA is most appreciated.

Workshop

'Possibilities for Environmental Management of the Fildes Peninsula and Ardley Island'

Bellingshausen Station, King George Island, Antarctic

30 January to 3 February 2006

List of invited Participants and Guests*

Country/ Organization	Name	Institution	Contact details
Brazil	Tania Brito	Programa Antártico Brasileiro/MMA Diretoria de Áreas Protegidas - SBF Ministério do Meio Ambiente	tania.brito@mma.gov.br
Chile	Maria Jose Rosello*	Instituto Antártico Chileno (INACH)	mjrosello@hotmail.com chicarosello@yahoo.co m
China	Jiang Xiaodong	Chinese Arctic & Antarctic Administration	xjiang@pric.gov.cn
Korea	Jaeyong Choi*	Chungnam National University	jaychoi@cnu.ac.kr
Korea	Sang Joon Lee	Ministry of Environment	<u>Isjsws@me.go.kr</u>
Korea	Ji Hee Kim*	Korea Polar Research Institute	jhalgae@kopri.re.kr
Korea	Jeong-Hoon Kim*	Kyun Hee Univerity	stiltkim@hotmail.com
Korea	Wanho Lim*	DMZwild Co., Ltd. Nature Documentary Production	Wanho21@hanmail.net
Korea	Jun Woo Park*	DMZwild Co., Nature Documentary Production	blackisa@empas.com
Russia	Oleg Sakharov	Base Commander of Bellingshausen Station	R1ANF@Winlink.org

Russia	Mikhail P. Andreev*	Komarov Botanical Institute	lichenbin@yandex.ru andreevmp@yandex.ru
Russia	Victor E. Lagun*	Arctic and Antarctic Research Institute	lagun@aari.nw.ru
Russia	Maria Gavrilo	Arctic and Antarctic Research Institute	<u>mashuka@aari.nw.ru</u>
Russia	Alexander Orup*	Arctic and Antarctic Research Institute	aorup@yahoo.com
Russia	Maxim Moskalevsky*	Russian Academy of Sciences	moskalevsky@mail.ru
Russia	Nikolay Osokin*	Russian Academy of Sciences	osokinn@mail.ru
Spain	Manuel Ballestros [*]	University of Barcelona	mballesteros@ub.edu
Spain	Javier Cristobo*	Instituto Espanol de Oceanografia	fjcristobo@yahoo.es
Uruguay	Daniel Antúnez	Uruguayan Antarctic Institute	<u>danantun@gmail.com</u> <u>danantun@hotmail.com</u>
Uruguay	Longino Sosa* Arancet	Base Commander of Artigas Station	<u>bcaa@iau.gub.uy</u> l_arancet@hotmail.com
Uruguay	Gustavo Caubarrere*	Uruguayan Antarctic Institute Servicio Geografico	sgm@iau.gub.uy gustavocaubarrere@adin et.com.uy
ΙΑΑΤΟ	Denise Landau	International Association of Antarctica Tour Operators	iaato@iaato.org
ASOC	Ricardo Roura	Antarctic and Southern Ocean Coalition	ricardo.roura@worldonli ne.nl
'Mission Antarctica'	Garry Evans*		garry.evans@evans- consulting.co.uk
Germany	Axel Szelinski	Federal Ministry for the Environment, Nature Conservation and Nuclear Safety	<u>axel.szelinski@bmu.bun</u> <u>d.de</u>
Germany	Antje Neumann	Federal Environmental Agency	antje.neumann@uba.de
Germany	Fritz Hertel	Federal Environmental Agency	fritz.hertel@uba.de
Germany	Wolfgang Dinter	Federal Agency for	wolfgang.dinter@bfn-

		Nature Conservation	<u>vilm.de</u>
Germany	Michaela Mayer	RS Research Shipping GmbH	mm@michaela-mayer.de
Germany	Steffen Vogt	Institute for Geography/ University of Freiburg	steffen.vogt@geographie .uni-freiburg.de
Germany	Hans-Ulrich Peter	Institute for Ecology/ University of Jena	hans-ulrich.peter@uni- jena.de
Germany	Simone Pfeiffer	Institute for Ecology/ University of Jena	simone.pfeiffer@uni- jena.de
Germany	Christina Buesser	Institute for Ecology/ University of Jena	christina.buesser@uni- jena.de
Germany	Osama Mustafa	Institute for Ecology/ University of Jena	osama.mustafa@uni- jena.de

Workshop

"Possibilities for Environmental Management of Fildes Peninsula and Ardley Island"

Meeting agenda

January 30 to February 3, 2006

Supported by the Russian Antarctic Expedition (RAE) Valery Lukin, Director of RAE

Location

Russian Station Bellingshausen

Kindly hosted by the Base Commander of Bellingshausen Station Oleg Sakharov

> **Convenor** The Federal Environmental Agency, Germany

> > and

The Federal Ministry of the Environment, Germany

Office in charge of organisation

The Federal Environmental Agency, Germany Mr. Fritz Hertel/ Mrs. Antje Neumann Fachgebiet I 2.4 Woerlitzer Platz 1 D- 0 6 8 4 4 D e s s a u Germany Tel.: ++49 340-2103-2688 / -2395 Fax: ++49 340-2104-2688 / -2395 Email: fritz.hertel@uba.de, antje.neumann@uba.de Website: www.umweltbundeamt.de

Workshop

'Possibilities for Environmental Management of Fildes Peninsula and Ardley Island'

Bellingshausen Station, King George Island, Antarctic January 30 to February 3, 2006

Sunday, January 29, 2006

Arrival of participants at the Russian Station Bellingshausen.

Monday, January 30, 2006

09.30 - 10.00 Addresses of welcome Chair: H.-U. Peter

- Oleg Sakharov (Base Commander of Bellingshausen Station, Russia)

- Axel Szelinski (Federal Ministry of the Environment, Germany)

10.00 - 12.00 Technical information and introductions *Chair: H.-U. Peter*

- Introduction to the workshop (Antje Neumann, Federal Environmental Agency, Germany)

- Introduction to the survey area (H.-U. Peter & colleagues, University of Jena, Germany)

12.00 – 13.00 Lunch break

Afternoon

Excursion: Visiting Ardley Island (H.-U. Peter & colleagues, University of Jena, Germany)

Evening

Ice Breaker Party

Tuesday, January 31, 2006

Note: All oral presentations are limited to 20 minutes plus 10 min. for discussion!

09.00 - 10.30 Environmental management within national programmes *Chair: M. Mayer*

- "Environmental Management Approaches in Uruguayan National Antarctic Programmes" (Daniel Antúnez; Uruguayan Antarctic Institute, Uruguay)
- "Environmental Management Approaches in Chinese National Antarctic Programmes" (Jiang Xiaodong; Chinese Arctic & Antarctic Administration, China)
- "Environmental Initiatives in the Brazilian Antarctic Programme" (Tania Brito, Ministério do Meio Ambiente, Brazil)

Coffee break

11.00 - 12.00 Environmental management at research stations *Chair: Mikhail P. Andreev*

- "Environmental Monitoring Programmes of King Sejong Station King George Island" (Jaeyong Choi, Chungnam National University, Korea)
- "Cleaning-Up Operations at the Russian Station Bellingshausen 1999-2002" (Oleg Sakharov, Base Commander of Bellingshausen Station, Russia)

Lunch break

14.00 - 15.30 Aspects of environmental situation of Fildes Peninsula & Ardley Island

Chair: S. Pfeiffer

- "Population Fluctuation of Pygoscelid Penguins during 1994-2005 at Ardley Island, South Shetland Islands" (Maria José Rosello, Instituto Antártico Chileno, Chile)
- "Peculiarities of the lichen flora and vegetation of the Fildes Peninsula and of King George Island" (Mikhail P. Andreev; Komarov Botanical Institute, Russia)
- "King George Island Climatology (Bellingshausen and Arctowki station data comparison results)" (Victor E. Lagun, Arctic and Antarctic Research Institute, Russia)

Coffee break

16.00 - 17.30 Aspects of environmental management on Fildes Peninsula & Ardley Isld

Chair: A. Szelinski

- "Managing Tourism on the Fildes Peninsula from an IAATO Point of View" (Denise Landau, International Association of Antarctica Tour Operators – IAATO)
- "Environmental Reports of Fildes Peninsula, 1988-1997: Benchmarks for Environmental Management" (Ricardo Roura, The Antarctic and Southern Ocean Coalition –ASOC)
- "Environmental Studies (monitoring) in the Russian Antarctic Program: 'Positive experience and still missing linkages'" (Maria Gavrilo, Arctic and Antarctic Research Institute, Russia)

Wednesday, February 1, 2006

09.00 - 12.00

Chair: F. Hertel

• "Risk assessment for Fildes Peninsula & Ardley Island and development of management plans for designation as Antarctic Specially Protected or Managed Areas" (Hans-Ulrich Peter, Ossama Mustafa, Christina Buesser, Simone Pfeiffer, University of Jena, Germany), discussion

Lunch break

Afternoon

- Excursion: Western part of Fildes Peninsula (Hans-Ulrich Peter & colleagues, University of Jena, Germany)

Thursday, February 2, 2006

09.00 - open end

Chair: A. Neumann

- "Modules for designing Fildes Peninsula & Ardley Island as an Antarctic specially managed area (ASMA), discussion of possible alternatives" (Simone Pfeiffer, University of Jena, Germany)
- Discussion

Each participant is welcome to present his views in this discussion!

Friday, February 3, 2006

09.00 - 12.00

Chair: A. Szelinski

• Conclusions and results of the workshop (Antje Neumann and Fritz Hertel, Federal Environmental Agency, Germany), discussion included

Lunch break

14.00 Wrap up and Finals

Chair: H.-U. Peter

- Other business (N.N.)
- Closing of the workshop (Oleg Sakharov, Base Commander of Bellingshausen Station, Russia and Axel Szelinski, Federal Ministry of the Environment, Germany)

Evening

Farewell Party

Saturday, February 4, 2006

Begin of departure.

<u>Please note</u>:

The agenda is flexible depending on contributions still due and other circumstances (e.g. weather conditions).

Appendix 8 d



XXX Antarctic Treaty Consultative Meeting New Delhi 30 April to 11 May 2007



IP 22 rev. 1

Agenda Item:	CEP 7(e)
Presented by:	Germany,
Original	Chile
Original:	English

Progress Report on the Discussion of the International Working Group about Possibilities for Environmental Management of Fildes Peninsula and Ardley Island

Progress Report on the Discussion of the International Working Group about Possibilities for Environmental Management of Fildes Peninsula and Ardley Island

submitted by

Germany and Chile

1. Introduction

At CEP VII Germany introduced IP 005, "*Research Project Risk assessment for the Fildes Peninsula and Ardley Island and the development of management plans for designation as Antarctic Specially Protected or Managed Areas*". This paper described a three-year research project (2003 – 2006) to provide data to fully evaluate the role and structure of a possible broad-scale management system on Fildes Peninsula and Ardley Island. The project has been carried out by scientists of the Polar and Bird Ecology Group at the Institute of Ecology, University of Jena, Germany. Several CEP members expressed their support for the proposal, and indicated that they would willingly assist Germany in the project.

At CEP VIII Germany introduced IP 016, "Progress Report on the Research Project Risk assessment for Fildes Peninsula and Ardley Island and the development of management plans for designation as Antarctic Specially Protected or Managed Areas". This paper provided an update of the project, noting the excellent cooperation with other Parties in the area through an informal co-ordination group. Germany also indicated its intent to submit a draft ASMA plan for consideration to CEP IX.

At ATCM XXVIII, "Germany agreed that prior to tabling a draft Management Plan for Fildes Peninsula and Ardley Island (King George Island) and following a proposal by Chile an International Working Group should be established, composed of those Parties with stations and/or huts in the area, Parties with an interest in the area as well as Observers to the Antarctic Treaty. This group will discuss the issues related to the Draft Management Plan. With this purpose, Germany will carry out two international workshops, one in September 2005 and another one in January/February 2006, in order to convene the participants on this issue" (Final Report of ATCM XXVIII, para. 90).

At CEP IX Brazil, China, Germany, the Republic of Korea and the Russian Federation introduced WP022, "*Possibilities for Environmental Management of Fildes Peninsula and Ardley Island. Proposal to establish an Intersessional Contact Group*". This paper reported on the main findings and recommendations of the King George Island Workshop "*Possibilities for Environmental Management of Fildes Peninsula and Ardley Island*" in January/February 2006 as well as on the outcome of the Workshop "*Human impact on terrestrial habitats in the Antarctic*" in September 2005". Discussion of this paper is reflected in paragraphs 70 to 75 of the CEP Report.

At ATCM XXIX "Germany expressed satisfaction on reaching agreement with Chile in principle on developing an ASMA for Fildes Peninsula and Ardley Island. They will jointly convene – via note verbal – an **international working group** (paragraph 74 of the CEP Report). Germany expressed the hope that a substantive outcome of the group's work would be presented to the next ATCM. Chile confirmed that it will host a workshop to prepare the input on this issue for discussion at CEP X." (Final Report of ATCM XXIX, para. 77)

2. The International Working Group

2.1 General

Pursuant to these understandings an international working group involving government representatives of interested Parties was convened by Germany and Chile in order to discuss management approaches, possibly aiming at drafting a management plan for an ASMA covering the Fildes Peninsula Region. With the assistance of the Antarctic Treaty Secretariat a web based Discussion Forum was established.

2.2 Questions uploaded to the web based Discussion Forum

The convenors uploaded the following questions to the web based Discussion Forum of the CEP at the beginning of the discussion in October 2006:

- What kind of management approaches for the Fildes Peninsula Region (including Fildes Peninsula, Ardley Island and other adjacent smaller islands) do you suggest?
- Which management activities should be included by such an approach?
- Which geographical area should be covered by such an approach?
- Which timeframe should be taken for implementing your suggested approach?

2.3 Participation

Besides the convenors Chile and Germany, thirteen other parties expressed their wish to join the International Working Group (IWG) dealing with possibilities for environmental management of Fildes Peninsula and Ardley Island. They nominated their national representatives to participate in the IWG (see Table 1).

Table 1 - Participating parties of the International Working Group dealing with possibilities for
environmental management of Fildes Peninsula and Ardley Island and their representatives

Consultative Party	Representative	E-mail
Argentina	Mr Mariano Memolli	mmemolli@dna.gov.ar
	Mr Rodolfo Sanchez	rodolf@abaconet.com.ar
Australia	Mr Ewan McIvor	ewan.mcivor@aad.gov
Brazil	Mrs Tania Aparecida da Silva Brito	tania.brito@mma.gov.br
Chile	Mr Jorge Berguno	jberguno@inach.cl
	Mrs Veronica Vallejos	vvallejos@inach.cl
China	Mrs Chen Danhong	chinare@263.net.cn
	Mr Cai Minghong	caiminghong@pric.gov.cn
France	Mr Yves Frenot	yves.frenot@ipev.fr
Germany	Mrs Heike Herata	heike.herata@uba.de
Japan	Mr Kousei Masu	antarctic@env.go.jp

Consultative Party	Representative	E-mail
Peru	Ms Patricia Gagliuffi	inanpe@rree.gob.pe
Poland	Mr Andrej Tatur	tatura@interia.pl
Republic of Korea	Mr Jong-Min Kim Mr Jaeyong Choi	mccoy@me.go.kr jaychoi@chu.ac.kr
Russian Federation	Mr Victor Pomelov	pom@aari.nw.ru
Spain	Mr Manuel Catalan Mr Guillermo Morales	manuel.catalan@uca.es guillermo.morales@mec.es
United Kingdom	Mr Rod Downie	rhd@bas.ac.uk
Uruguay	Mr Aldo Felici	ambiente@iau.gub.uy personal@iau.gub.uy

3. Comments of the parties involved

Table 2 gives a summary of the submitted answers to questions made by the convenors (see 2.2), including both comments made within the Discussion Forum and prior statements made in relevant documents.

4. Further steps

The participants of IWG intend to continue their work intersessionally at the web based Discussion Forum and meet at agreed intervals and venues scheduled by the members of the Antarctic Treaty System, taking into account inter alia data provided by the results of:

- the Workshop "Scientific Cooperation, Environmental Protection, Coordination of Activities in the Fildes Peninsula Region, King George Island, South Shetland Islands, Antarctica (Punta Arenas, 29-31 March 2007),
- the final report of the German Research Project "Risk Assessment for the Fildes Peninsula and Ardley Island and the development of management plans for designation as Antarctic Specially Protected or Managed Areas" (ca. May 2007), and
- the review by the CEP of the draft management plan for ASPA Nº 150 (Ardley Island).

	Comments within the Discussion Forum					
IWG parties \downarrow	Question 1: What kind of management do you suggest?	Question 2 : Which management activities should be included by such an approach?	Question 3 : Which geographical area should be covered by such an approach?	Question 4: Which timeframe should be taken for implementing your suggested approach?		
Argentina	No information available	No information available	No information available	No information available		
Australia	ASMA, multi operated start with general management provisions	Establishing "Management Groups" for communication and coordination between operators; communication with Admirality Bay	Refining boundaries (and management arrangements) over time	Establish a robust management structure as soon as practicable; it will require ongoing review		
Brazil	ASMA	Management Plan: Zoning, Code of Conduct, site- specific guidelines	Maxwell Bay	Management Plan adopted in two-three years		
Chile	Code of Conduct required by article 5 (3) (1) of Annex V "Management Groups" for communication and coordination between operators in the Fildes Peninsula, Admirality Bay, King Sejong and Jubany/Dallmann		Fildes Peninsula Region from Collins Glacier to Stansbury Peninsula, including Ardley and small Islands and the maritime spaces enclosed by Fildes Strait to Ruin Point (62°16'S 58°56'W) Nelson Island linked by a straight line to North Spit (62°13'S 58°48'W) KGI	Adoption at the ATCM in 3-5 years: interim "Management by Information"		
China	Step by step, first Code of Conduct, then ASMAEstablishing "Coordination Group", Establishing Code of Conduct, then comprehensive Management Plan		Maxwell Bay	Code of Conduct as soon as possible, ASMA adoption in 3 5 years		
France	ASMA start with general management provisions Establishing "Coordination Group", Guidelines & Code of Conduct, zoning strongly supported; data on vegetation must be added; suggest another zone: "areas of scientific interest" for monitoring purposes		Maxwell Bay "is likely too ambitious in a first approach", refining boundaries (and general management provisions) over time	Draft management plan as soon as possible; flexible in term of its revision		
Japan	"it is useful that we consider management approach to chose from or combine the existing system; ASMA, ASMA and Site Guidelines pursuant to Resolutions"		No information available	No information available		
Peru	No information available	No information available	No information available	No information available		
Poland	No information available	No information available	No information available	No information available		
Russia	ASMA including zoning and Zoning and site-specific guidelines		Maxwell Bay	Step by step, early start of ASMA Management Plan is appreciated		
Spain	ASMA Management Plan, Establishing Management Group, Zoning, new ASPAs if necessary		1. step: Fildes Peninsula & Ardley Island, 2. step: extending	2007 Workshop P.A. (Chile), 2008 ATCM General lines of ASMA draft, 2009 a first ASMA draft for consensus, 2010- 2011 ASMA adoption		
United Kingdom	ASMA Zoning, site-specific guidelines and management plan		First: Maxwell Bay, long term: King George Island (including ASMA Admirality Bay)	Adoption at ATCM in 3-5 years; In the interim "Management by Information"		
Uruguay	Visitors Guidelines & Code of Conduct, Coordination, Information		Fildes Peninsula & Ardley Island	Nov-Dec 2006 International Consideration Jan-Feb 2007 Intersess. discussion and analysis Mar 2007 Consolidation during Workshop in P.A.		

Table 2 – Part I: Comments within the Discussion Forum referring to questions made at the beginning of the discussion given by the IWG participating parties

Table 2 – Part II: Prior statements due to co	prresponding documents	s referring to guestions made	e at the beginning of the disc	ussion given by the IWG partici	pating parties

IWG parties↓	Question 1: What kind of management do you suggest?Question 2: Which management activities should be included by such an approach?		Question 3 : Which geographical area should be covered by such an approach?	Question 4 : Which timeframe should be taken for implementing your suggested approach?	
	Prior statements due to corresponding documents				
Germany	ASMA**	Management Plan including Zoning System & Codes of Conduct**	Fildes Peninsula Region (Fildes Peninsula, Ardley Island and associated small islands) **	ASMA adoption at ATCM in 3 years	
Republic of Korea	ASMA*	Management Plan*	Fildes Peninsula Region (Fildes Peninsula, Ardley Island and associated small islands) *	No information available	

* WP 022 ATCM XXIX ** WP 022 ATCM XXIX, IP 016 ATCM XXVIII, Possible Modules of a Fildes ASMA_10-11-05

Appendix 8 e



XXX Antarctic Treaty Consultative Meeting New Delhi 30 April to 11 May 2007



Agenda Item:CEP 7(e)Presented by:GermanyOriginal:English

Possible Modules of a "Fildes Peninsula region" ASMA Management Plan

IP 112

Possible Modules of a "Fildes Peninsula region" ASMA Management Plan

Submitted by

Germany

1. Introduction

At CEP VII Germany introduced IP 005, "Research Project Risk assessment for the Fildes Peninsula and Ardley Island and the development of management plans for designation as Antarctic Specially Protected or Managed Areas". With this paper the below mentioned German three-year research project (2003 - 2006) was described and introduced the first time. Several CEP members expressed their support for the proposal, and indicated that they would willingly assist Germany in the project.

At CEP VIII Germany introduced IP 016, "Progress Report on the Research Project Risk assessment for Fildes Peninsula and Ardley Island and the development of management plans for designation as Antarctic Specially Protected or Managed Areas". This paper provided an update of the project, noting the excellent co-operation with other Parties in the area through an informal co-ordination group.

At ATCM XXVIII, "Germany agreed that prior to tabling a draft Management Plan for Fildes Peninsula and Ardley Island (King George Island) and following a proposal by Chile an International Working Group should be established, composed of those Parties with stations and/or huts in the area, Parties with an interest in the area as well as Observers to the Antarctic Treaty. This group will discuss the issues related to the Draft Management Plan. With this purpose, Germany will carry out two international workshops, one in September 2005 and another one in January/February 2006, in order to convene the participants on this issue" (Final Report of ATCM XXVIII, para. 90).

At CEP IX Brazil, China, Germany, the Republic of Korea and the Russian Federation introduced WP022, "Possibilities for Environmental Management of Fildes Peninsula and Ardley Island. Proposal to establish an Intersessional Contact Group". This paper reported on the main findings and recommendations of the King George Island Workshop "Possibilities for Environmental Management of Fildes Peninsula and Ardley Island" in January/February 2006 as well as on the outcome of the Workshop "Human impact on terrestrial habitats in the Antarctic" in September 2005". Discussion of this paper is reflected in paragraphs 70 to 75 of the CEP Report.

At ATCM XXIX "Germany expressed satisfaction on reaching agreement with Chile in principle on developing an ASMA for Fildes Peninsula and Ardley Island. They will jointly convene – via note verbal – an international working group (paragraph 74 of the CEP Report). Germany expressed the hope that a substantive outcome of the group's work would be presented to the next ATCM. Chile confirmed that it will host a workshop to prepare the input on this issue for discussion at CEP X." (Final Report of ATCM XXIX, para. 77).

Pursuant to these understandings an international working group involving government representatives of interested Parties was convened by Germany and Chile in order to discuss management approaches, possibly aiming at drafting a management plan for an ASMA covering the Fildes Peninsula Region (see separate IP 22 Rev. 1 by Germany and Chile).

2. Possible Modules of a "Fildes Peninsula Region" ASMA Management Plan

The Possible Modules of a "Fildes Peninsula Region" ASMA Management Plan are a German contribution to the further discussion within the International Working Group. The aim of these modules is to provide a wide basis for answering the questions 'How are human activities affecting the environment on Fildes Peninsula and Ardley Island and what could be done to improve the situation in the most suitable way?'.

The possible modules of a "Fildes Peninsula Region" ASMA management plan (see Annex) are derived from the final report of the German research project "*Risk assessment for the Fildes Peninsula and Ardley Island and the development of management plans for designation as Antarctic Specially Protected or Managed Areas*". This research project is commissioned by the German Federal Environment Agency (Umweltbundesamt) and carried out by Hans-Ulrich Peter, Christina Buesser, Osama Mustafa and Simone Pfeiffer, Polar & Bird Ecology Group, Institute of Ecology, University of Jena. The final report will be published in 2007.

The project is targeted on the collection of substantial data necessary to fully evaluate the role and structure of a possible broad-scale management system. From 2003 to 2006, data on all human activities like scientific research, logistic operations (sea-, land and air traffic), tourism as well as on the current state of flora and fauna were collected. Subsequently, a risk analysis was carried out evaluating the impact on the assets to be protected. Based on the results of the project and the risk analysis management proposals for the region were mapped out. Finally, a management plan for a possible Fildes Peninsula Region ASMA (see Annex) was proposed.

This management plan contains different codes of conduct for (1) the proposed facility zone, (2) for scientific work, and (3) for visitors to the region. As mentioned above, these codes base on the results of the project and on existing codes of conduct for the Deception Island ASMA. They are intended to reduce environmentally negative effects caused by the running of stations, scientific activities, logistic operations and tourism. They could help to preserve and minimise the impacts on flora and fauna of this region. Notwithstanding, special rules for planned activities in the facility zones and for scientists and visitors would be maintained.

Such a management plan could be a possible option and special codes of conducts could be elaborated by the IWG to administer the conflicts of interest between human activities and their negative effects on the environment. Designation of an Antarctic Specially managed Area (ASMA) appears to be a suitable means of managing the Fildes Peninsula Region and also to reduce cumulative impacts on the environment (para. 2, Art 4, Annex V of the Protocol). The existing ASPAs No. 125 and No. 150 could thus be included in the possible ASMA (para. 4, Art. 4, Annex V of the Protocol).

Annex: Possible Modules of a Management Plan for Antarctic Specially Managed Area No. ***, Fildes Peninsula Region, South Shetland Islands

Preamble

The Fildes Peninsula and Ardley Island (King George Island, South Shetlands, Maritime Antarctic) are intensively used for scientific, logistic and tourism-related activities by several nations. This multitude of activities obviously affects the environment in that area and often leads to conflicts of interest between nature conservation, science, logistics and tourism.

In response to these conflicts, a research project commissioned by the German Federal Environment Agency has been conducted since 2003 on the Fildes Peninsula, Ardley Island and associated small islands (the Fildes Peninsula Region, hereafter Region). This project is designed to provide data for a full evaluation of the role and structure of a possible broad-scale management system which could supplement the existing protection provided by ASPAs to parts of the Region.

Germany is carrying out this project for a number of reasons. One is that German scientists have been regularly present in the Region since 1979. Their activities have been focused particularly on the collection of environmental and biological information. Furthermore, the project can be seen as a result of the joint United Kingdom and Germany inspection programme conducted in the Antarctic Peninsula area in January, 1999. This inspection produced the recommendation that "... consideration could be given towards further enhancing cooperation for example in logistic support, consistency in waste management procedures and a critical examination of scientific programmes to optimise productivity and minimise duplication". A second inspection was conducted in February 2005 by the United Kingdom, Australia and Peru (XXVIII ATCM, WP 32, Stockholm 2005). This inspection covered the Bellingshausen and Great Wall research stations which lie close to each other near Maxwell Bay in the Region. The team found relatively little co-operation on science between the stations and no consistent or focused approach to monitoring. The team welcomed the initial consultations that had been made, and the baseline surveys then underway, carried out with the aim of proposing the Region as an Antarctic Specially Managed Area.

The following text includes "Possible Modules of a 'Fildes Peninsula Region' ASMA" in order to stimulate discussion of a management system. These modules are not the only ones possible and that the proposal is incomplete. There are, of course, several different possible management approaches and, as well as the proposed modules, all practicable options should be discussed. It should also be emphasised that the development of a management plan can be achieved only in close co-operation with all the Antarctic Treaty signatories represented in the area.

Please note that the proposal has been elaborated according to the "Guide for the preparation of Management Plans for Antarctic Specially Protected Areas" and follows the structure of the Deception Island Management Package.

Table of Contents

Introduction

- 1. Description of Values
- 2. Aims and Objectives
- 3. Management Activities
- 4. Period of Designation
- 5. Description of the Area
- i. Geographical Co-ordinates, Boundary Markers, and Natural Features
- ii. Structures within the Area
- 6. Protected Areas and Managed Zones within the ASMA
 - i. Protected Areas and Historical Monuments
- ii. Managed Zones within the Area
- 7. Code of Conduct
- i. Access to and movement within the Area
- ii. Activities allowed in the Area
- iii. Installation, modification, or removal of structures
- iv. Reporting requirements

8. Maps

- 9. Supporting documents
- Appendix 1: Management Plan for ASPA No. 150 Ardley Island
- Appendix 2: Management Plan for ASPA No. 125 Fildes Peninsula
- Appendix 3: Code of Conduct for Facility Zones
- Appendix 4: Code of Conduct for Scientific Research

Appendix 5: Code of Conduct for Visitors

Introduction

The Fildes Peninsula, Ardley Island and adjacent small islands (hereafter "Region") forms the south-western part of King George Island, one of the South Shetland Islands in the Maritime Antarctic. The Region is a large ice-free area with important natural, scientific, educational, aesthetic, wilderness and historical values.

The Region is intensively used for scientific, logistic and tourism-related activities and, during the years since 1968, seven nations (Argentina, Brazil, Chile, China, German Democratic Republic, Russia, and Uruguay) established research stations and field huts there. In addition, in 1980 Chile built a hard runway capable of handling intercontinental and intracontinental flights for transporting cargo, station personnel, and visitors, between stations in the South Shetland Islands, to the Antarctic Peninsula and South America. Supply, research and tourist vessels frequently anchor in Maxwell Bay.

Scientific programs underway in the Region include several atmospheric, glacial, geological and biological investigations. Due to its high species diversity, Ardley Island has been designated as an Antarctic Specially Protected Area (ASPA, formerly SSSI) that includes a visitor zone for station personnel and tourists. Two fossil-rich geological sites are also designated as an ASPA although this designation ceases on 31 December 2010.

Ship-based tourism occurs on a regular basis and combined air and ship tourism is currently developing. There are frequent over flights. Sporting competitions (*e.g.* marathon), glacier climbing, camping and diving have taken place in recent years, illustrating the diverse spectrum of non-governmental activities in the area.

Human activities occurring during the breeding and moulting seasons of birds or seals produce conflicts of interest between nature conservation, science, logistics and tourism.

The designation of the area as an Antarctic Specially Managed Area (ASMA) offers an integrated strategy to manage these conflicts and to minimise the impact of diverse human activities.

1. Description of Values

The Region has important natural, scientific, educational, aesthetic, wilderness and historical values.

i. Natural Value

This large ice-free area contains diverse fauna and flora as well as special geological features, such as fossils and Tertiary rock strata. This peninsula and neighbouring islands (Ardley, Geologists, Two Summit, Dart and Diomedea) are breeding sites for thirteen species of seabirds and three species of seals. Of special interest are the large breeding colonies of Southern giant petrels, Gentoo penguins, skuas and storm petrels. Ardley Island has a varied vegetation particular to the Region of lichen and moss.

ii. Scientific Value

The Region is of great interest for science and several nations exploit the easy access to ice-free areas. The local fauna and flora offers unrivalled opportunities of gaining an understanding of adaptation to extreme environments. In addition, the more than 30 years of research in the Region has produced several long-term sets of environmental data including meteorological and biological observations. Unique international scientific co-operation has developed, particularly in relation to seabird censuses and behavioural and physiological studies on penguins, skuas and petrels. Likewise, international field research is run in parallel by botanists, marine biologists, microbiologists, geologists, glaciologists, oceanographers, physicists and meteorologists. The concentration of stations offers a platform for communication and interdisciplinary approaches.

iii. Educational Value

The Region is a peep hole into the Antarctic ecosystem. The airport offers the opportunity to fly in visitors for a few hours or days to receive a first impression of the Antarctic. Visitors have the opportunity to watch wildlife, to visit research stations and to experience international cooperation in science and logistics.

INSPIRE (formerly Mission Antarctica) initiated an environmental programme in 2001. Large amounts of scrap from the Russian Station Bellingshausen were removed in a three-year project. In parallel, an education programme was run with international pupils, teachers and sponsors to enhance interest and increase funding for further activities in the locality.

iv. Aesthetic Value

The Region offers a wide spectrum of habitats and landscapes ranging from small wildlife hotspots to large glaciers, quiet inlets, and volcanic rock formations. The west coast of the Fildes Peninsula faces the winds and strong surges of the Drake Passage, while on the east there are the calm waters of Maxwell Bay. The narrow Fildes Strait, with its strong currents around small islands, allows stupendous views towards the Drake Passage, Maxwell Bay and the glacier on Nelson Island.

v. Historic Value

The sheltered waters of Maxwell Bay offered a relatively easy landing place for early explorers, whalers and sealers, and some traces remain. Near Suffield Point, Fildes Peninsula (62°11′12″S, 58° 54′02″W), a dry-stone wall enclosing three sides of an area roughly 2.40 by 2.40m was described close to the cliff (Lewis-Smith & Simpson, 1987). Stehberg (1983) excavated this site and found a small iron pot 'of European origin'. Also at Suffield Point, the remnants of a wreaked ship still lie in the water near the Uruguayan station in Maxwell Bay. The remains are probably from a sailing ship built in the second half of the 19th century. A detailed description was given by Uruguay to CEP VII (XXVII ATCM/IP 107).

Furthermore, two historical sites have been designated and marked in the Area (Nos. 50 and 52 in the list of Historic Sites and Monuments, http://www.cep.aq/apa/hsm/sites/). There is a plaque on a sea cliff south-west of the Chilean and Russian stations. This commemorates the landing in February 1976 of the first Polish Antarctic maritime research expedition which involved the research vessel Professor Siedlecki, the trawler

Tazar and their crews. There is also a monolith erected to commemorate the establishment on 20 February 1985 of the Chinese Great Wall Station by the First Chinese Antarctic Research Expedition.

2. Aims and Objectives

This plan aims to apply current information and best practice approaches to facilitate the orderly management of conflicting interests in the Region. The management plan could minimise the negative effects of human activities on natural values and scientific work. The diverse and intensive use of the Region is expected to continue and increase in the near future.

For these reasons, the objectives of the management plan are:

- to improve co-operation and co-ordination of activities between Antarctic Treaty Parties operating in the Region;
- to solve existing and avert potential conflicts of interest between logistic, scientific, and tourist activities;

This could also include:

- reduce unnecessary degradation of natural values by human disturbances;
- state how the protected values of the Region or of each zone of the Region are to be conserved;
- support the use of aircraft, watercraft and land vehicles in a way that minimises environmental impacts;
- increase the efficiency of scientific and logistic operations caused by more intensive co-operation and co-ordination;
- promote the environmentally compatible dismantling and removal of unused infrastructure (buildings, roads etc.);
- avoid further construction of all kinds except for scientific purposes;
- protect sensitive sites within the Region (*e.g.* breeding and resting sites of birds and seals);
- manage tourism and improve environmental education within the Region;
- minimise the risk of introducing into the Region of alien plants, animals and microbes.

3. Management Activities

To achieve the aims and objectives of this Management Plan, the following management activities could be undertaken in the Region:

- A Fildes Peninsula Region Management Group could be established to
 - oversee the co-ordination of activities;
 - facilitate communication between those working in, or visiting;
 - maintain a record of all activities;
 - disseminate information and educational material on the significance of the Region to those visiting, or working there;
 - monitor the site to investigate cumulative impacts;
 - oversee the implementation of the Management Plan and revise it when necessary.
- A general *Fildes Peninsula Region Code of Conduct*, supplemented by *Codes of Conduct for Facilities Zones* (Appendix 3), *Codes of Conduct for Scientific Research* (Appendix 4) and *Codes of Conduct for Visitors* (Appendix 5) could be used to guide and control activities within the Region.
- National Antarctic Programmes operating within the Region could ensure that their personnel are briefed on, and are aware of, the requirements of the Management Plan and supplemental documents.
- Tour operators visiting the Region could ensure that their staff, crew and passengers are briefed on, and are aware of, the requirements of the Management Plan and supplemental documents.

- Signs and markers could be erected where necessary and appropriate to show the boundaries of ASPAs, and other zones. They would need to be informative and unobtrusive. They would also have to be secured and maintained in good condition and removed when no longer necessary.
- Contingency plans for stations emergencies, oil spills and other accidents with possible significant negative impacts on the environment could be harmonised. They could be made available for station personnel and visitors in the Antarctic Treaty languages (English, French, Russian and Spanish).
- Copies of the Management Plan and supplementing documents and maps could be made available for station personnel and visitors in the Antarctic Treaty languages (English, French, Russian and Spanish).
- The management options required for adjacent marine areas could be identified and evaluated.

4. Period of Designation

The ASMA could be designated for an indefinite period of time.

5. Description of the Area

i. Geographical Co-ordinates, Boundary Markers and Natural Features

General description

The ASMA proposed comprises the land of the Fildes Peninsula and adjacent islands plus the sea along the coast of this land area extending 0.25 nautical mile (~ 460 m) seaward. This area lies approximately within the range $62^{\circ}08'16''S - 62^{\circ}14'26''S$, $58^{\circ}50'36''W - 58^{\circ}02'45''W$. The marine areas are included following the guidance of the "Working Paper on Guidelines for the Operation of Aircraft near Concentrations of Birds in Antarctica" (XXVII ATCM, WP 010, Cape Town 2004).

The Region is bounded on the northwest by the Drake site in Potrebski Cove and on the north east by a point 0.25 nautical mile east of Nebles Point in Maxwell Bay. The southern border would be the Fildes Strait including all islands north of Nelson Island. The most westerly point would lie ¹/₄ nautical mile westwards of Flat Top Peninsula. This could, furthermore, include ASPA No. 125 and ASPA No. 150.

The total area of the proposed ASMA would be 63km². Of the terrestrial part of this area about 20% is currently covered by the Collins Glacier.

The suggested name of this ASAM is the Fildes Peninsula Region ASAM.

Geology and geomorphology

The western part of King George Island is volcanic rock of early Tertiary origin (45-60 Ma, Smellie et al., 1984). Two stratigraphic sequences are distinguished – the Fildes and the Hennequin formation. The Fildes Formation is characterised by weathered olivine-basalts and basaltic andesites, rare pyroxene-andesites and dacites. Flat Top, Horatio Stump and Gemel Peaks are volcanic plugs and represent former volcanic centres on the Fildes Peninsula. The northern part of the Peninsula is formed by the Davies Heights (80-160m a.s.l.) above sea level. The southern part is characterised by various elevations and hills. Horatio Stump in the south is the highest point of the Fildes Peninsula (166.60 m a.s.l.).

Climate

The area belongs to the cold climate region of the maritime Antarctic. Meteorological data of the Russian Station Bellingshausen (http://south.aari.nw.ru/default_en.html) show comparatively high precipitation (~700mm per year) and strong westerly winds. Cyclones with speeds exceeding 100km/hour are typical. Mean temperatures vary between 1.5°C in summer (January/February) and -6.5°C in winter (July/August). Snowmelt starts by the end of October. During winter the surrounding waters are covered with fast sea ice but the duration of ice cover varies greatly between years.

Fauna

Thirteen species of seabirds breed in the Region. In 2004/05 our counts indicated over 5000 pairs of penguins breeding on Ardley Island: Adelie (*Pygoscelis adeliae*, 409 breeding pairs), Chinstrap (*P. antarctica*, 13) and Gentoo (*P. papua*, 4798). The largest breeding sites of Southern giant petrels (*Macronectes giganteus*) can be found on Dart and Two Summit Island and, with several small colonies, the

total population in the Region amounts to ~330 breeding pairs. Brown and South Polar skuas (*Catharacta antarctica lonnbergi* ~80 breeding pairs and *C. maccormicki* ~220 breeding pairs) live sympatrically in loose colonies and sometimes hybridise (about 30 mixed pairs). Kelp gulls (*Larus dominicanus*), Antarctic terns (*Sterna vittata*), and Cape petrels (*Daption carpensis*) breed along the rocky coast line in groups ranging from single nests to medium-sized colonies. Wilson's storm petrels and Black-bellied storm petrel (*Oceanites oceanicus* and *Fregetta tropica*) breed on scree further inland in colonies of several hundred to a thousand pairs. Sheathbills (*Chionis alba*) breed in the southwest part of the Fildes Peninsula. Blue-eyed shags (*Phalacrocorax atriceps*) have been breeding in the Region in recent years and could have nests on inaccessible islands or rocks.

Several species visit the Region more or less frequently (South Georgia pintail (*Anas georgica*), Emperor penguin (*Aptenodytes forsteri*) and King penguin (*A. patagonicus*), Cattle egret (*Bubulcus ibis*), White-rumped sandpiper (*Calidris fuscicollis*), Black-necked swan (*Cygnus melanocoryphus*), Wandering albatross (*Diomedea exulans*), Black-browed albatross (*Diomedea melanophris*), Macaroni penguin (*Eudyptes chrysolophus*), Southern fulmar (*Fulmarus glacialoides*), Blue petrel (*Halobaena caerulea*), prions (*Pachyptila* spp.), Snow petrel (*Pagodroma nivea*), Light-mantled sooty albatross (*Phoebetria palpabrata*), Soft-plumaged Petrel (*Pterodroma mollis*), Pomerine skua (*Stercorarius pomarinus*), Arctic tern (*Sterna paradisaea*) and Antarctic petrel (*Thalassoica antarctica*)).

In the summer months more than 600 Elephant seals (*Mirounga leonina*) and up to 1200 Antarctic fur seals (*Arctocephalus gazella*) rest and moult in the Region. Furthermore, about 100 Weddell seals (*Leptonychotes weddelli*) and a few Crabeaters (*Lobodon carcinophagus*) and Leopard seals (*Hydrurga leptonyx*) visit the coast at regular intervals. In recent years, Crabeater, Elephant, Fur, Leopard and Weddell seals have also been breeding on the Fildes Peninsula.

Flora

The amount and type of terrestrial vegetation depends on relief, soil moisture content, and the degree of soil enrichment from birds and seals. The Region is home to two flowering plants - Antarctic hair grass *(Deschampsia antarctica)* and Antarctic pearlwort *(Colobanthus quitensis)*. Some areas, especially Ardley Island, are densely covered densely by moss carpets. A total of about 175 lichen and 40 moss species have been identified in the Region. Two alien angiosperm species, a grass in the genus *Deschampsia* and one in *Poa* have become established.

ii. Infrastructure in the Region

Existing permanent structures

Buildings and other infrastructure elements have been constructed in the Region by Argentina, Brazil, Chile, China, the former GDR, Russia and Uruguay although a few have since been dismantled and removed.

List of existing research stations and field huts on the Fildes Peninsula and their capacity (data from Council of Managers of National Antarctic Programmes COMNAP and the King George Island GIS Project).

operating nation	name of station or <i>field hut</i>	location	opened in	population summer winter	
Argentina	Ballve	62°12′36′′S 58°56′03′′W	1954	4	-
Chile	Professor Julio Escudero	62°12′05 ′′S 58°57′45′′W	1994	20	-
	Presidente Eduardo Frei	62°12′03 ′′S 58°57′45′′W	1969	150	80
	Teniente Rodolfo Marsh airport	62°11′37′′S 58°58′49′′W	1982	-	-
	Refugio Ripamonti	62°12′42′′S	1981	3	-

	(former GDR hut)	58°55′01′′W			
	Base Julio Ripamonti	62°12′36′′S	1994	3	-
		58°56′06′′W			
China	Great Wall	62°13′01′′S	1985	40	14
		58°57′43′′W			
Russia	Bellingshausen	62°11′54′′S	1968	38	25
		58°57′34′′W			
	Priroda	62°08′59′′S	1987	2	-
		58°56′39′′W			
Uruguay	Artigas	62°11'05´´S	1984	60	9
		58°54'13''W			

Minor and semi-permanent structures

- Light house on Ardley Island erected by Argentina (at Punta Faro, 62°12′37′′S, 58°55′35′′W)
- Chilean Laboratory (INACH), Laboratorio Radiacion Cosmica, (62°12′08′′S, 58°57′43′′W)
- Fuel tanks of the Russian Station Bellingshausen (62°11′34′′S, 58°56′06′′W)
- Russian hut near tanks (62°11′47′′S, 58°56′09′′W)
- Memorial cross south west of Frei Station (62°12′08′′S, 58°57′37′′W)
- Wooden beacon near highest point on Ardley Island (62°12′52′′S, 58°55′53′′W)
- Wooden beacon south west of Frei Station (62°12′19′′S, 58°57′17′′W)
- Wooden beacon at Point Christian (62°11′55′′S, 58°56′57′′W)
- Memorial stone on the former position of the Brazilian field hut "Rambo" (62°09′55′′S, 58°57′56′′W)

6. Protected Areas and Managed Zones within the ASMA

i. Protected Areas, Historic Sites and Monuments

Within the proposed ASMA, two areas are designated as ASPAs and two as HSMs. In addition, there is a ship wreck that should probably be listed eventually as a HSM.

- ASPA No. 125 comprising two geologically interesting sites on the Fildes Peninsula (62°10′50′′ 62°11′28′′S, 58°55′27′′ -58°56′38′′W, and 62°12′30′′ 62°13′30′′S, 58°57′11′′ 58°59′32′′W)
- ASPA No. 150 comprising Ardley Island (62°12′30′′ 62°13′06′′S, 58°54′53′′ 58°57′09′′W)
- HSM No. 50 plaque on a cliff south-west of the Chilean station Frei to commemorate the Polish research vessel 'Professor Siedlecki' and trawler 'Tazar'
- HSM No. 52 monolith in the Chinese Station Great Wall to commemorate the foundation of the station
- Ship wreck in Maxwell Bay (62°11′12′′S, 58°54′02′′W; IP107, ATCM XXVII, Cape Town)

ii. Managed Zones within the Area

The aim of zoning is to protect the natural and cultural features of the Region by defining suitable areas for the different kinds of activity. The proposed plan divides the ASMA into five types of zone (areas with threatened species, vegetation, sensitive geological features etc.) and defines the kind and amount of human activity appropriate to each. The five kinds of zone are Facility Zones, Restricted access Zones, Sensitive Zones, Visitor Zones and Wilderness Zones (see Map 3). The following zoning system is suggested:

Facility Zones

These zones provide suitable locations in which access and support operations can be conducted and permanent facilities located. These zones should thus incorporate all research stations, the airport, official roads, and all other kinds of infrastructure. Some sea areas and air space should also be included to

accommodate the air and sea traffic of the Region. Special management guidelines should be applied in these zones to ensure environmental and human safety (see Map 3 and Appendix 3).

Visitor Zones

These zones provide appropriate management of low-impact, short-term, land-based visitor activities in the Region. They help balance the need to protect nature while, at the same time, maximising visitor experience and enjoyment. These zones can be safely accessed and offer a range of attractions in close proximity. There is already one *Visitor Zone* in ASPA No. 150 near the penguin rookery in the northern part of Ardley Island. Further *Visitor Zones*, including recommended walking routes or foot paths, could be established near the Russian hut "Priroda", the Chilean and Russian stations, the western coast between the airport and Flat Top Hill, along the beach south of the Chinese station, and east of the Uruguayan station towards Nebles Point (Map 3, see Appendix 6).

Sensitive Zones

These would include places of special biological interest such as patches of dense vegetation, sites occupied by medium-sized breeding groups of Southern giant petrels, or other seabird and seal sites. This classification would ensure that visitors were aware of the vunerability of species at these sites. Human activities should be minimised in these zones and permanent facilities should not be installed.

Possible Sensitive Zones (see Map 3) are:

- Geologists Island (northern part): breeding site of Southern giant petrels
- South Fildes opposite Dart Island: breeding site of Southern giant petrels
- East of the Russian hut "Priroda": breeding site of Southern giant petrels
- Nebles Point: breeding site of Southern giant petrels
- dense vegetation
- Northwest corner of Ardley Island: breeding site of Southern giant petrels

Restricted Zones

These comprise areas of natural value that are highly sensitive to damage by human activities. In these areas it is desirable that human disturbance is kept to the absolute minimum. Two Summit Island and Dart Island could be defined as *Restricted Zones* (see Map 3), because large numbers of Southern Giant petrels (IUCN red species list, category 'Vulnerable') breed on these islands. Human visits to these colonies should be prevented because they would cause nesting birds to fly off the nest and this in turn could allow increased predation on eggs and chicks. Landing helicopters on these islands should also be prevented, a practice that might interest helicopter operators if tourism increases further. The prevention should extend to helicopter sightseeing as this could also threaten the birds. Zoning as restricted would aid in minimising such problems. To maintain the undisturbed state of areas so zoned, only very important scientific research and unavoidable management activity should be allowed.

Wilderness Zones

These would cover all areas within the ASMA not classified as Facility Zones, Restricted Zones, Sensitive Zones or Visitor Zones. Management of human activities should aim to maintain the quality of a relatively undisturbed wilderness. Establishing permanent facilities should therefore not be permitted in these zones but scientific research, environmental monitoring and management activities should be allowed.

7. Code of Conduct

The general management and operational requirements are stated in the following. Additional guidelines are given in the Appendices.

i. Access to and movement within the Region

Access to the Region is possible by sea and air. Vessels enter Maxwell Bay and anchor within about a hundred meters of the research stations. Zodiacs and other boats transport people and cargo to the main landing sites in front of the stations. Air access is usually through the Chilean airport which is capable of taking large and small fixed-wing machines as well as helicopters. It is the operational centre for a large

number of stations in the South Shetland area. Therefore, there are frequent transfers of station personnel, visitors and cargo not only to the research stations of the Fildes Peninsula but also to vessels in Maxwell Bay that supply stations in other regions. Regulation of this traffic requires the designated of specific landing sites for planes and helicopters. Landing at other sites in the Region should be only permitted when supporting scientific investigations. All land traffic and pedestrian movement within the Region should be undertaken in such a way as to minimize damage to vegetated ground and to soils. There should be no extension of the road network between the stations and field huts except for scientific purposes. Foot paths for people working in or visiting the area are already established in the Facility zones and Visitor zones but should be kept to a minimum in all other zones.

ii. Activities that may be conducted in the Region

These activities could include scientific research, logistic operations in support of science, management, visitor activity and education. Science is not restricted at any site but in restricted zones it should be allowed only if absolutely necessary. ASAPs guarantee that science should interfere little with other activities. All other activities should be conducted within the designated zones with logistics being concentrated in facility zones, and visits and education mainly being carried out in visitor zones. This separation of activities reduces cumulative effects on the environment and protects the values of the area.

All human activities in the Region should take place in such a way as to minimize detrimental effects on the environmental. Collection and removal of material endogenous to the Region is only to be permitted for scientific, management or educational purposes.

Iii Installation, modification or removal of structures

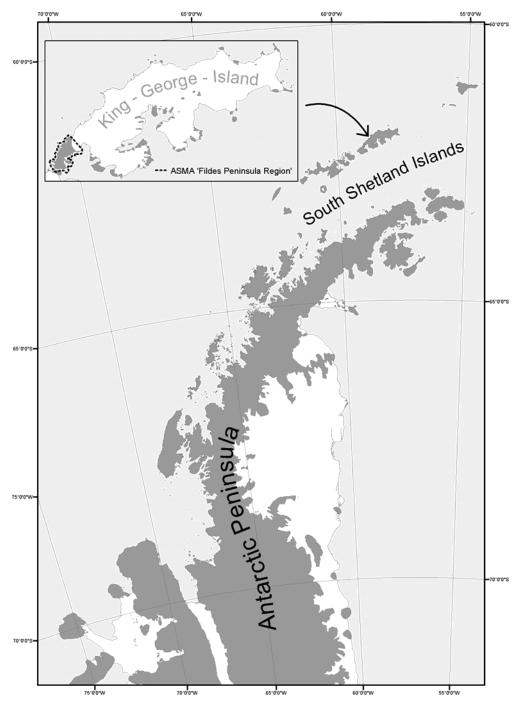
Special care has to be taken when installing, modifying or removing infrastructure from any site in the Region. Disturbance of wildlife, movement of soil, noise and pollution should be kept to a minimum. No infrastructure should be permanently installed outside the facility Zones. Environmental impact assessments are essential before any new installation and should be considered by the Region's Management Group.

Field camps for scientific purposes can be set up temporarily in small areas but require the permission of national authorities. A few sites within visitor zones could be used as campsites for tourists but special attention needs to be given to minimising their impact on the environment. Campsites should be located as far away as practicable from wildlife, lakes, streambeds and long-term experiments, to avoid damaging or contaminating them. Individuals or groups should bring sufficient equipment to ensure safety.

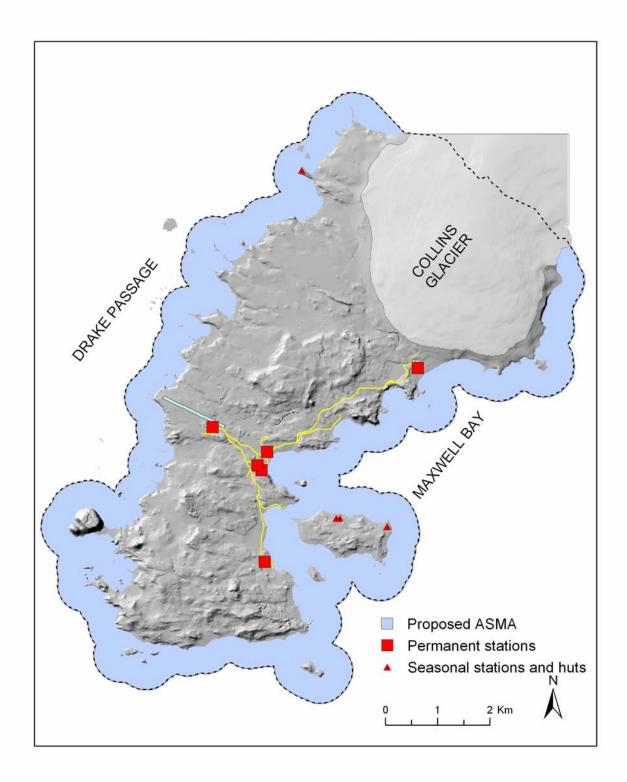
iv. Reporting requirements

Reports of activities in the Region should be coordinated and maintained by the Management Group in order to facilitate science and minimise cumulative effects. Inspection visits should occur frequently and reports on these visits should be considered in order further to reduce detrimental human effects on the environment. Any incidents in which protected values of the Region are damaged need to be reported to the Management Group. Tour operators should report their visits to authorities in the stations that want to be visited and to IAATO.

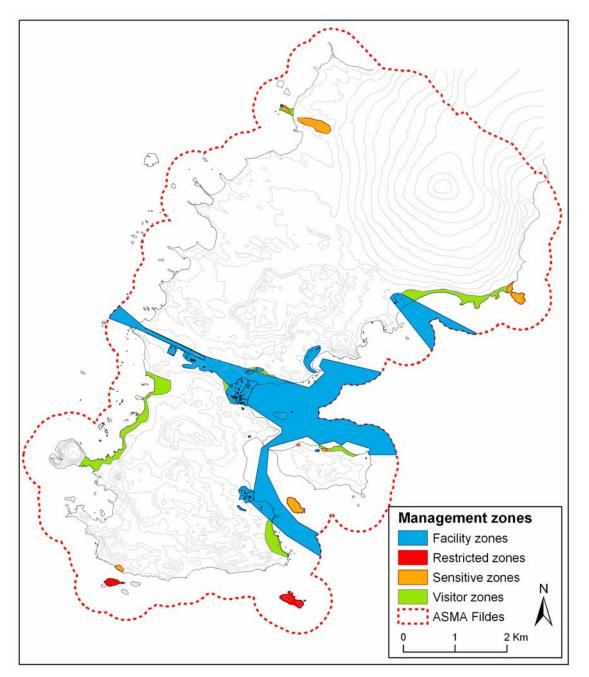
8. Maps



Map 1: The Fildes Peninsula Region ASMA No. *** located on King George Island, South Shetland Islands, Antarctica.



Map 2: The Fildes Peninsula Region ASMA No.***



Map 3: Proposed zones within the Fildes Peninsula Region ASMA. All areas inside the proposed ASMA that are not classified as one four zone types listed are classified as Wilderness zone.

9. Supporting Documents

- Management Plan for ASPA No. 150 Ardley Island (Appendix 1)
- Management Plan for ASPA No. 125 Fildes Peninsula (Appendix 2)
- Code of Conduct for the Facilities Zones (Appendix 3)
- Code of Conduct of Scientific Research (Appendix 4)
- Code of Conduct for Visitors (Appendix 5)

Appendix 1: Management Plan for ASPA No. 150 – Ardley Island

Ardley Island (62°13' S; 58°56' W) was designated as Site of Special Interest (SSSI) No. 33 through Recommendation XVI-2 in 1991. Chile proposed the designation due to the island's diverse community of birds and terrestrial plants. It is since been renamed as Antarctic Specially Protected Area No. 150. The Area is used for intensive research, but also includes a visitor zone. The Area's management plan is currently under revision (ATCM, 2006).

Appendix 2: Management Plan for ASPA No. 125 – Fildes Peninsula

The 'Antarctic Specially Protected Area' No. 125 (former SPA No. 12 at ATCM IV, Santiago, 1966, redesignated SSSI No. 5 at ATCM VIII, Oslo, 1975) has been designated in order to protect two geologically important sites with unique fossil *ichnolites* and outcrops of Tertiary strata which, in part, are easily accessible (http://www.cep.aq/apa/aspa/sites/aspa125/summary.html).

A scientific survey of fossils in 2003/2004 revealed, apart from the known sites, new fossil localities in the Region. These findings should be taken into account during the revision of ASPA No. 125.

Appendix 3: Code of Conduct for the Facility Zones

1. Introduction

The Fildes Peninsula Region ASMA contains Facility zones which include P. Frei and Escudero Stations (Chile), Great Wall Station (China), Bellingshausen Station (Russia) and Artigas Station (Uruguay) and the Chilean airport. It also includes infrastructure outside stations (all field huts, fuel tanks, lakes connected with pipelines for water supply), main roads, and beach areas used for logistic operations. Activities within these zones are to be undertaken according to the following Code of Conduct the aims of which are to:

- assure the health and safety of station personnel and visitors;
- facilitate scientific investigation in the Region by establishing and maintaining supportive infrastructure;
- protect the natural, scientific and cultural values of the Facilities Zone.

A copy of the complete Fildes Peninsula Region ASMA Management Package will be kept at the Chilean, Chinese, Russian and Uruguayan Stations where relevant maps and information posters about the ASMA will also be available. The Station Leader or the Station Environmental Officer should brief station personnel on arrival about environmental management in the field, the location of protected areas, and the provisions of the ASMA Management Plan. Visitors should be made aware of the content of this Code of Conduct before arriving at the stations.

2. Station operation, construction and removal

2.1. Waste Management

Waste management should be included in the planning of all activities at the Chilean, Chinese, Russian and Uruguayan Stations. The detailed instructions are given in Annex III of the Environmental Protocol. Hazardous material should be removed from the Antarctic Treaty Area. Regular cleaning of rubbish from station grounds and surrounding areas reduces its dispersal into the environment by wind or birds. Cooperation between stations in clean-ups can increase their efficiency. Historical waste sites that cause adverse impacts should be cleaned up as soon as possible.

2.2. Use of water

Water sources need to be separated from any handling or disposal of wastes, fuel or other chemicals. Regular tests of water quality and routine cleaning of water holding tanks are necessary. Used station water should not be disposed of into the environment without treatment. Filter systems need to comply with current standards.

2.3. Generation of power

Regular inspections and modernisation of generators is required to reduce emissions and fuel leaks. Solar and wind power should be used as much as possible to minimize fuel demand.

2.4. Handling of fuel

The regular inspection of fuel storage facilities, supply pipe lines, pumps, reels and other fuel handling equipment is of high priority. Storage areas should be secured by siting them a safe distance from living quarters and from electrical supplies. In order to avoid incidences of fuel spills, *e.g.* during fuel transfer, all measures must be considered. Any spills must be treated immediately with sufficient equipment (according to Oil Spill Contingency Plans in each station) with all available help by other stations on site. Station personnel should undergo regular emergency training.

2.5. Prevention of fire

Flammable substances need to be appropriately labelled. Fire fighting equipment should be available at dangerous sites like fuel stores and vehicle parks. Regular checks of electricity cables reduce the risk of short circuits.

2.6. Construction and removal of infrastructure

An Environmental Impact Assessment should be undertaken before any construction or removal of buildings according to Annex I of the Environmental Protocol. To avoid detrimental effects on the surrounding environment, station areas should not be further extended.

3. Traffic management

3.1. Land traffic

Vehicles should only be used around and between the stations when necessary. The existing road network should not be enlarged without a clear scientific or logistic purpose. Appropriate facilities must be provided for secure refuelling and servicing of vehicles. Any wildlife disturbance, vegetation damage, or interference with scientific work should be avoided.

3.2. Air traffic

Aircraft will generally take off from and land at the Chilean airport but the helicopter pads at the Chilean, Chinese and Uruguayan Stations can also be used where there is an operation reason. All air traffic should be conducted within the facility zones avoiding all other zones within the ASMA boundary. Special care should be taken when flying over land to reduce potential negative impacts on wildlife. Special guidelines should be followed as stated in the management plan of ASPA No. 150 and adopted ATCM recommendations (see also Harris 2006).

3.3. Sea traffic

Small boat and zodiac use should be restricted to the marine parts of the facility zones and only in support of scientific, logistic and tourist operations. All boats need to be operated by more than one person and be equipped with life jackets and VHF radios. Weather conditions need to be suitable to reduce the risk of accidents. For safety a second boat can be used or stay on stand-by for immediate support in an emergency.

4. Field excursions

The Station Leader or the Station Environmental Officer will brief field parties on environmental management in the field, the location of protected areas, and the provisions of the ASMA Management Plan. All waste from field parties, except for human waste (faeces, urine and gray water) will be returned to the stations for safe disposal. All field parties will be equipped with VHF radios.

5. Protected Areas

ASPA No. 125 and 150 are located in the Region. Station members will be made aware of the location of these areas and the restrictions on access to them. Information about the ASPAs including the management plans will be displayed in all stations.

6. Flora and fauna

Any activity involving the removal or harmful interference with native flora or fauna (Annex II to the Environmental Protocol) is prohibited unless authorised by a permit issued by the appropriate authority. Minimum approach distances to birds or seals should be followed to reduce disturbance. Scientists and visitors should take care near wildlife particularly in the breeding and moulting seasons. Birds are not to be fed on station food. Food wastes should be hidden to prevent scavenging by birds. The introduction of non-native species should be avoided by cleaning clothes, boots and equipment before entering the Region.

7. Visitors

Any visits to the Chilean, Chinese, Russian and Uruguayan stations should be arranged by informing the station leaders of the planned activity. Contacts are made via VHF Marine Channel 16. Station Leaders will co-ordinate visits to stations with Expedition Leaders. Visitors will be informed about the principles of this Code of Conduct and the ASMA Management Plan. They should follow visitor guidelines (Recommendation XVIII – 1, IAATO). The station leaders will appoint guides to present station-specific information. These guides should speak a language understood by the visitors.

Appendix 4: Code of Conduct for Scientific Research

Scientific investigations have priority among human activities in the Antarctic. Science activities in the Region include research on the fauna and flora, on fossils, climate, glaciers, streams, lakes, soils, and local geology and geomorphology. The following guidelines for scientific conduct seek to reduce the environmentally detrimental impact of research in the Region. Standard procedures recommended by the SCAR Code of Conduct for the Use of Animals for Scientific Purposes in Antarctica should be applied by all scientists.

1. Sampling and experimental sites

All sampling equipment should be clean before being brought into the field. The location of sampling sites should be recorded. No specimens of any kind, including fossils, should be displaced or collected except for scientific and associated educational purposes. Avoid leaving markers (*e.g.* flags) and other equipment for more than one season without marking them clearly with the event number and duration of the project.

2. Scientific installations

For scientific installations (*e.g.* meteorological stations, geographical installations) take care of the following:

- Installations should be located carefully, should be easily removable when required, and properly secured at all times to avoid dispersal by strong winds.
- All installations in the Region should be clearly identified by country, name of the principal investigator, and year of installation.
- Installations should be as energy-efficient as possible and use renewable energy sources wherever practicable.
- Installations should pose minimal risk of harmful impacts on the environment.
- Geographic locations of installations should be recorded.

3. Terrestrial fauna und flora

Handling, sampling or removal of Antarctic fauna and flora should be kept to the minimum necessary. Field campaigns should be planned carefully to reduce disturbance to a minimum. Movement between working sites should be conducted to minimise harmful interference with wildlife.

4. Streams

The geographic location of study plots and instrumentation should be documented. Limit the number of tracer and manipulative experiments. Whenever possible, use modelling approaches to extend the application of experimental results to other sites. Establish specific sites for biomass sampling and document geographic

locations, sampling extent, and frequency. Limit biomass sample size to that required for the planned analyses and archiving.

5. Lakes

The area and extent of scientific study plots on lakes should be documented. Areas that have been used for sampling or accessing the lake should be reused to the greatest extent possible. To avoid cross contamination, samplers or other instruments used in one lake should be thoroughly cleaned (sterilize if possible) before their reuse in a different lake.

6. Sea

Provide adequate training for research divers and support teams so that impacts to the Use technological developments that mitigatemarine environment are minimised. the environmental impacts of diving.

7. Soils

Restore disturbed surfaces as closely as possible to their natural state after completing your work. Excavate the smallest amounts of soil possible. Excavations should be backfilled to approximate the original contours. Limit use of mechanical equipment (*e.g.* Cobra drills, soil augers).

8. Glaciers

Take special security measure working on glaciers. If stakes or other markers are placed on a glacier, use the minimum number of stakes required to meet the needs of the research. When the research is finished remove all materials – wood, metal, and sensors embedded in the ice to minimize contamination. Avoid the use of chemicals and chemical solutions on the ice.

Appendix 5: Code of Conduct for Visitors

This code of conduct has been produced for all visitors to the Region including commercial tour operators (IAATO and non-IAATO members), private expeditions, and delegations of National Antarctic Programs when undertaking recreational visits.

There are a few sites in the Fildes Peninsula Region which may generally be visited: all facility zones, the Russian hut "Priroda", coastal sites south of the airport towards Flat Top Hill, east of the Uruguayan Station towards Nebles Point, the specified area on Ardley Island, and the beach south of the Chinese station (see Map 3). Visits to the stations are only permitted by prior agreement with the station leaders. Visits to other sites in the Region are discouraged.

The following general guidelines apply to all the above sites visited in the Region:

- Visits are to be undertaken in line with the Management Plan for the Fildes Peninsula Region ASMA ***, with Recommendation XVIII –1, and with IAATO visitor guidelines.
- All visits should be conducted in a way to reduce any risk to human safety.
- Vessels approaching Maxwell Bay must announce their planned activities via VHF Marine Channel 16 to the appropriate stations.
- Expedition Leaders from cruise ships and captains of other vessels in Maxwell Bay should wherever practicable contact local authorities to arrange positioning in the anchorage and landing procedures.
- For commercial cruise operators, no more than 100 passengers may be ashore at a site at any time, accompanied by a minimum of one member of the expedition staff for every 20 passengers. For Ardley Island special requirements need to be considered.
- In order to prevent biological introductions, carefully wash boots and clean clothes and equipment before landing.
- Maintain stated minimum approach distances from birds and seals which will reduce disturbance.
- Do not walk on vegetation. Walking on the alga *Prasiola crispa* (associated with penguin colonies) is permissible as it will not cause it any adverse disturbance.
- Do not take biological or geological souvenirs or disturb artefacts.

- If there is marked path or zone, do not leave it.
- Do not leave any litter.
- Do not write or draw graffiti on any man-made structure or natural surface.
- Do not touch or disturb any types of scientific instruments or markers.
- Do not enter any field hut if not permitted.
- Station leaders should be asked about site-specific guidelines.