

# Vale of Glamorgan



#### Heritage Treftadaeth LOTTERY FUNDED ARIENNIR GAN Y LOTERI

VALE of GLAMORGAN







CADW



## **Civic Trust for Wales**



Heritage Lottery Fund Suite 5A, Hodge House, Guildhall Place, Cardiff, CF10 1DY

Directorate of Economic and Environmental Regeneration, Docks Office, Barry Dock, Vale of Glamorgan, CF63 4RT

Conservation and Design Team, Docks Office, Barry Dock, Vale of Glamorgan, CF63 4RT

CADW Welsh Assembly Government Plas Carew Unit 5/7 Cefn Coed Parc Nantgarw Cardiff CF15 7QQ

Barry Community Enterprise Centre Skomer Road, Barry CF62 9DA

Civic Trust for Wales 3rd Floor, Empire House, Mount Stuart Square Cardiff CF10 5FN

The Penarth Society 3 Clive Place, Penarth, CF64 1AU

# Vale of Glamorgan County Treasures

#### Foreword

For many years now the recording and protection afforded to the historic environment has been bound within the provisions of a number legislative Acts of Parliament. Indeed, the Vale of Glamorgan has over 100 Scheduled Ancient Monuments, over 700 Listed Buildings and 38 Conservation Areas that are afforded statutory protection by legislation.

However, this system of statutory recognition, by its nature, only takes account of items of exceptional significance. Often there are locally important buildings that although acknowledged not to be of 'national' or 'exceptional' importance, are considered key examples of vernacular architecture or buildings, which have an important local history. It is these buildings which are often the main contributors to local distinctiveness, but which have to date, remained un-surveyed and afforded little recognition or protection.

The original County Treasures project was published by the then South Glamorgan County Council in the late 1970's. It was conceived as a locally adopted inventory of 'special features' in the former County area.

However, as a result of local government restructuring, the changes to local authority boundaries, as well as changes in responsibilities and funding mechanisms the survey was never completed, and as a consequence was not comprehensive in its coverage.

In the three decades that have passed since the original survey was attempted, the loss of a number of local buildings and landmarks, and the redevelopment of unprotected sites make the County Treasures project as relevant today as it was then. This publication is the culmination of the efforts of many individuals and groups who have been generously giving of their knowledge, time and commitment over a nearly ten year period, and without whom the County Treasures project would never have been possible. To all those involved, I extend my heart felt thanks in recognition of a job well done.

We should be proud, therefore, that this version of the County Treasures survey is complete, robust and comprehensive. It is in another respect even more valuable than its predecessor, in that this Inventory has not been compiled by the local authority, but by the communities of the Vale themselves.

Each of the 27 community areas within the Vale were surveyed by a volunteer workforce of local people, teachers, history society members, local Councillors and other interested individuals, who gave willingly and freely of their time to reveal and record the very many items that could conceivably be of architectural and historic interest; and which, further to detailed scrutiny, research and qualification, were considered worthy of inclusion. This inventory, therefore, more than any other provides an account of what is considered of local importance by local people.

The complete Treasures Inventory contains some 1200 entries. It contains a schedule giving the name of each treasure, its description, its current means of statutory protection (where relevant), a grid reference, map and photograph.

This 2007 Inventory should not however be seen as a 'final product', and although it indeed provides an excellent account and record at a fixed point in time, it also provides a framework for future additions and amendments, as more or new buildings become apparent, new information or change occurs.

It is hoped that the Vale of Glamorgan County Treasures Inventory will serve several purposes:

- It will stimulate local, and wider interest, and promote care and maintenance of identified treasures.
- It will act as a valuable educational resource, perhaps allowing local schoolchildren to research locally as well as nationally significant events and buildings.
- It will ensure that treasures are fully regarded in the planning process where they are threatened by development pressures.
- It will stimulate protectionist policies within forthcoming development plans and perhaps the recognition of further areas for statutory designation.

The Vale of Glamorgan Council, Cadw, The Civic Trust for Wales, The Penarth Society, and The Vale Council for Voluntary Services have supported this project.

Every attempt has been made to ensure that this document is as accurate as possible. The survey was undertaken between 2002 and 2007.

All content is © copyright of the Vale of Glamorgan Council and all rights are reserved.

All maps are © Crown copyright and all rights are reserved. Published by the Vale of Glamorgan Council under Licence No. 100023424 2007.

#### Rhagair

Ers llawer o flynyddoedd bellach, mae'r gwaith o gofnodi ac amddiffyn yr amgylchedd hanesyddol yn cael ei reoli o dan amodau nifer o ddeddfau seneddol. Mae dros 100 o Henebion Rhestredig, dros 700 o Adeiladau Rhestredig a 38 o Ardaloedd Cadwraeth ym Mro Morgannwg sy'n cael eu hamddiffyn o dan y gyfraith yn y modd yma.

Serch hynny, mae'n anochel bod system fel hon sydd wedi'i seilio ar gydnabyddiaeth statudol, yn rhoi ystyriaeth i eitemau o bwysigrwydd eithriadol yn unig. Mae hynny'n golygu bod llawer o adeiladau lleol sydd, er nad oes ganddynt unrhyw statws cenedlaethol nac eithriadol, yn dal yn nodedig am eu pensaernïaeth frodorol neu'n bwysig i hanes yr ardal. Yn amlach na pheidio, dyma'r union adeiladau sy'n rhoi cymeriad i ardal er na ddaeth neb i'w hadolygu erioed ac nad oes ganddynt fawr o statws na chynlluniau ar gyfer eu gwarchod.

Hen Gyngor Sir De Morgannwg oedd yn gyfrifol am brosiect gwreiddiol Trysorau'r Sir a gyhoeddwyd ar ddiwedd y 1970au. Bwriad y prosiect oedd llunio rhestr leol o'r holl nodweddion arbennig rhwng ffiniau'r hen sir.

Serch hynny, bu ad-drefnu llywodraeth leol, newid ffiniau awdurdodau lleol a newid cyfrifoldebau staff a threfniadau nawdd yn rhwystr i'r gwaith, ac am na chafodd yr arolwg ei gwblhau erioed, mae'r rhestr yn bell o fod yn gyflawn.

Yn ystod y tri degawd ers cynnal yr arolwg gwreiddiol, mae nifer o adeiladau a nodweddion lleol amlwg wedi diflannu, a safleoedd diamddiffyn wedi'u datblygu, sy'n golygu bod y prosiect yn fwy perthnasol heddiw nag erioed. Ffrwyth ymdrech nifer o unigolion a grwpiau ymroddgar a fu'n rhoi'n hael o'u hamser a'u gwybodaeth am bron i ddeng mlynedd, yw'r cyhoeddiad hwn. Heb eu cymorth, ni fuasai'n bosibl cynnal prosiect Trysorau'r Sir o gwbl, a hoffwn ddiolch o galon i bawb am ddod i ben â'r gwaith mor dda.

Mae pob rheswm i ni fod yn falch o'r fersiwn cyflawn, cadarn a chynhwysfawr hwn o'r arolwg ar Drysorau'r Sir. Mae'n fwy gwerthfawr fyth na'r un flaenorol hefyd am mai cymunedau'r Fro eu hunain a fu'n ei lunio'n hytrach na'r awdurdod lleol.

Cafodd pob un o'r 27 cymuned yn y Fro ei hadolygu gan dîm gwirfoddol o bobl leol, athrawon, aelodau cymdeithasau hanesyddol, Cynghorwyr lleol a rhai eraill â diddordeb yn y maes. Rhoesant yn hael o'u hamser heb dâl er mwyn dod o hyd i'r holl eitemau a allai fod o ddiddordeb pensaernïol neu hanesyddol, a'u cofnodi. Cafodd y rhai teilwng eu hychwanegu at y rhestr ar ôl llawer o waith ymchwil ac archwilio manwl. Dyma'r rhestr felly sy'n adlewyrchu orau'r eitemau sydd o bwys gan bobl yn eu hardaloedd eu hunain.

Mae 1200 o eitemau i gyd ar y rhestr drysorau gyflawn. Mae pob cofnod yn cynnwys enw'r eitem, disgrifiad ohoni, y ddarpariaeth sydd ar gael o dan y gyfraith ar gyfer ei gwarchod (pan fo hynny'n berthnasol), cyfeirnod grid, map a llun.

Serch hynny, ni ddylid ystyried rhestr 2007 yn rhestr gyflawn o bell ffordd. Er ei bod yn adroddiad ardderchog ar y sefyllfa ar adeg benodol, mae'n bwysig ei gweld hefyd fel fframwaith ar gyfer addasu'r rhestr wrth i'r sefyllfa newid neu i adeiladau neu wybodaeth newydd ddod i'r golwg.

Rydym yn gobeithio y bydd rhestr Trysorau Sir Bro Morgannwg yn:

- ennyn diddordeb y gymuned leol a'r gymuned ehangach yn y trysorau hyn ac yn annog pobl i ofalu amdanynt a'u cadw mewn cyflwr da.
- helpu'n sylweddol gydag addysg plant ysgol drwy roi cyfle iddynt ymchwilio i ddigwyddiadau ac adeiladau sydd o bwys lleol yn ogystal â chenedlaethol.
- sicrhau bod pob ystyriaeth yn cael ei rhoi i'r trysorau wrth gynllunio pan fo perygl i waith datblygu amharu arnynt.
- atgyfnerthu'r polisïau gwarchod yn y cynlluniau datblygu nesaf a helpu i sicrhau bod mwy o ardaloedd yn cael eu dynodi'n statudol.

Mae Cyngor Bro Morgannwg, Cadw, Ymddiriedolaeth Ddinesig Cymru, Cymdeithas Penarth a Chyngor Gwasanaethau Gwirfoddol y Fro i gyd wedi cefnogi'r prosiect hwn..

Gwnaethpwyd pob ymgais i sicrhau bod y ddogfen hon yn fanwl gywir.

Mae pob map yn cael ei ddiogelu gan hawlfraint y Goron (H) a chedwir pob hawl. Cyhoeddwyd y ddogfen gan Gyngor Bro Morgannwg o dan Rif Trwyddedu 100023424 2007.

#### **List of Contributors**

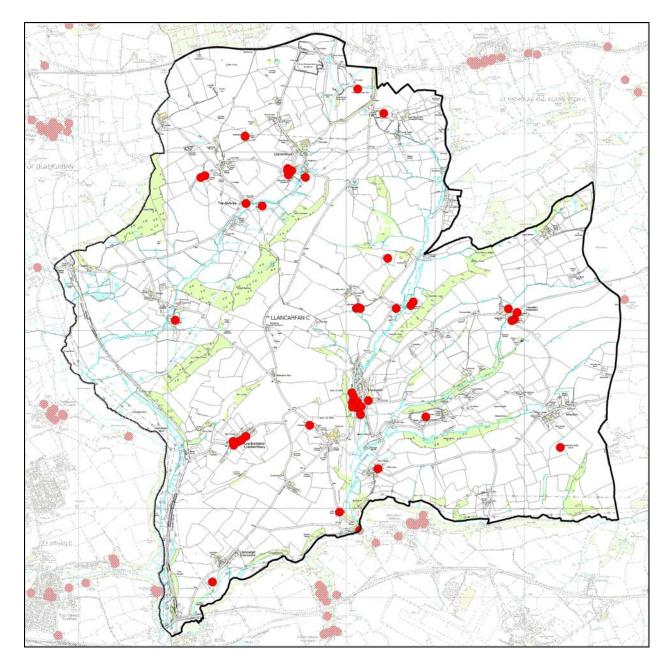
Steering Group	Ray Caple (Chairman) Audrey Poole Graham Robertson Richard Cole Nick Lloyd Gareth Kiddie
Community	Volunteer Correspondent
Barry	Alun Thomas
	Gerald Gracey-Cox
	Peta Goodwin
	Paul Goodwin
Colwinston	Robert Gwyn Thomas
Cowbridge	Stan Lane
Dinas Powys	Dr.Peter Elmes
	Betti Digby
	Robin Digby
Ewenny	Cllr.Guy Shackell
	Cllr.Lyn Ware
Llancarfan	John Gunson
Llandough	Cllr.Michael Edwards
	Cllr.Brian Hill
Llandow	Robert Gwyn Thomas
Llanfair	Hilary Thomas
Llangan	Ray Caple
Llanmaes	Nigel Williams
Llantwit Major	Vivian Kelly
	Lyn Rees
Michaelston-le-Pit	Joanne Powell
Penarth	Dr.Sam Romaya
	Audrey Poole
	Bill Simpson
	Diana Mead
	Mike Evans
Pendoylan	Dr.Edward Coles
	Dr.Lisa Coles

Penllyn	Ray Caple
	Brian Gillard
	Cathie Brooks
	Ann Jarvis
Peterston-super-Ely	Dennis Nottage
	Mike Ponting
Rhoose	Barry Atkinson
St.Athan	Barry Atkinson
St.Brides Major	Cllr.Pat Bevan Morgan
	Cllr.Kathleen Mepham
	Cllr.Peter Mepham
St.Donats	John Morgan
St.Georges & St.Brides	Maureen Glover
St.Nicholas	Wendy Lowe
	Suzanne Palmer
Sully	Cllr.Raymond Cox
	Cllr.Janice Bolland
Welsh St.Donats	Liam Ginn
	Vicky Pearce
Wenvoe	Stephen Jones
Wick	Cllr.Philip Thomas
	Pauline Thomas
Other contributors	Lindsay Cuddy
	Sue Gell
	Oliver Leonard
	Gareth Scott
	Bev Searle
	Peter D J Thomas
	Janet West
	Chris Williams

### **Explanation of entries**

Community	
Treasure name	Treasure reference
Treasure     Monument       Monument     Monument reference       Listed Building     VoG ref     Cadwing	OS Grid E
Photograph	Мар
Summary description	

Community	The community in which the treasure can be found	
Treasure Name	The name of the treasure. This is broken down to include the locality,	
	the street and the individual building where applicable.	
Treasure	Unique reference number for each treasure.	
Reference		
Monument	Reference number given to scheduled monuments by Cadw.	
Listed Building	Reference numbers given to listed buildings by the Vale of Glamorgan	
	Council and Cadw.	
OS Grid	The eastings and northings of each treasure.	
Photograph	A photograph of each treasure.	
Мар	A map of each treasure.	
Summary Description	A brief description of each treasure.	



#### Llancarfan



Llancarfan			
Llanbethery - Cartre	f		
Treasure	2480		
Monument 🗌		OS Grid E	303875
Listed Building $\Box$		OS Grid N	169807
		Part Control 12 12 13 13 14 14 14 14 15 15 15 15 15 15 15 15 15 15	Llanbydderi)
A compact Victorian overlooks an enclose	villa with gable end facir ed garden.	ng the village street. Th	e decorative porch

Llancarfan		
Llanbethery - Courthouse Cottage		
<b>Treasure</b> 2479		
Monument 🗆	OS Grid E	303737
Listed Building	OS Grid N	169707
	Tudor Cotage The Wild Goose (P) 49.4m	View 10 CB View 10 CC 10 CCC 10 CC 10 CCC 10 CCC 10 CCC 10 CCC 10 CCC 10 CCC 10 CCC

An extended cottage of early origin. Its orientation reflects the common building form along the village street.

OS Grid E	303848
OS Grid N	169760



A farmhouse possibly on the site of an earlier medieval dwelling rebuilt in 1650. A dressedstone two-centred arched doorway of the early period survives. Stone mullioned openings on rear elevation of C17.

Llancarfan				
Llanbethery - The \	/ines			
Treasure	1397			
Monument		OS Grid E	303730	
Listed Building		OS Grid N	169749	
		Pond Cottage The Wild Goese (Pri) 49.4m	and familian	

A small late medieval house with dressed-stone two-centred arched doorway entering in the gable beside the large fireplace. A mural stone stair remains in a projecting outshut on the rear. Interesting chamfered main beams to the hall ceiling. A C18 kitchen unit added to the west gable.

Llancarfan			
Llanbethery - Ty M	lawr		
Treasure	2481		
Monument 🗌		OS Grid E	303786
Listed Building $\Box$		OS Grid N	169746
position in the villag	enclosing garden and cour ge. Now largely C19 in app group. Garden wall retains	pearance, having been	
Llancarfan			
Llanbethery Farm			
Treasure	1549		
Monument		OS Grid E	303817
Listed Building $\Box$		OS Grid N	169838
			The second secon



A compact agricultural grouping in the centre of the village. Early C19 farmhouse constructed in stone with slate roof over. Original 16 pane sash windows remain.

Llancarfan			
Llancarfan - Capel	r Efail (Bethlehem C	hapel)	
Treasure	52		
Monument		OS Gri	<b>1E</b> 305071
Listed Building		OS Gri	170137
		Cety Du	20.1m BM 16.46m St Catturg's Church House House Bill Course House House House Fern Cotage
		e dwelling. An interestin e detailing above the co	
Llancarfan			
Llancarfan - Chapel	Cottage		

/

Treasure	1392		
Monument 🗆		OS Grid	<b>E</b> 305068
Listed Building $\Box$		OS Grid	N 170188
		Crinallt Usigewood House Cay Du	20.1m 20.1m

C19 traditional building with early additions to West and East. Rendered, slate roof. Wooden casement windows. Like many buildings in the Vale of Glamorgan the cottage is aligned end on to the road.

Llancarfan		
Llancarfan - Church of St. Cadoc		
Treasure 50		
Monument 🗆	OS Grid E	305123
Listed Building 05.02.01	13605 <b>OS Grid N</b>	170197
		orrer House 15.5m TCB 95.2m
The Parish Church of Llancarfan is dedicated		

the site in the C6 and later was associated with the Abbey of St Peter, Gloucester. The Church was established in the C12 but mainly dates from C14 and C15. Many fine medieval features remain including; the nave, chancel, South aisle and porch, unbuttressed West tower with embattled parapet, pointed arch windows with decorated and perpendicular tracery. Internal features including Norman capitals to arcade, carved oak reredos and fresco on the South wall.

Llancarfan				
Llancarfan - C	orner House			
Treasure	48			
Monument			<b>DS Grid E</b> 305 <sup>-</sup>	113
Listed Building			DS Grid N 170 <sup>°</sup>	134
		Chapel House Chapel Edu	yr 17.1m	BM 16.46m St Cattwg's Church Hall Novs® 15.5m TCB Bödge Bridge House Fern Cottage

Two storey C19 house with rendered and colourwashed external walls. Symmetrical façade with small paned wooden windows, central porch and two stacks. Corner House used to have a thatched roof.

Llancarfan			
Llancarfan - Fox and	d Hounds Public House		
Treasure	635		
Monument 🗆		OS Grid E	305085
Listed Building $\Box$		OS Grid N	170249
	ificant buildings in the villa	26 Witechapel allt Woodlands Longwood House Cety Du Cety Du Ce	15.5m Shelling Rowan W
house with slate roof	, eaves, end gables and th	nree stone stacks.	

Llancarfan	
Llancarfan - Great House	
<b>Treasure</b> 1226	
Monument	<b>OS Grid E</b> 305118
Listed Building	<b>OS Grid N</b> 170129
Two storey store, built bouge rebuilt in C18 but p	Cety Du Caty Du Caty Du Charlet Control Charlet Control Charlet Cha
Two storey stone built house rebuilt in C18 but p	robably of much earlier origins.

Llancarfan			
	<u> </u>		
Llancarfan - Primary	School		
Treasure	1555		
Monument 🗌		OS Grid E	305226
Listed Building $\Box$		OS Grid N	170197
	nool, built in 1875, house hildren. Extended in 2000		Lancarfan County Primary School 2716 3114 and the reference

Llancarfan			
Llancarfan - Site of	f Llancarfan Monastery		
Treasure	1435		
Monument 🗸	21/1223/GM075 (GLA)	OS Grid E	305162
Listed Building		OS Grid N	170053
	bis sito is apparally though		Write 2000 Write

The monastery on this site is generally thought to have been founded by Cadog ap Gwynllyw, one of the most famous of the C6 saints and a contemporary of St. David. It was then ravaged by the Danes in 998 and run down by the Normans who reduced Llancarfan to the status of an ordinary parish. An irregular oval mound remains on the site covering a building of C13 - C14 date from which roof and green-glazed ridge tiles have been recovered.

Llancarfan			
Llancarfan - Telep	phone Call-Box near t	he Bridge	
Treasure Monument Listed Building	05.02.02	OS Grid E 305169 13438 OS Grid N 170143	
Gilbert Scott, archi		st-iron construction to the standard design of gn introduced by the GPO in 1936. Foundry pl	
Llancarfan			
Llancarfan - White	echapel		
Treasure Monument Listed Building	51	OS Grid E 305063 OS Grid N 170298	

Coed

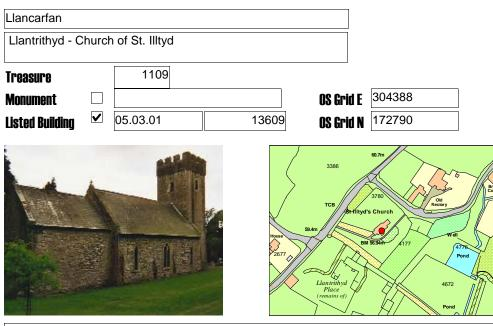
C

9826

Crinallt

Formerly early C19 Wesleyan Chapel which has now been converted into a private dwelling. It occupies a prominent site, set back from the road. Whitewashed, rendered walls, slate roof, lancet arched windows. Two-storey projection on to northern end with

arched entrance.

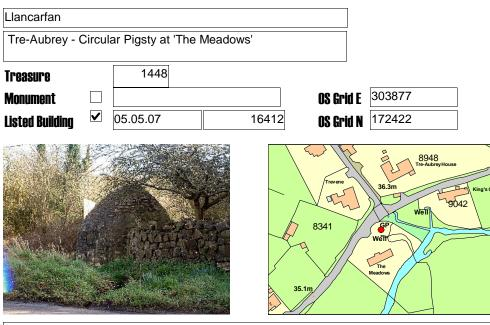


Decorated church of C12 origins consisting of chancel, nave, South porch and embattled western tower. On the North side of the chancel stands a large and exceptionally fine monument to the Bassett family. The tomb dates from the late C16 and is in Renaissance style, attributed to Richard Twrch of Glamorgan. In 1897 the church was extensively restored under John Pritchard, diocesan architect.

Llancarfan			 			
Llantrithyd - Lla	antrit	hyd Place (ruins)				
Treasure		1108				
Monument	✓	GM555 (GLA)		OS Grid E	304352	
Listed Building	✓	05.03.02	13594	OS Grid N	172744	
m			62.8m Church 1 56.4m	TCE 59.4m P2017 P2017 Ulantin Pin Ilantin Pin Pin Pin Pin Pin Pin Pin Pin Pin P	BM 55.5kth 1177	Active Vectors 4672 Pond

Built of local limestone with sandstone window details, Llantrithyd Place is thought to have been built for John Thomas Basset, Sheriff, of Llantrithyd in 1546. The house was left to his daughter, Elizabeth, who married Anthony, younger son of Sir Rice Mansel of Margam. In 1586 the house became the seat of the main branch of the Aubrey family when Mary Mansel married Thomas Aubrey. In the C19 the male line ended and the house fell into ruin.

Llancarfan				
Llantrithyd - Llant	trithyd Place Park			
Treasure	2464			
Monument			OS Grid E	305138
Listed Building			OS Grid N	173716
			b b	Line of Part and the second seco
deer park, belong with terraces, pon look-out mount or	ing to prominent Glands and walks, inclue	amorgan families ding an unusuall I deer park is ex	s. The garden i y sophisticated ceptionally con	16 garden and mid C17 s of some complexity I raised walk up to a nplete. Listed Grade II* Wales.
Llancarfan				
Llantrithyd - Tele	phone Call-Box nea	r the Parish Chu	rch	
Treasure Monument Listed Building	1107 05.03.03	13440	OS Grid E OS Grid N	304349 172815
			62.8m The Sp.4m Church Hense 56.4m 56.4m Han P	60.7m 60
	quare red kiosk of ca hitect of London. Thi			dard design of Giles y, Stirlingshire.



Traditional C18 corbelled pigsty constructed of coursed liassic limestone rubble with traces of limewash together with the remains of the pig pen with enclosing walls, also of limestone. The stone stile survives in the wall to the North of the sty.

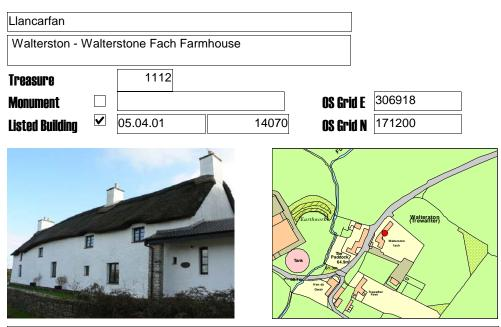
Llancarfan		
Walterston - Trewallter Farmhouse (Walterst Farmhouse)	ton Fawr	
Treasure 637		
Monument 🗆	OS Grid	IE 306886
Listed Building 🔽 05.04.02	13606 <b>OS Grid</b>	IN 171124
	Earthurn Tork Spring	Herewalter Paters Access Paters Pa

Two-storey C17 farmhouse with some later alterations. Rough cast, slate roof, eaves end gables, three stone stacks. Two storey, three windows, three light casements with moulded stone mullions and drip moulds. Square head chamfered stone doorway with dripmoulds, which enters into the lobby at the side of the central chimney. Each of the main fireplaces has a winding stone stairway at the side and all the ground floor rooms have beamed ceilings. A slate windowsill is inscribed Thomas Richards, 1725.

Llancarfan					
Walterston - Trewal	lter Fawr - Barn				
Treasure Monument Listed Building	1113 05.04.03	16413	OS Grid E OS Grid N		]
			Bark Bark Barring Spring	Processing of the second secon	
C18, multi-purpose t	oarn. Two-storeys,	limewashed e	elevations with a	slated, gabled roc	of.

Llancarfan			
Walterston - Walte	erston Earthwork		
Treasure Monument 🗹	1403 21/0353/GM251(GLA)	OS Grid E	306823
Listed Building		OS Grid N	171208
		Waterston Fare	
	ecorded in C1102 as Walterv		

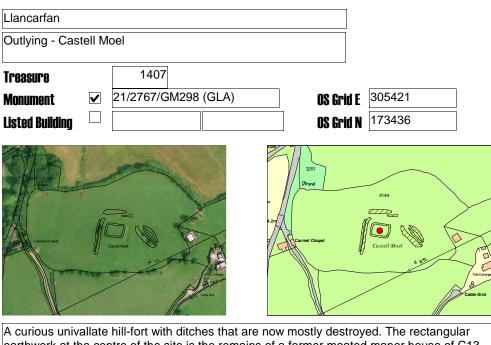
A large ring work recorded in C1102 as Waltervilla being a sub-manor of Wenvoe. Only part of the earthwork now remaining, consists of a semi-circular 10' bank and ditch. Originally the ringwork was about 500ft. In diameter. Waltervilla has been described as a deserted medieval village and these earthworks and also pottery remains support this claim.



A long two-storey dwelling under a thatched roof. Originally there were two separate C16 / C17 houses but these were joined together by a C18 unit built in the middle. Both houses have winding stone stairs at the side of the main fireplace and beamed ceilings. The earliest house to the west has a post-and panel partition dividing the two rooms on the ground floor, a rare feature in the Vale. Some Tudor arched doorways survive. The outbuildings to the west of the house have been modernised and made part of the house.

Llancarfan			
Llantrithyd - Mediev	al House Site - Duffryn		
Treasure	2239		
Monument 🔽	21/2587/GM282 (GLA)	OS Grid E	304537
Listed Building		OS Grid N	172712
	Enclosure 3	AET2 Pend 4ET2 4ET4	Profile Own Brewer's Well Enclosure O 3
An oval enclosure, o	c.54m NE-SW by 46m, def	fined by a bank and di	tch, destroyed by

An oval enclosure, c.54m NE-SW by 46m, defined by a bank and ditch, destroyed by quarrying on the NW. Excavations in the 1960s produced evidence for a strong encience (entrance), gateway and internal structures, broadly dated to 1100-1150. Residual Romano-British material may indicate re-use of an earlier enclosure.



A curious univaliate hill-fort with ditches that are now mostly destroyed. The rectangular earthwork at the centre of the site is the remains of a former moated manor house of C13 origin. A medieval church formed part of the site and the site is also connected with a deserted medieval village with over 50 inhabitants.

Llancarfan			
Outlying - Castle Di	tches		
Treasure	2243		
Monument 🗸	21/1222/GM071 (GLA)	OS Grid E	305890
Listed Building $\Box$		OS Grid N	170012
		Core part Core of core (rest)) (rest) (rest)	

A substantial univallate enclosure, about 350m east-west by 105-135m, set along a steepsided east-west ridge between two streams; defined by a single bank, ditched and counterscarped; there is an entrance on the south, where excavation, 1963-4, revealed traces of an earlier, stone-walled enclosure: occupation is attested from the Iron Age through to the Romano-British period.

Llancarfan			
Outlying - Cliff Farm	house		
Treasure Monument Listed Building	05.01.01	OS Grid	
Two storey stone bu	ilt thatched farmhouse c	of C18 origins and wel	I preserved C19 additions

Llancarfan				
Outlying - Crosstowr	1			
Treasure	1436			
Monument 🗌		OS Gri	d E 304589	
Listed Building $\Box$		OS Gri	d N 169929	
			Customer C	Ring and I

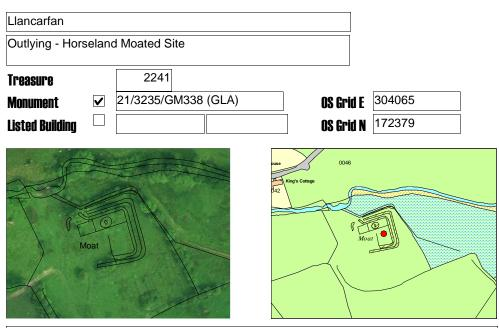
A house of medieval origins altered in the C16 and modernised in C19. A medieval dressed Sutton stone, two centred arched doorway and cusped window survive on the rear elevation.

Llancarfan						
Outlying - Garn-Ilwy	d - Barn (Ys	gubor Wen)				
Treasure	1114					
Monument				OS Grid E	305752	
Listed Building 🔽	05.05.02		13437	OS Grid N	171315	
				2 < 1 > 17	Party Farm	

Garn-llwyd is a late medieval settlement originally owned by the Raglan family. The barn may also have medieval origins (see gable ends) although it has been substantially rebuilt in C19 and recently converted to residential use.

Llancarfan			
Outlying - Garn-llwy	/d Farmhouse		
Treasure	47		
Monument 🗌		OS Grid E	305725
Listed Building 🔽	05.05.01	13592 <b>OS Grid N</b>	171278
		Chalybeste Weil Pring Pr	Pump Pump 329 Garnllwyd Farm

The manor house of Garn-llwyd is the remains of an ancient and important late medieval dwelling. Originally of a tower-like form, the hall at first-floor has some striking features including a 'minstrel' gallery at the south end. The ornate roof-timbers over the hall are possibly the finest in the county.



A rectangular platform, c.36.5m E-W by 30m, with traces of a medieval, stone-built range, c.32m E-W by 7.6m, along the N side. The W - SW side of the platform is obscured by the remains of an C18 farm. Complex earthworks, in the S part of the current field on the S of the moat, have been associated with it.

Llancarfan			
Outlying - Llancadle	e Deserted Medieval Villag	ge	
Treasure	2242		
Monument 🔽	7036/GM534 (GLA)	OS Grid E	303484
Listed Building $\Box$		OS Grid N	168166
Earthworks of shrur	ken village of Llancadle,	survive for c.360mx200	Om in pasture sloping to

Earthworks of shrunken village of Llancadle, survive for c.360mx200m in pasture sloping to SE. Comprise central NW/SE hollow way running S of series of level platforms and terraces c. 70mx70m. Poss. lynchets to SW & N. Thought to have been abandoned by the C17.

Llancarfan					
Outlying - Llanfythir	Farmhouse				
Treasure	636				
Monument			OS Gria	<b>IE</b> 305113	
Listed Building 🔽	05.05.04	13595	OS Grid	IN 171246	
	A				
Good example of a note are the fine ree	eded beams in the	W wing. The g	atehouse is		
example of a C17 g	atenouse to a mine	or gentry house	э.		

Outlying - Llanfythin Farmhouse - Gatehouse         Treasure       1115         Monument       Image: OS Crid E image: OS Crid N image: OS Cri	Llancarfan							
Monument       □       OS Grid E       305138         Listed Building       ☑       05.05.05       13610       OS Grid N       171254	Outlying - Llant	fythir	n Farmhouse -	Gatehouse	)			
Listed Building	Treasure		1115					
	Monument					OS Grid E	305138	
	Listed Building	✓	05.05.05		13610	OS Grid N	171254	
						Le Le		308

Llanfythin Farm is on the site of a former grange to Margam Abbey and a pre-Norman cemetery. After the dissolution of the Abbey in 1536 the property passed through a number of hands before the Basset family acquired it and built the gatehouse to the front of the property in 1636. The building is a rare surviving example of a C17 gatehouse to a minor gentry house.

Llancarfan			
Outlying - Llanfythin	Mill		
Treasure	53		
Monument		OS Grid E	305559
Listed Building 🔽	05.05.06	13611 <b>OS Grid N</b>	171240
		40.5m Moran 30.6m	Spring Service Waterwheel Barztism Surger Su
house range to rear	Il range at right angles to retains the iron overshot ased milling in the 1930s	wheel with timber pade	dles and wrought iron

Llancarfan							
Outlying - Llan	ıfythir	n Millhouse					
Treasure		1116					
Monument					OS Grid E	305158	]
Listed Building	✓	05.05.08		16411	OS Grid N	171245	
					AB.Bm 93.24h Cattle Grid	Normality Weight of the second	One of the second secon
	f ator	3	2017 origi				

One and a half storey mill cottage of C17 origins. It is understood that the mill may have formed part of the Llanfythin Grange to Margam Abbey. The present building dates from the C17 fed by a tributary of the Nant Llancarfan. Ceased milling in the 1930s, now in residential use.

Llancarfan			
Outlying - Llant	trithyd Camp		
Treasure Monument Listed Building	2238 21/2355/GM257 (GLA) □	OS Grid E OS Grid N	303861 173184
where overlain NW facing entr	enclosure, c.74-80m in diame by current field boundaries of rance is suggested. ible buildings have been obse	n the E, and disturbed b	y quarrying on the S. A
Llancarfan Outlying - Llan	vithyn Camp		
Treasure Monument Listed Building	2240 21/2697/GM293 (GLA) □	OS Grid E OS Grid N	305464 171813

Two lines of ditch and rampart cut off the W side of an E-W spur, defined to the N and S by steep natural slopes. the inner enclosure appears to have been, c.54m N-S, and, it is estimated, extended for c.45/90m to the E.

₩

Llancarfan					
Outlying - Moulton R	Roman Site				
Cutying Mouton is					
Treasure	1402				
Monument 🔽	21/224/GM253 (GL/	A) [	<b>IS Grid E</b>	307403	
Listed Building $\Box$			DS Grid N	169683	
					$\left\{ \right\}$
Remains of Roman Roman pottery have stone scaling laid in occupation from the	been found in the v clay Roman tiles. Ex	icinity. The northerr	nmost rei omas 19	mains include co 58) identified Ro	oursed oman
Llancarfan					
Outlying - Pen Onn	Farmhouse				
_	4005				
Treasure	1225			005055	٦
Monument			<b>IS Grid E</b>	305355	
Listed Building			)S Grid N	169440	
				Part y Slade Onlin Pen Onn Farm Pen-Onn	

Pen-Onn Farmhouse was built at the end of C19. Near this site is Pen-Onn Grange, an abandoned mediaeval farm site with building platforms and adjacent crofts. Between 1091 and 1104 Robert Fitzhamon granted 15 acres to St. Peter's Abbey, Glos. In 1746 Edward Williams (Iolo Morganwg) was born near the farmhouse. Besides being a distinguished scholar who spent most of his life glorifying the Welsh literary tradition of Glamorgan, he invented the Gorsedd, the most colourful element in the national Eisteddfod.

Llancarfan					
Outlying - Treguff Fa	rm House				
Treasure	1399	 			
Monument 🗌			OS Grid E	303084	
Listed Building 🔽 🛛	05.05.03	13593	OS Grid N	171114	
				Traut	271
C16 long farmhouse of a medieval grange				. House was or	ו the site

Llancarfan					
Outlying - Ty Draw I	Farm - Agricultura	l Range			
Treasure	1111				
Monument 🗌			OS Grid	<b>E</b> 303367	
Listed Building 🛛 🗹	05.03.05	19228	3 OS Grid	N 172714	
					4782 798555 79-800 556
C17 barn with high Llantrythid Place. Si				ilding though	nt to be

