

Vale of Glamorgan County Treasures

Wick



Heritage Lottery Fund Suite 5A, Hodge House, Guildhall Place, Cardiff, CF10 1DY



Directorate of Economic and Environmental Regeneration, Docks Office, Barry Dock, Vale of Glamorgan, CF63 4RT



Conservation and Design Team, Docks Office, Barry Dock, Vale of Glamorgan, CF63 4RT



CADW
Welsh Assembly Government
Plas Carew
Unit 5/7 Cefn Coed
Parc Nantgarw
Cardiff
CF15 7QQ



Barry Community Enterprise Centre Skomer Road, Barry CF62 9DA

Civic Trust for Wales

Civic Trust for Wales 3rd Floor, Empire House, Mount Stuart Square Cardiff CF10 5FN



The Penarth Society 3 Clive Place, Penarth, CF64 1AU

Vale of Glamorgan County Treasures

Foreword

For many years now the recording and protection afforded to the historic environment has been bound within the provisions of a number legislative Acts of Parliament. Indeed, the Vale of Glamorgan has over 100 Scheduled Ancient Monuments, over 700 Listed Buildings and 38 Conservation Areas that are afforded statutory protection by legislation.

However, this system of statutory recognition, by its nature, only takes account of items of exceptional significance. Often there are locally important buildings that although acknowledged not to be of 'national' or 'exceptional' importance, are considered key examples of vernacular architecture or buildings, which have an important local history. It is these buildings which are often the main contributors to local distinctiveness, but which have to date, remained un-surveyed and afforded little recognition or protection.

The original County Treasures project was published by the then South Glamorgan County Council in the late 1970's. It was conceived as a locally adopted inventory of 'special features' in the former County area.

However, as a result of local government restructuring, the changes to local authority boundaries, as well as changes in responsibilities and funding mechanisms the survey was never completed, and as a consequence was not comprehensive in its coverage.

In the three decades that have passed since the original survey was attempted, the loss of a number of local buildings and landmarks, and the redevelopment of unprotected sites make the County Treasures project as relevant today as it was then. This publication is the culmination of the efforts of many individuals and groups who have been generously giving of their knowledge, time and commitment over a nearly ten year period, and without whom the County Treasures project would never have been possible. To all those involved, I extend my heart felt thanks in recognition of a job well done.

We should be proud, therefore, that this version of the County Treasures survey is complete, robust and comprehensive. It is in another respect even more valuable than its predecessor, in that this Inventory has not been compiled by the local authority, but by the communities of the Vale themselves.

Each of the 27 community areas within the Vale were surveyed by a volunteer workforce of local people, teachers, history society members, local Councillors and other interested individuals, who gave willingly and freely of their time to reveal and record the very many items that could conceivably be of architectural and historic interest; and which, further to detailed scrutiny, research and qualification, were considered worthy of inclusion. This inventory, therefore, more than any other provides an account of what is considered of local importance by local people.

The complete Treasures Inventory contains some 1200 entries. It contains a schedule giving the name of each treasure, its description, its current means of statutory protection (where relevant), a grid reference, map and photograph.

This 2007 Inventory should not however be seen as a 'final product', and although it indeed provides an excellent account and record at a fixed point in time, it also provides a framework for future additions and amendments, as more or new buildings become apparent, new information or change occurs.

It is hoped that the Vale of Glamorgan County Treasures Inventory will serve several purposes:

- It will stimulate local, and wider interest, and promote care and maintenance of identified treasures.
- It will act as a valuable educational resource, perhaps allowing local schoolchildren to research locally as well as nationally significant events and buildings.
- It will ensure that treasures are fully regarded in the planning process where they are threatened by development pressures.
- It will stimulate protectionist policies within forthcoming development plans and perhaps the recognition of further areas for statutory designation.

The Vale of Glamorgan Council, Cadw, The Civic Trust for Wales, The Penarth Society, and The Vale Council for Voluntary Services have supported this project.

Every attempt has been made to ensure that this document is as accurate as possible. The survey was undertaken between 2002 and 2007.

All content is © copyright of the Vale of Glamorgan Council and all rights are reserved.

All maps are © Crown copyright and all rights are reserved. Published by the Vale of Glamorgan Council under Licence No. 100023424 2007.

Rhagair

Ers llawer o flynyddoedd bellach, mae'r gwaith o gofnodi ac amddiffyn yr amgylchedd hanesyddol yn cael ei reoli o dan amodau nifer o ddeddfau seneddol. Mae dros 100 o Henebion Rhestredig, dros 700 o Adeiladau Rhestredig a 38 o Ardaloedd Cadwraeth ym Mro Morgannwg sy'n cael eu hamddiffyn o dan y gyfraith yn y modd yma.

Serch hynny, mae'n anochel bod system fel hon sydd wedi'i seilio ar gydnabyddiaeth statudol, yn rhoi ystyriaeth i eitemau o bwysigrwydd eithriadol yn unig. Mae hynny'n golygu bod llawer o adeiladau lleol sydd, er nad oes ganddynt unrhyw statws cenedlaethol nac eithriadol, yn dal yn nodedig am eu pensaernïaeth frodorol neu'n bwysig i hanes yr ardal. Yn amlach na pheidio, dyma'r union adeiladau sy'n rhoi cymeriad i ardal er na ddaeth neb i'w hadolygu erioed ac nad oes ganddynt fawr o statws na chynlluniau ar gyfer eu gwarchod.

Hen Gyngor Sir De Morgannwg oedd yn gyfrifol am brosiect gwreiddiol Trysorau'r Sir a gyhoeddwyd ar ddiwedd y 1970au. Bwriad y prosiect oedd llunio rhestr leol o'r holl nodweddion arbennig rhwng ffiniau'r hen sir.

Serch hynny, bu ad-drefnu llywodraeth leol, newid ffiniau awdurdodau lleol a newid cyfrifoldebau staff a threfniadau nawdd yn rhwystr i'r gwaith, ac am na chafodd yr arolwg ei gwblhau erioed, mae'r rhestr yn bell o fod yn gyflawn.

Yn ystod y tri degawd ers cynnal yr arolwg gwreiddiol, mae nifer o adeiladau a nodweddion lleol amlwg wedi diflannu, a safleoedd diamddiffyn wedi'u datblygu, sy'n golygu bod y prosiect yn fwy perthnasol heddiw nag erioed. Ffrwyth ymdrech nifer o unigolion a grwpiau ymroddgar a fu'n rhoi'n hael o'u hamser a'u gwybodaeth am bron i ddeng mlynedd, yw'r cyhoeddiad hwn. Heb eu cymorth, ni fuasai'n bosibl cynnal prosiect Trysorau'r Sir o gwbl, a hoffwn ddiolch o galon i bawb am ddod i ben â'r gwaith mor dda.

Mae pob rheswm i ni fod yn falch o'r fersiwn cyflawn, cadarn a chynhwysfawr hwn o'r arolwg ar Drysorau'r Sir. Mae'n fwy gwerthfawr fyth na'r un flaenorol hefyd am mai cymunedau'r Fro eu hunain a fu'n ei lunio'n hytrach na'r awdurdod lleol.

Cafodd pob un o'r 27 cymuned yn y Fro ei hadolygu gan dîm gwirfoddol o bobl leol, athrawon, aelodau cymdeithasau hanesyddol, Cynghorwyr lleol a rhai eraill â diddordeb yn y maes. Rhoesant yn hael o'u hamser heb dâl er mwyn dod o hyd i'r holl eitemau a allai fod o ddiddordeb pensaernïol neu hanesyddol, a'u cofnodi. Cafodd y rhai teilwng eu hychwanegu at y rhestr ar ôl llawer o waith ymchwil ac archwilio manwl. Dyma'r rhestr felly sy'n adlewyrchu orau'r eitemau sydd o bwys gan bobl yn eu hardaloedd eu hunain.

Mae 1200 o eitemau i gyd ar y rhestr drysorau gyflawn. Mae pob cofnod yn cynnwys enw'r eitem, disgrifiad ohoni, y ddarpariaeth sydd ar gael o dan y gyfraith ar gyfer ei gwarchod (pan fo hynny'n berthnasol), cyfeirnod grid, map a llun.

Serch hynny, ni ddylid ystyried rhestr 2007 yn rhestr gyflawn o bell ffordd. Er ei bod yn adroddiad ardderchog ar y sefyllfa ar adeg benodol, mae'n bwysig ei gweld hefyd fel fframwaith ar gyfer addasu'r rhestr wrth i'r sefyllfa newid neu i adeiladau neu wybodaeth newydd ddod i'r golwg.

Rydym yn gobeithio y bydd rhestr Trysorau Sir Bro Morgannwg yn:

- ennyn diddordeb y gymuned leol a'r gymuned ehangach yn y trysorau hyn ac yn annog pobl i ofalu amdanynt a'u cadw mewn cyflwr da.
- helpu'n sylweddol gydag addysg plant ysgol drwy roi cyfle iddynt ymchwilio i ddigwyddiadau ac adeiladau sydd o bwys lleol yn ogystal â chenedlaethol.
- sicrhau bod pob ystyriaeth yn cael ei rhoi i'r trysorau wrth gynllunio pan fo perygl i waith datblygu amharu arnynt.
- atgyfnerthu'r polisïau gwarchod yn y cynlluniau datblygu nesaf a helpu i sicrhau bod mwy o ardaloedd yn cael eu dynodi'n statudol.

Mae Cyngor Bro Morgannwg, Cadw, Ymddiriedolaeth Ddinesig Cymru, Cymdeithas Penarth a Chyngor Gwasanaethau Gwirfoddol y Fro i gyd wedi cefnogi'r prosiect hwn..

Gwnaethpwyd pob ymgais i sicrhau bod y ddogfen hon yn fanwl gywir.

Mae pob map yn cael ei ddiogelu gan hawlfraint y Goron (H) a chedwir pob hawl. Cyhoeddwyd y ddogfen gan Gyngor Bro Morgannwg o dan Rif Trwyddedu 100023424 2007.

List of Contributors

Steering Group Ray Caple (Chairman)

Audrey Poole

Graham Robertson

Richard Cole Nick Lloyd Gareth Kiddie

Community Volunteer Correspondent

Barry Alun Thomas

Gerald Gracey-Cox

Peta Goodwin
Paul Goodwin

Colwinston Robert Gwyn Thomas

Cowbridge Stan Lane

Dinas Powys Dr.Peter Elmes

Betti Digby

Robin Digby

Ewenny Cllr.Guy Shackell

Cllr.Lyn Ware

Llancarfan John Gunson

Llandough Cllr.Michael Edwards

Cllr.Brian Hill

Llandow Robert Gwyn Thomas

LlanfairHilary ThomasLlanganRay CapleLlanmaesNigel WilliamsLlantwit MajorVivian Kelly

Lyn Rees

Michaelston-le-Pit Joanne Powell
Penarth Dr.Sam Romaya

Audrey Poole
Bill Simpson
Diana Mead
Mike Evans

Pendoylan Dr.Edward Coles

Dr.Lisa Coles

Penllyn Ray Caple

Brian Gillard Cathie Brooks

Ann Jarvis

Peterston-super-Ely Dennis Nottage

Mike Ponting

Rhoose Barry Atkinson St.Athan Barry Atkinson

St.Brides Major Cllr.Pat Bevan Morgan

Cllr.Kathleen Mepham
Cllr.Peter Mepham

St.Donats John Morgan
St.Georges & St.Brides Maureen Glover
St.Nicholas Wendy Lowe

Suzanne Palmer

Sully Cllr.Raymond Cox

Cllr.Janice Bolland

Welsh St.Donats Liam Ginn

Vicky Pearce

Wenvoe Stephen Jones

Wick Cllr.Philip Thomas

Pauline Thomas

Other contributors Lindsay Cuddy

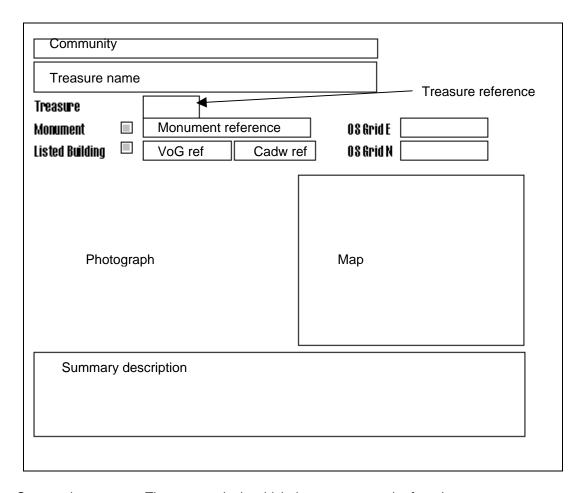
Sue Gell

Oliver Leonard Gareth Scott Bev Searle

Peter D J Thomas

Janet West Chris Williams

Explanation of entries



Community The community in which the treasure can be found

Treasure Name The name of the treasure. This is broken down to include the locality,

the street and the individual building where applicable.

Treasure Unique reference number for each treasure.

Reference

Monument Reference number given to scheduled monuments by Cadw.

Listed Building Reference numbers given to listed buildings by the Vale of Glamorgan

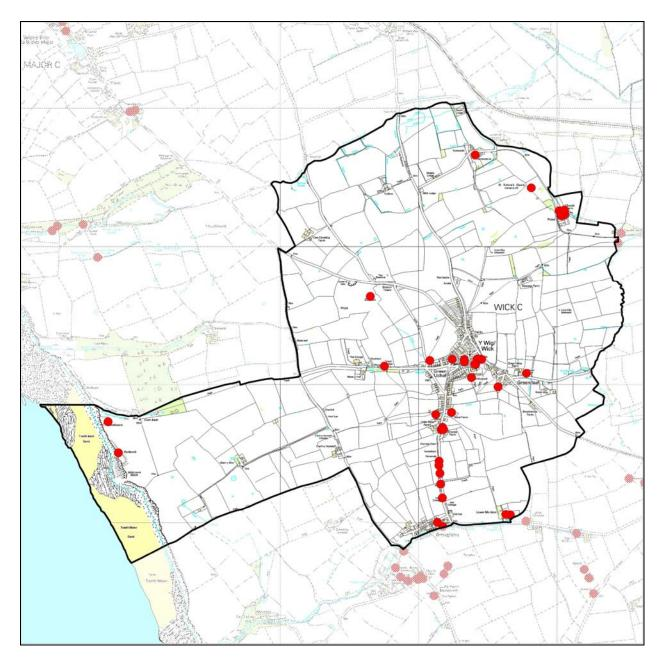
Council and Cadw.

OS Grid The eastings and northings of each treasure.

Photograph A photograph of each treasure.

Map A map of each treasure.

Summary A brief description of each treasure. Description



Wick



VA (: al.			
Wick Broughton - Box Co	ottage		
Treasure	2494		
Monument \Box		OS Grid E	292144
Listed Building		OS Grid N	171414
		Fairwit Le Chate Box Cott 1238 Tem-yer Ty Gwis	2145
Wick	in Broughton Conservation		
Broughton - Brough	ton Chapel		
Treasure	751		
Monument \Box		OS Grid E	292135
Listed Building		OS Grid N	171002
		Croft dhartwood	yr Nant Und 100 100 FN
Was a chapel now chad continual use as	onverted into a private dwe a place of worship. The ch	lling house 15 years apel was built in 186	ago. Up until then it

Wick			
Broughton - Ivy Cott	age		
Treasure Monument Listed Building	712		rid E 292171 rid N 171178
	T II	1216	lvy Cottage Ash Cottage
Small cottage with a	djacent building which hous	es the old bake	ery which is still intact.
Wick Broughton - Le Cha	teau		
Treasure Monument Listed Building	2491		rid E 292146 rid N 171445
			Fairwinds Le Chateau Box Cottage Ty Gwiscoed Ty Gwiscoed
Building of note with	in Broughton Conservation <i>i</i>	Area.	

Wick					
Broughton - M	/lonkt	on Isaf			
Treasure		754			
Monument				OS Grid I	292649
Listed Buildina	✓	27.02.01	2096	6 OS Grid I	171000





Monkton Isaf was possibly the home of a branch of the Fleming family of Flemingston. By circa 1800 it belonged to the Reed family. The building was a single storey two unit house of C16 origins. In the C18 a rear wing was added and at the same time or slightly later, the roof was raised to two storeys. Constructed of lime-washed rubble masonry under a slate roof.

20967

Wick

Broughton - Monkton Isaf - Barn with Stables

Treasure

Monument

OS Grid E

292630



27.02.02

~

Listed Building



171059

OS Grid N

A particularly large and well preserved farm building of composite use. Unusually long the building is constructed of rubble masonry under a slate roof. Now converted to residential use

Wick		
Broughton - Old Ca	arpenters Arms	
Theodune	1378	
Treasure Manument	1370	OS Crid F 292159
Monument		OO WI IU L
Listed Building		OS Grid N 171277
	own as the Old Carpenters And that had a blacksmith's sho	Trues y-our Trues
Wick		
Broughton - The M	lalt House	
Treasure Monument Listed Building	744	OS Grid E 292175 OS Grid N 170967
		Flarm Viviant Rose Type Capel Viant Rose Viant Rose Type Capel Viant Rose Type Capel Viant Rose Type Capel Viant Rose Viant Rose The Malthouse

Malt house originally used to make malt for the brewing industry. In the 1930's to the 1960's was used for holidays for children and old people from the Valley areas and was run by the Quakers. Money was raised by holiday makers who gave a concert to Randolph Hearst, the American newspaper magnate when he was resident at St. Donats Castle which raised funds for a heating system in the Malt House. Now converted into private flats.

Broughton

Wick	
Clemenstone	- Clemenstone House
Traccura	738
Treasure	
Monument	30 th to 1
Listed Building	OS Grid N 173665
	Tyne w ydd St 3m Clemenstone
estate building	use, farm buildings, stable and mews that have group value as retained in original parkland setting.
Picket - Chur	ch Farm - Outbuilding (1 of 4)
Treasure Monument Listed Building	1165 □
	SAGO Characterism Mills Contage Church Farm Centage Church Farm Ce
An outbuilding roof.	to Church Farm. Long single storey range in rubble stone with hipped slate

Wick						
Picket - Churc	h Far	m - Mill, Thresh	ing Ba	rn and Cart	shed	
Treasure		1164				
Monument					OS Grid E	293060
Listed Building	✓	27.05.01		20978	OS Grid N	173251





Farm buildings forming a Victorian model farm. A part of the Clemenstone Estate. The mill is three-storey, of rubble stone, with a slate covered hipped roof. The eaves to the cart shed are supported on cast iron columns. Converted to residential use.

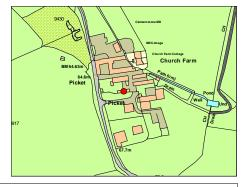
Wick	
Picket - Chur	ch Farm - Outbuilding (2 of 4)
T	2170

 Treasure
 2170

 Monument
 OS Grid E
 293031

 Listed Building
 ✓
 27.05.03
 20981
 OS Grid N
 173221





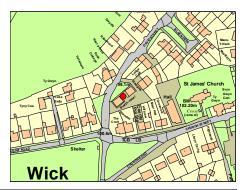
An outbuilding to Church Farm. Long single storey range in rubble stone with hipped slate roof.

roof.

Wick	
Picket - Churc	Farm - Worker's Cottages
Treasure	1382
Monument	OS Grid E 293060
Listed Building	OS Grid N 173251
Liotou bullulliy	O di la ri
	SUC Characteristics Mills College Characteristics Mills Characteristics Mills College Characteri
complex.	ral worker's cottages laid out and associated with the substantial farm
Wick	
Picket - St. Ar	Irew's Church (Ruins)
Treasure	1383
Monument	OS Grid E 292813
Listed Building	OS Grid N 173425
	emains of the state of the stat
Roofless ruin or rectangular, ba	a mortared stone structure, circa 9.5m by 6.2m, said to have been set in a aked enclosure, 43m by 37m.

Wick					
Wick - Buarth	Maw	r Barn			
Treasure		708			
Monument	✓	21/2211/G	M148 (GLA)	OS Grid E	292241
Lieted Duilding				A bin 90	172182





A rubble-walled enclosure, "Buarth Mawr" translates at "the large cattle fold". Eisteddfodau were held here until 1850. Nearly all the fields of the village had Welsh names and can still be located on the Tithe Maps.

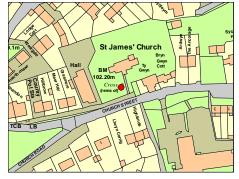
Wick	
Wick - Church of St Preaching Cross	. James Churchyard - Remains of
_	4400

 Treasure
 1163

 Monument
 □
 OS Grid E
 292329

 Listed Building
 ✓
 27.01.02
 20975
 OS Grid N
 172163

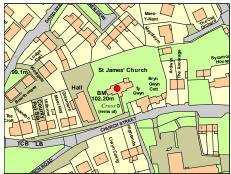




Medieval preaching cross. The remains of a shaft, one-and-a-half-stones high, survive on a pyramidal base. The base is set on 3 square steps of rubble masonry with flat coping stones.

Wick					
Wick - Church	n of S	St.James			
Treasure		697			
Monument				OS Grid E	292329
Listed Building	✓	27.01.01	11221	OS Grid N	172181





A small church in Early English style with some Norman features. The Church of St. James dates from the early C12 and was originally a chapel. It was given to Ewenny Priory in the late C12 on condition that three weekly services were held. By the late C16 it appears to have been annexed to St. Brides Major. In 1835 it was said to be a curacy attached to St. Brides, and this continued until 1950 when Wick, Marcross and Monknash were linked together to form one benefice. The church underwent major restoration c 1871, under the direction of John Prichard the diocesan architect. The cost was £900. Most of the walls of the nave were rebuilt, while the tower and chancel were partially rebuilt. The porch and vestry were added at this time. The interior, with its Norman and Early English features, is of particular interest. Other features of note include a Norman tub font with rope moulding and several memorials to local people of note.

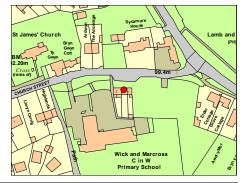
Wick - Church Street - Bluebell Cottage

 Treasure
 2168

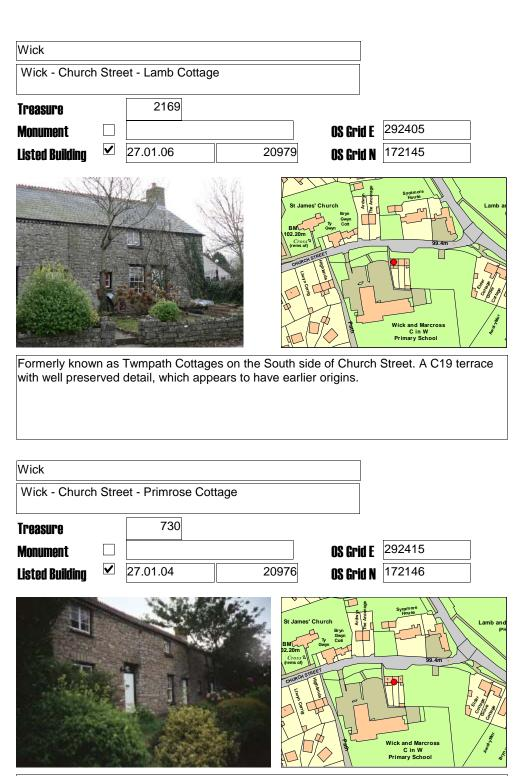
 Monument
 □
 OS Grid E
 292411

 Listed Building
 ☑
 27.01.05
 20977
 OS Grid N
 172146





Formerly known as Twmpath Cottages on the South side of Church Street. C19 terrace with well preserved detail, which appears to have earlier origins.



Formerly known as Twmpath Cottages on the South side of Church Street. A C19 terrace with well preserved detail, which appears to have earlier origins.

Wick							
Wick - Little V	Vest F	arm					
_		704					
Treasure		704		00.0		292150	
Monument					rid E	171716	
Listed Building				n2 e	rid N	17 17 10	
Farm house no	ow us	ed as a private	e dwelling.	West House West Cethyl West Fa	le ,	Palification of the second of	2369 Brooks Farm
Wick Wick - Ruineo	d Win	dmill Tower [of	ff Church Stre	et]			
Trecours		737					
Treasure Menument		737		ne e	rid E	292381	
Monument Listed Building	✓	27.01.03	20		rid N	172047	
LISTON DANNING					II IU N		
				3100		Old Windmill	Marcross W School

Old windmill located in field behind school. Access by public footpath. No features preserved inside, but recesses are visible in the internal walls which may be related to machinery. Windmill standing to over one storey high. Round plan, constructed of rubble stone.

Wick						
Wick - Sycam	nore H	louse				
Treasure		1162				
Monument					OS Grid E	292421
Listed Building	~	27.01.07		20974	OS Grid N	172185
1			-3		Maes- Y-Nant	our E





Mid C19 gentry house with symmetrical façade and comprising two storeys with lower flanking wings. Rendered masonry, slate roof, rendered end stacks.

Wick
Wick - The Lamb and Flag Public House

Treasure 698

Monument OS Grid E 292448
Listed Building OS Grid N 172190



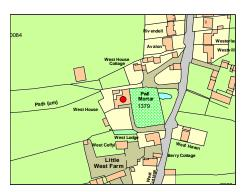


Formerly a two-unit, lobby-entry house with hall and inner room. Built in the C17. Now a public house.

Wick					
Wick - Trepit Cotta	ige				
Treasure	723				
Monument \Box			OS Grid E	291753	
Listed Building	27.04.01	2097			
	NOT VALUE	7.2%27.00			
		ne l	Grange Land	8522	
		56		. 2	B
building included or				ow cottage. Early C19 caster, 1826.	
Wick					
Wick - West Farm	- Victorian Slaugh	iter House and	d Barn		
Treasure	720				
Monument \Box			OS Grid E	292237	
Listed Building			OS Grid N		
			Hive indeal Av alon Waltington The content of th	Wester sa West lite	
			West Haven		
Victorian Slaughter	House and Barn.	Still has tethe	r rings, drains a	nd hanging beams.	

Wick				
Wick - West H	House			
Treasure		716		
Monument			OS Grid E	292101
Listed Building			OS Grid N	171773





Private dwelling which was once the home of the late Sir John Prichard CBE, former Chief Justice of Iraq when under British rule.

Wick - West Street - Brooks Farm - Cow House and Stable Range

 Treasure
 701

 Monument
 □
 OS Grid E
 292172

 Listed Building
 ✓
 27.01.10
 20970
 OS Grid N
 171689





Well preserved example of a C19 cow-house and stable range. Rubble stone under a slate roof with quoins and dressed openings.

Wick Wick - West Street - Brooks Farm - Farm Range to North East 1469 **Treasure OS Grid E** 292180 Monument **~** 27.01.09 20969 **OS Grid N** | 171673 **Listed Building** 2369 Probably early C19 the North half is said to have been a pig-house. Long single storey range of rubble stone under a slate roof. Wick Wick - West Street - Brooks Farm and Adjoining Range 700 **Treasure OS Grid E** 292160 **Monument** 27.01.08 20968 171669 **Listed Building** OS Grid N



Well preserved rare example of a small C19 farmhouse with outbuildings. A two-unit, twostorey cottage with entrance to the left of centre. Rendered rubble masonry under a slate roof.

Wick		
Wick - Wick U	Initarian Chapel	
Treasure Monument Listed Building	714	OS Grid E 292079 OS Grid N 172172
Small chapel, s	still used as a place of worship.	Shelter Wick (y Wig) Green Uchaf O001 0001 Green Uchaf
	Felin Wynt (Wick Old Windmill)	
Treasure Monument Listed Building	699 27.03.02 1	OS Grid E 292564 1325 OS Grid N 171981
		Past (unit) Vi Hem Felin Wyst Out Out Nonamoye Court

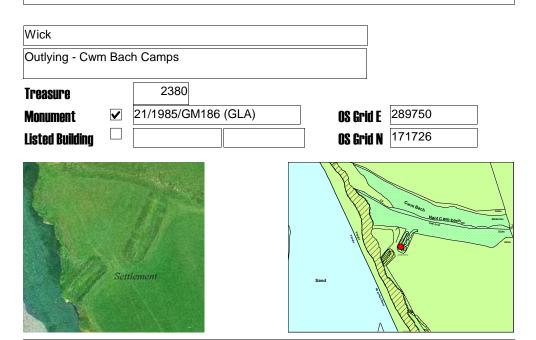
Windmill probably erected by Samuel and William Thomas in 1825 and known as Melin Du. It once contained nine floors and had an external gallery. Two buildings adjoined the mill, a barn and a granary or malting kiln with cart-shed beneath. Samuel and William Thomas were recorded as maltsters in the 1851 census. The mill had ceased working by 1890 and was sold in 1910. The tower was converted to a dwelling in 1981 and the stone house built on the site of the granary / kiln.

Wick			
Outlying - Cwm Bach	Camps		
Treasure	2379		
Monument 🗸 2	1/1985/GM186 (GLA)	OS Grid E	289830
Listed Building		OS Grid N	171504
	Tachta Tachta		





Remains of Iron Age coastal hill fort. Two discrete lengths of bank, ditched on the SE, the northernmost circa 40m by 10m and 2m high, the other around 33.5m by 8.5m and 1.5-2.6m high, truncated on the SW, together appear to define the SE side of a roughly triangular enclosure, resting on an eroding cliff-line on the SW and defined by scarps above the Cwm Bach on the N.



Remains of Iron Age coastal hill fort. Two discrete lengths of bank, ditched on the SE, the northernmost circa 40m by 10m and 2m high, the other around 33.5m by 8.5m and 1.5-2.6m high, truncated on the SW, together appear to define the SE side of a roughly triangular enclosure, resting on an eroding cliff-line on the SW and defined by scarps above the Cwm Bach on the N.

Wick			
Outlying - Gree	en Isha Farm with Stables and Do	ovecote	
Treasure Monument Listed Building	729 27.03.01 2	OS Grid E 292704 0971 OS Grid N 172107]
		Sha Green Isaf Green Isaf 85	een Isaf
		ed during C18 and C19. Symmetrical onry, slate roof. Recently substantially	
VAC: -1.			
Wick	e Round Barrow		
Outlying - Knyle	e Nouria Barrow		
Treasure	2378		
Monument Listed Building	✓ 21/2212/GM181 (GLA)	OS Grid E 291649 OS Grid N 172637	
		Rhyle	Same In
A ploughed-dov	wn, circular mound, 15.2m in dia	meter and 0.4m high.	